Appendix F Hazardous Materials Technical Memo

#### **MEMORANDUM**

To: Vanessa Curie, Dudek

From: Nicole Peacock and Divya Khandelwal, Dudek

Subject: Hazardous Materials Technical Memo for the Park Drive Project for the City of Carlsbad

Date: March 18, 2020
Attachments: Attachment A, Figures

Attachment B, EDR Report

Attachment C, Historical Aerial Photographs Attachment D, Historical Topographic Maps

This Hazardous Materials Technical Memorandum (Memo) was prepared for the proposed retaining wall improvements to resolve hillside erosion issues along Park Drive in Carlsbad, California (project site, Figure 1). The project site is located northeast of Park Drive and consists mostly of areas of natural vegetation along the hillside. The project site also includes landscaped areas and storm water control features (concrete swales and manholes). The proposed project involves installation of a new reinforced retaining wall in the southern portion of the project site along Park Drive and replacement of the retaining wall along Park Drive northwest of Marina Drive. The specific project activities may include excavation in the improvement zones nearest Park Drive.

The objective of this Memo is to determine if there are any potential environmental concerns for the proposed project related to hazardous materials/waste. This Memo consists of a review and summary of regulatory agency records, historical aerial photographs, and historical topographic maps.

# Physical Setting

The elevation of the project site ranges from approximately 20 feet above mean sea level nearest Park Drive to approximately 122 feet above mean sea level in the northeastern portion of the site. Surrounding land uses include residential, commercial, and industrial areas. The project site is bounded by residential development, as well as undeveloped areas. Agua Hedionda lagoon is approximately 520 feet south of the project site.

Dudek consulted the online California State Water Resources Control Board Groundwater Information System for information about public supply wells in the project site area (GAMA 2020). The closest well was identified approximately 1 mile east of the project site. No local information about groundwater flow direction or depth was available via the online Groundwater Information System. Based on topography, the groundwater flow direction is expected to be toward the southwest.

Dudek completed a search for oil and gas wells within 1 mile of the project site (DOGGR 2020). No oil and gas wells were identified within 1 mile of the project site.



# Regulatory Records Report

A search of regulatory records was conducted by EDR on February 28, 2020 (EDR Report, Attachment B). The search was conducted for the project site, and includes a 0.25-mile, 0.5-mile, and 1-mile search radius as defined in the records review requirements of the American Society for Testing and Materials Standard 1527-13. The EDR search includes Cortese List databases as defined by Government Code 69562.5. The EDR Report gives a listing of sites within the defined search radii that are listed on one or more environmental regulatory databases. Information in these listings includes the site name, location of the site relative to the project site, regulatory database listing, and the status of the listed site.

A total of 40 sites with were identified in the EDR Report. Some of the sites were identified in more than one regulatory database. The regulatory databases identified are summarized in the EDR Report (Attachment B).

The project site was not identified in any of the regulatory databases in the EDR report.

The adjacent sites (4625 Park Drive, 4647 Park Drive Apt. B, 4645 Park Drive Unit C, 4637 Park Drive #6, 4705 Marina Drive Apt. 1) were listed in the HAZNET, HWTS and RCRA NONGEN/NLR databases. These sites are noted to have produced waste (hazardous and nonhazardous waste) including asbestos containing waste. Review of these records did not indicate any violation or release which could impact the environmental conditions of the project site.

Five of the 40 sites identified in the EDR report noted releases. These sites are discussed below:

- One site, Guardian Management, reported a boat fire with a possible gasoline release in the lagoon, less than 1/8 mile south of the project site. This potential release is not likely to have impacted the environmental conditions of the project site.
- Two sites, the Carlsbad VHF Station and the Foxes Landing Lift Station, were located more than ½ mile from the project site. These two sites reported releases to soil only. Based on the distance from the project site and the soil only release, these sites are not likely to have impacted the environmental conditions of the project site.
- Two sites, Weseloh Chevrolet and Carlsbad Village Academy, were located more than ½ mile from the project site and reported releases to groundwater. These release cases have been closed by the local oversight agency. Based on the distance from the project site and the closed release cases, these sites are not likely to have impacted the environmental conditions of the project site.

# Online Regulatory Databases

Government Code Section 65962.5 requires the California Environmental Protection Agency (CalEPA) to compile a list of hazardous waste and substances sites (Cortese List). While the Cortese List is no longer maintained as a single list, the following databases provide information that meet the Cortese List requirements:

1. List of Hazardous Waste and Substances sites from Department of Toxic Substances Control Envirostor database (Health and Safety Codes 25220, 25242, 25356, and 116395);

- 2. List of open and active LUST Sites by County and Fiscal Year from the State Water Resources Control Board GeoTracker database (Health and Safety Code 25295);
- List of solid waste disposal sites identified by the State Water Resources Control Board with waste constituents above hazardous waste levels outside the waste management unit (Water Code Section 13273[e] and 14 CCR Section 18051);
- 4. List of "active" Cease and Desist Orders and Cleanup and Abatement Orders from the State Water Resources Control Board (Water Code Sections 13301 and 13304); and
- 5. List of hazardous waste facilities subject to corrective action pursuant to Section 25187.5 of the Health and Safety Code, identified by the Department of Toxic Substances Control.

Dudek conducted a search of the above-mentioned online databases that provide information on Cortese List sites on March 3, 2020. The project site was not identified in the noted databases.

Dudek viewed the GeoTracker and Envirostor on-line databases on March 3, 2020. No sites were identified on either on-line database within  $\frac{1}{2}$  mile of the project site.

# Historical Aerial Photographs

Historical aerial photographs (Attachment C) were reviewed to determine if there was evidence of potential environmental impacts to the project site. Historical aerial photographs from 1939, 1946, 1953, 1964, 1967, 1970, 1979, 1985, 1990, 1994, 2005, 2009, 2012, and 2016 were obtained from EDR. Observations are presented in Table 1.

Table 1. Historical Aerial Photograph Review

Date	Observations
1939	The project site appears as undeveloped land covered with natural vegetation. A dirt road/trail borders the eastern edge of the project site. The surrounding properties appear to be vacant or used for agricultural purposes. Agua Hedionda lagoon is adjacent to the project site to the southeast.
1946	The project site appears similar to the 1939 aerial photograph, with the exception of a small portion of land along the northeastern edge of the project site that is developed for agriculture. The adjacent property to the northeast is also used for agricultural purposes. Surrounding properties either appear to be vacant or used for agricultural purposes. Paved roads and small residential buildings appear on the surrounding properties to the west of the project site.
1953	No apparent changes are observed on the project site compared to the 1946 aerial photograph. Surrounding areas appear similar to the 1946 aerial photograph except for a few buildings are now present on the properties north of the project site.
1964	The project site appears mostly undeveloped and partly covered with natural vegetation. The area of the northeastern portion of the project site used for agriculture has changed in shape slightly. A dirt road appears in the northern part of the project site. Residential buildings are developed on the properties to the north of the project site. A few buildings on the waterfront harbor along Cove Drive and Marina Drive are developed to the southwest of the project site. Additional residential buildings are developed on the surrounding properties to the west. The adjacent area to the south of the project site appears to be graded. Infill has occurred around the lagoon.



Table 1. Historical Aerial Photograph Review

Date	Observations
1967	No apparent changes are observed on the project site compared to 1964 aerial photograph. Park Drive is visible bordering the western edge of the project site. The surrounding area to the southwest of the project site appears to be graded. No other apparent changes are observed in the surrounding areas compared to 1964 aerial photograph.
1970	No apparent changes are observed on the project site compared to the 1967 aerial photograph. Residential buildings are developed on the surrounding properties to the east. Additional buildings are developed to the west of the project site.
1979	The project site appears undeveloped with dirt roads on the edges in the northern portion of the project site. Residential and commercial buildings are developed on the waterfront harbor adjacent to the southwest. Surrounding areas are developed as residential properties.
1985	The project site appears mostly similar to 1979 aerial photograph. The surrounding area to the southwest appears graded. Additional residential buildings appear in the surrounding areas of the project site.
1990 1994	The central portion of the project site appears graded and clear of vegetation. The area near the northeastern edge of the project site appears to be covered with grass as a part of the adjacent residential development. The area adjacent to the southeast and northeast are developed as residential properties.
2005 2009 2012 2016	The project site is covered in natural vegetation. The property adjacent to the south of the project site is developed as a residential property. Surrounding areas are developed as residential and commercial properties.

# Historical Topographic Maps

Historical topographic maps (Attachment D) were reviewed to determine if there was evidence of potential environmental impacts to the project site. Historical topographic maps from 1893, 1898, 1901, 1947, 1948, 1949, 1968, 1975, 1997 and 2012 were obtained from EDR. Observations are presented in Table 2.

Table 2. Historical Topographic Map Review

Date	Observations
1893	The project site appears as vacant land. The topography of the project site and surrounding areas appears to slope southward. Agua Hedionda lagoon is depicted as submerged marshland south of the project site. Southern Pacific Railway is depicted along the coastline to the west of the project site. Sparse development of buildings appears northwest of the project site near the coast. Light duty roads are depicted in the vicinity of the project site.
1898 1901	The project site appears similar to 1893 topographic map. Additional buildings are shown in the vicinity of the project site. The light duty roads in the 1893 topographic map are depicted as unimproved roads in the 1898 and 1901 topographic maps.
1947	The project site appears vacant. Additional unimproved roads are developed south of the lagoon. A secondary highway is depicted northeast of the project site. The area northwest of the project site is developed with buildings and light duty roads.

Table 2. Historical Topographic Map Review

Date	Observations
1948	The project site appears undeveloped and covered with natural vegetation. An unimproved road borders the eastern edge of the project site. A small area adjacent to the west of the project site is depicted as marshland. The eastern end area of the lagoon is depicted as a mud area. Highway 101 is shown west of the project site. A military base is observed west of the Santa Fe Railway near the coast line.
1949	The project site and the surrounding areas appear similar to 1948 topographic map except that Highway 101 is not depicted on the 1949 topographic map.
1968	The project site appears vacant and cleared of natural vegetation. Park Drive is developed along the western border of the project site (a portion of Park Drive is depicted as an unimproved road). The waterfront harbor is developed adjacent to and southwest of the project site. San Diego Freeway/Highway 5 is depicted as a primary highway to the west of the project site. Increased built up areas are shown northwest of the project site. A small reservoir is depicted south of the lagoon. The military base area west of Highway 5 (along the coast) is no longer depicted and a desalination plant (consisting of water tanks, buildings and a substation) is developed near that area.
1975	The project site appears vacant. Additional buildings are developed southwest of the project site. Park Drive is depicted as a light duty road. Increased development is observed south of the lagoon. Additional tanks are observed near the desalination plant.
1997	The project site appears to be a built up area (depicted as part of the increased built up area in the surroundings). Additional built up areas are shown in the surrounding areas.
2012	No details, other than roadways, are shown on the map. The roadways appear as in the present day configuration.

# Summary and Conclusions

The project site is located northeast of Park Drive and consists mostly of areas of natural vegetation along the hillside, as well as landscaped areas and storm water control features. The proposed project involves installation of a new reinforced retaining wall in the southern portion of the project site along Park Drive and replacement of the retaining wall along Park Drive northwest of Marina Drive. The specific project activities may include excavation in the improvement zones nearest Park Drive.

The project site is located within a residential, commercial, and light industrial area. The adjacent properties to the north are residential properties and the northern part of the project site consists of a grassy park area. Park Drive is located south of the project site.

Based on a review of the regulatory databases presented in the EDR report and based on review of on-line databases, it is unlikely that hazardous materials or hazardous waste impacts are present at the project site.

The project site is not included on the list of hazardous waste and substances sites compiled pursuant to California Government Code Section 65962.5.

A small portion of land along the northeastern edge of the project site appears to have been used for agriculture from the 1940s to the 1970s. This area of the project site appears to be the same area that is currently developed as grass-covered landscaped areas. It is possible that residual concentrations of pesticides from the prior agricultural use are present in this area; however, it is Dudek's understanding that subsurface work associated with the proposed project will not occur in the grassy landscaped areas. Therefore, it is unlikely that the former use of this area for agriculture will impact the proposed project.

# References


DOGGR (California Department of Conservation Division of Oil, Gas, & Geothermal Resources). 2020. Online well finder. Accessed February 27, 2020.https://maps.conservation.ca.gov/doggr/wellfinder/#close.

GAMA. 2019. California Water Boards, Groundwater Information System. Accessed February 27, 2020. https://gamagroundwater.waterboards.ca.gov/gama/gamamap/public/.



# Attachment A

Figures



SOURCE: SANGIS 2017, 2019

FIGURE 1 Project Site

# Attachment B

EDR Report

Park Drive
Park Drive
Carlsbad, CA 92008

Inquiry Number: 5989026.2s

February 27, 2020

# The EDR Radius Map™ Report with GeoCheck®



#### **TABLE OF CONTENTS**

SECTION	PAGE
Executive Summary	ES1
Overview Map.	2
Detail Map.	
Map Findings Summary	<b>4</b>
Map Findings.	9
Orphan Summary.	
Government Records Searched/Data Currency Tracking	GR-1
GEOCHECK ADDENDUM	
Physical Setting Source Addendum	A-1
Physical Setting Source Summary	
Physical Setting SSURGO Soil Map	A-5
Physical Setting Source Map	A-15
Physical Setting Source Map Findings.	A-17
Physical Setting Source Records Searched	PSGR-1

Thank you for your business.
Please contact EDR at 1-800-352-0050
with any questions or comments.

#### **Disclaimer - Copyright and Trademark Notice**

This Report contains certain information obtained from a variety of public and other sources reasonably available to Environmental Data Resources, Inc. It cannot be concluded from this Report that coverage information for the target and surrounding properties does not exist from other sources. NO WARRANTY EXPRESSED OR IMPLIED, IS MADE WHATSOEVER IN CONNECTION WITH THIS REPORT. ENVIRONMENTAL DATA RESOURCES, INC. SPECIFICALLY DISCLAIMS THE MAKING OF ANY SUCH WARRANTIES, INCLUDING WITHOUT LIMITATION, MERCHANTABILITY OR FITNESS FOR A PARTICULAR USE OR PURPOSE. ALL RISK IS ASSUMED BY THE USER. IN NO EVENT SHALL ENVIRONMENTAL DATA RESOURCES, INC. BE LIABLE TO ANYONE, WHETHER ARISING OUT OF ERRORS OR OMISSIONS, NEGLIGENCE, ACCIDENT OR ANY OTHER CAUSE, FOR ANY LOSS OF DAMAGE, INCLUDING, WITHOUT LIMITATION, SPECIAL, INCIDENTAL, CONSEQUENTIAL, OR EXEMPLARY DAMAGES. ANY LIABILITY ON THE PART OF ENVIRONMENTAL DATA RESOURCES, INC. IS STRICTLY LIMITED TO A REFUND OF THE AMOUNT PAID FOR THIS REPORT. Purchaser accepts this Report "AS IS". Any analyses, estimates, ratings, environmental risk levels or risk codes provided in this Report are provided for illustrative purposes only, and are not intended to provide, nor should they be interpreted as providing any facts regarding, or prediction or forecast of, any environmental risk for any property. Only a Phase I Environmental Site Assessment performed by an environmental professional can provide information regarding the environmental risk for any property. Additionally, the information provided in this Report is not to be construed as legal advice.

Copyright 2020 by Environmental Data Resources, Inc. All rights reserved. Reproduction in any media or format, in whole or in part, of any report or map of Environmental Data Resources, Inc., or its affiliates, is prohibited without prior written permission.

EDR and its logos (including Sanborn and Sanborn Map) are trademarks of Environmental Data Resources, Inc. or its affiliates. All other trademarks used herein are the property of their respective owners.

A search of available environmental records was conducted by Environmental Data Resources, Inc (EDR). The report was designed to assist parties seeking to meet the search requirements of EPA's Standards and Practices for All Appropriate Inquiries (40 CFR Part 312), the ASTM Standard Practice for Environmental Site Assessments (E 1527-13), the ASTM Standard Practice for Environmental Site Assessments for Forestland or Rural Property (E 2247-16), the ASTM Standard Practice for Limited Environmental Due Diligence: Transaction Screen Process (E 1528-14) or custom requirements developed for the evaluation of environmental risk associated with a parcel of real estate.

#### TARGET PROPERTY INFORMATION

#### **ADDRESS**

PARK DRIVE CARLSBAD, CA 92008

#### **COORDINATES**

Latitude (North): 33.1451070 - 33° 8' 42.38" Longitude (West): 117.3218180 - 117° 19' 18.54"

Universal Tranverse Mercator: Zone 11 UTM X (Meters): 469985.7 UTM Y (Meters): 3667228.2

Elevation: 100 ft. above sea level

#### USGS TOPOGRAPHIC MAP ASSOCIATED WITH TARGET PROPERTY

Target Property Map: 5641318 SAN LUIS REY, CA

Version Date: 2012

#### **AERIAL PHOTOGRAPHY IN THIS REPORT**

Portions of Photo from: 20140603 Source: USDA

### MAPPED SITES SUMMARY

Target Property Address: PARK DRIVE CARLSBAD, CA 92008

Click on Map ID to see full detail.

MAP ID	SITE NAME	ADDRESS	DATABASE ACRONYMS	RELATIVE ELEVATION	DIST (ft. & mi.) DIRECTION
A1	FINN,TONY C	4647 PARK DR APT B	HAZNET, HWTS	Lower	77, 0.015, WNW
A2	ELIZABETH KAHN	4645 PARK DR UNIT C	HAZNET, HWTS	Lower	81, 0.015, WNW
A3	FRANK DUVA	4637 PARK DR #6	HWTS	Lower	91, 0.017, WNW
A4		4637 PARK DR	RCRA NonGen / NLR	Lower	91, 0.017, WNW
A5	JACOB BYCHAK	4637 PARK DR	HWTS	Lower	91, 0.017, WNW
B6	KENNY VALLONE	4705 MARINA DR APT 1	HAZNET, HWTS	Lower	139, 0.026, SW
B7	PATICIA KAHR	4705 MARINA DR. #8	RCRA NonGen / NLR	Lower	139, 0.026, SW
B8	MARK & SARA MARRICCI	4705 MARINA DR APT 6	HWTS	Lower	139, 0.026, SW
B9	SILVIA WACHTLER	4705 MARINA DR APT 1	HAZNET, HWTS	Lower	139, 0.026, SW
B10	PATICIA KAHR	4705 MARINA DR. #8	HWTS	Lower	139, 0.026, SW
B11	GUARDIAN MANAGEMENT	4705 MARINA DR.	CHMIRS, HAZNET, HWTS	Lower	139, 0.026, SW
B12	MARK WACHTLER	4705 MARINA DRIVE AP	HWTS	Lower	139, 0.026, SW
C13	4625 PARK LLC	4625 PARK DR	RCRA NonGen / NLR	Lower	263, 0.050, NW
C14	4625 PARK LLC	4625 PARK DR	HWTS	Lower	263, 0.050, NW
C15	PARK LLC	4625 PARK DR #A	HWTS	Lower	263, 0.050, NW
C16	PARK LLC	4625 PARK DR #A	RCRA NonGen / NLR	Lower	263, 0.050, NW
D17	LINDSAY MGMT TU CASA	4747 MARINA DRIVE	HWTS	Lower	463, 0.088, SSW
D18	TRANSCONTINENTAL MGM	4747 MARINA DR	HAZNET, HWTS	Lower	463, 0.088, SSW
D19		4747 MARINA DRIVE	RCRA NonGen / NLR	Lower	463, 0.088, SSW
D20	MARK ALEXANDER	4747 MARINA DR APT 1	HAZNET, HWTS	Lower	463, 0.088, SSW
D21	NEAL VANCE	4747 MARINA DR APT 2	HAZNET, HWTS	Lower	463, 0.088, SSW
E22	HENRY NELSON	4513 COVE DR APT 3	HAZNET, HWTS	Lower	599, 0.113, SW
E23	LINDSEY MGMT	4513 COVE DR	HAZNET, HWTS	Lower	599, 0.113, SW
E24	STAN HOGAN	4513 COVE DR. #1	RCRA NonGen / NLR	Lower	599, 0.113, SW
E25	STAN HOGAN	4513 COVE DR. #1	HWTS	Lower	599, 0.113, SW
E26		4513 COVE DR	RCRA NonGen / NLR	Lower	599, 0.113, SW
E27	JUANITA NELSON	4513 COVE DR	HWTS	Lower	599, 0.113, SW
E28	PETER OLSON & IMELDA	4513 COVE DR APT 10	HAZNET, HWTS	Lower	599, 0.113, SW
E29	CINDY DEPACE	4513 COVE DRIVE #8	HWTS	Lower	599, 0.113, SW
E30	JOHNSON FAMILY TRUST	4513 COVE DR APT 12	HAZNET, HWTS	Lower	599, 0.113, SW
E31	PAT JOHNSON	4513 COVE DR APT 12	HAZNET, HWTS	Lower	599, 0.113, SW
E32	TONI SHARP	4513 COVE DR.	HAZNET, HWTS	Lower	599, 0.113, SW
33	ROBERT PERRY	1741 BRUCE RD.	HAZNET, HWTS	Higher	730, 0.138, NNW
34	JOHN SEAFTER	4314 SEA BRIGHT PL	HAZNET, HWTS	Higher	1297, 0.246, NNW
35	PACIFICA HOUSE	4411 PARK DR	San Diego Co. HMMD, CERS, HWTS	Lower	1312, 0.248, NW
F36	CARLSBAD VHF STATION		FUDS	Higher	3183, 0.603, South
F37	CARLSBAD VHF STATION		ENVIROSTOR	Higher	3186, 0.603, South
38	FOXES LANDING LIFT S	4155 HARRISON STREET	ENVIROSTOR	Lower	3389, 0.642, WNW
39	WESELOH CHEVROLET	5335 PASEO DEL NORTE	LUST, SAN DIEGO CO. SAM, UST, AST, San Diego Co	Lower	4162, 0.788, SSW

### MAPPED SITES SUMMARY

Target Property Address: PARK DRIVE CARLSBAD, CA 92008

Click on Map ID to see full detail.

MAP				RELATIVE	DIST (ft. & mi.)
ID	SITE NAME	ADDRESS	DATABASE ACRONYMS	ELEVATION	DIRECTION
40	CARLSBAD VILLAGE ACA	1640 MAGNOLIA AVENUE	ENVIROSTOR, SCH, San Diego Co. HMMD, CERS	Higher	5100, 0.966, NNW

#### TARGET PROPERTY SEARCH RESULTS

The target property was not listed in any of the databases searched by EDR.

#### **DATABASES WITH NO MAPPED SITES**

No mapped sites were found in EDR's search of available ("reasonably ascertainable") government records either on the target property or within the search radius around the target property for the following databases:

#### STANDARD ENVIRONMENTAL RECORDS

Federal NPL site list	
NPL	_ National Priority List
	Proposed National Priority List Sites
NPL LIENS	- Federal Superfund Liens
Federal Delisted NPL site li	st
Delisted NPL	National Priority List Deletions
Federal CERCLIS list	
	Federal Facility Site Information listing
SEMS	_ Superfund Enterprise Management System
Fordered OFDOLIC MEDAD o	ida liad
Federal CERCLIS NFRAP s	
SEMS-ARCHIVE	Superfund Enterprise Management System Archive
Federal RCRA CORRACTS	facilities list
CORRACTS	Corrective Action Report
00111/1010	2 Odrestive Action Report
Federal RCRA non-CORRA	CTS TSD facilities list
RCRA-TSDF	RCRA - Treatment, Storage and Disposal
Federal RCRA generators I	ist
RCRA-LQG	RCRA - Large Quantity Generators
	RCRA - Small Quantity Generators RCRA - Very Small Quantity Generators (Formerly Conditionally Exempt Small Quantity
RCRA-V3QG	Generators)
	•
Federal institutional contro	ls / engineering controls registries
LUCIS	Land Use Control Information System
	•

US ENG CONTROLS...... Engineering Controls Sites List US INST CONTROL...... Sites with Institutional Controls

Federal ERNS list

ERNS..... Emergency Response Notification System

State- and tribal - equivalent NPL

RESPONSE...... State Response Sites

State and tribal landfill and/or solid waste disposal site lists

SWF/LF..... Solid Waste Information System

State and tribal leaking storage tank lists

SAN DIEGO CO. SAM..... Environmental Case Listing

LUST\_\_\_\_\_\_ Geotracker's Leaking Underground Fuel Tank Report INDIAN LUST\_\_\_\_\_ Leaking Underground Storage Tanks on Indian Land

CPS-SLIC\_\_\_\_\_Statewide SLIC Cases

State and tribal registered storage tank lists

FEMA UST..... Underground Storage Tank Listing

UST...... Active UST Facilities

AST...... Aboveground Petroleum Storage Tank Facilities INDIAN UST...... Underground Storage Tanks on Indian Land

State and tribal voluntary cleanup sites

State and tribal Brownfields sites

BROWNFIELDS...... Considered Brownfieds Sites Listing

ADDITIONAL ENVIRONMENTAL RECORDS

Local Brownfield lists

US BROWNFIELDS..... A Listing of Brownfields Sites

Local Lists of Landfill / Solid Waste Disposal Sites

WMUDS/SWAT...... Waste Management Unit Database

SWRCY..... Recycler Database

HAULERS...... Registered Waste Tire Haulers Listing

INDIAN ODI\_\_\_\_\_ Report on the Status of Open Dumps on Indian Lands

ODI..... Open Dump Inventory

DEBRIS REGION 9..... Torres Martinez Reservation Illegal Dump Site Locations

IHS OPEN DUMPS..... Open Dumps on Indian Land

Local Lists of Hazardous waste / Contaminated Sites

US HIST CDL..... Delisted National Clandestine Laboratory Register

HIST Cal-Sites.......... Historical Calsites Database SCH.................. School Property Evaluation Program

CDL..... Clandestine Drug Labs

San Diego Co. HMMD...... Hazardous Materials Management Division Database

CERS HAZ WASTE..... CERS HAZ WASTE

Toxic Pits Cleanup Act Sites

#### Local Lists of Registered Storage Tanks

SWEEPS UST Listing

HIST UST..... Hazardous Substance Storage Container Database CERS TANKS..... California Environmental Reporting System (CERS) Tanks

CA FID UST..... Facility Inventory Database

#### Local Land Records

LIENS...... Environmental Liens Listing
LIENS 2...... CERCLA Lien Information
DEED...... Deed Restriction Listing

#### Records of Emergency Release Reports

HMIRS...... Hazardous Materials Information Reporting System CHMIRS..... California Hazardous Material Incident Report System

LDS\_\_\_\_\_\_Land Disposal Sites Listing
MCS\_\_\_\_\_\_Military Cleanup Sites Listing
SPILLS 90\_\_\_\_\_SPILLS 90 data from FirstSearch

#### Other Ascertainable Records

DOD...... Department of Defense Sites

SCRD DRYCLEANERS..... State Coalition for Remediation of Drycleaners Listing

US FIN ASSUR..... Financial Assurance Information

EPA WATCH LIST..... EPA WATCH LIST

2020 COR ACTION........... 2020 Corrective Action Program List

TSCA..... Toxic Substances Control Act

TRIS\_\_\_\_\_\_ Toxic Chemical Release Inventory System

RAATS......RCRA Administrative Action Tracking System

ICIS...... Integrated Compliance Information System

FTTS......FIFRA/ TSCA Tracking System - FIFRA (Federal Insecticide, Fungicide, & Rodenticide

Act)/TSCA (Toxic Substances Control Act)

MLTS...... Material Licensing Tracking System COAL ASH DOE...... Steam-Electric Plant Operation Data

COAL ASH EPA..... Coal Combustion Residues Surface Impoundments List

PCB TRANSFORMER...... PCB Transformer Registration Database

RADINFO...... Radiation Information Database

HIST FTTS..... FIFRA/TSCA Tracking System Administrative Case Listing

DOT OPS...... Incident and Accident Data

CONSENT...... Superfund (CERCLA) Consent Decrees

INDIAN RESERV..... Indian Reservations

FUSRAP..... Formerly Utilized Sites Remedial Action Program

UMTRA...... Uranium Mill Tailings Sites

LEAD SMELTERS..... Lead Smelter Sites

US AIRS..... Aerometric Information Retrieval System Facility Subsystem

US MINES...... Mines Master Index File ABANDONED MINES..... Abandoned Mines

FUELS PROGRAM..... EPA Fuels Program Registered Listing

CA BOND EXP. PLAN..... Bond Expenditure Plan

Financial Assurance Information Listing

HAZNET Facility and Manifest Data

ICE.....ICE

HIST CORTESE...... Hazardous Waste & Substance Site List HWP..... EnviroStor Permitted Facilities Listing

HWT...... Registered Hazardous Waste Transporter Database

MINES..... Mines Site Location Listing

MWMP...... Medical Waste Management Program Listing

NPDES...... NPDES Permits Listing

PEST LIC. Pesticide Regulation Licenses Listing

PROC...... Certified Processors Database

UIC\_\_\_\_UIC Listing

WIP...... Well Investigation Program Case List MILITARY PRIV SITES...... MILITARY PRIV SITES (GEOTRACKER)

PROJECT.....PROJECT (GEOTRACKER)

WDR...... Waste Discharge Requirements Listing

SAN DIEGO CO LOP..... Local Oversight Program Listing

CIWQS...... California Integrated Water Quality System

CERS..... CERS

MINES MRDS..... Mineral Resources Data System

#### **EDR HIGH RISK HISTORICAL RECORDS**

#### **EDR Exclusive Records**

EDR MGP..... EDR Proprietary Manufactured Gas Plants EDR Hist Auto..... EDR Exclusive Historical Auto Stations

EDR Hist Cleaner EDR Exclusive Historical Cleaners

#### **EDR RECOVERED GOVERNMENT ARCHIVES**

#### Exclusive Recovered Govt. Archives

#### **SURROUNDING SITES: SEARCH RESULTS**

Surrounding sites were identified in the following databases.

Elevations have been determined from the USGS Digital Elevation Model and should be evaluated on a relative (not an absolute) basis. Relative elevation information between sites of close proximity should be field verified. Sites with an elevation equal to or higher than the target property have been differentiated below from sites with an elevation lower than the target property. Page numbers and map identification numbers refer to the EDR Radius Map report where detailed data on individual sites can be reviewed.

Sites listed in bold italics are in multiple databases.

Unmappable (orphan) sites are not considered in the foregoing analysis.

#### STANDARD ENVIRONMENTAL RECORDS

#### State- and tribal - equivalent CERCLIS

ENVIROSTOR: The Department of Toxic Substances Control's (DTSC's) Site Mitigation and Brownfields Reuse Program's (SMBRP's) EnviroStor database identifies sites that have known contamination or sites for which there may be reasons to investigate further. The database includes the following site types: Federal Superfund sites (National Priorities List (NPL)); State Response, including Military Facilities and State Superfund; Voluntary Cleanup; and School sites. EnviroStor provides similar information to the information that was available in CalSites, and provides additional site information, including, but not limited to, identification of formerly-contaminated properties that have been released for reuse, properties where environmental deed restrictions have been recorded to prevent inappropriate land uses, and risk characterization information that is used to assess potential impacts to public health and the environment at contaminated sites.

A review of the ENVIROSTOR list, as provided by EDR, and dated 10/28/2019 has revealed that there are 3 ENVIROSTOR sites within approximately 1 mile of the target property.

Equal/Higher Elevation	Address	Direction / Distance	Map ID	Page
CARLSBAD VHF STATION Facility Id: 80000224 Status: Inactive - Needs Evaluation		S 1/2 - 1 (0.603 mi.)	F37	52
CARLSBAD VILLAGE ACA Facility Id: 37010021 Status: No Further Action	1640 MAGNOLIA AVENUE	NNW 1/2 - 1 (0.966 mi.)	40	120
Lower Elevation	Address	Direction / Distance	Map ID	Page
FOXES LANDING LIFT S	4155 HARRISON STREET	WNW 1/2 - 1 (0.642 mi.)	38	53

Facility Id: 37990009

Status: Refer: 1248 Local Agency

#### ADDITIONAL ENVIRONMENTAL RECORDS

#### Other Ascertainable Records

RCRA NonGen / NLR: RCRAInfo is EPA's comprehensive information system, providing access to data supporting the Resource Conservation and Recovery Act (RCRA) of 1976 and the Hazardous and Solid Waste Amendments (HSWA) of 1984. The database includes selective information on sites which generate, transport, store, treat and/or dispose of hazardous waste as defined by the Resource Conservation and Recovery Act (RCRA). Non-Generators do not presently generate hazardous waste.

A review of the RCRA NonGen / NLR list, as provided by EDR, and dated 12/16/2019 has revealed that there are 7 RCRA NonGen / NLR sites within approximately 0.25 miles of the target property.

Lower Elevation	Address	<b>Direction / Distance</b>	Map ID	Page
Not reported EPA ID:: CAC003033333	4637 PARK DR	WNW 0 - 1/8 (0.017 mi.)	A4	12
PATICIA KAHR EPA ID:: CAC002993526	4705 MARINA DR. #8	SW 0 - 1/8 (0.026 mi.)	B7	15
4625 PARK LLC EPA ID:: CAC002972771	4625 PARK DR	NW 0 - 1/8 (0.050 mi.)	C13	22
PARK LLC EPA ID:: CAC002970763	4625 PARK DR #A	NW 0 - 1/8 (0.050 mi.)	C16	24
Not reported EPA ID:: CAC003007571	4747 MARINA DRIVE	SSW 0 - 1/8 (0.088 mi.)	D19	28
STAN HOGAN EPA ID:: CAC002978314	4513 COVE DR. #1	SW 0 - 1/8 (0.113 mi.)	E24	35
Not reported EPA ID:: CAC003043106	4513 COVE DR	SW 0 - 1/8 (0.113 mi.)	E26	37

FUDS: The Listing includes locations of Formerly Used Defense Sites Properties where the US Army Corps Of Engineers is actively working or will take necessary cleanup actions.

A review of the FUDS list, as provided by EDR, and dated 11/12/2019 has revealed that there is 1 FUDS site within approximately 1 mile of the target property.

Equal/Higher Elevation	Address	Direction / Distance	Map ID	Page
CARLSBAD VHF STATION		S 1/2 - 1 (0.603 mi.)	F36	52

Notify 65: Listings of all Proposition 65 incidents reported to counties by the State Water Resources Control Board and the Regional Water Quality Control Board. This database is no longer updated by the reporting agency.

A review of the Notify 65 list, as provided by EDR, and dated 12/11/2019 has revealed that there is 1 Notify 65 site within approximately 1 mile of the target property.

Lower Elevation	Address	Direction / Distance	Map ID	Page
WESELOH CHEVROLET	5335 PASEO DEL NORTE	SSW 1/2 - 1 (0.788 mi.)	39	54

HWTS: -> Description here.

A review of the HWTS list, as provided by EDR, and dated 10/15/2019 has revealed that there are 28 HWTS sites within approximately 0.25 miles of the target property.

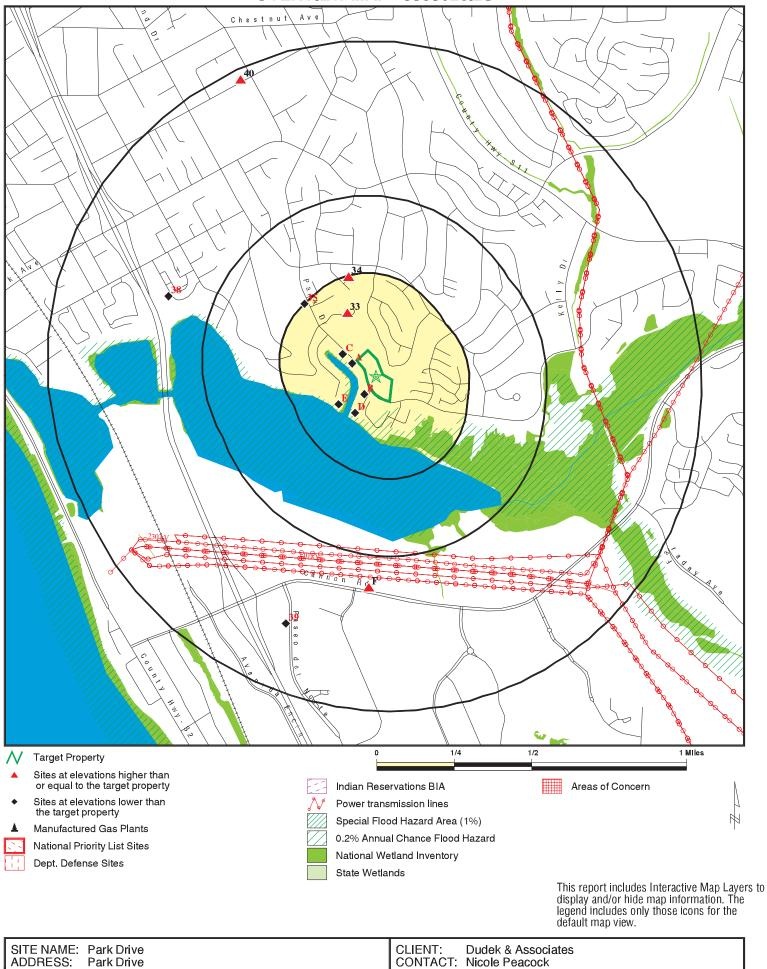
Equal/Higher Elevation	Address	Address Direction / Distance		Page
ROBERT PERRY	1741 BRUCE RD.	NNW 1/8 - 1/4 (0.138 mi.)	33	45
JOHN SEAFTER	4314 SEA BRIGHT PL	NNW 1/8 - 1/4 (0.246 mi.)	34	45
Lower Elevation	Address	Direction / Distance	Map ID	Page
FINN,TONY C	4647 PARK DR APT B	WNW 0 - 1/8 (0.015 mi.)	A1	9
ELIZABETH KAHN	4645 PARK DR UNIT C	WNW 0 - 1/8 (0.015 mi.)	A2	10
FRANK DUVA	4637 PARK DR #6	WNW 0 - 1/8 (0.017 mi.)	A3	11
JACOB BYCHAK	4637 PARK DR	WNW 0 - 1/8 (0.017 mi.)	A5	13
KENNY VALLONE	4705 MARINA DR APT 1	SW 0 - 1/8 (0.026 mi.)	B6	14
MARK & SARA MARRICCI	4705 MARINA DR APT 6	SW 0 - 1/8 (0.026 mi.)	B8	17
SILVIA WACHTLER	4705 MARINA DR APT 1	SW 0 - 1/8 (0.026 mi.)	B9	17
PATICIA KAHR	4705 MARINA DR. #8	SW 0 - 1/8 (0.026 mi.)	B10	18
GUARDIAN MANAGEMENT	4705 MARINA DR.	SW 0 - 1/8 (0.026 mi.)	B11	19
MARK WACHTLER	4705 MARINA DRIVE AP	SW 0 - 1/8 (0.026 mi.)	B12	22
4625 PARK LLC	4625 PARK DR	NW 0 - 1/8 (0.050 mi.)	C14	23
PARK LLC	4625 PARK DR #A	NW 0 - 1/8 (0.050 mi.)	C15	24
LINDSAY MGMT TU CASA	4747 MARINA DRIVE	SSW 0 - 1/8 (0.088 mi.)	D17	26
TRANSCONTINENTAL MGM	4747 MARINA DR	SSW 0 - 1/8 (0.088 mi.)	D18	26
MARK ALEXANDER	4747 MARINA DR APT 1	SSW 0 - 1/8 (0.088 mi.)	D20	30
NEAL VANCE	4747 MARINA DR APT 2	SSW 0 - 1/8 (0.088 mi.)	D21	31
HENRY NELSON	4513 COVE DR APT 3	SW 0 - 1/8 (0.113 mi.)	E22	32
LINDSEY MGMT	4513 COVE DR	SW 0 - 1/8 (0.113 mi.)	E23	34
STAN HOGAN	4513 COVE DR. #1	SW 0 - 1/8 (0.113 mi.)	E25	37
JUANITA NELSON	4513 COVE DR	SW 0 - 1/8 (0.113 mi.)	E27	38
PETER OLSON & IMELDA	4513 COVE DR APT 10	SW 0 - 1/8 (0.113 mi.)	E28	39
CINDY DEPACE	4513 COVE DRIVE #8	SW 0 - 1/8 (0.113 mi.)	E29	40
JOHNSON FAMILY TRUST	4513 COVE DR APT 12	SW 0 - 1/8 (0.113 mi.)	E30	41
PAT JOHNSON	4513 COVE DR APT 12	SW 0 - 1/8 (0.113 mi.)	E31	42
TONI SHARP	4513 COVE DR.	SW 0 - 1/8 (0.113 mi.)	E32	43
PACIFICA HOUSE	4411 PARK DR	NW 1/8 - 1/4 (0.248 mi.)	35	47

Due to poor or inadequate address information, the following sites were not mapped. Count: 2 records.

Site Name Database(s)

ROBERTSON RANCH - PARCEL 1 CANNON COURT ENVIROSTOR ENVIROSTOR

## **OVERVIEW MAP - 5989026.2S**



ADDRESS:

LAT/LONG:

Park Drive

Carlsbad CA 92008

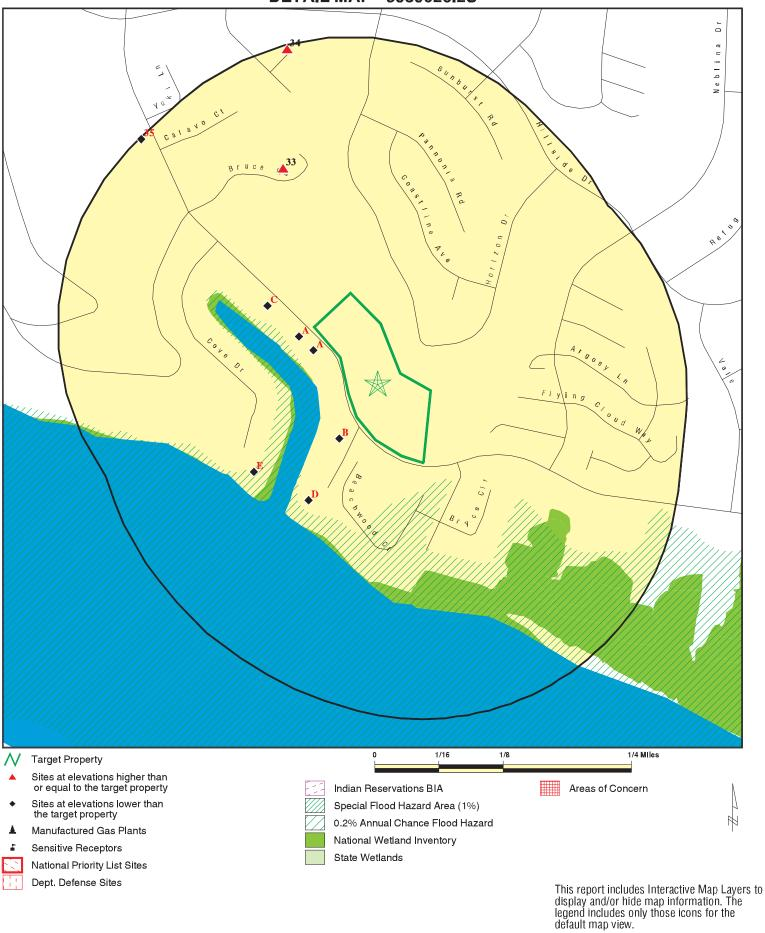
33.145107 / 117.321818

February 27, 2020 3:57 pm Copyright © 2020 EDR, Inc. © 2015 TomTom Rel. 2015.

INQUIRY#: 5989026.2s

DATE:

## **DETAIL MAP - 5989026.2S**



SITE NAME: Park Drive CLIENT: Dudek & Associates
ADDRESS: Park Drive Carlsbad CA 92008 INQUIRY #: 5989026.2s
LAT/LONG: 33.145107 / 117.321818 DATE: February 27, 2020 3:59 pm

Database	Search Distance (Miles)	Target Property	< 1/8	1/8 - 1/4	1/4 - 1/2	1/2 - 1	> 1	Total Plotted
STANDARD ENVIRONMENT	TAL RECORDS							
Federal NPL site list								
NPL Proposed NPL NPL LIENS	1.000 1.000 1.000		0 0 0	0 0 0	0 0 0	0 0 0	NR NR NR	0 0 0
Federal Delisted NPL sit	e list							
Delisted NPL	1.000		0	0	0	0	NR	0
Federal CERCLIS list								
FEDERAL FACILITY SEMS	0.500 0.500		0 0	0 0	0 0	NR NR	NR NR	0 0
Federal CERCLIS NFRAI	P site list							
SEMS-ARCHIVE	0.500		0	0	0	NR	NR	0
Federal RCRA CORRAC	TS facilities li	st						
CORRACTS	1.000		0	0	0	0	NR	0
Federal RCRA non-COR	RACTS TSD f	acilities list						
RCRA-TSDF	0.500		0	0	0	NR	NR	0
Federal RCRA generator	rs list							
RCRA-LQG RCRA-SQG RCRA-VSQG	0.250 0.250 0.250		0 0 0	0 0 0	NR NR NR	NR NR NR	NR NR NR	0 0 0
Federal institutional con engineering controls reg								
LUCIS US ENG CONTROLS US INST CONTROL	0.500 0.500 0.500		0 0 0	0 0 0	0 0 0	NR NR NR	NR NR NR	0 0 0
Federal ERNS list								
ERNS	0.001		0	NR	NR	NR	NR	0
State- and tribal - equiva	lent NPL							
RESPONSE	1.000		0	0	0	0	NR	0
State- and tribal - equiva	lent CERCLIS	;						
ENVIROSTOR	1.000		0	0	0	3	NR	3
State and tribal landfill a solid waste disposal site								
SWF/LF	0.500		0	0	0	NR	NR	0
State and tribal leaking s	storage tank l	ists						
SAN DIEGO CO. SAM	0.500		0	0	0	NR	NR	0

Database	Search Distance (Miles)	Target Property	< 1/8	1/8 - 1/4	1/4 - 1/2	1/2 - 1	> 1	Total Plotted
LUST INDIAN LUST CPS-SLIC	0.500 0.500 0.500		0 0 0	0 0 0	0 0 0	NR NR NR	NR NR NR	0 0 0
State and tribal registere	d storage tai	nk lists						
FEMA UST UST AST INDIAN UST	0.250 0.250 0.250 0.250		0 0 0	0 0 0	NR NR NR NR	NR NR NR NR	NR NR NR NR	0 0 0
State and tribal voluntary	cleanup site	es						
VCP INDIAN VCP	0.500 0.500		0	0	0	NR NR	NR NR	0 0
State and tribal Brownfie	lds sites							
BROWNFIELDS	0.500		0	0	0	NR	NR	0
ADDITIONAL ENVIRONMEN	TAL RECORD	<u>s</u>						
Local Brownfield lists								
US BROWNFIELDS	0.500		0	0	0	NR	NR	0
Local Lists of Landfill / S Waste Disposal Sites	olid							
WMUDS/SWAT SWRCY HAULERS INDIAN ODI ODI DEBRIS REGION 9 IHS OPEN DUMPS	0.500 0.500 0.001 0.500 0.500 0.500 0.500		0 0 0 0 0 0	0 0 NR 0 0	0 0 NR 0 0	NR NR NR NR NR NR	NR NR NR NR NR NR	0 0 0 0 0
Local Lists of Hazardous Contaminated Sites	waste /							
US HIST CDL HIST Cal-Sites SCH CDL San Diego Co. HMMD CERS HAZ WASTE Toxic Pits US CDL PFAS	0.001 1.000 0.250 0.001 0.001 0.250 1.000 0.001 0.500		0 0 0 0 0 0 0	NR 0 0 NR NR 0 0 NR	NR 0 NR NR NR NR 0 NR	NR 0 NR NR NR NR NR	NR NR NR NR NR NR NR	0 0 0 0 0 0 0
Local Lists of Registered	l Storage Tai	nks						
SWEEPS UST HIST UST CERS TANKS CA FID UST	0.250 0.250 0.250 0.250		0 0 0	0 0 0 0	NR NR NR NR	NR NR NR NR	NR NR NR NR	0 0 0
Local Land Records								
LIENS	0.001		0	NR	NR	NR	NR	0

Database	Search Distance (Miles)	Target Property	< 1/8	1/8 - 1/4	1/4 - 1/2	1/2 - 1	> 1	Total Plotted
LIENS 2 DEED	0.001 0.500		0	NR 0	NR 0	NR NR	NR NR	0 0
Records of Emergency R	Release Repo	rts						
HMIRS CHMIRS LDS MCS SPILLS 90	0.001 0.001 0.001 0.001 0.001		0 0 0 0	NR NR NR NR NR	NR NR NR NR NR	NR NR NR NR NR	NR NR NR NR NR	0 0 0 0
Other Ascertainable Rec	ords							
RCRA NonGen / NLR FUDS DOD SCRD DRYCLEANERS US FIN ASSUR EPA WATCH LIST 2020 COR ACTION TSCA TRIS SSTS ROD RMP RAATS PRP PADS ICIS FTTS MLTS COAL ASH DOE COAL ASH EPA PCB TRANSFORMER RADINFO HIST FTTS DOT OPS CONSENT INDIAN RESERV FUSRAP UMTRA LEAD SMELTERS US MINES ABANDONED MINES FINDS ECHO DOCKET HWC UXO	0.250 1.000 1.000 0.500 0.001		700000000000000000000000000000000000000	00000RRORRRORRRRRRRRRRRORRROOOORROORRRO	NOOORRRRRRORRRRRRRRRORRROOOORRRRRRRRO	N 1 0 R R R R R R O R R R R R R R R R R R R	N N N N N N N N N N N N N N N N N N N	7 1 0 0 0 0 0 0 0 0 0 0 0 0 0 0 0 0 0 0
FUELS PROGRAM CA BOND EXP. PLAN Cortese CUPA Listings	0.250 1.000 0.500 0.250		0 0 0	0 0 0 0	NR 0 0 NR	NR 0 NR NR	NR NR NR NR	0 0 0 0

Database	Search Distance (Miles)	Target Property	< 1/8	1/8 - 1/4	1/4 - 1/2	1/2 - 1	> 1	Total Plotted
DRYCLEANERS EMI ENF Financial Assurance HAZNET ICE HIST CORTESE HWP HWT MINES MWMP NPDES PEST LIC PROC Notify 65 UIC UIC GEO WASTEWATER PITS WDS WIP MILITARY PRIV SITES PROJECT WDR SAN DIEGO CO LOP CIWQS CERS NON-CASE INFO OTHER OIL GAS PROD WATER PONDS SAMPLING POINT WELL STIM PROJ HWTS MINES MRDS	0.250 0.001 0.001 0.001 0.001 0.500 1.000 0.250 0.250 0.250 0.001 0.500 1.000 0.001 0.500 0.001 0.500 0.001		0 0 0 0 0 0 0 0 0 0 0 0 0 0 0 0 0 0 0	ORR NR NR O O O O O R R O O RR O R O R NR NR R R R	NR R R R O O R R R R R O O R R O R R R R	NR NR NR NR O R RR R RR R T RR R RR R R	NR	0 0 0 0 0 0 0 0 0 0 0 0 0 0 0 0 0 0 0
EDR HIGH RISK HISTORICAL	RECORDS							
EDR Exclusive Records  EDR MGP  EDR Hist Auto  EDR Hist Cleaner	1.000 0.125 0.125		0 0 0	0 NR NR	0 NR NR	0 NR NR	NR NR NR	0 0 0
EDR RECOVERED GOVERNMENT ARCHIVES								
Exclusive Recovered Gov								
RGA LF RGA LUST	0.001 0.001		0	NR NR	NR NR	NR NR	NR NR	0
- Totals		0	32	3	0	5	0	40

Search

Distance (Miles)

Target Property

< 1/8 1/8 - 1/4

1/4 - 1/2

1/2 - 1 > 1

Total Plotted

NOTES:

Database

TP = Target Property

NR = Not Requested at this Search Distance

Sites may be listed in more than one database

Map ID MAP FINDINGS

Direction Distance

Elevation Site Database(s) EPA ID Number

A1 FINN,TONY C HAZNET S118200554
WNW 4647 PARK DR APT B HWTS N/A

< 1/8 CARLSBAD, CA 92008

0.015 mi.

29 ft.

77 ft. Site 1 of 5 in cluster A

 Relative:
 HAZNET:

 Lower
 Name:
 FINN,TONY C

 Actual:
 Address:
 4647 PARK DR APT B

Address 2: Not reported

City, State, Zip: CARLSBAD, CA 920084249

Contact: FINN,TONY C
Telephone: 7608151996
Mailing Name: Not reported
Mailing Address: 104 NEPTUNE AVE

Year: 2014

 Gepaid:
 CAC002759095

 TSD EPA ID:
 AZC950823111

CA Waste Code: 151 - Asbestos containing waste

Disposal Method: H132 - Landfill Or Surface Impoundment That Will Be Closed As

Landfill( To Include On-Site Treatment And/Or Stabilization)

Tons: 0.4

Additional Info:

Year: 2014

Gen EPA ID: CAC002759095

Shipment Date: 20140128

 Creation Date:
 6/13/2014 22:15:06

 Receipt Date:
 20140205

 Manifest ID:
 005752950FLE

 Trans EPA ID:
 CAL000392342

Trans Name: SUPERIOR ABATEMENT

Trans 2 EPA ID: CAR000049064

Trans 2 Name: ECTI

TSDF EPA ID: AZC950823111

Trans Name: LA PAZ COUNTY LANDFILL

TSDF Alt EPA ID: Not reported TSDF Alt Name: Not reported

CA Waste Code: 151 - Asbestos-containing waste

RCRA Code: Not reported

Disposal Method: H132 - Landfill Or Surface Impoundment That Will Be Closed As

Landfill( To Include On-Site Treatment And/Or Stabilization)

Quantity Tons: 0.4
Waste Quantity: 1
Quantity Unit: Y

Additional Code 1:

Additional Code 2:

Additional Code 3:

Additional Code 4:

Additional Code 4:

Additional Code 5:

Not reported

Not reported

Not reported

HWTS:

Name: FINN,TONY C Address: 4647 PARK DR APT B

Address 2: Not reported

**EDR ID Number** 

Direction Distance

**EDR ID Number** Elevation Site Database(s) **EPA ID Number** 

FINN, TONY C (Continued) S118200554

City, State, Zip: CARLSBAD, CA 920084249

CAC002759095 EPA ID: Inactive Date: 04/29/2014 Create Date: 01/28/2014 Last Act Date: 04/30/2014 Mailing Name: Not reported Mailing Address: 104 NEPTUNE AVE Mailing Address 2: Not reported

Mailing City, State, Zip: **ENCINITAS, CA 92024** Owner Name: FINN, TONY C 104 NEPTUNE AVE Owner Address:

Owner Address 2: Not reported

Owner City, State, Zip: ENCINITAS, CA 92024 Contact Name: FINN, TONY C Contact Address: 104 NEPTUNE AVE

Contact Address 2: Not reported City,State,Zip: ENCINITAS, CA 92024

**A2 ELIZABETH KAHN HAZNET** S112974968 WNW 4645 PARK DR UNIT C **HWTS** N/A CARLSBAD, CA 92008

< 1/8 0.015 mi.

81 ft. Site 2 of 5 in cluster A

Relative: HAZNET: Lower **ELIZABETH KAHN** Name: Address: 4645 PARK DR UNIT C Actual:

Address 2: Not reported 29 ft.

> City,State,Zip: CARLSBAD, CA 92008 Contact: ELIZABETH KAHN Telephone: 7607292638 Mailing Name: Not reported

> Mailing Address: 4645 PARK DR UNIT D

2008 Year:

Gepaid: CAC002637809 TSD EPA ID: AZC950823111

CA Waste Code: 151 - Asbestos containing waste

H132 - Landfill Or Surface Impoundment That Will Be Closed As Disposal Method:

Landfill( To Include On-Site Treatment And/Or Stabilization)

Tons: 0.4

Additional Info:

Year: 2008

Gen EPA ID: CAC002637809

Shipment Date: 20081222

Creation Date: 4/29/2009 18:30:08 Receipt Date: 20090105 Manifest ID: 005077463JJK Trans EPA ID: CAL000160111

ALLIANCE ENVIRONMENTAL GROUP Trans Name:

Trans 2 EPA ID: CAR000049064

Trans 2 Name: **ECTI** 

TSDF EPA ID: AZC950823111

LA PAZ RECLAMATION SITE Trans Name:

Direction Distance

**EDR ID Number** Elevation Site Database(s) **EPA ID Number** 

**ELIZABETH KAHN (Continued)** 

S112974968

TSDF Alt EPA ID: Not reported Not reported TSDF Alt Name:

CA Waste Code: 151 - Asbestos-containing waste

RCRA Code: Not reported

Disposal Method: H132 - Landfill Or Surface Impoundment That Will Be Closed As

Landfill( To Include On-Site Treatment And/Or Stabilization)

Quantity Tons: 0.4 Waste Quantity: 1 Quantity Unit: Υ

Additional Code 1: Not reported Additional Code 2: Not reported Additional Code 3: Not reported Additional Code 4: Not reported Additional Code 5: Not reported

HWTS:

Name: **ELIZABETH KAHN** Address: 4645 PARK DR UNIT C

Address 2: Not reported

City,State,Zip: CARLSBAD, CA 92008 EPA ID: CAC002637809 Inactive Date: 06/18/2009 Create Date: 12/19/2008 Last Act Date: 07/15/2009 Mailing Name: Not reported

Mailing Address: 4645 PARK DR UNIT D

Mailing Address 2: Not reported

Mailing City, State, Zip: CARLSBAD, CA 92008 Owner Name: **ELIZABETH KAHN** Owner Address: 4645 PARK DR UNIT D

Owner Address 2: Not reported

Owner City, State, Zip: CARLSBAD, CA 92008 Contact Name: **ELIZABETH KAHN** Contact Address: 4645 PARK DR UNIT D

Contact Address 2: Not reported

CARLSBAD, CA 92008 City,State,Zip:

FRANK DUVA **HWTS** S124664616 А3

WNW 4637 PARK DR #6 < 1/8 CARLSBAD, CA 92008

0.017 mi.

91 ft. Site 3 of 5 in cluster A

Relative: HWTS:

Lower Name: FRANK DUVA Address: 4637 PARK DR #6 Actual: 28 ft. Address 2: Not reported

City,State,Zip: CARLSBAD, CA 92008

EPA ID: CAC002944690 Inactive Date: 04/20/2018 Create Date: 01/18/2018 Last Act Date: 04/20/2018 Mailing Name: Not reported Mailing Address: 4637 PARK DR #6 Mailing Address 2: Not reported

CARLSBAD, CA 92008 Mailing City, State, Zip:

Owner Name: FRANK DUVA N/A

Direction Distance

Elevation Site Database(s) **EPA ID Number** 

FRANK DUVA (Continued) S124664616

Owner Address: 4637 PARK DR #6 Owner Address 2: Not reported

Owner City, State, Zip: CARLSBAD, CA 92008 Contact Name: FRANK DUVA Contact Address: 4637 PARK DR #6 Contact Address 2: Not reported

CARLSBAD, CA 92008 City, State, Zip:

**A4** RCRA NonGen / NLR 1025853131 CAC003033333

WNW **4637 PARK DR** 

< 1/8 CARLSBAD, CA 92008

0.017 mi. 91 ft.

Site 4 of 5 in cluster A Relative: RCRA NonGen / NLR:

Lower Date form received by agency: 2019-09-11 00:00:00.0

Not reported Facility name: Actual: Facility address: 4637 PARK DR 28 ft.

CARLSBAD, CA 92008

EPA ID: CAC003033333 Contact: JACOB BYCHAK Contact address: 4637 PARK DR #1

CARLSBAD, CA 92008

Contact country: Not reported 805-260-2056 Contact telephone:

Contact email: JBYCHAK@YAHOO.COM

EPA Region: 09

Classification: Non-Generator

Description: Handler: Non-Generators do not presently generate hazardous waste

Owner/Operator Summary:

JACOB BYCHAK Owner/operator name: Owner/operator address: 4637 PARK DR #1 CARLSBAD, CA 92008

Owner/operator country: Not reported 805-260-2056 Owner/operator telephone: Owner/operator email: Not reported Owner/operator fax: Not reported Owner/operator extension: Not reported Legal status: Other Owner/Operator Type: Operator Owner/Op start date: Not reported Owner/Op end date: Not reported

JACOB BYCHAK Owner/operator name: Owner/operator address: 4637 PARK DR #1 CARLSBAD, CA 92008

Owner/operator country: Not reported Owner/operator telephone: 805-260-2056 Owner/operator email: Not reported Owner/operator fax: Not reported Owner/operator extension: Not reported Legal status: Other Owner/Operator Type: Owner Owner/Op start date: Not reported Owner/Op end date: Not reported

**EDR ID Number** 

Direction Distance

**EDR ID Number** Elevation Site Database(s) **EPA ID Number** 

(Continued) 1025853131

Handler Activities Summary:

U.S. importer of hazardous waste: No

Mixed waste (haz. and radioactive): Not reported

Recycler of hazardous waste: No Transporter of hazardous waste: No Treater, storer or disposer of HW: No Underground injection activity: No On-site burner exemption: No Furnace exemption: No Used oil fuel burner: No Used oil processor: No User oil refiner: No Used oil fuel marketer to burner: No Used oil Specification marketer: No Used oil transfer facility: No Used oil transporter: No

Violation Status: No violations found

Α5 **JACOB BYCHAK** HWTS S125539075 WNW **4637 PARK DR** N/A

< 1/8 CARLSBAD, CA 92008

0.017 mi.

28 ft.

91 ft. Site 5 of 5 in cluster A

Relative: HWTS: Lower Name: JACOB BYCHAK Address: 4637 PARK DR Actual:

Address 2:

City,State,Zip: CARLSBAD, CA 92008

EPA ID: CAC003033333 Inactive Date: Not reported Create Date: 09/11/2019 09/11/2019 Last Act Date: Mailing Name: Not reported Mailing Address: 4637 PARK DR

Mailing Address 2: #1

Mailing City, State, Zip: CARLSBAD, CA 92008 Owner Name: JACOB BYCHAK 4637 PARK DR Owner Address:

Owner Address 2:

Owner City, State, Zip: CARLSBAD, CA 92008 Contact Name: JACOB BYCHAK Contact Address: 4637 PARK DR

Contact Address 2:

City,State,Zip: CARLSBAD, CA 92008

Direction Distance

Distance EDR ID Number Elevation Site EDR ID Number Database(s) EPA ID Number

 B6
 KENNY VALLONE
 HAZNET
 \$117296849

 SW
 4705 MARINA DR APT 1
 HWTS
 N/A

< 1/8 CARLSBAD, CA 92008

0.026 mi.

139 ft. Site 1 of 7 in cluster B

 Relative:
 HAZNET:

 Lower
 Name:
 KENNY VALLONE

 Actual:
 Address:
 4705 MARINA DR APT 1

27 ft. Address 2: Not reported

City, State, Zip: CARLSBAD, CA 920084235

Contact: KENNY VALLONE
Telephone: 7604339908
Mailing Name: Not reported

Mailing Address: 4705 MARINA DR APT 1

Year: 2013

Gepaid: CAC002737642
TSD EPA ID: Not reported

CA Waste Code:

Disposal Method: H132 - Landfill Or Surface Impoundment That Will Be Closed As

Landfill( To Include On-Site Treatment And/Or Stabilization)

Tons: 2.5284

Additional Info:

Year: 2013

Gen EPA ID: CAC002737642

Shipment Date: 20131008

 Creation Date:
 2/24/2014 22:15:07

 Receipt Date:
 20131014

 Manifest ID:
 012109011JJK

 Trans EPA ID:
 CAL000389831

Trans Name: JJ&S ABATMENT AND ENVIRONMENTAL SERVICES

Trans 2 EPA ID: CAR000049064
Trans 2 Name: ECTI
TSDF EPA ID: Not reported

Trans Name: LA PAZ COUNTY REGIONAL LANDFILL

TSDF Alt EPA ID:

TSDF Alt Name:

CA Waste Code:

RCRA Code:

Not reported

Not reported

Not reported

Disposal Method: H132 - Landfill Or Surface Impoundment That Will Be Closed As

Landfill( To Include On-Site Treatment And/Or Stabilization)

Quantity Tons: 2.5284
Waste Quantity: 3
Quantity Unit: Y

Additional Code 1: Not reported Additional Code 2: Not reported Additional Code 3: Not reported Additional Code 4: Not reported Additional Code 5: Not reported

HWTS:

Name: KENNY VALLONE
Address: 4705 MARINA DR APT 1

Address 2: Not reported

Direction Distance

**EDR ID Number** Elevation Site **EPA ID Number** Database(s)

**KENNY VALLONE (Continued)** 

S117296849

City, State, Zip: CARLSBAD, CA 920084235

EPA ID: CAC002734529 Inactive Date: 09/23/2013 Create Date: 06/24/2013 Last Act Date: 09/24/2013 Mailing Name: Not reported

Mailing Address: 4705 MARINA DR APT 1

Mailing Address 2: Not reported

Mailing City, State, Zip: CARLSBAD, CA 920084235 Owner Name: KENNY VALLONE 4705 MARINA DR APT 1 Owner Address:

Owner Address 2: Not reported

Owner City, State, Zip: CARLSBAD, CA 920084235 Contact Name: KENNY VALLONE Contact Address: 4705 MARINA DR APT 1

Contact Address 2: Not reported

City,State,Zip: CARLSBAD, CA 920084235

Name: KENNY VALLONE 4705 MARINA DR APT 1 Address:

Address 2: Not reported

City, State, Zip: CARLSBAD, CA 920084235

EPA ID: CAC002737642 Inactive Date: 10/21/2013 Create Date: 07/22/2013 Last Act Date: 10/22/2013 Mailing Name: Not reported

Mailing Address: 4705 MARINA DR APT 1

Mailing Address 2: Not reported

Mailing City, State, Zip: CARLSBAD, CA 920084235 Owner Name: KENNY VALLONE Owner Address: 4705 MARINA DR APT 1

Owner Address 2: Not reported

CARLSBAD, CA 920084235 Owner City, State, Zip: KENNY VALLONE Contact Name:

Contact Address: 4705 MARINA DR APT 1

Contact Address 2: Not reported

City, State, Zip: CARLSBAD, CA 920084235

**B7 PATICIA KAHR** SW 4705 MARINA DR. #8 CARLSBAD, CA 92008 < 1/8

0.026 mi.

27 ft.

139 ft. Site 2 of 7 in cluster B

Relative: RCRA NonGen / NLR: Lower Date form received by agency: 2018-12-18 00:00:00.0 PATICIA KAHR Facility name: Actual:

Facility address: 4705 MARINA DR. #8

CARLSBAD, CA 92008

EPA ID: CAC002993526 Contact: PATICIA KAHR Contact address: 4705 MARINA DR. #8 CARLSBAD, CA 92008

Contact country: Not reported Contact telephone: 917-623-9006

CINDYEDWARDS@ALLIANCE-ENVIRO.COM Contact email:

EPA Region: 09 1024773609

CAC002993526

RCRA NonGen / NLR

Map ID MAP FINDINGS
Direction

Distance Elevation

nce EDR ID Number ation Site Database(s) EPA ID Number

PATICIA KAHR (Continued) 1024773609

Classification: Non-Generator

Description: Handler: Non-Generators do not presently generate hazardous waste

Owner/Operator Summary:

Owner/operator name: PATICIA KAHR
Owner/operator address: 4705 MARINA DR. #8
CARLSBAD, CA 92008

Owner/operator country: Not reported Owner/operator telephone: 917-623-9006 Owner/operator email: Not reported Owner/operator fax: Not reported Owner/operator extension: Not reported Legal status: Other Owner/Operator Type: Owner Owner/Op start date: Not reported Owner/Op end date: Not reported

Owner/operator name: PATICIA KAHR
Owner/operator address: 4705 MARINA DR. #8
CARLSBAD, CA 92008

Owner/operator country: Not reported Owner/operator telephone: 917-623-9006 Owner/operator email: Not reported Owner/operator fax: Not reported Owner/operator extension: Not reported Legal status: Other Owner/Operator Type: Operator Owner/Op start date: Not reported Owner/Op end date: Not reported

### Handler Activities Summary:

U.S. importer of hazardous waste: No Mixed waste (haz. and radioactive): No Recycler of hazardous waste: No Transporter of hazardous waste: No Treater, storer or disposer of HW: No Underground injection activity: No On-site burner exemption: No Furnace exemption: No Used oil fuel burner: No Used oil processor: No User oil refiner: No Used oil fuel marketer to burner: No Used oil Specification marketer: No Used oil transfer facility: No Used oil transporter: No

Violation Status: No violations found

Direction Distance

Elevation Site Database(s) **EPA ID Number** 

**B8 MARK & SARA MARRICCIA HWTS** S124645934 N/A

SW 4705 MARINA DR APT 6 < 1/8 CARLSBAD, CA 92008

0.026 mi.

139 ft. Site 3 of 7 in cluster B

Relative: HWTS: Lower

MARK & SARA MARRICCIA Name: Address: 4705 MARINA DR APT 6 Actual: Address 2: Not reported

27 ft.

City, State, Zip: CARLSBAD, CA 920084235

EPA ID: CAC002875270 11/25/2016 Inactive Date: Create Date: 08/25/2016 Last Act Date: 11/25/2016 Mailing Name: Not reported

Mailing Address: 4705 MARINA DR APT 6

Mailing Address 2: Not reported

Mailing City, State, Zip: CARLSBAD. CA 920084235 Owner Name: MARK & SARA MARRICCIA Owner Address: 4705 MARINA DR APT 6

Owner Address 2: Not reported

Owner City, State, Zip: CARLSBAD, CA 920084235 Contact Name: MARK & SARA MARRICCIA Contact Address: 4705 MARINA DR APT 6

Contact Address 2: Not reported

CARLSBAD, CA 920084235 City,State,Zip:

**B9 SILVIA WACHTLER** HAZNET S112992954 SW **4705 MARINA DR APT 15 HWTS** N/A < 1/8 CARLSBAD, CA 92008

0.026 mi.

139 ft. Site 4 of 7 in cluster B

Relative: HAZNET:

Lower SILVIA WACHTLER Name: Address: 4705 MARINA DR APT 15 Actual:

Not reported Address 2: 27 ft.

CARLSBAD, CA 920084237 City, State, Zip:

Contact: SILVIA WACHTLER Telephone: 8585040004 Mailing Name: Not reported

Mailing Address: 4705 MARINA DR APT 15

Year: 2011

Gepaid: CAC002675325 TSD EPA ID: AZC950823111

CA Waste Code: 151 - Asbestos containing waste

H132 - Landfill Or Surface Impoundment That Will Be Closed As Disposal Method: Landfill( To Include On-Site Treatment And/Or Stabilization)

Tons: 0.4

Additional Info:

Year: 2011

Gen EPA ID: CAC002675325

Shipment Date: 20110919

Creation Date: 3/20/2012 20:30:12

Direction Distance

Elevation Site Database(s) EPA ID Number

SILVIA WACHTLER (Continued)

S112992954

**EDR ID Number** 

 Receipt Date:
 20110926

 Manifest ID:
 001373575GBF

 Trans EPA ID:
 CAD983655465

Trans Name: ALLIED ENVIRONMENTAL SERVICES

Trans 2 EPA ID: CAR000049064

Trans 2 Name: ECTI

TSDF EPA ID: AZC950823111

Trans Name: LA PAZ COUNTY LANDFILL

TSDF Alt EPA ID: Not reported TSDF Alt Name: Not reported

CA Waste Code: 151 - Asbestos-containing waste

RCRA Code: Not reported

Disposal Method: H132 - Landfill Or Surface Impoundment That Will Be Closed As

Landfill( To Include On-Site Treatment And/Or Stabilization)

Quantity Tons:0.4Waste Quantity:1Quantity Unit:Y

Additional Code 1: Not reported Additional Code 2: Not reported Additional Code 3: Not reported Additional Code 4: Not reported Additional Code 5: Not reported

HWTS:

Name: SILVIA WACHTLER
Address: 4705 MARINA DR APT 15

Address 2: Not reported

City, State, Zip: CARLSBAD, CA 920084237

 EPA ID:
 CAC002675325

 Inactive Date:
 03/08/2012

 Create Date:
 09/09/2011

 Last Act Date:
 09/09/2011

 Mailing Name:
 Not reported

Mailing Address: 4705 MARINA DR APT 15

Mailing Address 2: Not reported

Mailing City, State, Zip: CARLSBAD, CA 920084237
Owner Name: SILVIA WACHTLER
Owner Address: 4705 MARINA DR APT 15

Owner Address 2: Not reported

Owner City,State,Zip: CARLSBAD, CA 920084237
Contact Name: SILVIA WACHTLER
Contact Address: 4705 MARINA DR APT 15

Contact Address 2: Not reported

City, State, Zip: CARLSBAD, CA 920084237

B10 PATICIA KAHR HWTS S124711557

SW 4705 MARINA DR. #8 < 1/8 CARLSBAD, CA 92008

0.026 mi.

139 ft. Site 5 of 7 in cluster B

Relative: HWTS:

 Lower
 Name:
 PATICIA KAHR

 Actual:
 Address:
 4705 MARINA DR. #8

 27 ft.
 Address 2:
 Not reported

City,State,Zip: CARLSBAD, CA 92008 EPA ID: CAC002993526 N/A

Direction Distance

Elevation Site Database(s) EPA ID Number

PATICIA KAHR (Continued) S124711557

 Inactive Date:
 03/19/2019

 Create Date:
 12/18/2018

 Last Act Date:
 03/20/2019

 Mailing Name:
 Not reported

Mailing Address: 4705 MARINA DR. #8

Mailing Address 2: Not reported

Mailing City,State,Zip: CARLSBAD, CA 92008
Owner Name: PATICIA KAHR
Owner Address: 4705 MARINA DR. #8

Owner Address 2: Not reported

Owner City, State, Zip: CARLSBAD, CA 92008
Contact Name: PATICIA KAHR
Contact Address: 4705 MARINA DR. #8

Contact Address 2: Not reported

City,State,Zip: CARLSBAD, CA 92008

B11 GUARDIAN MANAGEMENT SW 4705 MARINA DR.

< 1/8 CARLSBAD, CA 92008 0.026 mi.

Relative:

139 ft. Site 6 of 7 in cluster B

CHMIRS:

 Lower
 Name:
 Not reported

 Actual:
 Address:
 4705 MARINA DRIVE

 27 ft.
 City,State,Zip:
 CARLSBAD, CARLSB

City,State,Zip:
CARLSBAD, CA
OES Incident Number:
1-6158
OES notification:
10/15/2011
OES Date:
Not reported
OES Time:
Not reported
Date Completed:
Property Use:
Not reported

Agency Id Number: Not reported Agency Incident Number: Not reported Time Notified: Not reported Time Completed: Not reported Surrounding Area: Not reported **Estimated Temperature:** Not reported Not reported Property Management: More Than Two Substances Involved?: Not reported Resp Agncy Personel # Of Decontaminated: Not reported Responding Agency Personel # Of Injuries: Not reported Responding Agency Personel # Of Fatalities: Not reported Others Number Of Decontaminated: Not reported Others Number Of Injuries: Not reported Others Number Of Fatalities: Not reported Vehicle Make/year: Not reported Vehicle License Number: Not reported Vehicle State: Not reported Vehicle Id Number: Not reported

CA DOT PUC/ICC Number:
Company Name:
Reporting Officer Name/ID:
Report Date:
Not reported

Waterway Involved: Yes

Waterway: Agua Hedionda Lagoon

Spill Site: Waterways

**EDR ID Number** 

**CHMIRS** 

**HAZNET** 

**HWTS** 

S111757617

N/A

Direction Distance Elevation

nce EDR ID Number ition Site Database(s) EPA ID Number

#### **GUARDIAN MANAGEMENT (Continued)**

S111757617

Cleanup By: Unknown Not reported Containment: What Happened: Not reported Not reported Type: Measure: Unknown Other: Not reported Date/Time: 418 Year: 2011

Agency: Carlsbad Fire Dept. Incident Date: 10/15/2011

Admin Agency: San Diego County Health Services Department

Amount: Not reported Contained: Yes

Site Type: Agua Hedionda Lagoon

E Date: Not reported Substance: Unknown Quantity Released: UNK Unknown: Not reported Substance #2: Not reported Substance #3: Not reported Evacuations: Not reported Number of Injuries: Not reported Number of Fatalities: Not reported #1 Pipeline: Not reported #2 Pipeline: Not reported #3 Pipeline: Not reported #1 Vessel >= 300 Tons: Not reported #2 Vessel >= 300 Tons: Not reported #3 Vessel >= 300 Tons: Not reported Evacs: Not reported Injuries: Not reported

Comments: Not reported

Description: The caller is reporting a boat fire in the water.

The boat did not sink and there is no sign of a

sheen at this time.

Not reported

HAZNET:

Fatals:

Name: GUARDIAN MANAGEMENT

Address: 4705 MARINA DR. Address 2: Not reported

City,State,Zip: CARLSBAD, CA 92008
Contact: SCOTT CLAFFEY
Telephone: 7609181660
Mailing Name: Not reported

Mailing Address: 2604 EL CAMINO REAL STE B # 378

Year: 2013

 Gepaid:
 CAC002750296

 TSD EPA ID:
 CAD009007626

CA Waste Code: 151 - Asbestos containing waste

Disposal Method: H132 - Landfill Or Surface Impoundment That Will Be Closed As

Landfill( To Include On-Site Treatment And/Or Stabilization)

Tons: 0.4

Direction Distance

Elevation Site Database(s) EPA ID Number

### **GUARDIAN MANAGEMENT (Continued)**

S111757617

**EDR ID Number** 

Additional Info:

Year: 2013

Gen EPA ID: CAC002750296

 Shipment Date:
 20131108

 Creation Date:
 1/8/2014 22:15:18

 Receipt Date:
 20131119

 Manifest ID:
 009918794JJK

 Trans EPA ID:
 CAR000050815

Trans Name: PW STEPHENS ENVIRONMENTAL INC

Trans 2 EPA ID: CAR000049064

Trans 2 Name: ECTI
TSDF EPA ID: CAD009007626

Trans Name: AZUSA LAND RECLAMATION

TSDF Alt EPA ID: Not reported TSDF Alt Name: Not reported

CA Waste Code: 151 - Asbestos-containing waste

RCRA Code: Not reported

Disposal Method: H132 - Landfill Or Surface Impoundment That Will Be Closed As

Landfill( To Include On-Site Treatment And/Or Stabilization)

Quantity Tons: 0.4
Waste Quantity: 1
Quantity Unit: Y

Additional Code 1: Not reported Additional Code 2: Not reported Additional Code 3: Not reported Additional Code 4: Not reported Additional Code 5: Not reported

HWTS:

Name: GUARDIAN MANAGEMENT

Address: 4705 MARINA DR.

Address 2: #8

 City, State, Zip:
 CARLSBAD, CA 92008

 EPA ID:
 CAC002750296

 Inactive Date:
 02/05/2014

 Create Date:
 11/06/2013

 Last Act Date:
 02/06/2014

 Mailing Name:
 Not reported

Mailing Address: 2604 EL CAMINO REAL STE B # 378

Mailing Address 2: Not reported

Mailing City, State, Zip: CARLSBAD, CA 920081205

Owner Name: SCOTT CLAFFEY

Owner Address: 2604 EL CAMINO REAL STE B # 378

Owner Address 2: Not reported

Owner City, State, Zip: CARLSBAD, CA 920081205

Contact Name: SCOTT CLAFFEY

Contact Address: 2604 EL CAMINO REAL STE B # 378

Contact Address 2: Not reported

City, State, Zip: CARLSBAD, CA 920081205

Direction Distance

Elevation Site Database(s) EPA ID Number

B12 MARK WACHTLER HWTS S124672148
SW 4705 MARINA DRIVE APT 14 N/A

< 1/8 CARLSBAD, CA 92008

0.026 mi.

139 ft. Site 7 of 7 in cluster B

Relative: HWTS: Lower Name:

LowerName:MARK WACHTLERActual:Address:4705 MARINA DRIVE APT 14

27 ft. Address 2: Not reported

 City,State,Zip:
 CARLSBAD, CA 92008

 EPA ID:
 CAC002952643

 Inactive Date:
 06/14/2018

 Inactive Date:
 06/14/2018

 Create Date:
 03/14/2018

 Last Act Date:
 06/14/2018

 Mailing Name:
 Not reported

Mailing Address: 4705 MARINA DRIVE APT 14

Mailing Address 2: Not reported

Mailing City,State,Zip: CARLSBAD, CA 92008
Owner Name: MARK WACHTLER

Owner Address: 4705 MARINA DRIVE APT 14

Owner Address 2: Not reported

Owner City,State,Zip: CARLSBAD, CA 92008
Contact Name: MARK WACHTLER

Contact Address: 4705 MARINA DRIVE APT 14

Contact Address 2: Not reported
City, State, Zip: CARLSBAD, CA 92008

City,State,Zip: CARLSBAD, CA 92008

NW 4625 PARK DR < 1/8 CARLSBAD, CA 92008

0.050 mi.

263 ft. Site 1 of 4 in cluster C

Relative: RCRA NonGen / NLR:

Lower Date form received by agency: 2018-07-26 00:00:00.0

Actual: Facility name: 4625 PARK LLC

 22 ft.
 Facility address:
 4625 PARK DR CARLSBAD, CA 92008

 EPA ID:
 CAC002972771

Mailing address: 2715 CARLSBAD BLVD CARLSBAD, CA 92008
Contact: JACKIE SUN LAM

Contact address: 2715 CARLSBAD BLVD CARLSBAD, CA 92008

Contact country: Not reported Contact telephone: 760-290-3017

Contact email: SDABATEMENT@GMAIL.COM

EPA Region: 09

Classification: Non-Generator

Description: Handler: Non-Generators do not presently generate hazardous waste

Owner/Operator Summary:

Owner/operator name: JACKIE SUN LAM
Owner/operator address: 2715 CARLSBAD BLVD

CARLSBAD, CA 92008

Owner/operator country: Not reported Owner/operator telephone: 760-290-3017 Owner/operator email: Not reported

Map ID MAP FINDINGS
Direction

Distance

Elevation Site Database(s) EPA ID Number

4625 PARK LLC (Continued) 1024752960

Owner/operator fax: Not reported
Owner/operator extension: Not reported
Legal status: Other
Owner/Operator Type: Operator
Owner/Op start date: Not reported
Owner/Op end date: Not reported

Owner/operator name: 4625 PARK LLC
Owner/operator address: 2715 CARLSBAD BLVD
CARLSBAD, CA 92008

Owner/operator country: Not reported 760-290-3017 Owner/operator telephone: Owner/operator email: Not reported Owner/operator fax: Not reported Owner/operator extension: Not reported Legal status: Other Owner/Operator Type: Owner Owner/Op start date: Not reported Owner/Op end date: Not reported

Handler Activities Summary:

U.S. importer of hazardous waste: No Mixed waste (haz. and radioactive): No Recycler of hazardous waste: No Transporter of hazardous waste: Yes Treater, storer or disposer of HW: No Underground injection activity: No On-site burner exemption: No Furnace exemption: No Used oil fuel burner: No Used oil processor: No User oil refiner: No Used oil fuel marketer to burner: No Used oil Specification marketer: No Used oil transfer facility: No Used oil transporter: No

Violation Status: No violations found

< 1/8 CARLSBAD, CA 92008

0.050 mi.

263 ft. Site 2 of 4 in cluster C

Relative: HWTS:

 Lower
 Name:
 4625 PARK LLC

 Actual:
 Address:
 4625 PARK DR

 22 ft.
 Address 2:
 Not reported

City,State,Zip: CARLSBAD, CA 92008

 EPA ID:
 CAC002972771

 Inactive Date:
 10/25/2018

 Create Date:
 07/26/2018

 Last Act Date:
 10/26/2018

 Mailing Name:
 Not reported

Mailing Address: 2715 CARLSBAD BLVD

Mailing Address 2: Not reported

Mailing City, State, Zip: CARLSBAD, CA 92008

Direction Distance

Elevation Site Database(s) EPA ID Number

4625 PARK LLC (Continued) S124691423

Owner Name: 4625 PARK LLC
Owner Address: 2715 CARLSBAD BLVD

Owner Address 2: Not reported

Owner City, State, Zip: CARLSBAD, CA 92008

Contact Name: JACKIE

Contact Address: 2715 CARLSBAD BLVD

Contact Address 2: Not reported

City, State, Zip: CARLSBAD, CA 92008

C15 PARK LLC HWTS S124689487 NW 4625 PARK DR #A N/A

NW 4625 PARK DR #A < 1/8 CARLSBAD, CA 92009

0.050 mi.

263 ft. Site 3 of 4 in cluster C

 Relative:
 HWTS:

 Lower
 Name:
 PARK LLC

 Actual:
 Address:
 4625 PARK

Actual: Address: 4625 PARK DR #A 22 ft. Address 2: Not reported

 City, State, Zip:
 CARLSBAD, CA 92009

 EPA ID:
 CAC002970763

 Inactive Date:
 10/12/2018

 Create Date:
 07/13/2018

 Last Act Date:
 10/13/2018

 Mailing Name:
 Not reported

Mailing Address: 2715 CARLSBAD BLVD

Mailing Address 2: Not reported

Mailing City, State, Zip: CARLSBAD, CA 92008

Owner Name: PARK LLC
Owner Address: 4625 PARK DR #A
Owner Address 2: Not reported

Owner City,State,Zip: CARLSBAD, CA 92009

Contact Name: PARK LLC
Contact Address: 4625 PARK DR #A
Contact Address 2: Not reported

City, State, Zip: CARLSBAD, CA 92009

C16 PARK LLC RCRA NonGen / NLR 1024750973

NW 4625 PARK DR #A < 1/8 CARLSBAD, CA 92009

0.050 mi.

263 ft. Site 4 of 4 in cluster C

Relative: RCRA NonGen / NLR:

Lower Date form received by agency: 2018-07-13 00:00:00.0

Actual: Facility name: PARK LLC
22 ft. Facility address: 4625 PARK DR #A

CARLSBAD, CA 92009
EPA ID: CAC002970763

Mailing address: 2715 CARLSBAD BLVD CARLSBAD, CA 92008

Contact: PARK LLC
Contact address: 4625 PARK DR #A

CARLSBAD, CA 92009

Contact country: Not reported Contact telephone: 760-434-6161

CAC002970763

Direction Distance

**EDR ID Number** Elevation Site Database(s) **EPA ID Number** 

PARK LLC (Continued) 1024750973

Contact email: SDABATEMENT@GMAIL.COM

EPA Region: 09

Classification: Non-Generator

Description: Handler: Non-Generators do not presently generate hazardous waste

Owner/Operator Summary:

Owner/operator name: PARK LLC

Owner/operator address: 4625 PARK DR #A CARLSBAD, CA 92009

Owner/operator country: Not reported Owner/operator telephone: 760-434-6161 Owner/operator email: Not reported Owner/operator fax: Not reported Owner/operator extension: Not reported Legal status: Other Owner/Operator Type: Operator Owner/Op start date: Not reported Owner/Op end date: Not reported

Owner/operator name: PARK LLC

Owner/operator address: 4625 PARK DR #A

CARLSBAD, CA 92009

Owner/operator country: Not reported 760-434-6161 Owner/operator telephone: Owner/operator email: Not reported Owner/operator fax: Not reported Not reported Owner/operator extension: Legal status: Other Owner/Operator Type: Owner Owner/Op start date: Not reported Owner/Op end date: Not reported

Handler Activities Summary: U.S. importer of hazardous waste: No Mixed waste (haz. and radioactive): No Recycler of hazardous waste: No Transporter of hazardous waste: No Treater, storer or disposer of HW: No Underground injection activity: No On-site burner exemption: Nο Furnace exemption: No Used oil fuel burner: No Used oil processor: No User oil refiner: No Used oil fuel marketer to burner: No Used oil Specification marketer: No Used oil transfer facility: No Used oil transporter: No

Violation Status: No violations found

Direction Distance

Distance EDR ID Number
Elevation Site EDR ID Number

D17 LINDSAY MGMT TU CASA HWTS S124725210
SSW 4747 MARINA DRIVE N/A

4747 MARINA DRIVE CARLSBAD, CA 92008

< 1/8 0.088 mi.

463 ft. Site 1 of 5 in cluster D

Relative: HWTS: Lower Name

LowerName:LINDSAY MGMT TU CASAActual:Address:4747 MARINA DRIVE

20 ft. Address 2: Not reported

 City, State, Zip:
 CARLSBAD, CA 92008

 EPA ID:
 CAC003007571

 Inactive Date:
 06/26/2019

 Inactive Date:
 06/26/2019

 Create Date:
 03/27/2019

 Last Act Date:
 06/27/2019

 Mailing Name:
 Not reported

Mailing Address: 4747 MARINA DRIVE

Mailing Address 2: Not reported

Mailing City, State, Zip: CARLSBAD, CA 92008
Owner Name: LINDSAY MAGMT
Owner Address: 4747 MARINA DRIVE

Owner Address 2: Not reported

Owner City,State,Zip: CARLSBAD, CA 92008

Contact Name: CORI

Contact Address: 4747 MARINA DRIVE

Contact Address 2: Not reported

City, State, Zip: CARLSBAD, CA 92008

D18 TRANSCONTINENTAL MGMT INC HAZNET S123579835
SSW 4747 MARINA DR HWTS N/A

< 1/8 CARLSBAD, CA 92008

0.088 mi.

463 ft. Site 2 of 5 in cluster D

Relative: HAZNET:
Lower Name: TRANSCONTINENTAL MGMT INC

Actual: Address: 4747 MARINA DR 20 ft. Address 2: Not reported

City,State,Zip: CARLSBAD, CA 920080000
Contact: MAUREEN L JONAR

Telephone: 7604398611
Mailing Name: Not reported

Mailing Address: 3355 MISSION AVE STE 111

Year: 1998

 Gepaid:
 CAC001499080

 TSD EPA ID:
 CAT080033681

CA Waste Code: 611 - Contaminated soil from site clean-up

Disposal Method: D99 - Disposal, Other

Tons: 0.6

Year: 1998

 Gepaid:
 CAC001499080

 TSD EPA ID:
 CAT080033681

CA Waste Code: 133 - Aqueous solution with total organic residues 10 percent or more

Disposal Method: D99 - Disposal, Other

Tons: 0.688

Year: 1998

Gepaid: CAC001499080

Direction Distance

Elevation Site Database(s) EPA ID Number

### TRANSCONTINENTAL MGMT INC (Continued)

S123579835

**EDR ID Number** 

TSD EPA ID: CAT080033681

CA Waste Code: 491 - Unspecified sludge waste

Disposal Method: D99 - Disposal, Other

Tons: 1.3761

Additional Info:

Year: 1998

Gen EPA ID: CAC001499080

Shipment Date: 19980727 Creation Date: 10/1/1998 0:00:00 Receipt Date: 19980806 Manifest ID: 98165382 Trans EPA ID: CAD028277036 Trans Name: Not reported Trans 2 EPA ID: Not reported Trans 2 Name: Not reported TSDF EPA ID: CAT080033681 Trans Name: Not reported TSDF Alt EPA ID: CAT080033681

TSDF Alt Name: Not reported
CA Waste Code: 611 - Contaminated soil from site clean-ups

RCRA Code: Not reported

Disposal Method: D99 - Disposal, Other

Quantity Tons: 0.6
Waste Quantity: 1200
Quantity Unit: P

Additional Code 1:

Additional Code 2:

Additional Code 3:

Additional Code 4:

Additional Code 4:

Additional Code 5:

Not reported

Not reported

Not reported

19980727 Shipment Date: Creation Date: 10/1/1998 0:00:00 19980806 Receipt Date: Manifest ID: 98165382 Trans EPA ID: CAD028277036 Not reported Trans Name: Not reported Trans 2 EPA ID: Trans 2 Name: Not reported TSDF EPA ID: CAT080033681 Trans Name: Not reported TSDF Alt EPA ID: CAT080033681 TSDF Alt Name: Not reported

CA Waste Code: 491 - Unspecified sludge waste

RCRA Code: Not reported

Disposal Method: D99 - Disposal, Other

Quantity Tons:1.3761Waste Quantity:330Quantity Unit:G

Additional Code 1: Not reported
Additional Code 2: Not reported
Additional Code 3: Not reported
Additional Code 4: Not reported
Additional Code 5: Not reported

Direction Distance

**EDR ID Number** Elevation Site Database(s) **EPA ID Number** 

### TRANSCONTINENTAL MGMT INC (Continued)

S123579835

Shipment Date: 19980727 Creation Date: 10/1/1998 0:00:00 Receipt Date: 19980806 Manifest ID: 98165382 Trans EPA ID: CAD028277036 Trans Name: Not reported Trans 2 EPA ID: Not reported Trans 2 Name: Not reported TSDF EPA ID: CAT080033681 Trans Name: Not reported CAT080033681 TSDF Alt EPA ID: TSDF Alt Name: Not reported

133 - Aqueous solution with 10% or more total organic residues CA Waste Code:

RCRA Code: Not reported

D99 - Disposal, Other Disposal Method:

**Quantity Tons:** 0.688 Waste Quantity: 165 Quantity Unit: G

Additional Code 1: Not reported Additional Code 2: Not reported Additional Code 3: Not reported Additional Code 4: Not reported Additional Code 5: Not reported

HWTS:

Name: TRANSCONTINENTAL MGMT INC

Address: 4747 MARINA DR Address 2: Not reported

City, State, Zip: CARLSBAD, CA 920080000

EPA ID: CAC001499080 Inactive Date: 10/25/2000 Create Date: 06/29/1998 Last Act Date: 10/25/2000 Mailing Name: Not reported

Mailing Address: 3355 MISSION AVE STE 111

Mailing Address 2: Not reported

Mailing City, State, Zip: OCEANSIDE, CA 920540000 Owner Name: TRANSCONTINENTAL MGMT INC 3355 MISSION AVE STE 111 Owner Address:

Owner Address 2: Not reported

Owner City,State,Zip: OCEANSIDE, CA 920540000 Contact Name: MAUREEN L JONAR

Contact Address: 3355 MISSION AVE STE 111

Contact Address 2: Not reported

City, State, Zip: OCEANSIDE, CA 920540000

D19 RCRA NonGen / NLR 1025828018 CAC003007571

SSW **4747 MARINA DRIVE** < 1/8 CARLSBAD, CA 92008

0.088 mi.

463 ft. Site 3 of 5 in cluster D Relative: RCRA NonGen / NLR:

Lower Date form received by agency: 2019-03-27 00:00:00.0

Facility name: Not reported Actual:

Facility address: 4747 MARINA DRIVE 20 ft.

CARLSBAD, CA 92008

Direction Distance

**EDR ID Number** Elevation Site Database(s) **EPA ID Number** 

(Continued) 1025828018

EPA ID: CAC003007571 CORI BEAHM Contact: 4747 MARINA DRIVE Contact address:

CARLSBAD, CA 92008

Contact country: Not reported Contact telephone: 760-436-1144

EROBLES@IDRENVIRONMENTAL.COM Contact email:

EPA Region: 09

Classification: Non-Generator

Description: Handler: Non-Generators do not presently generate hazardous waste

Owner/Operator Summary:

LINDSAY MAGMT Owner/operator name: Owner/operator address: 4747 MARINA DRIVE

CARLSBAD, CA 92008

Owner/operator country: Not reported Owner/operator telephone: 760-436-1144 Owner/operator email: Not reported Owner/operator fax: Not reported Owner/operator extension: Not reported Legal status: Other Owner Owner/Operator Type: Owner/Op start date: Not reported Owner/Op end date: Not reported

Owner/operator name: CORI BEAHM Owner/operator address: 4747 MARINA DRIVE

CARLSBAD, CA 92008

Owner/operator country: Not reported 760-436-1144 Owner/operator telephone: Owner/operator email: Not reported Owner/operator fax: Not reported Owner/operator extension: Not reported Legal status: Other Owner/Operator Type: Operator Owner/Op start date: Not reported Owner/Op end date: Not reported

### Handler Activities Summary:

U.S. importer of hazardous waste: Nο Mixed waste (haz. and radioactive): No Recycler of hazardous waste: No Transporter of hazardous waste: Yes Treater, storer or disposer of HW: Yes Underground injection activity: No On-site burner exemption: No Furnace exemption: No Used oil fuel burner: No Used oil processor: No User oil refiner: No Used oil fuel marketer to burner: No Used oil Specification marketer: No Used oil transfer facility: No Used oil transporter: No

Violation Status: No violations found

Direction Distance

Elevation Site Database(s) EPA ID Number

 D20
 MARK ALEXANDER
 HAZNET
 \$123596831

 SSW
 4747 MARINA DR APT 10
 HWTS
 N/A

< 1/8 CARLSBAD, CA 92008

0.088 mi.

463 ft. Site 4 of 5 in cluster D

Relative: HAZNET: Lower Name:

 Lower
 Name:
 MARK ALEXANDER

 Actual:
 Address:
 4747 MARINA DR APT 10

 20 ft.
 Address 2:
 Not reported

City,State,Zip: CARLSBAD, CA 920084240
Contact: MARK ALEXANDER
Telephone: 7757729128

Telephone: 7757729128
Mailing Name: Not reported

Mailing Address: 4747 MARINA DR APT 10

Year: 2015

 Gepaid:
 CAC002807879

 TSD EPA ID:
 AZC950823111

CA Waste Code: 151 - Asbestos containing waste

Disposal Method: H132 - Landfill Or Surface Impoundment That Will Be Closed As

Landfill( To Include On-Site Treatment And/Or Stabilization)

Tons: 0.23

Additional Info:

Year: 2015

Gen EPA ID: CAC002807879

Shipment Date: 20150331

 Creation Date:
 9/11/2015 22:15:40

 Receipt Date:
 20150416

 Manifest ID:
 007639774FLE

 Trans EPA ID:
 CAL000377487

Trans Name: SAN DIEGO ABATEMENT SERVICES

Trans 2 EPA ID: CAR000049064

Trans 2 Name: ENVIRONMENTAL CONTRACTORS TRANSPORTATION INC

TSDF EPA ID: AZC950823111

Trans Name: LA PAZ COUNTY LANDFILL

TSDF Alt EPA ID: Not reported TSDF Alt Name: Not reported

CA Waste Code: 151 - Asbestos-containing waste

RCRA Code: Not reported

Disposal Method: H132 - Landfill Or Surface Impoundment That Will Be Closed As

Landfill( To Include On-Site Treatment And/Or Stabilization)

Quantity Tons:0.23Waste Quantity:1Quantity Unit:Y

Additional Code 1: Not reported Additional Code 2: Not reported Additional Code 3: Not reported Additional Code 4: Not reported Additional Code 5: Not reported

HWTS:

Name: MARK ALEXANDER
Address: 4747 MARINA DR APT 10

Address 2: Not reported

Direction Distance

**EDR ID Number** Elevation Site Database(s) **EPA ID Number** 

MARK ALEXANDER (Continued)

S123596831

**HWTS** 

N/A

City, State, Zip: CARLSBAD, CA 920084240

CAC002807879 EPA ID: Inactive Date: 06/19/2015 Create Date: 03/20/2015 Last Act Date: 06/20/2015 Mailing Name: Not reported

Mailing Address: 4747 MARINA DR APT 10

Mailing Address 2: Not reported

Mailing City, State, Zip: CARLSBAD, CA 920084240 Owner Name: MARK ALEXANDER Owner Address: 4747 MARINA DR APT 10

Owner Address 2: Not reported

Owner City, State, Zip: CARLSBAD, CA 920084240 Contact Name: MARK ALEXANDER Contact Address: 4747 MARINA DR APT 10

Contact Address 2: Not reported

CARLSBAD, CA 920084240 City,State,Zip:

D21 **NEAL VANCE HAZNET** S123596832

< 1/8 0.088 mi.

SSW

4747 MARINA DR APT 21 CARLSBAD, CA 92008

463 ft. Site 5 of 5 in cluster D

Relative: HAZNET: Lower **NEAL VANCE** Name:

Address: 4747 MARINA DR APT 21 Actual:

Address 2: Not reported 20 ft.

CARLSBAD, CA 920084241 City, State, Zip:

Contact: **NEAL VANCE** Telephone: 7604582100 Mailing Name: Not reported

Mailing Address: 4747 MARINA DR APT 21

Year: 2015

CAC002807880 Gepaid: TSD EPA ID: AZC950823111

CA Waste Code: 151 - Asbestos containing waste

H132 - Landfill Or Surface Impoundment That Will Be Closed As Disposal Method:

Landfill( To Include On-Site Treatment And/Or Stabilization)

Tons: 0.23

Additional Info:

Year: 2015

Gen EPA ID: CAC002807880

Shipment Date: 20150403

Creation Date: 9/11/2015 22:15:40 Receipt Date: 20150416 Manifest ID: 007639775FLE Trans EPA ID: CAL000377487

Trans Name: SAN DIEGO ABATEMENT SERVICES

Trans 2 EPA ID: CAR000049064

Trans 2 Name: **ENVIRONMENTAL CONTRACTORS TRANSPORTATION INC** 

TSDF EPA ID: AZC950823111

LA PAZ COUNTY LANDFILL Trans Name:

Direction Distance

**EDR ID Number** Elevation Site Database(s) **EPA ID Number** 

**NEAL VANCE (Continued)** S123596832

TSDF Alt EPA ID: Not reported Not reported TSDF Alt Name:

CA Waste Code: 151 - Asbestos-containing waste

RCRA Code: Not reported

Disposal Method: H132 - Landfill Or Surface Impoundment That Will Be Closed As

Landfill( To Include On-Site Treatment And/Or Stabilization)

Quantity Tons: 0.23 Waste Quantity: 1 Quantity Unit: Υ

Additional Code 1: Not reported Additional Code 2: Not reported Additional Code 3: Not reported Additional Code 4: Not reported Additional Code 5: Not reported

HWTS:

Name: **NEAL VANCE** 

Address: 4747 MARINA DR APT 21

Address 2: Not reported

City,State,Zip: CARLSBAD, CA 920084241

EPA ID: CAC002807880 Inactive Date: 06/19/2015 Create Date: 03/20/2015 Last Act Date: 06/20/2015 Mailing Name: Not reported

Mailing Address: 4747 MARINA DR APT 21

Mailing Address 2: Not reported

Mailing City, State, Zip: CARLSBAD, CA 920084241

Owner Name: **NEAL VANCE** 

Owner Address: 4747 MARINA DR APT 21

Owner Address 2: Not reported

Owner City, State, Zip: CARLSBAD, CA 920084241

Contact Name: **NEAL VANCE** 

Contact Address: 4747 MARINA DR APT 21

Contact Address 2: Not reported

City,State,Zip: CARLSBAD, CA 920084241

**HENRY NELSON** S112987239 E22 **HAZNET 4513 COVE DR APT 3 HWTS** SW N/A

< 1/8 CARLSBAD, CA 92008

0.113 mi.

599 ft. Site 1 of 11 in cluster E

HAZNET: Relative:

Lower Name: HENRY NELSON Address: 4513 COVE DR APT 3 Actual:

Address 2: Not reported 14 ft.

City,State,Zip: CARLSBAD, CA 920084211

Contact: HENRY NELSON Telephone: 7607309477 Mailing Name: Not reported

Mailing Address: 4513 COVE DR APT 3

2011 Year:

Gepaid: CAC002667909 TSD EPA ID: CAD009007626

CA Waste Code: 151 - Asbestos containing waste

Direction Distance

**EDR ID Number** Elevation Site Database(s) **EPA ID Number** 

**HENRY NELSON (Continued)** 

S112987239

Disposal Method: H132 - Landfill Or Surface Impoundment That Will Be Closed As

Landfill( To Include On-Site Treatment And/Or Stabilization)

2 Tons:

Additional Info:

2011 Year:

Gen EPA ID: CAC002667909

Shipment Date: 20110623

Creation Date: 9/16/2011 18:30:21 Receipt Date: 20110630 Manifest ID: 004646440JJK Trans EPA ID: CAL000311563

Trans Name: AMERICAN TECHNOLOGIES INC

Trans 2 EPA ID: CAR000049064

Trans 2 Name: **ECTI** 

TSDF EPA ID: CAD009007626

Trans Name: AZUSA LAND RECLAMATION

TSDF Alt EPA ID: Not reported TSDF Alt Name: Not reported

151 - Asbestos-containing waste CA Waste Code:

RCRA Code: Not reported

H132 - Landfill Or Surface Impoundment That Will Be Closed As Disposal Method:

Landfill( To Include On-Site Treatment And/Or Stabilization)

Quantity Tons: Waste Quantity: 4 Quantity Unit:

Additional Code 1: Not reported Additional Code 2: Not reported Additional Code 3: Not reported Additional Code 4: Not reported Additional Code 5: Not reported

Shipment Date: 20110609

Creation Date: 9/16/2011 18:30:21 Receipt Date: 20110613 Manifest ID: 004646435JJK Trans EPA ID: CAL000311563

AMERICAN TECHNOLOGIES INC Trans Name:

CAR000049064 Trans 2 EPA ID:

Trans 2 Name: **ECTI** 

TSDF EPA ID: CAD009007626

Trans Name: AZUSA LAND RECLAMATION

TSDF Alt EPA ID: Not reported TSDF Alt Name: Not reported

CA Waste Code: 151 - Asbestos-containing waste

RCRA Code: Not reported

H132 - Landfill Or Surface Impoundment That Will Be Closed As Disposal Method:

Landfill( To Include On-Site Treatment And/Or Stabilization)

Quantity Tons: 0.4 Waste Quantity: 1 Quantity Unit: Υ

Additional Code 1: Not reported Additional Code 2: Not reported Additional Code 3: Not reported Additional Code 4: Not reported

Direction Distance

**EDR ID Number** Elevation Site Database(s) **EPA ID Number** 

**HENRY NELSON (Continued)** S112987239

Additional Code 5: Not reported

HWTS:

Name: HENRY NELSON Address: 4513 COVE DR APT 3

Address 2: Not reported

CARLSBAD, CA 920084211 City, State, Zip:

EPA ID: CAC002667909 Inactive Date: 11/23/2011 Create Date: 05/26/2011 Last Act Date: 05/26/2011 Mailing Name: Not reported

Mailing Address: 4513 COVE DR APT 3

Mailing Address 2: Not reported

Mailing City, State, Zip: CARLSBAD, CA 920084211 Owner Name: HENRY NELSON Owner Address: 4513 COVE DR APT 3

Owner Address 2: Not reported

Owner City, State, Zip: CARLSBAD, CA 920084211

Contact Name: HENRY NELSON 4513 COVE DR APT 3 Contact Address:

Contact Address 2: Not reported

City, State, Zip: CARLSBAD, CA 920084211

SW **4513 COVE DR** 

LINDSEY MGMT

< 1/8 CARLSBAD, CA 92008

0.113 mi.

E23

599 ft. Site 2 of 11 in cluster E

Relative: HAZNET:

Lower Name: LINDSEY MGMT 4513 COVE DR Address: Actual: Address 2: Not reported 14 ft.

City,State,Zip: CARLSBAD, CA 920084217

Contact: STAN HOGAN Telephone: 9498425561 Mailing Name: Not reported Mailing Address: 4513 COVE DR

Year: 2005

Gepaid: CAC002598413 TSD EPA ID: CAT080013352

CA Waste Code: 133 - Aqueous solution with total organic residues 10 percent or more

Disposal Method: R01 - Recycler

Tons: 3.336

Additional Info:

Year: 2005

Gen EPA ID: CAC002598413

Shipment Date: 20051213

Creation Date: 3/22/2006 18:31:37

Receipt Date: 20051213 Manifest ID: 24207843 Trans EPA ID: CAD082699562 HAZNET

**HWTS** 

S123582562

N/A

Direction Distance

**EDR ID Number** Elevation Site Database(s) **EPA ID Number** 

LINDSEY MGMT (Continued) S123582562

Trans Name: NRC ENVIRONMENTAL SERVICES

Trans 2 EPA ID: Not reported Trans 2 Name: Not reported TSDF EPA ID: CAT080013352 Trans Name: **DEMENNO/KERDOON** TSDF Alt EPA ID: CAT080013352 TSDF Alt Name: Not reported

133 - Aqueous solution with 10% or more total organic residues CA Waste Code:

RCRA Code: Not reported Disposal Method: R01 - Recycler Quantity Tons: 3.336

Waste Quantity: 800 Quantity Unit:

Additional Code 1: Not reported Additional Code 2: Not reported Additional Code 3: Not reported Additional Code 4: Not reported Additional Code 5: Not reported

HWTS:

Name: LINDSEY MGMT Address: 4513 COVE DR Address 2: Not reported

City,State,Zip: CARLSBAD, CA 920084217

EPA ID: CAC002598413 Inactive Date: 06/11/2006 Create Date: 12/12/2005 Last Act Date: 12/12/2005 Mailing Name: Not reported 4513 COVE DR Mailing Address: Mailing Address 2: Not reported

Mailing City, State, Zip: CARLSBAD, CA 920084217

Owner Name: LINDSEY MGMT Owner Address: 4513 COVE DR Owner Address 2: Not reported

Owner City, State, Zip: CARLSBAD, CA 920084217

Contact Name: STAN HOGAN Contact Address: 4513 COVE DR Contact Address 2: Not reported

CARLSBAD, CA 920084217 City, State, Zip:

F24 **STAN HOGAN** 

SW 4513 COVE DR. #1 < 1/8 CARLSBAD, CA 92008

0.113 mi.

Site 3 of 11 in cluster E 599 ft. RCRA NonGen / NLR: Relative:

Lower Date form received by agency: 2018-08-30 00:00:00.0 Facility name: STAN HOGAN Actual:

Facility address: 4513 COVE DR. #1 14 ft. CARLSBAD, CA 92008

> EPA ID: CAC002978314 Mailing address: PO BOX 2783

CARLSBAD, CA 92018

Contact: STAN HOGAN Contact address: 4513 COVE DR. #1 1024758472

CAC002978314

RCRA NonGen / NLR

Direction Distance

Elevation Site Database(s) EPA ID Number

STAN HOGAN (Continued) 1024758472

CARLSBAD, CA 92008

Contact country: Not reported Contact telephone: 949-842-5561

Contact email: SDABATEMENT@GMAIL.COM

EPA Region: 09

Classification: Non-Generator

Description: Handler: Non-Generators do not presently generate hazardous waste

Owner/Operator Summary:

Owner/operator name: STAN HOGAN
Owner/operator address: 4513 COVE DR. #1
CARLSBAD, CA 92008

Owner/operator country: Not reported Owner/operator telephone: 949-842-5561 Owner/operator email: Not reported Not reported Owner/operator fax: Owner/operator extension: Not reported Legal status: Other Owner/Operator Type: Operator Owner/Op start date: Not reported Owner/Op end date: Not reported

Owner/operator name: STAN HOGAN
Owner/operator address: 4513 COVE DR. #1

CARLSBAD, CA 92008 Not reported

Owner/operator country: 949-842-5561 Owner/operator telephone: Owner/operator email: Not reported Owner/operator fax: Not reported Owner/operator extension: Not reported Legal status: Other Owner/Operator Type: Owner Owner/Op start date: Not reported Owner/Op end date: Not reported

# Handler Activities Summary:

U.S. importer of hazardous waste: Mixed waste (haz. and radioactive): No Recycler of hazardous waste: No Transporter of hazardous waste: Nο Treater, storer or disposer of HW: No Underground injection activity: No On-site burner exemption: No Furnace exemption: No Used oil fuel burner: No Used oil processor: No User oil refiner: No Used oil fuel marketer to burner: No Used oil Specification marketer: No Used oil transfer facility: No Used oil transporter: No

Violation Status: No violations found

Direction Distance

Elevation Site Database(s) EPA ID Number

E25 STAN HOGAN HWTS S124696785 SW 4513 COVE DR. #1 N/A

< 1/8 CARLSBAD, CA 92008

0.113 mi.

599 ft. Site 4 of 11 in cluster E

Relative: HWTS:

 Lower
 Name:
 STAN HOGAN

 Actual:
 Address:
 4513 COVE DR. #1

 14 ft.
 Address 2:
 Not reported

City,State,Zip: CARLSBAD, CA 92008 EPA ID: CAC002978314

 Inactive Date:
 11/29/2018

 Create Date:
 08/30/2018

 Last Act Date:
 12/02/2018

 Mailing Name:
 Not reported

 Mailing Address:
 PO BOX 2783

 Mailing Address 2:
 Not reported

Mailing City,State,Zip: CARLSBAD, CA 92018
Owner Name: STAN HOGAN
Owner Address: 4513 COVE DR. #1

Owner Address 2: Not reported

Owner City, State, Zip:
Contact Name:
Contact Address:
Contact Address 2:
Contact Address 3:
Contact Address

Contact Address 2: Not reported
City, State, Zip: CARLSBAD, CA 92008

E26 RCRA NonGen / NLR 1025862400 SW 4513 COVE DR CAC003043106

SW 4513 COVE DR < 1/8 CARLSBAD, CA 92008

0.113 mi.

599 ft. Site 5 of 11 in cluster E
Relative: RCRA NonGen / NLR:

Lower Date form received by agency: 2019-11-13 00:00:00.0

Actual: Facility name: Not reported

14 ft. Facility address: 4513 COVE DR

#2

CARLSBAD, CA 92008

EPA ID: CAC003043106
Contact: DONALD DABS
Contact address: 4513 COVE DR # 2
CARLSBAD, CA 92008

Contact country: Not reported

Contact telephone: 760-805-3666

Contact email: DONNIE@BRIGGSTREE.COM

EPA Region: 09

Classification: Non-Generator

Description: Handler: Non-Generators do not presently generate hazardous waste

Owner/Operator Summary:

Owner/operator address:

Owner/operator address:

DONALD DABS

4513 COVE DR # 2

CARLSBAD, CA 92008

Owner/operator country: Not reported
Owner/operator telephone: 760-805-3666
Owner/operator email: Not reported
Owner/operator fax: Not reported

Direction Distance

**EDR ID Number** Elevation Site Database(s) **EPA ID Number** 

(Continued) 1025862400

Not reported Owner/operator extension: Legal status: Other Owner/Operator Type: Owner Owner/Op start date: Not reported Owner/Op end date: Not reported

DONALD DABS Owner/operator name: Owner/operator address: 4513 COVE DR # 2 CARLSBAD, CA 92008

Owner/operator country: Not reported Owner/operator telephone: 760-805-3666 Owner/operator email: Not reported Owner/operator fax: Not reported Owner/operator extension: Not reported Legal status: Other Owner/Operator Type: Operator Owner/Op start date: Not reported Owner/Op end date: Not reported

Handler Activities Summary:

U.S. importer of hazardous waste: Nο

Mixed waste (haz. and radioactive): Not reported

Recycler of hazardous waste: No Transporter of hazardous waste: No Treater, storer or disposer of HW: No Underground injection activity: No On-site burner exemption: No Furnace exemption: No Used oil fuel burner: No Used oil processor: No User oil refiner: No Used oil fuel marketer to burner: No Used oil Specification marketer: No Used oil transfer facility: No Used oil transporter: No

Violation Status: No violations found

**JUANITA NELSON HWTS** S124677827 **E27 4513 COVE DR** SW N/A

< 1/8 CARLSBAD, CA 92008

0.113 mi.

599 ft. Site 6 of 11 in cluster E

HWTS: Relative:

Lower Name: JUANITA NELSON Address: 4513 COVE DR Actual: 14 ft.

Address 2: #3

City,State,Zip: CARLSBAD, CA 92008

EPA ID: CAC002958580 Inactive Date: 07/24/2018 Create Date: 04/23/2018 Last Act Date: 07/24/2018 Mailing Name: Not reported Mailing Address: 4513 COVE DR

Mailing Address 2:

Mailing City, State, Zip: CARLSBAD, CA 92008 Owner Name: JUANITA NELSON

Direction Distance

**EDR ID Number** Elevation Site Database(s) **EPA ID Number** 

**JUANITA NELSON (Continued)** S124677827

Owner Address: 4513 COVE DR

Owner Address 2: #3

Owner City, State, Zip: CARLSBAD, CA 92008 Contact Name: JUANITA NELSON Contact Address: 4513 COVE DR

Contact Address 2: #3

City, State, Zip: CARLSBAD, CA 92008

E28 PETER OLSON & IMELDA OLSON HAZNET S112987302 SW **4513 COVE DR APT 10 HWTS** N/A

CARLSBAD, CA 92008 < 1/8

0.113 mi.

599 ft. Site 7 of 11 in cluster E

HAZNET: Relative: PETER OLSON & IMELDA OLSON Lower Name:

Address: 4513 COVE DR APT 10 Actual:

Address 2: Not reported 14 ft.

CARLSBAD, CA 92008 City,State,Zip: Contact: **IMELDA OLSON** Telephone: 7607296936 Mailing Name: Not reported Mailing Address: 4975 VIA MARTA

Year: 2011

Gepaid: CAC002667989 TSD EPA ID: CAD009007626

CA Waste Code: 151 - Asbestos containing waste

H132 - Landfill Or Surface Impoundment That Will Be Closed As Disposal Method:

Landfill( To Include On-Site Treatment And/Or Stabilization)

Tons: 0.4

Additional Info:

2011 Year:

Gen EPA ID: CAC002667989

Shipment Date: 20110624

Creation Date: 9/16/2011 18:30:21 Receipt Date: 20110630 Manifest ID: 004646434JJK Trans EPA ID: CAL000311563

AMERICAN TECHNOLOGIES INC Trans Name:

Trans 2 EPA ID: CAR000049064 Trans 2 Name: **ECTI** TSDF EPA ID: CAD009007626

Trans Name: AZUSA LAND RECLAMATION

TSDF Alt EPA ID: Not reported TSDF Alt Name: Not reported

CA Waste Code: 151 - Asbestos-containing waste

RCRA Code: Not reported

Disposal Method: H132 - Landfill Or Surface Impoundment That Will Be Closed As

Landfill( To Include On-Site Treatment And/Or Stabilization)

Quantity Tons: 0.4 Waste Quantity: 1 Quantity Unit: Υ

Additional Code 1: Not reported

Direction Distance

**EDR ID Number** Elevation Site Database(s) **EPA ID Number** 

### PETER OLSON & IMELDA OLSON (Continued)

S112987302

Additional Code 2: Not reported Additional Code 3: Not reported Additional Code 4: Not reported Additional Code 5: Not reported

HWTS:

PETER OLSON & IMELDA OLSON Name:

Address: 4513 COVE DR APT 10

Address 2: Not reported

City, State, Zip: CARLSBAD, CA 92008

EPA ID: CAC002667989 Inactive Date: 11/24/2011 Create Date: 05/27/2011 Last Act Date: 05/27/2011 Mailing Name: Not reported Mailing Address: 4975 VIA MARTA Mailing Address 2: Not reported

Mailing City, State, Zip: CARLSBAD, CA 920083823 Owner Name: PETER OLSON & IMELDA OLSON

Owner Address: 4975 VIA MARTA Owner Address 2: Not reported

CARLSBAD, CA 920083823 Owner City, State, Zip:

Contact Name: **IMELDA OLSON** Contact Address: 4975 VIA MARTA Contact Address 2: Not reported

City,State,Zip: CARLSBAD, CA 920083823

E29 **CINDY DEPACE** SW **4513 COVE DRIVE #8** < 1/8 CARLSBAD, CA 92008

0.113 mi.

Site 8 of 11 in cluster E 599 ft.

HWTS: Relative: Lower CINDY DEPACE Name: Address: 4513 COVE DRIVE #8 Actual:

14 ft. Address 2: Not reported

CARLSBAD, CA 92008 City, State, Zip: EPA ID: CAC002950268 Inactive Date: 05/30/2018 Create Date: 02/27/2018 Last Act Date: 05/30/2018 Not reported Mailing Name:

Mailing Address: 4513 COVE DRIVE #8

Mailing Address 2: Not reported Mailing City, State, Zip: CARLSBAD, CA 92008 Owner Name: CINDY DEPACE Owner Address: 4513 COVE DRIVE #8

Owner Address 2: Not reported

Owner City, State, Zip: CARLSBAD, CA 92008 CINDY DEPACE Contact Name: Contact Address: 4513 COVE DRIVE #8

Contact Address 2: Not reported

CARLSBAD, CA 92008 City, State, Zip:

HWTS S124669885

N/A

Direction Distance

Distance Elevation Site EDR ID Number

EDR ID Number

EPA ID Number

E30 JOHNSON FAMILY TRUST 12-27-85 HAZNET S118205745
SW 4513 COVE DR APT 12 HWTS N/A

SW 4513 COVE DR APT 12 < 1/8 CARLSBAD, CA 92008

0.113 mi.

599 ft. Site 9 of 11 in cluster E

Relative: HAZNET:

Lower Name: JOHNSON FAMILY TRUST 12-27-85

Actual: Address: 4513 COVE DR APT 12

14 ft. Address 2: Not reported

City, State, Zip: CARLSBAD, CA 920084213

Contact: PAT JOHNSON
Telephone: 7607296620
Mailing Name: Not reported

Mailing Address: 4513 COVE DR APT 12

Year: 2014

 Gepaid:
 CAC002765458

 TSD EPA ID:
 AZC950823111

CA Waste Code: 151 - Asbestos containing waste

Disposal Method: H132 - Landfill Or Surface Impoundment That Will Be Closed As

Landfill( To Include On-Site Treatment And/Or Stabilization)

Tons: 1.2

Additional Info:

Year: 2014

Gen EPA ID: CAC002765458

Shipment Date: 20140426

Creation Date: 9/13/2014 22:15:14

 Receipt Date:
 20140507

 Manifest ID:
 011245413JJK

 Trans EPA ID:
 CAL000160111

Trans Name: ALLIANCE ENVIRONMENTAL GROUP

Trans 2 EPA ID: CAR000049064

Trans 2 Name: ECTI

TSDF EPA ID: AZC950823111

Trans Name: LA PAZ RECLAMATION SITE

TSDF Alt EPA ID: Not reported TSDF Alt Name: Not reported

CA Waste Code: 151 - Asbestos-containing waste

RCRA Code: Not reported

Disposal Method: H132 - Landfill Or Surface Impoundment That Will Be Closed As

Landfill( To Include On-Site Treatment And/Or Stabilization)

Quantity Tons: 1.2
Waste Quantity: 3
Quantity Unit: Y

Additional Code 1: Not reported Additional Code 2: Not reported Additional Code 3: Not reported Additional Code 4: Not reported Additional Code 5: Not reported

HWTS:

Name: JOHNSON FAMILY TRUST 12-27-85

Address: 4513 COVE DR APT 12

Address 2: Not reported

Direction Distance

**EDR ID Number** Elevation Site Database(s) **EPA ID Number** 

### JOHNSON FAMILY TRUST 12-27-85 (Continued)

S118205745

City, State, Zip: CARLSBAD, CA 920084213

CAC002765458 EPA ID: Inactive Date: 06/25/2014 Create Date: 03/26/2014 Last Act Date: 06/26/2014 Mailing Name: Not reported

Mailing Address: 4513 COVE DR APT 12

Mailing Address 2: Not reported

Mailing City, State, Zip: CARLSBAD, CA 920084213

Owner Name: **JOHNSON FAMILY TRUST 12-27-85** 

Owner Address: 4513 COVE DR APT 12

Owner Address 2: Not reported

Owner City, State, Zip: CARLSBAD, CA 920084213

Contact Name: PAT JOHNSON 4513 COVE DR APT 12 Contact Address:

Contact Address 2: Not reported

CARLSBAD, CA 920084213 City,State,Zip:

E31 **PAT JOHNSON HAZNET** S123596756 SW **4513 COVE DR APT 12 HWTS** N/A

PAT JOHNSON

< 1/8 0.113 mi.

CARLSBAD, CA 92008

599 ft. Site 10 of 11 in cluster E

Relative: HAZNET: Lower Name:

Address: 4513 COVE DR APT 12 Actual: Address 2: 14 ft.

Not reported City,State,Zip: CARLSBAD, CA 920084213

Contact: PAT JOHNSON Telephone: 7607296620 Mailing Name: Not reported

Mailing Address: 4513 COVE DR APT 12

Year: 2015

Gepaid: CAC002807343 TSD EPA ID: AZC950823111

CA Waste Code: 151 - Asbestos containing waste

H132 - Landfill Or Surface Impoundment That Will Be Closed As Disposal Method:

Landfill( To Include On-Site Treatment And/Or Stabilization)

Tons: 1.38

Additional Info:

Year: 2015

Gen EPA ID: CAC002807343

Shipment Date: 20150313 Creation Date: 8/6/2015 22:15:06 Receipt Date: 20150319 Manifest ID: 013113762JJK Trans EPA ID: CAL000160111

ALLIANCE ENVIRONMENTAL GROUP Trans Name:

Trans 2 EPA ID: CAR000049064

Trans 2 Name: **ECTI** 

TSDF EPA ID: AZC950823111

LA PAZ RECLAMATION SITE Trans Name:

Direction Distance

**EDR ID Number** Elevation Site Database(s) **EPA ID Number** 

PAT JOHNSON (Continued) S123596756

TSDF Alt EPA ID: Not reported Not reported TSDF Alt Name:

CA Waste Code: 151 - Asbestos-containing waste

RCRA Code: Not reported

Disposal Method: H132 - Landfill Or Surface Impoundment That Will Be Closed As

Landfill( To Include On-Site Treatment And/Or Stabilization)

Quantity Tons: 1.38 Waste Quantity: 6 Quantity Unit: Υ

Additional Code 1: Not reported Additional Code 2: Not reported Additional Code 3: Not reported Additional Code 4: Not reported Additional Code 5: Not reported

HWTS:

PAT JOHNSON Name: Address: 4513 COVE DR APT 12

Address 2: Not reported

City,State,Zip: CARLSBAD, CA 920084213

EPA ID: CAC002807343 Inactive Date: 06/15/2015 Create Date: 03/16/2015 Last Act Date: 06/16/2015 Mailing Name: Not reported

Mailing Address: 4513 COVE DR APT 12

Mailing Address 2: Not reported

Mailing City, State, Zip: CARLSBAD, CA 920084213

Owner Name: PAT JOHNSON Owner Address: 4513 COVE DR APT 12

Owner Address 2: Not reported

Owner City, State, Zip: CARLSBAD, CA 920084213

Contact Name: PAT JOHNSON

Contact Address: 4513 COVE DR APT 12

Contact Address 2: Not reported

City,State,Zip: CARLSBAD, CA 920084213

**TONI SHARP** S117295568 E32 **HAZNET** SW 4513 COVE DR. **HWTS** N/A

< 1/8 CARLSBAD, CA 92008

0.113 mi.

599 ft. Site 11 of 11 in cluster E

HAZNET: Relative:

Lower Name: **TONI SHARP** Address: 4513 COVE DR. Actual: Address 2: Not reported 14 ft.

City,State,Zip: CARLSBAD, CA 92008

TONI SHARP Contact: Telephone: 7602133033 Mailing Name: Not reported Mailing Address: 4513 COVE DR.

2013 Year:

Gepaid: CAC002735786 TSD EPA ID: CAD009007626

CA Waste Code: 151 - Asbestos containing waste

Direction Distance

**EDR ID Number** Elevation Site Database(s) **EPA ID Number** 

**TONI SHARP (Continued)** S117295568

Disposal Method: H132 - Landfill Or Surface Impoundment That Will Be Closed As

Landfill( To Include On-Site Treatment And/Or Stabilization)

0.4 Tons:

Additional Info:

Year 2013

Gen EPA ID: CAC002735786

Shipment Date: 20130714

Creation Date: 9/15/2013 22:15:26 Receipt Date: 20130722

Manifest ID: 009918587JJK Trans EPA ID: CAR000050815

Trans Name: PW STEPHENS ENVIRONMENTAL INC

Trans 2 EPA ID: CAR000049064

Trans 2 Name: **ECTI** 

TSDF EPA ID: CAD009007626

Trans Name: AZUSA LAND RECLAMATION

TSDF Alt EPA ID: Not reported TSDF Alt Name: Not reported

151 - Asbestos-containing waste CA Waste Code:

RCRA Code: Not reported

H132 - Landfill Or Surface Impoundment That Will Be Closed As Disposal Method:

Landfill( To Include On-Site Treatment And/Or Stabilization)

Quantity Tons: Waste Quantity: 1 Quantity Unit: Υ

Additional Code 1: Not reported Additional Code 2: Not reported Additional Code 3: Not reported Additional Code 4: Not reported Additional Code 5: Not reported

HWTS:

Name: TONI SHARP Address: 4513 COVE DR.

Address 2: #6

City, State, Zip: CARLSBAD, CA 92008 EPA ID: CAC002735786 Inactive Date: 10/04/2013

Create Date: 07/05/2013 Last Act Date: 10/06/2013 Mailing Name: Not reported Mailing Address: 4513 COVE DR.

Mailing Address 2:

Mailing City, State, Zip: CARLSBAD, CA 92008

Owner Name: **TONI SHARP** Owner Address: 4513 COVE DR.

Owner Address 2:

Owner City, State, Zip: CARLSBAD, CA 92008 **TONI SHARP** Contact Name:

Contact Address: 4513 COVE DR.

Contact Address 2:

City, State, Zip: CARLSBAD, CA 92008

Direction Distance

Elevation Site Database(s) EPA ID Number

33 ROBERT PERRY HAZNET \$121018196 NNW 1741 BRUCE RD. HWTS N/A

1/8-1/4 CARLSBAD, CA 92008

0.138 mi. 730 ft.

Relative: HAZNET: Higher Name:

 Higher
 Name:
 ROBERT PERRY

 Actual:
 Address:
 1741 BRUCE RD.

 116 ft.
 Address 2:
 Not reported

City,State,Zip:
Contact:
ROBERT PERRY
Telephone:
4155191711
Mailing Name:
Not reported
Mailing Address:
1741 BRUCE RD.

Year: 2016

 Gepaid:
 CAC002890954

 TSD EPA ID:
 AZC950823111

CA Waste Code: 151 - Asbestos containing waste

Disposal Method: H132 - Landfill Or Surface Impoundment That Will Be Closed As

Landfill( To Include On-Site Treatment And/Or Stabilization)

Tons: 0.23

HWTS:

Name: ROBERT PERRY
Address: 1741 BRUCE RD.
Address 2: Not reported

City, State, Zip: CARLSBAD, CA 92008 EPA ID: CAC002890954 03/29/2017 Inactive Date: Create Date: 12/27/2016 Last Act Date: 03/29/2017 Mailing Name: Not reported Mailing Address: 1741 BRUCE RD. Mailing Address 2: Not reported

Mailing City,State,Zip: CARLSBAD, CA 92008
Owner Name: ROBERT PERRY
Owner Address: 1741 BRUCE RD.
Owner Address 2: Not reported

Owner City,State,Zip: CARLSBAD, CA 92008
Contact Name: ROBERT PERRY
Contact Address: 1741 BRUCE RD.
Contact Address 2: Not reported

City, State, Zip: CARLSBAD, CA 92008

 34
 JOHN SEAFTER
 HAZNET S112988610

 NNW
 4314 SEA BRIGHT PL
 HWTS N/A

1/8-1/4 0.246 mi. 1297 ft.

Relative: HAZNET: Higher Name:

CARLSBAD, CA 92008

HigherName:JOHN SEAFTERActual:Address:4314 SEA BRIGHT PL159 ft.Address 2:Not reported

City, State, Zip: CARLSBAD, CA 920083650

Contact: JOHN SEAFTER

TC5989026.2s Page 45

Direction Distance

**EDR ID Number** Elevation Site Database(s) **EPA ID Number** 

**JOHN SEAFTER (Continued)** S112988610

Telephone: 7607173829 Mailing Name: Not reported

Mailing Address: 4314 SEA BRIGHT PL

Year: 2011

CAC002669691 Gepaid: TSD EPA ID: AZC950823111

CA Waste Code: 151 - Asbestos containing waste

Disposal Method: H132 - Landfill Or Surface Impoundment That Will Be Closed As

Landfill( To Include On-Site Treatment And/Or Stabilization)

Tons: 0.4

Additional Info:

2011 Year:

Gen EPA ID: CAC002669691

Shipment Date: 20110623

Creation Date: 11/30/2011 18:30:22

Receipt Date: 20110630 Manifest ID: 001373775GBF Trans EPA ID: CAD983655465

Trans Name: ALLIED ENVIRONMENTAL SERVICES

Trans 2 EPA ID: CAR000049064

Trans 2 Name: **ECTI** 

TSDF EPA ID: AZC950823111

LA PAZ COUNTY LANDFILL Trans Name:

TSDF Alt EPA ID: Not reported TSDF Alt Name: Not reported

151 - Asbestos-containing waste CA Waste Code:

RCRA Code: Not reported

Disposal Method: H132 - Landfill Or Surface Impoundment That Will Be Closed As

Landfill( To Include On-Site Treatment And/Or Stabilization)

Quantity Tons: 0.4 Waste Quantity: 1 Quantity Unit: Υ

Additional Code 1: Not reported Additional Code 2: Not reported Not reported Additional Code 3: Additional Code 4: Not reported Additional Code 5: Not reported

HWTS:

JOHN SEAFTER Name: 4314 SEA BRIGHT PL Address:

Address 2: Not reported

City, State, Zip: CARLSBAD, CA 920083650

EPA ID: CAC002669691 Inactive Date: 12/20/2011 06/22/2011 Create Date: Last Act Date: 06/22/2011 Mailing Name: Not reported

Mailing Address: 4314 SEA BRIGHT PL

Mailing Address 2: Not reported

Mailing City, State, Zip: CARLSBAD, CA 920083650

Owner Name: JOHN SEAFTER

Direction Distance

**EDR ID Number** Elevation Site Database(s) **EPA ID Number** 

**JOHN SEAFTER (Continued)** S112988610

Owner Address: 4314 SEA BRIGHT PL

Owner Address 2: Not reported

Owner City, State, Zip: CARLSBAD, CA 920083650

Contact Name: JOHN SEAFTER Contact Address: 4314 SEA BRIGHT PL

Contact Address 2: Not reported

City, State, Zip: CARLSBAD, CA 920083650

35 **PACIFICA HOUSE** San Diego Co. HMMD S119095937

NW **4411 PARK DR CERS** N/A 1/8-1/4 **HWTS** CARLSBAD, CA 92008

0.248 mi. 1312 ft.

46 ft.

Relative: HMMD SAN DIEGO:

**PACIFICA HOUSE** Lower Name: Address: 4411 PARK DR Actual:

City, State, Zip: CARLSBAD, CA 92008-4256

Permit Number: Not reported Business Type: Not reported CAL000404819 EPA Id Number: Not reported Not reported Last HMMD Inspection: Facility Telephone: 760-431-4100 Permit Status: Permit Renewed Permit Expiration: Not reported Date Last Updated: 06/06/2018

Facility Owner: Not reported Facility Mailing Address: 2525 Pio Pico Dr. Ste 301, Carlsbad, CA 92008

Facility Mailing City: Not reported Facility Mailing State: Not reported Facility Mailing Zip: Not reported UST Owner: Ν

Handle Regulated Hazmat: Not reported Own Or Operate UST: Not reported Subject To APSA: Not reported

Generate Haz Waste: Treat Haz Waste: Ν

Generate Medical Waste: Not reported

Inspection Violation:

Record ID: DEH2015-HUPFP-001665

Permit Status: Permit Renewed

Active Permit:

Facility Id Number: 37-000-001665 Program Element: Medical Waste Inspection Type: Routine Inspection Number: 5335818

Return To Compliance Date: 2015-08-31T00:00:00.000

Nov: No Violation Classification: Minor Underground Storage Tank Id: Not reported Container/Tank Id: Not reported

2019-06-14T00:00:00.000 Last Update: Inspection Date: 2015-08-27T09:56:00.000

Violation Code: HMD4303 Did not retain on file disposal receipts, tracking/shipping

documents for medical waste shipped offsite for 3 years. HSC 117945

Direction Distance Elevation

vation Site Database(s) EPA ID Number

# PACIFICA HOUSE (Continued)

S119095937

**EDR ID Number** 

Record ID: DEH2015-HUPFP-001665

Permit Status: Permit Renewed

Active Permit: Y

Facility Id Number: 37-000-001665
Program Element: Medical Waste
Inspection Type: Routine
Inspection Number: 5332879

Return To Compliance Date: 2015-09-01T00:00:00.000

Nov: No
Violation Classification: Minor
Underground Storage Tank Id: Not reported
Container/Tank Id: Not reported

Last Update: 2019-06-14T00:00:00.000
Inspection Date: 2015-08-27T16:06:00.000

Violation Code: HMD4302 Did not maintain and show proof of "onsite" medical waste

treatment records for 3 years. HSC 117943

Waste and Materials:

Record ID: DEH2015-HUPFP-001665

Permit Status: Permit Renewed

Active Permit: Y

Child Record Id: DEH2017-HWAST-0132531

Trade Secret: N

Hazardous Material Type: Not reported

Last Updated: 2018-06-06T02:31:53.000
Chemical Name: Waste Infectious Sharps

Common Name: Waste Sharps
Case Number: Not reported

Record ID: DEH2015-HUPFP-001665

Permit Status: Permit Renewed

Active Permit: Y

Child Record Id: DEH2017-HWAST-0132532

Trade Secret: N

Hazardous Material Type: Not reported

Last Updated: 2018-06-06T02:31:53.000
Chemical Name: Waste Infectious Red Bag

Common Name: Red Bag Wastes
Case Number: Not reported

Record ID: DEH2015-HUPFP-001665

Permit Status: Permit Renewed

Active Permit: Y

Child Record Id: DEH2016-HWAST-0077278

Trade Secret:

Hazardous Material Type: Not reported

Last Updated: 2016-06-16T02:30:37.000
Chemical Name: Waste Infectious Sharps

Common Name: Waste Sharps
Case Number: Not reported

Record ID: DEH2015-HUPFP-001665

Permit Status: Permit Renewed

Active Permit: Y

Child Record Id: DEH2016-HWAST-0077279

Trade Secret: N

Hazardous Material Type: Not reported

Direction Distance Elevation

stance EDR ID Number evation Site Database(s) EPA ID Number

### PACIFICA HOUSE (Continued)

S119095937

Last Updated: 2016-06-16T02:30:37.000 Chemical Name: Waste Infectious Red Bag

Common Name: Red Bag Wastes
Case Number: Not reported

Record ID: DEH2015-HUPFP-001665

Permit Status: Permit Renewed

Active Permit: Y

Child Record Id: DEH2018-HWAST-0174382

Trade Secret: N

Hazardous Material Type: Not reported

Last Updated: 2019-06-14T02:33:18.000
Chemical Name: Waste Infectious Sharps

Common Name: Waste Sharps
Case Number: Not reported

Record ID: DEH2015-HUPFP-001665

Permit Status: Permit Renewed

Active Permit: Y

Child Record Id: DEH2018-HWAST-0174383

Trade Secret: N

Hazardous Material Type: Not reported

Last Updated: 2019-06-14T02:33:18.000
Chemical Name: Waste Infectious Red Bag

Common Name: Red Bag Wastes
Case Number: Not reported

CERS:

Name: PACIFICA HOUSE
Address: 4411 PARK DR
City,State,Zip: CARLSBAD, CA 92008

 Site ID:
 54958

 CERS ID:
 10612084

CERS Description: Chemical Storage Facilities

Coordinates:

Site ID: 54958
Facility Name: Pacifica House
Env Int Type Code: HMBP
Program ID: 10612084
Coord Name: Not reported

Ref Point Type Desc: Center of a facility or station.

Latitude: 33.148340 Longitude: -117.326320

Affiliation:

Affiliation Type Desc: Environmental Contact

Entity Name: Sharon Lutz
Entity Title: Not reported

Affiliation Address: 2525 Pio Pico Dr. Ste 301

Affiliation City: Carlsbad
Affiliation State: CA
Affiliation Country: Not reported
Affiliation Zip: 92008
Affiliation Phone: Not reported

Direction Distance

**EDR ID Number** Elevation Site Database(s) **EPA ID Number** 

### **PACIFICA HOUSE (Continued)**

S119095937

Affiliation Type Desc: Legal Owner

HOSPICE OF THE NORTH COAST **Entity Name:** 

Entity Title: Not reported

Affiliation Address: 2525 Pio Pico Dr. Ste 301

Affiliation City: Carlsbad Affiliation State: CA

Affiliation Country: **United States** Affiliation Zip: 92008

Affiliation Phone: (760) 431-4100

Affiliation Type Desc: **CUPA** District

Entity Name: San Diego County Env Health

Entity Title: Not reported Affiliation Address: PO Box 129261 Affiliation City: San Diego Affiliation State: CA Affiliation Country: Not reported

92112-9261 Affiliation Zip: Affiliation Phone: (858) 505-6880

Affiliation Type Desc: **Document Preparer** 

**Entity Name:** Rachel Timmins RN BSN CHPN

Entity Title: Not reported Affiliation Address: Not reported Affiliation City: Not reported Not reported Affiliation State: Affiliation Country: Not reported Affiliation Zip: Not reported Affiliation Phone: Not reported

Identification Signer Affiliation Type Desc:

**Entity Name:** Rachel Timmins RN BSN CHPN **Entity Title:** Pacifica House Clinical Manager

Affiliation Address: Not reported Not reported Affiliation City: Affiliation State: Not reported Affiliation Country: Not reported Affiliation Zip: Not reported Affiliation Phone: Not reported

Affiliation Type Desc: Parent Corporation

Entity Name: HOSPICE OF THE NORTH COAST

**Entity Title:** Not reported Affiliation Address: Not reported Affiliation City: Not reported Affiliation State: Not reported Affiliation Country: Not reported Affiliation Zip: Not reported Affiliation Phone: Not reported

Facility Mailing Address Affiliation Type Desc: **Entity Name:** Mailing Address

Entity Title: Not reported Affiliation Address: 4411 Park Dr Carlsbad Affiliation City: Affiliation State: CA

Affiliation Country: Not reported

Direction Distance Elevation

ance EDR ID Number ation Site Database(s) EPA ID Number

**PACIFICA HOUSE (Continued)** 

S119095937

Affiliation Zip: 92008
Affiliation Phone: Not reported

Affiliation Type Desc: Operator **Entity Name:** Sharon Lutz Entity Title: Not reported Affiliation Address: Not reported Affiliation City: Not reported Affiliation State: Not reported Affiliation Country: Not reported Affiliation Zip: Not reported Affiliation Phone: (760) 431-4100

HWTS:

Name: PACIFICA HOUSE
Address: 4411 PARK DR
Address 2: Not reported

 City, State, Zip:
 CARLSBAD, CA 92008

 EPA ID:
 CAL000404819

 Inactive Date:
 06/30/2017

 Create Date:
 03/04/2015

 Last Act Date:
 11/01/2016

Mailing Name: RACHEL RIVADENEYRA
Mailing Address: 4411 PARK DRIVE
Mailing Address 2: Not reported

Mailing City, State, Zip: CARLSBAD, CA 92008

Owner Name: HOSPICE OF THE NORTH COAST
Owner Address: 2525 PIO PICO DR STE 301

Owner Address 2: Not reported

Owner City, State, Zip: CARLSBAD, CA 92008

Contact Name: SHARON LUTZ

Contact Address: 2525 PIO PICO DR STE 301

Contact Address 2: Not reported

City,State,Zip: CARLSBAD, CA 92008

NAICS:

EPA ID: CAL000404819 Create Date: 2015-03-04 13:27:53

NAICS Code: 623311

NAICS Description: Continuing Care Retirement Communities

Issued EPA ID Date: 2015-03-04 13:27:53
Inactive Date: 2017-06-30 00:00:00
Facility Name: PACIFICA HOUSE
Facility Address: 4411 PARK DR
Facility Address 2: Not reported
Facility City: CARLSBAD

Facility County: 37
Facility State: CA
Facility Zip: 92008

Direction Distance

Elevation Site Database(s) **EPA ID Number** 

F36 **CARLSBAD VHF STATION 3KI FUDS** 1024903512 N/A

South

4 MILES SOUTH OF CARLSBAD, CA 1/2-1

0.603 mi.

3183 ft. Site 1 of 2 in cluster F

FUDS: Relative:

Higher EPA Region:

Installation ID: CA99799F541300 Actual:

Congressional District Number: 49 109 ft.

Facility Name: CARLSBAD VHF STATION 3KI

FUDS Number: J09CA0298

4 MILES SOUTH OF CARLSBAD City:

State: CA

SAN DIEGO County:

**USACE** District: Los Angeles District (SPL) Properties without projects Status:

Current Owner: Private Sector

EMS Map Link: https://fudsportal.usace.army.mil/ems/ems/inventory/map/map?id=61036

Eligibility: Eligible Has Projects: No NPL Status: Not Listed

X Coord: -117.32222221999901 Y Coord: 33.135277780000003 Latitude: 33.135277780000003 Longitude: -117.32222222

F37 **CARLSBAD VHF STATION SKI ENVIROSTOR** S107736080 N/A

South

1/2-1 CARLSBAD, CA

0.603 mi.

3186 ft. Site 2 of 2 in cluster F

Relative: **ENVIROSTOR:** 

Higher CARLSBAD VHF STATION SKI Name: Address: Not reported Actual:

CARLSBAD, CA City,State,Zip: 110 ft. Facility ID: 80000224

Inactive - Needs Evaluation Status: 07/01/2005 Status Date: Site Code: Not reported

Military Evaluation Site Type: Site Type Detailed: **FUDS** 

Acres: Not reported NPL: NO SMBRP Regulatory Agencies: **SMBRP** Lead Agency: Program Manager: Not reported Douglas Bautista Supervisor: Division Branch: Cleanup Cypress

Assembly: 76 Senate: 36

Special Program: Not reported

Restricted Use: NO

Site Mgmt Req: NONE SPECIFIED

Funding: **DERA** Latitude: 33.13527 Longitude: -117.3222

APN: NONE SPECIFIED Past Use: NONE SPECIFIED **EDR ID Number** 

Direction Distance

Elevation Site Database(s) **EPA ID Number** 

### **CARLSBAD VHF STATION SKI (Continued)**

S107736080

**EDR ID Number** 

Potential COC: NONE SPECIFIED Confirmed COC: NONE SPECIFIED Potential Description: NONE SPECIFIED Alias Name: CA99799F541300 Alias Type: Federal Facility ID Alias Name: J09CA0298 Alias Type: **INPR** 

Envirostor ID Number Alias Type:

80000224

Completed Info:

Alias Name:

Completed Area Name: Not reported Completed Sub Area Name: Not reported Not reported Completed Document Type: Completed Date: Not reported Comments: Not reported

Future Area Name: Not reported Future Sub Area Name: Not reported Future Document Type: Not reported Future Due Date: Not reported Not reported Schedule Area Name: Not reported Schedule Sub Area Name: Schedule Document Type: Not reported Schedule Due Date: Not reported Schedule Revised Date: Not reported

38 **FOXES LANDING LIFT STATION** WNW 4155 HARRISON STREET (EASEMENT) CARLSBAD, CA 92008

**ENVIROSTOR** S106797750 N/A

1/2-1 0.642 mi. 3389 ft.

**ENVIROSTOR:** Relative:

Lower Name:

Address: Actual: City, State, Zip: CARLSBAD, CA 92008 65 ft.

> Facility ID: 37990009

> > Status: Refer: 1248 Local Agency

FOXES LANDING LIFT STATION

4155 HARRISON STREET (EASEMENT)

Status Date: 01/23/2001 Site Code: Not reported Site Type: Evaluation Site Type Detailed: Evaluation Not reported Acres:

NPL: NO

Regulatory Agencies: NONE SPECIFIED Lead Agency: NONE SPECIFIED Program Manager: Not reported

Referred - Not Assigned Supervisor:

Division Branch: Cleanup Cypress

Assembly:

Senate: Not reported Special Program: Not reported Restricted Use: NO

Site Mamt Rea: NONE SPECIFIED Funding: Not Applicable

Latitude: 0 Longitude: 0

Direction Distance

**EDR ID Number** Elevation Site Database(s) **EPA ID Number** 

#### **FOXES LANDING LIFT STATION (Continued)**

S106797750

APN: NONE SPECIFIED NONE SPECIFIED Past Use: Potential COC: NONE SPECIFIED Confirmed COC: NONE SPECIFIED Potential Description: NONE SPECIFIED Alias Name: 37990009

Envirostor ID Number Alias Type:

Completed Info:

Completed Area Name: PROJECT WIDE Completed Sub Area Name: Not reported Completed Document Type: SB 1248 Notification

Completed Date: 01/23/2001

Comments: SB 1248 San Diego County

Future Area Name: Not reported Not reported Future Sub Area Name: Future Document Type: Not reported Future Due Date: Not reported Schedule Area Name: Not reported Schedule Sub Area Name: Not reported Not reported Schedule Document Type: Schedule Due Date: Not reported Schedule Revised Date: Not reported

39 **WESELOH CHEVROLET** SSW **5335 PASEO DEL NORTE** 1/2-1 CARLSBAD, CA 92008 0.788 mi.

Relative: Lower Actual: 71 ft.

4162 ft.

LUST 1000205270 SAN DIEGO CO. SAM CAD981982135 UST

**AST** San Diego Co. HMMD **CERS HAZ WASTE SWEEPS UST CERS TANKS** RCRA NonGen / NLR **FINDS ECHO EMI HIST CORTESE** Notify 65 SAN DIEGO CO LOP **CERS** 

LUST REG 9:

Region:

Remediation Plan Status: Case Number: 9UT1183 Local Case: H12127-001 Substance: Gasoline Qty Leaked:

Abate Method: Not reported Local Agency: San Diego Tank Test How Found: How Stopped: Not reported Source: Not reported Not reported Cause: Lead Agency: Local Agency

Case Type: Other ground water affected

Date Found: 01/17/1989

Direction Distance

Elevation Site Database(s) **EPA ID Number** 

### **WESELOH CHEVROLET (Continued)**

1000205270

**EDR ID Number** 

Date Stopped: 01/17/1989 01/17/1989 Confirm Date: Submit Workplan: Not reported Prelim Assess: 02/20/1989 Desc Pollution: Not reported Remed Plan: 08/01/1998 Remed Action: Not reported Began Monitor: Not reported Release Date: 02/02/1989 Enforce Date: Not reported Closed Date: Not reported Enforce Type: Not reported LOP Pilot Program: Basin Number: 904.40 GW Depth: 25

Beneficial Use: No Beneficial groundwater use

NPDES Number: Not reported

Priority: 2A

File Dispn: File discarded, case closed Interim Remedial Actions:

Cleanup and Abatement order Number: Not reported Waste Discharge Requirement Number: Not reported

SAN DIEGO CO. SAM:

WESELOH CHEVROLET COMPANY Name:

Address: 5335 PASEO DEL NORTE CARLSBAD, CA 920084339 City, State, Zip:

Case Number: H12127-001

Agency: **DEH Site Assessment & Mitigation** 

POP **Funding:** 

Facility Type: GW With No Beneficial Use Designation

Facility Status: Closed Case Date: 10/10/2006 Date Began: 1/17/1989

UST:

Name: WESELOH CHEVROLET COMPANY

Address: 5335 PASEO DEL NORTE City, State, Zip: CARLSBAD, CA 92008

Facility ID: H12127

Permitting Agency: SAN DIEGO COUNTY

Latitude: 33.135091 Longitude: -117.32607

AST:

Address:

WESELOH CHEVROLET COMPANY Name: 5335 PASEO DEL NORTE

CARLSBAD,92008 City/Zip: Certified Unified Program Agencies: Not reported Mike Weseloh Owner: Total Gallons: Not reported CERSID: 10363774 Facility ID: 37-000-112127

WESELOH CHEVROLET COMPANY **Business Name:** 

Phone: 760-438-1001 Fax: Not reported

Direction
Distance

Elevation Site Database(s) EPA ID Number

### WESELOH CHEVROLET (Continued)

1000205270

**EDR ID Number** 

Mailing Address: 5335 PASEO DEL NORTE

Mailing Address City: CARLSBAD

Mailing Address State: CA

Mailing Address Zip Code:

Operator Name:

Operator Phone:

Owner Phone:

Owner Mail Address:

Not reported

MIKE WESELOH

760-438-1001

760-438-1001

1520 HUNSAKER ST

Owner State: CA
Owner Zip Code: 92054
Owner Country: United States

Property Owner Name: WESELOH CHARLES B JR EST OF

Property Owner Phone: Not reported

Property Owner Mailing Address: 1520 HUNSAKER ST

Property Owner City: OCEANSIDE

Property Owner Stat: CA
Property Owner Zip Code: 92054
Property Owner Country: United States
EPAID: CAD981982135

Name: WESELOH CHEVROLET COMPANY

Address: 5335 PASEO DEL NORTE

City/Zip: CARLSBAD,
Certified Unified Program Agencies: San Diego
Owner: MIKE WESELOH

Total Gallons: 3800

CERSID: Not reported Facility ID: Not reported **Business Name:** Not reported Phone: Not reported Not reported Fax: Mailing Address: Not reported Mailing Address City: Not reported Not reported Mailing Address State: Mailing Address Zip Code: Not reported Operator Name: Not reported Operator Phone: Not reported Owner Phone: Not reported Owner Mail Address: Not reported Owner State: Not reported Not reported Owner Zip Code: Not reported Owner Country: Property Owner Name: Not reported Not reported Property Owner Phone: Property Owner Mailing Address: Not reported Property Owner City: Not reported Property Owner Stat: Not reported

## HMMD SAN DIEGO:

EPAID:

Property Owner Zip Code:

Property Owner Country:

Name: WESELOH CHEVROLET COMPANY

Not reported

Not reported

Not reported

Address: 5335 PASEO DEL NORTE City, State, Zip: CARLSBAD, CA 92008

Permit Number: 112127 Business Type: 6HK31

Direction Distance

Elevation Site Database(s) EPA ID Number

# WESELOH CHEVROLET (Continued)

1000205270

**EDR ID Number** 

 EPA Id Number:
 CAD981982135

 APN:
 211-060-10-00

 Last HMMD Inspection:
 07/06/2010

 Facility Telephone:
 760-438-1001

 Permit Status:
 OPEN

 Permit Expiration:
 02/28/2013

 Date Last Updated:
 11/02/2012

Facility Owner: WESELOH CHEVROLET COMPANY

Facility Mailing Address: 5335 PASEO DEL NORTE

Facility Mailing City: CARLSBAD

Facility Mailing State: CA

Facility Mailing Zip: 92008-4339

UST Owner: WESELOH CHEVROLET CO

Handle Regulated Hazmat: Y
Own Or Operate UST: Y

Subject To APSA: Not reported

Generate Haz Waste: Y

Treat Haz Waste: Not reported Generate Medical Waste: Not reported

Inventory Active Permits (not SQG Medical):
Permit Number: 112127
Update Date: 11/02/2012
Case Number: 74-86-2

Name: ACETYLENE GAS
Other Information: Not reported
Material Waste: Material

Hazardous Categories 1: PRESSURE RELEASE

Hazardous Categories 2: Not reported

Permit Number: 112127 Update Date: 11/02/2012 Case Number: Not reported

Name: CARBON DIOXIDE (25%)/ARGON (75%), COMPRESSED GAS

Other Information: Not reported Material Waste: Material

Hazardous Categories 1: PRESSURE RELEASE

Hazardous Categories 2: ACUTE

Permit Number: 112127 Update Date: 11/02/2012 Case Number: MIXTURE

Name: DEGREASER SOAP

Other Information: Not reported Material Waste: Material Hazardous Categories 1: ACUTE Hazardous Categories 2: Not reported

Permit Number: 112127 Update Date: 11/02/2012 Case Number: Not reported

Name: LACQUER THINNER

Other Information:

Material Waste:

Hazardous Categories 1:

Hazardous Categories 2:

Not reported

Not reported

Permit Number: 112127

Direction Distance

Elevation Site Database(s) EPA ID Number

### WESELOH CHEVROLET (Continued)

1000205270

**EDR ID Number** 

Update Date: 11/02/2012
Case Number: 7727-37-9
Name: NITROGEN GAS
Other Information: Not reported
Material Waste: Material

Hazardous Categories 1: PRESSURE RELEASE

Hazardous Categories 2: Not reported

 Permit Number:
 112127

 Update Date:
 11/02/2012

 Case Number:
 8002-05-9

Name: OILS:MOTOR OILS,TRANSMISSION,HYDRAULIC FLUID

Other Information: Not reported Material Waste: Material Hazardous Categories 1: FIRE Hazardous Categories 2: Not reported

 Permit Number:
 112127

 Update Date:
 11/02/2012

 Case Number:
 7782-44-7

Name: OXYGEN, COMPRESSED GAS

Other Information: Not reported Material Waste: Material

Hazardous Categories 1: PRESSURE RELEASE

Hazardous Categories 2: Not reported

Permit Number: 112127 Update Date: 11/02/2012 Case Number: Not reported

Name: REGULAR UNLEADED

Other Information:

Material Waste:

Hazardous Categories 1:

Hazardous Categories 2:

Not reported

Not reported

Permit Number: 112127 Update Date: 11/02/2012 Case Number: Not reported

Name: WASTE 132 AQUEOUS SOL'N WITH METALS

Other Information: AQUEOUS-PARTS WASHERS (6)

Material Waste: Waste
Hazardous Categories 1: Not reported
Hazardous Categories 2: Not reported

Permit Number: 112127 Update Date: 11/02/2012 Case Number: Not reported

Name: WASTE 171 METAL SLUDGE

Other Information: HOT TANK SLUDGE

Material Waste: Waste
Hazardous Categories 1: Not reported
Hazardous Categories 2: Not reported

Permit Number: 112127 Update Date: 11/02/2012 Case Number: Not reported

Name: WASTE 213 HYDROCARBON SOLVENTS

Direction Distance

Elevation Site Database(s) EPA ID Number

#### **WESELOH CHEVROLET (Continued)**

1000205270

**EDR ID Number** 

Other Information: (1) PARTS WASHER

Material Waste: Waste
Hazardous Categories 1: Not reported
Hazardous Categories 2: Not reported

Permit Number: 112127 Update Date: 11/02/2012 Case Number: Not reported

Name: WASTE 221 WASTE OIL & MIXED OIL

Other Information: Not reported Material Waste: Waste Hazardous Categories 1: Not reported Hazardous Categories 2: Not reported

Permit Number: 112127 Update Date: 11/02/2012 Case Number: Not reported

Name: WASTE 331 OFF-SPEC, AGED, SURPLUS ORGANICS

Other Information: WASTE GAS/DIESEL FUEL

Material Waste: Waste
Hazardous Categories 1: Not reported
Hazardous Categories 2: Not reported

Permit Number: 112127 Update Date: 11/02/2012 Case Number: Not reported

Name: WASTE 342 ORGANIC LIQUIDS W/METALS

Other Information:

Material Waste:

Hazardous Categories 1:

Hazardous Categories 2:

Not reported

Not reported

Permit Number: 112127 Update Date: 11/02/2012 Case Number: Not reported

Name: WASTE 343 UNSPEC ORGANIC LIQUID MIXTURE

Other Information: BRAKE FLUID
Material Waste: Waste
Hazardous Categories 1: Not reported
Hazardous Categories 2: Not reported

Permit Number: 112127 Update Date: 11/02/2012 Case Number: Not reported

Name: WASTE 444 USED BATTERIES

Other Information: USED BATTERIES

Material Waste: Waste
Hazardous Categories 1: Not reported
Hazardous Categories 2: Not reported

Permit Number: 112127 Update Date: 11/02/2012 Case Number: Not reported

Name: WASTE 461 PAINT SLUDGE
Other Information: PAINT SLUDGE / THINNER

Material Waste: Waste
Hazardous Categories 1: Not reported

Direction Distance

Elevation Site Database(s) EPA ID Number

#### **WESELOH CHEVROLET (Continued)**

1000205270

**EDR ID Number** 

Hazardous Categories 2: Not reported

Permit Number: 112127 Update Date: 11/02/2012 Case Number: Not reported

Name: WASTE 888 USED OIL FILTERS

Other Information: USED OIL FILTERS

Material Waste: Waste
Hazardous Categories 1: Not reported
Hazardous Categories 2: Not reported

Violations Active Permits:

 Permit Number:
 112127

 Update Date:
 11/02/2012

 Inspection Date:
 12/01/2008

 Violation Code:
 6HV0207

Violation: FIRE/EXPLOSION/RELEASE NOT MINIMIZED

Violation Citation: Facility not maintained &/operated to minimize possibility of fire,

explosion or release. CCR 66265.31

Activity: ACTIVE

 Permit Number:
 112127

 Update Date:
 11/02/2012

 Inspection Date:
 12/01/2008

 Violation Code:
 6HV0235

Violation: WASTE NOT ACCUMULATED IN CONTAINER/TANK
Violation Citation: Did not accumulate waste in container or tank. 66262.34(a)(1)

Activity: ACTIVE

 Permit Number:
 112127

 Update Date:
 11/02/2012

 Inspection Date:
 12/01/2008

 Violation Code:
 6HV1601

Violation: HAZWASTE TANKS W/O P.E. ASSESSMENT

Violation Citation: Failed to obtain a P.E. assessment for hazardous waste tank system.

66265.191(a) or 66265.192(a)

Activity: ACTIVE

 Permit Number:
 112127

 Update Date:
 11/02/2012

 Inspection Date:
 07/07/2003

 Violation Code:
 6HV0201

Violation: WASTE CONTAINER NOT CLOSED

Violation Citation: Hazardous waste containers are not kept closed while in storage. CCR

66265.173(a)

Activity: ACTIVE

 Permit Number:
 112127

 Update Date:
 11/02/2012

 Inspection Date:
 07/07/2003

 Violation Code:
 6HV0202

Violation: WASTE CONTAINER W/O LABELS

Violation Citation: Hazardous waste containers &/or tanks are missing labels, accumulation

date and/or are improperly labeled. CCR 66262.34(a)(2);

66262.34(a)(3) & 66262.34(f)

Activity: ACTIVE

Direction Distance

Elevation Site Database(s) EPA ID Number

### WESELOH CHEVROLET (Continued)

1000205270

**EDR ID Number** 

 Permit Number:
 112127

 Update Date:
 11/02/2012

 Inspection Date:
 07/07/2003

 Violation Code:
 6HV0210

Violation: DID NOT CLEAN SPILL TO FLOOR

Violation Citation: Failure to clean up hazardous waste off of floor surface. 66262.10b

Activity: ACTIVE

 Permit Number:
 112127

 Update Date:
 11/02/2012

 Inspection Date:
 07/07/2003

 Violation Code:
 6HV0214

Violation: WASTE OIL CONTAMINATED

Violation Citation: Generator of waste oil has improperly contaminated the waste oil with

other hazardous wastes. HSC 25250.7

Activity: ACTIVE

 Permit Number:
 112127

 Update Date:
 11/02/2012

 Inspection Date:
 07/07/2003

 Violation Code:
 6HV1601

Violation: HAZWASTE TANKS W/O P.E. ASSESSMENT

Violation Citation: Failed to obtain a P.E. assessment for hazardous waste tank system.

66265.191(a) or 66265.192(a)

Activity: ACTIVE

 Permit Number:
 112127

 Update Date:
 11/02/2012

 Inspection Date:
 07/07/2003

 Violation Code:
 6HV1604

Violation: 2ND. CONTAINMENT NOT KEPT EMPTY

Violation Citation: Secondary containment not kept empty. 66265.196(b)(c), 66265.194(c)

Activity: ACTIVE

 Permit Number:
 112127

 Update Date:
 11/02/2012

 Inspection Date:
 07/07/2003

 Violation Code:
 6HV1605

Violation: NO DAILY TANK INSPECTION/LOG

Violation Citation: Failed to inspect and/or document daily HW tank system inspections.

66265.195 (c)

Activity: ACTIVE

UST:

UST Name: UNDERGROUND TANK 112127 T001

Last Update: 2012-11-02 14:17:38

Permit Number: 112127
Tank Type: UNKNOWN
Additional Id: 2

Additional Id: 2 Capacity Gallons: 500

UST Contents: REGULAR UNLEADED Other Content Info: REGULAR UNLEADED

Reg Status: REMOVED

Remove Close Date: 1989-03-03 00:00:00

Year Installed: Not reported Pipe Type: Not reported Delivery System: Not reported

Direction Distance

Elevation Site Database(s) EPA ID Number

### WESELOH CHEVROLET (Continued)

1000205270

**EDR ID Number** 

Monitor Code: 05

UST Monitor Method: SW TANK DW PIPE W/ POS SHUTOFF-ALARM ON LLD W/ SIRS:SIR ANALY

MONTHLY, TANK TEST BIENNIALLY, PIPE TEST ANN 0.1 G/HR OR MO 0.2 G/HR

UST Name: UNDERGROUND TANK 112127 T002

Last Update: 2012-11-02 14:17:38

Permit Number: 112127
Tank Type: UNKNOWN

Additional Id: 1 Capacity Gallons: 500

UST Contents: REGULAR UNLEADED
Other Content Info: REGULAR UNLEADED

Reg Status: REMOVED

Remove Close Date: 1989-03-03 00:00:00

Year Installed: Not reported Pipe Type: Not reported Delivery System: Not reported

Monitor Code: 05

UST Monitor Method: SW TANK DW PIPE W/ POS SHUTOFF-ALARM ON LLD W/ SIRS:SIR ANALY

MONTHLY, TANK TEST BIENNIALLY, PIPE TEST ANN 0.1 G/HR OR MO 0.2 G/HR

UST Name: UNDERGROUND TANK 112127 T003

Last Update: 2012-11-02 14:17:38

Permit Number: 112127 Tank Type: UNKNOWN

Additional Id: 3
Capacity Gallons: 500

UST Contents: Not reported Other Content Info: WASTE OIL Reg Status: REMOVED

Remove Close Date: 1986-11-08 00:00:00

Year Installed: Not reported Pipe Type: Not reported Delivery System: Not reported

Monitor Code: 90

UST Monitor Method: NO MONITORING ALTERNATIVE SELECTED. VERIFY AND ENTER MONITORING

ALTERNATIVE DURING INSPECTION.

UST Name: UNDERGROUND TANK 112127 T004

Last Update: 2012-11-02 14:17:38

Permit Number: 112127
Tank Type: DOUBLE WALL
Additional Id: 4/AT5137
Capacity Gallons: 2000

UST Contents: REGULAR UNLEADED
Other Content Info: REGULAR UNLEADED

Reg Status: REMOVED

 Remove Close Date:
 2005-06-16 00:00:00

 Year Installed:
 1989-01-01 00:00:00

 Pipe Type:
 DOUBLE WALL

 Delivery System:
 SUCTION

Monitor Code: 21

UST Monitor Method: DW TANK DW SUCTION AND/ OR GRAVITY PIPING WITH INTERSTITIAL

MONITORS: INTERSTITIAL.

Name: WESELOH CHEVROLET COMPANY

Direction Distance

Elevation Site Database(s) EPA ID Number

#### **WESELOH CHEVROLET (Continued)**

1000205270

**EDR ID Number** 

Address: 5335 PASEO DEL NORTE City, State, Zip: CARLSBAD, CA 92008

Permit Number: Not reported Business Type: Not reported EPA Id Number: CAD981982135 APN: Not reported Last HMMD Inspection: Not reported 760-438-1001 Facility Telephone: Permit Status: Permit Renewed Permit Expiration: Not reported 04/19/2018 Date Last Updated: Facility Owner: Not reported

Facility Mailing Address: 5335 PASEO DEL NORTE, CARLSBAD, CA 92008-4339

Facility Mailing City:

Facility Mailing State:

Not reported

Not reported

Not reported

Not reported

UST Owner: N

Handle Regulated Hazmat: Not reported Own Or Operate UST: Not reported Subject To APSA: Not reported

Generate Haz Waste: Y
Treat Haz Waste: N

Generate Medical Waste: Not reported

Inspection Violation:

Record ID: DEH2002-HUPFP-112127

Permit Status: Permit Renewed

Active Permit: Y

Facility Id Number: 37-000-112127

Program Element: Hazardous Waste Generator

Inspection Type: Routine
Inspection Number: 5894635

Return To Compliance Date: 2018-03-22T00:00:00.000

Nov: No
Violation Classification: Class II
Underground Storage Tank Id: Not reported
Container/Tank Id: Not reported

Last Update: 2019-02-27T00:00:00.000
Inspection Date: 2018-03-16T16:44:00.000

Violation Code: 3130007 Failed to keep a hazardous waste container or portable tank

closed. 22 CCR 66265.173(a)

Record ID: DEH2002-HUPFP-112127

Permit Status: Permit Renewed

Active Permit: Y

Facility Id Number: 37-000-112127

Program Element: Hazardous Waste Generator

Inspection Type: Routine
Inspection Number: 5894635

Return To Compliance Date: 2018-03-22T00:00:00.000

Nov: No
Violation Classification: Class II
Underground Storage Tank Id: Not reported
Container/Tank Id: Not reported

Last Update: 2019-02-27T00:00:00.000 Inspection Date: 2018-03-16T16:44:00.000

Violation Code: HMD0235 Generator did not accumulate hazardous waste in a container or

tank. 22 CCR 66262.34(a)(1)(A)

Direction Distance

Elevation Site Database(s) EPA ID Number

### WESELOH CHEVROLET (Continued)

1000205270

**EDR ID Number** 

Record ID: DEH2002-HUPFP-112127

Permit Status: Permit Renewed

Active Permit:

Facility Id Number: 37-000-112127

Program Element: Hazardous Waste Generator

Inspection Type: Routine
Inspection Number: 4350693

Return To Compliance Date: 2014-05-01T00:00:00.000

Nov: No
Violation Classification: Minor
Underground Storage Tank Id: Not reported
Container/Tank Id: Not reported

Last Update: 2019-02-27T00:00:00.000
Inspection Date: 2014-04-07T07:37:00.000

Violation Code: HMD0209 Accumulated hazardous waste more than 90 days. 25201(a) and

66262.34(a)&(c).

Record ID: DEH2002-HUPFP-112127

Permit Status: Permit Renewed

Active Permit: Y

Facility Id Number: 37-000-112127

Program Element: Hazardous Waste Generator

Inspection Type: Routine
Inspection Number: 4350693

Return To Compliance Date: 2014-04-07T00:00:00.000

Nov: No
Violation Classification: Minor
Underground Storage Tank Id: Not reported
Container/Tank Id: Not reported

Last Update: 2019-02-27T00:00:00.000
Inspection Date: 2014-04-07T07:37:00.000

Violation Code: 3010023 Failure to include all of the following in the Contingency

Plan: 22 CCR 15 66265.52.

Record ID: DEH2002-HUPFP-112127

Permit Status: Permit Renewed

Active Permit: Y

Facility Id Number: 37-000-112127

Program Element: Hazardous Waste Generator

Inspection Type: Routine
Inspection Number: 4350693

Return To Compliance Date: 2014-04-24T00:00:00.000

Nov: No
Violation Classification: Class II
Underground Storage Tank Id: Not reported
Container/Tank Id: Not reported

Last Update: 2019-02-27T00:00:00.000
Inspection Date: 2014-04-07T07:37:00.000

Violation Code: 3030020 Failure to inspect hazardous waste storage areas at least

weekly. 22 CCR 15 66265.174.

Record ID: DEH2002-HUPFP-112127

Permit Status: Permit Renewed

Active Permit: Y

Facility Id Number: 37-000-112127

Program Element: Hazardous Waste Generator

Inspection Type: Routine

Direction Distance

Elevation Site Database(s) EPA ID Number

### WESELOH CHEVROLET (Continued)

1000205270

**EDR ID Number** 

Inspection Number: 4350693

Return To Compliance Date: 2014-04-17T00:00:00.000

Nov: No
Violation Classification: Class II
Underground Storage Tank Id: Not reported
Container/Tank Id: Not reported

Last Update: 2019-02-27T00:00:00.000
Inspection Date: 2014-04-07T07:37:00.000

Violation Code: 3030018 Failure to properly close hazardous waste containers when not

in active use.; 22 CCR 15 66265.173.

Record ID: DEH2002-HUPFP-112127

Permit Status: Permit Renewed

Active Permit: Y

Facility Id Number: 37-000-112127

Program Element: Hazardous Waste Generator

Inspection Type: Routine Inspection Number: 4350693

Return To Compliance Date: 2014-04-08T00:00:00.000

Nov: No
Violation Classification: Minor
Underground Storage Tank Id: Not reported
Container/Tank Id: Not reported

Last Update: 2019-02-27T00:00:00.000
Inspection Date: 2014-04-07T07:37:00.000

Violation Code: 3030004 Failure to properly handle, manage, label, and recycle used

oil and fuel filters.; 22 CCR 16 66266.130.

Record ID: DEH2002-HUPFP-112127

Permit Status: Permit Renewed

Active Permit:

Facility Id Number: 37-000-112127

Program Element: Hazardous Waste Generator

Inspection Type: Routine Inspection Number: 4350693

Return To Compliance Date: 2014-04-18T00:00:00.000

Nov: No
Violation Classification: Minor
Underground Storage Tank Id: Not reported
Container/Tank Id: Not reported

Last Update: 2019-02-27T00:00:00.000 Inspection Date: 2014-04-07T07:37:00.000

Violation Code: 3030007 Failure to properly label hazardous waste accumulation

containers with the following requirements: "Hazardous Waste", name and address of the generator, physical and chemical characteristics of the Hazardous Waste, and starting accumulation date. 22 CCR 12

66262.34(f).

Record ID: DEH2002-HUPFP-112127

Permit Status: Permit Renewed

Active Permit:

Facility Id Number: 37-000-112127

Program Element: Hazardous Waste Generator

Inspection Type: Routine Inspection Number: 5415364

Return To Compliance Date: 2017-05-15T00:00:00.000

Nov: No

Direction Distance

Elevation Site Database(s) EPA ID Number

### WESELOH CHEVROLET (Continued)

1000205270

**EDR ID Number** 

Violation Classification: Minor
Underground Storage Tank Id: Not reported
Container/Tank Id: Not reported

Last Update: 2019-02-27T00:00:00.000
Inspection Date: 2016-04-29T14:45:00.000

Violation Code: HMD0414 Failed to train employees at least annually. 22 CCR

66265.16(c)

Record ID: DEH2002-HUPFP-112127

Permit Status: Permit Renewed

Active Permit: Y

Facility Id Number: 37-000-112127

Program Element: Hazardous Waste Generator

Inspection Type: Routine
Inspection Number: 5415364

Return To Compliance Date: 2018-03-16T00:00:00.000

Nov: No
Violation Classification: Class II
Underground Storage Tank Id: Not reported
Container/Tank Id: Not reported

Last Update: 2019-02-27T00:00:00.000
Inspection Date: 2016-04-29T14:45:00.000

Violation Code: HMD0235 Did not accumulate hazardous waste in a container or tank. 22

CCR 66262.34(a)(1)(A)

Record ID: DEH2002-HUPFP-112127

Permit Status: Permit Renewed

Active Permit: Y

Facility Id Number: 37-000-112127

Program Element: Hazardous Waste Generator

Inspection Type: Routine Inspection Number: 5415364

Return To Compliance Date: 2018-03-16T00:00:00.000

Nov: No
Violation Classification: Class II
Underground Storage Tank Id: Not reported
Container/Tank Id: Not reported

Last Update: 2019-02-27T00:00:00.000 Inspection Date: 2016-04-29T14:45:00.000

Violation Code: HMD0224 Failed to mark date on empty container larger than 5 gallons

and/or manage it within one year. 22 CCR 66261.7(e),(f)

Record ID: DEH2002-HUPFP-112127

Permit Status: Permit Renewed

Active Permit: Y

Facility Id Number: 37-000-112127

Program Element: Hazardous Waste Generator

Inspection Type: Routine Inspection Number: 5415364

Return To Compliance Date: 2016-05-10T00:00:00.000

Nov: No
Violation Classification: Class II
Underground Storage Tank Id: Not reported
Container/Tank Id: Not reported

Last Update: 2019-02-27T00:00:00.000 Inspection Date: 2016-04-29T14:45:00.000

Violation Code: 3130004 Accumulated hazardous waste more than 90 days without a DTSC

Direction Distance

Elevation Site Database(s) EPA ID Number

### WESELOH CHEVROLET (Continued)

1000205270

**EDR ID Number** 

storage permit. HSC 25201(a); 22 CCR 66262.34(a) and (c)

Record ID: DEH2002-HUPFP-112127

Permit Status: Permit Renewed

Active Permit: Y

Facility Id Number: 37-000-112127

Program Element: Hazardous Waste Generator

Inspection Type: Routine
Inspection Number: 5415364

Return To Compliance Date: 2018-03-16T00:00:00.000

Nov: No
Violation Classification: Class II
Underground Storage Tank Id: Not reported
Container/Tank Id: Not reported

Last Update: 2019-02-27T00:00:00.000
Inspection Date: 2016-04-29T14:45:00.000

Violation Code: 3130012 Failed to conduct daily inspections and/or maintain the

inspection records for hazardous waste tank system. 22 CCR

66265.195(a)(c)

Record ID: DEH2002-HUPFP-112127

Permit Status: Permit Renewed

Active Permit:

Facility Id Number: 37-000-112127

Program Element: Hazardous Waste Generator

Inspection Type: Routine Inspection Number: 5894635

Return To Compliance Date: 2018-03-17T00:00:00.000

Nov: No
Violation Classification: Minor
Underground Storage Tank Id: Not reported
Container/Tank Id: Not reported

Last Update: 2019-02-27T00:00:00.000 Inspection Date: 2018-03-16T16:44:00.000

Violation Code: 3030058 Failed to mark date on empty container larger than 5 gallons

&/or manage it within one year. 22 CCR 66261.7(f)

Record ID: DEH2002-HUPFP-112127

Permit Status: Permit Renewed

Active Permit: Y

Facility Id Number: 37-000-112127

Program Element: Hazardous Waste Generator

Inspection Type: Routine
Inspection Number: 5894635

Return To Compliance Date: 2018-03-19T00:00:00.000

Nov: No
Violation Classification: Class II
Underground Storage Tank Id: Not report

Underground Storage Tank Id: Not reported Container/Tank Id: Not reported Last Update: 2019-02-27T00

Last Update: 2019-02-27T00:00:00.000 Inspection Date: 2018-03-16T16:44:00.000

Violation Code: 3130003 Failed to properly label/date hazardous waste container or portable tank. 22 CCR 66262.34(f), 66262.34(a)(2), 66262.34(a)(3)

Record ID: DEH2002-HUPFP-112127

Permit Status: Permit Renewed

Active Permit: Y

Direction Distance

**EDR ID Number** Elevation Site Database(s) **EPA ID Number** 

#### **WESELOH CHEVROLET (Continued)**

1000205270

Facility Id Number: 37-000-112127

Program Element: Hazardous Waste Generator

Inspection Type: Routine Inspection Number: 5894635

2018-03-17T00:00:00.000 Return To Compliance Date:

Nov: No Violation Classification: Class II Underground Storage Tank Id: Not reported Container/Tank Id: Not reported

Last Update: 2019-02-27T00:00:00.000 Inspection Date: 2018-03-16T16:44:00.000

Violation Code: 3130012 Failed to conduct daily inspections and/or maintain the

inspection records for hazardous waste tank system. 22 CCR

66265.195(a)(c)

DEH2002-HUPFP-112127 Record ID:

Permit Renewed Permit Status:

Active Permit:

Facility Id Number: 37-000-112127

Hazardous Waste Generator Program Element:

Inspection Type: Routine Inspection Number: 5894635

Return To Compliance Date: 2018-04-02T00:00:00.000

No

Nov:

Violation Classification: Minor Underground Storage Tank Id: Not reported Container/Tank Id: Not reported

Last Update: 2019-02-27T00:00:00.000 Inspection Date: 2018-03-16T16:44:00.000

3010010 Failed to maintain copies of Uniform Hazardous Waste Manifest, Violation Code:

consolidated manifest, or Bills of Lading for 3 years. HSC 25160.2(b)(3), 25185(a)(4); 22 CCR 66262.40(a), 66262.23(a)(3)

DEH2002-HUPFP-112127 Record ID:

Permit Renewed Permit Status:

Active Permit:

Facility Id Number: 37-000-112127

Program Element: Hazardous Materials Release Response Plans

Inspection Type: Routine Inspection Number: 4350693

2014-04-21T00:00:00.000 Return To Compliance Date:

No Violation Classification: Minor Underground Storage Tank Id: Not reported Container/Tank Id: Not reported

2019-02-27T00:00:00.000 Last Update: Inspection Date: 2014-04-07T07:37:00.000

Violation Code: 1010008 Failure to submit inventory reports (Activities,

> Owner/Operator, Hazardous Materials Descriptions and Map pages, if required. Documentation must be resubmitted (for facilities which exceed EPCRA thresholds) or re-certified (for facilities which do not exceed EPCRA thresholds) by March 1; 19 CCR 4 2729.4(b), 2729.5.

UST DTI ·

DEH2002-HUPFP-112127 Record ID:

Permit Status: Permit Renewed

Active Permit:

Direction Distance Elevation

Site Database(s) **EPA ID Number** 

### **WESELOH CHEVROLET (Continued)**

1000205270

**EDR ID Number** 

Facility Id Number: 37-000-112127 Facility Type (Ust Facility): Not reported Tank Owner Name: MIKE WESELOH

Tankid: 21050 Tank Status: Removed Date Ust Permanently Closed: 03/03/1989 Tank Use: 01

Piping System Type: Not reported

Last Updated: 2019-02-27T02:32:14.000

Tank Capacityin Gallons: 500 Tank Contents: 1A Type Of Tank: 95

Record ID: DEH2002-HUPFP-112127

Permit Status: Permit Renewed

Active Permit:

Facility Id Number: 37-000-112127 Facility Type (Ust Facility): Not reported Tank Owner Name: MIKE WESELOH

Tankid: 21051 Tank Status: Removed 11/08/1986 Date Ust Permanently Closed: 04 Tank Use: Piping System Type: Not reported

2019-02-27T02:32:14.000 Last Updated:

Tank Capacityin Gallons: 500 Tank Contents: Not reported

Type Of Tank:

DEH2002-HUPFP-112127 Record ID:

Permit Status: Permit Renewed

Active Permit:

Facility Id Number: 37-000-112127 Facility Type (Ust Facility): Not reported MIKE WESELOH Tank Owner Name:

21052 Tankid: Tank Status: Removed Date Ust Permanently Closed: 06/16/2005

Tank Use: 01 Piping System Type: 02

2019-02-27T02:32:14.000 Last Updated:

Tank Capacityin Gallons: 2000 Tank Contents: 1A Type Of Tank: 02

Record ID: DEH2002-HUPFP-112127

Permit Status: Permit Renewed Active Permit:

Facility Id Number: 37-000-112127 Facility Type (Ust Facility): Not reported Tank Owner Name: MIKE WESELOH

Tankid: 21049 Tank Status: Removed Date Ust Permanently Closed: 03/03/1989 Tank Use: 01

Piping System Type: Not reported

Last Updated: 2019-02-27T02:32:14.000

Direction Distance Elevation

tance EDR ID Number vation Site Database(s) EPA ID Number

### WESELOH CHEVROLET (Continued)

1000205270

Tank Capacityin Gallons: 500
Tank Contents: 1A
Type Of Tank: 95

Waste and Materials:

Record ID: DEH2002-HUPFP-112127

Permit Status: Permit Renewed

Active Permit: Y

Child Record Id: DEH2017-HCHEM-0162939

Trade Secret: N

Hazardous Material Type: Mixture

Last Updated: 2018-03-01T02:30:27.000
Chemical Name: Paraffinic Petroleum Distillates

Common Name: Lubricating Oils

Case Number: Mixture

Record ID: DEH2002-HUPFP-112127

Permit Status: Permit Renewed

Active Permit: Y

Child Record Id: DEH2017-HCHEM-0162940

Trade Secret: N Hazardous Material Type: Mixture

Last Updated: 2018-03-01T02:30:27.000

Chemical Name: Ethylene Glycol

Common Name: Coolant Case Number: Mixture

Record ID: DEH2002-HUPFP-112127

Permit Status: Permit Renewed

Active Permit: Y

Child Record Id: DEH2018-HCHEM-0202372

Trade Secret: N

Hazardous Material Type: Mixture

Last Updated: 2019-02-27T02:32:14.000
Chemical Name: Paraffinic Petroleum Distillates

Common Name: Lubricating Oils

Case Number: Mixture

Record ID: DEH2002-HUPFP-112127

Permit Status: Permit Renewed

Active Permit: Y

Child Record Id: DEH2018-HCHEM-0202373

Trade Secret: N Hazardous Material Type: Mixture

Last Updated: 2019-02-27T02:32:14.000

Chemical Name: Ethylene Glycol
Common Name: Coolant
Case Number: Mixture

Record ID: DEH2002-HUPFP-112127

Permit Status: Permit Renewed

Active Permit: Y

Child Record Id: DEH2018-HCHEM-0202374

Trade Secret: N Hazardous Material Type: Mixture

Last Updated: 2019-02-27T02:32:14.000

Chemical Name: Cleaners/Soaps

Direction Distance Elevation

Site Database(s) EPA ID Number

#### **WESELOH CHEVROLET (Continued)**

1000205270

**EDR ID Number** 

Common Name: Cleaners/Soaps

Case Number: Mixture

Record ID: DEH2002-HUPFP-112127

Permit Status: Permit Renewed

Active Permit: Y

Child Record Id: DEH2018-HCHEM-0202375

Trade Secret: N Hazardous Material Type: Mixture

Last Updated: 2019-02-27T02:32:14.000

Chemical Name: Degreaser
Common Name: Degreaser
Case Number: Mixture

Record ID: DEH2002-HUPFP-112127

Permit Status: Permit Renewed

Active Permit: Y

Child Record Id: DEH2018-HCHEM-0202376

Trade Secret: N Hazardous Material Type: Pure

Last Updated: 2019-02-27T02:32:14.000

Chemical Name: Oxygen
Common Name: Oxygen
Case Number: 7782-44-7

Record ID: DEH2002-HUPFP-112127

Permit Status: Permit Renewed

Active Permit: Y

Child Record Id: DEH2018-HCHEM-0202377

Trade Secret: N Hazardous Material Type: Pure

Last Updated: 2019-02-27T02:32:14.000

Chemical Name: Acetylene
Common Name: Acetylene
Case Number: 74-86-2

Record ID: DEH2002-HUPFP-112127

Permit Status: Permit Renewed

Active Permit: Y

Child Record Id: DEH2018-HCHEM-0202378

Trade Secret: N Hazardous Material Type: Mixture

Last Updated: 2019-02-27T02:32:14.000

Chemical Name: Gasoline
Common Name: Gasoline
Case Number: Mixture

Record ID: DEH2002-HUPFP-112127

Permit Status: Permit Renewed

Active Permit: Y

Child Record Id: DEH2018-HCHEM-0202379

Trade Secret: N Hazardous Material Type: Mixture

Last Updated: 2019-02-27T02:32:14.000
Chemical Name: Waste Aerosol Cans
Common Name: Waste Misc Aerosols

Case Number: Mixture

Map ID MAP FINDINGS
Direction

Distance Elevation

ion Site Database(s) EPA ID Number

#### **WESELOH CHEVROLET (Continued)**

1000205270

**EDR ID Number** 

Record ID: DEH2002-HUPFP-112127

Permit Status: Permit Renewed

Active Permit: Y

Child Record Id: DEH2018-HWAST-0174455

Trade Secret: N

Hazardous Material Type: Not reported

Last Updated: 2019-02-27T02:32:14.000

Chemical Name: Used Paraffinic Petroleum Distillates

Common Name: Used Lubricating Oils

Case Number: Not reported

Record ID: DEH2002-HUPFP-112127

Permit Status: Permit Renewed

Active Permit: Y

Child Record Id: DEH2018-HWAST-0174456

Trade Secret: N

Hazardous Material Type: Not reported

Last Updated: 2019-02-27T02:32:14.000
Chemical Name: Waste Ethylene Glycol
Common Name: Waste Coolant
Case Number: Not reported

Record ID: DEH2002-HUPFP-112127

Permit Status: Permit Renewed

Active Permit:

Child Record Id: DEH2018-HWAST-0174457

Trade Secret:

Hazardous Material Type: Not reported

Last Updated: 2019-02-27T02:32:14.000
Chemical Name: Waste Diethylene Glycol
Common Name: Waste Brake Fluid
Case Number: Not reported

Record ID: DEH2002-HUPFP-112127

Permit Status: Permit Renewed

Active Permit: Y

Child Record Id: DEH2018-HWAST-0174458

Trade Secret: N

Hazardous Material Type: Not reported

Last Updated: 2019-02-27T02:32:14.000
Chemical Name: Waste Gasoline/Diesel

Common Name: Waste Fuel Case Number: Not reported

Record ID: DEH2002-HUPFP-112127

Permit Status: Permit Renewed

Active Permit: Y

Child Record Id: DEH2018-HWAST-0174459

Trade Secret:

Hazardous Material Type: Not reported

Last Updated: 2019-02-27T02:32:14.000
Chemical Name: Hot Tank Waste

Common Name: Hot Tank Waste Case Number: Not reported

Record ID: DEH2002-HUPFP-112127

Permit Status: Permit Renewed

Map ID MAP FINDINGS
Direction

Distance Elevation

Site Database(s) EPA ID Number

#### **WESELOH CHEVROLET (Continued)**

1000205270

**EDR ID Number** 

Active Permit: Y

Child Record Id: DEH2018-HWAST-0174460

Trade Secret: N

Hazardous Material Type: Not reported

Last Updated: 2019-02-27T02:32:14.000
Chemical Name: Parts Washer Waste
Common Name: Parts Washer Waste
Case Number: Not reported

Record ID: DEH2002-HUPFP-112127

Permit Status: Permit Renewed

Active Permit: Y

Child Record Id: DEH2018-HWAST-0174461

Trade Secret: N

Hazardous Material Type: Not reported

Last Updated: 2019-02-27T02:32:14.000
Chemical Name: Waste Waterborne Paint
Common Name: Waste Paint Related Material

Case Number: Not reported

Record ID: DEH2002-HUPFP-112127

Permit Status: Permit Renewed

Active Permit:

Child Record Id: DEH2018-HWAST-0174462

Trade Secret:

Hazardous Material Type: Not reported

Last Updated: 2019-02-27T02:32:14.000
Chemical Name: Waste Oxygenated Solvents

Common Name: Waste Solvents
Case Number: Not reported

Record ID: DEH2002-HUPFP-112127

Permit Status: Permit Renewed

Active Permit: Y

Child Record Id: DEH2018-HWAST-0174463

Trade Secret: N

Hazardous Material Type: Not reported

Last Updated: 2019-02-27T02:32:14.000

Chemical Name: Clarifier Sludge
Common Name: Clarifier Sludge
Case Number: Not reported

Record ID: DEH2002-HUPFP-112127

Permit Status: Permit Renewed

Active Permit: Y

Child Record Id: DEH2018-HWAST-0174464

Trade Secret: N

Hazardous Material Type: Not reported

Last Updated: 2019-02-27T02:32:14.000

Chemical Name: Solids Containing Paraffinic Petroleum Distillates

Common Name: Waste Oil Filters
Case Number: Not reported

Record ID: DEH2002-HUPFP-112127

Permit Status: Permit Renewed

Active Permit: Y

Child Record Id: DEH2018-HWAST-0174465

Direction Distance Elevation

Site Database(s) EPA ID Number

# WESELOH CHEVROLET (Continued)

1000205270

**EDR ID Number** 

Trade Secret:

Hazardous Material Type: Not reported

Last Updated: 2019-02-27T02:32:14.000
Chemical Name: Waste Body Filler Dust
Common Name: Waste Sanding Dust
Case Number: Not reported

Record ID: DEH2002-HUPFP-112127

Permit Status: Permit Renewed

Active Permit: Y

Child Record Id: DEH2018-HWAST-0174466

Trade Secret: N

Hazardous Material Type: Not reported

Last Updated: 2019-02-27T02:32:14.000

Chemical Name: Waste Waterborne Paint and Materials

Common Name: Waste Paint Cups
Case Number: Not reported

Record ID: DEH2002-HUPFP-112127

Permit Status: Permit Renewed

Active Permit: Y

Child Record Id: DEH2017-HWAST-0138608

Trade Secret: N

Hazardous Material Type: Not reported

Last Updated: 2018-03-01T02:30:27.000

Chemical Name: Clarifier Sludge
Common Name: Clarifier Sludge
Case Number: Not reported

Record ID: DEH2002-HUPFP-112127

Permit Status: Permit Renewed

Active Permit: Y

Child Record Id: DEH2016-HCHEM-0122412

Trade Secret: N Hazardous Material Type: Mixture

Last Updated: 2017-03-28T11:03:00.000

Chemical Name: Degreaser
Common Name: Degreaser
Case Number: Mixture

Record ID: DEH2002-HUPFP-112127

Permit Status: Permit Renewed

Active Permit: Y

Child Record Id: DEH2018-HCHEM-0179440

Trade Secret: N

Hazardous Material Type: Mixture

Last Updated: 2018-10-25T21:58:17.000

Chemical Name: Ethylene Glycol
Common Name: Coolant
Case Number: Mixture

Record ID: DEH2002-HUPFP-112127

Permit Status: Permit Renewed

Active Permit: Y

Child Record Id: DEH2018-HCHEM-0179441

Trade Secret: N
Hazardous Material Type: Mixture

Map ID MAP FINDINGS
Direction

Distance Elevation

ation Site Database(s) EPA ID Number

### WESELOH CHEVROLET (Continued)

1000205270

**EDR ID Number** 

Last Updated: 2018-10-25T21:58:17.000
Chemical Name: Cleaners/Soaps
Common Name: Cleaners/Soaps

Case Number: Mixture

Record ID: DEH2002-HUPFP-112127

Permit Status: Permit Renewed

Active Permit: Y

Child Record Id: DEH2018-HCHEM-0179442

Trade Secret: N Hazardous Material Type: Mixture

Last Updated: 2018-10-25T21:58:17.000

Chemical Name: Degreaser
Common Name: Degreaser
Case Number: Mixture

Record ID: DEH2002-HUPFP-112127

Permit Status: Permit Renewed

Active Permit: Y

Child Record Id: DEH2018-HCHEM-0179443

Trade Secret: N Hazardous Material Type: Pure

Last Updated: 2018-10-25T21:58:17.000

Chemical Name: Oxygen
Common Name: Oxygen
Case Number: 7782-44-7

Record ID: DEH2002-HUPFP-112127

Permit Status: Permit Renewed

Active Permit: Y

Child Record Id: DEH2016-HCHEM-0122409

Trade Secret: N Hazardous Material Type: Mixture

Last Updated: 2017-03-28T11:03:00.000
Chemical Name: Paraffinic Petroleum Distillates

Common Name: Lubricating Oils

Case Number: Mixture

Record ID: DEH2002-HUPFP-112127

Permit Status: Permit Renewed

Active Permit: Y

Child Record Id: DEH2016-HCHEM-0122410

Trade Secret: N Hazardous Material Type: Mixture

Last Updated: 2017-03-28T11:03:00.000

Chemical Name: Ethylene Glycol
Common Name: Coolant
Case Number: Mixture

Record ID: DEH2002-HUPFP-112127

Permit Status: Permit Renewed

Active Permit: Y

Child Record Id: DEH2016-HCHEM-0122411

Trade Secret: N Hazardous Material Type: Mixture

Last Updated: 2017-03-28T11:03:00.000

Chemical Name: Cleaners/Soaps

Direction Distance

**EDR ID Number** Elevation Site Database(s) **EPA ID Number** 

#### **WESELOH CHEVROLET (Continued)**

1000205270

Common Name: Cleaners/Soaps

Mixture Case Number:

Record ID: DEH2002-HUPFP-112127

Permit Status: Permit Renewed

Active Permit:

Child Record Id: DEH2016-HCHEM-0122413

Trade Secret: Ν Hazardous Material Type: Pure

Last Updated: 2017-03-28T11:03:00.000

Chemical Name: Oxygen Common Name: Oxygen 7782-44-7 Case Number:

DEH2002-HUPFP-112127 Record ID:

Permit Status: Permit Renewed

Active Permit:

Child Record Id: DEH2016-HCHEM-0122414

Trade Secret: Hazardous Material Type: Pure

Last Updated: 2017-03-28T11:03:00.000

Chemical Name: Acetylene Common Name: Acetylene Case Number: 74-86-2

Record ID: DEH2002-HUPFP-112127

Permit Status: Permit Renewed

Active Permit:

DEH2016-HCHEM-0122415 Child Record Id:

Trade Secret: Ν Hazardous Material Type: Mixture

Last Updated: 2017-03-28T11:03:00.000

Chemical Name: Gasoline Common Name: Gasoline Case Number: Mixture

Record ID: DEH2002-HUPFP-112127

Permit Status: Permit Renewed

Active Permit:

DEH2016-HWAST-0102369 Child Record Id:

Trade Secret: Ν

Hazardous Material Type: Not reported

Last Updated: 2017-03-28T11:03:00.000

Used Paraffinic Petroleum Distillates Chemical Name:

Common Name: **Used Lubricating Oils** 

Case Number: Not reported

DEH2002-HUPFP-112127 Record ID:

Permit Status: Permit Renewed

Active Permit:

Child Record Id: DEH2016-HWAST-0102370

Trade Secret:

Hazardous Material Type: Not reported

Last Updated: 2017-03-28T11:03:00.000 Chemical Name: Waste Ethylene Glycol Common Name: Waste Coolant Case Number: Not reported

Direction Distance

Elevation Site Database(s) **EPA ID Number** 

#### **WESELOH CHEVROLET (Continued)**

1000205270

**EDR ID Number** 

Record ID: DEH2002-HUPFP-112127

Permit Status: Permit Renewed

Active Permit:

Child Record Id: DEH2016-HWAST-0102371

Trade Secret:

Hazardous Material Type: Not reported

2017-03-28T11:03:00.000 Last Updated: Waste Diethylene Glycol Chemical Name: Common Name: Waste Brake Fluid Case Number: Not reported

DEH2002-HUPFP-112127 Record ID:

Permit Status: Permit Renewed

Active Permit:

Child Record Id: DEH2016-HWAST-0102372

Trade Secret:

Hazardous Material Type: Not reported

2017-03-28T11:03:00.000 Last Updated: Chemical Name: Waste Gasoline/Diesel

Common Name: Waste Fuel Case Number: Not reported

Record ID: DEH2002-HUPFP-112127

Permit Status: Permit Renewed

Active Permit:

Child Record Id: DEH2016-HWAST-0102373

Trade Secret:

Hazardous Material Type: Not reported

2017-03-28T11:03:00.000 Last Updated:

Hot Tank Waste Chemical Name: Hot Tank Waste Common Name: Case Number: Not reported

DEH2002-HUPFP-112127 Record ID:

Permit Renewed Permit Status:

Active Permit:

Child Record Id: DEH2016-HWAST-0102374

Trade Secret:

Hazardous Material Type: Not reported

2017-03-28T11:03:00.000 Last Updated: Chemical Name: Parts Washer Waste Common Name: Parts Washer Waste

Case Number: Not reported

Record ID: DEH2002-HUPFP-112127

Permit Status: Permit Renewed

Active Permit:

DEH2016-HWAST-0102375 Child Record Id:

Trade Secret: Ν

Hazardous Material Type: Not reported

2017-03-28T11:03:00.000 Last Updated: Chemical Name: Waste Waterborne Paint Waste Paint Related Material Common Name:

Case Number: Not reported

Record ID: DEH2002-HUPFP-112127

Permit Status: Permit Renewed

Direction Distance Elevation

Site Database(s) EPA ID Number

### WESELOH CHEVROLET (Continued)

1000205270

**EDR ID Number** 

Active Permit: Y

Child Record Id: DEH2016-HWAST-0102376

Trade Secret: N

Hazardous Material Type: Not reported

Last Updated: 2017-03-28T11:03:00.000
Chemical Name: Waste Oxygenated Solvents

Common Name: Waste Solvents
Case Number: Not reported

Record ID: DEH2002-HUPFP-112127

Permit Status: Permit Renewed

Active Permit: Y

Child Record Id: DEH2016-HWAST-0102377

Trade Secret: N

Hazardous Material Type: Not reported

Last Updated: 2017-03-28T11:03:00.000

Chemical Name: Clarifier Sludge
Common Name: Clarifier Sludge
Case Number: Not reported

Record ID: DEH2002-HUPFP-112127

Permit Status: Permit Renewed

Active Permit:

Child Record Id: DEH2018-HCHEM-0179444

Trade Secret: N Hazardous Material Type: Pure

Last Updated: 2018-10-25T21:58:17.000

Chemical Name: Acetylene
Common Name: Acetylene
Case Number: 74-86-2

Record ID: DEH2002-HUPFP-112127

Permit Status: Permit Renewed

Active Permit: Y

Child Record Id: DEH2018-HCHEM-0179445

Trade Secret: N Hazardous Material Type: Mixture

Last Updated: 2018-10-25T21:58:17.000

Chemical Name: Gasoline
Common Name: Gasoline
Case Number: Mixture

Record ID: DEH2002-HUPFP-112127

Permit Status: Permit Renewed

Active Permit: Y

Child Record Id: DEH2018-HWAST-0153972

Trade Secret: N

Hazardous Material Type: Not reported

Last Updated: 2018-10-25T21:58:17.000

Chemical Name: Used Paraffinic Petroleum Distillates

Common Name: Used Lubricating Oils

Case Number: Not reported

Record ID: DEH2002-HUPFP-112127

Permit Status: Permit Renewed

Active Permit: Y

Child Record Id: DEH2018-HWAST-0153974

Direction Distance Elevation

vation Site Database(s) EPA ID Number

### WESELOH CHEVROLET (Continued)

1000205270

**EDR ID Number** 

Trade Secret:

Hazardous Material Type: Not reported

Last Updated: 2018-10-25T21:58:17.000
Chemical Name: Waste Diethylene Glycol
Common Name: Waste Brake Fluid
Case Number: Not reported

Record ID: DEH2002-HUPFP-112127

Permit Status: Permit Renewed

Active Permit: Y

Child Record Id: DEH2018-HWAST-0153980

Trade Secret: N

Hazardous Material Type: Not reported

Last Updated: 2018-10-25T21:58:17.000

Chemical Name: Clarifier Sludge
Common Name: Clarifier Sludge
Case Number: Not reported

Record ID: DEH2002-HUPFP-112127

Permit Status: Permit Renewed

Active Permit: Y

Child Record Id: DEH2018-HWAST-0153981

Trade Secret: N

Hazardous Material Type: Not reported

Last Updated: 2018-10-25T21:58:17.000

Chemical Name: Solids Containing Paraffinic Petroleum Distillates

Common Name: Waste Oil Filters
Case Number: Not reported

Record ID: DEH2002-HUPFP-112127

Permit Status: Permit Renewed

Active Permit: Y

Child Record Id: DEH2017-HCHEM-0162941

Trade Secret: N Hazardous Material Type: Mixture

Last Updated: 2018-03-01T02:30:27.000

Chemical Name: Cleaners/Soaps
Common Name: Cleaners/Soaps

Case Number: Mixture

Record ID: DEH2002-HUPFP-112127

Permit Status: Permit Renewed

Active Permit: Y

Child Record Id: DEH2017-HCHEM-0162942

Trade Secret: N Hazardous Material Type: Mixture

Last Updated: 2018-03-01T02:30:27.000

Chemical Name: Degreaser
Common Name: Degreaser
Case Number: Mixture

Record ID: DEH2002-HUPFP-112127

Permit Status: Permit Renewed

Active Permit: Y

Child Record Id: DEH2017-HCHEM-0162943

Trade Secret: N
Hazardous Material Type: Pure

Direction
Distance
Elevation

tion Site Database(s) EPA ID Number

### WESELOH CHEVROLET (Continued)

1000205270

**EDR ID Number** 

Last Updated: 2018-03-01T02:30:27.000

Chemical Name: Oxygen
Common Name: Oxygen
Case Number: 7782-44-7

Record ID: DEH2002-HUPFP-112127

Permit Status: Permit Renewed

Active Permit: Y

Child Record Id: DEH2017-HCHEM-0162944

Trade Secret: N Hazardous Material Type: Pure

Last Updated: 2018-03-01T02:30:27.000

Chemical Name: Acetylene
Common Name: Acetylene
Case Number: 74-86-2

Record ID: DEH2002-HUPFP-112127

Permit Status: Permit Renewed

Active Permit: Y

Child Record Id: DEH2017-HCHEM-0162945

Trade Secret: N

Hazardous Material Type: Mixture

Last Updated: 2018-03-01T02:30:27.000

Chemical Name: Gasoline
Common Name: Gasoline
Case Number: Mixture

Record ID: DEH2002-HUPFP-112127

Permit Status: Permit Renewed

Active Permit: Y

Child Record Id: DEH2017-HWAST-0138600

Trade Secret: N

Hazardous Material Type: Not reported

Last Updated: 2018-03-01T02:30:27.000

Chemical Name: Used Paraffinic Petroleum Distillates

Common Name: Used Lubricating Oils

Case Number: Not reported

Record ID: DEH2002-HUPFP-112127

Permit Status: Permit Renewed

Active Permit: Y

Child Record Id: DEH2017-HWAST-0138601

Trade Secret:

Hazardous Material Type: Not reported

Last Updated: 2018-03-01T02:30:27.000
Chemical Name: Waste Ethylene Glycol
Common Name: Waste Coolant
Case Number: Not reported

Record ID: DEH2002-HUPFP-112127

Permit Status: Permit Renewed

Active Permit: Y

Child Record Id: DEH2017-HWAST-0138602

Trade Secret: N

Hazardous Material Type: Not reported

Last Updated: 2018-03-01T02:30:27.000
Chemical Name: Waste Diethylene Glycol

Direction Distance Elevation

Site Database(s) **EPA ID Number** 

### **WESELOH CHEVROLET (Continued)**

1000205270

**EDR ID Number** 

Common Name: Waste Brake Fluid Case Number: Not reported

Record ID: DEH2002-HUPFP-112127

Permit Status: Permit Renewed

Active Permit:

Child Record Id: DEH2017-HWAST-0138603

Trade Secret:

Hazardous Material Type: Not reported

Last Updated: 2018-03-01T02:30:27.000 Chemical Name: Waste Gasoline/Diesel

Waste Fuel Common Name: Case Number: Not reported

DEH2002-HUPFP-112127 Record ID:

Permit Renewed Permit Status:

Active Permit:

DEH2017-HWAST-0138604 Child Record Id:

Trade Secret:

Hazardous Material Type: Not reported

Last Updated: 2018-03-01T02:30:27.000

Chemical Name: Hot Tank Waste Common Name: Hot Tank Waste Case Number: Not reported

DEH2002-HUPFP-112127 Record ID:

Permit Status: Permit Renewed

Active Permit:

DEH2017-HWAST-0138605 Child Record Id:

Trade Secret: Ν

Hazardous Material Type: Not reported

Last Updated: 2018-03-01T02:30:27.000 Chemical Name: Parts Washer Waste Common Name: Parts Washer Waste Not reported Case Number:

Record ID: DEH2002-HUPFP-112127

Permit Status: Permit Renewed

Active Permit:

DEH2017-HWAST-0138606 Child Record Id:

Trade Secret: Ν

Hazardous Material Type: Not reported

Last Updated: 2018-03-01T02:30:27.000 Waste Waterborne Paint Chemical Name: Waste Paint Related Material Common Name:

Case Number: Not reported

DEH2002-HUPFP-112127 Record ID:

Permit Renewed Permit Status:

Active Permit:

Child Record Id: DEH2017-HWAST-0138607

Trade Secret:

Hazardous Material Type: Not reported

Last Updated: 2018-03-01T02:30:27.000 Waste Oxygenated Solvents Chemical Name:

Common Name: Waste Solvents Case Number: Not reported

Direction Distance

**EDR ID Number** Elevation Site Database(s) **EPA ID Number** 

#### **WESELOH CHEVROLET (Continued)**

1000205270

Record ID: DEH2002-HUPFP-112127

Permit Status: Permit Renewed

Active Permit:

Child Record Id: DEH2017-HWAST-0138609

Trade Secret: Ν

Hazardous Material Type: Not reported

2018-03-01T02:30:27.000 Last Updated:

Chemical Name: Solids Containing Paraffinic Petroleum Distillates

Common Name: Waste Oil Filters Case Number: Not reported

DEH2002-HUPFP-112127 Record ID:

Permit Status: Permit Renewed

Active Permit:

Child Record Id: DEH2018-HCHEM-0179439

Trade Secret: Hazardous Material Type: Mixture

2018-10-25T21:58:17.000 Last Updated: Chemical Name: Paraffinic Petroleum Distillates

Common Name: **Lubricating Oils** 

Case Number: Mixture

Record ID: DEH2002-HUPFP-112127

Permit Status: Permit Renewed

Active Permit:

Child Record Id: DEH2018-HWAST-0153973

Trade Secret:

Hazardous Material Type: Not reported

2018-10-25T21:58:17.000 Last Updated: Chemical Name: Waste Ethylene Glycol Waste Coolant Common Name: Case Number: Not reported

DEH2002-HUPFP-112127 Record ID:

Permit Renewed Permit Status:

Active Permit:

Child Record Id: DEH2018-HWAST-0153975

Trade Secret:

Hazardous Material Type: Not reported

2018-10-25T21:58:17.000 Last Updated: Chemical Name: Waste Gasoline/Diesel

Common Name: Waste Fuel Case Number: Not reported

Record ID: DEH2002-HUPFP-112127

Permit Status: Permit Renewed

Active Permit:

Child Record Id: DEH2018-HWAST-0153976

Trade Secret:

Hazardous Material Type: Not reported

2018-10-25T21:58:17.000 Last Updated: Chemical Name: Hot Tank Waste Common Name: Hot Tank Waste Case Number: Not reported

Record ID: DEH2002-HUPFP-112127

Permit Status: Permit Renewed

MAP FINDINGS Map ID Direction

Distance

Elevation Site Database(s) **EPA ID Number** 

### **WESELOH CHEVROLET (Continued)**

Active Permit:

Child Record Id: DEH2018-HWAST-0153977

Trade Secret: N

Hazardous Material Type: Not reported

Last Updated: 2018-10-25T21:58:17.000 Chemical Name: Parts Washer Waste Parts Washer Waste Common Name: Case Number: Not reported

Record ID: DEH2002-HUPFP-112127

Permit Status: Permit Renewed

Active Permit:

Child Record Id: DEH2018-HWAST-0153978

Trade Secret:

Hazardous Material Type: Not reported

Last Updated: 2018-10-25T21:58:17.000 Chemical Name: Waste Waterborne Paint Common Name: Waste Paint Related Material

Case Number: Not reported

Record ID: DEH2002-HUPFP-112127

Permit Status: Permit Renewed

Active Permit:

Child Record Id: DEH2018-HWAST-0153979

Trade Secret:

Hazardous Material Type: Not reported

2018-10-25T21:58:17.000 Last Updated: Chemical Name: Waste Oxygenated Solvents

Common Name: Waste Solvents Case Number: Not reported

Name: WESELOH CHEVROLET COMPANY

112127

Address: 5335 PASEO DEL NORTE CARLSBAD, CA 92008 City,State,Zip: Permit Number:

Business Type: 6HK31 EPA Id Number: CAD981982135 APN: 211-060-10-00 Last HMMD Inspection: 07/06/2010 Facility Telephone: 760-438-1001 Permit Status: **OPEN** Permit Expiration: 02/28/2013 Date Last Updated: 11/02/2012

Facility Owner: WESELOH CHEVROLET COMPANY

Facility Mailing Address: 5335 PASEO DEL NORTE

Facility Mailing City: **CARLSBAD** Facility Mailing State: Facility Mailing Zip: 92008-4339

UST Owner: WESELOH CHEVROLET CO

Handle Regulated Hazmat: Υ Own Or Operate UST: Subject To APSA: Υ

Generate Haz Waste: Treat Haz Waste: Not reported Generate Medical Waste: Not reported 1000205270

**EDR ID Number** 

Direction Distance

Elevation Site Database(s) EPA ID Number

### WESELOH CHEVROLET (Continued)

1000205270

**EDR ID Number** 

Inventory Active Permits (not SQG Medical):
Permit Number: 112127
Update Date: 11/02/2012
Case Number: 74-86-2

Name: ACETYLENE GAS
Other Information: Not reported
Material Waste: Material

Hazardous Categories 1: PRESSURE RELEASE

Hazardous Categories 2: Not reported

Permit Number: 112127 Update Date: 11/02/2012 Case Number: Not reported

Name: CARBON DIOXIDE (25%)/ARGON (75%), COMPRESSED GAS

Other Information: Not reported Material Waste: Material

Hazardous Categories 1: PRESSURE RELEASE

Hazardous Categories 2: ACUTE

Permit Number: 112127 Update Date: 11/02/2012 Case Number: MIXTURE

Name: DEGREASER SOAP

Other Information:

Material Waste:

Hazardous Categories 1:

Hazardous Categories 2:

Not reported

Not reported

Permit Number: 112127 Update Date: 11/02/2012 Case Number: Not reported

Name: LACQUER THINNER

Other Information: Not reported Material Waste: Material Hazardous Categories 1: ACUTE Hazardous Categories 2: Not reported

Permit Number: 112127
Update Date: 11/02/2012
Case Number: 7727-37-9
Name: NITROGEN GAS
Other Information: Not reported
Material Waste: Material

Hazardous Categories 1: PRESSURE RELEASE

Hazardous Categories 2: Not reported

 Permit Number:
 112127

 Update Date:
 11/02/2012

 Case Number:
 8002-05-9

Name: OILS:MOTOR OILS,TRANSMISSION,HYDRAULIC FLUID

Other Information:
Material Waste:
Hazardous Categories 1:
Hazardous Categories 2:
Not reported

Permit Number: 112127 Update Date: 11/02/2012

Direction Distance

Elevation Site Database(s) EPA ID Number

### WESELOH CHEVROLET (Continued)

1000205270

**EDR ID Number** 

Case Number: 7782-44-7

Name: OXYGEN, COMPRESSED GAS

Other Information: Not reported Material Waste: Material

Hazardous Categories 1: PRESSURE RELEASE

Hazardous Categories 2: Not reported

Permit Number: 112127 Update Date: 11/02/2012 Case Number: Not reported

Name: REGULAR UNLEADED

Other Information:

Material Waste:

Hazardous Categories 1:

Hazardous Categories 2:

Not reported

Not reported

Permit Number: 112127 Update Date: 11/02/2012 Case Number: Not reported

Name: WASTE 132 AQUEOUS SOL'N WITH METALS

Other Information: AQUEOUS-PARTS WASHERS (6)

Material Waste: Waste
Hazardous Categories 1: Not reported
Hazardous Categories 2: Not reported

Permit Number: 112127 Update Date: 11/02/2012 Case Number: Not reported

Name: WASTE 171 METAL SLUDGE

Other Information: HOT TANK SLUDGE

Material Waste: Waste
Hazardous Categories 1: Not reported
Hazardous Categories 2: Not reported

Permit Number: 112127 Update Date: 11/02/2012 Case Number: Not reported

Name: WASTE 213 HYDROCARBON SOLVENTS

Other Information: (1) PARTS WASHER

Material Waste: Waste
Hazardous Categories 1: Not reported
Hazardous Categories 2: Not reported

Permit Number: 112127 Update Date: 11/02/2012 Case Number: Not reported

Name: WASTE 221 WASTE OIL & MIXED OIL

Other Information:

Material Waste:

Hazardous Categories 1:

Hazardous Categories 2:

Not reported

Not reported

Permit Number: 112127 Update Date: 11/02/2012 Case Number: Not reported

Name: WASTE 331 OFF-SPEC, AGED, SURPLUS ORGANICS

Other Information: WASTE GAS/DIESEL FUEL

Direction
Distance

Elevation Site Database(s) EPA ID Number

## WESELOH CHEVROLET (Continued)

1000205270

**EDR ID Number** 

Material Waste: Waste
Hazardous Categories 1: Not reported
Hazardous Categories 2: Not reported

Permit Number: 112127 Update Date: 11/02/2012 Case Number: Not reported

Name: WASTE 342 ORGANIC LIQUIDS W/METALS

Other Information: ANTIFREEZE
Material Waste: Waste
Hazardous Categories 1: Not reported
Hazardous Categories 2: Not reported

Permit Number: 112127 Update Date: 11/02/2012 Case Number: Not reported

Name: WASTE 343 UNSPEC ORGANIC LIQUID MIXTURE

Other Information: BRAKE FLUID
Material Waste: Waste
Hazardous Categories 1: Not reported

Hazardous Categories 1: Not reported Hazardous Categories 2: Not reported

Permit Number: 112127 Update Date: 11/02/2012 Case Number: Not reported

Name: WASTE 444 USED BATTERIES

Other Information: USED BATTERIES

Material Waste: Waste
Hazardous Categories 1: Not reported
Hazardous Categories 2: Not reported

Permit Number: 112127 Update Date: 11/02/2012 Case Number: Not reported

Name: WASTE 461 PAINT SLUDGE
Other Information: PAINT SLUDGE / THINNER

Material Waste: Waste
Hazardous Categories 1: Not reported
Hazardous Categories 2: Not reported

Permit Number: 112127 Update Date: 11/02/2012 Case Number: Not reported

Name: WASTE 888 USED OIL FILTERS

Other Information: USED OIL FILTERS

Material Waste: Waste
Hazardous Categories 1: Not reported
Hazardous Categories 2: Not reported

Violations Active Permits:

 Permit Number:
 112127

 Update Date:
 11/02/2012

 Inspection Date:
 12/01/2008

 Violation Code:
 6HV0207

Violation: FIRE/EXPLOSION/RELEASE NOT MINIMIZED

Violation Citation: Facility not maintained &/operated to minimize possibility of fire,

explosion or release. CCR 66265.31

Direction Distance

**EDR ID Number** Elevation Site Database(s) **EPA ID Number** 

## **WESELOH CHEVROLET (Continued)**

1000205270

Activity: **ACTIVE** 

Permit Number: 112127 Update Date: 11/02/2012 Inspection Date: 12/01/2008 Violation Code: 6HV0235

WASTE NOT ACCUMULATED IN CONTAINER/TANK Violation: Violation Citation: Did not accumulate waste in container or tank. 66262.34(a)(1)

Activity: **ACTIVE** 

Permit Number: 112127 11/02/2012 Update Date: Inspection Date: 12/01/2008 Violation Code: 6HV1601

HAZWASTE TANKS W/O P.E. ASSESSMENT Violation:

Violation Citation: Failed to obtain a P.E. assessment for hazardous waste tank system.

66265.191(a) or 66265.192(a)

Activity: **ACTIVE** 

Permit Number: 112127 Update Date: 11/02/2012 Inspection Date: 07/07/2003 Violation Code: 6HV0201

Violation: WASTE CONTAINER NOT CLOSED

Violation Citation: Hazardous waste containers are not kept closed while in storage. CCR

66265.173(a)

Activity: **ACTIVE** 

Permit Number: 112127 Update Date: 11/02/2012 Inspection Date: 07/07/2003 Violation Code: 6HV0202

Violation: WASTE CONTAINER W/O LABELS

Violation Citation: Hazardous waste containers &/or tanks are missing labels, accumulation

date and/or are improperly labeled. CCR 66262.34(a)(2);

66262.34(a)(3) & 66262.34(f)

Activity: **ACTIVE** 

Permit Number: 112127 Update Date: 11/02/2012 Inspection Date: 07/07/2003 Violation Code: 6HV0210

Violation: DID NOT CLEAN SPILL TO FLOOR

Violation Citation: Failure to clean up hazardous waste off of floor surface. 66262.10b

**ACTIVE** Activity:

Permit Number: 112127 Update Date: 11/02/2012 Inspection Date: 07/07/2003 Violation Code: 6HV0214

WASTE OIL CONTAMINATED Violation:

Violation Citation: Generator of waste oil has improperly contaminated the waste oil with

other hazardous wastes. HSC 25250.7

Activity: **ACTIVE** 

Permit Number: 112127 Update Date: 11/02/2012

Direction Distance

**EDR ID Number** Elevation Site Database(s) **EPA ID Number** 

#### **WESELOH CHEVROLET (Continued)**

1000205270

Inspection Date: 07/07/2003 6HV1601 Violation Code:

HAZWASTE TANKS W/O P.E. ASSESSMENT Violation:

Violation Citation: Failed to obtain a P.E. assessment for hazardous waste tank system.

66265.191(a) or 66265.192(a)

Activity: **ACTIVE** 

Permit Number: 112127 Update Date: 11/02/2012 Inspection Date: 07/07/2003 Violation Code: 6HV1604

2ND. CONTAINMENT NOT KEPT EMPTY Violation:

Violation Citation: Secondary containment not kept empty. 66265.196(b)(c), 66265.194(c)

Activity:

Permit Number: 112127 Update Date: 11/02/2012 Inspection Date: 07/07/2003 Violation Code: 6HV1605

NO DAILY TANK INSPECTION/LOG Violation:

Violation Citation: Failed to inspect and/or document daily HW tank system inspections.

66265.195 (c)

**ACTIVE** Activity:

UST:

**UST Name:** UNDERGROUND TANK 112127 T001

Last Update: 2012-11-02 14:17:38

Permit Number: 112127 UNKNOWN Tank Type: 2 Additional Id:

Capacity Gallons: 500

**UST Contents: REGULAR UNLEADED** Other Content Info: REGULAR UNLEADED

Reg Status: **REMOVED** 

Remove Close Date: 1989-03-03 00:00:00

Year Installed: Not reported Pipe Type: Not reported Delivery System: Not reported

Monitor Code: 05

SW TANK DW PIPE W/ POS SHUTOFF-ALARM ON LLD W/ SIRS:SIR ANALY **UST Monitor Method:** 

MONTHLY, TANK TEST BIENNIALLY, PIPE TEST ANN 0.1 G/HR OR MO 0.2 G/HR

**UST Name:** UNDERGROUND TANK 112127 T002

Last Update: 2012-11-02 14:17:38

Permit Number: 112127 UNKNOWN Tank Type:

Additional Id: Capacity Gallons: 500

**UST Contents: REGULAR UNLEADED** Other Content Info: **REGULAR UNLEADED** 

Reg Status: **REMOVED** Remove Close Date: 1989-03-03 00:00:00

Year Installed: Not reported Pipe Type: Not reported Delivery System: Not reported

Monitor Code:

SW TANK DW PIPE W/ POS SHUTOFF-ALARM ON LLD W/ SIRS:SIR ANALY **UST Monitor Method:** 

Direction Distance

**EDR ID Number** Elevation Site Database(s) **EPA ID Number** 

#### **WESELOH CHEVROLET (Continued)**

1000205270

MONTHLY, TANK TEST BIENNIALLY, PIPE TEST ANN 0.1 G/HR OR MO 0.2 G/HR

**UST Name:** UNDERGROUND TANK 112127 T003

Last Update: 2012-11-02 14:17:38

Permit Number: 112127 Tank Type: **UNKNOWN** 

Additional Id: 3 Capacity Gallons: 500 **UST Contents:** Not reported Other Content Info: WASTE OIL REMOVED Reg Status:

Remove Close Date: 1986-11-08 00:00:00

Year Installed: Not reported Pipe Type: Not reported Delivery System: Not reported

Monitor Code:

**UST Monitor Method:** NO MONITORING ALTERNATIVE SELECTED. VERIFY AND ENTER MONITORING

ALTERNATIVE DURING INSPECTION.

**UST Name:** UNDERGROUND TANK 112127 T004

Last Update: 2012-11-02 14:17:38

Permit Number: 112127 Tank Type: DOUBLE WALL Additional Id: 4/AT5137

Capacity Gallons: 2000

**UST Contents: REGULAR UNLEADED** Other Content Info: **REGULAR UNLEADED** 

Reg Status: **REMOVED** 

Remove Close Date: 2005-06-16 00:00:00 1989-01-01 00:00:00 Year Installed: Pipe Type: DOUBLE WALL Delivery System: SUCTION

Monitor Code:

DW TANK DW SUCTION AND/ OR GRAVITY PIPING WITH INTERSTITIAL **UST Monitor Method:** 

MONITORS: INTERSTITIAL.

**CERS HAZ WASTE:** 

WESELOH CHEVROLET COMPANY Name:

Address: 5335 PASEO DEL NORTE City,State,Zip: CARLSBAD, CA 92008

Site ID: 170885 CERS ID: 10363774

Hazardous Waste Generator **CERS** Description:

SWEEPS UST:

WESELOH CHEVROLET COMPANY Name:

Address: 5335 PASEO DEL NORTE

**CARLSBAD** City: Status: Active Comp Number: 12127 Number: Board Of Equalization: 44-022521 Referral Date: Not reported

Action Date: 06-26-92 Created Date: 02-29-88

Direction Distance

Elevation Site Database(s) EPA ID Number

## WESELOH CHEVROLET (Continued)

1000205270

**EDR ID Number** 

Owner Tank Id: Not reported

SWRCB Tank ld: 37-000-012127-000004

Tank Status: A
Capacity: 2000
Active Date: Not reported
Tank Use: M.V. FUEL

STG: F

Content: REG UNLEADED

Number Of Tanks:

Name: WESELOH CHEVROLET COMPANY

Address: 5335 PASEO DEL NORTE

CARLSBAD City: Status: Not reported Comp Number: 12127 Number: Not reported Board Of Equalization: 44-022521 Not reported Referral Date: Action Date: Not reported Not reported Created Date: Owner Tank Id: Not reported

SWRCB Tank ld: 37-000-012127-000001

Tank Status: Not reported

Capacity: 500

Active Date: Not reported
Tank Use: M.V. FUEL
STG: PRODUCT
Content: REG UNLEADED

Number Of Tanks: 3

Name: WESELOH CHEVROLET COMPANY

Address: 5335 PASEO DEL NORTE

City: **CARLSBAD** Status: Not reported 12127 Comp Number: Number: Not reported Board Of Equalization: 44-022521 Referral Date: Not reported Action Date: Not reported Created Date: Not reported Not reported Owner Tank Id:

SWRCB Tank Id: 37-000-012127-000002

Tank Status: Not reported

Capacity: 500

Active Date: Not reported
Tank Use: M.V. FUEL
STG: PRODUCT
Content: REG UNLEADED
Number Of Tanks: Not reported

Name: WESELOH CHEVROLET COMPANY

Address: 5335 PASEO DEL NORTE

City: CARLSBAD
Status: Not reported
Comp Number: 12127
Number: Not reported
Board Of Equalization: 44-022521

Direction Distance

Elevation Site Database(s) **EPA ID Number** 

## **WESELOH CHEVROLET (Continued)**

1000205270

**EDR ID Number** 

Referral Date: Not reported Action Date: Not reported Not reported Created Date: Owner Tank Id: Not reported

37-000-012127-000003 SWRCB Tank Id:

Not reported Tank Status:

Capacity: 500

Active Date: Not reported Tank Use: **PETROLEUM** STG: WASTE Not reported Content: Number Of Tanks: Not reported

CERS TANKS:

WESELOH CHEVROLET COMPANY Name:

Address: 5335 PASEO DEL NORTE City, State, Zip: CARLSBAD, CA 92008

Site ID: 170885 CERS ID: 10363774

**CERS** Description: Aboveground Petroleum Storage

RCRA NonGen / NLR:

Date form received by agency: 1987-07-03 00:00:00.0

Facility name: WESELOH CHEVROLET CO A CORP

Facility address: 5335 PASEO DEL NORTE CARLSBAD, CA 92008-0000

EPA ID: CAD981982135

Contact: MIKE SMITH

Contact address: 5335 PASEO DEL NORTE

CARLSBAD, CA 92008

Contact country: Not reported Contact telephone: 760-496-0412

Contact email: MIKESMITH@WESELOH.COM

EPA Region:

Land type: Facility is not located on Indian land. Additional information is not known.

Classification: Non-Generator

Description: Handler: Non-Generators do not presently generate hazardous waste

Owner/Operator Summary:

MICHAEL C WESELOH Owner/operator name: Owner/operator address: 5335 PASEO DEL NORTE

CARLSBAD, CA 92008

Owner/operator country: Not reported Owner/operator telephone: 760-438-1001 Owner/operator email: Not reported Owner/operator fax: Not reported Owner/operator extension: Not reported Legal status: Other Owner/Operator Type: Owner Owner/Op start date: Not reported Owner/Op end date: Not reported

Owner/operator name: MIKE SMITH

Owner/operator address: 5335 PASEO DEL NORTE

CARLSBAD, CA 92008

Owner/operator country: Not reported

Direction Distance Elevation

Site Database(s) EPA ID Number

#### **WESELOH CHEVROLET (Continued)**

1000205270

**EDR ID Number** 

Owner/operator telephone: 760-496-0412 Owner/operator email: Not reported Not reported Owner/operator fax: Owner/operator extension: Not reported Legal status: Other Owner/Operator Type: Operator Owner/Op start date: Not reported Owner/Op end date: Not reported

Owner/operator name: CHARLES B WESELOH

Owner/operator address: NOT REQUIRED

NOT REQUIRED, ME 99999

Owner/operator country: Not reported Owner/operator telephone: 415-555-1212 Owner/operator email: Not reported Owner/operator fax: Not reported Not reported Owner/operator extension: Legal status: Private Owner/Operator Type: Owner Owner/Op start date: Not reported Owner/Op end date: Not reported

#### Handler Activities Summary:

U.S. importer of hazardous waste: No Mixed waste (haz. and radioactive): No Recycler of hazardous waste: Yes Transporter of hazardous waste: Yes Treater, storer or disposer of HW: Yes Underground injection activity: No On-site burner exemption: No Furnace exemption: Nο Used oil fuel burner: No Used oil processor: No User oil refiner: No Used oil fuel marketer to burner: No Used oil Specification marketer: No Used oil transfer facility: No Used oil transporter: No

# Historical Generators:

Date form received by agency: 1987-04-20 00:00:00.0
Site name: WESELOH CHEVROLET
Classification: Large Quantity Generator

# Facility Has Received Notices of Violations:

Regulation violated: Not reported
Area of violation: Generators - General

Date violation determined: 2003-07-07 00:00:00.0 Date achieved compliance: 2003-10-07 00:00:00.0

Violation lead agency: State

Enforcement action: COMPLIANCE EVALUATION INSPECTION ON-SITE

Enforcement action date:
Enf. disposition status:
Enf. disp. status date:
Enforcement lead agency:
Proposed penalty amount:
Not reported
Not reported
Not reported

Direction Distance Elevation

nce EDR ID Number ation Site Database(s) EPA ID Number

#### **WESELOH CHEVROLET (Continued)**

1000205270

Final penalty amount: Not reported Paid penalty amount: Not reported

Regulation violated: FR - 262.10-12.A
Area of violation: Generators - General
Date violation determined: 1993-11-04 00:00:00.0
Date achieved compliance: 1998-11-04 00:00:00.0

Violation lead agency: State

Enforcement action: COMPLIANCE EVALUATION INSPECTION ON-SITE

Enforcement action date: Not reported Enf. disposition status: Not reported Enf. disp. status date: Not reported Enforcement lead agency: Not reported Proposed penalty amount: Not reported Final penalty amount: Not reported Paid penalty amount: Not reported

Regulation violated: FR - 262.10-12.A
Area of violation: Generators - General
Date violation determined: 1992-08-10 00:00:00.0
Date achieved compliance: 1993-11-04 00:00:00.0

Violation lead agency: State

Enforcement action: COMPLIANCE EVALUATION INSPECTION ON-SITE

Enforcement action date:
Enf. disposition status:
Enf. disp. status date:
Enforcement lead agency:
Proposed penalty amount:
Final penalty amount:
Paid penalty amount:
Not reported
Not reported
Not reported
Not reported
Not reported

Regulation violated: FR - 262.10-12.A
Area of violation: Generators - General
Date violation determined: 1990-11-04 00:00:00.0
Date achieved compliance: 1995-11-04 00:00:00.0

Violation lead agency: State

Enforcement action: COMPLIANCE EVALUATION INSPECTION ON-SITE

Enforcement action date: Not reported Enf. disposition status: Not reported Enf. disp. status date: Not reported Enforcement lead agency: Not reported Proposed penalty amount: Not reported Paid penalty amount: Not reported Not reported Not reported Not reported

Regulation violated: FR - 262.10-12.A
Area of violation: Generators - General
Date violation determined: 1990-08-23 00:00:00.0
Date achieved compliance: 1992-08-10 00:00:00.0

Violation lead agency: State

Enforcement action: COMPLIANCE EVALUATION INSPECTION ON-SITE

Enforcement action date: Not reported Enf. disposition status: Not reported Enf. disp. status date: Not reported Enforcement lead agency: Proposed penalty amount: Not reported Final penalty amount: Not reported

Direction Distance

**EDR ID Number** Elevation Site Database(s) **EPA ID Number** 

## **WESELOH CHEVROLET (Continued)**

1000205270

Paid penalty amount:

Not reported

FINDS:

Registry ID: 110002763858

Environmental Interest/Information System

California Hazardous Waste Tracking System - Datamart (HWTS-DATAMART) provides California with information on hazardous waste shipments for generators, transporters, and treatment, storage, and disposal

HAZARDOUS AIR POLLUTANT MAJOR

RCRAInfo is a national information system that supports the Resource Conservation and Recovery Act (RCRA) program through the tracking of events and activities related to facilities that generate, transport, and treat, store, or dispose of hazardous waste. RCRAInfo allows RCRA program staff to track the notification, permit, compliance, and corrective action activities required under RCRA.

STATE MASTER

Click this hyperlink while viewing on your computer to access additional FINDS: detail in the EDR Site Report.

ECHO:

Envid: 1000205270 Registry ID: 110002763858

DFR URL: http://echo.epa.gov/detailed-facility-report?fid=110002763858

EMI:

WESELOH CHEVROLET Name: Address: 5335 PASEO DEL NORTE City, State, Zip: CARLSBAD, CA 92008

Year: 1999 County Code: 37 Air Basin: SD Facility ID: 3751 Air District Name: SD SIC Code: 7532

SAN DIEGO COUNTY APCD Air District Name:

Community Health Air Pollution Info System: Not reported Consolidated Emission Reporting Rule: Not reported

Total Organic Hydrocarbon Gases Tons/Yr: Reactive Organic Gases Tons/Yr: Carbon Monoxide Emissions Tons/Yr: 0 NOX - Oxides of Nitrogen Tons/Yr: 0 SOX - Oxides of Sulphur Tons/Yr: 0 Particulate Matter Tons/Yr: 0 Part. Matter 10 Micrometers and Smllr Tons/Yr:0

Name: WESELOH CHEVROLET Address: 5335 PASEO DEL NORTE City, State, Zip: CARLSBAD, CA 92008

2000 Year: County Code: 37 Air Basin: SD Facility ID: 3751 Air District Name: SD

Direction Distance

**EDR ID Number** Elevation Site Database(s) **EPA ID Number** 

## **WESELOH CHEVROLET (Continued)**

1000205270

SIC Code: 7532

SAN DIEGO COUNTY APCD Air District Name:

Community Health Air Pollution Info System: Not reported Consolidated Emission Reporting Rule: Not reported

Total Organic Hydrocarbon Gases Tons/Yr: Reactive Organic Gases Tons/Yr: Carbon Monoxide Emissions Tons/Yr: 0 NOX - Oxides of Nitrogen Tons/Yr: 0 SOX - Oxides of Sulphur Tons/Yr: 0 Particulate Matter Tons/Yr: 0 Part. Matter 10 Micrometers and Smllr Tons/Yr:0

WESELOH CHEVROLET Name: Address: 5335 PASEO DEL NORTE City, State, Zip: CARLSBAD, CA 92008

Year: 2001 County Code: 37 Air Basin: SD Facility ID: 3751 Air District Name: SD SIC Code: 7532

SAN DIEGO COUNTY APCD Air District Name:

Community Health Air Pollution Info System: Not reported Consolidated Emission Reporting Rule: Not reported

Total Organic Hydrocarbon Gases Tons/Yr: Reactive Organic Gases Tons/Yr: 1 Carbon Monoxide Emissions Tons/Yr: 0 NOX - Oxides of Nitrogen Tons/Yr: 0 SOX - Oxides of Sulphur Tons/Yr: 0 Particulate Matter Tons/Yr: 0 Part. Matter 10 Micrometers and Smllr Tons/Yr:0

WESELOH CHEVROLET Name: Address: 5335 PASEO DEL NORTE CARLSBAD, CA 92008 City, State, Zip:

2002 Year: County Code: 37 Air Basin: SD Facility ID: 3751 Air District Name: SD SIC Code: 7532

SAN DIEGO COUNTY APCD Air District Name:

Community Health Air Pollution Info System: Not reported Consolidated Emission Reporting Rule: Not reported

Total Organic Hydrocarbon Gases Tons/Yr: Reactive Organic Gases Tons/Yr: 1 Carbon Monoxide Emissions Tons/Yr: 0 NOX - Oxides of Nitrogen Tons/Yr: 0 SOX - Oxides of Sulphur Tons/Yr: 0 Particulate Matter Tons/Yr: 0 Part. Matter 10 Micrometers and Smllr Tons/Yr:0

WESELOH CHEVROLET Name: Address: 5335 PASEO DEL NORTE City, State, Zip: CARLSBAD, CA 92008

2003 Year: County Code: 37

Direction Distance

**EDR ID Number** Elevation Site Database(s) **EPA ID Number** 

#### **WESELOH CHEVROLET (Continued)**

1000205270

Air Basin: SD 3751 Facility ID: Air District Name: SD SIC Code: 7532

SAN DIEGO COUNTY APCD Air District Name:

Community Health Air Pollution Info System: Not reported Consolidated Emission Reporting Rule: Not reported

Total Organic Hydrocarbon Gases Tons/Yr: Reactive Organic Gases Tons/Yr: 1 Carbon Monoxide Emissions Tons/Yr: 0 0 NOX - Oxides of Nitrogen Tons/Yr: SOX - Oxides of Sulphur Tons/Yr: 0 Particulate Matter Tons/Yr: 0 Part. Matter 10 Micrometers and Smllr Tons/Yr:0

WESELOH CHEVROLET Name: 5335 PASEO DEL NORTE Address: City, State, Zip: CARLSBAD, CA 92008

Year: 2004 County Code: 37 Air Basin: SD Facility ID: 3751 Air District Name: SD SIC Code: 7532

SAN DIEGO COUNTY APCD Air District Name:

Community Health Air Pollution Info System: Not reported Consolidated Emission Reporting Rule: Not reported Total Organic Hydrocarbon Gases Tons/Yr: 1.14579781 Reactive Organic Gases Tons/Yr: 1.05678 Carbon Monoxide Emissions Tons/Yr: 0 NOX - Oxides of Nitrogen Tons/Yr: 0

SOX - Oxides of Sulphur Tons/Yr: 0 Particulate Matter Tons/Yr: Part. Matter 10 Micrometers and Smllr Tons/Yr:0

WESELOH CHEVROLET Name: Address: 5335 PASEO DEL NORTE City, State, Zip: CARLSBAD, CA 92008

Year: 2005 County Code: 37 Air Basin: SD Facility ID: 3751 Air District Name: SD SIC Code: 7532

SAN DIEGO COUNTY APCD Air District Name:

Community Health Air Pollution Info System: Not reported Consolidated Emission Reporting Rule: Not reported Total Organic Hydrocarbon Gases Tons/Yr: 1.14579781 Reactive Organic Gases Tons/Yr: 1.05678 Carbon Monoxide Emissions Tons/Yr: 0 NOX - Oxides of Nitrogen Tons/Yr: 0

SOX - Oxides of Sulphur Tons/Yr: 0 Particulate Matter Tons/Yr: Part. Matter 10 Micrometers and Smllr Tons/Yr:0

Name: WESELOH CHEVROLET Address: 5335 PASEO DEL NORTE

Direction Distance

**EDR ID Number** Elevation Site Database(s) **EPA ID Number** 

Not reported

## **WESELOH CHEVROLET (Continued)**

1000205270

City, State, Zip: CARLSBAD, CA 92008

2006 Year: County Code: 37 Air Basin: SD Facility ID: 3751 Air District Name: SD SIC Code: 7532

Community Health Air Pollution Info System:

SAN DIEGO COUNTY APCD Air District Name:

Consolidated Emission Reporting Rule: Not reported Total Organic Hydrocarbon Gases Tons/Yr: 1.59 Reactive Organic Gases Tons/Yr: 1.5 Carbon Monoxide Emissions Tons/Yr: 0 NOX - Oxides of Nitrogen Tons/Yr: 0 SOX - Oxides of Sulphur Tons/Yr: 0 Particulate Matter Tons/Yr: 0 Part. Matter 10 Micrometers and Smllr Tons/Yr:0

Name: WESELOH CHEVROLET 5335 PASEO DEL NORTE Address: City, State, Zip: CARLSBAD, CA 93648

Year: 2007 County Code: 37 Air Basin: SD Facility ID: 3751 Air District Name: SD SIC Code: 7532

Air District Name: SAN DIEGO COUNTY APCD

Community Health Air Pollution Info System: Not reported Consolidated Emission Reporting Rule: Not reported Total Organic Hydrocarbon Gases Tons/Yr: 1.59 Reactive Organic Gases Tons/Yr: 1.5 Carbon Monoxide Emissions Tons/Yr: 0 NOX - Oxides of Nitrogen Tons/Yr: 0 SOX - Oxides of Sulphur Tons/Yr: 0 Particulate Matter Tons/Yr: n Part. Matter 10 Micrometers and Smllr Tons/Yr:0

WESELOH CHEVROLET Name: Address: 5335 PASEO DEL NORTE City,State,Zip: CARLSBAD, CA 92008

2008 Year: County Code: 37 SD Air Basin: Facility ID: 3751 Air District Name: SD SIC Code: 7532

SAN DIEGO COUNTY APCD Air District Name:

Community Health Air Pollution Info System: Not reported Consolidated Emission Reporting Rule: Not reported Total Organic Hydrocarbon Gases Tons/Yr: 1.59 Reactive Organic Gases Tons/Yr: 1.5 0

Carbon Monoxide Emissions Tons/Yr: NOX - Oxides of Nitrogen Tons/Yr: 0 SOX - Oxides of Sulphur Tons/Yr: 0 Particulate Matter Tons/Yr: Part. Matter 10 Micrometers and Smllr Tons/Yr:0

Direction Distance

**EDR ID Number** Elevation Site Database(s) **EPA ID Number** 

#### **WESELOH CHEVROLET (Continued)**

1000205270

Name: WESELOH CHEVROLET 5335 PASEO DEL NORTE Address: CARLSBAD, CA 92008 City,State,Zip:

Year: 2009 County Code: 37 SD Air Basin: Facility ID: 3751 Air District Name: SD SIC Code:

Air District Name: SAN DIEGO COUNTY APCD

Not reported Community Health Air Pollution Info System: Consolidated Emission Reporting Rule: Not reported

Total Organic Hydrocarbon Gases Tons/Yr: 1.5900000000000001

Reactive Organic Gases Tons/Yr: 1.5 Carbon Monoxide Emissions Tons/Yr: 0 NOX - Oxides of Nitrogen Tons/Yr: 0 SOX - Oxides of Sulphur Tons/Yr: 0 Particulate Matter Tons/Yr: 0 Part. Matter 10 Micrometers and Smllr Tons/Yr:0

Name: WESELOH CHEVROLET Address: 5335 PASEO DEL NORTE City, State, Zip: CARLSBAD, CA 92008

Year: 2010 County Code: 37 Air Basin: SD Facility ID: 3751 Air District Name: SD SIC Code: 7532

SAN DIEGO COUNTY APCD Air District Name:

Community Health Air Pollution Info System: Not reported Consolidated Emission Reporting Rule: Not reported

Total Organic Hydrocarbon Gases Tons/Yr: 1.5900000000000001

Reactive Organic Gases Tons/Yr: 1.5 Carbon Monoxide Emissions Tons/Yr: 0 NOX - Oxides of Nitrogen Tons/Yr: 0 SOX - Oxides of Sulphur Tons/Yr: 0 Particulate Matter Tons/Yr: 0 Part. Matter 10 Micrometers and Smllr Tons/Yr:0

Name: WESELOH CHEVROLET 5335 PASEO DEL NORTE Address: City, State, Zip: CARLSBAD, CA 92008

Year: 2011 County Code: 37 SD Air Basin: Facility ID: 3751 Air District Name: SD SIC Code: 7532

Air District Name: SAN DIEGO COUNTY APCD

Community Health Air Pollution Info System: Not reported Consolidated Emission Reporting Rule: Not reported Total Organic Hydrocarbon Gases Tons/Yr: 1.59 Reactive Organic Gases Tons/Yr: 1.5 Carbon Monoxide Emissions Tons/Yr: 0 NOX - Oxides of Nitrogen Tons/Yr: 0 SOX - Oxides of Sulphur Tons/Yr: 0

Direction Distance

Elevation Site Database(s) EPA ID Number

## WESELOH CHEVROLET (Continued)

1000205270

**EDR ID Number** 

Particulate Matter Tons/Yr: 0
Part. Matter 10 Micrometers and Smllr Tons/Yr:0

Name:WESELOH CHEVROLETAddress:5335 PASEO DEL NORTECity,State,Zip:CARLSBAD, CA 92008

 Year:
 2012

 County Code:
 37

 Air Basin:
 SD

 Facility ID:
 3751

 Air District Name:
 SD

 SIC Code:
 7532

Air District Name: SAN DIEGO COUNTY APCD Community Health Air Pollution Info System: Not reported

Consolidated Emission Reporting Rule:

Total Organic Hydrocarbon Gases Tons/Yr:

Reactive Organic Gases Tons/Yr:

Carbon Monoxide Emissions Tons/Yr:

NOX - Oxides of Nitrogen Tons/Yr:

SOX - Oxides of Sulphur Tons/Yr:

Particulate Matter Tons/Yr:

O

Part. Matter 10 Micrometers and Smllr Tons/Yr:0

Name:WESELOH CHEVROLETAddress:5335 PASEO DEL NORTECity,State,Zip:CARLSBAD, CA 92008

 Year:
 2013

 County Code:
 37

 Air Basin:
 SD

 Facility ID:
 3751

 Air District Name:
 SD

 SIC Code:
 7532

Air District Name: SAN DIEGO COUNTY APCD

Community Health Air Pollution Info System: Not reported Consolidated Emission Reporting Rule: Not reported Total Organic Hydrocarbon Gases Tons/Yr: 1.59 Reactive Organic Gases Tons/Yr: 1.5 Carbon Monoxide Emissions Tons/Yr: 0 NOX - Oxides of Nitrogen Tons/Yr: 0 0 SOX - Oxides of Sulphur Tons/Yr: Particulate Matter Tons/Yr: 0 Part. Matter 10 Micrometers and Smllr Tons/Yr:0

Name:WESELOH CHEVROLETAddress:5335 PASEO DEL NORTECity,State,Zip:CARLSBAD, CA 92008

 Year:
 2014

 County Code:
 37

 Air Basin:
 SD

 Facility ID:
 3751

 Air District Name:
 SD

 SIC Code:
 7532

Air District Name: SAN DIEGO COUNTY APCD

Community Health Air Pollution Info System: Not reported Consolidated Emission Reporting Rule: Not reported Total Organic Hydrocarbon Gases Tons/Yr: 1.59
Reactive Organic Gases Tons/Yr: 1.5

Direction Distance

**EDR ID Number** Elevation Site Database(s) **EPA ID Number** 

#### **WESELOH CHEVROLET (Continued)**

1000205270

Carbon Monoxide Emissions Tons/Yr: 0 0 NOX - Oxides of Nitrogen Tons/Yr: SOX - Oxides of Sulphur Tons/Yr: 0 Particulate Matter Tons/Yr: Part. Matter 10 Micrometers and Smllr Tons/Yr:0

WESELOH CHEVROLET Name: Address: 5335 PASEO DEL NORTE CARLSBAD, CA 92008 City, State, Zip:

Year: 2015 County Code: 37 Air Basin: SD Facility ID: 3751 Air District Name: SD SIC Code: 7532

Air District Name: SAN DIEGO COUNTY APCD

Community Health Air Pollution Info System: Not reported Consolidated Emission Reporting Rule: Not reported Total Organic Hydrocarbon Gases Tons/Yr: 1.59 Reactive Organic Gases Tons/Yr: 1.5 Carbon Monoxide Emissions Tons/Yr: 0

NOX - Oxides of Nitrogen Tons/Yr: 0 SOX - Oxides of Sulphur Tons/Yr: 0 Particulate Matter Tons/Yr: Part. Matter 10 Micrometers and Smllr Tons/Yr:0

Name: WESELOH CHEVROLET Address: 5335 PASEO DEL NORTE City, State, Zip: CARLSBAD, CA 92008

2016 Year: County Code: 37 Air Basin: SD Facility ID: 3751 Air District Name: SD SIC Code: 7532

SAN DIEGO COUNTY APCD Air District Name:

Community Health Air Pollution Info System: Not reported Consolidated Emission Reporting Rule: Not reported Total Organic Hydrocarbon Gases Tons/Yr: 1.59 Reactive Organic Gases Tons/Yr: 1.5

Carbon Monoxide Emissions Tons/Yr: Not reported NOX - Oxides of Nitrogen Tons/Yr: Not reported SOX - Oxides of Sulphur Tons/Yr: Not reported Particulate Matter Tons/Yr: Not reported Part. Matter 10 Micrometers and Smllr Tons/Yr:Not reported

Name: WESELOH CHEVROLET Address: 5335 PASEO DEL NORTE City, State, Zip: CARLSBAD, CA 92008

2017 Year: County Code: 37 Air Basin: SD Facility ID: 3751 Air District Name: SD SIC Code: 7532

SAN DIEGO COUNTY APCD Air District Name:

Community Health Air Pollution Info System: Not reported

Direction Distance

**EDR ID Number** Elevation Site Database(s) **EPA ID Number** 

#### **WESELOH CHEVROLET (Continued)**

1000205270

Consolidated Emission Reporting Rule: Not reported Total Organic Hydrocarbon Gases Tons/Yr: 1.59 Reactive Organic Gases Tons/Yr: 1.5

Carbon Monoxide Emissions Tons/Yr: Not reported NOX - Oxides of Nitrogen Tons/Yr: Not reported SOX - Oxides of Sulphur Tons/Yr: Not reported Particulate Matter Tons/Yr: Not reported Part. Matter 10 Micrometers and Smllr Tons/Yr:Not reported

#### HIST CORTESE:

edr\_fname: WESELOH CHEVROLET edr\_fadd1: 5335 PASEO DEL NORTE City,State,Zip: CARLSBAD, CA 92008

Region: CORTESE Facility County Code: 37 LTNKA Reg By: Reg Id: 9UT1183

#### NOTIFY 65:

Date Reported: Not reported Staff Initials: Not reported Board File Number: Not reported Facility Type: Not reported Discharge Date: Not reported Issue Date: Not reported Incident Description: Not reported

#### SAN DIEGO CO LOP:

WESELOH CHEVROLET COMPANY Name:

Address: 5335 PASEO DEL NORTE City, State, Zip: CARLSBAD, CA 92008 Record ID: DEH1989-LSAM-H12127-001

Record Status: Completed 01/17/1989 Opened Date: Parcel Number: 211-060-10-00

Case Type: LOP - Local Oversight Program Historical Name: WESELOH CHEVROLET

SWRCB Global ID: T0607300152 Funding: S - LOP State Fund Lead Agency: DEH/SAM

Lead Agency Date: 03/02/1989 Census Tract: 221.00 Community: Carlsbad Jurisdiction: **CARLSBAD** Watershed Basin Number: 904.31 Water Purveyor: CARLSBAD Fire Agency: **CARLSBAD** Latitude: 33.1337422 Longitude: -117.3274194 X MapCoord: 6231813.110 Y MapCoord: 1994042.844

## CERS:

Name: WESELOH CHEVROLET COMPANY

Address: 5335 PASEO DEL NORTE

Direction Distance

Elevation Site Database(s) EPA ID Number

## WESELOH CHEVROLET (Continued)

1000205270

**EDR ID Number** 

City, State, Zip: CARLSBAD, CA 92008

Site ID: 170885 CERS ID: 10363774

CERS Description: Chemical Storage Facilities

Violations:

Site ID: 170885

Site Name: WESELOH CHEVROLET COMPANY

Violation Date: 03-16-2018

Citation: HSC 6.5 Multiple - California Health and Safety Code, Chapter 6.5,

Section(s) Multiple

Violation Description: Hazardous Waste Generator Program - Operations/Maintenance - General

Violation Notes: Returned to compliance on 03/22/2018. Inspection Sequence

ID:5894635; Violation: HMD0235 Generator did not accumulate hazardous

waste in a container or tank. 22 CCR 66262.34(a)(1)(A)

Violation Division: San Diego County Department of Env Health

Violation Program: HW
Violation Source: CERS

Site ID: 170885

Site Name: WESELOH CHEVROLET COMPANY

Violation Date: 04-29-2016

Citation: 22 CCR 12 66262.34(a) - California Code of Regulations, Title 22,

Chapter 12, Section(s) 66262.34(a)

Violation Description: Failure to obtain a permit or grant of interim status to accumulate

hazardous waste longer than 90 days.

Violation Notes: Returned to compliance on 05/10/2016. Inspection Sequence ID:5415364

Violation Division: San Diego County Department of Env Health

Violation Program: HW
Violation Source: CERS

Site ID: 170885

Site Name: WESELOH CHEVROLET COMPANY

Violation Date: 03-16-2018

Citation: 22 CCR 12 66262.40(a) - California Code of Regulations, Title 22,

Chapter 12, Section(s) 66262.40(a)

Violation Description: Failure to keep a copy of each properly signed manifest for at least

three years from the date the waste was accepted by the initial transporter. The manifest signed at the time the waste was accepted for transport shall be kept until receiving a signed copy from the

designated facility which received the waste.

Violation Notes: Returned to compliance on 04/02/2018. Inspection Sequence ID:5894635

Violation Division: San Diego County Department of Env Health

Violation Program: HW
Violation Source: CERS

Site ID: 170885

Site Name: WESELOH CHEVROLET COMPANY

Violation Date: 04-07-2014

Citation: 22 CCR 15 66265.52 - California Code of Regulations, Title 22, Chapter

15, Section(s) 66265.52

Violation Description: Failure to include all of the following in the Contingency Plan: 1) A

description of actions the facility personnel shall take response to fires, explosions, or any unplanned sudden or non-sudden release of hazardous waste or hazardous waste constituents to air, soil, or surface water at the facility; 2) The plan shall describe arrangements agreed to by local police departments, fire departments, hospitals, contractors, and State and local emergency response teams to

Direction Distance Elevation

Site Database(s) EPA ID Number

#### **WESELOH CHEVROLET (Continued)**

1000205270

**EDR ID Number** 

coordinate emergency services; 3) The plan shall list names, addresses, and phone numbers (office and home) of all persons qualified to act as emergency coordinator and this list shall be kept up to date. Where more than one person is listed, one shall be named as primary emergency coordinator and others shall be listed in the order in which they will assume responsibility as alternates; 4) The plan shall include a list of all emergency equipment at the facility (such as fire extinguishing systems, spill control equipment, communications and alarm systems (internal and external), and decontamination equipment), where this equipment is required. This list shall be kept up to date. In addition, the plan shall include the location and a physical description of each item on the list, and a brief outline of its capabilities; 5) The plan shall include an evacuation plan for facility personnel where there is a possibility that evacuation could be necessary. This plan shall describe signal(s) to be used to begin evacuation, evacuation routes, and alternate evacuation routes (in cases where the primary routes could be blocked by releases of hazardous waste or fires). 6) The plan shall include the current telephone number of the California Emergency Management Agency; and 7) If the owner or operator has already prepared a Spill Prevention, Control, and Countermeasures (SPCC) or some other emergency or contingency plan, the owner or operator need only amend that plan to incorporate hazardous waste management provisions that are sufficient to comply with the re

Violation Notes: Returned to compliance on 04/07/2014. Inspection Sequence ID:4350693

Violation Division: San Diego County Department of Env Health

Violation Program: HW
Violation Source: CERS

Site ID: 170885

Site Name: WESELOH CHEVROLET COMPANY

Violation Date: 04-07-2014

Citation: 22 CCR 15 66265.173 - California Code of Regulations, Title 22,

Chapter 15, Section(s) 66265.173

Violation Description: Failure to properly close hazardous waste containers when not in

active use.

Violation Notes: Returned to compliance on 04/17/2014. Inspection Sequence ID:4350693

Violation Division: San Diego County Department of Env Health

Violation Program: HW
Violation Source: CERS

Site ID: 170885

Site Name: WESELOH CHEVROLET COMPANY

Violation Date: 03-16-2018

Citation: 22 CCR 12 66262.34(f) - California Code of Regulations, Title 22,

Chapter 12, Section(s) 66262.34(f)

Violation Description: Failure to properly label hazardous waste accumulation containers with

the following requirements: "Hazardous Waste", name and address of the generator, physical and chemical characteristics of the Hazardous

Waste, and starting accumulation date.

Violation Notes: Returned to compliance on 03/19/2018. Inspection Sequence ID:5894635

Violation Division: San Diego County Department of Env Health

Violation Program: HW
Violation Source: CERS

Site ID: 170885

Site Name: WESELOH CHEVROLET COMPANY

Direction Distance Elevation

stance EDR ID Number evation Site Database(s) EPA ID Number

#### **WESELOH CHEVROLET (Continued)**

1000205270

Violation Date: 04-07-2014

Citation: 22 CCR 12 66262.34(f) - California Code of Regulations, Title 22,

Chapter 12, Section(s) 66262.34(f)

Violation Description: Failure to properly label hazardous waste accumulation containers with

the following requirements: "Hazardous Waste", name and address of the generator, physical and chemical characteristics of the Hazardous

Waste, and starting accumulation date.

Violation Notes: Returned to compliance on 04/18/2014. Inspection Sequence ID:4350693

Violation Division: San Diego County Department of Env Health

Violation Program: HW
Violation Source: CERS

Site ID: 170885

Site Name: WESELOH CHEVROLET COMPANY

Violation Date: 04-29-2016

Citation: HSC 6.5 Multiple - California Health and Safety Code, Chapter 6.5,

Section(s) Multiple

Violation Description: Haz Waste Generator Program - Training - General

Violation Notes: Returned to compliance on 05/15/2017. Inspection Sequence

ID:5415364; Violation: HMD0414 Failed to train employees at least

annually. 22 CCR 66265.16(c)

Violation Division: San Diego County Department of Env Health

Violation Program: HW
Violation Source: CERS

Site ID: 170885

Site Name: WESELOH CHEVROLET COMPANY

Violation Date: 04-29-2016

Citation: 22 CCR 15 66265.195(a) - California Code of Regulations, Title 22,

Chapter 15, Section(s) 66265.195(a)

Violation Description: Failure of the owner or operator to conduct inspections and maintain

inspection records at the facility of the following tank equipment: 1) Overfill/spill control equipment (e.g., waste-feed cutoff systems, bypass systems, and drainage systems) to ensure that it is in good working order; 2) The aboveground portions of the tank system, if any, to detect corrosion or releases of waste; 3) Data gathered from

monitoring equipment and leak-detection equipment, (e.g., pressure and temperature gauges, monitoring wells) to ensure that the tank system is being operated according to its design; 4) The construction

materials and the area immediately surrounding the externally accessible portion of the tank system including secondary containment structures (e.g., dikes) to detect erosion or signs of releases of hazardous waste (e.g., wet spots, dead vegetation); and 5) For uncovered tanks, the level of waste in the tank, to ensure compliance

with section 66265.194(b)(3).

Violation Notes: Returned to compliance on 03/16/2018. Inspection Sequence ID:5415364

Violation Division: San Diego County Department of Env Health

Violation Program: HW
Violation Source: CERS

Site ID: 170885

Site Name: WESELOH CHEVROLET COMPANY

Violation Date: 04-07-2014

Citation: 22 CCR 16 66266.130 - California Code of Regulations, Title 22,

Chapter 16, Section(s) 66266.130

Violation Description: Failure to properly handle, manage, label, and recycle used oil and

fuel filters.

Direction Distance

Elevation Site Database(s) EPA ID Number

## WESELOH CHEVROLET (Continued)

1000205270

**EDR ID Number** 

Violation Notes: Returned to compliance on 04/08/2014. Inspection Sequence ID:4350693

Violation Division: San Diego County Department of Env Health

Violation Program: HW
Violation Source: CERS

Site ID: 170885

Site Name: WESELOH CHEVROLET COMPANY

Violation Date: 03-16-2018

Citation: 22 CCR 15 66265.195(c) - California Code of Regulations, Title 22,

Chapter 15, Section(s) 66265.195(c)

Violation Description: Failure to conduct and document inspections of hazardous waste tank

systems each operating day and retain records of those inspections at

the facility.

Violation Notes: Returned to compliance on 03/17/2018. Inspection Sequence ID:5894635

Violation Division: San Diego County Department of Env Health

Violation Program: HW
Violation Source: CERS

Site ID: 170885

Site Name: WESELOH CHEVROLET COMPANY

Violation Date: 04-29-2016

Citation: HSC 6.5 Multiple Sections - California Health and Safety Code, Chapter

6.5, Section(s) Multiple Sections

Violation Description: Haz Waste Generator Program - Operations/Maintenance - General

Violation Notes: Returned to compliance on 03/16/2018. Inspection Sequence

ID:5415364; Violation: HMD0224 Failed to mark date on empty container

larger than 5 gallons and/or manage it within one year. 22 CCR

66261.7(e),(f)

Violation Division: San Diego County Department of Env Health

Violation Program: HW
Violation Source: CERS

Site ID: 170885

Site Name: WESELOH CHEVROLET COMPANY

Violation Date: 03-16-2018

Citation: 22 CCR 11 66261.7 - California Code of Regulations, Title 22, Chapter

11, Section(s) 66261.7

Violation Description: Failure to manage empty containers greater than 5 gallons in capacity

that previously held a hazardous material/waste in accordance with 22 CCR 11 66261.7 including but not limited to the following: (e)(2)By reclaiming its scrap value onsite or shipping the container or inner

liner to a person who reclaims its scrap value; or (3) By

reconditioning or re manufacturing the container or inner liner onsite for subsequent reuse, or shipping the container or inner liner to a person who reconditions or re-manufactures the container or inner liner; or (4) By shipping the container or inner liner to a supplier or to another intermediate collection location for accumulation prior to managing the container or inner liner pursuant to subsections (e)(2) or (e)(3) of 22 CCR 11 66261.7; or (i) By shipping the container or inner liner back to the supplier for the purpose of being refilled. (f) A container or an inner liner removed from a container larger than five gallons in capacity which is managed pursuant to subsection (e) of 22 CCR 11 66261.7 shall be marked with the date it

has been emptied and shall be managed within one year of being emptied.

Violation Notes: Returned to compliance on 03/17/2018. Inspection Sequence ID:5894635

Violation Division: San Diego County Department of Env Health

Direction Distance

**EDR ID Number** Elevation Site **EPA ID Number** Database(s)

## **WESELOH CHEVROLET (Continued)**

1000205270

Violation Program: HW **CERS** Violation Source:

Site ID: 170885

Site Name: WESELOH CHEVROLET COMPANY

Violation Date: 03-16-2018

Citation: 22 CCR 15 66265.173 - California Code of Regulations, Title 22,

Chapter 15, Section(s) 66265.173

Violation Description: Failure to meet the following container management requirements: (a) A

> container holding hazardous waste must always be closed during storage, except when it is necessary to add or remove waste. (b) A container holding hazardous waste must not be opened, handled, or stored in a manner which may rupture the container or cause it to

Violation Notes: Returned to compliance on 03/22/2018. Inspection Sequence ID:5894635

Violation Division: San Diego County Department of Env Health

Violation Program: HW Violation Source: **CERS** 

170885 Site ID:

Site Name: WESELOH CHEVROLET COMPANY

Violation Date: 04-07-2014

22 CCR 15 66265.174 - California Code of Regulations. Title 22. Citation:

Chapter 15, Section(s) 66265.174

Violation Description: Failure to inspect hazardous waste storage areas at least weekly.

Returned to compliance on 04/24/2014. Inspection Sequence ID:4350693 Violation Notes:

Violation Division: San Diego County Department of Env Health

Violation Program: HW Violation Source: **CERS** 

Site ID: 170885

Site Name: WESELOH CHEVROLET COMPANY

04-07-2014 Violation Date:

HSC 6.67 Multiple - California Health and Safety Code, Chapter 6.67, Citation:

Section(s) Multiple

Haz Waste Generator Program - Operations/Maintenance - General Violation Description: Returned to compliance on 05/01/2014. Inspection Sequence Violation Notes:

ID:4350693; Violation: HMD0209 Accumulated hazardous waste more than 90

days. 25201(a) and 66262.34(a)&(c).

Violation Division: San Diego County Department of Env Health

Violation Program: HW **CERS** Violation Source:

Site ID: 170885

WESELOH CHEVROLET COMPANY Site Name:

Violation Date: 04-29-2016

Citation: HSC 6.5 Multiple Sections - California Health and Safety Code, Chapter

6.5, Section(s) Multiple Sections

Violation Description: Haz Waste Generator Program - Operations/Maintenance - General

Violation Notes: Returned to compliance on 03/16/2018. Inspection Sequence

ID:5415364; Violation: HMD0235 Did not accumulate hazardous waste in a

container or tank. 22 CCR 66262.34(a)(1)(A)

Violation Division: San Diego County Department of Env Health

Violation Program: HW Violation Source: **CERS** 

Site ID: 170885

Direction Distance

Elevation Site Database(s) EPA ID Number

## WESELOH CHEVROLET (Continued)

1000205270

**EDR ID Number** 

Site Name: WESELOH CHEVROLET COMPANY

Violation Date: 04-07-2014

Citation: HSC 6.95 25505(c) - California Health and Safety Code, Chapter 6.95,

Section(s) 25505(c)

Violation Description: Failure to review, revise, and recertify the business plan at least

once every three years.

Violation Notes: Returned to compliance on 04/21/2014.

Violation Division: San Diego County Department of Env Health

Violation Program: HMRRP Violation Source: CERS

Site ID: 170885

Site Name: WESELOH CHEVROLET COMPANY

Violation Date: 04-07-2014

Citation: 19 CCR 4 2729.5 - California Code of Regulations, Title 19, Chapter 4,

Section(s) 2729.5

Violation Description: Failure to submit inventory reports (Activities, Owner/Operator,

Hazardous Materials Descriptions and Map pages, if required.

Documentation must be resubmitted (for facilities which exceed EPCRA thresholds) or re-certified (for facilities which do not exceed EPCRA

thresholds) by March 1.

Violation Notes: Returned to compliance on 04/21/2014. Inspection Sequence ID:4350693

Violation Division: San Diego County Department of Env Health

Violation Program: HMRRP Violation Source: CERS

Evaluation:

Eval General Type: Compliance Evaluation Inspection

Eval Date: 03-16-2018

Violations Found: No

Eval Type: Routine done by local agency

Eval Notes: Inspector: Zmily Zanalee Inspection ID:5894635
Eval Division: San Diego County Department of Env Health

Eval Program: HMRRP Eval Source: CERS

Eval General Type: Compliance Evaluation Inspection

Eval Date: 04-07-2014

Violations Found: No

Eval Type: Routine done by local agency

Eval Notes: Inspector: Vue Cher Inspection ID:4350693
Eval Division: San Diego County Department of Env Health

Eval Program: APSA Eval Source: CERS

Eval General Type: Compliance Evaluation Inspection

Eval Date: 04-07-2014 Violations Found: Yes

Eval Type: Routine done by local agency

Eval Notes: Inspector: Vue Cher Inspection ID:4350693
Eval Division: San Diego County Department of Env Health

Eval Program: HW
Eval Source: CERS

Eval General Type: Compliance Evaluation Inspection

Eval Date: 04-29-2016

Violations Found: Yes

Direction
Distance

Elevation Site Database(s) EPA ID Number

## WESELOH CHEVROLET (Continued)

1000205270

**EDR ID Number** 

Eval Type: Routine done by local agency

Eval Notes: Inspector: Zmily Zanalee Inspection ID:5415364
Eval Division: San Diego County Department of Env Health

Eval Program: HW
Eval Source: CERS

Eval General Type: Compliance Evaluation Inspection

Eval Date: 03-16-2018

Violations Found: No

Eval Type: Routine done by local agency

Eval Notes: Inspector: Zmily Zanalee Inspection ID:5894635
Eval Division: San Diego County Department of Env Health

Eval Program: APSA Eval Source: CERS

Eval General Type: Compliance Evaluation Inspection

Eval Date: 04-29-2016

Violations Found: No

Eval Type: Routine done by local agency

Eval Notes: Inspector: Zmily Zanalee Inspection ID:5415364
Eval Division: San Diego County Department of Env Health

Eval Program: HMRRP Eval Source: CERS

Eval General Type: Compliance Evaluation Inspection

Eval Date: 03-16-2018

Violations Found: Yes

Eval Type: Routine done by local agency

Eval Notes: Inspector: Zmily Zanalee Inspection ID:5894635
Eval Division: San Diego County Department of Env Health

Eval Program: HW
Eval Source: CERS

Eval General Type: Compliance Evaluation Inspection

Eval Date: 04-07-2014 Violations Found: Yes

Eval Type: Routine done by local agency

Eval Notes: Inspector: Vue Cher Inspection ID:4350693
Eval Division: San Diego County Department of Env Health

Eval Program: HMRRP Eval Source: CERS

Eval General Type: Compliance Evaluation Inspection

Eval Date: 04-29-2016

Violations Found: No

Eval Type: Routine done by local agency

Eval Notes: Inspector: Zmily Zanalee Inspection ID:5415364
Eval Division: San Diego County Department of Env Health

Eval Program: APSA Eval Source: CERS

Coordinates:

Site ID: 170885

Facility Name: WESELOH CHEVROLET COMPANY

Env Int Type Code: HWG
Program ID: 10363774
Coord Name: Not reported

Direction Distance Elevation

vation Site Database(s) EPA ID Number

#### **WESELOH CHEVROLET (Continued)**

1000205270

**EDR ID Number** 

Ref Point Type Desc: Center of a facility or station.

Latitude: 33.133740 Longitude: -117.327420

Affiliation:

Affiliation Type Desc: **Document Preparer** Entity Name: Ted Ullmann, KPA Entity Title: Not reported Affiliation Address: Not reported Affiliation City: Not reported Affiliation State: Not reported Affiliation Country: Not reported Affiliation Zip: Not reported Affiliation Phone: Not reported

Affiliation Type Desc: Environmental Contact

Entity Name: MIKE SMITH
Entity Title: Not reported

Affiliation Address: 5335 PASEO DEL NORTE

Affiliation City: CARLSBAD

Affiliation State: CA

Affiliation Country: Not reported Affiliation Zip: 92008
Affiliation Phone: Not reported

Affiliation Type Desc: CUPA District

Entity Name: San Diego County Env Health

Entity Title: Not reported
Affiliation Address: PO Box 129261
Affiliation City: San Diego
Affiliation State: CA

Affiliation Country: Not reported
Affiliation Zip: 92112-9261
Affiliation Phone: (858) 505-6880

Affiliation Type Desc: Facility Mailing Address
Entity Name: Mailing Address
Entity Title: Not reported

Affiliation Address: 5335 PASEO DEL NORTE

Affiliation City: CARLSBAD

Affiliation State: CA

Affiliation Country: Not reported
Affiliation Zip: 92008-4339
Affiliation Phone: Not reported

Affiliation Type Desc: Legal Owner
Entity Name: MIKE WESELOH
Entity Title: Not reported

Affiliation Address: 1520 HUNSAKER ST

Affiliation City: OCEANSIDE

Affiliation State: CA

Affiliation Country: United States
Affiliation Zip: 92054

Affiliation Phone: (760) 438-1001

Affiliation Type Desc: Parent Corporation

Entity Name: WESELOH CHEVROLET COMPANY

Direction Distance

**EDR ID Number** Elevation Site Database(s) **EPA ID Number** 

#### **WESELOH CHEVROLET (Continued)**

1000205270

**Entity Title:** Not reported Affiliation Address: Not reported Affiliation City: Not reported Affiliation State: Not reported Affiliation Country: Not reported Not reported Affiliation Zip: Affiliation Phone: Not reported

Affiliation Type Desc: Identification Signer **Entity Name:** Mike Smith Entity Title: Service Manager Affiliation Address: Not reported Affiliation City: Not reported Affiliation State: Not reported Affiliation Country: Not reported Not reported Affiliation Zip: Affiliation Phone: Not reported

Affiliation Type Desc: Local Agency Caseworker

EWAN MOFFAT - SAN DIEGO COUNTY LOP **Entity Name:** 

Entity Title: Not reported Affiliation Address: P.O. Box 129261 Affiliation City: San Diego Affiliation State: CA

Affiliation Country: Not reported Affiliation Zip: Not reported Affiliation Phone: Not reported

Affiliation Type Desc: Operator **Entity Name:** MIKE WESELOH Entity Title: Not reported Affiliation Address: Not reported Affiliation City: Not reported Affiliation State: Not reported Not reported Affiliation Country: Not reported Affiliation Zip: Affiliation Phone: (760) 438-1001

Name: WESELOH CHEVROLET COMPANY

Address: 5335 PASEO DEL NORTE CARLSBAD, CA 92008 City, State, Zip:

Site ID: 170885 CERS ID: T0607300152

**CERS** Description: Leaking Underground Storage Tank Cleanup Site

Violations:

Site ID: 170885

WESELOH CHEVROLET COMPANY Site Name:

03-16-2018 Violation Date:

Citation: HSC 6.5 Multiple - California Health and Safety Code, Chapter 6.5,

Section(s) Multiple

Hazardous Waste Generator Program - Operations/Maintenance - General Violation Description:

Returned to compliance on 03/22/2018. Inspection Sequence Violation Notes:

ID:5894635; Violation: HMD0235 Generator did not accumulate hazardous

waste in a container or tank. 22 CCR 66262.34(a)(1)(A)

Violation Division: San Diego County Department of Env Health

Violation Program: HW Map ID MAP FINDINGS
Direction

Direction Distance Elevation

tion Site Database(s) EPA ID Number

## WESELOH CHEVROLET (Continued)

1000205270

**EDR ID Number** 

Violation Source: CERS

Site ID: 170885

Site Name: WESELOH CHEVROLET COMPANY

Violation Date: 04-29-2016

Citation: 22 CCR 12 66262.34(a) - California Code of Regulations, Title 22,

Chapter 12, Section(s) 66262.34(a)

Violation Description: Failure to obtain a permit or grant of interim status to accumulate

hazardous waste longer than 90 days.

Violation Notes: Returned to compliance on 05/10/2016. Inspection Sequence ID:5415364

Violation Division: San Diego County Department of Env Health

Violation Program: HW
Violation Source: CERS

Site ID: 170885

Site Name: WESELOH CHEVROLET COMPANY

Violation Date: 03-16-2018

Citation: 22 CCR 12 66262.40(a) - California Code of Regulations, Title 22,

Chapter 12, Section(s) 66262.40(a)

Violation Description: Failure to keep a copy of each properly signed manifest for at least

three years from the date the waste was accepted by the initial transporter. The manifest signed at the time the waste was accepted for transport shall be kept until receiving a signed copy from the

designated facility which received the waste.

Violation Notes: Returned to compliance on 04/02/2018. Inspection Sequence ID:5894635

Violation Division: San Diego County Department of Env Health

Violation Program: HW
Violation Source: CERS

Site ID: 170885

Site Name: WESELOH CHEVROLET COMPANY

Violation Date: 04-07-2014

Citation: 22 CCR 15 66265.52 - California Code of Regulations, Title 22, Chapter

15, Section(s) 66265.52

Violation Description: Failure to include all of the following in the Contingency Plan: 1) A

description of actions the facility personnel shall take response to fires, explosions, or any unplanned sudden or non-sudden release of hazardous waste or hazardous waste constituents to air, soil, or surface water at the facility; 2) The plan shall describe arrangements agreed to by local police departments, fire departments, hospitals, contractors, and State and local emergency response teams to coordinate emergency services; 3) The plan shall list names, addresses, and phone numbers (office and home) of all persons qualified to act as emergency coordinator and this list shall be kept up to date. Where more than one person is listed, one shall be named as primary emergency coordinator and others shall be listed in the order in which they will assume responsibility as alternates; 4) The plan shall include a list of all emergency equipment at the facility (such as fire extinguishing systems, spill control equipment, communications and alarm systems (internal and external), and decontamination equipment), where this equipment is required. This list shall be kept up to date. In addition, the plan shall include the location and a physical description of each item on the list, and a brief outline of its capabilities; 5) The plan shall include an evacuation plan for facility personnel where there is a possibility that evacuation could be necessary. This plan shall describe signal(s)

to be used to begin evacuation, evacuation routes, and alternate

Direction Distance

Elevation Site Database(s) EPA ID Number

## WESELOH CHEVROLET (Continued)

1000205270

**EDR ID Number** 

evacuation routes (in cases where the primary routes could be blocked by releases of hazardous waste or fires). 6) The plan shall include the current telephone number of the California Emergency Management Agency; and 7) If the owner or operator has already prepared a Spill Prevention, Control, and Countermeasures (SPCC) or some other emergency or contingency plan, the owner or operator need only amend that plan to incorporate hazardous waste management provisions that

are sufficient to comply with the re

Violation Notes: Returned to compliance on 04/07/2014. Inspection Sequence ID:4350693

Violation Division: San Diego County Department of Env Health

Violation Program: HW
Violation Source: CERS

Site ID: 170885

Site Name: WESELOH CHEVROLET COMPANY

Violation Date: 04-07-2014

Citation: 22 CCR 15 66265.173 - California Code of Regulations, Title 22,

Chapter 15, Section(s) 66265.173

Violation Description: Failure to properly close hazardous waste containers when not in

active use.

Violation Notes: Returned to compliance on 04/17/2014. Inspection Sequence ID:4350693

Violation Division: San Diego County Department of Env Health

Violation Program: HW
Violation Source: CERS

Site ID: 170885

Site Name: WESELOH CHEVROLET COMPANY

Violation Date: 03-16-2018

Citation: 22 CCR 12 66262.34(f) - California Code of Regulations, Title 22,

Chapter 12, Section(s) 66262.34(f)

Violation Description: Failure to properly label hazardous waste accumulation containers with

the following requirements: "Hazardous Waste", name and address of the generator, physical and chemical characteristics of the Hazardous

Waste, and starting accumulation date.

Violation Notes: Returned to compliance on 03/19/2018. Inspection Sequence ID:5894635

Violation Division: San Diego County Department of Env Health

Violation Program: HW
Violation Source: CERS

Site ID: 170885

Site Name: WESELOH CHEVROLET COMPANY

Violation Date: 04-07-2014

Citation: 22 CCR 12 66262.34(f) - California Code of Regulations, Title 22,

Chapter 12, Section(s) 66262.34(f)

Violation Description: Failure to properly label hazardous waste accumulation containers with

the following requirements: "Hazardous Waste", name and address of the generator, physical and chemical characteristics of the Hazardous

Waste, and starting accumulation date.

Violation Notes: Returned to compliance on 04/18/2014. Inspection Sequence ID:4350693

Violation Division: San Diego County Department of Env Health

Violation Program: HW
Violation Source: CERS

Site ID: 170885

Site Name: WESELOH CHEVROLET COMPANY

Violation Date: 04-29-2016

Citation: HSC 6.5 Multiple - California Health and Safety Code, Chapter 6.5,

Direction Distance

Elevation Site Database(s) EPA ID Number

#### **WESELOH CHEVROLET (Continued)**

1000205270

**EDR ID Number** 

Section(s) Multiple

Violation Description: Haz Waste Generator Program - Training - General

Violation Notes: Returned to compliance on 05/15/2017. Inspection Sequence

ID:5415364; Violation: HMD0414 Failed to train employees at least

annually. 22 CCR 66265.16(c)

Violation Division: San Diego County Department of Env Health

Violation Program: HW
Violation Source: CERS

Site ID: 170885

Site Name: WESELOH CHEVROLET COMPANY

Violation Date: 04-29-2016

Citation: 22 CCR 15 66265.195(a) - California Code of Regulations, Title 22,

Chapter 15, Section(s) 66265.195(a)

Violation Description: Failure of the owner or operator to conduct inspections and maintain

inspection records at the facility of the following tank equipment: 1)
Overfill/spill control equipment (e.g., waste-feed cutoff systems,
bypass systems, and drainage systems) to ensure that it is in good
working order; 2) The aboveground portions of the tank system, if any,
to detect corrosion or releases of waste; 3) Data gathered from

monitoring equipment and leak-detection equipment, (e.g., pressure and temperature gauges, monitoring wells) to ensure that the tank system is being operated according to its design; 4) The construction materials and the area immediately surrounding the externally accessible portion of the tank system including secondary containment structures (e.g., dikes) to detect erosion or signs of releases of hazardous waste (e.g., wet spots, dead vegetation); and 5) For uncovered tanks, the level of waste in the tank, to ensure compliance

with section 66265.194(b)(3).

Violation Notes: Returned to compliance on 03/16/2018. Inspection Sequence ID:5415364

Violation Division: San Diego County Department of Env Health

Violation Program: HW
Violation Source: CERS

Site ID: 170885

Site Name: WESELOH CHEVROLET COMPANY

Violation Date: 04-07-2014

Citation: 22 CCR 16 66266.130 - California Code of Regulations, Title 22,

Chapter 16, Section(s) 66266.130

Violation Description: Failure to properly handle, manage, label, and recycle used oil and

fuel filters.

Violation Notes: Returned to compliance on 04/08/2014. Inspection Sequence ID:4350693

Violation Division: San Diego County Department of Env Health

Violation Program: HW
Violation Source: CERS

Site ID: 170885

Site Name: WESELOH CHEVROLET COMPANY

Violation Date: 03-16-2018

Citation: 22 CCR 15 66265.195(c) - California Code of Regulations, Title 22,

Chapter 15, Section(s) 66265.195(c)

Violation Description: Failure to conduct and document inspections of hazardous waste tank

systems each operating day and retain records of those inspections at

the facility.

Violation Notes: Returned to compliance on 03/17/2018. Inspection Sequence ID:5894635

Violation Division: San Diego County Department of Env Health

Violation Program: HW

Map ID MAP FINDINGS
Direction

Distance

Elevation Site Database(s) EPA ID Number

## WESELOH CHEVROLET (Continued)

1000205270

**EDR ID Number** 

Violation Source: CERS

Site ID: 170885

Site Name: WESELOH CHEVROLET COMPANY

Violation Date: 04-29-2016

Citation: HSC 6.5 Multiple Sections - California Health and Safety Code, Chapter

6.5, Section(s) Multiple Sections

Violation Description: Haz Waste Generator Program - Operations/Maintenance - General

Violation Notes: Returned to compliance on 03/16/2018. Inspection Sequence

ID:5415364; Violation: HMD0224 Failed to mark date on empty container

larger than 5 gallons and/or manage it within one year. 22 CCR

66261.7(e),(f)

Violation Division: San Diego County Department of Env Health

Violation Program: HW
Violation Source: CERS

Site ID: 170885

Site Name: WESELOH CHEVROLET COMPANY

Violation Date: 03-16-2018

Citation: 22 CCR 11 66261.7 - California Code of Regulations, Title 22, Chapter

11, Section(s) 66261.7

Violation Description: Failure to manage empty containers greater than 5 gallons in capacity

that previously held a hazardous material/waste in accordance with 22 CCR 11 66261.7 including but not limited to the following: (e)(2)By reclaiming its scrap value onsite or shipping the container or inner

reclaiming its scrap value onsite or shipping the container of liner to a person who reclaims its scrap value; or (3) By

reconditioning or re manufacturing the container or inner liner onsite for subsequent reuse, or shipping the container or inner liner to a person who reconditions or re-manufactures the container or inner liner; or (4) By shipping the container or inner liner to a supplier or to another intermediate collection location for accumulation prior to managing the container or inner liner pursuant to subsections (e)(2) or (e)(3) of 22 CCR 11 66261.7; or (i) By shipping the container or inner liner back to the supplier for the purpose of being refilled. (f) A container or an inner liner removed from a container larger than five gallons in capacity which is managed pursuant to subsection (e) of 22 CCR 11 66261.7 shall be marked with the date it

has been emptied and shall be managed within one year of being

emptied.

Violation Notes: Returned to compliance on 03/17/2018. Inspection Sequence ID:5894635

Violation Division: San Diego County Department of Env Health

Violation Program: HW
Violation Source: CERS

Site ID: 170885

Site Name: WESELOH CHEVROLET COMPANY

Violation Date: 03-16-2018

Citation: 22 CCR 15 66265.173 - California Code of Regulations, Title 22,

Chapter 15, Section(s) 66265.173

Violation Description: Failure to meet the following container management requirements: (a) A

container holding hazardous waste must always be closed during storage, except when it is necessary to add or remove waste. (b) A container holding hazardous waste must not be opened, handled, or stored in a manner which may rupture the container or cause it to

leak.

Violation Notes: Returned to compliance on 03/22/2018. Inspection Sequence ID:5894635

Violation Division: San Diego County Department of Env Health

Direction Distance

Elevation Site **EPA ID Number** Database(s)

## **WESELOH CHEVROLET (Continued)**

1000205270

**EDR ID Number** 

Violation Program: HW **CERS** Violation Source:

Site ID: 170885

Site Name: WESELOH CHEVROLET COMPANY

Violation Date: 04-07-2014

Citation: 22 CCR 15 66265.174 - California Code of Regulations, Title 22,

Chapter 15, Section(s) 66265.174

Violation Description: Failure to inspect hazardous waste storage areas at least weekly. Violation Notes: Returned to compliance on 04/24/2014. Inspection Sequence ID:4350693

Violation Division: San Diego County Department of Env Health

HW Violation Program: Violation Source: **CERS** 

Site ID: 170885

WESELOH CHEVROLET COMPANY Site Name:

Violation Date: 04-07-2014

Citation: HSC 6.67 Multiple - California Health and Safety Code, Chapter 6.67,

Section(s) Multiple

Violation Description: Haz Waste Generator Program - Operations/Maintenance - General Violation Notes:

Returned to compliance on 05/01/2014. Inspection Sequence

ID:4350693; Violation: HMD0209 Accumulated hazardous waste more than 90

days, 25201(a) and 66262,34(a)&(c).

Violation Division: San Diego County Department of Env Health

Violation Program: HW

Violation Source: **CERS** 

Site ID: 170885

Site Name: WESELOH CHEVROLET COMPANY

04-29-2016 Violation Date:

Citation: HSC 6.5 Multiple Sections - California Health and Safety Code, Chapter

6.5, Section(s) Multiple Sections

Violation Description: Haz Waste Generator Program - Operations/Maintenance - General Violation Notes: Returned to compliance on 03/16/2018. Inspection Sequence

ID:5415364; Violation: HMD0235 Did not accumulate hazardous waste in a

container or tank. 22 CCR 66262.34(a)(1)(A) San Diego County Department of Env Health

Violation Program: HW Violation Source: **CERS** 

Violation Division:

Site ID: 170885

WESELOH CHEVROLET COMPANY Site Name:

Violation Date: 04-07-2014

HSC 6.95 25505(c) - California Health and Safety Code, Chapter 6.95, Citation:

Section(s) 25505(c)

Violation Description: Failure to review, revise, and recertify the business plan at least

once every three years.

Violation Notes: Returned to compliance on 04/21/2014. Violation Division: San Diego County Department of Env Health

Violation Program: **HMRRP** Violation Source: **CERS** 

Site ID: 170885

Site Name: WESELOH CHEVROLET COMPANY

Violation Date: 04-07-2014

19 CCR 4 2729.5 - California Code of Regulations, Title 19, Chapter 4, Citation:

Section(s) 2729.5

Map ID MAP FINDINGS
Direction

Distance Elevation Site EDR ID Number

EDR ID Number

EPA ID Number

**WESELOH CHEVROLET (Continued)** 

1000205270

Violation Description: Failure to submit inventory reports (Activities, Owner/Operator,

Hazardous Materials Descriptions and Map pages, if required.

Documentation must be resubmitted (for facilities which exceed EPCRA thresholds) or re-certified (for facilities which do not exceed EPCRA

thresholds) by March 1.

Violation Notes: Returned to compliance on 04/21/2014. Inspection Sequence ID:4350693

Violation Division: San Diego County Department of Env Health

Violation Program: HMRRP Violation Source: CERS

Evaluation:

Eval General Type: Compliance Evaluation Inspection

Eval Date: 03-16-2018

Violations Found: No

Eval Type: Routine done by local agency

Eval Notes: Inspector: Zmily Zanalee Inspection ID:5894635
Eval Division: San Diego County Department of Env Health

Eval Program: HMRRP Eval Source: CERS

Eval General Type: Compliance Evaluation Inspection

Eval Date: 04-07-2014

Violations Found: No

Eval Type: Routine done by local agency

Eval Notes: Inspector: Vue Cher Inspection ID:4350693
Eval Division: San Diego County Department of Env Health

Eval Program: APSA Eval Source: CERS

Eval General Type: Compliance Evaluation Inspection

Eval Date: 04-07-2014

Violations Found: Yes

Eval Type: Routine done by local agency

Eval Notes: Inspector: Vue Cher Inspection ID:4350693
Eval Division: San Diego County Department of Env Health

Eval Program: HW
Eval Source: CERS

Eval General Type: Compliance Evaluation Inspection

Eval Date: 04-29-2016 Violations Found: Yes

Eval Type: Routine done by local agency

Eval Notes: Inspector: Zmily Zanalee Inspection ID:5415364
Eval Division: San Diego County Department of Env Health

Eval Program: HW
Eval Source: CERS

Eval General Type: Compliance Evaluation Inspection

Eval Date: 03-16-2018

Violations Found: No

Eval Type: Routine done by local agency

Eval Notes: Inspector: Zmily Zanalee Inspection ID:5894635
Eval Division: San Diego County Department of Env Health

Eval Program: APSA Eval Source: CERS

Eval General Type: Compliance Evaluation Inspection

Direction Distance

Elevation Site Database(s) EPA ID Number

# WESELOH CHEVROLET (Continued)

1000205270

**EDR ID Number** 

Eval Date: 04-29-2016

Violations Found: No

Eval Type: Routine done by local agency

Eval Notes: Inspector: Zmily Zanalee Inspection ID:5415364
Eval Division: San Diego County Department of Env Health

Eval Program: HMRRP Eval Source: CERS

Eval General Type: Compliance Evaluation Inspection

Eval Date: 03-16-2018

Violations Found: Yes

Eval Type: Routine done by local agency

Eval Notes: Inspector: Zmily Zanalee Inspection ID:5894635
Eval Division: San Diego County Department of Env Health

Eval Program: HW Eval Source: CERS

Eval General Type: Compliance Evaluation Inspection

Eval Date: 04-07-2014

Violations Found: Yes

Eval Type: Routine done by local agency

Eval Notes: Inspector: Vue Cher Inspection ID:4350693
Eval Division: San Diego County Department of Env Health

Eval Program: HMRRP Eval Source: CERS

Eval General Type: Compliance Evaluation Inspection

Eval Date: 04-29-2016

Violations Found: No

Eval Type: Routine done by local agency

Eval Notes: Inspector: Zmily Zanalee Inspection ID:5415364
Eval Division: San Diego County Department of Env Health

Eval Program: APSA Eval Source: CERS

Coordinates:

Site ID: 170885

Facility Name: WESELOH CHEVROLET COMPANY

Env Int Type Code: HWG
Program ID: 10363774
Coord Name: Not reported

Ref Point Type Desc: Center of a facility or station.

Latitude: 33.133740 Longitude: -117.327420

Affiliation:

Affiliation Type Desc: **Document Preparer Entity Name:** Ted Ullmann, KPA **Entity Title:** Not reported Affiliation Address: Not reported Affiliation City: Not reported Not reported Affiliation State: Affiliation Country: Not reported Affiliation Zip: Not reported Not reported Affiliation Phone:

Direction Distance

Elevation Site Database(s) EPA ID Number

## WESELOH CHEVROLET (Continued)

1000205270

**EDR ID Number** 

Affiliation Type Desc: Environmental Contact

Entity Name: MIKE SMITH Entity Title: Not reported

Affiliation Address: 5335 PASEO DEL NORTE

Affiliation City: CARLSBAD

Affiliation State: CA

Affiliation Country: Not reported Affiliation Zip: 92008
Affiliation Phone: Not reported

Affiliation Type Desc: CUPA District

Entity Name: San Diego County Env Health

Entity Title: Not reported
Affiliation Address: PO Box 129261
Affiliation City: San Diego
Affiliation State: CA

Affiliation Country: Not reported
Affiliation Zip: 92112-9261
Affiliation Phone: (858) 505-6880

Affiliation Type Desc: Facility Mailing Address
Entity Name: Mailing Address

Entity Title: Not reported

Affiliation Address: 5335 PASEO DEL NORTE

Affiliation City: CARLSBAD

Affiliation State: CA

Affiliation Country: Not reported Affiliation Zip: 92008-4339 Affiliation Phone: Not reported

Affiliation Type Desc:

Entity Name:

Entity Title:

Not reported

Affiliation Address: 1520 HUNSAKER ST

Affiliation City: OCEANSIDE

Affiliation State: CA

Affiliation Country: United States
Affiliation Zip: 92054
Affiliation Phone: (760) 438-1001

Affiliation Type Desc: Parent Corporation

Entity Name: WESELOH CHEVROLET COMPANY

Entity Title: Not reported
Affiliation Address: Not reported
Affiliation City: Not reported
Affiliation State: Not reported
Affiliation Country: Not reported
Affiliation Zip: Not reported
Affiliation Phone: Not reported

Affiliation Type Desc: Identification Signer Entity Name: Mike Smith Entity Title: Service Manager Affiliation Address: Not reported Affiliation City: Not reported Affiliation State: Not reported Affiliation Country: Not reported

Direction Distance

Elevation Site Database(s) EPA ID Number

## WESELOH CHEVROLET (Continued)

1000205270

**EDR ID Number** 

Affiliation Zip: Not reported Affiliation Phone: Not reported

Affiliation Type Desc: Local Agency Caseworker

Entity Name: EWAN MOFFAT - SAN DIEGO COUNTY LOP

Entity Title: Not reported
Affiliation Address: P.O. Box 129261
Affiliation City: San Diego
Affiliation State: CA

Affiliation Country: Not reported
Affiliation Zip: Not reported
Affiliation Phone: Not reported

Affiliation Type Desc: Operator MIKE WESELOH **Entity Name:** Entity Title: Not reported Affiliation Address: Not reported Affiliation City: Not reported Affiliation State: Not reported Affiliation Country: Not reported Affiliation Zip: Not reported (760) 438-1001 Affiliation Phone:

Name: WESELOH CHEVROLET
Address: 5335 PASEO DEL NORTE
City, State, Zip: CARLSBAD, CA 92008

Site ID: 504513 CERS ID: 110002763858

CERS Description: US EPA Air Emission Inventory System (EIS)

Affiliation:

Affiliation Type Desc: Local Agency Caseworker

Entity Name: EWAN MOFFAT SAN DIEGO CNTY LOP

Entity Title: Not reported
Affiliation Address: POBOX 129261
Affiliation City: SANDIEGO
Affiliation State: Not reported
Affiliation Country: Not reported
Affiliation Zip: Not reported
Affiliation Phone: Not reported

Affiliation Type Desc: Environmental Contact

Entity Name: JACK ATKINS
Entity Title: Not reported

Affiliation Address: 5335 PASEO DEL NORTE

Affiliation City: CARLSBAD
Affiliation State: Not reported
Affiliation Country: Not reported
Affiliation Zip: Not reported
Affiliation Phone: Not reported

Direction Distance

5100 ft.

Elevation Site Database(s) **EPA ID Number** 

40 **CARLSBAD VILLAGE ACADEMY ENVIROSTOR** S107736081 NNW

**1640 MAGNOLIA AVENUE** SCH N/A

1/2-1 CARLSBAD, CA 92008 San Diego Co. HMMD 0.966 mi. **CERS** 

Relative: **ENVIROSTOR:** 

Higher CARLSBAD VILLAGE ACADEMY Name: Address: 1640 MAGNOLIA AVENUE Actual: City,State,Zip: CARLSBAD, CA 92008 168 ft.

Facility ID: 37010021 Status: No Further Action 09/25/2001 Status Date: Site Code: 404270

Site Type: School Investigation

Site Type Detailed: School Acres: 5.3 NPL: NO DTSC Regulatory Agencies: Lead Agency: DTSC Program Manager: Angela Garcia Supervisor: Shahir Haddad

Division Branch: Southern California Schools & Brownfields Outreach

Assembly: 76 36 Senate:

Special Program: Not reported

Restricted Use: NO

NONE SPECIFIED Site Mgmt Req: Funding: School District Latitude: 33.15921 Longitude: -117.3290

APN: NONE SPECIFIED

AGRICULTURAL - ROW CROPS Past Use:

Potential COC: Arsenic DDT DDE Confirmed COC: NONE SPECIFIED

Potential Description: SOIL

CARLSBAD UNIFIED SCHOOL DISTRICT Alias Name:

Alias Type: Alternate Name

Alias Name: CARLSBAD USD-CARLSBAD VILLAGE ACADEMY

Alias Type: Alternate Name

CARLSBAD VILLAGE ACADEMY (PROPOSED) Alias Name:

Alias Type: Alternate Name

Alias Name: 404270

Project Code (Site Code) Alias Type:

Alias Name: 37010021

**Envirostor ID Number** Alias Type:

Completed Info:

PROJECT WIDE Completed Area Name: Completed Sub Area Name: Not reported

Completed Document Type: Preliminary Endangerment Assessment Report

Completed Date: 05/30/2002 Comments: Not reported

Completed Area Name: PROJECT WIDE Completed Sub Area Name: Not reported Completed Document Type: **Technical Report** Completed Date: 12/08/2001 Comments: Not reported

**EDR ID Number** 

Direction Distance

Elevation Site Database(s) EPA ID Number

#### **CARLSBAD VILLAGE ACADEMY (Continued)**

S107736081

**EDR ID Number** 

Completed Area Name: PROJECT WIDE Completed Sub Area Name: Not reported

Completed Document Type: Cost Recovery Closeout Memo

Completed Date: 06/25/2002 Comments: Not reported

Completed Area Name: PROJECT WIDE Completed Sub Area Name: Not reported

Completed Document Type: Environmental Oversight Agreement

Completed Date: 07/23/2001 Comments: Not reported

Future Area Name: Not reported Future Sub Area Name: Not reported Future Document Type: Not reported Future Due Date: Not reported Not reported Schedule Area Name: Schedule Sub Area Name: Not reported Schedule Document Type: Not reported Schedule Due Date: Not reported Schedule Revised Date: Not reported

#### SCH:

Name: CARLSBAD VILLAGE ACADEMY
Address: 1640 MAGNOLIA AVENUE
City,State,Zip: CARLSBAD, CA 92008

Facility ID: 37010021

Site Type: School Investigation

Site Type Detail: School

Site Mgmt. Req.: NONE SPECIFIED

Acres: 5.3
National Priorities List: NO
Cleanup Oversight Agencies: DTSC
Lead Agency: DTSC
Lead Agency Description: \* DTSC
Project Manager: Angela Garcia
Supervisor: Shahir Haddad

Division Branch: Southern California Schools & Brownfields Outreach

 Site Code:
 404270

 Assembly:
 76

 Senate:
 36

Special Program Status: Not reported
Status: No Further Action
Status Date: 09/25/2001
Restricted Use: NO

Funding: School District
Latitude: 33.15921
Longitude: -117.3290

APN: NONE SPECIFIED

Past Use: AGRICULTURAL - ROW CROPS
Potential COC: Arsenic, Arsenic, DDT, DDE

Confirmed COC: NONE SPECIFIED

Potential Description: SOIL

Alias Name: CARLSBAD UNIFIED SCHOOL DISTRICT

Alias Type: Alternate Name

Alias Name: CARLSBAD USD-CARLSBAD VILLAGE ACADEMY

Map ID MAP FINDINGS

Direction Distance

Elevation Site Database(s) EPA ID Number

### **CARLSBAD VILLAGE ACADEMY (Continued)**

S107736081

**EDR ID Number** 

Alias Type: Alternate Name

Alias Name: CARLSBAD VILLAGE ACADEMY (PROPOSED)

Alias Type: Alternate Name
Alias Name: 404270

Alias Type: Project Code (Site Code)

Alias Name: 37010021

Alias Type: Envirostor ID Number

Completed Info:

Completed Area Name: PROJECT WIDE Completed Sub Area Name: Not reported

Completed Document Type: Preliminary Endangerment Assessment Report

Completed Date: 05/30/2002 Comments: Not reported

Completed Area Name: PROJECT WIDE
Completed Sub Area Name: Not reported
Completed Document Type: Technical Report
Completed Date: 12/08/2001
Comments: Not reported

Completed Area Name: PROJECT WIDE Completed Sub Area Name: Not reported

Completed Document Type: Cost Recovery Closeout Memo

Completed Date: 06/25/2002 Comments: Not reported

Completed Area Name: PROJECT WIDE Completed Sub Area Name: Not reported

Completed Document Type: Environmental Oversight Agreement

Completed Date: 07/23/2001 Comments: Not reported

Future Area Name: Not reported Not reported Future Sub Area Name: Not reported Future Document Type: Future Due Date: Not reported Schedule Area Name: Not reported Schedule Sub Area Name: Not reported Not reported Schedule Document Type: Not reported Schedule Due Date: Schedule Revised Date: Not reported

## HMMD SAN DIEGO:

Name: NORTH COUNTY ACADEMY Address: 1640 MAGNOLIA AVE City, State, Zip: CARLSBAD, CA 92008

Permit Number: Not reported Business Type: Not reported EPA Id Number: CAL000367905 APN: Not reported Last HMMD Inspection: Not reported 760-331-5000 Facility Telephone: Permit Status: Permit Renewed Permit Expiration: Not reported Date Last Updated: 04/18/2018 Facility Owner: Not reported

MAP FINDINGS Map ID

Direction Distance

**EDR ID Number** Elevation Site Database(s) **EPA ID Number** 

### CARLSBAD VILLAGE ACADEMY (Continued)

S107736081

Facility Mailing Address: 1640 Magnolia Ave., Carlsbad, CA 92008

Facility Mailing City: Not reported Facility Mailing State: Not reported Facility Mailing Zip: Not reported

**UST Owner:** Ν

Handle Regulated Hazmat: Not reported Own Or Operate UST: Not reported Subject To APSA: Not reported

Generate Haz Waste: Ν Treat Haz Waste: Ν

Generate Medical Waste: Not reported

Waste and Materials:

Record ID: DEH2014-HUPFP-001344

Permit Status: Permit Renewed

Active Permit:

Child Record Id: DEH2016-HWAST-0070666

Trade Secret:

Hazardous Material Type: Not reported

Last Updated: 2019-10-09T02:31:28.000

Chemical Name: Not reported Waste Sharps Common Name: Case Number: Not reported

CERS:

Name: CARLSBAD VILLAGE ACA Address: 1640 MAGNOLIA AVENUE City, State, Zip: CARLSBAD, CA 92008

Site ID: 335787 CERS ID: 37010021

**CERS** Description: School Investigation

Affiliation:

Affiliation Type Desc: Lead Project Manager ANGELA GARCIA Entity Name: Entity Title: Not reported Affiliation Address: Not reported Affiliation City: COMMERCE

Affiliation State: CA

Affiliation Country: Not reported Affiliation Zip: Not reported Affiliation Phone: Not reported

Affiliation Type Desc: Supervisor SHAHIR HADDAD **Entity Name:** Entity Title: Not reported Affiliation Address: Not reported Affiliation City: Not reported Affiliation State: Not reported Affiliation Country: Not reported Affiliation Zip: Not reported Affiliation Phone: Not reported

NORTH COUNTY ACADEMY Name: Address: 1640 MAGNOLIA AVE CARLSBAD, CA 92008 City, State, Zip:

Map ID MAP FINDINGS
Direction

Direction

Elevation Site Database(s) EPA ID Number

## CARLSBAD VILLAGE ACADEMY (Continued)

Site ID: 43838 CERS ID: 10485406

CERS Description: Chemical Storage Facilities

Coordinates:

Site ID: 43838

Facility Name: North County Academy

Env Int Type Code: HMBP
Program ID: 10485406
Coord Name: Not reported

Ref Point Type Desc: Center of a facility or station.

Latitude: 33.157970 Longitude: -117.331460

Affiliation:

Affiliation Type Desc: Parent Corporation

**Entity Name:** NCCSE Entity Title: Not reported Affiliation Address: Not reported Affiliation City: Not reported Affiliation State: Not reported Affiliation Country: Not reported Affiliation Zip: Not reported Affiliation Phone: Not reported

Affiliation Type Desc: CUPA District

Entity Name: San Diego County Env Health

Entity Title: Not reported
Affiliation Address: PO Box 129261
Affiliation City: San Diego
Affiliation State: CA

Affiliation Country: Not reported
Affiliation Zip: 92112-9261
Affiliation Phone: (858) 505-6880

Affiliation Type Desc: Environmental Contact

Entity Name: Evi Medina
Entity Title: Not reported
Affiliation Address: 1640 Magnolia Ave.

Affiliation City: Carlsbad

Affiliation State: CA

Affiliation Country: Not reported

Affiliation Zip: 92008

Affiliation Phone: Not reported

Affiliation Type Desc: Legal Owner

Entity Name: North County Academy

Entity Title: Not reported
Affiliation Address: 1640 Magnolia Ave.

Affiliation City: Carlsbad
Affiliation State: CA
Affiliation Country: United States
Affiliation Zip: 92008

Affiliation Phone: (760) 547-2800

Affiliation Type Desc: Facility Mailing Address
Entity Name: Mailing Address

**EDR ID Number** 

S107736081

Map ID MAP FINDINGS Direction

Distance

Elevation Site Database(s) EPA ID Number

## CARLSBAD VILLAGE ACADEMY (Continued)

S107736081

**EDR ID Number** 

Entity Title: Not reported
Affiliation Address: 1640 Magnolia Ave.

Affiliation City: Carlsbad
Affiliation State: CA
Affiliation Country: Not reported
Affiliation Zip: 92008
Affiliation Phone: Not reported

Affiliation Type Desc: Operator

Entity Name: Carlsbad Unified School District

Entity Title: Not reported
Affiliation Address: Not reported
Affiliation City: Not reported
Affiliation State: Not reported
Affiliation Country: Not reported
Affiliation Zip: Not reported
Affiliation Phone: (760) 331-5000

Affiliation Type Desc: Property Owner

Entity Name: Carlsbad Unified School District

Entity Title: Not reported

Affiliation Address: 6225 El Camino Real

Affiliation City: Carlsbad
Affiliation State: CA
Affiliation Country: United States
Affiliation Zip: 92009
Affiliation Phone: (760) 331-5000

Page 126	
TC5989026.2s	

EDIN ID Site Natife		Zip Database(s)
S106797703 ROBERTSON RANCH - PARCEL 1 EL CAMINO REAL & C	EL CAMINO REAL & CALAVERA DR.	92008 ENVIROSTOR
8106797726 CANNON COURT NORTHWEST CORNE	NORTHWEST CORNER OF CANNON RD	92008 ENVIROSTOR

ORPHAN SUMMARY

Count: 2 records.

To maintain currency of the following federal and state databases, EDR contacts the appropriate governmental agency on a monthly or quarterly basis, as required.

**Number of Days to Update:** Provides confirmation that EDR is reporting records that have been updated within 90 days from the date the government agency made the information available to the public.

### STANDARD ENVIRONMENTAL RECORDS

#### Federal NPL site list

NPL: National Priority List

National Priorities List (Superfund). The NPL is a subset of CERCLIS and identifies over 1,200 sites for priority cleanup under the Superfund Program. NPL sites may encompass relatively large areas. As such, EDR provides polygon coverage for over 1,000 NPL site boundaries produced by EPA's Environmental Photographic Interpretation Center (EPIC) and regional EPA offices.

Date of Government Version: 01/30/2020 Source: EPA
Date Data Arrived at EDR: 02/05/2020 Telephone: N/A

Date Made Active in Reports: 02/14/2020 Last EDR Contact: 02/05/2020

Number of Days to Update: 9 Next Scheduled EDR Contact: 04/13/2020
Data Release Frequency: Quarterly

**NPL Site Boundaries** 

Sources

EPA's Environmental Photographic Interpretation Center (EPIC)

Telephone: 202-564-7333

EPA Region 1 EPA Region 6

Telephone 617-918-1143 Telephone: 214-655-6659

EPA Region 3 EPA Region 7

Telephone 215-814-5418 Telephone: 913-551-7247

EPA Region 4 EPA Region 8

Telephone 404-562-8033 Telephone: 303-312-6774

EPA Region 5 EPA Region 9

Telephone 312-886-6686 Telephone: 415-947-4246

EPA Region 10

Telephone 206-553-8665

Proposed NPL: Proposed National Priority List Sites

A site that has been proposed for listing on the National Priorities List through the issuance of a proposed rule in the Federal Register. EPA then accepts public comments on the site, responds to the comments, and places on the NPL those sites that continue to meet the requirements for listing.

Date of Government Version: 01/30/2020 Source: EPA
Date Data Arrived at EDR: 02/05/2020 Telephone: N/A

Date Made Active in Reports: 02/14/2020 Last EDR Contact: 02/05/2020 Number of Days to Update: 9 Next Scheduled EDR Contact:

Next Scheduled EDR Contact: 04/13/2020
Data Release Frequency: Quarterly

NPL LIENS: Federal Superfund Liens

Federal Superfund Liens. Under the authority granted the USEPA by CERCLA of 1980, the USEPA has the authority to file liens against real property in order to recover remedial action expenditures or when the property owner received notification of potential liability. USEPA compiles a listing of filed notices of Superfund Liens.

Date of Government Version: 10/15/1991 Date Data Arrived at EDR: 02/02/1994 Date Made Active in Reports: 03/30/1994

Number of Days to Update: 56

Source: EPA

Telephone: 202-564-4267 Last EDR Contact: 08/15/2011

Next Scheduled EDR Contact: 11/28/2011 Data Release Frequency: No Update Planned

### Federal Delisted NPL site list

Delisted NPL: National Priority List Deletions

The National Oil and Hazardous Substances Pollution Contingency Plan (NCP) establishes the criteria that the EPA uses to delete sites from the NPL. In accordance with 40 CFR 300.425.(e), sites may be deleted from the NPL where no further response is appropriate.

Date of Government Version: 01/30/2020 Date Data Arrived at EDR: 02/05/2020 Date Made Active in Reports: 02/14/2020

Number of Days to Update: 9

Source: EPA Telephone: N/A

Last EDR Contact: 02/05/2020

Next Scheduled EDR Contact: 04/13/2020 Data Release Frequency: Quarterly

### Federal CERCLIS list

FEDERAL FACILITY: Federal Facility Site Information listing

A listing of National Priority List (NPL) and Base Realignment and Closure (BRAC) sites found in the Comprehensive Environmental Response, Compensation and Liability Information System (CERCLIS) Database where EPA Federal Facilities Restoration and Reuse Office is involved in cleanup activities.

Date of Government Version: 04/03/2019 Date Data Arrived at EDR: 04/05/2019 Date Made Active in Reports: 05/14/2019

Number of Days to Update: 39

Source: Environmental Protection Agency Telephone: 703-603-8704

Last EDR Contact: 04/05/2019

Next Scheduled EDR Contact: 04/13/2020 Data Release Frequency: Varies

### SEMS: Superfund Enterprise Management System

SEMS (Superfund Enterprise Management System) tracks hazardous waste sites, potentially hazardous waste sites, and remedial activities performed in support of EPA's Superfund Program across the United States. The list was formerly know as CERCLIS, renamed to SEMS by the EPA in 2015. The list contains data on potentially hazardous waste sites that have been reported to the USEPA by states, municipalities, private companies and private persons, pursuant to Section 103 of the Comprehensive Environmental Response, Compensation, and Liability Act (CERCLA). This dataset also contains sites which are either proposed to or on the National Priorities List (NPL) and the sites which are in the screening and assessment phase for possible inclusion on the NPL.

Date of Government Version: 01/30/2020 Date Data Arrived at EDR: 02/05/2020 Date Made Active in Reports: 02/14/2020

Number of Days to Update: 9

Source: EPA Telephone: 800-424-9346 Last EDR Contact: 02/05/2020

Next Scheduled EDR Contact: 04/27/2020 Data Release Frequency: Quarterly

#### Federal CERCLIS NFRAP site list

SEMS-ARCHIVE: Superfund Enterprise Management System Archive

SEMS-ARCHIVE (Superfund Enterprise Management System Archive) tracks sites that have no further interest under the Federal Superfund Program based on available information. The list was formerly known as the CERCLIS-NFRAP, renamed to SEMS ARCHIVE by the EPA in 2015. EPA may perform a minimal level of assessment work at a site while it is archived if site conditions change and/or new information becomes available. Archived sites have been removed and archived from the inventory of SEMS sites. Archived status indicates that, to the best of EPA's knowledge, assessment at a site has been completed and that EPA has determined no further steps will be taken to list the site on the National Priorities List (NPL), unless information indicates this decision was not appropriate or other considerations require a recommendation for listing at a later time. The decision does not necessarily mean that there is no hazard associated with a given site; it only means that. based upon available information, the location is not judged to be potential NPL site.

Date of Government Version: 01/30/2020 Date Data Arrived at EDR: 02/05/2020 Date Made Active in Reports: 02/14/2020

Number of Days to Update: 9

Source: EPA

Telephone: 800-424-9346 Last EDR Contact: 02/05/2020

Next Scheduled EDR Contact: 04/27/2020 Data Release Frequency: Quarterly

### Federal RCRA CORRACTS facilities list

CORRACTS: Corrective Action Report

CORRACTS identifies hazardous waste handlers with RCRA corrective action activity.

Date of Government Version: 12/16/2019 Date Data Arrived at EDR: 12/16/2019 Date Made Active in Reports: 12/20/2019

Number of Days to Update: 4

Source: EPA

Telephone: 800-424-9346 Last EDR Contact: 12/16/2019

Next Scheduled EDR Contact: 04/06/2020 Data Release Frequency: Quarterly

#### Federal RCRA non-CORRACTS TSD facilities list

RCRA-TSDF: RCRA - Treatment, Storage and Disposal

RCRAInfo is EPA's comprehensive information system, providing access to data supporting the Resource Conservation and Recovery Act (RCRA) of 1976 and the Hazardous and Solid Waste Amendments (HSWA) of 1984. The database includes selective information on sites which generate, transport, store, treat and/or dispose of hazardous waste as defined by the Resource Conservation and Recovery Act (RCRA). Transporters are individuals or entities that move hazardous waste from the generator offsite to a facility that can recycle, treat, store, or dispose of the waste. TSDFs treat, store, or dispose of the waste.

Date of Government Version: 12/16/2019 Date Data Arrived at EDR: 12/16/2019 Date Made Active in Reports: 12/20/2019

Number of Days to Update: 4

Source: Environmental Protection Agency

Telephone: (415) 495-8895 Last EDR Contact: 12/16/2019

Next Scheduled EDR Contact: 04/06/2020 Data Release Frequency: Quarterly

## Federal RCRA generators list

RCRA-LQG: RCRA - Large Quantity Generators

RCRAInfo is EPA's comprehensive information system, providing access to data supporting the Resource Conservation and Recovery Act (RCRA) of 1976 and the Hazardous and Solid Waste Amendments (HSWA) of 1984. The database includes selective information on sites which generate, transport, store, treat and/or dispose of hazardous waste as defined by the Resource Conservation and Recovery Act (RCRA). Large quantity generators (LQGs) generate over 1,000 kilograms (kg) of hazardous waste, or over 1 kg of acutely hazardous waste per month.

Date of Government Version: 12/16/2019
Date Data Arrived at EDR: 12/16/2019
Date Made Active in Reports: 12/20/2019

Number of Days to Update: 4

Source: Environmental Protection Agency

Telephone: (415) 495-8895 Last EDR Contact: 12/16/2019

Next Scheduled EDR Contact: 04/06/2020 Data Release Frequency: Quarterly

### RCRA-SQG: RCRA - Small Quantity Generators

RCRAInfo is EPA's comprehensive information system, providing access to data supporting the Resource Conservation and Recovery Act (RCRA) of 1976 and the Hazardous and Solid Waste Amendments (HSWA) of 1984. The database includes selective information on sites which generate, transport, store, treat and/or dispose of hazardous waste as defined by the Resource Conservation and Recovery Act (RCRA). Small quantity generators (SQGs) generate between 100 kg and 1,000 kg of hazardous waste per month.

Date of Government Version: 12/16/2019 Date Data Arrived at EDR: 12/16/2019 Date Made Active in Reports: 12/20/2019

Number of Days to Update: 4

Source: Environmental Protection Agency

Telephone: (415) 495-8895 Last EDR Contact: 12/16/2019

Next Scheduled EDR Contact: 04/06/2020 Data Release Frequency: Quarterly

RCRA-VSQG: RCRA - Very Small Quantity Generators (Formerly Conditionally Exempt Small Quantity Generators)
RCRAInfo is EPA's comprehensive information system, providing access to data supporting the Resource Conservation
and Recovery Act (RCRA) of 1976 and the Hazardous and Solid Waste Amendments (HSWA) of 1984. The database
includes selective information on sites which generate, transport, store, treat and/or dispose of hazardous waste
as defined by the Resource Conservation and Recovery Act (RCRA). Very small quantity generators (VSQGs) generate
less than 100 kg of hazardous waste, or less than 1 kg of acutely hazardous waste per month.

Date of Government Version: 12/16/2019 Date Data Arrived at EDR: 12/16/2019 Date Made Active in Reports: 12/20/2019

Number of Days to Update: 4

Source: Environmental Protection Agency

Telephone: (415) 495-8895 Last EDR Contact: 12/16/2019

Next Scheduled EDR Contact: 04/06/2020 Data Release Frequency: Quarterly

### Federal institutional controls / engineering controls registries

#### LUCIS: Land Use Control Information System

LUCIS contains records of land use control information pertaining to the former Navy Base Realignment and Closure properties.

Date of Government Version: 11/04/2019 Date Data Arrived at EDR: 11/13/2019 Date Made Active in Reports: 01/28/2020

Number of Days to Update: 76

Source: Department of the Navy Telephone: 843-820-7326 Last EDR Contact: 02/10/2020

Next Scheduled EDR Contact: 05/25/2020 Data Release Frequency: Varies

#### US ENG CONTROLS: Engineering Controls Sites List

A listing of sites with engineering controls in place. Engineering controls include various forms of caps, building foundations, liners, and treatment methods to create pathway elimination for regulated substances to enter environmental media or effect human health.

Date of Government Version: 11/22/2019 Date Data Arrived at EDR: 11/22/2019 Date Made Active in Reports: 01/28/2020

Number of Days to Update: 67

Source: Environmental Protection Agency

Telephone: 703-603-0695 Last EDR Contact: 02/20/2020

Next Scheduled EDR Contact: 06/08/2020 Data Release Frequency: Varies

### US INST CONTROL: Sites with Institutional Controls

A listing of sites with institutional controls in place. Institutional controls include administrative measures, such as groundwater use restrictions, construction restrictions, property use restrictions, and post remediation care requirements intended to prevent exposure to contaminants remaining on site. Deed restrictions are generally required as part of the institutional controls.

Date of Government Version: 11/22/2019 Date Data Arrived at EDR: 11/22/2019 Date Made Active in Reports: 01/28/2020

Number of Days to Update: 67

Source: Environmental Protection Agency

Telephone: 703-603-0695 Last EDR Contact: 02/20/2020

Next Scheduled EDR Contact: 06/08/2020

Data Release Frequency: Varies

#### Federal ERNS list

ERNS: Emergency Response Notification System

Emergency Response Notification System. ERNS records and stores information on reported releases of oil and hazardous

substances.

Date of Government Version: 09/09/2019 Date Data Arrived at EDR: 09/09/2019 Date Made Active in Reports: 09/23/2019

Number of Days to Update: 14

Source: National Response Center, United States Coast Guard

Telephone: 202-267-2180 Last EDR Contact: 12/19/2019

Next Scheduled EDR Contact: 04/06/2020 Data Release Frequency: Quarterly

### State- and tribal - equivalent NPL

RESPONSE: State Response Sites

Identifies confirmed release sites where DTSC is involved in remediation, either in a lead or oversight capacity. These confirmed release sites are generally high-priority and high potential risk.

Date of Government Version: 10/28/2019 Date Data Arrived at EDR: 10/29/2019 Date Made Active in Reports: 01/07/2020

Number of Days to Update: 70

Source: Department of Toxic Substances Control

Telephone: 916-323-3400 Last EDR Contact: 01/28/2020

Next Scheduled EDR Contact: 05/11/2020 Data Release Frequency: Quarterly

### State- and tribal - equivalent CERCLIS

**ENVIROSTOR:** EnviroStor Database

The Department of Toxic Substances Control's (DTSC's) Site Mitigation and Brownfields Reuse Program's (SMBRP's) EnviroStor database identifies sites that have known contamination or sites for which there may be reasons to investigate further. The database includes the following site types: Federal Superfund sites (National Priorities List (NPL)); State Response, including Military Facilities and State Superfund; Voluntary Cleanup; and School sites. EnviroStor provides similar information to the information that was available in CalSites, and provides additional site information, including, but not limited to, identification of formerly-contaminated properties that have been released for reuse, properties where environmental deed restrictions have been recorded to prevent inappropriate land uses, and risk characterization information that is used to assess potential impacts to public health and the environment at contaminated sites.

Date of Government Version: 10/28/2019 Date Data Arrived at EDR: 10/29/2019 Date Made Active in Reports: 01/07/2020

Number of Days to Update: 70

Source: Department of Toxic Substances Control

Telephone: 916-323-3400 Last EDR Contact: 01/28/2020

Next Scheduled EDR Contact: 05/11/2020 Data Release Frequency: Quarterly

### State and tribal landfill and/or solid waste disposal site lists

SWF/LF (SWIS): Solid Waste Information System

Active, Closed and Inactive Landfills. SWF/LF records typically contain an inventory of solid waste disposal facilities or landfills. These may be active or inactive facilities or open dumps that failed to meet RCRA Section 4004 criteria for solid waste landfills or disposal sites.

Date of Government Version: 11/11/2019 Date Data Arrived at EDR: 11/12/2019 Date Made Active in Reports: 01/08/2020

Number of Days to Update: 57

Source: Department of Resources Recycling and Recovery

Telephone: 916-341-6320 Last EDR Contact: 02/11/2020

Next Scheduled EDR Contact: 05/25/2020 Data Release Frequency: Quarterly

### State and tribal leaking storage tank lists

### LUST REG 3: Leaking Underground Storage Tank Database

Leaking Underground Storage Tank locations. Monterey, San Benito, San Luis Obispo, Santa Barbara, Santa Cruz counties.

Date of Government Version: 05/19/2003 Date Data Arrived at EDR: 05/19/2003 Date Made Active in Reports: 06/02/2003

Number of Days to Update: 14

Source: California Regional Water Quality Control Board Central Coast Region (3)

Telephone: 805-542-4786 Last EDR Contact: 07/18/2011

Next Scheduled EDR Contact: 10/31/2011 Data Release Frequency: No Update Planned

#### LUST REG 2: Fuel Leak List

Leaking Underground Storage Tank locations. Alameda, Contra Costa, Marin, Napa, San Francisco, San Mateo, Santa Clara, Solano, Sonoma counties.

Date of Government Version: 09/30/2004 Date Data Arrived at EDR: 10/20/2004 Date Made Active in Reports: 11/19/2004

Number of Days to Update: 30

Source: California Regional Water Quality Control Board San Francisco Bay Region (2)

Telephone: 510-622-2433 Last EDR Contact: 09/19/2011

Next Scheduled EDR Contact: 01/02/2012

Data Release Frequency: No Update Planned

## LUST REG 9: Leaking Underground Storage Tank Report

Orange, Riverside, San Diego counties. For more current information, please refer to the State Water Resources Control Board's LUST database.

Date of Government Version: 03/01/2001 Date Data Arrived at EDR: 04/23/2001 Date Made Active in Reports: 05/21/2001

Number of Days to Update: 28

Source: California Regional Water Quality Control Board San Diego Region (9)

Telephone: 858-637-5595 Last EDR Contact: 09/26/2011

Next Scheduled EDR Contact: 01/09/2012 Data Release Frequency: No Update Planned

### LUST REG 7: Leaking Underground Storage Tank Case Listing

Leaking Underground Storage Tank locations. Imperial, Riverside, San Diego, Santa Barbara counties.

Date of Government Version: 02/26/2004 Date Data Arrived at EDR: 02/26/2004 Date Made Active in Reports: 03/24/2004

Number of Days to Update: 27

Source: California Regional Water Quality Control Board Colorado River Basin Region (7)

Telephone: 760-776-8943 Last EDR Contact: 08/01/2011

Next Scheduled EDR Contact: 11/14/2011 Data Release Frequency: No Update Planned

## LUST REG 4: Underground Storage Tank Leak List

Los Angeles, Ventura counties. For more current information, please refer to the State Water Resources Control Board's LUST database.

Date of Government Version: 09/07/2004 Date Data Arrived at EDR: 09/07/2004 Date Made Active in Reports: 10/12/2004

Number of Days to Update: 35

Source: California Regional Water Quality Control Board Los Angeles Region (4)

Telephone: 213-576-6710 Last EDR Contact: 09/06/2011

Next Scheduled EDR Contact: 12/19/2011
Data Release Frequency: No Update Planned

### LUST REG 8: Leaking Underground Storage Tanks

California Regional Water Quality Control Board Santa Ana Region (8). For more current information, please refer to the State Water Resources Control Board's LUST database.

Date of Government Version: 02/14/2005 Date Data Arrived at EDR: 02/15/2005 Date Made Active in Reports: 03/28/2005

Number of Days to Update: 41

Source: California Regional Water Quality Control Board Santa Ana Region (8)

Telephone: 909-782-4496 Last EDR Contact: 08/15/2011

Next Scheduled EDR Contact: 11/28/2011 Data Release Frequency: No Update Planned

### LUST REG 6L: Leaking Underground Storage Tank Case Listing

For more current information, please refer to the State Water Resources Control Board's LUST database.

Date of Government Version: 09/09/2003 Date Data Arrived at EDR: 09/10/2003 Date Made Active in Reports: 10/07/2003

Number of Days to Update: 27

Source: California Regional Water Quality Control Board Lahontan Region (6)

Telephone: 530-542-5572 Last EDR Contact: 09/12/2011

Next Scheduled EDR Contact: 12/26/2011 Data Release Frequency: No Update Planned

LUST REG 5: Leaking Underground Storage Tank Database

Leaking Underground Storage Tank locations. Alameda, Alpine, Amador, Butte, Colusa, Contra Costa, Calveras, El Dorado, Fresno, Glenn, Kern, Kings, Lake, Lassen, Madera, Mariposa, Merced, Modoc, Napa, Nevada, Placer, Plumas, Sacramento, San Joaquin, Shasta, Solano, Stanislaus, Sutter, Tehama, Tulare, Tuolumne, Yolo, Yuba counties.

Date of Government Version: 07/01/2008 Date Data Arrived at EDR: 07/22/2008 Date Made Active in Reports: 07/31/2008

Number of Days to Update: 9

Source: California Regional Water Quality Control Board Central Valley Region (5)

Telephone: 916-464-4834 Last EDR Contact: 07/01/2011

Next Scheduled EDR Contact: 10/17/2011
Data Release Frequency: No Update Planned

LUST REG 1: Active Toxic Site Investigation

Del Norte, Humboldt, Lake, Mendocino, Modoc, Siskiyou, Sonoma, Trinity counties. For more current information, please refer to the State Water Resources Control Board's LUST database.

Date of Government Version: 02/01/2001 Date Data Arrived at EDR: 02/28/2001 Date Made Active in Reports: 03/29/2001

Number of Days to Update: 29

Source: California Regional Water Quality Control Board North Coast (1)

Telephone: 707-570-3769 Last EDR Contact: 08/01/2011

Next Scheduled EDR Contact: 11/14/2011
Data Release Frequency: No Update Planned

LUST REG 6V: Leaking Underground Storage Tank Case Listing

Leaking Underground Storage Tank locations. Inyo, Kern, Los Angeles, Mono, San Bernardino counties.

Date of Government Version: 06/07/2005 Date Data Arrived at EDR: 06/07/2005 Date Made Active in Reports: 06/29/2005

Number of Days to Update: 22

Source: California Regional Water Quality Control Board Victorville Branch Office (6)

Telephone: 760-241-7365 Last EDR Contact: 09/12/2011

Next Scheduled EDR Contact: 12/26/2011 Data Release Frequency: No Update Planned

LUST: Leaking Underground Fuel Tank Report (GEOTRACKER)

Leaking Underground Storage Tank (LUST) Sites included in GeoTracker. GeoTracker is the Water Boards data management system for sites that impact, or have the potential to impact, water quality in California, with emphasis on groundwater.

Date of Government Version: 12/09/2019 Date Data Arrived at EDR: 12/10/2019 Date Made Active in Reports: 02/14/2020

Number of Days to Update: 66

Source: State Water Resources Control Board

Telephone: see region list Last EDR Contact: 12/10/2019

Next Scheduled EDR Contact: 03/23/2020 Data Release Frequency: Quarterly

INDIAN LUST R6: Leaking Underground Storage Tanks on Indian Land

LUSTs on Indian land in New Mexico and Oklahoma.

Date of Government Version: 10/02/2019 Date Data Arrived at EDR: 12/04/2019 Date Made Active in Reports: 02/10/2020

Number of Days to Update: 68

Source: EPA Region 6 Telephone: 214-665-6597 Last EDR Contact: 01/24/2020

Next Scheduled EDR Contact: 05/04/2020 Data Release Frequency: Varies

INDIAN LUST R5: Leaking Underground Storage Tanks on Indian Land

Leaking underground storage tanks located on Indian Land in Michigan, Minnesota and Wisconsin.

Date of Government Version: 10/01/2019 Date Data Arrived at EDR: 12/04/2019 Date Made Active in Reports: 02/10/2020

Number of Days to Update: 68

Source: EPA, Region 5 Telephone: 312-886-7439 Last EDR Contact: 01/24/2020

Next Scheduled EDR Contact: 05/04/2020 Data Release Frequency: Varies

INDIAN LUST R7: Leaking Underground Storage Tanks on Indian Land LUSTs on Indian land in Iowa, Kansas, and Nebraska

Date of Government Version: 10/15/2019 Date Data Arrived at EDR: 12/17/2019 Date Made Active in Reports: 02/10/2020

Number of Days to Update: 55

Source: EPA Region 7 Telephone: 913-551-7003 Last EDR Contact: 12/16/2019

Next Scheduled EDR Contact: 05/04/2020 Data Release Frequency: Varies

INDIAN LUST R4: Leaking Underground Storage Tanks on Indian Land LUSTs on Indian land in Florida, Mississippi and North Carolina.

Date of Government Version: 10/10/2019 Date Data Arrived at EDR: 12/05/2019 Date Made Active in Reports: 02/10/2020

Number of Days to Update: 67

Source: EPA Region 4 Telephone: 404-562-8677 Last EDR Contact: 01/24/2020

Next Scheduled EDR Contact: 05/04/2020 Data Release Frequency: Varies

INDIAN LUST R10: Leaking Underground Storage Tanks on Indian Land LUSTs on Indian land in Alaska, Idaho, Oregon and Washington.

Date of Government Version: 10/11/2019 Date Data Arrived at EDR: 12/04/2019 Date Made Active in Reports: 02/10/2020

Number of Days to Update: 68

Source: EPA Region 10 Telephone: 206-553-2857 Last EDR Contact: 01/24/2020

Next Scheduled EDR Contact: 05/04/2020 Data Release Frequency: Varies

INDIAN LUST R8: Leaking Underground Storage Tanks on Indian Land

LUSTs on Indian land in Colorado, Montana, North Dakota, South Dakota, Utah and Wyoming.

Date of Government Version: 10/03/2019
Date Data Arrived at EDR: 12/04/2019
Date Made Active in Reports: 02/14/2020

Number of Days to Update: 72

Source: EPA Region 8 Telephone: 303-312-6271 Last EDR Contact: 01/24/2020

Next Scheduled EDR Contact: 05/04/2020 Data Release Frequency: Varies

INDIAN LUST R1: Leaking Underground Storage Tanks on Indian Land
A listing of leaking underground storage tank locations on Indian Land.

Date of Government Version: 10/01/2019 Date Data Arrived at EDR: 12/04/2019 Date Made Active in Reports: 02/10/2020

Number of Days to Update: 68

Source: EPA Region 1 Telephone: 617-918-1313 Last EDR Contact: 01/24/2020

Next Scheduled EDR Contact: 05/04/2020 Data Release Frequency: Varies

INDIAN LUST R9: Leaking Underground Storage Tanks on Indian Land LUSTs on Indian land in Arizona, California, New Mexico and Nevada

Date of Government Version: 04/08/2019 Date Data Arrived at EDR: 07/29/2019 Date Made Active in Reports: 10/17/2019

Number of Days to Update: 80

Source: Environmental Protection Agency

Telephone: 415-972-3372 Last EDR Contact: 01/24/2020

Next Scheduled EDR Contact: 05/04/2020 Data Release Frequency: Varies

CPS-SLIC: Statewide SLIC Cases (GEOTRACKER)

Cleanup Program Sites (CPS; also known as Site Cleanups [SC] and formerly known as Spills, Leaks, Investigations, and Cleanups [SLIC] sites) included in GeoTracker. GeoTracker is the Water Boards data management system for sites that impact, or have the potential to impact, water quality in California, with emphasis on groundwater.

Date of Government Version: 12/09/2019 Date Data Arrived at EDR: 12/10/2019 Date Made Active in Reports: 02/18/2020

Number of Days to Update: 70

Source: State Water Resources Control Board Telephone: 866-480-1028

Last EDR Contact: 12/10/2019

Next Scheduled EDR Contact: 03/23/2020

Data Release Frequency: Varies

SLIC REG 1: Active Toxic Site Investigations

The SLIC (Spills, Leaks, Investigations and Cleanup) program is designed to protect and restore water quality

from spills, leaks, and similar discharges.

Date of Government Version: 04/03/2003 Date Data Arrived at EDR: 04/07/2003 Date Made Active in Reports: 04/25/2003

Number of Days to Update: 18

Source: California Regional Water Quality Control Board, North Coast Region (1)

Telephone: 707-576-2220 Last EDR Contact: 08/01/2011

Next Scheduled EDR Contact: 11/14/2011 Data Release Frequency: No Update Planned

SLIC REG 2: Spills, Leaks, Investigation & Cleanup Cost Recovery Listing

The SLIC (Spills, Leaks, Investigations and Cleanup) program is designed to protect and restore water quality

from spills, leaks, and similar discharges.

Date of Government Version: 09/30/2004 Date Data Arrived at EDR: 10/20/2004 Date Made Active in Reports: 11/19/2004

Number of Days to Update: 30

Source: Regional Water Quality Control Board San Francisco Bay Region (2)

Telephone: 510-286-0457 Last EDR Contact: 09/19/2011

Next Scheduled EDR Contact: 01/02/2012 Data Release Frequency: No Update Planned

SLIC REG 3: Spills, Leaks, Investigation & Cleanup Cost Recovery Listing

The SLIC (Spills, Leaks, Investigations and Cleanup) program is designed to protect and restore water quality

from spills, leaks, and similar discharges.

Date of Government Version: 05/18/2006 Date Data Arrived at EDR: 05/18/2006 Date Made Active in Reports: 06/15/2006

Number of Days to Update: 28

Source: California Regional Water Quality Control Board Central Coast Region (3)

Telephone: 805-549-3147 Last EDR Contact: 07/18/2011

Next Scheduled EDR Contact: 10/31/2011
Data Release Frequency: No Update Planned

SLIC REG 4: Spills, Leaks, Investigation & Cleanup Cost Recovery Listing

The SLIC (Spills, Leaks, Investigations and Cleanup) program is designed to protect and restore water quality

from spills, leaks, and similar discharges.

Date of Government Version: 11/17/2004 Date Data Arrived at EDR: 11/18/2004 Date Made Active in Reports: 01/04/2005

Number of Days to Update: 47

Source: Region Water Quality Control Board Los Angeles Region (4)

Telephone: 213-576-6600 Last EDR Contact: 07/01/2011

Next Scheduled EDR Contact: 10/17/2011 Data Release Frequency: No Update Planned

SLIC REG 5: Spills, Leaks, Investigation & Cleanup Cost Recovery Listing

The SLIC (Spills, Leaks, Investigations and Cleanup) program is designed to protect and restore water quality

from spills, leaks, and similar discharges.

Date of Government Version: 04/01/2005 Date Data Arrived at EDR: 04/05/2005 Date Made Active in Reports: 04/21/2005

Number of Days to Update: 16

Source: Regional Water Quality Control Board Central Valley Region (5)

Telephone: 916-464-3291 Last EDR Contact: 09/12/2011

Next Scheduled EDR Contact: 12/26/2011 Data Release Frequency: No Update Planned

SLIC REG 6V: Spills, Leaks, Investigation & Cleanup Cost Recovery Listing

The SLIC (Spills, Leaks, Investigations and Cleanup) program is designed to protect and restore water quality

from spills, leaks, and similar discharges.

Date of Government Version: 05/24/2005 Date Data Arrived at EDR: 05/25/2005 Date Made Active in Reports: 06/16/2005

Number of Days to Update: 22

Source: Regional Water Quality Control Board, Victorville Branch

Telephone: 619-241-6583 Last EDR Contact: 08/15/2011

Next Scheduled EDR Contact: 11/28/2011 Data Release Frequency: No Update Planned

SLIC REG 6L: SLIC Sites

The SLIC (Spills, Leaks, Investigations and Cleanup) program is designed to protect and restore water quality

from spills, leaks, and similar discharges.

Date of Government Version: 09/07/2004 Date Data Arrived at EDR: 09/07/2004 Date Made Active in Reports: 10/12/2004

Number of Days to Update: 35

Source: California Regional Water Quality Control Board, Lahontan Region

Telephone: 530-542-5574 Last EDR Contact: 08/15/2011

Next Scheduled EDR Contact: 11/28/2011 Data Release Frequency: No Update Planned

SLIC REG 7: SLIC List

The SLIC (Spills, Leaks, Investigations and Cleanup) program is designed to protect and restore water quality

from spills, leaks, and similar discharges.

Date of Government Version: 11/24/2004 Date Data Arrived at EDR: 11/29/2004 Date Made Active in Reports: 01/04/2005

Number of Days to Update: 36

Source: California Regional Quality Control Board, Colorado River Basin Region

Telephone: 760-346-7491 Last EDR Contact: 08/01/2011

Next Scheduled EDR Contact: 11/14/2011
Data Release Frequency: No Update Planned

SLIC REG 8: Spills, Leaks, Investigation & Cleanup Cost Recovery Listing

The SLIC (Spills, Leaks, Investigations and Cleanup) program is designed to protect and restore water quality

from spills, leaks, and similar discharges.

Date of Government Version: 04/03/2008 Date Data Arrived at EDR: 04/03/2008 Date Made Active in Reports: 04/14/2008

Number of Days to Update: 11

Source: California Region Water Quality Control Board Santa Ana Region (8)

Telephone: 951-782-3298 Last EDR Contact: 09/12/2011

Next Scheduled EDR Contact: 12/26/2011 Data Release Frequency: No Update Planned

SLIC REG 9: Spills, Leaks, Investigation & Cleanup Cost Recovery Listing

The SLIC (Spills, Leaks, Investigations and Cleanup) program is designed to protect and restore water quality

from spills, leaks, and similar discharges.

Date of Government Version: 09/10/2007 Date Data Arrived at EDR: 09/11/2007 Date Made Active in Reports: 09/28/2007

Number of Days to Update: 17

Source: California Regional Water Quality Control Board San Diego Region (9)

Telephone: 858-467-2980 Last EDR Contact: 08/08/2011

Next Scheduled EDR Contact: 11/21/2011 Data Release Frequency: No Update Planned

### State and tribal registered storage tank lists

FEMA UST: Underground Storage Tank Listing

A listing of all FEMA owned underground storage tanks.

Date of Government Version: 08/27/2019 Date Data Arrived at EDR: 08/28/2019 Date Made Active in Reports: 11/11/2019

Number of Days to Update: 75

Source: FEMA

Telephone: 202-646-5797 Last EDR Contact: 01/21/2020

Next Scheduled EDR Contact: 04/20/2020 Data Release Frequency: Varies

MILITARY UST SITES: Military UST Sites (GEOTRACKER)

Military ust sites

Date of Government Version: 12/09/2019 Date Data Arrived at EDR: 12/10/2019 Date Made Active in Reports: 02/18/2020

Number of Days to Update: 70

Source: State Water Resources Control Board

Telephone: 866-480-1028 Last EDR Contact: 12/10/2019

Next Scheduled EDR Contact: 03/23/2020

Data Release Frequency: Varies

UST CLOSURE: Proposed Closure of Underground Storage Tank (UST) Cases

UST cases that are being considered for closure by either the State Water Resources Control Board or the Executive Director have been posted for a 60-day public comment period. UST Case Closures being proposed for consideration by the State Water Resources Control Board. These are primarily UST cases that meet closure criteria under the decisional framework in State Water Board Resolution No. 92-49 and other Board orders. UST Case Closures proposed for consideration by the Executive Director pursuant to State Water Board Resolution No. 2012-0061. These are cases that meet the criteria of the Low-Threat UST Case Closure Policy. UST Case Closure Review Denials and Approved Orders.

Date of Government Version: 12/06/2019 Date Data Arrived at EDR: 12/10/2019 Date Made Active in Reports: 02/25/2020

Number of Days to Update: 77

Source: State Water Resources Control Board

Telephone: 916-327-7844 Last EDR Contact: 12/10/2019

Next Scheduled EDR Contact: 03/23/2020 Data Release Frequency: Varies

UST: Active UST Facilities

Active UST facilities gathered from the local regulatory agencies

Date of Government Version: 12/09/2019 Date Data Arrived at EDR: 12/10/2019 Date Made Active in Reports: 02/21/2020

Number of Days to Update: 73

Source: SWRCB Telephone: 916-341-5851 Last EDR Contact: 12/10/2019

Next Scheduled EDR Contact: 03/23/2020 Data Release Frequency: Semi-Annually

AST: Aboveground Petroleum Storage Tank Facilities

A listing of aboveground storage tank petroleum storage tank locations.

Date of Government Version: 07/06/2016 Date Data Arrived at EDR: 07/12/2016 Date Made Active in Reports: 09/19/2016

Number of Days to Update: 69

Source: California Environmental Protection Agency

Telephone: 916-327-5092 Last EDR Contact: 12/11/2019

Next Scheduled EDR Contact: 03/30/2020 Data Release Frequency: Varies

INDIAN UST R10: Underground Storage Tanks on Indian Land

The Indian Underground Storage Tank (UST) database provides information about underground storage tanks on Indian land in EPA Region 10 (Alaska, Idaho, Oregon, Washington, and Tribal Nations).

Date of Government Version: 10/11/2019 Date Data Arrived at EDR: 12/04/2019 Date Made Active in Reports: 02/10/2020

Number of Days to Update: 68

Source: EPA Region 10 Telephone: 206-553-2857 Last EDR Contact: 01/24/2020

Next Scheduled EDR Contact: 05/04/2020

Data Release Frequency: Varies

INDIAN UST R1: Underground Storage Tanks on Indian Land

The Indian Underground Storage Tank (UST) database provides information about underground storage tanks on Indian land in EPA Region 1 (Connecticut, Maine, Massachusetts, New Hampshire, Rhode Island, Vermont and ten Tribal Nations).

Date of Government Version: 10/01/2019 Date Data Arrived at EDR: 12/04/2019 Date Made Active in Reports: 02/10/2020

Number of Days to Update: 68

Source: EPA, Region 1 Telephone: 617-918-1313 Last EDR Contact: 01/24/2020

Next Scheduled EDR Contact: 05/04/2020 Data Release Frequency: Varies

INDIAN UST R9: Underground Storage Tanks on Indian Land

The Indian Underground Storage Tank (UST) database provides information about underground storage tanks on Indian land in EPA Region 9 (Arizona, California, Hawaii, Nevada, the Pacific Islands, and Tribal Nations).

Date of Government Version: 04/08/2019 Date Data Arrived at EDR: 07/29/2019 Date Made Active in Reports: 10/17/2019

Number of Days to Update: 80

Source: EPA Region 9 Telephone: 415-972-3368 Last EDR Contact: 01/24/2020

Next Scheduled EDR Contact: 05/04/2020 Data Release Frequency: Varies

INDIAN UST R4: Underground Storage Tanks on Indian Land

The Indian Underground Storage Tank (UST) database provides information about underground storage tanks on Indian land in EPA Region 4 (Alabama, Florida, Georgia, Kentucky, Mississippi, North Carolina, South Carolina, Tennessee and Tribal Nations)

Date of Government Version: 10/10/2019 Date Data Arrived at EDR: 12/05/2019 Date Made Active in Reports: 02/10/2020

Number of Days to Update: 67

Source: EPA Region 4 Telephone: 404-562-9424 Last EDR Contact: 01/24/2020

Next Scheduled EDR Contact: 05/04/2020 Data Release Frequency: Varies

INDIAN UST R5: Underground Storage Tanks on Indian Land

The Indian Underground Storage Tank (UST) database provides information about underground storage tanks on Indian land in EPA Region 5 (Michigan, Minnesota and Wisconsin and Tribal Nations).

Date of Government Version: 10/01/2019 Date Data Arrived at EDR: 12/04/2019 Date Made Active in Reports: 02/10/2020

Number of Days to Update: 68

Source: EPA Region 5 Telephone: 312-886-6136 Last EDR Contact: 01/24/2020

Next Scheduled EDR Contact: 05/04/2020 Data Release Frequency: Varies

INDIAN UST R6: Underground Storage Tanks on Indian Land

The Indian Underground Storage Tank (UST) database provides information about underground storage tanks on Indian land in EPA Region 6 (Louisiana, Arkansas, Oklahoma, New Mexico, Texas and 65 Tribes).

Date of Government Version: 10/02/2019 Date Data Arrived at EDR: 12/04/2019 Date Made Active in Reports: 02/10/2020

Number of Days to Update: 68

Source: EPA Region 6 Telephone: 214-665-7591 Last EDR Contact: 01/24/2020

Next Scheduled EDR Contact: 05/04/2020 Data Release Frequency: Varies

INDIAN UST R7: Underground Storage Tanks on Indian Land

The Indian Underground Storage Tank (UST) database provides information about underground storage tanks on Indian land in EPA Region 7 (Iowa, Kansas, Missouri, Nebraska, and 9 Tribal Nations).

Date of Government Version: 10/11/2019 Date Data Arrived at EDR: 12/04/2019 Date Made Active in Reports: 02/10/2020

Number of Days to Update: 68

Source: EPA Region 7 Telephone: 913-551-7003 Last EDR Contact: 01/24/2020

Next Scheduled EDR Contact: 05/04/2020

Data Release Frequency: Varies

INDIAN UST R8: Underground Storage Tanks on Indian Land

The Indian Underground Storage Tank (UST) database provides information about underground storage tanks on Indian land in EPA Region 8 (Colorado, Montana, North Dakota, South Dakota, Utah, Wyoming and 27 Tribal Nations).

Date of Government Version: 10/03/2019 Date Data Arrived at EDR: 12/04/2019 Date Made Active in Reports: 02/14/2020

Number of Days to Update: 72

Source: EPA Region 8 Telephone: 303-312-6137 Last EDR Contact: 01/24/2020

Next Scheduled EDR Contact: 05/04/2020 Data Release Frequency: Varies

### State and tribal voluntary cleanup sites

INDIAN VCP R1: Voluntary Cleanup Priority Listing

A listing of voluntary cleanup priority sites located on Indian Land located in Region 1.

Date of Government Version: 07/27/2015 Date Data Arrived at EDR: 09/29/2015 Date Made Active in Reports: 02/18/2016

Number of Days to Update: 142

Source: EPA, Region 1 Telephone: 617-918-1102 Last EDR Contact: 12/17/2019

Next Scheduled EDR Contact: 04/06/2020 Data Release Frequency: Varies

VCP: Voluntary Cleanup Program Properties

Contains low threat level properties with either confirmed or unconfirmed releases and the project proponents have request that DTSC oversee investigation and/or cleanup activities and have agreed to provide coverage for DTSC's costs.

Date of Government Version: 10/28/2019 Date Data Arrived at EDR: 10/29/2019 Date Made Active in Reports: 01/07/2020

Number of Days to Update: 70

Source: Department of Toxic Substances Control

Telephone: 916-323-3400 Last EDR Contact: 01/28/2020

Next Scheduled EDR Contact: 05/11/2020 Data Release Frequency: Quarterly

INDIAN VCP R7: Voluntary Cleanup Priority Lisitng

A listing of voluntary cleanup priority sites located on Indian Land located in Region 7.

Date of Government Version: 03/20/2008 Date Data Arrived at EDR: 04/22/2008 Date Made Active in Reports: 05/19/2008

Number of Days to Update: 27

Source: EPA, Region 7 Telephone: 913-551-7365 Last EDR Contact: 04/20/2009

Next Scheduled EDR Contact: 07/20/2009 Data Release Frequency: Varies

#### State and tribal Brownfields sites

BROWNFIELDS: Considered Brownfieds Sites Listing

A listing of sites the SWRCB considers to be Brownfields since these are sites have come to them through the MOA

Date of Government Version: 12/18/2019 Date Data Arrived at EDR: 12/19/2019 Date Made Active in Reports: 02/19/2020

Number of Days to Update: 62

Source: State Water Resources Control Board

Telephone: 916-323-7905 Last EDR Contact: 12/19/2019

Next Scheduled EDR Contact: 04/06/2020 Data Release Frequency: Quarterly

### ADDITIONAL ENVIRONMENTAL RECORDS

### Local Brownfield lists

US BROWNFIELDS: A Listing of Brownfields Sites

Brownfields are real property, the expansion, redevelopment, or reuse of which may be complicated by the presence or potential presence of a hazardous substance, pollutant, or contaminant. Cleaning up and reinvesting in these properties takes development pressures off of undeveloped, open land, and both improves and protects the environment. Assessment, Cleanup and Redevelopment Exchange System (ACRES) stores information reported by EPA Brownfields grant recipients on brownfields properties assessed or cleaned up with grant funding as well as information on Targeted Brownfields Assessments performed by EPA Regions. A listing of ACRES Brownfield sites is obtained from Cleanups in My Community. Cleanups in My Community provides information on Brownfields properties for which information is reported back to EPA, as well as areas served by Brownfields grant programs.

Date of Government Version: 06/03/2019 Date Data Arrived at EDR: 06/04/2019 Date Made Active in Reports: 08/26/2019

Number of Days to Update: 83

Source: Environmental Protection Agency

Telephone: 202-566-2777 Last EDR Contact: 12/16/2019

Next Scheduled EDR Contact: 03/30/2020 Data Release Frequency: Semi-Annually

### Local Lists of Landfill / Solid Waste Disposal Sites

WMUDS/SWAT: Waste Management Unit Database

Waste Management Unit Database System. WMUDS is used by the State Water Resources Control Board staff and the Regional Water Quality Control Boards for program tracking and inventory of waste management units. WMUDS is composed of the following databases: Facility Information, Scheduled Inspections Information, Waste Management Unit Information, SWAT Program Information, SWAT Report Summary Information, SWAT Report Summary Data, Chapter 15 (formerly Subchapter 15) Information, Chapter 15 Monitoring Parameters, TPCA Program Information, RCRA Program Information, Closure Information, and Interested Parties Information.

Date of Government Version: 04/01/2000 Date Data Arrived at EDR: 04/10/2000 Date Made Active in Reports: 05/10/2000

Number of Days to Update: 30

Source: State Water Resources Control Board

Telephone: 916-227-4448 Last EDR Contact: 01/24/2020

Next Scheduled EDR Contact: 05/11/2020 Data Release Frequency: No Update Planned

SWRCY: Recycler Database

A listing of recycling facilities in California.

Date of Government Version: 12/09/2019 Date Data Arrived at EDR: 12/10/2019 Date Made Active in Reports: 02/19/2020

Number of Days to Update: 71

Source: Department of Conservation

Telephone: 916-323-3836 Last EDR Contact: 12/10/2019

Next Scheduled EDR Contact: 03/23/2020 Data Release Frequency: Quarterly

HAULERS: Registered Waste Tire Haulers Listing A listing of registered waste tire haulers.

Date of Government Version: 11/15/2019 Date Data Arrived at EDR: 11/15/2019 Date Made Active in Reports: 01/23/2020

Number of Days to Update: 69

Source: Integrated Waste Management Board

Telephone: 916-341-6422 Last EDR Contact: 02/07/2020

Next Scheduled EDR Contact: 05/25/2020 Data Release Frequency: Varies

INDIAN ODI: Report on the Status of Open Dumps on Indian Lands

Location of open dumps on Indian land.

Date of Government Version: 12/31/1998 Date Data Arrived at EDR: 12/03/2007 Date Made Active in Reports: 01/24/2008

Number of Days to Update: 52

Source: Environmental Protection Agency

Telephone: 703-308-8245 Last EDR Contact: 01/27/2020

Next Scheduled EDR Contact: 05/11/2020 Data Release Frequency: Varies

DEBRIS REGION 9: Torres Martinez Reservation Illegal Dump Site Locations

A listing of illegal dump sites location on the Torres Martinez Indian Reservation located in eastern Riverside County and northern Imperial County, California.

Date of Government Version: 01/12/2009 Date Data Arrived at EDR: 05/07/2009 Date Made Active in Reports: 09/21/2009

Number of Days to Update: 137

Source: EPA, Region 9 Telephone: 415-947-4219 Last EDR Contact: 01/17/2020

Next Scheduled EDR Contact: 05/04/2020 Data Release Frequency: No Update Planned

ODI: Open Dump Inventory

An open dump is defined as a disposal facility that does not comply with one or more of the Part 257 or Part 258 Subtitle D Criteria.

Date of Government Version: 06/30/1985 Date Data Arrived at EDR: 08/09/2004 Date Made Active in Reports: 09/17/2004

Number of Days to Update: 39

Source: Environmental Protection Agency

Telephone: 800-424-9346 Last EDR Contact: 06/09/2004 Next Scheduled EDR Contact: N/A

Data Release Frequency: No Update Planned

IHS OPEN DUMPS: Open Dumps on Indian Land

A listing of all open dumps located on Indian Land in the United States.

Date of Government Version: 04/01/2014
Date Data Arrived at EDR: 08/06/2014
Date Made Active in Reports: 01/29/2015

Number of Days to Update: 176

Source: Department of Health & Human Serivces, Indian Health Service

Telephone: 301-443-1452 Last EDR Contact: 01/31/2020

Next Scheduled EDR Contact: 05/11/2020

Data Release Frequency: Varies

#### Local Lists of Hazardous waste / Contaminated Sites

US HIST CDL: National Clandestine Laboratory Register

A listing of clandestine drug lab locations that have been removed from the DEAs National Clandestine Laboratory Register.

Date of Government Version: 06/11/2019 Date Data Arrived at EDR: 06/13/2019 Date Made Active in Reports: 09/03/2019

Number of Days to Update: 82

Source: Drug Enforcement Administration

Telephone: 202-307-1000 Last EDR Contact: 02/21/2020

Next Scheduled EDR Contact: 06/08/2020 Data Release Frequency: No Update Planned

HIST CAL-SITES: Calsites Database

The Calsites database contains potential or confirmed hazardous substance release properties. In 1996, California EPA reevaluated and significantly reduced the number of sites in the Calsites database. No longer updated by the state agency. It has been replaced by ENVIROSTOR.

Date of Government Version: 08/08/2005 Date Data Arrived at EDR: 08/03/2006 Date Made Active in Reports: 08/24/2006

Number of Days to Update: 21

Source: Department of Toxic Substance Control

Telephone: 916-323-3400 Last EDR Contact: 02/23/2009

Next Scheduled EDR Contact: 05/25/2009 Data Release Frequency: No Update Planned

SCH: School Property Evaluation Program

This category contains proposed and existing school sites that are being evaluated by DTSC for possible hazardous materials contamination. In some cases, these properties may be listed in the CalSites category depending on the level of threat to public health and safety or the environment they pose.

Date of Government Version: 10/28/2019 Date Data Arrived at EDR: 10/29/2019 Date Made Active in Reports: 01/07/2020

Number of Days to Update: 70

Source: Department of Toxic Substances Control

Telephone: 916-323-3400 Last EDR Contact: 01/28/2020

Next Scheduled EDR Contact: 05/11/2020 Data Release Frequency: Quarterly

CDL: Clandestine Drug Labs

A listing of drug lab locations. Listing of a location in this database does not indicate that any illegal drug lab materials were or were not present there, and does not constitute a determination that the location either requires or does not require additional cleanup work.

Date of Government Version: 06/30/2018 Date Data Arrived at EDR: 07/16/2019 Date Made Active in Reports: 09/24/2019

Number of Days to Update: 70

Source: Department of Toxic Substances Control

Telephone: 916-255-6504 Last EDR Contact: 01/06/2020

Next Scheduled EDR Contact: 04/20/2020

Data Release Frequency: Varies

TOXIC PITS: Toxic Pits Cleanup Act Sites

Toxic PITS Cleanup Act Sites. TOXIC PITS identifies sites suspected of containing hazardous substances where cleanup has not yet been completed.

Date of Government Version: 07/01/1995 Date Data Arrived at EDR: 08/30/1995 Date Made Active in Reports: 09/26/1995

Number of Days to Update: 27

Source: State Water Resources Control Board

Telephone: 916-227-4364 Last EDR Contact: 01/26/2009

Next Scheduled EDR Contact: 04/27/2009 Data Release Frequency: No Update Planned

CERS HAZ WASTE: CERS HAZ WASTE

List of sites in the California Environmental Protection Agency (CalEPA) Regulated Site Portal which fall under the Hazardous Chemical Management, Hazardous Waste Onsite Treatment, Household Hazardous Waste Collection, Hazardous Waste Generator, and RCRA LQ HW Generator programs.

Date of Government Version: 10/21/2019 Date Data Arrived at EDR: 10/22/2019 Date Made Active in Reports: 01/02/2020

Number of Days to Update: 72

Source: CalEPA

Telephone: 916-323-2514 Last EDR Contact: 01/22/2020

Next Scheduled EDR Contact: 05/04/2020 Data Release Frequency: Quarterly

US CDL: Clandestine Drug Labs

A listing of clandestine drug lab locations. The U.S. Department of Justice ("the Department") provides this web site as a public service. It contains addresses of some locations where law enforcement agencies reported they found chemicals or other items that indicated the presence of either clandestine drug laboratories or dumpsites. In most cases, the source of the entries is not the Department, and the Department has not verified the entry and does not guarantee its accuracy. Members of the public must verify the accuracy of all entries by, for example, contacting local law enforcement and local health departments.

Date of Government Version: 06/11/2019 Date Data Arrived at EDR: 06/13/2019 Date Made Active in Reports: 09/03/2019

Number of Days to Update: 82

Source: Drug Enforcement Administration

Telephone: 202-307-1000 Last EDR Contact: 02/21/2020

Next Scheduled EDR Contact: 06/08/2020 Data Release Frequency: Quarterly

PFAS: PFAS Contamination Site Location Listing

A listing of PFAS contaminated sites included in the GeoTracker database.

Date of Government Version: 12/09/2019 Date Data Arrived at EDR: 12/10/2019 Date Made Active in Reports: 02/19/2020

Number of Days to Update: 71

Source: State Water Resources Control Board

Telephone: 866-480-1028 Last EDR Contact: 12/10/2019

Next Scheduled EDR Contact: 03/23/2020

Data Release Frequency: Varies

### Local Lists of Registered Storage Tanks

SWEEPS UST: SWEEPS UST Listing

Statewide Environmental Evaluation and Planning System. This underground storage tank listing was updated and maintained by a company contacted by the SWRCB in the early 1990's. The listing is no longer updated or maintained. The local agency is the contact for more information on a site on the SWEEPS list.

Date of Government Version: 06/01/1994 Date Data Arrived at EDR: 07/07/2005 Date Made Active in Reports: 08/11/2005

Number of Days to Update: 35

Source: State Water Resources Control Board

Telephone: N/A

Last EDR Contact: 06/03/2005 Next Scheduled EDR Contact: N/A

Data Release Frequency: No Update Planned

UST MENDOCINO: Mendocino County UST Database

A listing of underground storage tank locations in Mendocino County.

Date of Government Version: 12/19/2019 Date Data Arrived at EDR: 12/23/2019 Date Made Active in Reports: 02/21/2020

Number of Days to Update: 60

Source: Department of Public Health

Telephone: 707-463-4466 Last EDR Contact: 02/21/2020

Next Scheduled EDR Contact: 06/08/2020 Data Release Frequency: Annually

HIST UST: Hazardous Substance Storage Container Database

The Hazardous Substance Storage Container Database is a historical listing of UST sites. Refer to local/county source for current data.

Date of Government Version: 10/15/1990 Date Data Arrived at EDR: 01/25/1991 Date Made Active in Reports: 02/12/1991

Number of Days to Update: 18

Source: State Water Resources Control Board

Telephone: 916-341-5851 Last EDR Contact: 07/26/2001 Next Scheduled EDR Contact: N/A

Data Release Frequency: No Update Planned

SAN FRANCISCO AST: Aboveground Storage Tank Site Listing

Aboveground storage tank sites

Date of Government Version: 08/01/2019 Date Data Arrived at EDR: 08/02/2019 Date Made Active in Reports: 10/11/2019

Number of Days to Update: 70

Source: San Francisco County Department of Public Health

Telephone: 415-252-3896 Last EDR Contact: 01/31/2020

Next Scheduled EDR Contact: 05/18/2020 Data Release Frequency: Varies

CA FID UST: Facility Inventory Database

The Facility Inventory Database (FID) contains a historical listing of active and inactive underground storage tank locations from the State Water Resource Control Board. Refer to local/county source for current data.

Date of Government Version: 10/31/1994 Date Data Arrived at EDR: 09/05/1995 Date Made Active in Reports: 09/29/1995

Number of Days to Update: 24

Source: California Environmental Protection Agency

Telephone: 916-341-5851 Last EDR Contact: 12/28/1998 Next Scheduled EDR Contact: N/A

Data Release Frequency: No Update Planned

CERS TANKS: California Environmental Reporting System (CERS) Tanks

List of sites in the California Environmental Protection Agency (CalEPA) Regulated Site Portal which fall under the Aboveground Petroleum Storage and Underground Storage Tank regulatory programs.

Date of Government Version: 10/21/2019 Date Data Arrived at EDR: 10/22/2019 Date Made Active in Reports: 01/03/2020

Number of Days to Update: 73

Source: California Environmental Protection Agency

Telephone: 916-323-2514 Last EDR Contact: 01/22/2020

Next Scheduled EDR Contact: 05/04/2020 Data Release Frequency: Quarterly

### Local Land Records

LIENS: Environmental Liens Listing

A listing of property locations with environmental liens for California where DTSC is a lien holder.

Date of Government Version: 12/02/2019 Date Data Arrived at EDR: 12/04/2019 Date Made Active in Reports: 02/04/2020

Number of Days to Update: 62

Source: Department of Toxic Substances Control

Telephone: 916-323-3400 Last EDR Contact: 12/02/2019

Next Scheduled EDR Contact: 03/16/2020

Data Release Frequency: Varies

#### LIENS 2: CERCLA Lien Information

A Federal CERCLA ('Superfund') lien can exist by operation of law at any site or property at which EPA has spent Superfund monies. These monies are spent to investigate and address releases and threatened releases of contamination. CERCLIS provides information as to the identity of these sites and properties.

Date of Government Version: 01/30/2020 Date Data Arrived at EDR: 02/05/2020 Date Made Active in Reports: 02/14/2020

Number of Days to Update: 9

Source: Environmental Protection Agency

Telephone: 202-564-6023 Last EDR Contact: 02/05/2020

Next Scheduled EDR Contact: 04/13/2020 Data Release Frequency: Semi-Annually

**DEED: Deed Restriction Listing** 

Site Mitigation and Brownfields Reuse Program Facility Sites with Deed Restrictions & Hazardous Waste Management Program Facility Sites with Deed / Land Use Restriction. The DTSC Site Mitigation and Brownfields Reuse Program (SMBRP) list includes sites cleaned up under the program's oversight and generally does not include current or former hazardous waste facilities that required a hazardous waste facility permit. The list represents deed restrictions that are active. Some sites have multiple deed restrictions. The DTSC Hazardous Waste Management Program (HWMP) has developed a list of current or former hazardous waste facilities that have a recorded land use restriction at the local county recorder's office. The land use restrictions on this list were required by the DTSC HWMP as a result of the presence of hazardous substances that remain on site after the facility (or part of the facility) has been closed or cleaned up. The types of land use restriction include deed notice, deed restriction, or a land use restriction that binds current and future owners.

Date of Government Version: 12/03/2019 Date Data Arrived at EDR: 12/04/2019 Date Made Active in Reports: 02/04/2020

Number of Days to Update: 62

Source: DTSC and SWRCB Telephone: 916-323-3400 Last EDR Contact: 12/04/2019

Next Scheduled EDR Contact: 03/16/2020 Data Release Frequency: Semi-Annually

### Records of Emergency Release Reports

HMIRS: Hazardous Materials Information Reporting System

Hazardous Materials Incident Report System. HMIRS contains hazardous material spill incidents reported to DOT.

Date of Government Version: 12/05/2019 Date Data Arrived at EDR: 12/06/2019 Date Made Active in Reports: 02/14/2020

Number of Days to Update: 70

Source: U.S. Department of Transportation

Telephone: 202-366-4555 Last EDR Contact: 12/06/2019

Next Scheduled EDR Contact: 04/06/2020 Data Release Frequency: Quarterly

CHMIRS: California Hazardous Material Incident Report System

California Hazardous Material Incident Reporting System. CHMIRS contains information on reported hazardous material incidents (accidental releases or spills).

Date of Government Version: 05/15/2019 Date Data Arrived at EDR: 06/24/2019 Date Made Active in Reports: 08/21/2019

Number of Days to Update: 58

Source: Office of Emergency Services

Telephone: 916-845-8400 Last EDR Contact: 01/22/2020

Next Scheduled EDR Contact: 05/04/2020 Data Release Frequency: Semi-Annually

LDS: Land Disposal Sites Listing (GEOTRACKER)

Land Disposal sites (Landfills) included in GeoTracker. GeoTracker is the Water Boards data management system for sites that impact, or have the potential to impact, water quality in California, with emphasis on groundwater.

Date of Government Version: 12/09/2019 Date Data Arrived at EDR: 12/10/2019 Date Made Active in Reports: 02/14/2020

Number of Days to Update: 66

Source: State Water Qualitty Control Board

Telephone: 866-480-1028 Last EDR Contact: 12/10/2019

Next Scheduled EDR Contact: 03/23/2020 Data Release Frequency: Quarterly

MCS: Military Cleanup Sites Listing (GEOTRACKER)

Military sites (consisting of: Military UST sites; Military Privatized sites; and Military Cleanup sites [formerly known as DoD non UST]) included in GeoTracker. GeoTracker is the Water Boards data management system for sites that impact, or have the potential to impact, water quality in California, with emphasis on groundwater.

Date of Government Version: 12/09/2019 Date Data Arrived at EDR: 12/10/2019 Date Made Active in Reports: 02/18/2020

Number of Days to Update: 70

Source: State Water Resources Control Board

Telephone: 866-480-1028 Last EDR Contact: 12/10/2019

Next Scheduled EDR Contact: 03/23/2020 Data Release Frequency: Quarterly

### SPILLS 90: SPILLS90 data from FirstSearch

Spills 90 includes those spill and release records available exclusively from FirstSearch databases. Typically, they may include chemical, oil and/or hazardous substance spills recorded after 1990. Duplicate records that are already included in EDR incident and release records are not included in Spills 90.

Date of Government Version: 06/06/2012 Date Data Arrived at EDR: 01/03/2013 Date Made Active in Reports: 02/22/2013

Number of Days to Update: 50

Source: FirstSearch Telephone: N/A

Last EDR Contact: 01/03/2013 Next Scheduled EDR Contact: N/A

Data Release Frequency: No Update Planned

#### Other Ascertainable Records

### RCRA NonGen / NLR: RCRA - Non Generators / No Longer Regulated

RCRAInfo is EPA's comprehensive information system, providing access to data supporting the Resource Conservation and Recovery Act (RCRA) of 1976 and the Hazardous and Solid Waste Amendments (HSWA) of 1984. The database includes selective information on sites which generate, transport, store, treat and/or dispose of hazardous waste as defined by the Resource Conservation and Recovery Act (RCRA). Non-Generators do not presently generate hazardous waste.

Date of Government Version: 12/16/2019 Date Data Arrived at EDR: 12/16/2019 Date Made Active in Reports: 12/20/2019

Number of Days to Update: 4

Source: Environmental Protection Agency

Telephone: (415) 495-8895 Last EDR Contact: 12/16/2019

Next Scheduled EDR Contact: 04/06/2020 Data Release Frequency: Quarterly

### FUDS: Formerly Used Defense Sites

The listing includes locations of Formerly Used Defense Sites properties where the US Army Corps of Engineers is actively working or will take necessary cleanup actions.

Date of Government Version: 11/12/2019 Date Data Arrived at EDR: 11/19/2019 Date Made Active in Reports: 01/28/2020

Number of Days to Update: 70

Source: U.S. Army Corps of Engineers

Telephone: 202-528-4285 Last EDR Contact: 02/19/2020

Next Scheduled EDR Contact: 06/01/2020 Data Release Frequency: Varies

## DOD: Department of Defense Sites

This data set consists of federally owned or administered lands, administered by the Department of Defense, that have any area equal to or greater than 640 acres of the United States, Puerto Rico, and the U.S. Virgin Islands.

Date of Government Version: 12/31/2005 Date Data Arrived at EDR: 11/10/2006 Date Made Active in Reports: 01/11/2007

Number of Days to Update: 62

Source: USGS

Telephone: 888-275-8747 Last EDR Contact: 01/10/2020

Next Scheduled EDR Contact: 04/20/2020 Data Release Frequency: Semi-Annually

### FEDLAND: Federal and Indian Lands

Federally and Indian administrated lands of the United States. Lands included are administrated by: Army Corps of Engineers, Bureau of Reclamation, National Wild and Scenic River, National Wildlife Refuge, Public Domain Land, Wilderness, Wilderness Study Area, Wildlife Management Area, Bureau of Indian Affairs, Bureau of Land Management, Department of Justice, Forest Service, Fish and Wildlife Service, National Park Service.

Date of Government Version: 04/02/2018
Date Data Arrived at EDR: 04/11/2018
Date Made Active in Reports: 11/06/2019

Number of Days to Update: 574

Source: U.S. Geological Survey Telephone: 888-275-8747 Last EDR Contact: 01/09/2020

Next Scheduled EDR Contact: 04/20/2020

Data Release Frequency: N/A

## SCRD DRYCLEANERS: State Coalition for Remediation of Drycleaners Listing

The State Coalition for Remediation of Drycleaners was established in 1998, with support from the U.S. EPA Office of Superfund Remediation and Technology Innovation. It is comprised of representatives of states with established drycleaner remediation programs. Currently the member states are Alabama, Connecticut, Florida, Illinois, Kansas, Minnesota, Missouri, North Carolina, Oregon, South Carolina, Tennessee, Texas, and Wisconsin.

Date of Government Version: 01/01/2017 Date Data Arrived at EDR: 02/03/2017 Date Made Active in Reports: 04/07/2017

Number of Days to Update: 63

Source: Environmental Protection Agency

Telephone: 615-532-8599 Last EDR Contact: 02/13/2020

Next Scheduled EDR Contact: 05/25/2020 Data Release Frequency: Varies

### US FIN ASSUR: Financial Assurance Information

All owners and operators of facilities that treat, store, or dispose of hazardous waste are required to provide proof that they will have sufficient funds to pay for the clean up, closure, and post-closure care of their facilities.

Date of Government Version: 09/23/2019 Date Data Arrived at EDR: 09/24/2019 Date Made Active in Reports: 12/20/2019

Number of Days to Update: 87

Source: Environmental Protection Agency

Telephone: 202-566-1917 Last EDR Contact: 12/19/2019

Next Scheduled EDR Contact: 04/06/2020 Data Release Frequency: Quarterly

#### EPA WATCH LIST: EPA WATCH LIST

EPA maintains a "Watch List" to facilitate dialogue between EPA, state and local environmental agencies on enforcement matters relating to facilities with alleged violations identified as either significant or high priority. Being on the Watch List does not mean that the facility has actually violated the law only that an investigation by EPA or a state or local environmental agency has led those organizations to allege that an unproven violation has in fact occurred. Being on the Watch List does not represent a higher level of concern regarding the alleged violations that were detected, but instead indicates cases requiring additional dialogue between EPA, state and local agencies - primarily because of the length of time the alleged violation has gone unaddressed or unresolved.

Date of Government Version: 08/30/2013 Date Data Arrived at EDR: 03/21/2014 Date Made Active in Reports: 06/17/2014

Number of Days to Update: 88

Source: Environmental Protection Agency

Telephone: 617-520-3000 Last EDR Contact: 02/03/2020

Next Scheduled EDR Contact: 05/18/2020 Data Release Frequency: Quarterly

### 2020 COR ACTION: 2020 Corrective Action Program List

The EPA has set ambitious goals for the RCRA Corrective Action program by creating the 2020 Corrective Action Universe. This RCRA cleanup baseline includes facilities expected to need corrective action. The 2020 universe contains a wide variety of sites. Some properties are heavily contaminated while others were contaminated but have since been cleaned up. Still others have not been fully investigated yet, and may require little or no remediation. Inclusion in the 2020 Universe does not necessarily imply failure on the part of a facility to meet its RCRA obligations.

Date of Government Version: 09/30/2017 Date Data Arrived at EDR: 05/08/2018 Date Made Active in Reports: 07/20/2018

Number of Days to Update: 73

Source: Environmental Protection Agency

Telephone: 703-308-4044 Last EDR Contact: 02/07/2020

Next Scheduled EDR Contact: 05/18/2020

Data Release Frequency: Varies

### TSCA: Toxic Substances Control Act

Toxic Substances Control Act. TSCA identifies manufacturers and importers of chemical substances included on the TSCA Chemical Substance Inventory list. It includes data on the production volume of these substances by plant site.

Date of Government Version: 12/31/2016 Date Data Arrived at EDR: 06/21/2017 Date Made Active in Reports: 01/05/2018

Number of Days to Update: 198

Source: EPA

Telephone: 202-260-5521 Last EDR Contact: 12/20/2019

Next Scheduled EDR Contact: 03/30/2020 Data Release Frequency: Every 4 Years

## TRIS: Toxic Chemical Release Inventory System

Toxic Release Inventory System. TRIS identifies facilities which release toxic chemicals to the air, water and land in reportable quantities under SARA Title III Section 313.

Date of Government Version: 12/31/2017 Date Data Arrived at EDR: 11/16/2018 Date Made Active in Reports: 11/21/2019

Number of Days to Update: 370

Source: EPA

Telephone: 202-566-0250 Last EDR Contact: 02/05/2020

Next Scheduled EDR Contact: 06/01/2020 Data Release Frequency: Annually

SSTS: Section 7 Tracking Systems

Section 7 of the Federal Insecticide, Fungicide and Rodenticide Act, as amended (92 Stat. 829) requires all registered pesticide-producing establishments to submit a report to the Environmental Protection Agency by March 1st each year. Each establishment must report the types and amounts of pesticides, active ingredients and devices being produced, and those having been produced and sold or distributed in the past year.

Date of Government Version: 05/01/2019 Date Data Arrived at EDR: 10/23/2019 Date Made Active in Reports: 01/15/2020

Number of Days to Update: 84

Source: EPA

Telephone: 202-564-4203 Last EDR Contact: 01/24/2020

Next Scheduled EDR Contact: 05/04/2020 Data Release Frequency: Annually

ROD: Records Of Decision

Record of Decision. ROD documents mandate a permanent remedy at an NPL (Superfund) site containing technical and health information to aid in the cleanup.

Date of Government Version: 01/30/2020 Date Data Arrived at EDR: 02/05/2020 Date Made Active in Reports: 02/14/2020

Number of Days to Update: 9

Source: EPA

Telephone: 703-416-0223 Last EDR Contact: 02/05/2020

Next Scheduled EDR Contact: 03/16/2020 Data Release Frequency: Annually

RMP: Risk Management Plans

When Congress passed the Clean Air Act Amendments of 1990, it required EPA to publish regulations and guidance for chemical accident prevention at facilities using extremely hazardous substances. The Risk Management Program Rule (RMP Rule) was written to implement Section 112(r) of these amendments. The rule, which built upon existing industry codes and standards, requires companies of all sizes that use certain flammable and toxic substances to develop a Risk Management Program, which includes a(n): Hazard assessment that details the potential effects of an accidental release, an accident history of the last five years, and an evaluation of worst-case and alternative accidental releases; Prevention program that includes safety precautions and maintenance, monitoring, and employee training measures; and Emergency response program that spells out emergency health care, employee training measures and procedures for informing the public and response agencies (e.g the fire department) should an accident occur.

Date of Government Version: 04/25/2019 Date Data Arrived at EDR: 05/02/2019 Date Made Active in Reports: 05/23/2019

Number of Days to Update: 21

Source: Environmental Protection Agency

Telephone: 202-564-8600 Last EDR Contact: 01/21/2020

Next Scheduled EDR Contact: 05/04/2020 Data Release Frequency: Varies

RAATS: RCRA Administrative Action Tracking System

RCRA Administration Action Tracking System. RAATS contains records based on enforcement actions issued under RCRA pertaining to major violators and includes administrative and civil actions brought by the EPA. For administration actions after September 30, 1995, data entry in the RAATS database was discontinued. EPA will retain a copy of the database for historical records. It was necessary to terminate RAATS because a decrease in agency resources made it impossible to continue to update the information contained in the database.

Date of Government Version: 04/17/1995 Date Data Arrived at EDR: 07/03/1995 Date Made Active in Reports: 08/07/1995

Number of Days to Update: 35

Source: EPA

Telephone: 202-564-4104 Last EDR Contact: 06/02/2008

Next Scheduled EDR Contact: 09/01/2008
Data Release Frequency: No Update Planned

PRP: Potentially Responsible Parties

A listing of verified Potentially Responsible Parties

Date of Government Version: 01/30/2020 Date Data Arrived at EDR: 02/06/2020 Date Made Active in Reports: 02/14/2020

Number of Days to Update: 8

Source: EPA

Telephone: 202-564-6023 Last EDR Contact: 02/06/2020

Next Scheduled EDR Contact: 05/18/2020 Data Release Frequency: Quarterly

PADS: PCB Activity Database System

PCB Activity Database. PADS Identifies generators, transporters, commercial storers and/or brokers and disposers of PCB's who are required to notify the EPA of such activities.

Source: EPA

Date of Government Version: 10/09/2019 Date Data Arrived at EDR: 10/11/2019 Date Made Active in Reports: 12/20/2019

Number of Days to Update: 70

Telephone: 202-566-0500 Last EDR Contact: 01/10/2020

Next Scheduled EDR Contact: 04/20/2020 Data Release Frequency: Annually

ICIS: Integrated Compliance Information System

The Integrated Compliance Information System (ICIS) supports the information needs of the national enforcement and compliance program as well as the unique needs of the National Pollutant Discharge Elimination System (NPDES) program.

Date of Government Version: 11/18/2016 Date Data Arrived at EDR: 11/23/2016 Date Made Active in Reports: 02/10/2017

Number of Days to Update: 79

Source: Environmental Protection Agency

Telephone: 202-564-2501 Last EDR Contact: 01/06/2020

Next Scheduled EDR Contact: 04/20/2020 Data Release Frequency: Quarterly

FTTS: FIFRA/ TSCA Tracking System - FIFRA (Federal Insecticide, Fungicide, & Rodenticide Act)/TSCA (Toxic Substances Control Act)

FTTS tracks administrative cases and pesticide enforcement actions and compliance activities related to FIFRA, TSCA and EPCRA (Emergency Planning and Community Right-to-Know Act). To maintain currency, EDR contacts the Agency on a quarterly basis.

Date of Government Version: 04/09/2009 Date Data Arrived at EDR: 04/16/2009 Date Made Active in Reports: 05/11/2009

Number of Days to Update: 25

Source: EPA/Office of Prevention, Pesticides and Toxic Substances

Telephone: 202-566-1667 Last EDR Contact: 08/18/2017

Next Scheduled EDR Contact: 12/04/2017 Data Release Frequency: No Update Planned

FTTS INSP: FIFRA/ TSCA Tracking System - FIFRA (Federal Insecticide, Fungicide, & Rodenticide Act)/TSCA (Toxic Substances Control Act) A listing of FIFRA/TSCA Tracking System (FTTS) inspections and enforcements.

Date of Government Version: 04/09/2009 Date Data Arrived at EDR: 04/16/2009 Date Made Active in Reports: 05/11/2009

Number of Days to Update: 25

Source: EPA

Telephone: 202-566-1667 Last EDR Contact: 08/18/2017

Next Scheduled EDR Contact: 12/04/2017 Data Release Frequency: No Update Planned

MLTS: Material Licensing Tracking System

MLTS is maintained by the Nuclear Regulatory Commission and contains a list of approximately 8,100 sites which possess or use radioactive materials and which are subject to NRC licensing requirements. To maintain currency, EDR contacts the Agency on a quarterly basis.

Date of Government Version: 10/25/2019 Date Data Arrived at EDR: 10/25/2019 Date Made Active in Reports: 01/15/2020

Number of Days to Update: 82

Source: Nuclear Regulatory Commission

Telephone: 301-415-7169 Last EDR Contact: 01/21/2020

Next Scheduled EDR Contact: 05/04/2020 Data Release Frequency: Quarterly

COAL ASH DOE: Steam-Electric Plant Operation Data
A listing of power plants that store ash in surface ponds.

Date of Government Version: 12/31/2018 Date Data Arrived at EDR: 12/04/2019 Date Made Active in Reports: 01/15/2020

Number of Days to Update: 42

Source: Department of Energy Telephone: 202-586-8719 Last EDR Contact: 12/04/2019

Next Scheduled EDR Contact: 03/16/2020 Data Release Frequency: Varies

COAL ASH EPA: Coal Combustion Residues Surface Impoundments List

A listing of coal combustion residues surface impoundments with high hazard potential ratings.

Date of Government Version: 01/12/2017 Date Data Arrived at EDR: 03/05/2019 Date Made Active in Reports: 11/11/2019

Number of Days to Update: 251

Source: Environmental Protection Agency

Telephone: N/A

Last EDR Contact: 11/25/2019

Next Scheduled EDR Contact: 03/16/2020 Data Release Frequency: Varies

PCB TRANSFORMER: PCB Transformer Registration Database

The database of PCB transformer registrations that includes all PCB registration submittals.

Date of Government Version: 09/13/2019 Date Data Arrived at EDR: 11/06/2019 Date Made Active in Reports: 02/10/2020

Number of Days to Update: 96

Source: Environmental Protection Agency

Telephone: 202-566-0517 Last EDR Contact: 02/07/2020

Next Scheduled EDR Contact: 05/18/2020

Data Release Frequency: Varies

RADINFO: Radiation Information Database

The Radiation Information Database (RADINFO) contains information about facilities that are regulated by U.S. Environmental Protection Agency (EPA) regulations for radiation and radioactivity.

Date of Government Version: 07/01/2019 Date Data Arrived at EDR: 07/01/2019 Date Made Active in Reports: 09/23/2019

Number of Days to Update: 84

Source: Environmental Protection Agency

Telephone: 202-343-9775 Last EDR Contact: 12/20/2019

Next Scheduled EDR Contact: 04/13/2020 Data Release Frequency: Quarterly

HIST FTTS: FIFRA/TSCA Tracking System Administrative Case Listing

A complete administrative case listing from the FIFRA/TSCA Tracking System (FTTS) for all ten EPA regions. The information was obtained from the National Compliance Database (NCDB). NCDB supports the implementation of FIFRA (Federal Insecticide, Fungicide, and Rodenticide Act) and TSCA (Toxic Substances Control Act). Some EPA regions are now closing out records. Because of that, and the fact that some EPA regions are not providing EPA Headquarters with updated records, it was decided to create a HIST FTTS database. It included records that may not be included in the newer FTTS database updates. This database is no longer updated.

Date of Government Version: 10/19/2006 Date Data Arrived at EDR: 03/01/2007 Date Made Active in Reports: 04/10/2007

Number of Days to Update: 40

Source: Environmental Protection Agency

Telephone: 202-564-2501 Last EDR Contact: 12/17/2007

Next Scheduled EDR Contact: 03/17/2008

Data Release Frequency: No Update Planned

HIST FTTS INSP: FIFRA/TSCA Tracking System Inspection & Enforcement Case Listing

A complete inspection and enforcement case listing from the FIFRA/TSCA Tracking System (FTTS) for all ten EPA regions. The information was obtained from the National Compliance Database (NCDB). NCDB supports the implementation of FIFRA (Federal Insecticide, Fungicide, and Rodenticide Act) and TSCA (Toxic Substances Control Act). Some EPA regions are now closing out records. Because of that, and the fact that some EPA regions are not providing EPA Headquarters with updated records, it was decided to create a HIST FTTS database. It included records that may not be included in the newer FTTS database updates. This database is no longer updated.

Date of Government Version: 10/19/2006 Date Data Arrived at EDR: 03/01/2007 Date Made Active in Reports: 04/10/2007

Number of Days to Update: 40

Source: Environmental Protection Agency

Telephone: 202-564-2501 Last EDR Contact: 12/17/2008

Next Scheduled EDR Contact: 03/17/2008 Data Release Frequency: No Update Planned

DOT OPS: Incident and Accident Data

Department of Transporation, Office of Pipeline Safety Incident and Accident data.

Date of Government Version: 10/01/2019 Date Data Arrived at EDR: 10/29/2019 Date Made Active in Reports: 01/15/2020

Number of Days to Update: 78

Source: Department of Transporation, Office of Pipeline Safety

Telephone: 202-366-4595 Last EDR Contact: 01/28/2020

Next Scheduled EDR Contact: 05/11/2020 Data Release Frequency: Quarterly

CONSENT: Superfund (CERCLA) Consent Decrees

Major legal settlements that establish responsibility and standards for cleanup at NPL (Superfund) sites. Released periodically by United States District Courts after settlement by parties to litigation matters.

Date of Government Version: 09/30/2019 Date Data Arrived at EDR: 10/09/2019 Date Made Active in Reports: 12/20/2019

Number of Days to Update: 72

Source: Department of Justice, Consent Decree Library

Telephone: Varies

Last EDR Contact: 01/06/2020

Next Scheduled EDR Contact: 04/20/2020

Data Release Frequency: Varies

BRS: Biennial Reporting System

The Biennial Reporting System is a national system administered by the EPA that collects data on the generation and management of hazardous waste. BRS captures detailed data from two groups: Large Quantity Generators (LQG) and Treatment, Storage, and Disposal Facilities.

Date of Government Version: 12/31/2015 Date Data Arrived at EDR: 02/22/2017 Date Made Active in Reports: 09/28/2017

Number of Days to Update: 218

Source: EPA/NTIS Telephone: 800-424-9346 Last EDR Contact: 12/16/2019

Next Scheduled EDR Contact: 04/06/2020 Data Release Frequency: Biennially

INDIAN RESERV: Indian Reservations

This map layer portrays Indian administered lands of the United States that have any area equal to or greater than 640 acres.

Date of Government Version: 12/31/2014 Date Data Arrived at EDR: 07/14/2015 Date Made Active in Reports: 01/10/2017

Number of Days to Update: 546

Source: USGS

Telephone: 202-208-3710 Last EDR Contact: 01/07/2020

Next Scheduled EDR Contact: 04/20/2020 Data Release Frequency: Semi-Annually

FUSRAP: Formerly Utilized Sites Remedial Action Program

DOE established the Formerly Utilized Sites Remedial Action Program (FUSRAP) in 1974 to remediate sites where radioactive contamination remained from Manhattan Project and early U.S. Atomic Energy Commission (AEC) operations.

Date of Government Version: 08/08/2017 Date Data Arrived at EDR: 09/11/2018 Date Made Active in Reports: 09/14/2018

Number of Days to Update: 3

Source: Department of Energy Telephone: 202-586-3559 Last EDR Contact: 01/31/2020

Next Scheduled EDR Contact: 05/18/2020 Data Release Frequency: Varies

UMTRA: Uranium Mill Tailings Sites

Uranium ore was mined by private companies for federal government use in national defense programs. When the mills shut down, large piles of the sand-like material (mill tailings) remain after uranium has been extracted from the ore. Levels of human exposure to radioactive materials from the piles are low; however, in some cases tailings were used as construction materials before the potential health hazards of the tailings were recognized.

Date of Government Version: 08/30/2019 Date Data Arrived at EDR: 11/15/2019 Date Made Active in Reports: 01/28/2020

Number of Days to Update: 74

Source: Department of Energy Telephone: 505-845-0011 Last EDR Contact: 02/21/2020

Next Scheduled EDR Contact: 06/01/2020 Data Release Frequency: Varies

LEAD SMELTER 1: Lead Smelter Sites

A listing of former lead smelter site locations.

Date of Government Version: 01/30/2020 Date Data Arrived at EDR: 02/05/2020 Date Made Active in Reports: 02/14/2020

Number of Days to Update: 9

Source: Environmental Protection Agency

Telephone: 703-603-8787 Last EDR Contact: 02/05/2020

Next Scheduled EDR Contact: 04/13/2020 Data Release Frequency: Varies

LEAD SMELTER 2: Lead Smelter Sites

A list of several hundred sites in the U.S. where secondary lead smelting was done from 1931and 1964. These sites

may pose a threat to public health through ingestion or inhalation of contaminated soil or dust

Date of Government Version: 04/05/2001 Date Data Arrived at EDR: 10/27/2010 Date Made Active in Reports: 12/02/2010

Number of Days to Update: 36

Source: American Journal of Public Health Telephone: 703-305-6451

Last EDR Contact: 12/02/2009
Next Scheduled EDR Contact: N/A

Data Release Frequency: No Update Planned

US AIRS (AFS): Aerometric Information Retrieval System Facility Subsystem (AFS)

The database is a sub-system of Aerometric Information Retrieval System (AIRS). AFS contains compliance data on air pollution point sources regulated by the U.S. EPA and/or state and local air regulatory agencies. This information comes from source reports by various stationary sources of air pollution, such as electric power plants, steel mills, factories, and universities, and provides information about the air pollutants they produce. Action, air program, air program pollutant, and general level plant data. It is used to track emissions and compliance data from industrial plants.

Date of Government Version: 10/12/2016 Date Data Arrived at EDR: 10/26/2016 Date Made Active in Reports: 02/03/2017

Number of Days to Update: 100

Source: EPA

Telephone: 202-564-2496 Last EDR Contact: 09/26/2017

Next Scheduled EDR Contact: 01/08/2018 Data Release Frequency: Annually

US AIRS MINOR: Air Facility System Data A listing of minor source facilities.

Date of Government Version: 10/12/2016 Date Data Arrived at EDR: 10/26/2016 Date Made Active in Reports: 02/03/2017

Number of Days to Update: 100

Source: EPA

Telephone: 202-564-2496 Last EDR Contact: 09/26/2017

Next Scheduled EDR Contact: 01/08/2018 Data Release Frequency: Annually

MINES VIOLATIONS: MSHA Violation Assessment Data

Mines violation and assessment information. Department of Labor, Mine Safety & Health Administration.

Date of Government Version: 12/03/2019 Date Data Arrived at EDR: 12/03/2019 Date Made Active in Reports: 01/28/2020

Number of Days to Update: 56

Source: DOL, Mine Safety & Health Admi

Telephone: 202-693-9424 Last EDR Contact: 12/02/2019

Next Scheduled EDR Contact: 03/16/2020 Data Release Frequency: Quarterly

US MINES: Mines Master Index File

Contains all mine identification numbers issued for mines active or opened since 1971. The data also includes violation information.

Date of Government Version: 11/06/2019 Date Data Arrived at EDR: 11/25/2019 Date Made Active in Reports: 01/28/2020

Number of Days to Update: 64

Source: Department of Labor, Mine Safety and Health Administration

Telephone: 303-231-5959 Last EDR Contact: 02/25/2020

Next Scheduled EDR Contact: 06/08/2020 Data Release Frequency: Semi-Annually

### US MINES 2: Ferrous and Nonferrous Metal Mines Database Listing

This map layer includes ferrous (ferrous metal mines are facilities that extract ferrous metals, such as iron ore or molybdenum) and nonferrous (Nonferrous metal mines are facilities that extract nonferrous metals, such as gold, silver, copper, zinc, and lead) metal mines in the United States.

Date of Government Version: 12/05/2005 Date Data Arrived at EDR: 02/29/2008 Date Made Active in Reports: 04/18/2008

Number of Days to Update: 49

Source: USGS

Telephone: 703-648-7709 Last EDR Contact: 11/22/2019

Next Scheduled EDR Contact: 03/09/2020 Data Release Frequency: Varies

## US MINES 3: Active Mines & Mineral Plants Database Listing

Active Mines and Mineral Processing Plant operations for commodities monitored by the Minerals Information Team of the USGS.

Date of Government Version: 04/14/2011 Date Data Arrived at EDR: 06/08/2011 Date Made Active in Reports: 09/13/2011

Number of Days to Update: 97

Source: USGS

Telephone: 703-648-7709 Last EDR Contact: 11/22/2019

Next Scheduled EDR Contact: 03/09/2020 Data Release Frequency: Varies

#### ABANDONED MINES: Abandoned Mines

An inventory of land and water impacted by past mining (primarily coal mining) is maintained by OSMRE to provide information needed to implement the Surface Mining Control and Reclamation Act of 1977 (SMCRA). The inventory contains information on the location, type, and extent of AML impacts, as well as, information on the cost associated with the reclamation of those problems. The inventory is based upon field surveys by State, Tribal, and OSMRE program officials. It is dynamic to the extent that it is modified as new problems are identified and existing problems are reclaimed.

Date of Government Version: 09/10/2019 Date Data Arrived at EDR: 09/10/2019 Date Made Active in Reports: 10/17/2019

Number of Days to Update: 37

Source: Department of Interior Telephone: 202-208-2609 Last EDR Contact: 12/04/2019

Next Scheduled EDR Contact: 03/23/2020 Data Release Frequency: Quarterly

## FINDS: Facility Index System/Facility Registry System

Facility Index System. FINDS contains both facility information and 'pointers' to other sources that contain more detail. EDR includes the following FINDS databases in this report: PCS (Permit Compliance System), AIRS (Aerometric Information Retrieval System), DOCKET (Enforcement Docket used to manage and track information on civil judicial enforcement cases for all environmental statutes), FURS (Federal Underground Injection Control), C-DOCKET (Criminal Docket System used to track criminal enforcement actions for all environmental statutes), FFIS (Federal Facilities Information System), STATE (State Environmental Laws and Statutes), and PADS (PCB Activity Data System).

Date of Government Version: 08/12/2019 Date Data Arrived at EDR: 09/04/2019 Date Made Active in Reports: 12/03/2019

Number of Days to Update: 90

Source: EPA

Telephone: (415) 947-8000 Last EDR Contact: 12/04/2019

Next Scheduled EDR Contact: 03/16/2020 Data Release Frequency: Quarterly

### ECHO: Enforcement & Compliance History Information

ECHO provides integrated compliance and enforcement information for about 800,000 regulated facilities nationwide.

Date of Government Version: 10/06/2019 Date Data Arrived at EDR: 10/08/2019 Date Made Active in Reports: 01/02/2020

Number of Days to Update: 86

Source: Environmental Protection Agency

Telephone: 202-564-2280 Last EDR Contact: 01/07/2020

Next Scheduled EDR Contact: 04/20/2020 Data Release Frequency: Quarterly

UXO: Unexploded Ordnance Sites

A listing of unexploded ordnance site locations

Date of Government Version: 12/31/2017 Date Data Arrived at EDR: 01/17/2019 Date Made Active in Reports: 04/01/2019

Number of Days to Update: 74

Source: Department of Defense Telephone: 703-704-1564 Last EDR Contact: 01/13/2020

Next Scheduled EDR Contact: 04/27/2020 Data Release Frequency: Varies

DOCKET HWC: Hazardous Waste Compliance Docket Listing

A complete list of the Federal Agency Hazardous Waste Compliance Docket Facilities.

Date of Government Version: 05/31/2018 Date Data Arrived at EDR: 07/26/2018 Date Made Active in Reports: 10/05/2018

Number of Days to Update: 71

Source: Environmental Protection Agency

Telephone: 202-564-0527 Last EDR Contact: 02/21/2020

Next Scheduled EDR Contact: 06/08/2020 Data Release Frequency: Varies

FUELS PROGRAM: EPA Fuels Program Registered Listing

This listing includes facilities that are registered under the Part 80 (Code of Federal Regulations) EPA Fuels

Programs. All companies now are required to submit new and updated registrations.

Date of Government Version: 11/18/2019 Date Data Arrived at EDR: 11/19/2019 Date Made Active in Reports: 01/28/2020

Number of Days to Update: 70

Source: EPA Telephone: 800-385-6164 Last EDR Contact: 02/19/2020

Next Scheduled EDR Contact: 06/01/2020 Data Release Frequency: Quarterly

CA BOND EXP. PLAN: Bond Expenditure Plan

Department of Health Services developed a site-specific expenditure plan as the basis for an appropriation of

Hazardous Substance Cleanup Bond Act funds. It is not updated.

Date of Government Version: 01/01/1989 Date Data Arrived at EDR: 07/27/1994 Date Made Active in Reports: 08/02/1994

Number of Days to Update: 6

Source: Department of Health Services

Telephone: 916-255-2118 Last EDR Contact: 05/31/1994 Next Scheduled EDR Contact: N/A

Data Release Frequency: No Update Planned

CORTESE: "Cortese" Hazardous Waste & Substances Sites List

The sites for the list are designated by the State Water Resource Control Board (LUST), the Integrated Waste Board (SWF/LS), and the Department of Toxic Substances Control (Cal-Sites).

Date of Government Version: 12/18/2019 Date Data Arrived at EDR: 12/20/2019 Date Made Active in Reports: 02/20/2020

Number of Days to Update: 62

Source: CAL EPA/Office of Emergency Information

Telephone: 916-323-3400 Last EDR Contact: 12/20/2019

Next Scheduled EDR Contact: 04/06/2020 Data Release Frequency: Quarterly

CUPA LIVERMORE-PLEASANTON: CUPA Facility Listing

list of facilities associated with the various CUPA programs in Livermore-Pleasanton

Date of Government Version: 05/01/2019 Date Data Arrived at EDR: 05/14/2019 Date Made Active in Reports: 07/17/2019

Number of Days to Update: 64

Source: Livermore-Pleasanton Fire Department

Telephone: 925-454-2361 Last EDR Contact: 02/14/2020

Next Scheduled EDR Contact: 05/25/2020 Data Release Frequency: Varies

CUPA SAN FRANCISCO CO: CUPA Facility Listing

Cupa facilities

Date of Government Version: 10/31/2019 Date Data Arrived at EDR: 11/01/2019 Date Made Active in Reports: 12/11/2019

Number of Days to Update: 40

Source: San Francisco County Department of Environmental Health

Telephone: 415-252-3896 Last EDR Contact: 01/31/2020

Next Scheduled EDR Contact: 05/18/2020 Data Release Frequency: Varies

DRYCLEAN SOUTH COAST: South Coast Air Quality Management District Drycleaner Listing

A listing of dry cleaners in the South Coast Air Quality Management District

Date of Government Version: 09/27/2019 Date Data Arrived at EDR: 10/01/2019 Date Made Active in Reports: 11/07/2019

Number of Days to Update: 37

Source: South Coast Air Quality Management District

Telephone: 909-396-3211 Last EDR Contact: 02/21/2020

Next Scheduled EDR Contact: 06/08/2020 Data Release Frequency: Varies

DRYCLEAN AVAQMD: Antelope Valley Air Quality Management District Drycleaner Listing

A listing of dry cleaners in the Antelope Valley Air Quality Management District.

Date of Government Version: 12/02/2019 Date Data Arrived at EDR: 12/03/2019 Date Made Active in Reports: 02/04/2020

Number of Days to Update: 63

Source: Antelope Valley Air Quality Management District

Telephone: 661-723-8070 Last EDR Contact: 12/02/2019

Next Scheduled EDR Contact: 03/16/2020 Data Release Frequency: Varies

DRYCLEANERS: Cleaner Facilities

A list of drycleaner related facilities that have EPA ID numbers. These are facilities with certain SIC codes: power laundries, family and commercial; garment pressing and cleaner's agents; linen supply; coin-operated laundries and cleaning; drycleaning plants, except rugs; carpet and upholster cleaning; industrial launderers; laundry and garment services.

Date of Government Version: 09/06/2019 Date Data Arrived at EDR: 10/11/2019 Date Made Active in Reports: 12/12/2019

Number of Days to Update: 62

Source: Department of Toxic Substance Control

Telephone: 916-327-4498 Last EDR Contact: 12/02/2019

Next Scheduled EDR Contact: 03/16/2020 Data Release Frequency: Annually

EMI: Emissions Inventory Data

Toxics and criteria pollutant emissions data collected by the ARB and local air pollution agencies.

Date of Government Version: 12/31/2017 Date Data Arrived at EDR: 06/24/2019 Date Made Active in Reports: 08/22/2019

Number of Days to Update: 59

Source: California Air Resources Board

Telephone: 916-322-2990 Last EDR Contact: 12/19/2019

Next Scheduled EDR Contact: 03/29/2020 Data Release Frequency: Varies

**ENF:** Enforcement Action Listing

A listing of Water Board Enforcement Actions. Formal is everything except Oral/Verbal Communication, Notice of Violation, Expedited Payment Letter, and Staff Enforcement Letter.

Date of Government Version: 07/19/2019 Date Data Arrived at EDR: 07/22/2019 Date Made Active in Reports: 09/26/2019

Number of Days to Update: 66

Source: State Water Resoruces Control Board

Telephone: 916-445-9379 Last EDR Contact: 01/22/2020

Next Scheduled EDR Contact: 05/04/2020

Data Release Frequency: Varies

Financial Assurance 1: Financial Assurance Information Listing

Financial Assurance information

Date of Government Version: 10/17/2019 Date Data Arrived at EDR: 10/22/2019 Date Made Active in Reports: 01/02/2020

Number of Days to Update: 72

Source: Department of Toxic Substances Control

Telephone: 916-255-3628 Last EDR Contact: 01/17/2020

Next Scheduled EDR Contact: 05/04/2020 Data Release Frequency: Varies

Financial Assurance 2: Financial Assurance Information Listing

A listing of financial assurance information for solid waste facilities. Financial assurance is intended to ensure that resources are available to pay for the cost of closure, post-closure care, and corrective measures if the owner or operator of a regulated facility is unable or unwilling to pay.

Date of Government Version: 11/08/2019 Date Data Arrived at EDR: 11/12/2019 Date Made Active in Reports: 01/08/2020

Number of Days to Update: 57

Source: California Integrated Waste Management Board

Telephone: 916-341-6066 Last EDR Contact: 02/07/2020

Next Scheduled EDR Contact: 05/25/2020 Data Release Frequency: Varies

HAZNET: Facility and Manifest Data

Facility and Manifest Data. The data is extracted from the copies of hazardous waste manifests received each year by the DTSC. The annual volume of manifests is typically 700,000 - 1,000,000 annually, representing approximately 350,000 - 500,000 shipments. Data are from the manifests submitted without correction, and therefore many contain some invalid values for data elements such as generator ID, TSD ID, waste category, and disposal method. This database begins with calendar year 1993.

Date of Government Version: 12/31/2017 Date Data Arrived at EDR: 05/29/2019 Date Made Active in Reports: 07/22/2019

Number of Days to Update: 54

Source: California Environmental Protection Agency

Telephone: 916-255-1136 Last EDR Contact: 04/22/2019

Next Scheduled EDR Contact: 04/20/2020 Data Release Frequency: Annually

ICE: ICE

Contains data pertaining to the Permitted Facilities with Inspections / Enforcements sites tracked in Envirostor.

Date of Government Version: 11/18/2019 Date Data Arrived at EDR: 11/19/2019 Date Made Active in Reports: 01/23/2020

Number of Days to Update: 65

Source: Department of Toxic Subsances Control

Telephone: 877-786-9427 Last EDR Contact: 02/19/2020

Next Scheduled EDR Contact: 06/01/2020 Data Release Frequency: Quarterly

HIST CORTESE: Hazardous Waste & Substance Site List

The sites for the list are designated by the State Water Resource Control Board [LUST], the Integrated Waste Board [SWF/LS], and the Department of Toxic Substances Control [CALSITES]. This listing is no longer updated by the state agency.

Date of Government Version: 04/01/2001 Date Data Arrived at EDR: 01/22/2009 Date Made Active in Reports: 04/08/2009

Number of Days to Update: 76

Source: Department of Toxic Substances Control

Telephone: 916-323-3400 Last EDR Contact: 01/22/2009 Next Scheduled EDR Contact: N/A

Data Release Frequency: No Update Planned

HWP: EnviroStor Permitted Facilities Listing

Detailed information on permitted hazardous waste facilities and corrective action ("cleanups") tracked in EnviroStor.

Date of Government Version: 11/18/2019 Date Data Arrived at EDR: 11/19/2019 Date Made Active in Reports: 01/23/2020

Number of Days to Update: 65

Source: Department of Toxic Substances Control

Telephone: 916-323-3400 Last EDR Contact: 02/19/2020

Next Scheduled EDR Contact: 06/01/2020 Data Release Frequency: Quarterly

HWT: Registered Hazardous Waste Transporter Database

A listing of hazardous waste transporters. In California, unless specifically exempted, it is unlawful for any person to transport hazardous wastes unless the person holds a valid registration issued by DTSC. A hazardous waste transporter registration is valid for one year and is assigned a unique registration number.

Date of Government Version: 10/07/2019 Date Data Arrived at EDR: 10/08/2019 Date Made Active in Reports: 11/07/2019

Number of Days to Update: 30

Source: Department of Toxic Substances Control

Telephone: 916-440-7145 Last EDR Contact: 01/07/2020

Next Scheduled EDR Contact: 04/20/2020 Data Release Frequency: Quarterly

MINES: Mines Site Location Listing

A listing of mine site locations from the Office of Mine Reclamation.

Date of Government Version: 12/09/2019 Date Data Arrived at EDR: 12/10/2019 Date Made Active in Reports: 02/24/2020

Number of Days to Update: 76

Source: Department of Conservation Telephone: 916-322-1080

Last EDR Contact: 12/10/2019

Next Scheduled EDR Contact: 03/23/2020 Data Release Frequency: Quarterly

MWMP: Medical Waste Management Program Listing

The Medical Waste Management Program (MWMP) ensures the proper handling and disposal of medical waste by permitting and inspecting medical waste Offsite Treatment Facilities (PDF) and Transfer Stations (PDF) throughout the

state. MWMP also oversees all Medical Waste Transporters.

Date of Government Version: 11/22/2019 Date Data Arrived at EDR: 12/04/2019 Date Made Active in Reports: 02/04/2020

Number of Days to Update: 62

Source: Department of Public Health Telephone: 916-558-1784

Last EDR Contact: 12/04/2019

Next Scheduled EDR Contact: 03/16/2020

Data Release Frequency: Varies

NPDES: NPDES Permits Listing

A listing of NPDES permits, including stormwater.

Date of Government Version: 11/11/2019 Date Data Arrived at EDR: 11/12/2019 Date Made Active in Reports: 01/08/2020

Number of Days to Update: 57

Source: State Water Resources Control Board

Telephone: 916-445-9379 Last EDR Contact: 02/11/2020

Next Scheduled EDR Contact: 05/25/2020 Data Release Frequency: Quarterly

PEST LIC: Pesticide Regulation Licenses Listing

A listing of licenses and certificates issued by the Department of Pesticide Regulation. The DPR issues licenses and/or certificates to: Persons and businesses that apply or sell pesticides; Pest control dealers and brokers; Persons who advise on agricultural pesticide applications.

Date of Government Version: 12/03/2019 Date Data Arrived at EDR: 12/04/2019 Date Made Active in Reports: 02/04/2020

Number of Days to Update: 62

Source: Department of Pesticide Regulation

Telephone: 916-445-4038 Last EDR Contact: 12/04/2019

Next Scheduled EDR Contact: 03/16/2020 Data Release Frequency: Quarterly

PROC: Certified Processors Database A listing of certified processors.

> Date of Government Version: 12/09/2019 Date Data Arrived at EDR: 12/10/2019 Date Made Active in Reports: 02/19/2020

Number of Days to Update: 71

Source: Department of Conservation

Telephone: 916-323-3836 Last EDR Contact: 12/10/2019

Next Scheduled EDR Contact: 03/23/2020 Data Release Frequency: Quarterly

NOTIFY 65: Proposition 65 Records

Listings of all Proposition 65 incidents reported to counties by the State Water Resources Control Board and the Regional Water Quality Control Board. This database is no longer updated by the reporting agency.

Date of Government Version: 12/11/2019 Date Data Arrived at EDR: 12/12/2019 Date Made Active in Reports: 02/21/2020

Number of Days to Update: 71

Source: State Water Resources Control Board

Telephone: 916-445-3846 Last EDR Contact: 12/11/2019

Next Scheduled EDR Contact: 03/30/2020 Data Release Frequency: No Update Planned

UIC: UIC Listing

A listing of wells identified as underground injection wells, in the California Oil and Gas Wells database.

Date of Government Version: 12/06/2019 Date Data Arrived at EDR: 12/10/2019 Date Made Active in Reports: 02/19/2020

Number of Days to Update: 71

Source: Deaprtment of Conservation

Telephone: 916-445-2408 Last EDR Contact: 12/10/2019

Next Scheduled EDR Contact: 03/23/2020 Data Release Frequency: Varies

UIC GEO: Underground Injection Control Sites (GEOTRACKER)

Underground control injection sites

Date of Government Version: 12/09/2019 Date Data Arrived at EDR: 12/10/2019 Date Made Active in Reports: 02/18/2020

Number of Days to Update: 70

Source: State Water Resource Control Board

Telephone: 866-480-1028 Last EDR Contact: 12/10/2019

Next Scheduled EDR Contact: 03/23/2020

Data Release Frequency: Varies

WASTEWATER PITS: Oil Wastewater Pits Listing

Water officials discovered that oil producers have been dumping chemical-laden wastewater into hundreds of unlined pits that are operating without proper permits. Inspections completed by the Central Valley Regional Water Quality Control Board revealed the existence of previously unidentified waste sites. The water boards review found that more than one-third of the region's active disposal pits are operating without permission.

Date of Government Version: 05/08/2018 Date Data Arrived at EDR: 07/11/2018 Date Made Active in Reports: 09/13/2018

Number of Days to Update: 64

Source: RWQCB, Central Valley Region

Telephone: 559-445-5577 Last EDR Contact: 01/07/2020

Next Scheduled EDR Contact: 04/20/2020

Data Release Frequency: Varies

WDS: Waste Discharge System

Sites which have been issued waste discharge requirements.

Date of Government Version: 06/19/2007 Date Data Arrived at EDR: 06/20/2007 Date Made Active in Reports: 06/29/2007

Number of Days to Update: 9

Source: State Water Resources Control Board

Telephone: 916-341-5227 Last EDR Contact: 02/14/2020

Next Scheduled EDR Contact: 06/01/2020 Data Release Frequency: No Update Planned

WIP: Well Investigation Program Case List

Well Investigation Program case in the San Gabriel and San Fernando Valley area.

Date of Government Version: 07/03/2009 Date Data Arrived at EDR: 07/21/2009 Date Made Active in Reports: 08/03/2009

Number of Days to Update: 13

Source: Los Angeles Water Quality Control Board

Telephone: 213-576-6726 Last EDR Contact: 12/17/2019

Next Scheduled EDR Contact: 04/06/2020 Data Release Frequency: No Update Planned

MILITARY PRIV SITES: Military Privatized Sites (GEOTRACKER)

Military privatized sites

Date of Government Version: 12/09/2019 Date Data Arrived at EDR: 12/10/2019 Date Made Active in Reports: 02/18/2020

Number of Days to Update: 70

Source: State Water Resources Control Board

Telephone: 866-480-1028 Last EDR Contact: 12/10/2019

Next Scheduled EDR Contact: 03/23/2020

Data Release Frequency: Varies

PROJECT: Project Sites (GEOTRACKER)

Projects sites

Date of Government Version: 12/09/2019 Date Data Arrived at EDR: 12/10/2019 Date Made Active in Reports: 02/18/2020

Number of Days to Update: 70

Source: State Water Resources Control Board

Telephone: 866-480-1028 Last EDR Contact: 12/10/2019

Next Scheduled EDR Contact: 03/23/2020 Data Release Frequency: Varies

#### WDR: Waste Discharge Requirements Listing

In general, the Waste Discharge Requirements (WDRs) Program (sometimes also referred to as the "Non Chapter 15 (Non 15) Program") regulates point discharges that are exempt pursuant to Subsection 20090 of Title 27 and not subject to the Federal Water Pollution Control Act. Exemptions from Title 27 may be granted for nine categories of discharges (e.g., sewage, wastewater, etc.) that meet, and continue to meet, the preconditions listed for each specific exemption. The scope of the WDRs Program also includes the discharge of wastes classified as inert, pursuant to section 20230 of Title 27.

Date of Government Version: 12/09/2019 Date Data Arrived at EDR: 12/10/2019 Date Made Active in Reports: 02/19/2020

Number of Days to Update: 71

Source: State Water Resources Control Board

Telephone: 916-341-5810 Last EDR Contact: 12/10/2019

Next Scheduled EDR Contact: 03/23/2020 Data Release Frequency: Quarterly

#### CIWQS: California Integrated Water Quality System

The California Integrated Water Quality System (CIWQS) is a computer system used by the State and Regional Water Quality Control Boards to track information about places of environmental interest, manage permits and other orders, track inspections, and manage violations and enforcement activities.

Date of Government Version: 12/03/2019 Date Data Arrived at EDR: 12/04/2019 Date Made Active in Reports: 02/04/2020

Number of Days to Update: 62

Source: State Water Resources Control Board

Telephone: 866-794-4977 Last EDR Contact: 12/04/2019

Next Scheduled EDR Contact: 03/16/2020

Data Release Frequency: Varies

### CERS: CalEPA Regulated Site Portal Data

The CalEPA Regulated Site Portal database combines data about environmentally regulated sites and facilities in California into a single database. It combines data from a variety of state and federal databases, and provides an overview of regulated activities across the spectrum of environmental programs for any given location in California. These activities include hazardous materials and waste, state and federal cleanups, impacted ground and surface waters, and toxic materials

Date of Government Version: 10/21/2019 Date Data Arrived at EDR: 10/22/2019 Date Made Active in Reports: 01/03/2020

Number of Days to Update: 73

Source: California Environmental Protection Agency

Telephone: 916-323-2514 Last EDR Contact: 01/22/2020

Next Scheduled EDR Contact: 05/04/2020 Data Release Frequency: Varies

### NON-CASE INFO: Non-Case Information Sites (GEOTRACKER)

Non-Case Information sites

Date of Government Version: 12/09/2019 Date Data Arrived at EDR: 12/10/2019 Date Made Active in Reports: 02/18/2020

Number of Days to Update: 70

Source: State Water Resources Control Board

Telephone: 866-480-1028 Last EDR Contact: 12/10/2019

Next Scheduled EDR Contact: 03/23/2020 Data Release Frequency: Varies

### OTHER OIL GAS: Other Oil & Gas Projects Sites (GEOTRACKER)

Other Oil & Gas Projects sites

Date of Government Version: 12/09/2019 Date Data Arrived at EDR: 12/10/2019 Date Made Active in Reports: 02/18/2020

Number of Days to Update: 70

Source: State Water Resources Control Board

Telephone: 866-480-1028 Last EDR Contact: 12/10/2019

Next Scheduled EDR Contact: 03/23/2020 Data Release Frequency: Varies

PROD WATER PONDS: Produced Water Ponds Sites (GEOTRACKER)

Produced water ponds sites

Date of Government Version: 12/09/2019 Date Data Arrived at EDR: 12/10/2019 Date Made Active in Reports: 02/18/2020

Number of Days to Update: 70

Source: State Water Resources Control Board

Telephone: 866-480-1028 Last EDR Contact: 12/10/2019

Next Scheduled EDR Contact: 03/23/2020 Data Release Frequency: Varies

SAMPLING POINT: Sampling Point? Public Sites (GEOTRACKER)

Sampling point - public sites

Date of Government Version: 12/09/2019 Date Data Arrived at EDR: 12/10/2019 Date Made Active in Reports: 02/18/2020

Number of Days to Update: 70

Source: State Water Resources Control Board

Telephone: 866-480-1028 Last EDR Contact: 12/10/2019

Next Scheduled EDR Contact: 03/23/2020

Data Release Frequency: Varies

WELL STIM PROJ: Well Stimulation Project (GEOTRACKER)

Includes areas of groundwater monitoring plans, a depiction of the monitoring network, and the facilities, boundaries, and subsurface characteristics of the oilfield and the features (oil and gas wells, produced water ponds, UIC

wells, water supply wells, etc?) being monitored

Date of Government Version: 12/09/2019 Date Data Arrived at EDR: 12/10/2019 Date Made Active in Reports: 02/18/2020

Number of Days to Update: 70

Source: State Water Resources Control Board

Telephone: 866-480-1028 Last EDR Contact: 12/10/2019

Next Scheduled EDR Contact: 03/23/2020

Data Release Frequency: Varies

HWTS: Hazardous Waste Tracking System

-> Description here.

Date of Government Version: 10/15/2019 Date Data Arrived at EDR: 11/14/2019 Date Made Active in Reports: 02/07/2020

Number of Days to Update: 85

Source: -> Agency name here. Telephone: -> Phone here. Last EDR Contact: 01/17/2020

Next Scheduled EDR Contact: 04/20/2020 Data Release Frequency: Varies

MINES MRDS: Mineral Resources Data System
Mineral Resources Data System

Date of Government Version: 04/06/2018 Date Data Arrived at EDR: 10/21/2019 Date Made Active in Reports: 10/24/2019

Number of Days to Update: 3

Source: USGS

Telephone: 703-648-6533 Last EDR Contact: 11/22/2019

Next Scheduled EDR Contact: 03/09/2020 Data Release Frequency: Varies

### **EDR HIGH RISK HISTORICAL RECORDS**

#### **EDR Exclusive Records**

EDR MGP: EDR Proprietary Manufactured Gas Plants

The EDR Proprietary Manufactured Gas Plant Database includes records of coal gas plants (manufactured gas plants) compiled by EDR's researchers. Manufactured gas sites were used in the United States from the 1800's to 1950's to produce a gas that could be distributed and used as fuel. These plants used whale oil, rosin, coal, or a mixture of coal, oil, and water that also produced a significant amount of waste. Many of the byproducts of the gas production, such as coal tar (oily waste containing volatile and non-volatile chemicals), sludges, oils and other compounds are potentially hazardous to human health and the environment. The byproduct from this process was frequently disposed of directly at the plant site and can remain or spread slowly, serving as a continuous source of soil and groundwater contamination.

Date of Government Version: N/A
Date Data Arrived at EDR: N/A
Date Made Active in Reports: N/A
Number of Days to Update: N/A

Source: EDR, Inc.
Telephone: N/A
Last EDR Contact: N/A

Next Scheduled EDR Contact: N/A

Data Release Frequency: No Update Planned

#### EDR Hist Auto: EDR Exclusive Historical Auto Stations

EDR has searched selected national collections of business directories and has collected listings of potential gas station/filling station/service station sites that were available to EDR researchers. EDR's review was limited to those categories of sources that might, in EDR's opinion, include gas station/filling station/service station establishments. The categories reviewed included, but were not limited to gas, gas station, gasoline station, filling station, auto, automobile repair, auto service station, service station, etc. This database falls within a category of information EDR classifies as "High Risk Historical Records", or HRHR. EDR's HRHR effort presents unique and sometimes proprietary data about past sites and operations that typically create environmental concerns, but may not show up in current government records searches.

Date of Government Version: N/A Date Data Arrived at EDR: N/A Date Made Active in Reports: N/A Number of Days to Update: N/A Source: EDR, Inc. Telephone: N/A Last EDR Contact: N/A

Next Scheduled EDR Contact: N/A Data Release Frequency: Varies

#### EDR Hist Cleaner: EDR Exclusive Historical Cleaners

EDR has searched selected national collections of business directories and has collected listings of potential dry cleaner sites that were available to EDR researchers. EDR's review was limited to those categories of sources that might, in EDR's opinion, include dry cleaning establishments. The categories reviewed included, but were not limited to dry cleaners, cleaners, laundry, laundromat, cleaning/laundry, wash & dry etc. This database falls within a category of information EDR classifies as "High Risk Historical Records", or HRHR. EDR's HRHR effort presents unique and sometimes proprietary data about past sites and operations that typically create environmental concerns, but may not show up in current government records searches.

Date of Government Version: N/A Date Data Arrived at EDR: N/A Date Made Active in Reports: N/A Number of Days to Update: N/A Source: EDR, Inc. Telephone: N/A Last EDR Contact: N/A

Next Scheduled EDR Contact: N/A Data Release Frequency: Varies

### EDR RECOVERED GOVERNMENT ARCHIVES

### Exclusive Recovered Govt. Archives

#### RGA LF: Recovered Government Archive Solid Waste Facilities List

The EDR Recovered Government Archive Landfill database provides a list of landfills derived from historical databases and includes many records that no longer appear in current government lists. Compiled from Records formerly available from the Department of Resources Recycling and Recovery in California.

Date of Government Version: N/A
Date Data Arrived at EDR: 07/01/2013
Date Made Active in Reports: 01/13/2014
Number of Days to Update: 196

Source: Department of Resources Recycling and Recovery

Telephone: N/A

Last EDR Contact: 06/01/2012 Next Scheduled EDR Contact: N/A Data Release Frequency: Varies

#### RGA LUST: Recovered Government Archive Leaking Underground Storage Tank

The EDR Recovered Government Archive Leaking Underground Storage Tank database provides a list of LUST incidents derived from historical databases and includes many records that no longer appear in current government lists. Compiled from Records formerly available from the State Water Resources Control Board in California.

Date of Government Version: N/A
Date Data Arrived at EDR: 07/01/2013
Date Made Active in Reports: 12/30/2013
Number of Days to Update: 182

Source: State Water Resources Control Board

Telephone: N/A

Last EDR Contact: 06/01/2012 Next Scheduled EDR Contact: N/A Data Release Frequency: Varies

#### **COUNTY RECORDS**

#### ALAMEDA COUNTY:

CS ALAMEDA: Contaminated Sites

A listing of contaminated sites overseen by the Toxic Release Program (oil and groundwater contamination from chemical releases and spills) and the Leaking Underground Storage Tank Program (soil and ground water contamination

from leaking petroleum USTs).

Date of Government Version: 01/09/2019 Date Data Arrived at EDR: 01/11/2019 Date Made Active in Reports: 03/05/2019

Number of Days to Update: 53

Source: Alameda County Environmental Health Services

Telephone: 510-567-6700 Last EDR Contact: 01/06/2020

Next Scheduled EDR Contact: 04/20/2020 Data Release Frequency: Semi-Annually

UST ALAMEDA: Underground Tanks

Underground storage tank sites located in Alameda county.

Date of Government Version: 10/02/2019 Date Data Arrived at EDR: 10/03/2019 Date Made Active in Reports: 11/06/2019

Number of Days to Update: 34

Source: Alameda County Environmental Health Services

Telephone: 510-567-6700 Last EDR Contact: 01/06/2020

Next Scheduled EDR Contact: 04/24/2047 Data Release Frequency: Semi-Annually

#### AMADOR COUNTY:

CUPA AMADOR: CUPA Facility List

Cupa Facility List

Date of Government Version: 09/06/2019 Date Data Arrived at EDR: 09/10/2019 Date Made Active in Reports: 10/31/2019

Number of Days to Update: 51

Source: Amador County Environmental Health

Telephone: 209-223-6439 Last EDR Contact: 12/02/2019

Next Scheduled EDR Contact: 03/16/2020

Data Release Frequency: Varies

### **BUTTE COUNTY:**

CUPA BUTTE: CUPA Facility Listing

Cupa facility list.

Date of Government Version: 04/21/2017 Date Data Arrived at EDR: 04/25/2017 Date Made Active in Reports: 08/09/2017

Number of Days to Update: 106

Source: Public Health Department Telephone: 530-538-7149 Last EDR Contact: 01/06/2020

Next Scheduled EDR Contact: 04/20/2020 Data Release Frequency: No Update Planned

#### CALVERAS COUNTY:

CUPA CALVERAS: CUPA Facility Listing

Cupa Facility Listing

Date of Government Version: 12/02/2019 Date Data Arrived at EDR: 12/03/2019 Date Made Active in Reports: 02/04/2020

Number of Days to Update: 63

Source: Calveras County Environmental Health

Telephone: 209-754-6399 Last EDR Contact: 12/03/2019

Next Scheduled EDR Contact: 04/06/2020 Data Release Frequency: Quarterly

#### COLUSA COUNTY:

CUPA COLUSA: CUPA Facility List

Cupa facility list.

Date of Government Version: 08/14/2019 Date Data Arrived at EDR: 08/20/2019 Date Made Active in Reports: 10/18/2019

Number of Days to Update: 59

Source: Health & Human Services Telephone: 530-458-0396 Last EDR Contact: 02/13/2020

Next Scheduled EDR Contact: 05/18/2020 Data Release Frequency: Semi-Annually

#### CONTRA COSTA COUNTY:

SL CONTRA COSTA: Site List

List includes sites from the underground tank, hazardous waste generator and business plan/2185 programs.

Date of Government Version: 12/02/2019 Date Data Arrived at EDR: 12/04/2019 Date Made Active in Reports: 02/04/2020

Number of Days to Update: 62

Source: Contra Costa Health Services Department

Telephone: 925-646-2286 Last EDR Contact: 01/27/2020

Next Scheduled EDR Contact: 05/11/2020 Data Release Frequency: Semi-Annually

#### **DEL NORTE COUNTY:**

CUPA DEL NORTE: CUPA Facility List

Cupa Facility list

Date of Government Version: 10/11/2019 Date Data Arrived at EDR: 10/29/2019 Date Made Active in Reports: 12/11/2019

Number of Days to Update: 43

Source: Del Norte County Environmental Health Division

Telephone: 707-465-0426 Last EDR Contact: 01/24/2020

Next Scheduled EDR Contact: 05/11/2020

Data Release Frequency: Varies

#### EL DORADO COUNTY:

CUPA EL DORADO: CUPA Facility List

CUPA facility list.

Date of Government Version: 09/06/2019 Date Data Arrived at EDR: 09/12/2019 Date Made Active in Reports: 10/31/2019

Number of Days to Update: 49

Source: El Dorado County Environmental Management Department

Telephone: 530-621-6623 Last EDR Contact: 01/03/2020

Next Scheduled EDR Contact: 05/11/2020

Data Release Frequency: Varies

### FRESNO COUNTY:

CUPA FRESNO: CUPA Resources List

Certified Unified Program Agency. CUPA's are responsible for implementing a unified hazardous materials and hazardous waste management regulatory program. The agency provides oversight of businesses that deal with hazardous materials, operate underground storage tanks or aboveground storage tanks.

Date of Government Version: 10/08/2019 Date Data Arrived at EDR: 10/10/2019 Date Made Active in Reports: 12/11/2019

Number of Days to Update: 62

Source: Dept. of Community Health Telephone: 559-445-3271 Last EDR Contact: 01/03/2020

Next Scheduled EDR Contact: 04/13/2020 Data Release Frequency: Semi-Annually

### GLENN COUNTY:

CUPA GLENN: CUPA Facility List

Cupa facility list

Date of Government Version: 01/22/2018 Date Data Arrived at EDR: 01/24/2018 Date Made Active in Reports: 03/14/2018

Number of Days to Update: 49

Source: Glenn County Air Pollution Control District

Telephone: 830-934-6500 Last EDR Contact: 01/17/2020

Next Scheduled EDR Contact: 05/04/2020 Data Release Frequency: No Update Planned

#### **HUMBOLDT COUNTY:**

CUPA HUMBOLDT: CUPA Facility List

CUPA facility list.

Date of Government Version: 11/13/2019 Date Data Arrived at EDR: 11/14/2019 Date Made Active in Reports: 01/23/2020

Number of Days to Update: 70

Source: Humboldt County Environmental Health

Telephone: N/A

Last EDR Contact: 02/18/2020

Next Scheduled EDR Contact: 06/01/2020 Data Release Frequency: Semi-Annually

#### IMPERIAL COUNTY:

CUPA IMPERIAL: CUPA Facility List

Cupa facility list.

Date of Government Version: 10/17/2019 Date Data Arrived at EDR: 10/22/2019 Date Made Active in Reports: 01/02/2020

Number of Days to Update: 72

Source: San Diego Border Field Office

Telephone: 760-339-2777 Last EDR Contact: 01/17/2020

Next Scheduled EDR Contact: 05/04/2020

Data Release Frequency: Varies

#### INYO COUNTY:

CUPA INYO: CUPA Facility List

Cupa facility list.

Date of Government Version: 04/02/2018 Date Data Arrived at EDR: 04/03/2018 Date Made Active in Reports: 06/14/2018

Number of Days to Update: 72

Source: Inyo County Environmental Health Services

Telephone: 760-878-0238 Last EDR Contact: 02/13/2020

Next Scheduled EDR Contact: 06/01/2020

Data Release Frequency: Varies

### KERN COUNTY:

UST KERN: Underground Storage Tank Sites & Tank Listing

Kern County Sites and Tanks Listing.

Date of Government Version: 10/28/2019 Date Data Arrived at EDR: 11/05/2019 Date Made Active in Reports: 01/08/2020

Number of Days to Update: 64

Source: Kern County Environment Health Services Department

Telephone: 661-862-8700 Last EDR Contact: 01/31/2020

Next Scheduled EDR Contact: 05/18/2020 Data Release Frequency: Quarterly

### KINGS COUNTY:

CUPA KINGS: CUPA Facility List

A listing of sites included in the county's Certified Unified Program Agency database. California's Secretary for Environmental Protection established the unified hazardous materials and hazardous waste regulatory program as required by chapter 6.11 of the California Health and Safety Code. The Unified Program consolidates the administration, permits, inspections, and enforcement activities.

Date of Government Version: 11/25/2019 Date Data Arrived at EDR: 12/05/2019 Date Made Active in Reports: 02/04/2020

Number of Days to Update: 61

Source: Kings County Department of Public Health

Telephone: 559-584-1411 Last EDR Contact: 02/13/2020

Next Scheduled EDR Contact: 06/01/2020 Data Release Frequency: Varies

LAKE COUNTY:

CUPA LAKE: CUPA Facility List

Cupa facility list

Date of Government Version: 08/16/2019 Date Data Arrived at EDR: 08/20/2019 Date Made Active in Reports: 10/18/2019

Number of Days to Update: 59

Source: Lake County Environmental Health

Telephone: 707-263-1164 Last EDR Contact: 01/08/2020

Next Scheduled EDR Contact: 04/27/2020 Data Release Frequency: Varies

LASSEN COUNTY:

CUPA LASSEN: CUPA Facility List

Cupa facility list

Date of Government Version: 07/22/2019 Date Data Arrived at EDR: 07/23/2019 Date Made Active in Reports: 09/26/2019

Number of Days to Update: 65

Source: Lassen County Environmental Health

Telephone: 530-251-8528 Last EDR Contact: 01/17/2020

Next Scheduled EDR Contact: 05/04/2020 Data Release Frequency: Varies

LOS ANGELES COUNTY:

AOCONCERN: Key Areas of Concerns in Los Angeles County

San Gabriel Valley areas where VOC contamination is at or above the MCL as designated by region 9 EPA office. Date of Government Version: 3/30/2009 Exide Site area is a cleanup plan of lead-impacted soil surrounding the former Exide Facility as designated by the DTSC. Date of Government Version: 7/17/2017

Date of Government Version: 03/30/2009 Date Data Arrived at EDR: 03/31/2009 Date Made Active in Reports: 10/23/2009

Number of Days to Update: 206

Source: N/A Telephone: N/A

Last EDR Contact: 12/11/2019

Next Scheduled EDR Contact: 03/30/2020 Data Release Frequency: No Update Planned

HMS LOS ANGELES: HMS: Street Number List

Industrial Waste and Underground Storage Tank Sites.

Date of Government Version: 01/15/2020 Date Data Arrived at EDR: 01/16/2020 Date Made Active in Reports: 02/07/2020

Number of Days to Update: 22

Source: Department of Public Works

Telephone: 626-458-3517 Last EDR Contact: 01/06/2020

Next Scheduled EDR Contact: 04/20/2020 Data Release Frequency: Semi-Annually

LF LOS ANGELES: List of Solid Waste Facilities Solid Waste Facilities in Los Angeles County.

> Date of Government Version: 10/15/2019 Date Data Arrived at EDR: 10/16/2019 Date Made Active in Reports: 12/12/2019

Number of Days to Update: 57

Source: La County Department of Public Works

Telephone: 818-458-5185 Last EDR Contact: 01/14/2020

Next Scheduled EDR Contact: 04/27/2020 Data Release Frequency: Varies

LF LOS ANGELES CITY: City of Los Angeles Landfills

Landfills owned and maintained by the City of Los Angeles.

Date of Government Version: 01/01/2019 Date Data Arrived at EDR: 01/15/2019 Date Made Active in Reports: 03/07/2019

Number of Days to Update: 51

Source: Engineering & Construction Division

Telephone: 213-473-7869 Last EDR Contact: 01/13/2020

Next Scheduled EDR Contact: 04/27/2020

Data Release Frequency: Varies

LOS ANGELES AST: Active & Inactive AST Inventory

A listing of active & inactive above ground petroleum storage tank site locations, located in the City of Los Angeles.

Date of Government Version: 06/01/2019 Date Data Arrived at EDR: 06/25/2019 Date Made Active in Reports: 08/22/2019

Number of Days to Update: 58

Source: Los Angeles Fire Department

Telephone: 213-978-3800 Last EDR Contact: 12/20/2019

Next Scheduled EDR Contact: 04/06/2020

Data Release Frequency: Varies

LOS ANGELES CO LF METHANE: Methane Producing Landfills

This data was created on April 30, 2012 to represent known disposal sites in Los Angeles County that may produce and emanate methane gas. The shapefile contains disposal sites within Los Angeles County that once accepted degradable refuse material. Information used to create this data was extracted from a landfill survey performed by County Engineers (Major Waste System Map, 1973) as well as historical records from CalRecycle, Regional Water Quality Control Board, and Los Angeles County Department of Public Health

Date of Government Version: 04/30/2012 Date Data Arrived at EDR: 04/17/2019 Date Made Active in Reports: 05/29/2019

Number of Days to Update: 42

Source: Los Angeles County Department of Public Works

Telephone: 626-458-6973 Last EDR Contact: 01/17/2020

Next Scheduled EDR Contact: 04/27/2020 Data Release Frequency: No Update Planned

LOS ANGELES HM: Active & Inactive Hazardous Materials Inventory

A listing of active & inactive hazardous materials facility locations, located in the City of Los Angeles.

Date of Government Version: 06/01/2019 Date Data Arrived at EDR: 06/25/2019 Date Made Active in Reports: 08/22/2019

Number of Days to Update: 58

Source: Los Angeles Fire Department

Telephone: 213-978-3800 Last EDR Contact: 12/20/2019

Next Scheduled EDR Contact: 04/06/2020 Data Release Frequency: Varies

LOS ANGELES UST: Active & Inactive UST Inventory

A listing of active & inactive underground storage tank site locations and underground storage tank historical sites, located in the City of Los Angeles.

Date of Government Version: 06/01/2019 Date Data Arrived at EDR: 06/25/2019 Date Made Active in Reports: 08/22/2019

Number of Days to Update: 58

Source: Los Angeles Fire Department

Telephone: 213-978-3800 Last EDR Contact: 12/20/2019

Next Scheduled EDR Contact: 04/06/2020

Data Release Frequency: Varies

SITE MIT LOS ANGELES: Site Mitigation List

Industrial sites that have had some sort of spill or complaint.

Date of Government Version: 10/01/2019 Date Data Arrived at EDR: 10/29/2019 Date Made Active in Reports: 01/08/2020

Number of Days to Update: 71

Source: Community Health Services Telephone: 323-890-7806 Last EDR Contact: 01/14/2020

Next Scheduled EDR Contact: 04/27/2020 Data Release Frequency: Annually

UST EL SEGUNDO: City of El Segundo Underground Storage Tank Underground storage tank sites located in El Segundo city.

Date of Government Version: 01/21/2017 Date Data Arrived at EDR: 04/19/2017 Date Made Active in Reports: 05/10/2017

Number of Days to Update: 21

Source: City of El Segundo Fire Department

Telephone: 310-524-2236 Last EDR Contact: 01/13/2020

Next Scheduled EDR Contact: 04/27/2020 Data Release Frequency: No Update Planned

UST LONG BEACH: City of Long Beach Underground Storage Tank
Underground storage tank sites located in the city of Long Beach.

Date of Government Version: 04/22/2019 Date Data Arrived at EDR: 04/23/2019 Date Made Active in Reports: 06/27/2019

Number of Days to Update: 65

Source: City of Long Beach Fire Department

Telephone: 562-570-2563 Last EDR Contact: 01/17/2020

Next Scheduled EDR Contact: 05/04/2020

Data Release Frequency: Varies

UST TORRANCE: City of Torrance Underground Storage Tank
Underground storage tank sites located in the city of Torrance.

Date of Government Version: 06/27/2019 Date Data Arrived at EDR: 07/30/2019 Date Made Active in Reports: 10/02/2019

Number of Days to Update: 64

Source: City of Torrance Fire Department

Telephone: 310-618-2973 Last EDR Contact: 01/17/2020

Next Scheduled EDR Contact: 05/04/2020 Data Release Frequency: Semi-Annually

### MADERA COUNTY:

CUPA MADERA: CUPA Facility List

A listing of sites included in the county's Certified Unified Program Agency database. California's Secretary for Environmental Protection established the unified hazardous materials and hazardous waste regulatory program as required by chapter 6.11 of the California Health and Safety Code. The Unified Program consolidates the administration, permits, inspections, and enforcement activities.

Date of Government Version: 11/18/2019 Date Data Arrived at EDR: 11/20/2019 Date Made Active in Reports: 01/27/2020

Number of Days to Update: 68

Source: Madera County Environmental Health

Telephone: 559-675-7823 Last EDR Contact: 02/14/2020

Next Scheduled EDR Contact: 06/01/2020 Data Release Frequency: Varies

#### MARIN COUNTY:

UST MARIN: Underground Storage Tank Sites Currently permitted USTs in Marin County.

> Date of Government Version: 09/26/2018 Date Data Arrived at EDR: 10/04/2018 Date Made Active in Reports: 11/02/2018

Number of Days to Update: 29

Source: Public Works Department Waste Management

Telephone: 415-473-6647 Last EDR Contact: 12/19/2019

Next Scheduled EDR Contact: 04/13/2020 Data Release Frequency: Semi-Annually

### MERCED COUNTY:

CUPA MERCED: CUPA Facility List

CUPA facility list.

Date of Government Version: 11/18/2019 Date Data Arrived at EDR: 11/20/2019 Date Made Active in Reports: 01/03/2020

Number of Days to Update: 44

Source: Merced County Environmental Health

Telephone: 209-381-1094 Last EDR Contact: 02/13/2020

Next Scheduled EDR Contact: 06/01/2020

Data Release Frequency: Varies

MONO COUNTY:

CUPA MONO: CUPA Facility List

**CUPA Facility List** 

Date of Government Version: 11/20/2019 Date Data Arrived at EDR: 12/02/2019 Date Made Active in Reports: 02/07/2020

Number of Days to Update: 67

Source: Mono County Health Department

Telephone: 760-932-5580 Last EDR Contact: 02/21/2020

Next Scheduled EDR Contact: 06/08/2020

Data Release Frequency: Varies

MONTEREY COUNTY:

CUPA MONTEREY: CUPA Facility Listing

CUPA Program listing from the Environmental Health Division.

Date of Government Version: 11/06/2019 Date Data Arrived at EDR: 11/07/2019 Date Made Active in Reports: 01/08/2020

Number of Days to Update: 62

Source: Monterey County Health Department

Telephone: 831-796-1297 Last EDR Contact: 12/19/2019

Next Scheduled EDR Contact: 04/13/2020

Data Release Frequency: Varies

NAPA COUNTY:

LUST NAPA: Sites With Reported Contamination

A listing of leaking underground storage tank sites located in Napa county.

Date of Government Version: 01/09/2017 Date Data Arrived at EDR: 01/11/2017 Date Made Active in Reports: 03/02/2017

Number of Days to Update: 50

Source: Napa County Department of Environmental Management

Telephone: 707-253-4269 Last EDR Contact: 02/21/2020

Next Scheduled EDR Contact: 06/08/2020 Data Release Frequency: No Update Planned

UST NAPA: Closed and Operating Underground Storage Tank Sites Underground storage tank sites located in Napa county.

Date of Government Version: 09/05/2019 Date Data Arrived at EDR: 09/09/2019 Date Made Active in Reports: 10/31/2019

Number of Days to Update: 52

Source: Napa County Department of Environmental Management

Telephone: 707-253-4269 Last EDR Contact: 02/21/2020

Next Scheduled EDR Contact: 06/08/2020 Data Release Frequency: No Update Planned

**NEVADA COUNTY:** 

CUPA NEVADA: CUPA Facility List CUPA facility list.

Date of Government Version: 10/30/2019 Date Data Arrived at EDR: 10/30/2019 Date Made Active in Reports: 12/11/2019

Number of Days to Update: 42

Source: Community Development Agency

Telephone: 530-265-1467 Last EDR Contact: 01/24/2020

Next Scheduled EDR Contact: 05/11/2020 Data Release Frequency: Varies

#### **ORANGE COUNTY:**

IND SITE ORANGE: List of Industrial Site Cleanups

Petroleum and non-petroleum spills.

Date of Government Version: 10/04/2019 Date Data Arrived at EDR: 12/02/2019 Date Made Active in Reports: 02/04/2020

Number of Days to Update: 64

Source: Health Care Agency Telephone: 714-834-3446 Last EDR Contact: 02/03/2020

Next Scheduled EDR Contact: 05/18/2020 Data Release Frequency: Annually

LUST ORANGE: List of Underground Storage Tank Cleanups Orange County Underground Storage Tank Cleanups (LUST).

Date of Government Version: 10/04/2019 Date Data Arrived at EDR: 12/02/2019 Date Made Active in Reports: 02/04/2020

Number of Days to Update: 64

Source: Health Care Agency Telephone: 714-834-3446 Last EDR Contact: 02/03/2020

Next Scheduled EDR Contact: 05/18/2020 Data Release Frequency: Quarterly

UST ORANGE: List of Underground Storage Tank Facilities
Orange County Underground Storage Tank Facilities (UST).

Date of Government Version: 10/04/2019 Date Data Arrived at EDR: 11/05/2019 Date Made Active in Reports: 01/08/2020

Number of Days to Update: 64

Source: Health Care Agency Telephone: 714-834-3446 Last EDR Contact: 02/04/2020

Next Scheduled EDR Contact: 05/18/2020 Data Release Frequency: Quarterly

### PLACER COUNTY:

MS PLACER: Master List of Facilities

List includes aboveground tanks, underground tanks and cleanup sites.

Date of Government Version: 12/02/2019 Date Data Arrived at EDR: 12/03/2019 Date Made Active in Reports: 02/07/2020

Number of Days to Update: 66

Source: Placer County Health and Human Services

Telephone: 530-745-2363 Last EDR Contact: 12/02/2019

Next Scheduled EDR Contact: 03/16/2020 Data Release Frequency: Semi-Annually

#### PLUMAS COUNTY:

CUPA PLUMAS: CUPA Facility List

Plumas County CUPA Program facilities.

Date of Government Version: 03/31/2019 Date Data Arrived at EDR: 04/23/2019 Date Made Active in Reports: 06/26/2019

Number of Days to Update: 64

Source: Plumas County Environmental Health

Telephone: 530-283-6355 Last EDR Contact: 01/17/2020

Next Scheduled EDR Contact: 05/04/2020

Data Release Frequency: Varies

#### RIVERSIDE COUNTY:

LUST RIVERSIDE: Listing of Underground Tank Cleanup Sites

Riverside County Underground Storage Tank Cleanup Sites (LUST).

Date of Government Version: 10/17/2019 Date Data Arrived at EDR: 10/22/2019 Date Made Active in Reports: 12/13/2019

Number of Days to Update: 52

Source: Department of Environmental Health

Telephone: 951-358-5055 Last EDR Contact: 02/10/2020

Next Scheduled EDR Contact: 03/30/2020 Data Release Frequency: Quarterly

UST RIVERSIDE: Underground Storage Tank Tank List

Underground storage tank sites located in Riverside county.

Date of Government Version: 10/17/2019 Date Data Arrived at EDR: 10/22/2019 Date Made Active in Reports: 01/03/2020

Number of Days to Update: 73

Source: Department of Environmental Health

Telephone: 951-358-5055 Last EDR Contact: 02/10/2020

Next Scheduled EDR Contact: 03/30/2020 Data Release Frequency: Quarterly

### SACRAMENTO COUNTY:

CS SACRAMENTO: Toxic Site Clean-Up List

List of sites where unauthorized releases of potentially hazardous materials have occurred.

Date of Government Version: 11/14/2019 Date Data Arrived at EDR: 12/23/2019 Date Made Active in Reports: 02/20/2020

Number of Days to Update: 59

Source: Sacramento County Environmental Management

Telephone: 916-875-8406 Last EDR Contact: 12/23/2019

Next Scheduled EDR Contact: 04/13/2020 Data Release Frequency: Quarterly

ML SACRAMENTO: Master Hazardous Materials Facility List

Any business that has hazardous materials on site - hazardous material storage sites, underground storage tanks, waste generators.

Date of Government Version: 11/14/2019 Date Data Arrived at EDR: 12/23/2019 Date Made Active in Reports: 02/21/2020

Number of Days to Update: 60

Source: Sacramento County Environmental Management

Telephone: 916-875-8406 Last EDR Contact: 12/23/2019

Next Scheduled EDR Contact: 04/13/2020 Data Release Frequency: Quarterly

### SAN BENITO COUNTY:

CUPA SAN BENITO: CUPA Facility List

Cupa facility list

Date of Government Version: 11/14/2019 Date Data Arrived at EDR: 11/15/2019 Date Made Active in Reports: 01/23/2020

Number of Days to Update: 69

Source: San Benito County Environmental Health

Telephone: N/A

Last EDR Contact: 01/31/2020

Next Scheduled EDR Contact: 05/18/2020 Data Release Frequency: Varies

#### SAN BERNARDINO COUNTY:

PERMITS SAN BERNARDINO: Hazardous Material Permits

This listing includes underground storage tanks, medical waste handlers/generators, hazardous materials handlers, hazardous waste generators, and waste oil generators/handlers.

Date of Government Version: 11/26/2019 Date Data Arrived at EDR: 11/27/2019 Date Made Active in Reports: 02/04/2020

Number of Days to Update: 69

Source: San Bernardino County Fire Department Hazardous Materials Division

Telephone: 909-387-3041 Last EDR Contact: 02/03/2020

Next Scheduled EDR Contact: 05/18/2020 Data Release Frequency: Quarterly

#### SAN DIEGO COUNTY:

#### HMMD SAN DIEGO: Hazardous Materials Management Division Database

The database includes: HE58 - This report contains the business name, site address, business phone number, establishment 'H' permit number, type of permit, and the business status. HE17 - In addition to providing the same information provided in the HE58 listing, HE17 provides inspection dates, violations received by the establishment, hazardous waste generated, the quantity, method of storage, treatment/disposal of waste and the hauler, and information on underground storage tanks. Unauthorized Release List - Includes a summary of environmental contamination cases in San Diego County (underground tank cases, non-tank cases, groundwater contamination, and soil contamination are included.)

Date of Government Version: 12/03/2019 Date Data Arrived at EDR: 12/04/2019 Date Made Active in Reports: 02/04/2020

Number of Days to Update: 62

Source: Hazardous Materials Management Division

Telephone: 619-338-2268 Last EDR Contact: 12/04/2019

Next Scheduled EDR Contact: 03/16/2020 Data Release Frequency: Quarterly

LF SAN DIEGO: Solid Waste Facilities
San Diego County Solid Waste Facilities.

Date of Government Version: 04/18/2018
Date Data Arrived at EDR: 04/24/2018
Date Made Active in Reports: 06/19/2018

Number of Days to Update: 56

Source: Department of Health Services

Telephone: 619-338-2209 Last EDR Contact: 01/17/2020

Next Scheduled EDR Contact: 05/04/2020 Data Release Frequency: Varies

### SAN DIEGO CO LOP: Local Oversight Program Listing

A listing of all LOP release sites that are or were under the County of San Diego's jurisdiction. Included are closed or transferred cases, open cases, and cases that did not have a case type indicated. The cases without a case type are mostly complaints; however, some of them could be LOP cases.

Date of Government Version: 10/16/2019 Date Data Arrived at EDR: 10/22/2019 Date Made Active in Reports: 12/13/2019

Number of Days to Update: 52

Source: Department of Environmental Health

Telephone: 858-505-6874 Last EDR Contact: 01/17/2020

Next Scheduled EDR Contact: 05/04/2020 Data Release Frequency: Varies

### SAN DIEGO CO SAM: Environmental Case Listing

The listing contains all underground tank release cases and projects pertaining to properties contaminated with hazardous substances that are actively under review by the Site Assessment and Mitigation Program.

Date of Government Version: 03/23/2010 Date Data Arrived at EDR: 06/15/2010 Date Made Active in Reports: 07/09/2010

Number of Days to Update: 24

Source: San Diego County Department of Environmental Health

Telephone: 619-338-2371 Last EDR Contact: 11/25/2019

Next Scheduled EDR Contact: 03/16/2020 Data Release Frequency: No Update Planned

#### SAN FRANCISCO COUNTY:

LUST SAN FRANCISCO: Local Oversite Facilities

A listing of leaking underground storage tank sites located in San Francisco county.

Date of Government Version: 09/19/2008 Date Data Arrived at EDR: 09/19/2008 Date Made Active in Reports: 09/29/2008

Number of Days to Update: 10

Source: Department Of Public Health San Francisco County

Telephone: 415-252-3920 Last EDR Contact: 01/31/2020

Next Scheduled EDR Contact: 05/18/2020 Data Release Frequency: No Update Planned

UST SAN FRANCISCO: Underground Storage Tank Information Underground storage tank sites located in San Francisco county.

Date of Government Version: 08/01/2019 Date Data Arrived at EDR: 08/02/2019 Date Made Active in Reports: 10/08/2019

Number of Days to Update: 67

Source: Department of Public Health Telephone: 415-252-3920 Last EDR Contact: 01/07/2020

Next Scheduled EDR Contact: 05/18/2020 Data Release Frequency: Quarterly

#### SAN JOAQUIN COUNTY:

UST SAN JOAQUIN: San Joaquin Co. UST

A listing of underground storage tank locations in San Joaquin county.

Date of Government Version: 06/22/2018
Date Data Arrived at EDR: 06/26/2018
Date Made Active in Reports: 07/11/2018

Number of Days to Update: 15

Source: Environmental Health Department

Telephone: N/A

Last EDR Contact: 12/11/2019

Next Scheduled EDR Contact: 03/30/2020 Data Release Frequency: Semi-Annually

#### SAN LUIS OBISPO COUNTY:

CUPA SAN LUIS OBISPO: CUPA Facility List Cupa Facility List.

Date of Government Version: 12/12/2019 Date Data Arrived at EDR: 12/13/2019 Date Made Active in Reports: 02/20/2020

Number of Days to Update: 69

Source: San Luis Obispo County Public Health Department

Telephone: 805-781-5596 Last EDR Contact: 02/14/2020

Next Scheduled EDR Contact: 06/01/2020

Data Release Frequency: Varies

### SAN MATEO COUNTY:

BI SAN MATEO: Business Inventory

List includes Hazardous Materials Business Plan, hazardous waste generators, and underground storage tanks.

Date of Government Version: 09/03/2019 Date Data Arrived at EDR: 09/09/2019 Date Made Active in Reports: 11/05/2019

Number of Days to Update: 57

Source: San Mateo County Environmental Health Services Division

Telephone: 650-363-1921 Last EDR Contact: 02/20/2020

Next Scheduled EDR Contact: 03/23/2020 Data Release Frequency: Annually

LUST SAN MATEO: Fuel Leak List

A listing of leaking underground storage tank sites located in San Mateo county.

Date of Government Version: 03/29/2019 Date Data Arrived at EDR: 03/29/2019 Date Made Active in Reports: 05/29/2019

Number of Days to Update: 61

Source: San Mateo County Environmental Health Services Division

Telephone: 650-363-1921 Last EDR Contact: 12/05/2019

Next Scheduled EDR Contact: 03/23/2020 Data Release Frequency: Semi-Annually

#### SANTA BARBARA COUNTY:

CUPA SANTA BARBARA: CUPA Facility Listing

CUPA Program Listing from the Environmental Health Services division.

Date of Government Version: 09/08/2011 Date Data Arrived at EDR: 09/09/2011 Date Made Active in Reports: 10/07/2011

Number of Days to Update: 28

Source: Santa Barbara County Public Health Department

Telephone: 805-686-8167 Last EDR Contact: 02/14/2020

Next Scheduled EDR Contact: 06/01/2020 Data Release Frequency: No Update Planned

SANTA CLARA COUNTY:

CUPA SANTA CLARA: Cupa Facility List

Cupa facility list

Date of Government Version: 11/18/2019 Date Data Arrived at EDR: 11/19/2019 Date Made Active in Reports: 01/23/2020

Number of Days to Update: 65

Source: Department of Environmental Health Telephone: 408-918-1973

Last EDR Contact: 02/14/2020

Next Scheduled EDR Contact: 06/01/2020

Data Release Frequency: Varies

HIST LUST SANTA CLARA: HIST LUST - Fuel Leak Site Activity Report

A listing of open and closed leaking underground storage tanks. This listing is no longer updated by the county.

Leaking underground storage tanks are now handled by the Department of Environmental Health.

Date of Government Version: 03/29/2005 Date Data Arrived at EDR: 03/30/2005 Date Made Active in Reports: 04/21/2005

Number of Days to Update: 22

Source: Santa Clara Valley Water District

Telephone: 408-265-2600 Last EDR Contact: 03/23/2009

Next Scheduled EDR Contact: 06/22/2009 Data Release Frequency: No Update Planned

LUST SANTA CLARA: LOP Listing

A listing of leaking underground storage tanks located in Santa Clara county.

Date of Government Version: 03/03/2014 Date Data Arrived at EDR: 03/05/2014 Date Made Active in Reports: 03/18/2014

Number of Days to Update: 13

Source: Department of Environmental Health

Telephone: 408-918-3417 Last EDR Contact: 02/21/2020

Next Scheduled EDR Contact: 06/08/2020 Data Release Frequency: No Update Planned

SAN JOSE HAZMAT: Hazardous Material Facilities

Hazardous material facilities, including underground storage tank sites.

Date of Government Version: 10/30/2019 Date Data Arrived at EDR: 11/01/2019 Date Made Active in Reports: 01/08/2020

Number of Days to Update: 68

Source: City of San Jose Fire Department

Telephone: 408-535-7694 Last EDR Contact: 02/13/2020

Next Scheduled EDR Contact: 05/18/2020 Data Release Frequency: Annually

SANTA CRUZ COUNTY:

CUPA SANTA CRUZ: CUPA Facility List

CUPA facility listing.

Date of Government Version: 01/21/2017 Date Data Arrived at EDR: 02/22/2017 Date Made Active in Reports: 05/23/2017

Number of Days to Update: 90

Source: Santa Cruz County Environmental Health

Telephone: 831-464-2761 Last EDR Contact: 02/14/2020

Next Scheduled EDR Contact: 06/01/2020

Data Release Frequency: Varies

SHASTA COUNTY:

CUPA SHASTA: CUPA Facility List

Cupa Facility List.

Date of Government Version: 06/15/2017 Date Data Arrived at EDR: 06/19/2017 Date Made Active in Reports: 08/09/2017

Number of Days to Update: 51

Source: Shasta County Department of Resource Management

Telephone: 530-225-5789 Last EDR Contact: 02/14/2020

Next Scheduled EDR Contact: 06/01/2020 Data Release Frequency: Varies

SOLANO COUNTY:

LUST SOLANO: Leaking Underground Storage Tanks

A listing of leaking underground storage tank sites located in Solano county.

Date of Government Version: 06/04/2019 Date Data Arrived at EDR: 06/06/2019 Date Made Active in Reports: 08/13/2019

Number of Days to Update: 68

Source: Solano County Department of Environmental Management

Telephone: 707-784-6770 Last EDR Contact: 11/25/2019

Next Scheduled EDR Contact: 03/16/2020 Data Release Frequency: Quarterly

UST SOLANO: Underground Storage Tanks

Underground storage tank sites located in Solano county.

Date of Government Version: 12/09/2019 Date Data Arrived at EDR: 12/11/2019 Date Made Active in Reports: 02/21/2020

Number of Days to Update: 72

Source: Solano County Department of Environmental Management

Telephone: 707-784-6770 Last EDR Contact: 12/02/2019

Next Scheduled EDR Contact: 03/16/2020 Data Release Frequency: Quarterly

SONOMA COUNTY:

CUPA SONOMA: Cupa Facility List

Cupa Facility list

Date of Government Version: 06/18/2019 Date Data Arrived at EDR: 06/25/2019 Date Made Active in Reports: 07/24/2019

Number of Days to Update: 29

Source: County of Sonoma Fire & Emergency Services Department

Telephone: 707-565-1174 Last EDR Contact: 01/07/2020

Next Scheduled EDR Contact: 04/06/2020

Data Release Frequency: Varies

LUST SONOMA: Leaking Underground Storage Tank Sites

A listing of leaking underground storage tank sites located in Sonoma county.

Date of Government Version: 10/01/2019 Date Data Arrived at EDR: 10/02/2019 Date Made Active in Reports: 11/07/2019

Number of Days to Update: 36

Source: Department of Health Services

Telephone: 707-565-6565 Last EDR Contact: 12/17/2019

Next Scheduled EDR Contact: 04/06/2020 Data Release Frequency: Quarterly

STANISLAUS COUNTY:

CUPA STANISLAUS: CUPA Facility List

Cupa facility list

Date of Government Version: 11/04/2019 Date Data Arrived at EDR: 11/07/2019 Date Made Active in Reports: 01/08/2020

Number of Days to Update: 62

Source: Stanislaus County Department of Ennvironmental Protection

Telephone: 209-525-6751 Last EDR Contact: 01/13/2020

Next Scheduled EDR Contact: 04/27/2020 Data Release Frequency: Varies

SUTTER COUNTY:

UST SUTTER: Underground Storage Tanks

Underground storage tank sites located in Sutter county.

Date of Government Version: 12/02/2019 Date Data Arrived at EDR: 12/03/2019 Date Made Active in Reports: 02/07/2020

Number of Days to Update: 66

Source: Sutter County Environmental Health Services

Telephone: 530-822-7500 Last EDR Contact: 12/02/2019

Next Scheduled EDR Contact: 03/16/2020 Data Release Frequency: Semi-Annually

TEHAMA COUNTY:

CUPA TEHAMA: CUPA Facility List

Cupa facilities

Date of Government Version: 05/20/2019 Date Data Arrived at EDR: 05/21/2019 Date Made Active in Reports: 07/18/2019

Number of Days to Update: 58

Source: Tehama County Department of Environmental Health

Telephone: 530-527-8020 Last EDR Contact: 01/23/2020

Next Scheduled EDR Contact: 05/18/2020

Data Release Frequency: Varies

TRINITY COUNTY:

CUPA TRINITY: CUPA Facility List

Cupa facility list

Date of Government Version: 10/17/2019 Date Data Arrived at EDR: 10/22/2019 Date Made Active in Reports: 01/02/2020

Number of Days to Update: 72

Source: Department of Toxic Substances Control

Telephone: 760-352-0381 Last EDR Contact: 01/17/2020

Next Scheduled EDR Contact: 05/04/2020

Data Release Frequency: Varies

TULARE COUNTY:

CUPA TULARE: CUPA Facility List Cupa program facilities

Date of Government Version: 11/25/2019 Date Data Arrived at EDR: 11/27/2019 Date Made Active in Reports: 02/04/2020

Number of Days to Update: 69

Source: Tulare County Environmental Health Services Division

Telephone: 559-624-7400 Last EDR Contact: 02/03/2020

Next Scheduled EDR Contact: 05/18/2020

Data Release Frequency: Varies

TUOLUMNE COUNTY:

CUPA TUOLUMNE: CUPA Facility List

Cupa facility list

Date of Government Version: 04/23/2018 Date Data Arrived at EDR: 04/25/2018 Date Made Active in Reports: 06/25/2018

Number of Days to Update: 61

Source: Divison of Environmental Health

Telephone: 209-533-5633 Last EDR Contact: 01/17/2020

Next Scheduled EDR Contact: 05/04/2020

Data Release Frequency: Varies

VENTURA COUNTY:

BWT VENTURA: Business Plan, Hazardous Waste Producers, and Operating Underground Tanks

The BWT list indicates by site address whether the Environmental Health Division has Business Plan (B), Waste

Producer (W), and/or Underground Tank (T) information.

Date of Government Version: 05/29/2019 Date Data Arrived at EDR: 07/29/2019 Date Made Active in Reports: 09/30/2019

Number of Days to Update: 63

Source: Ventura County Environmental Health Division

Telephone: 805-654-2813 Last EDR Contact: 01/21/2020

Next Scheduled EDR Contact: 05/04/2020 Data Release Frequency: Quarterly

LF VENTURA: Inventory of Illegal Abandoned and Inactive Sites

Ventura County Inventory of Closed, Illegal Abandoned, and Inactive Sites.

Date of Government Version: 12/01/2011 Date Data Arrived at EDR: 12/01/2011 Date Made Active in Reports: 01/19/2012

Number of Days to Update: 49

Source: Environmental Health Division

Telephone: 805-654-2813 Last EDR Contact: 12/19/2019

Next Scheduled EDR Contact: 04/13/2020 Data Release Frequency: No Update Planned

LUST VENTURA: Listing of Underground Tank Cleanup Sites

Ventura County Underground Storage Tank Cleanup Sites (LUST).

Date of Government Version: 05/29/2008 Date Data Arrived at EDR: 06/24/2008 Date Made Active in Reports: 07/31/2008

Number of Days to Update: 37

Source: Environmental Health Division

Telephone: 805-654-2813 Last EDR Contact: 02/07/2020

Next Scheduled EDR Contact: 05/25/2020 Data Release Frequency: No Update Planned

MED WASTE VENTURA: Medical Waste Program List

To protect public health and safety and the environment from potential exposure to disease causing agents, the Environmental Health Division Medical Waste Program regulates the generation, handling, storage, treatment and disposal of medical waste throughout the County.

Date of Government Version: 09/26/2019 Date Data Arrived at EDR: 10/23/2019 Date Made Active in Reports: 12/13/2019

Number of Days to Update: 51

Source: Ventura County Resource Management Agency

Telephone: 805-654-2813 Last EDR Contact: 01/21/2020

Next Scheduled EDR Contact: 05/04/2020 Data Release Frequency: Quarterly

UST VENTURA: Underground Tank Closed Sites List

Ventura County Operating Underground Storage Tank Sites (UST)/Underground Tank Closed Sites List.

Date of Government Version: 11/26/2019 Date Data Arrived at EDR: 12/10/2019 Date Made Active in Reports: 02/21/2020

Number of Days to Update: 73

Source: Environmental Health Division Telephone: 805-654-2813

Last EDR Contact: 12/10/2019

Next Scheduled EDR Contact: 03/23/2020 Data Release Frequency: Quarterly

YOLO COUNTY:

UST YOLO: Underground Storage Tank Comprehensive Facility Report Underground storage tank sites located in Yolo county.

Date of Government Version: 09/25/2019 Date Data Arrived at EDR: 10/01/2019 Date Made Active in Reports: 10/31/2019

Number of Days to Update: 30

Source: Yolo County Department of Health

Telephone: 530-666-8646 Last EDR Contact: 12/19/2019

Next Scheduled EDR Contact: 04/13/2020 Data Release Frequency: Annually

YUBA COUNTY:

CUPA YUBA: CUPA Facility List CUPA facility listing for Yuba County.

> Date of Government Version: 11/04/2019 Date Data Arrived at EDR: 11/06/2019 Date Made Active in Reports: 01/08/2020

Number of Days to Update: 63

Source: Yuba County Environmental Health Department

Telephone: 530-749-7523 Last EDR Contact: 02/07/2020

Next Scheduled EDR Contact: 05/25/2020

Data Release Frequency: Varies

#### OTHER DATABASE(S)

Depending on the geographic area covered by this report, the data provided in these specialty databases may or may not be complete. For example, the existence of wetlands information data in a specific report does not mean that all wetlands in the area covered by the report are included. Moreover, the absence of any reported wetlands information does not necessarily mean that wetlands do not exist in the area covered by the report.

CT MANIFEST: Hazardous Waste Manifest Data

Facility and manifest data. Manifest is a document that lists and tracks hazardous waste from the generator through transporters to a tsd facility.

Date of Government Version: 05/14/2019 Date Data Arrived at EDR: 12/05/2019 Date Made Active in Reports: 02/03/2020

Number of Days to Update: 60

Source: Department of Energy & Environmental Protection

Telephone: 860-424-3375 Last EDR Contact: 01/30/2020

Next Scheduled EDR Contact: 05/25/2020 Data Release Frequency: No Update Planned

NJ MANIFEST: Manifest Information
Hazardous waste manifest information.

Date of Government Version: 12/31/2018 Date Data Arrived at EDR: 04/10/2019 Date Made Active in Reports: 05/16/2019

Number of Days to Update: 36

Source: Department of Environmental Protection

Telephone: N/A

Last EDR Contact: 01/06/2020

Next Scheduled EDR Contact: 04/20/2020 Data Release Frequency: Annually

NY MANIFEST: Facility and Manifest Data

Manifest is a document that lists and tracks hazardous waste from the generator through transporters to a TSD facility.

Date of Government Version: 01/01/2019 Date Data Arrived at EDR: 05/01/2019 Date Made Active in Reports: 06/21/2019

Number of Days to Update: 51

Source: Department of Environmental Conservation

Telephone: 518-402-8651 Last EDR Contact: 01/31/2020

Next Scheduled EDR Contact: 05/11/2020 Data Release Frequency: Quarterly

PA MANIFEST: Manifest Information
Hazardous waste manifest information.

Date of Government Version: 06/30/2018 Date Data Arrived at EDR: 07/19/2019 Date Made Active in Reports: 09/10/2019

Number of Days to Update: 53

Source: Department of Environmental Protection

Telephone: 717-783-8990 Last EDR Contact: 01/14/2020

Next Scheduled EDR Contact: 04/07/2020 Data Release Frequency: Annually

RI MANIFEST: Manifest information

Hazardous waste manifest information

Date of Government Version: 12/31/2018 Date Data Arrived at EDR: 10/02/2019 Date Made Active in Reports: 12/10/2019

Number of Days to Update: 69

Source: Department of Environmental Management

Telephone: 401-222-2797 Last EDR Contact: 02/18/2020

Next Scheduled EDR Contact: 06/01/2020 Data Release Frequency: Annually

WI MANIFEST: Manifest Information

Hazardous waste manifest information.

Date of Government Version: 05/31/2018 Date Data Arrived at EDR: 06/19/2019 Date Made Active in Reports: 09/03/2019

Number of Days to Update: 76

Source: Department of Natural Resources

Telephone: N/A

Last EDR Contact: 12/18/2019

Next Scheduled EDR Contact: 03/23/2020 Data Release Frequency: Annually

#### Oil/Gas Pipelines

Source: Endeavor Business Media

Petroleum Bundle (Crude Oil, Refined Products, Petrochemicals, Gas Liquids (LPG/NGL), and Specialty Gases (Miscellaneous)) N = Natural Gas Bundle (Natural Gas, Gas Liquids (LPG/NGL), and Specialty Gases (Miscellaneous)). This map includes information copyrighted by Endeavor Business Media. This information is provided on a best effort basis and Endeavor Business Media does not guarantee its accuracy nor warrant its fitness for any particular purpose. Such information has been reprinted with the permission of Endeavor Business Media.

#### Electric Power Transmission Line Data

Source: Endeavor Business Media

This map includes information copyrighted by Endeavor Business Media. This information is provided on a best effort basis and Endeavor Business Media does not guarantee its accuracy nor warrant its fitness for any particular purpose. Such information has been reprinted with the permission of Endeavor Business Media.

Sensitive Receptors: There are individuals deemed sensitive receptors due to their fragile immune systems and special sensitivity to environmental discharges. These sensitive receptors typically include the elderly, the sick, and children. While the location of all sensitive receptors cannot be determined, EDR indicates those buildings and facilities - schools, daycares, hospitals, medical centers, and nursing homes - where individuals who are sensitive receptors are likely to be located.

#### AHA Hospitals:

Source: American Hospital Association, Inc.

Telephone: 312-280-5991

The database includes a listing of hospitals based on the American Hospital Association's annual survey of hospitals.

Medical Centers: Provider of Services Listing

Source: Centers for Medicare & Medicaid Services

Telephone: 410-786-3000

A listing of hospitals with Medicare provider number, produced by Centers of Medicare & Medicaid Services,

a federal agency within the U.S. Department of Health and Human Services.

### Nursing Homes

Source: National Institutes of Health

Telephone: 301-594-6248

Information on Medicare and Medicaid certified nursing homes in the United States.

#### Public Schools

Source: National Center for Education Statistics

Telephone: 202-502-7300

The National Center for Education Statistics' primary database on elementary

and secondary public education in the United States. It is a comprehensive, annual, national statistical database of all public elementary and secondary schools and school districts, which contains data that are comparable across all states.

Private Schools

Source: National Center for Education Statistics

Telephone: 202-502-7300

The National Center for Education Statistics' primary database on private school locations in the United States.

Daycare Centers: Licensed Facilities Source: Department of Social Services

Telephone: 916-657-4041

Flood Zone Data: This data was obtained from the Federal Emergency Management Agency (FEMA). It depicts 100-year and 500-year flood zones as defined by FEMA. It includes the National Flood Hazard Layer (NFHL) which incorporates Flood Insurance Rate Map (FIRM) data and Q3 data from FEMA in areas not covered by NFHL.

Source: FEMA

Telephone: 877-336-2627

Date of Government Version: 2003, 2015

NWI: National Wetlands Inventory. This data, available in select counties across the country, was obtained by EDR in 2002, 2005 and 2010 from the U.S. Fish and Wildlife Service.

State Wetlands Data: Wetland Inventory Source: Department of Fish and Wildlife Telephone: 916-445-0411

Current USGS 7.5 Minute Topographic Map

Source: U.S. Geological Survey

### STREET AND ADDRESS INFORMATION

© 2015 TomTom North America, Inc. All rights reserved. This material is proprietary and the subject of copyright protection and other intellectual property rights owned by or licensed to Tele Atlas North America, Inc. The use of this material is subject to the terms of a license agreement. You will be held liable for any unauthorized copying or disclosure of this material.

### GEOCHECK®-PHYSICAL SETTING SOURCE ADDENDUM

#### **TARGET PROPERTY ADDRESS**

PARK DRIVE PARK DRIVE CARLSBAD, CA 92008

### TARGET PROPERTY COORDINATES

Latitude (North): 33.145107 - 33° 8' 42.39" Longitude (West): 117.321818 - 117° 19' 18.54"

Universal Tranverse Mercator: Zone 11 UTM X (Meters): 469985.7 UTM Y (Meters): 3667228.2

Elevation: 100 ft. above sea level

### **USGS TOPOGRAPHIC MAP**

Target Property Map: 5641318 SAN LUIS REY, CA

Version Date: 2012

EDR's GeoCheck Physical Setting Source Addendum is provided to assist the environmental professional in forming an opinion about the impact of potential contaminant migration.

Assessment of the impact of contaminant migration generally has two principle investigative components:

- 1. Groundwater flow direction, and
- 2. Groundwater flow velocity.

Groundwater flow direction may be impacted by surface topography, hydrology, hydrogeology, characteristics of the soil, and nearby wells. Groundwater flow velocity is generally impacted by the nature of the geologic strata.

### **GROUNDWATER FLOW DIRECTION INFORMATION**

Groundwater flow direction for a particular site is best determined by a qualified environmental professional using site-specific well data. If such data is not reasonably ascertainable, it may be necessary to rely on other sources of information, such as surface topographic information, hydrologic information, hydrogeologic data collected on nearby properties, and regional groundwater flow information (from deep aquifers).

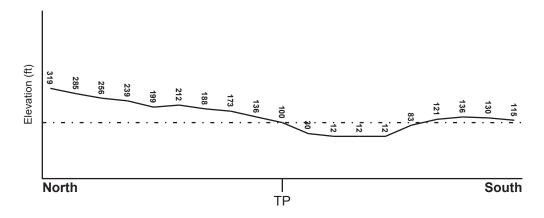
### **TOPOGRAPHIC INFORMATION**

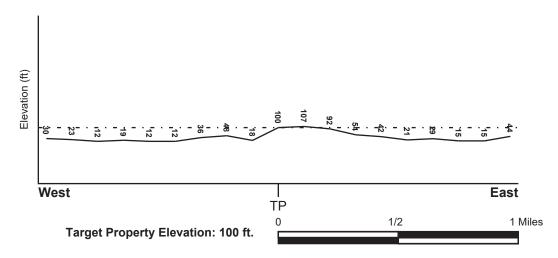
Surface topography may be indicative of the direction of surficial groundwater flow. This information can be used to assist the environmental professional in forming an opinion about the impact of nearby contaminated properties or, should contamination exist on the target property, what downgradient sites might be impacted.

#### TARGET PROPERTY TOPOGRAPHY

General Topographic Gradient: General South

#### SURROUNDING TOPOGRAPHY: ELEVATION PROFILES





Source: Topography has been determined from the USGS 7.5' Digital Elevation Model and should be evaluated on a relative (not an absolute) basis. Relative elevation information between sites of close proximity should be field verified.

### HYDROLOGIC INFORMATION

Surface water can act as a hydrologic barrier to groundwater flow. Such hydrologic information can be used to assist the environmental professional in forming an opinion about the impact of nearby contaminated properties or, should contamination exist on the target property, what downgradient sites might be impacted.

Refer to the Physical Setting Source Map following this summary for hydrologic information (major waterways and bodies of water).

#### **FEMA FLOOD ZONE**

Flood Plain Panel at Target Property FEMA Source Type

06073C0764G FEMA FIRM Flood data

Additional Panels in search area: FEMA Source Type

06073C0762GFEMA FIRM Flood data06073C0766GFEMA FIRM Flood data06073C0768GFEMA FIRM Flood data

NATIONAL WETLAND INVENTORY

NWI Quad at Target Property Data Coverage

SAN LUIS REY

YES - refer to the Overview Map and Detail Map

#### HYDROGEOLOGIC INFORMATION

Hydrogeologic information obtained by installation of wells on a specific site can often be an indicator of groundwater flow direction in the immediate area. Such hydrogeologic information can be used to assist the environmental professional in forming an opinion about the impact of nearby contaminated properties or, should contamination exist on the target property, what downgradient sites might be impacted.

### Site-Specific Hydrogeological Data\*:

Search Radius: 1.25 miles Status: Not found

### **AQUIFLOW**®

Search Radius: 1.000 Mile.

EDR has developed the AQUIFLOW Information System to provide data on the general direction of groundwater flow at specific points. EDR has reviewed reports submitted by environmental professionals to regulatory authorities at select sites and has extracted the date of the report, groundwater flow direction as determined hydrogeologically, and the depth to water table.

LOCATION GENERAL DIRECTION

MAP ID FROM TP GROUNDWATER FLOW

Not Reported

### **GROUNDWATER FLOW VELOCITY INFORMATION**

Groundwater flow velocity information for a particular site is best determined by a qualified environmental professional using site specific geologic and soil strata data. If such data are not reasonably ascertainable, it may be necessary to rely on other sources of information, including geologic age identification, rock stratigraphic unit and soil characteristics data collected on nearby properties and regional soil information. In general, contaminant plumes move more quickly through sandy-gravelly types of soils than silty-clayey types of soils.

### GEOLOGIC INFORMATION IN GENERAL AREA OF TARGET PROPERTY

Geologic information can be used by the environmental professional in forming an opinion about the relative speed at which contaminant migration may be occurring.

#### **ROCK STRATIGRAPHIC UNIT**

#### **GEOLOGIC AGE IDENTIFICATION**

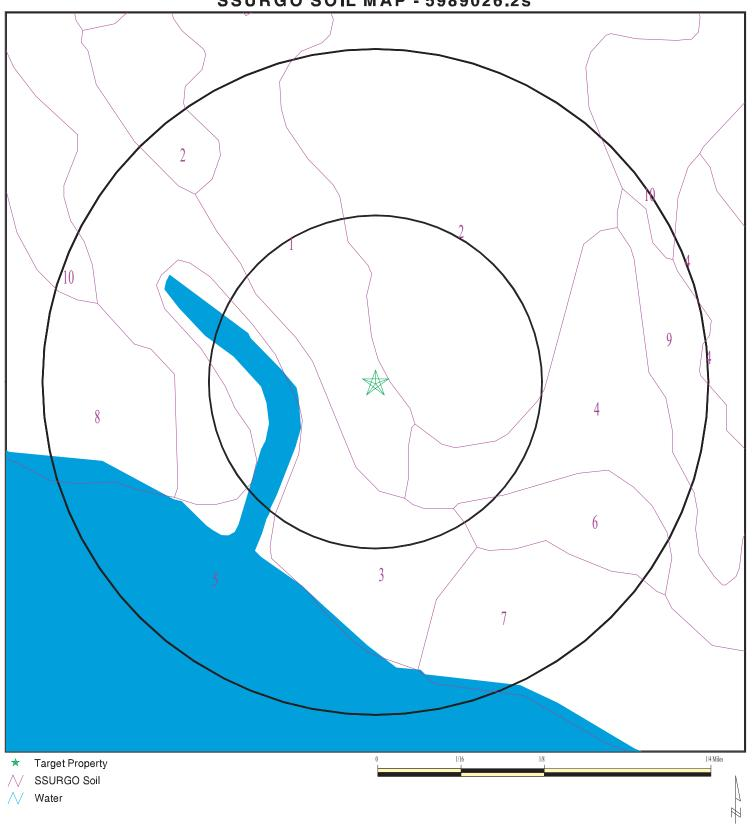
Era: Cenozoic Category: Stratifed Sequence

System: Quaternary Series: Quaternary

Code: Q (decoded above as Era, System & Series)

Geologic Age and Rock Stratigraphic Unit Source: P.G. Schruben, R.E. Arndt and W.J. Bawiec, Geology of the Conterminous U.S. at 1:2,500,000 Scale - a digital representation of the 1974 P.B. King and H.M. Beikman Map, USGS Digital Data Series DDS - 11 (1994).

# **SSURGO SOIL MAP - 5989026.2s**



SITE NAME: Park Drive ADDRESS: Park Drive

Carlsbad CA 92008 LAT/LONG: 33.145107 / 117.321818 CLIENT: Dudek & Associates CONTACT: Nicole Peacock INQUIRY#: 5989026.2s

DATE: February 27, 2020 4:00 pm

### DOMINANT SOIL COMPOSITION IN GENERAL AREA OF TARGET PROPERTY

The U.S. Department of Agriculture's (USDA) Soil Conservation Service (SCS) leads the National Cooperative Soil Survey (NCSS) and is responsible for collecting, storing, maintaining and distributing soil survey information for privately owned lands in the United States. A soil map in a soil survey is a representation of soil patterns in a landscape. The following information is based on Soil Conservation Service SSURGO data.

Soil Map ID: 1

Soil Component Name: GAVIOTA

Soil Surface Texture: fine sandy loam

Hydrologic Group: Class D - Very slow infiltration rates. Soils are clayey, have a high

water table, or are shallow to an impervious layer.

Soil Drainage Class: Well drained

Hydric Status: Not hydric

Corrosion Potential - Uncoated Steel: Moderate

Depth to Bedrock Min: > 41 inches

Depth to Watertable Min: > 0 inches

Soil Layer Information									
	Вои	Boundary CI		Classi	fication	Saturated hydraulic			
Layer	Upper	Lower	Soil Texture Class	AASHTO Group	Unified Soil	conductivity micro m/sec			
1	0 inches	16 inches	fine sandy loam	Silt-Clay Materials (more than 35 pct. passing No. 200), Silty Soils.	Not reported	Max: Min:	Max: Min:		
2	16 inches	20 inches	unweathered bedrock	Silt-Clay Materials (more than 35 pct. passing No. 200), Silty Soils.	Not reported	Max: Min:	Max: Min:		

### Soil Map ID: 2

Soil Component Name: CARLSBAD

Soil Surface Texture: gravelly loamy sand

Hydrologic Group: Class C - Slow infiltration rates. Soils with layers impeding downward

movement of water, or soils with moderately fine or fine textures.

Soil Drainage Class: Moderately well drained

Hydric Status: Partially hydric

Corrosion Potential - Uncoated Steel: Moderate

Depth to Bedrock Min: > 0 inches

Depth to Watertable Min: > 0 inches

	Boundar		dary	Classif	Classification		
Layer	Upper	Lower	Soil Texture Class	AASHTO Group	Unified Soil	conductivity micro m/sec	Soil Reaction (pH)
1	0 inches	20 inches	gravelly loamy sand	Granular materials (35 pct. or less passing No. 200), Stone Fragments, Gravel and Sand.	Not reported	Max: Min:	Max: Min:
2	20 inches	38 inches	loamy sand	Granular materials (35 pct. or less passing No. 200), Stone Fragments, Gravel and Sand.	Not reported	Max: Min:	Max: Min:
3	38 inches	50 inches	indurated	Granular materials (35 pct. or less passing No. 200), Stone Fragments, Gravel and Sand.	Not reported	Max: Min:	Max: Min:

### Soil Map ID: 3

Soil Component Name: LAS FLORES

Soil Surface Texture: loamy fine sand

Hydrologic Group: Class D - Very slow infiltration rates. Soils are clayey, have a high

water table, or are shallow to an impervious layer.

Soil Drainage Class: Moderately well drained

Hydric Status: Not hydric

Corrosion Potential - Uncoated Steel: High

Depth to Bedrock Min: > 0 inches

Depth to Watertable Min: > 0 inches

	Bou	ndary		Classi	fication	Saturated hydraulic	Soil Reaction (pH)
Layer	Upper	Lower	Soil Texture Class	AASHTO Group	Unified Soil	conductivity micro m/sec	
1	0 inches	14 inches	loamy fine sand	Granular materials (35 pct. or less passing No. 200), Silty, or Clayey Gravel and Sand.	Not reported	Max: Min:	Max: Min:
2	14 inches	22 inches	sandy clay	Granular materials (35 pct. or less passing No. 200), Silty, or Clayey Gravel and Sand.	Not reported	Max: Min:	Max: Min:
3	22 inches	38 inches	sandy clay	Granular materials (35 pct. or less passing No. 200), Silty, or Clayey Gravel and Sand.	Not reported	Max: Min:	Max: Min:
4	38 inches	48 inches	loamy coarse sand	Granular materials (35 pct. or less passing No. 200), Silty, or Clayey Gravel and Sand.	Not reported	Max: Min:	Max: Min:
5	48 inches	51 inches	weathered bedrock	Granular materials (35 pct. or less passing No. 200), Silty, or Clayey Gravel and Sand.	Not reported	Max: Min:	Max: Min:

Soil Map ID: 4

Soil Component Name: HUERHUERO

Soil Surface Texture: loam

Hydrologic Group: Class D - Very slow infiltration rates. Soils are clayey, have a high

water table, or are shallow to an impervious layer.

Soil Drainage Class: Moderately well drained

Hydric Status: Not hydric

Corrosion Potential - Uncoated Steel: High

			Soil Layer	r Information			
	Воц	ındary		Classi	fication	Saturated hydraulic	
Layer	Upper	Lower	Soil Texture Class	AASHTO Group	Unified Soil	conductivity micro m/sec	Soil Reaction (pH)
1	0 inches	9 inches	loam	Silt-Clay Materials (more than 35 pct. passing No. 200), Silty Soils.	COARSE-GRAINED SOILS, Sands, Sands with fines, Clayey sand. COARSE-GRAINED SOILS, Sands, Sands with fines, Silty Sand.	Max: 4 Min: 1.4	Max: 8.4 Min: 7.4
2	9 inches	50 inches	clay loam	Silt-Clay Materials (more than 35 pct. passing No. 200), Silty Soils.	COARSE-GRAINED SOILS, Sands, Sands with fines, Clayey sand. COARSE-GRAINED SOILS, Sands, Sands with fines, Silty Sand.	Max: 4 Min: 1.4	Max: 8.4 Min: 7.4
3	50 inches	59 inches	stratified sand to sandy loam	Silt-Clay Materials (more than 35 pct. passing No. 200), Silty Soils.	COARSE-GRAINED SOILS, Sands, Sands with fines, Clayey sand. COARSE-GRAINED SOILS, Sands, Sands with fines, Silty Sand.	Max: 4 Min: 1.4	Max: 8.4 Min: 7.4

Soil Map ID: 5

Soil Component Name: LAKES AND LAGOONS

Soil Surface Texture: loam

Hydrologic Group: Class D - Very slow infiltration rates. Soils are clayey, have a high

water table, or are shallow to an impervious layer.

Soil Drainage Class: Hydric Status: Not hydric

Corrosion Potential - Uncoated Steel: Not Reported

Depth to Bedrock Min: > 0 inches

Depth to Watertable Min: > 0 inches

No Layer Information available.

Soil Map ID: 6

Soil Component Name: SALINAS

Soil Surface Texture: clay loam

Hydrologic Group: Class B - Moderate infiltration rates. Deep and moderately deep,

moderately well and well drained soils with moderately coarse

textures.

Soil Drainage Class: Well drained

Hydric Status: Not hydric

Corrosion Potential - Uncoated Steel: High

	Soil Layer Information									
	Boundary			Classification	Saturated hydraulic					
Layer	Upper	Lower	Soil Texture Class	AASHTO Group	Unified Soil		Soil Reaction (pH)			
1	0 inches	22 inches	clay loam	Silt-Clay Materials (more than 35 pct. passing No. 200), Clayey Soils.	FINE-GRAINED SOILS, Silts and Clays (liquid limit less than 50%), Lean Clay	Max: 4 Min: 1.4	Max: 8.4 Min: 7.9			

# **GEOCHECK<sup>®</sup> - PHYSICAL SETTING SOURCE SUMMARY**

	Soil Layer Information								
	Bou	ındary		Classi	fication	Saturated hydraulic			
Layer	Upper	Lower	Soil Texture Class	AASHTO Group	Unified Soil	conductivity micro m/sec	Oon Reaction		
2	22 inches	46 inches	clay loam	Silt-Clay Materials (more than 35 pct. passing No. 200), Clayey Soils.	FINE-GRAINED SOILS, Silts and Clays (liquid limit less than 50%), Lean Clay	Max: 4 Min: 1.4	Max: 8.4 Min: 7.9		
3	46 inches	64 inches	loam	Silt-Clay Materials (more than 35 pct. passing No. 200), Clayey Soils.	FINE-GRAINED SOILS, Silts and Clays (liquid limit less than 50%), Lean Clay	Max: 4 Min: 1.4	Max: 8.4 Min: 7.9		

Soil Map ID: 7

Soil Component Name: TIDAL FLATS

Soil Surface Texture: variable

Hydrologic Group: Class D - Very slow infiltration rates. Soils are clayey, have a high

water table, or are shallow to an impervious layer.

Soil Drainage Class: Very poorly drained

Hydric Status: All hydric

Corrosion Potential - Uncoated Steel: High

	Soil Layer Information									
	Boui	ndary		Classif	ication	Saturated hydraulic				
Layer	Upper	Lower	Soil Texture Class	AASHTO Group	Unified Soil		Soil Reaction (pH)			
1	0 inches	59 inches	variable	Not reported	Not reported	Max: Min:	Max: Min:			

Soil Map ID: 8

Soil Component Name: MARINA

Soil Surface Texture: loamy coarse sand

Hydrologic Group: Class B - Moderate infiltration rates. Deep and moderately deep,

moderately well and well drained soils with moderately coarse

textures.

Soil Drainage Class: Somewhat excessively drained

Hydric Status: Not hydric

Corrosion Potential - Uncoated Steel: Moderate

Depth to Bedrock Min: > 0 inches

Depth to Watertable Min: > 0 inches

			Soil Laye	r Information			
	Воц	ındary		Classification		Saturated hydraulic	
Layer	Upper	Lower	Soil Texture Class	AASHTO Group	Unified Soil	conductivity micro m/sec	
1	0 inches	9 inches	loamy coarse sand	Granular materials (35 pct. or less passing No. 200), Silty, or Clayey Gravel and Sand.	COARSE-GRAINED SOILS, Sands, Clean Sands, Poorly graded sand. COARSE-GRAINED SOILS, Sands, Sands with fines, Silty Sand.	Max: 141 Min: 42	Max: 8.4 Min: 7.4
2	9 inches	57 inches	loamy sand	Granular materials (35 pct. or less passing No. 200), Silty, or Clayey Gravel and Sand.	COARSE-GRAINED SOILS, Sands, Clean Sands, Poorly graded sand. COARSE-GRAINED SOILS, Sands, Sands with fines, Silty Sand.	Max: 141 Min: 42	Max: 8.4 Min: 7.4
3	57 inches	59 inches	sand	Granular materials (35 pct. or less passing No. 200), Silty, or Clayey Gravel and Sand.	COARSE-GRAINED SOILS, Sands, Clean Sands, Poorly graded sand. COARSE-GRAINED SOILS, Sands, Sands with fines, Silty Sand.	Max: 141 Min: 42	Max: 8.4 Min: 7.4

Soil Map ID: 9

Soil Component Name: HUERHUERO

Soil Surface Texture: loam

Hydrologic Group: Class D - Very slow infiltration rates. Soils are clayey, have a high

water table, or are shallow to an impervious layer.

Soil Drainage Class: Moderately well drained

Hydric Status: Partially hydric

Corrosion Potential - Uncoated Steel: High

	Soil Layer Information									
	Воц	ındary		Classi	fication	Saturated hydraulic				
Layer	Upper	Lower	Soil Texture Class	AASHTO Group	Unified Soil	conductivity micro m/sec	Soil Reaction (pH)			
1	0 inches	11 inches	loam	Silt-Clay Materials (more than 35 pct. passing No. 200), Silty Soils.	COARSE-GRAINED SOILS, Sands, Sands with fines, Clayey sand. COARSE-GRAINED SOILS, Sands, Sands with fines, Silty Sand.	Max: 4 Min: 1.4	Max: 8.4 Min: 7.4			
2	11 inches	55 inches	clay loam	Silt-Clay Materials (more than 35 pct. passing No. 200), Silty Soils.	COARSE-GRAINED SOILS, Sands, Sands with fines, Clayey sand. COARSE-GRAINED SOILS, Sands, Sands with fines, Silty Sand.	Max: 4 Min: 1.4	Max: 8.4 Min: 7.4			
3	55 inches	72 inches	stratified sand to sandy loam	Silt-Clay Materials (more than 35 pct. passing No. 200), Silty Soils.	COARSE-GRAINED SOILS, Sands, Sands with fines, Clayey sand. COARSE-GRAINED SOILS, Sands, Sands with fines, Silty Sand.	Max: 4 Min: 1.4	Max: 8.4 Min: 7.4			

Soil Map ID: 10

Soil Component Name: LOAMY ALLUVIAL LAND

Soil Surface Texture: variable

Hydrologic Group: Class D - Very slow infiltration rates. Soils are clayey, have a high

water table, or are shallow to an impervious layer.

Soil Drainage Class: Moderately well drained

Hydric Status: Partially hydric

Corrosion Potential - Uncoated Steel: Not Reported

Depth to Bedrock Min: > 0 inches

Depth to Watertable Min: > 0 inches

	Soil Layer Information									
	Bou	ndary		Classif	ication	Saturated hydraulic				
Layer	Upper	Lower	Soil Texture Class	AASHTO Group	Unified Soil		Soil Reaction (pH)			
1	0 inches	59 inches	variable	Not reported	Not reported	Max: Min:	Max: Min:			

### **LOCAL / REGIONAL WATER AGENCY RECORDS**

EDR Local/Regional Water Agency records provide water well information to assist the environmental professional in assessing sources that may impact ground water flow direction, and in forming an opinion about the impact of contaminant migration on nearby drinking water wells.

### WELL SEARCH DISTANCE INFORMATION

DATABASE SEARCH DISTANCE (miles)

Federal USGS 1.000

Federal FRDS PWS Nearest PWS within 1 mile

State Database 1.000

FEDERAL USGS WELL INFORMATION

MAP ID WELL ID LOCATION FROM TP

No Wells Found

### FEDERAL FRDS PUBLIC WATER SUPPLY SYSTEM INFORMATION

MAP ID WELL ID FROM TP

No PWS System Found

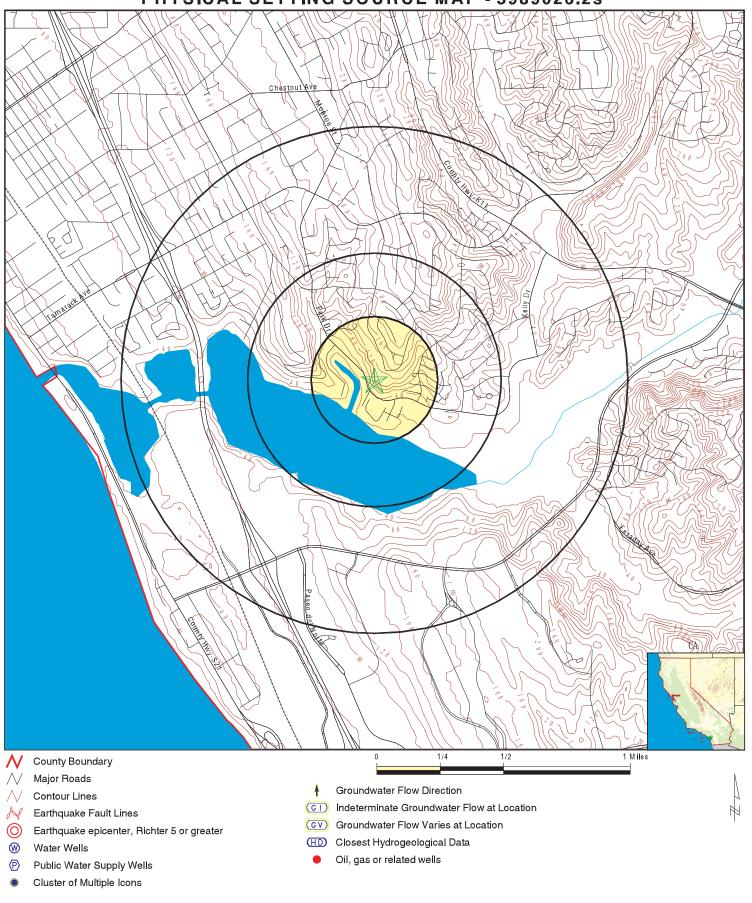
Note: PWS System location is not always the same as well location.

STATE DATABASE WELL INFORMATION

MAP ID WELL ID LOCATION FROM TP

No Wells Found

# PHYSICAL SETTING SOURCE MAP - 5989026.2s



SITE NAME: Park Drive ADDRESS: Park Drive

Carlsbad CA 92008 LAT/LONG: 33.145107 / 117.321818 CLIENT: Dudek & Associates CONTACT: Nicole Peacock

INQUIRY #: 5989026.2s DATE: February 27, 2020 3:59 pm

# GEOCHECK® - PHYSICAL SETTING SOURCE MAP FINDINGS RADON

#### AREA RADON INFORMATION

State Database: CA Radon

Radon Test Results

Zipcode	Num Tests	> 4 pCi/L
92008	35	1

Federal EPA Radon Zone for SAN DIEGO County: 3

Note: Zone 1 indoor average level > 4 pCi/L.

: Zone 2 indoor average level >= 2 pCi/L and <= 4 pCi/L.

: Zone 3 indoor average level < 2 pCi/L.

Federal Area Radon Information for Zip Code: 92008

Number of sites tested: 1

Area Average Activity % <4 pCi/L % 4-20 pCi/L % >20 pCi/L Living Area - 1st Floor 0.400 pCi/L 100% 0% 0% Living Area - 2nd Floor Not Reported Not Reported Not Reported Not Reported Not Reported Basement Not Reported Not Reported Not Reported

## PHYSICAL SETTING SOURCE RECORDS SEARCHED

#### **TOPOGRAPHIC INFORMATION**

USGS 7.5' Digital Elevation Model (DEM)

Source: United States Geologic Survey

EDR acquired the USGS 7.5' Digital Elevation Model in 2002 and updated it in 2006. The 7.5 minute DEM corresponds to the USGS 1:24,000- and 1:25,000-scale topographic quadrangle maps. The DEM provides elevation data with consistent elevation units and projection.

Current USGS 7.5 Minute Topographic Map Source: U.S. Geological Survey

#### HYDROLOGIC INFORMATION

Flood Zone Data: This data was obtained from the Federal Emergency Management Agency (FEMA). It depicts 100-year and 500-year flood zones as defined by FEMA. It includes the National Flood Hazard Layer (NFHL) which incorporates Flood Insurance Rate Map (FIRM) data and Q3 data from FEMA in areas not covered by NFHL.

Source: FEMA

Telephone: 877-336-2627

Date of Government Version: 2003, 2015

NWI: National Wetlands Inventory. This data, available in select counties across the country, was obtained by EDR in 2002, 2005 and 2010 from the U.S. Fish and Wildlife Service.

State Wetlands Data: Wetland Inventory Source: Department of Fish and Wildlife

Telephone: 916-445-0411

#### HYDROGEOLOGIC INFORMATION

AQUIFLOW<sup>R</sup> Information System

Source: EDR proprietary database of groundwater flow information

EDR has developed the AQUIFLOW Information System (AIS) to provide data on the general direction of groundwater flow at specific points. EDR has reviewed reports submitted to regulatory authorities at select sites and has extracted the date of the report, hydrogeologically determined groundwater flow direction and depth to water table information.

#### **GEOLOGIC INFORMATION**

Geologic Age and Rock Stratigraphic Unit

Source: P.G. Schruben, R.E. Arndt and W.J. Bawiec, Geology of the Conterminous U.S. at 1:2,500,000 Scale - A digital representation of the 1974 P.B. King and H.M. Beikman Map, USGS Digital Data Series DDS - 11 (1994).

STATSGO: State Soil Geographic Database

Source: Department of Agriculture, Natural Resources Conservation Service (NRCS)

The U.S. Department of Agriculture's (USDA) Natural Resources Conservation Service (NRCS) leads the national Conservation Soil Survey (NCSS) and is responsible for collecting, storing, maintaining and distributing soil survey information for privately owned lands in the United States. A soil map in a soil survey is a representation of soil patterns in a landscape. Soil maps for STATSGO are compiled by generalizing more detailed (SSURGO) soil survey maps.

SSURGO: Soil Survey Geographic Database

Source: Department of Agriculture, Natural Resources Conservation Service (NRCS)

Telephone: 800-672-5559

SSURGO is the most detailed level of mapping done by the Natural Resources Conservation Service, mapping scales generally range from 1:12,000 to 1:63,360. Field mapping methods using national standards are used to construct the soil maps in the Soil Survey Geographic (SSURGO) database. SSURGO digitizing duplicates the original soil survey maps. This level of mapping is designed for use by landowners, townships and county natural resource planning and management.

## PHYSICAL SETTING SOURCE RECORDS SEARCHED

#### **LOCAL / REGIONAL WATER AGENCY RECORDS**

#### FEDERAL WATER WELLS

PWS: Public Water Systems

Source: EPA/Office of Drinking Water

Telephone: 202-564-3750

Public Water System data from the Federal Reporting Data System. A PWS is any water system which provides water to at least 25 people for at least 60 days annually. PWSs provide water from wells, rivers and other sources.

PWS ENF: Public Water Systems Violation and Enforcement Data

Source: EPA/Office of Drinking Water

Telephone: 202-564-3750

Violation and Enforcement data for Public Water Systems from the Safe Drinking Water Information System (SDWIS) after August 1995. Prior to August 1995, the data came from the Federal Reporting Data System (FRDS).

USGS Water Wells: USGS National Water Inventory System (NWIS)

This database contains descriptive information on sites where the USGS collects or has collected data on surface water and/or groundwater. The groundwater data includes information on wells, springs, and other sources of groundwater.

#### STATE RECORDS

Water Well Database

Source: Department of Water Resources

Telephone: 916-651-9648

California Drinking Water Quality Database Source: Department of Public Health

Telephone: 916-324-2319

The database includes all drinking water compliance and special studies monitoring for the state of California since 1984. It consists of over 3,200,000 individual analyses along with well and water system information.

#### OTHER STATE DATABASE INFORMATION

California Oil and Gas Well Locations

Source: Dept of Conservation, Geologic Energy Management Division

Telephone: 916-323-1779

Oil and Gas well locations in the state.

#### California Earthquake Fault Lines

Source: California Division of Mines and Geology

The fault lines displayed on EDR's Topographic map are digitized quaternary fault lines prepared in 1975 by the United State Geological Survey. Additional information (also from 1975) regarding activity at specific fault lines comes from California's Preliminary Fault Activity Map prepared by the California Division of Mines and Geology.

#### **RADON**

State Database: CA Radon

Source: Department of Public Health

Telephone: 916-210-8558 Radon Database for California

#### Area Radon Information

Source: USGS

Telephone: 703-356-4020

The National Radon Database has been developed by the U.S. Environmental Protection Agency

(USEPA) and is a compilation of the EPA/State Residential Radon Survey and the National Residential Radon Survey. The study covers the years 1986 - 1992. Where necessary data has been supplemented by information collected at private sources such as universities and research institutions.

#### PHYSICAL SETTING SOURCE RECORDS SEARCHED

EPA Radon Zones Source: EPA

Telephone: 703-356-4020

Sections 307 & 309 of IRAA directed EPA to list and identify areas of U.S. with the potential for elevated indoor

radon levels.

#### OTHER

Airport Landing Facilities: Private and public use landing facilities

Source: Federal Aviation Administration, 800-457-6656

Epicenters: World earthquake epicenters, Richter 5 or greater

Source: Department of Commerce, National Oceanic and Atmospheric Administration

California Earthquake Fault Lines: The fault lines displayed on EDR's Topographic map are digitized quaternary fault lines, prepared in 1975 by the United State Geological Survey. Additional information (also from 1975) regarding activity at specific fault lines comes from California's Preliminary Fault Activity Map prepared by the California Division of Mines and Geology.

#### STREET AND ADDRESS INFORMATION

© 2015 TomTom North America, Inc. All rights reserved. This material is proprietary and the subject of copyright protection and other intellectual property rights owned by or licensed to Tele Atlas North America, Inc. The use of this material is subject to the terms of a license agreement. You will be held liable for any unauthorized copying or disclosure of this material.

# Attachment C

Historical Aerial Photographs

## **Park Drive**

Park Drive Carlsbad, CA 92008

Inquiry Number: 5989026.8

February 27, 2020

# The EDR Aerial Photo Decade Package



# **EDR Aerial Photo Decade Package**

02/27/20

Site Name: Client Name:

Park Drive Dudek & Associates
Park Drive 605 Third Street
Carlsbad, CA 92008 EDR Inquiry # 5989026.8 Contact: Nicole Peacock



Environmental Data Resources, Inc. (EDR) Aerial Photo Decade Package is a screening tool designed to assist environmental professionals in evaluating potential liability on a target property resulting from past activities. EDR's professional researchers provide digitally reproduced historical aerial photographs, and when available, provide one photo per decade.

#### Search Results:

<u>Year</u>	<u>Scale</u>	<u>Details</u>	Source
2016	1"=500'	Flight Year: 2016	USDA/NAIP
2012	1"=500'	Flight Year: 2012	USDA/NAIP
2009	1"=500'	Flight Year: 2009	USDA/NAIP
2005	1"=500'	Flight Year: 2005	USDA/NAIP
1994	1"=500'	Acquisition Date: June 01, 1994	USGS/DOQQ
1990	1"=500'	Flight Date: September 06, 1990	USDA
1985	1"=500'	Flight Date: September 13, 1985	USDA
1979	1"=500'	Flight Date: January 27, 1979	EDR Proprietary Landiscor
1970	1"=500'	Flight Date: March 06, 1970	EDR Proprietary Landiscor
1967	1"=500'	Flight Date: May 07, 1967	USGS
1964	1"=500'	Flight Date: April 09, 1964	USDA
1953	1"=500'	Flight Date: April 14, 1953	USDA
1946	1"=500'	Flight Date: December 30, 1946	USGS
1939	1"=500'	Flight Date: April 16, 1939	USDA

When delivered electronically by EDR, the aerial photo images included with this report are for ONE TIME USE ONLY. Further reproduction of these aerial photo images is prohibited without permission from EDR. For more information contact your EDR Account Executive.


#### **Disclaimer - Copyright and Trademark Notice**


This Report contains certain information obtained from a variety of public and other sources reasonably available to Environmental Data Resources, Inc. It cannot be concluded from this Report that coverage information for the target and surrounding properties does not exist from other sources. NO WARRANTY EXPRESSED OR IMPLIED, IS MADE WHATSOEVER IN CONNECTION WITH THIS REPORT. ENVIRONMENTAL DATA RESOURCES, INC. SPECIFICALLY DISCLAIMS THE MAKING OF ANY SUCH WARRANTIES, INCLUDING WITHOUT LIMITATION, MERCHANTABILITY OR FITNESS FOR A PARTICULAR USE OR PURPOSE. ALL RISK IS ASSUMED BY THE USER. IN NO EVENT SHALL ENVIRONMENTAL DATA RESOURCES, INC. BE LIABLE TO ANYONE, WHETHER ARISING OUT OF ERRORS OR OMISSIONS, NEGLIGENCE, ACCIDENT OR ANY OTHER CAUSE, FOR ANY LOSS OF DAMAGE, INCLUDING, WITHOUT LIMITATION, SPECIAL, INCIDENTAL, CONSEQUENTIAL, OR EXEMPLARY DAMAGES. ANY LIABILITY ON THE PART OF ENVIRONMENTAL DATA RESOURCES, INC. IS STRICTLY LIMITED TO A REFUND OF THE AMOUNT PAID FOR THIS REPORT. Purchaser accepts this Report "AS IS". Any analyses, estimates, ratings, environmental risk levels or risk codes provided in this Report are provided for illustrative purposes only, and are not intended to provide, nor should they be interpreted as providing any facts regarding, or prediction or forecast of, any environmental risk for any property. Only a Phase I Environmental Site Assessment performed by an environmental professional can provide information regarding the environmental risk for any property. Additionally, the information provided in this Report is not to be construed as legal advice.


Copyright 2020 by Environmental Data Resources, Inc. All rights reserved. Reproduction in any media or format, in whole or in part, of any report or map of Environmental Data Resources, Inc., or its affiliates, is prohibited without prior written permission.

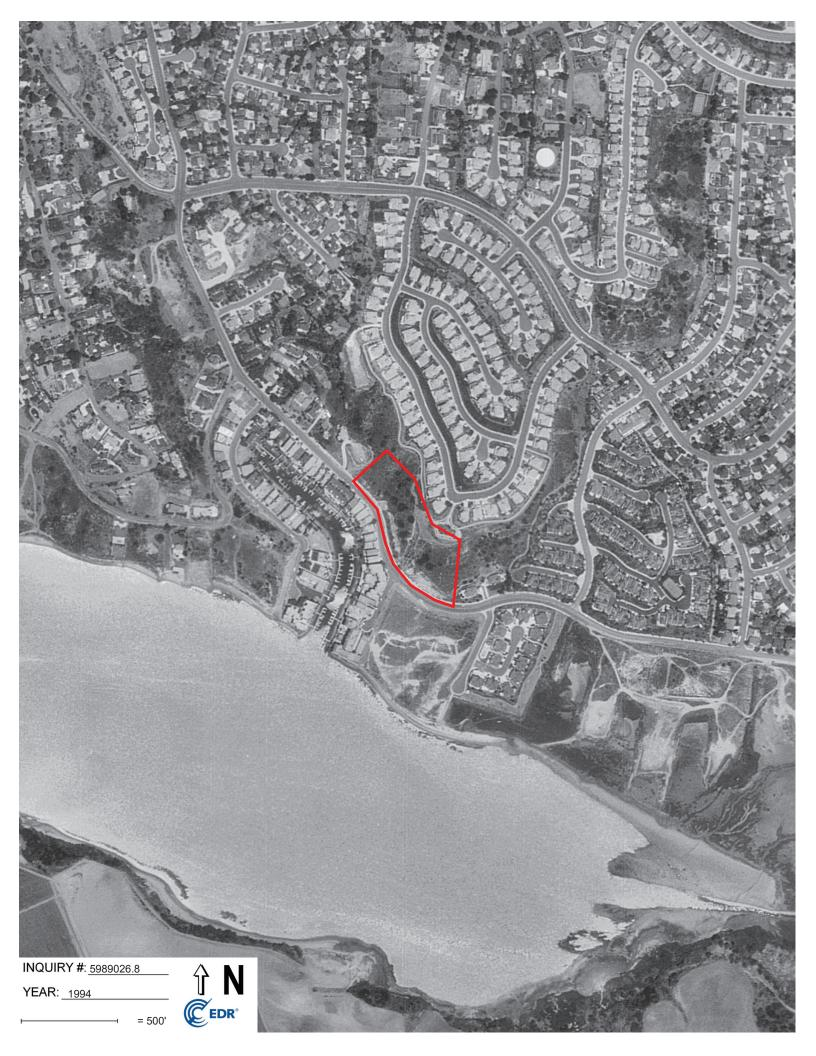
EDR and its logos (including Sanborn and Sanborn Map) are trademarks of Environmental Data Resources, Inc. or its affiliates. All other trademarks used herein are the property of their respective owners.





























# Attachment D

Historical Topographic Maps

Park Drive
Park Drive
Carlsbad, CA 92008

Inquiry Number: 5989026.4

February 27, 2020

# **EDR Historical Topo Map Report**

with QuadMatch™



# **EDR Historical Topo Map Report**

02/27/20

Site Name: Client Name:

Park Drive Dudek & Associates
Park Drive 605 Third Street
Carlsbad, CA 92008 Encinitas, CA 92024
EDR Inquiry # 5989026.4 Contact: Nicole Peacock



EDR Topographic Map Library has been searched by EDR and maps covering the target property location as provided by Dudek & Associates were identified for the years listed below. EDR's Historical Topo Map Report is designed to assist professionals in evaluating potential liability on a target property resulting from past activities. EDRs Historical Topo Map Report includes a search of a collection of public and private color historical topographic maps, dating back to the late 1800s.

Search Results:		Coordinates:	Coordinates:		
P.O.#	11632-1-1	Latitude:	33.145107 33° 8' 42" North		
Project:	Park Drive Carlsbad	Longitude:	-117.321818 -117° 19' 19" West		
-		UTM Zone:	Zone 11 North		
		<b>UTM X Meters:</b>	469986.35		
		<b>UTM Y Meters:</b>	3667419.79		
		Elevation:	92.19' above sea level		
Mana Dravia	do du				

#### Maps Provided:

2012	1898
1997	1893
1975	
1968	
1949	
1948	
1947	
1901	

#### **Disclaimer - Copyright and Trademark Notice**

This Report contains certain information obtained from a variety of public and other sources reasonably available to Environmental Data Resources, Inc. It cannot be concluded from this Report that coverage information for the target and surrounding properties does not exist from other sources. NO WARRANTY EXPRESSED OR IMPLIED, IS MADE WHATSOEVER IN CONNECTION WITH THIS REPORT. ENVIRONMENTAL DATA RESOURCES, INC. SPECIFICALLY DISCLAIMS THE MAKING OF ANY SUCH WARRANTIES, INCLUDING WITHOUT LIMITATION, MERCHANTABILITY OR FITNESS FOR A PARTICULAR USE OR PURPOSE. ALL RISK IS ASSUMED BY THE USER. IN NO EVENT SHALL ENVIRONMENTAL DATA RESOURCES, INC. BE LIABLE TO ANYONE, WHETHER ARISING OUT OF ERRORS OR OMISSIONS, NEGLIGENCE, ACCIDENT OR ANY OTHER CAUSE, FOR ANY LOSS OF DAMAGE, INCLUDING, WITHOUT LIMITATION, SPECIAL, INCIDENTAL, CONSEQUENTIAL, OR EXEMPLARY DAMAGES. ANY LIABILITY ON THE PART OF ENVIRONMENTAL DATA RESOURCES, INC. IS STRICTLY LIMITED TO A REFUND OF THE AMOUNT PAID FOR THIS REPORT. Purchaser accepts this Report "AS IS". Any analyses, estimates, ratings, environmental risk levels or risk codes provided in this Report are provided for illustrative purposes only, and are not intended to provide, nor should they be interpreted as providing any facts regarding, or prediction or forecast of, any environmental risk for any property. Only a Phase I Environmental Site Assessment performed by an environmental professional can provide information regarding the environmental risk for any property. Additionally, the information provided in this Report is not to be construed as legal advice.

Copyright 2020 by Environmental Data Resources, Inc. All rights reserved. Reproduction in any media or format, in whole or in part, of any report or map of Environmental Data Resources, Inc., or its affiliates, is prohibited without prior written permission.

EDR and its logos (including Sanborn and Sanborn Map) are trademarks of Environmental Data Resources, Inc. or its affiliates. All other trademarks used herein are the property of their respective owners.

## Topo Sheet Key

This EDR Topo Map Report is based upon the following USGS topographic map sheets.

# 2012 Source Sheets



San Luis Rey 2012 7.5-minute, 24000



Encinitas 2012 7.5-minute, 24000

#### 1997 Source Sheets



Encinitas 1997 7.5-minute, 24000 Aerial Photo Revised 1997



San Luis Rey 1997 7.5-minute, 24000 Aerial Photo Revised 1997

#### 1975 Source Sheets



Encinitas 1975 7.5-minute, 24000 Aerial Photo Revised 1975



San Luis Rey 1975 7.5-minute, 24000 Aerial Photo Revised 1975

#### 1968 Source Sheets



Encinitas 1968 7.5-minute, 24000 Aerial Photo Revised 1967



San Luis Rey 1968 7.5-minute, 24000 Aerial Photo Revised 1967

## Topo Sheet Key

This EDR Topo Map Report is based upon the following USGS topographic map sheets.

#### 1949 Source Sheets



San Luis Rey 1949 7.5-minute, 24000 Aerial Photo Revised 1946



Encinitas 1949 7.5-minute, 24000 Aerial Photo Revised 1947

#### 1948 Source Sheets



San Luis Rey 1948 7.5-minute, 24000 Aerial Photo Revised 1946



Encinitas 1948 7.5-minute, 24000 Aerial Photo Revised 1947

#### 1947 Source Sheets



OCEANSIDE 1947 15-minute, 50000

#### 1901 Source Sheets



Oceanside 1901 15-minute, 62500

# Topo Sheet Key

This EDR Topo Map Report is based upon the following USGS topographic map sheets.

#### 1898 Source Sheets



Oceanside 1898 15-minute, 62500

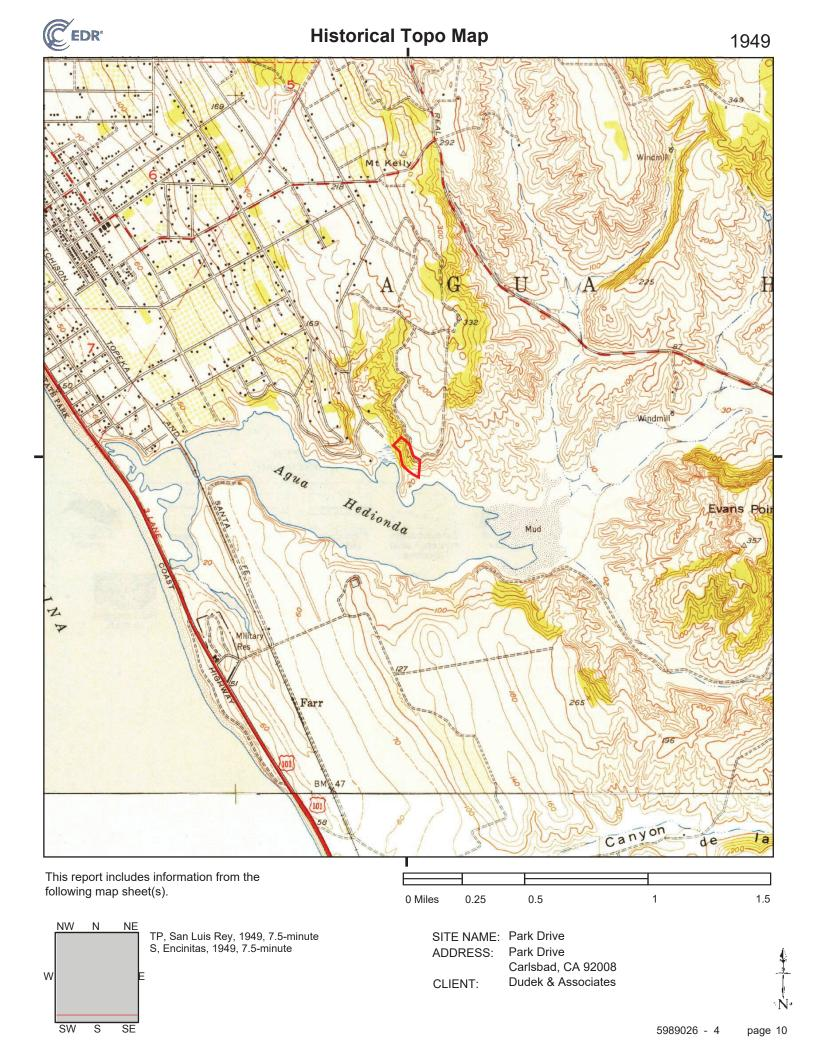
#### 1893 Source Sheets

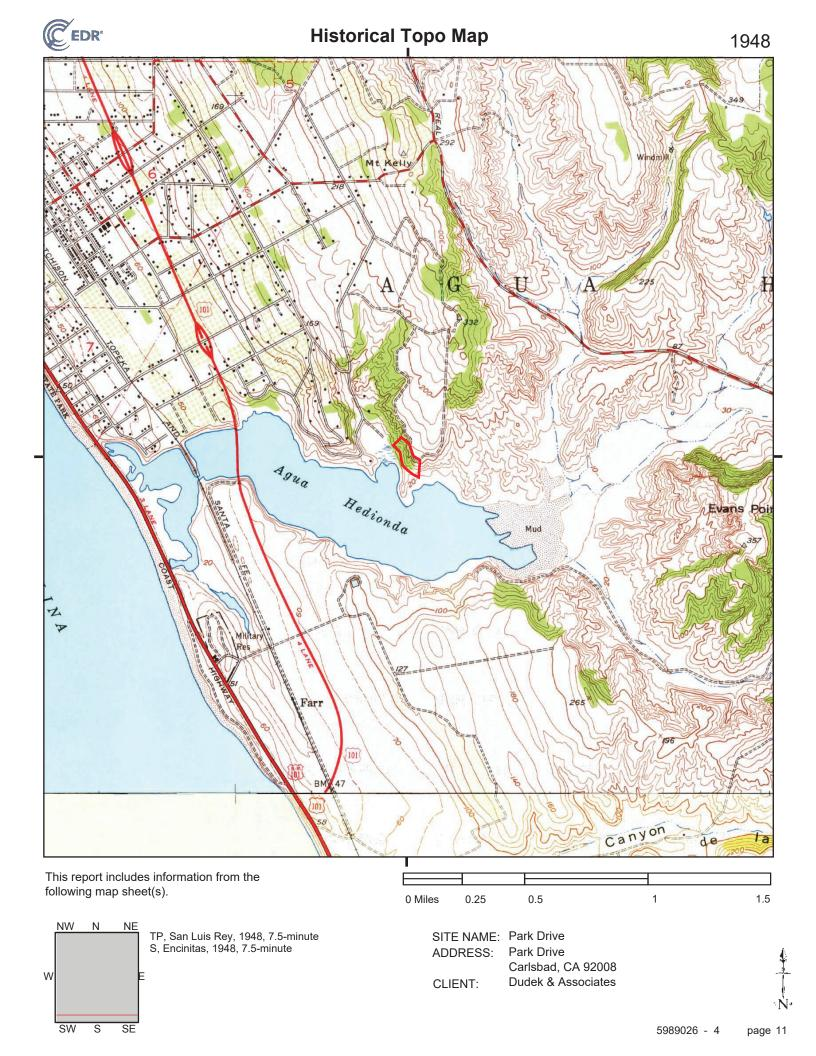


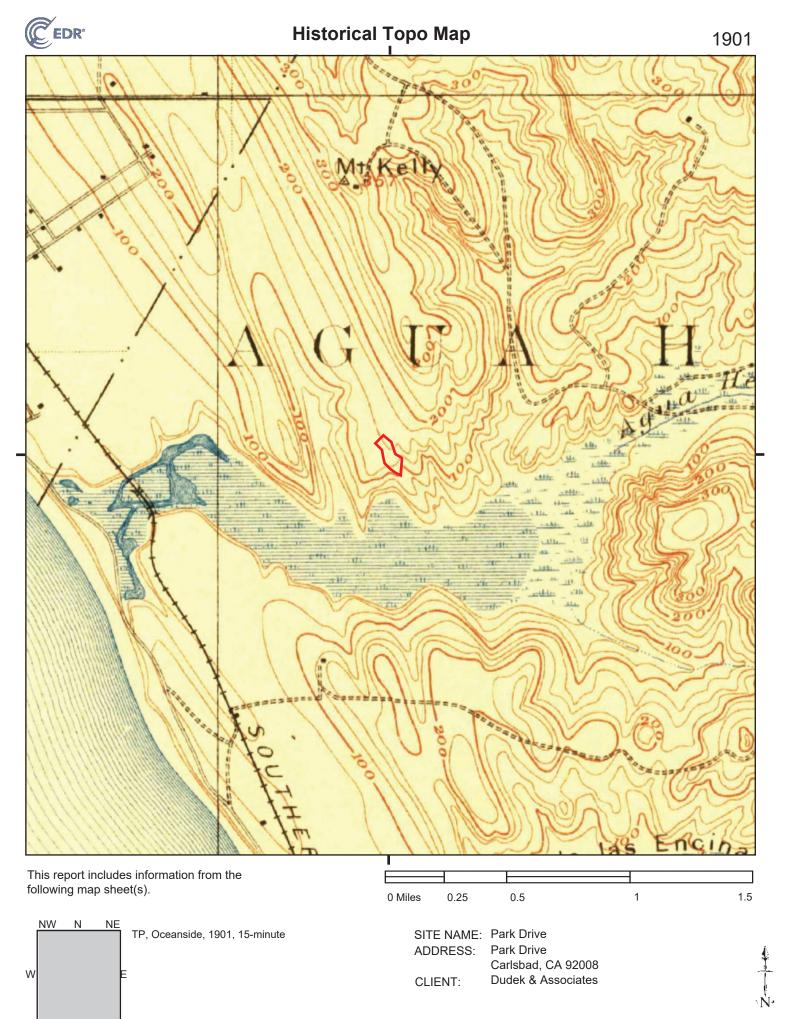
Oceanside 1893 15-minute, 62500

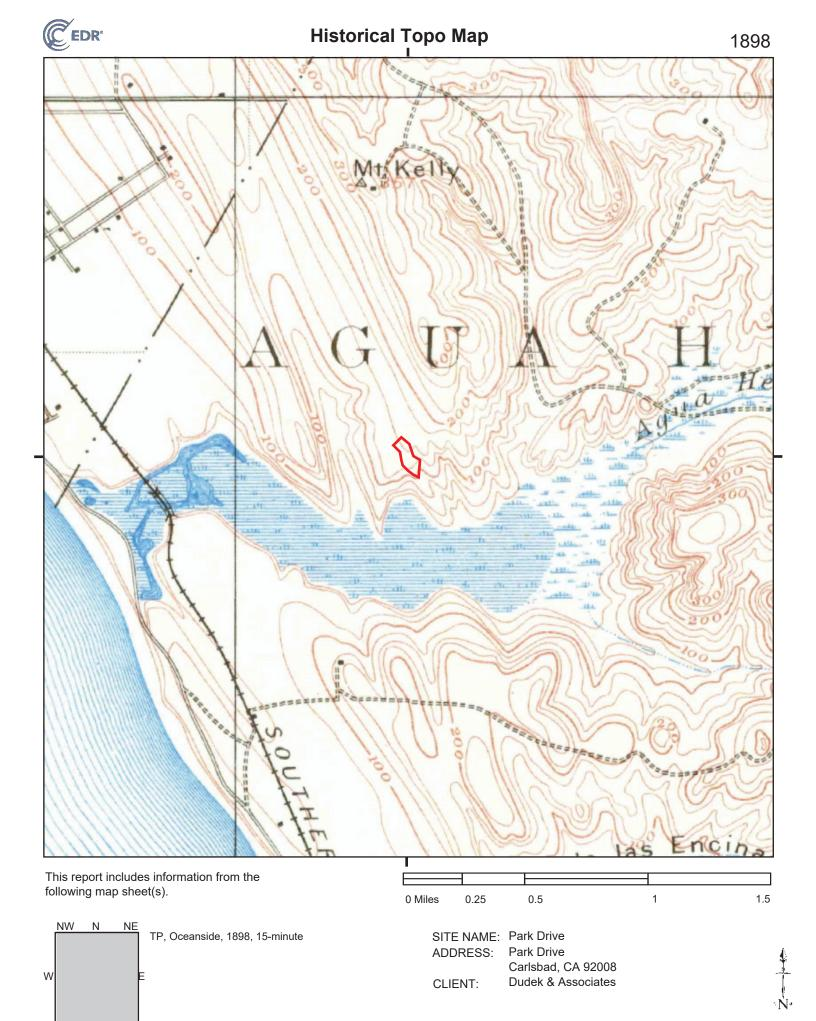
S

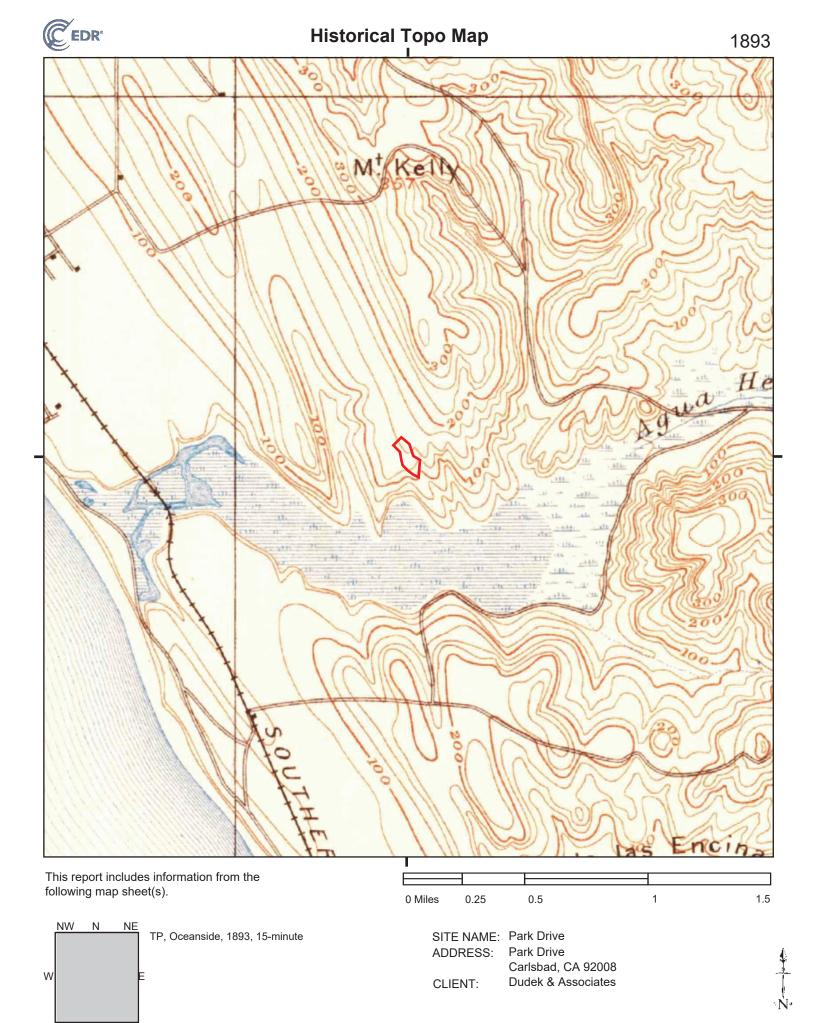
SE











5989026 - 4 page 15