



PHASE I ENVIRONMENTAL SITE ASSESSMENT REPORT

17.7 Acres

Assessor's Parcel Numbers 297-170-002 and 297-170-003 Moreno Valley, California 92553

Report Date: December 18, 2019 Partner Project No. 19-267109.1



Prepared for:

Compass Danbe Real Estate Partner LLC

532 Main Street El Segundo, California 90245



December 18, 2019

Mr. Mark Bachli Compass Danbe Real Estate Partner LLC 532 Main Street El Segundo, California 90245

Subject: Phase I Environmental Site Assessment

17.7 Acres

Assessor's Parcel Number 297-170-002 and 297-170-003

Moreno Valley, California 92553 Partner Project No. 19-267109.1

Dear Mr. Bachli:

Partner Engineering and Science, Inc. (Partner) is pleased to provide the results of the *Phase I Environmental Site Assessment* (Phase I ESA) report of the abovementioned address (the "subject property"). This assessment was performed in conformance with the scope and limitations as detailed in the ASTM Practice E1527-13 Standard Practice for Environmental Site Assessments: Phase I Environmental Site Assessment Process.

This assessment included a site reconnaissance as well as research and interviews with representatives of the public, property ownership, site manager, and regulatory agencies. An assessment was made, conclusions stated, and recommendations outlined.

We appreciate the opportunity to provide environmental services to you. If you have any questions concerning this report, or if we can assist you in any other matter, please contact me at (619) 757-1119.

Sincerely,

Mark Lambson

Mark Jankon

Principal

EXECUTIVE SUMMARY

Partner Engineering and Science, Inc. (Partner) has performed a Phase I Environmental Site Assessment (ESA) in accordance with the scope of work and limitations of ASTM Standard Practice E1527-13, the Environmental Protection Agency Standards and Practices for All Appropriate Inquiries (AAI) (40 CFR Part 312) and set forth by Compass Danbe Real Estate Partner LLC for the property located at Assessor's Parcel Number 297-170-002 and 297-170-003 in Moreno Valley, Riverside County, California (the "subject property"). The Phase I Environmental Site Assessment is designed to provide Compass Danbe Real Estate Partner LLC with an assessment concerning environmental conditions (limited to those issues identified in the report) as they exist at the subject property.

Property Description

The subject property is located on the south side of Alessandro Boulevard within a mixed commercial, industrial, undeveloped, and residential area of Riverside County. Please refer to the table below for further description of the subject property:

Subject Property Data

Alessandro Boulevard, Moreno Valley, California Address(es):

(street address not yet assigned)

Property Use: Vacant Land Land Acreage (Ac): 17.7 Acres **Number of Buildings:** None

297-170-002 and 297-170-003 Assessor's Parcel Number (APN):

Current Tenants:

Site Assessment Performed By: Ramiro Vejar of Partner Site Assessment Conducted On: December 6, 2019

The subject property is currently unimproved, tilled, vacant land. No operations are currently performed on site. Two concrete pipes were observed on the north-northwest and northeast which distribute public right of way stormwater runoff onto the subject property. Partner further observed overhead electrical power lines on the north boundary, communication utility boxes on the north boundary, and municipal stormwater drains on the south boundary.

According to available historical sources, the subject property has been undeveloped from as early as 1901 to the present. Intermittent streams and stormwater runoff appears to flow across the subject property (trending south) from as early as 1949.

The immediately surrounding properties consist of Alessandro Boulevard followed by Plaza Del Sol, Plaza Car Wash, Woody's Restaurant, Sienna Pointe Apartments, and residential houses to the north; Prologis Logistics Center to the south; undeveloped vacant land with overgrown vegetation to the east; and undeveloped tilled vacant land to the west.

Based on information obtained from the State Water Resources Control Board (SWRCB) Geotracker website and topographic map interpretation, the depth to groundwater in the vicinity of the subject property is inferred to be approximately 46 to 48 feet below ground surface (bgs) and groundwater flow is inferred to be toward the south.



Findings

A recognized environmental condition (REC) refers to the presence or likely presence of any hazardous substances or petroleum products in, on, or at a property: due to release to the environment; under conditions indicative of a release to the environment; or under conditions that pose a material threat of a future release to the environment. The following was identified during the course of this assessment:

 Partner did not identify any recognized environmental conditions during the course of this assessment.

A controlled recognized environmental condition (CREC) refers to a REC resulting from a past release of hazardous substances or petroleum products that has been addressed to the satisfaction of the applicable regulatory authority, with hazardous substances or petroleum products allowed to remain in place subject to the implementation of required controls. The following was identified during the course of this assessment:

 Partner did not identify any controlled recognized environmental conditions during the course of this assessment.

A historical recognized environmental condition (HREC) refers to a past release of any hazardous substances or petroleum products that has occurred in connection with the property and has been addressed to the satisfaction of the applicable regulatory authority or meeting unrestricted use criteria established by a regulatory authority, without subjecting the property to any required controls. The following was identified during the course of this assessment:

 Partner did not identify any historical recognized environmental conditions during the course of this assessment.

An *environmental issue* refers to environmental concerns identified by Partner, which do not qualify as RECs; however, warrant further discussion. The following was identified during the course of this assessment:

Partner did not identify any environmental issues during the course of this assessment.

Conclusions, Opinions and Recommendations

Partner has performed a Phase I Environmental Site Assessment in conformance with the scope and limitations of ASTM Practice E1527-13 of Assessor's Parcel Number 297-170-002 and 297-170-003 in Moreno Valley, Riverside County, California (the "subject property"). Any exceptions to, or deletions from, this practice are described in Section 1.5 of this report.

This assessment has revealed no evidence of recognized environmental conditions or environmental issues in connection with the subject property. Based on the conclusions of this assessment, Partner recommends no further investigation of the subject property at this time.



TABLE OF CONTENTS

1.0	INTRODUCTION	1
1.1	Purpose	1
1.2	Scope of Work	
1.3	Limitations	
1.4	User Reliance	2
1.5	Limiting Conditions	3
2.0	SITE DESCRIPTION	
2.1	Site Location and Legal Description	2
2.2	Current Property Use	
2.3	Current Use of Adjacent Properties	
2.4	Physical Setting Sources	
2.	4.1 Topography	∠
2.	4.2 Hydrology	5
2.	4.3 Geology/Soils	
2.	4.4 Flood Zone Information	5
3.0	HISTORICAL INFORMATION	7
3.1	Aerial Photograph Review	7
3.2	Fire Insurance Maps	
3.3	City Directories	
3.4	Historical Topographic Maps	
4.0	REGULATORY RECORDS REVIEW	10
4.1	Regulatory Agencies	10
4.	1.1 Health Department	
4.	1.2 Air Pollution Control Agency	10
4.	1.3 Regional Water Quality Agency	10
4.	1.4 Department of Toxic Substances Control	11
4.	1.5 Building Department	11
4.	1.6 Planning Department	11
4.	1.7 Oil & Gas Exploration	11
4.	1.8 Assessor's Office	12
4.2	• •	
	2.1 Regulatory Database Summary	
	2.2 Subject Property Listings	
	2.3 Adjacent Property Listings	
	2.4 Sites of Concern Listings	
4.	2.5 Orphan Listings	
5.0	USER PROVIDED INFORMATION AND INTERVIEWS	15
5.1	Interviews	15
5.	1.1 Interview with Owner	
5.	1.2 Interview with Report User	
	1.3 Interview with Key Site Manager	
	1.4 Interviews with Past Owners, Operators and Occupants	
	1.5 Interview with Others	
5.2	User Provided Information	16



	5.2.1	litie Records, Environmental Liens, and AULS	16
	5.2.2	Specialized Knowledge	16
	5.2.3	Actual Knowledge of the User	16
	5.2.4	Valuation Reduction for Environmental Issues	16
	5.2.5	Commonly Known or Reasonably Ascertainable Information	16
	5.2.6	Previous Reports and Other Provided Documentation	16
6.0	SITE	RECONNAISSANCE	17
6.		neral Site Characteristics	
6.	2 Pot	ential Environmental Hazards	18
6.	3 Noi	n-ASTM Services	19
	6.3.1	Asbestos-Containing Materials (ACMs)	19
	6.3.2	Lead-Based Paint (LBP)	19
	6.3.3	Radon	19
	6.3.4	Lead in Drinking Water	20
	6.3.5	Mold	
6.	4 Adj	acent Property Reconnaissance	20
7.0	FIND	INGS AND CONCLUSIONS	21
8.0	SIGN	IATURES OF ENVIRONMENTAL PROFESSIONALS	22
9.0	REFE	RENCES	23

<u>Figures</u>

Figure 1 Site Location Map

Figure 2 Site Plan

Figure 3 Topographic Map

Appendices

Appendix A Site Photographs

Appendix B Historical/Regulatory Documentation

Appendix C Regulatory Database Report

Appendix D Qualifications



1.0 INTRODUCTION

Partner Engineering and Science, Inc. (Partner) has performed a Phase I Environmental Site Assessment (ESA) in conformance with the scope and limitations of ASTM Standard Practice E1527-13 and the Environmental Protection Agency Standards and Practices for All Appropriate Inquiries (AAI) (40 CFR Part 312) for the property located at Assessor's Parcel Number 297-170-002 and 297-170-003 in Moreno Valley, Riverside County, California (the "subject property"). Any exceptions to, or deletions from, this scope of work are described in the report.

1.1 Purpose

The purpose of this ESA is to identify existing or potential Recognized Environmental Conditions (as defined by ASTM Standard E1527-13) affecting the subject property that: 1) constitute or result in a material violation or a potential material violation of any applicable environmental law; 2) impose any material constraints on the operation of the subject property or require a material change in the use thereof; 3) require clean-up, remedial action or other response with respect to Hazardous Substances or Petroleum Products on or affecting the subject property under any applicable environmental law; 4) may affect the value of the subject property; and 5) may require specific actions to be performed with regard to such conditions and circumstances. The information contained in the ESA Report will be used by Client to: 1) evaluate its legal and financial liabilities for transactions related to foreclosure, purchase, sale, loan origination, loan workout or seller financing; 2) evaluate the subject property's overall development potential, the associated market value and the impact of applicable laws that restrict financial and other types of assistance for the future development of the subject property; and/or 3) determine whether specific actions are required to be performed prior to the foreclosure, purchase, sale, loan origination, loan workout or seller financing of the subject property.

This ESA was performed to permit the *User* to satisfy one of the requirements to qualify for the innocent landowner, contiguous property owner, or bona fide prospective purchaser limitations on scope of Comprehensive Environmental Response, Compensation and Liability Act (CERCLA) (42 U.S.C. §9601) liability (hereinafter, the "landowner liability protections," or "LLPs"). ASTM Standard E1527-13 constitutes "all appropriate inquiry into the previous ownership and uses of the property consistent with good commercial or customary practice" as defined at 42 U.S.C. §9601(35)(B).

1.2 Scope of Work

The scope of work for this ESA is in accordance with the requirements of ASTM Standard E1527-13. This assessment included: 1) a property and adjacent site reconnaissance; 2) interviews with key personnel; 3) a review of historical sources; 4) a review of regulatory agency records; and 5) a review of a regulatory database report provided by a third-party vendor. Partner contacted local agencies, such as environmental health departments, fire departments and building departments in order to determine any current and/or former hazardous substances usage, storage and/or releases of hazardous substances on the subject property. Additionally, Partner researched information on the presence of activity and use limitations (AULs) at these agencies. As defined by ASTM E1527-13, AULs are the legal or physical restrictions or limitations on the use of, or access to, a site or facility: 1) to reduce or eliminate potential exposure to hazardous substances or petroleum products in the soil or groundwater on the subject



property; or 2) to prevent activities that could interfere with the effectiveness of a response action, in order to ensure maintenance of a condition of no significant risk to public health or the environment. These legal or physical restrictions, which may include institutional and/or engineering controls (IC/ECs), are intended to prevent adverse impacts to individuals or populations that may be exposed to hazardous substances and petroleum products in the soil or groundwater on the property.

If requested by Client, this report may also include the identification, discussion of, and/or limited sampling of asbestos-containing materials (ACMs), lead-based paint (LBP), mold, and/or radon.

1.3 Limitations

Partner warrants that the findings and conclusions contained herein were accomplished in accordance with the methodologies set forth in the Scope of Work. These methodologies are described as representing good commercial and customary practice for conducting an ESA of a property for the purpose of identifying recognized environmental conditions. There is a possibility that even with the proper application of these methodologies there may exist on the subject property conditions that could not be identified within the scope of the assessment or which were not reasonably identifiable from the available information. Partner believes that the information obtained from the record review and the interviews concerning the subject property is reliable. However, Partner cannot and does not warrant or guarantee that the information provided by these other sources is accurate or complete. The conclusions and findings set forth in this report are strictly limited in time and scope to the date of the evaluations. The conclusions presented in the report are based solely on the services described therein, and not on scientific tasks or procedures beyond the scope of agreed-upon services or the time and budgeting restraints imposed by the Client. No other warranties are implied or expressed.

Some of the information provided in this report is based upon personal interviews, and research of available documents, records, and maps held by the appropriate government and private agencies. This report is subject to the limitations of historical documentation, availability, and accuracy of pertinent records, and the personal recollections of those persons contacted.

This practice does not address requirements of any state or local laws or of any federal laws other than the all appropriate inquiry provisions of the LLPs. Further, this report does not intend to address all of the safety concerns, if any, associated with the subject property.

Environmental concerns, which are beyond the scope of a Phase I ESA as defined by ASTM include the following: ACMs, LBP, radon, and lead in drinking water. These issues may affect environmental risk at the subject property and may warrant discussion and/or assessment; however, are considered non-scope issues. If specifically requested by the Client, these non-scope issues are discussed in Section 6.3.

1.4 User Reliance

Compass Danbe Real Estate Partner LLC engaged Partner to perform this assessment in accordance with an agreement governing the nature, scope and purpose of the work as well as other matters critical to the engagement. All reports, both verbal and written, are for the sole use and benefit of Compass Danbe Real Estate Partner LLC. Either verbally or in writing, third parties may come into possession of this report or all or part of the information generated as a result of this work. In the absence of a written agreement with Partner granting such rights, no third parties shall have rights of recourse or recovery whatsoever under



any course of action against Partner, its officers, employees, vendors, successors or assigns. Any such unauthorized user shall be responsible to protect, indemnify and hold Partner, Client and their respective officers, employees, vendors, successors and assigns harmless from any and all claims, damages, losses, liabilities, expenses (including reasonable attorneys' fees) and costs attributable to such Use. Unauthorized use of this report shall constitute acceptance of and commitment to these responsibilities, which shall be irrevocable and shall apply regardless of the cause of action or legal theory pled or asserted. Additional legal penalties may apply.

1.5 Limiting Conditions

The findings and conclusions contain all of the limitations inherent in these methodologies that are referred to in ASTM E1527-13.

Specific limitations and exceptions to this ESA are more specifically set forth below:

- Interviews with past or current owners, operators and occupants were not reasonably
 ascertainable and thus constitute a data gap. Based on information obtained from other
 historical sources (as discussed in Section 3.0), this data gap is not expected to alter the findings
 of this assessment.
- Partner requested information relative to deed restrictions and environmental liens, a title search, and completion of a pre-survey questionnaire from the Report User. This information was not provided at the time of the assessment.

Due to time constraints associated with this report, the Client has requested the report despite the above-listed limitations.



2.0 SITE DESCRIPTION

2.1 Site Location and Legal Description

The subject property at Assessor's Parcel Number 297-170-002 and 297-170-003 in Moreno Valley, California is located on the south side of Alessandro Boulevard. According to the Riverside County Assessor, the subject property is legally described as Lot 2 and 3 of Bear Valley & Alessandro Development Co. Block 242, Map Book 11, Page 11.

Please refer to Figure 1: Site Location Map, Figure 2: Site Plan, Figure 3: Topographic Map, and Appendix A: Site Photographs for the location and site characteristics of the subject property.

2.2 **Current Property Use**

The subject property is currently unimproved tilled vacant land. No operations are currently performed on site. Two concrete pipes were observed on the north-northwest and northeast which distribute public right of way stormwater runoff onto the subject property. Partner further observed overhead electrical power lines on the north boundary, communication utility boxes on the north boundary, and municipal stormwater drains on the south boundary.

The subject property is designated for commercial development by the City of Moreno Valley.

The subject property was not identified in the regulatory database report of Section 4.2.

2.3 **Current Use of Adjacent Properties**

The subject property is located within a mixed commercial, industrial, undeveloped, and residential area of Riverside County. During the vicinity reconnaissance, Partner observed the following land use on properties in the immediate vicinity of the subject property:

Immediately Surrounding Properties

North: Alessandro Boulevard followed by Plaza Del Sol, Plaza Car Wash (23100 Alessandro

Boulevard), Sienna Pointe Apartments (13933 Chagall Court), and residential homes

South: Prologis Logistics Center (23450 Brodiaea Avenue)

East: Undeveloped vacant land West: Undeveloped vacant land

The adjacent property to the northwest was identified as an Underground Storage Tank (UST), Leaking Underground Storage Tank (LUST), and California Environmental Reporting System (CERS) site in the regulatory database report of Section 4.2.

2.4 **Physical Setting Sources**

2.4.1 **Topography**

The United States Geological Survey (USGS) Riverside East, California Quadrangle 7.5-minute series topographic map was reviewed for this ESA. According to the contour lines on the topographic map, the subject property is located at approximately 1,565 to 1,570-feet above mean sea level (MSL). The contour lines in the area of the subject property indicate the area is sloping moderately toward the south. Improvements, with the exceptions of roadways, are not depicted on the 2018 map.

A copy of the most recent topographic map is included as Figure 3 of this report.



2.4.2 Hydrology

According to topographic map interpretation, the direction of groundwater flow in the vicinity of the subject property is inferred to be toward the south. The nearest surface water in the vicinity of the subject property an unnamed channel located approximately 0.45-miles west of the subject property. Additionally, a drainage extends across the subject property from north to south. The feature appears to have been a former natural drainage and now appears to be an engineered flood control measure with storm water entering the property from a culvert on its northern portion. As such, regulations pertaining to wetlands may be applicable to future development plans in the vicinity of this drainage feature. No other settling ponds, lagoons, surface impoundments, wetlands or natural catch basins were observed at the subject property during this assessment.

No potable water is currently supplied to the subject property. According to available information, a public water system operated by the Eastern Municipal Water District (EMWD) serves the subject property vicinity. According to available information, shallow groundwater directly beneath the subject property is not utilized for domestic purposes. The sources of public water for the City of Moreno Valley are surface water imported from northern California through the State Water Project, two Moreno Valley wells, three Perris Valley wells, treated water from the Colorado River, and groundwater from the Menifee, North Canyon Lake and Quail Valley communities.

According to a previous subsurface investigation conducted on a nearby property (23100 Alessandro Boulevard and Closed Case #200521458), the depth of groundwater in the vicinity of the subject property is inferred to be approximately 46 to 48 feet below ground surface (bgs).

2.4.3 Geology/Soils

The subject property is situated within the Peninsular ranges of the geomorphic province of the State of California. The Peninsular range is series of ranges separated by northwest trending valleys and traversed by several major active faults. The Whittier-Elsinore, San Jacinto, Newport-Inglewood, and San Andreas faults are major active fault systems located in the vicinity of the subject property. The Peninsular ranges extend into lower California, are bound to the east by the Colorado River, and extend into the Los Angeles Basin and the island group surrounding the continental shelf.

Based on information obtained from the USDA Natural Resources Conservation Service Web Soil Survey online database, the subject property is mapped as Monserate sandy loam (MmB). The Monserate series consists of very deep and well drained soils that formed in linear and tread alluvial fans derived from granite. The typical MmB profile is sandy loam at 0 to 10 inches; sandy clay loam at 10 to 28 inches; indurated at 28 to 45 inches; cemented at 45 to 57 inches; and loamy coarse sand, coarse sandy loam at 57 to 70 inches on slopes ranging between 0 and 5 percent.

2.4.4 Flood Zone Information

Partner performed a review of the Flood Insurance Rate Map, published by the Federal Emergency Management Agency. According to Community Panel Number 06065C0745G, dated August 28, 2008, the subject property appears to be located in Zone X, an area located outside of the 100-year and 500-year flood plains.



A copy of the reviewed flood map is included in Appendix B of this report.



3.0 HISTORICAL INFORMATION

Partner obtained historical use information about the subject property from a variety of sources. A chronological listing of the historical data found is summarized in the table below:

Historical Use Information

Period/Date Source Description/Use

1901-Present Aerial Photographs, Topographic Maps, Undeveloped

Onsite Observations

According to available historical sources, the subject property has been undeveloped from as early as 1901 to the present. Intermittent streams and stormwater runoff appear to flow across the subject property (trending south) from as early as 1949.

No potential environmental concerns were identified in association with the current or former use of the subject property.

3.1 Aerial Photograph Review

Partner obtained available aerial photographs of the subject property and surrounding area from Environmental Data Resources (EDR) on November 26, 2019. The following was observed on the subject property and adjacent properties during the aerial photograph review:

Date: 1938, 1949, 1953, 1959, 1967, 1978 Scale: 1"=500'

Subject Property: Undeveloped; an intermittent stream is present on the east and west boundaries

trending south

North: Undeveloped across Alessandro Boulevard

South: Undeveloped East: Undeveloped West: Undeveloped

Date: 1985 Scale: 1"=500'

Subject Property: Undeveloped; a stream is present on the west

North: Appears to be under construction of the current commercial and residential properties

across Alessandro Boulevard

South: Undeveloped East: Undeveloped West: Undeveloped

Date: 1989 Scale: 1"=500'

Subject Property: Undeveloped; a stream is present on the east and west

North: Developed with the current residential properties across Alessandro Boulevard

South: Undeveloped East: Undeveloped West: Undeveloped



Date: 1994, 2006 Scale: 1"=500'

Subject Property: Undeveloped; a stream is present on the east and west

North: Developed with the current residential and commercial properties across Alessandro

Boulevard

South: Undeveloped East: Undeveloped West: Undeveloped

Date: 2009 Scale: 1"=500'

Subject Property: Undeveloped; a stream is present on the east and west

North: Developed with the current residential and commercial properties across Alessandro

Boulevard

South: Vacant land and developed with a new road

East: Undeveloped **West:** Undeveloped

Date: 2012, 2016 Scale: 1"=500'

Subject Property: Undeveloped; a stream is present on the east and west

North: Developed with the current residential and commercial properties across Alessandro

Boulevard

South: Vacant land and developed and occupied with a truck trailer storage yard

East: Undeveloped **West:** Undeveloped

Copies of select aerial photographs are included in Appendix B of this report.

3.2 Fire Insurance Maps

Partner reviewed the collection of Sanborn Fire insurance maps from EDR on November 26, 2019. Sanborn map coverage was not available for the subject property.

3.3 City Directories

Partner reviewed historical city directories obtained from EDR on December 5, 2019 for past names and businesses that were listed for the subject property and adjacent properties. City directories were not identified for the subject property. The adjacent property findings are presented in the following table:

City Directory Search for Adjacent Properties

Year(s)	Occupant Listed
1975	No listings
1981	No listings
1985	No listings
1992	No listings
1995	Gogo China, Plaza Car Wash (23100 Alessandro Boulevard)
2000	Gogo China, Plaza Del Sol Hand Carwash, Ebony Hair, Fraser Rod Enterprises Inc. (23100
	Alessandro Boulevard)
2005	Gogo China, Plaza Hand Carwash Inc., Ebony Hair, Rod Fraser Enterprises Inc. (23100
	Alessandro Boulevard)
2010	Gogo China, Rod Fraser Enterprises Inc., Amkusk Investments LLC, Ebony Hair (23100
	Alessandro Boulevard)



City Directory Search for Adjacent Properties

Year(s) Occupant Listed

2014 Ebony Hair, Gogo China, M and M Cleaners (23100 Alessandro Boulevard)

According to the city directory review, the adjacent properties have been occupied by commercial businesses from as early as 1995. The adjacent properties to the northwest (23100 Alessandro Boulevard) across Alessandro Boulevard, were identified on the EDR regulatory database as further discussed in section 4.2.3.

Copies of reviewed city directories are included in Appendix B of this report.

3.4 Historical Topographic Maps

Partner reviewed historical topographic maps obtained from EDR on November 26, 2019. The following was observed on the subject property and adjacent properties during the topographic map review:

Date: 1901, 1942, 1947, 1953, 1967, 1980

Subject Property: Undeveloped

North: Undeveloped across Alessandro Boulevard

South: Undeveloped East: Undeveloped West: Undeveloped

Copies of reviewed topographic maps are included in Appendix B of this report.



4.0 REGULATORY RECORDS REVIEW

4.1 Regulatory Agencies

4.1.1 Health Department

Regulatory Agency Data

Name of Agency: Riverside County Health Department of Environmental Health

(RCDEH)

Point of Contact: Records Management Department

Agency Address: 4065 County Circle Drive, Room 104, Riverside, CA

Agency Phone Number: (951) 358-7018

Date of Contact: November 26, 2019 and December 4, 2019

Method of Communication: Email, Mail Response

Summary of Communication: The RCDEH records department cannot locate or research a request

without a physical address. As of this date, the subject property has

not been issued an address.

4.1.2 Air Pollution Control Agency

Regulatory Agency Data

Name of Agency: Air Quality Management District (AQMD)

Point of Contact: http://www3.aqmd.gov/webappl/fim/prog/search.aspx

Agency Address: 21865 Copley Drive, Diamond Bar, California

Agency Phone Number: (909) 396-2000

Date of Contact: November 26, 2019 and December 10, 2019

Method of Communication: Online Database

Summary of Communication: No Permits to Operate (PTO), Notices of Violation (NOV), or Notices

to Comply (NTC) or the presence of AULs, dry cleaning machines, or

USTs were on file for the subject property with the AQMD.

4.1.3 Regional Water Quality Agency

Regulatory Agency Data

Name of Agency: State Water Resources Control Board (SWRCB)

Santa Ana Regional Water Quality Control Board (RWQCB)

Agency Address: http://geotracker.waterboards.ca.gov/

Agency Phone Number: (951) 782-4130

Date of Contact: November 26, 2019 and December 10, 2019

Method of Communication: Online Database

Summary of Communication: No records regarding hazardous substance use, storage or releases,

or the presence of USTs and AULs on the subject property were on

file with the RWQCB.



4.1.4 Department of Toxic Substances Control

Regulatory Agency Data

Name of Agency: California Department of Toxic Substances Control (DTSC)

Agency Address: http://www.envirostor.dtsc.ca.gov/public/

http://hwts.dtsc.ca.gov/report_search.cfm?id=5

Agency Phone Number: (877) 786-9427

Date of Contact: November 26, 2019 and December 10, 2019

Method of Communication: Online Database

Summary of Communication: No records regarding hazardous substance use, storage or releases,

or the presence of USTs and AULs on the subject property were on

file with the DTSC.

4.1.5 Building Department

Regulatory Agency Data

Name of Agency: Moreno Valley Building and Safety Division

Point of Contact: City Clerk and http://www.moreno-

valley.ca.us/cdd/department/divisions-building-safety.html

Agency Address: 14177 Frederick Street, Moreno Valley, California

Agency Phone Number: (951) 413-3350

Date of Contact: November 26, 2019 and December 10, 2019

Method of Communication: Online Research and Telephone

Summary of Communication: No records for the subject property were available from the Division.

4.1.6 Planning Department

Regulatory Agency Data

Name of Agency: Planning Division, Moreno Valley Community Development

Department

Point of Contact: http://www.moreno-valley.ca.us/city_hall/city_maps.shtml

Agency Address: 14177 Frederick Street, Moreno Valley, California

Agency Phone Number: (951) 413-3380

Date of Contact: November 26, 2019 and December 10, 2019

Method of Communication: Online Database

Summary of Communication: According to records reviewed, the subject property is zoned CC for

commercial development by the City of Moreno Valley.

4.1.7 Oil & Gas Exploration

Regulatory Agency Data

Name of Agency: California Division of Oil, Gas and Geothermal Resources (DOGGR)

Point of Contact: http://maps.conservation.ca.gov/doms/doms-app.html

Agency Phone Number: (916) 322-1080

Date of Contact: November 26, 2019

Method of Communication: Online Database

Summary of Communication: According to DOGGR, no oil or gas wells are located on or adjacent

to the subject property.



4.1.8 Assessor's Office

Regulatory Agency Data

Name of Agency: Riverside County Assessor (RCA)

Point of Contact: https://gis.countyofriverside.us/Html5Viewer/?viewer=MMC_Public

http://pic.asrclkrec.com/

Agency Address: 4080 Lemon Street, 1st Floor Riverside, California

Agency Phone Number: (951) 955-9553

Date of Contact: November 26, 2019 and December 10, 2019

Method of Communication: Online Database

Summary of Communication: According to records reviewed, the subject property is identified by

Assessor Parcel Numbers (APNs) 297-170-002 and 297-170-003 and totals 17.77 acres. No records regarding property ownership and utility information for the subject property was on file with the

Assessor.

Copies of pertinent documents are included in Appendix B of this report.

4.2 Mapped Database Records Search

Information from standard federal, state, county, and city environmental record sources was provided by Environmental Data Resources, Inc. (EDR). Data from governmental agency lists are updated and integrated into one database, which is updated as these data are released. The information contained in this report was compiled from publicly available sources and the locations of the sites are plotted utilizing a geographic information system, which geocodes the site addresses. The accuracy of the geocoded locations is approximately +/-300 feet.

Using the ASTM definition of migration, Partner considers the migration of hazardous substances or petroleum products in any form onto the subject property during the evaluation of each site listed on the radius report, which includes solid, liquid, and vapor.

4.2.1 Regulatory Database Summary

Radius Report Data				
Database	Search Radius (mile)	Subject Property	Adjacent Properties	Sites of Concern
Federal NPL or Delisted NPL Site	1.00	N	N	Ν
Federal CERCLIS Site	0.50	N	N	Ν
Federal CERCLIS-NFRAP Site	0.50	N	N	Ν
Federal RCRA CORRACTS Facility	1.00	Ν	N	Ν
Federal RCRA TSDF Facility	0.50	N	N	Ν
Federal RCRA Generators Site (LQG, SQG, CESQG)	0.25	N	Ν	N
Federal IC/EC Registries	0.50	Ν	N	Ν
Federal ERNS Site	Subject	Ν	N/A	N/A
	Property			
State/Tribal Equivalent NPL	1.00	Ν	N	Ν
State/Tribal Equivalent CERCLIS	1.00	Ν	N	Ν
State/Tribal Landfill/Solid Waste Disposal Site	0.50	Ν	N	Ν
State/Tribal Leaking Storage Tank Site	0.50	Ν	Υ	N



Radius Report Data				
Database	Search Radius (mile)	Subject Property	Adjacent Properties	Sites of Concern
State/Tribal Registered Storage Tank Sites (UST/AST)	0.25	N	Y	N
State/Tribal Voluntary Cleanup Sites (VCP)	0.50	Ν	N	Ν
State/Tribal Spills	0.50	Ν	N	Ν
Federal Brownfield Sites	0.50	Ν	N	N
State Brownfield Sites	0.50	N	N	N
California Environmental Reporting System (CERS)	0.25	N	Υ	N
Department of Defense (DOD)	1.00	Υ	Y	Ν
EDR MGP	Varies	Ν	Ν	Ν
EDR US Hist Auto Station	Varies	Ν	Ν	Ν
EDR US Hist Cleaners	Varies	Ν	N	Ν

4.2.2 Subject Property Listings

The subject property and adjacent properties to the north, south, east, and west were identified on the EDR regulatory database as situated within the former March Air Force Base Department of Defense (DOD) boundary. The DOD database listing identifies March Air Force Base as a closed site. March Air Force Base is currently bounded by Cactus Avenue on the north, approximately 0.40-miles south (hydrologically down-gradient) of the subject property. The subject property not mapped within an NPL or Area of Concern (AOC) associated with the closed base. Based on the subject property and adjacent properties being historically undeveloped, and the down-gradient location of known impacted soil and groundwater associated with March Air Force Base, this listing is not expected to represent a significant environmental concern to the subject property.

4.2.3 Adjacent Property Listings

The adjacent property to the northwest is identified as an EDR Historical Cleaner site in the regulatory database report, as discussed below:

• M and M Cleaners at 23100 Alessandro Boulevard was historically located adjacent to the northwest (hydrologically up to cross-gradient) of the subject property, across Alessandro Boulevard. M and M Cleaners is listed on the EDR Historical Cleaner database as a dry-cleaning plant between 2012 and 2014. No additional information for this site was provided in the regulatory database. Furthermore, no RCRA, CERS, or HAZNET database listings were included for this site which indicates the facility was presumably a drop off agency. Based on the apparent limited duration of operations, and lack of reported releases or violations, this listing is not expected to represent a significant environmental concern to the subject property.

The adjacent property to the northwest is identified as an Underground Storage Tank (UST), Leaking Underground Storage Tank (LUST), and California Environmental Reporting System (CERS) site in the regulatory database report, as discussed below:

 Plaza Hand Car Wash at 23100 Alessandro Boulevard is located adjacent to the northwest (hydrologically up to cross-gradient) of the subject property, across Alessandro Boulevard. Plaza



Hand Car Wash is listed on the SWEEPS UST database with one 10,000-gallon regular unleaded gasoline tank and two 5,000-gallon premium unleaded gasoline tanks in 1994. The USTs are listed as registered with the State Water Resources Control Board (SWRCB) as tank identification site 33-000-000300-000001; 33-000-000300-000002; and 33-000-000300-000003. database lists Plaza Hand Car Wash as permitted UST facility identification number 593. The CERS database lists Plaza Hand Car Wash as a chemical storage facility with permitted oversight provided by Riverside County Department of Environmental Health (RCDEH). No open violations were noted on the CERS database. On March 2005 during the removal of the USTs soils and shallow groundwater beneath the tanks and dispensers were determined to be impacted with methyl tert-butyl ether (MTBE), total petroleum hydrocarbons as gasoline (TPHg), benzene, toluene, ethylbenzene, xylenes (BTEX), tertiary-Amyl methyl ether (TAME), and volatile organic compounds (VOCs). As a result, three groundwater monitoring were installed to a depth of 48 to 50 feet below ground surface (bgs). Groundwater monitored after five quarters was returned with non-detected results of TPHq, BTEX, Oxygenates, MTBE, TAME, and VOCs. On December 31, 2008 the RCDEH issued a completion of site investigation and corrective action letter with no further action to Plaza Hand Car Wash. Based on the regulatory permitted oversight, regulatory closure, and tank removal with agency oversight, this site is not expected to represent a significant environmental concern to the subject property.

4.2.4 Sites of Concern Listings

No sites of concern are identified in the regulatory database report.

4.2.5 Orphan Listings

No orphan listings of concern are identified in the regulatory database report.

A copy of the regulatory database report is included in Appendix C of this report.



5.0 USER PROVIDED INFORMATION AND INTERVIEWS

In order to qualify for one of the *Landowner Liability Protections (LLPs)* offered by the Small Business Liability Relief and Brownfields Revitalization Act of 2001 (the *Brownfields Amendments*), the *User* must conduct the following inquiries required by 40 CFR 312.25, 312.28, 312.29, 312.30, and 312.31. The *User* should provide the following information to the *environmental professional*. Failure to provide this information could result in a determination that *all appropriate inquiries* is not complete. The *User* is asked to provide information or knowledge of the following:

- Review Title and Judicial Records for Environmental Liens and AULs
- Specialized Knowledge or Experience of the User
- Actual Knowledge of the User
- Reason for Significantly Lower Purchase Price
- Commonly Known or *Reasonably Ascertainable* information
- Degree of Obviousness
- Reason for Preparation of this Phase I ESA

Fulfillment of these user responsibilities is key to qualification for the identified defenses to CERCLA liability. Partner requested our Client to provide information to satisfy User Responsibilities as identified in Section 6 of the ASTM guidance.

Pursuant to ASTM E1527-13, Partner requested the following site information from Compass Danbe Real Estate Partner LLC (User of this report).

User Responsibilities				
Item	Provided By User	Not Provided By User	Discussed Below	Does Not Apply
Environmental Pre-Survey Questionnaire		X		
Title Records, Environmental Liens, and AULs			X	
Specialized Knowledge			X	
Actual Knowledge			X	
Valuation Reduction for Environmental Issues			X	
Identification of Key Site Manager	Section 5.1.3			
Reason for Performing Phase I ESA	Section 1.1			
Prior Environmental Reports		X		
Other				X

5.1 Interviews

5.1.1 Interview with Owner

The owner of the subject property was not available to be interviewed.



5.1.2 Interview with Report User

Please refer to Section 5.2 below for information requested from the Report User.

5.1.3 Interview with Key Site Manager

A key site manager was not provided.

5.1.4 Interviews with Past Owners, Operators and Occupants

Interviews with past owners, operators and occupants were not reasonably ascertainable and thus constitute a data gap.

5.1.5 Interview with Others

As the subject property is not an abandoned property as defined in ASTM 1527-13, interview with others were not performed.

5.2 User Provided Information

5.2.1 Title Records, Environmental Liens, and AULs

Partner was provided with an ALTA Commitment for Title Insurance for the subject property dated November 1, 2019 and prepared by First American Title company for review as part of this assessment.

According to the report, the title search describes the subject property as assessor parcel number 297-170-002 and 297-170-003 and vested in Moreno Valley Centerpointe LLC. A drainage easement agreement was recorded December 2, 1987 as instrument number 341821 and a flood control and drainage offer of dedication was recorded December 23, 2009 as instrument number 2009-0657601. The title search did not identify any additional environmental noteworthy matters.

5.2.2 Specialized Knowledge

No specialized knowledge of environmental conditions associated with the subject property was provided by the User at the time of the assessment.

5.2.3 Actual Knowledge of the User

No actual knowledge of any environmental lien or AULs encumbering the subject property or in connection with the subject property was provided by the User at the time of the assessment.

5.2.4 Valuation Reduction for Environmental Issues

No knowledge of valuation reductions associated with the subject property was provided by the User at the time of the assessment.

5.2.5 Commonly Known or Reasonably Ascertainable Information

The User did not provide information that is commonly known or *reasonably ascertainable* within the local community about the subject property at the time of the assessment.

5.2.6 Previous Reports and Other Provided Documentation

No previous reports or other pertinent documentation was provided to Partner for review during the course of this assessment.



6.0 SITE RECONNAISSANCE

The weather at the time of the site visit was sunny and clear. Refer to Section 1.5 for limitations encountered during the field reconnaissance and Sections 2.1 and 2.2 for subject property operations. The table below provides the site assessment details:

Site Assessment Data

Site Assessment Performed By: Ramiro Vejar
Site Assessment Conducted On: December 6, 2019

Partner was not accompanied during the field reconnaissance activities.

No potential environmental concerns were identified during the onsite reconnaissance.

6.1 General Site Characteristics

6.1.1 Solid Waste Disposal

Solid waste is not currently generated at the subject property. A small concrete mound and three four foot steel lids were observed as illegally dumped on the south-southwest of the subject property. No additional evidence of illegal dumping or solid waste was observed during the Partner site reconnaissance.

6.1.2 Sewage Discharge and Disposal

Sanitary discharges are not currently generated at the subject property. No wastewater treatment facilities or septic systems were observed or reported on the subject property.

6.1.3 Surface Water Drainage

Storm water directly infiltrates unpaved onsite soils and flows south towards stormwater drains.

The subject property does not appear to be a designated/mapped wetland area, based on information obtained from the United States Fish & Wildlife Service; however, a comprehensive wetlands survey would be required in order to formally determine actual wetlands on the subject property. A drainage extends across the subject property from north to south. The feature appears to have been a former natural drainage and now appears to be an engineered flood control measure with storm water entering the property from a culvert on its northern portion. As such, regulations pertaining to wetlands may be applicable to future development plans in the vicinity of this drainage feature. No other surface impoundments, wetlands, natural catch basins, settling ponds, or lagoons are located on the subject property. No drywells were identified on the subject property.

6.1.4 Source of Heating and Cooling

No heating or cooling equipment was observed on the subject property.

6.1.5 Wells and Cisterns

No aboveground evidence of wells or cisterns was observed during the site reconnaissance.



6.1.6 Wastewater

Domestic wastewater generated at the subject property is disposed by means of the sanitary sewer system. No industrial process is currently performed at the subject property.

6.1.7 Septic Systems

No septic systems were observed or reported on the subject property.

6.1.8 Additional Site Observations

No additional general site characteristics were observed during the site reconnaissance.

6.2 Potential Environmental Hazards

6.2.1 Hazardous Substances and Petroleum Products Used or Stored at the Site

No hazardous substances or petroleum products were observed on the subject property during the site reconnaissance.

6.2.2 Aboveground & Underground Hazardous Substance or Petroleum Product Storage Tanks (ASTs/USTs)

No evidence of current or former ASTs or USTs was observed during the site reconnaissance.

6.2.3 Evidence of Releases

No spills, stains or other indications that a surficial release has occurred at the subject property were observed.

6.2.4 Polychlorinated Biphenyls (PCBs)

No potential PCB-containing equipment (transformers, oil-filled switches, hoists, lifts, dock levelers, hydraulic elevators, etc.) was observed on the subject property during Partner's reconnaissance.

6.2.5 Strong, Pungent or Noxious Odors

No strong, pungent or noxious odors were evident during the site reconnaissance.

6.2.6 Pools of Liquid

No pools of liquid were observed on the subject property during the site reconnaissance.

6.2.7 Drains, Sumps and Clarifiers

No drains, sumps, or clarifiers, other than those associated with storm water removal, were observed on the subject property during the site reconnaissance.

6.2.8 Pits, Ponds and Lagoons

No pits, ponds or lagoons were observed on the subject property.

6.2.9 Stressed Vegetation

No stressed vegetation was observed on the subject property.



6.2.10 Additional Potential Environmental Hazards

No additional environmental hazards, including landfill activities or radiological hazards, were observed.

6.3 Non-ASTM Services

6.3.1 Asbestos-Containing Materials (ACMs)

Asbestos is the name given to a number of naturally occurring, fibrous silicate minerals mined for their useful properties such as thermal insulation, chemical and thermal stability, and high tensile strength. The Occupational Safety and Health Administration (OSHA) regulation 29 CFR 1926.1101 requires certain construction materials to be *presumed* to contain asbestos, for purposes of this regulation. Construction materials including, but not limited to, thermal system insulation (TSI), surfacing material, and asphalt/vinyl flooring that are present in a building and that have not been appropriately tested may be considered "presumed asbestos-containing material" (PACM).

No buildings or structures are located on the subject property. As such, an asbestos evaluation was not required by the scope of services.

6.3.2 Lead-Based Paint (LBP)

Lead is a highly toxic metal that affects virtually every system of the body. LBP is defined as any paint, varnish, stain, or other applied coating that has 1 mg/cm² (or 5,000 ug/g or 0.5% by weight) or more of lead. Congress passed the Residential Lead-Based Paint Hazard Reduction Act of 1992, also known as "Title X", to protect families from exposure to lead from paint, dust, and soil. Under Section 1017 of Title X, intact LBP on most walls and ceilings is not considered a "hazard," although the condition of the paint should be monitored and maintained to ensure that it does not become deteriorated. Further, Section 1018 of this law directed the Housing and Urban Development (HUD) and the US EPA to require the disclosure of known information on LBP and LBP hazards before the sale or lease of most housing built before 1978.

No buildings or structures are located on the subject property. As such, an LBP evaluation was not required by the scope of services.

6.3.3 Radon

Radon is a colorless, odorless, naturally occurring, radioactive, inert, gaseous element formed by radioactive decay of radium (Ra) atoms. The US EPA has prepared a map to assist National, State, and local organizations to target their resources and to implement radon-resistant building codes. The map divides the country into three Radon Zones, according to the table below:

EPA Radon Zones				
EPA Zones	Average Predicted Radon Levels	Potential		
Zone 1	Exceed 4.0 pCi/L	Highest		
Zone 2	Between 2.0 and 4.0 pCi/L	Moderate		
Zone 3	Less than 2.0 pCi/L	Low		

It is important to note that the EPA has found homes with elevated levels of radon in all three zones, and the US EPA recommends site-specific testing in order to determine radon levels at a specific location.



However, the map does give a valuable indication of the propensity of radon gas accumulation in structures.

Radon sampling was not conducted as part of this assessment. Review of the US EPA Map of Radon Zones places the subject property in Zone 2. Based upon the radon zone classification, radon is not considered to be a significant environmental concern.

6.3.4 Lead in Drinking Water

According to available information, a public water system operated by the Eastern Municipal Water District (EMWD) serves the subject property vicinity. According to available information, shallow groundwater directly beneath the subject property is not utilized for domestic purposes. The sources of public water for the City of Perris are surface water imported from northern California through the State Water Project, two Moreno Valley wells, three Perris Valley wells, treated water from the Colorado River, and groundwater from the Menifee, North Canyon Lake and Quail Valley communities.

According to the EMWD and the 2017 Annual Water Quality Report, water supplied to the subject property vicinity is in compliance with all State and Federal regulations pertaining to drinking water standards, including lead and copper. Water sampling was not conducted to verify water quality.

6.3.5 Mold

At the time of Partner's site visit, the subject property was observed to be vacant land; therefore, an evaluation of mold was not included in the scope of this assessment.

6.4 Adjacent Property Reconnaissance

The adjacent property reconnaissance consisted of observing the adjacent properties from the subject property premises. No items of environmental concern were identified on the adjacent properties during the site assessment, including hazardous substances, petroleum products, ASTs, USTs, evidence of releases, PCBs, strong or noxious odors, pools of liquids, sumps or clarifiers, pits or lagoons, stressed vegetation, or any other potential environmental hazards.



7.0 FINDINGS AND CONCLUSIONS

Findings

A recognized environmental condition (REC) refers to the presence or likely presence of any hazardous substances or petroleum products in, on, or at a property: due to release to the environment; under conditions indicative of a release to the environment; or under conditions that pose a material threat of a future release to the environment. The following was identified during the course of this assessment:

 Partner did not identify any recognized environmental conditions during the course of this assessment.

A controlled recognized environmental condition (CREC) refers to a REC resulting from a past release of hazardous substances or petroleum products that has been addressed to the satisfaction of the applicable regulatory authority, with hazardous substances or petroleum products allowed to remain in place subject to the implementation of required controls. The following was identified during the course of this assessment:

 Partner did not identify any controlled recognized environmental conditions during the course of this assessment.

A historical recognized environmental condition (HREC) refers to a past release of any hazardous substances or petroleum products that has occurred in connection with the property and has been addressed to the satisfaction of the applicable regulatory authority or meeting unrestricted use criteria established by a regulatory authority, without subjecting the property to any required controls. The following was identified during the course of this assessment:

 Partner did not identify any historical recognized environmental conditions during the course of this assessment.

An *environmental issue* refers to environmental concerns identified by Partner, which do not qualify as RECs; however, warrant further discussion. The following was identified during the course of this assessment:

Partner did not identify any environmental issues during the course of this assessment.

Conclusions, Opinions and Recommendations

Partner has performed a Phase I Environmental Site Assessment in conformance with the scope and limitations of ASTM Practice E1527-13 of Assessor's Parcel Number 297-170-002 and 297-170-003 in Moreno Valley, Riverside County, California (the "subject property"). Any exceptions to, or deletions from, this practice are described in Section 1.5 of this report.

This assessment has revealed no evidence of recognized environmental conditions or environmental issues in connection with the subject property. Based on the conclusions of this assessment, Partner recommends no further investigation of the subject property at this time.



8.0 SIGNATURES OF ENVIRONMENTAL PROFESSIONALS

Partner has performed a Phase I Environmental Site Assessment of the property located at Assessor's Parcel Number 297-170-002 and 297-170-003 in Moreno Valley, Riverside County, California in conformance with the scope and limitations of the protocol and the limitations stated earlier in this report. Exceptions to or deletions from this protocol are discussed earlier in this report.

By signing below, Partner declares that, to the best of our professional knowledge and belief, we meet the definition of *Environmental Professional* as defined in §312.10 of 40 CFR §312. Partner has the specific qualifications based on education, training, and experience to assess a *property* of the nature, history, and setting of the subject *property*. Partner has developed and performed the all appropriate inquiries in conformance with the standards and practices set forth in 40 CFR Part 312.

Prepared By:

Ramiro Vejar

Environmental Scientist

Smal Vosnic

town Wy

Reviewed By:

Sarah Vosovic Senior Author



9.0 REFERENCES

Reference Documents

American Society for Testing and Materials, Standard Practice for Environmental Site Assessments: Phase I Environmental Site Assessment Process, ASTM Designation: E1527-13.

Environmental Data Resources (EDR), Radius Report, December 2019

Federal Emergency Management Agency, Federal Insurance Administration, National Flood Insurance Program, Flood Insurance Map, accessed via internet, December 2019

United States Department of Agriculture, Natural Resources Conservation Service, accessed via internet, December 2019

United States Department of Agriculture, Natural Resources Conservation Service, Web Soil Survey, accessed via the internet, December 2019

United States Environmental Protection Agency, EPA Map of Radon Zones (Document EPA-402-R-93-071), accessed via the internet, December 2019

United States Geological Survey, accessed via the Internet, December 2019

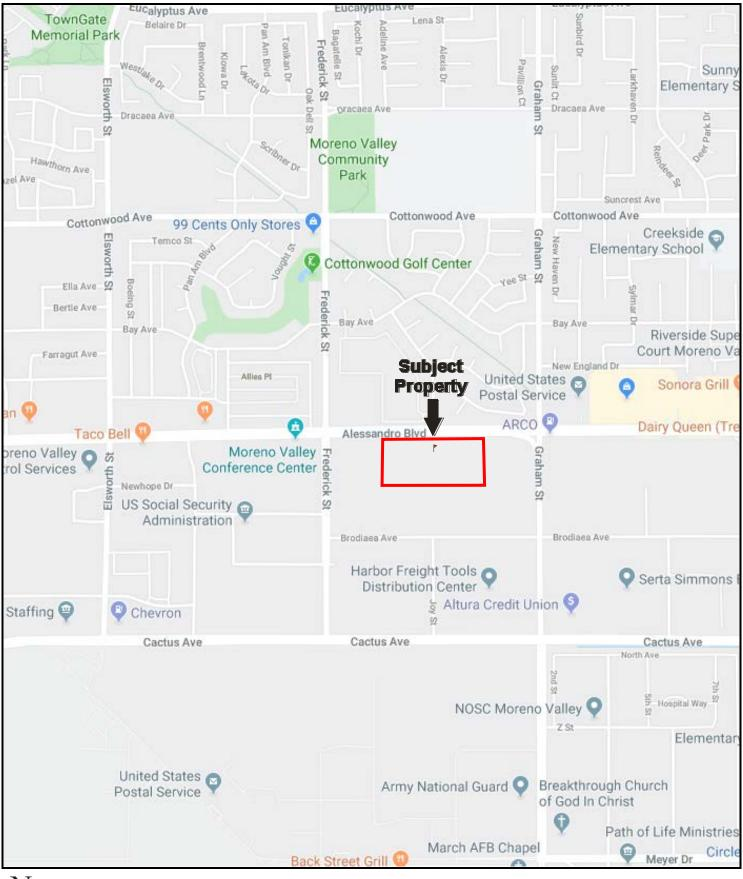
United States Geological Survey Topographic Map 2018, 7.5-minute series, accessed via internet, December 2019



FIGURES

- 1 SITE LOCATION MAP
- 2 SITE PLAN
- 3 TOPOGRAPHIC MAP





N

Drawing Not To Scale

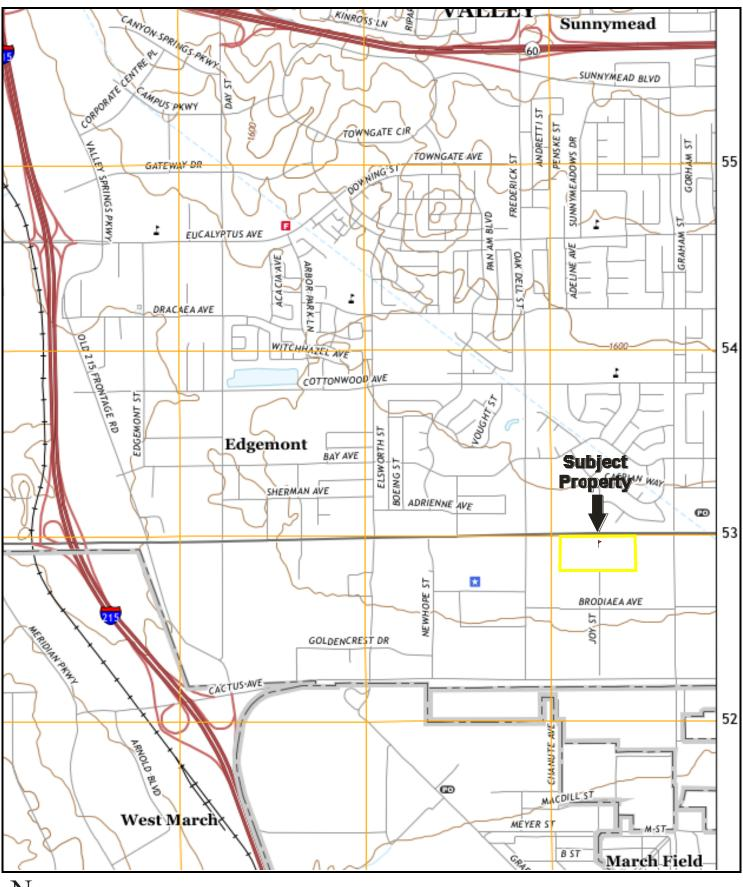
KEY:
Subject Property





FIGURE 2: SITE PLAN Project No. 19-267109.1





N

USGS 7.5 Minute *Riverside East, CA* Quadrangle Created: 2018

KEY:
Subject Property





APPENDIX A: SITE PHOTOGRAPHS





1. View of the subject property from the northwest looking east..



2. View of the subject property from the northwest looking south.



3. View of the subject property from the north looking south.



4. View of the communication utility boxes on the north boundary of the subject property.



5. View of a storm water drain (easement) draining onto the subject property.



6. View of the storm water runoff tree line.



7. View of the storm water easement drain on the northeast.



8. View of the subject property from the east looking west.



9. View of the subject property from the southeast looking east.



10. View of the stormwater drain on the south boundary.



11. View of the stormwater drain on the south boundary.



12. View of the southwest stormwater drain on the south boundary.



13. View of concrete illegally abandoned on the south boundary.



14. View of steel lids abandoned on the south boundary of the subject property.



15. View of the subject property from the southwest looking east.



16.View of the subject property from the southwest looking northeast.



17.View of the subject property from the southwest looking north.



18. View of the landscaped areas on the south and adjacent warehouse building.



19. View of the adjacent vacant land to the west.



20. View of the adjacent vacant land to the east.



21. View of the adjacent residential homes to the northeast.



22. View of the adjacent residential apartments to the north.



23. View of the adjacent commercial property to the northwest.




24. View of Alessandro Boulevard on the north.

APPENDIX B: HISTORICAL/REGULATORY DOCUMENTATION














1000

2000

























Key: Subject Property

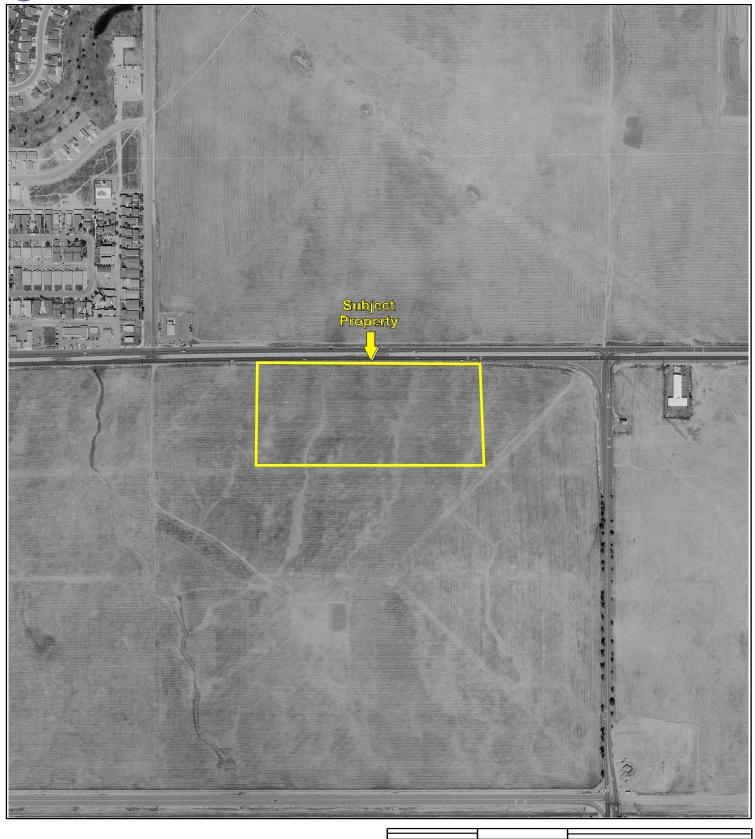
1000

500



2000





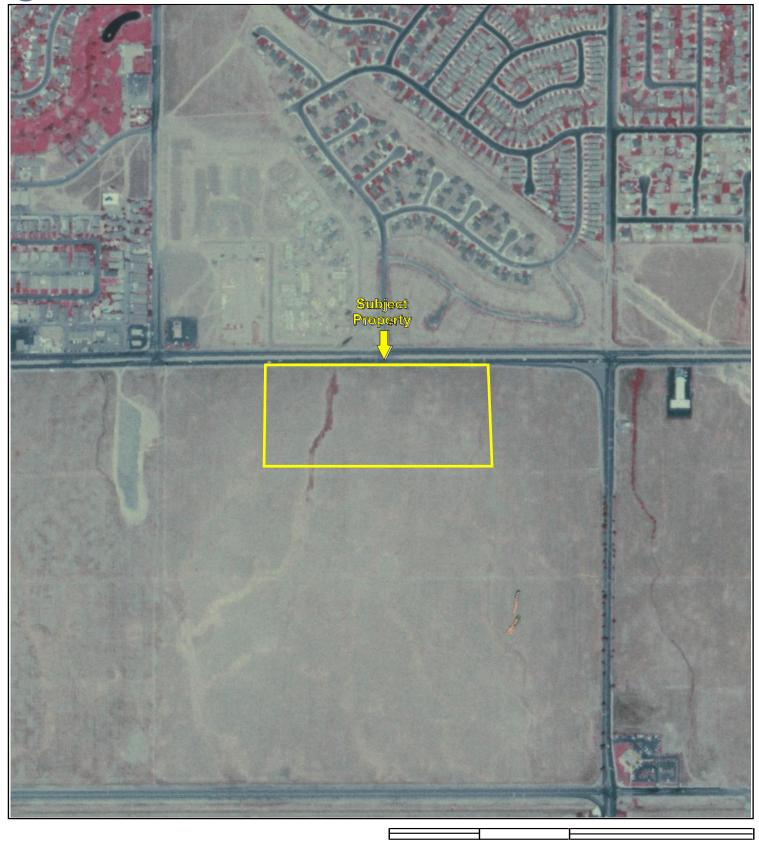
1000

2000









1000

2000

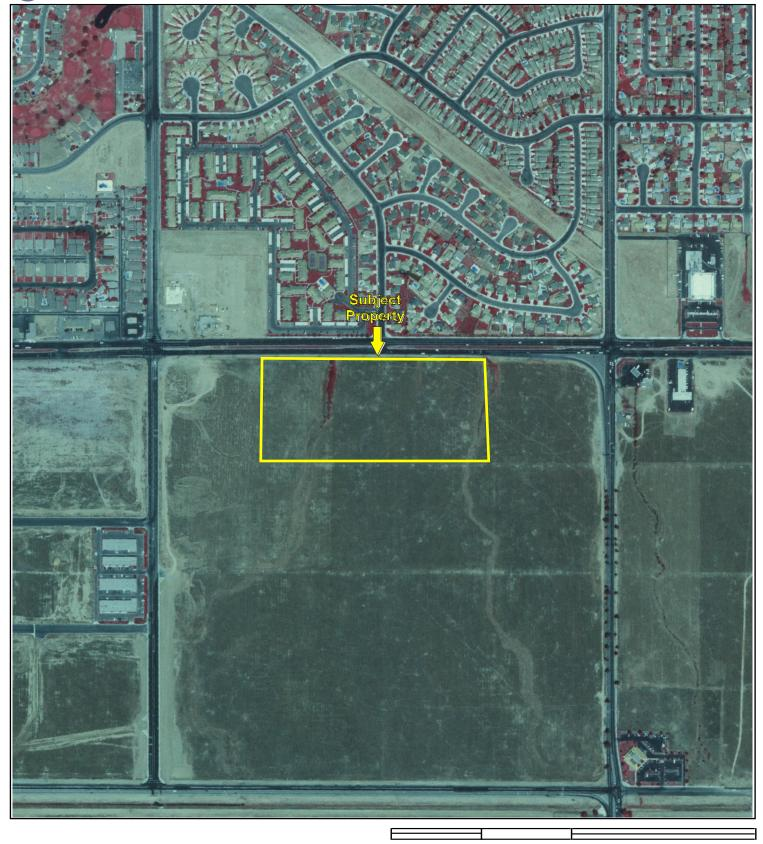












1000

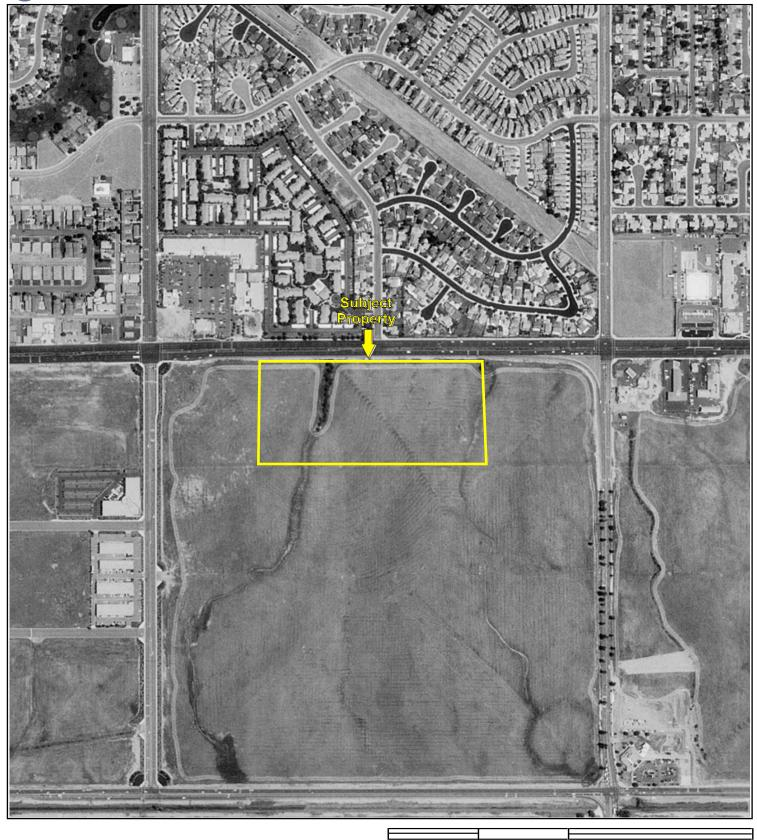
2000











1000

2000









1000

2000

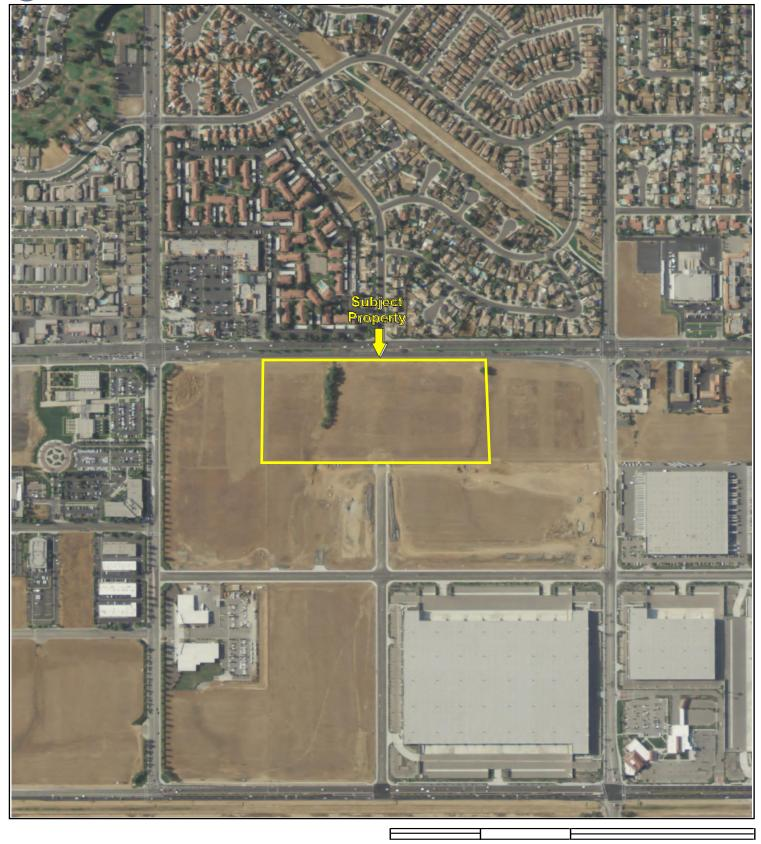












1000

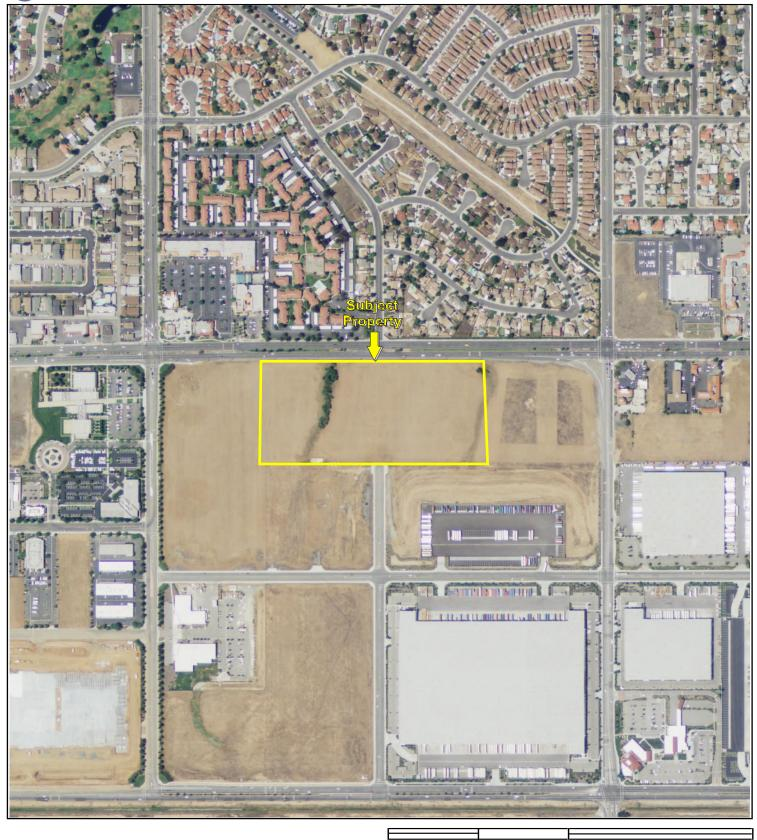
2000











1000

2000











1000

2000





17.7 Acre
APN 297-170-002, and 297-170-003
MORENO VALLEY, CA 92553

Inquiry Number: 5885406.3

November 26, 2019

Certified Sanborn® Map Report



11/26/19

Certified Sanborn® Map Report

Site Name: Client Name:

17.7 Acre
APN 297-170-002, and 297-17
MORENO VALLEY, CA 92553
EDR Inquiry # 5885406.3

Partner Engineering and Science, Inc. 2154 Torrance Blvd, Suite 200 Torrance, CA 90501-0000



The Sanborn Library has been searched by EDR and maps covering the target property location as provided by Partner Engineering and Science, Inc. were identified for the years listed below. The Sanborn Library is the largest, most complete collection of fire insurance maps. The collection includes maps from Sanborn, Bromley, Perris & Browne, Hopkins, Barlow, and others. Only Environmental Data Resources Inc. (EDR) is authorized to grant rights for commercial reproduction of maps by the Sanborn Library LLC, the copyright holder for the collection. Results can be authenticated by visiting www.edrnet.com/sanborn.

Contact: Roy Zamarripa

The Sanborn Library is continually enhanced with newly identified map archives. This report accesses all maps in the collection as of the day this report was generated.

Certified Sanborn Results:

 Certification #
 1F0A-449B-9422

 PO #
 19-267109.1

 Project
 19-267109.1

UNMAPPED PROPERTY

This report certifies that the complete holdings of the Sanborn Library, LLC collection have been searched based on client supplied target property information, and fire insurance maps covering the target property were not found.



Sanborn® Library search results

Certification #: 1F0A-449B-9422

The Sanborn Library includes more than 1.2 million fire insurance maps from Sanborn, Bromley, Perris & Browne, Hopkins, Barlow and others which track historical property usage in approximately 12,000 American cities and towns. Collections searched:

✓ Library of Congress

University Publications of America

EDR Private Collection

The Sanborn Library LLC Since 1866™

Limited Permission To Make Copies

Partner Engineering and Science, Inc. (the client) is permitted to make up to FIVE photocopies of this Sanborn Map transmittal and each fire insurance map accompanying this report solely for the limited use of its customer. No one other than the client is authorized to make copies. Upon request made directly to an EDR Account Executive, the client may be permitted to make a limited number of additional photocopies. This permission is conditioned upon compliance by the client, its customer and their agents with EDR's copyright policy; a copy of which is available upon request.

Disclaimer - Copyright and Trademark Notice

This Report contains certain information obtained from a variety of public and other sources reasonably available to Environmental Data Resources, Inc. It cannot be concluded from this Report that coverage information for the target and surrounding properties does not exist from other sources. NO WARRANTY EXPRESSED OR IMPLIED, IS MADE WHATSOEVER IN CONNECTION WITH THIS REPORT. ENVIRONMENTAL DATA RESOURCES, INC. SPECIFICALLY DISCLAIMS THE MAKING OF ANY SUCH WARRANTIES, INCLUDING WITHOUT LIMITATION, MERCHANTABILITY OR FITNESS FOR A PARTICULAR USE OR PURPOSE. ALL RISK IS ASSUMED BY THE USER. IN NO EVENT SHALL ENVIRONMENTAL DATA RESOURCES, INC. BE LIABLE TO ANYONE, WHETHER ARISING OUT OF ERRORS OR OMISSIONS, NEGLIGENCE, ACCIDENT OR ANY OTHER CAUSE, FOR ANY LOSS OF DAMAGE, INCLUDING, WITHOUT LIMITATION, SPECIAL, INCIDENTAL, CONSEQUENTIAL, OR EXEMPLARY DAMAGES. ANY LIABILITY ON THE PART OF ENVIRONMENTAL DATA RESOURCES, INC. IS STRICTLY LIMITED TO A REFUND OF THE AMOUNT PAID FOR THIS REPORT. Purchaser accepts this Report "AS IS". Any analyses, estimates, ratings, environmental risk levels or risk codes provided in this Report are provided for illustrative purposes only, and are not intended to provide, nor should they be interpreted as providing any facts regarding, or prediction or forecast of, any environmental risk for any property. Only a Phase I Environmental Site Assessment performed by an environmental professional can provide information regarding the environmental risk for any property. Additionally, the information provided in this Report is not to be construed as legal advice.

Copyright 2019 by Environmental Data Resources, Inc. All rights reserved. Reproduction in any media or format, in whole or in part, of any report or map of Environmental Data Resources, Inc., or its affiliates, is prohibited without prior written permission.

EDR and its logos (including Sanborn and Sanborn Map) are trademarks of Environmental Data Resources, Inc. or its affiliates. All other trademarks used herein are the property of their respective owners.

17.7 Acre

APN 297-170-002, and 297-170-003 MORENO VALLEY, CA 92553

Inquiry Number: 5885406.5

December 05, 2019

The EDR-City Directory Image Report



TABLE OF CONTENTS

SECTION

Executive Summary

Findings

City Directory Images

Thank you for your business.Please contact EDR at 1-800-352-0050 with any questions or comments.

Disclaimer - Copyright and Trademark Notice

This Report contains certain information obtained from a variety of public and other sources reasonably available to Environmental Data Resources, Inc. It cannot be concluded from this Report that coverage information for the target and surrounding properties does not exist from other sources. NO WARRANTY EXPRESSED OR IMPLIED, IS MADE WHATSOEVER IN CONNECTION WITH THIS REPORT. ENVIRONMENTAL DATA RESOURCES, INC. SPECIFICALLY DISCLAIMS THE MAKING OF ANY SUCH WARRANTIES, INCLUDING WITHOUT LIMITATION, MERCHANTABILITY OR FITNESS FOR A PARTICULAR USE OR PURPOSE. ALL RISK IS ASSUMED BY THE USER. IN NO EVENT SHALL ENVIRONMENTAL DATA RESOURCES, INC. BE LIABLE TO ANYONE, WHETHER ARISING OUT OF ERRORS OR OMISSIONS, NEGLIGENCE, ACCIDENT OR ANY OTHER CAUSE, FOR ANY LOSS OR DAMAGE, INCLUDING. WITHOUT LIMITATION, SPECIAL, INCIDENTAL, CONSEQUENTIAL, OR EXEMPLARY DAMAGES. ANY LIABILITY ON THE PART OF ENVIRONMENTAL DATA RESOURCES, INC. IS STRICTLY LIMITED TO A REFUND OF THE AMOUNT PAID FOR THIS REPORT. Purchaser accepts this Report "AS IS". Any analyses, estimates, ratings, environmental risk levels or risk codes provided in this Report are provided for illustrative purposes only, and are not intended to provide, nor should they be interpreted as providing any facts regarding, or prediction orforecast of, any environmental risk for any property. Only a Phase I Environmental Site Assessment performed by an environmental professional can provide information regarding the environmental risk for any property. Additionally, the information provided in this Report is not to be construed as legal advice.

Copyright 2017 by Environmental Data Resources, Inc. All rights reserved. Reproduction in any media or format, in whole or in part, of any report or map of Environmental Data Resources, Inc. or its affiliates is prohibited without prior written permission.

EDR and its logos (including Sanborn and Sanborn Map) are trademarks of Environmental Data Resources, Inc. or its affiliates. All other trademarks used herein are the property of their respective owners.

EXECUTIVE SUMMARY

DESCRIPTION

Environmental Data Resources, Inc.'s (EDR) City Directory Report is a screening tool designed to assist environmental professionals in evaluating potential liability on a target property resulting from past activities. EDR's City Directory Report includes a search of available city directory data at 5 year intervals.

RECORD SOURCES

EDR's Digital Archive combines historical directory listings from sources such as Cole Information and Dun & Bradstreet. These standard sources of property information complement and enhance each other to provide a more comprehensive report.

EDR is licensed to reproduce certain City Directory works by the copyright holders of those works. The purchaser of this EDR City Directory Report may include it in report(s) delivered to a customer. Reproduction of City Directories without permission of the publisher or licensed vendor may be a violation of copyright.



RESEARCH SUMMARY

The following research sources were consulted in the preparation of this report. A check mark indicates where information was identified in the source and provided in this report.

<u>Year</u>	Target Street	Cross Street	<u>Source</u>
2014			EDR Digital Archive
2010			EDR Digital Archive
2005			EDR Digital Archive
2000			EDR Digital Archive
1995			EDR Digital Archive
1992			EDR Digital Archive
1985			Haines Criss-Cross Directory
1981			Haines Criss-Cross Directory
1975			Haines Criss-Cross Directory
1971			Haines Criss-Cross Directory

FINDINGS

TARGET PROPERTY STREET

APN 297-170-002, and 297-170-003 MORENO VALLEY, CA 92553

No Addresses Found

5885406-5 Page 2

FINDINGS

CROSS STREETS

1975

1975

1971

pg. A10

pg. A11

	<u>Year</u>	CD Image	Source
1	ALESSANDRO	BLVD	
	2014	pg. A1	EDR Digital Archive
	2010	pg. A2	EDR Digital Archive
	2005	pg. A3	EDR Digital Archive
	2000	pg. A4	EDR Digital Archive
	1995	pg. A5	EDR Digital Archive
	1992	pg. A6	EDR Digital Archive
	1985	pg. A7	Haines Criss-Cross Directory
	1985	pg. A8	Haines Criss-Cross Directory
	1981	pg. A9	Haines Criss-Cross Directory

Haines Criss-Cross Directory

Haines Criss-Cross Directory

Haines Criss-Cross Directory

5885406-5 Page 3

Street not listed in Source



ALESSANDRO BLVD 2014

22990 TMSO INC 23020 TOM S 1

TOMS WORLD FAMOUS CHILIBURGER

23080 99 CENTS PLUS FOOD MART

BALETTE ROBERT E MD

DEZA, ROCIO J

DR DEZAS DENTAL OFFICE EXHILARATE FITNESS STUDIO

FLORES JOSE HINDS NATHAN OD

LOCKER ROOM BARBER SHOP LLC

LVRX

MARINE CORPS UNITED STATES

SYB INC

VO KRISTIE OD

23100 EBONY HAIR

GOGO CHINA

M AND M CLEANERS

ALESSANDRO BLVD 2010

22960 ELKS LODGE MORENO VLY NO 2697

22990 HRMP INC 23020 TOM S 1

TOMS WORLD FAMOUS CHILIBURGER

23060 GARLIC ROSE INC

23080 99 CENTS PLUS FOOD MART

DR DEZAS DENTAL OFFICE

FLORES JOSE

FRIENDSHIP CHRSTN FLLOWSHIP CH LIFETIME VALUE PHARMACY INC

LVRX

MARINE CORPS UNITED STATES

MORENO BEACH REALTY & ESCROW I

NATOLI STEVE

SYB INC

23100 AMKUSK INVESTMENTS LLC

EBONY HAIR GOGO CHINA

ROD FRASER ENTERPRISES INC

ALESSANDRO BLVD 2005

22960 ELKS LODGE MORENO VLY NO 269723020 TOMS WORLD FAMOUS CHILIBURGER

23060 GARLIC ROSE INC

HOLLYWOOD STYLE

23080 99 CENTS PLUS FOOD MART CLINICA MEDICA FAMILIAR

> DR DEZAS DENTAL OFFICE FRIENDSHIP CHRISTIAN CHURCH FRIENSHIP CHRISTIAN BOOKS

NATOLI STEVE

SYB INC

23100 DON, JOSE

EBONY HAIR GOGO CHINA GOGO, CHINA

PLAZA HAND CARWASH INC ROD FRASER ENTERPRISES INC

ALESSANDRO BLVD 2000

23020 TOMS WORLD FAMOUS CHILIBURGER

23060 GARLIC ROSE INC 23080

A1 CLEANERS

CLINICA MEDICA CO

DR DEZAS DENTAL OFFICE

FRIENDSHIP CHRISTIAN CHURCH

RAMOUNI FAISAL

23100 **EBONY HAIR**

FRASER ROD ENTERPRISES INC

GOGO CHINA GOGO, CHINA

PLAZA DEL SOL HAND CARWASH

ALESSANDRO BLVD 1995

22990 THRIFTY OIL CO
23080 A1 CLEANERS
RAMOUNI FAISAL
TAN, ANTONIO A
23100 GOGO CHINA
PLAZA CAR WASH

Target Street	Cross Street	<u>Source</u>
-	✓	EDR Digital Archive

23080	RAMOUNI FAISAL

Target Street

Cross Street

<u>Source</u>

Haines Criss-Cross Directory

22876	BAG CARPET CLEANING	653-0966+5
	CHECKS CASHED EAGLS	653-5826+5
	EAGLES CHECKS CASHD	653-5826+5
	GEORGE ARTHURS	656-5504 +5
	HOBIE RIVERSIDE	656-4793 3
22920	ARMSTRONG SAM RLTY	653-2104
	ASIAN IMPORTS	653-7733+5
	CRITERION INS	653-1131 2
	GEICO SALESASERVICE	653-1131 2
	GLEN INS AGCY	653-1130 3
	GOVERNMNT EMPLY CO	653-1130
	NEW RIVER KWAE	656-3355+5
	U GET CREDIT STORES	653-1138+5
	VIS KEY TO BEAUTY	653-3783 0
22940	ACADEMY LIFE INS	656-1374 1
	N C O A SERVICE CTR	653-3135 9
22960	MORENO VLY SC MEDIA	653-9503 2

<u>Target Street</u> <u>Cross Street</u> <u>Source</u>
- Haines Criss-Cross Directory

ALESS 22990	ANDRO BLVD THRIFTY OIL CO	92508 CONT 653-9919 3
23020	VALLEY BANK EDGMNT	653-1101 6
23580	XXXX	00
23581	MOTEL 6	653-2131 7
	ZIP CODE 923	88
	SUNNYMEAD)
	The state of the s	SUMMER OF STREET
24481	CHIEF AUTO PARTS	653-8439 4
24491	SEVEN ELEVEN 20402	653-3032 2
24515	HOUSEHOLD BANK FSB SUNNYMEAD VLG DNTL	656-6614+5
24525	CAL WEST NATL BANK	656-4494 4
24551	TRAVEL TEAM	924-1004+5
24553 24555	YOUR YOGURT STOP HENNY PENNY GIFT SH	924-1408+5 924-3137+5
24557	O K KIDS	924-2702+5
24559 24561	DOOS IMPORTSAPOSTRS TARBELL REALTORS	924-5666+5
24563	FLOWERSAMORE	924-1067+5 924-5147+5
24595	STATER BROS MKT	653-7724+5
24643 24645	RAINBOW GIFT MASTER JEWELERS	924-5336+5 924-4994+5
24651	IAG FASHIONS	924-5201+5
24653	ACTIVE FOOTWEAR	924-1571+5
24655	CAR MAR INS AGCY	924-5288 +5
	FIRESTONE STR 27T2	e56-6631+5
24685	CLARK DRUGS	658-4447 4
24691	CLARK DRUGS CHINA RESTAURANT	924-1888+5
24693	XXXX	00
24695	STAR CLEANERS IN HOME VIDEO	653-7050+5 924-1881+5
24697 24699	HAIR CONNECTION THE	656-4488+5
24701	LUIGIS ITALIAN REST	924-2040+5
24703	KAN DO 1 HOUR PHOTO 1 HOUR PHOTO	924-3500+5 924-3500+5
24705	BLOCK HAR INC	924-2888+5
24707	KOI JAPANESE REST ALLSTATE INS CO	924-2443+5 924-1946+5
24709	EL TORERO REST	924-1770+5
24725	BUILDERS EMPRM WEST	656-4424 4
24735 24739	ROUND TABLE PIZZA	656-3411 4
24749	DELOUX SC COSMETLGY	924-1844+5
24757	BASKIN ROBBINS 31	924-1700 +5
	CANDY CO CASA SILGUERO	656-7122+5 924-1212+5
	FLIPPER FLAPPER	924-1150+5
	SNAPPIS SNDWCH SHOP VA CITY CANDY CO	656-5622+5 656-7122+5
	WEINER CONSTRUCTION	924-2377+5
	WHITES BIKES	653-4469+5
24774	ZAPATAS BURRITO HARTER MARGIE F	656-5005+5 653-1610
24775	SUNNYMEAD CINEMA 4	924-1554+5
24786 24798	XXXX	00
24805	SUNNYMEAD MATTRESS	924-5111+5
24810 24822	XXXX POLZIN EARL	00 924-4098 +5
24825	CRAFTS ALAN L ATTY	656-3515+5
	DARLING SCOTT ATTY	656-3515+5
	FALSETTI A A ATTY FALSETTI CRAFTS	656-3515+5 656-3515+5
	FARMERS INS AGENT	653-9494+5
	FEMININE NAILS MEDOF ROBT G ATTY	924-2050+5 656-3515+5
	MILLER JAXON E ATTY	656-3515+5
	PALM DAVID	653-9494+5
	PECK JIMMY INS PIONEER CHICKEN 297	653-2182+5 924-2267+5
	PRESTIGE 1 CLEANERS	924-2337+5
	PRITCHARD R E ATTY WEBB THOMAS ATTY	656-3515+5 656-3515+5
24831	WEBB THOMAS ATTY MOSKATELS	656-4439+5
24834	XXXX	00
24845	CLIC PHOTO	653-4598+5
24853	DENTAL ASSOCIATES	924-1988+5
1	MING DYNASTY	924-3131+5
	PIZZA PLAYHOUSE PLUMB JEWELRY	653-3121+5 653-7333+5
	RAMKO TECH SRV INC	924-2188+5
	RIVESD MEDICAL CLNC	924-1871+5 924-1871+5
	SUNNYMEAD CENTER VIDEORAMA U S A	924-1071+5
24858	NOONAN THOS	924-2119 +5
24870	PETRULAK JOHN HITCHINS GEO D	653-1625 653-2754 +5
24875	CLOTHES TIME	656-6533+5
llan	COLONNAS COLORS	653-0706+5
	FAMILY AFFAIR HAIR FAYVA SHOES	656-7474 4 653-9891+5
	KIRANS HALLMARK	656-3911+5
	MALE BOX THE	924-1331+5 924-1344+5
	NEW DIMENSIONS OPTICAL OUTLET	656-2341+5
	PET CENTER	653-6650+5
24891	XXXX K MART DSCNT STR	656-4466 4
24899	KEITHLEY M LOVERNE	653-4047
24991	AMER DONUTS	653-0636+5 924-1986+5
	BAH IMPORT AUTO SPL VANS TENNIS SHOES	656-5176+5
24994	MOTTERT BILL	653-1766 7
25011	MIKES AUTO	653-9888+5 653-3879 2

<u>Target Street</u> <u>Cross Street</u> <u>Source</u>
- Haines Criss-Cross Directory

1	E E 1 1535	MILLIAND IN I MANN MANN	Market The Mark
of I	22810	ANNS BEAUTY BASKET	653-2010 6
1	22010	CENTURY 21	653-3189+1
ı			
1		GLATCH LEWIS JR MD	653-1404 0
1		MASCARI ANTHONY D	653-4382
ı		MORENO VLY NEUROPSY	
ľ		SUBBIAH S MD	657-5135+1
ì		SUBBIAH S MD	653-2195+1
ı		THOMAS TRACY A	653-1404
ŀ	22862	COUNTRY LIQUOR CO	653-2211
ŀ		MARKS GIFFIN WTR	656-1666+
ı	22876	CENTENNIAL REALTY	653-7559
ı	5 3810	CRITERION INS CO	653-1131
ı		LEISURE PHTOGRPHY	653-7817+
ŀ		MASTER ANTENNA	656-2157+
ı	22920	ALICE ANNS DCRTNG	653-9773+
ı	22020	ARMSTRONG SAM RLTY	653-2104
ı			少位国位 市场工作 经
۱		CRITERION INS	653-1131+
ı		GEICO FNCL SRV INS	653-1131+
-		GEICO&AFFILIATES	653-1131+
1		GLEN INS AGCY	653-1130+
۱		GOVERNMENT EMPLYS	653-1130+
ı		GOVERNMENT EMPLYS I	653-1131+
١		JOES ITALIAN RSTRNT	653-3093
١		MOONWIND FLORAL	653-8727+
ŀ	1 1 1	VIS KEY TO BEAUTY	653-3783
1	22940	ACADEMY LIFE INS	656-1374+
ı		N C O A SERVICE CTR	653-3135
ł	22960	SC MORENO VLY MEDIA	653-9503+
î	22990	ECONOMY OIL	653-9919+
ł	22000	ECONOMY OIL CO	653-3191
ı	22020	VALLEY NATL BANK	653-1101 6
1	23020		
	23580	XXXX	00
-			
	23580	MOTEL 6	00 653-2131
	23580	XXXX MOTEL 6 ZIP CODE 9238	00 653-2131
	23580	MOTEL 6	00 653-2131
	23580	XXXX MOTEL 6 ZIP CODE 9238	00 653-2131
	23580	XXXX MOTEL 6 ZIP CODE 9238	00 653-2131
	23580 23581	ZIP CODE 9238 SUNNYMEAD	00 653-2131
	23580 23581 24491 24774	ZIP CODE 9238 SUNNYMEAD 7 ELEVEN FD 20402 HARTER MARGIE F	00 653-2131 88 653-3032+
	23580 23581 24491 24774 24786	ZIP CODE 9238 SUNNYMEAD 7 ELEVEN FD 20402 HARTER MARGIE F RIDGE B J	00 653-2131 88 653-3032+ 653-1610
	23580 23581 24491 24774 24786 24798	ZIP CODE 9238 SUNNYMEAD 7 ELEVEN FD 20402 HARTER MARGIE F RIDGE B J XXXX	00 653-2131 88 653-3032+ 653-1610 653-2035 00
	23580 23581 24491 24774 24786 24798 24810	ZIP CODE 9238 SUNNYMEAD 7 ELEVEN FD 20402 HARTER MARGIE F RIDGE B J XXXX XXXX	00 653-2131 88 653-3032+ 653-1610 653-2035 00
	23580 23581 24491 24774 24786 24798 24810 24822	ZIP CODE 9238 SUNNYMEAD 7 ELEVEN FD 20402 HARTER MARGIE F RIDGE B J XXXX XXXX RODRIGUEZ DAVID L	653-2131 653-2131 653-3032+ 653-1610 653-2035 00 00 653-1910
	24491 24774 24786 24798 24810 24822 24834	ZIP CODE 9238 SUNNYMEAD 7 ELEVEN FD 20402 HARTER MARGIE F RIDGE B J XXXX XXXX RODRIGUEZ DAVID L XXXX	653-2131 653-2131 653-3032+ 653-1610 653-2035 00 00 653-1910 00
	24491 24774 24786 24798 24810 24822 24834 24846	ZIP CODE 9238 SUNNYMEAD 7 ELEVEN FD 20402 HARTER MARGIE F RIDGE B J XXXX XXXX RODRIGUEZ DAVID L XXXX SHAMHART HAZEL	653-2131 653-2131 653-3032+ 653-1610 653-2035 00 00 653-1910 00 653-3206
	24491 24774 24786 24798 24810 24822 24834 24846 24858	ZIP CODE 9238 SUNNYMEAD 7 ELEVEN FD 20402 HARTER MARGIE F RIDGE B J XXXX RODRIGUEZ DAVID L XXXX SHAMHART HAZEL PETRULAK JOHN	653-2131 653-2131 653-3032+ 653-1610 653-2035 00 00 653-1910 00 653-3206 653-1625
	24491 24774 24786 24798 24810 24822 24834 24846 24858 24870	ZIP CODE 9238 SUNNYMEAD 7 ELEVEN FD 20402 HARTER MARGIE F RIDGE B J XXXX XXXX RODRIGUEZ DAVID L XXXX SHAMHART HAZEL PETRULAK JOHN XXXX	653-2131 653-2131 653-3032+ 653-1610 653-2035 00 653-1910 00 653-3206 653-1625 00
	24491 24774 24786 24798 24810 24822 24834 24846 24858 24870 24891	ZIP CODE 9238 SUNNYMEAD 7 ELEVEN FD 20402 HARTER MARGIE F RIDGE B J XXXX RODRIGUEZ DAVID L XXXX SHAMHART HAZEL PETRULAK JOHN XXXX BANTA J B	653-2131 653-2131 653-3032+ 653-1610 653-2035 00 00 653-1910 00 653-3206 653-1625 00 653-1445
	24491 24774 24786 24798 24810 24822 24834 24846 24858 24870 24891 24910	ZIP CODE 9238 SUNNYMEAD 7 ELEVEN FD 20402 HARTER MARGIE F RIDGE B J XXXX RODRIGUEZ DAVID L XXXX SHAMHART HAZEL PETRULAK JOHN XXXX BANTA J B KEITHLEY M LOVERNE	653-2131 653-2131 653-3032+ 653-1610 653-2035 00 00 653-1910 00 653-3206 653-1625 00 653-1445 653-4047
	24491 24774 24786 24798 24810 24822 24834 24846 24858 24870 24891 24910 24994	ZIP CODE 9238 SUNNYMEAD 7 ELEVEN FD 20402 HARTER MARGIE F RIDGE B J XXXX RODRIGUEZ DAVID L XXXX SHAMHART HAZEL PETRULAK JOHN XXXX BANTA J B KEITHLEY M LOVERNE MOTTERT BILL	653-2131 653-2131 653-2131 653-3032+ 653-1610 653-2035 00 00 653-1910 00 653-3206 653-1625 00 653-1445 653-4047 653-1766
	24491 24774 24786 24798 24810 24822 24834 24846 24858 24870 24891 24910	ZIP CODE 9238 SUNNYMEAD 7 ELEVEN FD 20402 HARTER MARGIE F RIDGE B J XXXX RODRIGUEZ DAVID L XXXX SHAMHART HAZEL PETRULAK JOHN XXXX BANTA J B KEITHLEY M LOVERNE MOTTERT BILL MORENO SHELL	653-2131 653-2131 653-2131 653-3032+ 653-1610 653-2035 00 00 653-1910 00 653-3206 653-1625 00 653-1445 653-4047 653-1766 653-3400
	24491 24774 24786 24798 24810 24822 24834 24846 24858 24870 24891 24910 24994	ZIP CODE 9238 SUNNYMEAD 7 ELEVEN FD 20402 HARTER MARGIE F RIDGE B J XXXX RODRIGUEZ DAVID L XXXX SHAMHART HAZEL PETRULAK JOHN XXXX BANTA J B KEITHLEY M LOVERNE MOTTERT BILL MORENO SHELL R&J AUTOMOTIVE	653-2131 653-2131 653-2131 653-3032+ 653-1610 653-2035 00 00 653-1910 00 653-3206 653-1625 00 653-1445 653-1445 653-1766 653-3400 653-3788
	24491 24774 24786 24798 24810 24822 24834 24846 24858 24870 24891 24910 24994	ZIP CODE 9238 SUNNYMEAD 7 ELEVEN FD 20402 HARTER MARGIE F RIDGE B J XXXX RODRIGUEZ DAVID L XXXX SHAMHART HAZEL PETRULAK JOHN XXXX BANTA J B KEITHLEY M LOVERNE MOTTERT BILL MORENO SHELL	653-2131 653-2131 653-2131 653-3032+ 653-1610 653-2035 00 00 653-1910 00 653-3206 653-1625 00 653-1445 653-4047 653-1766 653-3400 653-8788 00
	24491 24774 24786 24798 24810 24822 24834 24846 24858 24870 24891 24910 24994 25011	ZIP CODE 9238 SUNNYMEAD 7 ELEVEN FD 20402 HARTER MARGIE F RIDGE B J XXXX RODRIGUEZ DAVID L XXXX SHAMHART HAZEL PETRULAK JOHN XXXX BANTA J B KEITHLEY M LOVERNE MOTTERT BILL MORENO SHELL R&J AUTOMOTIVE XXXX MUDGE D	653-2131 653-2131 653-2131 653-3032+ 653-1610 653-2035 00 00 653-1910 00 653-3206 653-1625 00 653-1445 653-1445 653-1766 653-3400 653-3788
	24491 24774 24786 24798 24810 24822 24834 24846 24858 24870 24891 24910 24994 25011	ZIP CODE 9238 SUNNYMEAD 7 ELEVEN FD 20402 HARTER MARGIE F RIDGE B J XXXX RODRIGUEZ DAVID L XXXX SHAMHART HAZEL PETRULAK JOHN XXXX BANTA J B KEITHLEY M LOVERNE MOTTERT BILL MORENO SHELL R&J AUTOMOTIVE XXXX	653-2131 653-2131 653-2131 653-3032+ 653-1610 653-2035 00 00 653-1910 00 653-3206 653-1625 00 653-1445 653-4047 653-1766 653-3400 653-8788 00
	24491 24774 24786 24798 24810 24822 24834 24846 24858 24870 24891 24910 24994 25011	ZIP CODE 9238 SUNNYMEAD 7 ELEVEN FD 20402 HARTER MARGIE F RIDGE B J XXXX RODRIGUEZ DAVID L XXXX SHAMHART HAZEL PETRULAK JOHN XXXX BANTA J B KEITHLEY M LOVERNE MOTTERT BILL MORENO SHELL R&J AUTOMOTIVE XXXX MUDGE D	653-2131 653-2131 653-2131 653-3032+ 653-1610 653-2035 00 653-2035 00 653-1910 00 653-3206 653-1625 00 653-1445 653-1445 653-1445 653-1766 653-3400 653-8788 00 653-0307

<u>Target Street</u> <u>Cross Street</u>

<u>Source</u>

Haines Criss-Cross Directory

22810	CRITE	RION INS	CO 6	53-1131 4
	G E I	C DEAFF	ILIATE6	53-1131+5
	GOVER	NMENT EM	PS INS6	53-1131+5
	GOVER	NMNT EMP	LYE COS	53-1131 4
	*HOUSE	OF SAL	6	53-2010 4
A	MASCA	RI ANTHO	NY D 6	53-4332
22862	PODIES	LIQUOR	6	53-2211
				53-3135+5
22920	ARMST	RONG SAM	RLTY 6	53-2104 4
	DINNE	R DELIGH	T 6	53-2182 4
	HENDR	ICK RANC	HES 6	53-1145+5
		ESCROWS		53-3105 4

Target Street Cross Street

<u>Source</u>

Haines Criss-Cross Directory

```
ALESSANDRO BLVD
                       92508 CONT ..
     *SOUTHERN CAL
                          653-1145+5
                    FINCL
     *TOWN & COUNTRY
                          653-3144
                     BBQUE653-3315+5
     *WRIGHTS PLACE
                          00
22940
       XXXX
                          653-5009+5
22960*CAL PIZZA
                          653-8205 4
      HAYES R D
                          653-8200+5
22990 STOKKE ROBT
                          653-8200+5
     *STOKKES
              GULF
                          653-2131
23580*MOTEL
      ZIP CODE 92388 SUNNYMEAD
                          653-1610
24774 HARTER MARGIE
                          00
24798 XXXX
                          653-6098+5
24810 WILSON F
24822
                          653-5631
      RIDGE JAS
24834 XXXX
                          00
24846 SHAMHART HAZEL
                          653-3206
                          653-1625
24858 PETRULAK
                NHOL
24870 CLARK
            LARRY
                          653-6656+5
                          653-1445
24891
      BANTA
24910 KEITHLEY M LOVERNE
                          653-4047+5
                          653-1766
      MOTTERT
              BILL
25011*MORENO SHELL
                          653-9917
       XXXX
                          00
25021*SUNNYMEAD TAVERN
                          653-9942
25023*CROSSROADS LAUNDRMT653-9813
                          653-8240
```

Topo Sheet Key

This EDR Topo Map Report is based upon the following USGS topographic map sheets.

1901 Source Sheets



Riverside 1901 15-minute, 62500

1942 Source Sheets



Perris 1942 15-minute, 62500 Aerial Photo Revised 1939



Riverside 1942 15-minute, 62500 Aerial Photo Revised 1939

1943 Source Sheets



PERRIS 1943 15-minute, 62500

1947 Source Sheets



RIVERSIDE 1947 15-minute, 50000

Topo Sheet Key

This EDR Topo Map Report is based upon the following USGS topographic map sheets.

1953 Source Sheets



Sunnymead 1953 7.5-minute, 24000 Aerial Photo Revised 1951



Riverside East 1953 7.5-minute, 24000 Aerial Photo Revised 1951

1967 Source Sheets



Riverside East 1967 7.5-minute, 24000 Aerial Photo Revised 1966



Sunnymead 1967 7.5-minute, 24000 Aerial Photo Revised 1966

1973 Source Sheets



Sunnymead 1973 7.5-minute, 24000 Aerial Photo Revised 1973

1980 Source Sheets



Sunnymead 1980 7.5-minute, 24000 Aerial Photo Revised 1978



Riverside East 1980 7.5-minute, 24000 Aerial Photo Revised 1978

Topo Sheet Key

This EDR Topo Map Report is based upon the following USGS topographic map sheets.

2012 Source Sheets

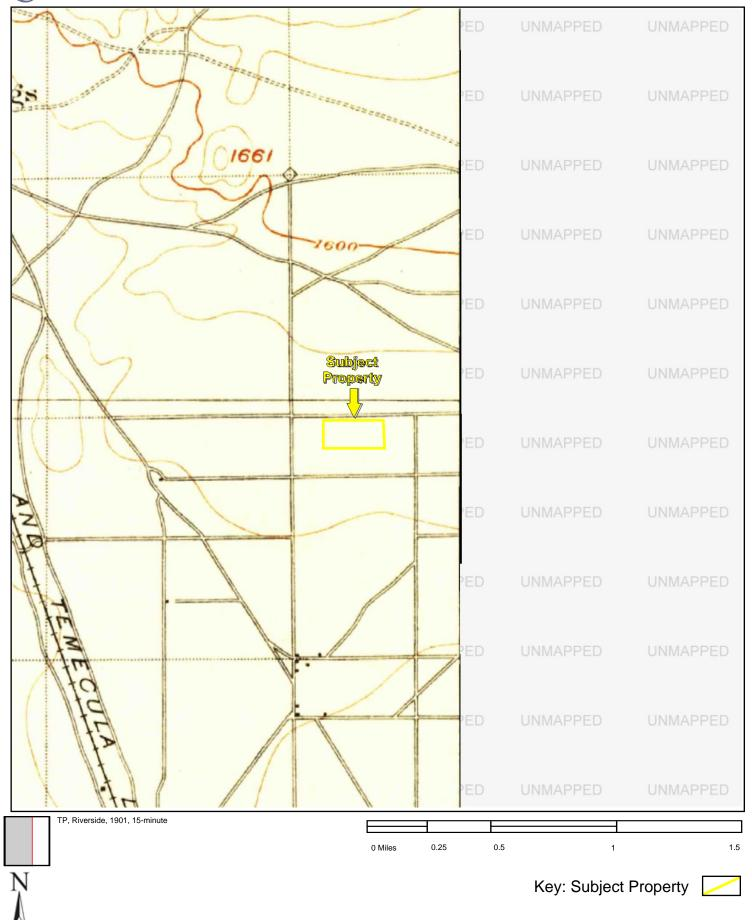


Riverside East 2012 7.5-minute, 24000



Sunnymead 2012 7.5-minute, 24000

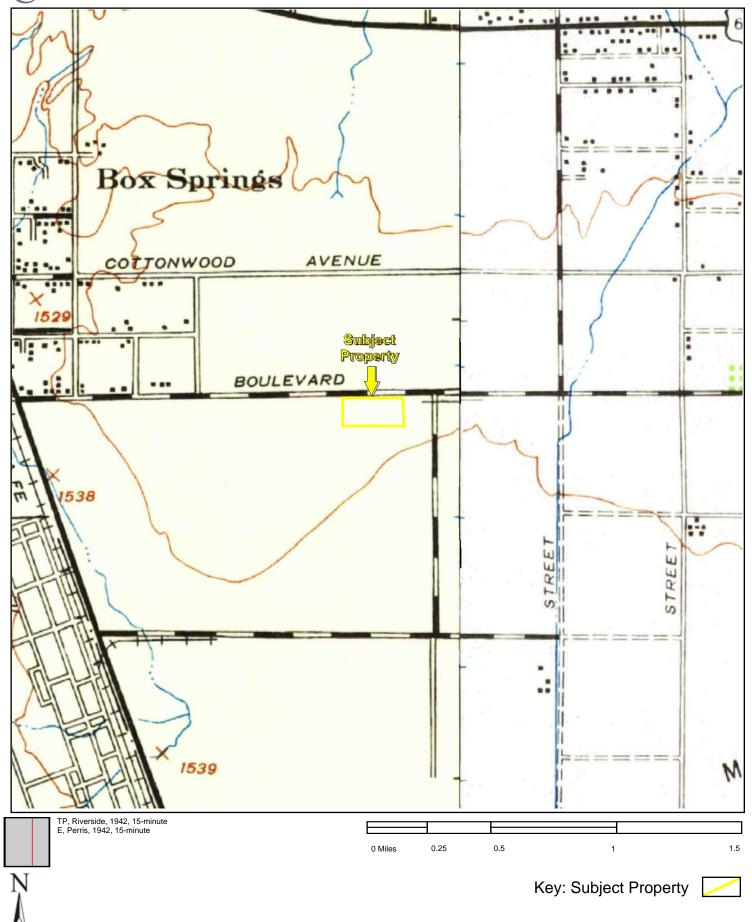








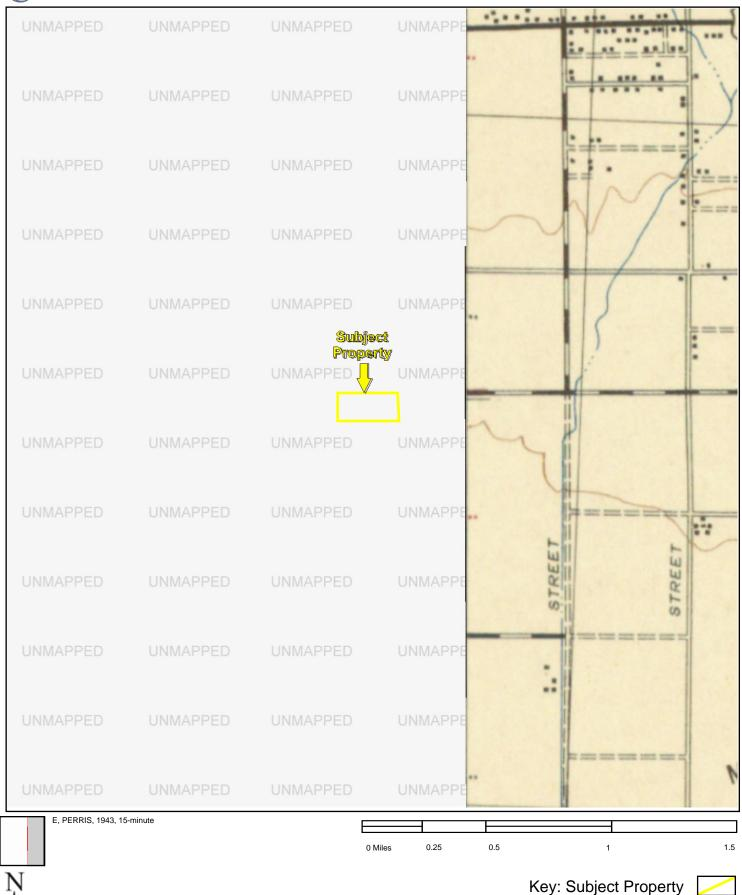






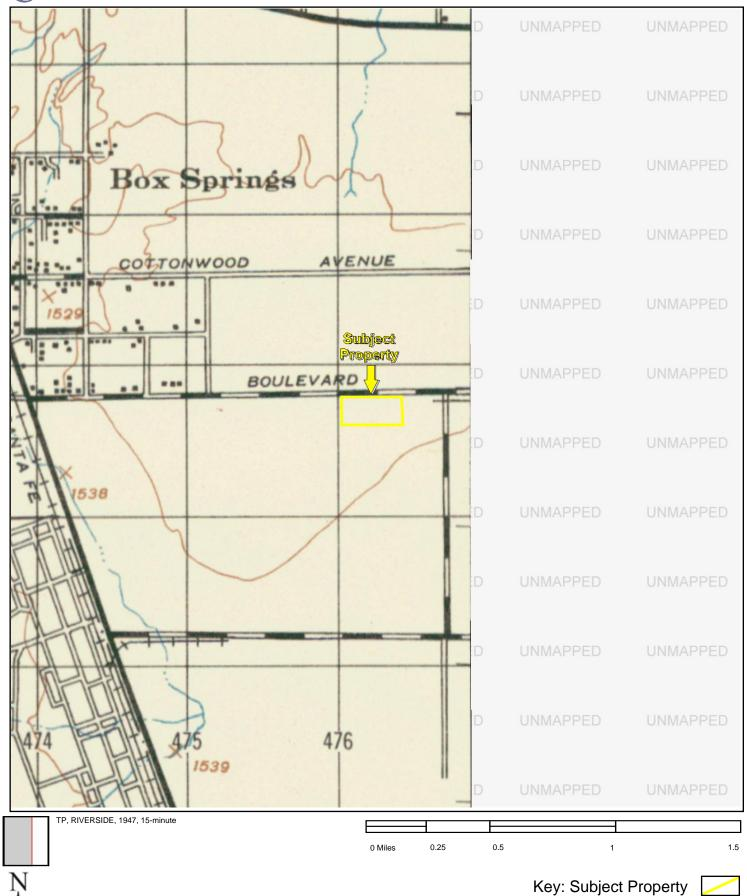






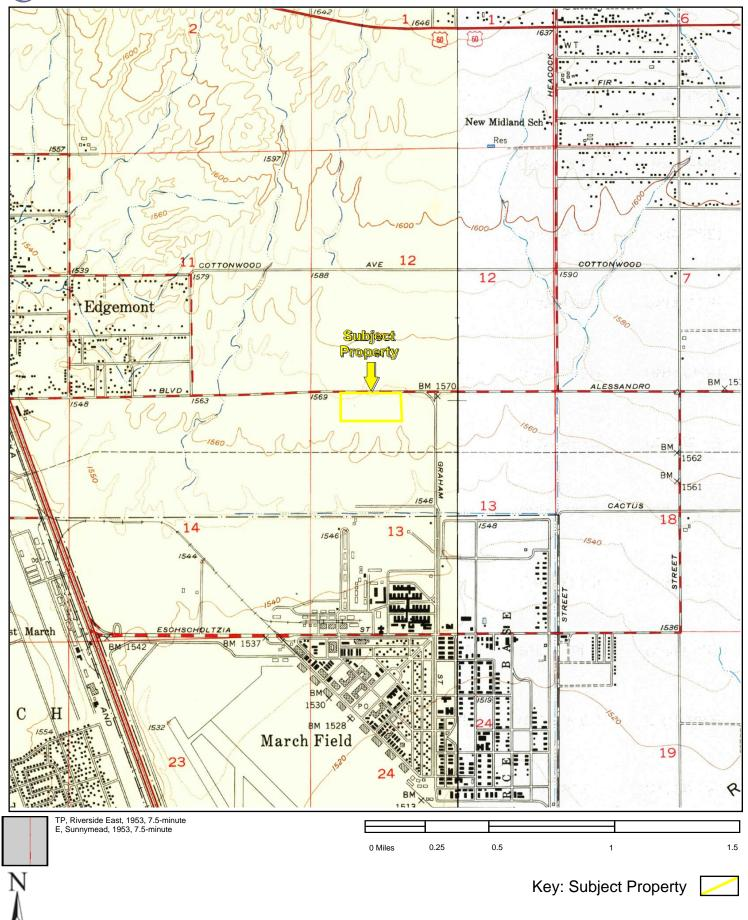








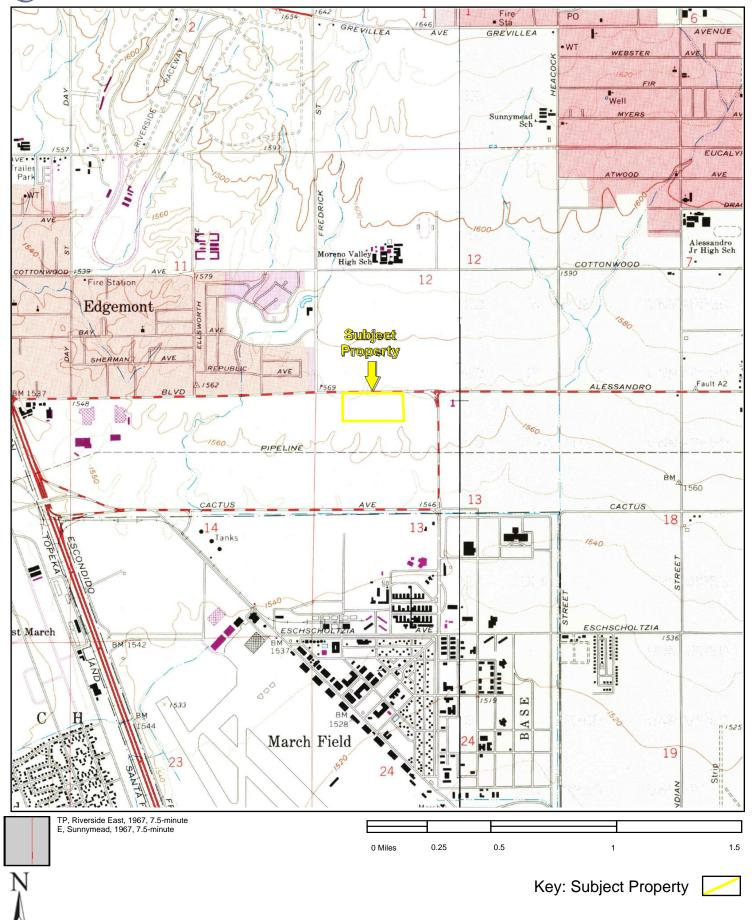






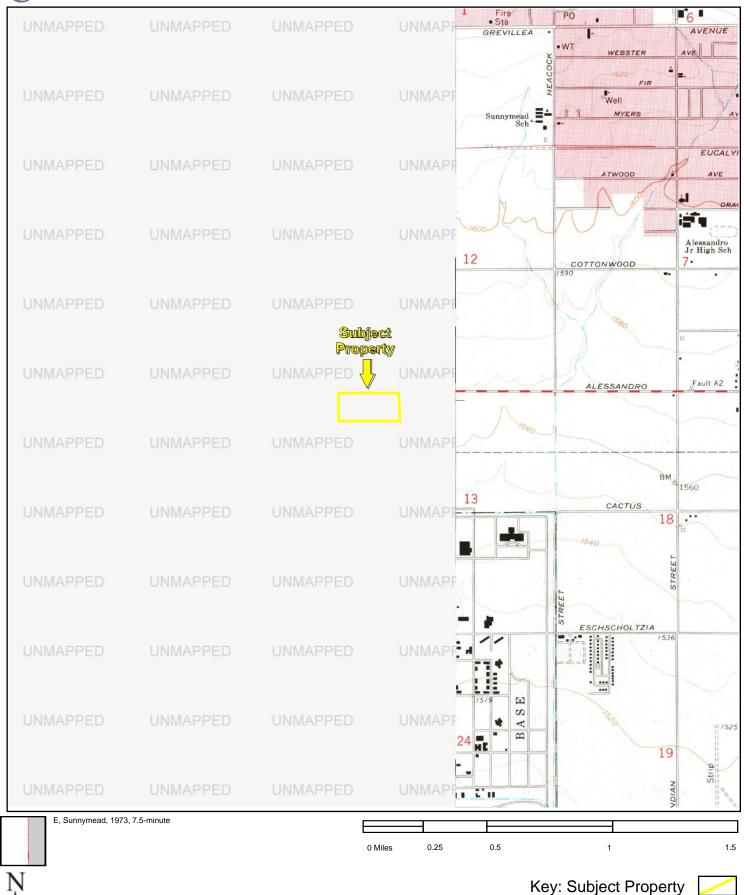






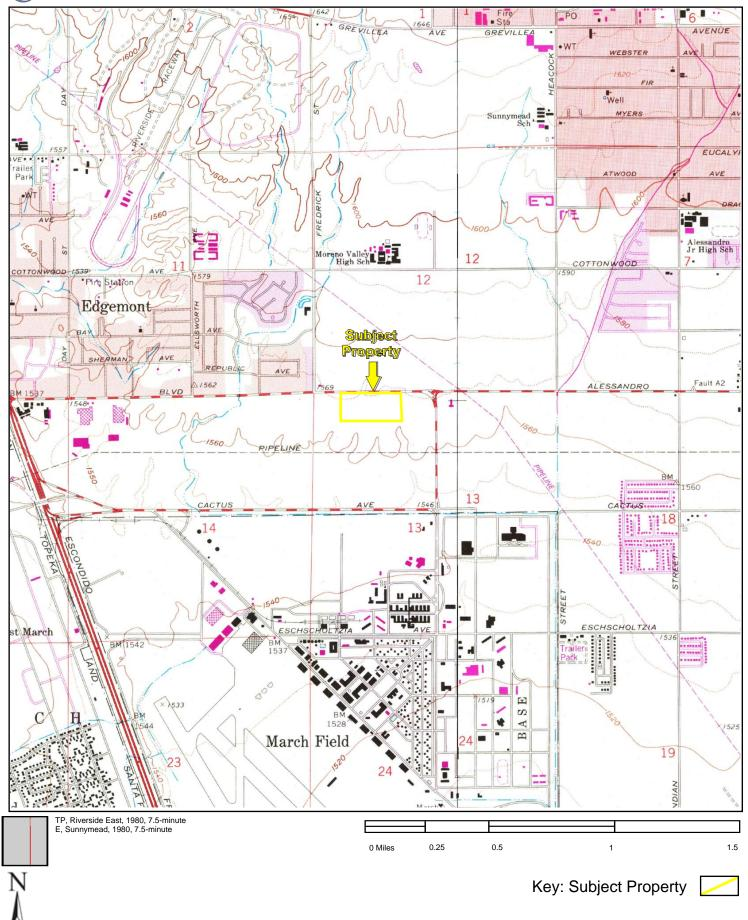








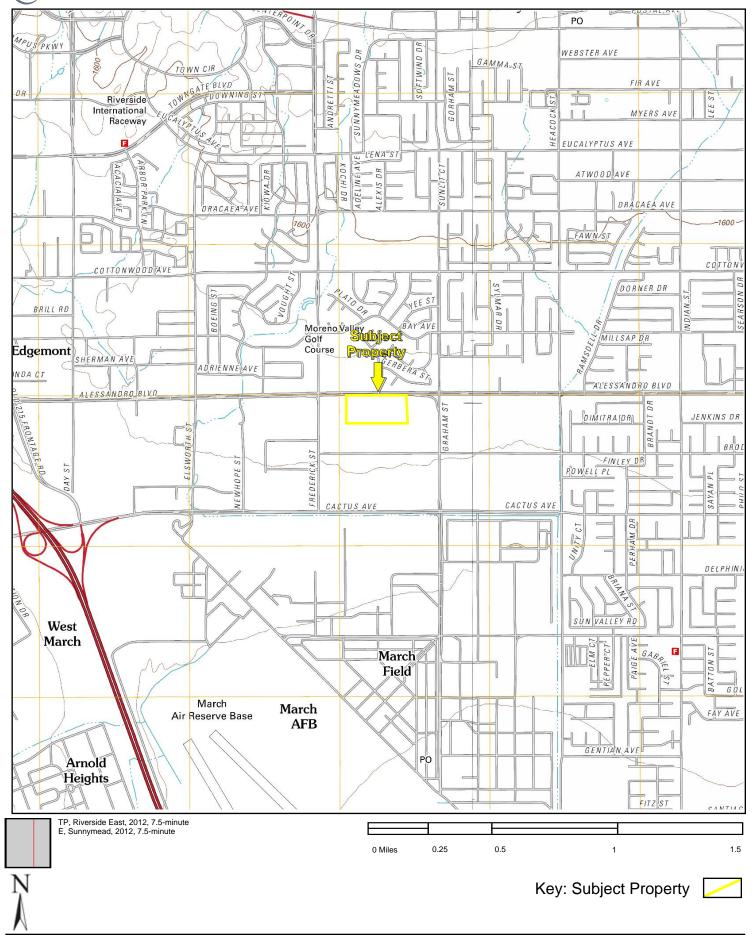
















ALTA Commitment for Title Insurance

ISSUED BY

First American Title Insurance Company

File No: NCS-988766-SA1

COMMITMENT FOR TITLE INSURANCE Issued By

FIRST AMERICAN TITLE INSURANCE COMPANY

NOTICE

IMPORTANT-READ CAREFULLY: THIS COMMITMENT IS AN OFFER TO ISSUE ONE OR MORE TITLE INSURANCE POLICIES. ALL CLAIMS OR REMEDIES SOUGHT AGAINST THE COMPANY INVOLVING THE CONTENT OF THIS COMMITMENT OR THE POLICY MUST BE BASED SOLELY IN CONTRACT.

THIS COMMITMENT IS NOT AN ABSTRACT OF TITLE, REPORT OF THE CONDITION OF TITLE, LEGAL OPINION, OPINION OF TITLE, OR OTHER REPRESENTATION OF THE STATUS OF TITLE. THE PROCEDURES USED BY THE COMPANY TO DETERMINE INSURABILITY OF THE TITLE, INCLUDING ANY SEARCH AND EXAMINATION, ARE PROPRIETARY TO THE COMPANY, WERE PERFORMED SOLELY FOR THE BENEFIT OF THE COMPANY, AND CREATE NO EXTRACONTRACTUAL LIABILITY TO ANY PERSON, INCLUDING A PROPOSED INSURED.

THE COMPANY'S OBLIGATION UNDER THIS COMMITMENT IS TO ISSUE A POLICY TO A PROPOSED INSURED IDENTIFIED IN SCHEDULE A IN ACCORDANCE WITH THE TERMS AND PROVISIONS OF THIS COMMITMENT. THE COMPANY HAS NO LIABILITY OR OBLIGATION INVOLVING THE CONTENT OF THIS COMMITMENT TO ANY OTHER PERSON.

COMMITMENT TO ISSUE POLICY

Subject to the Notice; Schedule B, Part I-Requirements; Schedule B, Part II-Exceptions; and the Commitment Conditions, *First American Title Insurance Company*, a Nebraska Corporation (the "Company"), commits to issue the Policy according to the terms and provisions of this Commitment. This Commitment is effective as of the Commitment Date shown in Schedule A for each Policy described in Schedule A, only when the Company has entered in Schedule A both the specified dollar amount as the Proposed Policy Amount and the name of the Proposed Insured.

If all of the Schedule B, Part I-Requirements have not been met within six months after the Commitment Date, this Commitment terminates and the Company's liability and obligation end.

First American Title Insurance Company

Dennis J. Gilmore

President

Jeffrey S. Robinson Secretary

If this jacket was created electronically, it constitutes an original document.

This page is only a part of a 2016 ALTA® Commitment for Title Insurance issued by First American Title Insurance Company. This Commitment is not valid without the Notice; the Commitment to Issue Policy; the Commitment Conditions; Schedule B, Part I-Requirements; Schedule B, Part II-Exceptions.

Copyright 2006-2016 American Land Title Association. All rights reserved.

The use of this Form (or any derivative thereof) is restricted to ALTA licensees and ALTA members in good standing as of the date of use. All other uses are prohibited. Reprinted under license from the American Land Title Association.

Form 50003700 (8-23-18) Page 1 of 13 ALTA Commitment for Title Insurance (8-1-16)
California

COMMITMENT CONDITIONS

1. DEFINITIONS

- (a) "Knowledge" or "Known": Actual or imputed knowledge, but not constructive notice imparted by the Public Records.
- (b) "Land": The land described in Schedule A and affixed improvements that by law constitute real property. The term "Land" does not include any property beyond the lines of the area described in Schedule A, nor any right, title, interest, estate, or easement in abutting streets, roads, avenues, alleys, lanes, ways, or waterways, but this does not modify or limit the extent that a right of access to and from the Land is to be insured by the Policy.
- (c) "Mortgage": A mortgage, deed of trust, or other security instrument, including one evidenced by electronic means authorized by law.
- (d) "Policy": Each contract of title insurance, in a form adopted by the American Land Title Association, issued or to be issued by the Company pursuant to this Commitment.
- (e) "Proposed Insured": Each person identified in Schedule A as the Proposed Insured of each Policy to be issued pursuant to this Commitment.
- (f) "Proposed Policy Amount": Each dollar amount specified in Schedule A as the Proposed Policy Amount of each Policy to be issued pursuant to this Commitment.
- (g) "Public Records": Records established under state statutes at the Commitment Date for the purpose of imparting constructive notice of matters relating to real property to purchasers for value and without Knowledge.
- (h) "Title": The estate or interest described in Schedule A.
- 2. If all of the Schedule B, Part I—Requirements have not been met within the time period specified in the Commitment to Issue Policy, this Commitment terminates and the Company's liability and obligation end.
- 3. The Company's liability and obligation is limited by and this Commitment is not valid without:
 - (a) the Notice;
 - (b) the Commitment to Issue Policy;
 - (c) the Commitment Conditions;
 - (d) Schedule A;
 - (e) Schedule B, Part I—Requirements; and
 - (f) Schedule B, Part II—Exceptions.

4. COMPANY'S RIGHT TO AMEND

The Company may amend this Commitment at any time. If the Company amends this Commitment to add a defect, lien, encumbrance, adverse claim, or other matter recorded in the Public Records prior to the Commitment Date, any liability of the Company is limited by Commitment Condition 5. The Company shall not be liable for any other amendment to this Commitment.

5. LIMITATIONS OF LIABILITY

- (a) The Company's liability under Commitment Condition 4 is limited to the Proposed Insured's actual expense incurred in the interval between the Company's delivery to the Proposed Insured of the Commitment and the delivery of the amended Commitment, resulting from the Proposed Insured's good faith reliance to:
 - (i) comply with the Schedule B, Part I—Requirements;
 - (ii) eliminate, with the Company's written consent, any Schedule B, Part II—Exceptions; or
 - (iii) acquire the Title or create the Mortgage covered by this Commitment.
- (b) The Company shall not be liable under Commitment Condition 5(a) if the Proposed Insured requested the amendment or had Knowledge of the matter and did not notify the Company about it in writing.
- (c) The Company will only have liability under Commitment Condition 4 if the Proposed Insured would not have incurred the expense had the Commitment included the added matter when the Commitment was first delivered to the Proposed Insured.
- (d) The Company's liability shall not exceed the lesser of the Proposed Insured's actual expense incurred in good faith and described in Commitment Conditions 5(a)(i) through 5(a)(iii) or the Proposed Policy Amount.
- (e) The Company shall not be liable for the content of the Transaction Identification Data, if any.
- (f) In no event shall the Company be obligated to issue the Policy referred to in this Commitment unless all of the Schedule B, Part I—Requirements have been met to the satisfaction of the Company.
- (g) In any event, the Company's liability is limited by the terms and provisions of the Policy.

This page is only a part of a 2016 ALTA® Commitment for Title Insurance issued by First American Title Insurance Company. This Commitment is not valid without the Notice; the Commitment to Issue Policy; the Commitment Conditions; Schedule B, Part I-Requirements; Schedule B, Part II-Exceptions.

Copyright 2006-2016 American Land Title Association. All rights reserved.

Form 50003700 (8-23-18)	Page 2 of 13	ALTA Commitment for Title Insurance (8-1-16)
		California

6. LIABILITY OF THE COMPANY MUST BE BASED ON THIS COMMITMENT

- (a) Only a Proposed Insured identified in Schedule A, and no other person, may make a claim under this Commitment.
- (b) Any claim must be based in contract and must be restricted solely to the terms and provisions of this Commitment.
- (c) Until the Policy is issued, this Commitment, as last revised, is the exclusive and entire agreement between the parties with respect to the subject matter of this Commitment and supersedes all prior commitment negotiations, representations, and proposals of any kind, whether written or oral, express or implied, relating to the subject matter of this Commitment.
- (d) The deletion or modification of any Schedule B, Part II—Exception does not constitute an agreement or obligation to provide coverage beyond the terms and provisions of this Commitment or the Policy.
- (e) Any amendment or endorsement to this Commitment must be in writing and authenticated by a person authorized by the Company.
- (f) When the Policy is issued, all liability and obligation under this Commitment will end and the Company's only liability will be under the Policy.

7. IF THIS COMMITMENT HAS BEEN ISSUED BY AN ISSUING AGENT

The issuing agent is the Company's agent only for the limited purpose of issuing title insurance commitments and policies. The issuing agent is not the Company's agent for the purpose of providing closing or settlement services.

8. PRO-FORMA POLICY

The Company may provide, at the request of a Proposed Insured, a pro-forma policy illustrating the coverage that the Company may provide. A pro-forma policy neither reflects the status of Title at the time that the pro-forma policy is delivered to a Proposed Insured, nor is it a commitment to insure.

9. ARBITRATION

Arbitration provision intentionally removed.

This page is only a part of a 2016 ALTA® Commitment for Title Insurance issued by First American Title Insurance Company. This Commitment is not valid without the Notice; the Commitment to Issue Policy; the Commitment Conditions; Schedule A; Schedule B, Part I-Requirements; Schedule B, Part II-Exceptions.

Copyright 2006-2016 American Land Title Association. All rights reserved.

Form 50003700 (8-23-18)	Page 3 of 13	ALTA Commitment for Title Insurance (8-1-16)
		California

Schedule A

ALTA Commitment for Title Insurance

ISSUED BY

First American Title Insurance Company

File No: NCS-988766-SA1

Transaction Identification Data for reference only:

Issuing Agent: First American Title Insurance Company National Issuing Office: 3281 E Guasti Road, Suite 440, Ontario,

CA 91761

Commercial Services

Commitment No.: NCS-988766-SA1

Issuing Office File No.: NCS-988766-SA1

Property Address: APN: 297-170-002, and 297-170-003, Moreno Escrow Officer/Assistant: Daniel Bell/Steven Sinohui

Valley, CA

Revision No.:

Phone: (949)885-2448/(949)885-2469

Email: dbell@firstam.com/ssinohui@firstam.com Title Officer/Assistant: Greg Franke/Erin West

Phone: (909)510-6200/(909)510-6215

Email: gfranke@firstam.com/ewest@firstam.com

SCHEDULE A

Commitment Date: November 01, 2019 at 8:00 AM 1.

2. Policy to be issued:

(a) ≥ 2006 ALTA® Standard Owner Policy

Proposed Insured: Compass Danbe Real Estate Partners, LLC, a Delaware limited liability

company, and/or Assignee

Proposed Policy Amount: \$7,710,120.00

(b) ≥ 2006 ALTA® Extended Loan Policy

Proposed Insured: To Be Determined

Proposed Policy Amount: \$ To Be Determined

(c) □ 2006 ALTA® Policy

Proposed Insured:

Proposed Policy Amount: \$

3. The estate or interest in the Land described or referred to in this Commitment is

FEE

4. The Title is, at the Commitment Date, vested in:

Moreno Valley Centerpointe LLC

5. The Land is described as follows:

See Exhibit "A" attached hereto and made a part hereof

This page is only a part of a 2016 ALTA® Commitment for Title Insurance issued by First American Title Insurance Company. This Commitment is not valid without the Notice; the Commitment to Issue Policy; the Commitment Conditions; Schedule A; Schedule B, Part I-Requirements; Schedule B, Part II-Exceptions.

Copyright 2006-2016 American Land Title Association. All rights reserved.

The use of this Form (or any derivative thereof) is restricted to ALTA licensees and ALTA members in good standing as of the date of use. All other uses are prohibited. Reprinted under license from the American Land Title Association.

Form 50003700 (8-23-18) Page 4 of 13 ALTA Commitment for Title Insurance (8-1-16) California

ALTA Commitment for Title Insurance

ISSUED BY

First American Title Insurance Company

File No: NCS-988766-SA1

Commitment No.: NCS-988766-SA1

SCHEDULE B, PART I

Requirements

All of the following Requirements must be met:

- A. The Proposed Insured must notify the Company in writing of the name of any party not referred to in this Commitment who will obtain an interest in the Land or who will make a loan on the Land. The Company may then make additional Requirements or Exceptions.
- B. Pay the agreed amount for the estate or interest to be insured.
- C. Pay the premiums, fees, and charges for the Policy to the Company.
- D. Documents satisfactory to the Company that convey the Title or create the Mortgage to be insured, or both, must be properly authorized, executed, delivered, and recorded in the Public Records.
- E. Releases(s) or Reconveyance(s) of Item(s): None
- F. Other: None
- G. You must give us the following information:
 - a. Any off record leases, surveys, etc.
 - b. Statement(s) of Identity, all parties.
 - c. Other: None

The following additional requirements, as indicated by "X", must be met:

[X] H. Provide information regarding any off-record matters, which may include, but are not limited to: leases, recent works of improvement, or commitment statements in effect under the Environmental Responsibility Acceptance Act, Civil Code Section 850, et seq.

The Company's Owner's Affidavit form (as provided by the company) must be completed and submitted prior to close in order to satisfy this requirement. This Commitment will then be subject to such further exceptions and/or requirements as may be deemed necessary.

[] I. An ALTA/NSPS survey of recent date, which complies with the current minimum standard detail requirements for ALTA/NSPS land title surveys, must be submitted to the Company for review. This Commitment will then be subject to such further exceptions and/or requirements as may be deemed necessary.

This page is only a part of a 2016 ALTA® Commitment for Title Insurance issued by First American Title Insurance Company. This Commitment is not valid without the Notice; the Commitment to Issue Policy; the Commitment Conditions; Schedule A; Schedule B, Part I-Requirements; Schedule B, Part II-Exceptions.

Copyright 2006-2016 American Land Title Association. All rights reserved.

Form 50003700 (8-23-18)	Page 5 of 13	ALTA Commitment for Title Insurance (8-1-16)
		California

[^]	J.	The following LLC documentation is required from:
		 (i) a copy of the Articles of Organization (ii) a copy of the Operating Agreement, if applicable (iii) a Certificate of Good Standing and/or other evidence of current Authority to Conduct Business within the State (iv) express Company Consent to the current transaction
[]	K.	The following partnership documentation is required:
		(i) a copy of the partnership agreement, including all applicable amendments thereto (ii) a Certificate of Good Standing and/or other evidence of current Authority to Conduct Business within the State (iii) express Partnership Consent to the current transaction
[]	L.	The following corporation documentation is required:
		 (i) a copy of the Articles of Incorporation (ii) a copy of the Bylaws, including all applicable Amendments thereto (iii) a Certificate of Good Standing and/or other evidence of current Authority to Conduct Business within the State (iv) express Corporate Resolution consenting to the current transaction
[X]	M.	Based upon the Company's review of that certain partnership/operating agreement dated Not disclosed for the proposed insured herein, the following requirements must be met: Any further amendments to said agreement must be submitted to the Company, together with an affidavit from one of the general partners or members stating that it is a true copy, that said partnership or limited liability company is in full force and effect, and that there have been no further amendments to the agreement. This Commitment will then be subject to such further requirements as may be deemed necessary.
	N.	A copy of the complete lease, as referenced in Schedule A, #3 herein, together with any amendments and/or assignments thereto, must be submitted to the Company for review, along with an affidavit executed by the present lessee stating that it is a true copy, that the lease is in full force and effect, and that there have been no further amendments to the lease. This Commitment will then be subject to such further requirements as may be deemed necessary.
[X]	0.	Approval from the Company's Underwriting Department must be obtained for issuance of the policy contemplated herein and any endorsements requested thereunder. This Commitment will then be subject to such further requirements as may be required to obtain such approval.
[]	P.	Potential additional requirements, if ALTA Extended coverage is contemplated hereunder, and work on the land has commenced prior to close, some or all of the following requirements, and any other requirements which may be deemed necessary, may need to be met:
[]	Q.	The Company's "Indemnity Agreement I" must be executed by the appropriate parties.

This page is only a part of a 2016 ALTA® Commitment for Title Insurance issued by First American Title Insurance Company. This Commitment is not valid without the Notice; the Commitment to Issue Policy; the Commitment Conditions; Schedule A; Schedule B, Part I-Requirements; Schedule B, Part II-Exceptions.

Copyright 2006-2016 American Land Title Association. All rights reserved.

The use of this Form (or any derivative thereof) is restricted to ALTA licensees and ALTA members in good standing as of the date of use. All other uses are prohibited. Reprinted under license from the American Land Title Association.

Form 50003700 (8-23-18) Page 6 of 13 ALTA Commitment for Title Insurance (8-1-16)
California

[]	R.	Financial statements from the appropriate parties must be submitted to the Company for review.
[]	S.	A copy of the construction contract must be submitted to the Company for review.
[]	T.	An inspection of the Land must be performed by the Company for verification of the phase of construction.
	U.	The Company's "Mechanic's Lien Risk Addendum" form must be completed by a Company employee, based upon information furnished by the appropriate parties involved.

This page is only a part of a 2016 ALTA® Commitment for Title Insurance issued by First American Title Insurance Company. This Commitment is not valid without the Notice; the Commitment to Issue Policy; the Commitment Conditions; Schedule B, Part I-Requirements; Schedule B, Part II-Exceptions.

Copyright 2006-2016 American Land Title Association. All rights reserved.

Ī	Form 50003700 (8-23-18)	Page 7 of 13	ALTA Commitment for Title Insurance (8-1-16) California
			California

Schedule BI & BII (Cont.)

ALTA Commitment for Title Insurance

ISSUED BY

First American Title Insurance Company

File No: NCS-988766-SA1

Commitment No.: NCS-988766-SA1

SCHEDULE B, PART II

Exceptions

THIS COMMITMENT DOES NOT REPUBLISH ANY COVENANT, CONDITION, RESTRICTION, OR LIMITATION CONTAINED IN ANY DOCUMENT REFERRED TO IN THIS COMMITMENT TO THE EXTENT THAT THE SPECIFIC COVENANT, CONDITION, RESTRICTION, OR LIMITATION VIOLATES STATE OR FEDERAL LAW BASED ON RACE, COLOR, RELIGION, SEX, SEXUAL ORIENTATION, GENDER IDENTITY, HANDICAP, FAMILIAL STATUS, OR NATIONAL ORIGIN.

The Policy will not insure against loss or damage resulting from the terms and provisions of any lease or easement identified in Schedule A, and will include the following Exceptions unless cleared to the satisfaction of the Company:

- 1. Any defect, lien, encumbrance, adverse claim, or other matter that appears for the first time in the Public Records or is created, attaches, or is disclosed between the Commitment Date and the date on which all of the Schedule B, Part I-Requirements are met.
- 2. (a) Taxes or assessments that are not shown as existing liens by the records of any taxing authority that levies taxes or assessments on real property or by the Public Records; (b) proceedings by a public agency that may result in taxes or assessments, or notices of such proceedings, whether or not shown by the records of such agency or by the Public Records.
- 3. Any facts, rights, interests, or claims that are not shown by the Public Records but that could be ascertained by an inspection of the Land or that may be asserted by persons in possession of the Land.
- 4. Easements, liens or encumbrances, or claims thereof, not shown by the Public Records.
- 5. Any encroachment, encumbrance, violation, variation, or adverse circumstance affecting the Title that would be disclosed by an accurate and complete land survey of the Land and not shown by the Public Records.
- 6. (a) Unpatented mining claims; (b) reservations or exceptions in patents or in Acts authorizing the issuance thereof; (c) water rights, claims or title to water, whether or not the matters excepted under (a), (b), or (c) are shown by the Public Records.
- 7. General and special taxes and assessments for the fiscal year 2019-2020.

First Installment: \$3,386.96, OPEN

Penalty: \$0.00

Second Installment: \$3,386.96, OPEN

Penalty: \$0.00 Tax Rate Area: \$0.21-332

This page is only a part of a 2016 ALTA® Commitment for Title Insurance issued by First American Title Insurance Company. This Commitment is not valid without the Notice; the Commitment to Issue Policy; the Commitment Conditions; Schedule A; Schedule B, Part I-Requirements; Schedule B, Part II-Exceptions.

Copyright 2006-2016 American Land Title Association. All rights reserved.

Form 50003700 (8-23-18)	Page 8 of 13	ALTA Commitment for Title Insurance (8-1-16)
		California

A. P. No.: 297-170-003-7

(Affects Parcel 1)

8. General and special taxes and assessments for the fiscal year 2019-2020.

First Installment: \$8,689.56, OPEN

Penalty: \$0.00

Second Installment: \$8,689.56, OPEN

Penalty: \$0.00 Tax Rate Area: 021-332 A. P. No.: 297-170-002-6

(Affects Parcel 2)

- 9. The land lies within the boundaries of proposed community facilities District No. 91-1, as disclosed by a map filed August 08, 1991 in Book 33, Page 41 and August 30, 1991 in Book 33, Page 53-61, both of maps of assessment and community facilities districts.
- 10. The land lies within the boundaries of proposed community facilities District No. 4, as disclosed by a map filed September 22, 2005 in <u>Book 64, Page 19</u> of maps of assessment and community facilities districts.
- 11. The lien of supplemental taxes, if any, assessed pursuant to Chapter 3.5 commencing with Section 75 of the California Revenue and Taxation Code.
- 12. Covenants, conditions, restrictions and easements in the document recorded September 24, 1969 as Instrument No. 98071 of Official Records, which provide that a violation thereof shall not defeat or render invalid the lien of any first mortgage or deed of trust made in good faith and for value, but deleting any covenant, condition, or restriction indicating a preference, limitation or discrimination based on race, color, religion, sex, sexual orientation, familial status, disability, handicap, national origin, genetic information, gender, gender identity, gender expression, source of income (as defined in California Government Code § 12955(p)) or ancestry, to the extent such covenants, conditions or restrictions violation 42 U.S.C. § 3604(c) or California Government Code § 12955. Lawful restrictions under state and federal law on the age of occupants in senior housing or housing for older persons shall not be construed as restrictions based on familial status.

(Affects Both Parcels)

Document(s) declaring modifications thereof recorded April 05, 1972 as Instrument No. 44054 of Official Records.

13. Covenants, conditions, restrictions and easements in the document recorded January 07, 1971 as Instrument No. 1391 of Official Records, which provide that a violation thereof shall not defeat or render invalid the lien of any first mortgage or deed of trust made in good faith and for value, but deleting any covenant, condition, or restriction indicating a preference, limitation or discrimination based on race, color, religion, sex, sexual orientation, familial status, disability, handicap, national origin, genetic information, gender, gender identity, gender expression, source of income (as defined in California Government Code § 12955(p)) or ancestry, to the extent such covenants, conditions or restrictions violation 42 U.S.C. § 3604(c) or California Government Code § 12955. Lawful restrictions under state and federal law on the age of occupants in senior housing or housing for older persons shall not be construed as restrictions based on familial status.

This page is only a part of a 2016 ALTA® Commitment for Title Insurance issued by First American Title Insurance Company. This Commitment is not valid without the Notice; the Commitment to Issue Policy; the Commitment Conditions; Schedule A; Schedule B, Part I-Requirements; Schedule B, Part II-Exceptions.

Copyright 2006-2016 American Land Title Association. All rights reserved.

_	
Dana 0 of 13	ALTA Commitment for Title Insurance (8-1-16)
age 5 of 15	ALTA Communication frue insurance (0 1 10)
	C-116 !-
	California
	Page 9 of 13

(Affects Both Parcels)

14. Matters in a document entitled "Drainage Easement Agreement", executed by and between Wilma Pacific Inc. and The Centennial Group Inc., recorded December 02, 1987 as Instrument No. 341821 of Official Records, including but not limited to covenants, conditions, restrictions, easements, assessments, liens and charges.

(Affects Both Parcels)

15. The fact that the land lies within the boundaries of the Moreno Valley Redevelopment Project Area, as disclosed by the document recorded December 29, 1987 as Instrument No. 365197 of Official Records.

(Affects Both Parcels)

16. A document entitled "Resolution No. CPAB-88-2" recorded January 13, 1989 as Instrument No. 12874 of Official Records.

(Affects Both Parcels)

17. The terms, provisions and easement(s) contained in the document entitled "Temporary Declaration of Easement for Acceptance of Drainage Waters" recorded January 22, 2009 as Instrument No. 2009-0029343 of Official Records.

(Affects Both Parcels)

18. An offer of dedication for flood control and drainage and incidental purposes, recorded December 23, 2009 as Instrument No. 2009-0657601 of Official Records. To:

Riverside County Flood Control and Water Conservation District

(Affects Parcel 2)

Said offer was accepted by resolution, a certified copy of which was recorded January 31, 2011 as Instrument No. 2011-0049024, Official Records.

The effect of a document entitled "Quitclaim Deed", recorded January 31, 2011 as Instrument No. 2011-0049025 of Official Records.

Said document was not executed by the correct parties of record.

19. We find no outstanding voluntary liens of record affecting subject property. An inquiry should be made concerning the existence of any unrecorded lien or other indebtedness which could give rise to any security interest in the subject property.

(Affects Both Parcels)

20. Water rights, claims or title to water, whether or not shown by the public records.

(Affects Both Parcels)

This page is only a part of a 2016 ALTA® Commitment for Title Insurance issued by First American Title Insurance Company. This Commitment is not valid without the Notice; the Commitment to Issue Policy; the Commitment Conditions; Schedule A; Schedule B, Part I-Requirements; Schedule B, Part II-Exceptions.

Copyright 2006-2016 American Land Title Association. All rights reserved.

The use of this Form (or any derivative thereof) is restricted to ALTA licensees and ALTA members in good standing as of the date of use. All other uses are prohibited. Reprinted under license from the American Land Title Association.

Page 10 of 13 Form 50003700 (8-23-18) ALTA Commitment for Title Insurance (8-1-16) California

	21.	Rights of pa	rties in possession.	
Thiam		m/v = mant af = 70	O1C ALTAS Committee out for T	ithe Insurance issued by First Assertion Title Insurance Company. This Commitment is not
valid v	page is o without reptions.	the Notice; the C	one alliage Commitment for The Commitment to Issue Policy; the	itle Insurance issued by First American Title Insurance Company. This Commitment is not e Commitment Conditions; Schedule A; Schedule B, Part I-Requirements; Schedule B, Part
Соруг	right 20		rican Land Title Association	
The us	se of thi	s Form (or any d	erivative thereof) is restricted to relicense from the American La	to ALTA licensees and ALTA members in good standing as of the date of use. All other uses and Title Association.
			Page 11 of 13	ALTA Commitment for Title Insurance (8-1-16) California

INFORMATIONAL NOTES

ALERT - CA Senate Bill 2 imposes an additional fee of \$75 up to \$225 at the time of recording on certain transactions effective January 1, 2018. Please contact your First American Title representative for more information on how this may affect your closing.

1. The property covered by this report is vacant land.

(Affects Both Parcels)

2. According to the public records, there has been no conveyance of the land within a period of twenty-four months prior to the date of this report, except as follows:

None

3. This preliminary report/commitment was prepared based upon an application for a policy of title insurance that identified land by street address or assessor's parcel number only. It is the responsibility of the applicant to determine whether the land referred to herein is in fact the land that is to be described in the policy or policies to be issued.

The map attached, if any, may or may not be a survey of the land depicted thereon. First American Title Insurance Company expressly disclaims any liability for loss or damage which may result from reliance on this map except to the extent coverage for such loss or damage is expressly provided by the terms and provisions of this Commitment or the Policy, if any, to which the map is attached.

This page is only a part of a 2016 ALTA® Commitment for Title Insurance issued by First American Title Insurance Company. This Commitment is not valid without the Notice; the Commitment to Issue Policy; the Commitment Conditions; Schedule A; Schedule B, Part I-Requirements; Schedule B, Part II-Exceptions.

Copyright 2006-2016 American Land Title Association. All rights reserved.

The use of this Form (or any derivative thereof) is restricted to ALTA licensees and ALTA members in good standing as of the date of use. All other uses are prohibited. Reprinted under license from the American Land Title Association.

Form 50003700 (8-23-18)

Page 12 of 13

ISSUED BY

First American Title Insurance Company

File No: NCS-988766-SA1

File No.: NCS-988766-SA1

The Land referred to herein below is situated in the City of Moreno Valley, County of Riverside, State of California, and is described as follows:

PARCEL 1:

LOT 2, BLOCK 242 OF MAP NO. 1, BEAR VALLEY AND ALESSANDRO DEVELOPMENT CO., AS SHOWN BY MAP ON FILE IN BOOK 11 PAGE 10 OF MAPS, RECORDS OF SAN BERNARDINO COUNTY, CALIFORNIA;

EXCEPTING THEREFROM THAT PORTION OF ALESSANDRO BOULEVARD AS CONVEYED TO THE COUNTY OF RIVERSIDE BY DOCUMENT RECORDED NOVEMBER 28, 1972 AS INSTRUMENT NO. 157190, OFFICIAL RECORDS.

PARCEL 2:

LOT 3, BLOCK 242 OF MAP NO. 1, BEAR VALLEY AND ALESSANDRO DEVELOPMENT CO., AS SHOWN BY MAP ON FILE IN BOOK 11, PAGE 10 OF MAPS, RECORDS OF SAN BERNARDINO COUNTY, CALIFORNIA;

EXCEPTING THEREFROM THAT PORTION DESCRIBED IN THE DEED TO THE COUNTY OF RIVERSIDE DOCUMENT RECORDED MAY 30, 1972 AS INSTRUMENT NO. 69766, OFFICIAL RECORDS.

For conveyancing purposes only: APN 297-170-003-7 (Affects Parcel 1) and 297-170-002-6 (Affects Parcel 2)

This page is only a part of a 2016 ALTA® Commitment for Title Insurance issued by First American Title Insurance Company. This Commitment is not valid without the Notice; the Commitment to Issue Policy; the Commitment Conditions; Schedule A; Schedule B, Part I-Requirements; Schedule B, Part II-Exceptions.

Copyright 2006-2016 American Land Title Association. All rights reserved.

National Flood Hazard Layer FIRMette

250

500

1,000

1,500






2,000

Legend

SEE FIS REPORT FOR DETAILED LEGEND AND INDEX MAP FOR FIRM PANEL LAYOUT



This map complies with FEMA's standards for the use of digital flood maps if it is not void as described below. The basemap shown complies with FEMA's basemap

accuracy standards

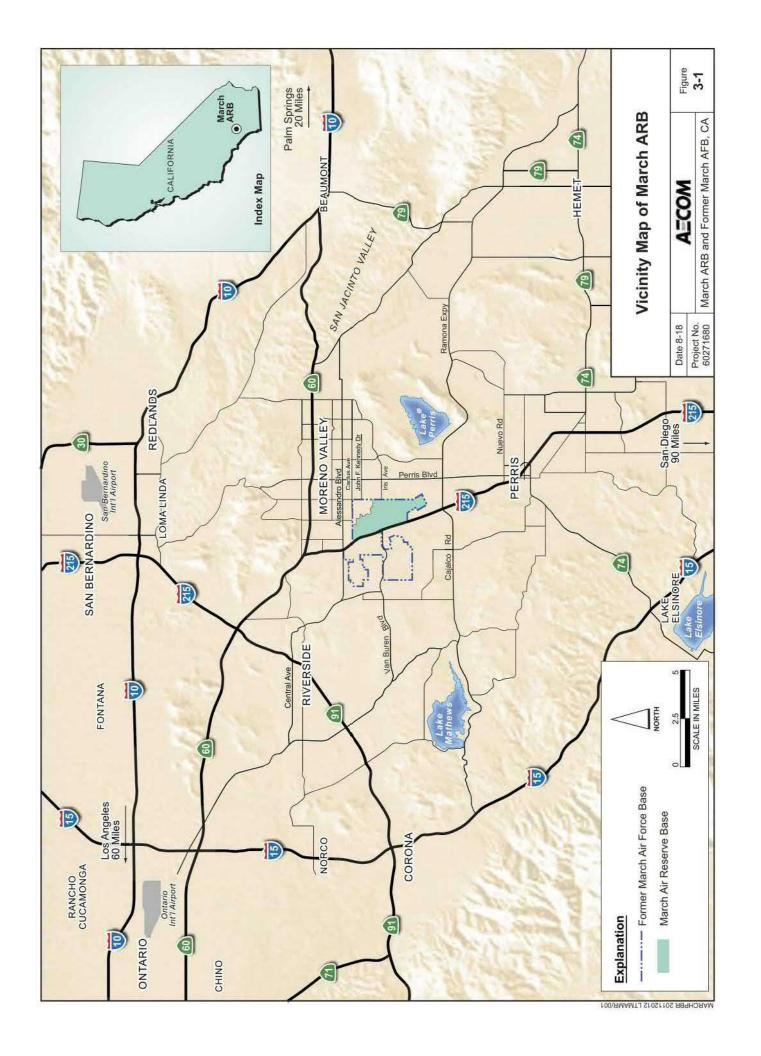
The pin displayed on the map is an approximate

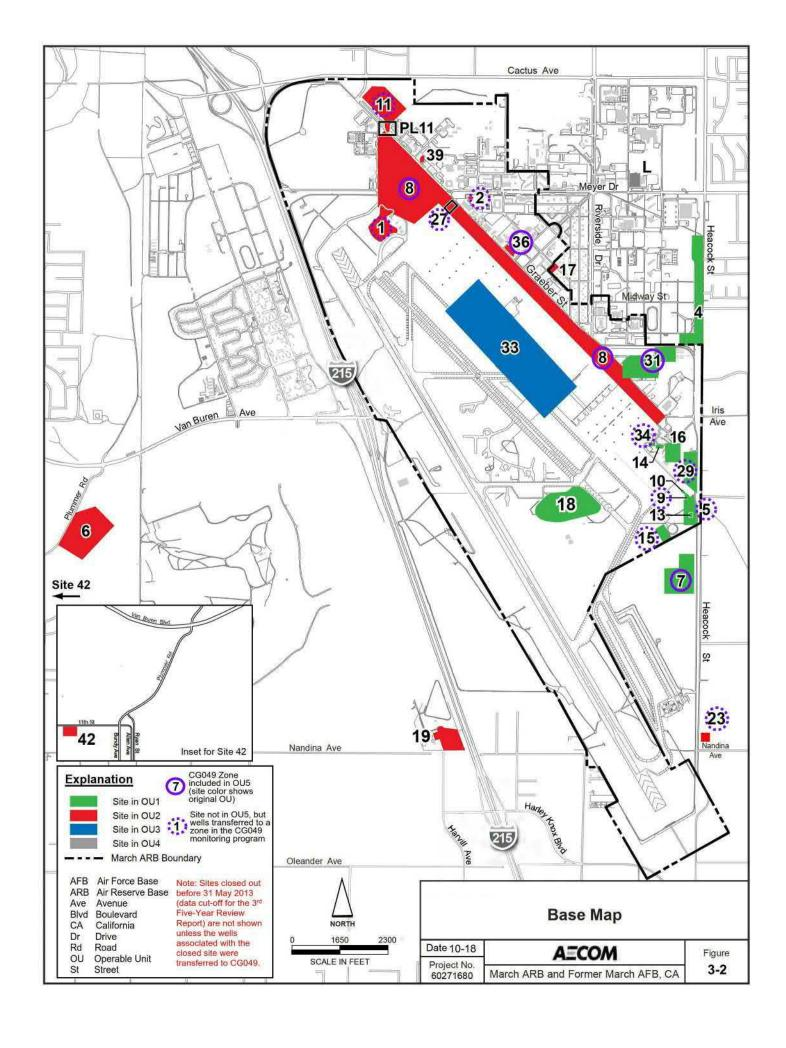
an authoritative property location.

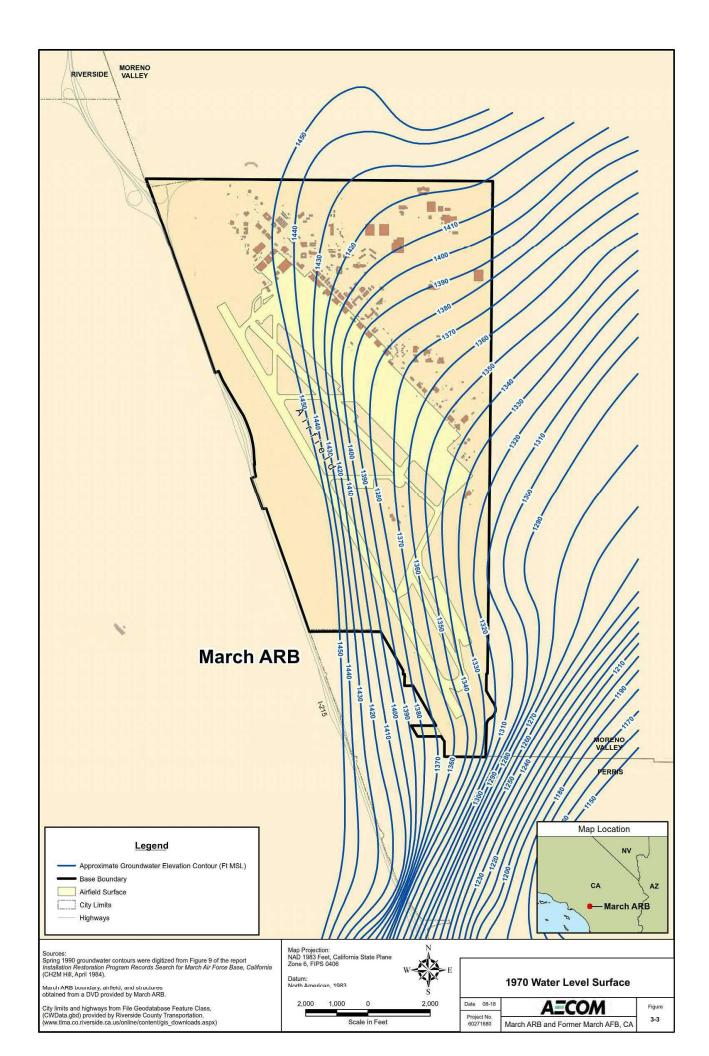
point selected by the user and does not represent


The flood hazard information is derived directly from the authoritative NFHL web services provided by FEMA. This map was exported on 12/10/2019 at 12:35:58 PM and does not reflect changes or amendments subsequent to this date and time. The NFHL and effective information may change or become superseded by new data over time.

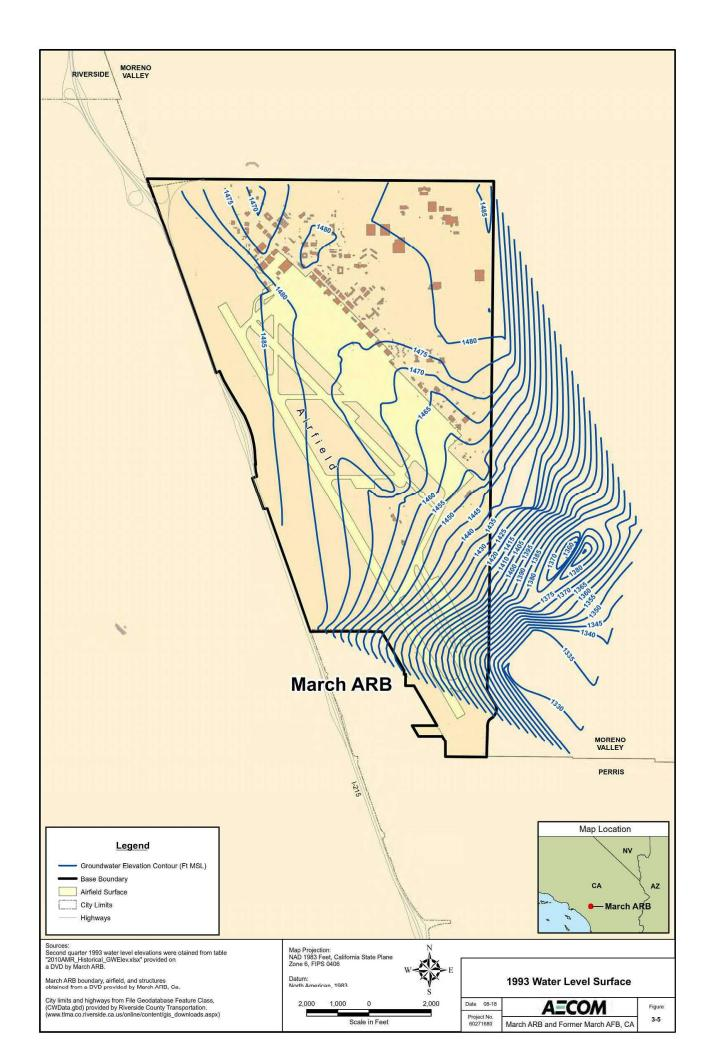
This map image is void if the one or more of the following map elements do not appear: basemap imagery, flood zone labels, legend, scale bar, map creation date, community identifiers, FIRM panel number, and FIRM effective date. Map images for unmapped and unmodernized areas cannot be used for regulatory purposes.







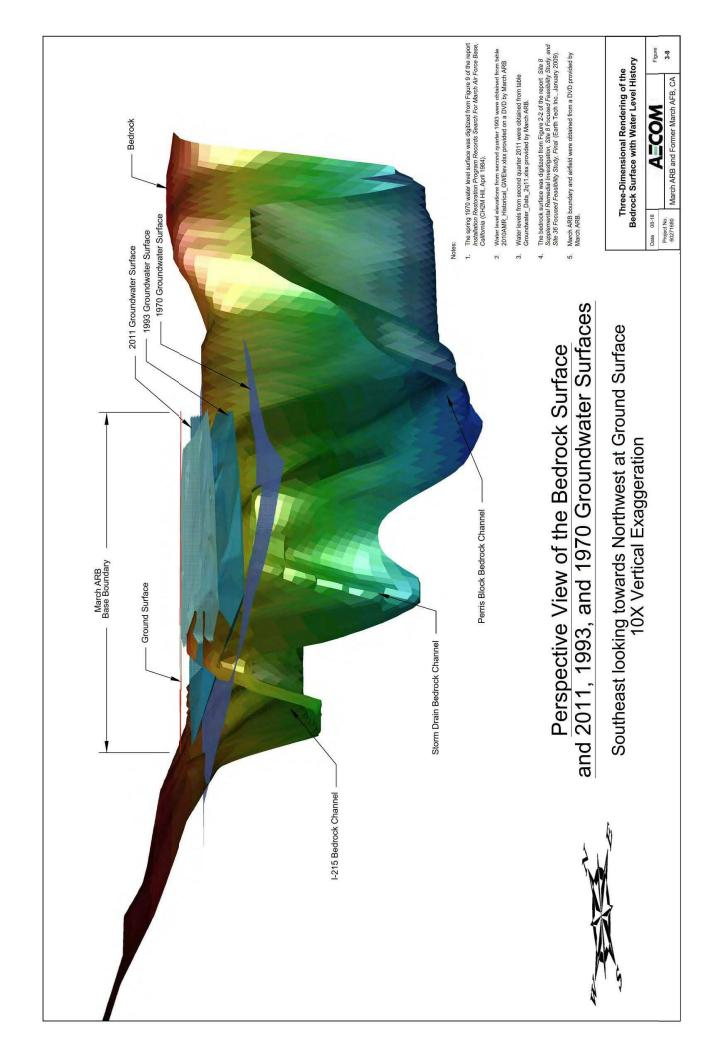


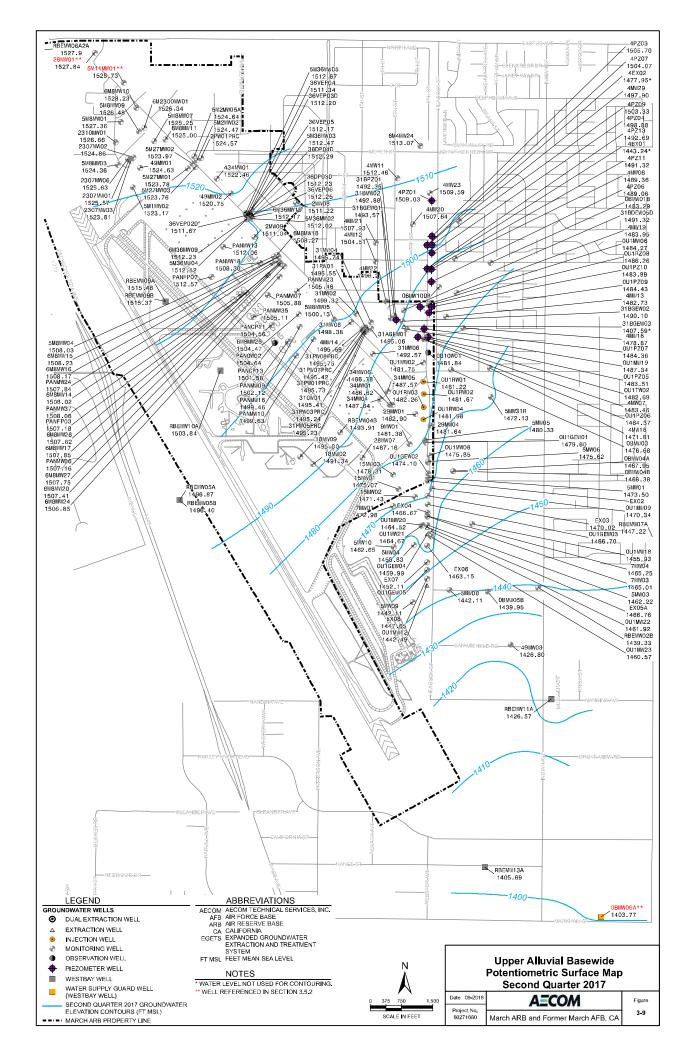


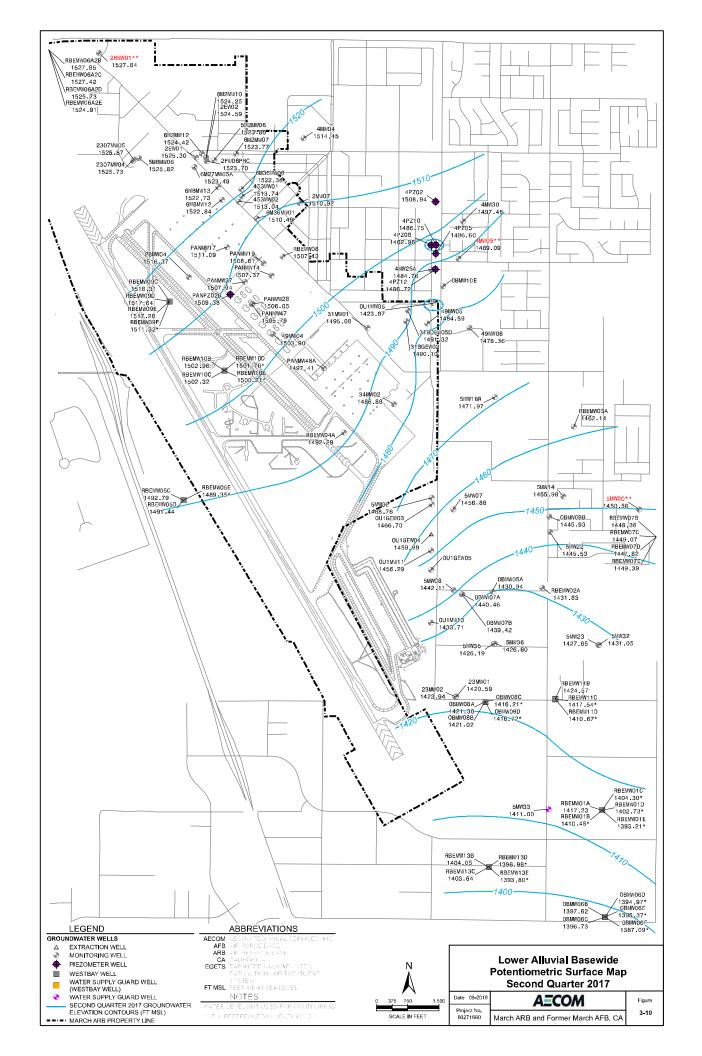


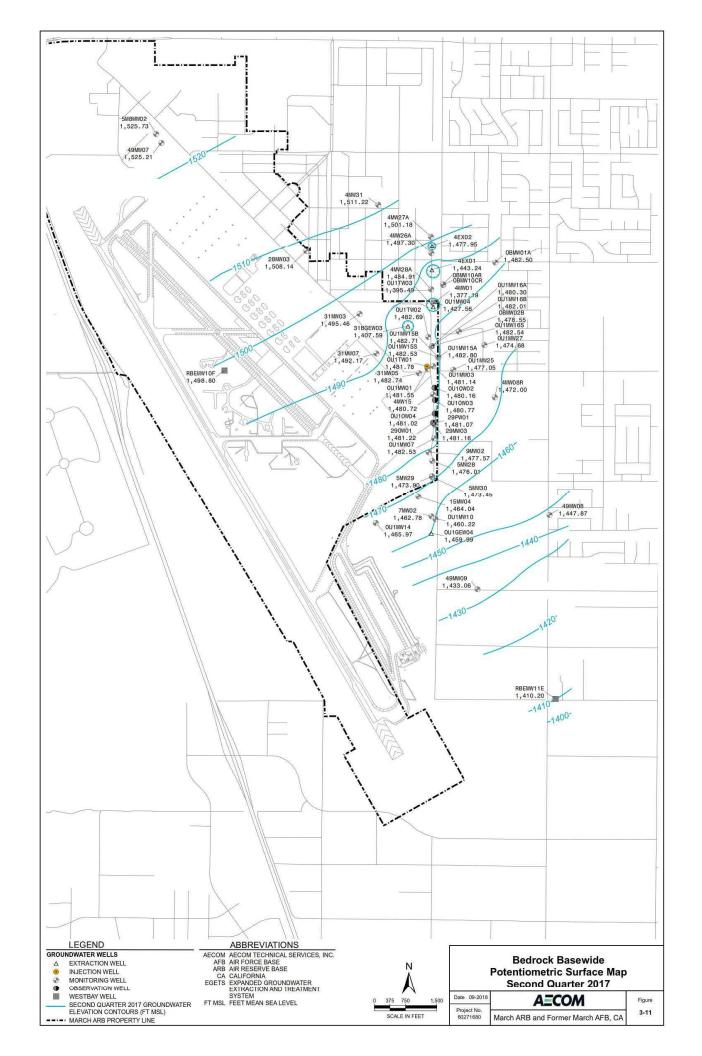


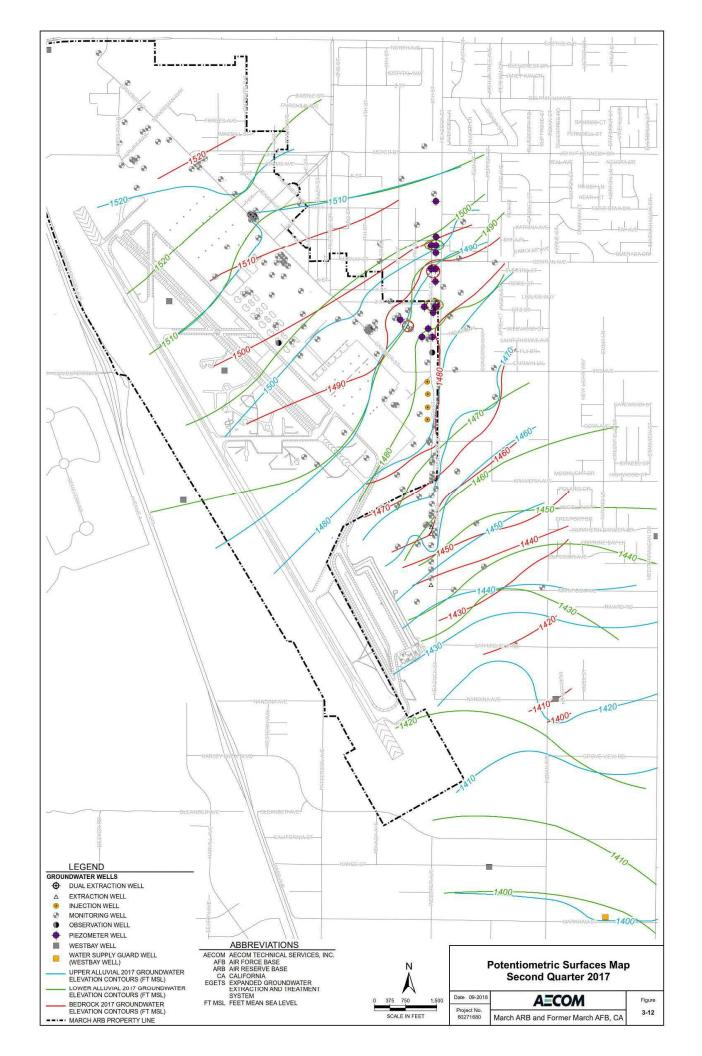


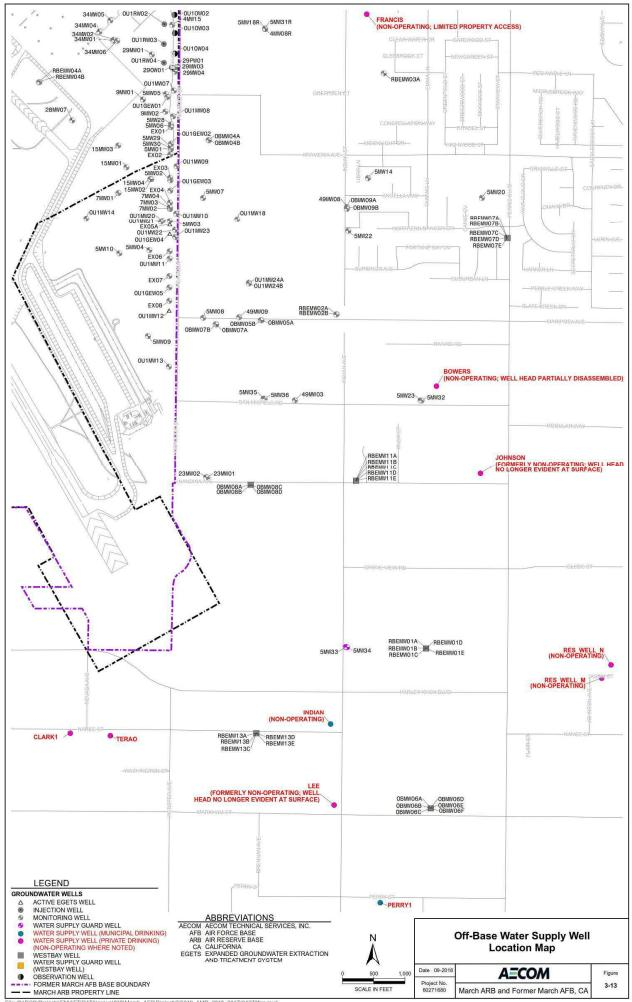




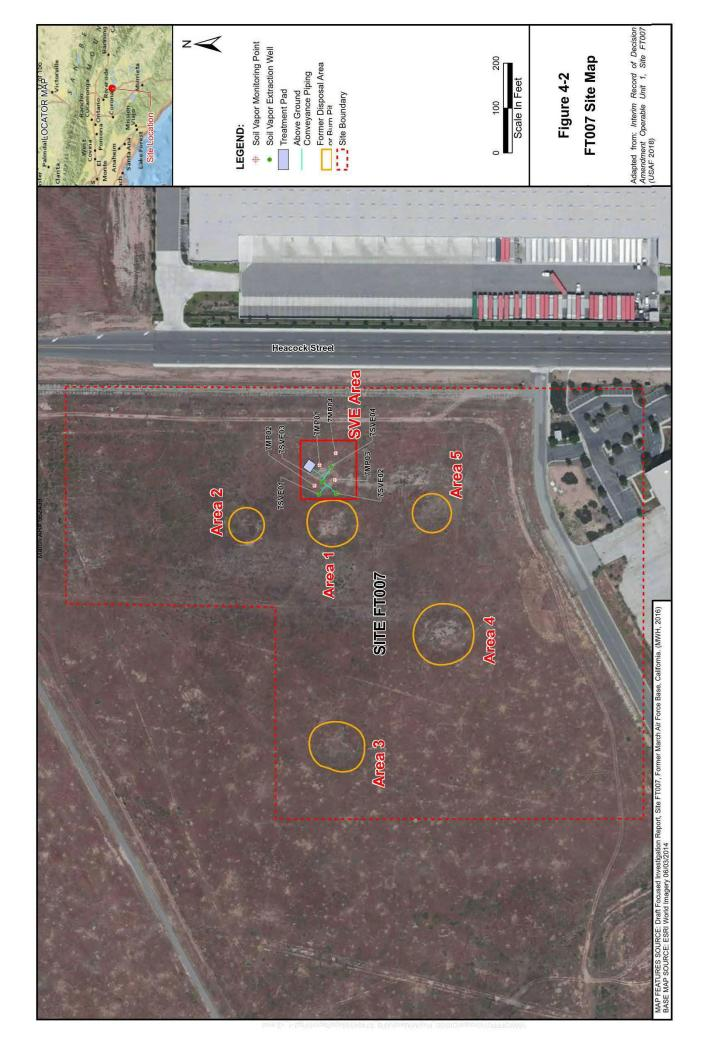


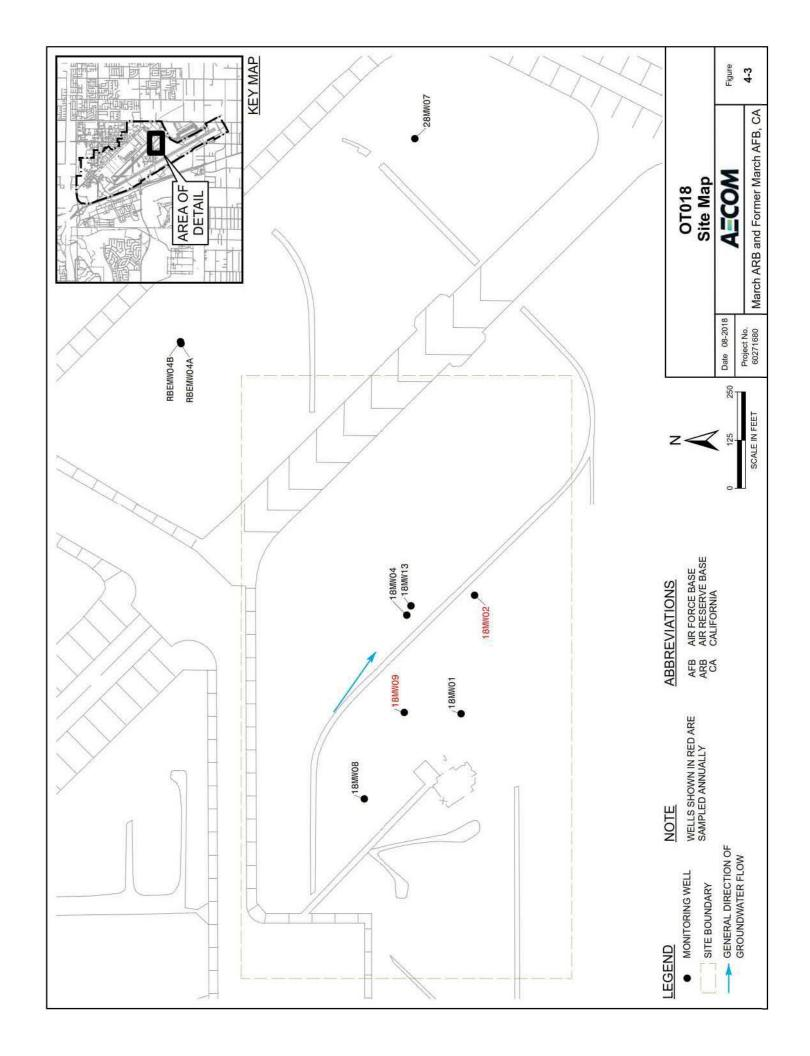


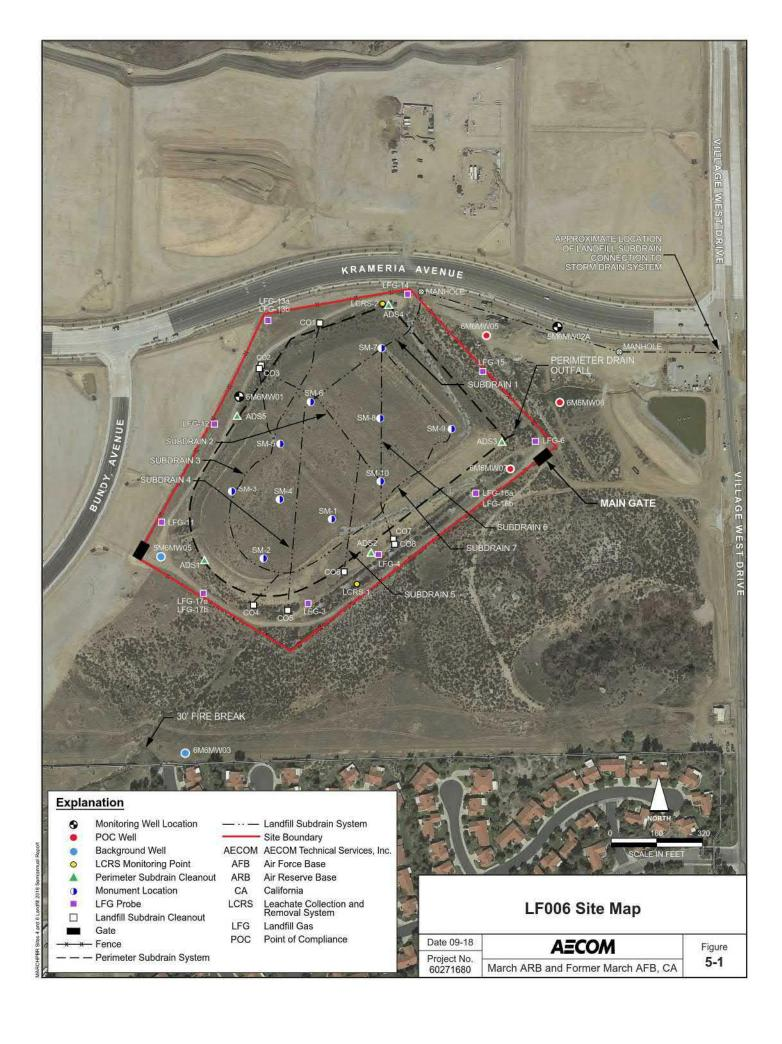


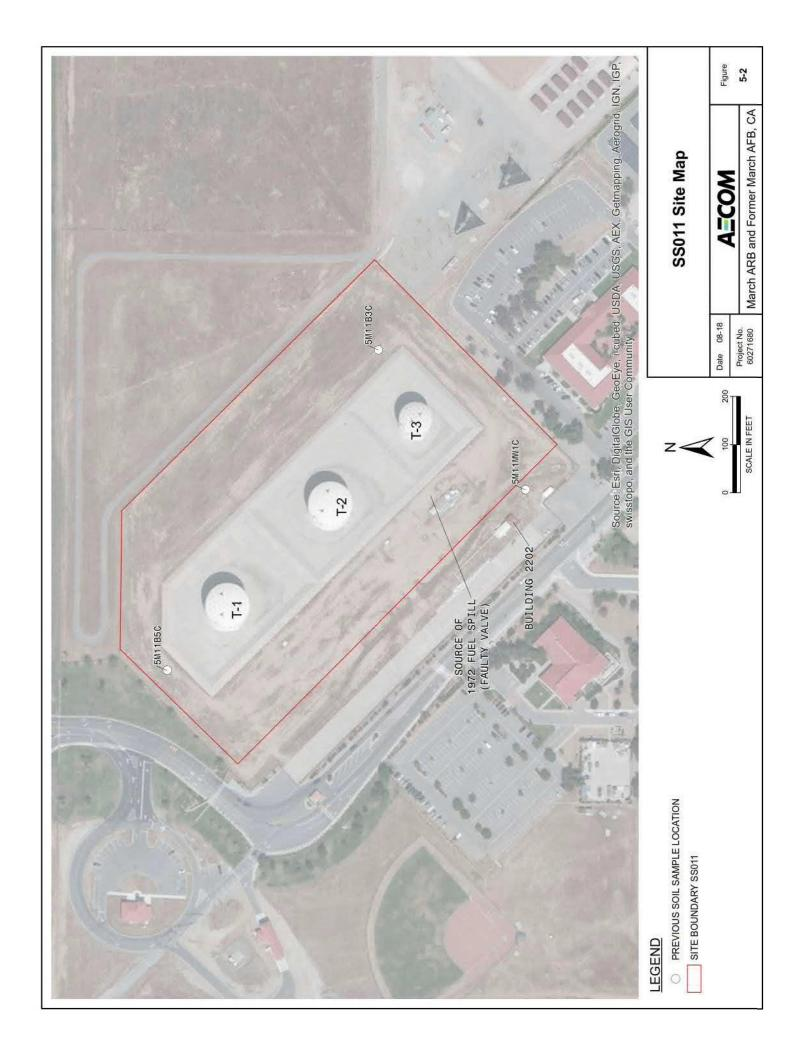


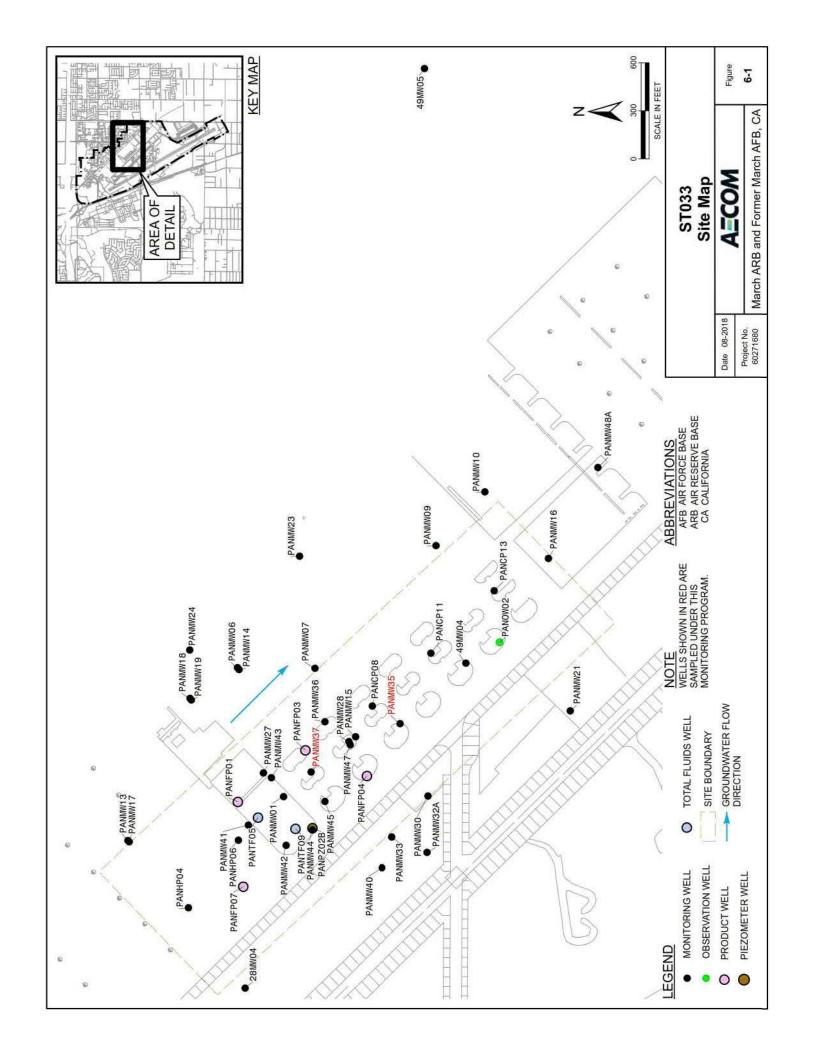


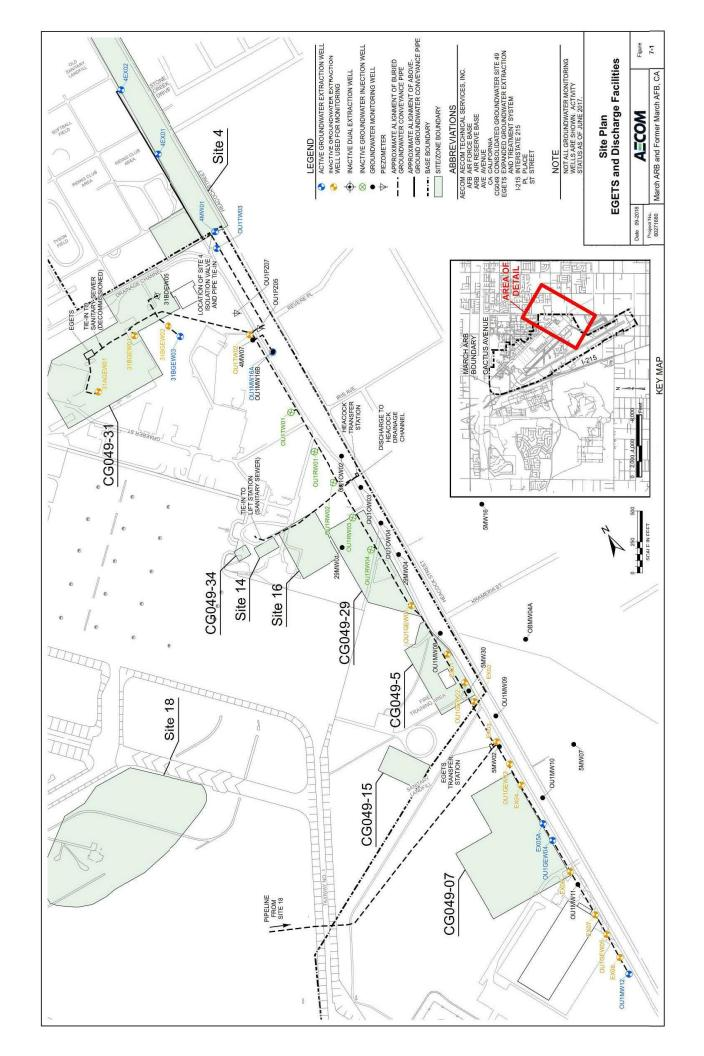


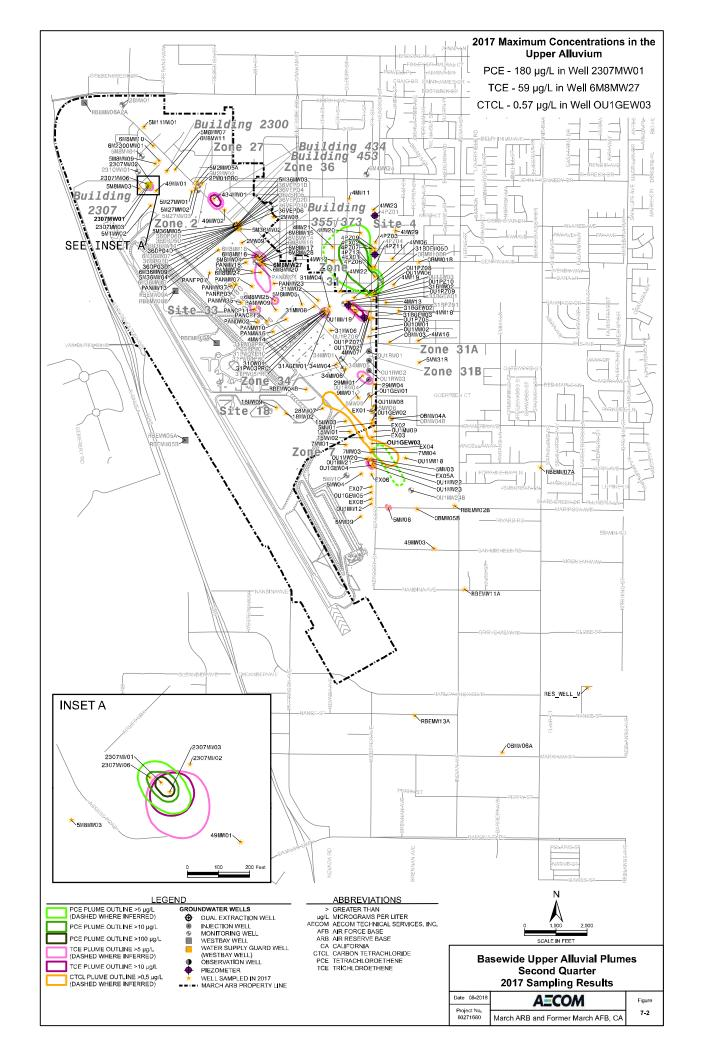


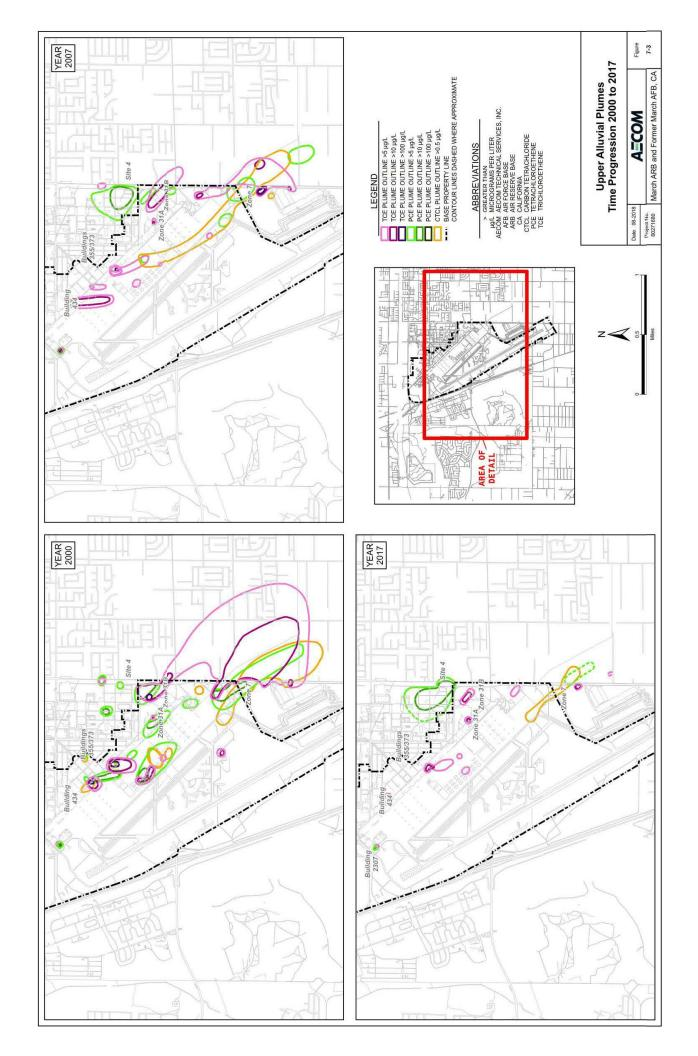


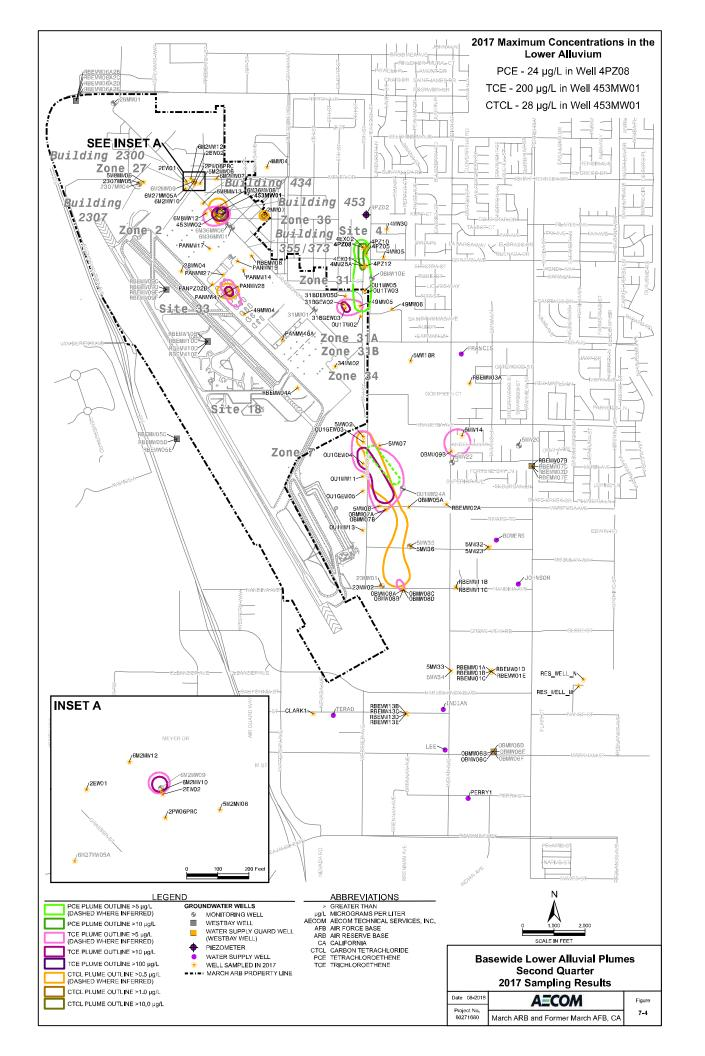


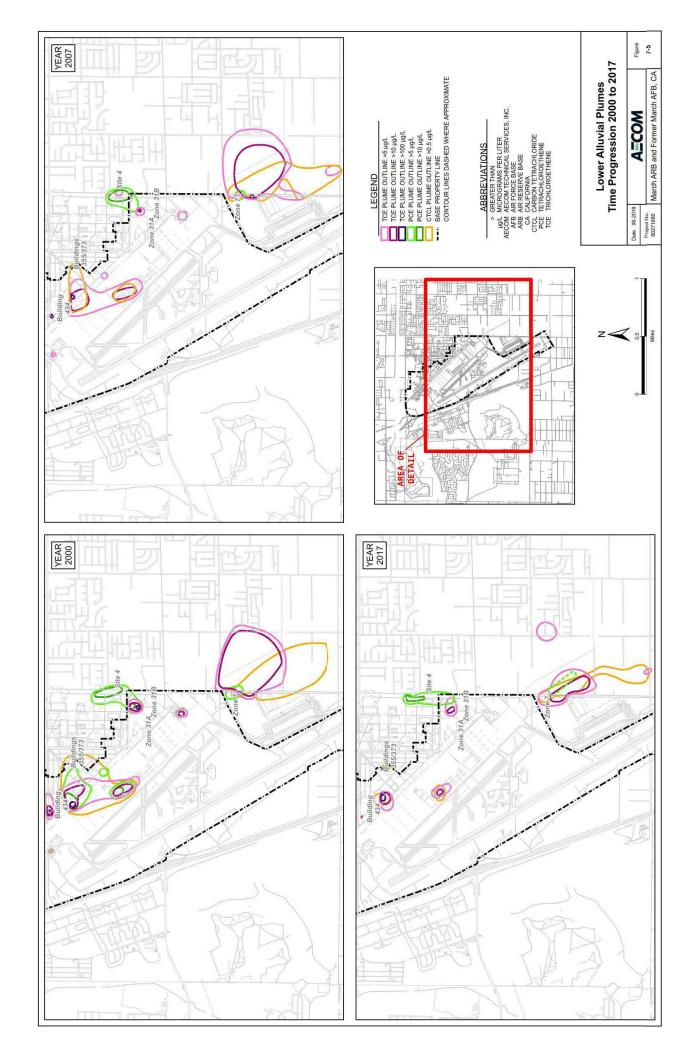


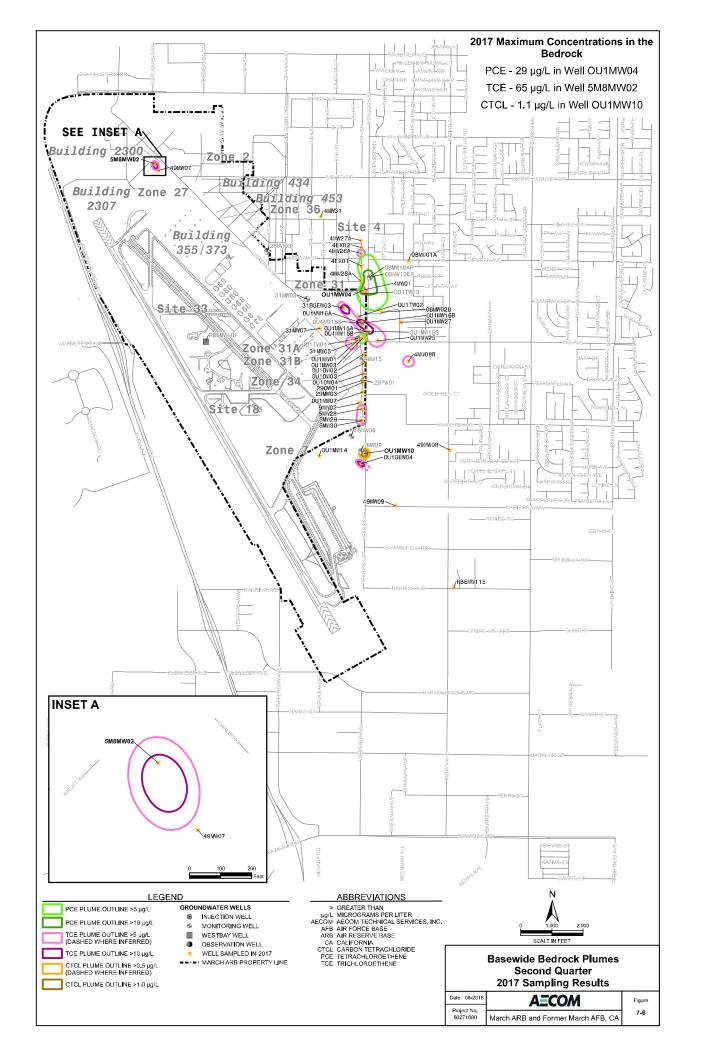


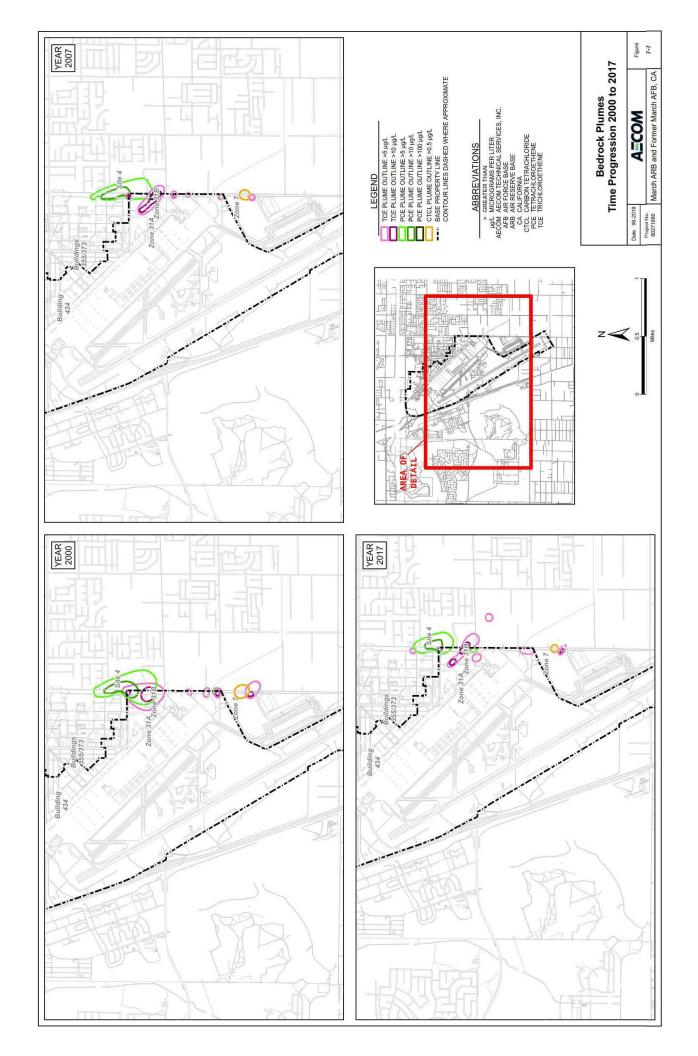












Peter Aldana , County Assessor

Property Address: MORENO VALLEY CA 92553

General Information

Parcel # (APN): 297-170-002 Open Map

Owner: See Full Detail

Mailing Address: 4343 MARKET ST #A RIVERSIDE CA 92501

8.94 ACRES M/L IN LOT 3 BLK 242 MB 011/010 SB BEAR VALLEY & Legal Description:

ALESSANDRO DEVELOPMENT CO

Use Type: **VACANT** Tax Rate Area: 021-332

Assessment

Total Value: \$869,710 Year Assd:

Land: \$869,710 Zoning:

See Full Detail Structures: Use Code: Other: Census Tract: See Full Detail

% Improved: See Full Detail Price/SqFt:

Exempt Amt: HO Exempt: N



Add to Cart The Full Property Detail includes everything displayed Full Detail \$14.95 here plus completed information for those fields where "See Full Detail" is shown. If a field is empt on this page, no data is available, and the field will also be empty on the Full Property Detail.

Sale History

Sale 1 Sale 2 Sale 3 Transfer Document Date: 01/16/1996 See Full Detail See Full Detail See Full Detail See Full Detail Document Number: 0015631

Document Type:

Transfer Amount: \$1,200,000

Seller (Grantor):

Property Characteristics

Fireplace: Bedrooms: Units: Baths (Full): Stories: A/C: Baths (Half): Heating: Quality: Total Rooms: Pool: Building Class: Bldg/Liv Area: Park Type: Condition: Lot Acres: 8.940 Spaces: Site Influence: Timber Preserve: Lot SqFt: 389,426 Garage SqFt: Year Built: Ag Preserve: Effective Year:

Additional reports on this property

© 2019 ParcelQuest | Toll Free 1-844-893-7216 | Privacy Policy | Refund Policy | Disclaimer | Usage Limits

^{**}The information provided here is deemed reliable, but is not guaranteed.

Peter Aldana, County Assessor

Property Address: MORENO VALLEY CA 92553

General Information

Parcel # (APN): 297-170-003 Open Map

Owner: See Full Detail

Mailing Address: 4343 MARKET ST #A RIVERSIDE CA 92501

8.83 ACRES M/L IN LOT 2 BLK 242 MB 011/010 SB BEAR VALLEY & Legal Description:

ALESSANDRO DEVELOPMENT CO

Use Type: **VACANT** Tax Rate Area: 021-332

Assessment

Total Value: \$571,860 Year Assd:

Land: \$571,860 Zoning:

See Full Detail Structures: Use Code: Other: Census Tract: See Full Detail

% Improved: See Full Detail Price/SqFt:

Exempt Amt: HO Exempt: N



Full Detail \$14.95 Add to Cart The Full Property Detail includes everything displayed here plus completed information for those fields where "See Full Detail" is shown. If a field is empt on this page, no data is available, and the field will also be empty on the Full Property Detail.

Transfer

See Full Detail

See Full Detail

Sale History

Sale 1 Sale 2 Sale 3 Document Date: 01/16/1996 See Full Detail See Full Detail 0015631

Document Number: Document Type:

> Transfer Amount: \$1,200,000

Seller (Grantor):

Property Characteristics

Fireplace: Bedrooms: Units: Baths (Full): Stories: A/C: Baths (Half): Heating: Quality: Total Rooms: Pool: Building Class: Bldg/Liv Area: Park Type: Condition: Lot Acres: 8.830 Spaces: Site Influence: Timber Preserve: Lot SqFt: 384,634 Garage SqFt: Year Built: Ag Preserve: Effective Year:

Additional reports on this property

© 2019 ParcelQuest | Toll Free 1-844-893-7216 | Privacy Policy | Refund Policy | Disclaimer | Usage Limits

^{**}The information provided here is deemed reliable, but is not guaranteed.



County of Riverside DEPARTMENT OF ENVIRONMENTAL HEALTH

STEVE VAN STOCKUM, DIRECTOR

Incomplete Records Request Notice

December 4, 2019

Request No: 46633

PARTNER
361 Corporate Terrace Circle
Corona, CA 92879
Attn: Ramiro Vejar

Request Date: 11/26/2019

Re: APNs: 297-17-002 & 297-170-003, SOUTHEAST CORNER OF ALESSANDRO BLVD. & FREDERICK ST., MORENO VALLEY

We have received your request for records however a search of our records cannot be conducted based on the information provided.

Please reference a specific site address(s) of inquiry and resubmit the records request.

The Hazardous Materials Management Division is unable to provide information about sites based on APN's or similar geographic site data.

Please direct questions or correspondence to:

Department of Environmental Health
Hazardous Materials Management Division
4065 County Circle Dr., Rm. 104
P.O. Box 7909
Riverside, CA 92513-7909
Attention: Records Management
Telephone: 951-358-5055

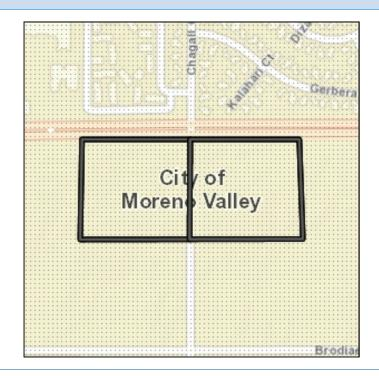
Fax: 951-358-5017

You may also visit our website at www.rivcoeh.org

Note: Records for disclosure information of the cities of Corona 951-736-2220, and Riverside 951-826-5737 will need to be directed to the City Fire Department.

Riverside County Parcel Report APN(s) 297-170-002 297-170-003

MAPS/IMAGES



PARCEL	
APN	<u>297-170-002-6</u>
	<u>297-170-003-7</u>
Previous APN	297-170-002 came from 293-261-101
	297-170-003 came from 293-261-101
Owners	Not Available Online
Address	297-170-002
	NOT AVAILABLE
	297-170-003
	NOT AVAILABLE
Mailing Address	297-170-002
	4343 MARKET ST STE A RIVERSIDE CA 92501
	297-170-003
	4343 MARKET ST STE A RIVERSIDE CA 92501
Legal Description	297-170-002
	Recorded Book/Page: MB 11/10 Subdivision Name: BEAR VALLEY & ALESSANDRO DEVELOPMENT CO
	Lot/Parcel: 3

	297-170-003		
	Recorded Book/Page: MB 11/10 Subdivision Name: BEAR VALLEY & ALESSANDRO DEVELOPMENT CO		
	Lot/Parcel: 2		
	Block: 242		
	Tract Number: 0		
Lot Size	297-170-002 8.94		
	297-170-003 8.83		
Property	297-170-002		
Characteristics	Year Constructed: 0000		
	Baths: 0.00		
	Bedrooms: 0		
	Construction Type: SPECIAL		
	Garage Type: CONSTRUCTION		
	Property Area (sq ft): 0		
	Roof Type: UNKNOWN		
	Stories:		
	Pool: NO		
	Central Cool: NO Central Heat: NO		
	297-170-003		
	Year Constructed: 0000		
	Baths: 0.00		
	Bedrooms: 0		

Block: 242

Tract Number: 0

297-170-003

	Construction Type: SPECIAL Garage Type: CONSTRUCTION		NOT IN A ZONING DISTRICT/AREA
	Property Area (sq ft): 0 Roof Type: UNKNOWN Stories:	Community Advisory Councils	NOT IN A COMMUNITY ADVISORY COUNCIL
	Pool: NO	Residential Permit	N/A
	Central Cool: NO	Statistics	Expected Units:
	Central Heat: NO		BRS Permit Units: Final Issued Active Current Permits:
Supervisorial District	JEFF HEWITT, DISTRICT 5		Cumulative Total: % of Expected:
Township/Range	T3SR4W SEC 12 S T3SR4W SEC 13 SEC	ENVIRONMENTAL more	
Elevation Range (ft.)	MIN: 1568, AVG: 1572, MAX: 1576	CVMSHCP (Coachella	NOT IN A COACHELLA VALLEY MSHCP FEE
Thomas Bros. Maps	PAGE: 717, GRID: C6	Valley Multi-Species	AREA
Page/Grid	PAGE: 717, GRID: D6	Habitat Conservation Plan) Plan Area	
Indian Tribal Land	NOT IN A TRIBAL LAND	CVMSHCP (Coachella	NOT COACHELLA VALLEY CONSERVATION
City Boundary	MORENO VALLEY	Valley Multi-Species Habitat Conservation	AREA
City Spheres of Influence	NOT IN A CITY SPHERE	Plan) Conservation Area	
LAFCO Annexation	83-101-5	CVMSHCP Fluvial Sand Transport Special Provision Areas	NOT IN A FLUVIAL SAND TRANSPORT SPECIAL PROVISION AREA
Proposals	PROPOSED_CITY		
March Joint Powers	NOT A THE JURSIDICTION OF THE MARCH	WRMSHCP (Western Riverside County	WESTERN RIVERSIDE COUNTY
Authority	POWERS AUTHORITY	Multi-Species Habitat Conservation Plan) Plan	
County Service Area	NOT IN A COUNTY SERVICE AREA	<u>Area</u>	
PLANNING more		WRMSHCP (Western Riverside County	NOT IN A CELL GROUP
Specific Plans	NOT IN A SPECIFIC PLAN	Multi-Species Habitat Conservation Plan) Cell	
Land Use Designations	CITY	Group WRMSHCP Cell Number	NOT IN A CELL NUMBER
General Plan Policy Overlays	NOT IN A GENERAL PLAN POLICY OVERLAY	HANS/ERP (Habitat	Project: NOT IN A PROJECT
Area Plan (RCIP)	Reche Canyon / Badlands	Acquisition and	Conserve:
(,	Trodite Surjett / Budanas	Negotiation	Status:
General Plan Policy	NOT IN A GENERAL PLAN POLICY AREA	Strategy/Expedited Review Process)	Notes:
Areas		, , , , , , , , , , , , , , , , , , , ,	Intake Num:
7	CONTACT THE CITY FOR MORE		LMS Case:
Zoning Classifications (ORD. 348)	CONTACT THE CITY FOR MORE INFORMATION	Vegetation (2005)	Urban Interface Mapping Unit Willow Mapping Unit
Zoning Overlays	NOT IN A ZONING OVERLAY	FIRE	
Historical Preservation Districts	NOT IN A HISTORIC PRESERVATION DISTRICT	Fire Hazard Classification (Ord. 787)	NOT IN A FIRE HAZARD ZONE
Agricultural Preserve	NOT IN AN AGRICULTURAL PRESERVE	Fire Responsibility Area	NOT IN A FIRE RESPONSIBILITY AREA
Airport Influence Areas	MARCH AIR RESERVE BASE	DEVELOPMENT FEES	
Airport Compatibility	MADOLI AID DECEDIE DAGE ZONE D		NOT IN A COACUTE
Airport Compatibility Zones	MARCH AIR RESERVE BASE, ZONE D MARCH AIR RESERVE BASE, ZONE E	CVMSHCP (Coachella Valley Multi-Species Habitat Conservation	NOT IN A COACHELLA VALLEY MSHCP FEE AREA
Zoning Districts/Areas		Plan) Fee Area (Ord 875)	

Q7E)		Liquefaction Potential	Moderate		
WRMSHCP (Western Riverside County	WESTERN RIVERSIDE COUNTY	· ·			
Multi-Species Habitat Conservation Plan)		Subsidence	Susceptible		
Fee Area (Ord 810)	OFNITRAL	Paleontological Sensitivity	HIGH SENSITIVITY (HIGH B): SENSITIVITY EQUIVALENT TO HIGH A, BUT IS BASED ON THE OCCURRENCE OF FOSSILS AT A		
Western TUMF (Transportation Uniform Mitigation Fee Ord. 824)	CENTRAL		SPECIFIED DEPTH BELOW THE SURFACE. THE CATEGORY HIGH B INDICATES THAT FOSSILS ARE LIKELY TO BE ENCOUNTERED AT OR BELOW FOUR FEET		
Eastern TUMF (Transportation Uniform Mitigation Fee Ord. 673)	NOT IN THE EASTERN TUMF FEE AREA		OF DEPTH, AND MAY BE IMPACTED DURING EXCAVATION BY CONSTRUCTION ACTIVITIES.		
D 10 D 11 D 61	NOT IN A BOAR BRIDGE BENEFIT	MISCELLANEOUS			
Road & Bridge Benefit District	NOT IN A ROAD BRIDGE BENEFIT DISTRICT	School Districts	MORENO VALLEY UNIFIED		
DIF (Development Impact Fee Area Ord.	RECHE CANYON/BADLANDS, AREA 4	Communities	MORENO VALLEY		
<u>659)</u>		Lighting (Ord. 655)	ZONE: B		
SKR Fee Area (Stephen's Kagaroo	IN OR PARTIALLY WITHIN THE SKR FEE AREA	2010 Census Tract	425.12		
Rat Ord. 663.10)		Farmland	LOCAL IMPORTANCE		
Development Agreements	AGREEMENT: NOT IN A AMENDMENT: DEVELOPMENT	Special Notes	NO SPECIAL NOTES		
Agreements	EXPERATION DATE: AGREEMENT	Tax Rate Area & District Name	021332 - CITY OF MORENO VALLEY 021332 - CITY OF MORENO VALLEY LIBRARY		
TRANSPORTATION m	ore		021332 - CSA 152		
Circulation Element Ultimate Right-of-Way	IN OR PARTIALLY WITHIN A CIRCULATION ELEMENT RIGHT-OF-WAY		021332 - EMWD 021332 - EMWD IMP DIST 3		
			021332 - EMWD IMP DIST U-13		
Road Book Page	51		021332 - FLOOD CONTROL ADMIN 021332 - FLOOD CONTROL ZN 4		
Transportation Agreements	NOT IN A TRANS AGREEMENT		021332 - FEOOD CONTROL 2N 4 021332 - GENERAL		
Agreements			021332 - GENERAL PURPOSE 021332 - MORENO VALLEY CS 021332 - MORENO VALLEY CS ZN A		
CETAP (Community	NOT IN A CETAP CORRIDOR		021332 - MORENO VALLEY CS ZN C 021332 - MORENO VALLEY CS ZN D		
and Environmental Transportation Acceptability Process) Corridors			021332 - MORENO VALLEY CS ZN E 021332 - MORENO VALLEY FIRE 021332 - MORENO VALLEY UNIFIED SCHOOL		
HYDROLOGY			021332 - MORENO VALLEY UNIFIED SCHOOL 021332 - MWD EAST 1301999		
Flood Plain Review	OUTSIDE FLOODPLAIN, REVIEW NOT REQUIRED		021332 - RDV CITY OF MORENO VALLEY 021332 - RIVERSIDE CITY COMMUNITY		
Flood Control District	RIVERSIDE COUNTY FLOOD CONTROL		021332 - RIVERSIDE CO OFC OF EDUCATION 021332 - SAN JACINTO BASIN RESOURCE		
Watershed	SAN JACINTO VALLEY	.	021332 - SO. CALIF,JT(19,30,33,36,37,56)		
Water District	EASTERN MUNICIPAL WATER DISTRICT				
GEOLOGIC					
Fault Zone	NOT IN A FAULT ZONE				
Faults	NOT IN A FAULT LINE				
Liquefaction Potential					

PLUS PERMITS & CASES Administrative Cases Case Case Description Status N/A N/A N/A **Building and Safety Cases** Case Description Status Case N/A N/A N/A Code Cases Case Description Status Case N/A N/A N/A Fire Cases Case Case Description Status N/A N/A N/A Planning Cases Case Case Description Status N/A N/A N/A Survey Cases Case Case Description Status N/A N/A N/A **Transportation Cases** Case Case Description Status N/A N/A N/A **DEPARTMENT of ENVIRONMENTAL HEALTH PERMITS** Septic Permits **Application Date** Plan Check Approved Date Final Inspection Date Approved Date Record Id N/A N/A N/A N/A N/A Well Water Permits Record Id PΕ Permit Paid Date Permit Approved Date Well Finaled Date N/A N/A N/A N/A N/A

* DISCLAIMER *

Maps, permit information and data are to be used for reference purposes only. Map features are approximate, and are not necessarily accurate to surveying or engineering standards. The County of Riverside makes no warranty or guarantee as to the content (the source is often third party), accuracy, timeliness, or completeness of any of the data provided, and assumes no legal responsibility for the information contained on this map. Any use of this product with respect to accuracy and precision shall be the sole responsibility of the user.

U.S. Fish and Wildlife Service

National Wetlands Inventory

USFWS Wetlands Map



December 18, 2019

Wetlands

Estuarine and Marine Deepwater

Estuarine and Marine Wetland

Freshwater Emergent Wetland

Freshwater Forested/Shrub Wetland

Freshwater Pond

Lake

Other

Riverine

This map is for general reference only. The US Fish and Wildlife Service is not responsible for the accuracy or currentness of the base data shown on this map. All wetlands related data should be used in accordance with the layer metadata found on the Wetlands Mapper web site.

APPENDIX C: REGULATORY DATABASE REPORT



17.7 AcreAPN 297-170-002, and 297-170-003
MORENO VALLEY, CA 92553

Inquiry Number: 5885406.2s

November 26, 2019

The EDR Radius Map™ Report with GeoCheck®



6 Armstrong Road, 4th floor Shelton, CT 06484 Toll Free: 800.352.0050 www.edrnet.com

TABLE OF CONTENTS

SECTION	PAGE
Executive Summary	ES1
Overview Map.	2
Detail Map	 3
Map Findings Summary	4
Map Findings.	8
Orphan Summary.	
Government Records Searched/Data Currency Tracking	GR-1
GEOCHECK ADDENDUM	
Physical Setting Source Addendum	A-1
Physical Setting Source Summary	A-2
Physical Setting SSURGO Soil Map	A-5
Physical Setting Source Map	A-8
Physical Setting Source Map Findings.	A-10
Physical Setting Source Records Searched	PSCP-

Thank you for your business.
Please contact EDR at 1-800-352-0050
with any questions or comments.

Disclaimer - Copyright and Trademark Notice

This Report contains certain information obtained from a variety of public and other sources reasonably available to Environmental Data Resources, Inc. It cannot be concluded from this Report that coverage information for the target and surrounding properties does not exist from other sources. NO WARRANTY EXPRESSED OR IMPLIED, IS MADE WHATSOEVER IN CONNECTION WITH THIS REPORT. ENVIRONMENTAL DATA RESOURCES, INC. SPECIFICALLY DISCLAIMS THE MAKING OF ANY SUCH WARRANTIES, INCLUDING WITHOUT LIMITATION, MERCHANTABILITY OR FITNESS FOR A PARTICULAR USE OR PURPOSE. ALL RISK IS ASSUMED BY THE USER. IN NO EVENT SHALL ENVIRONMENTAL DATA RESOURCES, INC. BE LIABLE TO ANYONE, WHETHER ARISING OUT OF ERRORS OR OMISSIONS, NEGLIGENCE, ACCIDENT OR ANY OTHER CAUSE, FOR ANY LOSS OF DAMAGE, INCLUDING, WITHOUT LIMITATION, SPECIAL, INCIDENTAL, CONSEQUENTIAL, OR EXEMPLARY DAMAGES. ANY LIABILITY ON THE PART OF ENVIRONMENTAL DATA RESOURCES, INC. IS STRICTLY LIMITED TO A REFUND OF THE AMOUNT PAID FOR THIS REPORT. Purchaser accepts this Report "AS IS". Any analyses, estimates, ratings, environmental risk levels or risk codes provided in this Report are provided for illustrative purposes only, and are not intended to provide, nor should they be interpreted as providing any facts regarding, or prediction or forecast of, any environmental risk for any property. Only a Phase I Environmental Site Assessment performed by an environmental professional can provide information regarding the environmental risk for any property. Additionally, the information provided in this Report is not to be construed as legal advice.

Copyright 2019 by Environmental Data Resources, Inc. All rights reserved. Reproduction in any media or format, in whole or in part, of any report or map of Environmental Data Resources, Inc., or its affiliates, is prohibited without prior written permission.

EDR and its logos (including Sanborn and Sanborn Map) are trademarks of Environmental Data Resources, Inc. or its affiliates. All other trademarks used herein are the property of their respective owners.

A search of available environmental records was conducted by Environmental Data Resources, Inc (EDR). The report was designed to assist parties seeking to meet the search requirements of EPA's Standards and Practices for All Appropriate Inquiries (40 CFR Part 312), the ASTM Standard Practice for Environmental Site Assessments (E 1527-13), the ASTM Standard Practice for Environmental Site Assessments for Forestland or Rural Property (E 2247-16), the ASTM Standard Practice for Limited Environmental Due Diligence: Transaction Screen Process (E 1528-14) or custom requirements developed for the evaluation of environmental risk associated with a parcel of real estate.

TARGET PROPERTY INFORMATION

ADDRESS

APN 297-170-002, AND 297-170-003 MORENO VALLEY, CA 92553

COORDINATES

Latitude (North): 33.9162500 - 33° 54′ 58.50" Longitude (West): 117.2578770 - 117° 15′ 28.35"

Universal Tranverse Mercator: Zone 11 UTM X (Meters): 476161.7 UTM Y (Meters): 3752705.8

Elevation: 1570 ft. above sea level

USGS TOPOGRAPHIC MAP ASSOCIATED WITH TARGET PROPERTY

Target Property Map: 5641312 RIVERSIDE EAST, CA

Version Date: 2012

East Map: 5641326 SUNNYMEAD, CA

Version Date: 2012

AERIAL PHOTOGRAPHY IN THIS REPORT

Portions of Photo from: 20140527, 20140603

Source: USDA

MAPPED SITES SUMMARY

Target Property Address:
APN 297-170-002, AND 297-170-003
MORENO VALLEY, CA 92553

Click on Map ID to see full detail.

MAP ID	SITE NAME	ADDRESS	DATABASE ACRONYMS	RELATIVE ELEVATION	DIST (ft. & mi.) DIRECTION
Reg	MARCH AIR FORCE BASE	ADDITEGO	DOD	Same	1 ft.
Reg	MARCH AIR FORCE BASE	22 CSG/CC	NPL, SEMS, RCRA-LQG, US ENG CONTROLS, US INST	Same	1919, 0.363, South
A1	M AND M CLEANERS	23100 ALESSANDRO BLV	EDR Hist Cleaner	Higher	171, 0.032, NW
A2	PLAZA HAND CAR WASH	23100 ALESSANDRO BLV	LUST, UST, CERS	Higher	171, 0.032, NW
A3	PLAZA HAND CAR WASH	23100 ALESSANDRO B	SWEEPS UST	Higher	171, 0.032, NW
A4	M & M CLEANERS, SANG	23080 ALESSANDRO BLV	DRYCLEANERS	Higher	259, 0.049, NW
A5	EXPEDIENT CLEANERS I	23080 ALESSANDRO BLV	DRYCLEANERS	Higher	259, 0.049, NW
A6	M & M CLEANERS, TAN	23080 ALESSANDRO BLV	DRYCLEANERS	Higher	259, 0.049, NW
A7	M & M CLEANERS	23080 ALESSANDRO BLV	CERS HAZ WASTE, HAZNET	Higher	259, 0.049, NW
A8	MORENO VALLEY CLINIC	23080 ALESSANDRO BLV	RCRA NonGen / NLR	Higher	259, 0.049, NW
A9	M&M DRY CLEANERS	23080 ALESSANDRO BOU	CPS-SLIC, BROWNFIELDS, CERS	Higher	259, 0.049, NW
A10	M & M CLEANERS, EXPE	23080 ALESSANDRO BLV	DRYCLEANERS	Higher	259, 0.049, NW
A11	A-1 CLEANERS	23080 ALESSANDRO BLV	DRYCLEANERS	Higher	259, 0.049, NW
A12	M & M CLEANERS, HIEU	23080 ALESSANDRO BLV	DRYCLEANERS	Higher	259, 0.049, NW
A13	A 1 CLEANERS	23080 ALESSADRO BLVD	RCRA-SQG, FINDS, ECHO	Higher	259, 0.049, NW
A14	A-1 CLEANER'S	23080 ALESSANDRO BLV	DRYCLEANERS	Higher	259, 0.049, NW
A15	A1 CLEANERS	23080 ALESSANDRO BLV	EDR Hist Cleaner	Higher	259, 0.049, NW
B16	RIVERSIDE COUNTY DEP	14290 FREDERICK ST	RCRA NonGen / NLR	Lower	707, 0.134, WSW
B17	RIVERSIDE COUNTY WAS	14290 FREDERICK ST	HAULERS, CERS HAZ WASTE, CERS TANKS, HAZNET	CERSLower	707, 0.134, WSW
B18	COUNTY OF RIVERSIDE	14290 FREDERICK ST	UST	Lower	707, 0.134, WSW
B19	RIVERSIDE COUNTY DEP	14310 FREDERICK STRE	ENVIROSTOR, HWT	Lower	720, 0.136, WSW
C20	TESORO (USA) 63348	22990 ALESSANDRO BLV	CERS HAZ WASTE, CERS TANKS, HAZNET, CERS	Higher	792, 0.150, WNW
C21	TESORO USA 63348	22990 ALESSANDRO BLV	RCRA NonGen / NLR	Higher	792, 0.150, WNW
C22	THRIFTY OIL #348	22990 ALESSANDRO BLV	LUST, SWEEPS UST, CA FID UST, HIST CORTESE	Higher	792, 0.150, WNW
C23	ARCO FACILITY NO 097	22990 ALLESANDRO BLV	RCRA-SQG, FINDS, ECHO	Higher	792, 0.150, WNW
C24	TESORO (USA) 63348	22990 ALESSANDRO BLV	UST	Higher	792, 0.150, WNW
C25	THRIFTY OIL STN 348	22990 ALESSANDRO	LUST, HIST UST, CERS	Higher	792, 0.150, WNW
D26	ALESSANDRO ARCO AM/P	23501 ALESSANDRO BLV	LUST, UST, CERS	Higher	875, 0.166, East
D27	TABASSI INC DBA ALES	23501 ALESSANDRO BLV	RCRA NonGen / NLR	Higher	875, 0.166, East
D28	ARCO/SHAMAAH, INC.	23501 ALESSANDRO BLV	UST	Higher	875, 0.166, East
D29	SHAMAAH INC DBA ARCO	23501 ALESSANDRO BLV	RCRA NonGen / NLR	Higher	875, 0.166, East
D30	ARCO AM/PM MINI MARK	23501 ALESSANDRO BLV	CERS HAZ WASTE, SWEEPS UST, CERS TANKS, CA F	ID Higher	875, 0.166, East
D31	PRESTIGE STATIONS IN	23501 ALESSANDRO BLV	RCRA NonGen / NLR, FINDS, ECHO	Higher	875, 0.166, East
D32	U S POST OFFICE-MORE	23580 ALESSANDRO BLV	SWEEPS UST, CA FID UST	Higher	1084, 0.205, ENE
E33	MARCH FIELD SKEET RA		UXO	Lower	1094, 0.207, SW
E34	MARCH FIELD		FUDS	Lower	1094, 0.207, SW
35	FRAZEE PAINT	14300 GRAHAM ST	RCRA-SQG, CERS HAZ WASTE, HAZNET, NPDES, CIW	QS, Lower	1236, 0.234, SE
F36	CHASE AUTO TECH	23615 ALESSANDRO BLV	RCRA NonGen / NLR	Higher	1254, 0.237, East
F37	CHASE AUTO TECH	23615 ALESSANDRO BLV	CERS HAZ WASTE, CERS	Higher	1254, 0.237, East

MAPPED SITES SUMMARY

Target Property Address:
APN 297-170-002, AND 297-170-003
MORENO VALLEY, CA 92553

Click on Map ID to see full detail.

MAP	OLTE MANAE	4 D D D C O O		RELATIVE	DIST (ft. & mi.)
<u>ID</u>	SITE NAME	ADDRESS	DATABASE ACRONYMS	ELEVATION	DIRECTION
F38	SPEEDY MOBILE LUBE	23615 ALESSANDRO BLV	RCRA NonGen / NLR	Higher	1254, 0.237, East
39	SOUTHERN AUTO SUPPLY	22886 ALESSANDRO BLV	RCRA-SQG	Higher	1289, 0.244, WNW
40	CIRCLE K (FORMER)	22790 ALESSANDRO BLV	LUST, SWEEPS UST, CA FID UST, HIST CORTESE, CER	RS Higher	1807, 0.342, West
41	ALPER CLEANERS	14420 ELSWORTH ST.,	ENVIROSTOR	Lower	3677, 0.696, WSW
42	TOWNGATE ELEMENTARY	ELSWORTH STREET/DRAC	ENVIROSTOR, SCH	Higher	5248, 0.994, NW

TARGET PROPERTY SEARCH RESULTS

The target property was not listed in any of the databases searched by EDR.

DATABASES WITH NO MAPPED SITES

No mapped sites were found in EDR's search of available ("reasonably ascertainable ") government records either on the target property or within the search radius around the target property for the following databases:

STANDARD ENVIRONMENTAL RECORDS

Federal NPL site list	
Proposed NPL	Proposed National Priority List Sites
NPL LIENS	Federal Superfund Liens
Federal Delisted NPL site lis	st
Delisted NPL	National Priority List Deletions
Federal CERCLIS list	
FEDERAL FACILITY	Federal Facility Site Information listing
	Todalar asing the mornautrinuing
Federal CERCLIS NFRAP si	ite list
SEMS-ARCHIVE	Superfund Enterprise Management System Archive
5 / / DOD / DOD / DO	
Federal RCRA CORRACTS	
CORRACTS	Corrective Action Report
Federal RCRA non-CORRA	CTS TSD facilities list
RCRA-TSDF	RCRA - Treatment, Storage and Disposal
Federal RCRA generators li	st
<u> </u>	RCRA - Large Quantity Generators
	RCRA - Large Quantity Generators RCRA - Very Small Quantity Generators (Formerly Conditionally Exempt Small Quantity
	Generators)
Federal institutional control	ls / engineering controls registries
LUCIS	Land Use Control Information System
Fodoval FRMC list	
Federal ERNS list	
ERNS	Emergency Response Notification System

State- and tribal - equivalent NPL

RESPONSE...... State Response Sites

State and tribal landfill and/or solid waste disposal site lists

SWF/LF..... Solid Waste Information System

State and tribal leaking storage tank lists

INDIAN LUST..... Leaking Underground Storage Tanks on Indian Land

State and tribal registered storage tank lists

FEMA UST..... Underground Storage Tank Listing

AST...... Aboveground Petroleum Storage Tank Facilities INDIAN UST...... Underground Storage Tanks on Indian Land

State and tribal voluntary cleanup sites

ADDITIONAL ENVIRONMENTAL RECORDS

Local Brownfield lists

US BROWNFIELDS..... A Listing of Brownfields Sites

Local Lists of Landfill / Solid Waste Disposal Sites

WMUDS/SWAT_____ Waste Management Unit Database

SWRCY...... Recycler Database

HAULERS...... Registered Waste Tire Haulers Listing

INDIAN ODI...... Report on the Status of Open Dumps on Indian Lands

ODI...... Open Dump Inventory

DEBRIS REGION 9..... Torres Martinez Reservation Illegal Dump Site Locations

IHS OPEN DUMPS..... Open Dumps on Indian Land

Local Lists of Hazardous waste / Contaminated Sites

US HIST CDL..... Delisted National Clandestine Laboratory Register

HIST Cal-Sites Historical Calsites Database

SCH...... School Property Evaluation Program

PFAS.......PFAS Contamination Site Location Listing

Local Land Records

LIENS Environmental Liens Listing LIENS 2.... CERCLA Lien Information

DEED...... Deed Restriction Listing

Records of Emergency Release Reports

HMIRS..... Hazardous Materials Information Reporting System CHMIRS...... California Hazardous Material Incident Report System

LDS..... Land Disposal Sites Listing

Other Ascertainable Records

SCRD DRYCLEANERS...... State Coalition for Remediation of Drycleaners Listing

US FIN ASSUR..... Financial Assurance Information

EPA WATCH LIST..... EPA WATCH LIST

2020 COR ACTION...... 2020 Corrective Action Program List

TSCA..... Toxic Substances Control Act

TRIS...... Toxic Chemical Release Inventory System

SSTS..... Section 7 Tracking Systems RMP...... Risk Management Plans

RAATS......RCRA Administrative Action Tracking System

PRP...... Potentially Responsible Parties PADS...... PCB Activity Database System

ICIS...... Integrated Compliance Information System

Act)/TSCA (Toxic Substances Control Act)

MLTS______ Material Licensing Tracking System COAL ASH DOE..... Steam-Electric Plant Operation Data

COAL ASH EPA..... Coal Combustion Residues Surface Impoundments List

PCB TRANSFORMER_____PCB Transformer Registration Database

RADINFO...... Radiation Information Database

HIST FTTS......FIFRA/TSCA Tracking System Administrative Case Listing

DOT OPS..... Incident and Accident Data

CONSENT..... Superfund (CERCLA) Consent Decrees

INDIAN RESERV..... Indian Reservations

FUSRAP_____Formerly Utilized Sites Remedial Action Program

UMTRA..... Uranium Mill Tailings Sites

LEAD SMELTERS..... Lead Smelter Sites

US AIRS...... Aerometric Information Retrieval System Facility Subsystem

US MINES..... Mines Master Index File

ABANDONED MINES..... Abandoned Mines

FINDS......Facility Index System/Facility Registry System DOCKET HWC..... Hazardous Waste Compliance Docket Listing ECHO..... Enforcement & Compliance History Information

FUELS PROGRAM..... EPA Fuels Program Registered Listing

CA BOND EXP. PLAN..... Bond Expenditure Plan

Cortese______ "Cortese" Hazardous Waste & Substances Sites List
CUPA Listings_____ CUPA Resources List

EMI..... Emissions Inventory Data ENF..... Enforcement Action Listing

Financial Assurance Information Listing

HAZNET..... Facility and Manifest Data

ICE.....ICE

HWP..... EnviroStor Permitted Facilities Listing

MINES..... Mines Site Location Listing

MWMP..... Medical Waste Management Program Listing

NPDES...... NPDES Permits Listing

PEST LIC..... Pesticide Regulation Licenses Listing

PROC..... Certified Processors Database

Notify 65..... Proposition 65 Records

UIC Listing

WIP..... Well Investigation Program Case List MILITARY PRIV SITES...... MILITARY PRIV SITES (GEOTRACKER)

PROJECT (GEOTRACKER)

WDR______ Waste Discharge Requirements Listing CIWQS______ California Integrated Water Quality System

CERS..... CERS

MINES MRDS..... Mineral Resources Data System

EDR HIGH RISK HISTORICAL RECORDS

EDR Exclusive Records

EDR MGP..... EDR Proprietary Manufactured Gas Plants EDR Hist Auto..... EDR Exclusive Historical Auto Stations

EDR RECOVERED GOVERNMENT ARCHIVES

Exclusive Recovered Govt. Archives

SURROUNDING SITES: SEARCH RESULTS

Surrounding sites were identified in the following databases.

Elevations have been determined from the USGS Digital Elevation Model and should be evaluated on a relative (not an absolute) basis. Relative elevation information between sites of close proximity should be field verified. Sites with an elevation equal to or higher than the target property have been differentiated below from sites with an elevation lower than the target property.

Page numbers and map identification numbers refer to the EDR Radius Map report where detailed data on individual sites can be reviewed.

Sites listed in bold italics are in multiple databases.

Unmappable (orphan) sites are not considered in the foregoing analysis.

STANDARD ENVIRONMENTAL RECORDS

Federal NPL site list

NPL: Also known as Superfund, the National Priority List database is a subset of CERCLIS and identifies over 1,200 sites for priority cleanup under the Superfund program. The source of this database is the U.S. EPA.

A review of the NPL list, as provided by EDR, and dated 10/25/2019 has revealed that there is 1 NPL site within approximately 1 mile of the target property.

Equal/Higher Elevation	Address	Direction / Distance	Map ID	Page
MARCH AIR FORCE BASE Cerclis ID:: 902761	22 CSG/CC	S 1/4 - 1/2 (0.363 mi.)	0	8
EPA Id: CA4570024527				

Federal CERCLIS list

SEMS: SEMS (Superfund Enterprise Management System) tracks hazardous waste sites, potentially hazardous waste sites, and remedial activities performed in support of EPA's Superfund Program across the United States. The list was formerly know as CERCLIS, renamed to SEMS by the EPA in 2015. The list contains data on potentially hazardous waste sites that have been reported to the USEPA by states, municipalities, private companies and private persons, pursuant to Section 103 of the Comprehensive Environmental Response, Compensation, and Liability Act (CERCLA). This dataset also contains sites which are either proposed to or on the National Priorities List (NPL) and the sites which are in the screening and assessment phase for possible inclusion on the NPL.

A review of the SEMS list, as provided by EDR, and dated 10/25/2019 has revealed that there is 1 SEMS site within approximately 0.5 miles of the target property.

Equal/Higher Elevation	Address	Direction / Distance	Map ID	Page
MARCH AIR FORCE BASE Site ID: 0902761 EPA Id: CA4570024527	22 CSG/CC	S 1/4 - 1/2 (0.363 mi.)	0	8

Federal RCRA generators list

RCRA-SQG: RCRAInfo is EPA's comprehensive information system, providing access to data supporting the Resource Conservation and Recovery Act (RCRA) of 1976 and the Hazardous and Solid Waste Amendments (HSWA) of 1984. The database includes selective information on sites which generate, transport, store, treat and/or dispose of hazardous waste as defined by the Resource Conservation and Recovery Act (RCRA). Small quantity generators (SQGs) generate between 100 kg and 1,000 kg of hazardous waste per month.

A review of the RCRA-SQG list, as provided by EDR, and dated 06/24/2019 has revealed that there are 4 RCRA-SQG sites within approximately 0.25 miles of the target property.

Equal/Higher Elevation	Address	Direction / Distance	Map ID	Page
A 1 CLEANERS	23080 ALESSADRO BLVD	NW 0 - 1/8 (0.049 mi.)	A13	55

FRAZEE PAINT EPA ID:: CAR000209171	14300 GRAHAM ST	SE 1/8 - 1/4 (0.234 mi.)	35	113
Lower Elevation	Address	Direction / Distance	Map ID	Page
SOUTHERN AUTO SUPPLY EPA ID:: CAR000075945	22886 ALESSANDRO BLV	WNW 1/8 - 1/4 (0.244 mi.)	39	136
ARCO FACILITY NO 097 EPA ID:: CAR000102798	22990 ALLESANDRO BLV	WNW 1/8 - 1/4 (0.150 mi.)	C23	80
EPA ID:: CAD983613001				

Federal institutional controls / engineering controls registries

US ENG CONTROLS: A listing of sites with engineering controls in place.

A review of the US ENG CONTROLS list, as provided by EDR, and dated 08/19/2019 has revealed that there is 1 US ENG CONTROLS site within approximately 0.5 miles of the target property.

Equal/Higher Elevation	Address	Direction / Distance	Map ID	Page
MARCH AIR FORCE BASE	22 CSG/CC	S 1/4 - 1/2 (0.363 mi.)	0	8
EPA ID:: CA4570024527				
EPA ID:: CA4570024527				

US INST CONTROL: A listing of sites with institutional controls in place. Institutional controls include administrative measures, such as groundwater use restrictions, construction restrictions, property use restrictions, and post remediation care requirements intended to prevent exposure to contaminants remaining on site. Deed restrictions are generally required as part of the institutional controls.

A review of the US INST CONTROL list, as provided by EDR, and dated 08/19/2019 has revealed that there is 1 US INST CONTROL site within approximately 0.5 miles of the target property.

Equal/Higher Elevation	Address	Direction / Distance	Map ID	Page
MARCH AIR FORCE BASE	22 CSG/CC	S 1/4 - 1/2 (0.363 mi.)	0	8
EPA ID:: CA4570024527				

State- and tribal - equivalent CERCLIS

ENVIROSTOR: The Department of Toxic Substances Control's (DTSC's) Site Mitigation and Brownfields Reuse Program's (SMBRP's) EnviroStor database identifes sites that have known contamination or sites for which there may be reasons to investigate further. The database includes the following site types: Federal Superfund sites (National Priorities List (NPL)); State Response, including Military Facilities and State Superfund; Voluntary Cleanup; and School sites. EnviroStor provides similar information to the information that was available in CalSites, and provides additional site information, including, but not limited to, identification of formerly-contaminated properties that have been released for reuse, properties where environmental deed restrictions have been recorded to prevent inappropriate land uses, and risk characterization information that is used to assess potential impacts to public health and the environment at contaminated sites.

A review of the ENVIROSTOR list, as provided by EDR, and dated 07/29/2019 has revealed that there are

3 ENVIROSTOR sites within approximately 1 mile of the target property.

Equal/Higher Elevation	Address	Direction / Distance	Map ID	Page
TOWNGATE ELEMENTARY Status: No Action Required Facility Id: 33650012	ELSWORTH STREET/DRAC	NW 1/2 - 1 (0.994 mi.)	42	143
Lower Elevation	Address	Direction / Distance	Map ID	Page
RIVERSIDE COUNTY DEP Status: Inactive - Action Required Facility Id: 80000870	14310 FREDERICK STRE	WSW 1/8 - 1/4 (0.136 mi.)	B19	68
ALPER CLEANERS Status: Refer: 1248 Local Agency Facility Id: 33720002	14420 ELSWORTH ST.,	WSW 1/2 - 1 (0.696 mi.)	41	142

State and tribal leaking storage tank lists

LUST: Leaking Underground Storage Tank (LUST) Sites included in GeoTracker. GeoTracker is the Water Boards data management system for sites that impact, or have the potential to impact, water quality in California, with emphasis on groundwater.

A review of the LUST list, as provided by EDR, has revealed that there are 5 LUST sites within approximately 0.5 miles of the target property.

Equal/Higher Elevation	Address	Direction / Distance	Map ID	Page
PLAZA HAND CAR WASH Database: LUST, Date of Government Ver Database: RIVERSIDE CO. LUST, Date of Status: Completed - Case Closed Facility Id: 200521458 Global Id: T0606563337 Facility Status: 9		NW 0 - 1/8 (0.032 mi.) 9	A2	34
THRIFTY OIL #348 Database: LUST REG 8, Date of Governm Database: RIVERSIDE CO. LUST, Date of Facility Status: Preliminary site assessment Facility Id: 95137 Facility Status: 9 Global ID: T0606500421	Government Version: 07/10/201	WNW 1/8 - 1/4 (0.150 mi.) 9	C22	77
THRIFTY OIL STN 348 Database: LUST, Date of Government Ver Status: Completed - Case Closed Global Id: T0606500421	22990 ALESSANDRO rsion: 09/09/2019	WNW 1/8 - 1/4 (0.150 mi.)	C25	82
ALESSANDRO ARCO AM/P Database: LUST REG 8, Date of Governm Database: LUST, Date of Government Ver Database: RIVERSIDE CO. LUST, Date of	sion: 09/09/2019	E 1/8 - 1/4 (0.166 mi.)	D26	85

Status: Completed - Case Closed Facility Status: Case Closed

Facility Id: 200016218

Global Id: T0606500632 Facility Status: 9 Global ID: T0606500632

CIRCLE K (FORMER) 22790 ALESSANDRO BLV W 1/4 - 1/2 (0.342 mi.) 40 137

Database: LUST REG 8, Date of Government Version: 02/14/2005 Database: LUST, Date of Government Version: 09/09/2019

Database: RIVERSIDE CO. LUST, Date of Government Version: 07/10/2019

Status: Completed - Case Closed Facility Status: Case Closed Facility Id: 921020 Global Id: T0606500109

Facility Status: 9 Global ID: T0606500109

CPS-SLIC: Cleanup Program Sites (CPS; also known as Site Cleanups [SC] and formerly known as Spills, Leaks, Investigations, and Cleanups [SLIC] sites) included in GeoTracker. GeoTracker is the Water Boards data management system for sites that impact, or have the potential to impact, water quality in California, with emphasis on groundwater.

A review of the CPS-SLIC list, as provided by EDR, has revealed that there is 1 CPS-SLIC site within approximately 0.5 miles of the target property.

Equal/Higher Elevation	Address	Direction / Distance	Map ID	Page
M&M DRY CLEANERS	23080 ALESSANDRO BOU	NW 0 - 1/8 (0.049 mi.)	A9	52

Database: CPS-SLIC, Date of Government Version: 09/09/2019

Facility Status: Open - Remediation

Global Id: T10000004432

State and tribal registered storage tank lists

UST: The Underground Storage Tank database contains registered USTs. USTs are regulated under Subtitle I of the Resource Conservation and Recovery Act (RCRA). The data come from the State Water Resources Control Board's Hazardous Substance Storage Container Database.

A review of the UST list, as provided by EDR, has revealed that there are 5 UST sites within approximately 0.25 miles of the target property.

Equal/Higher Elevation	Address	Direction / Distance	Map ID	Page
PLAZA HAND CAR WASH Database: UST, Date of Government V Facility Id: 593	23100 ALESSANDRO BLV 'ersion: 09/09/2019	NW 0 - 1/8 (0.032 mi.)	A2	34
TESORO (USA) 63348 Database: RIVERSIDE CO. UST, Date Database: UST, Date of Government V Facility Id: FA0038095 Facility Id: 68		WNW 1/8 - 1/4 (0.150 mi.)	C24	82
ALESSANDRO ARCO AM/P Database: UST, Date of Government V Facility Id: PR24412	23501 ALESSANDRO BLV 'ersion: 09/09/2019	E 1/8 - 1/4 (0.166 mi.)	D26	85
ARCO/SHAMAAH, INC. Database: RIVERSIDE CO. UST, Date Database: UST, Date of Government V		E 1/8 - 1/4 (0.166 mi.)	D28	90

Facility Id: FA0013987

Lower Elevation	Address	Direction / Distance	Map ID	Page
COUNTY OF RIVERSIDE	14290 FREDERICK ST	WSW 1/8 - 1/4 (0.134 mi.)	B18	67
Database DIVERSIDE OF HOT Data	1.0			

Database: RIVERSIDE CO. UST, Date of Government Version: 07/10/2019

Database: UST, Date of Government Version: 09/09/2019

Facility Id: FA0023076

State and tribal Brownfields sites

BROWNFIELDS: A listing of sites the SWRCB considers to be Brownfields since these are sites have come to them through the MOA Process.

A review of the BROWNFIELDS list, as provided by EDR, and dated 09/23/2019 has revealed that there is 1 BROWNFIELDS site within approximately 0.5 miles of the target property.

Eq	ual/Higher Elevation	Address	Direction / Distance	Map ID	Page
М&	M DRY CLEANERS	23080 ALESSANDRO BOU	NW 0 - 1/8 (0.049 mi.)	A9	52

ADDITIONAL ENVIRONMENTAL RECORDS

Local Lists of Hazardous waste / Contaminated Sites

CERS HAZ WASTE: List of sites in the California Environmental Protection Agency (CalEPA) Regulated Site Portal which fall under the Hazardous Chemical Management, Hazardous Waste Onsite Treatment, Household Hazardous Waste Collection, Hazardous Waste Generator, and RCRA LQ HW Generator programs.

A review of the CERS HAZ WASTE list, as provided by EDR, and dated 08/14/2019 has revealed that there are 6 CERS HAZ WASTE sites within approximately 0.25 miles of the target property.

Equal/Higher Elevation	Address	Direction / Distance	Map ID	Page
M & M CLEANERS	23080 ALESSANDRO BLV	NW 0 - 1/8 (0.049 mi.)	A7	49
TESORO (USA) 63348	22990 ALESSANDRO BLV	WNW 1/8 - 1/4 (0.150 mi.)	C20	69
ARCO AM/PM MINI MARK	23501 ALESSANDRO BLV	E 1/8 - 1/4 (0.166 mi.)	D30	91
CHASE AUTO TECH	23615 ALESSANDRO BLV	E 1/8 - 1/4 (0.237 mi.)	F37	129
Lower Elevation	Address	Direction / Distance	Map ID	Page
RIVERSIDE COUNTY WAS	14290 FREDERICK ST	WSW 1/8 - 1/4 (0.134 mi.)	B17	59
FRAZEE PAINT	14300 GRAHAM ST	SE 1/8 - 1/4 (0.234 mi.)	35	113

Local Lists of Registered Storage Tanks

SWEEPS UST: Statewide Environmental Evaluation and Planning System. This underground storage tank listing was updated and maintained by a company contacted by the SWRCB in the early 1990's. The listing is no longer updated or maintained. The local agency is the contact for more information on a site on the SWEEPS list.

A review of the SWEEPS UST list, as provided by EDR, and dated 06/01/1994 has revealed that there are 4 SWEEPS UST sites within approximately 0.25 miles of the target property.

Equal/Higher Elevation	Address	Direction / Distance	Map ID	Page
PLAZA HAND CAR WASH Status: A Tank Status: A Comp Number: 300	23100 ALESSANDRO B	NW 0 - 1/8 (0.032 mi.)	А3	46
THRIFTY OIL #348 Status: A Tank Status: A Comp Number: 4735	22990 ALESSANDRO BLV	WNW 1/8 - 1/4 (0.150 mi.)	C22	77
ARCO AM/PM MINI MARK Status: A Tank Status: A Comp Number: 17	23501 ALESSANDRO BLV	E 1/8 - 1/4 (0.166 mi.)	D30	91
U S POST OFFICE-MORE Status: A Tank Status: A Comp Number: 11115	23580 ALESSANDRO BLV	ENE 1/8 - 1/4 (0.205 mi.)	D32	111

HIST UST: Historical UST Registered Database.

A review of the HIST UST list, as provided by EDR, and dated 10/15/1990 has revealed that there is 1 HIST UST site within approximately 0.25 miles of the target property.

Equal/Higher Elevation	Address	Direction / Distance Map	D Page
THRIFTY OIL STN 348	22990 ALESSANDRO	WNW 1/8 - 1/4 (0.150 mi.) C25	82
Facility Id: 00000004735			

CA FID UST: The Facility Inventory Database contains active and inactive underground storage tank locations. The source is the State Water Resource Control Board.

A review of the CA FID UST list, as provided by EDR, and dated 10/31/1994 has revealed that there are 3 CA FID UST sites within approximately 0.25 miles of the target property.

Equal/Higher Elevation	Address	Direction / Distance	Map ID	Page
THRIFTY OIL #348 Facility Id: 33001092 Status: A	22990 ALESSANDRO BLV	WNW 1/8 - 1/4 (0.150 mi.)	C22	77
ARCO AM/PM MINI MARK Facility Id: 33004554	23501 ALESSANDRO BLV	E 1/8 - 1/4 (0.166 mi.)	D30	91

Status: A

US POST OFFICE-MORE

23580 ALESSANDRO BLV

ENE 1/8 - 1/4 (0.205 mi.) D32

111

Facility Id: 33006873

Status: A

CERS TANKS: List of sites in the California Environmental Protection Agency (CalEPA) Regulated Site Portal which fall under the Aboveground Petroleum Storage and Underground Storage Tank regulatory programs.

A review of the CERS TANKS list, as provided by EDR, and dated 08/14/2019 has revealed that there are 3 CERS TANKS sites within approximately 0.25 miles of the target property.

Equal/Higher Elevation	Address	Direction / Distance	Map ID	Page
TESORO (USA) 63348	22990 ALESSANDRO BLV	WNW 1/8 - 1/4 (0.150 mi.)	C20	69
ARCO AM/PM MINI MARK	23501 ALESSANDRO BLV	E 1/8 - 1/4 (0.166 mi.)	D30	91
Lower Elevation	Address	Direction / Distance	Map ID	Page
RIVERSIDE COUNTY WAS	14290 FREDERICK ST	WSW 1/8 - 1/4 (0.134 mi.)	B17	59

Other Ascertainable Records

RCRA NonGen / NLR: RCRAInfo is EPA's comprehensive information system, providing access to data supporting the Resource Conservation and Recovery Act (RCRA) of 1976 and the Hazardous and Solid Waste Amendments (HSWA) of 1984. The database includes selective information on sites which generate, transport, store, treat and/or dispose of hazardous waste as defined by the Resource Conservation and Recovery Act (RCRA). Non-Generators do not presently generate hazardous waste.

A review of the RCRA NonGen / NLR list, as provided by EDR, and dated 06/24/2019 has revealed that there are 8 RCRA NonGen / NLR sites within approximately 0.25 miles of the target property.

Equal/Higher Elevation	Address	Direction / Distance	Map ID	Page
MORENO VALLEY CLINIC EPA ID:: CAL000125718	23080 ALESSANDRO BLV	NW 0 - 1/8 (0.049 mi.)	A8	51
TESORO USA 63348 EPA ID:: CAL000372977	22990 ALESSANDRO BLV	WNW 1/8 - 1/4 (0.150 mi.)	C21	76
TABASSI INC DBA ALES EPA ID:: CAL000360320	23501 ALESSANDRO BLV	E 1/8 - 1/4 (0.166 mi.)	D27	88
SHAMAAH INC DBA ARCO EPA ID:: CAL000425893	23501 ALESSANDRO BLV	E 1/8 - 1/4 (0.166 mi.)	D29	90
PRESTIGE STATIONS IN EPA ID:: CAR000101832	23501 ALESSANDRO BLV	E 1/8 - 1/4 (0.166 mi.)	D31	109
CHASE AUTO TECH EPA ID:: CAL000379257	23615 ALESSANDRO BLV	E 1/8 - 1/4 (0.237 mi.)	F36	128
SPEEDY MOBILE LUBE EPA ID:: CAL000362865	23615 ALESSANDRO BLV	E 1/8 - 1/4 (0.237 mi.)	F38	135
Lower Elevation	Address	Direction / Distance	Map ID	Page
RIVERSIDE COUNTY DEP	14290 FREDERICK ST	WSW 1/8 - 1/4 (0.134 mi.)	B16	58

EPA ID:: CAL000260330

FUDS: The Listing includes locations of Formerly Used Defense Sites Properties where the US Army Corps Of Engineers is actively working or will take necessary cleanup actions.

A review of the FUDS list, as provided by EDR, and dated 05/15/2019 has revealed that there is 1 FUDS site within approximately 1 mile of the target property.

Lower Elevation	Address	Direction / Distance	Map ID	Page
MARCH FIELD		SW 1/8 - 1/4 (0.207 mi.)	E34	112

DOD: Consists of federally owned or administered lands, administered by the Department of Defense, that have any area equal to or greater than 640 acres of the United States, Puerto Rico, and the U.S. Virgin Islands.

A review of the DOD list, as provided by EDR, and dated 12/31/2005 has revealed that there is 1 DOD site within approximately 1 mile of the target property.

Equal/Higher Elevation	Address	Direction / Distance	Map ID	Page
MARCH AIR FORCE BASE		0 - 1/8 (0.000 mi.)	0	8

ROD: Record of Decision. ROD documents mandate a permanent remedy at an NPL (Superfund) site containing technical and health information to aid the cleanup.

A review of the ROD list, as provided by EDR, and dated 10/25/2019 has revealed that there is 1 ROD site within approximately 1 mile of the target property.

Equal/Higher Elevation	Address	Direction / Distance	Map ID	Page
MARCH AIR FORCE BASE	22 CSG/CC	S 1/4 - 1/2 (0.363 mi.)	0	8
EPA ID:: CA4570024527				

UXO: A listing of unexploded ordnance site locations

A review of the UXO list, as provided by EDR, and dated 12/31/2017 has revealed that there is 1 UXO site within approximately 1 mile of the target property.

Lower Elevation	Address	Direction / Distance	Map ID	Page
MARCH FIELD SKEET RA		SW 1/8 - 1/4 (0.207 mi.)	E33	112

DRYCLEANERS: A list of drycleaner related facilities that have EPA ID numbers. These are facilities with certain SIC codes: power laundries, family and commercial; garment pressing and cleaners' agents; linen supply; coin-operated laundries and cleaning; drycleaning plants except rugs; carpet and upholster cleaning; industrial launderers; laundry and garment services.

A review of the DRYCLEANERS list, as provided by EDR, has revealed that there are 7 DRYCLEANERS sites

within approximately 0.25 miles of the target property.

Equal/Higher Elevation	Address	Direction / Distance	Map ID	Page
M & M CLEANERS, SANG Database: DRYCLEAN SOUTH CO	23080 ALESSANDRO BLV DAST, Date of Government Version: 09	NW 0 - 1/8 (0.049 mi.) 9/27/2019	A4	47
EXPEDIENT CLEANERS I Database: DRYCLEANERS, Date EPA ld: CAL000303565	23080 ALESSANDRO BLV of Government Version: 06/04/2019	NW 0 - 1/8 (0.049 mi.)	A5	47
M & M CLEANERS, TAN Database: DRYCLEAN SOUTH CO	23080 ALESSANDRO BLV DAST, Date of Government Version: 09	(,	A6	48
M & M CLEANERS, EXPE Database: DRYCLEAN SOUTH CO	23080 ALESSANDRO BLV DAST, Date of Government Version: 09	NW 0 - 1/8 (0.049 mi.) 9/27/2019	A10	54
A-1 CLEANERS Database: DRYCLEAN SOUTH CO	23080 ALESSANDRO BLV DAST, Date of Government Version: 09	NW 0 - 1/8 (0.049 mi.) 9/27/2019	A11	54
M & M CLEANERS, HIEU Database: DRYCLEAN SOUTH CO	23080 ALESSANDRO BLV DAST, Date of Government Version: 09	NW 0 - 1/8 (0.049 mi.) 9/27/2019	A12	55
A-1 CLEANER'S Database: DRYCLEAN SOUTH CO	23080 ALESSANDRO BLV DAST, Date of Government Version: 09	NW 0 - 1/8 (0.049 mi.) 9/27/2019	A14	57

HIST CORTESE: The sites for the list are designated by the State Water Resource Control Board [LUST], the Integrated Waste Board [SWF/LS], and the Department of Toxic Substances Control [CALSITES]. This listing is no longer updated by the state agency.

A review of the HIST CORTESE list, as provided by EDR, and dated 04/01/2001 has revealed that there are 3 HIST CORTESE sites within approximately 0.5 miles of the target property.

Equal/Higher Elevation	Address	Direction / Distance	Map ID	Page
THRIFTY OIL #348 Reg ld: 083302648T	22990 ALESSANDRO BLV	WNW 1/8 - 1/4 (0.150 mi.)	C22	77
ARCO AM/PM MINI MARK Reg ld: 083303648T	23501 ALESSANDRO BLV	E 1/8 - 1/4 (0.166 mi.)	D30	91
CIRCLE K (FORMER) Reg Id: 083301110T	22790 ALESSANDRO BLV	W 1/4 - 1/2 (0.342 mi.)	40	137

HWT: A listing of hazardous waste transporters. In California, unless specifically exempted, it is unlawful for any person to transport hazardous wastes unless the person holds a valid registration issued by DTSC. A hazardous waste transporter registration is valid for one year and is assigned a unique registration number.

A review of the HWT list, as provided by EDR, and dated 10/07/2019 has revealed that there is 1 HWT site within approximately 0.25 miles of the target property.

Lower Elevation	Address	Direction / Distance Ma	p ID Page
RIVERSIDE COUNTY DEP Reg Num: 3450	14310 FREDERICK STRE	WSW 1/8 - 1/4 (0.136 mi.) B1	9 68

EDR HIGH RISK HISTORICAL RECORDS

EDR Exclusive Records

EDR Hist Cleaner: EDR has searched selected national collections of business directories and has collected listings of potential dry cleaner sites that were available to EDR researchers. EDR's review was limited to those categories of sources that might, in EDR's opinion, include dry cleaning establishments. The categories reviewed included, but were not limited to dry cleaners, cleaners, laundry, laundromat, cleaning/laundry, wash & dry etc. This database falls within a category of information EDR classifies as "High Risk Historical Records", or HRHR. EDR's HRHR effort presents unique and sometimes proprietary data about past sites and operations that typically create environmental concerns, but may not show up in current government records searches.

A review of the EDR Hist Cleaner list, as provided by EDR, has revealed that there are 2 EDR Hist Cleaner sites within approximately 0.125 miles of the target property.

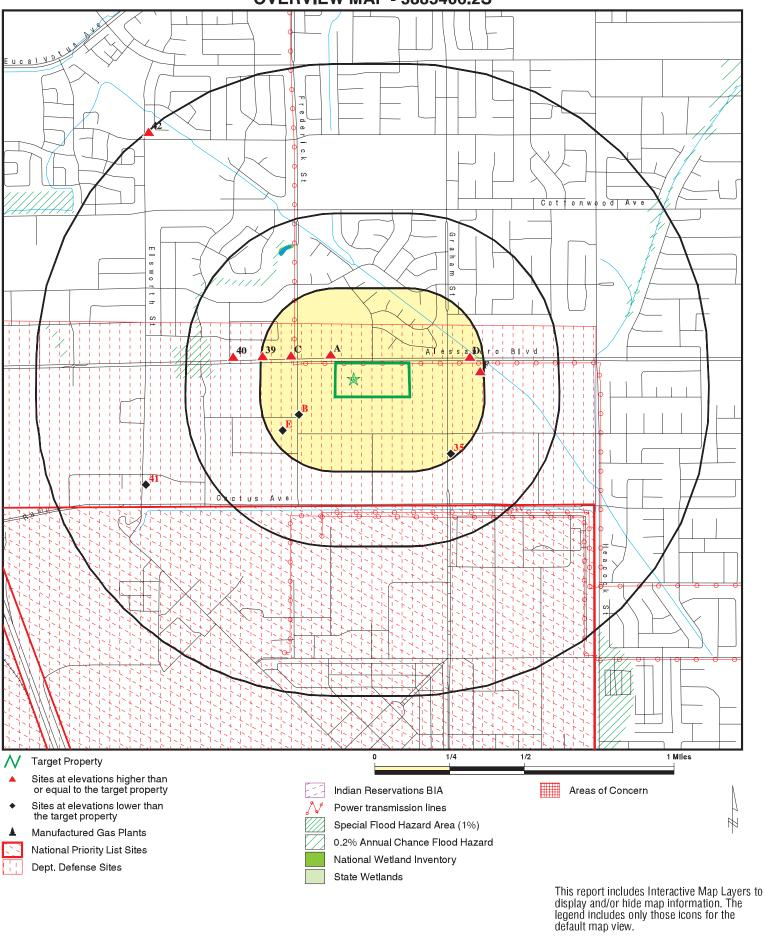
Equal/Higher Elevation	Address	Direction / Distance	Map ID	Page
M AND M CLEANERS	23100 ALESSANDRO BLV	NW 0 - 1/8 (0.032 mi.)	A1	34
A1 CLEANERS	23080 ALESSANDRO BLV	NW 0 - 1/8 (0.049 mi.)	A15	57

Due to poor or inadequate address information, the following sites were not mapped. Count: 4 records.

Site Name Database(s)

HARBOR FREIGHT TOOLS, BRODIAEA WAR UCR - PARKING LOT 6 U.S. AIR FORCE - MARCH AFB (FORMER RIVERSIDE PLUME CERS HAZ WASTE, CERS LUST CPS-SLIC CPS-SLIC

OVERVIEW MAP - 5885406.2S



SITE NAME: 17.7 Acre

LAT/LONG:

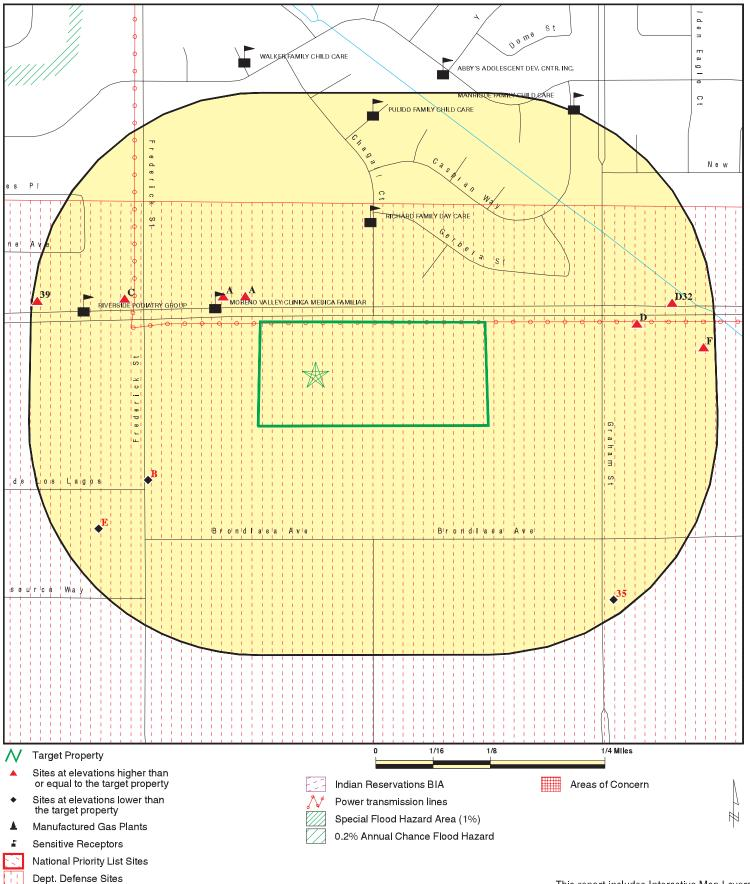
APN 297-170-002, and 297-170-003 MORENO VALLEY CA 92553 ADDRESS: 33.91625 / 117.257877

CLIENT: CONTACT: Partner Engineering and Science, Inc.

Roy Zamarripa INQUIRY#: 5885406.2s

November 26, 2019 4:09 pm DATE:

DETAIL MAP - 5885406.2S



This report includes Interactive Map Layers to display and/or hide map information. The legend includes only those icons for the default map view.

SITE NAME: 17.7 Acre

LAT/LONG:

APN 297-170-002, and 297-170-003 MORENO VALLEY CA 92553 ADDRESS: 33.91625 / 117.257877

CLIENT: Partner Engineering and Science, Inc. CONTACT: Roy Zamarripa

INQUIRY#: 5885406.2s DATE: November 26, 2019 4:11 pm

Copyright © 2019 EDR, Inc. © 2015 TomTom Rel. 2015.

Database	Search Distance (Miles)	Target Property	< 1/8	1/8 - 1/4	1/4 - 1/2	1/2 - 1	> 1	Total Plotted
STANDARD ENVIRONMEN	TAL RECORDS							
Federal NPL site list								
NPL Proposed NPL NPL LIENS	1.000 1.000 1.000		0 0 0	0 0 0	1 0 0	0 0 0	NR NR NR	1 0 0
Federal Delisted NPL sit	e list							
Delisted NPL	1.000		0	0	0	0	NR	0
Federal CERCLIS list								
FEDERAL FACILITY SEMS	0.500 0.500		0 0	0 0	0 1	NR NR	NR NR	0 1
Federal CERCLIS NFRA	P site list							
SEMS-ARCHIVE	0.500		0	0	0	NR	NR	0
Federal RCRA CORRAC	TS facilities li	st						
CORRACTS	1.000		0	0	0	0	NR	0
Federal RCRA non-COR	RACTS TSD f	acilities list						
RCRA-TSDF	0.500		0	0	0	NR	NR	0
Federal RCRA generator	rs list							
RCRA-LQG RCRA-SQG RCRA-VSQG	0.250 0.250 0.250		0 1 0	0 3 0	NR NR NR	NR NR NR	NR NR NR	0 4 0
Federal institutional con engineering controls reg								
LUCIS US ENG CONTROLS US INST CONTROL	0.500 0.500 0.500		0 0 0	0 0 0	0 1 1	NR NR NR	NR NR NR	0 1 1
Federal ERNS list								
ERNS	TP		NR	NR	NR	NR	NR	0
State- and tribal - equiva	alent NPL							
RESPONSE	1.000		0	0	0	0	NR	0
State- and tribal - equiva	alent CERCLIS	8						
ENVIROSTOR	1.000		0	1	0	2	NR	3
State and tribal landfill a solid waste disposal site								
SWF/LF	0.500		0	0	0	NR	NR	0
State and tribal leaking	storage tank l	ists						
LUST	0.500		1	3	1	NR	NR	5

Database	Search Distance (Miles)	Target Property	< 1/8	1/8 - 1/4	1/4 - 1/2	1/2 - 1	> 1	Total Plotted
INDIAN LUST CPS-SLIC	0.500 0.500		0 1	0 0	0 0	NR NR	NR NR	0 1
State and tribal registere	d storage tan	ık lists						
FEMA UST UST AST INDIAN UST	0.250 0.250 0.250 0.250		0 1 0 0	0 4 0 0	NR NR NR NR	NR NR NR NR	NR NR NR NR	0 5 0 0
State and tribal voluntary	/ cleanup site	es						
VCP INDIAN VCP	0.500 0.500		0 0	0 0	0 0	NR NR	NR NR	0 0
State and tribal Brownfie	lds sites							
BROWNFIELDS	0.500		1	0	0	NR	NR	1
ADDITIONAL ENVIRONMEN	TAL RECORDS	<u> </u>						
Local Brownfield lists								
US BROWNFIELDS	0.500		0	0	0	NR	NR	0
Local Lists of Landfill / S Waste Disposal Sites	Colid							
WMUDS/SWAT SWRCY HAULERS INDIAN ODI ODI DEBRIS REGION 9 IHS OPEN DUMPS	0.500 0.500 TP 0.500 0.500 0.500 0.500		0 0 NR 0 0 0	0 0 NR 0 0 0	0 0 NR 0 0 0	NR NR NR NR NR NR	NR NR NR NR NR NR	0 0 0 0 0 0
Local Lists of Hazardous Contaminated Sites	waste /							
US HIST CDL HIST Cal-Sites SCH CDL Toxic Pits CERS HAZ WASTE US CDL PFAS	TP 1.000 0.250 TP 1.000 0.250 TP 0.500		NR 0 0 NR 0 1 NR 0	NR 0 0 NR 0 5 NR 0	NR O NR NR O NR NR O	NR 0 NR NR 0 NR NR NR	NR NR NR NR NR NR NR	0 0 0 0 0 6 0
Local Lists of Registered		ıks						
SWEEPS UST HIST UST CA FID UST CERS TANKS	0.250 0.250 0.250 0.250		1 0 0 0	3 1 3 3	NR NR NR NR	NR NR NR NR	NR NR NR NR	4 1 3 3
Local Land Records								
LIENS	TP		NR	NR	NR	NR	NR	0

Database	Search Distance (Miles)	Target Property	< 1/8	1/8 - 1/4	1/4 - 1/2	1/2 - 1	> 1	Total Plotted
LIENS 2 DEED	TP 0.500		NR 0	NR 0	NR 0	NR NR	NR NR	0 0
Records of Emergency F	Release Repo	rts						
HMIRS CHMIRS LDS MCS SPILLS 90	TP TP TP TP TP		NR NR NR NR NR	NR NR NR NR NR	NR NR NR NR NR	NR NR NR NR NR	NR NR NR NR NR	0 0 0 0
Other Ascertainable Rec	ords							
RCRA NonGen / NLR FUDS DOD SCRD DRYCLEANERS US FIN ASSUR EPA WATCH LIST 2020 COR ACTION TSCA TRIS SSTS ROD RMP RAATS PRP PADS ICIS FTTS MLTS COAL ASH DOE COAL ASH EPA PCB TRANSFORMER RADINFO HIST FTTS DOT OPS CONSENT INDIAN RESERV FUSRAP UMTRA LEAD SMELTERS US AIRS US MINES ABANDONED MINES FINDS DOCKET HWC UXO	0.250 1.000 1.000 0.500 TP TP TP 0.250 TP TP TP 1.000 TP		1 0 1 0 R R O R R R R R R R R R R R R R R O O O O O R R O O R R O O R R O	7 1 0 0 RR 0 RR RR RR RR RR NR O O O O O O O NR O O NR O O NR NR O O O O	NOOORRRRR 1 RRRRRRR ORRRROOOORRRRRRR OOOORRRRRRR OOOOORRRRRR	N O O N N N N N N N O O N N N N N N N N	N N N N N N N N N N N N N N N N N N N	8 1 1 0 0 0 0 0 0 0 0 0 0 0 0 0 0 0 0 0
ECHO FUELS PROGRAM CA BOND EXP. PLAN Cortese CUPA Listings	TP 0.250 1.000 0.500 0.250		NR 0 0 0 0	NR 0 0 0 0	NR NR 0 0 NR	NR NR 0 NR NR	NR NR NR NR NR	0 0 0 0

Database	Search Distance (Miles)	Target Property	< 1/8	1/8 - 1/4	1/4 - 1/2	1/2 - 1	> 1	Total Plotted
DRYCLEANERS	0.250		7	0	NR	NR	NR	7
EMI	TP		NR	NR	NR	NR	NR	0
ENF	TP		NR	NR	NR	NR	NR	0
Financial Assurance	TP		NR	NR	NR	NR	NR	0
HAZNET	TP		NR	NR	NR	NR	NR	0
ICE	TP		NR	NR	NR	NR	NR	0
HIST CORTESE	0.500		0	2	1	NR	NR	3
HWP	1.000		0	0	0	0	NR	0
HWT	0.250		0	1	NR	NR	NR	1
MINES	0.250		0	0	NR	NR	NR	0
MWMP	0.250		0	0	NR	NR	NR	0
NPDES	TP		NR	NR	NR	NR	NR	0
PEST LIC	TP		NR	NR	NR	NR	NR	0
PROC	0.500		0	0	0	NR	NR	0
Notify 65	1.000		0	0	0	0	NR	0
UIC UIC GEO	TP TP		NR NR	NR NR	NR NR	NR NR	NR NR	0 0
WASTEWATER PITS	0.500		0	0	0	NR	NR	0
WDS	TP		NR	NR	NR	NR	NR	0
WIP	0.250		0	0	NR	NR	NR	0
MILITARY PRIV SITES	TP		NR	NR	NR	NR	NR	0
PROJECT	TP		NR	NR	NR	NR	NR	0
WDR	TP		NR	NR	NR	NR	NR	Ő
CIWQS	TP		NR	NR	NR	NR	NR	Ö
CERS	TP		NR	NR	NR	NR	NR	Ō
NON-CASE INFO	TP		NR	NR	NR	NR	NR	0
OTHER OIL GAS	TP		NR	NR	NR	NR	NR	0
PROD WATER PONDS	TP		NR	NR	NR	NR	NR	0
SAMPLING POINT	TP		NR	NR	NR	NR	NR	0
WELL STIM PROJ	TP		NR	NR	NR	NR	NR	0
MINES MRDS	TP		NR	NR	NR	NR	NR	0
EDR HIGH RISK HISTORICA	L RECORDS							
EDR Exclusive Records								
EDR MGP	1.000		0	0	0	0	NR	0
EDR Hist Auto	0.125		0	NR	NR	NR	NR	0
EDR Hist Cleaner	0.125		2	NR	NR	NR	NR	2
EDIT HIST Gleaner	0.120		_	IVIX	1414	IVIX	IVIX	_
EDR RECOVERED GOVERN	IMENT ARCHI	<u>/ES</u>						
Exclusive Recovered Go	vt. Archives							
RGA LF	TP		NR	NR	NR	NR	NR	0
RGA LUST	TP		NR	NR	NR	NR	NR	0
	••		. ***		1411		. •	J
- Totals		0	18	38	7	2	0	65

NOTES:

TP = Target Property

NR = Not Requested at this Search Distance

Sites may be listed in more than one database

Direction Distance

EDR ID Number Elevation Site Database(s) **EPA ID Number**

DOD MARCH AIR FORCE BASE (CLOSED) DOD CUSA143538 Region N/A

MARCH AIR FORCE BASE (CLO (County), CA

< 1/8 1 ft.

1/4-1/2

1919 ft.

DOD:

Air Force DOD Feature 1: Not reported Feature 2: Feature 3: Not reported URL: Not reported

Name 1: March Air Force Base (Closed)

Name 2: Not reported Name 3: Not reported

State: CA DOD Site: Yes

Tile name: **CARIVERSIDE**

NPL MARCH AIR FORCE BASE NPL 1000169261 Region 22 CSG/CC SEMS CA4570024527 South RIVERSIDE, CA 92518 **RCRA-LQG**

US ENG CONTROLS US INST CONTROL ROD PRP

NPL:

Name: MARCH AIR FORCE BASE

Address: 22 CSG/CC

City,State,Zip: RIVERSIDE, CA 92518 CA4570024527 EPA ID:

EPA Region: 9 Federal:

Final Date: 1989-11-21 00:00:00

Site ID: 902761

Latitude: 33.906388999999997 31.940000000000001 Site Score:

Longitude: -117.2557

NPL:

CA4570024527 EPA ID:

NPL Status: Currently on the Final NPL

Category Description: Depth To Aquifer-> 50 And <= 100 Feet

Category Value: 65

EPA ID: CA4570024527

NPL Status: Currently on the Final NPL

Category Description: Distance To Nearest Population-> 0 And <= 1/4 Mile

Category Value:

NPL:

EPA ID: CA4570024527 Site ID: 0902761 Site Status: F Federal Site: Υ EPA Region: 09 Date Proposed: 07/14/89 Date Deleted: Not reported Date Finalized: 11/21/89

Direction Distance

EDR ID Number Elevation Site Database(s) **EPA ID Number**

MARCH AIR FORCE BASE (Continued)

1000169261

NPL:

CA4570024527 EPA ID:

NPL Status: Currently on the Final NPL

Substance ID: Not reported Substance: Not reported CAS #: Not reported Pathway: Not reported Scoring: Not reported

EPA ID: CA4570024527

NPL Status: Currently on the Final NPL

Substance ID: A046

POLYCHLORINATED BIPHENYLS Substance:

CAS #: 1336-36-3

GROUND WATER PATHWAY Pathway:

Scoring:

EPA ID: CA4570024527

NPL Status: Currently on the Final NPL

Substance ID: U210

TETRACHLOROETHENE Substance:

CAS #: 127-18-4

Pathway: **GROUND WATER PATHWAY**

Scoring:

EPA ID: CA4570024527

NPL Status: Currently on the Final NPL

Substance ID:

TRICHLOROETHYLENE (TCE) Substance:

CAS #: 79-01-6

GROUND WATER PATHWAY Pathway:

Scoring:

NPL:

EPA ID: CA4570024527

Conditions at proposal July 14, 1989): March Air Force Base MAFB) Summary:

covers approximately 7,000 acres near Riverside in the Moreno Valley

in Riverside County, California. MAFB is adjacent to light

industrial, agricultural, and residential are

EPA ID: CA4570024527

Summary: as. Established in 1918 as the Alessandro Aviation Field, MAFB has

> served as a training base and refueling operations base. Industrial operations including aircraft maintenance and repair) involved use

of solvents and disposal of solvent wast

EPA ID: CA4570024527

Summary: MAFB is participating in the Installation Restoration

> Program IRP), established in 1978. Under this program, the Department of Defense seeks to identify, investigate, and clean up

contamination from ha ardous materials. As part of

EPA ID: CA4570024527

Summary: IRP, the Air Force investigated 28 potentially contaminated disposal

> areas. MAFB Well No. 1 on-base was found to be contaminated with trichloroethylene, tetrachloroethylene, and cis-1,2-dichloroethylene

Direction Distance

EDR ID Number Elevation Site Database(s) **EPA ID Number**

MARCH AIR FORCE BASE (Continued)

1000169261

at levels that exceed State drinking wat

EPA ID: CA4570024527

Summary: er standards. It was taken out of service. Soils on the base are

contaminated with toluene and ben ene. An estimated 11,600 people

obtain drinking water from municipal wells within 3 miles of ha

ardous substances on MAFB. The Air Force

EPA ID: CA4570024527

Summary: is conducting a remedial investigation/ feasibility study RI/FS) to

> determine the type and extent of contamination at the base and identify alternatives for remedial action. Status November

21, 1989): Field work continues on the RI/FS.

CA4570024527 EPA ID: Summary: Not reported

NPL:

CA4570024527 EPA ID:

NPL Status: Final Proposed Date: 07/14/1989 Final Date: 11/21/1989 Deleted Date: Not reported

NPL:

EPA ID: CA4570024527

NPL Name: MARCH AIR FORCE BASE

SEMS:

Site ID: 0902761 EPA ID: CA4570024527

Cong District: 41,43 FIPS Code: 06065 Latitude: 33.906389 Longitude: -117.255700

FF:

NPL: Currently on the Final NPL

Non NPL Status: Not reported

SEMS Detail:

Region: 09 Site ID: 0902761 EPA ID: CA4570024527

Site Name: MARCH AIR FORCE BASE

NPL: FF: Υ OU: 02 Action Code: RO Action Name: ROD SEQ:

Start Date: 2004-05-11 04:00:00 Finish Date: 5/11/2004 4:00:00 AM

Qual: Not reported Current Action Lead: Fed Fac

Direction Distance

Elevation Site Database(s) EPA ID Number

MARCH AIR FORCE BASE (Continued)

1000169261

EDR ID Number

 Region:
 09

 Site ID:
 0902761

 EPA ID:
 CA4570024527

Site Name: MARCH AIR FORCE BASE

 NPL:
 F

 FF:
 Y

 OU:
 02

 Action Code:
 RO

 Action Name:
 ROD

 SEQ:
 5

Start Date: 2005-09-30 04:00:00 Finish Date: 9/30/2005 4:00:00 AM

Qual: Not reported Current Action Lead: Fed Fac

 Region:
 09

 Site ID:
 0902761

 EPA ID:
 CA4570024527

Site Name: MARCH AIR FORCE BASE

 NPL:
 F

 FF:
 Y

 OU:
 00

 Action Code:
 AR

Action Name: ADMIN REC

SEQ:

Start Date: 2000-10-24 04:00:00
Finish Date: Not reported
Qual: Not reported
Current Action Lead: EPA Perf

 Region:
 09

 Site ID:
 0902761

 EPA ID:
 CA4570024527

Site Name: MARCH AIR FORCE BASE

 NPL:
 F

 FF:
 Y

 OU:
 01

 Action Code:
 LX

 Action Name:
 FF RD

 SEQ:
 1

Start Date: 1996-04-07 05:00:00 Finish Date: 4/18/1996 4:00:00 AM

Qual: Not reported Current Action Lead: Fed Fac

 Region:
 09

 Site ID:
 0902761

 EPA ID:
 CA4570024527

Site Name: MARCH AIR FORCE BASE

 NPL:
 F

 FF:
 Y

 OU:
 04

 Action Code:
 LW

 Action Name:
 FF RI/FS

 SEQ:
 2

 Start Date:
 1990-09-27 04:00:00

 Finish Date:
 9/29/2005 4:00:00 AM

Direction Distance

EDR ID Number Elevation Site Database(s) **EPA ID Number**

MARCH AIR FORCE BASE (Continued)

1000169261

Qual: Not reported Current Action Lead: Fed Fac

Region: 09 Site ID: 0902761 EPA ID: CA4570024527

Site Name: MARCH AIR FORCE BASE

NPL: FF: Υ OU: 04 Action Code: RO Action Name: ROD SEQ:

Start Date: 2005-09-29 04:00:00 9/29/2005 4:00:00 AM Finish Date:

Qual: Not reported Fed Fac **Current Action Lead:**

Region: 09 0902761 Site ID: EPA ID: CA4570024527

Site Name: MARCH AIR FORCE BASE

NPL: FF: Υ OU: 01 Action Code: LY Action Name: FF RA SEQ:

1996-03-05 05:00:00 Start Date: Finish Date: Not reported Qual: Not reported **Current Action Lead:** Fed Fac

Region: 09 Site ID: 0902761 EPA ID: CA4570024527

Site Name: MARCH AIR FORCE BASE

NPL: F FF: Υ OU: 02 Action Code: LW Action Name: FF RI/FS SEQ:

Start Date: 1995-07-01 04:00:00 Finish Date: 7/1/1997 4:00:00 AM

Qual: Not reported **Current Action Lead:** Fed Fac

Region: 09 Site ID: 0902761 EPA ID: CA4570024527

Site Name: MARCH AIR FORCE BASE

NPL: F FF: Υ OU: 02 Action Code: RO Action Name: ROD

Direction Distance

EDR ID Number Elevation Site Database(s) **EPA ID Number**

MARCH AIR FORCE BASE (Continued)

1000169261

SEQ:

2004-04-01 05:00:00 Start Date: Finish Date: 4/1/2004 5:00:00 AM Qual: Not reported Current Action Lead: Fed Fac

Region: 09 Site ID: 0902761 EPA ID: CA4570024527 Site Name: MARCH AIR FORCE BASE

NPL: FF: Υ OU: 01 Action Code: LW FF RI/FS Action Name:

SEQ:

1990-09-27 04:00:00 Start Date: Finish Date: 6/20/1996 4:00:00 AM

Qual: Not reported Current Action Lead: Fed Fac

09 Region: Site ID: 0902761 EPA ID: CA4570024527

MARCH AIR FORCE BASE Site Name:

NPL: FF: Υ OU: 01 Action Code: RO Action Name: ROD SEQ:

Start Date: 1996-06-20 04:00:00 Finish Date: 6/20/1996 4:00:00 AM

Qual: Not reported Fed Fac Current Action Lead:

Region: 09 Site ID: 0902761 EPA ID: CA4570024527

MARCH AIR FORCE BASE Site Name:

NPL: FF: OU: 02 Action Code: LW Action Name: FF RI/FS

SEQ:

1992-01-24 05:00:00 Start Date: 4/30/1995 4:00:00 AM Finish Date:

Not reported Qual: Fed Fac **Current Action Lead:**

Region: 09 0902761 Site ID: EPA ID: CA4570024527

MARCH AIR FORCE BASE Site Name:

NPL: Υ FF:

Direction Distance

Elevation Site Database(s) EPA ID Number

MARCH AIR FORCE BASE (Continued)

1000169261

EDR ID Number

 OU:
 05

 Action Code:
 LW

 Action Name:
 FF RI/FS

 SEQ:
 5

 Start Date:
 2005-10-30 04:00:00

 Finish Date:
 5/21/2015 5:00:00 AM

Qual: Not reported Current Action Lead: Fed Fac

 Region:
 09

 Site ID:
 0902761

 EPA ID:
 CA4570024527

Site Name: MARCH AIR FORCE BASE

 NPL:
 F

 FF:
 Y

 OU:
 05

 Action Code:
 RO

 Action Name:
 ROD

 SEQ:
 6

Start Date: 2019-04-22 04:00:00 Finish Date: 4/22/2019 4:00:00 AM

Qual: R
Current Action Lead: Fed Fac

 Region:
 09

 Site ID:
 0902761

 EPA ID:
 CA4570024527

Site Name: MARCH AIR FORCE BASE

 NPL:
 F

 FF:
 Y

 OU:
 01

 Action Code:
 EE

 Action Name:
 EE/CA

 SEQ:
 1

Start Date: 2018-11-12 05:00:00 Finish Date: 11/12/2018 5:00:00 AM

Qual: Not reported Current Action Lead: Fed Fac

 Region:
 09

 Site ID:
 0902761

 EPA ID:
 CA4570024527

Site Name: MARCH AIR FORCE BASE

 NPL:
 F

 FF:
 Y

 OU:
 00

 Action Code:
 SI

 Action Name:
 SI

 SEQ:
 1

Start Date: 1987-06-01 04:00:00 Finish Date: 6/1/1987 4:00:00 AM

Qual: L

Current Action Lead: Fed Fac

 Region:
 09

 Site ID:
 0902761

 EPA ID:
 CA4570024527

Direction Distance

EDR ID Number Elevation Site Database(s) **EPA ID Number**

MARCH AIR FORCE BASE (Continued)

1000169261

Site Name: MARCH AIR FORCE BASE

NPL: F FF: Υ OU: 00 Action Code: NF Action Name: **NPL FINL**

SEQ:

Start Date: 1989-11-21 05:00:00 Finish Date: 11/21/1989 5:00:00 AM

Qual: Not reported **Current Action Lead: EPA Perf**

09 Region: Site ID: 0902761 EPA ID: CA4570024527

Site Name: MARCH AIR FORCE BASE

NPL: FF: Υ OU: 00 Action Code: DS **DISCVRY** Action Name:

SEQ:

Start Date: 1985-02-01 06:00:00 Finish Date: 2/1/1985 6:00:00 AM Qual: Not reported Current Action Lead: Fed Fac

Region: 09 Site ID: 0902761 EPA ID: CA4570024527

MARCH AIR FORCE BASE Site Name:

NPL: FF: OU: 00 Action Code: NΡ

Action Name: **PROPOSED**

SEQ:

1989-07-14 04:00:00 Start Date: Finish Date: 7/14/1989 4:00:00 AM

Qual: Not reported Current Action Lead: EPA Perf

Region: 09 Site ID: 0902761 EPA ID: CA4570024527

Site Name: MARCH AIR FORCE BASE

NPL: F FF: Υ OU: 00 Action Code: HR Action Name: HAZRANK

SEQ:

Start Date: 1987-06-01 04:00:00 Finish Date: 6/1/1987 4:00:00 AM Qual: Not reported Current Action Lead: **EPA Perf**

Direction Distance

Elevation Site Database(s) EPA ID Number

MARCH AIR FORCE BASE (Continued)

1000169261

EDR ID Number

 Region:
 09

 Site ID:
 0902761

 EPA ID:
 CA4570024527

Site Name: MARCH AIR FORCE BASE

 NPL:
 F

 FF:
 Y

 OU:
 00

 Action Code:
 PA

 Action Name:
 PA

 SEQ:
 1

Start Date: 1987-02-01 05:00:00 Finish Date: 2/1/1987 5:00:00 AM

Qual: L

Current Action Lead: Fed Fac

RCRA-LQG:

Date form received by agency: 2016-02-29 00:00:00.0
Facility name: MARCH AIR RESERVE BASE

Facility address: 610 MEYER DR

BLDG 2403

MARCH ARB, CA 92518

EPA ID: CA4570024527
Mailing address: MEYER DR

BLDG 2403

MARCH ARB, CA 92518
Contact: CRAIG HUNTER
Contact address: MEYER DR BLDG 2403

MARCH ARB, CA 92518

Contact country: US

Contact telephone: 951-655-5082

Contact email: CRAIG.HUNTER.1@US.AF.MIL

EPA Region: 09 Land type: Federal

Classification: Large Quantity Generator

Description: Handler: generates 1,000 kg or more of hazardous waste during any

calendar month; or generates more than 1 kg of acutely hazardous waste during any calendar month; or generates more than 100 kg of any residue or contaminated soil, waste or other debris resulting from the cleanup of a spill, into or on any land or water, of acutely hazardous waste during any calendar month; or generates 1 kg or less of acutely hazardous waste during any calendar month, and accumulates more than 1 kg of acutely hazardous waste at any time; or generates 100 kg or less of any residue or contaminated soil, waste or other debris resulting from the cleanup of a spill, into or on any land or water, of acutely hazardous waste during any calendar month, and accumulates more than

100 kg of that material at any time

Owner/Operator Summary:

Owner/operator name: GEN. RUSSELL A. MUNCY

Owner/operator address: Not reported Not reported

Owner/operator country: Not reported Owner/operator telephone: Not reported Owner/operator email: Not reported Owner/operator fax: Not reported

Direction Distance

Elevation Site Database(s) EPA ID Number

MARCH AIR FORCE BASE (Continued)

1000169261

EDR ID Number

Owner/operator extension: Not reported Legal status: Federal Owner/Operator Type: Operator

Owner/Op start date: 2013-11-01 00:00:00.0

Owner/Op end date: Not reported

Owner/operator name: US AIR FORCE
Owner/operator address: GRAEBER BLDG 470
MARCH ARB, CA 92518

Owner/operator country: US

Owner/operator telephone: 951-655-4665
Owner/operator email: Not reported
Owner/operator fax: Not reported
Owner/operator extension: Not reported
Legal status: Federal
Owner/Operator Type: Owner

Owner/Op start date: 1945-01-01 00:00:00.0

Owner/Op end date: Not reported

Handler Activities Summary:

U.S. importer of hazardous waste: Nο Mixed waste (haz. and radioactive): No Recycler of hazardous waste: No Transporter of hazardous waste: No Treater, storer or disposer of HW: No Underground injection activity: No On-site burner exemption: No Furnace exemption: No Used oil fuel burner: No Used oil processor: No User oil refiner: No Used oil fuel marketer to burner: No Used oil Specification marketer: No Used oil transfer facility: No Used oil transporter: No

Universal Waste Summary:

Waste type: Thermostats

Accumulated waste on-site: Yes
Generated waste on-site: No

Waste type: Batteries
Accumulated waste on-site: Yes
Generated waste on-site: No

Waste type: Lamps
Accumulated waste on-site: Yes
Generated waste on-site: No

Historical Generators:

Date form received by agency: 2014-10-22 00:00:00.0
Site name: MARCH AIR RESERVE BASE
Classification: Large Quantity Generator

Date form received by agency: 2013-03-20 00:00:00.0

Site name: MARCH AIR RESERVE BASE

Direction Distance

Elevation Site Database(s) EPA ID Number

MARCH AIR FORCE BASE (Continued)

1000169261

EDR ID Number

Classification: Large Quantity Generator

Date form received by agency: 2010-07-15 00:00:00.0
Site name: MARCH AIR RESERVE BASE
Classification: Large Quantity Generator

Date form received by agency: 2008-03-26 00:00:00.0
Site name: MARCH AIR RESERVE BASE
Classification: Large Quantity Generator

Date form received by agency: 2006-02-08 00:00:00.0
Site name: MARCH AIR RESERVE BASE
Classification: Large Quantity Generator

Date form received by agency: 2004-02-25 00:00:00.0
Site name: MARCH AIR RESERVE BASE
Classification: Large Quantity Generator

Date form received by agency: 2002-04-10 00:00:00.0
Site name: MARCH AIR RESERVE BASE
Classification: Large Quantity Generator

Date form received by agency: 2000-10-12 00:00:00.0
Site name: MARCH ARB CA
Classification: Large Quantity Generator

Date form received by agency: 2000-07-14 00:00:00.0
Site name: MARCH AIR RESERVE BASE
Classification: Large Quantity Generator

Date form received by agency: 1999-03-04 00:00:00.0
Site name: MARCH ARB, CA
Classification: Large Quantity Generator

Date form received by agency: 1996-09-01 00:00:00.0
Site name: MARCH AIR RESERVE BASE
Classification: Large Quantity Generator

Date form received by agency: 1996-03-26 00:00:00.0
Site name: MARCH AFB, CA
Classification: Large Quantity Generator

Date form received by agency: 1994-03-31 00:00:00.0
Site name: MARCH AIR FORCE BASE, CA
Classification: Large Quantity Generator

Date form received by agency: 1992-03-30 00:00:00.0
Site name: MARCH AIR FORCE BASE
Classification: Large Quantity Generator

Hazardous Waste Summary:

. Waste code: 141

Waste name: Off-specification, aged, or surplus inorganics

Waste code: 151

. Waste name: Asbestos-containing waste

Map ID MAP FINDINGS
Direction

Distance Elevation

Site Database(s) EPA ID Number

MARCH AIR FORCE BASE (Continued)

1000169261

EDR ID Number

. Waste code: 181

Waste name: Other inorganic solid waste

. Waste code: 214

. Waste name: Unspecified solvent mixture

Waste code: 223

. Waste name: Unspecified oil-containing waste

. Waste code: 241

Waste name: Tank bottom waste

Waste code: 281
Waste name: Adhesives

Waste code: 331

. Waste name: Off-specification, aged, or surplus organics

Waste code: 342

Waste name: Organic liquids with metals (see 121)

Waste code: 343

Waste name: Unspecified organic liquid mixture

Waste code: 352

. Waste name: Other organic solids

. Waste code: 461

Waste name: Degreasing sludge

. Waste code: 541

. Waste name: Photochemicals / photo processing waste

. Waste code: 723

. Waste name: Liquids with chromium (VI) > 500 mg/l

. Waste code: 791

. Waste name: Liquids with pH < 2

Waste code: 792

Waste name: Liquids with pH < 2 with metals

. Waste code: D001

Waste name: IGNITABLE WASTE

. Waste code: D002

Waste name: CORROSIVE WASTE

. Waste code: D003

Waste name: REACTIVE WASTE

. Waste code: D004 . Waste name: ARSENIC

Waste code: D005
Waste name: BARIUM

Map ID MAP FINDINGS
Direction

Distance EDR ID Number Elevation Site EDR ID Number Database(s) EPA ID Number

MARCH AIR FORCE BASE (Continued)

1000169261

. Waste code: D006 . Waste name: CADMIUM

Waste code: D007

. Waste name: CHROMIUM

. Waste code: D008 . Waste name: LEAD

Waste code: D009
Waste name: MERCURY

. Waste code: D011
. Waste name: SILVER

Waste code: D018
Waste name: BENZENE

Waste code: D021

. Waste name: CHLOROBENZENE

Waste code: D035

Waste name: METHYL ETHYL KETONE

Waste code: F001

Waste name: THE FOLLOWING SPENT HALOGENATED SOLVENTS USED IN DEGREASING:

TETRACHLOROETHYLENE, TRICHLORETHYLENE, METHYLENE CHLORIDE, 1.1.1-TRICHLOROETHANE, CARBON TETRACHLORIDE AND CHLORINATED

FLUOROCARBONS; ALL SPENT SOLVENT MIXTURES/BLENDS USED IN DEGREASING CONTAINING, BEFORE USE, A TOTAL OF TEN PERCENT OR MORE (BY VOLUME) OF ONE OR MORE OF THE ABOVE HALOGENATED SOLVENTS OR THOSE SOLVENTS LISTED

IN F002, F004, AND F005; AND STILL BOTTOMS FROM THE RECOVERY OF THESE

SPENT SOLVENTS AND SPENT SOLVENT MIXTURES.

Waste code: F002

Waste name: THE FOLLOWING SPENT HALOGENATED SOLVENTS: TETRACHLOROETHYLENE,

METHYLENE CHLORIDE, TRICHLOROETHYLENE, 1,1,1-TRICHLOROETHANE,

CHLOROBENZENE, 1,1,2-TRICHLORO-1,2,2-TRIFLUOROETHANE,

ORTHO-DICHLOROBENZENE, TRICHLOROFLUOROMETHANE, AND 1,1,2,

TRICHLOROETHANE; ALL SPENT SOLVENT MIXTURES/BLENDS CONTAINING, BEFORE USE, A TOTAL OF TEN PERCENT OR MORE (BY VOLUME) OF ONE OR MORE OF THE ABOVE HALOGENATED SOLVENTS OR THOSE SOLVENTS LISTED IN F001, F004, AND F005; AND STILL BOTTOMS FROM THE RECOVERY OF THESE SPENT SOLVENTS AND

SPENT SOLVENT MIXTURES.

Waste code: F003

. Waste name: THE FOLLOWING SPENT NONHALOGENATED SOLVENTS: XYLENE, ACETONE, ETHYL ACETATE, ETHYL BENZENE, ETHYL ETHER, METHYL ISOBUTYL KETONE, N-BUTYL

ALCOHOL, CYCLOHEXANONE, AND METHANOL; ALL SPENT SOLVENT MIXTURES/BLENDS CONTAINING, BEFORE USE, ONLY THE ABOVE SPENT NONHALOGENATED SOLVENTS; AND ALL SPENT SOLVENT MIXTURES/BLENDS CONTAINING, BEFORE USE, ONE OR MORE OF THE ABOVE NONHALOGENATED SOLVENTS, AND A TOTAL OF TEN PERCENT OR MORE (BY VOLUME) OF ONE OR MORE OF THOSE SOLVENTS LISTED IN F001, F002, F004, AND F005; AND STILL

BOTTOMS FROM THE RECOVERY OF THESE SPENT SOLVENTS AND SPENT SOLVENT

MIXTURES.

Direction Distance Elevation

EPA ID Number Site Database(s)

MARCH AIR FORCE BASE (Continued)

1000169261

EDR ID Number

Waste code: F005

THE FOLLOWING SPENT NONHALOGENATED SOLVENTS: TOLUENE, METHYL ETHYL Waste name:

KETONE, CARBON DISULFIDE, ISOBUTANOL, PYRIDINE, BENZENE,

2-ETHOXYETHANOL, AND 2-NITROPROPANE; ALL SPENT SOLVENT MIXTURES/BLENDS CONTAINING, BEFORE USE, A TOTAL OF TEN PERCENT OR MORE (BY VOLUME) OF ONE OR MORE OF THE ABOVE NONHALOGENATED SOLVENTS OR THOSE SOLVENTS LISTED IN F001, F002, OR F004; AND STILL BOTTOMS FROM THE RECOVERY OF

THESE SPENT SOLVENTS AND SPENT SOLVENT MIXTURES.

Waste code: P098

POTASSIUM CYANIDE (OR) POTASSIUM CYANIDE K(CN) Waste name:

Waste code: U188 **PHENOL** Waste name:

Waste code: 11227

1,1,2-TRICHLOROETHANE (OR) ETHANE, 1,1,2-TRICHLORO-Waste name:

Biennial Reports:

Last Biennial Reporting Year: 2017

Annual Waste Handled:

Waste code:

IGNITABLE HAZARDOUS WASTES ARE THOSE WASTES WHICH HAVE A FLASHPOINT OF Waste name:

LESS THAN 140 DEGREES FAHRENHEIT AS DETERMINED BY A PENSKY-MARTENS CLOSED CUP FLASH POINT TESTER. ANOTHER METHOD OF DETERMINING THE FLASH POINT OF A WASTE IS TO REVIEW THE MATERIAL SAFETY DATA SHEET. WHICH CAN BE OBTAINED FROM THE MANUFACTURER OR DISTRIBUTOR OF THE MATERIAL. LACQUER THINNER IS AN EXAMPLE OF A COMMONLY USED SOLVENT

WHICH WOULD BE CONSIDERED AS IGNITABLE HAZARDOUS WASTE.

15899.4 Amount (Lbs):

Waste code: D002

A WASTE WHICH HAS A PH OF LESS THAN 2 OR GREATER THAN 12.5 IS Waste name:

CONSIDERED TO BE A CORROSIVE HAZARDOUS WASTE. SODIUM HYDROXIDE, A CAUSTIC SOLUTION WITH A HIGH PH, IS OFTEN USED BY INDUSTRIES TO CLEAN OR DEGREASE PARTS. HYDROCHLORIC ACID, A SOLUTION WITH A LOW PH, IS USED BY MANY INDUSTRIES TO CLEAN METAL PARTS PRIOR TO PAINTING. WHEN THESE CAUSTIC OR ACID SOLUTIONS BECOME CONTAMINATED AND MUST BE

DISPOSED, THE WASTE WOULD BE A CORROSIVE HAZARDOUS WASTE.

Amount (Lbs): 186

Waste code: D003

A MATERIAL IS CONSIDERED TO BE A REACTIVE HAZARDOUS WASTE IF IT IS Waste name:

NORMALLY UNSTABLE, REACTS VIOLENTLY WITH WATER, GENERATES TOXIC GASES WHEN EXPOSED TO WATER OR CORROSIVE MATERIALS, OR IF IT IS CAPABLE OF DETONATION OR EXPLOSION WHEN EXPOSED TO HEAT OR A FLAME. ONE EXAMPLE

OF SUCH WASTE WOULD BY WASTE GUNPOWDER.

Amount (Lbs): 1

Waste code: D005 Waste name: BARIUM Amount (Lbs):

8

Waste code: D006 Waste name: CADMIUM

Amount (Lbs): 843

Direction Distance Elevation

nce EDR ID Number tition Site Database(s) EPA ID Number

MARCH AIR FORCE BASE (Continued)

1000169261

Waste code: D007

Waste name: CHROMIUM

Amount (Lbs): 1026

Waste code: D008
Waste name: LEAD
Amount (Lbs): 843

Waste code: D009
Waste name: MERCURY

Amount (Lbs): 2

Waste code: D011
Waste name: SILVER
Amount (Lbs): 1

Waste code: D018
Waste name: BENZENE
Amount (Lbs): 3436

Waste code: D035

Waste name: METHYL ETHYL KETONE

Amount (Lbs): 11381

Facility Has Received Notices of Violations:

Regulation violated: FR - 262.30-34.C
Area of violation: Generators - General
Date violation determined: 1995-04-27 00:00:00.0
Date achieved compliance: 2000-04-27 00:00:00.0

Violation lead agency: EPA

Enforcement action: WRITTEN INFORMAL Enforcement action date: 1995-04-28 00:00:00.0

Enf. disposition status:

Enf. disp. status date:

Enforcement lead agency:

Proposed penalty amount:

Final penalty amount:

Paid penalty amount:

Not reported

Not reported

Not reported

Not reported

Not reported

Regulation violated: FR - 262.10-12.A
Area of violation: Generators - General
Date violation determined: 1984-03-05 00:00:00.0
Date achieved compliance: 1995-04-04 00:00:00.0

Violation lead agency: EPA

Enforcement action: WRITTEN INFORMAL Enforcement action date: 1984-05-18 00:00:00.0

Enf. disposition status:

Enf. disp. status date:

Enforcement lead agency:

Not reported

Not reported

EPA

Proposed penalty amount: Not reported Final penalty amount: Not reported Paid penalty amount: Not reported

Evaluation Action Summary:

Evaluation date: 2006-11-02 00:00:00.0

Direction Distance

Elevation Site Database(s) EPA ID Number

MARCH AIR FORCE BASE (Continued)

1000169261

EDR ID Number

Evaluation: COMPLIANCE EVALUATION INSPECTION ON-SITE

Area of violation:

Date achieved compliance:

Evaluation lead agency:

Not reported

State

Evaluation date: 1996-05-06 00:00:00.0 Evaluation: FOLLOW-UP INSPECTION

Area of violation:

Date achieved compliance:

Evaluation lead agency:

Not reported

Not reported

State

Evaluation date: 1995-04-04 00:00:00.0

Evaluation: COMPLIANCE EVALUATION INSPECTION ON-SITE

Area of violation: Generators - General Date achieved compliance: 2000-04-27 00:00:00.0

Evaluation lead agency: EPA

Evaluation date: 1984-03-05 00:00:00.0

Evaluation: COMPLIANCE EVALUATION INSPECTION ON-SITE

Area of violation: Generators - General Date achieved compliance: 1995-04-04 00:00:00.0

Evaluation lead agency: EPA

SIte:

Name: MARCH AIR FORCE BASE

Address: 22 CSG/CC Address 2: Not reported

City, State, Zip: RIVERSIDE, CA 92518

 Event Code:
 Not reported

 Action Taken Date:
 09/30/2005

 EPA ID:
 CA4570024527

 Site ID:
 0902761

Action Name: RECORD OF DECISION

Action ID: 005 Operable Unit: 02 Action Completion Date: 09/30/2005 Contaminated Media: Groundwater **Engineering Control:** No Action Contact Name: Not reported Contact Telephone: Not reported Not reported Event:

Media:

Engineering Control: Bioremediation (Ex-Situ)

EPA ID: CA4570024527

 Contaminated Media:
 Soil

 Site ID:
 0902761

 Action ID:
 001

 Action Completion Date:
 08/24/2000

Operable Unit: 01

Action Name: Explanation Of Significant Differences

Action Taken Date: 10/31/2000
Event Code: Not reported
Contact Name: Not reported
Contact Telephone: Not reported
Event: Not reported

Engineering Control: Discharge

Distance Elevation

on Site Database(s) EPA ID Number

MARCH AIR FORCE BASE (Continued)

1000169261

EDR ID Number

 EPA ID:
 CA4570024527

 Contaminated Media:
 Groundwater

 Site ID:
 0902761

 Action ID:
 001

 Action Completion Date:
 06/20/1996

 Operable Unit:
 01

Action Name: RECORD OF DECISION

Action Taken Date: 06/30/1996
Event Code: Not reported
Contact Name: Not reported
Contact Telephone: Not reported
Event: Not reported

Engineering Control: Extraction
EPA ID: CA4570024527
Contaminated Media: Groundwater
Site ID: 0902761
Action ID: 001

Action Completion Date: 06/20/1996

Operable Unit: 01

Action Name: RECORD OF DECISION

Action Taken Date: 06/30/1996
Event Code: Not reported
Contact Name: Not reported
Contact Telephone: Not reported
Event: Not reported

Engineering Control: Liquid Phase Carbon Adsorption

 EPA ID:
 CA4570024527

 Contaminated Media:
 Groundwater

 Site ID:
 0902761

 Action ID:
 001

 Action Completion Date:
 06/20/1996

Operable Unit: 01

Action Name: RECORD OF DECISION

Action Taken Date: 06/30/1996
Event Code: Not reported
Contact Name: Not reported
Contact Telephone: Not reported
Event: Not reported

Engineering Control: Monitoring
EPA ID: CA4570024527
Contaminated Media: Groundwater
Site ID: 0902761
Action ID: 001

Action Completion Date: 06/20/1996

Operable Unit:

Action Name: RECORD OF DECISION

Action Taken Date: 06/30/1996
Event Code: Not reported
Contact Name: Not reported
Contact Telephone: Not reported
Event: Not reported

Engineering Control: Other, (N.O.S.)
EPA ID: CA4570024527

Distance Elevation

Site Database(s) EPA ID Number

MARCH AIR FORCE BASE (Continued)

1000169261

EDR ID Number

Contaminated Media: Groundwater
Site ID: 0902761
Action ID: 001
Action Completion Date: 06/20/1996

Operable Unit: 01
Action Name: RECORD OF DECISION

Action Taken Date: 06/30/1996
Event Code: Not reported
Contact Name: Not reported
Contact Telephone: Not reported
Event: Not reported

Engineering Control: Cap

EPA ID: CA4570024527

 Contaminated Media:
 Soil

 Site ID:
 0902761

 Action ID:
 001

 Action Completion Date:
 06/20/1996

Operable Unit: 01

Action Name: RECORD OF DECISION

Action Taken Date: 06/30/1996
Event Code: Not reported
Contact Name: Not reported
Contact Telephone: Not reported
Event: Not reported

Engineering Control: Disposal EPA ID: CA4570024527

 Contaminated Media:
 Soil

 Site ID:
 0902761

 Action ID:
 001

 Action Completion Date:
 06/20/1996

Operable Unit: 01

Action Name: RECORD OF DECISION

Action Taken Date: 06/30/1996
Event Code: Not reported
Contact Name: Not reported
Contact Telephone: Not reported
Event: Not reported

Engineering Control: Excavation
EPA ID: CA4570024527

Contaminated Media: Soil
Site ID: 0902761
Action ID: 001

Action Completion Date: 06/20/1996

Operable Unit: 01

Action Name: RECORD OF DECISION

Action Taken Date: 06/30/1996
Event Code: Not reported
Contact Name: Not reported
Contact Telephone: Not reported
Event: Not reported

Engineering Control: Impermeable Barrier EPA ID: CA4570024527

Contaminated Media: Soil

Direction Distance

EDR ID Number Elevation Site Database(s) **EPA ID Number**

MARCH AIR FORCE BASE (Continued)

1000169261

Site ID: 0902761 Action ID: 001 Action Completion Date: 06/20/1996

Operable Unit: 01

RECORD OF DECISION Action Name:

Action Taken Date: 06/30/1996 Not reported Event Code: Contact Name: Not reported Contact Telephone: Not reported Event: Not reported

Engineering Control: Low Temperature Thermal Desorption

EPA ID: CA4570024527

Contaminated Media: Soil Site ID: 0902761 Action ID: 001 Action Completion Date:

06/20/1996

Operable Unit:

RECORD OF DECISION Action Name:

Action Taken Date: 06/30/1996 Event Code: Not reported Contact Name: Not reported Contact Telephone: Not reported Event: Not reported

Engineering Control: Monitoring EPA ID: CA4570024527

Contaminated Media: Soil Site ID: 0902761 Action ID: 001 Action Completion Date: 06/20/1996

Operable Unit:

Action Name: RECORD OF DECISION

Action Taken Date: 06/30/1996 Not reported Event Code: Not reported Contact Name: Not reported Contact Telephone: Event: Not reported

Engineering Control: Operations & Maintenance (O&M)

CA4570024527 EPA ID:

Contaminated Media: Soil Site ID: 0902761 Action ID: 001 Action Completion Date: 06/20/1996

Operable Unit:

RECORD OF DECISION Action Name:

06/30/1996 Action Taken Date: Event Code: Not reported Contact Name: Not reported Not reported Contact Telephone: Event: Not reported

Engineering Control: Recycling CA4570024527 EPA ID:

Contaminated Media: Soil Site ID: 0902761

Direction Distance Elevation

EDR ID Number
tion Site Database(s) EPA ID Number

MARCH AIR FORCE BASE (Continued)

1000169261

Action ID: 001

Action Completion Date: 06/20/1996

Operable Unit: 01

Action Name: RECORD OF DECISION

Action Taken Date: 06/30/1996
Event Code: Not reported
Contact Name: Not reported
Contact Telephone: Not reported
Event: Not reported

Engineering Control: Soil Vapor Extraction (in-situ)

EPA ID: CA4570024527

Contaminated Media: Soil
Site ID: 0902761
Action ID: 001
Action Completion Date: 06/20/1996

Operable Unit: 01

Action Name: RECORD OF DECISION

Action Taken Date: 06/30/1996
Event Code: Not reported
Contact Name: Not reported
Contact Telephone: Not reported
Event: Not reported

Engineering Control:

EPA ID:

CA4570024527

Contaminated Media:

Groundwater

Site ID:

Action ID:

003

Action Completion Date:

No Action

Groundwater

0902761

003

09/29/2005

Operable Unit: 04

Action Name: RECORD OF DECISION

Action Taken Date: 09/30/2005

Event Code: Not reported

Contact Name: Not reported

Contact Telephone: Not reported

Event: Not reported

Engineering Control: Monitoring EPA ID: CA4570024527

Contaminated Media: Soil
Site ID: 0902761
Action ID: 003

Action Completion Date: 09/29/2005

Operable Unit: 04

Action Name: RECORD OF DECISION

Action Taken Date: 09/30/2005

Event Code: Not reported

Contact Name: Not reported

Contact Telephone: Not reported

Event: Not reported

Engineering Control: No Action
EPA ID: CA4570024527

Contaminated Media: Soil
Site ID: 0902761
Action ID: 003

Distance
Elevation Site

te Database(s) EPA ID Number

MARCH AIR FORCE BASE (Continued)

1000169261

EDR ID Number

Action Completion Date: 09/29/2005

Operable Unit: 04

Action Name: RECORD OF DECISION

Action Taken Date: 09/30/2005
Event Code: Not reported
Contact Name: Not reported
Contact Telephone: Not reported
Event: Not reported

Engineering Control:

EPA ID:

CA4570024527

Contaminated Media:

Groundwater

Site ID:

Action ID:

Action ID:

O05

Action Completion Date:

No Action

Groundwater

0902761

005

09/30/2005

Operable Unit: 02

Action Name: RECORD OF DECISION

Action Taken Date: 09/30/2005
Event Code: Not reported
Contact Name: Not reported
Contact Telephone: Not reported
Event: Not reported

Engineering Control: No Action EPA ID: CA4570024527

 Contaminated Media:
 Soil

 Site ID:
 0902761

 Action ID:
 005

 Action Completion Date:
 09/30/2005

Operable Unit: 02

Action Name: RECORD OF DECISION

Action Taken Date: 09/30/2005

Event Code: Not reported

Contact Name: Not reported

Contact Telephone: Not reported

Event: Not reported

US INST CONTROL:

Name: MARCH AIR FORCE BASE

Address: 22 CSG/CC Address 2: Not reported

 City, State, Zip:
 RIVERSIDE, CA 92518

 EPA ID:
 CA4570024527

Site ID: 0902761

Action Name: RECORD OF DECISION

Action ID: 003
Operable Unit: 04

Action Completion Date: 09/29/2005 09/30/2005 Actual Date: Contaminated Media: Soil Institutional Control: Covenant Not reported Event Code: Contact Name: Not reported Not reported Contact Telephone: Event: Not reported

MAP FINDINGS Map ID

Direction Distance

EDR ID Number Elevation Site Database(s) **EPA ID Number**

MARCH AIR FORCE BASE (Continued)

1000169261

MARCH AIR FORCE BASE Name:

Address: 22 CSG/CC Address 2: Not reported

City,State,Zip: RIVERSIDE, CA 92518 EPA ID: CA4570024527

Site ID: 0902761

RECORD OF DECISION Action Name:

Action ID: 003 Operable Unit: 04 Action Completion Date: 09/29/2005 09/30/2005 Actual Date: Contaminated Media: Soil

Institutional Control: **Deed Notices Event Code:** Not reported Contact Name: Not reported Contact Telephone: Not reported Not reported Event:

MARCH AIR FORCE BASE Name:

22 CSG/CC Address: Address 2: Not reported

RIVERSIDE, CA 92518 City,State,Zip: EPA ID: CA4570024527

Site ID: 0902761

RECORD OF DECISION Action Name:

Action ID: 003 Operable Unit: 04 Action Completion Date: 09/29/2005

09/30/2005 Actual Date: Contaminated Media: Soil

Subdivision regulation Institutional Control:

Event Code: Not reported Contact Name: Not reported Contact Telephone: Not reported Not reported Event:

Name: MARCH AIR FORCE BASE

Address: 22 CSG/CC Address 2: Not reported

City,State,Zip: RIVERSIDE, CA 92518 EPA ID: CA4570024527

Site ID: 0902761

Action Name: RECORD OF DECISION

Action ID: 003 Operable Unit: 04

Action Completion Date: 09/29/2005 Actual Date: 09/30/2005 Contaminated Media: Soil

Zoning regulation Institutional Control: Not reported **Event Code:** Not reported Contact Name: Contact Telephone: Not reported Not reported Event:

MARCH AIR FORCE BASE Name:

Address: 22 CSG/CC Address 2: Not reported

Direction Distance Elevation

evation Site Database(s) EPA ID Number

MARCH AIR FORCE BASE (Continued)

1000169261

EDR ID Number

 City, State, Zip:
 RIVERSIDE, CA 92518

 EPA ID:
 CA4570024527

Site ID: 0902761

Action Name: RECORD OF DECISION Action ID: 004

Operable Unit: 02 Action Completion Date: 05/11/2004 06/15/2004 Actual Date: Contaminated Media: Groundwater Institutional Control: Covenant Not reported Event Code: Contact Name: Not reported Contact Telephone: Not reported Event: Not reported

Name: MARCH AIR FORCE BASE

Address: 22 CSG/CC Address 2: Not reported

 City, State, Zip:
 RIVERSIDE, CA 92518

 EPA ID:
 CA4570024527

Site ID: 0902761

Action Name: RECORD OF DECISION

004 Action ID: Operable Unit: 02 05/11/2004 Action Completion Date: 06/15/2004 Actual Date: Contaminated Media: Soil Institutional Control: Covenant **Event Code:** Not reported Not reported Contact Name: Contact Telephone: Not reported Event: Not reported

Name: MARCH AIR FORCE BASE

Address: 22 CSG/CC Address 2: Not reported

 City, State, Zip:
 RIVERSIDE, CA 92518

 EPA ID:
 CA4570024527

 Site ID:
 0902761

Action Name: RECORD OF DECISION

Action ID: 005 Operable Unit: 02

Action Completion Date: 09/30/2005
Actual Date: 09/30/2005
Contaminated Media: Soil

Institutional Control: Base use plan change

Event Code: Not reported
Contact Name: Not reported
Contact Telephone: Not reported
Event: Not reported

Name: MARCH AIR FORCE BASE

Address: 22 CSG/CC Address 2: Not reported

City, State, Zip: RIVERSIDE, CA 92518

EPA ID: CA4570024527 Site ID: 0902761

MAP FINDINGS Map ID

Direction Distance

EDR ID Number Elevation Site Database(s) **EPA ID Number**

MARCH AIR FORCE BASE (Continued)

1000169261

Action Name: RECORD OF DECISION

Action ID: 005 Operable Unit: 02

Action Completion Date: 09/30/2005 Actual Date: 09/30/2005 Contaminated Media: Soil

Institutional Control: Building, demolition, or excavation regulation

Event Code: Not reported Contact Name: Not reported Contact Telephone: Not reported Not reported Event:

ROD:

MARCH AIR FORCE BASE Name:

Address: 22 CSG/CC

City,State,Zip: RIVERSIDE, CA 92518

EPA ID: CA4570024527

RG: Site ID: 902761 FF ESD Action:

EAST MARCH - SOILS/GW Operable Unit Number:

SEQ ID:

Action Completion: 2000-08-24 00:00:00

NPL Status: Final Non NPL Status: Not reported

MARCH AIR FORCE BASE Name:

Address: 22 CSG/CC

City,State,Zip: RIVERSIDE, CA 92518 CA4570024527 EPA ID:

RG: Site ID: 902761

FF ROD (RCRA Statement of Basis/RTC) Action:

EAST MARCH - SOILS/GW Operable Unit Number:

SEQ ID:

Action Completion: 1996-06-20 00:00:00

NPL Status: Final

Non NPL Status: Not reported

MARCH AIR FORCE BASE Name:

22 CSG/CC Address:

City, State, Zip: RIVERSIDE, CA 92518

EPA ID: CA4570024527

RG: Site ID: 902761

FF ROD (RCRA Statement of Basis/RTC) Action:

Operable Unit Number: **BASEWIDE**

SEQ ID:

Action Completion: 2005-09-29 00:00:00

NPL Status: Final Non NPL Status: Not reported

MARCH AIR FORCE BASE Name:

22 CSG/CC Address:

City,State,Zip: RIVERSIDE, CA 92518 EPA ID: CA4570024527

RG: 9

MAP FINDINGS Map ID

Direction Distance

EDR ID Number Elevation Site Database(s) **EPA ID Number**

MARCH AIR FORCE BASE (Continued)

1000169261

Site ID: 902761

FF ROD (RCRA Statement of Basis/RTC) Action:

Operable Unit Number: WEST MARCH - SOILS/GW

SEQ ID:

Action Completion: 2004-05-11 00:00:00

NPL Status: Final Non NPL Status: Not reported

MARCH AIR FORCE BASE Name:

Address: 22 CSG/CC

City,State,Zip: RIVERSIDE, CA 92518

EPA ID: CA4570024527

RG: Site ID: 902761

Action: FF ROD (RCRA Statement of Basis/RTC)

Operable Unit Number: WEST MARCH - SOILS/GW

SEQ ID:

2005-09-30 00:00:00 Action Completion:

NPL Status: Final Non NPL Status: Not reported

Name: MARCH AIR FORCE BASE

22 CSG/CC Address:

City,State,Zip: RIVERSIDE, CA 92518

EPA ID: CA4570024527

RG: q

Site ID: 902761

Action: FF ROD (RCRA Statement of Basis/RTC)

Operable Unit Number: SITEWIDE GW

SEQ ID:

2019-04-22 00:00:00 Action Completion:

NPL Status: Final Non NPL Status: Not reported

MARCH AIR FORCE BASE Name:

22 CSG/CC Address:

City,State,Zip: RIVERSIDE, CA 92518 EPA ID: CA4570024527

RG: 9 Site ID: 902761

Action: FF ROD (RCRA Statement of Basis/RTC)

Operable Unit Number: WEST MARCH - SOILS/GW

SEQ ID:

2004-04-01 00:00:00 Action Completion:

NPL Status: Final Non NPL Status: Not reported

MARCH AIR FORCE BASE Name:

Address: 22 CSG/CC

City,State,Zip: RIVERSIDE, CA 92518 EPA ID: CA4570024527

RG: Site ID: 902761

FF ROD Amendment Action: Operable Unit Number: EAST MARCH - SOILS/GW

SEQ ID:

Action Completion: 2017-08-01 00:00:00

Direction Distance

Elevation Site Database(s) EPA ID Number

MARCH AIR FORCE BASE (Continued)

1000169261

EDR ID Number

NPL Status: Final
Non NPL Status: Not reported

Name: MARCH AIR FORCE BASE

Address: 22 CSG/CC

City,State,Zip: RIVERSIDE, CA 92518

EPA ID: CA4570024527

RG: 9 Site ID: 902761

Action: FF ROD Amendment
Operable Unit Number: EAST MARCH - SOILS/GW

SEQ ID: 2

Action Completion: 2019-02-25 00:00:00

NPL Status: Final
Non NPL Status: Not reported

Name: MARCH AIR FORCE BASE

Address: 22 CSG/CC

 City,State,Zip:
 RIVERSIDE, CA 92518

 EPA ID:
 CA4570024527

 RG:
 9

Site ID: 902761

Action: FF ROD Amendment

Operable Unit Number: WEST MARCH - SOILS/GW

SEQ ID:

Action Completion: 2016-12-12 00:00:00

NPL Status: Final
Non NPL Status: Not reported

PRP:

EPAID: CA4570024527 Site ID: 0902761

Name: MARCH AIR FORCE BASE

Address: 22 CSG/CC

City,State,Zip: RIVERSIDE, CA 92518
NPL Status: Currently on the Final NPL

NPL Status Short Name: Not reported

PRP Name: STATE OF CALIFORNIA/DEPT. OF HEALTH SERVICES

PRP Address: "REG. 4, 245 W. BDWY, SUITE 350 "

PRP City: "LONG BEACH,"

PRP State: CA PRP Zip: 90802

Data Type: GENERAL NOTICE

Action Date: 2/7/1990
Settlement Code: NJ-1
Settlement: Not Ltrs

PRP Name: STATE OF CALIFORNIA/DEPT. OF WATER QUALITY

PRP Address: "6809 INDIANA AVE., SUITE 200 "

PRP City: "RIVERSIDE,"

PRP State: CA PRP Zip: 92506

Data Type: GENERAL NOTICE

Action Date: 2/7/1990
Settlement Code: NJ-1
Settlement: Not Ltrs

MAP FINDINGS Map ID

Direction Distance

EDR ID Number Elevation Site Database(s) **EPA ID Number**

MARCH AIR FORCE BASE (Continued)

1000169261

PRP Name: U.S. AIR FORCE PRP Address: 22 CSG/CC PRP City: MARCH AFB

PRP State: CA PRP Zip: 92518

GENERAL NOTICE Data Type:

Action Date: 2/7/1990 Settlement Code: NJ-1 Settlement: Not Ltrs

PRP Name: U.S. AIR FORCE

PRP Address: "AFRCE-WD/ROV 630 SANSOME ST., RM 1316"

PRP City: SAN FRANCISCO

PRP State: CA PRP Zip: 94111

Data Type: **GENERAL NOTICE**

Action Date: 2/7/1990 Settlement Code: NJ-1 Settlement: Not Ltrs

Α1 M AND M CLEANERS EDR Hist Cleaner 1020031619

23100 ALESSANDRO BLVD N/A

NW < 1/8 **MORENO VALLEY, CA 92553**

0.032 mi.

171 ft. Site 1 of 15 in cluster A Relative: **EDR Hist Cleaner**

Higher

Year: Name:

MORENO VALLEY, CA 92553

Type: Actual: 2012 M AND M CLEANERS Drycleaning Plants, Except Rugs, NEC 1575 ft.

2013 M AND M CLEANERS Drycleaning Plants, Except Rugs, NEC 2014 M AND M CLEANERS Drycleaning Plants, Except Rugs, NEC

PLAZA HAND CAR WASH U003949023 **A2** LUST 23100 ALESSANDRO BLVD NW UST N/A

< 1/8 0.032 mi.

Site 2 of 15 in cluster A 171 ft.

LUST: Relative:

Higher PLAZA HAND CAR WASH Name: 23100 ALESSANDRO BLVD Address: Actual: MORENO VALLEY, CA 92553 City, State, Zip: 1575 ft. Lead Agency: RIVERSIDE COUNTY LOP

> Case Type: LUST Cleanup Site

Geo Track: http://geotracker.waterboards.ca.gov/profile_report.asp?global_id=T0606563337

Global Id: T0606563337 33.917960094 Latitude: Longitude: -117.259563628

Completed - Case Closed Status:

Status Date: 12/31/2008 Case Worker: SCB RB Case Number: Not reported

Local Agency: RIVERSIDE COUNTY LOP

File Location: Local Agency Local Case Number: 200521458

CERS

Direction Distance

Elevation Site Database(s) EPA ID Number

PLAZA HAND CAR WASH (Continued)

U003949023

EDR ID Number

Potential Media Affect: Soil
Potential Contaminants of Concern: Gasoline
Site History: Not reported

LUST:

Global Id: T0606563337

Contact Type: Regional Board Caseworker

Contact Name: Ken Williams

Organization Name: SANTA ANA RWQCB (REGION 8)
Address: 3737 MAIN STREET, SUITE 500

City: RIVERSIDE

Email: ken.williams@waterboards.ca.gov

Phone Number: Not reported

Global Id: T0606563337

Contact Type: Local Agency Caseworker
Contact Name: SHARON BOLTINGHOUSE
Organization Name: RIVERSIDE COUNTY LOP
Address: 3880 LEMON ST SUITE 200

City: RIVERSIDE
Email: sbolting@rivco.org
Phone Number: 9519558980

LUST:

 Global Id:
 T0606563337

 Action Type:
 Other

 Date:
 04/28/2005

 Action:
 Leak Discovery

Global Id: T0606563337
Action Type: ENFORCEMENT
Date: 11/27/2007

Action: LOP Case Closure Summary to RB

Global Id: T0606563337
Action Type: ENFORCEMENT
Date: 02/22/2008

Action: Staff Letter - #RCDEH022208

 Global Id:
 T0606563337

 Action Type:
 ENFORCEMENT

 Date:
 03/25/2007

Action: Technical Correspondence / Assistance / Other - #RCDEH 032507

 Global Id:
 T0606563337

 Action Type:
 ENFORCEMENT

 Date:
 04/27/2005

Action: Other Report - #UST Sample Analytical Report

 Global Id:
 T0606563337

 Action Type:
 Other

 Date:
 03/29/2005

 Action:
 Leak Stopped

Global Id: T0606563337
Action Type: Other
Date: 04/28/2005

Direction
Distance

Elevation Site Database(s) EPA ID Number

PLAZA HAND CAR WASH (Continued)

U003949023

EDR ID Number

Action: Leak Reported

Global Id: T0606563337
Action Type: RESPONSE
Date: 12/27/2007

Action: Other Report / Document

Global Id: T0606563337
Action Type: RESPONSE
Date: 04/25/2008

Action: Other Report / Document

 Global Id:
 T0606563337

 Action Type:
 ENFORCEMENT

 Date:
 11/13/2008

Action: Staff Letter - #RCDEH111308

 Global Id:
 T0606563337

 Action Type:
 ENFORCEMENT

 Date:
 12/31/2008

Action: Closure/No Further Action Letter - #RCDEH Closure Docs

 Global Id:
 T0606563337

 Action Type:
 RESPONSE

 Date:
 12/15/2008

Action: Well Destruction Report

 Global Id:
 T0606563337

 Action Type:
 RESPONSE

 Date:
 10/15/2007

Action: Monitoring Report - Quarterly

 Global Id:
 T0606563337

 Action Type:
 RESPONSE

 Date:
 07/15/2007

Action: Monitoring Report - Quarterly

LUST:

Global Id: T0606563337

Status: Open - Case Begin Date

Status Date: 03/29/2005

Global Id: T0606563337

Status: Open - Site Assessment

Status Date: 04/28/2005

Global Id: T0606563337

Status: Open - Site Assessment

Status Date: 06/22/2006

Global Id: T0606563337

Status: Open - Verification Monitoring

Status Date: 03/24/2007

Global Id: T0606563337

Status: Completed - Case Closed

Status Date: 12/31/2008

Direction Distance Elevation

evation Site Database(s) EPA ID Number

PLAZA HAND CAR WASH (Continued)

U003949023

EDR ID Number

RIVERSIDE CO. LUST:

Name: PLAZA HAND CAR WASH Address: 23100 ALESSANDRO BLVD City,State,Zip: MORENO VALLEY, CA

Region: RIVERSIDE
Facility ID: 200521458
Employee: Boltinghous-LOP

Site Closed: Yes
Case Type: Soil only

Facility Status: closed/action completed
Casetype Decode: Soil only is impacted
Fstatus Decode: Closed/Action completed

UST:

Name: PLAZA HAND CAR WASH
Address: 23100 ALESSANDRO BLVD
City,State,Zip: MORENO VALLEY, CA 92553

Facility ID: 593

Permitting Agency: RIVERSIDE COUNTY

Latitude: 33.9194115 Longitude: -117.2579269

CERS:

Name: PLAZA HAND CAR WASH
Address: 23100 ALESSANDRO BLVD
City,State,Zip: MORENO VALLEY, CA 92553

Site ID: 144159 CERS ID: 10316167

CERS Description: Chemical Storage Facilities

Violations:

Site ID: 144159

Site Name: Plaza Hand Car Wash

Violation Date: 07-05-2017

Citation: HSC 6.95 25508.2 - California Health and Safety Code, Chapter 6.95,

Section(s) 25508.2

Violation Description: Failure to annually review and electronically certify that the

business plan is complete and accurate on or before the annual due

date.

Violation Notes: Not reported

Violation Division: Riverside County Department of Env Health

Violation Program: HMRRP Violation Source: CERS

Site ID: 144159

Site Name: Plaza Hand Car Wash

Violation Date: 04-03-2014

Citation: HSC 6.5 25250.7 - California Health and Safety Code, Chapter 6.5,

Section(s) 25250.7

Violation Description: Failure to handle contaminated used oil (other than minimal amounts of

vehicle fuel) as a hazardous waste. Returned to compliance on 04/14/2014. Riverside County Department of Env Health

Violation Program: HW
Violation Source: CERS

Violation Notes:

Violation Division:

Direction Distance

Elevation Site Database(s) EPA ID Number

PLAZA HAND CAR WASH (Continued)

U003949023

EDR ID Number

Site ID: 144159

Site Name: Plaza Hand Car Wash

Violation Date: 04-03-2014

Citation: HSC 6.95 25505(c) - California Health and Safety Code, Chapter 6.95,

Section(s) 25505(c)

Violation Description: Failure to review, revise, and recertify the business plan at least

once every three years.

Violation Notes: Returned to compliance on 04/07/2014.
Violation Division: Riverside County Department of Env Health

Violation Program: HMRRP Violation Source: CERS

Evaluation:

Eval General Type: Compliance Evaluation Inspection

Eval Date: 04-03-2014 Violations Found: Yes

Eval Type: Routine done by local agency

Eval Notes: Not reported

Eval Division: Riverside County Department of Env Health

Eval Program: HMRRP Eval Source: CERS

Eval General Type: Compliance Evaluation Inspection

Eval Date: 04-03-2014 Violations Found: Yes

Eval Type: Routine done by local agency

Eval Notes: Not reported

Eval Division: Riverside County Department of Env Health

Eval Program: HW
Eval Source: CERS

Eval General Type: Other/Unknown Eval Date: 04-07-2014

Violations Found: No

Eval Type: Other, not routine, done by local agency

Eval Notes: Not reported

Eval Division: Riverside County Department of Env Health

Eval Program: HMRRP Eval Source: CERS

Eval General Type: Other/Unknown
Eval Date: 07-05-2017

Violations Found: Yes

Eval Type: Other, not routine, done by local agency

Eval Notes: Not reported

Eval Division: Riverside County Department of Env Health

Eval Program: HMRRP Eval Source: CERS

Eval General Type: Compliance Evaluation Inspection

Eval Date: 08-02-2017

Violations Found: No

Eval Type: Routine done by local agency

Eval Notes: CERS

Eval Division: Riverside County Department of Env Health

Eval Program: HMRRP Eval Source: CERS

Direction Distance

Elevation Site Database(s) EPA ID Number

PLAZA HAND CAR WASH (Continued)

U003949023

EDR ID Number

Enforcement Action:

Site ID: 144159

Site Name: Plaza Hand Car Wash
Site Address: 23100 ALESSANDRO BLVD

Site City: MORENO VALLEY

 Site Zip:
 92553

 Enf Action Date:
 04-03-2014

Enf Action Type: Notice of Violation (Unified Program)

Enf Action Description: Notice of Violation Issued by the Inspector at the Time of Inspection

Enf Action Notes: Not reported

Enf Action Division: Riverside County Department of Env Health

Enf Action Program: HMRRP
Enf Action Source: CERS

Site ID: 144159

Site Name: Plaza Hand Car Wash
Site Address: 23100 ALESSANDRO BLVD

Site City: MORENO VALLEY

 Site Zip:
 92553

 Enf Action Date:
 04-03-2014

Enf Action Type: Notice of Violation (Unified Program)

Enf Action Description: Notice of Violation Issued by the Inspector at the Time of Inspection

Enf Action Notes: Not reported

Enf Action Division: Riverside County Department of Env Health

Enf Action Program: HW
Enf Action Source: CERS

Coordinates:

Site ID: 144159

Facility Name: Plaza Hand Car Wash

Env Int Type Code: HMBP
Program ID: 10316167
Coord Name: Not reported

Ref Point Type Desc: Center of a facility or station.

Latitude: 33.917930 Longitude: -117.259290

Affiliation:

Affiliation Type Desc: Legal Owner

Entity Name: Amkush Investments/D. Patel

Entity Title: Not reported

Affiliation Address: 23100 Alessandro Blvd

Affiliation City: Moreno Valley

Affiliation State: CA

Affiliation Country: United States
Affiliation Zip: 92553

Affiliation Phone: (909) 697-4420

Affiliation Type Desc: Regional Board Caseworker

Entity Name: Ken Williams - SANTA ANA RWQCB (REGION 8)

Entity Title: Not reported

Affiliation Address: 3737 MAIN STREET, SUITE 500

Affiliation City: RIVERSIDE

Affiliation State: CA

Affiliation Country: Not reported Affiliation Zip: Not reported

Direction Distance

Elevation Site Database(s) EPA ID Number

PLAZA HAND CAR WASH (Continued)

U003949023

EDR ID Number

Affiliation Phone: Not reported

Affiliation Type Desc: Identification Signer Entity Name: BHASKER PATEL

Entity Title: CEO

Affiliation Address:
Affiliation City:
Affiliation State:
Affiliation Country:
Affiliation Country:
Affiliation Zip:
Affiliation Phone:
Not reported
Not reported
Not reported
Not reported

Affiliation Type Desc: Property Owner
Entity Name: 23100 Partners,LLC
Entity Title: Not reported

Affiliation Address: 3550 Wilshire Blvd. Suit: 310

Affiliation City: Los Angeles

Affiliation State: CA

Affiliation Country: United States
Affiliation Zip: 90010

Affiliation Phone: (951) 489-8453

Affiliation Type Desc: Environmental Contact Entity Name: BHASKER PATEL Entity Title: Not reported

Affiliation Address: 23100 Alessandro Blvd

Affiliation City: Moreno Valley

Affiliation State: CA

Affiliation Country: Not reported
Affiliation Zip: 92553
Affiliation Phone: Not reported

Affiliation Type Desc: Local Agency Caseworker

Entity Name: SHARON BOLTINGHOUSE - RIVERSIDE COUNTY LOP

Entity Title: Not reported

Affiliation Address: 3880 LEMON ST SUITE 200

Affiliation City: RIVERSIDE

Affiliation State: CA

Affiliation Country: Not reported Affiliation Zip: Not reported Affiliation Phone: 9519558980

Affiliation Type Desc: Operator

BHASKER PATEL Entity Name: Entity Title: Not reported Affiliation Address: Not reported Affiliation City: Not reported Affiliation State: Not reported Affiliation Country: Not reported Affiliation Zip: Not reported (951) 489-8453 Affiliation Phone:

Affiliation Type Desc: Parent Corporation
Entity Name: Plaza Hand Car Wash

Entity Title: Not reported Affiliation Address: Not reported Affiliation City: Not reported

Direction Distance

Elevation Site Database(s) EPA ID Number

PLAZA HAND CAR WASH (Continued)

U003949023

EDR ID Number

Affiliation State: Not reported
Affiliation Country: Not reported
Affiliation Zip: Not reported
Affiliation Phone: Not reported

Affiliation Type Desc: CUPA District

Entity Name: Riverside Cnty Env Health

Entity Title: Not reported

Affiliation Address: 4065 County Circle Drive, Room 104

Affiliation City: Riverside Affiliation State: CA

Affiliation Country: Not reported
Affiliation Zip: 92503
Affiliation Phone: (951) 358-5055

Affiliation Type Desc: **Document Preparer** Entity Name: **Bhasker Patel** Entity Title: Not reported Affiliation Address: Not reported Affiliation City: Not reported Affiliation State: Not reported Affiliation Country: Not reported Not reported Affiliation Zip: Affiliation Phone: Not reported

Affiliation Type Desc: Facility Mailing Address
Entity Name: Mailing Address
Entity Title: Not reported

Affiliation Address: 23100 Alessandro Blvd

Affiliation City: Moreno Valley

Affiliation State: CA

Affiliation Country: Not reported
Affiliation Zip: 92553
Affiliation Phone: Not reported

Name: PLAZA HAND CAR WASH
Address: 23100 ALESSANDRO BLVD
City,State,Zip: MORENO VALLEY, CA 92553

 Site ID:
 144159

 CERS ID:
 T0606563337

CERS Description: Leaking Underground Storage Tank Cleanup Site

Violations:

Site ID: 144159

Site Name: Plaza Hand Car Wash

Violation Date: 07-05-2017

Citation: HSC 6.95 25508.2 - California Health and Safety Code, Chapter 6.95,

Section(s) 25508.2

Violation Description: Failure to annually review and electronically certify that the

business plan is complete and accurate on or before the annual due

date.

Violation Notes: Not reported

Violation Division: Riverside County Department of Env Health

Violation Program: HMRRP Violation Source: CERS

Site ID: 144159

Direction Distance

Elevation Site Database(s) EPA ID Number

PLAZA HAND CAR WASH (Continued)

U003949023

EDR ID Number

Site Name: Plaza Hand Car Wash

Violation Date: 04-03-2014

Citation: HSC 6.5 25250.7 - California Health and Safety Code, Chapter 6.5,

Section(s) 25250.7

Violation Description: Failure to handle contaminated used oil (other than minimal amounts of

vehicle fuel) as a hazardous waste.

Violation Notes: Returned to compliance on 04/14/2014.
Violation Division: Riverside County Department of Env Health

Violation Program: HW
Violation Source: CERS

Site ID: 144159

Site Name: Plaza Hand Car Wash

Violation Date: 04-03-2014

Citation: HSC 6.95 25505(c) - California Health and Safety Code, Chapter 6.95,

Section(s) 25505(c)

Violation Description: Failure to review, revise, and recertify the business plan at least

once every three years.

Violation Notes: Returned to compliance on 04/07/2014.
Violation Division: Riverside County Department of Env Health

Violation Program: HMRRP Violation Source: CERS

Evaluation:

Eval General Type: Compliance Evaluation Inspection

Eval Date: 04-03-2014 Violations Found: Yes

Eval Type: Routine done by local agency

Eval Notes: Not reported

Eval Division: Riverside County Department of Env Health

Eval Program: HMRRP Eval Source: CERS

Eval General Type: Compliance Evaluation Inspection

Eval Date: 04-03-2014

Violations Found: Yes

Eval Type: Routine done by local agency

Eval Notes: Not reported

Eval Division: Riverside County Department of Env Health

Eval Program: HW
Eval Source: CERS

Eval General Type: Other/Unknown Eval Date: 04-07-2014

Violations Found: No

Eval Type: Other, not routine, done by local agency

Eval Notes: Not reported

Eval Division: Riverside County Department of Env Health

Eval Program: HMRRP Eval Source: CERS

Eval General Type: Other/Unknown Eval Date: 07-05-2017 Violations Found: Yes

Eval Type: Other, not routine, done by local agency

Eval Notes: Not reported

Eval Division: Riverside County Department of Env Health

Direction Distance

Elevation Site Database(s) EPA ID Number

PLAZA HAND CAR WASH (Continued)

U003949023

EDR ID Number

Eval Program: HMRRP Eval Source: CERS

Eval General Type: Compliance Evaluation Inspection

Eval Date: 08-02-2017 Violations Found: No

Eval Type: Routine done by local agency

Eval Notes: CERS

Eval Division: Riverside County Department of Env Health

Eval Program: HMRRP Eval Source: CERS

Enforcement Action:

Site ID: 144159

Site Name: Plaza Hand Car Wash
Site Address: 23100 ALESSANDRO BLVD

Site City: MORENO VALLEY

 Site Zip:
 92553

 Enf Action Date:
 04-03-2014

Enf Action Type: Notice of Violation (Unified Program)

Enf Action Description: Notice of Violation Issued by the Inspector at the Time of Inspection

Enf Action Notes: Not reported

Enf Action Division: Riverside County Department of Env Health

Enf Action Program: HMRRP Enf Action Source: CERS

Site ID: 144159

Site Name: Plaza Hand Car Wash
Site Address: 23100 ALESSANDRO BLVD

Site City: MORENO VALLEY

 Site Zip:
 92553

 Enf Action Date:
 04-03-2014

Enf Action Type: Notice of Violation (Unified Program)

Enf Action Description: Notice of Violation Issued by the Inspector at the Time of Inspection

Enf Action Notes: Not reported

Enf Action Division: Riverside County Department of Env Health

Enf Action Program: HW
Enf Action Source: CERS

Coordinates:

Site ID: 144159

Facility Name: Plaza Hand Car Wash

Env Int Type Code: HMBP
Program ID: 10316167
Coord Name: Not reported

Ref Point Type Desc: Center of a facility or station.

Latitude: 33.917930 Longitude: -117.259290

Affiliation:

Affiliation Type Desc: Legal Owner

Entity Name: Amkush Investments/D. Patel

Entity Title: Not reported

Affiliation Address: 23100 Alessandro Blvd

Affiliation City: Moreno Valley

Affiliation State: CA

Direction Distance

Elevation Site Database(s) EPA ID Number

PLAZA HAND CAR WASH (Continued)

U003949023

EDR ID Number

Affiliation Country: United States
Affiliation Zip: 92553
Affiliation Phone: (909) 697-4420

Affiliation Type Desc: Regional Board Caseworker

Entity Name: Ken Williams - SANTA ANA RWQCB (REGION 8)

Entity Title: Not reported

Affiliation Address: 3737 MAIN STREET, SUITE 500

Affiliation City: RIVERSIDE

Affiliation State: CA

Affiliation Country: Not reported
Affiliation Zip: Not reported
Affiliation Phone: Not reported

Affiliation Type Desc: Identification Signer Entity Name: BHASKER PATEL

Entity Title: CEO
Affiliation Address: Not reported
Affiliation City: Not reported
Affiliation State: Not reported
Affiliation Country: Not reported

Affiliation Zip: Not reported Affiliation Phone: Not reported

Affiliation Type Desc: Property Owner
Entity Name: 23100 Partners,LLC
Entity Title: Not reported

Affiliation Address: 3550 Wilshire Blvd. Suit: 310

Affiliation City: Los Angeles

Affiliation State: CA

Affiliation Country: United States
Affiliation Zip: 90010

Affiliation Phone: (951) 489-8453

Affiliation Type Desc: Environmental Contact Entity Name: BHASKER PATEL Entity Title: Not reported

Affiliation Address: 23100 Alessandro Blvd

Affiliation City: Moreno Valley

Affiliation State: CA

Affiliation Country: Not reported
Affiliation Zip: 92553
Affiliation Phone: Not reported

Affiliation Type Desc: Local Agency Caseworker

Entity Name: SHARON BOLTINGHOUSE - RIVERSIDE COUNTY LOP

Entity Title: Not reported

Affiliation Address: 3880 LEMON ST SUITE 200

Affiliation City: RIVERSIDE

Affiliation State: CA

Affiliation Country: Not reported Affiliation Zip: Not reported Affiliation Phone: 9519558980

Affiliation Type Desc: Operator

Entity Name: BHASKER PATEL
Entity Title: Not reported

Distance

Elevation Site Database(s) EPA ID Number

PLAZA HAND CAR WASH (Continued)

U003949023

EDR ID Number

Affiliation Address:

Affiliation City:

Affiliation State:

Affiliation Country:

Affiliation Zip:

Affiliation Zip:

Affiliation Phone:

Not reported

Affiliation Type Desc: Parent Corporation
Entity Name: Plaza Hand Car Wash

Entity Title: Not reported
Affiliation Address: Not reported
Affiliation City: Not reported
Affiliation State: Not reported
Affiliation Country: Not reported
Affiliation Zip: Not reported
Affiliation Phone: Not reported

Affiliation Type Desc: CUPA District

Entity Name: Riverside Cnty Env Health

Entity Title: Not reported

Affiliation Address: 4065 County Circle Drive, Room 104

Affiliation City: Riverside

Affiliation State: CA

Affiliation Country: Not reported

Affiliation Zip: 92503

Affiliation Phone: (951) 358-5055

Affiliation Type Desc: **Document Preparer Entity Name: Bhasker Patel** Entity Title: Not reported Affiliation Address: Not reported Affiliation City: Not reported Affiliation State: Not reported Affiliation Country: Not reported Not reported Affiliation Zip: Affiliation Phone: Not reported

Affiliation Type Desc: Facility Mailing Address
Entity Name: Mailing Address

Entity Title: Not reported

Affiliation Address: 23100 Alessandro Blvd

Affiliation City: Moreno Valley

Affiliation State: CA

Affiliation Country: Not reported
Affiliation Zip: 92553
Affiliation Phone: Not reported

Direction Distance

Distance Elevation Site EDR ID Number

EDR ID Number

EPA ID Number

A3 PLAZA HAND CAR WASH SWEEPS UST S106874112
NW 23100 ALESSANDRO B N/A

< 1/8 MORENO VALLEY, CA 92553

0.032 mi.

171 ft. Site 3 of 15 in cluster A

Relative: SWEEPS UST: Higher Name:

HigherName:PLAZA HAND CAR WASHActual:Address:23100 ALESSANDRO B1575 ft.City:MORENO VALLEY

Status: Active
Comp Number: 300
Number: 3

Board Of Equalization: Not reported Referral Date: 06-29-94 Action Date: 06-29-94 Created Date: 06-29-94 Owner Tank Id: Not reported

SWRCB Tank Id: 33-000-000300-000001

Tank Status: A
Capacity: 10000
Active Date: 06-16-94
Tank Use: M.V. FUEL

STG:

Content: REG UNLEADED

Number Of Tanks: 3

Name: PLAZA HAND CAR WASH
Address: 23100 ALESSANDRO B
City: MORENO VALLEY

Status: Active Comp Number: 300 Number: 3

Board Of Equalization: Not reported Referral Date: 06-29-94 Action Date: 06-29-94 Created Date: 06-29-94 Owner Tank Id: Not reported

SWRCB Tank Id: 33-000-000300-000002

 Tank Status:
 A

 Capacity:
 5000

 Active Date:
 06-10-94

 Tank Use:
 M.V. FUEL

STG: P

Content: PRM UNLEADED Number Of Tanks: Not reported

Name: PLAZA HAND CAR WASH Address: 23100 ALESSANDRO B City: MORENO VALLEY

Status: Active
Comp Number: 300
Number: 3

Board Of Equalization: Not reported Referral Date: 06-29-94 Action Date: 06-29-94 Created Date: 06-29-94 Owner Tank Id: Not reported

SWRCB Tank ld: 33-000-000300-000003

MAP FINDINGS Map ID

Direction Distance

EDR ID Number Elevation Site Database(s) **EPA ID Number**

PLAZA HAND CAR WASH (Continued)

S106874112

N/A

N/A

Tank Status: 5000 Capacity: Active Date: 06-16-94 Tank Use: M.V. FUEL

STG:

PRM UNLEADED Content: Number Of Tanks: Not reported

M & M CLEANERS, SANGUOURN THONG DBA Α4 DRYCLEANERS S121695594

NW 23080 ALESSANDRO BLVD STE 220

MORENO VALLEY, CA 92553 < 1/8

0.049 mi.

259 ft. Site 4 of 15 in cluster A

Relative: DRYCLEAN SOUTH COAST:

Higher M & M CLEANERS, SANGUOURN THONG DBA Name:

Address: 23080 ALESSANDRO BLVD STE 220 Actual: 1574 ft.

City, State, Zip: MORENO VALLEY, CA 92553

142837 Facility ID: Application Number: 437866 Permit Number: Not reported

Status:

SANGVOURN THONG Representative Name:

Representative Telephone: 619 9204720 Permit Status: Not reported **BCAT Number:** 000603

BCAT Description: DRY CLEANING, DRY-TO-DRY NV, W/SIC, PERC

CCAT Number: Not reported Not reported **CCAT Description:** 476.88000488 UTM East:

UTM North: 3752

EXPEDIENT CLEANERS INC DBA M&M CLEANERS DRYCLEANERS \$103644023 Α5

NW 23080 ALESSANDRO BLVD STE 220 < 1/8 **MORENO VALLEY, CA 92553**

0.049 mi.

259 ft. Site 5 of 15 in cluster A

Relative: DRYCLEANERS:

Higher Name: EXPEDIENT CLEANERS INC DBA M&M CLEANERS

23080 ALESSANDRO BLVD STE 220 Actual: Address: MORENO VALLEY, CA 925539675 City, State, Zip: 1574 ft.

EPA Id: CAL000303565

NAICS Code: 81232

NAICS Description: Drycleaning and Laundry Services (except Coin-Operated)

SIC Code:

SIC Description: Power Laundries, Family and Commercial

Create Date: 02/17/2006 Facility Active: No 06/30/2006 Inactive Date: Facility Addr2: Not reported

EXPEDIENT CLEANERS INC Owner Name:

Owner Address: 15657 LANYARD LN Owner Address 2: Not reported

Owner Telephone: 9095393341 Contact Name: **KEVIN TANG**

Direction Distance

Distance Elevation Site EDR ID Number Database(s) EPA ID Number

EXPEDIENT CLEANERS INC DBA M&M CLEANERS (Continued)

S103644023

Contact Address: 15657 LANYARD LN
Contact Address 2: Not reported
Contact Telephone: 9095393341
Mailing Name: Not reported
Mailing Address 1: 15657 LANYARD LN

Mailing Address 2: Not reported Mailing City: CHINO HILLS

Mailing State: CA

Mailing Zip: 917098707 Owner Fax: Not reported

Region Code: 4

A6 M & M CLEANERS, TAN TRAN DBA DRYCLEANERS S121696059
NW 23080 ALESSANDRO BLVD STE 220 N/A

NW 23080 ALESSANDRO BLVD STI < 1/8 MORENO VALLEY, CA 92553

0.049 mi.

259 ft. Site 6 of 15 in cluster A

Relative: DRYCLEAN SOUTH COAST:

HigherName:M & M CLEANERS, TAN TRAN DBAActual:Address:23080 ALESSANDRO BLVD STE 2201574 ft.City,State,Zip:MORENO VALLEY, CA 92553

 Facility ID:
 150793

 Application Number:
 465041

 Permit Number:
 F87795

 Status:
 A

Representative Name: TAN TRAN
Representative Telephone: 951 8135526
Permit Status: INACTIVE
BCAT Number: 000603

BCAT Description: DRY CLEANING, DRY-TO-DRY NV, W/ SIC, PERC

CCAT Number: Not reported
CCAT Description: Not reported
UTM East: 475.98999023
UTM North: 3752.8200684

Name: M & M CLEANERS, TAN TRAN DBA
Address: 23080 ALESSANDRO BLVD STE 220
City,State,Zip: MORENO VALLEY, CA 92553

 Facility ID:
 150793

 Application Number:
 472847

 Permit Number:
 F92693

 Status:
 A

Representative Name: TAN TRAN
Representative Telephone: 951 8135526
Permit Status: INACTIVE
BCAT Number: 000603

BCAT Description: DRY CLEANING, DRY-TO-DRY NV, W/ SIC, PERC

CCAT Number: Not reported
CCAT Description: Not reported
UTM East: 475.98999023
UTM North: 3752.8200684

Direction Distance

Elevation Site Database(s) EPA ID Number

A7 M & M CLEANERS CERS HAZ WASTE S113796396
NW 23080 ALESSANDRO BLVD #220 HAZNET N/A

NW 23080 ALESSANDRO BLVD #220 < 1/8 MORENO VALLEY, CA 92553

0.049 mi.

259 ft. Site 7 of 15 in cluster A

Relative: CERS HAZ WASTE:

Higher Name: M & M CLEANERS

Actual:Address:23080 ALESSANDRO BLVD #2201574 ft.City,State,Zip:MORENO VALLEY, CA 92553

 Site ID:
 45613

 CERS ID:
 10315945

CERS Description: Hazardous Waste Generator

Affiliation:

Affiliation Type Desc: CUPA District

Entity Name: Riverside Cnty Env Health

Entity Title: Not reported

Affiliation Address: 4065 County Circle Drive, Room 104

Affiliation City: Riverside
Affiliation State: CA
Affiliation Country: Not reported

Affiliation Zip: 92503

Affiliation Phone: (951) 358-5055

Affiliation Type Desc: Facility Mailing Address
Entity Name: Mailing Address
Entity Title: Not reported

Affiliation Address: 23080 Alessandro Blvd

Affiliation City: Moreno Valley

Affiliation State: CA

Affiliation Country: Not reported Affiliation Zip: 92553
Affiliation Phone: Not reported

Affiliation Type Desc:

Entity Name:

Entity Title:

Legal Owner

M & M Cleaners

Not reported

Affiliation Address: 23080 Alessandro Blvd

Affiliation City: Moreno Valley

Affiliation State: CA

Affiliation Country: United States
Affiliation Zip: 92553
Affiliation Phone: (909) 242-6828

Affiliation Type Desc: Parent Corporation M & M Cleaners Entity Name: Entity Title: Not reported Affiliation Address: Not reported Affiliation City: Not reported Affiliation State: Not reported Affiliation Country: Not reported Affiliation Zip: Not reported Affiliation Phone: Not reported

HAZNET:

Name: MORENO VALLEY CLINIC MEDICA FAMILIAR

Address: 23080 ALESSANDRO BLVD #202

EDR ID Number

Direction Distance

EDR ID Number Elevation Site Database(s) **EPA ID Number**

M & M CLEANERS (Continued)

S113796396

City, State, Zip: MORENO VALLEY, CA 925530000

2017 Year:

CAL000125718 GEPAID: Contact: NAIM A. OLACHEA Telephone: 9516977866 Mailing Name: Not reported

23080 ALESSANDRO BLVD STE 202 Mailing Address: Mailing City,St,Zip: MORENO VALLEY, CA 925539674

Gen County: Riverside TSD EPA ID: CAD008364432 TSD County: Los Angeles Tons: 0.027

CA Waste Code: 311-Pharmaceutical waste

Method: H141-Storage, Bulking, And/Or Transfer Off Site--No Treatment/Reovery

(H010-H129) Or (H131-H135)

Facility County: Riverside

MORENO VALLEY CLINIC MEDICA FAMILIAR Name:

Address: 23080 ALESSANDRO BLVD #202 MORENO VALLEY, CA 925530000 City,State,Zip:

Year: 2012

GEPAID: CAL000125718 Contact: NAIM A OLACHEA Telephone: 9516977866 Mailing Name: Not reported

23080 ALESSANDRO BLVD STE 202 Mailing Address: Mailing City, St, Zip: MORENO VALLEY, CA 925539674

Gen County: Riverside INR000110197 TSD EPA ID: TSD County: Not reported

Tons: 0.01 CA Waste Code: Method:

Facility County: Riverside

MORENO VALLEY CLINIC MEDICA FAMILIAR Name:

23080 ALESSANDRO BLVD #202 Address: City, State, Zip: MORENO VALLEY, CA 925530000

Year: 2012

GEPAID: CAL000125718 Contact: NAIM A OLACHEA Telephone: 9516977866 Mailing Name: Not reported

23080 ALESSANDRO BLVD STE 202 Mailing Address: Mailing City, St, Zip: MORENO VALLEY, CA 925539674

Gen County: Riverside TSD EPA ID: INR000110197 TSD County: Not reported Tons: 0.0045

214-Unspecified solvent mixture CA Waste Code:

Method: H141-Storage, Bulking, And/Or Transfer Off Site--No Treatment/Reovery

(H010-H129) Or (H131-H135)

Facility County: Riverside

Name: MORENO VALLEY CLINIC MEDICA FAMILIAR

23080 ALESSANDRO BLVD #202 Address: City,State,Zip: MORENO VALLEY, CA 925530000

MAP FINDINGS Map ID

Direction Distance

A8

EDR ID Number Elevation Site **EPA ID Number** Database(s)

M & M CLEANERS (Continued)

S113796396

1024792737

CAL000125718

Year: 2012

CAL000125718 GEPAID: Contact: NAIM A OLACHEA Telephone: 9516977866 Mailing Name: Not reported

Mailing Address: 23080 ALESSANDRO BLVD STE 202 Mailing City, St, Zip: MORENO VALLEY, CA 925539674

Gen County: Riverside TSD EPA ID: INR000110197 TSD County: Not reported 0.002 Tons:

311-Pharmaceutical waste CA Waste Code:

H141-Storage, Bulking, And/Or Transfer Off Site--No Treatment/Reovery Method:

(H010-H129) Or (H131-H135)

Facility County: Riverside

MORENO VALLEY CLINIC MEDICA FAMILIAR RCRA NonGen / NLR

NW 23080 ALESSANDRO BLVD #202 < 1/8

MORENO VALLEY, CA 92553 0.049 mi.

Site 8 of 15 in cluster A 259 ft.

Relative: RCRA NonGen / NLR:

Higher Date form received by agency: 1996-07-09 00:00:00.0

Facility name: MORENO VALLEY CLINIC MEDICA FAMILIAR Actual:

Facility address: 23080 ALESSANDRO BLVD #202 1574 ft.

MORENO VALLEY, CA 92553-0000

EPA ID: CAL000125718

23080 ALESSANDRO BLVD STE 202 Mailing address:

MORENO VALLEY, CA 92553-9674

Contact: NAIM A. OLACHEA

Contact address: 23080 ALESSANDRO BLVD SUITE 202

MORENO VALLEY, CA 92553-9674

Contact country: Not reported Contact telephone: 951-697-7866

NAIMMVCMF@AOL.COM Contact email:

EPA Region: 09

Classification: Non-Generator

Description: Handler: Non-Generators do not presently generate hazardous waste

Owner/Operator Summary:

Owner/operator name: OCTAVIO RUIZ-VILLALPANDO MD

Owner/operator address: 5088 ARTIC PL

RANCHO CUCAMONGA, CA 91739

Owner/operator country: Not reported Owner/operator telephone: 909-815-1991 Owner/operator email: Not reported Owner/operator fax: Not reported Owner/operator extension: Not reported Legal status: Other Owner/Operator Type: Owner Owner/Op start date: Not reported Not reported Owner/Op end date:

Owner/operator name: NAIM A. OLACHEA

23080 ALESSANDRO BLVD SUITE 202 Owner/operator address:

MORENO VALLEY, CA 92553

Direction Distance

EDR ID Number Elevation Site Database(s) **EPA ID Number**

MORENO VALLEY CLINIC MEDICA FAMILIAR (Continued)

1024792737

Owner/operator country: Not reported 951-697-7866 Owner/operator telephone: Owner/operator email: Not reported Owner/operator fax: Not reported Owner/operator extension: Not reported Legal status: Other Owner/Operator Type: Operator Owner/Op start date: Not reported Owner/Op end date: Not reported

Handler Activities Summary:

U.S. importer of hazardous waste: Nο Mixed waste (haz. and radioactive): No Recycler of hazardous waste: No Transporter of hazardous waste: Yes Treater, storer or disposer of HW: No Underground injection activity: No On-site burner exemption: No Furnace exemption: No Used oil fuel burner: No Used oil processor: Nο User oil refiner: No Used oil fuel marketer to burner: No Used oil Specification marketer: No Used oil transfer facility: No Used oil transporter: No

Violation Status: No violations found

M&M DRY CLEANERS Δ9 NW 23080 ALESSANDRO BOULEVARD, UNIT 220

MORENO VALLEY, CA 92553

0.049 mi.

< 1/8

259 ft. Site 9 of 15 in cluster A

CPS-SLIC: Relative:

Higher Name: M&M DRY CLEANERS Address:

23080 ALESSANDRO BOULEVARD, UNIT 220 Actual: City,State,Zip: MORENO VALLEY, CA 92553 1574 ft.

STATE Region:

Facility Status: Open - Remediation

Status Date: 05/08/2017 T10000004432 Global Id:

Lead Agency: SANTA ANA RWQCB (REGION 8)

Lead Agency Case Number: Not reported Latitude: 33.9187890255534 Longitude: -117.259790647816 Case Type: Cleanup Program Site

Case Worker: JML

Not reported Local Agency: **RB Case Number:** 2080099

File Location: All Files are on GeoTracker or in the Local Agency Database Potential Media Affected: Indoor Air, Other Groundwater (uses other than drinking water), Soil,

Soil Vapor

Potential Contaminants of Concern: Tetrachloroethylene (PCE)

Site History: The M&M Cleaners is located at 23080 Alessandro Boulevard, Moreno

Valley, California, and occupies Unit No. 220 of the shopping center. In 2012 and 2013, preliminary investigations identified the presence

CPS-SLIC

CERS

BROWNFIELDS

S112274195

N/A

Direction Distance

Elevation Site Database(s) EPA ID Number

M&M DRY CLEANERS (Continued)

S112274195

EDR ID Number

of the dry cleaning solvent, tetrachloroethene (also known as perchloroethylene or PCE), in soil and groundwater under the M&M Cleaners, the alley located north of the Property, and under the parking lot located to the south. However, these initial investigations have not been able to determine how far the PCE may have migrated since it was released. Soil gas investigations that were conducted in 2013 and early 2014 detected the presence of elevated concentrations of PCE in the soil vapor beneath the dry cleaners, adjacent units of the shopping center, the alley behind the shopping center, and the parking area of the Sienna Pointe apartments. Mitigation of the soil vapor intrusion risk is a driving factor in the selection of remediation technologies and is the current focus of work at the Site.

Click here to access the California GeoTracker records for this facility:

BROWNFIELDS:

Name: M&M DRY CLEANERS

Address: 23080 ALESSANDRO BOULEVARD, UNIT 220

City, State, Zip: MORENO VALLEY, CA 92553

 Global ID:
 T10000004432

 Latitude:
 33.918789026

 Longitude:
 -117.25979065

 Project Type:
 Cleanup Program Site

 Status:
 Open - Remediation

Status Date: 05/08/2017

Lead Agency: SANTA ANA RWQCB (REGION 8)

Last Correspondence Date: 06/14/2019

Release Type: Clarifier / Dry Cleaning Unit / Vapor Degreaser, Unknown

Contaminant(s) of Concern: Tetrachloroethylene (PCE)

Media of Concern: Indoor Air, Other Groundwater (uses other than drinking water), Soil,

Soil Vapor

Past Use(s) that Caused Contamination:
Human Health Exposure Controlled:
Human Health Exposure Controlled Date:
Groundwater Migration Controlled Date:
Primary Caseworker Name:

DRY CLEANING
INSUFFICIENT DATA
Not reported
UNDETERMINED
Not reported
JESSICA LAW

Primary Caseworker Organization Name: SANTA ANA RWQCB (REGION 8)

Primary Caseworker Phone Number: 951-782-4381

Primary Caseworker Address: 3737 MAIN STREET, SUITE 500

Primary Caseworker Address: RIVERSIDE

Primary Caseworker Address: CA

Primary Caseworker Email: jessica.law@waterboards.ca.gov

CERS:

Name: M&M DRY CLEANERS

Address: 23080 ALESSANDRO BOULEVARD, UNIT 220

City, State, Zip: MORENO VALLEY, CA 92553

 Site ID:
 231926

 CERS ID:
 T10000004432

 CERS Description:
 Cleanup Program Site

Affiliation:

Affiliation Type Desc: Regional Board Caseworker

Entity Name: JESSICA LAW - SANTA ANA RWQCB (REGION 8)

Entity Title: Not reported

Direction Distance

Distance EDR ID Number Elevation Site EDR ID Number Database(s) EPA ID Number

M&M DRY CLEANERS (Continued) S112274195

Affiliation Address: 3737 Main Street, Suite 500

Affiliation City: RIVERSIDE

Affiliation State: CA

Affiliation Country: Not reported
Affiliation Zip: Not reported
Affiliation Phone: 9517824381

A10 M & M CLEANERS, EXPEDIENT CLEANERS DBA DRYCLEANERS S121695771

NW 23080 ALESSANDRO BLVD STE 220 < 1/8 MORENO VALLEY, CA 92553

0.049 mi.

259 ft. Site 10 of 15 in cluster A

Relative: DRYCLEAN SOUTH COAST:

Higher Name: M & M CLEANERS, EXPEDIENT CLEANERS DBA

Actual: Address: 23080 ALESSANDRO BLVD STE 220

1574 ft. City,State,Zip: MORENO VALLEY, CA 92553

 Facility ID:
 145685

 Application Number:
 448080

 Permit Number:
 F77931

 Status:
 S

Representative Name: KEVIN TANG
Representative Telephone: 951 6564131
Permit Status: INACTIVE
BCAT Number: 000603

BCAT Description: DRY CLEANING, DRY-TO-DRY NV, W/ SIC, PERC

CCAT Number: Not reported
CCAT Description: Not reported
UTM East: 476.88000488

UTM North: 3752

A11 A-1 CLEANERS S121695050

NW 23080 ALESSANDRO BLVD STE 220 < 1/8 MORENO VALLEY, CA 92553

0.049 mi.

259 ft. Site 11 of 15 in cluster A

Relative: DRYCLEAN SOUTH COAST:

Higher Name: A-1 CLEANERS

 Actual:
 Address:
 23080 ALESSANDRO BLVD STE 220

 1574 ft.
 City,State,Zip:
 MORENO VALLEY, CA 92553

 Facility ID:
 133331

 Application Number:
 404148

 Permit Number:
 F53779

 Status:
 S

Representative Name: WON HO LEE
Representative Telephone: 951 6564131
Permit Status: INACTIVE
BCAT Number: 000234

BCAT Description: DRY CLEANING EQUIP PERCHLOROETHYLENE

CCAT Number: Not reported
CCAT Description: Not reported
UTM East: 476.88000488

UTM North: 3752

N/A

N/A

Direction Distance

Distance EDR ID Number EDevation Site EDR ID Number Database(s) EPA ID Number

A12 M & M CLEANERS, HIEU NGUYEN DBA DRYCLEANERS S121695415
NW 23080 ALESSANDRO BLVD STE 220 N/A

23080 ALESSANDRO BLVD STE 220 N/A MORENO VALLEY, CA 92553

< 1/8 | 0.049 mi.

259 ft. Site 12 of 15 in cluster A

Relative: DRYCLEAN SOUTH COAST:

HigherName:M & M CLEANERS, HIEU NGUYEN DBAActual:Address:23080 ALESSANDRO BLVD STE 2201574 ft.City,State,Zip:MORENO VALLEY, CA 92553

Facility ID: 139674
Application Number: 426119
Permit Number: F67568
Status: S

Representative Name: HIEU NGUYEN
Representative Telephone: 951 6564131
Permit Status: INACTIVE
BCAT Number: 000601

BCAT Description: DRY CLEANING, DRY-TO-DRY NON-VENT, PERC

CCAT Number: Not reported CCAT Description: Not reported UTM East: 476.88000488

UTM North: 3752

Name: M & M CLEANERS, HIEU NGUYEN DBA
Address: 23080 ALESSANDRO BLVD STE 220
City,State,Zip: MORENO VALLEY, CA 92553

 Facility ID:
 139674

 Application Number:
 436606

 Permit Number:
 F72025

 Status:
 S

Representative Name: HIEU NGUYEN
Representative Telephone: 951 6564131
Permit Status: INACTIVE
BCAT Number: 000603

BCAT Description: DRY CLEANING, DRY-TO-DRY NV, W/ SIC, PERC

CCAT Number: Not reported CCAT Description: Not reported UTM East: 476.88000488

UTM North: 3752

A13 A 1 CLEANERS RCRA-SQG 1000598304
NW 23080 ALESSADRO BLVD FINDS CAD983613001

< 1/8 MORENO VALLEY, CA 92553

0.049 mi.

259 ft. Site 13 of 15 in cluster A

Relative: RCRA-SQG:

Higher Date form received by agency: 1992-02-27 00:00:00.0

Actual: A 1 CLEANERS

1574 ft. Facility address: 23080 ALESSADRO BLVD

MORENO VALLEY, CA 92553

EPA ID: CAD983613001 Contact: JOSEPH ORR

Contact address: 23080 ALESSADRO BLVD MORENO VALLEY, CA 92553

Contact country: US

Contact telephone: 714-656-4131 Contact email: Not reported

EPA Region: 09

ECHO

Map ID MAP FINDINGS
Direction

Distance EDR ID Number
Elevation Site EDR ID Number
Database(s) EPA ID Number

A 1 CLEANERS (Continued)

1000598304

Classification: Small Small Quantity Generator

Description: Handler: generates more than 100 and less than 1000 kg of hazardous

waste during any calendar month and accumulates less than 6000 kg of hazardous waste at any time; or generates 100 kg or less of hazardous waste during any calendar month, and accumulates more than 1000 kg of

hazardous waste at any time

Owner/Operator Summary:

Owner/operator name: JOSEPH ORR

Owner/operator address: 23080 ALESSADRO BLVD MORENO VALLEY, CA 92553

Owner/operator country: Not reported 714-656-4131 Owner/operator telephone: Owner/operator email: Not reported Owner/operator fax: Not reported Not reported Owner/operator extension: Legal status: Private Owner/Operator Type: Owner Owner/Op start date: Not reported Owner/Op end date: Not reported

Handler Activities Summary:

U.S. importer of hazardous waste: No Mixed waste (haz. and radioactive): No Recycler of hazardous waste: No Transporter of hazardous waste: No Treater, storer or disposer of HW: No Underground injection activity: No On-site burner exemption: No Furnace exemption: No Used oil fuel burner: No Used oil processor: No User oil refiner: No Used oil fuel marketer to burner: No Used oil Specification marketer: No Used oil transfer facility: No Used oil transporter: No

Violation Status: No violations found

FINDS:

Registry ID: 110006482635

Environmental Interest/Information System

RCRAInfo is a national information system that supports the Resource Conservation and Recovery Act (RCRA) program through the tracking of events and activities related to facilities that generate, transport, and treat, store, or dispose of hazardous waste. RCRAInfo allows RCRA program staff to track the notification, permit, compliance, and corrective action activities required under RCRA.

<u>Click this hyperlink</u> while viewing on your computer to access additional FINDS: detail in the EDR Site Report.

Direction Distance

Distance Elevation Site EDR ID Number

Database(s) EPA ID Number

A 1 CLEANERS (Continued) 1000598304

ECHO:

Envid: 1000598304 Registry ID: 110006482635

DFR URL: http://echo.epa.gov/detailed-facility-report?fid=110006482635

A14 A-1 CLEANER'S DRYCLEANERS S121700092
NW 23080 ALESSANDRO BLVD STE 220 N/A

NW 23080 ALESSANDRO BLVD STE 220 < 1/8 MORENO VALLEY, CA 92553

0.049 mi.

259 ft. Site 14 of 15 in cluster A

Relative: DRYCLEAN SOUTH COAST:
Higher Name: A-1 CLEANER'S

 Actual:
 Address:
 23080 ALESSANDRO BLVD STE 220

 1574 ft.
 City,State,Zip:
 MORENO VALLEY, CA 92553

Facility ID: 88088
Application Number: 255782
Permit Number: D44995

Status: S

Representative Name: JOSEPH ORR
Representative Telephone: 714 6564131
Permit Status: INACTIVE
BCAT Number: 000234

BCAT Description: DRY CLEANING EQUIP PERCHLOROETHYLENE

CCAT Number: Not reported CCAT Description: Not reported UTM East: 476.00601196 UTM North: 3752.8210449

A1 CLEANERS EDR Hist Cleaner 1018725121
NW 23080 ALESSANDRO BLVD EDR Hist Cleaner N/A

< 1/8 MORENO VALLEY, CA 92553

0.049 mi.

259 ft. Site 15 of 15 in cluster A

Relative: Higher EDR Hist Cleaner

2002

Actual: Year: Name: Type: 1574 ft. 1995 A1 CLEANERS Drycleaning Plants, Except Rugs, NEC

A1 CLEANERS

1996 A1 CLEANERS Drycleaning Plants, Except Rugs, NEC A1 CLEANERS Drycleaning Plants, Except Rugs, NEC 1997 Drycleaning Plants, Except Rugs, NEC 1998 A1 CLEANERS A1 CLEANERS Drycleaning Plants, Except Rugs, NEC 1999 Drycleaning Plants, Except Rugs, NEC 2000 A1 CLEANERS 2001 A1 CLEANERS Drycleaning Plants, Except Rugs, NEC

2003A1 CLEANERSDrycleaning Plants, Except Rugs, NEC2007TANLAN CLEANERS INCDrycleaning Plants, Except Rugs, NEC2008TANLAN CLEANERS INCDrycleaning Plants, Except Rugs, NEC2009TANLAN CLEANERS INCDrycleaning Plants, Except Rugs, NEC

Drycleaning Plants, Except Rugs, NEC

Direction Distance

EDR ID Number Elevation Site **EPA ID Number** Database(s)

B16 RIVERSIDE COUNTY DEPARTMENT OF WASTE RESOURCES RCRA NonGen / NLR 1024804837 CAL000260330

WSW 14290 FREDERICK ST 1/8-1/4 **MORENO VALLEY, CA 92553**

0.134 mi.

707 ft. Site 1 of 4 in cluster B Relative: RCRA NonGen / NLR:

Lower Date form received by agency: 2002-10-04 00:00:00.0

RIVERSIDE COUNTY DEPARTMENT OF WASTE RESOURCES Facility name: Actual:

Facility address: 14290 FREDERICK ST 1564 ft.

MORENO VALLEY, CA 92553

EPA ID: CAL000260330 Mailing address: 14310 FREDERICK ST

MORENO VALLEY, CA 92553

LISA THOMPSON Contact:

Contact address: 14310 FREDERICK STREET

MORENO VALLEY, CA 92553

Contact country: Not reported 951-486-3200 Contact telephone:

Contact email: ETHOMPSON@RIVCO.ORG

EPA Region: 09

Classification: Non-Generator

Description: Handler: Non-Generators do not presently generate hazardous waste

Owner/Operator Summary:

RIVERSIDE COUNTY DEPT. OF WASTE RES Owner/operator name:

Owner/operator address: 14310 FREDERICK ST

MORENO VALLEY, CA 92553

Owner/operator country: Not reported Owner/operator telephone: 951-486-3200 Owner/operator email: Not reported Owner/operator fax: Not reported Not reported Owner/operator extension: Legal status: Other Owner/Operator Type: Owner Owner/Op start date: Not reported

Owner/Op end date: Not reported

LISA THOMPSON Owner/operator name:

Owner/operator address: 14310 FREDERICK STREET MORENO VALLEY, CA 92553

Owner/operator country: Not reported 951-486-3200 Owner/operator telephone: Owner/operator email: Not reported Owner/operator fax: Not reported Not reported Owner/operator extension: Legal status: Other Owner/Operator Type: Operator Owner/Op start date: Not reported Owner/Op end date: Not reported

Handler Activities Summary:

U.S. importer of hazardous waste: No Mixed waste (haz. and radioactive): No Recycler of hazardous waste: No Transporter of hazardous waste: No Treater, storer or disposer of HW: No Underground injection activity: No

Direction Distance

Distance Elevation Site EDR ID Number Database(s) EPA ID Number

RIVERSIDE COUNTY DEPARTMENT OF WASTE RESOURCES (Continued)

1024804837

CERS

On-site burner exemption: No Furnace exemption: No Used oil fuel burner: Nο Used oil processor: No User oil refiner: No Used oil fuel marketer to burner: No Used oil Specification marketer: No Used oil transfer facility: No Used oil transporter: No

Violation Status: No violations found

B17 RIVERSIDE COUNTY WASTE MANAGEMENT DEPT HAULERS \$113122539

WSW 14290 FREDERICK ST CERS HAZ WASTE N/A

1/8-1/4 MORENO VALLEY, CA 92553 CERS TANKS 0.134 mi. HAZNET

0.134 mi.
707 ft. Site 2 of 4 in cluster B

Relative: HAULERS:

Lower Name: RIVERSIDE COUNTY WASTE MGMT DEPT

Actual: Address: 14290 FREDERICK ST 1564 ft. City: MORENO VALLEY

Facility ID: 1274054
Facility Phone: Not reported
Business Email Address: Not reported
Contact Person: Emily Chau
Mailing Address: 14290 Frederick St
Mailing City: Moreno Valley

Mailing State: CA

Mailing Zip: 92553-9054
Mailing County: Riverside
Mailing Phone: Not reported

Waste Tire Permit Summary: No Permit record for this business.

CERS HAZ WASTE:

Name: RIVERSIDE COUNTY DEPARTMENT OF WASTE RESOURCES (HEADQUARTERS)

Address: 14290 FREDERICK ST
City,State,Zip: MORENO VALLEY, CA 92553

Site ID: 400775 CERS ID: 10321675

CERS Description: Hazardous Waste Generator

CERS TANKS:

Name: RIVERSIDE COUNTY DEPARTMENT OF WASTE RESOURCES (HEADQUARTERS)

Address: 14290 FREDERICK ST
City,State,Zip: MORENO VALLEY, CA 92553

Site ID: 400775 CERS ID: 10321675

CERS Description: Aboveground Petroleum Storage

Name: RIVERSIDE COUNTY DEPARTMENT OF WASTE RESOURCES (HEADQUARTERS)

Address: 14290 FREDERICK ST
City, State, Zip: MORENO VALLEY, CA 92553

Site ID: 400775 CERS ID: 10321675

CERS Description: Underground Storage Tank

Direction Distance

EDR ID Number Elevation Site **EPA ID Number** Database(s)

RIVERSIDE COUNTY WASTE MANAGEMENT DEPT (Continued)

S113122539

HAZNET:

RIVERSIDE COUNTY DEPARTMENT OF WASTE RESOURCES Name:

Address: 14290 FREDERICK ST MORENO VALLEY, CA 92553 City,State,Zip:

Year: 2017

CAL000260330 GEPAID: LISA THOMPSON Contact: Telephone: 9514863200 Mailing Name: Not reported

Mailing Address: 14310 FREDERICK ST Mailing City, St, Zip: MORENO VALLEY, CA 92553

Gen County: Riverside TSD EPA ID: CAD044429835 TSD County: Los Angeles Tons: 0.363

CA Waste Code: 331-Off-specification, aged or surplus organics

Method: H141-Storage, Bulking, And/Or Transfer Off Site--No Treatment/Reovery

(H010-H129) Or (H131-H135)

Facility County: Riverside

RIVERSIDE COUNTY DEPARTMENT OF WASTE RESOURCES Name:

14290 FREDERICK ST Address: City,State,Zip: MORENO VALLEY, CA 92553

Year: 2017

CAL000260330 GEPAID: Contact: LISA THOMPSON Telephone: 9514863200 Mailing Name: Not reported

Mailing Address: 14310 FREDERICK ST Mailing City, St, Zip: MORENO VALLEY, CA 92553

Gen County: Riverside TSD EPA ID: CAD982444481 TSD County: San Bernardino

Tons: 0.861

CA Waste Code: 135-Unspecified aqueous solution

Method: H141-Storage, Bulking, And/Or Transfer Off Site--No Treatment/Reovery

(H010-H129) Or (H131-H135)

Facility County: Riverside

RIVERSIDE COUNTY DEPARTMENT OF WASTE RESOURCES Name:

Address: 14290 FREDERICK ST City,State,Zip: MORENO VALLEY, CA 92553

Year: 2017

CAL000260330 GEPAID: Contact: LISA THOMPSON Telephone: 9514863200 Mailing Name: Not reported

Mailing Address: 14310 FREDERICK ST Mailing City, St, Zip: MORENO VALLEY, CA 92553

Gen County: Riverside TSD EPA ID: CAD982444481 TSD County: San Bernardino

Tons: 0.525

352-Other organic solids CA Waste Code:

H141-Storage, Bulking, And/Or Transfer Off Site--No Treatment/Reovery Method:

(H010-H129) Or (H131-H135)

Facility County: Riverside

Direction Distance

EDR ID Number Elevation Site **EPA ID Number** Database(s)

RIVERSIDE COUNTY WASTE MANAGEMENT DEPT (Continued)

S113122539

Name: RIVERSIDE COUNTY DEPARTMENT OF WASTE RESOURCES

Address: 14290 FREDERICK ST MORENO VALLEY, CA 92553 City,State,Zip:

Year: 2017

GEPAID: CAL000260330 Contact: LISA THOMPSON 9514863200 Telephone: Mailing Name: Not reported

Mailing Address: 14310 FREDERICK ST Mailing City, St, Zip: MORENO VALLEY, CA 92553

Gen County: Riverside CAD982444481 TSD EPA ID: TSD County: San Bernardino

0.25 Tons:

CA Waste Code: 352-Other organic solids

Method: H010-Metals Recovery Including Retoring, Smelting, Chemicals, Ect

Facility County: Riverside

RIVERSIDE COUNTY DEPARTMENT OF WASTE RESOURCES Name:

Address: 14290 FREDERICK ST City,State,Zip: MORENO VALLEY, CA 92553

Year: 2017

GEPAID: CAL000260330 Contact: LISA THOMPSON Telephone: 9514863200 Mailing Name: Not reported

Mailing Address: 14310 FREDERICK ST Mailing City, St, Zip: MORENO VALLEY, CA 92553

Gen County: Riverside CAD982444481 TSD EPA ID: San Bernardino TSD County: Tons: 8.81955

CA Waste Code: 223-Unspecified oil-containing waste

Method: H141-Storage, Bulking, And/Or Transfer Off Site--No Treatment/Reovery

(H010-H129) Or (H131-H135)

Riverside Facility County:

> Click this hyperlink while viewing on your computer to access 57 additional CA_HAZNET: record(s) in the EDR Site Report.

CERS:

Name: RIVERSIDE COUNTY DEPARTMENT OF WASTE RESOURCES (HEADQUARTERS)

Address: 14290 FREDERICK ST City, State, Zip: MORENO VALLEY, CA 92553

400775 Site ID: CERS ID: 10321675

CERS Description: Chemical Storage Facilities

Violations:

Site ID: 400775

Site Name: Riverside County Department of Waste Resources (Headquarters)

Violation Date: 05-16-2019

23 CCR 16 2712 - California Code of Regulations, Title 23, Chapter 16, Citation:

Section(s) 2712

Violation Description: Failure to comply with any of the applicable requirements of the

permit issued for the operation of the UST system.

Violation Notes: Returned to compliance on 05/22/2019. Map ID MAP FINDINGS
Direction

Distance Elevation

Elevation Site Database(s) EPA ID Number

RIVERSIDE COUNTY WASTE MANAGEMENT DEPT (Continued)

S113122539

EDR ID Number

Violation Division: Riverside County Department of Env Health

Violation Program: UST Violation Source: CERS

Site ID: 400775

Site Name: Riverside County Department of Waste Resources (Headquarters)

Violation Date: 05-16-2019

Citation: 23 CCR 16 2665(b) - California Code of Regulations, Title 23, Chapter

16, Section(s) 2665(b)

Violation Description: "Failure to submit a copy of the overfill prevention equipment

inspection results on the ?Overfill Prevention Equipment Inspection Report Form? to the UPA within 30 days after the inspection. "

Violation Notes: Returned to compliance on 05/22/2019.
Violation Division: Riverside County Department of Env Health

Violation Program: UST Violation Source: CERS

Site ID: 400775

Site Name: Riverside County Department of Waste Resources (Headquarters)

Violation Date: 05-16-2019

Citation: 23 CCR 16 2712(b)(1)(G) - California Code of Regulations, Title 23,

Chapter 16, Section(s) 2712(b)(1)(G)

Violation Description: Failure to comply with one or more of the following overfill

prevention equipment requirements: Alert the transfer operator when the tank is 90 percent full by restricting the flow into the tank or triggering an audible and visual alarm; or Restrict delivery of flow to the tank at least 30 minutes before the tank overfills, provided the restriction occurs when the tank is filled to no more than 95 percent of capacity; and activate an audible alarm at least five minutes before the tank overfills; or Provide positive shut-off of flow to the tank when the tank is filled to no more than 95 percent of capacity; or Provide positive shut-off of flow to the tank so that none of the fittings located on the top of the tank are exposed to product due to overfilling. Install/retrofit overfill prevention

equipment that does not use flow restrictors on vent piping to meet overfill prevention equipment requirements when the overfill prevention equipment is installed, repaired, or replaced on and after October 1,?2018. For USTs installed before October 1, 2018, perform an inspection by October 13, 2018 and every 36 months thereafter. For USTs installed on and after October?1,?2018, perform an inspection at installation and every 36 months thereafter. Inspected within 30 days after a repair to the overfill prevention equipment. Inspected using an applicable manufacturer guidelines, industry codes, engineering standards, or a method approved by a professional engineer. Inspected

by a certified UST service technician. Maintain records of overfill

prevention equipment inspection for 36 months.

Violation Notes: Not reported

Violation Division: Riverside County Department of Env Health

Violation Program: UST Violation Source: CERS

Evaluation:

Eval General Type: Compliance Evaluation Inspection

Eval Date: 02-18-2015

Violations Found: No

Eval Type: Routine done by local agency

Eval Notes: Travel included

Direction Distance

Elevation Site Database(s) EPA ID Number

RIVERSIDE COUNTY WASTE MANAGEMENT DEPT (Continued)

S113122539

EDR ID Number

Eval Division: Riverside County Department of Env Health

Eval Program: UST Eval Source: CERS

Eval General Type: Compliance Evaluation Inspection

Eval Date: 02-19-2014

Violations Found: No

Eval Type: Routine done by local agency

Eval Notes: Not reported

Eval Division: Riverside County Department of Env Health

Eval Program: APSA Eval Source: CERS

Eval General Type: Compliance Evaluation Inspection

Eval Date: 02-19-2014

Violations Found: No

Eval Type: Routine done by local agency

Eval Notes: Not reported

Eval Division: Riverside County Department of Env Health

Eval Program: HMRRP Eval Source: CERS

Eval General Type: Compliance Evaluation Inspection

Eval Date: 02-19-2014

Violations Found: No

Eval Type: Routine done by local agency

Eval Notes: Not reported

Eval Division: Riverside County Department of Env Health

Eval Program: HW
Eval Source: CERS

Eval General Type: Compliance Evaluation Inspection

Eval Date: 02-19-2014

Violations Found: No

Eval Type: Routine done by local agency

Eval Notes: Not reported

Eval Division: Riverside County Department of Env Health

Eval Program: UST Eval Source: CERS

Eval General Type: Compliance Evaluation Inspection

Eval Date: 02-20-2019

Violations Found: No

Eval Type: Routine done by local agency
Eval Notes: File review CERS completeness

Eval Division: Riverside County Department of Env Health

Eval Program: UST Eval Source: CERS

Eval General Type: Compliance Evaluation Inspection

Eval Date: 02-22-2018

Violations Found: No

Eval Type: Routine done by local agency

Eval Notes: Not reported

Eval Division: Riverside County Department of Env Health

Eval Program: UST
Eval Source: CERS

Direction Distance

Elevation Site Database(s) EPA ID Number

RIVERSIDE COUNTY WASTE MANAGEMENT DEPT (Continued)

S113122539

EDR ID Number

Eval General Type: Compliance Evaluation Inspection

Eval Date: 02-23-2016

Violations Found: No

Eval Type: Routine done by local agency

Eval Notes: Not reported

Eval Division: Riverside County Department of Env Health

Eval Program: UST Eval Source: CERS

Eval General Type: Compliance Evaluation Inspection

Eval Date: 02-23-2017

Violations Found: No

Eval Type: Routine done by local agency

Eval Notes: Not reported

Eval Division: Riverside County Department of Env Health

Eval Program: APSA Eval Source: CERS

Eval General Type: Compliance Evaluation Inspection

Eval Date: 02-23-2017

Violations Found: No

Eval Type: Routine done by local agency

Eval Notes: Not reported

Eval Division: Riverside County Department of Env Health

Eval Program: HMRRP Eval Source: CERS

Eval General Type: Compliance Evaluation Inspection

Eval Date: 02-23-2017

Violations Found: No

Eval Type: Routine done by local agency

Eval Notes: Not reported

Eval Division: Riverside County Department of Env Health

Eval Program: HW
Eval Source: CERS

Eval General Type: Compliance Evaluation Inspection

Eval Date: 02-23-2017

Violations Found: No

Eval Type: Routine done by local agency

Eval Notes: Not reported

Eval Division: Riverside County Department of Env Health

Eval Program: UST Eval Source: CERS

Eval General Type: Other/Unknown
Eval Date: 05-16-2019

Violations Found: Yes

Eval Type: Other, not routine, done by local agency

Eval Notes: Not reported

Eval Division: Riverside County Department of Env Health

Eval Program: UST Eval Source: CERS

Eval General Type: Other/Unknown Eval Date: 07-01-2019

Violations Found: No

Direction Distance

Elevation Site Database(s) EPA ID Number

RIVERSIDE COUNTY WASTE MANAGEMENT DEPT (Continued)

S113122539

EDR ID Number

Eval Type: Other, not routine, done by local agency

Eval Notes: Overfill NOV/Email

Eval Division: Riverside County Department of Env Health

Eval Program: UST Eval Source: CERS

Affiliation:

Affiliation Type Desc: Facility Mailing Address

Entity Name: Mailing Address
Entity Title: Not reported
Affiliation Address: 14310 Frederick St
Affiliation City: Moreno Valley
Affiliation State: CA
Affiliation Country: Not reported
Affiliation Zip: 92553

Affiliation Zip: 92553
Affiliation Phone: Not reported

Affiliation Type Desc: Identification Signer Entity Name: LISA THOMPSON

Entity Title: PROGRAM ADMINISTRATOR

Affiliation Address:

Affiliation City:

Affiliation State:

Affiliation Country:

Affiliation Country:

Affiliation Zip:

Affiliation Phone:

Not reported

Not reported

Not reported

Affiliation Type Desc: Property Owner

Entity Name: Riverside County Department of Waste Resources

Entity Title: Not reported
Affiliation Address: 14310 Frederick St.
Affiliation City: Moreno Valley

Affiliation State: CA

Affiliation Country: United States
Affiliation Zip: 92553

Affiliation Phone: (951) 486-3200

Affiliation Type Desc:
Entity Name:
Entity Title:
Affiliation Address:
Affiliation City:
Environmental Contact
LISA THOMPSON
Not reported
14310 Frederick St
Moreno Valley

Affiliation State: CA

Affiliation Country: Not reported
Affiliation Zip: 92553
Affiliation Phone: Not reported

Affiliation Type Desc: Operator

Entity Name: Riverside County Department of Waste Resources

Entity Title:

Affiliation Address:

Affiliation City:

Affiliation State:

Affiliation Country:

Affiliation Country:

Affiliation Zip:

Affiliation Phone:

Not reported

Not reported

Not reported

Not reported

Not reported

(951) 486-3200

Direction Distance

Elevation Site Database(s) EPA ID Number

RIVERSIDE COUNTY WASTE MANAGEMENT DEPT (Continued)

S113122539

EDR ID Number

Affiliation Type Desc: **UST Permit Applicant** Lisa Thompson **Entity Name:** Entity Title: Program Coordinator Affiliation Address: Not reported Affiliation City: Not reported Affiliation State: Not reported Affiliation Country: Not reported Affiliation Zip: Not reported

Affiliation Type Desc: Legal Owner

Entity Name: Riverside County Department of Waste Resources

(951) 486-3265

Entity Title: Not reported
Affiliation Address: 14310 Frederick St
Affiliation City: Moreno Valley

Affiliation State: CA

Affiliation Phone:

Affiliation Country: United States
Affiliation Zip: 92553

Affiliation Phone: (951) 486-3200

Affiliation Type Desc: UST Tank Operator

Entity Name: Riverside County Department of Waste Resources

Entity Title: Not reported
Affiliation Address: 14310 Frederick Street

Affiliation City: Moreno Valley

Affiliation State: CA
Affiliation Country: United States
Affiliation Zip: 92553

Affiliation Phone: (951) 486-3200

Affiliation Type Desc: UST Tank Owner

Entity Name: Riverside County Department of Waste Resources

Entity Title: Not reported
Affiliation Address: 14310 Frederick St.
Affiliation City: Moreno Valley

Affiliation State: CA

Affiliation Country: United States
Affiliation Zip: 92553

Affiliation Phone: (951) 486-3200

Affiliation Type Desc: CUPA District

Entity Name: Riverside Cnty Env Health

Entity Title: Not reported

Affiliation Address: 4065 County Circle Drive, Room 104

Affiliation City: Riverside
Affiliation State: CA

Affiliation Country: Not reported Affiliation Zip: 92503

Affiliation Phone: (951) 358-5055

Affiliation Type Desc:
Entity Name:
Entity Title:
Affiliation Address:
Affiliation City:
Affiliation State:
Affiliation Country:
Not reported
Not reported
Not reported
Not reported
Not reported

Direction Distance

Distance Elevation Site EDR ID Number Database(s) EPA ID Number

RIVERSIDE COUNTY WASTE MANAGEMENT DEPT (Continued)

S113122539

N/A

Affiliation Zip: Not reported Affiliation Phone: Not reported

Affiliation Type Desc: Parent Corporation

Entity Name: Riverside County Department of Waste Resources

Entity Title: Not reported
Affiliation Address: Not reported
Affiliation City: Not reported
Affiliation State: Not reported
Affiliation Country: Not reported
Affiliation Zip: Not reported
Affiliation Phone: Not reported

Affiliation Type Desc: UST Property Owner Name

Entity Name: Riverside County Department of Waste Resources

Entity Title: Not reported
Affiliation Address: 14310 Frederick St.
Affiliation City: Moreno Valley

Affiliation State: CA

Affiliation Country: United States
Affiliation Zip: 92553

Affiliation Phone: (951) 486-3200

COUNTY OF RIVERSIDE WASTE MANAGEMNT UST U003839113

WSW 14290 FREDERICK ST 1/8-1/4 MORENO VALLEY, CA 92553

0.134 mi.

B18

707 ft. Site 3 of 4 in cluster B

Relative: RIVERSIDE CO. UST:

Lower Name: COUNTY OF RIVERSIDE WASTE MANAGEMNT

Actual: Address: 14290 FREDERICK ST 1564 ft. City,State,Zip: MORENO VALLEY, CA 92553

Region: RIVERSIDE

Total Tanks: 2

UST:

Name: RIVERSIDE COUNTY DEPARTMENT OF WASTE RESOURCES (HEADQUARTERS)

Address: 14290 FREDERICK ST City,State,Zip: MORENO VALLEY, CA 92553

Facility ID: FA0023076

Permitting Agency: Riverside County Department of Environmental Health

Latitude: 33.93304 Longitude: -117.26141

Direction Distance

Distance Elevation Site EDR ID Number Database(s) EPA ID Number

B19 RIVERSIDE COUNTY DEPT OF WASTE RESOURCES ENVIROSTOR S109348567 WSW 14310 FREDERICK STREET HWT N/A

1/8-1/4 MORENO VALLEY, CA 92553

0.136 mi.

720 ft. Site 4 of 4 in cluster B

Relative: ENVIROSTOR:

Lower Name: MARCH FIELD

Actual:Address:14310 FREDERICK STREET1564 ft.City,State,Zip:MORENO VALLEY, CA 92533

Facility ID: 80000870

Status: Inactive - Action Required

Status Date: 08/15/2018 Site Code: 401438

Site Type: Military Evaluation
Site Type Detailed: FUDS

Site Type Detailed: FUDS
Acres: 53.3
NPL: NO
Regulatory Agencies: SMBRP
Lead Agency: SMBRP
Program Manager: Daniel Cordero
Supervisor: Eileen Mananian
Division Branch: Cleanup Cypress

Assembly: 61 Senate: 31

Special Program: Not reported

Restricted Use: NO

Site Mgmt Req: NONE SPECIFIED

Funding: DERA
Latitude: 33.89166
Longitude: -117.2597

APN: NONE SPECIFIED

Past Use: FIRING RANGE - SMALL ARMS ETC...
Potential COC: Explosives (UXO, MEC Munitions Debris (MD

Confirmed COC: 30011-NO 32000-NO

Potential Description: SOIL

Alias Name: CA99799F999100
Alias Type: Federal Facility ID
Alias Name: J09CA7168
Alias Type: INPR

Alias Name: 401438

Alias Type: Project Code (Site Code)

Alias Name: 80000870

Alias Type: Envirostor ID Number

Completed Info:

Completed Area Name: PROJECT WIDE
Completed Sub Area Name: Not reported
Completed Document Type: Correspondence
Completed Date: 09/14/1998
Comments: Not reported

Completed Area Name: PROJECT WIDE Completed Sub Area Name: Not reported

Completed Document Type: Preliminary Endangerment Assessment Tech Memo

Completed Date: 03/02/2009
Comments: Not reported

Completed Area Name: PROJECT WIDE Completed Sub Area Name: Not reported

Direction Distance

EDR ID Number Elevation Site Database(s) **EPA ID Number**

RIVERSIDE COUNTY DEPT OF WASTE RESOURCES (Continued)

S109348567

Completed Document Type: Preliminary Endangerment Assessment Workplan

Completed Date: 07/02/2009

Comments: Final site specific work plan received.

Completed Area Name: PROJECT WIDE Completed Sub Area Name: Not reported

Completed Document Type: Preliminary Assessment/Site Inspection Report (PA/SI)

Completed Date: 07/22/2009

Comments: Comments included the SI phase of this project is done.

Future Area Name: Not reported Not reported Future Sub Area Name: Future Document Type: Not reported Future Due Date: Not reported Schedule Area Name: Not reported Schedule Sub Area Name: Not reported Not reported Schedule Document Type: Schedule Due Date: Not reported Schedule Revised Date: Not reported

HWT:

RIVERSIDE COUNTY DEPT OF WASTE RESOURCES Name:

Address: 14310 FREDERICK STREET City,State,Zip: MORENO VALLEY, CA 92553

Reg Num: 3450 Expiration Date: 06/30/2020

C20 **TESORO (USA) 63348** WNW 22990 ALESSANDRO BLVD 1/8-1/4 **MORENO VALLEY, CA 92553**

0.150 mi.

Relative:

792 ft. Site 1 of 6 in cluster C

Higher **TESORO (USA) 63348** Name: Address: 22990 ALESSANDRO BLVD Actual: City, State, Zip: MORENO VALLEY, CA 92553 1571 ft.

Site ID: 160369 CERS ID: 10329877

Hazardous Waste Generator **CERS** Description:

CERS TANKS:

CERS HAZ WASTE:

TESORO (USA) 63348 Name: 22990 ALESSANDRO BLVD Address: City,State,Zip: MORENO VALLEY, CA 92553

Site ID: 160369 CERS ID: 10329877

CERS Description: Underground Storage Tank

HAZNET:

HRMP CORP THRIFTY GAS 9718 Name: Address: 22990 ALESSANDRO BLVD MORENO VALLEY, CA 925538553 City, State, Zip:

Year: 2012

CAL000347454 GEPAID: **FARO TAHERY** Contact:

CERS HAZ WASTE \$113798386

N/A

CERS TANKS

HAZNET

CERS

Direction Distance

Elevation Site Database(s) EPA ID Number

TESORO (USA) 63348 (Continued)

S113798386

EDR ID Number

Telephone: 3109617799
Mailing Name: Not reported

Mailing Address: 1294 UNIVERSITY AVE
Mailing City,St,Zip: RIVERSIDE, CA 925074567

Gen County: Riverside
TSD EPA ID: NVT330010000

TSD County: 99 Tons: 0.15

CA Waste Code: 352-Other organic solids

Method: H132-Landfill Or Surface Impoundment That Will Be Closed As Landfill(

To Include On-Site Treatment And/Or Stabilization)

Facility County: Riverside

CERS:

Name: TESORO (USA) 63348
Address: 22990 ALESSANDRO BLVD
City,State,Zip: MORENO VALLEY, CA 92553

 Site ID:
 160369

 CERS ID:
 10329877

CERS Description: Chemical Storage Facilities

Violations:

Site ID: 160369

Site Name: TESORO (USA) 63348

Violation Date: 03-06-2014

Citation: 23 CCR 16 2636(f) - California Code of Regulations, Title 23, Chapter

16, Section(s) 2636(f)

Violation Description: Failure to continuously monitor the interstitial space of the tank,

piping and/or sumps sump such that the leak detection activates an

audible/visual alarm when a leak is detected. Returned to compliance on 03/10/2014.

Violation Notes: Returned to compliance on 03/10/2014.
Violation Division: Riverside County Department of Env Health
Violation Program: UST

Violation Program: UST Violation Source: CERS

Site ID: 160369

Site Name: TESORO (USA) 63348

Violation Date: 02-18-2015

Citation: HSC 6.7 25291 - California Health and Safety Code, Chapter 6.7,

Section(s) 25291

Violation Description: Failure to maintain under-dispenser containment, sumps, and/or other

secondary containment in good condition and/or free of debris/liquid.

Violation Notes: Returned to compliance on 02/18/2015.
Violation Division: Riverside County Department of Env Health

Violation Program: UST Violation Source: CERS

Site ID: 160369

Site Name: TESORO (USA) 63348

Violation Date: 02-10-2016

Citation: HSC 6.7 25291 - California Health and Safety Code, Chapter 6.7,

Section(s) 25291

Violation Description: Failure to maintain under-dispenser containment, sumps, and/or other

secondary containment in good condition and/or free of debris/liquid.

Violation Notes: Returned to compliance on 02/10/2016. 87 Auxiliary STP

Violation Division: Riverside County Department of Env Health

Violation Program: UST

Direction Distance

Elevation Site Database(s) EPA ID Number

TESORO (USA) 63348 (Continued)

S113798386

EDR ID Number

Violation Source: CERS

Site ID: 160369

Site Name: TESORO (USA) 63348

Violation Date: 02-10-2016

Citation: 23 CCR 16 2636(f) - California Code of Regulations, Title 23, Chapter

16, Section(s) 2636(f)

Violation Description: Failure to continuously monitor the interstitial space of the tank,

piping and/or sumps sump such that the leak detection activates an

audible/visual alarm when a leak is detected.

Violation Notes: Returned to compliance on 02/10/2016. 91 tank annular sensor

Violation Division: Riverside County Department of Env Health

Violation Program: UST Violation Source: CERS

Evaluation:

Eval General Type: Compliance Evaluation Inspection

Eval Date: 01-10-2019

Violations Found: No

Eval Type: Routine done by local agency

Eval Notes: Not reported

Eval Division: Riverside County Department of Env Health

Eval Program: UST Eval Source: CERS

Eval General Type: Compliance Evaluation Inspection

Eval Date: 01-24-2018

Violations Found: No

Eval Type: Routine done by local agency Eval Notes: Annual monitoring cert.

Eval Division: Riverside County Department of Env Health

Eval Program: UST Eval Source: CERS

Eval General Type: Compliance Evaluation Inspection

Eval Date: 02-02-2017

Violations Found: No

Eval Type: Routine done by local agency

Eval Notes: Not reported

Eval Division: Riverside County Department of Env Health

Eval Program: HMRRP Eval Source: CERS

Eval General Type: Compliance Evaluation Inspection

Eval Date: 02-02-2017

Violations Found: No

Eval Type: Routine done by local agency

Eval Notes: Not reported

Eval Division: Riverside County Department of Env Health

Eval Program: HW
Eval Source: CERS

Eval General Type: Compliance Evaluation Inspection

Eval Date: 02-02-2017

Violations Found: No

Eval Type: Routine done by local agency

Eval Notes: Not reported

Direction Distance

Elevation Site Database(s) EPA ID Number

TESORO (USA) 63348 (Continued)

S113798386

EDR ID Number

Eval Division: Riverside County Department of Env Health

Eval Program: UST Eval Source: CERS

Eval General Type: Compliance Evaluation Inspection

Eval Date: 02-10-2016 Violations Found: Yes

Eval Type: Routine done by local agency

Eval Notes: Not reported

Eval Division: Riverside County Department of Env Health

Eval Program: UST Eval Source: CERS

Eval General Type: Compliance Evaluation Inspection

Eval Date: 02-18-2015 Violations Found: Yes

Eval Type: Routine done by local agency

Eval Notes: Not reported

Eval Division: Riverside County Department of Env Health

Eval Program: UST Eval Source: CERS

Eval General Type: Compliance Evaluation Inspection

Eval Date: 03-06-2014

Violations Found: No

Eval Type: Routine done by local agency

Eval Notes: Not reported

Eval Division: Riverside County Department of Env Health

Eval Program: HMRRP Eval Source: CERS

Eval General Type: Compliance Evaluation Inspection

Eval Date: 03-06-2014

Violations Found: No

Eval Type: Routine done by local agency

Eval Notes: Not reported

Eval Division: Riverside County Department of Env Health

Eval Program: HW Eval Source: CERS

Eval General Type: Compliance Evaluation Inspection

Eval Date: 03-06-2014 Violations Found: Yes

Eval Type: Routine done by local agency

Eval Notes: Not reported

Eval Division: Riverside County Department of Env Health

Eval Program: UST Eval Source: CERS

Enforcement Action:

Site ID: 160369

Site Name: TESORO (USA) 63348
Site Address: 22990 ALESSANDRO BLVD

Site City: MORENO VALLEY

 Site Zip:
 92553

 Enf Action Date:
 02-10-2016

Enf Action Type: Notice of Violation (Unified Program)

Direction Distance

EDR ID Number Elevation Site Database(s) **EPA ID Number**

TESORO (USA) 63348 (Continued)

S113798386

Enf Action Description: Notice of Violation Issued by the Inspector at the Time of Inspection

Enf Action Notes: Not reported

Riverside County Department of Env Health Enf Action Division:

Enf Action Program: UST Enf Action Source: **CERS**

Site ID: 160369

Site Name: **TESORO (USA) 63348** Site Address: 22990 ALESSANDRO BLVD

Site City: MORENO VALLEY

Site Zip: 92553 Enf Action Date: 02-18-2015

Enf Action Type: Notice of Violation (Unified Program)

Enf Action Description: Notice of Violation Issued by the Inspector at the Time of Inspection

Enf Action Notes: Not reported

Enf Action Division: Riverside County Department of Env Health

Enf Action Program: UST **CERS** Enf Action Source:

Site ID: 160369

Site Name: **TESORO (USA) 63348** Site Address: 22990 ALESSANDRO BLVD

Site City: MORENO VALLEY

Site Zip: 92553 Enf Action Date: 03-06-2014

Enf Action Type: Notice of Violation (Unified Program)

Enf Action Description: Notice of Violation Issued by the Inspector at the Time of Inspection

Enf Action Notes: Not reported

Enf Action Division: Riverside County Department of Env Health

Enf Action Program: UST Enf Action Source: **CERS**

Coordinates:

Site ID: 160369

Facility Name: TESORO (USA) 63348

Env Int Type Code: **HWG** Program ID: 10329877 Coord Name: Not reported

Ref Point Type Desc: Center of a facility or station.

Latitude: 33.917550 Longitude: -117.261510

Affiliation:

Affiliation Type Desc: Facility Mailing Address Entity Name: Mailing Address **Entity Title:** Not reported

Affiliation Address: 19100 RIDGEWOOD PKWY, MS: TX1-022

Affiliation City: SAN ANTONIO

Affiliation State: TX

Affiliation Country: Not reported Affiliation Zip: 78259 Affiliation Phone: Not reported

Affiliation Type Desc: **UST Tank Operator**

Entity Name: TMSO INC (JULIET FLORES)

Entity Title: Not reported

Direction Distance

Elevation Site Database(s) EPA ID Number

TESORO (USA) 63348 (Continued)

S113798386

EDR ID Number

Affiliation Address: 22990 ALESSANDRO BLVD

Affiliation City: MORENO VALLEY

Affiliation State: CA

Affiliation Country: United States
Affiliation Zip: 92553

Affiliation Phone: (909) 394-4728

Affiliation Type Desc: Environmental Contact Entity Name: JANET WAGER Entity Title: Not reported

Affiliation Address: 301 OCEAN BLVD., SUITE 1600

Affiliation City: LONG BEACH

Affiliation State: CA

Affiliation Country: Not reported
Affiliation Zip: 90802
Affiliation Phone: Not reported

Affiliation Type Desc: Property Owner

Entity Name: THRIFTY OIL COMPANY

Entity Title: Not reported

Affiliation Address: 13116 IMPERIAL HIGHWAY
Affiliation City: SANTA FE SPRINGS

Affiliation State: CA

Affiliation Country: United States
Affiliation Zip: 90670
Affiliation Phone: (562) 921-3581

Affiliation Type Desc: UST Permit Applicant Entity Name: UST Permit Applicant TERESA A. MILES

Entity Title: ENVIRONMENTAL COMPLIANCE SUPERVISOR

Affiliation Address:

Affiliation City:

Affiliation State:

Affiliation Country:

Affiliation Country:

Affiliation Zip:

Affiliation Phone:

Not reported

Not reported

Not reported

Not reported

Not reported

(562) 495-6850

Affiliation Type Desc: UST Property Owner Name Entity Name: THRIFTY OIL COMPANY

Entity Title: Not reported

Affiliation Address: 13116 IMPERIAL HIGHWAY
Affiliation City: SANTA FE SPRINGS

Affiliation State: CA

Affiliation Country: United States
Affiliation Zip: 90670

Affiliation Phone: (562) 921-3581

Affiliation Type Desc: Identification Signer Entity Name: TERESA A. MILES

Entity Title: ENVIRONMENTAL COMPLIANCE SUPERVISOR

Affiliation Address:

Affiliation City:

Affiliation City:

Affiliation State:

Affiliation Country:

Affiliation Country:

Affiliation Zip:

Affiliation Phone:

Not reported

Not reported

Not reported

Direction Distance

Elevation Site Database(s) **EPA ID Number**

TESORO (USA) 63348 (Continued)

S113798386

EDR ID Number

Affiliation Type Desc: Parent Corporation

Tesoro Refining and Marketing Company LLC **Entity Name:**

Entity Title: Not reported Affiliation Address: Not reported Affiliation City: Not reported Affiliation State: Not reported Affiliation Country: Not reported Not reported Affiliation Zip: Affiliation Phone: Not reported

Affiliation Type Desc: **UST Tank Owner** Entity Name: Thrifty Oil Company Entity Title: Not reported

Affiliation Address: 13116 IMPERIAL HIGHWAY Affiliation City: SANTA FE SPRINGS

Affiliation State: CA

Affiliation Country: **United States** Affiliation Zip: 90670

Affiliation Phone: (562) 921-3581

Affiliation Type Desc: **CUPA District**

Entity Name: Riverside Cnty Env Health

Entity Title: Not reported

Affiliation Address: 4065 County Circle Drive, Room 104

Affiliation City: Riverside Affiliation State: CA Affiliation Country: Not reported Affiliation Zip: 92503 (951) 358-5055 Affiliation Phone:

Document Preparer Affiliation Type Desc:

Entity Name: BELSHIRE ENVIRONMENTAL SERVICES, INC

Entity Title: Not reported Affiliation Address: Not reported Not reported Affiliation City: Affiliation State: Not reported Affiliation Country: Not reported Affiliation Zip: Not reported Affiliation Phone: Not reported

Legal Owner Affiliation Type Desc:

Entity Name: Tesoro Refining & Marketing Company LLC

Entity Title: Not reported

Affiliation Address: 19100 RIDGEWOOD PKWY, MS: TX1-022

78259

Affiliation City: SAN ANTONIO Affiliation State: TX Affiliation Country: **United States**

Affiliation Zip: Affiliation Phone: (210) 626-6153

Affiliation Type Desc: Operator

Entity Name: Tesoro Refining & Marketing Company LLC

Entity Title: Not reported Affiliation Address: Not reported Affiliation City: Not reported Affiliation State: Not reported Affiliation Country: Not reported

Direction Distance

Elevation Site Database(s) **EPA ID Number**

TESORO (USA) 63348 (Continued)

S113798386

CAL000372977

EDR ID Number

Affiliation Zip: Not reported (210) 626-6153 Affiliation Phone:

TESORO USA 63348 RCRA NonGen / NLR C21 1024833549

WNW 22990 ALESSANDRO BLVD 1/8-1/4 **MORENO VALLEY, CA 92553**

0.150 mi.

1571 ft.

Site 2 of 6 in cluster C 792 ft.

Relative: RCRA NonGen / NLR: Higher Date form received by agency: 2012-03-22 00:00:00.0 Facility name: TESORO USA 63348 Actual:

Facility address: 22990 ALESSANDRO BLVD MORENO VALLEY, CA 92553

EPA ID: CAL000372977

Mailing address: 19100 RIDGEWOOD PKWY

SAN ANTONIO, TX 78259-0000

Contact: BRENDA RAMIREZ Contact address: 19100 RIDGEWOOD PKWY SAN ANTONIO, TX 78259

Contact country: Not reported Contact telephone: 210-626-5153

Contact email: BRENDA.RAMIREZ@TSOCORP.COM

EPA Region: 09

Classification: Non-Generator

Description: Handler: Non-Generators do not presently generate hazardous waste

Owner/Operator Summary:

Owner/operator name: TESORO REFINING & MARKETING COMPANY

Owner/operator address: 19100 RIDGEWOOD PKWY

SAN ANTONIO, TX 78259

Owner/operator country: Not reported Owner/operator telephone: 210-626-6153 Owner/operator email: Not reported Owner/operator fax: Not reported Owner/operator extension: Not reported Legal status: Other Owner/Operator Type: Owner Owner/Op start date: Not reported Owner/Op end date: Not reported

Owner/operator name: **BRENDA RAMIREZ** Owner/operator address: 19100 RIDGEWOOD PKWY SAN ANTONIO, TX 78259

Owner/operator country: Not reported Owner/operator telephone: 210-626-5153 Owner/operator email: Not reported Owner/operator fax: Not reported Owner/operator extension: Not reported Legal status: Other Owner/Operator Type: Operator Owner/Op start date: Not reported Owner/Op end date: Not reported

Handler Activities Summary:

U.S. importer of hazardous waste: No

Direction Distance

EDR ID Number Elevation Site Database(s) **EPA ID Number**

TESORO USA 63348 (Continued)

1024833549

S101589927

N/A

LUST

SWEEPS UST

HIST CORTESE

CA FID UST

Mixed waste (haz. and radioactive): No Recycler of hazardous waste: No Transporter of hazardous waste: Yes Treater, storer or disposer of HW: No Underground injection activity: No On-site burner exemption: No Furnace exemption: No Used oil fuel burner: Nο Used oil processor: No User oil refiner: No Used oil fuel marketer to burner: No Used oil Specification marketer: No Used oil transfer facility: No Used oil transporter: No

Violation Status: No violations found

C22 **THRIFTY OIL #348** WNW 22990 ALESSANDRO BLVD 1/8-1/4 **MORENO VALLEY, CA 92508**

0.150 mi.

792 ft. Site 3 of 6 in cluster C

LUST REG 8: Relative:

Higher THRIFTY OIL #348 Name: Address: 22990 ALESSANDRO BLVD Actual:

MORENO VALLEY City: 1571 ft.

8 Region:

> County: Riverside

Regional Board: Santa Ana Region

Facility Status: Preliminary site assessment underway

Case Number: 083302648T Local Case Num: 95137 Soil only Case Type: Substance: Gasoline Qty Leaked: Not reported Abate Method: Not reported Cross Street: **FREDERICK** Enf Type: Not reported Funding: Not reported How Discovered: Tank Closure How Stopped: Not reported Leak Cause: UNK Leak Source: UNK

Global ID: T0606500421 1/30/1995 How Stopped Date: Enter Date: 4/20/1995 Date Confirmation of Leak Began: 2/15/1995 Date Preliminary Assessment Began: 6/3/1996 Discover Date: 1/30/1995 **Enforcement Date:** Not reported Close Date: Not reported Date Prelim Assessment Workplan Submitted: 5/9/1996 Date Pollution Characterization Began: Not reported Date Remediation Plan Submitted: Not reported Date Remedial Action Underway: Not reported Date Post Remedial Action Monitoring: Not reported Enter Date: 4/20/1995 **GW Qualifies:**

Direction Distance

EDR ID Number Elevation Site Database(s) **EPA ID Number**

THRIFTY OIL #348 (Continued)

S101589927

ND Soil Qualifies:

Not reported Operator: Not reported Facility Contact: Interim: Not reported Oversite Program: LUST 33.9173103 Latitude: Longitude: -117.2614274 MTBE Date: 9/12/2001 Max MTBE GW: 45 MTBE Concentration: 0 Max MTBE Soil: 0

MTBE Tested: MTBE Detected. Site tested for MTBE & MTBE detected

MTBE Class: VJJ Staff: SCB Staff Initials:

Local Agency Lead Agency: Local Agency: 33000L

Hydr Basin #: SAN JACINTO (8-5) Beneficial: Not reported Priority: Not reported Cleanup Fund Id: Not reported Work Suspended: Not reported

Summary: Not reported

RIVERSIDE CO. LUST:

MTBE Fuel:

THRIFTY #348 Name:

Address: 22990 ALESSANDRO BLVD City,State,Zip: MORENO VALLEY, CA

RIVERSIDE Region: Facility ID: 95137

Employee: **Boltinghous-LOP**

Site Closed: Yes

Case Type: Drinking Water Aquifer affected Facility Status: closed/action completed

An Aquifer used for Drinking Water supply has been contaminated. Casetype Decode:

Fstatus Decode: Closed/Action completed

SWEEPS UST:

Name: THRIFTY OIL #348

Address: 22990 ALESSANDRO BLVD

City: MORENO VALLEY

Status: Active Comp Number: 4735 Number:

Board Of Equalization: 44-010930 Referral Date: 11-19-92 11-19-92 Action Date: Created Date: 08-25-89 Owner Tank Id: 348-1

SWRCB Tank Id: 33-000-004735-000001

Tank Status: Capacity: 10000 11-19-92 Active Date: Tank Use: M.V. FUEL

STG:

Direction Distance

Elevation Site Database(s) EPA ID Number

THRIFTY OIL #348 (Continued)

S101589927

EDR ID Number

Content: LEADED

Number Of Tanks: 3

Name: THRIFTY OIL #348

Address: 22990 ALESSANDRO BLVD

City: MORENO VALLEY

Status: Active
Comp Number: 4735
Number: 1
Board Of Equalization: 44-010

 Board Of Equalization:
 44-010930

 Referral Date:
 11-19-92

 Action Date:
 11-19-92

 Created Date:
 08-25-89

 Owner Tank Id:
 348-2

SWRCB Tank Id: 33-000-004735-000002

Tank Status: A
Capacity: 10000
Active Date: 11-19-92
Tank Use: M.V. FUEL

STG: F

Content: REG UNLEADED Number Of Tanks: Not reported

Name: THRIFTY OIL #348

Address: 22990 ALESSANDRO BLVD

City: MORENO VALLEY

Status: Active
Comp Number: 4735
Number: 1

 Board Of Equalization:
 44-010930

 Referral Date:
 11-19-92

 Action Date:
 11-19-92

 Created Date:
 08-25-89

 Owner Tank Id:
 348-3

SWRCB Tank Id: 33-000-004735-000003

Tank Status: A
Capacity: 10000
Active Date: 11-19-92
Tank Use: M.V. FUEL

STG: P

Content: REG UNLEADED Number Of Tanks: Not reported

CA FID UST:

Facility ID: 33001092
Regulated By: UTNKA
Regulated ID: Not reported
Cortese Code: Not reported
SIC Code: Not reported
Facility Phone: 7146539919
Mail To: Not reported

Mailing Address: 10000 LAKEWOOD BLVD

Mailing Address 2: Not reported

Mailing City,St,Zip: MORENO VALLEY 92388

Contact: Not reported
Contact Phone: Not reported
DUNs Number: Not reported

Direction Distance

EDR ID Number Elevation Site Database(s) **EPA ID Number**

THRIFTY OIL #348 (Continued) S101589927

NPDES Number: Not reported EPA ID: Not reported Not reported Comments: Active Status:

HIST CORTESE:

THRIFTY OIL #348 edr_fname:

edr fadd1: 22990

City, State, Zip: MORENO VALLEY, CA 92508

Region: CORTESE Facility County Code: 33

LTNKA Reg By: Reg Id: 083302648T

RCRA-SQG C23 **ARCO FACILITY NO 09718** 1004677900 WNW 22990 ALLESANDRO BLVD **FINDS** CAR000102798

1/8-1/4 **MORENO VALLEY, CA 92553 ECHO**

0.150 mi.

792 ft. Site 4 of 6 in cluster C

Relative: RCRA-SQG:

Higher Date form received by agency: 2002-07-15 00:00:00.0 Facility name: ARCO FACILITY NO 09718 Actual: Facility address: 22990 ALLESANDRO BLVD 1571 ft. MORENO VALLEY, CA 92553

> EPA ID: CAR000102798 Mailing address: P O BOX 6038

ARTESIA, CA 90702-6038

JACK OMAN Contact: Contact address: P O BOX 6038

ARTESIA, CA 90702-6038

Contact country: US

714-690-2425 Contact telephone: Contact email: Not reported

EPA Region:

Classification: Small Small Quantity Generator

Description: Handler: generates more than 100 and less than 1000 kg of hazardous

> waste during any calendar month and accumulates less than 6000 kg of hazardous waste at any time; or generates 100 kg or less of hazardous waste during any calendar month, and accumulates more than 1000 kg of

hazardous waste at any time

Owner/Operator Summary:

Owner/operator country:

B P W COAST PRODUCTS LLC Owner/operator name:

Owner/operator address: P O BOX 6038

ARTESIA, CA 90702 Not reported

Owner/operator telephone: 714-690-2425 Owner/operator email: Not reported Owner/operator fax: Not reported Owner/operator extension: Not reported Private Legal status: Owner/Operator Type: Owner Owner/Op start date: Not reported Owner/Op end date: Not reported

Direction Distance Elevation

Site Database(s) EPA ID Number

ARCO FACILITY NO 09718 (Continued)

1004677900

EDR ID Number

Handler Activities Summary:

U.S. importer of hazardous waste: No Mixed waste (haz. and radioactive): No Recycler of hazardous waste: No Transporter of hazardous waste: No Treater, storer or disposer of HW: No Underground injection activity: No On-site burner exemption: No Furnace exemption: No Used oil fuel burner: No Used oil processor: No User oil refiner: Nο Used oil fuel marketer to burner: No Used oil Specification marketer: No Used oil transfer facility: No Used oil transporter: No

Hazardous Waste Summary:

. Waste code: D000
. Waste name: Not Defined

. Waste code: D001

. Waste name: IGNITABLE WASTE

. Waste code: D018
. Waste name: BENZENE

Violation Status: No violations found

FINDS:

Registry ID: 110012215753

Environmental Interest/Information System

California Hazardous Waste Tracking System - Datamart (HWTS-DATAMART) provides California with information on hazardous waste shipments for generators, transporters, and treatment, storage, and disposal facilities.

RCRAInfo is a national information system that supports the Resource Conservation and Recovery Act (RCRA) program through the tracking of events and activities related to facilities that generate, transport, and treat, store, or dispose of hazardous waste. RCRAInfo allows RCRA program staff to track the notification, permit, compliance, and corrective action activities required under RCRA.

<u>Click this hyperlink</u> while viewing on your computer to access additional FINDS: detail in the EDR Site Report.

ECHO:

Envid: 1004677900 Registry ID: 110012215753

DFR URL: http://echo.epa.gov/detailed-facility-report?fid=110012215753

Direction Distance

Distance EDR ID Number
Elevation Site EPA ID Number

C24 TESORO (USA) 63348 UST U003839089
WNW 22990 ALESSANDRO BLVD N/A

1/8-1/4 MORENO VALLEY, CA 92553

0.150 mi.

792 ft. Site 5 of 6 in cluster C **Relative:** RIVERSIDE CO. UST:

 Higher
 Name:
 TESORO (USA) 63348

 Actual:
 Address:
 22990 ALESSANDRO BLVD

 1571 ft.
 City,State,Zip:
 MORENO VALLEY, CA 92553

Region: RIVERSIDE

Total Tanks: 3

UST:

Name: TESORO (USA) 63348
Address: 22990 ALESSANDRO BLVD
City,State,Zip: MORENO VALLEY, CA 92553

Facility ID: FA0038095

Permitting Agency: Riverside County Department of Environmental Health

Latitude: 33.91755 Longitude: -117.26151

Name: ARCO #9718

Address: 22990 ALESSANDRO BLVD City, State, Zip: MORENO VALLEY, CA 92553

Facility ID: 68

Permitting Agency: RIVERSIDE COUNTY

Latitude: 33.918903 Longitude: -117.260162

THRIFTY OIL #348

 C25
 THRIFTY OIL STN 348
 LUST

 WNW
 22990 ALESSANDRO
 HIST UST

 1/8-1/4
 EDGEMONT, CA 92508
 CERS

0.150 mi.

792 ft. Site 6 of 6 in cluster C

Relative: LUST: Higher Name:

Actual: Address: 22990 ALESSANDRO BLVD
1571 ft. City,State,Zip: MORENO VALLEY, CA 92508
Lead Agency: RIVERSIDE COUNTY LOP

Case Type: LUST Cleanup Site

Geo Track: http://geotracker.waterboards.ca.gov/profile_report.asp?global_id=T0606500421

Global Id: T0606500421

Latitude: 33.9176348419259

Longitude: -117.261419145998

Status: Completed - Case Closed

 Status Date:
 12/06/2004

 Case Worker:
 SCB

 RB Case Number:
 083302648T

Local Agency: RIVERSIDE COUNTY LOP

File Location:

Local Case Number:

Potential Media Affect:

Potential Contaminants of Concern:

Site History:

Not reported

Not reported

LUST:

Global Id: T0606500421

Contact Type: Local Agency Caseworker

U001576570

N/A

Direction Distance

Elevation Site Database(s) EPA ID Number

THRIFTY OIL STN 348 (Continued)

U001576570

EDR ID Number

Contact Name: SHARON BOLTINGHOUSE
Organization Name: RIVERSIDE COUNTY LOP
Address: 3880 LEMON ST SUITE 200

City: RIVERSIDE
Email: sbolting@rivco.org
Phone Number: 9519558980

Global Id: T0606500421

Contact Type: Regional Board Caseworker
Contact Name: VALERIE JAHN-BULL

Organization Name: SANTA ANA RWQCB (REGION 8)
Address: 3737 MAIN STREET, SUITE 500

City: RIVERSIDE

Email: valerie.jahn-bull@waterboards.ca.gov

Phone Number: 9517824903

LUST:

 Global Id:
 T0606500421

 Action Type:
 Other

 Date:
 01/30/1995

 Action:
 Leak Discovery

 Global Id:
 T0606500421

 Action Type:
 ENFORCEMENT

 Date:
 12/06/2004

Action: Closure/No Further Action Letter - #Riv Co Closure

 Global Id:
 T0606500421

 Action Type:
 Other

 Date:
 01/30/1995

 Action:
 Leak Stopped

 Global Id:
 T0606500421

 Action Type:
 ENFORCEMENT

 Date:
 12/05/2004

Action: File review - #RCDEH Upload Site File 10/27/2015

 Global Id:
 T0606500421

 Action Type:
 Other

 Date:
 02/15/1995

 Action:
 Leak Reported

LUST:

Global Id: T0606500421

Status: Open - Case Begin Date

Status Date: 01/30/1995

Global Id: T0606500421

Status: Open - Site Assessment

Status Date: 02/15/1995

Global Id: T0606500421

Status: Open - Site Assessment

Status Date: 05/09/1996

Global Id: T0606500421

Direction Distance

Elevation Site Database(s) **EPA ID Number**

THRIFTY OIL STN 348 (Continued)

U001576570

EDR ID Number

Status: Open - Site Assessment

06/03/1996 Status Date:

Global Id: T0606500421

Status: Completed - Case Closed

12/06/2004 Status Date:

HIST UST:

Name: THRIFTY OIL STN 348 Address: 22990 ALESSANDRO City,State,Zip: EDGEMONT, CA 92508

File Number: 0002A7FD

URL: http://geotracker.waterboards.ca.gov/ustpdfs/pdf/0002A7FD.pdf

Region: STATE Facility ID: 00000004735 Facility Type: Gas Station Other Type: Not reported Contact Name: Not reported Telephone: 2139239876 Owner Name: THRIFTY OIL CO.

10000 LAKEWOOD BLVD. Owner Address: Owner City, St, Zip: DOWNEY, CA 90240

Total Tanks: 0004

Tank Num: 001 Container Num: 348-1 Year Installed: Not reported Tank Capacity: 00010164 Tank Used for: **PRODUCT** Type of Fuel: REGULAR

Container Construction Thickness: 1/4

Leak Detection: Stock Inventor

Tank Num: 002 348-2 Container Num: Year Installed: Not reported Tank Capacity: 00010164 Tank Used for: **PRODUCT** UNLEADED Type of Fuel:

Container Construction Thickness: 1/4

Leak Detection: Stock Inventor

Tank Num: 003 Container Num: 348-3 Year Installed: Not reported Tank Capacity: 00010164 Tank Used for: **PRODUCT** Type of Fuel: **PREMIUM**

Container Construction Thickness: 1/4

Leak Detection: Stock Inventor

Tank Num: 004 348-10 Container Num: Year Installed: Not reported Tank Capacity: 00000280 Tank Used for: WASTE

Direction Distance

EDR ID Number Elevation Site Database(s) **EPA ID Number**

THRIFTY OIL STN 348 (Continued) U001576570

Type of Fuel: WASTE OIL

Container Construction Thickness: 12

Leak Detection: Stock Inventor

Click here for Geo Tracker PDF:

CERS:

THRIFTY OIL #348 Name:

Address: 22990 ALESSANDRO BLVD City,State,Zip: MORENO VALLEY, CA 92508

Site ID: 230225 T0606500421 CERS ID:

CERS Description: Leaking Underground Storage Tank Cleanup Site

Affiliation:

Affiliation Type Desc: Local Agency Caseworker

SHARON BOLTINGHOUSE - RIVERSIDE COUNTY LOP **Entity Name:**

Entity Title: Not reported

3880 LEMON ST SUITE 200 Affiliation Address:

Affiliation City: **RIVERSIDE**

Affiliation State: CA

Affiliation Country: Not reported Affiliation Zip: Not reported 9519558980 Affiliation Phone:

Affiliation Type Desc: Regional Board Caseworker

VALERIE JAHN-BULL - SANTA ANA RWQCB (REGION 8) **Entity Name:**

Entity Title: Not reported

3737 MAIN STREET, SUITE 500 Affiliation Address:

Affiliation City: **RIVERSIDE**

Affiliation State: CA

Affiliation Country: Not reported Affiliation Zip: Not reported Affiliation Phone: 9517824903

D26 **ALESSANDRO ARCO AM/PM** LUST U002244640 23501 ALESSANDRO BLVD **East** UST N/A 1/8-1/4 **MORENO VALLEY, CA 92553 CERS**

0.166 mi.

875 ft. Site 1 of 7 in cluster D

LUST REG 8: Relative: Higher Name: ARCO #5344

23501 ALESSANDRO BLVD Address: Actual:

City: MORENO VALLEY 1573 ft.

> Region: 8

Riverside County: Regional Board: Santa Ana Region

Facility Status: Case Closed Case Number: 083303648T Local Case Num: Not reported Case Type: Soil only Substance: Gasoline Qty Leaked: Not reported Abate Method: Not reported Cross Street: **GRAHAM** Enf Type: Not reported

Direction Distance

EDR ID Number Elevation Site Database(s) **EPA ID Number**

ALESSANDRO ARCO AM/PM (Continued)

U002244640

Funding: Not reported How Discovered: OM How Stopped: Not reported Leak Cause: UNK Leak Source: UNK T0606500632 Global ID:

9/26/1998 How Stopped Date: Enter Date: 3/9/2000 Not reported Date Confirmation of Leak Began: Date Preliminary Assessment Began: 9/25/1998 9/25/1998 Discover Date: Enforcement Date: Not reported Close Date: 7/11/2001 Date Prelim Assessment Workplan Submitted: Not reported Date Pollution Characterization Began: Not reported Date Remediation Plan Submitted: Not reported Date Remedial Action Underway: Not reported Date Post Remedial Action Monitoring: Not reported Enter Date: 3/9/2000 **GW Qualifies:** Not reported Soil Qualifies: Not reported Operator: Not reported Facility Contact: Not reported Interim: Not reported Oversite Program: LUST Latitude: 33.916963 Longitude: -117.252416 MTBE Date: Not reported Max MTBE GW: Not reported

MTBE Concentration: 0

Max MTBE Soil: Not reported

MTBE Fuel:

MTBE Tested: Site NOT Tested for MTBE.Includes Unknown and Not Analyzed.

MTBE Class: VJJStaff: BER Staff Initials:

Local Agency Lead Agency: Local Agency: 33000L

Hydr Basin #: SAN JACINTO (8-5) Beneficial: Not reported Priority: Not reported Cleanup Fund Id: Not reported

Work Suspended: No

Summary: Not reported

LUST:

ARCO #5344 Name:

23501 ALESSANDRO BLVD Address: City,State,Zip: MORENO VALLEY, CA 92553 Lead Agency: RIVERSIDE COUNTY LOP

Case Type: **LUST Cleanup Site**

Geo Track: http://geotracker.waterboards.ca.gov/profile_report.asp?global_id=T0606500632

Global Id: T0606500632 Latitude: 33.916901618079 Longitude: -117.251977458826 Status: Completed - Case Closed

Status Date: 07/11/2001

Direction Distance

EDR ID Number Elevation Site Database(s) **EPA ID Number**

ALESSANDRO ARCO AM/PM (Continued)

U002244640

Case Worker: RIV

083303648T RB Case Number:

Local Agency: RIVERSIDE COUNTY LOP File Location: Local Agency Warehouse

Local Case Number: 200016218 Potential Media Affect: Soil Potential Contaminants of Concern: Gasoline Site History: Not reported

LUST:

Global Id: T0606500632

Regional Board Caseworker Contact Type: Contact Name: **VALERIE JAHN-BULL**

Organization Name: SANTA ANA RWQCB (REGION 8) 3737 MAIN STREET, SUITE 500 Address:

City: **RIVERSIDE**

Email: valerie.jahn-bull@waterboards.ca.gov

Phone Number: 9517824903

LUST:

Global Id: T0606500632 Action Type: Other Date: 09/25/1998 Action: Leak Discovery

Global Id: T0606500632 Action Type: Other Date: 09/26/1998 Action: Leak Stopped

Global Id: T0606500632 Action Type: Other Date: 04/12/2000 Action: Leak Reported

Global Id: T0606500632 Action Type: **ENFORCEMENT** Date: 04/02/2009

Closure/No Further Action Letter - #Site Closure Action:

T0606500632 Global Id: Action Type: **ENFORCEMENT** Date: 04/01/2009

File review - #RCDEH upload site file 5/29/2015 Action:

LUST:

T0606500632 Global Id:

Open - Case Begin Date Status:

09/25/1998 Status Date:

Global Id: T0606500632

Status: Open - Site Assessment

09/25/1998 Status Date:

Global Id: T0606500632

Status: Completed - Case Closed

07/11/2001 Status Date:

Direction Distance

EDR ID Number Elevation Site Database(s) **EPA ID Number**

ALESSANDRO ARCO AM/PM (Continued)

U002244640

RIVERSIDE CO. LUST:

Name: ARCO #5344

Address: 23501 ALESSANDRO BLVD City,State,Zip: MORENO VALLEY, CA

Region: **RIVERSIDE** Facility ID: 200016218 Employee: Boltinghous-LOP

Site Closed: Yes Case Type: Soil only

Facility Status: closed/action completed Casetype Decode: Soil only is impacted Fstatus Decode: Closed/Action completed

UST:

Name: ALESSANDRO ARCO AM/PM 23501 ALESSANDRO BLVD Address: City,State,Zip: MORENO VALLEY, CA 92553

Facility ID: PR24412

Riverside County Department of Environme Permitting Agency:

33.91713 Latitude: Longitude: -117.25226

CERS:

ARCO #5344 Name:

Address: 23501 ALESSANDRO BLVD MORENO VALLEY, CA 92553 City, State, Zip:

Site ID: 196507 CERS ID: T0606500632

Leaking Underground Storage Tank Cleanup Site **CERS** Description:

Affiliation:

Affiliation Type Desc: Regional Board Caseworker

Entity Name: VALERIE JAHN-BULL - SANTA ANA RWQCB (REGION 8)

Entity Title: Not reported

Affiliation Address: 3737 MAIN STREET, SUITE 500

Affiliation City: **RIVERSIDE**

Affiliation State: CA

Affiliation Country: Not reported Affiliation Zip: Not reported Affiliation Phone: 9517824903

TABASSI INC DBA ALESSANDRO ARCO AM/PM

RCRA NonGen / NLR 1024828531 CAL000360320

23501 ALESSANDRO BLVD **MORENO VALLEY, CA 92553**

1/8-1/4 0.166 mi.

D27

East

875 ft. Site 2 of 7 in cluster D Relative: RCRA NonGen / NLR:

Higher Date form received by agency: 2011-01-13 00:00:00.0

TABASSI INC DBA ALESSANDRO ARCO AM/PM Facility name: Actual:

Facility address: 23501 ALESSANDRO BLVD 1573 ft.

MORENO VALLEY, CA 92553-8833

EPA ID: CAL000360320 Mailing address: 830 E. KATELLA AVE.

ORANGE, CA 92867-0000

Contact: AHMAD TABASSI

Direction Distance

EDR ID Number Elevation Site Database(s) **EPA ID Number**

TABASSI INC DBA ALESSANDRO ARCO AM/PM (Continued)

1024828531

30542 N HAMPTON RD Contact address:

LAGUNA NIGUEL, CA 92677

Not reported Contact country: 714-609-4611 Contact telephone:

Contact email: ATABASSI1@YAHOO.COM

EPA Region: 09

Classification: Non-Generator

Description: Handler: Non-Generators do not presently generate hazardous waste

Owner/Operator Summary:

Owner/operator name: TABASSI INC Owner/operator address: 830 E. KATELLA AVE ORANGE, CA 92867

Owner/operator country: Not reported Owner/operator telephone: 714-771-6990 Owner/operator email: Not reported Owner/operator fax: Not reported Owner/operator extension: Not reported Legal status: Other Owner/Operator Type: Owner Not reported Owner/Op start date: Owner/Op end date: Not reported

AHMAD TABASSI Owner/operator name: Owner/operator address: 30542 N HAMPTON RD

LAGUNA NIGUEL, CA 92677 Not reported

Owner/operator country: Owner/operator telephone: 714-609-4611 Owner/operator email: Not reported Owner/operator fax: Not reported Owner/operator extension: Not reported Legal status: Other Owner/Operator Type: Operator Owner/Op start date: Not reported Owner/Op end date: Not reported

Handler Activities Summary:

U.S. importer of hazardous waste: No Mixed waste (haz. and radioactive): No Recycler of hazardous waste: Nο Transporter of hazardous waste: Yes Treater, storer or disposer of HW: No Underground injection activity: No On-site burner exemption: No Furnace exemption: No Used oil fuel burner: No Used oil processor: No User oil refiner: No Used oil fuel marketer to burner: No Used oil Specification marketer: No Used oil transfer facility: No Used oil transporter: No

Violation Status: No violations found

Direction Distance

EDR ID Number Elevation Site Database(s) **EPA ID Number**

D28 ARCO/SHAMAAH, INC. UST U004270939 N/A

East 23501 ALESSANDRO BLVD 1/8-1/4 **MORENO VALLEY, CA 92553**

0.166 mi.

875 ft. Site 3 of 7 in cluster D Relative: RIVERSIDE CO. UST:

Higher Name: ARCO/SHAMAAH, INC. Address: 23501 ALESSANDRO BLVD Actual: City,State,Zip: MORENO VALLEY, CA 92553 1573 ft.

RIVERSIDE Region:

Total Tanks: 3

UST:

Name: SHAMAAH, INC.

Address: 23501 ALESSANDRO BLVD City,State,Zip: MORENO VALLEY, CA 92553

Facility ID: FA0013987

Permitting Agency: Riverside County Department of Environmental Health

Latitude: 33.91713 Longitude: -117.25226

D29 SHAMAAH INC DBA ARCO AMPM **RCRA NonGen / NLR** 1024859024 CAL000425893

23501 ALESSANDRO BLVD **East** 1/8-1/4 **MORENO VALLEY, CA 92553**

0.166 mi.

Site 4 of 7 in cluster D 875 ft. Relative: RCRA NonGen / NLR:

Higher Date form received by agency: 2017-03-21 00:00:00.0

SHAMAAH INC DBA ARCO AMPM Facility name: Actual: Facility address: 23501 ALESSANDRO BLVD 1573 ft.

MORENO VALLEY, CA 92553 EPA ID: CAL000425893

Mailing address: 484 S RIVERSIDE AVE

RIALTO, CA 92376-0000

Contact: CLAUDE SHAMAAH Contact address: 484 S RIVERSIDE AVE

RIALTO, CA 92376

Contact country: Not reported Contact telephone: 909-820-6607

Contact email: CLAUDESHAMAAH@GMAIL.COM

EPA Region: 09

Classification: Non-Generator

Description: Handler: Non-Generators do not presently generate hazardous waste

Owner/Operator Summary:

Owner/Op end date:

CLAUDE SHAMAAH Owner/operator name: 484 S RIVERSIDE AVE Owner/operator address:

RIALTO, CA 92376 Not reported

Not reported

Owner/operator country: Owner/operator telephone: 909-820-6607 Owner/operator email: Not reported Owner/operator fax: Not reported Owner/operator extension: Not reported Legal status: Other Owner/Operator Type: Operator Owner/Op start date: Not reported

Direction Distance

EDR ID Number Elevation Site Database(s) **EPA ID Number**

SHAMAAH INC DBA ARCO AMPM (Continued)

1024859024

Owner/operator name: **CLAUDE SHAMAAH** 484 S RIVERSIDE AVE Owner/operator address:

RIALTO, CA 92376 Not reported

Owner/operator country: Owner/operator telephone: 909-820-6607 Owner/operator email: Not reported Owner/operator fax: Not reported Owner/operator extension: Not reported Legal status: Other Owner/Operator Type: Owner Owner/Op start date: Not reported Owner/Op end date: Not reported

Handler Activities Summary:

U.S. importer of hazardous waste: No Mixed waste (haz. and radioactive): No Recycler of hazardous waste: No Transporter of hazardous waste: Yes Treater, storer or disposer of HW: No Underground injection activity: No On-site burner exemption: Nο Furnace exemption: No Used oil fuel burner: No Used oil processor: No User oil refiner: No Used oil fuel marketer to burner: No Used oil Specification marketer: No Used oil transfer facility: No Used oil transporter: No

Violation Status: No violations found

D30 **ARCO AM/PM MINI MARKET #5128** 23501 ALESSANDRO BLVD **East** 1/8-1/4 **MORENO VALLEY, CA 92388**

0.166 mi. 875 ft.

Site 5 of 7 in cluster D

Relative: Higher

CERS HAZ WASTE: Actual: 1573 ft.

Name: SHAMAAH, INC.

Address: 23501 ALESSANDRO BLVD City,State,Zip: MORENO VALLEY, CA 92553

Site ID: 90741 CERS ID: 10315960

CERS Description: Hazardous Waste Generator

SWEEPS UST:

ARCO AM/PM MINI MARKET #5128 Name:

Address: 23501 ALESSANDRO BLVD

MORENO VALLEY City:

Active Status: Comp Number: 17 Number:

Board Of Equalization: 44-000506 Referral Date: 10-21-92 Action Date: 10-21-92

S101590125

N/A

CERS HAZ WASTE

SWEEPS UST

CERS TANKS

CA FID UST

HAZNET HIST CORTESE

CERS

Direction Distance

EDR ID Number Elevation Site Database(s) **EPA ID Number**

ARCO AM/PM MINI MARKET #5128 (Continued)

S101590125

Created Date: 09-14-88 000077 Owner Tank Id:

SWRCB Tank Id: 33-000-000017-000001

Tank Status: Α Capacity: 12000 Active Date: 10-21-92 Tank Use: M.V. FUEL

STG:

REG UNLEADED Content:

Number Of Tanks:

ARCO AM/PM MINI MARKET #5128 Name:

23501 ALESSANDRO BLVD Address:

City: MORENO VALLEY

Status: Active Comp Number: 17 Number:

Board Of Equalization: 44-000506 Referral Date: 10-21-92 10-21-92 Action Date: Created Date: 09-14-88 Owner Tank Id: 000077

SWRCB Tank Id: 33-000-000017-000002 Α

Tank Status:

12000 Capacity: Active Date: 10-21-92 Tank Use: M.V. FUEL STG: LEADED Content: Number Of Tanks: Not reported

Name: ARCO AM/PM MINI MARKET #5128 Address: 23501 ALESSANDRO BLVD

MORENO VALLEY City:

Status: Active Comp Number: 17 Number:

Board Of Equalization: 44-000506 Referral Date: 10-21-92 Action Date: 10-21-92 Created Date: 09-14-88 Owner Tank Id: 000077

SWRCB Tank Id: 33-000-000017-000003

Tank Status: 12000 Capacity:

Active Date: 10-21-92 Tank Use: M.V. FUEL STG:

REG UNLEADED Content: Number Of Tanks: Not reported

CERS TANKS:

SHAMAAH, INC. Name:

Address: 23501 ALESSANDRO BLVD MORENO VALLEY, CA 92553 City,State,Zip:

Site ID: 90741 10315960 CERS ID:

Direction Distance

EDR ID Number Elevation Site Database(s) **EPA ID Number**

ARCO AM/PM MINI MARKET #5128 (Continued)

S101590125

CERS Description: Underground Storage Tank

CA FID UST:

Facility ID: 33004554 Regulated By: **UTNKA** Regulated ID: Not reported Cortese Code: Not reported SIC Code: Not reported Facility Phone: Not reported Mail To: Not reported

Mailing Address: 17315 STUDEBAKER RD

Mailing Address 2: Not reported

MORENO VALLEY 92388 Mailing City, St, Zip:

Contact: Not reported Not reported Contact Phone: Not reported **DUNs Number:** NPDES Number: Not reported EPA ID: Not reported Comments: Not reported Status: Active

HAZNET:

Name: SHAMAAH INC. DBA ARCO AMPM Address: 23501 ALESSANDRO BLVD. MORENO VALLEY, CA 92553 City,State,Zip:

Year: 2017

GEPAID: CAC002901727 Contact: **CLAUDE SHAMAAH**

Telephone: 7144787718 Not reported Mailing Name:

Mailing Address: 23501 ALESSANDRO BLVD. Mailing City, St, Zip: MORENO VALLEY, CA 92553

Gen County: Riverside TSD EPA ID: CAD982444481 TSD County: San Bernardino 0.32935 Tons:

CA Waste Code: 352-Other organic solids

H141-Storage, Bulking, And/Or Transfer Off Site--No Treatment/Reovery Method:

(H010-H129) Or (H131-H135)

Facility County: Riverside

HIST CORTESE:

edr_fname: ARCO #5344 edr_fadd1: 23501

MORENO VALLEY, CA 92553 City,State,Zip:

Region: CORTESE Facility County Code: 33 Reg By: **LTNKA** 083303648T Reg Id:

CERS:

Name: SHAMAAH, INC.

Address: 23501 ALESSANDRO BLVD City, State, Zip: MORENO VALLEY, CA 92553

Site ID: 90741

Direction Distance

Elevation Site Database(s) EPA ID Number

ARCO AM/PM MINI MARKET #5128 (Continued)

S101590125

EDR ID Number

CERS ID: 10315960

CERS Description: Chemical Storage Facilities

Violations:

Site ID: 90741

Site Name: Shamaah, Inc.
Violation Date: 03-15-2017
Citation: Un-Specified

Violation Description: Business Plan Program - Operations/Maintenance - General Local

Ordinance

Violation Notes: Returned to compliance on 03/15/2017.
Violation Division: Riverside County Department of Env Health

Violation Program: HMRRP
Violation Source: CERS

 Site ID:
 90741

 Site Name:
 Shamaah, Inc.

 Violation Date:
 03-27-2019

Citation: 23 CCR 16 2665(b) - California Code of Regulations, Title 23, Chapter

16, Section(s) 2665(b)

Violation Description: "Failure to submit a copy of the overfill prevention equipment

inspection results on the ?Overfill Prevention Equipment Inspection Report Form? to the UPA within 30 days after the inspection. "

Violation Notes: Returned to compliance on 05/21/2019. OBSERVATION: An "Overfill

Prevention Equipment Inspection Report Form"" was not submitted to this Department within 30 days after the completion of the test.

CORRECTIVE ACTION: Owner/operator shall immediately submit to this Department a complete and accurate copy of the Overfill Prevention Equipment Inspection Report Form. Testing conducted today.

Violation Division: Riverside County Department of Env Health

Violation Program: UST Violation Source: CERS

 Site ID:
 90741

 Site Name:
 Shamaah, Inc.

 Violation Date:
 03-15-2017

Citation: 23 CCR 16 2712 - California Code of Regulations, Title 23, Chapter 16,

Section(s) 2712

Violation Description: Failure to comply with any of the applicable requirements of the

permit issued for the operation of the UST system.

Violation Notes: Returned to compliance on 06/12/2017.
Violation Division: Riverside County Department of Env Health

Violation Program: UST Violation Source: CERS

Site ID:90741Site Name:Shamaah, Inc.Violation Date:03-15-2017

Citation: 22 CCR 12 66262.34(f) - California Code of Regulations, Title 22,

Chapter 12, Section(s) 66262.34(f)

Violation Description: Failure to properly label hazardous waste accumulation containers and

portable tanks with the following requirements: "Hazardous Waste",

name and address of the generator, physical and chemical

characteristics of the Hazardous Waste, and starting accumulation

date.

Violation Notes: Returned to compliance on 06/12/2017.
Violation Division: Riverside County Department of Env Health

Violation Program: HW

Direction Distance

Elevation Site Database(s) EPA ID Number

ARCO AM/PM MINI MARKET #5128 (Continued)

S101590125

EDR ID Number

Violation Source: CERS

Site ID: 90741
Site Name: Shamaah, Inc.
Violation Date: 03-15-2017

Citation: HSC 6.95 25505(c) - California Health and Safety Code, Chapter 6.95,

Section(s) 25505(c)

Violation Description: Failure to have a business plan readily available to personnel of the

business or the unified program facility with responsibilities for

emergency response or training.

Violation Notes: Returned to compliance on 06/12/2017.
Violation Division: Riverside County Department of Env Health

Violation Program: HMRRP Violation Source: CERS

 Site ID:
 90741

 Site Name:
 Shamaah, Inc.

 Violation Date:
 03-15-2017

Citation: HSC 6.95 25507 - California Health and Safety Code, Chapter 6.95,

Section(s) 25507

Violation Description: Failure to adequately establish and implement a business plan when

storing/handling a hazardous material at or above reportable

quantities.

Violation Notes: Returned to compliance on 06/12/2017.
Violation Division: Riverside County Department of Env Health

Violation Program: HMRRP
Violation Source: CERS

 Site ID:
 90741

 Site Name:
 Shamaah, Inc.

 Violation Date:
 03-15-2017

Citation: 40 CFR 1 265.173 - U.S. Code of Federal Regulations, Title 40, Chapter

1, Section(s) 265.173

Violation Description: Failure to meet the following container management requirements: (a) A

container holding hazardous waste must always be closed during storage, except when it is necessary to add or remove waste. (b) A container holding hazardous waste must not be opened, handled, or stored in a manner which may rupture the container or cause it to

leak.

Violation Notes: Returned to compliance on 06/12/2017.
Violation Division: Riverside County Department of Env Health

Violation Program: HW
Violation Source: CERS

Site ID: 90741
Site Name: Shamaah, Inc.
Violation Date: 02-18-2014

Citation: HSC 6.95 25504(b) - California Health and Safety Code, Chapter 6.95,

Section(s) 25504(b)

Violation Description: Failure to include adequate emergency response procedures in the

business plan for a release or threatened release.

Violation Notes: Returned to compliance on 08/13/2014.
Violation Division: Riverside County Department of Env Health

Violation Program: HMRRP
Violation Source: CERS

Site ID: 90741

Direction Distance

Elevation Site Database(s) EPA ID Number

ARCO AM/PM MINI MARKET #5128 (Continued)

S101590125

EDR ID Number

Site Name: Shamaah, Inc. Violation Date: 02-18-2014

Citation: HSC 6.95 25505(c) - California Health and Safety Code, Chapter 6.95,

Section(s) 25505(c)

Violation Description: Failure to review, revise, and recertify the business plan at least

once every three years.

Violation Notes: Returned to compliance on 08/13/2014.
Violation Division: Riverside County Department of Env Health

Violation Program: HMRRP Violation Source: CERS

 Site ID:
 90741

 Site Name:
 Shamaah, Inc.

 Violation Date:
 03-16-2016

Citation: HSC 6.7 25291 - California Health and Safety Code, Chapter 6.7,

Section(s) 25291

Violation Description: Failure to maintain under-dispenser containment, sumps, and/or other

secondary containment in good condition and/or free of debris/liquid.

Violation Notes: Returned to compliance on 03/16/2016. Liquid in 91 Fill Sumps.

Violation Division: Riverside County Department of Env Health

Violation Program: UST Violation Source: CERS

Site ID: 90741
Site Name: Shamaah, Inc.
Violation Date: 03-15-2017

Citation: HSC 6.95 25508(a)(1) - California Health and Safety Code, Chapter

6.95, Section(s) 25508(a)(1)

Violation Description: Failure to complete and electronically submit a business plan when

storing/handling a hazardous material at or above reportable

quantities.

Violation Notes: Returned to compliance on 06/12/2017.
Violation Division: Riverside County Department of Env Health

Violation Program: HMRRP
Violation Source: CERS

 Site ID:
 90741

 Site Name:
 Shamaah, Inc.

 Violation Date:
 03-15-2017

Citation: HSC 6.95 25508(a)(1) - California Health and Safety Code, Chapter

6.95, Section(s) 25508(a)(1)

Violation Description: Failure to complete and electronically submit a site map with all

required content.

Violation Notes: Returned to compliance on 06/12/2017.
Violation Division: Riverside County Department of Env Health

Violation Program: HMRRP Violation Source: CERS

 Site ID:
 90741

 Site Name:
 Shamaah, Inc.

 Violation Date:
 03-15-2017

Citation: 23 CCR 16 2712(i) - California Code of Regulations, Title 23, Chapter

16, Section(s) 2712(i)

Violation Description: Failure to have a UST Response Plan available on site.

Violation Notes: Returned to compliance on 06/12/2017.
Violation Division: Riverside County Department of Env Health

Violation Program: UST

Direction Distance

Elevation Site Database(s) EPA ID Number

ARCO AM/PM MINI MARKET #5128 (Continued)

S101590125

EDR ID Number

Violation Source: CERS

 Site ID:
 90741

 Site Name:
 Shamaah, Inc.

 Violation Date:
 03-15-2017

Citation: 22 CCR 12 66262.12 - California Code of Regulations, Title 22, Chapter

12, Section(s) 66262.12

Violation Description: Failure to obtain an Identification Number prior to treating, storing,

disposing of, transporting or offering for transportation any

hazardous waste.

Violation Notes: Returned to compliance on 06/12/2017.
Violation Division: Riverside County Department of Env Health

Violation Program: HW
Violation Source: CERS

Site ID: 90741
Site Name: Shamaah, Inc.
Violation Date: 03-27-2019

Citation: 23 CCR 16 2637(f) - California Code of Regulations, Title 23, Chapter

16, Section(s) 2637(f)

Violation Description: Failure to submit a copy of the secondary containment test results on

the ?Secondary Containment Testing report Form? to the UPA within 30

days after the test.

Violation Notes: Returned to compliance on 04/15/2019. OBSERVATION: Secondary

containment testing was not conducted on 3/16/2019. Observed that owner/operator failed to submit test results to the CUPA within 30

days of testing. CORRECTIVE ACTION: Owner/operator shall submit test results for secondary containment testing conducted on 3/16/2019 to the CUPA within 30 days. Documents must be provided on state-approved

forms.

Violation Division: Riverside County Department of Env Health

Violation Program: UST Violation Source: CERS

 Site ID:
 90741

 Site Name:
 Shamaah, Inc.

 Violation Date:
 02-18-2014

Citation: HSC 6.95 Multiple - California Health and Safety Code, Chapter 6.95,

Section(s) Multiple

Violation Description:

Violation Notes:

Violation Division:

Business Plan Program - Training - General Returned to compliance on 08/13/2014.

Riverside County Department of Env Health

Violation Program: HMRRP
Violation Source: CERS

Site ID: 90741
Site Name: Shamaah, Inc.
Violation Date: 06-12-2017

Citation: 23 CCR 16 2712 - California Code of Regulations, Title 23, Chapter 16,

Section(s) 2712

Violation Description: Failure to comply with any of the applicable requirements of the

permit issued for the operation of the UST system.

Violation Notes: Returned to compliance on 06/12/2017.
Violation Division: Riverside County Department of Env Health

Violation Program: UST Violation Source: CERS

Direction Distance

Elevation Site Database(s) EPA ID Number

ARCO AM/PM MINI MARKET #5128 (Continued)

S101590125

EDR ID Number

Site ID: 90741

Site Name: Shamaah, Inc. Violation Date: 03-27-2019

Citation: 23 CCR 16 2632(c)(2)(A)&(B) - California Code of Regulations, Title

23, Chapter 16, Section(s) 2632(c)(2)(A)&(B)

Violation Description: Failure to continuously monitor the interstitial space of a

double-walled tank with an audible and visual alarm system.

Violation Notes: Returned to compliance on 04/16/2019. OBSERVATION: Observed the L1 87

Main Annular 407 sensor fail to activate an audible and visual alarm when tested. After todays inspection and reviewing work order from 9/4/2018 it appears that there may be potential liquid/fuel in the

annular space. CORRECTIVE ACTION: Owner/operator shall repair/replace inoperable L1 87 Main Annular 407 sensor and certify that sensor will activate an audible visual alarm when a leak is detected. Due to potential liquid/fuel in the annular space owner/operator will need to

conduct a tank integrity test to verify if there is a leak in the

primary and submit results to this department. Riverside County Department of Env Health

Violation Program: UST Violation Source: CERS

Violation Division:

 Site ID:
 90741

 Site Name:
 Shamaah, Inc.

 Violation Date:
 02-18-2014

Citation: 22 CCR 12 66262.34(f) - California Code of Regulations, Title 22,

Chapter 12, Section(s) 66262.34(f)

Violation Description: Failure to properly label hazardous waste accumulation containers with

the following requirements: "Hazardous Waste", name and address of the

generator, physical and chemical characteristics of the Hazardous

Waste, and starting accumulation date.

Violation Notes: Returned to compliance on 03/06/2014.

Violation Division: Riverside County Department of Env Health

Violation Program: HW
Violation Source: CERS

Site ID: 90741
Site Name: Shamaah, Inc.
Violation Date: 03-15-2017

Citation: 23 CCR 16 2632(d)(1)(C), 2641(h), 2711(a)(8) - California Code of

Regulations, Title 23, Chapter 16, Section(s) 2632(d)(1)(C), 2641(h),

2711(a)(8)

Violation Description: Failure to submit or update a plot plan.
Violation Notes: Returned to compliance on 06/12/2017.
Violation Division: Riverside County Department of Env Health

Violation Program: UST Violation Source: CERS

 Site ID:
 90741

 Site Name:
 Shamaah, Inc.

 Violation Date:
 03-27-2019

Citation: 23 CCR 16 2712(b)(1)(F) - California Code of Regulations, Title 23,

Chapter 16, Section(s) 2712(b)(1)(F)

Violation Description: "Failure to conduct secondary containment testing, or one or more of

the following requirements: Perform the test of the secondary containment system upon installation, within six months of installation and every 36 months thereafter. Perform the test of a secondary containment component within 30 days of a repair or

Direction Distance

Elevation Site Database(s) EPA ID Number

ARCO AM/PM MINI MARKET #5128 (Continued)

S101590125

EDR ID Number

discontinuing vacuum, pressure or hydrostatic monitoring. Use a procedure that demonstrates the system works as well as at installation. Use applicable manufacturer guidelines, industry codes, engineering standard, or professional engineer approval. Performed by

a certified service technician. Maintain records of secondary

containment testing for 36 months."

Violation Notes: Returned to compliance on 04/15/2019. OBSERVATION: Owner/operator

failed to conduct required secondary containment testing every 36 months. Secondary containment testing last conducted on 3/16/2016 and is past due. CORRECTIVE ACTION: Owner/operator shall immediately schedule and conduct required secondary containment testing.

Anniversary date does not change due to late testing and will be required to be completed by 3/16/2019.

Violation Division: Riverside County Department of Env Health

Violation Program: UST Violation Source: CERS

 Site ID:
 90741

 Site Name:
 Shamaah, Inc.

 Violation Date:
 02-18-2014

Citation: 22 CCR 15 66265.31 - California Code of Regulations, Title 22, Chapter

15, Section(s) 66265.31

Violation Description: Failure to maintain and operate the facility to minimize the

possibility of a fire, explosion, or any unplanned sudden or

non-sudden release of hazardous waste or hazardous waste constituents to the air, soil, or surface water which could threaten human health

or the environment.

Violation Notes: Returned to compliance on 03/06/2014.

Violation Division: Riverside County Department of Env Health

Violation Program: HW Violation Source: CERS

 Site ID:
 90741

 Site Name:
 Shamaah, Inc.

 Violation Date:
 02-18-2014

Citation: 22 CCR 15 66265.173 - California Code of Regulations, Title 22,

Chapter 15, Section(s) 66265.173

Violation Description: Failure to properly close hazardous waste containers when not in

active use.

Violation Notes: Returned to compliance on 03/06/2014.
Violation Division: Riverside County Department of Env Health

Violation Program: HW Violation Source: CERS

Site ID: 90741
Site Name: Shamaah, Inc.
Violation Date: 03-15-2017

Citation: 23 CCR 16 2712(i) - California Code of Regulations, Title 23, Chapter

16, Section(s) 2712(i)

Violation Description: Failure to have a UST Monitoring Plan available on site.

Violation Notes: Returned to compliance on 06/12/2017.
Violation Division: Riverside County Department of Env Health

Violation Program: UST
Violation Source: CERS

Site ID: 90741
Site Name: Shamaah, Inc.

Direction Distance

EDR ID Number Elevation **EPA ID Number** Site Database(s)

ARCO AM/PM MINI MARKET #5128 (Continued)

S101590125

Violation Date: 03-16-2016

HSC 6.7 25291 - California Health and Safety Code, Chapter 6.7, Citation:

Section(s) 25291

Violation Description: Failure to maintain under-dispenser containment, sumps, and/or other

> secondary containment in good condition and/or free of debris/liquid. Returned to compliance on 03/16/2016. Liquid in 81 Fill Sumps

Violation Notes: Violation Division: Riverside County Department of Env Health

Violation Program: UST **CERS** Violation Source:

Site ID: 90741 Shamaah, Inc. Site Name: Violation Date: 06-12-2017

HSC 6.95 25505(c) - California Health and Safety Code, Chapter 6.95, Citation:

Section(s) 25505(c)

Violation Description: Failure to have a business plan readily available to personnel of the

business or the unified program facility with responsibilities for

emergency response or training.

Violation Notes: Returned to compliance on 06/12/2017. Violation Division: Riverside County Department of Env Health

HMRRP Violation Program: Violation Source: **CERS**

Site ID: 90741 Site Name: Shamaah, Inc. Violation Date: 02-18-2014

HSC 6.95 Multiple - California Health and Safety Code, Chapter 6.95, Citation:

Section(s) Multiple

Violation Description: Business Plan Program - Administration/Documentation - General

Returned to compliance on 08/13/2014. Violation Notes: Riverside County Department of Env Health Violation Division:

Violation Program: **HMRRP** Violation Source: **CERS**

Site ID: 90741 Shamaah, Inc. Site Name: Violation Date: 03-27-2019

Citation: 23 CCR 16 2641(j) - California Code of Regulations, Title 23, Chapter

16, Section(s) 2641(j)

Violation Description: Failure of the leak detection equipment to be installed, calibrated,

operated, and/or maintained properly.

Returned to compliance on 03/27/2019. OBSERVATION: Observed sensor Violation Notes:

> located in 87 Main annular space fail to function properly when tested. Sensor failed to go into alarm. Technician on site sprayed QD electric cleaner retested and passed. CORRECTIVE ACTION: Owner/operator shall repair/replace failed leak detection equipment and certify that equipment functions properly. Corrected on site.

Violation Division: Riverside County Department of Env Health

Violation Program: UST **CERS** Violation Source:

Site ID: 90741 Site Name: Shamaah, Inc. Violation Date: 03-27-2019

Citation: 23 CCR 16 2712(b)(1)(G) - California Code of Regulations, Title 23,

Chapter 16. Section(s) 2712(b)(1)(G)

Violation Description: Failure to comply with one or more of the following overfill

Direction Distance

Elevation Site Database(s) EPA ID Number

ARCO AM/PM MINI MARKET #5128 (Continued)

S101590125

EDR ID Number

prevention equipment requirements: Alert the transfer operator when the tank is 90 percent full by restricting the flow into the tank or triggering an audible and visual alarm; or Restrict delivery of flow to the tank at least 30 minutes before the tank overfills, provided the restriction occurs when the tank is filled to no more than 95 percent of capacity; and activate an audible alarm at least five minutes before the tank overfills; or Provide positive shut-off of flow to the tank when the tank is filled to no more than 95 percent of capacity; or Provide positive shut-off of flow to the tank so that none of the fittings located on the top of the tank are exposed to product due to overfilling. Install/retrofit overfill prevention equipment that does not use flow restrictors on vent piping to meet overfill prevention equipment requirements when the overfill prevention equipment is installed, repaired, or replaced on and after October 1,?2018. For USTs installed before October 1, 2018, perform an inspection by October 13, 2018 and every 36 months thereafter. For USTs installed on and after October?1,?2018, perform an inspection at installation and every 36 months thereafter. Inspected within 30 days after a repair to the overfill prevention equipment. Inspected using an applicable manufacturer guidelines, industry codes, engineering standards, or a method approved by a professional engineer. Inspected by a certified UST service technician. Maintain records of overfill prevention equipment inspection for 36 months.

Violation Notes:

Returned to compliance on 06/27/2019. OBSERVATION: An overfill equipment inspection was not completed by the October 13, 2018 deadline. CORRECTIVE ACTION: Owner/operator shall immediately schedule and complete an overfill equipment inspection providing the required 48 hour notification prior to conducting the inspection. Inspection results and all supporting documentation (inspection procedures used, tank charts, printouts, etc.) must be submitted to this Department within 30 days upon completion of the inspection. Testing is being conducted today.

Violation Division: Riverside County Department of Env Health

Violation Program: UST Violation Source: CERS

 Site ID:
 90741

 Site Name:
 Shamaah, Inc.

 Violation Date:
 02-18-2014

Citation: 22 CCR 15 66265.174 - California Code of Regulations, Title 22,

Chapter 15, Section(s) 66265.174

Violation Description: Failure to inspect hazardous waste storage areas at least weekly.

Violation Notes: Returned to compliance on 03/06/2014.
Violation Division: Riverside County Department of Env Health

Violation Program: HW
Violation Source: CERS

 Site ID:
 90741

 Site Name:
 Shamaah, Inc.

 Violation Date:
 03-16-2016

Citation: HSC 6.7 25291 - California Health and Safety Code, Chapter 6.7,

Section(s) 25291

Violation Description: Failure to maintain under-dispenser containment, sumps, and/or other

secondary containment in good condition and/or free of debris/liquid.

Violation Notes: Returned to compliance on 03/16/2016. Liquid in Dispensers 1/2 & 5/6

UDCs.

Violation Division: Riverside County Department of Env Health

Direction Distance

Elevation Site Database(s) EPA ID Number

ARCO AM/PM MINI MARKET #5128 (Continued)

S101590125

EDR ID Number

Violation Program: UST Violation Source: CERS

Site ID: 90741
Site Name: Shamaah, Inc.
Violation Date: 03-15-2017

Citation: HSC 6.95 25508(a)(1) - California Health and Safety Code, Chapter

6.95, Section(s) 25508(a)(1)

Violation Description: Failure to complete and electronically submit hazardous material

inventory information for all reportable hazardous materials on site

at or above reportable quantities.

Violation Notes: Returned to compliance on 06/12/2017.
Violation Division: Riverside County Department of Env Health

Violation Program: HMRRP Violation Source: CERS

Violation Notes:

Site ID: 90741
Site Name: Shamaah, Inc.
Violation Date: 02-18-2014

Citation: 22 CCR 12 66262.34(a) - California Code of Regulations, Title 22,

Chapter 12, Section(s) 66262.34(a)

Violation Description: Failure to obtain a permit or grant of interim status to accumulate

hazardous waste longer than 90 days. Returned to compliance on 03/06/2014.

Violation Division: Riverside County Department of Env Health Violation Program: HW
Violation Source: CERS

Site ID: 90741
Site Name: Shamaah, Inc.
Violation Date: 03-15-2017

Citation: 23 CCR 16 2641(h) - California Code of Regulations, Title 23, Chapter

16, Section(s) 2641(h)

Violation Description: Failure to have an approved UST Monitoring Plan.

Violation Notes: Returned to compliance on 06/12/2017.
Violation Division: Riverside County Department of Env Health

Violation Program: UST Violation Source: CERS

 Site ID:
 90741

 Site Name:
 Shamaah, Inc.

 Violation Date:
 06-12-2017

Citation: 23 CCR 16 2712(i) - California Code of Regulations, Title 23, Chapter

16, Section(s) 2712(i)

Violation Description: Failure to have a UST Response Plan available on site.

Violation Notes: Returned to compliance on 06/12/2017.
Violation Division: Riverside County Department of Env Health

Violation Program: UST Violation Source: CERS

 Site ID:
 90741

 Site Name:
 Shamaah, Inc.

 Violation Date:
 02-18-2014

Citation: 19 CCR 4 2729.2(a)(3) - California Code of Regulations, Title 19,

Chapter 4, Section(s) 2729.2(a)(3)

Violation Description: Failure to complete and/or submit an annotated site map if required by

CUPA.

Direction Distance

Elevation Site Database(s) EPA ID Number

ARCO AM/PM MINI MARKET #5128 (Continued)

S101590125

EDR ID Number

Violation Notes: Returned to compliance on 08/13/2014.

Violation Division: Riverside County Department of Env Health

Violation Program: HMRRP Violation Source: CERS

 Site ID:
 90741

 Site Name:
 Shamaah, Inc.

 Violation Date:
 02-18-2014

Citation: HSC 6.7 Multiple Sections - California Health and Safety Code, Chapter

6.7, Section(s) Multiple Sections

Violation Description: UST Program - Operations/Maintenance - General

Violation Notes: Returned to compliance on 03/06/2014.
Violation Division: Riverside County Department of Env Health

Violation Program: UST Violation Source: CERS

 Site ID:
 90741

 Site Name:
 Shamaah, Inc.

 Violation Date:
 06-12-2017

Citation: 23 CCR 16 2712(i) - California Code of Regulations, Title 23, Chapter

16, Section(s) 2712(i)

Violation Description: Failure to have a UST Monitoring Plan available on site.

Violation Notes: Returned to compliance on 06/12/2017.
Violation Division: Riverside County Department of Env Health

Violation Program: UST
Violation Source: CERS
Site ID: 90741

Site Name: Shamaah, Inc.
Violation Date: 03-16-2016

Citation: HSC 6.7 25291 - California Health and Safety Code, Chapter 6.7,

Section(s) 25291

Violation Description: Failure to maintain under-dispenser containment, sumps, and/or other

secondary containment in good condition and/or free of debris/liquid. Returned to compliance on 03/16/2016. Liquid in Aux Fill Sumps

Violation Notes: Returned to compliance on 03/16/2016. Liqu Violation Division: Riverside County Department of Env Health

Violation Program: UST Violation Source: CERS

Evaluation:

Eval General Type: Compliance Evaluation Inspection

Eval Date: 02-18-2014 Violations Found: Yes

Eval Type: Routine done by local agency

Eval Notes: Not reported

Eval Division: Riverside County Department of Env Health

Eval Program: HMRRP Eval Source: CERS

Eval General Type: Compliance Evaluation Inspection

Eval Date: 02-18-2014 Violations Found: Yes

Eval Type: Routine done by local agency

Eval Notes: Not reported

Eval Division: Riverside County Department of Env Health

Eval Program: HW
Eval Source: CERS

Direction Distance

EDR ID Number Elevation Site Database(s) **EPA ID Number**

ARCO AM/PM MINI MARKET #5128 (Continued)

S101590125

Eval General Type: Compliance Evaluation Inspection

02-18-2014 Eval Date: Violations Found: Yes

Routine done by local agency Eval Type:

Eval Notes: Not reported

Eval Division: Riverside County Department of Env Health

Eval Program: UST Eval Source: **CERS**

Eval General Type: Compliance Evaluation Inspection

Eval Date: 03-06-2014

Violations Found: No

Eval Type: Routine done by local agency

Eval Notes: Not reported

Eval Division: Riverside County Department of Env Health

Eval Program: UST Eval Source: **CERS**

Eval General Type: Other/Unknown 03-06-2014 Eval Date:

Violations Found: No

Eval Type: Other, not routine, done by local agency

Eval Notes: Not reported

Eval Division: Riverside County Department of Env Health

Eval Program: HW Eval Source: **CERS**

Eval General Type: Compliance Evaluation Inspection

Eval Date: 03-14-2018

Violations Found: No

Eval Type: Routine done by local agency

Eval Notes: Not reported

Eval Division: Riverside County Department of Env Health

Eval Program: UST **CERS** Eval Source:

Eval General Type: Compliance Evaluation Inspection

Eval Date: 03-15-2017 Violations Found: Yes

Eval Type: Routine done by local agency

Eval Notes: Not reported

Eval Division: Riverside County Department of Env Health

Eval Program: **HMRRP Eval Source: CERS**

Compliance Evaluation Inspection Eval General Type:

Eval Date: 03-15-2017 Violations Found: Yes

Eval Type: Routine done by local agency

Eval Notes: Not reported

Eval Division: Riverside County Department of Env Health

Eval Program: **CERS** Eval Source:

Eval General Type: Compliance Evaluation Inspection

Eval Date: 03-15-2017 Violations Found: Yes

Direction Distance

Elevation Site Database(s) EPA ID Number

ARCO AM/PM MINI MARKET #5128 (Continued)

S101590125

EDR ID Number

Eval Type: Routine done by local agency

Eval Notes: Not reported

Eval Division: Riverside County Department of Env Health

Eval Program: UST Eval Source: CERS

Eval General Type: Compliance Evaluation Inspection

Eval Date: 03-16-2016 Violations Found: Yes

Eval Type: Routine done by local agency

Eval Notes: Not reported

Eval Division: Riverside County Department of Env Health

Eval Program: UST Eval Source: CERS

Eval General Type: Compliance Evaluation Inspection

Eval Date: 03-27-2019

Violations Found: Yes

Eval Type: Routine done by local agency

Eval Notes: Annual Monitoring Certification today. Orange County Tank Testing on

site for testing. Please note historically there are no leak detection

sensors in the 87 main, 87 Siphon and 91 Fill sumps.

Eval Division: Riverside County Department of Env Health

Eval Program: UST Eval Source: CERS

Eval General Type: Compliance Evaluation Inspection

Eval Date: 04-08-2015

Violations Found: No

Eval Type: Routine done by local agency

Eval Notes: Not reported

Eval Division: Riverside County Department of Env Health

Eval Program: UST Eval Source: CERS

Eval General Type: Other/Unknown
Eval Date: 04-24-2014

Violations Found: No

Eval Type: Other, not routine, done by local agency

Eval Notes: Not reported

Eval Division: Riverside County Department of Env Health

Eval Program: HMRRP Eval Source: CERS

Eval General Type: Other/Unknown Eval Date: 06-12-2017

Violations Found: No

Eval Type: Other, not routine, done by local agency

Eval Notes: Not reported

Eval Division: Riverside County Department of Env Health

Eval Program: HW Eval Source: CERS

Eval General Type: Other/Unknown Eval Date: 06-12-2017

Violations Found: Yes

Eval Type: Other, not routine, done by local agency

Direction Distance

Elevation Site Database(s) EPA ID Number

ARCO AM/PM MINI MARKET #5128 (Continued)

S101590125

EDR ID Number

Eval Notes: Not reported

Eval Division: Riverside County Department of Env Health

Eval Program: HMRRP Eval Source: CERS

Eval General Type: Other/Unknown
Eval Date: 06-12-2017
Violations Found: Yes

Violations Found.

Eval Type: Other, not routine, done by local agency

Eval Notes: Not reported

Eval Division: Riverside County Department of Env Health

Eval Program: UST Eval Source: CERS

Enforcement Action:

Site ID: 90741 Site Name: Shamaah, Inc.

Site Address: 23501 ALESSANDRO BLVD

Site City: MORENO VALLEY

 Site Zip:
 92553

 Enf Action Date:
 03-16-2016

Enf Action Type: Notice of Violation (Unified Program)

Enf Action Description: Notice of Violation Issued by the Inspector at the Time of Inspection

Enf Action Notes: Not reported

Enf Action Division: Riverside County Department of Env Health

Enf Action Program: UST Enf Action Source: CERS

Site ID: 90741 Site Name: Shamaah, Inc.

Site Address: 23501 ALESSANDRO BLVD

Site City: MORENO VALLEY

 Site Zip:
 92553

 Enf Action Date:
 02-18-2014

Enf Action Type: Notice of Violation (Unified Program)

Enf Action Description: Notice of Violation Issued by the Inspector at the Time of Inspection

Enf Action Notes: Not reported

Enf Action Division: Riverside County Department of Env Health

Enf Action Program: HMRRP Enf Action Source: CERS

Site ID: 90741 Site Name: Shamaah, Inc.

Site Address: 23501 ALESSANDRO BLVD

Site City: MORENO VALLEY

 Site Zip:
 92553

 Enf Action Date:
 02-18-2014

Enf Action Type: Notice of Violation (Unified Program)

Enf Action Description: Notice of Violation Issued by the Inspector at the Time of Inspection

Enf Action Notes: Not reported

Enf Action Division: Riverside County Department of Env Health

Enf Action Program: HW Enf Action Source: CERS

Site ID: 90741 Site Name: Shamaah, Inc.

Site Address: 23501 ALESSANDRO BLVD

Direction Distance

Elevation Site Database(s) EPA ID Number

ARCO AM/PM MINI MARKET #5128 (Continued)

S101590125

EDR ID Number

Site City: MORENO VALLEY

 Site Zip:
 92553

 Enf Action Date:
 02-18-2014

Enf Action Type: Notice of Violation (Unified Program)

Enf Action Description: Notice of Violation Issued by the Inspector at the Time of Inspection

Enf Action Notes: Not reported

Enf Action Division: Riverside County Department of Env Health

Enf Action Program: UST Enf Action Source: CERS

Coordinates:

Site ID: 90741
Facility Name: Shamaah, Inc.
Env Int Type Code: HWG
Program ID: 10315960
Coord Name: Not reported

Ref Point Type Desc: Center of a facility or station.

Latitude: 33.917130 Longitude: -117.252260

Affiliation:

Affiliation Type Desc: Identification Signer Entity Name: CLAUDE SHAMAAH

Entity Title: OWNER

Affiliation Address: Not reported

Affiliation City: Not reported

Affiliation State: Not reported

Affiliation Country: Not reported

Affiliation Zip: Not reported

Affiliation Phone: Not reported

Affiliation Type Desc: UST Permit Applicant Entity Name: UST Permit Applicant Claude Shamaah

Entity Title: Owner
Affiliation Address: Not reported
Affiliation City: Not reported
Affiliation State: Not reported
Affiliation Country: Not reported
Affiliation Zip: Not reported
Affiliation Phone: (714) 478-7718

Affiliation Type Desc: Operator Entity Name: Shamaah, Inc. Entity Title: Not reported Affiliation Address: Not reported Affiliation City: Not reported Affiliation State: Not reported Affiliation Country: Not reported Affiliation Zip: Not reported Affiliation Phone: (714) 478-7718

Affiliation Type Desc:
Entity Name:
Entity Title:
Affiliation Address:
Affiliation City:
Parent Corporation
Shamaah, Inc.
Not reported
Not reported
Not reported

Distance

Elevation Site Database(s) EPA ID Number

ARCO AM/PM MINI MARKET #5128 (Continued)

S101590125

EDR ID Number

Affiliation State: Not reported
Affiliation Country: Not reported
Affiliation Zip: Not reported
Affiliation Phone: Not reported

Affiliation Type Desc: UST Tank Operator Entity Name: Shamaah Inc. Entity Title: Not reported

Affiliation Address: 23501 Alessandro Blvd

Affiliation City: Moreno Valley

Affiliation State: CA

Affiliation Country: United States
Affiliation Zip: 92553

Affiliation Phone: (714) 478-7718

Affiliation Type Desc: UST Tank Owner
Entity Name: Shamaah Inc.
Entity Title: Not reported

Affiliation Address: 23501 Alessandro Blvd

Affiliation City: Moreno Valley

Affiliation State: CA

Affiliation Country: United States
Affiliation Zip: 92553

Affiliation Phone: (714) 478-7718

Affiliation Type Desc: Environmental Contact
Entity Name: Claude Shamaah
Entity Title: Not reported

Affiliation Address: 23501 ALESSANDRO BLVD.

Affiliation City: MORENO VALLEY

Affiliation State: CA

Affiliation Country: Not reported
Affiliation Zip: 92553
Affiliation Phone: Not reported

Affiliation Type Desc: Legal Owner
Entity Name: Claude Shamaah
Entity Title: Not reported

Affiliation Address: 23501 ALESSANDRO BLVD.

Affiliation City: MORENO VALLEY

Affiliation State: CA

Affiliation Country: United States
Affiliation Zip: 92553

Affiliation Phone: (714) 478-7718

Affiliation Type Desc: CUPA District

Entity Name: Riverside Cnty Env Health

Entity Title: Not reported

Affiliation Address: 4065 County Circle Drive, Room 104

Affiliation City: Riverside
Affiliation State: CA

Affiliation Country: Not reported Affiliation Zip: 92503

Affiliation Phone: (951) 358-5055

Affiliation Type Desc: Document Preparer Entity Name: Sam Stevenson

Direction Distance

EDR ID Number Elevation Site Database(s) **EPA ID Number**

ARCO AM/PM MINI MARKET #5128 (Continued)

S101590125

Entity Title: Not reported Affiliation Address: Not reported Affiliation City: Not reported Affiliation State: Not reported Affiliation Country: Not reported Not reported Affiliation Zip: Affiliation Phone: Not reported

Affiliation Type Desc: **Facility Mailing Address** Entity Name: Mailing Address Not reported Entity Title:

Affiliation Address: 23501 ALESSANDRO BLVD.

Affiliation City: MORENO VALLEY

Affiliation State:

Affiliation Country: Not reported Affiliation Zip: 92553 Affiliation Phone: Not reported

Affiliation Type Desc: **Property Owner Entity Name:** Shamaah, Inc. Entity Title: Not reported

Affiliation Address: 23501 ALESSANDRO BLVD.

Affiliation City: MORENO VALLEY

Affiliation State: CA

Affiliation Country: **United States** Affiliation Zip: 92553 Affiliation Phone: (714) 478-7718

Affiliation Type Desc: **UST Property Owner Name**

Entity Name: Shamaah Inc. Entity Title: Not reported

Affiliation Address: 23501 Alessandro Blvd

Affiliation City: Moreno Valley

Affiliation State:

United States Affiliation Country: Affiliation Zip: 92553

Affiliation Phone: (714) 478-7718

PRESTIGE STATIONS INC NO 5128 23501 ALESSANDRO BLVD

MORENO VALLEY, CA 92553

875 ft. Site 6 of 7 in cluster D

D31

East

1/8-1/4

0.166 mi.

Relative: RCRA NonGen / NLR:

Higher Date form received by agency: 2002-07-19 00:00:00.0

PRESTIGE STATIONS INC NO 5128 Facility name: Actual: Facility address: 23501 ALESSANDRO BLVD 1573 ft.

MORENO VALLEY, CA 92553

CAR000101832 Mailing address: P O BOX 6038

ARTESIA, CA 90702-6038

Contact: SHARON ZUNIGA

Contact address: 25422 TRABUCO RD NO 105 LAKE FOREST, CA 92630-2797

Contact country: US

Contact telephone: 949-450-1010

TC5885406.2s Page 109

1004677813

CAR000101832

RCRA NonGen / NLR

FINDS

ECHO

Distance Elevation

Site Database(s) EPA ID Number

PRESTIGE STATIONS INC NO 5128 (Continued)

1004677813

EDR ID Number

Contact email: Not reported

EPA Region: 09

Classification: Non-Generator

Description: Handler: Non-Generators do not presently generate hazardous waste

Owner/Operator Summary:

Owner/operator name: ARCO PRODUCTS COMPANY

Owner/operator address: P O BOX 6038

ARTESIA, CA 90702

Owner/operator country: Not reported 714-670-5402 Owner/operator telephone: Owner/operator email: Not reported Owner/operator fax: Not reported Owner/operator extension: Not reported Legal status: Private Owner/Operator Type: Owner Owner/Op start date: Not reported Owner/Op end date: Not reported

Handler Activities Summary:

U.S. importer of hazardous waste: No Mixed waste (haz. and radioactive): No Recycler of hazardous waste: No Transporter of hazardous waste: No Treater, storer or disposer of HW: No Underground injection activity: No On-site burner exemption: No Furnace exemption: No Used oil fuel burner: No Used oil processor: No User oil refiner: No Used oil fuel marketer to burner: No Used oil Specification marketer: No Used oil transfer facility: No Used oil transporter: No

Hazardous Waste Summary:

. Waste code: D000
. Waste name: Not Defined

. Waste code: D018
. Waste name: BENZENE

Violation Status: No violations found

FINDS:

Registry ID: 110012189657

Environmental Interest/Information System

RCRAInfo is a national information system that supports the Resource Conservation and Recovery Act (RCRA) program through the tracking of events and activities related to facilities that generate, transport, and treat, store, or dispose of hazardous waste. RCRAInfo allows RCRA program staff to track the notification, permit, compliance, and

Direction Distance

Elevation Site Database(s) EPA ID Number

PRESTIGE STATIONS INC NO 5128 (Continued)

1004677813

EDR ID Number

corrective action activities required under RCRA.

Click this hyperlink while viewing on your computer to access additional FINDS: detail in the EDR Site Report.

ECHO:

Envid: 1004677813 Registry ID: 110012189657

DFR URL: http://echo.epa.gov/detailed-facility-report?fid=110012189657

D32 U S POST OFFICE-MORENO VALLEY SWEEPS UST S101590248
ENE 23580 ALESSANDRO BLVD CA FID UST N/A

1/8-1/4 MORENO VALLEY, CA 92388

0.205 mi.

1084 ft. Site 7 of 7 in cluster D

Relative: SWEEPS UST:

Higher Name: U S POST OFFICE-MORENO VALLEY

Actual: Address: 23580 ALESSANDRO BLVD

1573 ft. City: MORENO VALLEY

Status: Active Comp Number: 11115 Number: 7

Board Of Equalization: Not reported Referral Date: 04-30-90 Action Date: 04-30-90 Created Date: 01-26-89 Owner Tank Id: 058971

SWRCB Tank ld: 33-000-011115-000001

 Tank Status:
 A

 Capacity:
 10000

 Active Date:
 04-30-90

 Tank Use:
 M.V. FUEL

STG: P

Content: REG UNLEADED

Number Of Tanks: 1

CA FID UST:

Facility ID: 33006873 Regulated By: UTNKA Regulated ID: Not reported Cortese Code: Not reported SIC Code: Not reported Facility Phone: 7146562590 Not reported Mail To: 2535 MIDWAY DR Mailing Address: Mailing Address 2: Not reported

Mailing City,St,Zip: MORENO VALLEY 92388

Contact: Not reported
Contact Phone: Not reported
DUNs Number: Not reported
NPDES Number: Not reported
EPA ID: Not reported
Comments: Not reported
Status: Active

Direction Distance

Elevation Site Database(s) **EPA ID Number**

E33 MARCH FIELD SKEET RANGE UXO 1024714068 SW

N/A

EDR ID Number

1/8-1/4 MARCH AIR FORCE BASE, CA

0.207 mi.

1094 ft. Site 1 of 2 in cluster E

Relative: UXO:

Lower DoD Component: **FUDS**

Installation Name: MARCH FIELD Actual: Facility Address 2: Not reported 1563 ft. Site ID: 010EW

> Site Type: Trap and Skeet Range 33.913798999999997 Latitude:

-117.262001 Longitude:

E34 **MARCH FIELD** FUDS 1024903924 SW N/A

MARCH AIR FORCE BASE, CA 1/8-1/4

0.207 mi.

Site 2 of 2 in cluster E 1094 ft.

FUDS: Relative:

Lower EPA Region:

Installation ID: CA99799F999100 Actual:

Congressional District Number: 1563 ft.

Facility Name: MARCH FIELD **FUDS Number:** J09CA7168

MARCH AIR FORCE BASE City:

State: CA

RIVERSIDE County: Telephone: 213-452-3920

USACE Division: South Pacific Division (SPD) **USACE** District: Los Angeles District (SPL) Status: Properties with projects

Current Owner: Other

X Coord: -117.262000999745 Y Coord: 33.913799000324502 Latitude: 33.913798999999997

Longitude: -117.262001

FUDS Detail as of Jan 2015:

Fiscal Year: 2013

Federal Facility ID: CA9799F9991 RAB: Not reported NPL Status: Not Listed

March Field is located in Riverside County, CA approximately 10 miles Description:

south of the City fo Riverside and immediately south of the City of

Moreno Valley.

The U.S. Army acquired use of 640 acres in 1918 and established March History:

Field. Initially, the airfield was used for primary flight training. During WWII, the airfield was used for bomber training. The Army Air Corps leased a total of 654.61 acres immediately north of the base. Skeet and shotgun ranges were established on the center portion of this parcel. No ordnance debris is known to have been discovered in this area, but remains of clay pigeons are abundant. Based on available documentation, the eastern and western ends of this parcel were inactive during the entire lease period. None of the military improvements remain and portions of the parcel, especially the western

half, have undergone commercial development. Two parcels on the south

side of the base, one 4.28ac. and the other 4.90ac., were aquired

Direction Distance

EDR ID Number Elevation Site Database(s) **EPA ID Number**

MARCH FIELD (Continued) 1024903924

> during runway expansion but never used. No military improvements were ever constructed on either parcel. They are now open field and idle. A 0.14-acre parcel was quitclaimed to a local utility company on 4 Jan

2208.199999999998 CTC:

Current Program: Not reported Future Program: Not reported Institutional ID: 53630

MRA:

Inst ID: 53630 FUDS Number: J09CA7168 MARCH FIELD Facility Name:

PHASE: **ARC**: Υ **DIST**: SPL **MMRP**:

MRA ID: J09CA716801R01

MRS:

Inst ID: 53630 FUDS Number: J09CA7168 Facility Name: MARCH FIELD

PHASE: Site ID: 01 **DIST**: SPL **MMRP**:

J09CA716801R01 **MRA ID**: **PROJ NO**: J09CA716801

35 **FRAZEE PAINT** RCRA-SQG 1014387395 SE 14300 GRAHAM ST CERS HAZ WASTE CAR000209171

1/8-1/4 **MORENO VALLEY, CA 92553 HAZNET** 0.234 mi. **NPDES CIWQS** 1236 ft. **CERS**

Relative:

Lower RCRA-SQG:

Date form received by agency: 2010-06-29 00:00:00.0 Actual: 1558 ft. Facility name: FRAZEE PAINT

Facility address: 14300 GRAHAM ST

MORENO VALLEY, CA 92553

EPA ID: CAR000209171 Mailing address: 6625 MIRAMAR RD

SAN DIEGO, CA 92121

Contact: STEVE EATON Contact address: 6625 MIRAMAR RD

SAN DIEGO, CA 92121

Contact country: US

Contact telephone: 858-626-3383

Contact email: SEATON@FRAZEE.COM

EPA Region: 09

Classification: Small Small Quantity Generator

Description: Handler: generates more than 100 and less than 1000 kg of hazardous

> waste during any calendar month and accumulates less than 6000 kg of hazardous waste at any time; or generates 100 kg or less of hazardous

Direction Distance Elevation

on Site Database(s) EPA ID Number

FRAZEE PAINT (Continued)

1014387395

EDR ID Number

waste during any calendar month, and accumulates more than 1000 kg of hazardous waste at any time

Owner/Operator Summary:

Owner/operator name: RICH MORENO VALLEY LLC
Owner/operator address: 201 COVINA AVE STE 8
LONG BEACH, CA 90803

Owner/operator country: US

Owner/operator telephone: 562-856-3819
Owner/operator email: Not reported
Owner/operator fax: Not reported
Owner/operator extension: Not reported
Legal status: Private
Owner/Operator Type: Owner

Owner/Op start date: 2007-01-01 00:00:00.0

Owner/Op end date: Not reported

Owner/operator name: FRAZEE PAINT
Owner/operator address: Not reported
Not reported

Owner/operator country: US

Owner/operator telephone: Owner/operator email: Not reported Not reported Owner/operator fax: Not reported Owner/operator extension: Not reported Private Owner/Operator Type: Operator

Owner/Op start date: 2010-06-16 00:00:00.0

Owner/Op end date: Not reported

Handler Activities Summary:

U.S. importer of hazardous waste: No Mixed waste (haz. and radioactive): No Recycler of hazardous waste: No Transporter of hazardous waste: No Treater, storer or disposer of HW: No Underground injection activity: No On-site burner exemption: No Furnace exemption: No Used oil fuel burner: No Used oil processor: No User oil refiner: No Used oil fuel marketer to burner: No Used oil Specification marketer: No Used oil transfer facility: No Used oil transporter: No

Universal Waste Summary:

Waste type: Thermostats

Accumulated waste on-site: Yes

Generated waste on-site: Not reported

Waste type: Lamps Accumulated waste on-site: Yes

Generated waste on-site: Not reported

Direction Distance Elevation

ion Site Database(s) EPA ID Number

FRAZEE PAINT (Continued) 1014387395

Waste type: Pesticides
Accumulated waste on-site: Yes
Generated waste on-site: Not reported

Generated waste on-site. Not reported

Waste type: Batteries
Accumulated waste on-site: Yes
Generated waste on-site: Not reported

Hazardous Waste Summary:

. Waste code: 214

Waste name: Unspecified solvent mixture

. Waste code: D001

Waste name: IGNITABLE WASTE

Waste code: F003

. Waste name: THE FOLLOWING SPENT NONHALOGENATED SOLVENTS: XYLENE, ACETONE, ETHYL

ACETATE, ETHYL BENZENE, ETHYL ETHER, METHYL ISOBUTYL KETONE, N-BUTYL

ALCOHOL, CYCLOHEXANONE, AND METHANOL; ALL SPENT SOLVENT MIXTURES/BLENDS CONTAINING, BEFORE USE, ONLY THE ABOVE SPENT NONHALOGENATED SOLVENTS; AND ALL SPENT SOLVENT MIXTURES/BLENDS CONTAINING, BEFORE USE, ONE OR MORE OF THE ABOVE NONHALOGENATED SOLVENTS, AND A TOTAL OF TEN PERCENT OR MORE (BY VOLUME) OF ONE OR MORE OF THOSE SOLVENTS LISTED IN F001, F002, F004, AND F005; AND STILL BOTTOMS FROM THE RECOVERY OF THESE SPENT SOLVENTS AND SPENT SOLVENT

MIXTURES.

Waste code: F005

. Waste name: THE FOLLOWING SPENT NONHALOGENATED SOLVENTS: TOLUENE, METHYL ETHYL

KETONE, CARBON DISULFIDE, ISOBUTANOL, PYRIDINE, BENZENE,

2-ETHOXYETHANOL, AND 2-NITROPROPANE; ALL SPENT SOLVENT MIXTURES/BLENDS CONTAINING, BEFORE USE, A TOTAL OF TEN PERCENT OR MORE (BY VOLUME) OF ONE OR MORE OF THE ABOVE NONHALOGENATED SOLVENTS OR THOSE SOLVENTS LISTED IN F001, F002, OR F004; AND STILL BOTTOMS FROM THE RECOVERY OF

THESE SPENT SOLVENTS AND SPENT SOLVENT MIXTURES.

Violation Status: No violations found

CERS HAZ WASTE:

Name: FRAZEE INDUSTRIES, MORENO VALLEY

Address: 14300 GRAHAM ST

City, State, Zip: MORENO VALLEY, CA 92553

Site ID: 117839 CERS ID: 10487083

CERS Description: Hazardous Waste Generator

HAZNET:

Name: FRAZEE PAINT Address: 14300 GRAHAM ST

City,State,Zip: MORENO VALLEY, CA 925530000

Year: 2017

GEPAID: CAR000209171
Contact: CAROL F. DOE
Telephone: 2165661710
Mailing Name: Not reported

Mailing Address: 101 W PROSPECT AVE

EDR ID Number

Direction Distance

Elevation Site Database(s) EPA ID Number

FRAZEE PAINT (Continued)

1014387395

EDR ID Number

Mailing City, St, Zip: CLEVELAND, OH 441151027

Gen County: Riverside
TSD EPA ID: KSD980633259

TSD County: 99 Tons: 0.198

CA Waste Code: 214-Unspecified solvent mixture

Method: H061-Fuel Blending Prior To Energy Recovery At Another Site

Facility County: Riverside

Name: FRAZEE PAINT Address: 14300 GRAHAM ST

City, State, Zip: MORENO VALLEY, CA 925530000

Year: 2016

GEPAID: CAR000209171
Contact: BECKY LEONE
Telephone: 5102747547
Mailing Name: Not reported

Mailing Address: 101 W PROSPECT AVE
Mailing City,St,Zip: CLEVELAND, OH 441151027

Gen County: Riverside
TSD EPA ID: KSD980633259

TSD County: 99 Tons: 0.03

CA Waste Code: 352-Other organic solids

Method: H061-Fuel Blending Prior To Energy Recovery At Another Site

Facility County: Riverside

Name: FRAZEE PAINT Address: 14300 GRAHAM ST

City, State, Zip: MORENO VALLEY, CA 925530000

Year: 2015

GEPAID: CAR000209171
Contact: SHAY ROSEMAN
Telephone: 2165661710
Mailing Name: Not reported

Mailing Address: 101 W PROSPECT AVE
Mailing City,St,Zip: CLEVELAND, OH 441151027

Gen County: Riverside
TSD EPA ID: KSD980633259

TSD County: 99 Tons: 0.075

CA Waste Code: 352-Other organic solids

Method: H141-Storage, Bulking, And/Or Transfer Off Site--No Treatment/Reovery

(H010-H129) Or (H131-H135)

Facility County: Riverside

Name: FRAZEE PAINT Address: 14300 GRAHAM ST

City,State,Zip: MORENO VALLEY, CA 925530000

Year: 2015

GEPAID: CAR000209171
Contact: SHAY ROSEMAN
Telephone: 2165661710
Mailing Name: Not reported

Mailing Address: 101 W PROSPECT AVE
Mailing City,St,Zip: CLEVELAND, OH 441151027

Gen County: Riverside

Direction Distance

Elevation Site Database(s) EPA ID Number

FRAZEE PAINT (Continued)

1014387395

EDR ID Number

TSD EPA ID: KSD980633259

TSD County: 99 Tons: 0.234

CA Waste Code: 214-Unspecified solvent mixture

Method: H061-Fuel Blending Prior To Energy Recovery At Another Site

Facility County: Riverside

Name: FRAZEE PAINT Address: 14300 GRAHAM ST

City, State, Zip: MORENO VALLEY, CA 925530000

Year: 2015

GEPAID: CAR000209171
Contact: SHAY ROSEMAN
Telephone: 2165661710
Mailing Name: Not reported

Mailing Address: 101 W PROSPECT AVE Mailing City, St, Zip: CLEVELAND, OH 441151027

Gen County: Riverside
TSD EPA ID: KSD980633259

TSD County: 99 Tons: 0.05

CA Waste Code: 352-Other organic solids

Method: H061-Fuel Blending Prior To Energy Recovery At Another Site

Facility County: Riverside

Click this hyperlink while viewing on your computer to access 17 additional CA HAZNET: record(s) in the EDR Site Report.

NPDES:

Region:

Name: SHERWIN WILLIAMS Address: 14300 GRAHAM ST

City, State, Zip: MORENO VALLEY, CA 92553

8

Facility Status: Active NPDES Number: CAS000001

Agency Number: 0 Regulatory Measure ID: 458214 Place ID: Not reported Order Number: 97-03-DWQ 8 33NEC000379 WDID: Enrollee Regulatory Measure Type: Program Type: Industrial Adoption Date Of Regulatory Measure: Not reported Effective Date Of Regulatory Measure: 08/17/2015 Termination Date Of Regulatory Measure: Not reported Expiration Date Of Regulatory Measure: Not reported

Discharge Address: 14300 Graham Street Discharge Name: Sherwin Williams Discharge City: Moreno Valley Discharge State: California Discharge Zip: 92553 Status: Not reported Status Date: Not reported Operator Name: Not reported Operator Address: Not reported Operator City: Not reported Operator State: Not reported

Distance Elevation Site

ite Database(s) EPA ID Number

FRAZEE PAINT (Continued) 1014387395

14300 Graham Street

Operator Zip: Not reported

NPDES as of 03/2018:

Discharge Address:

 NPDES Number:
 CAS000001

 Status:
 Active

 Agency Number:
 0

 Region:
 8

 Regulatory Measure ID:
 458214

 Order Number:
 97-03-DWQ

Regulatory Measure Type: Enrollee Place ID: Not reported WDID: 8 33NEC000379 Program Type: Industrial Adoption Date Of Regulatory Measure: Not reported Effective Date Of Regulatory Measure: 08/17/2015 Expiration Date Of Regulatory Measure: Not reported Termination Date Of Regulatory Measure: Not reported Discharge Name: Sherwin Williams

Discharge City: Moreno Valley Discharge State: California Discharge Zip: 92553 Received Date: Not reported Processed Date: Not reported Status: Not reported Status Date: Not reported Place Size: Not reported Not reported Place Size Unit: Contact: Not reported Contact Title: Not reported Contact Phone: Not reported Contact Phone Ext: Not reported Contact Email: Not reported Operator Name: Not reported Operator Address: Not reported Operator City: Not reported Operator State: Not reported Operator Zip: Not reported **Operator Contact:** Not reported Operator Contact Title: Not reported Not reported Not reported

Operator Contact Phone: Operator Contact Phone Ext: Operator Contact Email: Not reported Operator Type: Not reported Developer: Not reported Developer Address: Not reported Developer City: Not reported Developer State: Not reported Developer Zip: Not reported **Developer Contact:** Not reported **Developer Contact Title:** Not reported Constype Linear Utility Ind: Not reported **Emergency Phone:** Not reported Emergency Phone Ext: Not reported Constype Above Ground Ind: Not reported Constype Below Ground Ind: Not reported Constype Cable Line Ind: Not reported Constype Comm Line Ind: Not reported **EDR ID Number**

Distance Elevation Si

Site Database(s) EPA ID Number

FRAZEE PAINT (Continued)

1014387395

EDR ID Number

Constype Commertial Ind: Not reported Not reported Constype Electrical Line Ind: Constype Gas Line Ind: Not reported Constype Industrial Ind: Not reported Constype Other Description: Not reported Constype Other Ind: Not reported Not reported Constype Recons Ind: Constype Residential Ind: Not reported Constype Transport Ind: Not reported Constype Utility Description: Not reported Constype Utility Ind: Not reported Constype Water Sewer Ind: Not reported Dir Discharge Uswater Ind: Not reported Receiving Water Name: Not reported Certifier: Not reported Certifier Title: Not reported Certification Date: Not reported Primary Sic: Not reported Secondary Sic: Not reported **Tertiary Sic:** Not reported

NPDES Number: Not reported Not reported Status: Agency Number: Not reported Region: Regulatory Measure ID: 458214 Order Number: Not reported Regulatory Measure Type: Industrial Place ID: Not reported WDID: 8 33NEC000379 Program Type: Not reported Adoption Date Of Regulatory Measure: Not reported Effective Date Of Regulatory Measure: Not reported Expiration Date Of Regulatory Measure: Not reported Termination Date Of Regulatory Measure: Not reported Discharge Name: Not reported Discharge Address: Not reported Discharge City: Not reported Discharge State: Not reported Discharge Zip: Not reported Received Date: 07/24/2015 Processed Date: 08/17/2015 Status: Active Status Date: 08/17/2015 Place Size: 8.78 Place Size Unit: Acres

Contact: Darrell Schmittler
Contact Title: Manager
Contact Phone: 951-571-3698
Contact Phone Ext: Not reported

Contact Email: dschmittler@sherwin.com
Operator Name: Sherwin Williams
Operator Address: 14300 Graham Street
Operator City: Moreno Valley

Operator City: Moreno Val
Operator State: California
Operator Zip: 92553

Operator Contact: Darrell Schmittler

Distance Elevation Site

Site Database(s) EPA ID Number

FRAZEE PAINT (Continued)

1014387395

EDR ID Number

Operator Contact Title:
Operator Contact Phone:
Operator Contact Phone Ext:
Operator Contact Phone Ext:
Not reported

Operator Contact Email: dschmittler@sherwin.com

Operator Type: **Private Business** Developer: Not reported Developer Address: Not reported Developer City: Not reported Developer State: California Developer Zip: Not reported **Developer Contact:** Not reported **Developer Contact Title:** Not reported Constype Linear Utility Ind: Not reported **Emergency Phone:** Not reported **Emergency Phone Ext:** Not reported Constype Above Ground Ind: Not reported Constype Below Ground Ind: Not reported Constype Cable Line Ind: Not reported Constype Comm Line Ind: Not reported Constype Commertial Ind: Not reported Constype Electrical Line Ind: Not reported Constype Gas Line Ind: Not reported Not reported Constype Industrial Ind: Constype Other Description: Not reported Constype Other Ind: Not reported Constype Recons Ind: Not reported Constype Residential Ind: Not reported Constype Transport Ind: Not reported Constype Utility Description: Not reported Constype Utility Ind: Not reported Constype Water Sewer Ind: Not reported Dir Discharge Uswater Ind: Not reported Receiving Water Name: Not reported Certifier: Darrell Schmittler Certifier Title: **Operations Manager**

Certification Date: 20-SEP-16

Primary Sic: 4225-General Warehousing and Storage

Secondary Sic: Not reported Tertiary Sic: Not reported

Name: SHERWIN WILLIAMS Address: 14300 GRAHAM ST

City,State,Zip: MORENO VALLEY, CA 92553

Facility Status: Not reported NPDES Number: Not reported Not reported Region: Agency Number: Not reported Regulatory Measure ID: Not reported Place ID: Not reported Order Number: Not reported WDID: 8 33NEC000379 Regulatory Measure Type: Industrial Program Type: Not reported Adoption Date Of Regulatory Measure: Not reported Effective Date Of Regulatory Measure: Not reported Termination Date Of Regulatory Measure: Not reported

Distance

Elevation Site Database(s) EPA ID Number

FRAZEE PAINT (Continued)

Expiration Date Of Regulatory Measure: Not reported Not reported Discharge Address: Discharge Name: Not reported Discharge City: Not reported Discharge State: Not reported Discharge Zip: Not reported Status: Active Status Date: 08/17/2015 Operator Name: Sherwin Williams Operator Address: 14300 Graham Street Operator City: Moreno Valley

Operator State: California
Operator Zip: 92553

NPDES as of 03/2018:

Developer Address:

NPDES Number: CAS000001 Status: Active Agency Number: 0 Region: Regulatory Measure ID: 458214 97-03-DWQ Order Number: Enrollee Regulatory Measure Type: Place ID: Not reported WDID: 8 33NEC000379 Program Type: Industrial Adoption Date Of Regulatory Measure: Not reported Effective Date Of Regulatory Measure: 08/17/2015 Expiration Date Of Regulatory Measure: Not reported Termination Date Of Regulatory Measure: Not reported Discharge Name: Sherwin Williams Discharge Address: 14300 Graham Street Discharge City: Moreno Valley Discharge State: California Discharge Zip: 92553

Received Date: Not reported Processed Date: Not reported Status: Not reported Status Date: Not reported Place Size: Not reported Place Size Unit: Not reported Not reported Contact: Not reported Contact Title: Contact Phone: Not reported Contact Phone Ext: Not reported Contact Email: Not reported Operator Name: Not reported Operator Address: Not reported Operator City: Not reported Not reported Operator State: Not reported Operator Zip: **Operator Contact:** Not reported Operator Contact Title: Not reported **Operator Contact Phone:** Not reported Operator Contact Phone Ext: Not reported Operator Contact Email: Not reported Operator Type: Not reported Developer: Not reported

Not reported

EDR ID Number

1014387395

Direction Distance

Elevation Site Database(s) EPA ID Number

FRAZEE PAINT (Continued)

1014387395

EDR ID Number

Developer City: Not reported Developer State: Not reported Developer Zip: Not reported Developer Contact: Not reported **Developer Contact Title:** Not reported Not reported Constype Linear Utility Ind: Not reported **Emergency Phone:** Emergency Phone Ext: Not reported Constype Above Ground Ind: Not reported Constype Below Ground Ind: Not reported Constype Cable Line Ind: Not reported Constype Comm Line Ind: Not reported Constype Commertial Ind: Not reported Constype Electrical Line Ind: Not reported Constype Gas Line Ind: Not reported Constype Industrial Ind: Not reported Constype Other Description: Not reported Constype Other Ind: Not reported Constype Recons Ind: Not reported Constype Residential Ind: Not reported Constype Transport Ind: Not reported Constype Utility Description: Not reported Constype Utility Ind: Not reported Constype Water Sewer Ind: Not reported Dir Discharge Uswater Ind: Not reported Receiving Water Name: Not reported Certifier: Not reported Certifier Title: Not reported Certification Date: Not reported Not reported Primary Sic: Secondary Sic: Not reported Tertiary Sic: Not reported

NPDES Number: Not reported Status: Not reported Agency Number: Not reported

Region: Regulatory Measure ID: 458214 Order Number: Not reported Regulatory Measure Type: Industrial Place ID: Not reported WDID: 8 33NEC000379 Program Type: Not reported Adoption Date Of Regulatory Measure: Not reported Effective Date Of Regulatory Measure: Not reported Expiration Date Of Regulatory Measure: Not reported Termination Date Of Regulatory Measure: Not reported Discharge Name: Not reported Discharge Address: Not reported Discharge City: Not reported Discharge State: Not reported Discharge Zip: Not reported 07/24/2015 Received Date: Processed Date: 08/17/2015 Status: Active

Status Date: Place Size:

08/17/2015

8.78

Direction Distance

EDR ID Number Elevation Site Database(s) **EPA ID Number**

FRAZEE PAINT (Continued)

1014387395

Place Size Unit: Acres

Darrell Schmittler Contact: Contact Title: Manager 951-571-3698 Contact Phone: Contact Phone Ext: Not reported

dschmittler@sherwin.com Contact Email: Operator Name: Sherwin Williams Operator Address: 14300 Graham Street Operator City: Moreno Valley Operator State: California Operator Zip: 92553

Operator Contact: Darrell Schmittler Operator Contact Title: Ops. Manager **Operator Contact Phone:** 951-571-3698 Operator Contact Phone Ext: Not reported

Operator Contact Email: dschmittler@sherwin.com

Operator Type: **Private Business** Developer: Not reported Developer Address: Not reported Developer City: Not reported Developer State: California Developer Zip: Not reported **Developer Contact:** Not reported **Developer Contact Title:** Not reported Not reported Constype Linear Utility Ind: Emergency Phone: Not reported Emergency Phone Ext: Not reported Constype Above Ground Ind: Not reported Constype Below Ground Ind: Not reported Constype Cable Line Ind: Not reported Constype Comm Line Ind: Not reported Constype Commertial Ind: Not reported Constype Electrical Line Ind: Not reported Constype Gas Line Ind: Not reported Constype Industrial Ind: Not reported Constype Other Description: Not reported Constype Other Ind: Not reported Constype Recons Ind: Not reported Constype Residential Ind: Not reported Constype Transport Ind: Not reported Constype Utility Description: Not reported Constype Utility Ind: Not reported Constype Water Sewer Ind: Not reported Not reported Dir Discharge Uswater Ind: Receiving Water Name: Not reported

20-SEP-16 Certification Date:

Primary Sic: 4225-General Warehousing and Storage

Darrell Schmittler

Operations Manager

Not reported Secondary Sic: Tertiary Sic: Not reported

CIWQS:

Certifier:

Certifier Title:

SHERWIN WILLIAMS Name: Address: 14300 GRAHAM ST

City, State, Zip: MORENO VALLEY, CA 92553

Direction Distance

EDR ID Number Elevation Site Database(s) **EPA ID Number**

FRAZEE PAINT (Continued) 1014387395

Agency: Sherwin Williams

Agency Address: 14300 Graham Street, Moreno Valley, CA 92553 Place/Project Type: Industrial - General Warehousing and Storage

SIC/NAICS: 4225 Region: 8 **INDSTW** Program: Regulatory Measure Status: Active

Regulatory Measure Type: Storm water industrial Order Number: 2014-0057-DWQ WDID: 8 33NEC000379 NPDES Number: CAS000001 Adoption Date: Not reported Effective Date: 08/17/2015 Termination Date: Not reported Not reported Expiration/Review Date: Not reported Design Flow: Major/Minor: Not reported Complexity: Not reported TTWQ: Not reported

Enforcement Actions within 5 years: 0 Violations within 5 years: 0

Latitude: 33.91268 Longitude: -117.25126

CERS:

Name: SHERWIN WILLIAMS Address: 14300 GRAHAM ST

City, State, Zip: MORENO VALLEY, CA 92553

Site ID: 542340 CERS ID: 837470

CERS Description: Industrial Facility Storm Water

Affiliation:

Affiliation Type Desc: Owner/Operator Sherwin Williams Entity Name: Entity Title: Operator

Affiliation Address: 14300 Graham Street Affiliation City: Moreno Valley

Affiliation State: CA

Affiliation Country: Not reported Affiliation Zip: 92553 Affiliation Phone: Not reported

FRAZEE INDUSTRIES, MORENO VALLEY Name:

Address: 14300 GRAHAM ST

City,State,Zip: MORENO VALLEY, CA 92553

Site ID: 117839 10487083 CERS ID:

CERS Description: Chemical Storage Facilities

Violations:

Site ID:

Site Name: Frazee Industries, Moreno Valley

Violation Date: 04-02-2014

Citation: HSC 6.95 Multiple - California Health and Safety Code, Chapter 6.95,

Section(s) Multiple

Business Plan Program - Administration/Documentation - General Violation Description:

Map ID MAP FINDINGS
Direction

Distance

Elevation Site Database(s) EPA ID Number

FRAZEE PAINT (Continued)

1014387395

EDR ID Number

Violation Notes: Returned to compliance on 04/28/2014. [LOCAL ORDINANCE VIOLATION 104A]

NFPA 704 sign(s) have been posted appropriately.

Violation Division: Riverside County Department of Env Health

Violation Program: HMRRP
Violation Source: CERS

Site ID: 117839

Site Name: Frazee Industries, Moreno Valley

Violation Date: 04-02-2014

Citation: HSC 6.95 Multiple - California Health and Safety Code, Chapter 6.95,

Section(s) Multiple

Violation Description: Business Plan Program - Administration/Documentation - General

Violation Notes: Returned to compliance on 04/28/2014.
Violation Division: Riverside County Department of Env Health

Violation Program: HMRRP Violation Source: CERS

Site ID: 117839

Site Name: Frazee Industries, Moreno Valley

Violation Date: 04-02-2014

Citation: HSC 6.11 25404.1 - California Health and Safety Code, Chapter 6.11,

Section(s) 25404.1

Violation Description: Failure to obtain and/or maintain an active hazardous waste generator

permit.

Violation Notes: Returned to compliance on 04/28/2014.
Violation Division: Riverside County Department of Env Health

Violation Program: HW
Violation Source: CERS

Site ID: 117839

Site Name: Frazee Industries, Moreno Valley

Violation Date: 04-02-2014

Citation: HSC 6.95 Multiple - California Health and Safety Code, Chapter 6.95,

Section(s) Multiple

Violation Description: Business Plan Program - Administration/Documentation - General

Violation Notes: Returned to compliance on 04/14/2014.
Violation Division: Riverside County Department of Env Health

Violation Program: HMRRP Violation Source: CERS

Evaluation:

Eval General Type: Compliance Evaluation Inspection

Eval Date: 04-02-2014 Violations Found: Yes

Eval Type: Routine done by local agency

Eval Notes: Frazee Industries, 14300 Graham St, Moreno Valley, CA

Eval Division: Riverside County Department of Env Health

Eval Program: HMRRP Eval Source: CERS

Eval General Type: Compliance Evaluation Inspection

Eval Date: 04-02-2014 Violations Found: Yes

Eval Type: Routine done by local agency

Eval Notes: Frazee Industries, 14300 Graham St, Moreno Valley, CA

Eval Division: Riverside County Department of Env Health

Eval Program: HW

Direction Distance

EDR ID Number Elevation Site Database(s) **EPA ID Number**

FRAZEE PAINT (Continued)

1014387395

Eval Source: CERS

Eval General Type: Compliance Evaluation Inspection

Eval Date: 04-10-2018

Violations Found: No

Eval Type: Routine done by local agency

Eval Notes: Not reported

Eval Division: Riverside County Department of Env Health

Eval Program: **HMRRP** Eval Source: **CERS**

Eval General Type: Compliance Evaluation Inspection

04-10-2018 Eval Date:

Violations Found: No

Eval Type: Routine done by local agency

Not reported **Eval Notes:**

Eval Division: Riverside County Department of Env Health

Eval Program: HW Eval Source: **CERS**

Enforcement Action:

Site ID: 117839

Site Name: Frazee Industries, Moreno Valley

Site Address: 14300 GRAHAM ST Site City: MORENO VALLEY

Site Zip: 92553 Enf Action Date: 04-02-2014

Enf Action Type: Notice of Violation (Unified Program)

Enf Action Description: Notice of Violation Issued by the Inspector at the Time of Inspection

Enf Action Notes: Not reported

Enf Action Division: Riverside County Department of Env Health

Enf Action Program: **HMRRP** Enf Action Source: **CERS**

117839 Site ID:

Site Name: Frazee Industries, Moreno Valley

14300 GRAHAM ST Site Address: MORENO VALLEY Site City:

Site Zip: 92553 Enf Action Date: 04-02-2014

Enf Action Type: Notice of Violation (Unified Program)

Enf Action Description: Notice of Violation Issued by the Inspector at the Time of Inspection

Enf Action Notes: Not reported

Enf Action Division: Riverside County Department of Env Health

Enf Action Program: HW **CERS** Enf Action Source:

Coordinates:

Site ID: 117839

Facility Name: Frazee Industries, Moreno Valley

Env Int Type Code: **HWG** Program ID: 10487083 Coord Name: Not reported

Ref Point Type Desc: Center of a facility or station.

33.912680 Latitude: Longitude: -117.251260

Distance Elevation

Site Database(s) EPA ID Number

FRAZEE PAINT (Continued)

1014387395

EDR ID Number

Affiliation:

Affiliation Type Desc: Identification Signer Entity Name: Haxhi Shala Entity Title: **EHS** Coordinator Affiliation Address: Not reported Affiliation City: Not reported Affiliation State: Not reported Affiliation Country: Not reported Affiliation Zip: Not reported Affiliation Phone: Not reported

Affiliation Type Desc: Legal Owner

Entity Name: The Sherwin-Williams Company

Entity Title: Not reported
Affiliation Address: 101 Prospect Ave. W

Affiliation City: Cleveland
Affiliation State: OH

Affiliation Country: United States
Affiliation Zip: 44115

Affiliation Phone: (858) 626-3466

Affiliation Type Desc: Operator

Entity Name: The Sherwin-Williams Company

Entity Title: Not reported
Affiliation Address: Not reported
Affiliation City: Not reported
Affiliation State: Not reported
Affiliation Country: Not reported
Affiliation Zip: Not reported
Affiliation Phone: (951) 571-3003

Affiliation Type Desc: Document Preparer

Entity Name: Haxhi Shala Entity Title: Not reported Affiliation Address: Not reported Affiliation City: Not reported Affiliation State: Not reported Affiliation Country: Not reported Not reported Affiliation Zip: Affiliation Phone: Not reported

Affiliation Type Desc: Facility Mailing Address
Entity Name: Mailing Address
Entity Title: Not reported
Affiliation Address: 14300 Graham St
Affiliation City: Moreno Valley

Affiliation State: CA

Affiliation Country: Not reported
Affiliation Zip: 92553
Affiliation Phone: Not reported

Affiliation Type Desc: Environmental Contact

Entity Name: Haxhi Shala
Entity Title: Not reported
Affiliation Address: 14300 Graham St
Affiliation City: Moreno Valley

Affiliation State: CA

Direction Distance

Elevation Site Database(s) EPA ID Number

FRAZEE PAINT (Continued) 1014387395

Affiliation Country: Not reported
Affiliation Zip: 92553
Affiliation Phone: Not reported

Affiliation Type Desc: Property Owner

Entity Name: The Sherwin-Williams Manufacturing Company

Entity Title: Not reported

Affiliation Address: 101 West Prospect Avenue

Affiliation City: Cleveland
Affiliation State: OH
Affiliation Country: United States
Affiliation Zip: 44115
Affiliation Phone: (216) 566-2000

Affiliation Type Desc: CUPA District

Entity Name: Riverside Cnty Env Health

Entity Title: Not reported

Affiliation Address: 4065 County Circle Drive, Room 104

Affiliation City: Riverside
Affiliation State: CA

Affiliation Country: Not reported
Affiliation Zip: 92503
Affiliation Phone: (951) 358-5055

Affiliation Type Desc: Parent Corporation

Entity Name: The Sherwin-Williams Company - Moreno Valley

Entity Title:

Affiliation Address:

Affiliation City:

Affiliation State:

Affiliation Country:

Affiliation Country:

Affiliation Zip:

Affiliation Phone:

Not reported

Not reported

Not reported

F36 CHASE AUTO TECH RCRA NonGen / NLR 1024836208

East 23615 ALESSANDRO BLVD STE B 1/8-1/4 MORENO VALLEY, CA 92553

0.237 mi.

1254 ft. Site 1 of 3 in cluster F
Relative: RCRA NonGen / NLR:

Higher Date form received by agency: 2012-10-26 00:00:00.0

Actual: CHASE AUTO TECH

1571 ft. Facility address: 23615 ALESSANDRO BLVD STE B

MORENO VALLEY, CA 92553-8807

EPA ID: CAL000379257

Contact: JESUS GOMEZ CASTELLANOS
Contact address: 23615 ALESSANDRO BLVD STE B

MORENO VALLEY, CA 92553

Contact country: Not reported Contact telephone: 951-653-6767

Contact email: CHASEAUTOTECH@LIVE.COM

EPA Region: 09

Classification: Non-Generator

Description: Handler: Non-Generators do not presently generate hazardous waste

CAL000379257

EDR ID Number

Direction Distance

Elevation Site Database(s) EPA ID Number

CHASE AUTO TECH (Continued)

1024836208

EDR ID Number

Owner/Operator Summary:

Owner/operator name: JESUS GOMEZ CASTELLANOS
Owner/operator address: 23615 ALESSANDRO BLVD STE B

MORENO VALLEY, CA 92553

Owner/operator country: Not reported Owner/operator telephone: 951-653-6767 Owner/operator email: Not reported Owner/operator fax: Not reported Owner/operator extension: Not reported Legal status: Other Owner/Operator Type: Operator Not reported Owner/Op start date: Owner/Op end date: Not reported

Owner/operator name: JESUS GOMEZ CASTELLANOS

Owner/operator address: 22807 KINROSS LN

MORENO VALLEY, CA 92557 Not reported

Owner/operator telephone: 951-653-6767 Owner/operator email: Not reported Owner/operator fax: Not reported Owner/operator extension: Not reported Legal status: Other Owner/Operator Type: Owner Owner/Op start date: Not reported Owner/Op end date: Not reported

Handler Activities Summary:

Owner/operator country:

U.S. importer of hazardous waste: No Mixed waste (haz. and radioactive): No Recycler of hazardous waste: No Transporter of hazardous waste: Yes Treater, storer or disposer of HW: No Underground injection activity: No On-site burner exemption: No Furnace exemption: No Used oil fuel burner: No Used oil processor: No User oil refiner: No Used oil fuel marketer to burner: No Used oil Specification marketer: No Used oil transfer facility: No Used oil transporter: Nο

Violation Status: No violations found

F37 CHASE AUTO TECH CERS HAZ WASTE S121018949
East 23615 ALESSANDRO BLVD STE B CERS N/A

1/8-1/4 MORENO VALLEY, CA 92553

0.237 mi.

Site 2 of 3 in cluster F Relative: CERS HAZ WASTE:

Higher Name: CHASE AUTO TECH

Actual:Address:23615 ALESSANDRO BLVD STE B1571 ft.City,State,Zip:MORENO VALLEY, CA 92553

 Site ID:
 104598

 CERS ID:
 10328614

Direction Distance

Elevation Site Database(s) EPA ID Number

CHASE AUTO TECH (Continued)

S121018949

EDR ID Number

CERS Description: Hazardous Waste Generator

Name: SPEEDY MOBILE LUBE

Address: 23615 ALESSANDRO BLVD STE C City,State,Zip: MORENO VALLEY, CA 92553

 Site ID:
 356032

 CERS ID:
 10639048

CERS Description: Hazardous Waste Generator

CERS:

Name: SPEEDY MOBILE LUBE

Address: 23615 ALESSANDRO BLVD STE C City, State, Zip: MORENO VALLEY, CA 92553

 Site ID:
 356032

 CERS ID:
 10639048

CERS Description: Chemical Storage Facilities

Violations:

Site ID: 356032

Site Name: Speedy Mobile lube

Violation Date: 08-10-2015

Citation: HSC 6.95 Multiple - California Health and Safety Code, Chapter 6.95,

Section(s) Multiple

Violation Description: Business Plan Program - Administration/Documentation - General

Violation Notes: Returned to compliance on 08/10/2015. [LOCAL ORDINANCE VIOLATION 100]

Facility has a current Environmental Health permit and is posted

appropriately.

Violation Division: Riverside County Department of Env Health

Violation Program: HMRRP
Violation Source: CERS

Site ID: 356032

Site Name: Speedy Mobile lube Violation Date: 08-10-2015

Citation: HSC 6.95 25508(a)(1) - California Health and Safety Code, Chapter

6.95, Section(s) 25508(a)(1)

Violation Description: Failure to complete and electronically submit hazardous material

inventory information for all reportable hazardous materials on site

at or above reportable quantities.

Violation Notes: Returned to compliance on 08/10/2015.

Violation Division: Riverside County Department of Env Health

Violation Program: HMRRP
Violation Source: CERS

Site ID: 356032

Site Name: Speedy Mobile lube

Violation Date: 08-10-2015

Citation: HSC 6.95 25508.2 - California Health and Safety Code, Chapter 6.95,

Section(s) 25508.2

Violation Description: Failure to annually review and electronically certify that the

business plan is complete, accurate, and up-to-date.

Violation Notes: Returned to compliance on 08/10/2015.
Violation Division: Riverside County Department of Env Health

Violation Program: HMRRP Violation Source: CERS

Site ID: 356032

Direction Distance

Elevation Site Database(s) EPA ID Number

CHASE AUTO TECH (Continued)

S121018949

EDR ID Number

Site Name: Speedy Mobile lube

Violation Date: 08-10-2015

Citation: HSC 6.95 25505.1 - California Health and Safety Code, Chapter 6.95,

Section(s) 25505.1

Violation Description: Failure to provide a copy of the business plan to the owner or the

owner's agent within five working days after receiving a request for a

copy from the owner or the owner's agent.

Returned to compliance on 08/10/2015

Violation Notes: Returned to compliance on 08/10/2015.
Violation Division: Riverside County Department of Env Health

Violation Program: HMRRP Violation Source: CERS

Site ID: 356032

Site Name: Speedy Mobile lube

Violation Date: 08-10-2015

Citation: HSC 6.95 Multiple - California Health and Safety Code, Chapter 6.95,

Section(s) Multiple

Violation Description: Business Plan Program - Administration/Documentation - General

Violation Notes: Returned to compliance on 08/10/2015. [LOCAL ORDINANCE VIOLATION 101C]

Approved HMBP accessible on site and available for review.

Violation Division: Riverside County Department of Env Health

Violation Program: HMRRP Violation Source: CERS

Site ID: 356032

Site Name: Speedy Mobile lube

Violation Date: 08-10-2015

Citation: HSC 6.95 25508(a)(1) - California Health and Safety Code, Chapter

6.95, Section(s) 25508(a)(1)

Violation Description: Failure to establish and electronically submit an adequate emergency

response plan and procedures for a release or threatened release of a

hazardous material.

Violation Notes: Returned to compliance on 08/10/2015.
Violation Division: Riverside County Department of Env Health

Violation Program: HMRRP Violation Source: CERS

Site ID: 356032

Site Name: Speedy Mobile lube

Violation Date: 08-10-2015

Citation: 19 CCR 6.95 25508(a)(1) - California Code of Regulations, Title 19,

Chapter 6.95, Section(s) 25508(a)(1)

Violation Description: Failure to complete and electronically submit the Business Activities

Page and/or Business Owner Operator Identification Page.

Violation Notes: Returned to compliance on 08/10/2015.
Violation Division: Riverside County Department of Env Health

Violation Program: HMRRP Violation Source: CERS

Site ID: 356032

Site Name: Speedy Mobile lube

Violation Date: 08-10-2015

Citation: HSC 6.95 25508(d) - California Health and Safety Code, Chapter 6.95,

Section(s) 25508(d)

Violation Description: Failure to complete and/or electronically submit a business plan when

storing/handling a hazardous material at or above reportable

quantities.

Direction Distance

Elevation Site Database(s) EPA ID Number

CHASE AUTO TECH (Continued)

S121018949

EDR ID Number

Violation Notes: Returned to compliance on 08/10/2015.
Violation Division: Riverside County Department of Env Health

Violation Program: HMRRP
Violation Source: CERS

Site ID: 356032

Site Name: Speedy Mobile lube Violation Date: 08-10-2015

Citation: HSC 6.95 25508(a)(1) - California Health and Safety Code, Chapter

6.95, Section(s) 25508(a)(1)

Violation Description: Failure to establish and electronically submit an adequate training

program in safety procedures in the event of a release or threatened

release of a hazardous material.

Violation Notes: Returned to compliance on 08/10/2015.
Violation Division: Riverside County Department of Env Health

Violation Program: HMRRP Violation Source: CERS

Site ID: 356032

Site Name: Speedy Mobile lube

Violation Date: 08-10-2015

Citation: HSC 6.95 25507 - California Health and Safety Code, Chapter 6.95,

Section(s) 25507

Violation Description: Failure to adequately establish and implement a business plan when

storing/handling a hazardous material at or above reportable

quantities.

Violation Notes: Returned to compliance on 08/10/2015.

Violation Division: Riverside County Department of Env Health

Violation Program: HMRRP
Violation Source: CERS

Site ID: 356032

Site Name: Speedy Mobile lube

Violation Date: 08-10-2015

Citation: HSC 6.11 25404.1 - California Health and Safety Code, Chapter 6.11,

Section(s) 25404.1

Violation Description: Failure to obtain and/or maintain an active hazardous waste generator

permit.

Violation Notes: Returned to compliance on 08/10/2015.

Violation Division: Riverside County Department of Env Health

Violation Program: HW
Violation Source: CERS

Site ID: 356032

Site Name: Speedy Mobile lube

Violation Date: 08-10-2015

Citation: HSC 6.95 25508(a)(1) - California Health and Safety Code, Chapter

6.95, Section(s) 25508(a)(1)

Violation Description: Failure to complete and electronically submit a site map with all

required content.

Violation Notes: Returned to compliance on 08/10/2015.
Violation Division: Riverside County Department of Env Health

Violation Program: HMRRP Violation Source: CERS

Evaluation:

Eval General Type: Compliance Evaluation Inspection

Direction Distance

Elevation Site Database(s) EPA ID Number

CHASE AUTO TECH (Continued)

S121018949

EDR ID Number

Eval Date: 08-10-2015 Violations Found: Yes

Eval Type: Routine done by local agency

Eval Notes: Put under permit

Eval Division: Riverside County Department of Env Health

Eval Program: HW Eval Source: CERS

Eval General Type: Compliance Evaluation Inspection

Eval Date: 08-10-2015 Violations Found: Yes

Eval Type: Routine done by local agency

Eval Notes: Speedy Mobile Lube 23615 Alessandro Blvd. Ste C Moreno Valley PLACED

UNDER PERMIT

Eval Division: Riverside County Department of Env Health

Eval Program: HMRRP Eval Source: CERS

Enforcement Action:

Site ID: 356032

Site Name: Speedy Mobile lube

Site Address: 23615 ALESSANDRO BLVD STE C

Site City: MORENO VALLEY

 Site Zip:
 92553

 Enf Action Date:
 08-10-2015

Enf Action Type: Notice of Violation (Unified Program)

Enf Action Description: Notice of Violation Issued by the Inspector at the Time of Inspection

Enf Action Notes: Not reported

Enf Action Division: Riverside County Department of Env Health

Enf Action Program: HMRRP Enf Action Source: CERS

Site ID: 356032

Site Name: Speedy Mobile lube

Site Address: 23615 ALESSANDRO BLVD STE C

Site City: MORENO VALLEY

 Site Zip:
 92553

 Enf Action Date:
 08-10-2015

Enf Action Type: Notice of Violation (Unified Program)

Enf Action Description: Notice of Violation Issued by the Inspector at the Time of Inspection

Enf Action Notes: Not reported

Enf Action Division: Riverside County Department of Env Health

Enf Action Program: HW
Enf Action Source: CERS

Affiliation:

Affiliation Type Desc: Operator Entity Name: Chidi Uzuakpunwa Entity Title: Not reported Affiliation Address: Not reported Affiliation City: Not reported Not reported Affiliation State: Affiliation Country: Not reported Affiliation Zip: Not reported Affiliation Phone: (951) 732-0095

Distance

Elevation Site Database(s) EPA ID Number

CHASE AUTO TECH (Continued)

S121018949

EDR ID Number

Affiliation Type Desc: Parent Corporation Speedy Mobile lube **Entity Name:** Entity Title: Not reported Affiliation Address: Not reported Affiliation City: Not reported Affiliation State: Not reported Affiliation Country: Not reported Affiliation Zip: Not reported Affiliation Phone: Not reported

Affiliation Type Desc: **Document Preparer** Entity Name: Chidi Uzuakpunwa Entity Title: Not reported Affiliation Address: Not reported Affiliation City: Not reported Not reported Affiliation State: Affiliation Country: Not reported Affiliation Zip: Not reported Affiliation Phone: Not reported

Affiliation Type Desc: Facility Mailing Address
Entity Name: Mailing Address
Entity Title: Not reported

Affiliation Address: 23615 ALESSANDRO BLVD SUITE C

Affiliation City: MORENO VALLEY

Affiliation State: CA

Affiliation Country: Not reported Affiliation Zip: 92553
Affiliation Phone: Not reported

Affiliation Type Desc: Legal Owner
Entity Name: Chidi Uzuakpunwa
Entity Title: Not reported

Affiliation Address: speedymobilelube@yahoo.com

Affiliation City: Moreno Valley

Affiliation State: CA

Affiliation Country: United States
Affiliation Zip: 92553

Affiliation Phone: (951) 732-0095

Affiliation Type Desc: CUPA District

Entity Name: Riverside Cnty Env Health

Entity Title: Not reported

Affiliation Address: 4065 County Circle Drive, Room 104

Affiliation City: Riverside
Affiliation State: CA

Affiliation Country: Not reported Affiliation Zip: 92503

Affiliation Phone: (951) 358-5055

Affiliation Type Desc: Environmental Contact Entity Name: Chidi Uzuakpunwa Entity Title: Not reported

Affiliation Address: 23615 ALESSANDRO BLVD SUITE C

Affiliation City: MORENO VALLEY

Affiliation State: CA

Affiliation Country: Not reported

Direction Distance

EDR ID Number Elevation Site Database(s) **EPA ID Number**

CHASE AUTO TECH (Continued)

Affiliation Zip: 92553 Affiliation Phone: Not reported

Affiliation Type Desc: Identification Signer **Entity Name:** Chidi Uzuakpunwa

Entity Title: owner Affiliation Address: Not reported Affiliation City: Not reported Affiliation State: Not reported Affiliation Country: Not reported Affiliation Zip: Not reported Affiliation Phone: Not reported

1024829515 F38 **SPEEDY MOBILE LUBE** RCRA NonGen / NLR CAL000362865

East 23615 ALESSANDRO BLVD STE B 1/8-1/4 **MORENO VALLEY, CA 92553**

0.237 mi.

1254 ft. Site 3 of 3 in cluster F Relative: RCRA NonGen / NLR:

Higher Date form received by agency: 2011-04-13 00:00:00.0 Facility name: SPEEDY MOBILE LUBE Actual:

Facility address: 23615 ALESSANDRO BLVD STE B 1571 ft.

MORENO VALLEY, CA 92553-8807

EPA ID: CAL000362865

Mailing address: 23615 ALESSANDRO BLVD STE C

MORENO VALLEY, CA 92553-0000

Contact: CHIDI UZUAKPUNWA

Contact address: 23615 ALESSANDRO BLVD STE C

MORENO VALLEY, CA 92553

Contact country: Not reported Contact telephone: 951-653-2500

Contact email: SPEEDYMOBILELUBE@YAHOO.COM

EPA Region: 09

Classification: Non-Generator

Description: Handler: Non-Generators do not presently generate hazardous waste

Owner/Operator Summary:

CHIDI UZUAKPUNWA Owner/operator name:

Owner/operator address: 23615 ALESSANDRO BLVD STE C

MORENO VALLEY, CA 92553

Owner/operator country: Not reported Owner/operator telephone: 951-653-2500 Owner/operator email: Not reported Owner/operator fax: Not reported Owner/operator extension: Not reported Other Legal status: Owner/Operator Type: Owner Owner/Op start date: Not reported Owner/Op end date: Not reported

Owner/operator name: CHIDI UZUAKPUNWA

Owner/operator address: 23615 ALESSANDRO BLVD STE C

MORENO VALLEY, CA 92553

Owner/operator country: Not reported Owner/operator telephone: 951-653-2500 S121018949

Direction Distance

Elevation Site Database(s) **EPA ID Number**

SPEEDY MOBILE LUBE (Continued)

1024829515

EDR ID Number

Owner/operator email: Not reported Owner/operator fax: Not reported Owner/operator extension: Not reported Legal status: Other Owner/Operator Type: Operator Owner/Op start date: Not reported Owner/Op end date: Not reported

Handler Activities Summary:

U.S. importer of hazardous waste: No Mixed waste (haz. and radioactive): No Recycler of hazardous waste: Nο Transporter of hazardous waste: Yes Treater, storer or disposer of HW: No Underground injection activity: No On-site burner exemption: No Furnace exemption: No Used oil fuel burner: No Used oil processor: No User oil refiner: No Used oil fuel marketer to burner: Nο Used oil Specification marketer: No Used oil transfer facility: No Used oil transporter: No

Violation Status: No violations found

39

WNW 1/8-1/4 0.244 mi. 1289 ft.

1571 ft.

SOUTHERN AUTO SUPPLY 22886 ALESSANDRO BLVD MORENO VLY, CA 92553

Relative: RCRA-SQG:

Higher Actual:

Date form received by agency: 2000-06-20 00:00:00.0 SOUTHERN AUTO SUPPLY Facility name: Facility address: 22886 ALESSANDRO BLVD

MORENO VLY, CA 92553

EPA ID: CAR000075945 Mailing address: 351 E PENNSYLVANIA AVE

ESCONDIDO, CA 92025

Contact: DONNA LABBE

22886 ALESSANDRO BLVD Contact address:

MORENO VLY, CA 92553

Contact country: US

Contact telephone: 909-697-6678 Contact email: Not reported

EPA Region: 09

Classification: Small Small Quantity Generator

Description: Handler: generates more than 100 and less than 1000 kg of hazardous waste during any calendar month and accumulates less than 6000 kg of

hazardous waste at any time; or generates 100 kg or less of hazardous waste during any calendar month, and accumulates more than 1000 kg of

hazardous waste at any time

Owner/Operator Summary:

AUTO PARTS WHOLESALE Owner/operator name:

Owner/operator address: P O BOX 3289 RCRA-SQG

1004675685

CAR000075945

Direction Distance

EDR ID Number Elevation Site Database(s) **EPA ID Number**

SOUTHERN AUTO SUPPLY (Continued)

1004675685

BAKERSFIELD, CA 93304

Owner/operator country: Not reported Owner/operator telephone: 800-524-1149 Owner/operator email: Not reported Owner/operator fax: Not reported Not reported Owner/operator extension: Private Legal status: Owner/Operator Type: Owner Owner/Op start date: Not reported Owner/Op end date: Not reported

Handler Activities Summary:

U.S. importer of hazardous waste: No Mixed waste (haz. and radioactive): No Recycler of hazardous waste: No Transporter of hazardous waste: No Treater, storer or disposer of HW: No Underground injection activity: No On-site burner exemption: No Furnace exemption: No Used oil fuel burner: Nο Used oil processor: No User oil refiner: No Used oil fuel marketer to burner: No Used oil Specification marketer: No Used oil transfer facility: No Used oil transporter: No

Hazardous Waste Summary:

Waste code: D039

Waste name: **TETRACHLOROETHYLENE**

Violation Status: No violations found

40 **CIRCLE K (FORMER)** West 22790 ALESSANDRO BLVD 1/4-1/2 **MORENO VALLEY, CA 92553**

SWEEPS UST N/A **CA FID UST HIST CORTESE CERS**

LUST

S101619611

Relative: LUST REG 8: Higher Name:

0.342 mi.

1807 ft.

CIRCLE K (FORMER) Address: 22790 ALESSANDRO BLVD Actual: MORENO VALLEY City: 1570 ft.

Region: 8

Riverside County:

Regional Board: Santa Ana Region Facility Status: Case Closed Case Number: 083301110T Local Case Num: 911020 Case Type: Soil only Substance: Gasoline Qty Leaked: Not reported Abate Method: Not reported **VULTEE** Cross Street: Enf Type: CLOS Funding: Not reported

Direction Distance

EDR ID Number Elevation Site Database(s) **EPA ID Number**

CIRCLE K (FORMER) (Continued)

S101619611

How Discovered: Tank Closure Not reported How Stopped: Leak Cause: UNK Leak Source: UNK

T0606500109 Global ID: How Stopped Date: 10/26/1992 Enter Date: 1/6/1993 Date Confirmation of Leak Began: 11/4/1992 Date Preliminary Assessment Began: 7/13/1993 Discover Date: 10/26/1992 **Enforcement Date:** Not reported 9/10/1998 Close Date: Date Prelim Assessment Workplan Submitted: 11/4/1992 Date Pollution Characterization Began: 10/31/1994 Date Remediation Plan Submitted: 3/7/1995 Date Remedial Action Underway: 2/9/1996 Date Post Remedial Action Monitoring: Not reported Enter Date: 1/6/1993 **GW Qualifies:** Not reported Soil Qualifies: Not reported Operator: Not reported Facility Contact: Not reported Interim: Not reported Oversite Program: LUST 33.9171412 Latitude: Longitude: -117.2651675 MTBE Date: Not reported Max MTBE GW: Not reported

MTBE Concentration: 0

Max MTBE Soil: Not reported

MTBE Fuel:

MTBE Tested: Site NOT Tested for MTBE.Includes Unknown and Not Analyzed.

MTBE Class: CAB Staff: Staff Initials: UNK Local Agency Lead Agency: Local Agency: 33000L

Hydr Basin #: SAN JACINTO (8-5) Beneficial: Not reported Priority: Not reported Cleanup Fund Id: Not reported

Work Suspended: Not reported

Summary: Not reported

LUST:

CIRCLE K (FORMER) Name: Address: 22790 ALESSANDRO BLVD City,State,Zip: MORENO VALLEY, CA 92553 RIVERSIDE COUNTY LOP Lead Agency:

Case Type: **LUST Cleanup Site**

Geo Track: http://geotracker.waterboards.ca.gov/profile_report.asp?global_id=T0606500109

T0606500109 Global Id: 33.9174245000084 Latitude: Longitude: -117.264727617722 Status: Completed - Case Closed

Status Date: 09/10/1998 Case Worker: RIV

Direction Distance

Elevation Site Database(s) **EPA ID Number**

CIRCLE K (FORMER) (Continued)

S101619611

EDR ID Number

RB Case Number: 083301110T

Local Agency: RIVERSIDE COUNTY LOP File Location: Local Agency Warehouse

Local Case Number: 921020 Potential Media Affect: Soil Potential Contaminants of Concern: Gasoline Not reported Site History:

LUST:

Global Id: T0606500109

Contact Type: Regional Board Caseworker

CARL BERNHARDT Contact Name:

Organization Name: SANTA ANA RWQCB (REGION 8) Address: 3737 MAIN STREET, SUITE 500

City: **RIVERSIDE**

Email: carl.bernhardt@waterboards.ca.gov

Phone Number: 9517824495

Global Id: T0606500109

Contact Type: Local Agency Caseworker Contact Name: Riverside County LOP Organization Name: RIVERSIDE COUNTY LOP 3880 LEMON ST SUITE 200 Address:

City: **RIVERSIDE** Not reported Email: 9519558980 Phone Number:

LUST:

T0606500109 Global Id: Action Type: Other 10/26/1992 Date: Action: Leak Stopped

Global Id: T0606500109 Action Type: Other 11/04/1992 Date: Action: Leak Reported

T0606500109 Global Id: Action Type: **ENFORCEMENT** Date: 03/25/2009

Action: Closure/No Further Action Letter - #Site Closure

Global Id: T0606500109 **ENFORCEMENT** Action Type:

Date: 03/24/2009

Action: File review - #RCDEH Upload Site File 5/15/2015

Global Id: T0606500109 Action Type: **ENFORCEMENT** Date: 09/10/1998

Action: Closure/No Further Action Letter

Global Id: T0606500109 Action Type: Other Date: 10/26/1992 Action: Leak Discovery Map ID MAP FINDINGS

Direction Distance Elevation

evation Site Database(s) EPA ID Number

CIRCLE K (FORMER) (Continued)

S101619611

EDR ID Number

LUST:

Global Id: T0606500109

Status: Open - Case Begin Date

Status Date: 10/26/1992

Global Id: T0606500109

Status: Open - Site Assessment

Status Date: 11/04/1992

Global Id: T0606500109

Status: Open - Site Assessment

Status Date: 07/13/1993

Global Id: T0606500109

Status: Open - Site Assessment

Status Date: 10/31/1994

Global Id: T0606500109
Status: Open - Remediation

Status Date: 03/07/1995

Global Id: T0606500109
Status: Open - Remediation

Status Date: 02/09/1996

Global Id: T0606500109

Status: Completed - Case Closed

Status Date: 09/10/1998

RIVERSIDE CO. LUST:

Name: FORMER CIRCLE K
Address: 22790 ALESSANDRO BLVD
City,State,Zip: MORENO VALLEY, CA

Region: RIVERSIDE Facility ID: 921020 Employee: Boltinghous-LOP

Site Closed: Yes
Case Type: Soil only

Facility Status: closed/action completed
Casetype Decode: Soil only is impacted
Fstatus Decode: Closed/Action completed

SWEEPS UST:

Name: CIRCLE K #300

Address: 22790 ALESSANDRO BLVD

City: MORENO VALLEY

Status: Active Comp Number: 13650 Number: 1

 Board Of Equalization:
 44-017983

 Referral Date:
 10-28-92

 Action Date:
 10-28-92

 Created Date:
 02-29-88

 Owner Tank Id:
 000035

SWRCB Tank Id: 33-000-013650-000001

Direction Distance

EDR ID Number Elevation Site Database(s) **EPA ID Number**

CIRCLE K (FORMER) (Continued)

S101619611

Tank Status: 9940 Capacity: Active Date: 10-28-92 Tank Use: M.V. FUEL STG: Ρ

LEADED Content: Number Of Tanks: 2

Name: CIRCLE K #300

Address: 22790 ALESSANDRO BLVD

MORENO VALLEY City:

Status: Active 13650 Comp Number: Number:

Board Of Equalization: 44-017983 Referral Date: 10-28-92 Action Date: 10-28-92 02-29-88 Created Date: Owner Tank Id: 000035

33-000-013650-000002 SWRCB Tank Id:

Tank Status: Α 9940 Capacity: Active Date: 10-28-92 Tank Use: M.V. FUEL STG:

Content: **REG UNLEADED**

Number Of Tanks: Not reported

CA FID UST:

33000356 Facility ID: Regulated By: UTNKA Regulated ID: 00013650 Cortese Code: Not reported SIC Code: Not reported Facility Phone: 7146534289 Mail To: Not reported Mailing Address: P O BOX 52084 Mailing Address 2: Not reported

MORENO VALLEY 92388 Mailing City, St, Zip:

Not reported Contact: Contact Phone: Not reported **DUNs Number:** Not reported NPDES Number: Not reported Not reported EPA ID: Comments: Not reported Active Status:

HIST CORTESE:

edr_fname: CIRCLE K (FORMER)

edr fadd1: 22790

City,State,Zip: MORENO VALLEY, CA 92553

CORTESE Region: Facility County Code: 33 LTNKA Reg By: Reg Id: 083301110T Map ID MAP FINDINGS

Direction Distance

Elevation Site Database(s) EPA ID Number

CIRCLE K (FORMER) (Continued)

S101619611

EDR ID Number

CERS:

Name:CIRCLE K (FORMER)Address:22790 ALESSANDRO BLVDCity,State,Zip:MORENO VALLEY, CA 92553

 Site ID:
 226422

 CERS ID:
 T0606500109

CERS Description: Leaking Underground Storage Tank Cleanup Site

Affiliation:

Affiliation Type Desc: Regional Board Caseworker

Entity Name: CARL BERNHARDT - SANTA ANA RWQCB (REGION 8)

Entity Title: Not reported

Affiliation Address: 3737 MAIN STREET, SUITE 500

Affiliation City: RIVERSIDE

Affiliation State: CA

Affiliation Country: Not reported
Affiliation Zip: Not reported
Affiliation Phone: 9517824495

Affiliation Type Desc: Local Agency Caseworker

Entity Name: Riverside County LOP - RIVERSIDE COUNTY LOP

Entity Title: Not reported

Affiliation Address: 3880 LEMON ST SUITE 200

Affiliation City: RIVERSIDE

Affiliation State: CA

Affiliation Country: Not reported Affiliation Zip: Not reported Affiliation Phone: 9519558980

41 ALPER CLEANERS WSW 14420 ELSWORTH ST., SUITE 114

1/2-1 MORENO VALLEY, CA 92553

0.696 mi. 3677 ft.

Relative: ENVIROSTOR:

Lower Name: ALPER CLEANERS

Actual: Address: 14420 ELSWORTH ST., SUITE 114
1553 ft. City,State,Zip: MORENO VALLEY, CA 92553

Facility ID: 33720002

Status: Refer: 1248 Local Agency

Status Date: 06/07/2004
Site Code: Not reported
Site Type: Evaluation
Site Type Detailed: Evaluation

Acres: 0 NPL: NO

Regulatory Agencies: RIVERSIDE COUNTY Lead Agency: RIVERSIDE COUNTY

Program Manager: Not reported

Supervisor: Referred - Not Assigned Division Branch: Cleanup Cypress

Assembly: 61 Senate: 31

Special Program: Not reported

Restricted Use: NO

Site Mgmt Req: NONE SPECIFIED

ENVIROSTOR

S106797644

N/A

Direction Distance

EDR ID Number Elevation Site Database(s) **EPA ID Number**

ALPER CLEANERS (Continued)

S106797644

Funding: Not Applicable 33.91112 Latitude: Longitude: -117.2692

APN: 297140026, 297150012 Past Use: NONE SPECIFIED Potential COC: NONE SPECIFIED Confirmed COC: NONE SPECIFIED Potential Description: NONE SPECIFIED Alias Name: 297140026 Alias Type: APN Alias Name: 297150012 Alias Type: APN Alias Name: 33720002

Alias Type: **Envirostor ID Number**

Completed Info:

Completed Area Name: Not reported Completed Sub Area Name: Not reported Completed Document Type: Not reported Completed Date: Not reported Comments: Not reported

Future Area Name: Not reported Future Sub Area Name: Not reported Future Document Type: Not reported Future Due Date: Not reported Schedule Area Name: Not reported Not reported Schedule Sub Area Name: Schedule Document Type: Not reported Schedule Due Date: Not reported Schedule Revised Date: Not reported

42 **TOWNGATE ELEMENTARY SCHOOL** NW **ELSWORTH STREET/DRACAEA AVENUE** 1/2-1 **MORENO VALLEY, CA 92553**

0.994 mi. 5248 ft.

ENVIROSTOR: Relative:

Higher Name: TOWNGATE ELEMENTARY SCHOOL ELSWORTH STREET/DRACAEA AVENUE Address: Actual: 1572 ft. City,State,Zip: MORENO VALLEY, CA 92553

> Facility ID: 33650012

Status: No Action Required

09/20/2002 Status Date: Site Code: 404379

Site Type: School Investigation

Site Type Detailed: School Acres: 8 NPL: NO Regulatory Agencies: **SMBRP SMBRP** Lead Agency: Program Manager: Not reported Supervisor: Shahir Haddad

Division Branch: Southern California Schools & Brownfields Outreach

Assembly: 61 Senate: 31

Special Program: Not reported **ENVIROSTOR**

SCH

S118756735

N/A

Direction Distance

EDR ID Number Elevation Site Database(s) **EPA ID Number**

TOWNGATE ELEMENTARY SCHOOL (Continued)

S118756735

Restricted Use: NO

NONE SPECIFIED Site Mgmt Req: Funding: School District Latitude: 33.9283 Longitude: -117.2698

APN: NONE SPECIFIED

Past Use: NONE

Potential COC: NONE SPECIFIED No Contaminants found

Confirmed COC: NONE SPECIFIED

Potential Description: NMA

MORENO VALLEY USD-TOWNGATE ELEM SCHOOL Alias Name:

Alias Type: Alternate Name

TOWNGATE ELEMENTARY SCHOOL Alias Name:

Alias Type: Alternate Name

Alias Name: 404379

Alias Type: Project Code (Site Code)

Alias Name: 33650012

Envirostor ID Number Alias Type:

Completed Info:

PROJECT WIDE Completed Area Name: Completed Sub Area Name: Not reported Completed Document Type: Phase 1 Completed Date: 09/20/2002 Comments: Not reported

Completed Area Name: **PROJECT WIDE** Completed Sub Area Name: Not reported

Completed Document Type: Cost Recovery Closeout Memo

Completed Date: 11/25/2002 Comments: Not reported

Future Area Name: Not reported Future Sub Area Name: Not reported Future Document Type: Not reported Not reported Future Due Date: Not reported Schedule Area Name: Schedule Sub Area Name: Not reported Schedule Document Type: Not reported Not reported Schedule Due Date: Schedule Revised Date: Not reported

SCH:

TOWNGATE ELEMENTARY SCHOOL Name: ELSWORTH STREET/DRACAEA AVENUE Address:

City, State, Zip: MORENO VALLEY, CA 92553

Facility ID: 33650012

Site Type: School Investigation

Site Type Detail: School

Site Mgmt. Req.: NONE SPECIFIED

Acres: National Priorities List: NO Cleanup Oversight Agencies: **SMBRP** Lead Agency: **SMBRP**

Lead Agency Description: DTSC - Site Cleanup Program

Project Manager: Not reported Map ID MAP FINDINGS

Direction Distance

Elevation Site Database(s) EPA ID Number

TOWNGATE ELEMENTARY SCHOOL (Continued)

S118756735

EDR ID Number

Supervisor: Shahir Haddad

Division Branch: Southern California Schools & Brownfields Outreach

 Site Code:
 404379

 Assembly:
 61

 Senate:
 31

Special Program Status: Not reported Status: No Action Required

Status Date: 09/20/2002 Restricted Use: NO

Funding: School District
Latitude: 33.9283
Longitude: -117.2698

APN: NONE SPECIFIED

Past Use: NONE

Potential COC: NONE SPECIFIED, No Contaminants found

Confirmed COC: NONE SPECIFIED

Potential Description: NMA

Alias Name: MORENO VALLEY USD-TOWNGATE ELEM SCHOOL

Alias Type: Alternate Name

Alias Name: TOWNGATE ELEMENTARY SCHOOL

Alias Type: Alternate Name

Alias Name: 404379

Alias Type: Project Code (Site Code)

Alias Name: 33650012

Alias Type: Envirostor ID Number

Completed Info:

Completed Area Name: PROJECT WIDE
Completed Sub Area Name: Not reported
Completed Document Type: Phase 1
Completed Date: 09/20/2002
Comments: Not reported

Completed Area Name: PROJECT WIDE Completed Sub Area Name: Not reported

Completed Document Type: Cost Recovery Closeout Memo

Completed Date: 11/25/2002 Comments: Not reported

Not reported Future Area Name: Not reported Future Sub Area Name: Not reported Future Document Type: Future Due Date: Not reported Schedule Area Name: Not reported Schedule Sub Area Name: Not reported Schedule Document Type: Not reported Schedule Due Date: Not reported Schedule Revised Date: Not reported Count: 4 records. ORPHAN SUMMARY

City	EDR ID	Site Name	Site Address	<u>z</u>	ip	Database(s)	
MORENO VALLEY	S124442407	HARBOR FREIGHT TOOLS, BRODIAEA WAR	23450 BRODIAEA AVE	9:	2553	CERS HAZ WASTE, CERS	
MORENO VALLEY	S108985918	U.S. AIR FORCE - MARCH AFB (FORMER	N/A GRAHAM			CPS-SLIC	
RIVERSIDE	S108985920	RIVERSIDE PLUME	N/A RIVERSIDE II BASIN			CPS-SLIC	
RIVERSIDE	S104970783	UCR - PARKING LOT 6	UNIVERSITY OF CALIF. RIVERSIDE			LUST	

To maintain currency of the following federal and state databases, EDR contacts the appropriate governmental agency on a monthly or quarterly basis, as required.

Number of Days to Update: Provides confirmation that EDR is reporting records that have been updated within 90 days from the date the government agency made the information available to the public.

STANDARD ENVIRONMENTAL RECORDS

Federal NPL site list

NPL: National Priority List

National Priorities List (Superfund). The NPL is a subset of CERCLIS and identifies over 1,200 sites for priority cleanup under the Superfund Program. NPL sites may encompass relatively large areas. As such, EDR provides polygon coverage for over 1,000 NPL site boundaries produced by EPA's Environmental Photographic Interpretation Center (EPIC) and regional EPA offices.

Date of Government Version: 10/25/2019 Source: EPA
Date Data Arrived at EDR: 11/07/2019 Telephone: N/A

Date Made Active in Reports: 11/20/2019 Last EDR Contact: 11/07/2019

Number of Days to Update: 13 Next Scheduled EDR Contact: 01/13/2020
Data Release Frequency: Quarterly

NPL Site Boundaries

Sources

EPA's Environmental Photographic Interpretation Center (EPIC)

Telephone: 202-564-7333

EPA Region 1 EPA Region 6

Telephone 617-918-1143 Telephone: 214-655-6659

EPA Region 3 EPA Region 7

Telephone 215-814-5418 Telephone: 913-551-7247

EPA Region 4 EPA Region 8

Telephone 404-562-8033 Telephone: 303-312-6774

EPA Region 5 EPA Region 9

Telephone 312-886-6686 Telephone: 415-947-4246

EPA Region 10

Telephone 206-553-8665

Proposed NPL: Proposed National Priority List Sites

A site that has been proposed for listing on the National Priorities List through the issuance of a proposed rule in the Federal Register. EPA then accepts public comments on the site, responds to the comments, and places on the NPL those sites that continue to meet the requirements for listing.

Date of Government Version: 10/25/2019 Source: EPA
Date Data Arrived at EDR: 11/07/2019 Telephone: N/A

Date Made Active in Reports: 11/20/2019

Number of Days to Update: 13

Last EDR Contact: 11/07/2019

Next Scheduled EDR Contact:

Next Scheduled EDR Contact: 01/13/2020 Data Release Frequency: Quarterly

NPL LIENS: Federal Superfund Liens

Federal Superfund Liens. Under the authority granted the USEPA by CERCLA of 1980, the USEPA has the authority to file liens against real property in order to recover remedial action expenditures or when the property owner received notification of potential liability. USEPA compiles a listing of filed notices of Superfund Liens.

Date of Government Version: 10/15/1991 Date Data Arrived at EDR: 02/02/1994 Date Made Active in Reports: 03/30/1994

Number of Days to Update: 56

Source: EPA

Telephone: 202-564-4267 Last EDR Contact: 08/15/2011

Next Scheduled EDR Contact: 11/28/2011 Data Release Frequency: No Update Planned

Federal Delisted NPL site list

Delisted NPL: National Priority List Deletions

The National Oil and Hazardous Substances Pollution Contingency Plan (NCP) establishes the criteria that the EPA uses to delete sites from the NPL. In accordance with 40 CFR 300.425.(e), sites may be deleted from the NPL where no further response is appropriate.

Date of Government Version: 10/25/2019 Date Data Arrived at EDR: 11/07/2019 Date Made Active in Reports: 11/20/2019

Number of Days to Update: 13

Source: EPA Telephone: N/A

Last EDR Contact: 11/07/2019

Next Scheduled EDR Contact: 01/13/2020 Data Release Frequency: Quarterly

Federal CERCLIS list

FEDERAL FACILITY: Federal Facility Site Information listing

A listing of National Priority List (NPL) and Base Realignment and Closure (BRAC) sites found in the Comprehensive Environmental Response, Compensation and Liability Information System (CERCLIS) Database where EPA Federal Facilities Restoration and Reuse Office is involved in cleanup activities.

Date of Government Version: 04/03/2019 Date Data Arrived at EDR: 04/05/2019 Date Made Active in Reports: 05/14/2019

Number of Days to Update: 39

Source: Environmental Protection Agency Telephone: 703-603-8704

Last EDR Contact: 10/04/2019

Next Scheduled EDR Contact: 01/13/2020 Data Release Frequency: Varies

SEMS: Superfund Enterprise Management System

SEMS (Superfund Enterprise Management System) tracks hazardous waste sites, potentially hazardous waste sites, and remedial activities performed in support of EPA's Superfund Program across the United States. The list was formerly know as CERCLIS, renamed to SEMS by the EPA in 2015. The list contains data on potentially hazardous waste sites that have been reported to the USEPA by states, municipalities, private companies and private persons, pursuant to Section 103 of the Comprehensive Environmental Response, Compensation, and Liability Act (CERCLA). This dataset also contains sites which are either proposed to or on the National Priorities List (NPL) and the sites which are in the screening and assessment phase for possible inclusion on the NPL.

Date of Government Version: 10/25/2019 Date Data Arrived at EDR: 11/07/2019 Date Made Active in Reports: 11/21/2019

Number of Days to Update: 14

Source: EPA Telephone: 800-424-9346

Last EDR Contact: 11/07/2019

Next Scheduled EDR Contact: 01/27/2020 Data Release Frequency: Quarterly

Federal CERCLIS NFRAP site list

SEMS-ARCHIVE: Superfund Enterprise Management System Archive

SEMS-ARCHIVE (Superfund Enterprise Management System Archive) tracks sites that have no further interest under the Federal Superfund Program based on available information. The list was formerly known as the CERCLIS-NFRAP, renamed to SEMS ARCHIVE by the EPA in 2015. EPA may perform a minimal level of assessment work at a site while it is archived if site conditions change and/or new information becomes available. Archived sites have been removed and archived from the inventory of SEMS sites. Archived status indicates that, to the best of EPA's knowledge, assessment at a site has been completed and that EPA has determined no further steps will be taken to list the site on the National Priorities List (NPL), unless information indicates this decision was not appropriate or other considerations require a recommendation for listing at a later time. The decision does not necessarily mean that there is no hazard associated with a given site; it only means that based upon available information, the location is not judged to be potential NPL site.

Date of Government Version: 10/25/2019 Date Data Arrived at EDR: 11/07/2019 Date Made Active in Reports: 11/21/2019

Number of Days to Update: 14

Source: EPA

Telephone: 800-424-9346 Last EDR Contact: 11/07/2019

Next Scheduled EDR Contact: 01/27/2020 Data Release Frequency: Quarterly

Federal RCRA CORRACTS facilities list

CORRACTS: Corrective Action Report

CORRACTS identifies hazardous waste handlers with RCRA corrective action activity.

Date of Government Version: 06/24/2019 Date Data Arrived at EDR: 06/26/2019 Date Made Active in Reports: 10/17/2019

Number of Days to Update: 113

Source: EPA

Telephone: 800-424-9346 Last EDR Contact: 10/28/2019

Next Scheduled EDR Contact: 01/06/2020 Data Release Frequency: Quarterly

Federal RCRA non-CORRACTS TSD facilities list

RCRA-TSDF: RCRA - Treatment, Storage and Disposal

RCRAInfo is EPA's comprehensive information system, providing access to data supporting the Resource Conservation and Recovery Act (RCRA) of 1976 and the Hazardous and Solid Waste Amendments (HSWA) of 1984. The database includes selective information on sites which generate, transport, store, treat and/or dispose of hazardous waste as defined by the Resource Conservation and Recovery Act (RCRA). Transporters are individuals or entities that move hazardous waste from the generator offsite to a facility that can recycle, treat, store, or dispose of the waste. TSDFs treat, store, or dispose of the waste.

Date of Government Version: 06/24/2019 Date Data Arrived at EDR: 06/26/2019 Date Made Active in Reports: 10/17/2019

Number of Days to Update: 113

Source: Environmental Protection Agency

Telephone: (415) 495-8895 Last EDR Contact: 10/28/2019

Next Scheduled EDR Contact: 01/06/2020 Data Release Frequency: Quarterly

Federal RCRA generators list

RCRA-LQG: RCRA - Large Quantity Generators

RCRAInfo is EPA's comprehensive information system, providing access to data supporting the Resource Conservation and Recovery Act (RCRA) of 1976 and the Hazardous and Solid Waste Amendments (HSWA) of 1984. The database includes selective information on sites which generate, transport, store, treat and/or dispose of hazardous waste as defined by the Resource Conservation and Recovery Act (RCRA). Large quantity generators (LQGs) generate over 1,000 kilograms (kg) of hazardous waste, or over 1 kg of acutely hazardous waste per month.

Date of Government Version: 06/24/2019
Date Data Arrived at EDR: 06/26/2019
Date Made Active in Reports: 10/17/2019

Number of Days to Update: 113

Source: Environmental Protection Agency

Telephone: (415) 495-8895 Last EDR Contact: 10/28/2019

Next Scheduled EDR Contact: 01/06/2020 Data Release Frequency: Quarterly

RCRA-SQG: RCRA - Small Quantity Generators

RCRAInfo is EPA's comprehensive information system, providing access to data supporting the Resource Conservation and Recovery Act (RCRA) of 1976 and the Hazardous and Solid Waste Amendments (HSWA) of 1984. The database includes selective information on sites which generate, transport, store, treat and/or dispose of hazardous waste as defined by the Resource Conservation and Recovery Act (RCRA). Small quantity generators (SQGs) generate between 100 kg and 1,000 kg of hazardous waste per month.

Date of Government Version: 06/24/2019 Date Data Arrived at EDR: 06/26/2019 Date Made Active in Reports: 10/17/2019

Number of Days to Update: 113

Source: Environmental Protection Agency

Telephone: (415) 495-8895 Last EDR Contact: 10/28/2019

Next Scheduled EDR Contact: 01/06/2020 Data Release Frequency: Quarterly

RCRA-VSQG: RCRA - Very Small Quantity Generators (Formerly Conditionally Exempt Small Quantity Generators)
RCRAInfo is EPA's comprehensive information system, providing access to data supporting the Resource Conservation
and Recovery Act (RCRA) of 1976 and the Hazardous and Solid Waste Amendments (HSWA) of 1984. The database
includes selective information on sites which generate, transport, store, treat and/or dispose of hazardous waste
as defined by the Resource Conservation and Recovery Act (RCRA). Very small quantity generators (VSQGs) generate
less than 100 kg of hazardous waste, or less than 1 kg of acutely hazardous waste per month.

Date of Government Version: 06/24/2019 Date Data Arrived at EDR: 06/26/2019 Date Made Active in Reports: 10/17/2019

Number of Days to Update: 113

Source: Environmental Protection Agency

Telephone: (415) 495-8895 Last EDR Contact: 10/28/2019

Next Scheduled EDR Contact: 01/06/2020 Data Release Frequency: Quarterly

Federal institutional controls / engineering controls registries

LUCIS: Land Use Control Information System

LUCIS contains records of land use control information pertaining to the former Navy Base Realignment and Closure properties.

Date of Government Version: 08/13/2019 Date Data Arrived at EDR: 08/20/2019 Date Made Active in Reports: 08/26/2019

Number of Days to Update: 6

Source: Department of the Navy Telephone: 843-820-7326 Last EDR Contact: 11/07/2019

Next Scheduled EDR Contact: 02/24/2020 Data Release Frequency: Varies

US ENG CONTROLS: Engineering Controls Sites List

A listing of sites with engineering controls in place. Engineering controls include various forms of caps, building foundations, liners, and treatment methods to create pathway elimination for regulated substances to enter environmental media or effect human health.

Date of Government Version: 08/19/2019 Date Data Arrived at EDR: 08/20/2019 Date Made Active in Reports: 08/26/2019

Number of Days to Update: 6

Source: Environmental Protection Agency

Telephone: 703-603-0695 Last EDR Contact: 11/22/2019

Next Scheduled EDR Contact: 03/09/2020 Data Release Frequency: Varies

US INST CONTROL: Sites with Institutional Controls

A listing of sites with institutional controls in place. Institutional controls include administrative measures, such as groundwater use restrictions, construction restrictions, property use restrictions, and post remediation care requirements intended to prevent exposure to contaminants remaining on site. Deed restrictions are generally required as part of the institutional controls.

Date of Government Version: 08/19/2019 Date Data Arrived at EDR: 08/20/2019 Date Made Active in Reports: 08/26/2019

Number of Days to Update: 6

Source: Environmental Protection Agency

Telephone: 703-603-0695 Last EDR Contact: 11/22/2019

Next Scheduled EDR Contact: 03/09/2020

Data Release Frequency: Varies

Federal ERNS list

ERNS: Emergency Response Notification System

Emergency Response Notification System. ERNS records and stores information on reported releases of oil and hazardous substances.

Date of Government Version: 09/09/2019 Date Data Arrived at EDR: 09/09/2019 Date Made Active in Reports: 09/23/2019

Number of Days to Update: 14

Source: National Response Center, United States Coast Guard

Telephone: 202-267-2180 Last EDR Contact: 09/09/2019

Next Scheduled EDR Contact: 01/06/2020 Data Release Frequency: Quarterly

State- and tribal - equivalent NPL

RESPONSE: State Response Sites

Identifies confirmed release sites where DTSC is involved in remediation, either in a lead or oversight capacity.

These confirmed release sites are generally high-priority and high potential risk.

Date of Government Version: 07/29/2019 Date Data Arrived at EDR: 07/31/2019 Date Made Active in Reports: 10/08/2019

Number of Days to Update: 69

Source: Department of Toxic Substances Control

Telephone: 916-323-3400 Last EDR Contact: 10/29/2019

Next Scheduled EDR Contact: 02/10/2020 Data Release Frequency: Quarterly

State- and tribal - equivalent CERCLIS

ENVIROSTOR: EnviroStor Database

The Department of Toxic Substances Control's (DTSC's) Site Mitigation and Brownfields Reuse Program's (SMBRP's) EnviroStor database identifes sites that have known contamination or sites for which there may be reasons to investigate further. The database includes the following site types: Federal Superfund sites (National Priorities List (NPL)); State Response, including Military Facilities and State Superfund; Voluntary Cleanup; and School sites. EnviroStor provides similar information to the information that was available in CalSites, and provides additional site information, including, but not limited to, identification of formerly-contaminated properties that have been released for reuse, properties where environmental deed restrictions have been recorded to prevent inappropriate land uses, and risk characterization information that is used to assess potential impacts to public health and the environment at contaminated sites.

Date of Government Version: 07/29/2019 Date Data Arrived at EDR: 07/31/2019 Date Made Active in Reports: 10/08/2019

Number of Days to Update: 69

Source: Department of Toxic Substances Control

Telephone: 916-323-3400 Last EDR Contact: 10/29/2019

Next Scheduled EDR Contact: 02/10/2020 Data Release Frequency: Quarterly

State and tribal landfill and/or solid waste disposal site lists

SWF/LF (SWIS): Solid Waste Information System

Active, Closed and Inactive Landfills. SWF/LF records typically contain an inventory of solid waste disposal facilities or landfills. These may be active or inactive facilities or open dumps that failed to meet RCRA Section 4004 criteria for solid waste landfills or disposal sites.

Date of Government Version: 08/12/2019 Date Data Arrived at EDR: 08/13/2019 Date Made Active in Reports: 10/09/2019

Number of Days to Update: 57

Source: Department of Resources Recycling and Recovery

Telephone: 916-341-6320 Last EDR Contact: 11/12/2019

Next Scheduled EDR Contact: 02/24/2020 Data Release Frequency: Quarterly

State and tribal leaking storage tank lists

LUST: Leaking Underground Fuel Tank Report (GEOTRACKER)

Leaking Underground Storage Tank (LUST) Sites included in GeoTracker. GeoTracker is the Water Boards data management system for sites that impact, or have the potential to impact, water quality in California, with emphasis on groundwater.

Date of Government Version: 09/09/2019 Date Data Arrived at EDR: 09/09/2019 Date Made Active in Reports: 10/31/2019

Number of Days to Update: 52

Source: State Water Resources Control Board

Telephone: see region list Last EDR Contact: 09/09/2019

Next Scheduled EDR Contact: 12/23/2019 Data Release Frequency: Quarterly

LUST REG 9: Leaking Underground Storage Tank Report

Orange, Riverside, San Diego counties. For more current information, please refer to the State Water Resources Control Board's LUST database.

Date of Government Version: 03/01/2001 Date Data Arrived at EDR: 04/23/2001 Date Made Active in Reports: 05/21/2001

Number of Days to Update: 28

Source: California Regional Water Quality Control Board San Diego Region (9)

Telephone: 858-637-5595 Last EDR Contact: 09/26/2011

Next Scheduled EDR Contact: 01/09/2012 Data Release Frequency: No Update Planned

LUST REG 8: Leaking Underground Storage Tanks

California Regional Water Quality Control Board Santa Ana Region (8). For more current information, please refer to the State Water Resources Control Board's LUST database.

Date of Government Version: 02/14/2005 Date Data Arrived at EDR: 02/15/2005 Date Made Active in Reports: 03/28/2005

Number of Days to Update: 41

Source: California Regional Water Quality Control Board Santa Ana Region (8)

Telephone: 909-782-4496 Last EDR Contact: 08/15/2011

Next Scheduled EDR Contact: 11/28/2011 Data Release Frequency: No Update Planned

LUST REG 7: Leaking Underground Storage Tank Case Listing

Leaking Underground Storage Tank locations. Imperial, Riverside, San Diego, Santa Barbara counties.

Date of Government Version: 02/26/2004 Date Data Arrived at EDR: 02/26/2004 Date Made Active in Reports: 03/24/2004

Number of Days to Update: 27

Source: California Regional Water Quality Control Board Colorado River Basin Region (7)

Telephone: 760-776-8943 Last EDR Contact: 08/01/2011

Next Scheduled EDR Contact: 11/14/2011 Data Release Frequency: No Update Planned

LUST REG 5: Leaking Underground Storage Tank Database

Leaking Underground Storage Tank locations. Alameda, Alpine, Amador, Butte, Colusa, Contra Costa, Calveras, El Dorado, Fresno, Glenn, Kern, Kings, Lake, Lassen, Madera, Mariposa, Merced, Modoc, Napa, Nevada, Placer, Plumas, Sacramento, San Joaquin, Shasta, Solano, Stanislaus, Sutter, Tehama, Tulare, Tuolumne, Yolo, Yuba counties.

Date of Government Version: 07/01/2008 Date Data Arrived at EDR: 07/22/2008 Date Made Active in Reports: 07/31/2008

Number of Days to Update: 9

Source: California Regional Water Quality Control Board Central Valley Region (5)

Telephone: 916-464-4834 Last EDR Contact: 07/01/2011

Next Scheduled EDR Contact: 10/17/2011 Data Release Frequency: No Update Planned

LUST REG 4: Underground Storage Tank Leak List

Los Angeles, Ventura counties. For more current information, please refer to the State Water Resources Control Board's LUST database.

Date of Government Version: 09/07/2004 Date Data Arrived at EDR: 09/07/2004 Date Made Active in Reports: 10/12/2004

Number of Days to Update: 35

Source: California Regional Water Quality Control Board Los Angeles Region (4)

Telephone: 213-576-6710 Last EDR Contact: 09/06/2011

Next Scheduled EDR Contact: 12/19/2011 Data Release Frequency: No Update Planned

LUST REG 3: Leaking Underground Storage Tank Database

Leaking Underground Storage Tank locations. Monterey, San Benito, San Luis Obispo, Santa Barbara, Santa Cruz counties.

Date of Government Version: 05/19/2003 Date Data Arrived at EDR: 05/19/2003 Date Made Active in Reports: 06/02/2003

Number of Days to Update: 14

Source: California Regional Water Quality Control Board Central Coast Region (3)

Source: California Regional Water Quality Control Board San Francisco Bay Region (2)

Telephone: 805-542-4786 Last EDR Contact: 07/18/2011

Next Scheduled EDR Contact: 10/31/2011 Data Release Frequency: No Update Planned

LUST REG 2: Fuel Leak List

Leaking Underground Storage Tank locations. Alameda, Contra Costa, Marin, Napa, San Francisco, San Mateo, Santa Clara, Solano, Sonoma counties.

Date of Government Version: 09/30/2004 Date Data Arrived at EDR: 10/20/2004 Date Made Active in Reports: 11/19/2004

Number of Days to Update: 30

04

Telephone: 510-622-2433 Last EDR Contact: 09/19/2011

Next Scheduled EDR Contact: 01/02/2012 Data Release Frequency: No Update Planned

LUST REG 1: Active Toxic Site Investigation

Del Norte, Humboldt, Lake, Mendocino, Modoc, Siskiyou, Sonoma, Trinity counties. For more current information, please refer to the State Water Resources Control Board's LUST database.

Date of Government Version: 02/01/2001 Date Data Arrived at EDR: 02/28/2001 Date Made Active in Reports: 03/29/2001

Number of Days to Update: 29

Source: California Regional Water Quality Control Board North Coast (1)

Telephone: 707-570-3769 Last EDR Contact: 08/01/2011

Next Scheduled EDR Contact: 11/14/2011 Data Release Frequency: No Update Planned

LUST REG 6V: Leaking Underground Storage Tank Case Listing

Leaking Underground Storage Tank locations. Inyo, Kern, Los Angeles, Mono, San Bernardino counties.

Date of Government Version: 06/07/2005 Date Data Arrived at EDR: 06/07/2005 Date Made Active in Reports: 06/29/2005

Number of Days to Update: 22

Source: California Regional Water Quality Control Board Victorville Branch Office (6)

Telephone: 760-241-7365 Last EDR Contact: 09/12/2011

Next Scheduled EDR Contact: 12/26/2011 Data Release Frequency: No Update Planned

LUST REG 6L: Leaking Underground Storage Tank Case Listing

For more current information, please refer to the State Water Resources Control Board's LUST database.

Date of Government Version: 09/09/2003 Date Data Arrived at EDR: 09/10/2003 Date Made Active in Reports: 10/07/2003

Number of Days to Update: 27

Source: California Regional Water Quality Control Board Lahontan Region (6)

Telephone: 530-542-5572 Last EDR Contact: 09/12/2011

Next Scheduled EDR Contact: 12/26/2011 Data Release Frequency: No Update Planned

INDIAN LUST R9: Leaking Underground Storage Tanks on Indian Land LUSTs on Indian land in Arizona, California, New Mexico and Nevada

Date of Government Version: 04/08/2019 Date Data Arrived at EDR: 07/29/2019 Date Made Active in Reports: 10/17/2019

Number of Days to Update: 80

Source: Environmental Protection Agency

Telephone: 415-972-3372 Last EDR Contact: 10/25/2019

Next Scheduled EDR Contact: 02/03/2020 Data Release Frequency: Varies

INDIAN LUST R6: Leaking Underground Storage Tanks on Indian Land

LUSTs on Indian land in New Mexico and Oklahoma.

Date of Government Version: 05/01/2019 Date Data Arrived at EDR: 07/29/2019 Date Made Active in Reports: 10/17/2019

Number of Days to Update: 80

Source: EPA Region 6 Telephone: 214-665-6597 Last EDR Contact: 10/25/2019

Next Scheduled EDR Contact: 02/03/2020

Data Release Frequency: Varies

INDIAN LUST R10: Leaking Underground Storage Tanks on Indian Land LUSTs on Indian land in Alaska, Idaho, Oregon and Washington.

Date of Government Version: 04/16/2019 Date Data Arrived at EDR: 07/29/2019 Date Made Active in Reports: 10/17/2019

Number of Days to Update: 80

Source: EPA Region 10 Telephone: 206-553-2857 Last EDR Contact: 10/25/2019

Next Scheduled EDR Contact: 02/03/2020 Data Release Frequency: Varies

INDIAN LUST R7: Leaking Underground Storage Tanks on Indian Land

LUSTs on Indian land in Iowa, Kansas, and Nebraska

Date of Government Version: 07/02/2019 Date Data Arrived at EDR: 10/16/2019 Date Made Active in Reports: 10/24/2019

Number of Days to Update: 8

Source: EPA Region 7 Telephone: 913-551-7003 Last EDR Contact: 10/25/2019

Next Scheduled EDR Contact: 02/03/2020 Data Release Frequency: Varies

INDIAN LUST R4: Leaking Underground Storage Tanks on Indian Land LUSTs on Indian land in Florida, Mississippi and North Carolina.

Date of Government Version: 04/12/2019 Date Data Arrived at EDR: 07/29/2019 Date Made Active in Reports: 10/17/2019

Number of Days to Update: 80

Source: EPA Region 4 Telephone: 404-562-8677 Last EDR Contact: 10/25/2019

Next Scheduled EDR Contact: 02/03/2020 Data Release Frequency: Varies

INDIAN LUST R5: Leaking Underground Storage Tanks on Indian Land

Leaking underground storage tanks located on Indian Land in Michigan, Minnesota and Wisconsin.

Date of Government Version: 04/08/2019 Date Data Arrived at EDR: 07/30/2019 Date Made Active in Reports: 10/17/2019

Number of Days to Update: 79

Source: EPA, Region 5 Telephone: 312-886-7439 Last EDR Contact: 10/25/2019

Next Scheduled EDR Contact: 02/03/2020 Data Release Frequency: Varies

INDIAN LUST R8: Leaking Underground Storage Tanks on Indian Land

LUSTs on Indian land in Colorado, Montana, North Dakota, South Dakota, Utah and Wyoming.

Date of Government Version: 05/02/2019 Date Data Arrived at EDR: 10/22/2019 Date Made Active in Reports: 11/11/2019

Number of Days to Update: 20

Source: EPA Region 8 Telephone: 303-312-6271 Last EDR Contact: 10/25/2019

Next Scheduled EDR Contact: 02/03/2020 Data Release Frequency: Varies

INDIAN LUST R1: Leaking Underground Storage Tanks on Indian Land
A listing of leaking underground storage tank locations on Indian Land.

Date of Government Version: 04/11/2019 Date Data Arrived at EDR: 07/29/2019 Date Made Active in Reports: 10/17/2019

Number of Days to Update: 80

Source: EPA Region 1 Telephone: 617-918-1313 Last EDR Contact: 10/25/2019

Next Scheduled EDR Contact: 02/03/2020 Data Release Frequency: Varies

CPS-SLIC: Statewide SLIC Cases (GEOTRACKER)

Cleanup Program Sites (CPS; also known as Site Cleanups [SC] and formerly known as Spills, Leaks, Investigations, and Cleanups [SLIC] sites) included in GeoTracker. GeoTracker is the Water Boards data management system for sites that impact, or have the potential to impact, water quality in California, with emphasis on groundwater.

Date of Government Version: 09/09/2019 Date Data Arrived at EDR: 09/09/2019 Date Made Active in Reports: 11/06/2019

Number of Days to Update: 58

Source: State Water Resources Control Board Telephone: 866-480-1028

Last EDR Contact: 09/09/2019

Next Scheduled EDR Contact: 12/23/2019

Data Release Frequency: Varies

SLIC REG 1: Active Toxic Site Investigations

The SLIC (Spills, Leaks, Investigations and Cleanup) program is designed to protect and restore water quality

from spills, leaks, and similar discharges.

Date of Government Version: 04/03/2003 Date Data Arrived at EDR: 04/07/2003 Date Made Active in Reports: 04/25/2003

Number of Days to Update: 18

Source: California Regional Water Quality Control Board, North Coast Region (1)

Telephone: 707-576-2220 Last EDR Contact: 08/01/2011

Next Scheduled EDR Contact: 11/14/2011 Data Release Frequency: No Update Planned

SLIC REG 2: Spills, Leaks, Investigation & Cleanup Cost Recovery Listing

The SLIC (Spills, Leaks, Investigations and Cleanup) program is designed to protect and restore water quality

from spills, leaks, and similar discharges.

Date of Government Version: 09/30/2004 Date Data Arrived at EDR: 10/20/2004 Date Made Active in Reports: 11/19/2004

Number of Days to Update: 30

Source: Regional Water Quality Control Board San Francisco Bay Region (2)

Telephone: 510-286-0457 Last EDR Contact: 09/19/2011

Next Scheduled EDR Contact: 01/02/2012 Data Release Frequency: No Update Planned

SLIC REG 3: Spills, Leaks, Investigation & Cleanup Cost Recovery Listing

The SLIC (Spills, Leaks, Investigations and Cleanup) program is designed to protect and restore water quality

from spills, leaks, and similar discharges.

Date of Government Version: 05/18/2006 Date Data Arrived at EDR: 05/18/2006 Date Made Active in Reports: 06/15/2006

Number of Days to Update: 28

Source: California Regional Water Quality Control Board Central Coast Region (3)

Telephone: 805-549-3147 Last EDR Contact: 07/18/2011

Next Scheduled EDR Contact: 10/31/2011 Data Release Frequency: No Update Planned

SLIC REG 4: Spills, Leaks, Investigation & Cleanup Cost Recovery Listing

The SLIC (Spills, Leaks, Investigations and Cleanup) program is designed to protect and restore water quality

from spills, leaks, and similar discharges.

Date of Government Version: 11/17/2004 Date Data Arrived at EDR: 11/18/2004 Date Made Active in Reports: 01/04/2005

Number of Days to Update: 47

Source: Region Water Quality Control Board Los Angeles Region (4)

Telephone: 213-576-6600 Last EDR Contact: 07/01/2011

Next Scheduled EDR Contact: 10/17/2011 Data Release Frequency: No Update Planned

SLIC REG 5: Spills, Leaks, Investigation & Cleanup Cost Recovery Listing

The SLIC (Spills, Leaks, Investigations and Cleanup) program is designed to protect and restore water quality

from spills, leaks, and similar discharges.

Date of Government Version: 04/01/2005 Date Data Arrived at EDR: 04/05/2005 Date Made Active in Reports: 04/21/2005

Number of Days to Update: 16

Source: Regional Water Quality Control Board Central Valley Region (5)

Telephone: 916-464-3291 Last EDR Contact: 09/12/2011

Next Scheduled EDR Contact: 12/26/2011 Data Release Frequency: No Update Planned

SLIC REG 6V: Spills, Leaks, Investigation & Cleanup Cost Recovery Listing

The SLIC (Spills, Leaks, Investigations and Cleanup) program is designed to protect and restore water quality

from spills, leaks, and similar discharges.

Date of Government Version: 05/24/2005 Date Data Arrived at EDR: 05/25/2005 Date Made Active in Reports: 06/16/2005

Number of Days to Update: 22

Source: Regional Water Quality Control Board, Victorville Branch

Telephone: 619-241-6583 Last EDR Contact: 08/15/2011

Next Scheduled EDR Contact: 11/28/2011 Data Release Frequency: No Update Planned

SLIC REG 6L: SLIC Sites

The SLIC (Spills, Leaks, Investigations and Cleanup) program is designed to protect and restore water quality

from spills, leaks, and similar discharges.

Date of Government Version: 09/07/2004 Date Data Arrived at EDR: 09/07/2004 Date Made Active in Reports: 10/12/2004

Number of Days to Update: 35

Source: California Regional Water Quality Control Board, Lahontan Region

Telephone: 530-542-5574 Last EDR Contact: 08/15/2011

Next Scheduled EDR Contact: 11/28/2011 Data Release Frequency: No Update Planned

SLIC REG 7: SLIC List

The SLIC (Spills, Leaks, Investigations and Cleanup) program is designed to protect and restore water quality

from spills, leaks, and similar discharges.

Date of Government Version: 11/24/2004 Date Data Arrived at EDR: 11/29/2004 Date Made Active in Reports: 01/04/2005

Number of Days to Update: 36

Source: California Regional Quality Control Board, Colorado River Basin Region

Telephone: 760-346-7491 Last EDR Contact: 08/01/2011

Next Scheduled EDR Contact: 11/14/2011 Data Release Frequency: No Update Planned

SLIC REG 8: Spills, Leaks, Investigation & Cleanup Cost Recovery Listing

The SLIC (Spills, Leaks, Investigations and Cleanup) program is designed to protect and restore water quality

from spills, leaks, and similar discharges.

Date of Government Version: 04/03/2008 Date Data Arrived at EDR: 04/03/2008 Date Made Active in Reports: 04/14/2008

Number of Days to Update: 11

Source: California Region Water Quality Control Board Santa Ana Region (8)

Telephone: 951-782-3298 Last EDR Contact: 09/12/2011

Next Scheduled EDR Contact: 12/26/2011 Data Release Frequency: No Update Planned

SLIC REG 9: Spills, Leaks, Investigation & Cleanup Cost Recovery Listing

The SLIC (Spills, Leaks, Investigations and Cleanup) program is designed to protect and restore water quality

from spills, leaks, and similar discharges.

Date of Government Version: 09/10/2007 Date Data Arrived at EDR: 09/11/2007 Date Made Active in Reports: 09/28/2007

Number of Days to Update: 17

Source: California Regional Water Quality Control Board San Diego Region (9)

Telephone: 858-467-2980 Last EDR Contact: 08/08/2011

Next Scheduled EDR Contact: 11/21/2011 Data Release Frequency: No Update Planned

State and tribal registered storage tank lists

FEMA UST: Underground Storage Tank Listing

A listing of all FEMA owned underground storage tanks.

Date of Government Version: 08/27/2019 Date Data Arrived at EDR: 08/28/2019 Date Made Active in Reports: 11/11/2019

Number of Days to Update: 75

Source: FEMA

Telephone: 202-646-5797 Last EDR Contact: 10/11/2019

Next Scheduled EDR Contact: 01/20/2020 Data Release Frequency: Varies

UST: Active UST Facilities

Active UST facilities gathered from the local regulatory agencies

Date of Government Version: 09/09/2019 Date Data Arrived at EDR: 09/09/2019 Date Made Active in Reports: 10/31/2019

Number of Days to Update: 52

Source: SWRCB Telephone: 916-341-5851 Last EDR Contact: 09/09/2019

Next Scheduled EDR Contact: 12/23/2019 Data Release Frequency: Semi-Annually

UST CLOSURE: Proposed Closure of Underground Storage Tank (UST) Cases

UST cases that are being considered for closure by either the State Water Resources Control Board or the Executive Director have been posted for a 60-day public comment period. UST Case Closures being proposed for consideration by the State Water Resources Control Board. These are primarily UST cases that meet closure criteria under the decisional framework in State Water Board Resolution No. 92-49 and other Board orders. UST Case Closures proposed for consideration by the Executive Director pursuant to State Water Board Resolution No. 2012-0061. These are cases that meet the criteria of the Low-Threat UST Case Closure Policy. UST Case Closure Review Denials and Approved Orders.

Date of Government Version: 09/06/2019 Date Data Arrived at EDR: 09/09/2019 Date Made Active in Reports: 10/31/2019

Number of Days to Update: 52

Source: State Water Resources Control Board

Telephone: 916-327-7844 Last EDR Contact: 09/09/2019

Next Scheduled EDR Contact: 12/23/2019 Data Release Frequency: Varies

MILITARY UST SITES: Military UST Sites (GEOTRACKER)

Military ust sites

Date of Government Version: 09/09/2019 Date Data Arrived at EDR: 09/09/2019 Date Made Active in Reports: 11/01/2019

Number of Days to Update: 53

Source: State Water Resources Control Board

Telephone: 866-480-1028 Last EDR Contact: 09/09/2019

Next Scheduled EDR Contact: 12/23/2019 Data Release Frequency: Varies

AST: Aboveground Petroleum Storage Tank Facilities

A listing of aboveground storage tank petroleum storage tank locations.

Date of Government Version: 07/06/2016 Date Data Arrived at EDR: 07/12/2016 Date Made Active in Reports: 09/19/2016

Number of Days to Update: 69

Source: California Environmental Protection Agency

Telephone: 916-327-5092 Last EDR Contact: 09/12/2019

Next Scheduled EDR Contact: 12/30/2019 Data Release Frequency: Varies

INDIAN UST R9: Underground Storage Tanks on Indian Land

The Indian Underground Storage Tank (UST) database provides information about underground storage tanks on Indian land in EPA Region 9 (Arizona, California, Hawaii, Nevada, the Pacific Islands, and Tribal Nations).

Date of Government Version: 04/08/2019 Date Data Arrived at EDR: 07/29/2019 Date Made Active in Reports: 10/17/2019

Number of Days to Update: 80

Source: EPA Region 9 Telephone: 415-972-3368 Last EDR Contact: 10/25/2019

Next Scheduled EDR Contact: 02/03/2020 Data Release Frequency: Varies

INDIAN UST R8: Underground Storage Tanks on Indian Land

The Indian Underground Storage Tank (UST) database provides information about underground storage tanks on Indian land in EPA Region 8 (Colorado, Montana, North Dakota, South Dakota, Utah, Wyoming and 27 Tribal Nations).

Date of Government Version: 05/02/2019 Date Data Arrived at EDR: 10/22/2019 Date Made Active in Reports: 11/11/2019

Number of Days to Update: 20

Source: EPA Region 8 Telephone: 303-312-6137 Last EDR Contact: 10/25/2019

Next Scheduled EDR Contact: 02/03/2020 Data Release Frequency: Varies

INDIAN UST R6: Underground Storage Tanks on Indian Land

The Indian Underground Storage Tank (UST) database provides information about underground storage tanks on Indian land in EPA Region 6 (Louisiana, Arkansas, Oklahoma, New Mexico, Texas and 65 Tribes).

Date of Government Version: 05/01/2019 Date Data Arrived at EDR: 07/29/2019 Date Made Active in Reports: 10/17/2019

Number of Days to Update: 80

Source: EPA Region 6 Telephone: 214-665-7591 Last EDR Contact: 10/25/2019

Next Scheduled EDR Contact: 02/03/2020 Data Release Frequency: Varies

INDIAN UST R5: Underground Storage Tanks on Indian Land

The Indian Underground Storage Tank (UST) database provides information about underground storage tanks on Indian land in EPA Region 5 (Michigan, Minnesota and Wisconsin and Tribal Nations).

Date of Government Version: 04/08/2019 Date Data Arrived at EDR: 07/29/2019 Date Made Active in Reports: 10/17/2019

Number of Days to Update: 80

Source: EPA Region 5 Telephone: 312-886-6136 Last EDR Contact: 10/25/2019

Next Scheduled EDR Contact: 02/03/2020 Data Release Frequency: Varies

INDIAN UST R4: Underground Storage Tanks on Indian Land

The Indian Underground Storage Tank (UST) database provides information about underground storage tanks on Indian land in EPA Region 4 (Alabama, Florida, Georgia, Kentucky, Mississippi, North Carolina, South Carolina, Tennessee and Tribal Nations)

Date of Government Version: 04/12/2019 Date Data Arrived at EDR: 07/29/2019 Date Made Active in Reports: 10/17/2019

Number of Days to Update: 80

Source: EPA Region 4 Telephone: 404-562-9424 Last EDR Contact: 10/25/2019

Next Scheduled EDR Contact: 02/03/2020 Data Release Frequency: Varies

INDIAN UST R7: Underground Storage Tanks on Indian Land

The Indian Underground Storage Tank (UST) database provides information about underground storage tanks on Indian land in EPA Region 7 (Iowa, Kansas, Missouri, Nebraska, and 9 Tribal Nations).

Date of Government Version: 05/02/2019 Date Data Arrived at EDR: 07/29/2019 Date Made Active in Reports: 10/17/2019

Number of Days to Update: 80

Source: EPA Region 7 Telephone: 913-551-7003 Last EDR Contact: 10/25/2019

Next Scheduled EDR Contact: 02/03/2020 Data Release Frequency: Varies

INDIAN UST R1: Underground Storage Tanks on Indian Land

The Indian Underground Storage Tank (UST) database provides information about underground storage tanks on Indian land in EPA Region 1 (Connecticut, Maine, Massachusetts, New Hampshire, Rhode Island, Vermont and ten Tribal Nations).

Date of Government Version: 04/11/2019 Date Data Arrived at EDR: 07/30/2019 Date Made Active in Reports: 10/17/2019

Number of Days to Update: 79

Source: EPA, Region 1 Telephone: 617-918-1313 Last EDR Contact: 10/25/2019

Next Scheduled EDR Contact: 02/03/2020 Data Release Frequency: Varies

INDIAN UST R10: Underground Storage Tanks on Indian Land

The Indian Underground Storage Tank (UST) database provides information about underground storage tanks on Indian land in EPA Region 10 (Alaska, Idaho, Oregon, Washington, and Tribal Nations).

Date of Government Version: 04/16/2019 Date Data Arrived at EDR: 07/30/2019 Date Made Active in Reports: 10/17/2019

Number of Days to Update: 79

Source: EPA Region 10 Telephone: 206-553-2857 Last EDR Contact: 10/25/2019

Next Scheduled EDR Contact: 02/03/2020

Data Release Frequency: Varies

State and tribal voluntary cleanup sites

VCP: Voluntary Cleanup Program Properties

Contains low threat level properties with either confirmed or unconfirmed releases and the project proponents have request that DTSC oversee investigation and/or cleanup activities and have agreed to provide coverage for DTSC's costs.

Date of Government Version: 07/29/2019 Date Data Arrived at EDR: 07/31/2019 Date Made Active in Reports: 10/08/2019

Number of Days to Update: 69

Source: Department of Toxic Substances Control

Telephone: 916-323-3400 Last EDR Contact: 10/29/2019

Next Scheduled EDR Contact: 02/10/2020 Data Release Frequency: Quarterly

INDIAN VCP R1: Voluntary Cleanup Priority Listing

A listing of voluntary cleanup priority sites located on Indian Land located in Region 1.

Date of Government Version: 07/27/2015 Date Data Arrived at EDR: 09/29/2015 Date Made Active in Reports: 02/18/2016

Number of Days to Update: 142

Source: EPA, Region 1 Telephone: 617-918-1102 Last EDR Contact: 09/19/2019

Next Scheduled EDR Contact: 01/06/2020 Data Release Frequency: Varies

INDIAN VCP R7: Voluntary Cleanup Priority Lisitng

A listing of voluntary cleanup priority sites located on Indian Land located in Region 7.

Date of Government Version: 03/20/2008 Date Data Arrived at EDR: 04/22/2008 Date Made Active in Reports: 05/19/2008

Number of Days to Update: 27

Source: EPA, Region 7 Telephone: 913-551-7365 Last EDR Contact: 04/20/2009

Next Scheduled EDR Contact: 07/20/2009 Data Release Frequency: Varies

State and tribal Brownfields sites

BROWNFIELDS: Considered Brownfieds Sites Listing

A listing of sites the SWRCB considers to be Brownfields since these are sites have come to them through the MOA Process.

Date of Government Version: 09/23/2019 Date Data Arrived at EDR: 09/24/2019 Date Made Active in Reports: 11/06/2019

Number of Days to Update: 43

Source: State Water Resources Control Board

Telephone: 916-323-7905 Last EDR Contact: 09/24/2019

Next Scheduled EDR Contact: 01/06/2020 Data Release Frequency: Quarterly

ADDITIONAL ENVIRONMENTAL RECORDS

Local Brownfield lists

US BROWNFIELDS: A Listing of Brownfields Sites

Brownfields are real property, the expansion, redevelopment, or reuse of which may be complicated by the presence or potential presence of a hazardous substance, pollutant, or contaminant. Cleaning up and reinvesting in these properties takes development pressures off of undeveloped, open land, and both improves and protects the environment. Assessment, Cleanup and Redevelopment Exchange System (ACRES) stores information reported by EPA Brownfields grant recipients on brownfields properties assessed or cleaned up with grant funding as well as information on Targeted Brownfields Assessments performed by EPA Regions. A listing of ACRES Brownfield sites is obtained from Cleanups in My Community. Cleanups in My Community provides information on Brownfields properties for which information is reported back to EPA, as well as areas served by Brownfields grant programs.

Date of Government Version: 06/03/2019 Date Data Arrived at EDR: 06/04/2019 Date Made Active in Reports: 08/26/2019

Number of Days to Update: 83

Source: Environmental Protection Agency

Telephone: 202-566-2777 Last EDR Contact: 09/19/2019

Next Scheduled EDR Contact: 12/30/2019 Data Release Frequency: Semi-Annually

Local Lists of Landfill / Solid Waste Disposal Sites

WMUDS/SWAT: Waste Management Unit Database

Waste Management Unit Database System. WMUDS is used by the State Water Resources Control Board staff and the Regional Water Quality Control Boards for program tracking and inventory of waste management units. WMUDS is composed of the following databases: Facility Information, Scheduled Inspections Information, Waste Management Unit Information, SWAT Program Information, SWAT Report Summary Information, SWAT Report Summary Data, Chapter 15 (formerly Subchapter 15) Information, Chapter 15 Monitoring Parameters, TPCA Program Information, RCRA Program Information, Closure Information, and Interested Parties Information.

Date of Government Version: 04/01/2000 Date Data Arrived at EDR: 04/10/2000 Date Made Active in Reports: 05/10/2000

Number of Days to Update: 30

Source: State Water Resources Control Board

Telephone: 916-227-4448 Last EDR Contact: 10/25/2019

Next Scheduled EDR Contact: 02/10/2020 Data Release Frequency: No Update Planned

SWRCY: Recycler Database

A listing of recycling facilities in California.

Date of Government Version: 09/09/2019 Date Data Arrived at EDR: 09/09/2019 Date Made Active in Reports: 11/07/2019

Number of Days to Update: 59

Source: Department of Conservation

Telephone: 916-323-3836 Last EDR Contact: 09/09/2019

Next Scheduled EDR Contact: 12/23/2019 Data Release Frequency: Quarterly

HAULERS: Registered Waste Tire Haulers Listing A listing of registered waste tire haulers.

Date of Government Version: 03/26/2019 Date Data Arrived at EDR: 03/27/2019 Date Made Active in Reports: 04/30/2019

Number of Days to Update: 34

Source: Integrated Waste Management Board

Telephone: 916-341-6422 Last EDR Contact: 11/07/2019

Next Scheduled EDR Contact: 02/24/2020 Data Release Frequency: Varies

INDIAN ODI: Report on the Status of Open Dumps on Indian Lands

Location of open dumps on Indian land.

Date of Government Version: 12/31/1998 Date Data Arrived at EDR: 12/03/2007 Date Made Active in Reports: 01/24/2008

Number of Days to Update: 52

Source: Environmental Protection Agency

Telephone: 703-308-8245 Last EDR Contact: 10/28/2019

Next Scheduled EDR Contact: 02/10/2020 Data Release Frequency: Varies

ODI: Open Dump Inventory

An open dump is defined as a disposal facility that does not comply with one or more of the Part 257 or Part 258

Subtitle D Criteria.

Date of Government Version: 06/30/1985 Date Data Arrived at EDR: 08/09/2004 Date Made Active in Reports: 09/17/2004

Number of Days to Update: 39

Source: Environmental Protection Agency

Telephone: 800-424-9346 Last EDR Contact: 06/09/2004 Next Scheduled EDR Contact: N/A

Data Release Frequency: No Update Planned

DEBRIS REGION 9: Torres Martinez Reservation Illegal Dump Site Locations

A listing of illegal dump sites location on the Torres Martinez Indian Reservation located in eastern Riverside County and northern Imperial County, California.

Date of Government Version: 01/12/2009

Date Data Arrived at EDR: 05/07/2009 Date Made Active in Reports: 09/21/2009

Number of Days to Update: 137

Source: EPA, Region 9 Telephone: 415-947-4219 Last EDR Contact: 10/17/2019

Next Scheduled EDR Contact: 02/03/2020 Data Release Frequency: No Update Planned

IHS OPEN DUMPS: Open Dumps on Indian Land

A listing of all open dumps located on Indian Land in the United States.

Date of Government Version: 04/01/2014 Date Data Arrived at EDR: 08/06/2014 Date Made Active in Reports: 01/29/2015

Number of Days to Update: 176

Source: Department of Health & Human Serivces, Indian Health Service

Telephone: 301-443-1452 Last EDR Contact: 11/01/2019

Next Scheduled EDR Contact: 02/10/2020

Data Release Frequency: Varies

Local Lists of Hazardous waste / Contaminated Sites

US HIST CDL: National Clandestine Laboratory Register

A listing of clandestine drug lab locations that have been removed from the DEAs National Clandestine Laboratory Register.

Date of Government Version: 06/11/2019 Date Data Arrived at EDR: 06/13/2019 Date Made Active in Reports: 09/03/2019

Number of Days to Update: 82

Source: Drug Enforcement Administration

Telephone: 202-307-1000 Last EDR Contact: 11/20/2019

Next Scheduled EDR Contact: 03/09/2020 Data Release Frequency: No Update Planned

HIST CAL-SITES: Calsites Database

The Calsites database contains potential or confirmed hazardous substance release properties. In 1996, California EPA reevaluated and significantly reduced the number of sites in the Calsites database. No longer updated by the state agency. It has been replaced by ENVIROSTOR.

Date of Government Version: 08/08/2005 Date Data Arrived at EDR: 08/03/2006 Date Made Active in Reports: 08/24/2006

Number of Days to Update: 21

Source: Department of Toxic Substance Control

Telephone: 916-323-3400 Last EDR Contact: 02/23/2009

Next Scheduled EDR Contact: 05/25/2009 Data Release Frequency: No Update Planned

SCH: School Property Evaluation Program

This category contains proposed and existing school sites that are being evaluated by DTSC for possible hazardous materials contamination. In some cases, these properties may be listed in the CalSites category depending on the level of threat to public health and safety or the environment they pose.

Date of Government Version: 07/29/2019 Date Data Arrived at EDR: 07/31/2019 Date Made Active in Reports: 10/08/2019

Number of Days to Update: 69

Source: Department of Toxic Substances Control

Telephone: 916-323-3400 Last EDR Contact: 10/29/2019

Next Scheduled EDR Contact: 02/10/2020 Data Release Frequency: Quarterly

CDL: Clandestine Drug Labs

A listing of drug lab locations. Listing of a location in this database does not indicate that any illegal drug lab materials were or were not present there, and does not constitute a determination that the location either requires or does not require additional cleanup work.

Date of Government Version: 06/30/2018 Date Data Arrived at EDR: 07/16/2019 Date Made Active in Reports: 09/24/2019

Number of Days to Update: 70

Source: Department of Toxic Substances Control

Telephone: 916-255-6504 Last EDR Contact: 09/24/2019

Next Scheduled EDR Contact: 01/20/2020 Data Release Frequency: Varies

TOXIC PITS: Toxic Pits Cleanup Act Sites

Toxic PITS Cleanup Act Sites. TOXIC PITS identifies sites suspected of containing hazardous substances where cleanup has not yet been completed.

Date of Government Version: 07/01/1995 Date Data Arrived at EDR: 08/30/1995 Date Made Active in Reports: 09/26/1995

Number of Days to Update: 27

Source: State Water Resources Control Board

Telephone: 916-227-4364 Last EDR Contact: 01/26/2009

Next Scheduled EDR Contact: 04/27/2009 Data Release Frequency: No Update Planned

CERS HAZ WASTE: CERS HAZ WASTE

List of sites in the California Environmental Protection Agency (CalEPA) Regulated Site Portal which fall under the Hazardous Chemical Management, Hazardous Waste Onsite Treatment, Household Hazardous Waste Collection, Hazardous Waste Generator, and RCRA LQ HW Generator programs.

Date of Government Version: 08/14/2019 Date Data Arrived at EDR: 08/14/2019 Date Made Active in Reports: 08/21/2019

Number of Days to Update: 7

Source: CalEPA

Telephone: 916-323-2514 Last EDR Contact: 10/22/2019

Next Scheduled EDR Contact: 02/03/2020 Data Release Frequency: Quarterly

US CDL: Clandestine Drug Labs

A listing of clandestine drug lab locations. The U.S. Department of Justice ("the Department") provides this web site as a public service. It contains addresses of some locations where law enforcement agencies reported they found chemicals or other items that indicated the presence of either clandestine drug laboratories or dumpsites. In most cases, the source of the entries is not the Department, and the Department has not verified the entry and does not guarantee its accuracy. Members of the public must verify the accuracy of all entries by, for example, contacting local law enforcement and local health departments.

Date of Government Version: 06/11/2019 Date Data Arrived at EDR: 06/13/2019 Date Made Active in Reports: 09/03/2019

Number of Days to Update: 82

Source: Drug Enforcement Administration

Telephone: 202-307-1000 Last EDR Contact: 11/20/2019

Next Scheduled EDR Contact: 03/09/2020

Data Release Frequency: Quarterly

PFAS: PFAS Contamination Site Location Listing

A listing of PFAS contaminated sites included in the GeoTracker database.

Date of Government Version: 09/09/2019 Date Data Arrived at EDR: 09/09/2019 Date Made Active in Reports: 11/05/2019

Number of Days to Update: 57

Source: State Water Resources Control Board

Telephone: 866-480-1028 Last EDR Contact: 09/09/2019

Next Scheduled EDR Contact: 12/23/2019

Data Release Frequency: Varies

Local Lists of Registered Storage Tanks

SWEEPS UST: SWEEPS UST Listing

Statewide Environmental Evaluation and Planning System. This underground storage tank listing was updated and maintained by a company contacted by the SWRCB in the early 1990's. The listing is no longer updated or maintained. The local agency is the contact for more information on a site on the SWEEPS list.

Date of Government Version: 06/01/1994 Date Data Arrived at EDR: 07/07/2005 Date Made Active in Reports: 08/11/2005

Number of Days to Update: 35

Source: State Water Resources Control Board

Telephone: N/A

Last EDR Contact: 06/03/2005 Next Scheduled EDR Contact: N/A

Data Release Frequency: No Update Planned

UST MENDOCINO: Mendocino County UST Database

A listing of underground storage tank locations in Mendocino County.

Date of Government Version: 08/20/2019 Date Data Arrived at EDR: 09/09/2019 Date Made Active in Reports: 10/31/2019

Number of Days to Update: 52

Source: Department of Public Health

Telephone: 707-463-4466 Last EDR Contact: 11/20/2019

Next Scheduled EDR Contact: 03/09/2020 Data Release Frequency: Annually

HIST UST: Hazardous Substance Storage Container Database

The Hazardous Substance Storage Container Database is a historical listing of UST sites. Refer to local/county source for current data.

Date of Government Version: 10/15/1990 Date Data Arrived at EDR: 01/25/1991 Date Made Active in Reports: 02/12/1991

Number of Days to Update: 18

Source: State Water Resources Control Board

Telephone: 916-341-5851 Last EDR Contact: 07/26/2001 Next Scheduled EDR Contact: N/A

Data Release Frequency: No Update Planned

SAN FRANCISCO AST: Aboveground Storage Tank Site Listing

Aboveground storage tank sites

Date of Government Version: 08/01/2019 Date Data Arrived at EDR: 08/02/2019 Date Made Active in Reports: 10/11/2019

Number of Days to Update: 70

Source: San Francisco County Department of Public Health

Telephone: 415-252-3896 Last EDR Contact: 10/31/2019

Next Scheduled EDR Contact: 02/17/2020 Data Release Frequency: Varies

CERS TANKS: California Environmental Reporting System (CERS) Tanks

List of sites in the California Environmental Protection Agency (CalEPA) Regulated Site Portal which fall under the Aboveground Petroleum Storage and Underground Storage Tank regulatory programs.

Date of Government Version: 08/14/2019 Date Data Arrived at EDR: 08/14/2019 Date Made Active in Reports: 08/21/2019

Number of Days to Update: 7

Source: California Environmental Protection Agency

Telephone: 916-323-2514 Last EDR Contact: 10/22/2019

Next Scheduled EDR Contact: 02/03/2020 Data Release Frequency: Quarterly

CA FID UST: Facility Inventory Database

The Facility Inventory Database (FID) contains a historical listing of active and inactive underground storage tank locations from the State Water Resource Control Board. Refer to local/county source for current data.

Date of Government Version: 10/31/1994 Date Data Arrived at EDR: 09/05/1995 Date Made Active in Reports: 09/29/1995

Number of Days to Update: 24

Source: California Environmental Protection Agency

Telephone: 916-341-5851 Last EDR Contact: 12/28/1998 Next Scheduled EDR Contact: N/A

Data Release Frequency: No Update Planned

Local Land Records

LIENS: Environmental Liens Listing

A listing of property locations with environmental liens for California where DTSC is a lien holder.

Date of Government Version: 08/29/2019 Date Data Arrived at EDR: 08/30/2019 Date Made Active in Reports: 10/29/2019

Number of Days to Update: 60

Source: Department of Toxic Substances Control

Telephone: 916-323-3400 Last EDR Contact: 08/28/2019

Next Scheduled EDR Contact: 12/16/2019

Data Release Frequency: Varies

LIENS 2: CERCLA Lien Information

A Federal CERCLA ('Superfund') lien can exist by operation of law at any site or property at which EPA has spent Superfund monies. These monies are spent to investigate and address releases and threatened releases of contamination. CERCLIS provides information as to the identity of these sites and properties.

Date of Government Version: 10/25/2019 Date Data Arrived at EDR: 11/07/2019 Date Made Active in Reports: 11/20/2019

Number of Days to Update: 13

Source: Environmental Protection Agency

Telephone: 202-564-6023 Last EDR Contact: 11/07/2019

Next Scheduled EDR Contact: 01/13/2020 Data Release Frequency: Semi-Annually

DEED: Deed Restriction Listing

Site Mitigation and Brownfields Reuse Program Facility Sites with Deed Restrictions & Hazardous Waste Management Program Facility Sites with Deed / Land Use Restriction. The DTSC Site Mitigation and Brownfields Reuse Program (SMBRP) list includes sites cleaned up under the program's oversight and generally does not include current or former hazardous waste facilities that required a hazardous waste facility permit. The list represents deed restrictions that are active. Some sites have multiple deed restrictions. The DTSC Hazardous Waste Management Program (HWMP) has developed a list of current or former hazardous waste facilities that have a recorded land use restriction at the local county recorder's office. The land use restrictions on this list were required by the DTSC HWMP as a result of the presence of hazardous substances that remain on site after the facility (or part of the facility) has been closed or cleaned up. The types of land use restriction include deed notice, deed restriction, or a land use restriction that binds current and future owners.

Date of Government Version: 09/03/2019 Date Data Arrived at EDR: 09/04/2019 Date Made Active in Reports: 11/05/2019

Number of Days to Update: 62

Source: DTSC and SWRCB Telephone: 916-323-3400 Last EDR Contact: 09/04/2019

Next Scheduled EDR Contact: 12/16/2019 Data Release Frequency: Semi-Annually

Records of Emergency Release Reports

HMIRS: Hazardous Materials Information Reporting System

Hazardous Materials Incident Report System. HMIRS contains hazardous material spill incidents reported to DOT.

Date of Government Version: 06/24/2019 Date Data Arrived at EDR: 06/26/2019 Date Made Active in Reports: 09/23/2019

Number of Days to Update: 89

Source: U.S. Department of Transportation

Telephone: 202-366-4555 Last EDR Contact: 09/24/2019

Next Scheduled EDR Contact: 01/06/2020 Data Release Frequency: Quarterly

CHMIRS: California Hazardous Material Incident Report System

California Hazardous Material Incident Reporting System. CHMIRS contains information on reported hazardous material incidents (accidental releases or spills).

Date of Government Version: 05/15/2019 Date Data Arrived at EDR: 06/24/2019 Date Made Active in Reports: 08/21/2019

Number of Days to Update: 58

Source: Office of Emergency Services

Telephone: 916-845-8400 Last EDR Contact: 10/25/2019

Next Scheduled EDR Contact: 02/03/2020 Data Release Frequency: Semi-Annually

LDS: Land Disposal Sites Listing (GEOTRACKER)

Land Disposal sites (Landfills) included in GeoTracker. GeoTracker is the Water Boards data management system for sites that impact, or have the potential to impact, water quality in California, with emphasis on groundwater.

Date of Government Version: 09/09/2019 Date Data Arrived at EDR: 09/09/2019 Date Made Active in Reports: 11/05/2019

Number of Days to Update: 57

Source: State Water Qualilty Control Board

Telephone: 866-480-1028 Last EDR Contact: 09/09/2019

Next Scheduled EDR Contact: 12/23/2019 Data Release Frequency: Quarterly

MCS: Military Cleanup Sites Listing (GEOTRACKER)

Military sites (consisting of: Military UST sites; Military Privatized sites; and Military Cleanup sites [formerly known as DoD non UST]) included in GeoTracker. GeoTracker is the Water Boards data management system for sites that impact, or have the potential to impact, water quality in California, with emphasis on groundwater.

Date of Government Version: 09/09/2019 Date Data Arrived at EDR: 09/09/2019 Date Made Active in Reports: 11/05/2019

Number of Days to Update: 57

Source: State Water Resources Control Board

Telephone: 866-480-1028 Last EDR Contact: 09/09/2019

Next Scheduled EDR Contact: 12/23/2019 Data Release Frequency: Quarterly

SPILLS 90: SPILLS90 data from FirstSearch

Spills 90 includes those spill and release records available exclusively from FirstSearch databases. Typically, they may include chemical, oil and/or hazardous substance spills recorded after 1990. Duplicate records that are already included in EDR incident and release records are not included in Spills 90.

Date of Government Version: 06/06/2012 Date Data Arrived at EDR: 01/03/2013 Date Made Active in Reports: 02/22/2013

Number of Days to Update: 50

Source: FirstSearch Telephone: N/A

Last EDR Contact: 01/03/2013 Next Scheduled EDR Contact: N/A

Data Release Frequency: No Update Planned

Other Ascertainable Records

RCRA NonGen / NLR: RCRA - Non Generators / No Longer Regulated

RCRAInfo is EPA's comprehensive information system, providing access to data supporting the Resource Conservation and Recovery Act (RCRA) of 1976 and the Hazardous and Solid Waste Amendments (HSWA) of 1984. The database includes selective information on sites which generate, transport, store, treat and/or dispose of hazardous waste as defined by the Resource Conservation and Recovery Act (RCRA). Non-Generators do not presently generate hazardous waste.

Date of Government Version: 06/24/2019 Date Data Arrived at EDR: 06/26/2019 Date Made Active in Reports: 10/17/2019

Number of Days to Update: 113

Source: Environmental Protection Agency

Telephone: (415) 495-8895 Last EDR Contact: 10/28/2019

Next Scheduled EDR Contact: 01/06/2020 Data Release Frequency: Quarterly

FUDS: Formerly Used Defense Sites

The listing includes locations of Formerly Used Defense Sites properties where the US Army Corps of Engineers is actively working or will take necessary cleanup actions.

Date of Government Version: 05/15/2019 Date Data Arrived at EDR: 05/21/2019 Date Made Active in Reports: 08/08/2019

Number of Days to Update: 79

Source: U.S. Army Corps of Engineers

Telephone: 202-528-4285 Last EDR Contact: 11/19/2019

Next Scheduled EDR Contact: 03/02/2020 Data Release Frequency: Varies

DOD: Department of Defense Sites

This data set consists of federally owned or administered lands, administered by the Department of Defense, that have any area equal to or greater than 640 acres of the United States, Puerto Rico, and the U.S. Virgin Islands.

Date of Government Version: 12/31/2005 Date Data Arrived at EDR: 11/10/2006 Date Made Active in Reports: 01/11/2007

Number of Days to Update: 62

Source: USGS

Telephone: 888-275-8747 Last EDR Contact: 10/11/2019

Next Scheduled EDR Contact: 01/20/2020 Data Release Frequency: Semi-Annually

FEDLAND: Federal and Indian Lands

Federally and Indian administrated lands of the United States. Lands included are administrated by: Army Corps of Engineers, Bureau of Reclamation, National Wild and Scenic River, National Wildlife Refuge, Public Domain Land, Wilderness, Wilderness Study Area, Wildlife Management Area, Bureau of Indian Affairs, Bureau of Land Management, Department of Justice, Forest Service, Fish and Wildlife Service, National Park Service.

Date of Government Version: 04/02/2018 Date Data Arrived at EDR: 04/11/2018 Date Made Active in Reports: 11/06/2019

Number of Days to Update: 574

Source: U.S. Geological Survey Telephone: 888-275-8747 Last EDR Contact: 10/07/2019

Next Scheduled EDR Contact: 01/20/2020

Data Release Frequency: N/A

SCRD DRYCLEANERS: State Coalition for Remediation of Drycleaners Listing

The State Coalition for Remediation of Drycleaners was established in 1998, with support from the U.S. EPA Office of Superfund Remediation and Technology Innovation. It is comprised of representatives of states with established drycleaner remediation programs. Currently the member states are Alabama, Connecticut, Florida, Illinois, Kansas, Minnesota, Missouri, North Carolina, Oregon, South Carolina, Tennessee, Texas, and Wisconsin.

Date of Government Version: 01/01/2017 Date Data Arrived at EDR: 02/03/2017 Date Made Active in Reports: 04/07/2017

Number of Days to Update: 63

Source: Environmental Protection Agency

Telephone: 615-532-8599 Last EDR Contact: 11/22/2019

Next Scheduled EDR Contact: 02/24/2020 Data Release Frequency: Varies

US FIN ASSUR: Financial Assurance Information

All owners and operators of facilities that treat, store, or dispose of hazardous waste are required to provide proof that they will have sufficient funds to pay for the clean up, closure, and post-closure care of their facilities.

Date of Government Version: 06/24/2019 Date Data Arrived at EDR: 06/26/2019 Date Made Active in Reports: 09/23/2019

Number of Days to Update: 89

Source: Environmental Protection Agency

Telephone: 202-566-1917 Last EDR Contact: 09/24/2019

Next Scheduled EDR Contact: 01/06/2020 Data Release Frequency: Quarterly

EPA WATCH LIST: EPA WATCH LIST

EPA maintains a "Watch List" to facilitate dialogue between EPA, state and local environmental agencies on enforcement matters relating to facilities with alleged violations identified as either significant or high priority. Being on the Watch List does not mean that the facility has actually violated the law only that an investigation by EPA or a state or local environmental agency has led those organizations to allege that an unproven violation has in fact occurred. Being on the Watch List does not represent a higher level of concern regarding the alleged violations that were detected, but instead indicates cases requiring additional dialogue between EPA, state and local agencies - primarily because of the length of time the alleged violation has gone unaddressed or unresolved.

Date of Government Version: 08/30/2013 Date Data Arrived at EDR: 03/21/2014 Date Made Active in Reports: 06/17/2014

Number of Days to Update: 88

Source: Environmental Protection Agency

Telephone: 617-520-3000 Last EDR Contact: 10/31/2019

Next Scheduled EDR Contact: 02/17/2020 Data Release Frequency: Quarterly

2020 COR ACTION: 2020 Corrective Action Program List

The EPA has set ambitious goals for the RCRA Corrective Action program by creating the 2020 Corrective Action Universe. This RCRA cleanup baseline includes facilities expected to need corrective action. The 2020 universe contains a wide variety of sites. Some properties are heavily contaminated while others were contaminated but have since been cleaned up. Still others have not been fully investigated yet, and may require little or no remediation. Inclusion in the 2020 Universe does not necessarily imply failure on the part of a facility to meet its RCRA obligations.

Date of Government Version: 09/30/2017 Date Data Arrived at EDR: 05/08/2018 Date Made Active in Reports: 07/20/2018

Number of Days to Update: 73

Source: Environmental Protection Agency

Telephone: 703-308-4044 Last EDR Contact: 11/08/2019

Next Scheduled EDR Contact: 02/17/2020 Data Release Frequency: Varies

TSCA: Toxic Substances Control Act

Toxic Substances Control Act. TSCA identifies manufacturers and importers of chemical substances included on the TSCA Chemical Substance Inventory list. It includes data on the production volume of these substances by plant site.

Date of Government Version: 12/31/2016 Date Data Arrived at EDR: 06/21/2017 Date Made Active in Reports: 01/05/2018

Number of Days to Update: 198

Source: EPA

Telephone: 202-260-5521 Last EDR Contact: 09/19/2019

Next Scheduled EDR Contact: 12/30/2019 Data Release Frequency: Every 4 Years

TRIS: Toxic Chemical Release Inventory System

Toxic Release Inventory System. TRIS identifies facilities which release toxic chemicals to the air, water and land in reportable quantities under SARA Title III Section 313.

Date of Government Version: 12/31/2017
Date Data Arrived at EDR: 11/16/2018
Date Made Active in Reports: 11/21/2019

Number of Days to Update: 370

Source: EPA

Telephone: 202-566-0250 Last EDR Contact: 11/22/2019

Next Scheduled EDR Contact: 03/02/2020 Data Release Frequency: Annually

SSTS: Section 7 Tracking Systems

Section 7 of the Federal Insecticide, Fungicide and Rodenticide Act, as amended (92 Stat. 829) requires all registered pesticide-producing establishments to submit a report to the Environmental Protection Agency by March 1st each year. Each establishment must report the types and amounts of pesticides, active ingredients and devices being produced, and those having been produced and sold or distributed in the past year.

Date of Government Version: 09/30/2018 Date Data Arrived at EDR: 04/24/2019 Date Made Active in Reports: 08/08/2019

Number of Days to Update: 106

Source: EPA Telephone: 202-564-4203

Last EDR Contact: 10/23/2019

Next Scheduled EDR Contact: 02/03/2020 Data Release Frequency: Annually

ROD: Records Of Decision

Record of Decision. ROD documents mandate a permanent remedy at an NPL (Superfund) site containing technical and health information to aid in the cleanup.

Date of Government Version: 10/25/2019 Date Data Arrived at EDR: 11/07/2019 Date Made Active in Reports: 11/20/2019

Number of Days to Update: 13

Source: EPA

Telephone: 703-416-0223 Last EDR Contact: 11/07/2019

Next Scheduled EDR Contact: 02/17/2020 Data Release Frequency: Annually

RMP: Risk Management Plans

When Congress passed the Clean Air Act Amendments of 1990, it required EPA to publish regulations and guidance for chemical accident prevention at facilities using extremely hazardous substances. The Risk Management Program Rule (RMP Rule) was written to implement Section 112(r) of these amendments. The rule, which built upon existing industry codes and standards, requires companies of all sizes that use certain flammable and toxic substances to develop a Risk Management Program, which includes a(n): Hazard assessment that details the potential effects of an accidental release, an accident history of the last five years, and an evaluation of worst-case and alternative accidental releases; Prevention program that includes safety precautions and maintenance, monitoring, and employee training measures; and Emergency response program that spells out emergency health care, employee training measures and procedures for informing the public and response agencies (e.g the fire department) should an accident occur.

Date of Government Version: 04/25/2019 Date Data Arrived at EDR: 05/02/2019 Date Made Active in Reports: 05/23/2019

Number of Days to Update: 21

Source: Environmental Protection Agency

Telephone: 202-564-8600 Last EDR Contact: 10/21/2019

Next Scheduled EDR Contact: 02/03/2020 Data Release Frequency: Varies

RAATS: RCRA Administrative Action Tracking System

RCRA Administration Action Tracking System. RAATS contains records based on enforcement actions issued under RCRA pertaining to major violators and includes administrative and civil actions brought by the EPA. For administration actions after September 30, 1995, data entry in the RAATS database was discontinued. EPA will retain a copy of the database for historical records. It was necessary to terminate RAATS because a decrease in agency resources made it impossible to continue to update the information contained in the database.

Date of Government Version: 04/17/1995 Date Data Arrived at EDR: 07/03/1995 Date Made Active in Reports: 08/07/1995

Number of Days to Update: 35

Source: EPA

Telephone: 202-564-4104 Last EDR Contact: 06/02/2008

Next Scheduled EDR Contact: 09/01/2008 Data Release Frequency: No Update Planned

PRP: Potentially Responsible Parties

A listing of verified Potentially Responsible Parties

Date of Government Version: 10/25/2019 Date Data Arrived at EDR: 11/07/2019 Date Made Active in Reports: 11/21/2019

Number of Days to Update: 14

Source: EPA

Telephone: 202-564-6023 Last EDR Contact: 11/07/2019

Next Scheduled EDR Contact: 02/17/2020 Data Release Frequency: Quarterly

PADS: PCB Activity Database System

PCB Activity Database. PADS Identifies generators, transporters, commercial storers and/or brokers and disposers of PCB's who are required to notify the EPA of such activities.

Date of Government Version: 03/20/2019 Date Data Arrived at EDR: 04/10/2019 Date Made Active in Reports: 05/14/2019

Number of Days to Update: 34

Source: EPA

Telephone: 202-566-0500 Last EDR Contact: 10/11/2019

Next Scheduled EDR Contact: 01/20/2020 Data Release Frequency: Annually

ICIS: Integrated Compliance Information System

The Integrated Compliance Information System (ICIS) supports the information needs of the national enforcement and compliance program as well as the unique needs of the National Pollutant Discharge Elimination System (NPDES) program.

Date of Government Version: 11/18/2016 Date Data Arrived at EDR: 11/23/2016 Date Made Active in Reports: 02/10/2017

Number of Days to Update: 79

Source: Environmental Protection Agency

Telephone: 202-564-2501 Last EDR Contact: 10/07/2019

Next Scheduled EDR Contact: 01/20/2020 Data Release Frequency: Quarterly

FTTS: FIFRA/ TSCA Tracking System - FIFRA (Federal Insecticide, Fungicide, & Rodenticide Act)/TSCA (Toxic Substances Control Act)

FTTS tracks administrative cases and pesticide enforcement actions and compliance activities related to FIFRA, TSCA and EPCRA (Emergency Planning and Community Right-to-Know Act). To maintain currency, EDR contacts the Agency on a quarterly basis.

Date of Government Version: 04/09/2009 Date Data Arrived at EDR: 04/16/2009 Date Made Active in Reports: 05/11/2009

Number of Days to Update: 25

Source: EPA/Office of Prevention, Pesticides and Toxic Substances

Telephone: 202-566-1667 Last EDR Contact: 08/18/2017

Next Scheduled EDR Contact: 12/04/2017 Data Release Frequency: No Update Planned

FTTS INSP: FIFRA/ TSCA Tracking System - FIFRA (Federal Insecticide, Fungicide, & Rodenticide Act)/TSCA (Toxic Substances Control Act) A listing of FIFRA/TSCA Tracking System (FTTS) inspections and enforcements.

Date of Government Version: 04/09/2009 Date Data Arrived at EDR: 04/16/2009 Date Made Active in Reports: 05/11/2009

Number of Days to Update: 25

Source: EPA

Telephone: 202-566-1667 Last EDR Contact: 08/18/2017

Next Scheduled EDR Contact: 12/04/2017 Data Release Frequency: No Update Planned

MLTS: Material Licensing Tracking System

MLTS is maintained by the Nuclear Regulatory Commission and contains a list of approximately 8,100 sites which possess or use radioactive materials and which are subject to NRC licensing requirements. To maintain currency, EDR contacts the Agency on a quarterly basis.

Date of Government Version: 06/20/2019 Date Data Arrived at EDR: 06/20/2019 Date Made Active in Reports: 08/08/2019

Number of Days to Update: 49

Source: Nuclear Regulatory Commission Telephone: 301-415-7169

Last EDR Contact: 10/25/2019

Next Scheduled EDR Contact: 02/03/2020 Data Release Frequency: Quarterly

COAL ASH DOE: Steam-Electric Plant Operation Data
A listing of power plants that store ash in surface ponds.

Date of Government Version: 12/31/2005 Date Data Arrived at EDR: 08/07/2009 Date Made Active in Reports: 10/22/2009

Number of Days to Update: 76

Source: Department of Energy Telephone: 202-586-8719 Last EDR Contact: 11/06/2019

Next Scheduled EDR Contact: 12/16/2019 Data Release Frequency: Varies

COAL ASH EPA: Coal Combustion Residues Surface Impoundments List

A listing of coal combustion residues surface impoundments with high hazard potential ratings.

Date of Government Version: 01/12/2017 Date Data Arrived at EDR: 03/05/2019 Date Made Active in Reports: 11/11/2019

Number of Days to Update: 251

Source: Environmental Protection Agency

Telephone: N/A

Last EDR Contact: 11/25/2019

Next Scheduled EDR Contact: 03/16/2020 Data Release Frequency: Varies

PCB TRANSFORMER: PCB Transformer Registration Database

The database of PCB transformer registrations that includes all PCB registration submittals.

Date of Government Version: 05/24/2017 Date Data Arrived at EDR: 11/30/2017 Date Made Active in Reports: 12/15/2017

Number of Days to Update: 15

Source: Environmental Protection Agency

Telephone: 202-566-0517 Last EDR Contact: 11/06/2019

Next Scheduled EDR Contact: 02/17/2020

Data Release Frequency: Varies

RADINFO: Radiation Information Database

The Radiation Information Database (RADINFO) contains information about facilities that are regulated by U.S. Environmental Protection Agency (EPA) regulations for radiation and radioactivity.

Date of Government Version: 07/01/2019 Date Data Arrived at EDR: 07/01/2019 Date Made Active in Reports: 09/23/2019

Number of Days to Update: 84

Source: Environmental Protection Agency

Telephone: 202-343-9775 Last EDR Contact: 11/12/2019

Next Scheduled EDR Contact: 01/13/2020 Data Release Frequency: Quarterly

HIST FTTS: FIFRA/TSCA Tracking System Administrative Case Listing

A complete administrative case listing from the FIFRA/TSCA Tracking System (FTTS) for all ten EPA regions. The information was obtained from the National Compliance Database (NCDB). NCDB supports the implementation of FIFRA (Federal Insecticide, Fungicide, and Rodenticide Act) and TSCA (Toxic Substances Control Act). Some EPA regions are now closing out records. Because of that, and the fact that some EPA regions are not providing EPA Headquarters with updated records, it was decided to create a HIST FTTS database. It included records that may not be included in the newer FTTS database updates. This database is no longer updated.

Date of Government Version: 10/19/2006 Date Data Arrived at EDR: 03/01/2007 Date Made Active in Reports: 04/10/2007

Number of Days to Update: 40

Source: Environmental Protection Agency

Telephone: 202-564-2501 Last EDR Contact: 12/17/2007

Next Scheduled EDR Contact: 03/17/2008

Data Release Frequency: No Update Planned

HIST FTTS INSP: FIFRA/TSCA Tracking System Inspection & Enforcement Case Listing

A complete inspection and enforcement case listing from the FIFRA/TSCA Tracking System (FTTS) for all ten EPA regions. The information was obtained from the National Compliance Database (NCDB). NCDB supports the implementation of FIFRA (Federal Insecticide, Fungicide, and Rodenticide Act) and TSCA (Toxic Substances Control Act). Some EPA regions are now closing out records. Because of that, and the fact that some EPA regions are not providing EPA Headquarters with updated records, it was decided to create a HIST FTTS database. It included records that may not be included in the newer FTTS database updates. This database is no longer updated.

Date of Government Version: 10/19/2006 Date Data Arrived at EDR: 03/01/2007 Date Made Active in Reports: 04/10/2007

Number of Days to Update: 40

Source: Environmental Protection Agency

Telephone: 202-564-2501 Last EDR Contact: 12/17/2008

Next Scheduled EDR Contact: 03/17/2008 Data Release Frequency: No Update Planned

DOT OPS: Incident and Accident Data

Department of Transporation, Office of Pipeline Safety Incident and Accident data.

Date of Government Version: 07/01/2019 Date Data Arrived at EDR: 07/31/2019 Date Made Active in Reports: 10/24/2019

Number of Days to Update: 85

Source: Department of Transporation, Office of Pipeline Safety

Telephone: 202-366-4595 Last EDR Contact: 10/29/2019

Next Scheduled EDR Contact: 02/10/2020 Data Release Frequency: Quarterly

CONSENT: Superfund (CERCLA) Consent Decrees

Major legal settlements that establish responsibility and standards for cleanup at NPL (Superfund) sites. Released periodically by United States District Courts after settlement by parties to litigation matters.

Date of Government Version: 06/30/2019 Date Data Arrived at EDR: 07/16/2019

Number of Days to Update: 78

Date Made Active in Reports: 10/02/2019

Telephone: Varies

Source: Department of Justice, Consent Decree Library

Last EDR Contact: 10/02/2019

Next Scheduled EDR Contact: 01/20/2020 Data Release Frequency: Varies

BRS: Biennial Reporting System

The Biennial Reporting System is a national system administered by the EPA that collects data on the generation and management of hazardous waste. BRS captures detailed data from two groups: Large Quantity Generators (LQG) and Treatment, Storage, and Disposal Facilities.

Date of Government Version: 12/31/2015 Date Data Arrived at EDR: 02/22/2017 Date Made Active in Reports: 09/28/2017

Number of Days to Update: 218

Source: EPA/NTIS Telephone: 800-424-9346 Last EDR Contact: 09/16/2019

Next Scheduled EDR Contact: 01/06/2020 Data Release Frequency: Biennially

INDIAN RESERV: Indian Reservations

This map layer portrays Indian administered lands of the United States that have any area equal to or greater than 640 acres.

Date of Government Version: 12/31/2014 Date Data Arrived at EDR: 07/14/2015 Date Made Active in Reports: 01/10/2017

Number of Days to Update: 546

Source: USGS

Telephone: 202-208-3710 Last EDR Contact: 10/06/2019

Next Scheduled EDR Contact: 01/19/2020 Data Release Frequency: Semi-Annually

FUSRAP: Formerly Utilized Sites Remedial Action Program

DOE established the Formerly Utilized Sites Remedial Action Program (FUSRAP) in 1974 to remediate sites where radioactive contamination remained from Manhattan Project and early U.S. Atomic Energy Commission (AEC) operations.

Date of Government Version: 08/08/2017 Date Data Arrived at EDR: 09/11/2018 Date Made Active in Reports: 09/14/2018

Number of Days to Update: 3

Source: Department of Energy Telephone: 202-586-3559 Last EDR Contact: 11/04/2019

Next Scheduled EDR Contact: 02/17/2020 Data Release Frequency: Varies

UMTRA: Uranium Mill Tailings Sites

Uranium ore was mined by private companies for federal government use in national defense programs. When the mills shut down, large piles of the sand-like material (mill tailings) remain after uranium has been extracted from the ore. Levels of human exposure to radioactive materials from the piles are low; however, in some cases tailings were used as construction materials before the potential health hazards of the tailings were recognized.

Date of Government Version: 08/01/2019 Date Data Arrived at EDR: 08/21/2019 Date Made Active in Reports: 11/11/2019

Number of Days to Update: 82

Source: Department of Energy Telephone: 505-845-0011 Last EDR Contact: 11/15/2019

Next Scheduled EDR Contact: 03/02/2020 Data Release Frequency: Varies

LEAD SMELTER 1: Lead Smelter Sites

A listing of former lead smelter site locations.

Date of Government Version: 10/25/2019 Date Data Arrived at EDR: 11/07/2019 Date Made Active in Reports: 11/20/2019

Number of Days to Update: 13

Source: Environmental Protection Agency

Telephone: 703-603-8787 Last EDR Contact: 11/07/2019

Next Scheduled EDR Contact: 01/13/2020 Data Release Frequency: Varies

LEAD SMELTER 2: Lead Smelter Sites

A list of several hundred sites in the U.S. where secondary lead smelting was done from 1931and 1964. These sites

may pose a threat to public health through ingestion or inhalation of contaminated soil or dust

Date of Government Version: 04/05/2001 Date Data Arrived at EDR: 10/27/2010 Date Made Active in Reports: 12/02/2010

Number of Days to Update: 36

Source: American Journal of Public Health

Telephone: 703-305-6451 Last EDR Contact: 12/02/2009 Next Scheduled EDR Contact: N/A

Data Release Frequency: No Update Planned

US AIRS (AFS): Aerometric Information Retrieval System Facility Subsystem (AFS)

The database is a sub-system of Aerometric Information Retrieval System (AIRS). AFS contains compliance data on air pollution point sources regulated by the U.S. EPA and/or state and local air regulatory agencies. This information comes from source reports by various stationary sources of air pollution, such as electric power plants, steel mills, factories, and universities, and provides information about the air pollutants they produce. Action, air program, air program pollutant, and general level plant data. It is used to track emissions and compliance data from industrial plants.

Date of Government Version: 10/12/2016 Date Data Arrived at EDR: 10/26/2016 Date Made Active in Reports: 02/03/2017

Number of Days to Update: 100

Source: EPA

Telephone: 202-564-2496 Last EDR Contact: 09/26/2017

Next Scheduled EDR Contact: 01/08/2018 Data Release Frequency: Annually

US AIRS MINOR: Air Facility System Data A listing of minor source facilities.

Date of Government Version: 10/12/2016 Date Data Arrived at EDR: 10/26/2016 Date Made Active in Reports: 02/03/2017

Number of Days to Update: 100

Source: EPA

Telephone: 202-564-2496 Last EDR Contact: 09/26/2017

Next Scheduled EDR Contact: 01/08/2018 Data Release Frequency: Annually

US MINES: Mines Master Index File

Contains all mine identification numbers issued for mines active or opened since 1971. The data also includes violation information.

Date of Government Version: 08/01/2019 Date Data Arrived at EDR: 08/27/2019 Date Made Active in Reports: 11/11/2019

Number of Days to Update: 76

Source: Department of Labor, Mine Safety and Health Administration

Telephone: 303-231-5959 Last EDR Contact: 08/27/2019

Next Scheduled EDR Contact: 12/09/2019 Data Release Frequency: Semi-Annually

MINES VIOLATIONS: MSHA Violation Assessment Data

Mines violation and assessment information. Department of Labor, Mine Safety & Health Administration.

Date of Government Version: 06/06/2019 Date Data Arrived at EDR: 06/06/2019 Date Made Active in Reports: 10/24/2019

Number of Days to Update: 140

Source: DOL, Mine Safety & Health Admi

Telephone: 202-693-9424 Last EDR Contact: 09/12/2019

Next Scheduled EDR Contact: 12/16/2019 Data Release Frequency: Quarterly

US MINES 2: Ferrous and Nonferrous Metal Mines Database Listing

This map layer includes ferrous (ferrous metal mines are facilities that extract ferrous metals, such as iron ore or molybdenum) and nonferrous (Nonferrous metal mines are facilities that extract nonferrous metals, such as gold, silver, copper, zinc, and lead) metal mines in the United States.

Date of Government Version: 12/05/2005 Date Data Arrived at EDR: 02/29/2008 Date Made Active in Reports: 04/18/2008

Number of Days to Update: 49

Source: USGS

Telephone: 703-648-7709 Last EDR Contact: 11/22/2019

Next Scheduled EDR Contact: 03/09/2020 Data Release Frequency: Varies

US MINES 3: Active Mines & Mineral Plants Database Listing

Active Mines and Mineral Processing Plant operations for commodities monitored by the Minerals Information Team of the USGS.

Date of Government Version: 04/14/2011 Date Data Arrived at EDR: 06/08/2011 Date Made Active in Reports: 09/13/2011

Number of Days to Update: 97

Source: USGS

Telephone: 703-648-7709 Last EDR Contact: 11/22/2019

Next Scheduled EDR Contact: 03/09/2020 Data Release Frequency: Varies

ABANDONED MINES: Abandoned Mines

An inventory of land and water impacted by past mining (primarily coal mining) is maintained by OSMRE to provide information needed to implement the Surface Mining Control and Reclamation Act of 1977 (SMCRA). The inventory contains information on the location, type, and extent of AML impacts, as well as, information on the cost associated with the reclamation of those problems. The inventory is based upon field surveys by State, Tribal, and OSMRE program officials. It is dynamic to the extent that it is modified as new problems are identified and existing problems are reclaimed.

Date of Government Version: 09/10/2019 Date Data Arrived at EDR: 09/10/2019 Date Made Active in Reports: 10/17/2019

Number of Days to Update: 37

Source: Department of Interior Telephone: 202-208-2609 Last EDR Contact: 09/10/2019

Next Scheduled EDR Contact: 12/23/2019 Data Release Frequency: Quarterly

FINDS: Facility Index System/Facility Registry System

Facility Index System. FINDS contains both facility information and 'pointers' to other sources that contain more detail. EDR includes the following FINDS databases in this report: PCS (Permit Compliance System), AIRS (Aerometric Information Retrieval System), DOCKET (Enforcement Docket used to manage and track information on civil judicial enforcement cases for all environmental statutes), FURS (Federal Underground Injection Control), C-DOCKET (Criminal Docket System used to track criminal enforcement actions for all environmental statutes), FFIS (Federal Facilities Information System), STATE (State Environmental Laws and Statutes), and PADS (PCB Activity Data System).

Date of Government Version: 05/03/2019 Date Data Arrived at EDR: 06/05/2019 Date Made Active in Reports: 09/03/2019

Number of Days to Update: 90

Source: EPA

Telephone: (415) 947-8000 Last EDR Contact: 09/04/2019

Next Scheduled EDR Contact: 12/16/2019 Data Release Frequency: Quarterly

DOCKET HWC: Hazardous Waste Compliance Docket Listing

A complete list of the Federal Agency Hazardous Waste Compliance Docket Facilities.

Date of Government Version: 05/31/2018 Date Data Arrived at EDR: 07/26/2018 Date Made Active in Reports: 10/05/2018

Number of Days to Update: 71

Source: Environmental Protection Agency

Telephone: 202-564-0527 Last EDR Contact: 11/20/2019

Next Scheduled EDR Contact: 03/09/2020 Data Release Frequency: Varies

UXO: Unexploded Ordnance Sites

A listing of unexploded ordnance site locations

Date of Government Version: 12/31/2017 Date Data Arrived at EDR: 01/17/2019 Date Made Active in Reports: 04/01/2019

Number of Days to Update: 74

Source: Department of Defense Telephone: 703-704-1564 Last EDR Contact: 10/10/2019

Next Scheduled EDR Contact: 01/27/2020 Data Release Frequency: Varies

ECHO: Enforcement & Compliance History Information

ECHO provides integrated compliance and enforcement information for about 800,000 regulated facilities nationwide.

Date of Government Version: 07/06/2019 Date Data Arrived at EDR: 07/09/2019 Date Made Active in Reports: 10/02/2019

Number of Days to Update: 85

Source: Environmental Protection Agency

Telephone: 202-564-2280 Last EDR Contact: 10/08/2019

Next Scheduled EDR Contact: 01/20/2020 Data Release Frequency: Quarterly

FUELS PROGRAM: EPA Fuels Program Registered Listing

This listing includes facilities that are registered under the Part 80 (Code of Federal Regulations) EPA Fuels

Programs. All companies now are required to submit new and updated registrations.

Date of Government Version: 08/19/2019 Date Data Arrived at EDR: 08/20/2019 Date Made Active in Reports: 11/11/2019

Number of Days to Update: 83

Source: EPA

Telephone: 800-385-6164 Last EDR Contact: 11/19/2019

Next Scheduled EDR Contact: 03/02/2020 Data Release Frequency: Quarterly

CA BOND EXP. PLAN: Bond Expenditure Plan

Department of Health Services developed a site-specific expenditure plan as the basis for an appropriation of

Hazardous Substance Cleanup Bond Act funds. It is not updated.

Date of Government Version: 01/01/1989 Date Data Arrived at EDR: 07/27/1994 Date Made Active in Reports: 08/02/1994

Number of Days to Update: 6

Source: Department of Health Services

Telephone: 916-255-2118 Last EDR Contact: 05/31/1994 Next Scheduled EDR Contact: N/A

Data Release Frequency: No Update Planned

CORTESE: "Cortese" Hazardous Waste & Substances Sites List

The sites for the list are designated by the State Water Resource Control Board (LUST), the Integrated Waste

Board (SWF/LS), and the Department of Toxic Substances Control (Cal-Sites).

Date of Government Version: 09/23/2019 Date Data Arrived at EDR: 09/24/2019 Date Made Active in Reports: 11/06/2019

Number of Days to Update: 43

Source: CAL EPA/Office of Emergency Information

Telephone: 916-323-3400 Last EDR Contact: 09/24/2019

Next Scheduled EDR Contact: 01/06/2020 Data Release Frequency: Quarterly

CUPA SAN FRANCISCO CO: CUPA Facility Listing

Cupa facilities

Date of Government Version: 08/01/2019 Date Data Arrived at EDR: 08/02/2019 Date Made Active in Reports: 10/09/2019

Number of Days to Update: 68

Source: San Francisco County Department of Environmental Health

Telephone: 415-252-3896 Last EDR Contact: 10/31/2019

Next Scheduled EDR Contact: 02/17/2020 Data Release Frequency: Varies

CUPA LIVERMORE-PLEASANTON: CUPA Facility Listing

list of facilities associated with the various CUPA programs in Livermore-Pleasanton

Date of Government Version: 05/01/2019 Date Data Arrived at EDR: 05/14/2019 Date Made Active in Reports: 07/17/2019

Number of Days to Update: 64

Source: Livermore-Pleasanton Fire Department

Telephone: 925-454-2361 Last EDR Contact: 11/14/2019

Next Scheduled EDR Contact: 02/24/2020 Data Release Frequency: Varies

DRYCLEANERS: Cleaner Facilities

A list of drycleaner related facilities that have EPA ID numbers. These are facilities with certain SIC codes: power laundries, family and commercial; garment pressing and cleaner's agents; linen supply; coin-operated laundries and cleaning; drycleaning plants, except rugs; carpet and upholster cleaning; industrial launderers; laundry and garment services.

Date of Government Version: 06/04/2019 Date Data Arrived at EDR: 06/28/2019 Date Made Active in Reports: 08/22/2019

Number of Days to Update: 55

Source: Department of Toxic Substance Control

Telephone: 916-327-4498 Last EDR Contact: 08/28/2019

Next Scheduled EDR Contact: 12/16/2019 Data Release Frequency: Annually

DRYCLEAN AVAQMD: Antelope Valley Air Quality Management District Drycleaner Listing A listing of dry cleaners in the Antelope Valley Air Quality Management District.

Date of Government Version: 08/28/2019 Date Data Arrived at EDR: 08/30/2019 Date Made Active in Reports: 10/29/2019

Number of Days to Update: 60

Source: Antelope Valley Air Quality Management District

Telephone: 661-723-8070 Last EDR Contact: 08/28/2019

Next Scheduled EDR Contact: 12/16/2019 Data Release Frequency: Varies

DRYCLEAN SOUTH COAST: South Coast Air Quality Management District Drycleaner Listing

A listing of dry cleaners in the South Coast Air Quality Management District

Date of Government Version: 09/27/2019 Date Data Arrived at EDR: 10/01/2019 Date Made Active in Reports: 11/07/2019

Number of Days to Update: 37

Source: South Coast Air Quality Management District

Telephone: 909-396-3211 Last EDR Contact: 11/20/2019

Next Scheduled EDR Contact: 03/09/2020 Data Release Frequency: Varies

EMI: Emissions Inventory Data

Toxics and criteria pollutant emissions data collected by the ARB and local air pollution agencies.

Date of Government Version: 12/31/2017 Date Data Arrived at EDR: 06/24/2019 Date Made Active in Reports: 08/22/2019

Number of Days to Update: 59

Source: California Air Resources Board

Telephone: 916-322-2990 Last EDR Contact: 09/18/2019

Next Scheduled EDR Contact: 12/30/2019 Data Release Frequency: Varies

ENF: Enforcement Action Listing

A listing of Water Board Enforcement Actions. Formal is everything except Oral/Verbal Communication, Notice of Violation, Expedited Payment Letter, and Staff Enforcement Letter.

Date of Government Version: 07/19/2019 Date Data Arrived at EDR: 07/22/2019 Date Made Active in Reports: 09/26/2019

Number of Days to Update: 66

Source: State Water Resoruces Control Board

Telephone: 916-445-9379 Last EDR Contact: 10/30/2019

Next Scheduled EDR Contact: 02/02/2020

Data Release Frequency: Varies

Financial Assurance 1: Financial Assurance Information Listing

Financial Assurance information

Date of Government Version: 07/19/2019 Date Data Arrived at EDR: 07/23/2019 Date Made Active in Reports: 09/30/2019

Number of Days to Update: 69

Source: Department of Toxic Substances Control

Telephone: 916-255-3628 Last EDR Contact: 10/17/2019

Next Scheduled EDR Contact: 02/03/2020 Data Release Frequency: Varies

Financial Assurance 2: Financial Assurance Information Listing

A listing of financial assurance information for solid waste facilities. Financial assurance is intended to ensure that resources are available to pay for the cost of closure, post-closure care, and corrective measures if the owner or operator of a regulated facility is unable or unwilling to pay.

Date of Government Version: 08/16/2019 Date Data Arrived at EDR: 08/20/2019 Date Made Active in Reports: 10/18/2019

Number of Days to Update: 59

Source: California Integrated Waste Management Board

Telephone: 916-341-6066 Last EDR Contact: 11/07/2019

Next Scheduled EDR Contact: 02/24/2020 Data Release Frequency: Varies

HAZNET: Facility and Manifest Data

Facility and Manifest Data. The data is extracted from the copies of hazardous waste manifests received each year by the DTSC. The annual volume of manifests is typically 700,000 - 1,000,000 annually, representing approximately 350,000 - 500,000 shipments. Data are from the manifests submitted without correction, and therefore many contain some invalid values for data elements such as generator ID, TSD ID, waste category, and disposal method. This database begins with calendar year 1993.

Date of Government Version: 12/31/2017 Date Data Arrived at EDR: 05/29/2019 Date Made Active in Reports: 07/22/2019

Number of Days to Update: 54

Source: California Environmental Protection Agency

Telephone: 916-255-1136 Last EDR Contact: 10/11/2019

Next Scheduled EDR Contact: 01/20/2020 Data Release Frequency: Annually

ICE: ICE

Contains data pertaining to the Permitted Facilities with Inspections / Enforcements sites tracked in Envirostor.

Date of Government Version: 08/19/2019 Date Data Arrived at EDR: 08/20/2019 Date Made Active in Reports: 10/18/2019

Number of Days to Update: 59

Source: Department of Toxic Subsances Control

Telephone: 877-786-9427 Last EDR Contact: 11/19/2019

Next Scheduled EDR Contact: 03/02/2020 Data Release Frequency: Quarterly

HIST CORTESE: Hazardous Waste & Substance Site List

The sites for the list are designated by the State Water Resource Control Board [LUST], the Integrated Waste Board [SWF/LS], and the Department of Toxic Substances Control [CALSITES]. This listing is no longer updated by the state agency.

Date of Government Version: 04/01/2001 Date Data Arrived at EDR: 01/22/2009 Date Made Active in Reports: 04/08/2009

Number of Days to Update: 76

Source: Department of Toxic Substances Control

Telephone: 916-323-3400 Last EDR Contact: 01/22/2009 Next Scheduled EDR Contact: N/A

Data Release Frequency: No Update Planned

HWP: EnviroStor Permitted Facilities Listing

Detailed information on permitted hazardous waste facilities and corrective action ("cleanups") tracked in EnviroStor.

Date of Government Version: 08/19/2019 Date Data Arrived at EDR: 08/20/2019 Date Made Active in Reports: 10/18/2019

Number of Days to Update: 59

Source: Department of Toxic Substances Control

Telephone: 916-323-3400 Last EDR Contact: 11/19/2019

Next Scheduled EDR Contact: 03/02/2020 Data Release Frequency: Quarterly

HWT: Registered Hazardous Waste Transporter Database

A listing of hazardous waste transporters. In California, unless specifically exempted, it is unlawful for any person to transport hazardous wastes unless the person holds a valid registration issued by DTSC. A hazardous waste transporter registration is valid for one year and is assigned a unique registration number.

Date of Government Version: 10/07/2019 Date Data Arrived at EDR: 10/08/2019 Date Made Active in Reports: 11/07/2019

Number of Days to Update: 30

Source: Department of Toxic Substances Control

Telephone: 916-440-7145 Last EDR Contact: 10/08/2019

Next Scheduled EDR Contact: 01/20/2020 Data Release Frequency: Quarterly

MINES: Mines Site Location Listing

A listing of mine site locations from the Office of Mine Reclamation.

Date of Government Version: 09/09/2019 Date Data Arrived at EDR: 09/09/2019 Date Made Active in Reports: 11/05/2019

Number of Days to Update: 57

Source: Department of Conservation Telephone: 916-322-1080

Last EDR Contact: 09/09/2019

Next Scheduled EDR Contact: 12/23/2019 Data Release Frequency: Quarterly

MWMP: Medical Waste Management Program Listing

The Medical Waste Management Program (MWMP) ensures the proper handling and disposal of medical waste by permitting and inspecting medical waste Offsite Treatment Facilities (PDF) and Transfer Stations (PDF) throughout the

state. MWMP also oversees all Medical Waste Transporters.

Date of Government Version: 07/19/2019 Date Data Arrived at EDR: 09/04/2019 Date Made Active in Reports: 11/05/2019

Number of Days to Update: 62

Source: Department of Public Health

Telephone: 916-558-1784 Last EDR Contact: 09/04/2019

Next Scheduled EDR Contact: 12/16/2019

Data Release Frequency: Varies

NPDES: NPDES Permits Listing

A listing of NPDES permits, including stormwater.

Date of Government Version: 08/12/2019 Date Data Arrived at EDR: 08/13/2019 Date Made Active in Reports: 10/16/2019

Number of Days to Update: 64

Source: State Water Resources Control Board

Telephone: 916-445-9379 Last EDR Contact: 11/12/2019

Next Scheduled EDR Contact: 02/24/2020 Data Release Frequency: Quarterly

PEST LIC: Pesticide Regulation Licenses Listing

A listing of licenses and certificates issued by the Department of Pesticide Regulation. The DPR issues licenses and/or certificates to: Persons and businesses that apply or sell pesticides; Pest control dealers and brokers; Persons who advise on agricultural pesticide applications.

Date of Government Version: 09/03/2019 Date Data Arrived at EDR: 09/04/2019 Date Made Active in Reports: 11/05/2019

Number of Days to Update: 62

Source: Department of Pesticide Regulation

Telephone: 916-445-4038 Last EDR Contact: 09/04/2019

Next Scheduled EDR Contact: 12/16/2019 Data Release Frequency: Quarterly

PROC: Certified Processors Database A listing of certified processors.

> Date of Government Version: 09/09/2019 Date Data Arrived at EDR: 09/09/2019 Date Made Active in Reports: 11/05/2019

Number of Days to Update: 57

Source: Department of Conservation

Telephone: 916-323-3836 Last EDR Contact: 09/09/2019

Next Scheduled EDR Contact: 12/23/2019 Data Release Frequency: Quarterly

NOTIFY 65: Proposition 65 Records

Listings of all Proposition 65 incidents reported to counties by the State Water Resources Control Board and the Regional Water Quality Control Board. This database is no longer updated by the reporting agency.

Date of Government Version: 09/16/2019 Date Data Arrived at EDR: 09/18/2019 Date Made Active in Reports: 11/06/2019

Number of Days to Update: 49

Source: State Water Resources Control Board

Telephone: 916-445-3846 Last EDR Contact: 09/16/2019

Next Scheduled EDR Contact: 12/30/2019
Data Release Frequency: No Update Planned

UIC: UIC Listing

A listing of wells identified as underground injection wells, in the California Oil and Gas Wells database.

Date of Government Version: 08/20/2019 Date Data Arrived at EDR: 08/20/2019 Date Made Active in Reports: 11/18/2019

Number of Days to Update: 90

Source: Deaprtment of Conservation

Telephone: 916-445-2408 Last EDR Contact: 08/20/2019

Next Scheduled EDR Contact: 12/23/2019 Data Release Frequency: Varies

UIC GEO: Underground Injection Control Sites (GEOTRACKER)

Underground control injection sites

Date of Government Version: 09/09/2019 Date Data Arrived at EDR: 09/09/2019 Date Made Active in Reports: 11/01/2019

Number of Days to Update: 53

Source: State Water Resource Control Board

Telephone: 866-480-1028 Last EDR Contact: 09/09/2019

Next Scheduled EDR Contact: 12/23/2019

Data Release Frequency: Varies

WASTEWATER PITS: Oil Wastewater Pits Listing

Water officials discovered that oil producers have been dumping chemical-laden wastewater into hundreds of unlined pits that are operating without proper permits. Inspections completed by the Central Valley Regional Water Quality Control Board revealed the existence of previously unidentified waste sites. The water boards review found that more than one-third of the region's active disposal pits are operating without permission.

Date of Government Version: 05/08/2018 Date Data Arrived at EDR: 07/11/2018 Date Made Active in Reports: 09/13/2018

Number of Days to Update: 64

Source: RWQCB, Central Valley Region

Telephone: 559-445-5577 Last EDR Contact: 10/11/2019

Next Scheduled EDR Contact: 01/20/2020

Data Release Frequency: Varies

WDS: Waste Discharge System

Sites which have been issued waste discharge requirements.

Date of Government Version: 06/19/2007 Date Data Arrived at EDR: 06/20/2007 Date Made Active in Reports: 06/29/2007

Number of Days to Update: 9

Source: State Water Resources Control Board

Telephone: 916-341-5227 Last EDR Contact: 11/14/2019

Next Scheduled EDR Contact: 03/02/2020 Data Release Frequency: No Update Planned

WIP: Well Investigation Program Case List

Well Investigation Program case in the San Gabriel and San Fernando Valley area.

Date of Government Version: 07/03/2009 Date Data Arrived at EDR: 07/21/2009 Date Made Active in Reports: 08/03/2009

Number of Days to Update: 13

Source: Los Angeles Water Quality Control Board

Telephone: 213-576-6726 Last EDR Contact: 09/19/2019

Next Scheduled EDR Contact: 01/06/2020 Data Release Frequency: No Update Planned

MILITARY PRIV SITES: Military Privatized Sites (GEOTRACKER)

Military privatized sites

Date of Government Version: 09/09/2019 Date Data Arrived at EDR: 09/09/2019 Date Made Active in Reports: 11/01/2019

Number of Days to Update: 53

Source: State Water Resources Control Board

Telephone: 866-480-1028 Last EDR Contact: 09/09/2019

Next Scheduled EDR Contact: 12/23/2019

Data Release Frequency: Varies

PROJECT: Project Sites (GEOTRACKER)

Projects sites

Date of Government Version: 09/09/2019 Date Data Arrived at EDR: 09/09/2019 Date Made Active in Reports: 11/01/2019

Number of Days to Update: 53

Source: State Water Resources Control Board

Telephone: 866-480-1028 Last EDR Contact: 09/09/2019

Next Scheduled EDR Contact: 12/23/2019 Data Release Frequency: Varies

WDR: Waste Discharge Requirements Listing

In general, the Waste Discharge Requirements (WDRs) Program (sometimes also referred to as the "Non Chapter 15 (Non 15) Program") regulates point discharges that are exempt pursuant to Subsection 20090 of Title 27 and not subject to the Federal Water Pollution Control Act. Exemptions from Title 27 may be granted for nine categories of discharges (e.g., sewage, wastewater, etc.) that meet, and continue to meet, the preconditions listed for each specific exemption. The scope of the WDRs Program also includes the discharge of wastes classified as inert, pursuant to section 20230 of Title 27.

Date of Government Version: 09/09/2019 Date Data Arrived at EDR: 09/09/2019 Date Made Active in Reports: 11/06/2019

Number of Days to Update: 58

Source: State Water Resources Control Board

Telephone: 916-341-5810 Last EDR Contact: 09/09/2019

Next Scheduled EDR Contact: 12/23/2019 Data Release Frequency: Quarterly

CIWQS: California Integrated Water Quality System

The California Integrated Water Quality System (CIWQS) is a computer system used by the State and Regional Water Quality Control Boards to track information about places of environmental interest, manage permits and other orders, track inspections, and manage violations and enforcement activities.

Date of Government Version: 09/03/2019 Date Data Arrived at EDR: 09/04/2019 Date Made Active in Reports: 11/05/2019

Number of Days to Update: 62

Source: State Water Resources Control Board

Telephone: 866-794-4977 Last EDR Contact: 09/04/2019

Next Scheduled EDR Contact: 12/16/2019

Data Release Frequency: Varies

CERS: CalEPA Regulated Site Portal Data

The CalEPA Regulated Site Portal database combines data about environmentally regulated sites and facilities in California into a single database. It combines data from a variety of state and federal databases, and provides an overview of regulated activities across the spectrum of environmental programs for any given location in California. These activities include hazardous materials and waste, state and federal cleanups, impacted ground and surface waters, and toxic materials

Date of Government Version: 08/14/2019 Date Data Arrived at EDR: 08/14/2019 Date Made Active in Reports: 08/21/2019

Number of Days to Update: 7

Source: California Environmental Protection Agency

Telephone: 916-323-2514 Last EDR Contact: 10/22/2019

Next Scheduled EDR Contact: 02/03/2020 Data Release Frequency: Varies

NON-CASE INFO: Non-Case Information Sites (GEOTRACKER)

Non-Case Information sites

Date of Government Version: 09/09/2019 Date Data Arrived at EDR: 09/09/2019 Date Made Active in Reports: 11/01/2019

Number of Days to Update: 53

Source: State Water Resources Control Board

Telephone: 866-480-1028 Last EDR Contact: 09/09/2019

Next Scheduled EDR Contact: 12/23/2019 Data Release Frequency: Varies

OTHER OIL GAS: Other Oil & Gas Projects Sites (GEOTRACKER)

Other Oil & Gas Projects sites

Date of Government Version: 09/09/2019 Date Data Arrived at EDR: 09/09/2019 Date Made Active in Reports: 11/01/2019

Number of Days to Update: 53

Source: State Water Resources Control Board

Telephone: 866-480-1028 Last EDR Contact: 09/09/2019

Next Scheduled EDR Contact: 12/23/2019 Data Release Frequency: Varies

PROD WATER PONDS: Produced Water Ponds Sites (GEOTRACKER)

Produced water ponds sites

Date of Government Version: 09/09/2019 Date Data Arrived at EDR: 09/09/2019 Date Made Active in Reports: 11/01/2019

Number of Days to Update: 53

Source: State Water Resources Control Board

Telephone: 866-480-1028 Last EDR Contact: 09/09/2019

Next Scheduled EDR Contact: 12/23/2019 Data Release Frequency: Varies

SAMPLING POINT: Sampling Point? Public Sites (GEOTRACKER)

Sampling point - public sites

Date of Government Version: 09/09/2019 Date Data Arrived at EDR: 09/09/2019 Date Made Active in Reports: 11/01/2019

Number of Days to Update: 53

Source: State Water Resources Control Board

Telephone: 866-480-1028 Last EDR Contact: 09/09/2019

Next Scheduled EDR Contact: 12/23/2019

Data Release Frequency: Varies

WELL STIM PROJ: Well Stimulation Project (GEOTRACKER)

Includes areas of groundwater monitoring plans, a depiction of the monitoring network, and the facilities, boundaries, and subsurface characteristics of the oilfield and the features (oil and gas wells, produced water ponds, UIC wells, water supply wells, etc?) being monitored

Date of Government Version: 09/09/2019

Date Data Arrived at EDR: 09/09/2019 Date Made Active in Reports: 11/01/2019

Number of Days to Update: 53

Source: State Water Resources Control Board

Telephone: 866-480-1028 Last EDR Contact: 09/09/2019

Next Scheduled EDR Contact: 12/23/2019

Data Release Frequency: Varies

MINES MRDS: Mineral Resources Data System

Mineral Resources Data System

Date of Government Version: 04/06/2018 Date Data Arrived at EDR: 10/21/2019 Date Made Active in Reports: 10/24/2019

Number of Days to Update: 3

Source: USGS

Telephone: 703-648-6533 Last EDR Contact: 11/22/2019

Next Scheduled EDR Contact: 03/09/2020 Data Release Frequency: Varies

EDR HIGH RISK HISTORICAL RECORDS

EDR Exclusive Records

EDR MGP: EDR Proprietary Manufactured Gas Plants

The EDR Proprietary Manufactured Gas Plant Database includes records of coal gas plants (manufactured gas plants) compiled by EDR's researchers. Manufactured gas sites were used in the United States from the 1800's to 1950's to produce a gas that could be distributed and used as fuel. These plants used whale oil, rosin, coal, or a mixture of coal, oil, and water that also produced a significant amount of waste. Many of the byproducts of the gas production, such as coal tar (oily waste containing volatile and non-volatile chemicals), sludges, oils and other compounds are potentially hazardous to human health and the environment. The byproduct from this process was frequently disposed of directly at the plant site and can remain or spread slowly, serving as a continuous source of soil and groundwater contamination.

Date of Government Version: N/A Date Data Arrived at EDR: N/A Date Made Active in Reports: N/A

Number of Days to Update: N/A

Source: EDR, Inc. Telephone: N/A Last EDR Contact: N/A

Next Scheduled EDR Contact: N/A

Data Release Frequency: No Update Planned

EDR Hist Auto: EDR Exclusive Historical Auto Stations

EDR has searched selected national collections of business directories and has collected listings of potential gas station/filling station/service station sites that were available to EDR researchers. EDR's review was limited to those categories of sources that might, in EDR's opinion, include gas station/filling station/service station establishments. The categories reviewed included, but were not limited to gas, gas station, gasoline station, filling station, auto, automobile repair, auto service station, service station, etc. This database falls within a category of information EDR classifies as "High Risk Historical Records", or HRHR. EDR's HRHR effort presents unique and sometimes proprietary data about past sites and operations that typically create environmental concerns, but may not show up in current government records searches.

Date of Government Version: N/A Date Data Arrived at EDR: N/A Date Made Active in Reports: N/A Number of Days to Update: N/A Source: EDR, Inc.
Telephone: N/A
Last EDR Contact: N/A

Next Scheduled EDR Contact: N/A Data Release Frequency: Varies

EDR Hist Cleaner: EDR Exclusive Historical Cleaners

EDR has searched selected national collections of business directories and has collected listings of potential dry cleaner sites that were available to EDR researchers. EDR's review was limited to those categories of sources that might, in EDR's opinion, include dry cleaning establishments. The categories reviewed included, but were not limited to dry cleaners, cleaners, laundry, laundromat, cleaning/laundry, wash & dry etc. This database falls within a category of information EDR classifies as "High Risk Historical Records", or HRHR. EDR's HRHR effort presents unique and sometimes proprietary data about past sites and operations that typically create environmental concerns, but may not show up in current government records searches.

Date of Government Version: N/A Source: EDR, Inc.
Date Data Arrived at EDR: N/A Telephone: N/A
Date Made Active in Reports: N/A Last EDR Contact: N/A

Number of Days to Update: N/A Next Scheduled EDR Contact: N/A Data Release Frequency: Varies

EDR RECOVERED GOVERNMENT ARCHIVES

Exclusive Recovered Govt. Archives

RGA LF: Recovered Government Archive Solid Waste Facilities List

The EDR Recovered Government Archive Landfill database provides a list of landfills derived from historical databases and includes many records that no longer appear in current government lists. Compiled from Records formerly available from the Department of Resources Recycling and Recovery in California.

Date of Government Version: N/A Date Data Arrived at EDR: 07/01/2013 Date Made Active in Reports: 01/13/2014 Number of Days to Update: 196 Source: Department of Resources Recycling and Recovery Telephone: N/A

Last EDR Contact: 06/01/2012 Next Scheduled EDR Contact: N/A Data Release Frequency: Varies

RGA LUST: Recovered Government Archive Leaking Underground Storage Tank

The EDR Recovered Government Archive Leaking Underground Storage Tank database provides a list of LUST incidents derived from historical databases and includes many records that no longer appear in current government lists. Compiled from Records formerly available from the State Water Resources Control Board in California.

Date of Government Version: N/A Date Data Arrived at EDR: 07/01/2013 Date Made Active in Reports: 12/30/2013 Number of Days to Update: 182 Source: State Water Resources Control Board

Telephone: N/A

Last EDR Contact: 06/01/2012 Next Scheduled EDR Contact: N/A Data Release Frequency: Varies

COUNTY RECORDS

ALAMEDA COUNTY:

CS ALAMEDA: Contaminated Sites

A listing of contaminated sites overseen by the Toxic Release Program (oil and groundwater contamination from chemical releases and spills) and the Leaking Underground Storage Tank Program (soil and ground water contamination from leaking petroleum USTs).

Date of Government Version: 01/09/2019 Date Data Arrived at EDR: 01/11/2019 Date Made Active in Reports: 03/05/2019 Number of Days to Update: 53 Source: Alameda County Environmental Health Services

Telephone: 510-567-6700 Last EDR Contact: 10/02/2019

Next Scheduled EDR Contact: 01/20/2020 Data Release Frequency: Semi-Annually

UST ALAMEDA: Underground Tanks

Underground storage tank sites located in Alameda county.

Date of Government Version: 10/02/2019 Date Data Arrived at EDR: 10/03/2019 Date Made Active in Reports: 11/06/2019

Number of Days to Update: 34

Source: Alameda County Environmental Health Services

Telephone: 510-567-6700 Last EDR Contact: 10/02/2019

Next Scheduled EDR Contact: 04/24/2047 Data Release Frequency: Semi-Annually

AMADOR COUNTY:

CUPA AMADOR: CUPA Facility List

Cupa Facility List

Date of Government Version: 09/06/2019 Date Data Arrived at EDR: 09/10/2019 Date Made Active in Reports: 10/31/2019

Number of Days to Update: 51

Source: Amador County Environmental Health

Telephone: 209-223-6439 Last EDR Contact: 08/28/2019

Next Scheduled EDR Contact: 12/16/2019

Data Release Frequency: Varies

BUTTE COUNTY:

CUPA BUTTE: CUPA Facility Listing

Cupa facility list.

Date of Government Version: 04/21/2017 Date Data Arrived at EDR: 04/25/2017 Date Made Active in Reports: 08/09/2017

Number of Days to Update: 106

Source: Public Health Department Telephone: 530-538-7149 Last EDR Contact: 10/02/2019

Next Scheduled EDR Contact: 01/20/2020 Data Release Frequency: No Update Planned

CALVERAS COUNTY:

CUPA CALVERAS: CUPA Facility Listing

Cupa Facility Listing

Date of Government Version: 08/05/2019 Date Data Arrived at EDR: 08/07/2019 Date Made Active in Reports: 10/09/2019

Number of Days to Update: 63

Source: Calveras County Environmental Health

Telephone: 209-754-6399 Last EDR Contact: 09/23/2019

Next Scheduled EDR Contact: 01/06/2020 Data Release Frequency: Quarterly

COLUSA COUNTY:

CUPA COLUSA: CUPA Facility List

Cupa facility list.

Date of Government Version: 08/14/2019 Date Data Arrived at EDR: 08/20/2019 Date Made Active in Reports: 10/18/2019

Number of Days to Update: 59

Source: Health & Human Services Telephone: 530-458-0396 Last EDR Contact: 10/31/2019

Next Scheduled EDR Contact: 02/17/2020 Data Release Frequency: Semi-Annually

CONTRA COSTA COUNTY:

SL CONTRA COSTA: Site List

List includes sites from the underground tank, hazardous waste generator and business plan/2185 programs.

Date of Government Version: 08/20/2019 Date Data Arrived at EDR: 08/23/2019 Date Made Active in Reports: 10/22/2019

Number of Days to Update: 60

Source: Contra Costa Health Services Department

Telephone: 925-646-2286 Last EDR Contact: 10/28/2019

Next Scheduled EDR Contact: 02/10/2020 Data Release Frequency: Semi-Annually

DEL NORTE COUNTY:

CUPA DEL NORTE: CUPA Facility List

Cupa Facility list

Date of Government Version: 07/30/2019 Date Data Arrived at EDR: 08/02/2019 Date Made Active in Reports: 10/09/2019

Number of Days to Update: 68

Source: Del Norte County Environmental Health Division

Telephone: 707-465-0426 Last EDR Contact: 10/25/2019

Next Scheduled EDR Contact: 02/10/2020

Data Release Frequency: Varies

EL DORADO COUNTY:

CUPA EL DORADO: CUPA Facility List

CUPA facility list.

Date of Government Version: 09/06/2019 Date Data Arrived at EDR: 09/12/2019 Date Made Active in Reports: 10/31/2019

Number of Days to Update: 49

Source: El Dorado County Environmental Management Department

Telephone: 530-621-6623 Last EDR Contact: 10/28/2019

Next Scheduled EDR Contact: 02/10/2020

Data Release Frequency: Varies

FRESNO COUNTY:

CUPA FRESNO: CUPA Resources List

Certified Unified Program Agency. CUPA's are responsible for implementing a unified hazardous materials and hazardous waste management regulatory program. The agency provides oversight of businesses that deal with hazardous materials, operate underground storage tanks or aboveground storage tanks.

Date of Government Version: 07/11/2019 Date Data Arrived at EDR: 07/11/2019 Date Made Active in Reports: 09/20/2019

Number of Days to Update: 71

Source: Dept. of Community Health Telephone: 559-445-3271 Last EDR Contact: 10/09/2019

Next Scheduled EDR Contact: 01/13/2020 Data Release Frequency: Semi-Annually

GLENN COUNTY:

CUPA GLENN: CUPA Facility List

Cupa facility list

Date of Government Version: 01/22/2018 Date Data Arrived at EDR: 01/24/2018 Date Made Active in Reports: 03/14/2018

Number of Days to Update: 49

Source: Glenn County Air Pollution Control District

Telephone: 830-934-6500 Last EDR Contact: 10/17/2019

Next Scheduled EDR Contact: 02/03/2020 Data Release Frequency: No Update Planned

HUMBOLDT COUNTY:

CUPA HUMBOLDT: CUPA Facility List

CUPA facility list.

Date of Government Version: 07/08/2019 Date Data Arrived at EDR: 07/10/2019 Date Made Active in Reports: 09/20/2019

Number of Days to Update: 72

Source: Humboldt County Environmental Health

Telephone: N/A

Last EDR Contact: 10/30/2019

Next Scheduled EDR Contact: 03/02/2020 Data Release Frequency: Semi-Annually

IMPERIAL COUNTY:

CUPA IMPERIAL: CUPA Facility List

Cupa facility list.

Date of Government Version: 07/19/2019 Date Data Arrived at EDR: 07/23/2019 Date Made Active in Reports: 09/26/2019

Number of Days to Update: 65

Source: San Diego Border Field Office

Telephone: 760-339-2777 Last EDR Contact: 10/17/2019

Next Scheduled EDR Contact: 02/03/2020

Data Release Frequency: Varies

INYO COUNTY:

CUPA INYO: CUPA Facility List

Cupa facility list.

Date of Government Version: 04/02/2018 Date Data Arrived at EDR: 04/03/2018 Date Made Active in Reports: 06/14/2018

Number of Days to Update: 72

Source: Inyo County Environmental Health Services

Telephone: 760-878-0238 Last EDR Contact: 11/14/2019

Next Scheduled EDR Contact: 06/04/2018

Data Release Frequency: Varies

KERN COUNTY:

UST KERN: Underground Storage Tank Sites & Tank Listing

Kern County Sites and Tanks Listing.

Date of Government Version: 08/01/2019 Date Data Arrived at EDR: 08/06/2019 Date Made Active in Reports: 10/08/2019

Number of Days to Update: 63

Source: Kern County Environment Health Services Department

Telephone: 661-862-8700 Last EDR Contact: 10/31/2019

Next Scheduled EDR Contact: 02/17/2020 Data Release Frequency: Quarterly

KINGS COUNTY:

CUPA KINGS: CUPA Facility List

A listing of sites included in the county's Certified Unified Program Agency database. California's Secretary for Environmental Protection established the unified hazardous materials and hazardous waste regulatory program as required by chapter 6.11 of the California Health and Safety Code. The Unified Program consolidates the administration, permits, inspections, and enforcement activities.

Date of Government Version: 08/14/2019 Date Data Arrived at EDR: 08/20/2019 Date Made Active in Reports: 10/18/2019

Number of Days to Update: 59

Source: Kings County Department of Public Health

Telephone: 559-584-1411 Last EDR Contact: 11/25/2019

Next Scheduled EDR Contact: 03/02/2020

Data Release Frequency: Varies

LAKE COUNTY:

CUPA LAKE: CUPA Facility List

Cupa facility list

Date of Government Version: 08/16/2019 Date Data Arrived at EDR: 08/20/2019 Date Made Active in Reports: 10/18/2019

Number of Days to Update: 59

Source: Lake County Environmental Health

Telephone: 707-263-1164 Last EDR Contact: 10/15/2019

Next Scheduled EDR Contact: 01/27/2020 Data Release Frequency: Varies

LASSEN COUNTY:

CUPA LASSEN: CUPA Facility List

Cupa facility list

Date of Government Version: 07/22/2019 Date Data Arrived at EDR: 07/23/2019 Date Made Active in Reports: 09/26/2019

Number of Days to Update: 65

Source: Lassen County Environmental Health

Telephone: 530-251-8528 Last EDR Contact: 10/17/2019

Next Scheduled EDR Contact: 02/03/2020

Data Release Frequency: Varies

LOS ANGELES COUNTY:

AOCONCERN: Key Areas of Concerns in Los Angeles County

San Gabriel Valley areas where VOC contamination is at or above the MCL as designated by region 9 EPA office. Date of Government Version: 3/30/2009 Exide Site area is a cleanup plan of lead-impacted soil surrounding the former

Exide Facility as designated by the DTSC. Date of Government Version: 7/17/2017

Date of Government Version: 03/30/2009 Date Data Arrived at EDR: 03/31/2009 Date Made Active in Reports: 10/23/2009

Number of Days to Update: 206

Source: N/A Telephone: N/A

Last EDR Contact: 09/12/2019

Next Scheduled EDR Contact: 12/30/2019
Data Release Frequency: No Update Planned

HMS LOS ANGELES: HMS: Street Number List

Industrial Waste and Underground Storage Tank Sites.

Date of Government Version: 09/26/2019 Date Data Arrived at EDR: 10/04/2019 Date Made Active in Reports: 11/07/2019

Number of Days to Update: 34

Source: Department of Public Works

Telephone: 626-458-3517 Last EDR Contact: 10/02/2019

Next Scheduled EDR Contact: 01/20/2020 Data Release Frequency: Semi-Annually

LF LOS ANGELES: List of Solid Waste Facilities Solid Waste Facilities in Los Angeles County.

> Date of Government Version: 07/15/2019 Date Data Arrived at EDR: 07/17/2019 Date Made Active in Reports: 09/26/2019

Number of Days to Update: 71

Source: La County Department of Public Works

Telephone: 818-458-5185 Last EDR Contact: 10/16/2019

Next Scheduled EDR Contact: 01/27/2020

Data Release Frequency: Varies

LF LOS ANGELES CITY: City of Los Angeles Landfills

Landfills owned and maintained by the City of Los Angeles.

Date of Government Version: 01/01/2019 Date Data Arrived at EDR: 01/15/2019 Date Made Active in Reports: 03/07/2019

Number of Days to Update: 51

Source: Engineering & Construction Division

Telephone: 213-473-7869 Last EDR Contact: 10/09/2019

Next Scheduled EDR Contact: 01/27/2020

Data Release Frequency: Varies

LOS ANGELES AST: Active & Inactive AST Inventory

A listing of active & inactive above ground petroleum storage tank site locations, located in the City of Los Angeles.

Date of Government Version: 06/01/2019 Date Data Arrived at EDR: 06/25/2019 Date Made Active in Reports: 08/22/2019

Number of Days to Update: 58

Source: Los Angeles Fire Department

Telephone: 213-978-3800 Last EDR Contact: 09/27/2019

Next Scheduled EDR Contact: 01/06/2020 Data Release Frequency: Varies

LOS ANGELES CO LF METHANE: Methane Producing Landfills

This data was created on April 30, 2012 to represent known disposal sites in Los Angeles County that may produce and emanate methane gas. The shapefile contains disposal sites within Los Angeles County that once accepted degradable refuse material. Information used to create this data was extracted from a landfill survey performed by County Engineers (Major Waste System Map, 1973) as well as historical records from CalRecycle, Regional Water Quality Control Board, and Los Angeles County Department of Public Health

Date of Government Version: 04/30/2012 Date Data Arrived at EDR: 04/17/2019 Date Made Active in Reports: 05/29/2019

Number of Days to Update: 42

Source: Los Angeles County Department of Public Works

Telephone: 626-458-6973 Last EDR Contact: 10/18/2019

Next Scheduled EDR Contact: 01/27/2020 Data Release Frequency: No Update Planned

LOS ANGELES HM: Active & Inactive Hazardous Materials Inventory

A listing of active & inactive hazardous materials facility locations, located in the City of Los Angeles.

Date of Government Version: 06/01/2019 Date Data Arrived at EDR: 06/25/2019 Date Made Active in Reports: 08/22/2019

Number of Days to Update: 58

Source: Los Angeles Fire Department

Telephone: 213-978-3800 Last EDR Contact: 09/27/2019

Next Scheduled EDR Contact: 01/06/2020

Data Release Frequency: Varies

LOS ANGELES UST: Active & Inactive UST Inventory

A listing of active & inactive underground storage tank site locations and underground storage tank historical sites, located in the City of Los Angeles.

Date of Government Version: 06/01/2019 Date Data Arrived at EDR: 06/25/2019 Date Made Active in Reports: 08/22/2019

Number of Days to Update: 58

Source: Los Angeles Fire Department

Telephone: 213-978-3800 Last EDR Contact: 09/27/2019

Next Scheduled EDR Contact: 01/06/2020

Data Release Frequency: Varies

SITE MIT LOS ANGELES: Site Mitigation List

Industrial sites that have had some sort of spill or complaint.

Date of Government Version: 07/15/2019 Date Data Arrived at EDR: 07/17/2019 Date Made Active in Reports: 08/05/2019

Number of Days to Update: 19

Source: Community Health Services

Telephone: 323-890-7806 Last EDR Contact: 10/29/2019

Next Scheduled EDR Contact: 01/27/2020 Data Release Frequency: Annually

UST EL SEGUNDO: City of El Segundo Underground Storage Tank

Underground storage tank sites located in El Segundo city.

Date of Government Version: 01/21/2017 Date Data Arrived at EDR: 04/19/2017 Date Made Active in Reports: 05/10/2017

Number of Days to Update: 21

Source: City of El Segundo Fire Department

Telephone: 310-524-2236 Last EDR Contact: 10/09/2019

Next Scheduled EDR Contact: 01/27/2020 Data Release Frequency: No Update Planned

UST LONG BEACH: City of Long Beach Underground Storage Tank
Underground storage tank sites located in the city of Long Beach.

Date of Government Version: 04/22/2019 Date Data Arrived at EDR: 04/23/2019 Date Made Active in Reports: 06/27/2019

Number of Days to Update: 65

Source: City of Long Beach Fire Department

Telephone: 562-570-2563 Last EDR Contact: 10/17/2019

Next Scheduled EDR Contact: 02/03/2020 Data Release Frequency: Varies

UST TORRANCE: City of Torrance Underground Storage Tank
Underground storage tank sites located in the city of Torrance.

Date of Government Version: 06/27/2019 Date Data Arrived at EDR: 07/30/2019 Date Made Active in Reports: 10/02/2019

Number of Days to Update: 64

Source: City of Torrance Fire Department

Telephone: 310-618-2973 Last EDR Contact: 10/17/2019

Next Scheduled EDR Contact: 02/03/2020 Data Release Frequency: Semi-Annually

MADERA COUNTY:

CUPA MADERA: CUPA Facility List

A listing of sites included in the county's Certified Unified Program Agency database. California's Secretary for Environmental Protection established the unified hazardous materials and hazardous waste regulatory program as required by chapter 6.11 of the California Health and Safety Code. The Unified Program consolidates the administration, permits, inspections, and enforcement activities.

Date of Government Version: 08/22/2019 Date Data Arrived at EDR: 08/26/2019 Date Made Active in Reports: 10/29/2019

Number of Days to Update: 64

Source: Madera County Environmental Health

Telephone: 559-675-7823 Last EDR Contact: 11/14/2019

Next Scheduled EDR Contact: 03/02/2020

Data Release Frequency: Varies

MARIN COUNTY:

UST MARIN: Underground Storage Tank Sites Currently permitted USTs in Marin County.

> Date of Government Version: 09/26/2018 Date Data Arrived at EDR: 10/04/2018 Date Made Active in Reports: 11/02/2018

Number of Days to Update: 29

Source: Public Works Department Waste Management

Telephone: 415-473-6647 Last EDR Contact: 09/25/2019

Next Scheduled EDR Contact: 01/13/2020 Data Release Frequency: Semi-Annually

MERCED COUNTY:

CUPA MERCED: CUPA Facility List CUPA facility list.

Date of Government Version: 05/29/2019 Date Data Arrived at EDR: 05/30/2019 Date Made Active in Reports: 07/22/2019

Number of Days to Update: 53

Source: Merced County Environmental Health

Telephone: 209-381-1094 Last EDR Contact: 11/14/2019

Next Scheduled EDR Contact: 03/02/2020

Data Release Frequency: Varies

MONO COUNTY:

CUPA MONO: CUPA Facility List CUPA Facility List

Date of Government Version: 08/21/2019 Date Data Arrived at EDR: 09/03/2019 Date Made Active in Reports: 10/31/2019

Number of Days to Update: 58

Source: Mono County Health Department

Telephone: 760-932-5580 Last EDR Contact: 11/20/2019

Next Scheduled EDR Contact: 03/09/2020 Data Release Frequency: Varies

MONTEREY COUNTY:

CUPA MONTEREY: CUPA Facility Listing

CUPA Program listing from the Environmental Health Division.

Date of Government Version: 07/25/2019 Date Data Arrived at EDR: 07/30/2019 Date Made Active in Reports: 09/30/2019

Number of Days to Update: 62

Source: Monterey County Health Department

Telephone: 831-796-1297 Last EDR Contact: 09/30/2019

Next Scheduled EDR Contact: 01/13/2020

Data Release Frequency: Varies

NAPA COUNTY:

LUST NAPA: Sites With Reported Contamination

A listing of leaking underground storage tank sites located in Napa county.

Date of Government Version: 01/09/2017 Date Data Arrived at EDR: 01/11/2017 Date Made Active in Reports: 03/02/2017

Number of Days to Update: 50

Source: Napa County Department of Environmental Management

Telephone: 707-253-4269 Last EDR Contact: 11/20/2019

Next Scheduled EDR Contact: 03/09/2020 Data Release Frequency: No Update Planned

UST NAPA: Closed and Operating Underground Storage Tank Sites

Underground storage tank sites located in Napa county.

Date of Government Version: 09/05/2019 Date Data Arrived at EDR: 09/09/2019 Date Made Active in Reports: 10/31/2019

Number of Days to Update: 52

Source: Napa County Department of Environmental Management

Telephone: 707-253-4269 Last EDR Contact: 11/20/2019

Next Scheduled EDR Contact: 03/09/2020 Data Release Frequency: No Update Planned

NEVADA COUNTY:

CUPA NEVADA: CUPA Facility List CUPA facility list.

Date of Government Version: 07/23/2019 Date Data Arrived at EDR: 07/30/2019 Date Made Active in Reports: 10/02/2019

Number of Days to Update: 64

Source: Community Development Agency

Telephone: 530-265-1467 Last EDR Contact: 10/25/2019

Next Scheduled EDR Contact: 02/10/2020 Data Release Frequency: Varies

ORANGE COUNTY:

IND SITE ORANGE: List of Industrial Site Cleanups

Petroleum and non-petroleum spills.

Date of Government Version: 07/10/2019 Date Data Arrived at EDR: 08/07/2019 Date Made Active in Reports: 10/09/2019

Number of Days to Update: 63

Source: Health Care Agency Telephone: 714-834-3446 Last EDR Contact: 11/04/2019

Next Scheduled EDR Contact: 02/17/2020 Data Release Frequency: Annually

LUST ORANGE: List of Underground Storage Tank Cleanups Orange County Underground Storage Tank Cleanups (LUST).

Date of Government Version: 07/10/2019 Date Data Arrived at EDR: 08/09/2019 Date Made Active in Reports: 10/09/2019

Number of Days to Update: 61

Source: Health Care Agency Telephone: 714-834-3446 Last EDR Contact: 11/04/2019

Next Scheduled EDR Contact: 02/17/2020 Data Release Frequency: Quarterly

UST ORANGE: List of Underground Storage Tank Facilities
Orange County Underground Storage Tank Facilities (UST).

Date of Government Version: 07/10/2019 Date Data Arrived at EDR: 08/06/2019 Date Made Active in Reports: 10/09/2019

Number of Days to Update: 64

Source: Health Care Agency Telephone: 714-834-3446 Last EDR Contact: 11/05/2019

Next Scheduled EDR Contact: 02/17/2020 Data Release Frequency: Quarterly

PLACER COUNTY:

MS PLACER: Master List of Facilities

List includes aboveground tanks, underground tanks and cleanup sites.

Date of Government Version: 09/03/2019 Date Data Arrived at EDR: 09/05/2019 Date Made Active in Reports: 11/05/2019

Number of Days to Update: 61

Source: Placer County Health and Human Services

Telephone: 530-745-2363 Last EDR Contact: 08/28/2019

Next Scheduled EDR Contact: 12/16/2019 Data Release Frequency: Semi-Annually

PLUMAS COUNTY:

CUPA PLUMAS: CUPA Facility List

Plumas County CUPA Program facilities.

Date of Government Version: 03/31/2019 Date Data Arrived at EDR: 04/23/2019 Date Made Active in Reports: 06/26/2019

Number of Days to Update: 64

Source: Plumas County Environmental Health

Telephone: 530-283-6355 Last EDR Contact: 10/17/2019

Next Scheduled EDR Contact: 02/03/2020

Data Release Frequency: Varies

RIVERSIDE COUNTY:

LUST RIVERSIDE: Listing of Underground Tank Cleanup Sites

Riverside County Underground Storage Tank Cleanup Sites (LUST).

Date of Government Version: 07/10/2019 Date Data Arrived at EDR: 07/11/2019 Date Made Active in Reports: 09/20/2019

Number of Days to Update: 71

Source: Department of Environmental Health

Telephone: 951-358-5055 Last EDR Contact: 09/16/2019

Next Scheduled EDR Contact: 12/30/2019 Data Release Frequency: Quarterly

UST RIVERSIDE: Underground Storage Tank Tank List

Underground storage tank sites located in Riverside county.

Date of Government Version: 07/10/2019 Date Data Arrived at EDR: 07/11/2019 Date Made Active in Reports: 09/23/2019

Number of Days to Update: 74

Source: Department of Environmental Health

Telephone: 951-358-5055 Last EDR Contact: 09/16/2019

Next Scheduled EDR Contact: 12/30/2019 Data Release Frequency: Quarterly

SACRAMENTO COUNTY:

CS SACRAMENTO: Toxic Site Clean-Up List

List of sites where unauthorized releases of potentially hazardous materials have occurred.

Date of Government Version: 08/06/2019 Date Data Arrived at EDR: 10/01/2019 Date Made Active in Reports: 11/07/2019

Number of Days to Update: 37

Source: Sacramento County Environmental Management

Telephone: 916-875-8406 Last EDR Contact: 10/01/2019

Next Scheduled EDR Contact: 01/13/2020 Data Release Frequency: Quarterly

ML SACRAMENTO: Master Hazardous Materials Facility List

Any business that has hazardous materials on site - hazardous material storage sites, underground storage tanks, waste generators.

Date of Government Version: 08/07/2019 Date Data Arrived at EDR: 10/01/2019 Date Made Active in Reports: 11/08/2019

Number of Days to Update: 38

Source: Sacramento County Environmental Management

Telephone: 916-875-8406 Last EDR Contact: 10/01/2019

Next Scheduled EDR Contact: 01/13/2020 Data Release Frequency: Quarterly

SAN BENITO COUNTY:

CUPA SAN BENITO: CUPA Facility List

Cupa facility list

Date of Government Version: 07/16/2019 Date Data Arrived at EDR: 07/16/2019 Date Made Active in Reports: 09/24/2019

Number of Days to Update: 70

Source: San Benito County Environmental Health

Telephone: N/A

Last EDR Contact: 11/14/2019

Next Scheduled EDR Contact: 02/17/2020

Data Release Frequency: Varies

SAN BERNARDINO COUNTY:

PERMITS SAN BERNARDINO: Hazardous Material Permits

This listing includes underground storage tanks, medical waste handlers/generators, hazardous materials handlers, hazardous waste generators, and waste oil generators/handlers.

Date of Government Version: 08/29/2019 Date Data Arrived at EDR: 08/30/2019 Date Made Active in Reports: 10/29/2019

Number of Days to Update: 60

Source: San Bernardino County Fire Department Hazardous Materials Division

Telephone: 909-387-3041 Last EDR Contact: 11/04/2019

Next Scheduled EDR Contact: 02/17/2020 Data Release Frequency: Quarterly

SAN DIEGO COUNTY:

HMMD SAN DIEGO: Hazardous Materials Management Division Database

The database includes: HE58 - This report contains the business name, site address, business phone number, establishment 'H' permit number, type of permit, and the business status. HE17 - In addition to providing the same information provided in the HE58 listing, HE17 provides inspection dates, violations received by the establishment, hazardous waste generated, the quantity, method of storage, treatment/disposal of waste and the hauler, and information on underground storage tanks. Unauthorized Release List - Includes a summary of environmental contamination cases in San Diego County (underground tank cases, non-tank cases, groundwater contamination, and soil contamination are included.)

Date of Government Version: 09/03/2019 Date Data Arrived at EDR: 09/04/2019 Date Made Active in Reports: 11/05/2019

Number of Days to Update: 62

Source: Hazardous Materials Management Division

Telephone: 619-338-2268 Last EDR Contact: 09/04/2019

Next Scheduled EDR Contact: 12/16/2019 Data Release Frequency: Quarterly

LF SAN DIEGO: Solid Waste Facilities

San Diego County Solid Waste Facilities.

Date of Government Version: 04/18/2018 Date Data Arrived at EDR: 04/24/2018 Date Made Active in Reports: 06/19/2018

Number of Days to Update: 56

Source: Department of Health Services

Telephone: 619-338-2209 Last EDR Contact: 10/31/2019

Next Scheduled EDR Contact: 02/03/2020 Data Release Frequency: Varies

SAN DIEGO CO LOP: Local Oversight Program Listing

A listing of all LOP release sites that are or were under the County of San Diego's jurisdiction. Included are closed or transferred cases, open cases, and cases that did not have a case type indicated. The cases without a case type are mostly complaints; however, some of them could be LOP cases.

Date of Government Version: 07/16/2019 Date Data Arrived at EDR: 07/23/2019 Date Made Active in Reports: 09/30/2019

Number of Days to Update: 69

Source: Department of Environmental Health

Telephone: 858-505-6874 Last EDR Contact: 10/17/2019

Next Scheduled EDR Contact: 02/03/2020 Data Release Frequency: Varies

SAN DIEGO CO SAM: Environmental Case Listing

The listing contains all underground tank release cases and projects pertaining to properties contaminated with hazardous substances that are actively under review by the Site Assessment and Mitigation Program.

Date of Government Version: 03/23/2010 Date Data Arrived at EDR: 06/15/2010 Date Made Active in Reports: 07/09/2010

Number of Days to Update: 24

Source: San Diego County Department of Environmental Health

Telephone: 619-338-2371 Last EDR Contact: 11/25/2019

Next Scheduled EDR Contact: 03/16/2020 Data Release Frequency: No Update Planned

SAN FRANCISCO COUNTY:

LUST SAN FRANCISCO: Local Oversite Facilities

A listing of leaking underground storage tank sites located in San Francisco county.

Date of Government Version: 09/19/2008 Date Data Arrived at EDR: 09/19/2008 Date Made Active in Reports: 09/29/2008

Number of Days to Update: 10

Source: Department Of Public Health San Francisco County

Telephone: 415-252-3920 Last EDR Contact: 10/31/2019

Next Scheduled EDR Contact: 02/17/2020 Data Release Frequency: No Update Planned

UST SAN FRANCISCO: Underground Storage Tank Information

Underground storage tank sites located in San Francisco county.

Date of Government Version: 08/01/2019 Date Data Arrived at EDR: 08/02/2019 Date Made Active in Reports: 10/08/2019

Number of Days to Update: 67

Source: Department of Public Health Telephone: 415-252-3920 Last EDR Contact: 10/31/2019

Next Scheduled EDR Contact: 02/17/2020 Data Release Frequency: Quarterly

SAN JOAQUIN COUNTY:

UST SAN JOAQUIN: San Joaquin Co. UST

A listing of underground storage tank locations in San Joaquin county.

Date of Government Version: 06/22/2018 Date Data Arrived at EDR: 06/26/2018 Date Made Active in Reports: 07/11/2018

Number of Days to Update: 15

Source: Environmental Health Department

Telephone: N/A

Last EDR Contact: 09/11/2019

Next Scheduled EDR Contact: 12/29/2019 Data Release Frequency: Semi-Annually

SAN LUIS OBISPO COUNTY:

CUPA SAN LUIS OBISPO: CUPA Facility List Cupa Facility List.

> Date of Government Version: 08/14/2019 Date Data Arrived at EDR: 08/20/2019 Date Made Active in Reports: 10/18/2019

Number of Days to Update: 59

Source: San Luis Obispo County Public Health Department

Telephone: 805-781-5596 Last EDR Contact: 11/25/2019

Next Scheduled EDR Contact: 03/02/2020 Data Release Frequency: Varies

SAN MATEO COUNTY:

BI SAN MATEO: Business Inventory

List includes Hazardous Materials Business Plan, hazardous waste generators, and underground storage tanks.

Date of Government Version: 09/03/2019 Date Data Arrived at EDR: 09/09/2019 Date Made Active in Reports: 11/05/2019

Number of Days to Update: 57

Source: San Mateo County Environmental Health Services Division

Telephone: 650-363-1921 Last EDR Contact: 09/09/2019

Next Scheduled EDR Contact: 12/23/2019 Data Release Frequency: Annually

LUST SAN MATEO: Fuel Leak List

A listing of leaking underground storage tank sites located in San Mateo county.

Date of Government Version: 03/29/2019 Date Data Arrived at EDR: 03/29/2019 Date Made Active in Reports: 05/29/2019

Number of Days to Update: 61

Source: San Mateo County Environmental Health Services Division

Telephone: 650-363-1921 Last EDR Contact: 09/05/2019

Next Scheduled EDR Contact: 12/23/2019 Data Release Frequency: Semi-Annually

SANTA BARBARA COUNTY:

CUPA SANTA BARBARA: CUPA Facility Listing

CUPA Program Listing from the Environmental Health Services division.

Date of Government Version: 09/08/2011 Date Data Arrived at EDR: 09/09/2011 Date Made Active in Reports: 10/07/2011

Number of Days to Update: 28

Source: Santa Barbara County Public Health Department

Telephone: 805-686-8167 Last EDR Contact: 11/14/2019

Next Scheduled EDR Contact: 03/02/2020 Data Release Frequency: No Update Planned

SANTA CLARA COUNTY:

CUPA SANTA CLARA: Cupa Facility List

Cupa facility list

Date of Government Version: 08/14/2019 Date Data Arrived at EDR: 08/20/2019 Date Made Active in Reports: 10/18/2019

Number of Days to Update: 59

Source: Department of Environmental Health

Telephone: 408-918-1973 Last EDR Contact: 11/14/2019

Next Scheduled EDR Contact: 03/02/2020 Data Release Frequency: Varies

HIST LUST SANTA CLARA: HIST LUST - Fuel Leak Site Activity Report

A listing of open and closed leaking underground storage tanks. This listing is no longer updated by the county.

Leaking underground storage tanks are now handled by the Department of Environmental Health.

Date of Government Version: 03/29/2005 Date Data Arrived at EDR: 03/30/2005 Date Made Active in Reports: 04/21/2005

Number of Days to Update: 22

Source: Santa Clara Valley Water District

Telephone: 408-265-2600 Last EDR Contact: 03/23/2009

Next Scheduled EDR Contact: 06/22/2009 Data Release Frequency: No Update Planned

LUST SANTA CLARA: LOP Listing

A listing of leaking underground storage tanks located in Santa Clara county.

Date of Government Version: 03/03/2014 Date Data Arrived at EDR: 03/05/2014 Date Made Active in Reports: 03/18/2014

Number of Days to Update: 13

Source: Department of Environmental Health

Telephone: 408-918-3417 Last EDR Contact: 11/20/2019

Next Scheduled EDR Contact: 03/09/2020 Data Release Frequency: No Update Planned

SAN JOSE HAZMAT: Hazardous Material Facilities

Hazardous material facilities, including underground storage tank sites.

Date of Government Version: 07/30/2019 Date Data Arrived at EDR: 08/02/2019 Date Made Active in Reports: 10/08/2019

Number of Days to Update: 67

Source: City of San Jose Fire Department

Telephone: 408-535-7694 Last EDR Contact: 10/31/2019

Next Scheduled EDR Contact: 02/17/2020 Data Release Frequency: Annually

SANTA CRUZ COUNTY:

CUPA SANTA CRUZ: CUPA Facility List

CUPA facility listing.

Date of Government Version: 01/21/2017 Date Data Arrived at EDR: 02/22/2017 Date Made Active in Reports: 05/23/2017

Number of Days to Update: 90

Source: Santa Cruz County Environmental Health

Telephone: 831-464-2761 Last EDR Contact: 11/14/2019

Next Scheduled EDR Contact: 03/02/2020

Data Release Frequency: Varies

SHASTA COUNTY:

CUPA SHASTA: CUPA Facility List

Cupa Facility List.

Date of Government Version: 06/15/2017 Date Data Arrived at EDR: 06/19/2017 Date Made Active in Reports: 08/09/2017

Number of Days to Update: 51

Source: Shasta County Department of Resource Management

Telephone: 530-225-5789 Last EDR Contact: 11/14/2019

Next Scheduled EDR Contact: 03/02/2020

Data Release Frequency: Varies

SOLANO COUNTY:

LUST SOLANO: Leaking Underground Storage Tanks

A listing of leaking underground storage tank sites located in Solano county.

Date of Government Version: 06/04/2019 Date Data Arrived at EDR: 06/06/2019 Date Made Active in Reports: 08/13/2019

Number of Days to Update: 68

Source: Solano County Department of Environmental Management

Telephone: 707-784-6770 Last EDR Contact: 11/25/2019

Next Scheduled EDR Contact: 03/16/2020 Data Release Frequency: Quarterly

UST SOLANO: Underground Storage Tanks

Underground storage tank sites located in Solano county.

Date of Government Version: 08/28/2019 Date Data Arrived at EDR: 08/30/2019 Date Made Active in Reports: 10/29/2019

Number of Days to Update: 60

Source: Solano County Department of Environmental Management

Telephone: 707-784-6770 Last EDR Contact: 08/28/2019

Next Scheduled EDR Contact: 12/16/2019 Data Release Frequency: Quarterly

SONOMA COUNTY:

CUPA SONOMA: Cupa Facility List

Cupa Facility list

Date of Government Version: 06/18/2019 Date Data Arrived at EDR: 06/25/2019 Date Made Active in Reports: 07/24/2019

Number of Days to Update: 29

Source: County of Sonoma Fire & Emergency Services Department

Telephone: 707-565-1174 Last EDR Contact: 11/14/2019

Next Scheduled EDR Contact: 01/06/2020 Data Release Frequency: Varies

LUST SONOMA: Leaking Underground Storage Tank Sites

A listing of leaking underground storage tank sites located in Sonoma county.

Date of Government Version: 10/01/2019 Date Data Arrived at EDR: 10/02/2019 Date Made Active in Reports: 11/07/2019

Number of Days to Update: 36

Source: Department of Health Services

Telephone: 707-565-6565 Last EDR Contact: 09/19/2019

Next Scheduled EDR Contact: 01/06/2020 Data Release Frequency: Quarterly

STANISLAUS COUNTY:

CUPA STANISLAUS: CUPA Facility List

Cupa facility list

Date of Government Version: 07/18/2019 Date Data Arrived at EDR: 07/18/2019 Date Made Active in Reports: 09/26/2019

Number of Days to Update: 70

Source: Stanislaus County Department of Ennvironmental Protection

Telephone: 209-525-6751 Last EDR Contact: 10/28/2019

Next Scheduled EDR Contact: 01/27/2020 Data Release Frequency: Varies

SUTTER COUNTY:

UST SUTTER: Underground Storage Tanks

Underground storage tank sites located in Sutter county.

Date of Government Version: 08/29/2019 Date Data Arrived at EDR: 09/03/2019 Date Made Active in Reports: 11/06/2019

Number of Days to Update: 64

Source: Sutter County Environmental Health Services

Telephone: 530-822-7500 Last EDR Contact: 08/28/2019

Next Scheduled EDR Contact: 12/16/2019 Data Release Frequency: Semi-Annually

TEHAMA COUNTY:

CUPA TEHAMA: CUPA Facility List

Cupa facilities

Date of Government Version: 05/20/2019 Date Data Arrived at EDR: 05/21/2019 Date Made Active in Reports: 07/18/2019

Number of Days to Update: 58

Source: Tehama County Department of Environmental Health

Telephone: 530-527-8020 Last EDR Contact: 11/14/2019

Next Scheduled EDR Contact: 02/17/2020

Data Release Frequency: Varies

TRINITY COUNTY:

CUPA TRINITY: CUPA Facility List

Cupa facility list

Date of Government Version: 07/19/2019 Date Data Arrived at EDR: 07/23/2019 Date Made Active in Reports: 09/26/2019

Number of Days to Update: 65

Source: Department of Toxic Substances Control

Telephone: 760-352-0381 Last EDR Contact: 10/17/2019

Next Scheduled EDR Contact: 02/03/2020

Data Release Frequency: Varies

TULARE COUNTY:

CUPA TULARE: CUPA Facility List Cupa program facilities

> Date of Government Version: 08/12/2019 Date Data Arrived at EDR: 08/14/2019 Date Made Active in Reports: 10/17/2019

Number of Days to Update: 64

Source: Tulare County Environmental Health Services Division

Telephone: 559-624-7400 Last EDR Contact: 11/04/2019

Next Scheduled EDR Contact: 02/17/2020

Data Release Frequency: Varies

TUOLUMNE COUNTY:

CUPA TUOLUMNE: CUPA Facility List

Cupa facility list

Date of Government Version: 04/23/2018 Date Data Arrived at EDR: 04/25/2018 Date Made Active in Reports: 06/25/2018

Number of Days to Update: 61

Source: Divison of Environmental Health

Telephone: 209-533-5633 Last EDR Contact: 10/17/2019

Next Scheduled EDR Contact: 02/03/2020

Data Release Frequency: Varies

VENTURA COUNTY:

BWT VENTURA: Business Plan, Hazardous Waste Producers, and Operating Underground Tanks

The BWT list indicates by site address whether the Environmental Health Division has Business Plan (B), Waste Producer (W), and/or Underground Tank (T) information.

Date of Government Version: 05/29/2019

Date Data Arrived at EDR: 07/29/2019 Date Made Active in Reports: 09/30/2019

Number of Days to Update: 63

Source: Ventura County Environmental Health Division

Telephone: 805-654-2813 Last EDR Contact: 10/21/2019

Next Scheduled EDR Contact: 02/03/2020 Data Release Frequency: Quarterly

LF VENTURA: Inventory of Illegal Abandoned and Inactive Sites

Ventura County Inventory of Closed, Illegal Abandoned, and Inactive Sites.

Date of Government Version: 12/01/2011 Date Data Arrived at EDR: 12/01/2011 Date Made Active in Reports: 01/19/2012

Number of Days to Update: 49

Source: Environmental Health Division Telephone: 805-654-2813 Last EDR Contact: 09/25/2019

Next Scheduled EDR Contact: 01/13/2020 Data Release Frequency: No Update Planned

LUST VENTURA: Listing of Underground Tank Cleanup Sites

Ventura County Underground Storage Tank Cleanup Sites (LUST).

Date of Government Version: 05/29/2008 Date Data Arrived at EDR: 06/24/2008 Date Made Active in Reports: 07/31/2008

Number of Days to Update: 37

Source: Environmental Health Division

Telephone: 805-654-2813 Last EDR Contact: 11/07/2019

Next Scheduled EDR Contact: 02/24/2020 Data Release Frequency: No Update Planned

MED WASTE VENTURA: Medical Waste Program List

To protect public health and safety and the environment from potential exposure to disease causing agents, the Environmental Health Division Medical Waste Program regulates the generation, handling, storage, treatment and disposal of medical waste throughout the County.

Date of Government Version: 05/29/2019 Date Data Arrived at EDR: 07/29/2019 Date Made Active in Reports: 09/30/2019

Number of Days to Update: 63

Source: Ventura County Resource Management Agency

Telephone: 805-654-2813 Last EDR Contact: 10/21/2019

Next Scheduled EDR Contact: 02/03/2020 Data Release Frequency: Quarterly

UST VENTURA: Underground Tank Closed Sites List

Ventura County Operating Underground Storage Tank Sites (UST)/Underground Tank Closed Sites List.

Date of Government Version: 07/26/2019 Date Data Arrived at EDR: 09/09/2019 Date Made Active in Reports: 10/31/2019

Number of Days to Update: 52

Source: Environmental Health Division

Telephone: 805-654-2813 Last EDR Contact: 09/09/2019

Next Scheduled EDR Contact: 12/23/2019 Data Release Frequency: Quarterly

YOLO COUNTY:

UST YOLO: Underground Storage Tank Comprehensive Facility Report Underground storage tank sites located in Yolo county.

Date of Government Version: 09/25/2019 Date Data Arrived at EDR: 10/01/2019 Date Made Active in Reports: 10/31/2019

Number of Days to Update: 30

Source: Yolo County Department of Health

Telephone: 530-666-8646 Last EDR Contact: 09/25/2019

Next Scheduled EDR Contact: 01/13/2020 Data Release Frequency: Annually

YUBA COUNTY:

CUPA YUBA: CUPA Facility List CUPA facility listing for Yuba County.

> Date of Government Version: 07/26/2019 Date Data Arrived at EDR: 07/31/2019

Date Made Active in Reports: 10/08/2019 Number of Days to Update: 69 Source: Yuba County Environmental Health Department

Telephone: 530-749-7523 Last EDR Contact: 10/25/2019

Next Scheduled EDR Contact: 02/10/2020

Data Release Frequency: Varies

OTHER DATABASE(S)

Depending on the geographic area covered by this report, the data provided in these specialty databases may or may not be complete. For example, the existence of wetlands information data in a specific report does not mean that all wetlands in the area covered by the report are included. Moreover, the absence of any reported wetlands information does not necessarily mean that wetlands do not exist in the area covered by the report.

CT MANIFEST: Hazardous Waste Manifest Data

Facility and manifest data. Manifest is a document that lists and tracks hazardous waste from the generator through transporters to a tsd facility.

Date of Government Version: 05/14/2019 Date Data Arrived at EDR: 05/14/2019 Date Made Active in Reports: 08/05/2019

Number of Days to Update: 83

Source: Department of Energy & Environmental Protection

Telephone: 860-424-3375 Last EDR Contact: 11/11/2019

Next Scheduled EDR Contact: 02/24/2020 Data Release Frequency: No Update Planned

NJ MANIFEST: Manifest Information

Hazardous waste manifest information.

Date of Government Version: 12/31/2018 Date Data Arrived at EDR: 04/10/2019 Date Made Active in Reports: 05/16/2019

Number of Days to Update: 36

Source: Department of Environmental Protection

Telephone: N/A

Last EDR Contact: 10/02/2019

Next Scheduled EDR Contact: 01/20/2020 Data Release Frequency: Annually

NY MANIFEST: Facility and Manifest Data

Manifest is a document that lists and tracks hazardous waste from the generator through transporters to a TSD

facility.

Date of Government Version: 01/01/2019 Date Data Arrived at EDR: 05/01/2019 Date Made Active in Reports: 06/21/2019

Number of Days to Update: 51

Source: Department of Environmental Conservation

Telephone: 518-402-8651 Last EDR Contact: 10/29/2019

Next Scheduled EDR Contact: 02/10/2020 Data Release Frequency: Quarterly

PA MANIFEST: Manifest Information

Hazardous waste manifest information.

Date of Government Version: 06/30/2018 Date Data Arrived at EDR: 07/19/2019 Date Made Active in Reports: 09/10/2019

Number of Days to Update: 53

Source: Department of Environmental Protection

Telephone: 717-783-8990 Last EDR Contact: 10/09/2019

Next Scheduled EDR Contact: 12/07/2020 Data Release Frequency: Annually

RI MANIFEST: Manifest information

Hazardous waste manifest information

Date of Government Version: 12/31/2017 Date Data Arrived at EDR: 02/23/2018 Date Made Active in Reports: 04/09/2018

Number of Days to Update: 45

Source: Department of Environmental Management

Telephone: 401-222-2797 Last EDR Contact: 11/14/2019

Next Scheduled EDR Contact: 03/02/2020 Data Release Frequency: Annually

WI MANIFEST: Manifest Information

Hazardous waste manifest information.

Date of Government Version: 05/31/2018 Date Data Arrived at EDR: 06/19/2019 Date Made Active in Reports: 09/03/2019

Number of Days to Update: 76

Source: Department of Natural Resources

Telephone: N/A

Last EDR Contact: 09/06/2019

Next Scheduled EDR Contact: 12/23/2019 Data Release Frequency: Annually

Oil/Gas Pipelines

Source: Endeavor Business Media

Petroleum Bundle (Crude Oil, Refined Products, Petrochemicals, Gas Liquids (LPG/NGL), and Specialty Gases (Miscellaneous)) N = Natural Gas Bundle (Natural Gas, Gas Liquids (LPG/NGL), and Specialty Gases (Miscellaneous)). This map includes information copyrighted by Endeavor Business Media. This information is provided on a best effort basis and Endeavor Business Media does not guarantee its accuracy nor warrant its fitness for any particular purpose. Such information has been reprinted with the permission of Endeavor Business Media.

Electric Power Transmission Line Data

Source: Endeavor Business Media

This map includes information copyrighted by Endeavor Business Media. This information is provided on a best effort basis and Endeavor Business Media does not guarantee its accuracy nor warrant its fitness for any particular purpose. Such information has been reprinted with the permission of Endeavor Business Media.

Sensitive Receptors: There are individuals deemed sensitive receptors due to their fragile immune systems and special sensitivity to environmental discharges. These sensitive receptors typically include the elderly, the sick, and children. While the location of all sensitive receptors cannot be determined, EDR indicates those buildings and facilities - schools, daycares, hospitals, medical centers, and nursing homes - where individuals who are sensitive receptors are likely to be located.

AHA Hospitals:

Source: American Hospital Association, Inc.

Telephone: 312-280-5991

The database includes a listing of hospitals based on the American Hospital Association's annual survey of hospitals.

Medical Centers: Provider of Services Listing

Source: Centers for Medicare & Medicaid Services

Telephone: 410-786-3000

A listing of hospitals with Medicare provider number, produced by Centers of Medicare & Medicaid Services,

a federal agency within the U.S. Department of Health and Human Services.

Nursing Homes

Source: National Institutes of Health

Telephone: 301-594-6248

Information on Medicare and Medicaid certified nursing homes in the United States.

Public Schools

Source: National Center for Education Statistics

Telephone: 202-502-7300

The National Center for Education Statistics' primary database on elementary

and secondary public education in the United States. It is a comprehensive, annual, national statistical database of all public elementary and secondary schools and school districts, which contains data that are comparable across all states.

Private Schools

Source: National Center for Education Statistics

Telephone: 202-502-7300

The National Center for Education Statistics' primary database on private school locations in the United States.

Daycare Centers: Licensed Facilities
Source: Department of Social Services

Telephone: 916-657-4041

Flood Zone Data: This data was obtained from the Federal Emergency Management Agency (FEMA). It depicts 100-year and 500-year flood zones as defined by FEMA. It includes the National Flood Hazard Layer (NFHL) which incorporates Flood Insurance Rate Map (FIRM) data and Q3 data from FEMA in areas not covered by NFHL.

Source: FEMA

Telephone: 877-336-2627

Date of Government Version: 2003, 2015

NWI: National Wetlands Inventory. This data, available in select counties across the country, was obtained by EDR in 2002, 2005 and 2010 from the U.S. Fish and Wildlife Service.

State Wetlands Data: Wetland Inventory
Source: Department of Fish and Wildlife

Telephone: 916-445-0411

Current USGS 7.5 Minute Topographic Map Source: U.S. Geological Survey

STREET AND ADDRESS INFORMATION

© 2015 TomTom North America, Inc. All rights reserved. This material is proprietary and the subject of copyright protection and other intellectual property rights owned by or licensed to Tele Atlas North America, Inc. The use of this material is subject to the terms of a license agreement. You will be held liable for any unauthorized copying or disclosure of this material.

GEOCHECK®-PHYSICAL SETTING SOURCE ADDENDUM

TARGET PROPERTY ADDRESS

17.7 ACRE APN 297-170-002, AND 297-170-003 MORENO VALLEY, CA 92553

TARGET PROPERTY COORDINATES

Latitude (North): 33.91625 - 33° 54' 58.50" Longitude (West): 117.257877 - 117° 15' 28.36"

Universal Tranverse Mercator: Zone 11 UTM X (Meters): 476161.7 UTM Y (Meters): 3752705.8

Elevation: 1570 ft. above sea level

USGS TOPOGRAPHIC MAP

Target Property Map: 5641312 RIVERSIDE EAST, CA

Version Date: 2012

East Map: 5641326 SUNNYMEAD, CA

Version Date: 2012

EDR's GeoCheck Physical Setting Source Addendum is provided to assist the environmental professional in forming an opinion about the impact of potential contaminant migration.

Assessment of the impact of contaminant migration generally has two principle investigative components:

- 1. Groundwater flow direction, and
- 2. Groundwater flow velocity.

Groundwater flow direction may be impacted by surface topography, hydrology, hydrogeology, characteristics of the soil, and nearby wells. Groundwater flow velocity is generally impacted by the nature of the geologic strata.

GROUNDWATER FLOW DIRECTION INFORMATION

Groundwater flow direction for a particular site is best determined by a qualified environmental professional using site-specific well data. If such data is not reasonably ascertainable, it may be necessary to rely on other sources of information, such as surface topographic information, hydrologic information, hydrogeologic data collected on nearby properties, and regional groundwater flow information (from deep aquifers).

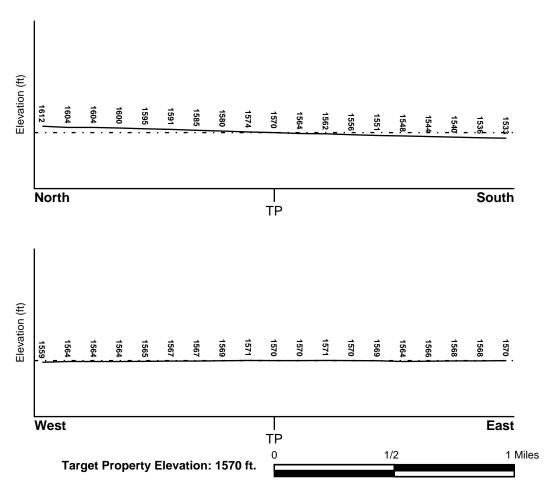
TOPOGRAPHIC INFORMATION

Surface topography may be indicative of the direction of surficial groundwater flow. This information can be used to assist the environmental professional in forming an opinion about the impact of nearby contaminated properties or, should contamination exist on the target property, what downgradient sites might be impacted.

TARGET PROPERTY TOPOGRAPHY

General Topographic Gradient: General South

SURROUNDING TOPOGRAPHY: ELEVATION PROFILES



Source: Topography has been determined from the USGS 7.5' Digital Elevation Model and should be evaluated on a relative (not an absolute) basis. Relative elevation information between sites of close proximity should be field verified.

HYDROLOGIC INFORMATION

Surface water can act as a hydrologic barrier to groundwater flow. Such hydrologic information can be used to assist the environmental professional in forming an opinion about the impact of nearby contaminated properties or, should contamination exist on the target property, what downgradient sites might be impacted.

Refer to the Physical Setting Source Map following this summary for hydrologic information (major waterways and bodies of water).

FEMA FLOOD ZONE

Flood Plain Panel at Target Property FEMA Source Type

06065C0745G FEMA FIRM Flood data

Additional Panels in search area: FEMA Source Type

06065C0761G FEMA FIRM Flood data 06065C0765G FEMA FIRM Flood data

NATIONAL WETLAND INVENTORY

NWI Quad at Target Property Data Coverage

NOT AVAILABLE YES - refer to the Overview Map and Detail Map

HYDROGEOLOGIC INFORMATION

Hydrogeologic information obtained by installation of wells on a specific site can often be an indicator of groundwater flow direction in the immediate area. Such hydrogeologic information can be used to assist the environmental professional in forming an opinion about the impact of nearby contaminated properties or, should contamination exist on the target property, what downgradient sites might be impacted.

Site-Specific Hydrogeological Data*:

Search Radius: 1.25 miles Status: Not found

AQUIFLOW®

Search Radius: 1.000 Mile.

EDR has developed the AQUIFLOW Information System to provide data on the general direction of groundwater flow at specific points. EDR has reviewed reports submitted by environmental professionals to regulatory authorities at select sites and has extracted the date of the report, groundwater flow direction as determined hydrogeologically, and the depth to water table.

1 1/8 - 1/4 Mile WNW Not Reported 1G 1/8 - 1/4 Mile WNW Not Reported

For additional site information, refer to Physical Setting Source Map Findings.

GROUNDWATER FLOW VELOCITY INFORMATION

Groundwater flow velocity information for a particular site is best determined by a qualified environmental professional using site specific geologic and soil strata data. If such data are not reasonably ascertainable, it may be necessary to rely on other sources of information, including geologic age identification, rock stratigraphic unit and soil characteristics data collected on nearby properties and regional soil information. In general, contaminant plumes move more quickly through sandy-gravelly types of soils than silty-clayey types of soils.

GEOLOGIC INFORMATION IN GENERAL AREA OF TARGET PROPERTY

Geologic information can be used by the environmental professional in forming an opinion about the relative speed at which contaminant migration may be occurring.

ROCK STRATIGRAPHIC UNIT

GEOLOGIC AGE IDENTIFICATION

Era: Mesozoic Category: Plutonic and Intrusive Rocks

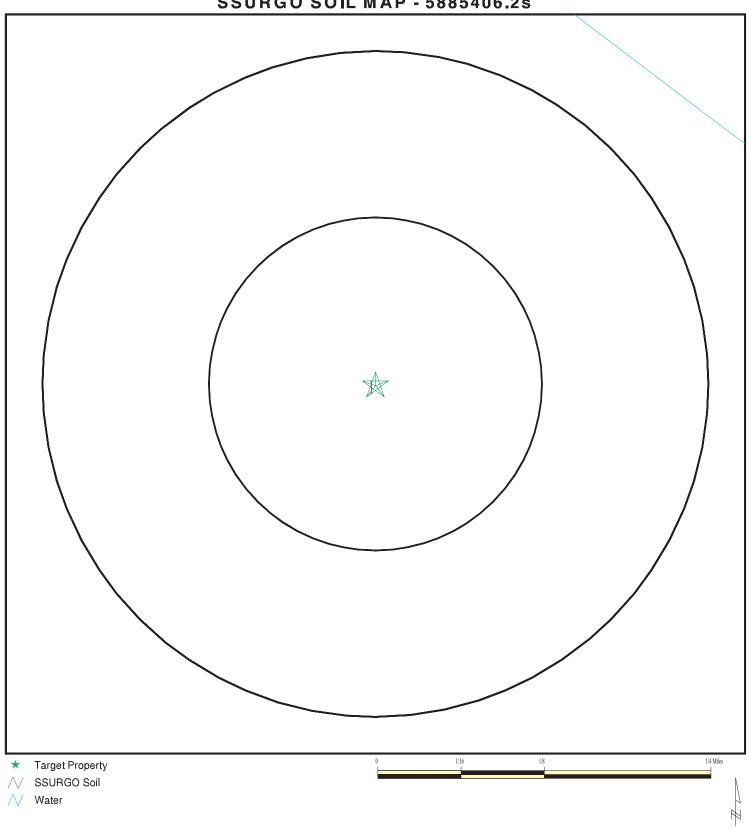
System: Cretaceous

Series: Cretaceous granitic rocks

Code: Kg (decoded above as Era, System & Series)

Geologic Age and Rock Stratigraphic Unit Source: P.G. Schruben, R.E. Arndt and W.J. Bawiec, Geology of the Conterminous U.S. at 1:2,500,000 Scale - a digital representation of the 1974 P.B. King and H.M. Beikman Map, USGS Digital Data Series DDS - 11 (1994).

SSURGO SOIL MAP - 5885406.2s



LAT/LONG:

SITE NAME: 17.7 Acre
ADDRESS: APN 297-170-002, and 297-170-003
MORENO VALLEY CA 92553 33.91625 / 117.257877

CLIENT: Partner Engineering and Science, Inc. CONTACT: Roy Zamarripa INQUIRY #: 5885406.2s

DATE: November 26, 2019 4:12 pm

DOMINANT SOIL COMPOSITION IN GENERAL AREA OF TARGET PROPERTY

The U.S. Department of Agriculture's (USDA) Soil Conservation Service (SCS) leads the National Cooperative Soil Survey (NCSS) and is responsible for collecting, storing, maintaining and distributing soil survey information for privately owned lands in the United States. A soil map in a soil survey is a representation of soil patterns in a landscape. The following information is based on Soil Conservation Service SSURGO data.

Soil Map ID: 1

Soil Component Name: MONSERATE

Soil Surface Texture: sandy loam

Hydrologic Group: Class C - Slow infiltration rates. Soils with layers impeding downward

movement of water, or soils with moderately fine or fine textures.

Soil Drainage Class: Well drained

Hydric Status: Not hydric

Corrosion Potential - Uncoated Steel: Low

Depth to Bedrock Min: > 0 inches

Depth to Watertable Min: > 0 inches

	Boundary			r Information Classification		Saturated	
Layer	Upper	Lower	Soil Texture Class	AASHTO Group	Unified Soil	hydraulic conductivity micro m/sec	Soil Reaction (pH)
1	0 inches	9 inches	sandy loam	Silt-Clay Materials (more than 35 pct. passing No. 200), Silty Soils.	COARSE-GRAINED SOILS, Sands, Sands with fines, Silty Sand.	Max: 14 Min: 4	Max: 8.4 Min: 6.6
2	9 inches	27 inches	sandy clay loam	Silt-Clay Materials (more than 35 pct. passing No. 200), Silty Soils.	COARSE-GRAINED SOILS, Sands, Sands with fines, Silty Sand.	Max: 14 Min: 4	Max: 8.4 Min: 6.6
3	27 inches	44 inches	indurated	Silt-Clay Materials (more than 35 pct. passing No. 200), Silty Soils.	COARSE-GRAINED SOILS, Sands, Sands with fines, Silty Sand.	Max: 14 Min: 4	Max: 8.4 Min: 6.6
4	44 inches	57 inches	cemented	Silt-Clay Materials (more than 35 pct. passing No. 200), Silty Soils.	COARSE-GRAINED SOILS, Sands, Sands with fines, Silty Sand.	Max: 14 Min: 4	Max: 8.4 Min: 6.6

	Soil Layer Information						
Boundary			Classification		Saturated hydraulic		
Layer	Upper	Lower	Soil Texture Class	AASHTO Group	Unified Soil	1	
5	57 inches	70 inches	loamy coarse sand	Silt-Clay Materials (more than 35 pct. passing No. 200), Silty Soils.	COARSE-GRAINED SOILS, Sands, Sands with fines, Silty Sand.	Max: 14 Min: 4	Max: 8.4 Min: 6.6

LOCAL / REGIONAL WATER AGENCY RECORDS

EDR Local/Regional Water Agency records provide water well information to assist the environmental professional in assessing sources that may impact ground water flow direction, and in forming an opinion about the impact of contaminant migration on nearby drinking water wells.

W

ELL SEARCH DISTANCE INFORMATION					
DATABASE	SEARCH DISTANCE (miles)				

Federal USGS 1.000 Federal FRDS PWS Nearest PWS within 1 mile

State Database 1.000

FEDERAL USGS WELL INFORMATION

		LOCATION
MAP ID	WELL ID	FROM TP
No Wella Found		-

No Wells Found

FEDERAL FRDS PUBLIC WATER SUPPLY SYSTEM INFORMATION

LOCATION MAP ID WELL ID FROM TP No PWS System Found

Note: PWS System location is not always the same as well location.

STATE DATABASE WELL INFORMATION

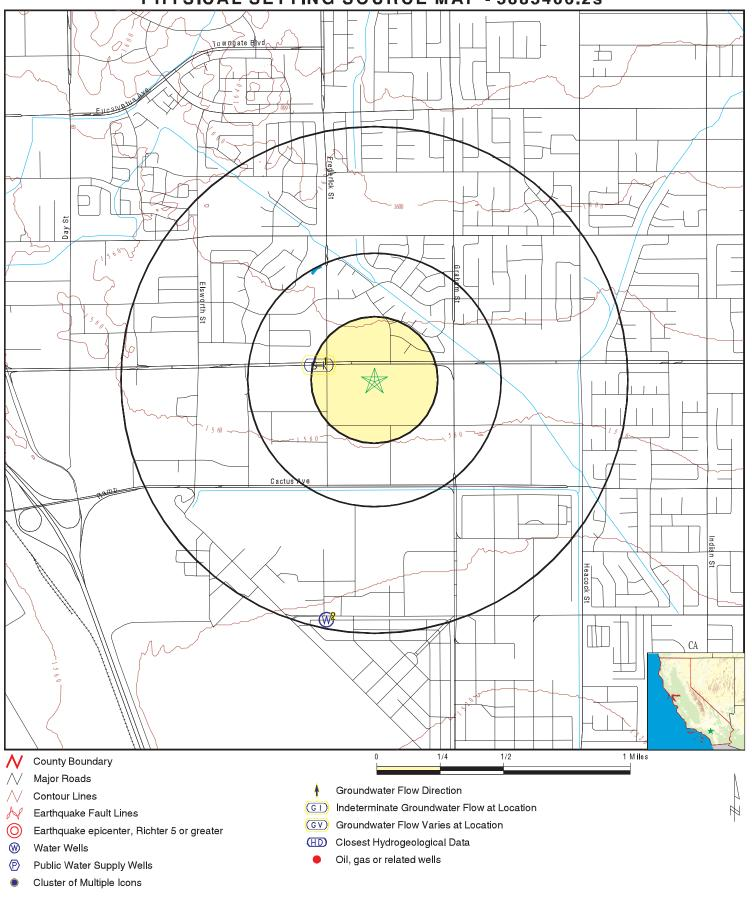
LOCATION FROM TP MAP ID WELL ID 3523 1/2 - 1 Mile SSW

GEOCHECK[®] - PHYSICAL SETTING SOURCE SUMMARY

STATE DATABASE WELL INFORMATION

MAP ID WELL ID FROM TP

PHYSICAL SETTING SOURCE MAP - 5885406.2s



LAT/LONG:

SITE NAME: 17.7 Acre
ADDRESS: APN 297-170-002, and 297-170-003
MORENO VALLEY CA 92553 33.91625 / 117.257877

Partner Engineering and Science, Inc.

CLIENT: Partner Engine CONTACT: Roy Zamarripa INQUIRY#: 5885406.2s

DATE: November 26, 2019 4:12 pm

Copyright © 2019 EDR, Inc. © 2015 TomTom Rel. 2015.

GEOCHECK®-PHYSICAL SETTING SOURCE MAP FINDINGS

Map ID Direction Distance

Elevation Database EDR ID Number

1 WNW 1/8 - 1/4 Mile Higher Site ID: 083302648T Groundwater Flow: Not Reported

Shallow Water Depth: 100
Deep Water Depth: Not Reported
Average Water Depth: Not Reported
Date: 08/21/1996

2 SSW CA WELLS 3523 1/2 - 1 Mile

Lower

 Seq:
 3523
 Prim sta c:
 03S/04W-24D01 S

 Frds no:
 3310700001
 County:
 33

 District:
 14
 User id:
 WAT

 System no:
 3310700
 Water type:
 G

Source nam: WELL 01 - ABANDONED Station ty: WELL/AMBNT Latitude: 335409.0 Longitude: 1171537.0

Precision: 2 Status: AB

Comment 1: Not Reported Comment 2: Not Reported

Comment 3: Not Reported Comment 4: Not Reported

Comment 5: Not Reported Comment 7: Not Reported

System no: 3310700 System nam: March Afb

Hqname: MARCH AFB Address: 722 CES/CC 840 MACDILL,BLD2506

Comment 6:

City: MARCH AFB State: CA

 Zip:
 92518
 Zip ext:
 Not Reported

 Pop serv:
 8186
 Connection:
 2348

Area serve: MARCH AFB

1G WNW 1/8 - 1/4 Mile Lower Site ID: 083302648T Groundwater Flow: Not Reported

Shallow Water Depth: 100

Deep Water Depth: Not Reported
Average Water Depth: Not Reported
Date: 08/21/1996

AQUIFLOW 50177

Not Reported

AQUIFLOW

50177

GEOCHECK®- PHYSICAL SETTING SOURCE MAP FINDINGS RADON

AREA RADON INFORMATION

State Database: CA Radon

Radon Test Results

Zipcode	Num Tests	> 4 pCi/L	
92553	13	0	

Federal EPA Radon Zone for RIVERSIDE County: 2

Note: Zone 1 indoor average level > 4 pCi/L.

: Zone 2 indoor average level >= 2 pCi/L and <= 4 pCi/L.

: Zone 3 indoor average level < 2 pCi/L.

Federal Area Radon Information for RIVERSIDE COUNTY, CA

Number of sites tested: 12

Area	Average Activity	% <4 pCi/L	% 4-20 pCi/L	% >20 pCi/L	
Living Area - 1st Floor	0.117 pCi/L	100%	0%	0%	
Living Area - 2nd Floor	0.450 pCi/L	100%	0%	0%	
Basement	1.700 pCi/L	100%	0%	0%	

PHYSICAL SETTING SOURCE RECORDS SEARCHED

TOPOGRAPHIC INFORMATION

USGS 7.5' Digital Elevation Model (DEM)

Source: United States Geologic Survey

EDR acquired the USGS 7.5' Digital Elevation Model in 2002 and updated it in 2006. The 7.5 minute DEM corresponds to the USGS 1:24,000- and 1:25,000-scale topographic quadrangle maps. The DEM provides elevation data with consistent elevation units and projection.

Current USGS 7.5 Minute Topographic Map Source: U.S. Geological Survey

HYDROLOGIC INFORMATION

Flood Zone Data: This data was obtained from the Federal Emergency Management Agency (FEMA). It depicts 100-year and 500-year flood zones as defined by FEMA. It includes the National Flood Hazard Layer (NFHL) which incorporates Flood Insurance Rate Map (FIRM) data and Q3 data from FEMA in areas not covered by NFHL.

Source: FEMA

Telephone: 877-336-2627

Date of Government Version: 2003, 2015

NWI: National Wetlands Inventory. This data, available in select counties across the country, was obtained by EDR in 2002, 2005 and 2010 from the U.S. Fish and Wildlife Service.

State Wetlands Data: Wetland Inventory Source: Department of Fish and Wildlife

Telephone: 916-445-0411

HYDROGEOLOGIC INFORMATION

AQUIFLOW^R Information System

Source: EDR proprietary database of groundwater flow information

EDR has developed the AQUIFLOW Information System (AIS) to provide data on the general direction of groundwater flow at specific points. EDR has reviewed reports submitted to regulatory authorities at select sites and has extracted the date of the report, hydrogeologically determined groundwater flow direction and depth to water table information.

GEOLOGIC INFORMATION

Geologic Age and Rock Stratigraphic Unit

Source: P.G. Schruben, R.E. Arndt and W.J. Bawiec, Geology of the Conterminous U.S. at 1:2,500,000 Scale - A digital representation of the 1974 P.B. King and H.M. Beikman Map, USGS Digital Data Series DDS - 11 (1994).

STATSGO: State Soil Geographic Database

Source: Department of Agriculture, Natural Resources Conservation Service (NRCS)

The U.S. Department of Agriculture's (USDA) Natural Resources Conservation Service (NRCS) leads the national Conservation Soil Survey (NCSS) and is responsible for collecting, storing, maintaining and distributing soil survey information for privately owned lands in the United States. A soil map in a soil survey is a representation of soil patterns in a landscape. Soil maps for STATSGO are compiled by generalizing more detailed (SSURGO) soil survey maps.

SSURGO: Soil Survey Geographic Database

Source: Department of Agriculture, Natural Resources Conservation Service (NRCS)

Telephone: 800-672-5559

SSURGO is the most detailed level of mapping done by the Natural Resources Conservation Service, mapping scales generally range from 1:12,000 to 1:63,360. Field mapping methods using national standards are used to construct the soil maps in the Soil Survey Geographic (SSURGO) database. SSURGO digitizing duplicates the original soil survey maps. This level of mapping is designed for use by landowners, townships and county natural resource planning and management.

PHYSICAL SETTING SOURCE RECORDS SEARCHED

LOCAL / REGIONAL WATER AGENCY RECORDS

FEDERAL WATER WELLS

PWS: Public Water Systems

Source: EPA/Office of Drinking Water

Telephone: 202-564-3750

Public Water System data from the Federal Reporting Data System. A PWS is any water system which provides water to at least 25 people for at least 60 days annually. PWSs provide water from wells, rivers and other sources.

PWS ENF: Public Water Systems Violation and Enforcement Data

Source: EPA/Office of Drinking Water

Telephone: 202-564-3750

Violation and Enforcement data for Public Water Systems from the Safe Drinking Water Information System (SDWIS) after August 1995. Prior to August 1995, the data came from the Federal Reporting Data System (FRDS).

USGS Water Wells: USGS National Water Inventory System (NWIS)

This database contains descriptive information on sites where the USGS collects or has collected data on surface water and/or groundwater. The groundwater data includes information on wells, springs, and other sources of groundwater.

STATE RECORDS

Water Well Database

Source: Department of Water Resources

Telephone: 916-651-9648

California Drinking Water Quality Database Source: Department of Public Health

Telephone: 916-324-2319

The database includes all drinking water compliance and special studies monitoring for the state of California since 1984. It consists of over 3,200,000 individual analyses along with well and water system information.

OTHER STATE DATABASE INFORMATION

California Oil and Gas Well Locations Source: Department of Conservation

Telephone: 916-323-1779

Oil and Gas well locations in the state.

California Earthquake Fault Lines

Source: California Division of Mines and Geology

The fault lines displayed on EDR's Topographic map are digitized quaternary fault lines prepared in 1975 by the United State Geological Survey. Additional information (also from 1975) regarding activity at specific fault lines comes from California's Preliminary Fault Activity Map prepared by the California Division of Mines and Geology.

RADON

State Database: CA Radon

Source: Department of Public Health

Telephone: 916-210-8558 Radon Database for California

Area Radon Information

Source: USGS

Telephone: 703-356-4020

The National Radon Database has been developed by the U.S. Environmental Protection Agency

(USEPA) and is a compilation of the EPA/State Residential Radon Survey and the National Residential Radon Survey. The study covers the years 1986 - 1992. Where necessary data has been supplemented by information collected at

private sources such as universities and research institutions.

PHYSICAL SETTING SOURCE RECORDS SEARCHED

EPA Radon Zones Source: EPA

Telephone: 703-356-4020

Sections 307 & 309 of IRAA directed EPA to list and identify areas of U.S. with the potential for elevated indoor

radon levels.

OTHER

Airport Landing Facilities: Private and public use landing facilities

Source: Federal Aviation Administration, 800-457-6656

Epicenters: World earthquake epicenters, Richter 5 or greater

Source: Department of Commerce, National Oceanic and Atmospheric Administration

California Earthquake Fault Lines: The fault lines displayed on EDR's Topographic map are digitized quaternary fault lines, prepared in 1975 by the United State Geological Survey. Additional information (also from 1975) regarding activity at specific fault lines comes from California's Preliminary Fault Activity Map prepared by the California Division of Mines and Geology.

STREET AND ADDRESS INFORMATION

© 2015 TomTom North America, Inc. All rights reserved. This material is proprietary and the subject of copyright protection and other intellectual property rights owned by or licensed to Tele Atlas North America, Inc. The use of this material is subject to the terms of a license agreement. You will be held liable for any unauthorized copying or disclosure of this material.

APPENDIX D: QUALIFICATIONS/INSURANCE





Education

Associate of Science, Computer Networking Technology, Westwood College

Registrations

Asbestos Building Inspector, ABIR0302180005N17522

Training

Asbestos Building Inspector Initial Course DOSH #: CA-015-06

2015 Compliance Training: Hazard Communicating, Asbestos, Lead, and Mold Awareness, Chemical Inventory, Personal Protective Equipment

Highlights

7 years of experience in the environmental consulting industry Phase I Environmental Site Assessments Records Search Risk Assessment Reports

Experience Summary

Mr. Vejar has over 7 years of experience in the environmental consulting industry conducting Database Reviews (DR), Records Search Risk Assessment Reports (RSRA), Historical Records Review (HRR), Historical Records and Database Review (HRDR), Extended Database Search (EDS), Environmental Transaction Screen (ETS), Phase I Environmental Site Assessments (ESA), Asbestos Sampling and Radon Screenings and other related environmental assessments. He is knowledgeable with various property types, including apartment buildings/complexes, commercial office buildings, shopping centers, multi-tenant commercial complexes, industrial warehouses, manufacturing facilities, gasoline service stations, and dry cleaning operations.

Project Experience

Phase I ESA, Santa Fe Springs Marketplace, Santa Fe Springs, California. A 100,133 SF retail center on 13.07 acres including restaurants, retail, and an active drycleaner release site with ongoing remediation.

Phase I ESA, Harbor Auto Care Center, Santa Ana, California. An eleven tenant automotive repair and service center with storage of hazardous materials and generated hazardous waste.

Phase I ESA, Mass Kansas, Riverside, California. A 102,742 SF fiberglass and composite manufacturing of below ground enclosures on a 14.42 acre facility. Impacted with volatile organic compounds (VOCs) from historic manufacturing an industrial operations that operated from the facility since the 1940s.

Phase I ESA, Park @ VNY, Van Nuys, California. A 37.34 acre historic Former Used Defense Site during World War II occupied by the United States Army between 1942 and 1946 and by the California Air National Guard between 1954 and 1989.

Phase I ESA, Montclair, California. A 1.24 acre property with a gasoline service station and car wash building. The site was identified with an open release case and ongoing Santa Ana Regional Water Quality Control Board (RWQCB) oversight.

800-419-4923 www.PARTNEResi.com

Phase I ESA, Bellflower, California. A six parcel commercial property with three multistory buildings which was historically occupied by two gasoline stations in the 1920s and 1930s prior to the redevelopment of the retail structures in 1946 and 1957. Phase II subsurface investigation was recommended which included advancing borings for soil analysis and geophysical surveys to identify potential Underground Storage Tanks (USTs) or backfill anomalies.

Phase I ESA, Moon Valley Nursery, Hemet, California. An 80 acre nursery property with barns, residential living, pesticide and herbicide storage, and related horticultural activities.

Phase I ESA, Gasser Olds Bronze, Vernon, California. A 24,375SF bronze foundry and metal plaque manufacturing facility operating since 1982 from a building which has been historically occupied for industrial use since it was constructed in 1941.

Contact

rvejar@partneresi.com



Sarah Vosovic Project Manager



Education

B.S., Environmental Science, California State University, Chico

Registrations

OSHA 40-Hour HAZWOPER
AHERA Building Inspector training
California Department of Health Services/USEPA Lead Inspector/Assessor training

Summary of Professional Experience

Ms. Vosovic has more than 14 years of experience in the environmental consulting field and has worked in various disciplines, including environmental due diligence, NEPA compliance, lead-based paint and asbestos assessment, and LUST monitoring and reporting. Ms. Vosovic has performed hundreds of Phase I ESAs. She has also served as senior reviewer for NEPA compliance documents, with thousands of reports reviewed. She has tracked and managed the regulatory compliance for hundreds of microwave sites for a major telecommunications carrier.

Ms. Vosovic is well versed in EPA's All Appropriate Inquiry and ASTM E1527-13. She is knowledgeable in due diligence reporting standards, including Fannie Mae DUS, Freddie Mac, and HUD. Ms. Vosovic has conducted Phase I ESAs on a wide range of properties. Site assessment experience includes agricultural properties, semiconductor manufacturing facilities, fueling and automobile repair facilities, chemical distribution facilities, landfills, oil well fields, telecommunications sites, and shopping centers with dry cleaning facilities. She has scoped projects, mentored field personnel, identified environmental risks, and regularly provides detailed reports within demanding deadlines.

Ms. Vosovic is responsible for conducting all aspects of Phase I Environmental Site Assessments including proposal writing, staffing projects, client liaison, site reconnaissance and record reviews. Ms. Vosovic also provides management and QA/QC review of Phase I ESAs and Transaction Screens, and is focused on providing exemplary client service. Ms. Vosovic is responsible for ensuring consistency and quality of due diligence services and ensuring that client-specific requirements are met, as well as the requirements of ASTM and AAI standards. Ms. Vosovic displays excellent technical writing and editing skills, attention to detail, and excels at providing concise, logical conclusions and recommendations.

Project experience for Ms. Vosovic includes the following:

• Provided senior review for thousands of NEPA Screening Reports, Environmental Assessments, Section 106 Reports, SHPO consultation packets, NEPA Audit Reports, and



other related documents for various telecommunications industry clients. NEPA Technical Manager for multiple telecommunications industry clients in the western United States. Served as the primary point of contact with multiple state and federal agencies.

- Assisted in subsurface investigations at heavily industrialized and commercially developed properties. Subsurface investigations included the installation of soil borings, characterization of soils, and subsequent sampling of soil and groundwater. Oversaw geophysical surveys.
- Evaluated proposed microwave installations, LTE installations and underlying support structures for compliance with environmental, FAA, and FCC regulations. Tracked and managed over 700 microwave sites in two markets. Worked closely with the client, construction managers, turf vendors, engineers, and RF safety engineers to obtain and track regulatory compliance documentation.
- Managed a database and scheduled quarterly reporting for 45 leaking underground storage tank (LUST) cases under regulatory direction. Prepared Groundwater Monitoring Reports, NPDES Quarterly Reports, Subsurface Investigation Reports, Remediation Work Plans, Sensitive Receptor Surveys, and UST Cleanup Fund submittals. Collected soil and groundwater samples for laboratory analysis.
- Performed regulatory compliance audits for a major telecommunications carrier. Provided solutions and established protocols for ensuring compliance.
- Laboratory Instructor for Introductory Geology and Environmental Science courses at California State University, Chico.





Education

Bachelor of Arts, Public Administration & Economics, San Diego State University Executive MBA Program, 2000-2003

Highlights

Over 20 years of experience in the environmental and engineering consulting industry Property Condition Assessments (PCAs)
Fannie Mae, Freddie Mac, and HUD due diligence

Experience Summary

Mr. Lambson is a true veteran of the commercial real estate services industry. He has over 20 years of experience managing and performing environmental and engineering consulting projects on a national level. Mr. Lambson serves as a Principal for Partner and is located in Partner's San Diego County office. Mr. Lambson currently provides client management and consulting to a nationwide client base and specializes in advising "equity" clients during the acquisition phase of commercial property transactions in the U.S., Mexico, and Canada.

Mr. Lambson has assisted clients on over 10,000 commercial real estate transactions throughout his career. His due diligence resume includes experience at all levels, and includes advising REITs, developers, property managers, retail companies, commercial real estate brokers, mortgage brokers, attorneys, lenders, universities, and real estate investment groups with the following nationwide services:

- Property Condition Assessments (PCAs)
- Individual Building System Inspections for Roof, Mechanical Electrical Plumbing (MEP),
 Elevator, Structure, Façade, and ADA/Accessibility
- Phase I Environmental Site Assessments (ESAs)
- Phase II Subsurface Investigations (Soil and groundwater sampling and analysis)
- Phase III Environmental Remediation Services
- Asbestos, Lead, Radon, Mold Sampling
- Seismic and Structural Assessments (PMLs)
- Energy Audits, Benchmarking, AB1103 Energy Disclosure, and LEED-related services
- Hydrology, Water Conservation and Efficiency
- Fannie Mae / Freddie Mac / HUD Due Diligence
- Geotechnical and Soils Reports
- Zoning Reports
- ALTA Surveys

Building Sciences

Property Condition Assessment, MEP Report, Roof Report, Elevator Report, Structural and Seismic Assessment for a high-profile Class A office campus acquisition in the San Francisco Bay Area

ADA Compliance and Accessibility Reviews for a national bank branch portfolio

Fannie Mae Property Condition / Physical Needs Assessment services for a 5400-unit multifamily portfolio in Nevada

800-419-4923 www.PARTNEResi.com

Environmental Assessments

Phase I and Phase II Environmental Assessments for a 75-acre aerospace facility in the Northwest United States

Over 500 Phase I Environmental Site Assessments for a national fast-food chain

Environmental consulting for over 1 million acres of desert land in California, Nevada, and Arizona

Land Surveys

ALTA Surveys for 2400-unit apartment portfolio in the Midwest

Multi-Site Portfolios

113-site office portfolio acquisition for a national REIT

122-site hotel portfolio for a national lending institution

55-site hotel portfolio acquisition for a private investment group

68-site healthcare portfolio acquisition for a national REIT

50-site country club/golf course acquisition for a private investment group

Energy and Water Efficiency

Energy & Water consulting for a national property owner that operates and manages 30 retail and office centers on the West Coast and Texas

Affiliations

National Association of Real Estate Investment Trusts (NAREIT)
International Council of Shopping Centers (ICSC)
U.S Green Building Council (USGBC)
Society of Industrial and Office Realtors, San Diego County (SIOR)
National Association of Industrial & Office Parks, Southern California (NAIOP)
San Diego Habitat Conservancy, Board of Directors. 2010 - 2014

Speaking

Bisnow Conference, Panel Moderator, La Jolla, CA, October 2014. Moderated panel on Southern California Real Estate Trends.

Globestreet, ICSC Western States Conference, San Diego, CA May 2013. Video interview regarding retail real estate trends and due diligence.

Publications

Shopping Centers Today, 2010. Authored article on LEED applications for shopping centers and retail assets.

Contact

mlambson@partneresi.com

