# Appendix I Phase I Environmental Site Assessment

# PHASE I ENVIRONMENTAL SITE ASSESSMENT REPORT

### PROPERTY SOUTHWEST OF ROBIN HILL LANE AND NORTH IRIS LANE ESCONDIDO, CALIFORNIA



GEOTECHNICAL ENVIRONMENTAL MATERIALS PREPARED FOR

HALLMARK DEVELOPMENT CORPORATION SOLANA BEACH, CALIFORNIA

FEBRUARY 18, 2021 PROJECT NO. G2670-62-02



#### GEOTECHNICAL . ENVIRONMENTAL . MATERIALS



Project No. G2670-62-02 February 18, 2021

Hallmark Development Corporation 740 Lomas Santa Fe Drive, Suite 204 Solana Beach, California 92075

Attention: Ms. Mariana McGrain

Subject: PHASE I ENVIRONMENTAL SITE ASSESSMENT REPORT

PROPERTY SOUTHWEST OF ROBIN HILL LANE AND NORTH IRIS LANE

ESCONDIDO, CALIFORNIA

Dear Ms. McGrain:

In accordance with your request and our Proposal No. LE-21034 dated January 19, 2021, we have performed a Phase I Environmental Site Assessment (ESA) of the property and improvements located southwest of Robin Hill Lane and North Iris Lane (the Site) in Escondido, California.

We performed the Phase I ESA to provide information regarding the potential for existing hazardous substances and/or petroleum product impacts at the Site as part of Hallmark Development Corporation's due diligence prior to purchasing the Site. The accompanying report presents the details of our Phase I ESA.

We appreciate the opportunity to have performed this Phase I ESA for Hallmark Development Corporation. Please contact us if you have any questions concerning this report or if we may be of further service.

Very truly yours,

GEOCON INCORPORATED

Miserle

Cole E. Mikesell Staff Geologist

CEM:TKR:dmc

(e-mail) Addressee

Troy K. Reist, CEG

Senior Geologist

#### **TABLE OF CONTENTS**

PH	ASE I	ENVIRONMENTAL SITE ASSESSMENT REPORT	Page
1.	INTI	RODUCTION	1
	1.1	Purpose and Objectives.	
	1.2	Scope of Services.	
	1.3	Report Limitations	
	1.4	Data Gaps	
2	CITT	PEGODIPETON	
2.		DESCRIPTION	
	2.1	Location and Legal Description.	
	2.2	Site and Vicinity General Characteristics	
		2.2.1 Topography	
		2.2.2 Geologic and Soil Conditions	
	2.2	2.2.3 Hydrologic and Hydrogeologic Conditions	
	2.3	Current and Planned Uses of the Site	
	2.4	Descriptions of Structures, Roads, Other Improvements on the Site	
	2.5	Current Uses of Adjoining Properties	6
3.	USE	R-PROVIDED INFORMATION	6
	3.1	Title, Appraisal and Sale Agreement Records	6
	3.2	Environmental Liens or Activity and Use Limitations	6
	3.3	Specialized Knowledge	6
	3.4	Commonly Known or Reasonably Ascertainable Information	6
	3.5	Owner, Property Manager, and Occupant Information	
	3.6	Valuation Reduction for Environmental Issues	6
	3.7	Reason for Performing the Phase I ESA	7
4.	RFC	ORDS REVIEW	7
т.	4.1	Standard Environmental Record Sources	
	7.1	4.1.1 Site	
		4.1.2 Offsite Properties	
		4.1.3 Orphan Summary	
	4.2	Additional Environmental Record Sources	
	7.2	4.2.1 GeoTracker and EnviroStor Databases.	
		4.2.2 State of California Department of Conservation, Geologic Energy Management	0
		Division	
		4.2.3 County of San Diego Department of Agriculture, Weights and Measures	8
		4.2.4 San Diego Air Pollution Control District	8
		4.2.5 County of San Diego Department of Environmental Health	9
		4.2.6 San Diego Gas and Electric Company	9
5.	гги	ORICAL USE	۵
٥.	5.1	Aerial Photographs	
	5.2	Topographic Maps	
	5.2	City Directories	11

#### **TABLE OF CONTENTS (Concluded)**

PHA	ASE I ENVIRONMENTAL SITE ASSESSMENT REPORT P	Page
6.	SITE RECONNAISSANCE 6.1 Methodology and Limiting Conditions 6.2 General Site Setting 6.3 Onsite Survey 6.4 Offsite Survey	12 12 12
7.	INTERVIEWS	13
8.	SUMMARY OF FINDINGS	. 14
9.	CONCLUSIONS AND RECOMMENDATIONS	15
10.	REFERENCES	16
11.	QUALIFICATIONS	17
FIG 1. 2.	URES Vicinity Map Site Plan	
PHO	OTOGRAPHS (1 through 36)	
APF A. B. C. D. E. F.	County of San Diego Assessor's Parcel Map Client Provided Documents and Questionnaires EDR Radius Map <sup>TM</sup> Report with GeoCheck® and EDR Orphan Summary Reports EDR Aerial Photo Decade Package EDR Historical Topo Map Report EDR-City Directory Image Report	

#### PHASE I ENVIRONMENTAL SITE ASSESSMENT REPORT

#### 1. INTRODUCTION

We have performed a Phase I Environmental Site Assessment (ESA) of the property located southwest of Robin Hill Lane and North Iris Lane (the Site) in Escondido, California. Hallmark Development Corporation (the Client) requested the Phase I ESA to provide information regarding the potential for existing hazardous substances and/or petroleum product impacts at the Site as part of their due diligence prior to purchasing the Site. This report describes the methodology and procedures and present the findings of the Phase I ESA.

#### 1.1 Purpose and Objectives

The purpose of the Phase I ESA was to identify evidence or indications of 'recognized environmental conditions' (RECs) as defined by the American Society for Testing and Materials (ASTM) Designation E 1527-13 Standard Practice for Environmental Site Assessments: Phase I Environmental Site Assessment Process. Section 1.1.1 of ASTM Designation E 1527-13 defines an REC as "the presence or likely presence of any hazardous substances or petroleum products in, on, or at a property: (1) due to release to the environment; (2) under conditions indicative of a release to the environment; or (3) under conditions that pose a material threat of a future release to the environment. De minimis conditions are not recognized environmental conditions." De minimis conditions are those that generally do not present a threat to human health or the environment and that generally would not be the subject of enforcement action if brought to the attention of appropriate governmental agencies.

ASTM Designation E 1527-13 also defines 'Historical' and 'Controlled' RECs. They define an 'Historical REC' (HREC) as "A past release of any hazardous substances or petroleum products that has occurred in connection with the property and has been addressed to the satisfaction of the applicable regulatory authority or meeting unrestricted use criteria established by a regulatory authority, without subjecting the property to any required controls (for example, property use restrictions, activity and use limitations, institutional controls, or engineering controls)." ASTM defines a 'Controlled REC' (CREC) as "a recognized environmental condition resulting from a past release of hazardous substances or petroleum products that has been addressed to the satisfaction of the applicable regulatory authority (for example, as evidenced by the issuance of a no further action letter or equivalent, or meeting risk-based criteria established by regulatory authority), with hazardous substances or petroleum products allowed to remain in place subject to the implementation of required controls (for example, property use restrictions, activity and use limitations, institutional controls, or engineering controls)." An HREC is not an REC if a property meets current standards for unrestricted residential use. A CREC remains an REC by definition when the property does not meet the unrestricted residential use requirements unconditionally.

Project No. G2670-62-02 -1 - February 18, 2021

We also conducted the Phase I ESA in general accordance with the requirements of 40 Code of Federal Regulations (CFR) Part 312 titled *Standards and Practices for All Appropriate Inquiries*, as required under Sections 101(35)(B)(ii) and (iii) of the Comprehensive Environmental Response, Compensation, and Liability Act (CERCLA). The purpose of conducting an all appropriate inquiries investigation into the previous ownership and uses of a property is to meet the provisions necessary for the landowner, contiguous property owner, and/or bona fide prospective purchaser to qualify for certain landowner liability protections under CERCLA.

The following principles are an integral part of ASTM *Designation E1527-13*:

- "Uncertainty Not Eliminated No environmental site assessment can wholly eliminate uncertainty regarding the potential for recognized environmental conditions in connection with a property. Performance of this practice is intended to reduce, but not eliminate, uncertainty regarding the potential for recognized environmental conditions in connection with a property, and this practice recognizes reasonable limits of time and cost."
- "Not Exhaustive All Appropriate Inquiries does not mean an exhaustive assessment of a property. There is a point at which the cost of information obtained or the time required to gather it outweighs the usefulness of the information and, in fact, may be a material detriment to the orderly completion of transactions. One of the purposes of this practice is to identify a balance between the competing goals of limiting the costs and time demands inherent in performing an environmental site assessment and the reduction of uncertainty about unknown conditions resulting from additional information."
- "Level of Inquiry is Variable Not every property will warrant the same level of assessment. Consistent with good commercial and customary practice, the appropriate level of environmental site assessment will be guided by the type of property subject to assessment, the expertise and risk tolerance of the user, and the information developed in the course of the inquiry."

#### 1.2 Scope of Services

We performed the scope of services outlined in our Proposal No. LE-21034 dated January 19, 2021, with the exception that we did not review Sanborn fire insurance maps, as Environmental Data Resources, Inc. (EDR) indicated that there are none available for the Site or surrounding vicinity. The main components of the Phase I ESA and their objectives, as specified by the referenced standards, include the following:

- **Physical Setting Review:** we reviewed physical setting references for information concerning the topographic, geologic, and hydrogeologic characteristics of the Site and vicinity. Such information may be indicative of pathways (i.e., direction and/or extent) that a contaminant could migrate along in the event of a spill or release.
- Regulatory Agency Records Review: we reviewed publicly available Federal, State, and local regulatory agency records for information regarding the use, storage, and disposal of

hazardous substances and/or petroleum products at the Site and facilities and properties adjoining or within ¼ mile of the Site. Such records may identify RECs at or potentially affecting the Site.

- **Site History Review:** we reviewed information regarding the historical uses of the Site and adjoining and nearby facilities and properties back to the Site's and other properties' first use or 1940, whichever is earlier, that could have led to RECs on or near the Site. Historical sources reviewed included aerial photographs, topographic maps, and city directories. In addition, we conducted interviews with persons who were expected to be reasonably knowledgeable about historical and/or current conditions at and uses of the Site.
- **Site Reconnaissance:** we performed a site reconnaissance to observe site conditions and activities for evidence of RECs. The site reconnaissance was for the Site only. We viewed offsite properties and features solely from the vantage of the Site and public thoroughfares.

#### 1.3 Report Limitations

We prepared this Phase I ESA report exclusively for the Client. The information obtained is only relevant for the dates of the records reviewed and the latest site visit. Therefore, the information contained herein is only valid as of the date of the report and may require an update after 180 days to reflect updated records and another reconnaissance to assess current site conditions.

The Client should recognize that a Phase I ESA is not a comprehensive site characterization and should not be construed as such. The findings and conclusions presented in this report are predicated on the site reconnaissance, information in the specified regulatory records, and information regarding the historical usage of the Site, as presented in this report. The Client should also understand that wetlands, asbestos-containing building materials, lead-containing paint, lead in drinking water, radon, mercury related to mining activities, methane, and mold surveys were not included in the scope of services for this Phase I ESA. Assessment for potential naturally occurring hazards such as asbestos and arsenic was also not included.

Therefore, the report should only be deemed conclusive with respect to the information obtained. No guarantee or warranty of the results of the Phase I ESA is implied within this report or any subsequent reports, correspondence or consultation, either express or implied. We strived to conduct the services summarized herein in accordance with the local standard of care in the geographic region at the time the services were rendered.

#### 1.4 Data Gaps

A data gap is defined by ASTM *Designation E 1527-13* as "a lack of or inability to obtain information required by this practice despite good faith efforts by the environmental professional to gather such information." Data gaps could include such things as insufficient historical information, the inability to interview persons with direct site knowledge (e.g., the owner(s), past owner(s), tenants, workers, etc.) or

Project No. G2670-62-02 - 3 - February 18, 2021

the lack of access to all parts of a site during the site reconnaissance. As indicated in Section 1.2, we did not review Sanborn fire insurance maps for the Site and surrounding vicinity because there are none for the Site and vicinity. We do not consider this a significant data gap however, because of other available historical information we reviewed.

#### 2. SITE DESCRIPTION

This section provides information regarding the location and physical characteristics of the Site including its size, topography, geologic, soil, and hydrogeologic conditions.

#### 2.1 Location and Legal Description

The 7.7-acre Site is located southwest of Robin Hill Lane and North Iris Lane Road in Escondido, California (Figure 1). The Site consists of five contiguous parcels and are further identified as San Diego County Assessor's parcel numbers 224-310-05 through -08 and -20. A copy of the parcel map is in Appendix A.

The Site is depicted in the southwestern quarter of Section 4 of Township 12 South, Range 2 West, San Bernardino Base and Meridian on the United States Geological Survey's (USGS) *Valley Center, California*, 7.5-minute topographic map (USGS, 2018).

#### 2.2 Site and Vicinity General Characteristics

The Site is developed with four single-family residences and associated improvements. The surrounding vicinity includes single- and multi-family residences. Figure 2 depicts the site boundaries and features and surrounding properties. Further site description is provided in Sections 2.4 and 6.

#### 2.2.1 Topography

The topography of the site vicinity is characterized by hills and ravines with gentle to steep slopes, as well as relatively flat-lying valley areas. The Site generally slopes to the southeast. The USGS *Valley Center, California*, 7.5-minute topographic map (USGS, 2018), depicts the elevation of the Site as ranging from approximately 710 to 730 feet above mean sea level.

#### 2.2.2 Geologic and Soil Conditions

The Site is located in the Peninsular Ranges geomorphic province of Southern California (Norris and Webb, 1990). This geomorphic province extends approximately 900 miles from its northern terminus against the Transverse Ranges and Los Angeles Basin, south to the tip of Baja California. In general, the province is characterized by rugged mountains in Mesozoic igneous and metamorphic rocks to the

Project No. G2670-62-02 - 4 - February 18, 2021

east, with a dissected coastal plain on Cenozoic sediments to the west. The Peninsular Ranges vary in width from approximately 30 to 100 miles, and are traversed fault zones trending roughly northwest-southeast.

Information concerning the surficial geologic conditions at and in proximity to the Site from the *Geologic Map of the Valley Center 7.5' Quadrangle, San Diego County, California* (USGS, 1999) indicates that the Site is underlain by late to middle-Pleistocene fluvial sediments, which are typically moderately well consolidated, poorly sorted, and permeable.

Information concerning the soil conditions at and in proximity to the Site from the United States Department of Agriculture, Natural Resources Conservation Service, Web Soil Survey (http://websoilsurvey.nrcs.usda.gov/app/HomePage.htm) indicates that site soil is Escondido very fine sandy loam and Placentia sandy loam, which is well drained and has moderate infiltration rates.

#### 2.2.3 Hydrologic and Hydrogeologic Conditions

Groundwater quality and occurrence information available from the California Department of Water Resources and the California State Water Resources Control Board (SWRCB) indicates that the Site is located in the Escondido Hydrologic Sub-Area (904.62) of the Escondido Hydrologic Area (904.60), of the Carlsbad Hydrologic Unit (904.00). Groundwater in the Escondido Hydrologic Sub-Area has existing beneficial use designations for municipal, agricultural, and industrial supply purposes (SWRCB, 2016).

In an effort to assess local groundwater conditions, we reviewed reports available on the SWRCB's GeoTracker online database (http://geotracker.waterboards.ca.gov) for nearby facilities with a groundwater monitoring well array. Three groundwater monitoring wells were installed at Escondido High School in relation to the removal of three USTs. The depth to groundwater within these wells was reported to be approximately 7 feet with groundwater flow towards the west.

#### 2.3 Current and Planned Uses of the Site

The current use of the Site is residential. The Client reported that they plan to redevelop the Site with 102 townhomes. Further description of the Site is provided in Section 6.

#### 2.4 Descriptions of Structures, Roads, Other Improvements on the Site

The Site is improved with four single-family residences, a paved driveway, a septic tank, and a well. The southern portion of the Site is currently used as a horse pasture. Further description of the Site is provided in Section 6.3.

#### 2.5 Current Uses of Adjoining Properties

Current uses of adjoining properties are primarily residential. Further information regarding adjoining properties is provided in Section 6.4.

#### 3. USER-PROVIDED INFORMATION

This section summarizes site information provided by the Client – the "user" of this Phase I ESA. Also provided are responses to inquiries to the Client via a "user" questionnaire for information pertaining to the Site. Mariana McGrain with Hallmark Development Corp completed the questionnaire (Appendix B).

#### 3.1 Title, Appraisal and Sale Agreement Records

Ms. McGrain provided a Preliminary Title Report (PTR) for the Site prepared by Chicago Title Company and dated December 11, 2020. The PTR indicates that the site parcels are owned by Debra A. Lindblad. The PTR identifies no issues regarding the environmental condition of the Site.

#### 3.2 Environmental Liens or Activity and Use Limitations

Ms. McGrain indicated that she has no knowledge of environmental liens on or activity and use limitations for the Site.

#### 3.3 Specialized Knowledge

Ms. McGrain indicated she has no specialized knowledge of the Site.

#### 3.4 Commonly Known or Reasonably Ascertainable Information

Ms. McGrain indicated the Site is 7.69 acres of partially vacant land with four single-family residences.

#### 3.5 Owner, Property Manager, and Occupant Information

Ms. McGrain indicated the Site is owned by the current property owners.

#### 3.6 Valuation Reduction for Environmental Issues

According to Ms. McGrain, the monetary value of the Site has not been reduced due to environmental issues.

#### 3.7 Reason for Performing the Phase I ESA

The Phase I ESA was requested to provide information regarding the potential for existing hazardous substance and/or petroleum product impacts at the Site for due diligence purposes.

#### 4. RECORDS REVIEW

This section summarizes information we obtained from readily available agency records for the Site and properties and facilities in the surrounding vicinity.

#### 4.1 Standard Environmental Record Sources

EDR searched federal, state, and local databases regarding the use, storage, disposal, or release of hazardous substances and/or petroleum products for the Site and area within one mile of the Site. The databases that list the Site and/or properties/facilities within one mile of the Site and the number of properties/facilities listed are summarized in the table below. A copy of *The EDR Radius Map*<sup>TM</sup> *Report with GeoCheck*, dated January 28, 2021, is in Appendix C.

Database Name	Search Radius (Mile)	Number of Listings	
STATE AND LOCAL DATABASES			
CERS HAZ WASTE	1/4	1	
RCRA-NonGen (Resource Conservation and Recovery Act – Non-Generators)	1/2	16	
EDR HIGH RISK HISTORICAL DATABASES AND EDR RECOVERED GOVERNMENT ARCHIVES			
EDR Historical Auto Stations	1/4	1	
EDR Historical Cleaner		2	

#### 4.1.1 Site

The Site is not listed on any of the databases searched by EDR.

#### 4.1.2 Offsite Properties

Twenty offsite properties are identified in the regulatory databases reviewed all of which are listed on non-release related databases. Distances reported by EDR may differ from actual distances. Two EDR Historical Cleaner and one EDR Historical Auto Stations are listed as adjacent to the Site, however, upon further research it is likely that these are errors given that the City Directory has no information pertaining to the addresses listed. No further information aside from the names of the businesses is

Project No. G2670-62-02 -7 - February 18, 2021

provided in the EDR report. Based upon these findings and the other listings on non-release-related databases, these properties are unlikely to have caused an REC at the Site.

#### 4.1.3 Orphan Summary

EDR's Orphan Summary identifies properties with incomplete address information and therefore cannot be accurately plotted. No properties are identified in the Orphan Summary.

#### 4.2 Additional Environmental Record Sources

This section summarizes information from additional, readily available environmental record sources regarding the Site and properties/facilities within one mile from the Site.

#### 4.2.1 GeoTracker and EnviroStor Databases

We reviewed GeoTracker and the California Department of Toxic Substance Control's (DTSC) EnviroStor (http://www.envirostor.dtsc.ca.gov/public/) online databases for information regarding the Site and nearby properties/facilities that are within ¼ mile of the Site. GeoTracker and EnviroStor do not have information pertaining to the Site or any properties/facilities within ¼ mile of the Site.

## 4.2.2 State of California Department of Conservation, Geologic Energy Management Division

We reviewed the California Geologic Energy Management Division (CalGem) website (https://maps.conservation.ca.gov/doggr/wellfinder) to evaluate the potential for existing/former oil, gas, or geothermal wells on the Site or properties proximal to the Site. CalGem information indicates that no former or current wells are or were located within one mile of the Site.

#### 4.2.3 County of San Diego Department of Agriculture, Weights and Measures

We submitted a request to the County of San Diego, Department of Agriculture, Weights and Measures (DAWM), Pesticide Use Enforcement Division regarding possible use of restricted pesticides/herbicides at the Site. That office maintains such records for approximately 4 years. The DAWM indicated that no record of restricted pesticide/herbicide use was reported for the site APNs for the period of 2017 through 2021.

#### 4.2.4 San Diego Air Pollution Control District

We submitted a request to the San Diego Air Pollution Control District (APCD) for records pertaining to the Site. The APCD indicated that no records are on file for the site APNs.

#### 4.2.5 County of San Diego Department of Environmental Health

We submitted a request to the DEH for records pertaining to the Site. The DEH indicated that no records are on file for the site APNs.

#### 4.2.6 San Diego Gas and Electric Company

No transformers were observed onsite or were likely on the Site previously. Therefore, San Diego Gas & Electric Company was not contacted as part of this assessment.

#### 5. HISTORICAL USE

This section summarizes information obtained from a variety of sources regarding the historical uses of the Site in an effort to identify those uses that could have led to RECs. The sources of information included historical aerial photographs, historical topographic maps, and an abstract of city directories provided by EDR.

#### 5.1 Aerial Photographs

We reviewed historical aerial photographs for the years 1939, 1946, 1953, 1964, 1967, 1970, 1979, 1985, 1989, 1995, 1996, 2002, 2005, 2009, 2012 and 2016 (Appendix D) for indications of past land uses that had the potential to have impacted the Site through the use, storage or disposal of hazardous substances and/or petroleum products. The following table summarizes our observations of the Site and adjacent properties.

V a su	Observations		
Year	Site	Adjacent Properties	
1939 (1" = 500')	The Site appears to have been vacant.	Adjacent properties appear to be undeveloped land to the north, south, and west, with a few structures adjacent to the east.	
1946 (1" = 500')	Conditions appear to have been similar to those observed on the 1939 aerial photograph.	Conditions appear to have been similar to those observed on the 1939 aerial photograph with the exception that a structure adjacent to the south appears to have been developed.	
1953 (1" = 500')	Conditions appear to have been similar to those observed on the 1946 aerial photograph with the exception that development in the northeastern portion of the Site appears to have begun.	Conditions appear to have been similar to those observed on the 1946 aerial photograph.	
1964 (1" = 500')	Five structures appear to have been developed at the Site, with four dirt roads connecting to the structures on the Site.	Conditions appear to have been similar to those observed on the 1953 aerial photograph with the exception that multiple properties adjacent to the west appear to have been developed.	

Project No. G2670-62-02 - 9 - February 18, 2021

Vasa	Observations			
Year	Site	Adjacent Properties		
1967 (1" = 500')	Conditions appear to have been similar to those observed on the 1964 aerial photograph.	Conditions appear to have been similar to those observed on the 1964 aerial photograph.		
1970 (1" = 500')	Conditions appear to have been similar to those observed on the 1967 aerial photograph.	Conditions appear to have been similar to those observed on the 1967 aerial photograph.		
1979 (1" = 500')	Conditions appear to have been similar to those observed on the 1970 aerial photograph.	Conditions appear to have been similar to those observed on the 1970 aerial photograph with the exception that the properties adjacent to the north have been graded and developed into single-family residences.		
1985 (1" = 500')	Conditions appear to have been similar to those observed on the 1979 aerial photograph.	Conditions appear to have been similar to those observed on the 1979 aerial photograph with the exception that the adjacent properties to the south have been developed into single-family residences.		
1989 (1" = 500')	Conditions appear to have been similar to those observed on the 1985 aerial photograph.	Conditions appear to have been similar to those observed on the 1985 aerial photograph.		
1995 (1" = 500')	Conditions appear to have been similar to those observed on the 1989 aerial photograph.	Conditions appear to have been similar to those observed on the 1989 aerial photograph.		
1996 (1" = 500')	Conditions appear to have been similar to those observed on the 1995 aerial photograph.	Conditions appear to have been similar to those observed on the 1995 aerial photograph.		
2002 (1" = 500')	Conditions appear to have been similar to those observed on the 1996 aerial photograph.	Conditions appear to have been similar to those observed on the 1996 aerial photograph.		
2005 (1" = 500')	Conditions appear to have been similar to those observed on the 2002 aerial photograph.	Conditions appear to have been similar to those observed on the 2002 aerial photograph.		
2009 (1" = 500')	Conditions appear to have been similar to those observed on the 2005 aerial photograph.	Conditions appear to have been similar to those observed on the 2005 aerial photograph with the exception that the properties adjacent to the east have begun development.		
2012 (1" = 500')	Conditions appear to have been similar to those observed on the 2009 aerial photograph.	Conditions appear to have been similar to those observed on the 2009 aerial photograph with the exception that further development on the properties adjacent to the east have been further developed.		
2016 (1" = 500')	Conditions appear to have been similar to those observed on the 2012 aerial photograph.	Conditions appear to have been similar to those observed on the 2012 aerial photograph.		

We observed no conditions on or uses of the Site or adjoining properties on the historical aerial photographs with the potential to have caused an REC at the Site.

Project No. G2670-62-02 - 10 - February 18, 2021

#### 5.2 Topographic Maps

We reviewed historical topographic maps for the years 1893, 1901, 1947, 1948, 1949, 1968, 1975, 1996 and 2012 (Appendix E). The following table summarizes observations of the Site and adjacent properties on the historical topographic maps.

.,	Observations			
Year	Site	Adjacent Properties		
1893 (1:62,500)	No structures or land use are depicted on the Site.	A structure adjacent to the south is depicted, as well as a structure adjacent to the northwest.		
1901 (1:62,500)	Conditions are similar to those depicted on the 1893 topographic map.	Conditions are similar to those depicted on the 1893 topographic map.		
1947 (1:50,000)	Conditions are similar to those depicted on the 1930 topographic map.	Conditions are similar to those depicted on the 1901 topographic map with the exception that three additional structures are depicted to the southeast of the Site. The structure depicted to the northwest is no longer depicted.		
1948 (1:24,000)	Conditions are similar to those depicted on the 1947 topographic map.	Conditions are similar to those depicted on the 1947 topographic map.		
1949 (1:24,000)	Conditions are similar to those depicted on the 1948 topographic map.	Conditions are similar to those depicted on the 1948 topographic map.		
1968 (1:24,000)	Four structures are depicted at the Site.	Conditions are similar to those depicted on the 1949 topographic map with the exception that 15 structures are now depicted to the west of the Site.		
1975 (1:24,000)	The northern portion of the Site is shaded pink indicating an urban environment.	The adjacent properties to the north and northwest are shaded pink indicating an urban environment.		
1996 (1:24,000)	Conditions are similar to those depicted on the 1975 topographic map with the exception that the Site is no longer shaded pink.	Conditions are similar to those depicted on the 1975 topographic map with the exception that the properties to the north, south, and west are now shaded.		
2012 (1:24,000)	No shading or structures are depicted.	No shading or structures are depicted.		

The historical topographic maps depict no conditions, structures, or uses on the Site or adjacent properties that would suggest the presence of RECs.

#### 5.3 City Directories

EDR prepared an abstract of city directories including city, cross-reference, and telephone directories summarized in the *EDR-City Directory Image Report* dated January 29, 2021. The directories were reviewed at approximately 5-year intervals, if available, from 1903 to 2017. A copy of the EDR city

Project No. G2670-62-02 - 11 - February 18, 2021

directory abstract including information regarding offsite facilities is in Appendix F. The city directories indicate only residential owners for the Site from 1980 to 2017. None of the businesses or residents identified in the city directories suggest uses that pose the potential for the use, storage, or releases of hazardous substances and/or petroleum products on the Site.

#### 6. SITE RECONNAISSANCE

This section summarizes observations of the Site and surrounding properties made during the site reconnaissance.

#### 6.1 Methodology and Limiting Conditions

Cole E. Mikesell, Staff Geologist with Geocon, performed the site reconnaissance unaccompanied on February 5, 2021, by walking the Site. Mr. Mikesell performed the offsite survey by observing adjacent properties from the Site and adjacent public streets. Weather on the day of the site reconnaissance was clear with temperatures in the mid-70s. Photographs of various site features and offsite properties are appended. Figure 2 is a Site Plan illustrating selected site features.

#### 6.2 General Site Setting

The Site is located in an area of predominantly residential (multi-family and single-family) use.

#### 6.3 Onsite Survey

The Site is a relatively flat area that gently slopes to the northwest (Photographs 1 through 19). A well and water storage system was observed in the large field in front of 2039 N Iris Lane (Photographs 20 and 21). A number of sheds and storage areas were observed with various debris and equipment scattered about (Photographs 22 through 27). A pile of crushed asphalt was observed to the northeast of the property at 2085 N Iris Lane (Photograph 28). The four single-family residences located at the Site were inspected and no RECs were observed (Photographs 29 through 32).

#### 6.4 Offsite Survey

Properties within the site vicinity include:

- **North:** Single-family residential (Photograph 33).
- **South:** Single-family residential (Photograph 34).
- **East:** Meadowbrook Village, Christian Retirement Community (Photograph 35).
- West: Single-family residential (Photograph 36).

We observed no evidence of RECs on the surrounding properties.

#### 7. INTERVIEWS

The current property owners and occupants, Debra Anne Lindblad, and Robert Price, reported via a site owner/occupant questionnaire (Appendix B) that the Site has been used for residential single-family homes for upwards of 70 years. Mr. Price reported that the property at 2089 N Iris Lane had used light machinery within the garage in the late 1960s and 1970s. Associated with these machines, Mr. Price reported that cutting oils, kerosene, and solvents were used at the Site. Mr. Price reported that no chemical-containing underground or aboveground storage tanks exist or have previously existed on Site. Mr. Price reported that the property at 2085 N Iris Lane is on a well, while 2089 uses that well for irrigation only. Mr. Price also reported that 2089 and 2085 N Iris Lane use a septic tank. Mr. Price indicated that there are no obvious indicators that point to the presence or likely presence of contamination at the Site. Ms. Lindblad reported that fill dirt has been brought onto the Site from an offsite source. Upon further questioning, it was revealed that a local contractor dumped two dump truck loads of material in front of the property at 2039 N Iris Lane. No documentation concerning the materials source was provided, and thus the undocumented material is considered an REC.

#### 8. SUMMARY OF FINDINGS

The following table summarizes our findings and opinions regarding the Site, including known or suspect RECs, CRECs, HRECs, and de minimis environmental conditions.

Assessment Category	Observed (Y/N)	(REC/ CREC/ HREC/ DM or None)	Recommended Actions	Report Section(s)
Hazardous Substances/Petroleum Products	N	N	NFA	
Hazardous Wastes	N	N	NFA	
Non-Hazardous Wastes	N	N	NFA	
Aboveground/Underground Storage Tanks	N	N	NFA	
Unidentified Substance Containers	N	N	NFA	
Equipment Potentially Containing PCBs	N	N	NFA	
Wastewater Systems	N	N	NFA	
Evidence of Releases	N	N	NFA	
Pools of Liquid, Pits, Ponds, Lagoons	N	N	NFA	
Wells	N	N	NFA	
Other Site Issues	Y	REC	AA	6.3, 7
Nearby Properties	N	N	NFA	
Historical Land Use – Site	N	N	NFA	
Historical Land Use – Nearby Properties	N	N	NFA	

#### **Recommended Action:**

AA = Additional action recommended.

NFA = No further action required at this time.

DM = De minimis condition where additional activities do not appear warranted at this time.

As described in Section 6.3 and 7, two dump truck loads of undocumented material were placed at the Site. Given the unknown source and nature of the material, it is considered an REC at the Site.

Project No. G2670-62-02 - 14 - February 18, 2021

#### 9. CONCLUSIONS AND RECOMMENDATIONS

We have performed a Phase I ESA, in general conformance with the scope and limitations of ASTM E 1527-13, of the 7.7-acre property located southwest of Robin Hill Lane and North Iris Lane Road in Escondido, California. The San Diego County APNs for the Site are 224-310-05 through -08 and -20.

This assessment has revealed that two piles of undocumented material were placed in front of 2039 N Iris Lane. Given the unknown source and nature of the material it is considered an REC. We recommend that the undocumented material be removed from the Site, or that the material be evaluated for the potential for contaminants, which could support reuse of the material on the Site.

If soil staining or petroleum odors are observed during grading observations, we recommend retaining an environmental professional to observe and possibly sample areas of potential impact to determine if further action is warranted. Additionally, any undocumented subsurface structures or areas of apparent contamination encountered during site redevelopment activities including septic tanks, USTs, wells, asphalt, etc. should be properly abandoned/removed in accordance with San Diego County regulatory requirements.

Project No. G2670-62-02 - 15 - February 18, 2021

#### 10. REFERENCES

- Air Pollution Control District, Freddie Morrison, Permit Processing, electronic mail communication, February 1, 2021.
- American Society for Testing and Materials Designation E 1527-13 Standard Practice for Environmental Site Assessments: Phase I Environmental Site Assessment Process, 2013.
- California Department of Water Resources, Water Data Library, http://www.water.ca.gov/waterdatalibrary/, 2021.
- California Division of Oil, Gas & Geothermal Resources. Website database, District 1, <a href="https://maps.conservation.ca.gov/doggr/wellfinder/#close">https://maps.conservation.ca.gov/doggr/wellfinder/#close</a>, 2021.
- California State Water Resources Control Board, GeoTracker website, <a href="http://geotracker.waterboards.ca.gov/">http://geotracker.waterboards.ca.gov/</a>, 2021.
- California State Water Resources Control Board, San Diego Region Basin Plan website, http://www.waterboards.ca.gov/sandiego/water\_issues/programs/basin\_plan/docs/update0828 12/Chpt\_2\_2012.pdf, January, 2021.
- Department of Agriculture, Weights, and Measures, Gemma Bilog, electronic mail communication, February 1, 2021.
- Department of Environmental Health, County of San Diego, Edwin Andrus, personal communication, January 28, 2021.
- Department of Toxic Substance Control EnviroStor website, http://www.envirostor.dtsc.ca.gov, 2021.
- Norris, R. M. and Webb, R. W., *Geology of California* (2nd edn). New York: John Wiley & Sons, Inc., 1990.
- United States Geological Survey, Geologic Map of the Valley Center 7.5' Quadrangle, San Diego County, California, 1999.
- United States Geological Survey, Valley Center, California, 7.5-minute Topographic Map, 2018.
- United States Department of Agriculture Natural Resources Conservation Service, Web Soil Survey, http://websoilsurvey.nrcs.usda.gov/app/HomePage.htm, 2021.

Project No. G2670-62-02 - 16 - February 18, 2021

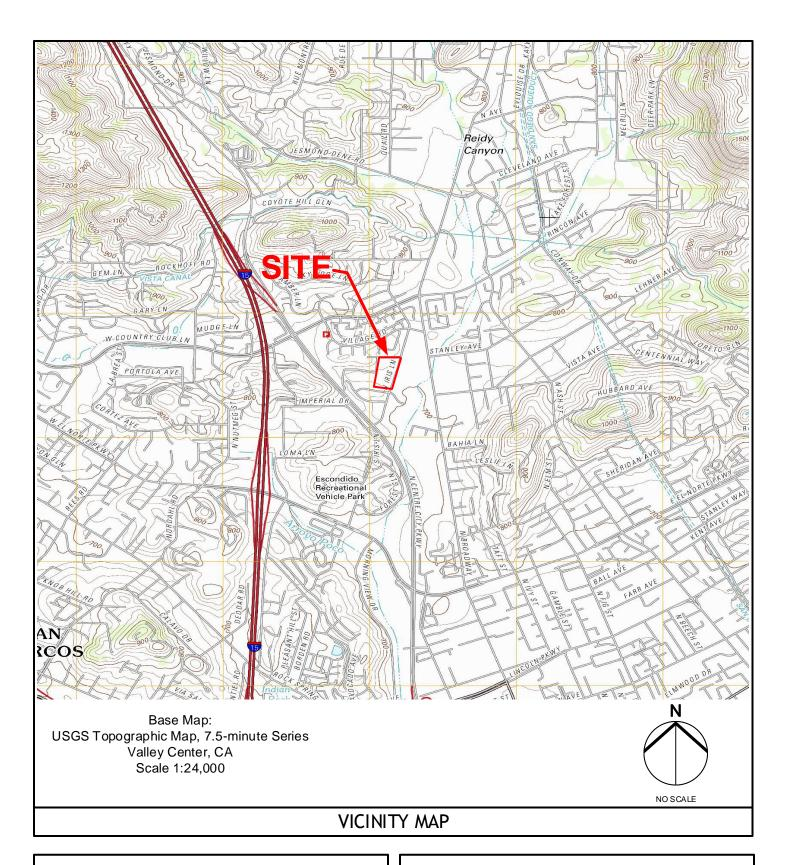
#### 11. QUALIFICATIONS

This Phase I ESA report was prepared by Cole E. Mikesell with oversight by Troy K. Reist, CEG. We declare that, to the best of our professional knowledge and belief, we meet the definition of Environmental Professional as defined in Section 312.10 of 40 CFR Part 312. We have the specific qualifications based on education, training, and experience, to assess a property of the nature, history, and setting of the subject property. We have developed and performed the all appropriate inquiries in conformance with the standards and practices set forth in 40 CFR Part 312.

Mr. Mikesell has a BS degree in Geology with an emphasis in Environmental Geosciences. Mr. Mikesell is a certified Geologist-In-Training in the State of California. Mr. Mikesell has 4 years of experience in the geotechnical and environmental field. He has performed exploratory drilling, infiltration testing, foundation and earthworks observation, and prepared Phase I and Phase II ESAs throughout southern California.

Mr. Reist is a Professional Geologist and Certified Engineering Geologist, with a BS degree in Geology and has over 23 years of experience in the geotechnical and environmental consulting industry in California. Mr. Reist investigates, remediates and manages geotechnical and environmental issues on residential, commercial, industrial, and agricultural properties throughout southern California.

Project No. G2670-62-02 - 17 - February 18, 2021





CEM

PROPERTY SOUTHWEST OF ROBIN HILL LANE AND NORTH IRIS LANE ESCONDIDO, CALIFORNIA

FEBRUARY 2021 PROJEC

PROJECT NO. G2670-62-02

FIG. 1

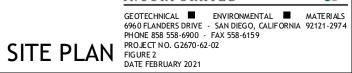


**GEOCON LEGEND** 











Photograph #1
View to the northeast across the central portion of the Site.



Photograph #2
View to the southwest across the southwestern portion of the Site.





CEM FEBRUARY 2021

#### SITE PHOTOGRAPHS

PROPERTY SOUTHWEST OF ROBIN HILL LANE AND NORTH IRIS LANE ESCONDIDO, CALIFORNIA



Photograph #3
View to the south across the horse corral in the southern portion of Site.



Photograph #4
View to the west towards the western boundary of the Site.





CEM FEBRUARY 2021

#### SITE PHOTOGRAPHS

PROPERTY SOUTHWEST OF ROBIN HILL LANE AND NORTH IRIS LANE ESCONDIDO, CALIFORNIA



Photograph #5
View of the front yard of 2039 N Iris Lane.



Photograph #6
View to the southwest across the central portion of the Site.





CEM FEBRUARY 2021

#### SITE PHOTOGRAPHS

PROPERTY SOUTHWEST OF ROBIN HILL LANE AND NORTH IRIS LANE ESCONDIDO, CALIFORNIA



Photograph #7
View of the front yard of 2047 N Iris Lane.



Photograph #8
View to the backyard of 2047 N Iris Lane.





CEM FEBRUARY 2021

#### SITE PHOTOGRAPHS

PROPERTY SOUTHWEST OF ROBIN HILL LANE AND NORTH IRIS LANE ESCONDIDO, CALIFORNIA



Photograph #9
View to the north across the northeastern portion of the Site.



Photograph #10
View to the south across the northeastern portion of the Site.






CEM FEBRUARY 2021

#### SITE PHOTOGRAPHS

PROPERTY SOUTHWEST OF ROBIN HILL LANE AND NORTH IRIS LANE ESCONDIDO, CALIFORNIA



Photograph #11
View to the west along the northern boundary of the Site.



Photograph #12
Chicken coops located to the southeast of 2089 N Iris Lane.





CEM FEBRUARY 2021

#### SITE PHOTOGRAPHS

PROPERTY SOUTHWEST OF ROBIN HILL LANE AND NORTH IRIS LANE ESCONDIDO, CALIFORNIA



Photograph #13
View to the north along the fence line between 2089 N Iris Lane and 2085 N Iris Lane.



Photograph #14
View to the southeast along the fence line between 2089 N Iris Lane and 2039 N Iris Lane.





CEM FEBRUARY 2021

#### SITE PHOTOGRAPHS

PROPERTY SOUTHWEST OF ROBIN HILL LANE AND NORTH IRIS LANE ESCONDIDO, CALIFORNIA



Photograph #15
View to the east along the northern boundary of the Site.



Photograph #16
View to the south along the western boundary of the Site.





CEM FEBRUARY 2021

#### SITE PHOTOGRAPHS

PROPERTY SOUTHWEST OF ROBIN HILL LANE AND NORTH IRIS LANE ESCONDIDO, CALIFORNIA



Photograph #17 View of the front yard of 2089 N Iris Lane.



Photograph #18
View to the west along the northern boundary of the Site.





CEM FEBRUARY 2021

#### SITE PHOTOGRAPHS

PROPERTY SOUTHWEST OF ROBIN HILL LANE AND NORTH IRIS LANE ESCONDIDO, CALIFORNIA



Photograph #19
View to the south along the fence line between 2089 N Iris Lane and 2085 N Iris Lane.



Photograph #20
Well located to the southeast of 2069 N Iris Lane, just north of the horse corral.





CEM FEBRUARY 2021

#### SITE PHOTOGRAPHS

PROPERTY SOUTHWEST OF ROBIN HILL LANE AND NORTH IRIS LANE ESCONDIDO, CALIFORNIA



Photograph #21
Water tank located on the fence line between 2047 N Iris Lane and 2085 N Iris Lane.



Photograph #22
Storage sheds located to the northeast of 2039 N Iris Lane.






CEM FEBRUARY 2021

#### SITE PHOTOGRAPHS

PROPERTY SOUTHWEST OF ROBIN HILL LANE AND NORTH IRIS LANE ESCONDIDO, CALIFORNIA



Photograph #23
Miscellaneous supplies located near the storage containers to the west of 2085 N Iris Lane.



Photograph #24
Shed and debris located on the fence line between 2089 N Iris Lane and 2039 N Iris Lane.





CEM FEBRUARY 2021

#### SITE PHOTOGRAPHS

PROPERTY SOUTHWEST OF ROBIN HILL LANE AND NORTH IRIS LANE ESCONDIDO, CALIFORNIA



Photograph #25
Miscellaneous debris located on the fence line between 2089 N Iris Lane and 2039 N Iris Lane.



Photograph #26
View to the north along the western boundary of the Site.





CEM FEBRUARY 2021

### SITE PHOTOGRAPHS

PROPERTY SOUTHWEST OF ROBIN HILL LANE AND NORTH IRIS LANE ESCONDIDO, CALIFORNIA



Photograph #27
Miscellaneous debris within a storage container to the northwest of 2085 N Iris Lane.



Photograph #28
Crushed asphalt concrete located to the north of 2085 N Iris Lane.






CEM FEBRUARY 2021

### SITE PHOTOGRAPHS

PROPERTY SOUTHWEST OF ROBIN HILL LANE AND NORTH IRIS LANE ESCONDIDO, CALIFORNIA



Photograph #29 View inside 2039 N Iris Lane.



Photograph #30 View inside 2047 N Iris Lane.





CEM FEBRUARY 2021

## SITE PHOTOGRAPHS

PROPERTY SOUTHWEST OF ROBIN HILL LANE AND NORTH IRIS LANE ESCONDIDO, CALIFORNIA



Photograph #31 View inside 2085 N Iris Lane.



Photograph #32 View inside 2089 N Iris Lane.





CEM FEBRUARY 2021

## SITE PHOTOGRAPHS

PROPERTY SOUTHWEST OF ROBIN HILL LANE AND NORTH IRIS LANE ESCONDIDO, CALIFORNIA



Photograph #33
View of the residential homes adjacent to the north of the Site.



Photograph #34
View of the horse corral and beyond to the residential homes adjacent to the south of the Site.






CEM FEBRUARY 2021

### SITE PHOTOGRAPHS

PROPERTY SOUTHWEST OF ROBIN HILL LANE AND NORTH IRIS LANE ESCONDIDO, CALIFORNIA



Photograph #35
Meadowbrook Village Christian Retirement Community, adjacent to the east of the Site.



Photograph #36
Single-family residence adjacent to the west of the Site.



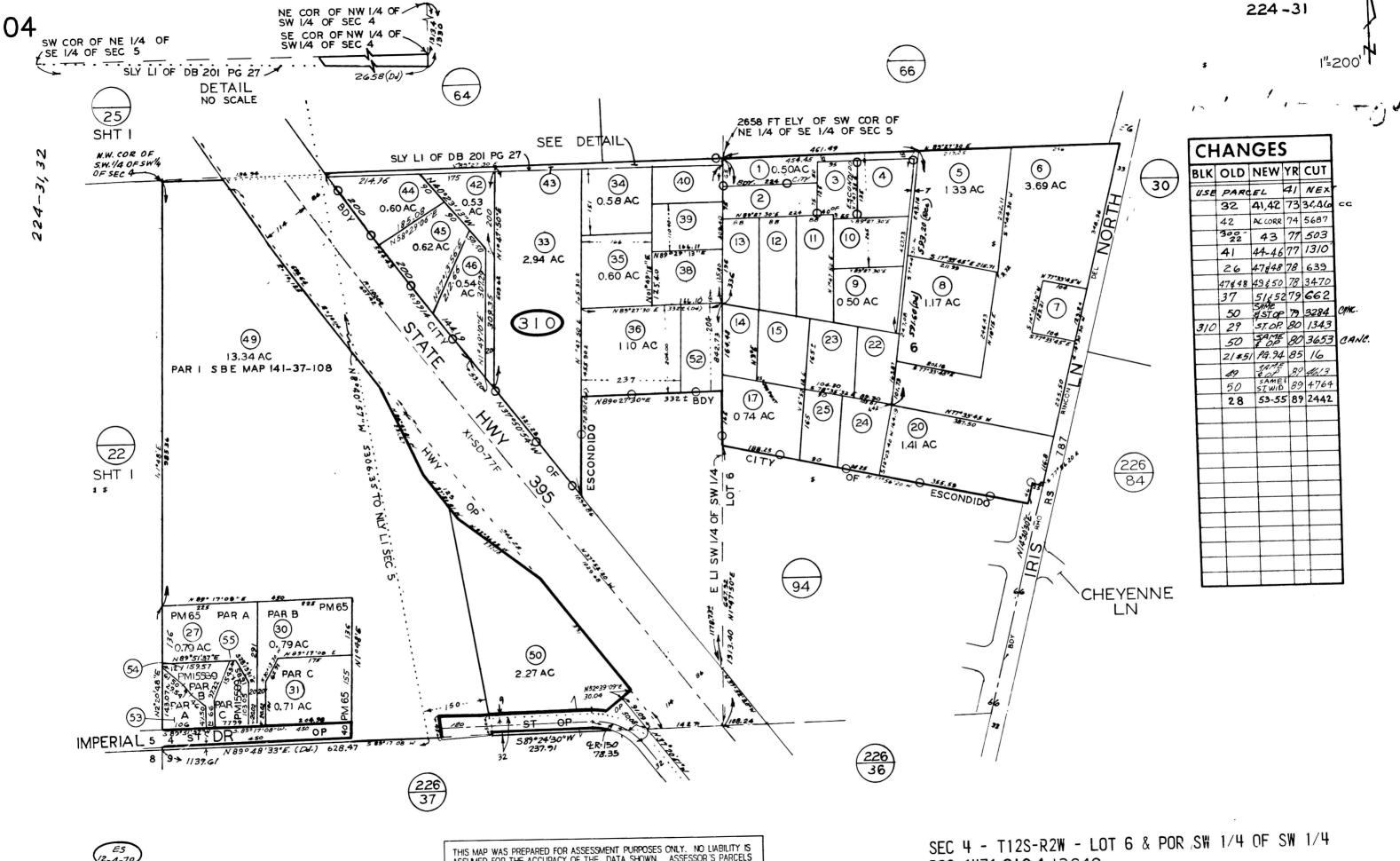


CEM FEBRUARY 2021

#### SITE PHOTOGRAPHS

PROPERTY SOUTHWEST OF ROBIN HILL LANE AND NORTH IRIS LANE ESCONDIDO, CALIFORNIA

# APPENDIX A



SAN DIEGO COUNTY ASSESSOR'S MAP BK 224 PG 31

THIS MAP WAS PREPARED FOR ASSESSMENT PURPOSES ONLY. NO LIABILITY IS ASSUMED FOR THE ACCURACY OF THE DATA SHOWN. ASSESSOR'S PARCELS MAY NOT COMPLY WITH LOCAL SUBDIVISION OR BUILDING ORDINANCES.

ROS 1471,8104,13640

# APPENDIX B

#### PROPERTY BACKGROUND INFORMATION QUESTIONNAIRE FOR SITE OWNER, OCCUPANT, OR REPRESENTATIVE

Site: North Iris, Escondido, CA; Project No. G2670-62-02

*Please elaborate on any question a answer "N/A".	nswered "yes." If the question does not apply to the site, please
1) Describe the current uses of the Site	e.
2) How long has the Site been used for 70 years	
3) How long have you occupied the S	ite? I don't occupy Either property
4) List the existing structures on the p	roperty and their age. 2089 65 years Approx 2085 75 years Approx and operators of the Site (Be as detailed as possible and note
approximate time periods.) 2085	5 - Grandparents House 1948 > D
	ral gas, water, sewer, and trash removal are provided to the Site by
Water - Escondo Sewer - Septic Electricity - 3066 Natural Gas - 2089 - Parash - Escondo Do	Propone 2005 all relative
the HVAC system powered?	and air conditioning (HVAC) system is located at the Site and how is  the same 2085 - Wall Ac/Hester
8) Have the Site or adjoining proper note that an adjoining property is a p Site.)	rties been used for industrial activities, such the following? (Please roperty that is contiguous with, or directly across the street from the
Gasoline Station Printing Facility Metal Plating Manufacturing	[ ] Yes [ ] No [ ] Yes [ ] No [ ] Yes [ ] No
Landfill	[] Yes [] No [] Yes [] No
Motor Repair Facility Dry Cleaners	[] Yes No
Junkyard	[] Yes No
Waste Treatment	[] Yes No
Storage, Disposal, or Recycling Facil	ity [] Yes No

Storage, Disposal, or Recycling Facility

Hod Machines in Garage in late 1960s ; 1970s.
9) Have any hazardous substances, petroleum products, unidentified waste materials, tires, automotive or industrial batteries, or other waste materials been dumped aboveground, buried, or burned on the Site?
[]Yes[]No? Again, machine shop in Garage, Light machining using cutting oils, Kerosene, solvents etc.
10) Have any of the following items been stored on the Site in containers greater than 5 gallons?
Paint [] Yes [] No Chemicals [] Yes [] No Pesticides [] Yes [] No
11) Are hazardous wastes generated at the Site? If yes, describe the means of disposal and frequency of disposal.
[] Yes [] No
12) Have petroleum products been stored on the Site or transferred across the Site in pipelines, either above or belowground? No Pipelines — Cutting oils for machines  WYes [] No  Used IN Garage At 2009. 50 years Ago were  Stored IN Drum. Maybe other drums  Kerosene  13) Has fill dirt been brought onto the Site from an offsite source?
[] Yes No
14) Is there evidence that the fill dirt in Question 13 may be contaminated?
[] Yes No
15) Are there currently any pits, ponds, or lagoons on the Site?  [ ] Yes [4 No
16) Have any pits, ponds, or lagoons previously existed on the Site?  [] Yes No
17) Are there currently areas on the Site with stained soil?
[] Yes [] No

18) Have stained soils previously existed on the Site?
[] Yes [] No
19) Do chemical-containing underground or aboveground storage tanks exist, or have they existed previously on the Site?
[] Yes No
20) Do fill pipes, vent pipes, or access ways indicating the presence of current or former underground storage tanks exist on the Site?
[] Yes No
21) Have fill pipes or vent pipes which may indicate the presence of a current or former underground storage tank been removed from the Site?
[] Yes [4] No
22) Are floor drains stained with anything other than water in any area on the Site?
[] Yes [] No
23) Do floor drains on the Site emit foul odors?
[] Yes No
24) Is the Site served by a private well or a non-public water source?
UYes [] No 2085 on Well
25) Are contaminants known to exist in any private well or non-public water system serving the Site?
[] Yes [] No
26) Does the Site discharge wastewater, other than domestic wastewater or storm water, into the sewer?
[] Yes [4 No
27) Other than permission for domestic hookup, have any city, county, or local permits for wastewate discharge been issued to the Site?  [] Yes [] No

28) Does a septic tank exist, or has one existed previously on the Site?
Hyes[]No 2009; 2005 on - Septic
29) Do cesspools or cisterns currently exist on the Site?
[] Yes [] No
30) Have cesspools or cisterns previously existed on the Site?  [] Yes No
31) Other than storm water, does the Site discharge waste water onto the neighboring Site?  [] Yes [] No
32) Is there a transformer or capacitor that may contain PCBs on the Site?  [] Yes No
33) Is there hydraulic equipment such as automobile lifts or elevators on the Site?  [] Yes No
34) Are PCBs contained in hydraulic oil associated with hydraulic equipment located on the Site?  [] Yes [UNo
35) Has an asbestos and/or lead-based paint survey been conducted at the Site? If so, what were the findings?  [] Yes [4 No
36) Other than small quantities of legal pesticides used for landscape maintenance (e.g., Roundup), have pesticides, herbicides, or insecticides been applied on the Site?  [] Yes No
37) Are you aware of any environmental liens against the Site that are filed or recorded under federal, tribal, state, or local law?
[] Yes [4 No

issued?
[] Yes [4 No
<b>39</b> ) Has the Site been included in other environmental assessments? If so, can copies of the reports be provided?
[] Yes [4 No
<b>40</b> ) Have other environmental assessments identified hazardous substances or petroleum products that exist, or may have existed on the Site?
[] Yes [] No
<b>41</b> ) Are there any pending lawsuits that involve the release or threatened release of hazardous substances associated with the Site?
[] Yes [] No
<b>42)</b> Are you aware of any activity and land use limitations, such as engineering controls, land use restrictions or institutional controls that are in place on the Site and/or have been filed or recorded in a registry under federal, tribal, state or local law?
[] Yes [4 No
<b>43</b> ) Are you aware of any commonly known or reasonably ascertainable information about the Site that would help the environmental professional to identify conditions indicative of hazardous substance releases or threatened hazardous substance releases?
[] Yes [] No
44) Do you have any specialized knowledge or experience related to the Site or nearby properties, including the knowledge of the chemicals and processes used by this type of business?  [] Yes [] No
45) Based in your knowledge or experience related to the Site, are there any obvious indicators that point to the presence or likely presence of contamination at the Site?  [] Yes [] No
46) If the purchase price of the Site was below fair market value, did this occur because contamination
was/is known or believed to be present on the Site?



ROBERT TRICE
NAME (IN PRINT)

2/5/2/ DATE

**SIGNATURE** 

[] Owner [] Occupant [] Owner Representative

Please feel free to contact me if you have any questions. When complete, return the questionnaire via email or fax:

> Mr. Cole Mikesell Geocon Incorporated Cmikesell@geoconinc.com (619) 788-3750 PHONE (858) 558-6159 FAX

## PROPERTY BACKGROUND INFORMATION QUESTIONNAIRE FOR SITE OWNER, OCCUPANT, OR REPRESENTATIVE

Site: Home Located at 2039 North Iris Lane, Escondido, CA; Project No. G2670-62-02

- \*Please elaborate on any question answered "yes." If the question does not apply to the site, please answer "N/A".
- 1) Describe the current uses of the Site.
- Single family home
- 2) How long has the Site been used for these purposes?
- Since December, 1958
- 3) How long have you occupied the Site?
- Deb has been in occupancy since October 3, 2013
- 4) List the existing structures on the property and their age.
- Main house, 63 years old
- Garden Shed at back of house, 30 years old
- Garden Shed in back yard, 17 years
- Playhouse, 25 years old
- **5**) Describe the past uses, owners, and operators of the Site. (Be as detailed as possible and note approximate time periods.)
- The site has always been a single family home. It was built by Jim and Earlyne Swanson in 1958 and occupied by them both until his death on April 20, 2007. Earlyne remained in the home until her death on June 19, 2019. Debra moved in October 3, 2013 and cared for her mother until her death. Debra inherited the home upon Earlyne's death and still resides in the home with her husband of five years, Kris Lindblad.
- **6)** Utilities including electricity, natural gas, water, sewer, and trash removal are provided to the Site by which utility/companies.
- Water Rincon Water District
- Sewer Septic
- Electricity SDG&E
- Natural Gas SDG&E
- Trash EDCO
- 7) What type of heating, ventilating, and air conditioning (HVAC) system is located at the Site and how is the HVAC system powered?
- Gas heat
- Electric Air Conditioning
- Forced air floor vents

8) Have the Site or adjoining properties been used for industrial activities, such the following? (Please note that an adjoining property is a property that is contiguous with, or directly across the street from the Site.)
Gasoline Station [ ] Yes [X] No
Printing Facility [ ] Yes [X] No
Metal Plating Manufacturing[] Yes [X] No
Landfill [ ] Yes [X] No
Motor Repair Facility [ ] Yes [X] No
Dry Cleaners [ ] Yes [X] No
Junkyard[] Yes [X] No
Waste Treatment [ ] Yes [X] No
Storage, Disposal, or Recycling Facility [ ] Yes [X] No
Describe other industrial activities, if any.
9) Have any hazardous substances, petroleum products, unidentified waste materials, tires, automotive or industrial batteries, or other waste materials been dumped aboveground, buried, or burned on the Site?
[ ] Yes [X] No
10) Have any of the following items been stored on the Site in containers greater than 5 gallons?
Paint [ ] Yes [X] No
Chemicals [ ] Yes [X] No
Pesticides [ ] Yes [X] No
11) Are hazardous wastes generated at the Site? If yes, describe the means of disposal and frequency of disposal.
[] Yes [X] No
12) Have petroleum products been stored on the Site or transferred across the Site in pipelines, either above or belowground?
[ ] Yes [X] No

13) Has fill dirt been brought onto the Site from an offsite source?
[X] Yes [] No
<b>14</b> ) Is there evidence that the fill dirt in Question 13 may be contaminated?
[ ] Yes [ <b>X</b> ] No
15) Are there currently any pits, ponds, or lagoons on the Site?
[] Yes [X] No
<b>16)</b> Have any pits, ponds, or lagoons previously existed on the Site?
[ ] Yes [ <b>X</b> ] No
17) Are there currently areas on the Site with stained soil?
[ ] Yes [ <b>X</b> ] No
18) Have stained soils previously existed on the Site?
[] Yes [X] No
<b>19</b> ) Do chemical-containing underground or aboveground storage tanks exist, or have they existed previously on the Site?
[ ] Yes [X] No
20) Do fill pipes, vent pipes, or access ways indicating the presence of current or former underground storage tanks exist on the Site?
[] Yes [X] No

21) Have fill pipes or vent pipes which may indicate the presence of a current or former underground storage tank been removed from the Site?
[] Yes [X] No
22) Are floor drains stained with anything other than water in any area on the Site?
[ ] Yes [X] No
23) Do floor drains on the Site emit foul odors?
[ ] Yes [X] No
<b>24)</b> Is the Site served by a private well or a non-public water source?
[] Yes [X] No
25) Are contaminants known to exist in any private well or non-public water system serving the Site?
[] Yes [X] No
<b>26</b> ) Does the Site discharge wastewater, other than domestic wastewater or storm water, into the sewer?
[ ] Yes [ <b>X</b> ] No
<ul><li>27) Other than permission for domestic hookup, have any city, county, or local permits for wastewater discharge been issued to the Site?</li><li>[ ] Yes [X] No</li></ul>
28) Does a septic tank exist, or has one existed previously on the Site?
[X] Yes [] No
29) Do cesspools or cisterns currently exist on the Site?
[] Yes [X] No

<b>30</b> ) Have cesspools or cisterns previously existed on the Site?
[ ] Yes [X] No
31) Other than storm water, does the Site discharge waste water onto the neighboring Site?
[ ] Yes [X] No
32) Is there a transformer or capacitor that may contain PCBs on the Site?
[] Yes [X] No
33) Is there hydraulic equipment such as automobile lifts or elevators on the Site?
[ ] Yes [X] No
<b>34</b> ) Are PCBs contained in hydraulic oil associated with hydraulic equipment located on the Site?
[ ] Yes [X] No
35) Has an asbestos and/or lead-based paint survey been conducted at the Site? If so, what were the findings?
[ ] Yes [X] No
36) Other than small quantities of legal pesticides used for landscape maintenance (e.g., Roundup), have pesticides, herbicides, or insecticides been applied on the Site?  [] Yes [X] No
37) Are you aware of any environmental liens against the Site that are filed or recorded under federal, tribal, state, or local law?
[] Yes [X] No

<b>38)</b> Have any environmental violations or citations associated with activities conducted on the Site been issued?
[ ] Yes [ <b>X</b> ] No
<b>39</b> ) Has the Site been included in other environmental assessments? If so, can copies of the reports be provided?
[ ] Yes [X] No
<b>40</b> ) Have other environmental assessments identified hazardous substances or petroleum products that exist, or may have existed on the Site?
[ ] Yes [X] No
<b>41</b> ) Are there any pending lawsuits that involve the release or threatened release of hazardous substances associated with the Site?
[ ] Yes [X] No
<b>42)</b> Are you aware of any activity and land use limitations, such as engineering controls, land use restrictions or institutional controls that are in place on the Site and/or have been filed or recorded in a registry under federal, tribal, state or local law?
[] Yes [X] No
<b>43</b> ) Are you aware of any commonly known or reasonably ascertainable information about the Site that would help the environmental professional to identify conditions indicative of hazardous substance releases or threatened hazardous substance releases?
[ ] Yes [X] No
<b>44</b> ) Do you have any specialized knowledge or experience related to the Site or nearby properties, including the knowledge of the chemicals and processes used by this type of business?
[ ] Yes [ <b>X</b> ] No

<b>45</b> ) Based in your knowledge or experience related to the Site, are there any obvious indicators that point to the presence or likely presence of contamination at the Site?
[ ] Yes [X] No
<b>46</b> ) If the purchase price of the Site was below fair market value, did this occur because contamination was/is known or believed to be present on the Site?
[ ] Yes [ ] No [ <b>X</b> ] N/A
Debra Anne Lindblad
NAME (IN PRINT) DATE
SIGNATURE
[X] Owner [X] Occupant [] Owner Representative

Please feel free to contact me if you have any questions. When complete, return the questionnaire via email or fax:

> Mr. Cole Mikesell Geocon Incorporated Cmikesell@geoconinc.com (619) 788-3750 PHONE (858) 558-6159 FAX

# PROPERTY BACKGROUND INFORMATION QUESTIONNAIRE FOR SITE OWNER, OCCUPANT, OR REPRESENTATIVE

Site: Home Located at 2047/North Iris Lane, Escondido, CA; Project No. G2670-62-02

- \*Please elaborate on any question answered "yes." If the question does not apply to the site, please answer "N/A".
- 1) Describe the current uses of the Site.
- Single family home
- 2) How long has the Site been used for these purposes?
- Since 1961
- 3) How long have you occupied the Site?
- Eric Walker has been in occupancy since October 3, 2013
- 4) List the existing structures on the property and their age.
- The house is 60 years old
- 5) Describe the past uses, owners, and operators of the Site. (Be as detailed as possible and note approximate time periods.)
- The site has always been a single family home. It was built and owned by Frances Rose Zickefoose in 1961 and occupied by her until her death in 1993. At that time the home became the property of her daughter, Frances Earlyne Swanson. Mrs. Swanson rented the home for a period of approximately two years. At that time the home became occupied by Mrs. Swanson's daughter, Debra Anne Walker. July 30, 2013 Mrs. Swanson quit claimed the property to her daughter, Debra Walker. Debra remained in the home until Oct. 3, 2013 when she moved in to her mother's home assist her due to health issues. The home was then occupied by Debra Walker's son. In late 2018 Debra quit claimed home to Eric, who now resides there with his wife of nearly three years, Amanda Ramsdell.
- **6)** Utilities including electricity, natural gas, water, sewer, and trash removal are provided to the Site by which utility/companies.
- Water Rincon Water District
- Sewer Septic
- Electricity SDG&E
- Natural Gas SDG&E
- Trash EDCO
- 7) What type of heating, ventilating, and air conditioning (HVAC) system is located at the Site and how is the HVAC system powered?
- Gas heat
- Electric Air Conditioning

• Forced air floor vents
8) Have the Site or adjoining properties been used for industrial activities, such the following? (Please note that an adjoining property is a property that is contiguous with, or directly across the street from the Site.)
Gasoline Station [ ] Yes [X] No
Printing Facility [ ] Yes [X] No
Metal Plating Manufacturing[] Yes [X] No
Landfill [ ] Yes [X] No
Motor Repair Facility [ ] Yes [X] No
Dry Cleaners [ ] Yes [X] No
Junkyard[] Yes [X] No
Waste Treatment [] Yes [X] No
Storage, Disposal, or Recycling Facility [ ] Yes [X] No
Describe other industrial activities, if any.
9) Have any hazardous substances, petroleum products, unidentified waste materials, tires, automotive or industrial batteries, or other waste materials been dumped aboveground, buried, or burned on the Site?
[ ] Yes [ <b>X</b> ] No
10) Have any of the following items been stored on the Site in containers greater than 5 gallons?
Paint [] Yes [X] No
Chemicals [ ] Yes [X] No
Pesticides [ ] Yes [X] No
11) Are hazardous wastes generated at the Site? If yes, describe the means of disposal and frequency of disposal.
[ ] Yes [ <b>X</b> ] No
12) Have petroleum products been stored on the Site or transferred across the Site in pipelines, either above or belowground?

[ ] Yes [X] No

13) Has fill dirt been brought onto the Site from an offsite source?
[ <b>X</b> ] Yes [ ] No
<b>14</b> ) Is there evidence that the fill dirt in Question 13 may be contaminated?
[ ] Yes [X] No
15) Are there currently any pits, ponds, or lagoons on the Site?
[ ] Yes [X] No
16) Have any pits, ponds, or lagoons previously existed on the Site?
[ ] Yes [X] No
17) Are there currently areas on the Site with stained soil?
[ ] Yes [X] No
18) Have stained soils previously existed on the Site?
[ ] Yes [X] No
<b>19)</b> Do chemical-containing underground or aboveground storage tanks exist, or have they existed previously on the Site?
[ ] Yes [X] No
<b>20</b> ) Do fill pipes, vent pipes, or access ways indicating the presence of current or former underground storage tanks exist on the Site?
[] Yes [X] No

21) Have fill pipes or vent pipes which may indicate the presence of a current or former underground storage tank been removed from the Site?
[] Yes [X] No
22) Are floor drains stained with anything other than water in any area on the Site?
[ ] Yes [ <b>X</b> ] No
23) Do floor drains on the Site emit foul odors?
[ ] Yes [X] No
24) Is the Site served by a private well or a non-public water source?
[] Yes [X] No
25) Are contaminants known to exist in any private well or non-public water system serving the Site?
[] Yes [X] No
<b>26</b> ) Does the Site discharge wastewater, other than domestic wastewater or storm water, into the sewer?
[ ] Yes [ <b>X</b> ] No
<ul><li>27) Other than permission for domestic hookup, have any city, county, or local permits for wastewater discharge been issued to the Site?</li><li>[ ] Yes [X] No</li></ul>
28) Does a septic tank exist, or has one existed previously on the Site?
[X] Yes [] No
29) Do cesspools or cisterns currently exist on the Site?
[] Yes [X] No

<b>30</b> ) Have cesspools or cisterns previously existed on the Site?
[ ] Yes [X] No
31) Other than storm water, does the Site discharge waste water onto the neighboring Site?
[ ] Yes [X] No
32) Is there a transformer or capacitor that may contain PCBs on the Site?
[] Yes [X] No
33) Is there hydraulic equipment such as automobile lifts or elevators on the Site?
[ ] Yes [X] No
<b>34</b> ) Are PCBs contained in hydraulic oil associated with hydraulic equipment located on the Site?
[ ] Yes [X] No
35) Has an asbestos and/or lead-based paint survey been conducted at the Site? If so, what were the findings?
[ ] Yes [X] No
36) Other than small quantities of legal pesticides used for landscape maintenance (e.g., Roundup), have pesticides, herbicides, or insecticides been applied on the Site?  [] Yes [X] No
37) Are you aware of any environmental liens against the Site that are filed or recorded under federal, tribal, state, or local law?
[] Yes [X] No

<b>38)</b> Have any environmental violations or citations associated with activities conducted on the Site been issued?
[ ] Yes [ <b>X</b> ] No
<b>39</b> ) Has the Site been included in other environmental assessments? If so, can copies of the reports be provided?
[ ] Yes [X] No
<b>40</b> ) Have other environmental assessments identified hazardous substances or petroleum products that exist, or may have existed on the Site?
[ ] Yes [X] No
<b>41</b> ) Are there any pending lawsuits that involve the release or threatened release of hazardous substances associated with the Site?
[ ] Yes [X] No
<b>42)</b> Are you aware of any activity and land use limitations, such as engineering controls, land use restrictions or institutional controls that are in place on the Site and/or have been filed or recorded in a registry under federal, tribal, state or local law?
[] Yes [X] No
<b>43</b> ) Are you aware of any commonly known or reasonably ascertainable information about the Site that would help the environmental professional to identify conditions indicative of hazardous substance releases or threatened hazardous substance releases?
[ ] Yes [X] No
<b>44</b> ) Do you have any specialized knowledge or experience related to the Site or nearby properties, including the knowledge of the chemicals and processes used by this type of business?
[] Yes [X] No

<b>45</b> ) Based in your knowledge or experience related to the Site, are there any obvious indicators that point to the presence or likely presence of contamination at the Site?
[ ] Yes [X] No
<b>46</b> ) If the purchase price of the Site was below fair market value, did this occur because contamination was/is known or believed to be present on the Site?
[ ] Yes [ ] No [ <b>X</b> ] N/A
Debra Anne Lindblad
NAME (IN PRINT) DATE
SIGNATURE
[X] Owner [X] Occupant [] Owner Representative

Please feel free to contact me if you have any questions. When complete, return the questionnaire via email or fax:

> Mr. Cole Mikesell Geocon Incorporated Cmikesell@geoconinc.com (619) 788-3750 PHONE (858) 558-6159 FAX

# APPENDIX C

North Iris 2085 N Iris Ln Escondido, CA 92026

Inquiry Number: 6348594.2s

January 28, 2021

# The EDR Radius Map™ Report with GeoCheck®



6 Armstrong Road, 4th floor Shelton, CT 06484 Toll Free: 800.352.0050 www.edrnet.com

#### **TABLE OF CONTENTS**

SECTION	PAGE
Executive Summary	ES1
Overview Map.	<b>2</b>
Detail Map.	3
Map Findings Summary.	4
Map Findings.	9
Orphan Summary	67
Government Records Searched/Data Currency Tracking	GR-1
GEOCHECK ADDENDUM	
Physical Setting Source Addendum	A-1
Physical Setting Source Summary	A-2
Physical Setting SSURGO Soil Map	A-5
Physical Setting Source Map.	A-17
Physical Setting Source Map Findings	A-19
Physical Setting Source Records Searched	PSGR-1

**Thank you for your business.**Please contact EDR at 1-800-352-0050 with any questions or comments.

#### **Disclaimer - Copyright and Trademark Notice**

This Report contains certain information obtained from a variety of public and other sources reasonably available to Environmental Data Resources, Inc. It cannot be concluded from this Report that coverage information for the target and surrounding properties does not exist from other sources. NO WARRANTY EXPRESSED OR IMPLIED, IS MADE WHATSOEVER IN CONNECTION WITH THIS REPORT. ENVIRONMENTAL DATA RESOURCES, INC. SPECIFICALLY DISCLAIMS THE MAKING OF ANY SUCH WARRANTIES, INCLUDING WITHOUT LIMITATION, MERCHANTABILITY OR FITNESS FOR A PARTICULAR USE OR PURPOSE. ALL RISK IS ASSUMED BY THE USER. IN NO EVENT SHALL ENVIRONMENTAL DATA RESOURCES, INC. BE LIABLE TO ANYONE, WHETHER ARISING OUT OF ERRORS OR OMISSIONS, NEGLIGENCE, ACCIDENT OR ANY OTHER CAUSE, FOR ANY LOSS OF DAMAGE, INCLUDING, WITHOUT LIMITATION, SPECIAL, INCIDENTAL, CONSEQUENTIAL, OR EXEMPLARY DAMAGES. ANY LIABILITY ON THE PART OF ENVIRONMENTAL DATA RESOURCES, INC. IS STRICTLY LIMITED TO A REFUND OF THE AMOUNT PAID FOR THIS REPORT. Purchaser accepts this Report "AS IS". Any analyses, estimates, ratings, environmental risk levels or risk codes provided in this Report are provided for illustrative purposes only, and are not intended to provide, nor should they be interpreted as providing any facts regarding, or prediction or forecast of, any environmental risk for any property. Only a Phase I Environmental Site Assessment performed by an environmental professional can provide information regarding the environmental risk for any property. Additionally, the information provided in this Report is not to be construed as legal advice.

Copyright 2020 by Environmental Data Resources, Inc. All rights reserved. Reproduction in any media or format, in whole or in part, of any report or map of Environmental Data Resources, Inc., or its affiliates, is prohibited without prior written permission.

EDR and its logos (including Sanborn and Sanborn Map) are trademarks of Environmental Data Resources, Inc. or its affiliates. All other trademarks used herein are the property of their respective owners.

#### **EXECUTIVE SUMMARY**

A search of available environmental records was conducted by Environmental Data Resources, Inc (EDR). The report was designed to assist parties seeking to meet the search requirements of EPA's Standards and Practices for All Appropriate Inquiries (40 CFR Part 312), the ASTM Standard Practice for Environmental Site Assessments (E 1527-13), the ASTM Standard Practice for Environmental Site Assessments for Forestland or Rural Property (E 2247-16), the ASTM Standard Practice for Limited Environmental Due Diligence: Transaction Screen Process (E 1528-14) or custom requirements developed for the evaluation of environmental risk associated with a parcel of real estate.

#### TARGET PROPERTY INFORMATION

#### **ADDRESS**

2085 N IRIS LN ESCONDIDO, CA 92026

#### **COORDINATES**

Latitude (North): 33.1555410 - 33° 9' 19.94" Longitude (West): 117.0947800 - 117° 5' 41.20"

Universal Tranverse Mercator: Zone 11 UTM X (Meters): 491161.4 UTM Y (Meters): 3668342.8

Elevation: 715 ft. above sea level

#### USGS TOPOGRAPHIC MAP ASSOCIATED WITH TARGET PROPERTY

Target Property Map: 5640948 VALLEY CENTER, CA

Version Date: 2012

#### AERIAL PHOTOGRAPHY IN THIS REPORT

Portions of Photo from: 20140530 Source: USDA

#### MAPPED SITES SUMMARY

Target Property Address: 2085 N IRIS LN ESCONDIDO, CA 92026

Click on Map ID to see full detail.

MAP ID	SITE NAME	ADDRESS	DATABASE ACRONYMS	RELATIVE ELEVATION	DIST (ft. & mi.) DIRECTION
A1	TOMMIE S SIGNAL SERV	420 ROBIN HILL DR	EDR Hist Auto	Higher	12, 0.002, WNW
A2	FERGUSON CLEANERS	426 ROBIN HILL DR	EDR Hist Cleaner	Higher	12, 0.002, WNW
A3	VERIBEST CLEANERS	419 ROBIN HILL DR	EDR Hist Cleaner	Higher	15, 0.003, NW
4	ANNE GRASSER	2108 WOODBURY PL	RCRA NonGen / NLR	Higher	122, 0.023, NNW
5	MARY JONES	2126 TERRACE VIEW PL	RCRA NonGen / NLR	Higher	298, 0.056, NW
6	KAREN FOWZER	507 ROBIN HILL LN	RCRA NonGen / NLR	Higher	459, 0.087, West
B7	CHRIS GOMEZ	268 PARKSIDE GLEN	RCRA NonGen / NLR	Higher	503, 0.095, NNW
B8	DAVIE BRANDON R	387 ROUNDTREE GLN	RCRA NonGen / NLR	Higher	658, 0.125, NW
C9	COLLING, MARTIN	415 SHADY BROOK PL	RCRA NonGen / NLR	Higher	695, 0.132, NW
D10	RINCON DEL DIABLO MW	1920 N IRIS LN	San Diego Co. HMMD, CERS HAZ WASTE, CERS	Lower	703, 0.133, South
D11	RINCON DEL DIABLO MU	1920 N IRIS LN	RCRA NonGen / NLR	Lower	703, 0.133, South
B12	BRONNEY SAMONTY	379 ROUNDTREE GLEN	RCRA NonGen / NLR	Higher	705, 0.134, NW
B13	JEFF BROOKS	380 ROUNDTREE GLEN	RCRA NonGen / NLR	Higher	734, 0.139, NNW
14	LINDA WISMA	232 CRESTVIEW GLEN	RCRA NonGen / NLR	Higher	737, 0.140, NNW
C15	ULDA SANTANA	2132 WOODGLEN PLACE	RCRA NonGen / NLR	Higher	824, 0.156, WNW
16	YVONNE BURDICK	213 CRESTVIEW GLEN	RCRA NonGen / NLR	Higher	913, 0.173, North
17	DENA MCKENNEY	522 SMOKETREE GLEN	RCRA NonGen / NLR	Higher	1032, 0.195, NW
E18	JUSTIN PANLASIGUI	2107 PEPPER TREE PL	RCRA NonGen / NLR	Higher	1212, 0.230, WNW
E19	CORA GARLAND	2109 PEPPER TREE PL	RCRA NonGen / NLR	Higher	1224, 0.232, WNW
20	CALVIN CHRISTIAN SCH	2000 N BROADWAY	RCRA NonGen / NLR	Lower	1262, 0.239, ESE

#### **EXECUTIVE SUMMARY**

#### TARGET PROPERTY SEARCH RESULTS

The target property was not listed in any of the databases searched by EDR.

Federal institutional controls / engineering controls registries

LUCIS......Land Use Control Information System

#### **DATABASES WITH NO MAPPED SITES**

No mapped sites were found in EDR's search of available ("reasonably ascertainable ") government records either on the target property or within the search radius around the target property for the following databases:

#### STANDARD ENVIRONMENTAL RECORDS

Federal NPL site list				
NPL				
NPL LIENS Federal Superfund Liens				
Federal Delisted NPL site list				
Delisted NPL National Priority List Deletions				
Federal CERCLIS list				
FEDERAL FACILITY Federal Facility Site Information listing SEMS Superfund Enterprise Management System				
Federal CERCLIS NFRAP site list				
SEMS-ARCHIVE Superfund Enterprise Management System Archive				
Federal RCRA CORRACTS facilities list				
CORRACTS Corrective Action Report				
Federal RCRA non-CORRACTS TSD facilities list				
RCRA-TSDF RCRA - Treatment, Storage and Disposal				
Federal RCRA generators list				
RCRA-LQGRCRA - Large Quantity Generators RCRA-SQGRCRA - Small Quantity Generators RCRA-VSQGRCRA - Very Small Quantity Generators (Formerly Conditionally Exempt Small Quantity Generators)				

#### **EXECUTIVE SUMMARY**

US ENG CONTROLS...... Engineering Controls Sites List US INST CONTROLS...... Institutional Controls Sites List

Federal ERNS list

ERNS..... Emergency Response Notification System

State- and tribal - equivalent NPL

RESPONSE...... State Response Sites

State- and tribal - equivalent CERCLIS

ENVIROSTOR..... EnviroStor Database

State and tribal landfill and/or solid waste disposal site lists

SWF/LF..... Solid Waste Information System

State and tribal leaking storage tank lists

SAN DIEGO CO. SAM..... Environmental Case Listing

LUST...... Geotracker's Leaking Underground Fuel Tank Report INDIAN LUST..... Leaking Underground Storage Tanks on Indian Land

CPS-SLIC Cases

State and tribal registered storage tank lists

FEMA UST..... Underground Storage Tank Listing

UST..... Active UST Facilities

AST..... Aboveground Petroleum Storage Tank Facilities INDIAN UST..... Underground Storage Tanks on Indian Land

State and tribal voluntary cleanup sites

State and tribal Brownfields sites

BROWNFIELDS..... Considered Brownfieds Sites Listing

ADDITIONAL ENVIRONMENTAL RECORDS

Local Brownfield lists

US BROWNFIELDS..... A Listing of Brownfields Sites

Local Lists of Landfill / Solid Waste Disposal Sites

WMUDS/SWAT...... Waste Management Unit Database

SWRCY...... Recycler Database

HAULERS...... Registered Waste Tire Haulers Listing

INDIAN ODI...... Report on the Status of Open Dumps on Indian Lands

..... Open Dump Inventory

DEBRIS REGION 9..... Torres Martinez Reservation Illegal Dump Site Locations

IHS OPEN DUMPS..... Open Dumps on Indian Land

### Local Lists of Hazardous waste / Contaminated Sites

US HIST CDL..... Delisted National Clandestine Laboratory Register

HIST Cal-Sites..... Historical Calsites Database

SCH\_\_\_\_\_School Property Evaluation Program

CDL...... Clandestine Drug Labs

San Diego Co. HMMD..... Hazardous Materials Management Division Database

Toxic Pits..... Toxic Pits Cleanup Act Sites

US CDL..... National Clandestine Laboratory Register PFAS Contamination Site Location Listing

### Local Lists of Registered Storage Tanks

SWEEPS UST..... SWEEPS UST Listing

HIST UST..... Hazardous Substance Storage Container Database CERS TANKS...... California Environmental Reporting System (CERS) Tanks

CA FID UST..... Facility Inventory Database

#### Local Land Records

LIENS	Environmental Liens Listing
LIENS 2	CERCLA Lien Information
DEED	Deed Restriction Listing

### Records of Emergency Release Reports

HMIRS..... Hazardous Materials Information Reporting System CHMIRS...... California Hazardous Material Incident Report System

LDS..... Land Disposal Sites Listing MCS..... Military Cleanup Sites Listing SPILLS 90..... SPILLS 90 data from FirstSearch

### Other Ascertainable Records

FUDS..... Formerly Used Defense Sites

DOD...... Department of Defense Sites

SCRD DRYCLEANERS...... State Coalition for Remediation of Drycleaners Listing

US FIN ASSUR..... Financial Assurance Information

EPA WATCH LIST..... EPA WATCH LIST

2020 COR ACTION...... 2020 Corrective Action Program List

TSCA...... Toxic Substances Control Act
TRIS...... Toxic Chemical Release Inventory System

RMP..... Risk Management Plans

RAATS...... RCRA Administrative Action Tracking System

PRP..... Potentially Responsible Parties PADS...... PCB Activity Database System

ICIS..... Integrated Compliance Information System

Act)/TSCA (Toxic Substances Control Act)

MLTS..... Material Licensing Tracking System COAL ASH DOE..... Steam-Electric Plant Operation Data

COAL ASH EPA..... Coal Combustion Residues Surface Impoundments List

PCB TRANSFORMER...... PCB Transformer Registration Database

RADINFO...... Radiation Information Database

HIST FTTS..... FIFRA/TSCA Tracking System Administrative Case Listing

DOT OPS..... Incident and Accident Data

CONSENT..... Superfund (CERCLA) Consent Decrees

INDIAN RESERV.....Indian Reservations

FUSRAP..... Formerly Utilized Sites Remedial Action Program

UMTRA..... Uranium Mill Tailings Sites

LEAD SMELTERS..... Lead Smelter Sites

US AIRS...... Aerometric Information Retrieval System Facility Subsystem

US MINES...... Mines Master Index File ABANDONED MINES..... Abandoned Mines

FINDS..... Facility Index System/Facility Registry System

UXO...... Unexploded Ordnance Sites

ECHO..... Enforcement & Compliance History Information DOCKET HWC..... Hazardous Waste Compliance Docket Listing

FUELS PROGRAM..... EPA Fuels Program Registered Listing

CA BOND EXP. PLAN...... Bond Expenditure Plan

Cortese "Cortese" Hazardous Waste & Substances Sites List

CUPA Listings...... CUPA Resources List DRYCLEANERS..... Cleaner Facilities EMI..... Emissions Inventory Data ENF..... Enforcement Action Listing

Financial Assurance Financial Assurance Information Listing

HAZNET..... Facility and Manifest Data

ICE.....ICE

HIST CORTESE..... Hazardous Waste & Substance Site List HWP..... EnviroStor Permitted Facilities Listing

HWT..... Registered Hazardous Waste Transporter Database

MINES..... Mines Site Location Listing

MWMP..... Medical Waste Management Program Listing

NPDES Permits Listing
PEST LIC Pesticide Regulation Licenses Listing

PROC..... Certified Processors Database

Notify 65..... Proposition 65 Records

UIC Listing

UIC GEO...... UIC GEO (GEOTRACKER) WASTEWATER PITS..... Oil Wastewater Pits Listing WDS\_\_\_\_\_ Waste Discharge System

WIP..... Well Investigation Program Case List MILITARY PRIV SITES...... MILITARY PRIV SITES (GEOTRACKER)

PROJECT......PROJECT (GEOTRACKER)

WDR\_\_\_\_\_ Waste Discharge Requirements Listing SAN DIEGO CO LOP\_\_\_\_\_ Local Oversight Program Listing

CIWQS...... California Integrated Water Quality System

CERS..... CERS

NON-CASE INFO...... NON-CASE INFO (GEOTRACKER) OTHER OIL GAS..... OTHER OIL & GAS (GEOTRACKER) PROD WATER PONDS...... PROD WATER PONDS (GEOTRACKER) SAMPLING POINT..... SAMPLING POINT (GEOTRACKER) WELL STIM PROJ...... Well Stimulation Project (GEOTRACKER)

MINES MRDS..... Mineral Resources Data System

HWTS..... Hazardous Waste Tracking System

#### **EDR HIGH RISK HISTORICAL RECORDS**

### **EDR Exclusive Records**

EDR MGP..... EDR Proprietary Manufactured Gas Plants

#### **EDR RECOVERED GOVERNMENT ARCHIVES**

#### Exclusive Recovered Govt. Archives

RGA LF...... Recovered Government Archive Solid Waste Facilities List
RGA LUST...... Recovered Government Archive Leaking Underground Storage Tank

#### **SURROUNDING SITES: SEARCH RESULTS**

Surrounding sites were identified in the following databases.

Elevations have been determined from the USGS Digital Elevation Model and should be evaluated on a relative (not an absolute) basis. Relative elevation information between sites of close proximity should be field verified. Sites with an elevation equal to or higher than the target property have been differentiated below from sites with an elevation lower than the target property.

Page numbers and map identification numbers refer to the EDR Radius Map report where detailed data on individual sites can be reviewed.

Sites listed in **bold italics** are in multiple databases.

Unmappable (orphan) sites are not considered in the foregoing analysis.

## ADDITIONAL ENVIRONMENTAL RECORDS

### Local Lists of Hazardous waste / Contaminated Sites

CERS HAZ WASTE: List of sites in the California Environmental Protection Agency (CalEPA) Regulated Site Portal which fall under the Hazardous Chemical Management, Hazardous Waste Onsite Treatment, Household Hazardous Waste Collection, Hazardous Waste Generator, and RCRA LQ HW Generator programs.

A review of the CERS HAZ WASTE list, as provided by EDR, and dated 10/19/2020 has revealed that there is 1 CERS HAZ WASTE site within approximately 0.25 miles of the target property.

Lower Elevation	Address	Direction / Distance	Map ID	Page
RINCON DEL DIABLO MW	1920 N IRIS LN	S 1/8 - 1/4 (0.133 mi.)	D10	24

#### Other Ascertainable Records

RCRA NonGen / NLR: RCRAInfo is EPA's comprehensive information system, providing access to data supporting the Resource Conservation and Recovery Act (RCRA) of 1976 and the Hazardous and Solid Waste Amendments (HSWA) of 1984. The database includes selective information on sites which generate, transport, store, treat and/or

dispose of hazardous waste as defined by the Resource Conservation and Recovery Act (RCRA). Non-Generators do not presently generate hazardous waste.

A review of the RCRA NonGen / NLR list, as provided by EDR, and dated 12/14/2020 has revealed that there are 16 RCRA NonGen / NLR sites within approximately 0.25 miles of the target property.

<b>Equal/Higher Elevation</b>	her Elevation Address		Map ID	Page	
ANNE GRASSER MARY JONES EPA ID:: CAC002967635	2108 WOODBURY PL 2126 TERRACE VIEW PL	NNW 0 - 1/8 (0.023 mi.) NW 0 - 1/8 (0.056 mi.)	4 5	9 12	
KAREN FOWZER EPA ID:: CAC003034640	507 ROBIN HILL LN	W 0 - 1/8 (0.087 mi.)	6	14	
CHRIS GOMEZ DAVIE BRANDON R EPA ID:: CAC003046055	268 PARKSIDE GLEN 387 ROUNDTREE GLN	NNW 0 - 1/8 (0.095 mi.) NW 0 - 1/8 (0.125 mi.)	B7 B8	17 19	
COLLING, MARTIN EPA ID:: CAC003034392	415 SHADY BROOK PL	NW 1/8 - 1/4 (0.132 mi.)	C9	22	
BRONNEY SAMONTY JEFF BROOKS LINDA WISMA ULDA SANTANA YVONNE BURDICK EPA ID:: CAC003010425	379 ROUNDTREE GLEN 380 ROUNDTREE GLEN 232 CRESTVIEW GLEN 2132 WOODGLEN PLACE 213 CRESTVIEW GLEN	NW 1/8 - 1/4 (0.134 mi.) NNW 1/8 - 1/4 (0.139 mi.) NNW 1/8 - 1/4 (0.140 mi.) WNW 1/8 - 1/4 (0.156 mi.) N 1/8 - 1/4 (0.173 mi.)	B12 B13 14 C15 16	44 46 49 51 54	
DENA MCKENNEY EPA ID:: CAC002970620	522 SMOKETREE GLEN	NW 1/8 - 1/4 (0.195 mi.)	17	56	
JUSTIN PANLASIGUI EPA ID:: CAC003025994	2107 PEPPER TREE PL	WNW 1/8 - 1/4 (0.230 mi.)	E18	59	
CORA GARLAND EPA ID:: CAC003026295	2109 PEPPER TREE PL	WNW 1/8 - 1/4 (0.232 mi.)	E19	61	
Lower Elevation	Address	Direction / Distance	Map ID	Page	
RINCON DEL DIABLO MU EPA ID:: CAL000042534	1920 N IRIS LN	S 1/8 - 1/4 (0.133 mi.)	D11	41	
CALVIN CHRISTIAN SCH EPA ID:: CAC003036557	2000 N BROADWAY	ESE 1/8 - 1/4 (0.239 mi.)	20	64	

## EDR HIGH RISK HISTORICAL RECORDS

#### **EDR Exclusive Records**

EDR Hist Auto: EDR has searched selected national collections of business directories and has collected listings of potential gas station/filling station/service station sites that were available to EDR researchers. EDR's review was limited to those categories of sources that might, in EDR's opinion, include gas station/filling station/service station establishments. The categories reviewed included, but were not limited to gas, gas station, gasoline station, filling station, auto, automobile repair, auto service station, service station, etc. This database falls within a category of information EDR classifies as "High Risk Historical Records", or HRHR. EDR's HRHR effort presents unique and sometimes proprietary data about past

sites and operations that typically create environmental concerns, but may not show up in current government records searches.

A review of the EDR Hist Auto list, as provided by EDR, has revealed that there is 1 EDR Hist Auto site within approximately 0.125 miles of the target property.

Equal/Higher Elevation	Address	Direction / Distance	Map ID	Page
TOMMIE S SIGNAL SERV	420 ROBIN HILL DR	WNW 0 - 1/8 (0.002 mi.)	A1	9

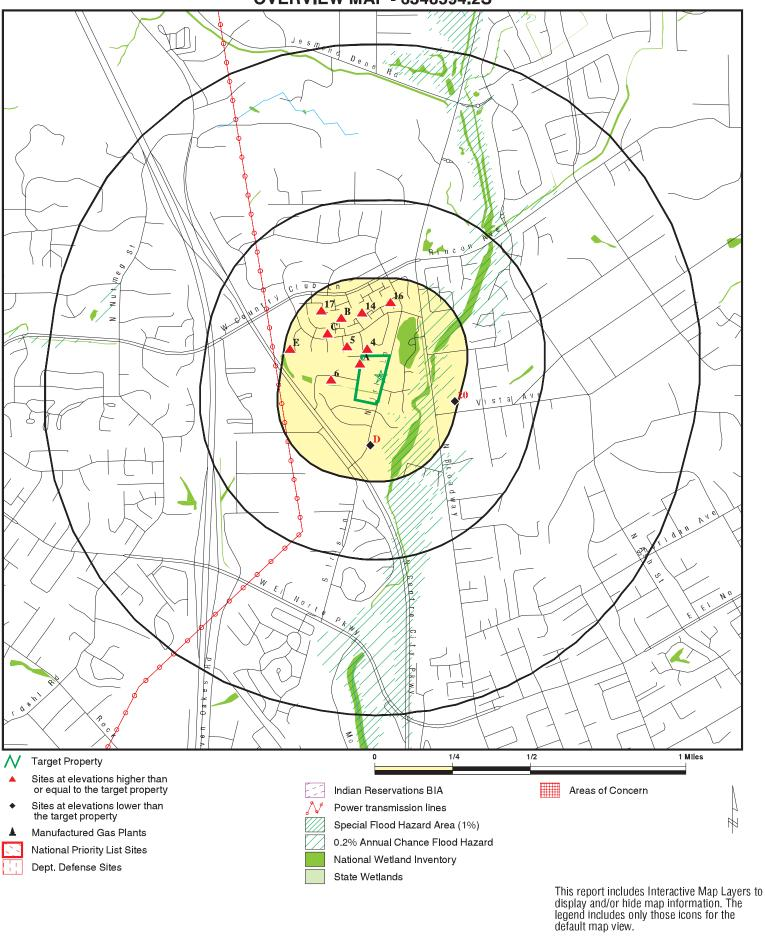
EDR Hist Cleaner: EDR has searched selected national collections of business directories and has collected listings of potential dry cleaner sites that were available to EDR researchers. EDR's review was limited to those categories of sources that might, in EDR's opinion, include dry cleaning establishments. The categories reviewed included, but were not limited to dry cleaners, cleaners, laundry, laundromat, cleaning/laundry, wash & dry etc. This database falls within a category of information EDR classifies as "High Risk Historical Records", or HRHR. EDR's HRHR effort presents unique and sometimes proprietary data about past sites and operations that typically create environmental concerns, but may not show up in current government records searches.

A review of the EDR Hist Cleaner list, as provided by EDR, has revealed that there are 2 EDR Hist Cleaner sites within approximately 0.125 miles of the target property.

Equal/Higher Elevation	Address	Direction / Distance	Map ID	Page	
FERGUSON CLEANERS	426 ROBIN HILL DR	WNW 0 - 1/8 (0.002 mi.)	A2	9	
VERIBEST CLEANERS	419 ROBIN HILL DR	NW 0 - 1/8 (0.003 mi.)	A3	9	

There were no unmapped sites in this report.

# **OVERVIEW MAP - 6348594.2S**

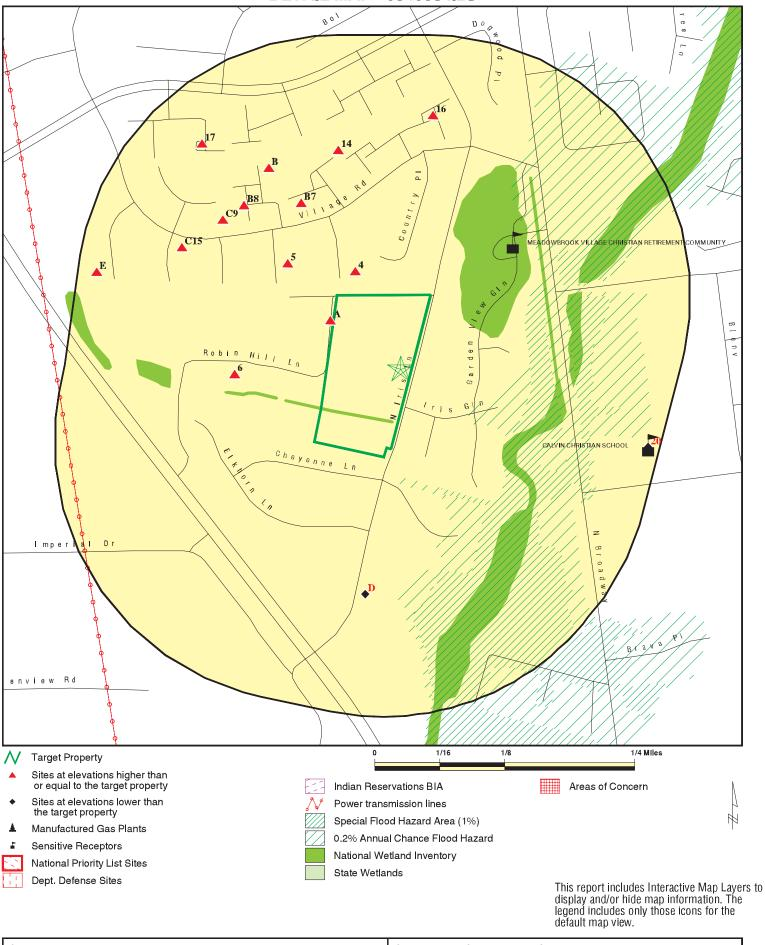


SITE NAME: North Iris
ADDRESS: 2085 N Iris Ln

CLIENT: Geocon Env. Consultants, Inc.
CONTACT: Cole Mikesell

Escondido CA 92026 INQUIRY #: 6348594.2s DATE: January 28, 2021 6:33 pm

## **DETAIL MAP - 6348594.2S**



SITE NAME: North Iris
ADDRESS: 2085 N Iris Ln
Escondido CA 92026

CLIENT: Geocon Env. Consultants, Inc.
CONTACT: Cole Mikesell
INQUIRY#: 6348594.2s

LAT/LONG:

33.155541 / 117.09478

DATE: January 28, 2021 6:36 pm

Copyright © 2021 EDR, Inc. © 2015 TomTom Rel. 2015.

Database	Search Distance (Miles)	Target Property	< 1/8	1/8 - 1/4	1/4 - 1/2	1/2 - 1	> 1	Total Plotted	
STANDARD ENVIRONMENTAL RECORDS									
Federal NPL site list									
NPL Proposed NPL NPL LIENS	1.000 1.000 1.000		0 0 0	0 0 0	0 0 0	0 0 0	NR NR NR	0 0 0	
Federal Delisted NPL sit	e list								
Delisted NPL	1.000		0	0	0	0	NR	0	
Federal CERCLIS list									
FEDERAL FACILITY SEMS	0.500 0.500		0 0	0 0	0 0	NR NR	NR NR	0 0	
Federal CERCLIS NFRAI	P site list								
SEMS-ARCHIVE	0.500		0	0	0	NR	NR	0	
Federal RCRA CORRACTS facilities list									
CORRACTS	1.000		0	0	0	0	NR	0	
Federal RCRA non-COR	RACTS TSD f	acilities list							
RCRA-TSDF	0.500		0	0	0	NR	NR	0	
Federal RCRA generator	rs list								
RCRA-LQG RCRA-SQG RCRA-VSQG	0.250 0.250 0.250		0 0 0	0 0 0	NR NR NR	NR NR NR	NR NR NR	0 0 0	
Federal institutional con engineering controls reg									
LUCIS US ENG CONTROLS US INST CONTROLS	0.500 0.500 0.500		0 0 0	0 0 0	0 0 0	NR NR NR	NR NR NR	0 0 0	
Federal ERNS list									
ERNS	0.001		0	NR	NR	NR	NR	0	
State- and tribal - equiva	lent NPL								
RESPONSE	1.000		0	0	0	0	NR	0	
State- and tribal - equiva	lent CERCLIS	8							
ENVIROSTOR	1.000		0	0	0	0	NR	0	
State and tribal landfill a solid waste disposal site									
SWF/LF	0.500		0	0	0	NR	NR	0	
State and tribal leaking s	storage tank l	ists							
SAN DIEGO CO. SAM	0.500		0	0	0	NR	NR	0	

Database	Search Distance (Miles)	Target Property	< 1/8	1/8 - 1/4	1/4 - 1/2	1/2 - 1	> 1	Total Plotted
LUST INDIAN LUST CPS-SLIC	0.500 0.500 0.500		0 0 0	0 0 0	0 0 0	NR NR NR	NR NR NR	0 0 0
State and tribal registere	d storage taı	nk lists						
FEMA UST UST AST INDIAN UST	0.250 0.250 0.250 0.250		0 0 0 0	0 0 0 0	NR NR NR NR	NR NR NR NR	NR NR NR NR	0 0 0 0
State and tribal voluntary	/ cleanup site	es						
VCP INDIAN VCP	0.500 0.500		0 0	0 0	0 0	NR NR	NR NR	0 0
State and tribal Brownfie	lds sites							
BROWNFIELDS	0.500		0	0	0	NR	NR	0
ADDITIONAL ENVIRONMEN	TAL RECORDS	<u>s</u>						
Local Brownfield lists								
US BROWNFIELDS	0.500		0	0	0	NR	NR	0
Local Lists of Landfill / S Waste Disposal Sites	olid							
WMUDS/SWAT SWRCY HAULERS INDIAN ODI ODI DEBRIS REGION 9 IHS OPEN DUMPS	0.500 0.500 0.001 0.500 0.500 0.500 0.500		0 0 0 0 0 0	0 0 NR 0 0 0	0 0 NR 0 0 0	NR NR NR NR NR NR	NR NR NR NR NR NR	0 0 0 0 0 0
Local Lists of Hazardous Contaminated Sites	waste /							
US HIST CDL HIST Cal-Sites SCH CDL San Diego Co. HMMD CERS HAZ WASTE Toxic Pits US CDL PFAS	0.001 1.000 0.250 0.001 0.001 0.250 1.000 0.001 0.500		0 0 0 0 0 0 0	NR 0 0 NR NR 1 0 NR	NR 0 NR NR NR NR 0 NR	NR 0 NR NR NR NR 0 NR	NR NR NR NR NR NR NR NR	0 0 0 0 0 1 0 0
Local Lists of Registered	l Storage Tar	nks						
SWEEPS UST HIST UST CERS TANKS CA FID UST	0.250 0.250 0.250 0.250		0 0 0 0	0 0 0 0	NR NR NR NR	NR NR NR NR	NR NR NR NR	0 0 0 0
Local Land Records								
LIENS	0.001		0	NR	NR	NR	NR	0

Database	Search Distance (Miles)	Target Property	< 1/8	1/8 - 1/4	1/4 - 1/2	1/2 - 1	> 1	Total Plotted
LIENS 2 DEED	0.001 0.500		0	NR 0	NR 0	NR NR	NR NR	0 0
Records of Emergency I	Release Repo	rts						
HMIRS CHMIRS LDS MCS SPILLS 90	0.001 0.001 0.001 0.001 0.001		0 0 0 0	NR NR NR NR NR	NR NR NR NR NR	NR NR NR NR NR	NR NR NR NR NR	0 0 0 0
Other Ascertainable Rec	cords							
RCRA NonGen / NLR FUDS DOD SCRD DRYCLEANERS US FIN ASSUR EPA WATCH LIST 2020 COR ACTION TSCA TRIS SSTS ROD RMP RAATS PRP PADS ICIS FTTS MLTS COAL ASH DOE COAL ASH DOE COAL ASH EPA PCB TRANSFORMER RADINFO HIST FTTS DOT OPS CONSENT INDIAN RESERV FUSRAP UMTRA LEAD SMELTERS US AIRS	0.250 1.000 1.000 0.500 0.001 0.001 0.001 0.001 1.000 0.001		500000000000000000000000000000000000000	11 0 0 0 NR O NR N O NR	NOOORRRRRORRRRRRRRRORRROOOORR	NROORRAR NRORRAR NR NR NR NROORRAR NR	N	16 0 0 0 0 0 0 0 0 0 0 0 0 0 0 0 0 0 0 0
US MINES ABANDONED MINES FINDS UXO ECHO DOCKET HWC FUELS PROGRAM CA BOND EXP. PLAN Cortese CUPA Listings	0.250 0.250 0.001 1.000 0.001 0.001 0.250 1.000 0.500 0.250		0 0 0 0 0 0 0	0 0 NR 0 NR 0 NR 0 0	NR NR NR 0 NR NR NR 0 0	NR NR NR 0 NR NR NR NR	NR NR NR NR NR NR NR NR	0 0 0 0 0 0 0 0

Database	Search Distance (Miles)	Target Property	< 1/8	1/8 - 1/4	1/4 - 1/2	1/2 - 1	> 1	Total Plotted
DDVOLEANEDO	0.050							
DRYCLEANERS	0.250		0	0	NR	NR	NR	0
EMI ENF	0.001		0 0	NR	NR NR	NR	NR	0
Financial Assurance	0.001 0.001		0	NR NR	NR NR	NR NR	NR NR	0 0
HAZNET	0.001		0	NR	NR	NR	NR	0
ICE	0.001		0	NR	NR	NR	NR	0
HIST CORTESE	0.500		0	0	0	NR	NR	0
HWP	1.000		Ö	ő	ŏ	0	NR	0
HWT	0.250		Ö	Ö	NR	NR	NR	Ö
MINES	0.250		Ō	0	NR	NR	NR	Ö
MWMP	0.250		0	0	NR	NR	NR	0
NPDES	0.001		0	NR	NR	NR	NR	0
PEST LIC	0.001		0	NR	NR	NR	NR	0
PROC	0.500		0	0	0	NR	NR	0
Notify 65	1.000		0	0	0	0	NR	0
UIC	0.001		0	NR	NR	NR	NR	0
UIC GEO	0.001		0	NR	NR	NR	NR	0
WASTEWATER PITS	0.500		0	0	0	NR	NR	0
WDS	0.001		0	NR	NR	NR	NR	0
WIP	0.250		0	0	NR	NR	NR	0
MILITARY PRIV SITES	0.001		0	NR	NR	NR	NR	0
PROJECT	0.001		0	NR	NR	NR	NR	0
WDR	0.001		0	NR	NR	NR	NR	0
SAN DIEGO CO LOP	0.001		0	NR NR	NR NR	NR NR	NR	0
CIWQS CERS	0.001 0.001		0 0	NR	NR NR	NR	NR NR	0 0
NON-CASE INFO	0.001		0	NR	NR	NR	NR	0
OTHER OIL GAS	0.001		0	NR	NR	NR	NR	0
PROD WATER PONDS	0.001		0	NR	NR	NR	NR	0
SAMPLING POINT	0.001		Õ	NR	NR	NR	NR	0
WELL STIM PROJ	0.001		Ő	NR	NR	NR	NR	Ö
MINES MRDS	0.001		Ö	NR	NR	NR	NR	Ö
HWTS	TP		NR	NR	NR	NR	NR	0
EDR HIGH RISK HISTORICAL	L RECORDS							
EDR Exclusive Records								
	4.000		^		^	^	NID	0
EDR MGP	1.000		0	0	0	0	NR	0
EDR Hist Auto	0.125		1	NR	NR	NR	NR	1
EDR Hist Cleaner	0.125		2	NR	NR	NR	NR	2
EDR RECOVERED GOVERNI	MENT ARCHIV	<u>ES</u>						
Exclusive Recovered Gov	t. Archives							
RGA LF	0.001		0	NR	NR	NR	NR	0
RGA LUST	0.001		0	NR	NR	NR	NR	0
	0.001		•					3
- Totals		0	8	12	0	0	0	20

Search

Distance (Miles)

Target Property

< 1/8 1/8 - 1/4

1/4 - 1/2

1/2 - 1

> 1

Total Plotted

NOTES:

Database

TP = Target Property

NR = Not Requested at this Search Distance

Sites may be listed in more than one database

Direction Distance

**EDR ID Number** Elevation Site **EPA ID Number** Database(s)

Α1 **TOMMIE S SIGNAL SERVICE EDR Hist Auto** 1008997409 WNW

N/A

420 ROBIN HILL DR SAN DIEGO, CA < 1/8

0.002 mi.

12 ft. Site 1 of 3 in cluster A Relative: **EDR Hist Auto** 

Higher Actual:

Year: Name: Type:

1966 TOMMIE S SIGNAL SERVICE **GASOLINE STATIONS** 740 ft. **EDWARDS ENCO SERVICE GASOLINE STATIONS** 1970

**FERGUSON CLEANERS EDR Hist Cleaner** 1009128841 **A2** 

WNW 426 ROBIN HILL DR N/A

< 1/8 SAN DIEGO, CA

0.002 mi.

12 ft. Site 2 of 3 in cluster A Relative: **EDR Hist Cleaner** Higher

Year: Name: Type: Actual:

1966 FERGUSON CLEANERS **CLEANERS AND DYERS** 736 ft. 1970 **FERGUSON CLEANERS CLEANERS AND DYERS** 

**A3 VERIBEST CLEANERS EDR Hist Cleaner** 1009129701 NW

419 ROBIN HILL DR N/A

< 1/8 SAN DIEGO, CA

0.003 mi.

15 ft. Site 3 of 3 in cluster A Relative: **EDR Hist Cleaner** 

Higher

Year: Name: Actual:

**VERIBEST CLEANERS CLEANERS AND DYERS** 1970 740 ft.

**ANNE GRASSER** RCRA NonGen / NLR 1026164012

NNW 2108 WOODBURY PL

< 1/8 ESCONDIDO, CA 92026

0.023 mi. 122 ft.

Relative: RCRA NonGen / NLR:

Date Form Received by Agency: Higher 2020-04-22 00:00:00.0

ANNE GRASSER Handler Name: Actual:

734 ft. Handler Address: 2108 WOODBURY PL Handler City, State, Zip: ESCONDIDO, CA 92026-1311

CAC003064019 EPA ID: Contact Name: ANNE GRASSER Contact Address: 2108 WOODBURY PL Contact City, State, Zip: ESCONDIDO, CA 92026-1311

Contact Telephone: 619-339-8669 Contact Fax: Not reported

Contact Email: INFO@JJANDSCONSTRUCTION.COM

Contact Title: Not reported EPA Region: 09

Land Type: Not reported

Federal Waste Generator Description: Not a generator, verified CAC003064019

Map ID MAP FINDINGS Direction

Distance

**EDR ID Number** Elevation Site Database(s) **EPA ID Number** 

**ANNE GRASSER (Continued)** 

Federal Universal Waste:

1026164012

Non-Notifier: Not reported Biennial Report Cycle: Not reported Accessibility: Not reported Active Site Indicator: Not reported State District Owner: Not reported State District: Not reported

2108 WOODBURY PL Mailing Address: Mailing City, State, Zip: ESCONDIDO, CA 92026-1311

No

Owner Name: ANNE GRASSER

Owner Type: Other

Operator Name: ANNE GRASSER

Operator Type: Other Short-Term Generator Activity: No Importer Activity: No Mixed Waste Generator: No Transporter Activity: No Transfer Facility Activity: Nο Recycler Activity with Storage: No Small Quantity On-Site Burner Exemption: No Smelting Melting and Refining Furnace Exemption: No **Underground Injection Control:** No Off-Site Waste Receipt: No Universal Waste Indicator: No Universal Waste Destination Facility: No

Active Site Fed-Reg Treatment Storage and Disposal Facility: Not reported Active Site Converter Treatment storage and Disposal Facility: Not reported Active Site State-Reg Treatment Storage and Disposal Facility: Not reported

Active Site State-Reg Handler:

Federal Facility Indicator: Not reported

Hazardous Secondary Material Indicator: N

Sub-Part K Indicator: Not reported

Commercial TSD Indicator: No

Treatment Storage and Disposal Type: Not reported 2018 GPRA Permit Baseline: Not on the Baseline 2018 GPRA Renewals Baseline: Not on the Baseline Permit Renewals Workload Universe: Not reported Permit Workload Universe: Not reported Permit Progress Universe: Not reported Post-Closure Workload Universe: Not reported Closure Workload Universe: Not reported

202 GPRA Corrective Action Baseline: No Corrective Action Workload Universe: No Subject to Corrective Action Universe: No Non-TSDFs Where RCRA CA has Been Imposed Universe: No TSDFs Potentially Subject to CA Under 3004 (u)/(v) Universe: No TSDFs Only Subject to CA under Discretionary Auth Universe:

Corrective Action Priority Ranking: No NCAPS ranking

Environmental Control Indicator: No Institutional Control Indicator: Nο Human Exposure Controls Indicator: N/A Groundwater Controls Indicator: N/A

Operating TSDF Universe: Not reported Full Enforcement Universe: Not reported

Significant Non-Complier Universe: No Unaddressed Significant Non-Complier Universe: No Addressed Significant Non-Complier Universe: No

MAP FINDINGS Map ID Direction

Distance Elevation

**EDR ID Number** Site Database(s) **EPA ID Number** 

Not reported

**ANNE GRASSER (Continued)** 

1026164012

Significant Non-Complier With a Compliance Schedule Universe: No

Not reported Financial Assurance Required:

Handler Date of Last Change: 2020-04-24 18:56:40.0

Recognized Trader-Importer: No Recognized Trader-Exporter: No Importer of Spent Lead Acid Batteries: No Exporter of Spent Lead Acid Batteries: No Recycler Activity Without Storage: No Manifest Broker: No Sub-Part P Indicator: No

Handler - Owner Operator:

Owner/Operator Email:

Owner/Operator Indicator: Operator

Owner/Operator Name: ANNE GRASSER

Legal Status: Other Date Became Current: Not reported **Date Ended Current:** Not reported

Owner/Operator Address: 2108 WOODBURY PL ESCONDIDO, CA 92026-1311 Owner/Operator City, State, Zip:

Owner/Operator Telephone: 619-339-8669 Owner/Operator Telephone Ext: Not reported Owner/Operator Fax: Not reported

Owner/Operator Indicator: Owner

Owner/Operator Name: ANNE GRASSER

Legal Status: Other Date Became Current: Not reported **Date Ended Current:** Not reported

Owner/Operator Address: 2108 WOODBURY PL Owner/Operator City, State, Zip: ESCONDIDO, CA 92026-1311

Owner/Operator Telephone: 619-339-8669 Owner/Operator Telephone Ext: Not reported Owner/Operator Fax: Not reported Owner/Operator Email: Not reported

Historic Generators:

Receive Date: 2020-04-22 00:00:00.0

Handler Name: ANNE GRASSER

Federal Waste Generator Description: Not a generator, verified

State District Owner: Not reported

Large Quantity Handler of Universal Waste: No Recognized Trader Importer: No Recognized Trader Exporter: No Spent Lead Acid Battery Importer: No Spent Lead Acid Battery Exporter: No Current Record: Yes

Non Storage Recycler Activity: Not reported Electronic Manifest Broker: Not reported

List of NAICS Codes and Descriptions:

NAICS Code: 56299

NAICS Description: ALL OTHER WASTE MANAGEMENT SERVICES

MAP FINDINGS Map ID

Direction Distance

**EDR ID Number** Elevation Site Database(s) **EPA ID Number** 

**ANNE GRASSER (Continued)** 1026164012

Facility Has Received Notices of Violations:

Violations: No Violations Found

**Evaluation Action Summary:** 

**Evaluations:** No Evaluations Found

5 **MARY JONES** RCRA NonGen / NLR 1024747858 CAC002967635

NW 2126 TERRACE VIEW PLACE ESCONDIDO, CA 92026 < 1/8

0.056 mi. 298 ft.

Relative: RCRA NonGen / NLR:

Higher Date Form Received by Agency: 2018-06-21 00:00:00.0

MARY JONES Handler Name: Actual:

Handler Address: 2126 TERRACE VIEW PLACE 764 ft. Handler City, State, Zip: ESCONDIDO, CA 92026

EPA ID: CAC002967635 Contact Name: MARY JONES

Contact Address: 2126 TERRACE VIEW PLACE Contact City, State, Zip: ESCONDIDO, CA 92026

Contact Telephone: 760-807-8683 Contact Fax: Not reported

VANESSAPIZARRO@ALLIANCE-ENVIRO.COM Contact Email:

No

Contact Title: Not reported EPA Region: 09

Not reported Land Type:

Federal Waste Generator Description: Not a generator, verified

Non-Notifier: Not reported Biennial Report Cycle: Not reported Accessibility: Not reported Active Site Indicator: Handler Activities State District Owner: Not reported

State District: Not reported Mailing Address: 2126 TERRACE VIEW PLACE

Mailing City, State, Zip: ESCONDIDO, CA 92026 Owner Name: MARY JONES

Owner Type: Other MARY JONES

Operator Name: Operator Type: Other Short-Term Generator Activity: No

Importer Activity: Nο Mixed Waste Generator: No Transporter Activity: No Transfer Facility Activity: No Recycler Activity with Storage: No Small Quantity On-Site Burner Exemption: No Smelting Melting and Refining Furnace Exemption: No **Underground Injection Control:** No Off-Site Waste Receipt: No Universal Waste Indicator: Yes Universal Waste Destination Facility: Yes

Active Site Fed-Reg Treatment Storage and Disposal Facility: Not reported Active Site Converter Treatment storage and Disposal Facility: Not reported Active Site State-Reg Treatment Storage and Disposal Facility: Not reported

Federal Universal Waste:

Distance EDR ID Number
Elevation Site EDR ID Number
Database(s) EPA ID Number

MARY JONES (Continued) 1024747858

Active Site State-Reg Handler:

Federal Facility Indicator:

Hazardous Secondary Material Indicator:

Sub-Part K Indicator:

Commercial TSD Indicator:

Not reported

No

Treatment Storage and Disposal Type: Not reported 2018 GPRA Permit Baseline: Not on the Baseline 2018 GPRA Renewals Baseline: Not on the Baseline Permit Renewals Workload Universe: Not reported Permit Workload Universe: Not reported Permit Progress Universe: Not reported Post-Closure Workload Universe: Not reported Closure Workload Universe: Not reported

202 GPRA Corrective Action Baseline:

Corrective Action Workload Universe:

Subject to Corrective Action Universe:

No
Non-TSDFs Where RCRA CA has Been Imposed Universe:

TSDFs Potentially Subject to CA Under 3004 (u)/(v) Universe:

No
TSDFs Only Subject to CA under Discretionary Auth Universe:

No

Corrective Action Priority Ranking: No NCAPS ranking

Environmental Control Indicator:

Institutional Control Indicator:

Human Exposure Controls Indicator:

Groundwater Controls Indicator:

N/A

N/A

Operating TSDF Universe:

Full Enforcement Universe:

Significant Non-Complier Universe:

Not reported

No
No

Unaddressed Significant Non-Complier Universe:

No
Addressed Significant Non-Complier Universe:

No
Significant Non-Complier With a Compliance Schedule Universe:

No

Financial Assurance Required: Not reported

Handler Date of Last Change: 2018-08-31 17:14:04.0

Recognized Trader-Importer:

Recognized Trader-Exporter:

No
Importer of Spent Lead Acid Batteries:

No
Exporter of Spent Lead Acid Batteries:

No
Recycler Activity Without Storage:

No
Manifest Broker:

No
Sub-Part P Indicator:

No

Handler - Owner Operator:

Owner/Operator Indicator:
Owner/Operator Name:
MARY JONES
Legal Status:
Other
Date Became Current:
Not reported
Date Ended Current:
Not reported

Owner/Operator Address: 2126 TERRACE VIEW PLACE Owner/Operator City, State, Zip: ESCONDIDO, CA 92026

Owner/Operator Telephone: 760-807-8683
Owner/Operator Telephone Ext: Not reported
Owner/Operator Fax: Not reported
Owner/Operator Email: Not reported

Owner/Operator Indicator: Owner

Owner/Operator Name: MARY JONES

Legal Status: Other

MAP FINDINGS Map ID

Direction Distance

Elevation Site Database(s) **EPA ID Number** 

**MARY JONES (Continued)** 1024747858

Date Became Current: Not reported Not reported Date Ended Current:

Owner/Operator Address: 2126 TERRACE VIEW PLACE Owner/Operator City, State, Zip: ESCONDIDO, CA 92026

Owner/Operator Telephone: 760-807-8683 Owner/Operator Telephone Ext: Not reported Owner/Operator Fax: Not reported Owner/Operator Email: Not reported

Historic Generators:

Receive Date: 2018-06-21 00:00:00.0

Handler Name: MARY JONES

Federal Waste Generator Description: Not a generator, verified

State District Owner: Not reported

Large Quantity Handler of Universal Waste: No Recognized Trader Importer: No Recognized Trader Exporter: No Spent Lead Acid Battery Importer: No Spent Lead Acid Battery Exporter: No Current Record: Yes

Non Storage Recycler Activity: Not reported Electronic Manifest Broker: Not reported

List of NAICS Codes and Descriptions:

NAICS Code: 56299

NAICS Description: ALL OTHER WASTE MANAGEMENT SERVICES

Facility Has Received Notices of Violations:

Violations: No Violations Found

**Evaluation Action Summary:** 

**Evaluations:** No Evaluations Found

RCRA NonGen / NLR **KAREN FOWZER** 1025854412 CAC003034640

**507 ROBIN HILL LN** West < 1/8 ESCONDIDO, CA 92026

0.087 mi. 459 ft.

Relative: RCRA NonGen / NLR:

Date Form Received by Agency: Higher 2019-09-19 00:00:00.0

KAREN FOWZER Handler Name: Actual:

Handler Address: 507 ROBIN HILL LN 722 ft.

Handler City, State, Zip: ESCONDIDO, CA 92026-1325

CAC003034640 EPA ID: Contact Name: KAREN FOWZER Contact Address: 507 ROBIN HILL LN

Contact City, State, Zip: ESCONDIDO, CA 92026-1325 Contact Telephone: 805-444-1255

Contact Fax: Not reported

RTRIM@HSABATEMENT.COM Contact Email:

Contact Title: Not reported 09

EPA Region:

Land Type: Not reported

Federal Waste Generator Description: Not a generator, verified **EDR ID Number** 

MAP FINDINGS Map ID Direction

Distance Elevation Site

Database(s) **EPA ID Number** 

No

### **KAREN FOWZER (Continued)**

Federal Universal Waste:

1025854412

**EDR ID Number** 

Non-Notifier: Not reported Biennial Report Cycle: Not reported Not reported Accessibility: Active Site Indicator: Not reported State District Owner: Not reported State District: Not reported Mailing Address: 507 ROBIN HILL LN

Mailing City, State, Zip: ESCONDIDO, CA 92026-1325

Owner Name: KAREN FOWZER

Owner Type: Other

Operator Name: KAREN FOWZER

Operator Type: Other Short-Term Generator Activity: No Importer Activity: No Mixed Waste Generator: No Transporter Activity: No Transfer Facility Activity: Nο Recycler Activity with Storage: No Small Quantity On-Site Burner Exemption: No Smelting Melting and Refining Furnace Exemption: No **Underground Injection Control:** No Off-Site Waste Receipt: No Universal Waste Indicator: No Universal Waste Destination Facility: No

Active Site Fed-Reg Treatment Storage and Disposal Facility: Not reported Active Site Converter Treatment storage and Disposal Facility: Not reported Active Site State-Reg Treatment Storage and Disposal Facility: Not reported

Active Site State-Reg Handler:

Federal Facility Indicator: Not reported Hazardous Secondary Material Indicator: N

Sub-Part K Indicator: Not reported

Commercial TSD Indicator: No

Treatment Storage and Disposal Type: Not reported 2018 GPRA Permit Baseline: Not on the Baseline 2018 GPRA Renewals Baseline: Not on the Baseline Permit Renewals Workload Universe: Not reported Permit Workload Universe: Not reported Permit Progress Universe: Not reported Post-Closure Workload Universe: Not reported Closure Workload Universe: Not reported

202 GPRA Corrective Action Baseline: No Corrective Action Workload Universe: No Subject to Corrective Action Universe: No Non-TSDFs Where RCRA CA has Been Imposed Universe: No TSDFs Potentially Subject to CA Under 3004 (u)/(v) Universe: No TSDFs Only Subject to CA under Discretionary Auth Universe:

Corrective Action Priority Ranking: No NCAPS ranking

**Environmental Control Indicator:** No Institutional Control Indicator: Nο Human Exposure Controls Indicator: N/A Groundwater Controls Indicator: N/A

Operating TSDF Universe: Not reported Full Enforcement Universe: Not reported

Significant Non-Complier Universe: No Unaddressed Significant Non-Complier Universe: No Addressed Significant Non-Complier Universe: No

Distance EDR ID Number
Elevation Site EDR ID Number
Database(s) EPA ID Number

KAREN FOWZER (Continued)

Significant Non-Complier With a Compliance Schedule Universe: No

Financial Assurance Required: Not reported

Handler Date of Last Change: 2019-09-27 16:23:19.0

Recognized Trader-Importer:

Recognized Trader-Exporter:

No
Importer of Spent Lead Acid Batteries:

No
Exporter of Spent Lead Acid Batteries:

No
Recycler Activity Without Storage:

No
Manifest Broker:

No
Sub-Part P Indicator:

No

Handler - Owner Operator:

Owner/Operator Indicator: Operator

Owner/Operator Name: KAREN FOWZER

Legal Status: Other
Date Became Current: Not reported
Date Ended Current: Not reported
Owner/Operator Address: 507 ROBIN HILL LN

Owner/Operator City, State, Zip: ESCONDIDO, CA 92026-1325

Owner/Operator Telephone: 805-444-1255
Owner/Operator Telephone Ext: Not reported
Owner/Operator Fax: Not reported
Owner/Operator Email: Not reported

Owner/Operator Indicator: Owner

Owner/Operator Name: KAREN FOWZER

Legal Status: Other
Date Became Current: Not reported
Date Ended Current: Not reported
Owner/Operator Address: 507 ROBIN HILL LN

Owner/Operator City, State, Zip: ESCONDIDO, CA 92026-1325

Owner/Operator Telephone: 805-444-1755
Owner/Operator Telephone Ext: Not reported
Owner/Operator Fax: Not reported
Owner/Operator Email: Not reported

Historic Generators:

Receive Date: 2019-09-19 00:00:00.0

Handler Name: KAREN FOWZER

Federal Waste Generator Description: Not a generator, verified

State District Owner: Not reported

Large Quantity Handler of Universal Waste: No Recognized Trader Importer: No Recognized Trader Exporter: No Spent Lead Acid Battery Importer: No Spent Lead Acid Battery Exporter: No Current Record: Yes

Non Storage Recycler Activity: Not reported Electronic Manifest Broker: Not reported

List of NAICS Codes and Descriptions:

NAICS Code: 56299

NAICS Description: ALL OTHER WASTE MANAGEMENT SERVICES

1025854412

MAP FINDINGS Map ID

Direction Distance

Elevation Site Database(s) **EPA ID Number** 

KAREN FOWZER (Continued) 1025854412

Facility Has Received Notices of Violations:

Violations: No Violations Found

**Evaluation Action Summary:** 

Evaluations: No Evaluations Found

**B7 CHRIS GOMEZ** RCRA NonGen / NLR 1026470585 CAC003076126

NNW **268 PARKSIDE GLEN** ESCONDIDO, CA 92026 < 1/8

0.095 mi.

503 ft. Site 1 of 4 in cluster B

Relative: RCRA NonGen / NLR:

Higher Date Form Received by Agency: 2020-07-23 00:00:00.0

**CHRIS GOMEZ** Handler Name: Actual:

Handler Address: 769 ft.

268 PARKSIDE GLEN Handler City, State, Zip: ESCONDIDO, CA 92026 EPA ID: CAC003076126 Contact Name: CHRIS GOMEZ

Contact Address: 268 PARKSIDE GLEN Contact City, State, Zip: ESCONDIDO, CA 92026

Contact Telephone: 619-850-9190 Contact Fax: Not reported

OFFICE@SOCALABATEMENT.COM Contact Email:

Contact Title: Not reported EPA Region: 09

Land Type: Not reported

Federal Waste Generator Description: Not a generator, verified

Non-Notifier: Not reported Biennial Report Cycle: Not reported Accessibility: Not reported Active Site Indicator: Not reported State District Owner: Not reported State District: Not reported

268 PARKSIDE GLEN Mailing Address: ESCONDIDO, CA 92026 Mailing City, State, Zip:

Owner Name: **CHRIS GOMEZ** 

Owner Type: Other

Operator Name: **CHRIS GOMEZ** Other

Operator Type: Short-Term Generator Activity: No Importer Activity: Nο Mixed Waste Generator: No Transporter Activity: No Transfer Facility Activity: No Recycler Activity with Storage: No Small Quantity On-Site Burner Exemption: No Smelting Melting and Refining Furnace Exemption: No **Underground Injection Control:** No Off-Site Waste Receipt: No Universal Waste Indicator: Nο Universal Waste Destination Facility: No Federal Universal Waste: No

Active Site Fed-Reg Treatment Storage and Disposal Facility: Not reported Active Site Converter Treatment storage and Disposal Facility: Not reported Active Site State-Reg Treatment Storage and Disposal Facility: Not reported

**EDR ID Number** 

Distance EDR ID Number
Elevation Site EDR ID Number
Database(s) EPA ID Number

CHRIS GOMEZ (Continued) 1026470585

Active Site State-Reg Handler:

Federal Facility Indicator:

Hazardous Secondary Material Indicator:

Sub-Part K Indicator:

Commercial TSD Indicator:

Not reported

No

Treatment Storage and Disposal Type: Not reported 2018 GPRA Permit Baseline: Not on the Baseline 2018 GPRA Renewals Baseline: Not on the Baseline Permit Renewals Workload Universe: Not reported Permit Workload Universe: Not reported Permit Progress Universe: Not reported Post-Closure Workload Universe: Not reported Closure Workload Universe: Not reported

202 GPRA Corrective Action Baseline:

Corrective Action Workload Universe:

Subject to Corrective Action Universe:

No
Non-TSDFs Where RCRA CA has Been Imposed Universe:

TSDFs Potentially Subject to CA Under 3004 (u)/(v) Universe:

No
TSDFs Only Subject to CA under Discretionary Auth Universe:

No

Corrective Action Priority Ranking: No NCAPS ranking

Environmental Control Indicator:

Institutional Control Indicator:

No
Human Exposure Controls Indicator:

N/A
Groundwater Controls Indicator:

N/A

Operating TSDF Universe:

Full Enforcement Universe:

Significant Non-Complier Universe:

No
No

Significant Non-Complier Universe: No Unaddressed Significant Non-Complier Universe: No Addressed Significant Non-Complier Universe: No Significant Non-Complier With a Compliance Schedule Universe: No

Financial Assurance Required: Not reported

Handler Date of Last Change: 2020-08-14 15:09:30.0

Recognized Trader-Importer:

Recognized Trader-Exporter:

No
Importer of Spent Lead Acid Batteries:

No
Exporter of Spent Lead Acid Batteries:

No
Recycler Activity Without Storage:

No
Manifest Broker:

No
Sub-Part P Indicator:

No

Handler - Owner Operator:

Owner/Operator Indicator:
Owner/Operator Name:
CHRIS GOMEZ

Legal Status:OtherDate Became Current:Not reportedDate Ended Current:Not reported

Owner/Operator Address: 268 PARKSIDE GLEN
Owner/Operator City, State, Zip: ESCONDIDO, CA 92026

Owner/Operator Telephone: 619-850-9190
Owner/Operator Telephone Ext: Not reported
Owner/Operator Fax: Not reported
Owner/Operator Email: Not reported

Owner/Operator Indicator: Owner

Owner/Operator Name: CHRIS GOMEZ

Legal Status: Other

MAP FINDINGS Map ID

Direction Distance

**EDR ID Number** Elevation Site Database(s) **EPA ID Number** 

**CHRIS GOMEZ (Continued)** 1026470585

Date Became Current: Not reported Not reported Date Ended Current:

Owner/Operator Address: 268 PARKSIDE GLEN Owner/Operator City, State, Zip: ESCONDIDO, CA 92026

Owner/Operator Telephone: 619-850-9190 Owner/Operator Telephone Ext: Not reported Owner/Operator Fax: Not reported Owner/Operator Email: Not reported

Historic Generators:

Receive Date: 2020-07-23 00:00:00.0

Handler Name: **CHRIS GOMEZ** 

Federal Waste Generator Description: Not a generator, verified

State District Owner: Not reported

Large Quantity Handler of Universal Waste: No Recognized Trader Importer: No Recognized Trader Exporter: No Spent Lead Acid Battery Importer: No Spent Lead Acid Battery Exporter: No Current Record: Yes

Non Storage Recycler Activity: Not reported Electronic Manifest Broker: Not reported

List of NAICS Codes and Descriptions:

NAICS Code: 56299

NAICS Description: ALL OTHER WASTE MANAGEMENT SERVICES

Facility Has Received Notices of Violations:

No Violations Found Violations:

**Evaluation Action Summary:** 

**Evaluations:** No Evaluations Found

RCRA NonGen / NLR **B8 DAVIE BRANDON R** 1025865197 NW **387 ROUNDTREE GLN** CAC003046055

< 1/8 ESCONDIDO, CA 92026

0.125 mi.

Relative:

658 ft. Site 2 of 4 in cluster B RCRA NonGen / NLR:

Date Form Received by Agency: Higher 2019-12-05 00:00:00.0

DAVIE BRANDON R Handler Name: Actual:

Handler Address: 387 ROUNDTREE GLN 778 ft. Handler City, State, Zip: ESCONDIDO, CA 92026-1306

> CAC003046055 EPA ID: Contact Name: **BRANDON DAVIE** Contact Address: 387 ROUNDTREE GLN Contact City, State, Zip: ESCONDIDO, CA 92026-1306

Contact Telephone: 619-218-8024 Contact Fax: Not reported

Contact Email: BDAVIE91@GMAIL.COM

Contact Title: Not reported

EPA Region: 09

Land Type: Not reported

Federal Waste Generator Description: Not a generator, verified Map ID MAP FINDINGS Direction

Universal Waste Destination Facility:

Federal Universal Waste:

Distance Elevation

Site Database(s) **EPA ID Number** 

### **DAVIE BRANDON R (Continued)**

1025865197

**EDR ID Number** 

Non-Notifier: Not reported Biennial Report Cycle: Not reported Accessibility: Not reported Active Site Indicator: Not reported State District Owner: Not reported State District: Not reported

387 ROUNDTREE GLN Mailing Address: Mailing City, State, Zip: ESCONDIDO, CA 92026-1306

No

No

Owner Name: **BRANDON DAVIE** 

Owner Type: Other

Operator Name: **BRANDON DAVIE** 

Operator Type: Other Short-Term Generator Activity: No Importer Activity: No Mixed Waste Generator: No Transporter Activity: No Transfer Facility Activity: Nο Recycler Activity with Storage: No Small Quantity On-Site Burner Exemption: No Smelting Melting and Refining Furnace Exemption: No **Underground Injection Control:** No Off-Site Waste Receipt: No Universal Waste Indicator: No

Active Site Fed-Reg Treatment Storage and Disposal Facility: Not reported Active Site Converter Treatment storage and Disposal Facility: Not reported Active Site State-Reg Treatment Storage and Disposal Facility: Not reported

Active Site State-Reg Handler:

Federal Facility Indicator: Not reported N

Hazardous Secondary Material Indicator: Sub-Part K Indicator: Not reported

Commercial TSD Indicator: No

Treatment Storage and Disposal Type: Not reported 2018 GPRA Permit Baseline: Not on the Baseline 2018 GPRA Renewals Baseline: Not on the Baseline Permit Renewals Workload Universe: Not reported Permit Workload Universe: Not reported Permit Progress Universe: Not reported Post-Closure Workload Universe: Not reported Closure Workload Universe: Not reported

202 GPRA Corrective Action Baseline: No Corrective Action Workload Universe: No Subject to Corrective Action Universe: No Non-TSDFs Where RCRA CA has Been Imposed Universe: No TSDFs Potentially Subject to CA Under 3004 (u)/(v) Universe: No TSDFs Only Subject to CA under Discretionary Auth Universe:

Corrective Action Priority Ranking: No NCAPS ranking

Environmental Control Indicator: No Institutional Control Indicator: Nο Human Exposure Controls Indicator: N/A Groundwater Controls Indicator: N/A

Operating TSDF Universe: Not reported Full Enforcement Universe: Not reported

Significant Non-Complier Universe: No Unaddressed Significant Non-Complier Universe: No Addressed Significant Non-Complier Universe: No

Distance EDR ID Number
Elevation Site EDR ID Number
Database(s) EPA ID Number

**DAVIE BRANDON R (Continued)** 

1025865197

Significant Non-Complier With a Compliance Schedule Universe: No

Financial Assurance Required: Not reported

Handler Date of Last Change: 2019-12-06 16:31:25.0

Recognized Trader-Importer:

Recognized Trader-Exporter:

No
Importer of Spent Lead Acid Batteries:

No
Exporter of Spent Lead Acid Batteries:

No
Recycler Activity Without Storage:

No
Manifest Broker:

No
Sub-Part P Indicator:

No

Handler - Owner Operator:

Owner/Operator Indicator: Owner

Owner/Operator Name: BRANDON DAVIE

Legal Status: Other
Date Became Current: Not reported
Date Ended Current: Not reported

Owner/Operator Address: 387 ROUNDTREE GLN
Owner/Operator City, State, Zip: ESCONDIDO, CA 92026-1306

Owner/Operator Telephone: 619-218-8024
Owner/Operator Telephone Ext: Not reported
Owner/Operator Fax: Not reported
Owner/Operator Email: Not reported

Owner/Operator Indicator: Operator

Owner/Operator Name: BRANDON DAVIE

Legal Status:OtherDate Became Current:Not reportedDate Ended Current:Not reported

Owner/Operator Address: 387 ROUNDTREE GLN
Owner/Operator City, State, Zip: ESCONDIDO, CA 92026-1306

Owner/Operator Telephone: 619-218-8024
Owner/Operator Telephone Ext: Not reported
Owner/Operator Fax: Not reported
Owner/Operator Email: Not reported

Historic Generators:

Receive Date: 2019-12-05 00:00:00.0

Handler Name: DAVIE BRANDON R

Federal Waste Generator Description: Not a generator, verified

State District Owner: Not reported

Large Quantity Handler of Universal Waste:

Recognized Trader Importer:

No
Recognized Trader Exporter:

No
Spent Lead Acid Battery Importer:

No
Spent Lead Acid Battery Exporter:

No
Current Record:

Yes

Non Storage Recycler Activity: Not reported Electronic Manifest Broker: Not reported

List of NAICS Codes and Descriptions:

NAICS Code: 56299

NAICS Description: ALL OTHER WASTE MANAGEMENT SERVICES

MAP FINDINGS Map ID

Direction Distance

**EDR ID Number** Elevation Site Database(s) **EPA ID Number** 

**DAVIE BRANDON R (Continued)** 1025865197

Facility Has Received Notices of Violations:

Violations: No Violations Found

**Evaluation Action Summary:** 

**Evaluations:** No Evaluations Found

C9 **COLLING, MARTIN** RCRA NonGen / NLR 1025854165 CAC003034392

415 SHADY BROOK PL NW

ESCONDIDO, CA 92026 1/8-1/4

0.132 mi.

Relative:

695 ft. Site 1 of 2 in cluster C

RCRA NonGen / NLR:

Higher Date Form Received by Agency: 2019-09-18 00:00:00.0

COLLING, MARTIN Handler Name: Actual:

Handler Address: 776 ft.

415 SHADY BROOK PL Handler City, State, Zip: ESCONDIDO, CA 92026-1307 EPA ID: CAC003034392

Contact Name: COLLING, MARTIN Contact Address: 415 SHADY BROOK PL Contact City, State, Zip: ESCONDIDO, CA 92026-1307

Contact Telephone: 760-310-2933 Contact Fax: Not reported JLITTRELL@ALLCOUNTY.US Contact Email:

Contact Title: Not reported

EPA Region: 09 Land Type: Not reported

Federal Waste Generator Description: Not a generator, verified

Non-Notifier: Not reported Biennial Report Cycle: Not reported Accessibility: Not reported Active Site Indicator: Not reported State District Owner: Not reported State District: Not reported

415 SHADY BROOK PL Mailing Address: Mailing City, State, Zip: ESCONDIDO, CA 92026-1307

Owner Name: COLLING, MARTIN

Owner Type: Other

Operator Name: COLLING, MARTIN

Operator Type: Other Short-Term Generator Activity: No Importer Activity: Nο Mixed Waste Generator: No Transporter Activity: No Transfer Facility Activity: No Recycler Activity with Storage: No Small Quantity On-Site Burner Exemption: No Smelting Melting and Refining Furnace Exemption: No **Underground Injection Control:** No Off-Site Waste Receipt: No Universal Waste Indicator: No Universal Waste Destination Facility: No Federal Universal Waste: No

Active Site Fed-Reg Treatment Storage and Disposal Facility: Not reported Active Site Converter Treatment storage and Disposal Facility: Not reported Active Site State-Reg Treatment Storage and Disposal Facility: Not reported

Distance EDR ID Number
Elevation Site EDR ID Number
Database(s) EPA ID Number

COLLING, MARTIN (Continued)

1025854165

Active Site State-Reg Handler:

Federal Facility Indicator:

Hazardous Secondary Material Indicator:

Sub-Part K Indicator:

Commercial TSD Indicator:

Not reported

No

Treatment Storage and Disposal Type: Not reported 2018 GPRA Permit Baseline: Not on the Baseline 2018 GPRA Renewals Baseline: Not on the Baseline Permit Renewals Workload Universe: Not reported Permit Workload Universe: Not reported Permit Progress Universe: Not reported Post-Closure Workload Universe: Not reported Closure Workload Universe: Not reported

202 GPRA Corrective Action Baseline:

Corrective Action Workload Universe:

No Subject to Corrective Action Universe:

No Non-TSDFs Where RCRA CA has Been Imposed Universe:

TSDFs Potentially Subject to CA Under 3004 (u)/(v) Universe:

No TSDFs Only Subject to CA under Discretionary Auth Universe:

No

Corrective Action Priority Ranking: No NCAPS ranking

Environmental Control Indicator:

Institutional Control Indicator:

No
Human Exposure Controls Indicator:

N/A
Groundwater Controls Indicator:

N/A
Operating TSDE Universe:

Not rei

Operating TSDF Universe:

Full Enforcement Universe:

Not reported

Not reported

Significant Non-Complier Universe: No Unaddressed Significant Non-Complier Universe: No Addressed Significant Non-Complier Universe: No Significant Non-Complier With a Compliance Schedule Universe: No

Financial Assurance Required: Not reported

Handler Date of Last Change: 2019-09-27 16:23:14.0

Recognized Trader-Importer:

Recognized Trader-Exporter:

No
Importer of Spent Lead Acid Batteries:

No
Exporter of Spent Lead Acid Batteries:

No
Recycler Activity Without Storage:

No
Manifest Broker:

No
Sub-Part P Indicator:

No

Handler - Owner Operator:

Owner/Operator Indicator: Operator

Owner/Operator Name: COLLING, MARTIN

Legal Status: Other
Date Became Current: Not reported
Date Ended Current: Not reported

Owner/Operator Address: 415 SHADY BROOK PL
Owner/Operator City,State,Zip: ESCONDIDO, CA 92026-1307

Owner/Operator Telephone: 760-310-2933
Owner/Operator Telephone Ext: Not reported
Owner/Operator Fax: Not reported
Owner/Operator Email: Not reported

Owner/Operator Indicator: Owner

Owner/Operator Name: COLLING, MARTIN

Legal Status: Other

Direction Distance

Elevation Site Database(s) EPA ID Number

**COLLING, MARTIN (Continued)** 

1025854165

**EDR ID Number** 

Date Became Current:

Date Ended Current:

Not reported

Not reported

Owner/Operator Address: 415 SHADY BROOK PL
Owner/Operator City, State, Zip: ESCONDIDO, CA 92026-1307

Owner/Operator Telephone: 760-310-2933
Owner/Operator Telephone Ext: Not reported
Owner/Operator Fax: Not reported
Owner/Operator Email: Not reported

Historic Generators:

Receive Date: 2019-09-18 00:00:00.0

Handler Name: COLLING, MARTIN

Federal Waste Generator Description: Not a generator, verified

State District Owner: Not reported

Large Quantity Handler of Universal Waste:

Recognized Trader Importer:

No
Recognized Trader Exporter:

No
Spent Lead Acid Battery Importer:

No
Spent Lead Acid Battery Exporter:

No
Current Record:

No

Non Storage Recycler Activity: Not reported Electronic Manifest Broker: Not reported

List of NAICS Codes and Descriptions:

NAICS Code: 56299

NAICS Description: ALL OTHER WASTE MANAGEMENT SERVICES

Facility Has Received Notices of Violations:

Violations: No Violations Found

**Evaluation Action Summary:** 

Evaluations: No Evaluations Found

\_\_\_\_\_

 D10
 RINCON DEL DIABLO MWD
 San Diego Co. HMMD
 \$100734078

 South
 1920 N IRIS LN
 CERS HAZ WASTE
 N/A

 1/8-1/4
 ESCONDIDO, CA 92026
 CERS

0.133 mi.

703 ft. Site 1 of 2 in cluster D

Relative: HMMD SAN DIEGO:
Lower Name: RINCON DEL DIABLO MWD

Actual: Address: 1920 N IRIS LN

**705 ft.** City,State,Zip: ESCONDIDO, CA 92026

City, State, Zip: ESCONDIDO, CA 92020
Permit Number: 128219
Business Type: 6HK52

 EPA Id Number:
 CAL000042534

 APN:
 226-190-10-00

 Last HMMD Inspection:
 01/18/2012

 Facility Telephone:
 760-745-5522

 Permit Status:
 OPEN

 Permit Expiration:
 07/31/2013

 Date Last Updated:
 11/02/2012

Facility Owner: RINCON DEL DIABLO
Facility Mailing Address: 1920 N IRIS LN
Facility Mailing City: ESCONDIDO

Direction Distance

Elevation Site Database(s) EPA ID Number

### RINCON DEL DIABLO MWD (Continued)

S100734078

**EDR ID Number** 

Facility Mailing State: CA

Facility Mailing Zip: 92026-1318 UST Owner: Not reported

Handle Regulated Hazmat: Y

Own Or Operate UST: Not reported Subject To APSA: Not reported

Generate Haz Waste: Y

Treat Haz Waste: Not reported Generate Medical Waste: Not reported

Inventory Active Permits (not SQG Medical):

 Permit Number:
 128219

 Update Date:
 11/02/2012

 Case Number:
 74-86-2

Name: ACETYLENE GAS
Other Information: Not reported
Material Waste: Material

Hazardous Categories 1: PRESSURE RELEASE

Hazardous Categories 2: Not reported

 Permit Number:
 128219

 Update Date:
 11/02/2012

 Case Number:
 7440-31-1

Name: ARGON 75%, CARBON DIOXIDE 25%

Other Information: Not reported Material Waste: Material

Hazardous Categories 1: PRESSURE RELEASE

Hazardous Categories 2: Not reported

Permit Number: 128219 Update Date: 11/02/2012 Case Number: 68476-34-6 Name: **DIESEL FUEL** Other Information: Not reported Material Waste: Material Hazardous Categories 1: **FIRE** Hazardous Categories 2: **CHRONIC** 

 Permit Number:
 128219

 Update Date:
 11/02/2012

 Case Number:
 8002-05-9

Name: OILS, LUBRICATING

Other Information:
Material Waste:
Hazardous Categories 1:
Hazardous Categories 2:
CHRONIC

Permit Number: 128219 Update Date: 11/02/2012 Case Number: 7782-44-7 Name: **OXYGEN** Other Information: Not reported Material Waste: Material **CHRONIC** Hazardous Categories 1: Hazardous Categories 2: Not reported

Permit Number: 128219 Update Date: 11/02/2012

Direction Distance

Elevation Site Database(s) EPA ID Number

### RINCON DEL DIABLO MWD (Continued)

S100734078

**EDR ID Number** 

Case Number: Not reported

Name: WASTE 221 WASTE OIL & MIXED OIL

Other Information: WASTE MOTOR OILS

Material Waste: Waste
Hazardous Categories 1: Not reported
Hazardous Categories 2: Not reported

Permit Number: 128219
Update Date: 11/02/2012
Case Number: Not reported

Name: WASTE 223 UNSPEC OIL CONTAINING WASTE

Other Information: WO ABSORBANT

Material Waste: Waste
Hazardous Categories 1: Not reported
Hazardous Categories 2: Not reported

Permit Number: 128219 Update Date: 11/02/2012 Case Number: Not reported

Name: WASTE 343 UNSPEC ORGANIC LIQUID MIXTURE

Other Information: DIESEL FUEL WASTE

Material Waste: Waste
Hazardous Categories 1: Not reported
Hazardous Categories 2: Not reported

Permit Number: 128219 Update Date: 11/02/2012 Case Number: Not reported

Name: WASTE 444 USED BATTERIES

Other Information:

Material Waste:

Hazardous Categories 1:

Hazardous Categories 2:

Not reported

Not reported

Permit Number: 128219
Update Date: 11/02/2012
Case Number: Not reported

Name: WASTE 888 USED OIL FILTERS

Other Information: Not reported Material Waste: Waste Hazardous Categories 1: Not reported Hazardous Categories 2: Not reported

Name: RINCON DEL DIABLO MWD

Address: 1920 N IRIS LN

City,State,Zip: ESCONDIDO, CA 92026

Permit Number: 128219 Business Type: 6HK52 EPA Id Number: CAL000042534 APN: 226-190-10-00 Last HMMD Inspection: 01/18/2012 Facility Telephone: 760-745-5522 Permit Status: **OPEN** Permit Expiration: 07/31/2013 Date Last Updated: 11/02/2012

Facility Owner: RINCON DEL DIABLO

MAP FINDINGS Map ID

Direction Distance

**EDR ID Number** Elevation Site Database(s) **EPA ID Number** 

### RINCON DEL DIABLO MWD (Continued)

S100734078

Facility Mailing Address: 1920 N IRIS LN **ESCONDIDO** Facility Mailing City:

Facility Mailing State: CA

Facility Mailing Zip: 92026-1318 UST Owner: Not reported

Handle Regulated Hazmat:

Own Or Operate UST: Not reported Subject To APSA: Not reported

Generate Haz Waste:

Treat Haz Waste: Not reported Generate Medical Waste: Not reported

Inventory Active Permits (not SQG Medical):

Permit Number: 128219 Update Date: 11/02/2012 Case Number: 74-86-2

Name: **ACETYLENE GAS** Other Information: Not reported Material Waste: Material

Hazardous Categories 1: PRESSURE RELEASE

Hazardous Categories 2: Not reported

Permit Number: 128219 Update Date: 11/02/2012 Case Number: 7440-31-1

ARGON 75%, CARBON DIOXIDE 25% Name:

Other Information: Not reported Material Waste: Material

Hazardous Categories 1: PRESSURE RELEASE

Hazardous Categories 2: Not reported

Permit Number: 128219 Update Date: 11/02/2012 Case Number: 68476-34-6 **DIESEL FUEL** Name: Other Information: Not reported Material Waste: Material Hazardous Categories 1: **FIRE** Hazardous Categories 2: **CHRONIC** 

Permit Number: 128219 Update Date: 11/02/2012 Case Number: 8002-05-9

Name: OILS, LUBRICATING

Other Information: Not reported Material Waste: Material Hazardous Categories 1: **FIRE** Hazardous Categories 2: **CHRONIC** 

Permit Number: 128219 Update Date: 11/02/2012 Case Number: 7782-44-7 Name: **OXYGEN** Other Information: Not reported Material Waste: Material Hazardous Categories 1: CHRONIC Hazardous Categories 2: Not reported

Direction Distance

Elevation Site Database(s) EPA ID Number

### RINCON DEL DIABLO MWD (Continued)

S100734078

**EDR ID Number** 

Permit Number: 128219
Update Date: 11/02/2012
Case Number: Not reported

Name: WASTE 221 WASTE OIL & MIXED OIL

Other Information: WASTE MOTOR OILS

Material Waste: Waste
Hazardous Categories 1: Not reported
Hazardous Categories 2: Not reported

Permit Number: 128219
Update Date: 11/02/2012
Case Number: Not reported

Name: WASTE 223 UNSPEC OIL CONTAINING WASTE

Other Information: WO ABSORBANT

Material Waste: Waste
Hazardous Categories 1: Not reported
Hazardous Categories 2: Not reported

Permit Number: 128219
Update Date: 11/02/2012
Case Number: Not reported

Name: WASTE 343 UNSPEC ORGANIC LIQUID MIXTURE

Other Information: DIESEL FUEL WASTE

Material Waste: Waste
Hazardous Categories 1: Not reported
Hazardous Categories 2: Not reported

Permit Number: 128219
Update Date: 11/02/2012
Case Number: Not reported

Name: WASTE 444 USED BATTERIES

Other Information:

Material Waste:

Hazardous Categories 1:

Hazardous Categories 2:

Not reported

Not reported

Permit Number: 128219 Update Date: 11/02/2012 Case Number: Not reported

Name: WASTE 888 USED OIL FILTERS

Other Information: Not reported Material Waste: Waste Hazardous Categories 1: Not reported Hazardous Categories 2: Not reported

Name: RINCON DEL DIABLO MWD

Address: 1920 N IRIS LN
City,State,Zip: ESCONDIDO, CA 92026

Permit Number: Not reported
Business Type: Not reported
EPA Id Number: CAL000042534
APN: Not reported

Last HMMD Inspection:

Facility Telephone:

Permit Status:

Permit Expiration:

Not reported

760-745-5522

Permit Renewed

Not reported

MAP FINDINGS Map ID

Direction Distance

Elevation Site Database(s) **EPA ID Number** 

### RINCON DEL DIABLO MWD (Continued)

S100734078

**EDR ID Number** 

Date Last Updated: 08/13/2020 Facility Owner: Not reported

Facility Mailing Address: 1920 N IRIS LN, ESCONDIDO, CA 92026-1318

Facility Mailing City: Not reported Facility Mailing State: Not reported Facility Mailing Zip: Not reported UST Owner: Ν

Handle Regulated Hazmat:

Not reported Own Or Operate UST: Not reported Subject To APSA: Not reported

Generate Haz Waste: Υ Treat Haz Waste: Ν

Generate Medical Waste: Not reported

Inspection Violation:

Record ID: DEH2002-HUPFP-128219

Permit Status: Permit Renewed

Active Permit:

Facility Id Number: 37-000-128219

Program Element: Hazardous Materials Release Response Plans

Inspection Type: Routine Inspection Number: 5647045

Return To Compliance Date: 2017-05-04T00:00:00.000

No Violation Classification: Class II Underground Storage Tank Id: Not reported Container/Tank Id: Not reported

2020-08-13T00:00:00.000 Last Update: Inspection Date: 2017-05-03T08:21:00.000

Violation Code: 1020002 Initial and/or annual employee training not conducted for

hazardous materials management and/or employee training records not

available or not maintained for 3 years. HSC 25505(a)(4)

DEH2002-HUPFP-128219 Record ID:

Permit Renewed Permit Status:

Active Permit:

Facility Id Number: 37-000-128219

Hazardous Waste Generator Program Element:

Inspection Type: Routine Inspection Number: 4092562

2015-03-26T00:00:00.000 Return To Compliance Date:

Nov: No Violation Classification: Minor Underground Storage Tank Id: Not reported Container/Tank Id: Not reported

Last Update: 2020-08-13T00:00:00.000 Inspection Date: 2015-03-25T00:00:00.000

Violation Code: 3020001 Failure to ensure employees are familiar with the handling and

compliance of hazardous waste regulations and emergency response. 22

CCR 12 66262.34(d)(2); 40 CFR 1 262.34(d)(5)(iii)

Record ID: DEH2002-HUPFP-128219

Permit Status: Permit Renewed

Active Permit:

Facility Id Number: 37-000-128219

Program Element: Hazardous Materials Release Response Plans

Inspection Type: Routine Inspection Number: 4092562

Distance Elevation

Elevation Site Database(s) EPA ID Number

### RINCON DEL DIABLO MWD (Continued)

S100734078

**EDR ID Number** 

Return To Compliance Date: 2015-03-26T00:00:00.000

Nov: No
Violation Classification: Minor
Underground Storage Tank Id: Not reported
Container/Tank Id: Not reported

Last Update: 2020-08-13T00:00:00.000 Inspection Date: 2015-03-25T00:00:00.000

Violation Code: 1020001 Failure to include an adequate training program in the

business plan, which is reasonable and appropriate for the size of the business and the nature of the hazardous material handled; HSC 6.95

25505(a)4

Waste and Materials:

Record ID: DEH2002-HUPFP-128219

Permit Status: Permit Renewed

Active Permit:

Child Record Id: DEH2020-HCHEM-0254378

Trade Secret: N Hazardous Material Type: Pure

Last Updated: 2020-08-13T02:31:32.000

Chemical Name: OXYGEN
Common Name: OXYGEN gas
Case Number: 7782-44-7

Record ID: DEH2002-HUPFP-128219

Permit Status: Permit Renewed

Active Permit: Y

Child Record Id: DEH2020-HCHEM-0254379

Trade Secret: N Hazardous Material Type: Pure

Last Updated: 2020-08-13T02:31:32.000

Chemical Name: DIESEL FUEL
Common Name: DIESEL FUEL
Case Number: 68476-34-6

Record ID: DEH2002-HUPFP-128219

Permit Status: Permit Renewed

Active Permit:

Child Record Id: DEH2020-HCHEM-0254380

Trade Secret: N Hazardous Material Type: Pure

Last Updated: 2020-08-13T02:31:32.000
Chemical Name: ACETYLENE GAS
Common Name: ACETYLENE GAS

Case Number: 74-86-2

Record ID: DEH2002-HUPFP-128219

Permit Status: Permit Renewed

Active Permit: Y

Child Record Id: DEH2020-HWAST-0224086

Trade Secret: N

Hazardous Material Type: Not reported

Last Updated: 2020-08-13T02:31:32.000
Chemical Name: Lubricating oils, used
Common Name: Used lubricating oils
Case Number: Not reported

Direction Distance Elevation

vation Site Database(s) EPA ID Number

### RINCON DEL DIABLO MWD (Continued)

Record ID:

DEH2002-HUPFP-128219

Permit Status: Permit Renewed

Active Permit: Y

Child Record Id: DEH2019-HCHEM-0222311

Trade Secret: N Hazardous Material Type: Pure

Last Updated: 2020-02-26T02:06:41.000

Chemical Name: DIESEL FUEL
Common Name: DIESEL FUEL
Case Number: 68476-34-6

Record ID: DEH2002-HUPFP-128219

Permit Status: Permit Renewed

Active Permit: Y

Child Record Id: DEH2019-HCHEM-0222310

Trade Secret: N Hazardous Material Type: Pure

Last Updated: 2020-02-26T02:06:41.000

Chemical Name: OXYGEN
Common Name: OXYGEN gas
Case Number: 7782-44-7

Record ID: DEH2002-HUPFP-128219

Permit Status: Permit Renewed

Active Permit:

Child Record Id: DEH2019-HCHEM-0222312

Trade Secret: N Hazardous Material Type: Pure

Last Updated: 2020-02-26T02:06:41.000
Chemical Name: ACETYLENE GAS
Common Name: ACETYLENE GAS

Case Number: 74-86-2

Record ID: DEH2002-HUPFP-128219

Permit Status: Permit Renewed

Active Permit: Y

Child Record Id: DEH2019-HWAST-0192041

Trade Secret: N

Hazardous Material Type: Not reported

Last Updated: 2020-02-26T02:06:41.000
Chemical Name: Lubricating oils, used
Common Name: Used lubricating oils
Case Number: Not reported

Record ID: DEH2002-HUPFP-128219

Permit Status: Permit Renewed

Active Permit: Y

Child Record Id: DEH2018-HCHEM-0193273

Trade Secret: N Hazardous Material Type: Pure

Last Updated: 2019-04-19T05:56:49.000

Chemical Name: OXYGEN
Common Name: OXYGEN
Case Number: 7782-44-7

Record ID: DEH2002-HUPFP-128219

Permit Status: Permit Renewed

**EDR ID Number** 

S100734078

Distance Elevation

ation Site Database(s) EPA ID Number

## RINCON DEL DIABLO MWD (Continued)

Active Permit:

Child Record Id: DEH2018-HCHEM-0193274

Trade Secret: N Hazardous Material Type: Pure

Last Updated: 2019-04-19T05:56:49.000

Chemical Name: DIESEL FUEL
Common Name: DIESEL FUEL
Case Number: 68476-34-6

Record ID: DEH2002-HUPFP-128219

Permit Status: Permit Renewed

Active Permit: Y

Child Record Id: DEH2018-HCHEM-0193275

Trade Secret: N Hazardous Material Type: Pure

Last Updated: 2019-04-19T05:56:49.000
Chemical Name: ACETYLENE GAS
Common Name: ACETYLENE GAS

Case Number: 74-86-2

Record ID: DEH2002-HUPFP-128219

Permit Status: Permit Renewed

Active Permit:

Child Record Id: DEH2018-HWAST-0167034

Trade Secret: N

Hazardous Material Type: Not reported

Last Updated: 2019-04-19T05:56:50.000
Chemical Name: Lubricating oils, used
Common Name: Used lubricating oils
Case Number: Not reported

Record ID: DEH2002-HUPFP-128219

Permit Status: Permit Renewed

Active Permit: Y

Child Record Id: DEH2017-HCHEM-0140285

Trade Secret: N Hazardous Material Type: Pure

Last Updated: 2018-07-06T02:32:36.000

Chemical Name: DIESEL FUEL
Common Name: DIESEL FUEL
Case Number: 68476-34-6

Record ID: DEH2002-HUPFP-128219

Permit Status: Permit Renewed

Active Permit: Y

Child Record Id: DEH2017-HCHEM-0140286

Trade Secret: N

Hazardous Material Type: Pure

Last Updated: 2018-07-06T02:32:36.000
Chemical Name: ACETYLENE GAS
Common Name: ACETYLENE GAS

Case Number: 74-86-2

Record ID: DEH2002-HUPFP-128219

Permit Status: Permit Renewed

Active Permit: Y

Child Record Id: DEH2016-HCHEM-0097025

**EDR ID Number** 

S100734078

Direction Distance Elevation

stance EDR ID Number evation Site Database(s) EPA ID Number

## RINCON DEL DIABLO MWD (Continued)

Trade Secret: N Hazardous Material Type: Pure

Last Updated: 2016-07-12T02:32:28.000

Chemical Name: OXYGEN
Common Name: OXYGEN
Case Number: 7782-44-7

Record ID: DEH2002-HUPFP-128219

Permit Status: Permit Renewed

Active Permit: Y

Child Record Id: DEH2016-HCHEM-0097026

Trade Secret: N Hazardous Material Type: Pure

Last Updated: 2016-07-12T02:32:28.000

Chemical Name: DIESEL FUEL
Common Name: DIESEL FUEL
Case Number: 68476-34-6

Record ID: DEH2002-HUPFP-128219

Permit Status: Permit Renewed

Active Permit: Y

Child Record Id: DEH2016-HCHEM-0097027

Trade Secret: N

Hazardous Material Type: Pure

Last Updated: 2016-07-12T02:32:28.000
Chemical Name: ACETYLENE GAS
Common Name: ACETYLENE GAS

Case Number: 74-86-2

Record ID: DEH2002-HUPFP-128219

Permit Status: Permit Renewed

Active Permit: Y

Child Record Id: DEH2016-HWAST-0079047

Trade Secret: N

Hazardous Material Type: Not reported

Last Updated: 2016-07-12T02:32:28.000
Chemical Name: Lubricating oils, used
Common Name: Used lubricating oils
Case Number: Not reported

Record ID: DEH2002-HUPFP-128219

Permit Status: Permit Renewed

Active Permit: Y

Child Record Id: DEH2017-HCHEM-0140284

Trade Secret: N

Hazardous Material Type: Pure

Last Updated: 2018-07-06T02:32:36.000

Chemical Name: OXYGEN
Common Name: OXYGEN
Case Number: 7782-44-7

Record ID: DEH2002-HUPFP-128219

Permit Status: Permit Renewed

Active Permit: Y

Child Record Id: DEH2017-HWAST-0118761

Trade Secret: N

Hazardous Material Type: Not reported

TC6348594.2s Page 33

S100734078

Direction Distance

Elevation Site Database(s) EPA ID Number

## RINCON DEL DIABLO MWD (Continued)

S100734078

**EDR ID Number** 

Last Updated: 2018-07-06T02:32:36.000
Chemical Name: Lubricating oils, used
Common Name: Used lubricating oils
Case Number: Not reported

Name: RINCON DEL DIABLO MWD

Address: 1920 N IRIS LN

City, State, Zip: ESCONDIDO, CA 92026

Permit Number: 128219 Business Type: 6HK52 EPA Id Number: CAL000042534 226-190-10-00 APN: Last HMMD Inspection: 01/18/2012 Facility Telephone: 760-745-5522 Permit Status: **OPEN** Permit Expiration: 07/31/2013 Date Last Updated: 11/02/2012

Facility Owner: RINCON DEL DIABLO
Facility Mailing Address: 1920 N IRIS LN
Facility Mailing City: ESCONDIDO

CA

Facility Mailing State: CA
Facility Mailing Zip: 92026-1318
UST Owner: Not reported
Handle Regulated Hazmat: Y

Own Or Operate UST: Not reported Subject To APSA: Not reported

Generate Haz Waste: Y

Treat Haz Waste: Not reported Generate Medical Waste: Not reported

Inventory Active Permits (not SQG Medical):

 Permit Number:
 128219

 Update Date:
 11/02/2012

 Case Number:
 74-86-2

Name: ACETYLENE GAS
Other Information: Not reported
Material Waste: Material

Hazardous Categories 1: PRESSURE RELEASE

Hazardous Categories 2: Not reported

 Permit Number:
 128219

 Update Date:
 11/02/2012

 Case Number:
 7440-31-1

Name: ARGON 75%, CARBON DIOXIDE 25%

Other Information: Not reported Material Waste: Material

Hazardous Categories 1: PRESSURE RELEASE

Hazardous Categories 2: Not reported

Permit Number: 128219 Update Date: 11/02/2012 Case Number: 68476-34-6 Name: **DIESEL FUEL** Other Information: Not reported Material Waste: Material Hazardous Categories 1: **FIRE CHRONIC** Hazardous Categories 2:

Direction Distance Elevation

Elevation Site Database(s) EPA ID Number

# RINCON DEL DIABLO MWD (Continued)

S100734078

**EDR ID Number** 

 Permit Number:
 128219

 Update Date:
 11/02/2012

 Case Number:
 8002-05-9

Name: OILS, LUBRICATING

Other Information:

Material Waste:

Hazardous Categories 1:

Hazardous Categories 2:

CHRONIC

Permit Number: 128219 Update Date: 11/02/2012 Case Number: 7782-44-7 Name: **OXYGEN** Other Information: Not reported Material Waste: Material **CHRONIC** Hazardous Categories 1: Hazardous Categories 2: Not reported

Permit Number: 128219
Update Date: 11/02/2012
Case Number: Not reported

Name: WASTE 221 WASTE OIL & MIXED OIL

Other Information: WASTE MOTOR OILS

Material Waste: Waste
Hazardous Categories 1: Not reported
Hazardous Categories 2: Not reported

Permit Number: 128219 Update Date: 11/02/2012 Case Number: Not reported

Name: WASTE 223 UNSPEC OIL CONTAINING WASTE

Other Information: WO ABSORBANT

Material Waste: Waste
Hazardous Categories 1: Not reported
Hazardous Categories 2: Not reported

Permit Number: 128219 Update Date: 11/02/2012 Case Number: Not reported

Name: WASTE 343 UNSPEC ORGANIC LIQUID MIXTURE

Other Information: DIESEL FUEL WASTE

Material Waste: Waste
Hazardous Categories 1: Not reported
Hazardous Categories 2: Not reported

Permit Number: 128219 Update Date: 11/02/2012 Case Number: Not reported

Name: WASTE 444 USED BATTERIES

Other Information:

Material Waste:

Hazardous Categories 1:

Hazardous Categories 2:

Not reported

Not reported

Permit Number: 128219
Update Date: 11/02/2012
Case Number: Not reported

Direction Distance

Elevation Site Database(s) EPA ID Number

## RINCON DEL DIABLO MWD (Continued)

S100734078

**EDR ID Number** 

Name: WASTE 888 USED OIL FILTERS

Other Information:

Material Waste:

Hazardous Categories 1:

Hazardous Categories 2:

Not reported

Not reported

Name: RINCON DEL DIABLO MWD

Address: 1920 N IRIS LN

City,State,Zip: ESCONDIDO, CA 92026

Permit Number: 128219 Business Type: 6HK52 EPA Id Number: CAL000042534 APN: 226-190-10-00 Last HMMD Inspection: 01/18/2012 Facility Telephone: 760-745-5522 Permit Status: **OPEN** Permit Expiration: 07/31/2013

Permit Expiration: 07/31/2013 Date Last Updated: 11/02/2012

Facility Owner: RINCON DEL DIABLO
Facility Mailing Address: 1920 N IRIS LN
Facility Mailing City: ESCONDIDO
Facility Mailing State: CA

Facility Mailing Zip: 92026-1318 UST Owner: Not reported

Handle Regulated Hazmat: Y

Own Or Operate UST: Not reported Subject To APSA: Not reported

Generate Haz Waste: Y

Treat Haz Waste: Not reported Generate Medical Waste: Not reported

Inventory Active Permits (not SQG Medical):
Permit Number: 128219

Update Date: 11/02/2012 Case Number: 74-86-2

Name: ACETYLENE GAS
Other Information: Not reported
Material Waste: Material

Hazardous Categories 1: PRESSURE RELEASE

Hazardous Categories 2: Not reported

 Permit Number:
 128219

 Update Date:
 11/02/2012

 Case Number:
 7440-31-1

Name: ARGON 75%, CARBON DIOXIDE 25%

Other Information: Not reported Material Waste: Material

Hazardous Categories 1: PRESSURE RELEASE

Hazardous Categories 2: Not reported

Permit Number: 128219
Update Date: 11/02/2012
Case Number: 68476-34-6
Name: DIESEL FUEL
Other Information: Not reported
Material Waste: Material
Hazardous Categories 1: FIRE

Direction Distance

Elevation Site Database(s) EPA ID Number

## RINCON DEL DIABLO MWD (Continued)

S100734078

**EDR ID Number** 

Hazardous Categories 2: CHRONIC

 Permit Number:
 128219

 Update Date:
 11/02/2012

 Case Number:
 8002-05-9

Name: OILS, LUBRICATING

Other Information:

Material Waste:

Hazardous Categories 1:
Hazardous Categories 2:

CHRONIC

Permit Number: 128219 Update Date: 11/02/2012 Case Number: 7782-44-7 Name: **OXYGEN** Other Information: Not reported Material Waste: Material Hazardous Categories 1: **CHRONIC** Hazardous Categories 2: Not reported

Permit Number: 128219 Update Date: 11/02/2012 Case Number: Not reported

Name: WASTE 221 WASTE OIL & MIXED OIL

Other Information: WASTE MOTOR OILS

Material Waste: Waste
Hazardous Categories 1: Not reported
Hazardous Categories 2: Not reported

Permit Number: 128219 Update Date: 11/02/2012 Case Number: Not reported

Name: WASTE 223 UNSPEC OIL CONTAINING WASTE

Other Information: WO ABSORBANT

Material Waste: Waste
Hazardous Categories 1: Not reported
Hazardous Categories 2: Not reported

Permit Number: 128219 Update Date: 11/02/2012 Case Number: Not reported

Name: WASTE 343 UNSPEC ORGANIC LIQUID MIXTURE

Other Information: DIESEL FUEL WASTE

Material Waste: Waste
Hazardous Categories 1: Not reported
Hazardous Categories 2: Not reported

Permit Number: 128219 Update Date: 11/02/2012 Case Number: Not reported

Name: WASTE 444 USED BATTERIES

Other Information:

Material Waste:

Hazardous Categories 1:

Hazardous Categories 2:

Not reported

Not reported

Permit Number: 128219

Direction Distance

Elevation Site Database(s) EPA ID Number

# RINCON DEL DIABLO MWD (Continued)

S100734078

**EDR ID Number** 

Update Date: 11/02/2012 Case Number: Not reported

Name: WASTE 888 USED OIL FILTERS

Other Information:

Material Waste:

Hazardous Categories 1:

Hazardous Categories 2:

Not reported

Not reported

CERS HAZ WASTE:

Name: RINCON DEL DIABLO MWD

Address: 1920 N IRIS LN
City,State,Zip: ESCONDIDO, CA 92026

Site ID: 61674 CERS ID: 10368946

CERS Description: Hazardous Waste Generator

CERS:

Name: RINCON DEL DIABLO MWD

Address: 1920 N IRIS LN

City,State,Zip: ESCONDIDO, CA 92026

Site ID: 61674 CERS ID: 10368946

CERS Description: Chemical Storage Facilities

Violations:

Site ID: 61674

Site Name: RINCON DEL DIABLO MWD

Violation Date: 03-25-2015

Citation: HSC 6.95 25508(a)(1) - California Health and Safety Code, Chapter

6.95, Section(s) 25508(a)(1)

Violation Description: Failure to establish and electronically submit an adequate training

program in safety procedures in the event of a release or threatened

release of a hazardous material.

Violation Notes: Returned to compliance on 03/26/2015.
Violation Division: San Diego County Department of Env Health

Violation Program: HMRRP
Violation Source: CERS

Site ID: 61674

Site Name: RINCON DEL DIABLO MWD

Violation Date: 05-03-2017

Citation: HSC 6.95 25505(a)(4) - California Health and Safety Code, Chapter

6.95, Section(s) 25505(a)(4)

Violation Description: Failure to provide initial and annual training to all employees in

safety procedures in the event of a release or threatened release of a hazardous material or failure to document and maintain training

records for a minimum of three years.

Returned to compliance on 05/04/2012

Violation Notes: Returned to compliance on 05/04/2017.
Violation Division: San Diego County Department of Env Health

Violation Program: HMRRP Violation Source: CERS

Evaluation:

Eval General Type: Compliance Evaluation Inspection

Eval Date: 03-25-2015

Direction Distance

Elevation Site Database(s) EPA ID Number

## RINCON DEL DIABLO MWD (Continued)

S100734078

**EDR ID Number** 

Violations Found: No

Eval Type: Routine done by local agency

Eval Notes: Inspector: Kieu Bridget Inspection ID:4092562
Eval Division: San Diego County Department of Env Health

Eval Program: HW
Eval Source: CERS

Eval General Type: Compliance Evaluation Inspection

Eval Date: 03-25-2015 Violations Found: Yes

Eval Type: Routine done by local agency

Eval Notes: Inspector: Kieu Bridget Inspection ID:4092562
Eval Division: San Diego County Department of Env Health

Eval Program: HMRRP Eval Source: CERS

Eval General Type: Compliance Evaluation Inspection

Eval Date: 05-03-2017

Violations Found: No

Eval Type: Routine done by local agency

Eval Notes: Inspector: Walsh Todd Inspection ID:5647045
Eval Division: San Diego County Department of Env Health

Eval Program: HW
Eval Source: CERS

Eval General Type: Compliance Evaluation Inspection

Eval Date: 05-03-2017

Violations Found: Yes

Eval Type: Routine done by local agency

Eval Notes: Inspector: Walsh Todd Inspection ID:5647045
Eval Division: San Diego County Department of Env Health

Eval Program: HMRRP Eval Source: CERS

Eval General Type: Compliance Evaluation Inspection

Eval Date: 06-04-2019

Violations Found: No

Eval Type: Routine done by local agency

Eval Notes: Inspector: Walsh Todd Inspection ID:6165753
Eval Division: San Diego County Department of Env Health

Eval Program: HMRRP Eval Source: CERS

Eval General Type: Compliance Evaluation Inspection

Eval Date: 06-04-2019

Violations Found: No

Eval Type: Routine done by local agency

Eval Notes: Inspector: Walsh Todd Inspection ID:6165753
Eval Division: San Diego County Department of Env Health

Eval Program: HW
Eval Source: CERS

Coordinates:

Site ID: 61674

Facility Name: RINCON DEL DIABLO MWD

Env Int Type Code: HWG Program ID: 10368946

Direction Distance

Elevation Site Database(s) EPA ID Number

## RINCON DEL DIABLO MWD (Continued)

S100734078

**EDR ID Number** 

Coord Name: Not reported

Ref Point Type Desc: Center of a facility or station.

Latitude: 33.152820 Longitude: -117.095310

Affiliation:

Affiliation Type Desc:
Entity Name:
Entity Title:
Affiliation Address:
Affiliation City:
Affiliation State:
Affiliation Country:

Environmental Contact
STEVE PLYLER
Not reported
1920 N. IRIS LANE
ESCONDIDO
CA
Affiliation Country:
Not reported

Affiliation Country: Not reported
Affiliation Zip: 92026
Affiliation Phone: Not reported

Affiliation Type Desc: Facility Mailing Address
Entity Name: Mailing Address
Entity Title: Not reported
Affiliation Address: 1920 N IRIS LN
Affiliation City: ESCONDIDO

Affiliation State: CA

Affiliation Country: Not reported
Affiliation Zip: 92026-1318
Affiliation Phone: Not reported

Affiliation Type Desc: Parent Corporation
Entity Name: Rincon Del Diablo MWD

Entity Title: Not reported
Affiliation Address: Not reported
Affiliation City: Not reported
Affiliation State: Not reported
Affiliation Country: Not reported
Affiliation Zip: Not reported
Affiliation Phone: Not reported

Affiliation Type Desc: CUPA District

Entity Name: San Diego County Env Health

Entity Title: Not reported
Affiliation Address: PO Box 129261
Affiliation City: San Diego
Affiliation State: CA

Affiliation Country: Not reported
Affiliation Zip: 92112-9261
Affiliation Phone: (858) 505-6880

Affiliation Type Desc: Legal Owner

Entity Name: RINCON DEL DIABLO MUNICIPAL WAT

Entity Title: Not reported
Affiliation Address: 1920 N. IRIS LANE
Affiliation City: ESCONDIDO

Affiliation State: CA

Affiliation Country: United States
Affiliation Zip: 00000

Affiliation Phone: (760) 745-5522

Affiliation Type Desc: Operator

Direction Distance

**EDR ID Number** Elevation Site Database(s) **EPA ID Number** 

RINCON DEL DIABLO MWD (Continued)

S100734078

CAL000042534

**Entity Name:** RINCON DEL DIABLO

Entity Title: Not reported Affiliation Address: Not reported Affiliation City: Not reported Affiliation State: Not reported Affiliation Country: Not reported Affiliation Zip: Not reported Affiliation Phone: (760) 533-0558

Affiliation Type Desc: **Property Owner** 

RINCON DEL DIABLO MUNICIPAL WAT **Entity Name:** 

Entity Title: Not reported Affiliation Address: 1920 N. IRIS LANE Affiliation City: **ESCONDIDO** 

Affiliation State:

**United States** Affiliation Country: Affiliation Zip: 00000

(760) 745-5522 Affiliation Phone:

RINCON DEL DIABLO MUNI WATER RCRA NonGen / NLR 1024788178

South 1920 N IRIS LN 1/8-1/4 ESCONDIDO, CA 92027

0.133 mi.

D11

703 ft. Site 2 of 2 in cluster D

Relative: RCRA NonGen / NLR:

Lower Date Form Received by Agency: 1991-01-08 00:00:00.0

RINCON DEL DIABLO MUNI WATER Handler Name: Actual:

Handler Address: 1920 N IRIS LN 705 ft.

Handler City, State, Zip: ESCONDIDO, CA 92027-0000

EPA ID: CAL000042534 Contact Name: CLINT R. BAZE, Contact Address: 1920 N IRIS LANE Contact City, State, Zip: ESCONDIDO, CA 92026

Contact Telephone: 760-745-5522 Contact Fax: 760-745-4235

Contact Email: CBAZE@RINCONWATER.ORG

Contact Title: Not reported EPA Region:

Land Type: Not reported

Federal Waste Generator Description: Not a generator, verified

Non-Notifier: Not reported Biennial Report Cycle: Not reported Accessibility: Not reported Active Site Indicator: Handler Activities State District Owner: Not reported Not reported State District: Mailing Address: 1920 N IRIS LN

Mailing City, State, Zip: ESCONDIDO, CA 92026-0000 Owner Name: RINCON DEL DIABLO WTR

Owner Type: Other

CLINT R. BAZE, Operator Name:

Operator Type: Other Short-Term Generator Activity: No Importer Activity: No Mixed Waste Generator: No Transporter Activity: No

MAP FINDINGS Map ID Direction

Distance

**EDR ID Number** Elevation Site **EPA ID Number** Database(s)

## RINCON DEL DIABLO MUNI WATER (Continued)

1024788178

Transfer Facility Activity: No Recycler Activity with Storage: No Small Quantity On-Site Burner Exemption: No Smelting Melting and Refining Furnace Exemption: No **Underground Injection Control:** No Off-Site Waste Receipt: No Universal Waste Indicator: Yes Universal Waste Destination Facility: Yes Federal Universal Waste: No

Active Site Fed-Reg Treatment Storage and Disposal Facility: Not reported Active Site Converter Treatment storage and Disposal Facility: Not reported Active Site State-Reg Treatment Storage and Disposal Facility: Not reported

Active Site State-Reg Handler:

Federal Facility Indicator: Not reported

Hazardous Secondary Material Indicator: Sub-Part K Indicator: Not reported

Commercial TSD Indicator: No

Treatment Storage and Disposal Type: Not reported 2018 GPRA Permit Baseline: Not on the Baseline 2018 GPRA Renewals Baseline: Not on the Baseline Permit Renewals Workload Universe: Not reported

Permit Workload Universe: Not reported Permit Progress Universe: Not reported Post-Closure Workload Universe: Not reported Closure Workload Universe: Not reported 202 GPRA Corrective Action Baseline: No

Corrective Action Workload Universe: No Subject to Corrective Action Universe: No Non-TSDFs Where RCRA CA has Been Imposed Universe: No TSDFs Potentially Subject to CA Under 3004 (u)/(v) Universe: No TSDFs Only Subject to CA under Discretionary Auth Universe: No

Corrective Action Priority Ranking: No NCAPS ranking

**Environmental Control Indicator:** No Institutional Control Indicator: No Human Exposure Controls Indicator: N/A Groundwater Controls Indicator: N/A

Operating TSDF Universe: Not reported Full Enforcement Universe: Not reported

Significant Non-Complier Universe: No Unaddressed Significant Non-Complier Universe: No Addressed Significant Non-Complier Universe: No Significant Non-Complier With a Compliance Schedule Universe: No

Financial Assurance Required: Not reported

2018-09-05 15:41:32.0 Handler Date of Last Change:

Recognized Trader-Importer: No Recognized Trader-Exporter: No Importer of Spent Lead Acid Batteries: No Exporter of Spent Lead Acid Batteries: No Recycler Activity Without Storage: No Manifest Broker: Nο Sub-Part P Indicator: No

Handler - Owner Operator:

Owner/Operator Indicator: Owner

Owner/Operator Name: RINCON DEL DIABLO WTR

Legal Status: Other

Direction Distance

Elevation Site Database(s) EPA ID Number

## RINCON DEL DIABLO MUNI WATER (Continued)

1024788178

**EDR ID Number** 

Date Became Current:

Date Ended Current:

Owner/Operator Address:

Not reported

1920 N IRIS LN

Owner/Operator City, State, Zip: ESCONDIDO, CA 92026-0000

Owner/Operator Telephone: 760-745-5522
Owner/Operator Telephone Ext: Not reported
Owner/Operator Fax: Not reported
Owner/Operator Email: Not reported

Owner/Operator Indicator: Operator Owner/Operator Name: CLINT R. BAZE,

Legal Status:OtherDate Became Current:Not reportedDate Ended Current:Not reportedOwner/Operator Address:1920 N IRIS LANEOwner/Operator City, State, Zip:ESCONDIDO, CA 92026

Owner/Operator Telephone: 760-745-5522
Owner/Operator Telephone Ext: Not reported
Owner/Operator Fax: Not reported
Owner/Operator Email: Not reported

Historic Generators:

Receive Date: 1991-01-08 00:00:00.0

Handler Name: RINCON DEL DIABLO MUNI WATER

Federal Waste Generator Description: Not a generator, verified

State District Owner: Not reported

Large Quantity Handler of Universal Waste: No Recognized Trader Importer: No Recognized Trader Exporter: No Spent Lead Acid Battery Importer: No Spent Lead Acid Battery Exporter: No Current Record: Yes

Non Storage Recycler Activity: Not reported Electronic Manifest Broker: Not reported

List of NAICS Codes and Descriptions:

NAICS Code: 56299

NAICS Description: ALL OTHER WASTE MANAGEMENT SERVICES

Facility Has Received Notices of Violations:

Violations: No Violations Found

**Evaluation Action Summary:** 

Evaluations: No Evaluations Found

Direction Distance

Elevation Site **EPA ID Number** Database(s)

**B12 BRONNEY SAMONTY** RCRA NonGen / NLR 1026469475 **379 ROUNDTREE GLEN** 

CAC003074951

**EDR ID Number** 

NW 1/8-1/4 ESCONDIDO, CA 92026

0.134 mi.

705 ft. Site 3 of 4 in cluster B

Relative: RCRA NonGen / NLR:

Higher Date Form Received by Agency: 2020-07-15 00:00:00.0

Handler Name: **BRONNEY SAMONTY** Actual:

Handler Address: 760 ft. Handler City, State, Zip:

ESCONDIDO, CA 92026 EPA ID: CAC003074951 **BRONNEY SAMONTY** Contact Name: Contact Address: 379 ROUNDTREE GLEN Contact City, State, Zip: ESCONDIDO, CA 92026

Contact Telephone: 760-705-0210 Contact Fax: Not reported

Contact Email: VANESSAPIZARRO@ALLIANCE-ENVIRO.COM

No

379 ROUNDTREE GLEN

Contact Title: Not reported EPA Region: 09

Land Type: Not reported

Federal Waste Generator Description: Not a generator, verified

Non-Notifier: Not reported Biennial Report Cycle: Not reported Accessibility: Not reported Active Site Indicator: Not reported State District Owner: Not reported State District: Not reported

Mailing Address: 379 ROUNDTREE GLEN Mailing City, State, Zip: ESCONDIDO, CA 92026 Owner Name: **BRONNEY SAMONTY** 

Owner Type: Other

Operator Name: **BRONNEY SAMONTY** 

Operator Type: Other Short-Term Generator Activity: No Importer Activity: No Mixed Waste Generator: No Transporter Activity: No Transfer Facility Activity: No Recycler Activity with Storage: No Small Quantity On-Site Burner Exemption: No Smelting Melting and Refining Furnace Exemption: No **Underground Injection Control:** No Off-Site Waste Receipt: No Universal Waste Indicator: No

Federal Universal Waste: No Active Site Fed-Reg Treatment Storage and Disposal Facility: Not reported Active Site Converter Treatment storage and Disposal Facility: Not reported Active Site State-Reg Treatment Storage and Disposal Facility: Not reported

Active Site State-Reg Handler:

Universal Waste Destination Facility:

Federal Facility Indicator: Not reported

Hazardous Secondary Material Indicator: Ν

Sub-Part K Indicator: Not reported

Commercial TSD Indicator: No

Treatment Storage and Disposal Type: Not reported 2018 GPRA Permit Baseline: Not on the Baseline 2018 GPRA Renewals Baseline: Not on the Baseline Permit Renewals Workload Universe: Not reported

Distance Elevation Site EDR ID Number

Database(s) EPA ID Number

**BRONNEY SAMONTY (Continued)** 

1026469475

Permit Workload Universe:

Permit Progress Universe:

Post-Closure Workload Universe:

Closure Workload Universe:

Not reported
Not reported
Not reported

202 GPRA Corrective Action Baseline:

Corrective Action Workload Universe:

Subject to Corrective Action Universe:

No
Non-TSDFs Where RCRA CA has Been Imposed Universe:

TSDFs Potentially Subject to CA Under 3004 (u)/(v) Universe:

No
TSDFs Only Subject to CA under Discretionary Auth Universe:

No

Corrective Action Priority Ranking: No NCAPS ranking

Environmental Control Indicator:

Institutional Control Indicator:

Human Exposure Controls Indicator:

N/A

Groundwater Controls Indicator:

N/A

Operating TSDF Universe:

Full Enforcement Universe:

Not reported

Not reported

Significant Non-Complier Universe: No Unaddressed Significant Non-Complier Universe: No Addressed Significant Non-Complier Universe: No Significant Non-Complier With a Compliance Schedule Universe: No

Financial Assurance Required: Not reported

Handler Date of Last Change: 2020-08-14 15:09:08.0

Recognized Trader-Importer:

Recognized Trader-Exporter:

Importer of Spent Lead Acid Batteries:

Exporter of Spent Lead Acid Batteries:

No
Recycler Activity Without Storage:

No
Manifest Broker:

Sub-Part P Indicator:

No

Handler - Owner Operator:

Owner/Operator Indicator: Operator

Owner/Operator Name: BRONNEY SAMONTY

Legal Status: Other

Date Became Current:

Date Ended Current:

Not reported

Not reported

Owner/Operator Address: 379 ROUNDTREE GLEN
Owner/Operator City,State,Zip: ESCONDIDO, CA 92026

Owner/Operator Telephone: 760-705-0210
Owner/Operator Telephone Ext: Not reported
Owner/Operator Fax: Not reported
Owner/Operator Email: Not reported

Owner/Operator Indicator: Owner

Owner/Operator Name: BRONNEY SAMONTY

Legal Status:OtherDate Became Current:Not reportedDate Ended Current:Not reported

Owner/Operator Address: 379 ROUNDTREE GLEN Owner/Operator City, State, Zip: ESCONDIDO, CA 92026

Owner/Operator Telephone: 760-705-0210
Owner/Operator Telephone Ext: Not reported
Owner/Operator Fax: Not reported
Owner/Operator Email: Not reported

MAP FINDINGS Map ID Direction

Distance

**EDR ID Number** Elevation Site Database(s) **EPA ID Number** 

**BRONNEY SAMONTY (Continued)** 

1026469475

Historic Generators:

2020-07-15 00:00:00.0 Receive Date:

**BRONNEY SAMONTY** Handler Name:

Not a generator, verified Federal Waste Generator Description:

State District Owner: Not reported

Large Quantity Handler of Universal Waste: No Recognized Trader Importer: No Recognized Trader Exporter: No Spent Lead Acid Battery Importer: No Spent Lead Acid Battery Exporter: No Current Record: Yes

Non Storage Recycler Activity: Not reported Electronic Manifest Broker: Not reported

List of NAICS Codes and Descriptions:

NAICS Code: 56299

NAICS Description: ALL OTHER WASTE MANAGEMENT SERVICES

Facility Has Received Notices of Violations:

No Violations Found Violations:

**Evaluation Action Summary:** 

**Evaluations:** No Evaluations Found

**JEFF BROOKS** 1026470907 B13 RCRA NonGen / NLR NNW **380 ROUNDTREE GLEN** CAC003076466

1/8-1/4 ESCONDIDO, CA 92026

0.139 mi.

734 ft. Site 4 of 4 in cluster B

Relative: RCRA NonGen / NLR:

Higher 2020-07-27 00:00:00.0 Date Form Received by Agency:

Handler Name: JEFF BROOKS Actual:

762 ft. Handler Address: 380 ROUNDTREE GLEN ESCONDIDO, CA 92026 Handler City, State, Zip:

EPA ID: CAC003076466 JEFF BROOKS Contact Name:

Contact Address: 380 ROUNDTREE GLEN Contact City, State, Zip: ESCONDIDO, CA 92026 Contact Telephone: 415-722-5640

Contact Fax: Not reported VANESSAPIZARRO@ALLIANCE-ENVIRO.COM Contact Email:

Not reported

Contact Title:

EPA Region: 09

Not reported Land Type:

Federal Waste Generator Description: Not a generator, verified

Not reported Non-Notifier: Biennial Report Cycle: Not reported Accessibility: Not reported Active Site Indicator: Not reported State District Owner: Not reported State District: Not reported

380 ROUNDTREE GLEN Mailing Address: ESCONDIDO, CA 92026 Mailing City, State, Zip:

Owner Name: JEFF BROOKS

Distance Elevation Site EDR ID Number

Database(s) EPA ID Number

JEFF BROOKS (Continued) 1026470907

Owner Type: Other

Operator Name: JEFF BROOKS

Operator Type: Other
Short-Term Generator Activity: No
Importer Activity: No
Mixed Waste Generator: No
Transporter Activity: No
Transfer Facility Activity: No
Recycler Activity with Storage: No

Recycler Activity with Storage:

Small Quantity On-Site Burner Exemption:

No
Smelting Melting and Refining Furnace Exemption:

Underground Injection Control:

No
Off-Site Waste Receipt:

Universal Waste Indicator:

Universal Waste Destination Facility:

No
Federal Universal Waste:

No

Active Site Fed-Reg Treatment Storage and Disposal Facility:
Active Site Converter Treatment storage and Disposal Facility:
Active Site State-Reg Treatment Storage and Disposal Facility:
Not reported
Not reported

Active Site State-Reg Handler: ---

Federal Facility Indicator: Not reported

Hazardous Secondary Material Indicator: N

Sub-Part K Indicator: Not reported

Commercial TSD Indicator: No

Treatment Storage and Disposal Type:

2018 GPRA Permit Baseline:

2018 GPRA Renewals Baseline:

Permit Renewals Workload Universe:

Not reported

Not reported

Permit Workload Universe:

Permit Progress Universe:

Post-Closure Workload Universe:

Closure Workload Universe:

Not reported
Not reported
Not reported
Not reported
Not reported
Not reported

Corrective Action Workload Universe:

Subject to Corrective Action Universe:

No
Non-TSDFs Where RCRA CA has Been Imposed Universe:

No
TSDFs Potentially Subject to CA Under 3004 (u)/(v) Universe:

No
TSDFs Only Subject to CA under Discretionary Auth Universe:

No

Corrective Action Priority Ranking:

No NCAPS ranking

Environmental Control Indicator: No
Institutional Control Indicator: No
Human Exposure Controls Indicator: N/A
Groundwater Controls Indicator: N/A

Operating TSDF Universe:

Full Enforcement Universe:

Not reported
Not reported

Significant Non-Complier Universe: No Unaddressed Significant Non-Complier Universe: No Addressed Significant Non-Complier Universe: No Significant Non-Complier With a Compliance Schedule Universe: No

Financial Assurance Required: Not reported

Handler Date of Last Change: 2020-08-14 15:09:37.0

Recognized Trader-Importer:

Recognized Trader-Exporter:

No
Importer of Spent Lead Acid Batteries:

No
Exporter of Spent Lead Acid Batteries:

No
Recycler Activity Without Storage:

No
Manifest Broker:

No

Direction Distance Elevation

ce EDR ID Number on Site Database(s) EPA ID Number

JEFF BROOKS (Continued) 1026470907

Sub-Part P Indicator: No

Handler - Owner Operator:

Owner/Operator Indicator: Owner

Owner/Operator Name: JEFF BROOKS

Legal Status: Other
Date Became Current: Not reported
Date Ended Current: Not reported

Owner/Operator Address: 380 ROUNDTREE GLEN
Owner/Operator City, State, Zip: ESCONDIDO, CA 92026

Owner/Operator Telephone: 415-722-5640
Owner/Operator Telephone Ext: Not reported
Owner/Operator Fax: Not reported
Owner/Operator Email: Not reported

Owner/Operator Indicator: Operator
Owner/Operator Name: JEFF BROOKS

Legal Status: Other
Date Became Current: Not reported
Date Ended Current: Not reported

Owner/Operator Address: 380 ROUNDTREE GLEN Owner/Operator City, State, Zip: ESCONDIDO, CA 92026

Owner/Operator Telephone: 415-722-5640
Owner/Operator Telephone Ext: Not reported
Owner/Operator Fax: Not reported
Owner/Operator Email: Not reported

Historic Generators:

Receive Date: 2020-07-27 00:00:00.0

Handler Name: JEFF BROOKS

Federal Waste Generator Description: Not a generator, verified

State District Owner: Not reported

Large Quantity Handler of Universal Waste: No Recognized Trader Importer: No Recognized Trader Exporter: No Spent Lead Acid Battery Importer: No Spent Lead Acid Battery Exporter: No Current Record: Yes

Non Storage Recycler Activity:

Electronic Manifest Broker:

Not reported

Not reported

List of NAICS Codes and Descriptions:

NAICS Code: 56299

NAICS Description: ALL OTHER WASTE MANAGEMENT SERVICES

Facility Has Received Notices of Violations:

Violations: No Violations Found

**Evaluation Action Summary:** 

Evaluations: No Evaluations Found

Direction Distance

**EDR ID Number** Elevation Site **EPA ID Number** Database(s)

14 **LINDA WISMA** RCRA NonGen / NLR 1026465450 NNW 232 CRESTVIEW GLEN CAC003070690

1/8-1/4 ESCONDIDO, CA 92026

0.140 mi. 737 ft.

Relative: RCRA NonGen / NLR:

Higher Date Form Received by Agency: 2020-06-12 00:00:00.0

LINDA WISMA Handler Name: Actual:

Handler Address: 232 CRESTVIEW GLEN 728 ft. ESCONDIDO, CA 92026 Handler City, State, Zip:

EPA ID: CAC003070690 LINDA WISMA Contact Name:

Contact Address: 232 CRESTVIEW GLEN Contact City, State, Zip: ESCONDIDO, CA 92026

Contact Telephone: 760-484-2008 Contact Fax: Not reported

Contact Email: CUSTOMERSERVICE@EFRENVIRO.COM

Contact Title: Not reported EPA Region: 09

Land Type: Not reported

Federal Waste Generator Description: Not a generator, verified

Non-Notifier: Not reported Biennial Report Cycle: Not reported Accessibility: Not reported Active Site Indicator: Not reported Not reported State District Owner: State District: Not reported

Mailing Address: 232 CRESTVIEW GLEN Mailing City, State, Zip: ESCONDIDO, CA 92026

Owner Name: LINDA WISMA

Owner Type: Other

Operator Name: LINDA WISMA

Operator Type: Other Short-Term Generator Activity: No Importer Activity: No Mixed Waste Generator: No Transporter Activity: No Transfer Facility Activity: No Recycler Activity with Storage: No Small Quantity On-Site Burner Exemption: No Smelting Melting and Refining Furnace Exemption: No **Underground Injection Control:** No Off-Site Waste Receipt: No Universal Waste Indicator: No Universal Waste Destination Facility: No

Federal Universal Waste: No Active Site Fed-Reg Treatment Storage and Disposal Facility: Not reported Active Site Converter Treatment storage and Disposal Facility: Not reported Active Site State-Reg Treatment Storage and Disposal Facility: Not reported

Active Site State-Reg Handler: Federal Facility Indicator:

Not reported Ν

Hazardous Secondary Material Indicator:

Sub-Part K Indicator: Not reported

Commercial TSD Indicator: No

Treatment Storage and Disposal Type: Not reported 2018 GPRA Permit Baseline: Not on the Baseline 2018 GPRA Renewals Baseline: Not on the Baseline Permit Renewals Workload Universe: Not reported

Distance Elevation Site

Site Database(s) EPA ID Number

LINDA WISMA (Continued) 1026465450

Permit Workload Universe:

Permit Progress Universe:

Post-Closure Workload Universe:

Closure Workload Universe:

Not reported
Not reported
Not reported

202 GPRA Corrective Action Baseline:

Corrective Action Workload Universe:

No Subject to Corrective Action Universe:

No Non-TSDFs Where RCRA CA has Been Imposed Universe:

TSDFs Potentially Subject to CA Under 3004 (u)/(v) Universe:

No TSDFs Only Subject to CA under Discretionary Auth Universe:

No

Corrective Action Priority Ranking: No NCAPS ranking

Environmental Control Indicator:

Institutional Control Indicator:

Human Exposure Controls Indicator:

N/A

Groundwater Controls Indicator:

N/A

N/A

Operating TSDF Universe:

Full Enforcement Universe:

Not reported

Not reported

Significant Non-Complier Universe: No Unaddressed Significant Non-Complier Universe: No Addressed Significant Non-Complier Universe: No Significant Non-Complier With a Compliance Schedule Universe: No

Financial Assurance Required: Not reported

Handler Date of Last Change: 2020-07-10 18:44:05.0

Recognized Trader-Importer:

Recognized Trader-Exporter:

No
Importer of Spent Lead Acid Batteries:

No
Exporter of Spent Lead Acid Batteries:

No
Recycler Activity Without Storage:

No
Manifest Broker:

No
Sub-Part P Indicator:

No

Handler - Owner Operator:

Owner/Operator Indicator:
Owner/Operator Name:
Legal Status:
Operator
LINDA WISMA
Other

Date Became Current:

Date Ended Current:

Not reported

Not reported

Owner/Operator Address: 232 CRESTVIEW GLEN Owner/Operator City,State,Zip: ESCONDIDO, CA 92026

Owner/Operator Telephone: 760-484-2008
Owner/Operator Telephone Ext: Not reported
Owner/Operator Fax: Not reported
Owner/Operator Email: Not reported

Owner/Operator Indicator:
Owner/Operator Name:
LINDA WISMA
Legal Status:
Other
Date Became Current:
Not reported
Date Ended Current:
Not reported

Owner/Operator Address: 232 CRESTVIEW GLEN Owner/Operator City, State, Zip: ESCONDIDO, CA 92026

Owner/Operator Telephone: 760-484-2008
Owner/Operator Telephone Ext: Not reported
Owner/Operator Fax: Not reported
Owner/Operator Email: Not reported

**EDR ID Number** 

MAP FINDINGS Map ID

Direction Distance

**EDR ID Number** Elevation Site Database(s) **EPA ID Number** 

LINDA WISMA (Continued) 1026465450

Historic Generators:

2020-06-12 00:00:00.0 Receive Date:

Handler Name: LINDA WISMA

Not a generator, verified Federal Waste Generator Description:

State District Owner: Not reported

Large Quantity Handler of Universal Waste: No Recognized Trader Importer: No Recognized Trader Exporter: No Spent Lead Acid Battery Importer: No Spent Lead Acid Battery Exporter: No Current Record: Yes

Non Storage Recycler Activity: Not reported Electronic Manifest Broker: Not reported

List of NAICS Codes and Descriptions:

NAICS Code: 56299

NAICS Description: ALL OTHER WASTE MANAGEMENT SERVICES

Facility Has Received Notices of Violations:

No Violations Found Violations:

**Evaluation Action Summary:** 

Evaluations: No Evaluations Found

C15 **ULDA SANTANA** RCRA NonGen / NLR 1026468071 WNW 2132 WOODGLEN PLACE CAC003073466

1/8-1/4 ESCONDIDO, CA 92026

0.156 mi.

824 ft. Site 2 of 2 in cluster C Relative: RCRA NonGen / NLR:

Higher Date Form Received by Agency: 2020-07-06 00:00:00.0

Handler Name: **ULDA SANTANA** Actual:

757 ft. Handler Address: 2132 WOODGLEN PLACE ESCONDIDO, CA 92026 Handler City, State, Zip: EPA ID: CAC003073466 **ULDA SANTANA** Contact Name:

Contact Address: 2132 WOODGLEN PLACE Contact City, State, Zip: ESCONDIDO, CA 92026

Contact Telephone: 760-805-2348 Contact Fax: Not reported

Contact Email: VANESSAPIZARRO@ALLIANCE-ENVIRO.COM

Contact Title: Not reported

EPA Region: 09

Not reported Land Type:

Federal Waste Generator Description: Not a generator, verified

Not reported Non-Notifier: Biennial Report Cycle: Not reported Accessibility: Not reported Active Site Indicator: Not reported State District Owner: Not reported State District: Not reported

2132 WOODGLEN PLACE Mailing Address: ESCONDIDO, CA 92026 Mailing City, State, Zip: Owner Name: **ULDA SANTANA** 

Map ID MAP FINDINGS
Direction

Distance Elevation Site EDR ID Number

Database(s) EPA ID Number

ULDA SANTANA (Continued) 1026468071

Owner Type: Other

Operator Name: ULDA SANTANA

Operator Type: Other Short-Term Generator Activity: No Importer Activity: No Mixed Waste Generator: No Transporter Activity: No Transfer Facility Activity: Nο Recycler Activity with Storage: No Small Quantity On-Site Burner Exemption: No Smelting Melting and Refining Furnace Exemption: Nο **Underground Injection Control:** No

Off-Site Waste Receipt: No
Universal Waste Indicator: No
Universal Waste Destination Facility: No

Federal Universal Waste: No

Active Site Fed-Reg Treatment Storage and Disposal Facility:
Active Site Converter Treatment storage and Disposal Facility:
Active Site State-Reg Treatment Storage and Disposal Facility:
Not reported
Not reported

Active Site State-Reg Handler: ---

Federal Facility Indicator: Not reported

Hazardous Secondary Material Indicator: N

Sub-Part K Indicator: Not reported

Commercial TSD Indicator: No

Treatment Storage and Disposal Type:

2018 GPRA Permit Baseline:

2018 GPRA Renewals Baseline:

Permit Renewals Workload Universe:

Not reported

Not reported

Permit Verlewals Workload Universe:

Permit Workload Universe:

Permit Progress Universe:

Post-Closure Workload Universe:

Closure Workload Universe:

Not reported

Not reported

Not reported

Not reported

202 GPRA Corrective Action Baseline:

Corrective Action Workload Universe:

Subject to Corrective Action Universe:

No
Non-TSDFs Where RCRA CA has Been Imposed Universe:

No
TSDFs Potentially Subject to CA Under 3004 (u)/(v) Universe:

No
TSDFs Only Subject to CA under Discretionary Auth Universe:

No

Corrective Action Priority Ranking:

No NCAPS ranking

Environmental Control Indicator: No
Institutional Control Indicator: No
Human Exposure Controls Indicator: N/A
Groundwater Controls Indicator: N/A

Operating TSDF Universe: Not reported Full Enforcement Universe: Not reported

Significant Non-Complier Universe: No Unaddressed Significant Non-Complier Universe: No Addressed Significant Non-Complier Universe: No Significant Non-Complier With a Compliance Schedule Universe: No

Financial Assurance Required: Not reported

Handler Date of Last Change: 2020-07-10 18:45:05.0

Recognized Trader-Importer:

Recognized Trader-Exporter:

No
Importer of Spent Lead Acid Batteries:

No
Exporter of Spent Lead Acid Batteries:

No
Recycler Activity Without Storage:

No
Manifest Broker:

No

Direction Distance Elevation

ion Site Database(s) EPA ID Number

ULDA SANTANA (Continued) 1026468071

No

Sub-Part P Indicator:

Handler - Owner Operator:

Owner/Operator Indicator: Owner

Owner/Operator Name: ULDA SANTANA

Legal Status:OtherDate Became Current:Not reportedDate Ended Current:Not reported

Owner/Operator Address: 2132 WOODGLEN PLACE Owner/Operator City,State,Zip: ESCONDIDO, CA 92026

Owner/Operator Telephone: 760-805-2348
Owner/Operator Telephone Ext: Not reported
Owner/Operator Fax: Not reported
Owner/Operator Email: Not reported

Owner/Operator Indicator: Operator

Owner/Operator Name: ULDA SANTANA

Legal Status:OtherDate Became Current:Not reportedDate Ended Current:Not reported

Owner/Operator Address: 2132 WOODGLEN PLACE Owner/Operator City, State, Zip: ESCONDIDO, CA 92026

Owner/Operator Telephone: 760-805-2348
Owner/Operator Telephone Ext: Not reported
Owner/Operator Fax: Not reported
Owner/Operator Email: Not reported

Historic Generators:

Receive Date: 2020-07-06 00:00:00.0

Handler Name: ULDA SANTANA

Federal Waste Generator Description: Not a generator, verified

State District Owner: Not reported

Large Quantity Handler of Universal Waste:

Recognized Trader Importer:

No
Recognized Trader Exporter:

No
Spent Lead Acid Battery Importer:

No
Spent Lead Acid Battery Exporter:

No
Current Record:

Yes

Non Storage Recycler Activity: Not reported Electronic Manifest Broker: Not reported

List of NAICS Codes and Descriptions:

NAICS Code: 56299

NAICS Description: ALL OTHER WASTE MANAGEMENT SERVICES

Facility Has Received Notices of Violations:

Violations: No Violations Found

**Evaluation Action Summary:** 

Evaluations: No Evaluations Found

**EDR ID Number** 

Direction Distance

**EDR ID Number** Elevation Site **EPA ID Number** Database(s)

16 YVONNE BURDICK RCRA NonGen / NLR 1025830868 North 213 CRESTVIEW GLEN CAC003010425

213 CRESTVIEW GLEN

1/8-1/4 ESCONDIDO, CA 92026

0.173 mi. 913 ft.

Relative: RCRA NonGen / NLR:

Higher Date Form Received by Agency: 2019-04-16 00:00:00.0

YVONNE BURDICK Handler Name: Actual:

Handler Address: 719 ft.

ESCONDIDO, CA 92026 Handler City, State, Zip: EPA ID: CAC003010425 YVONNE BURDICK Contact Name: Contact Address: 213 CRESTVIEW GLEN Contact City, State, Zip: ESCONDIDO, CA 92026

Contact Telephone: 858-204-2505 Contact Fax: Not reported

Contact Email: NANCYL@PWSEI.COM

Contact Title: Not reported EPA Region: 09

Land Type: Not reported

Federal Waste Generator Description: Not a generator, verified

Non-Notifier: Not reported Biennial Report Cycle: Not reported Accessibility: Not reported Active Site Indicator: Handler Activities State District Owner: Not reported State District: Not reported

Mailing Address: 213 CRESTVIEW GLEN Mailing City, State, Zip: ESCONDIDO, CA 92026 Owner Name: YVONNE BURDICK

Owner Type: Other

Operator Name: YVONNE BURDICK

Operator Type: Other Short-Term Generator Activity: No Importer Activity: No Mixed Waste Generator: No Transporter Activity: No Transfer Facility Activity: No Recycler Activity with Storage: No Small Quantity On-Site Burner Exemption: No Smelting Melting and Refining Furnace Exemption: No **Underground Injection Control:** No Off-Site Waste Receipt: No Universal Waste Indicator: Yes Universal Waste Destination Facility: Yes Federal Universal Waste: No

Active Site Fed-Reg Treatment Storage and Disposal Facility: Not reported Active Site Converter Treatment storage and Disposal Facility: Not reported Active Site State-Reg Treatment Storage and Disposal Facility: Not reported

Active Site State-Reg Handler:

Federal Facility Indicator: Not reported

Hazardous Secondary Material Indicator:

Sub-Part K Indicator: Not reported Commercial TSD Indicator: No

Treatment Storage and Disposal Type: Not reported 2018 GPRA Permit Baseline: Not on the Baseline 2018 GPRA Renewals Baseline: Not on the Baseline Permit Renewals Workload Universe: Not reported

Ν

Distance Elevation Site EDR ID Number

Database(s) EPA ID Number

YVONNE BURDICK (Continued)

1025830868

Permit Workload Universe:

Permit Progress Universe:

Post-Closure Workload Universe:

Closure Workload Universe:

Not reported
Not reported
Not reported

202 GPRA Corrective Action Baseline:

Corrective Action Workload Universe:

Subject to Corrective Action Universe:

No
Non-TSDFs Where RCRA CA has Been Imposed Universe:

TSDFs Potentially Subject to CA Under 3004 (u)/(v) Universe:

TSDFs Only Subject to CA under Discretionary Auth Universe:

No

Corrective Action Priority Ranking: No NCAPS ranking

Environmental Control Indicator:

Institutional Control Indicator:

Human Exposure Controls Indicator:

N/A

Groundwater Controls Indicator:

N/A

Operating TSDF Universe:

Full Enforcement Universe:

Not reported
Not reported

Significant Non-Complier Universe:

Unaddressed Significant Non-Complier Universe:

No Addressed Significant Non-Complier Universe:

No Significant Non-Complier With a Compliance Schedule Universe:

No

Financial Assurance Required: Not reported

Handler Date of Last Change: 2019-06-26 18:52:18.0

Recognized Trader-Importer:

Recognized Trader-Exporter:

Importer of Spent Lead Acid Batteries:

Exporter of Spent Lead Acid Batteries:

No
Recycler Activity Without Storage:

No
Manifest Broker:

Sub-Part P Indicator:

No

Handler - Owner Operator:

Owner/Operator Indicator: Owner

Owner/Operator Name: YVONNE BURDICK

Legal Status: Other
Date Became Current: Not reported
Date Ended Current: Not reported

Owner/Operator Address: 213 CRESTVIEW GLEN Owner/Operator City, State, Zip: ESCONDIDO, CA 92026

Owner/Operator Telephone: 858-204-2505
Owner/Operator Telephone Ext: Not reported
Owner/Operator Fax: Not reported
Owner/Operator Email: Not reported

Owner/Operator Indicator: Operator

Owner/Operator Name: YVONNE BURDICK

Legal Status:OtherDate Became Current:Not reportedDate Ended Current:Not reported

Owner/Operator Address: 213 CRESTVIEW GLEN Owner/Operator City, State, Zip: ESCONDIDO, CA 92026

Owner/Operator Telephone: 858-204-2505
Owner/Operator Telephone Ext: Not reported
Owner/Operator Fax: Not reported
Owner/Operator Email: Not reported

MAP FINDINGS Map ID

Direction Distance

**EDR ID Number** Elevation Site Database(s) **EPA ID Number** 

YVONNE BURDICK (Continued)

1025830868

1024750830

CAC002970620

Historic Generators:

2019-04-16 00:00:00.0 Receive Date:

Handler Name: YVONNE BURDICK

Federal Waste Generator Description: Not a generator, verified

State District Owner: Not reported

Large Quantity Handler of Universal Waste: No Recognized Trader Importer: No Recognized Trader Exporter: No Spent Lead Acid Battery Importer: No Spent Lead Acid Battery Exporter: No Current Record: Yes

Non Storage Recycler Activity: Not reported Electronic Manifest Broker: Not reported

List of NAICS Codes and Descriptions:

NAICS Code: 56299

NAICS Description: ALL OTHER WASTE MANAGEMENT SERVICES

Facility Has Received Notices of Violations:

No Violations Found Violations:

**Evaluation Action Summary:** 

**Evaluations:** No Evaluations Found

17 **DENA MCKENNEY** RCRA NonGen / NLR

NW **522 SMOKETREE GLEN** 1/8-1/4 ESCONDIDO, CA 92026

0.195 mi. 1032 ft.

Relative: RCRA NonGen / NLR:

Contact Fax:

Higher Date Form Received by Agency: 2018-07-12 00:00:00.0

Handler Name: **DENA MCKENNEY** Actual:

788 ft. Handler Address: **522 SMOKETREE GLEN** ESCONDIDO, CA 92026 Handler City, State, Zip: EPA ID: CAC002970620 **DENA MCKENNEY** Contact Name:

Contact Address: 522 SMOKETREE GLEN Contact City, State, Zip: ESCONDIDO, CA 92026 Contact Telephone: 619-850-9190

Not reported

SOCALREMEDIATION@GMAIL.COM Contact Email: Contact Title: Not reported

EPA Region: 09

Not reported Land Type:

Federal Waste Generator Description: Not a generator, verified

Not reported Non-Notifier: Biennial Report Cycle: Not reported Accessibility: Not reported Active Site Indicator: Handler Activities State District Owner: Not reported State District: Not reported

522 SMOKETREE GLEN Mailing Address: ESCONDIDO, CA 92026 Mailing City, State, Zip: Owner Name: **DENA MCKENNEY** 

Map ID MAP FINDINGS Direction

Universal Waste Destination Facility:

Distance Elevation

Site **EPA ID Number** Database(s)

Yes

No

**DENA MCKENNEY (Continued)** 

1024750830

**EDR ID Number** 

Owner Type: Other

**DENA MCKENNEY** Operator Name:

Operator Type: Other Short-Term Generator Activity: No Importer Activity: No Mixed Waste Generator: No Transporter Activity: No Transfer Facility Activity: Nο Recycler Activity with Storage: No Small Quantity On-Site Burner Exemption: No Smelting Melting and Refining Furnace Exemption: Nο **Underground Injection Control:** No Off-Site Waste Receipt: No Universal Waste Indicator: Yes

Federal Universal Waste: Active Site Fed-Reg Treatment Storage and Disposal Facility: Not reported Active Site Converter Treatment storage and Disposal Facility: Not reported Active Site State-Reg Treatment Storage and Disposal Facility: Not reported

Active Site State-Reg Handler:

Federal Facility Indicator: Not reported

Hazardous Secondary Material Indicator: Ν

Sub-Part K Indicator: Not reported Commercial TSD Indicator: No

Treatment Storage and Disposal Type: Not reported 2018 GPRA Permit Baseline: Not on the Baseline Not on the Baseline 2018 GPRA Renewals Baseline:

Permit Renewals Workload Universe: Not reported Permit Workload Universe: Not reported Not reported Permit Progress Universe: Post-Closure Workload Universe: Not reported Closure Workload Universe: Not reported

202 GPRA Corrective Action Baseline: No Corrective Action Workload Universe: No Subject to Corrective Action Universe: No Non-TSDFs Where RCRA CA has Been Imposed Universe: No TSDFs Potentially Subject to CA Under 3004 (u)/(v) Universe: No TSDFs Only Subject to CA under Discretionary Auth Universe:

No NCAPS ranking Corrective Action Priority Ranking:

**Environmental Control Indicator:** No Institutional Control Indicator: No Human Exposure Controls Indicator: N/A Groundwater Controls Indicator: N/A

Operating TSDF Universe: Not reported Full Enforcement Universe: Not reported

Significant Non-Complier Universe: No Unaddressed Significant Non-Complier Universe: No Addressed Significant Non-Complier Universe: No Significant Non-Complier With a Compliance Schedule Universe: No

Financial Assurance Required: Not reported

Handler Date of Last Change: 2018-09-05 15:39:10.0

Recognized Trader-Importer: No Recognized Trader-Exporter: No Importer of Spent Lead Acid Batteries: No Exporter of Spent Lead Acid Batteries: No Recycler Activity Without Storage: No Manifest Broker: No

Direction Distance Elevation

ion Site Database(s) EPA ID Number

**DENA MCKENNEY (Continued)** 

1024750830

**EDR ID Number** 

Sub-Part P Indicator:

No

Handler - Owner Operator:

Owner/Operator Indicator: Operator

Owner/Operator Name: DENA MCKENNEY

Legal Status:OtherDate Became Current:Not reportedDate Ended Current:Not reported

Owner/Operator Address: 522 SMOKETREE GLEN Owner/Operator City, State, Zip: ESCONDIDO, CA 92026

Owner/Operator Telephone: 619-850-9190
Owner/Operator Telephone Ext: Not reported
Owner/Operator Fax: Not reported
Owner/Operator Email: Not reported

Owner/Operator Indicator: Owner

Owner/Operator Name: DENA MCKENNEY

Legal Status:OtherDate Became Current:Not reportedDate Ended Current:Not reported

Owner/Operator Address: 522 SMOKETREE GLEN Owner/Operator City, State, Zip: ESCONDIDO, CA 92026

Owner/Operator Telephone: 619-850-9190
Owner/Operator Telephone Ext: Not reported
Owner/Operator Fax: Not reported
Owner/Operator Email: Not reported

Historic Generators:

Receive Date: 2018-07-12 00:00:00.0

Handler Name: DENA MCKENNEY

Federal Waste Generator Description: Not a generator, verified

State District Owner: Not reported

Large Quantity Handler of Universal Waste:

Recognized Trader Importer:

No
Recognized Trader Exporter:

No
Spent Lead Acid Battery Importer:

No
Spent Lead Acid Battery Exporter:

No
Current Record:

Yes

Non Storage Recycler Activity: Not reported Electronic Manifest Broker: Not reported

List of NAICS Codes and Descriptions:

NAICS Code: 56299

NAICS Description: ALL OTHER WASTE MANAGEMENT SERVICES

Facility Has Received Notices of Violations:

Violations: No Violations Found

**Evaluation Action Summary:** 

Evaluations: No Evaluations Found

Direction Distance

**EDR ID Number** Elevation Site **EPA ID Number** Database(s)

E18 **JUSTIN PANLASIGUI** RCRA NonGen / NLR 1025846222 WNW 2107 PEPPER TREE PL CAC003025994

1/8-1/4 ESCONDIDO, CA 92026

0.230 mi.

1212 ft. Site 1 of 2 in cluster E

Relative: RCRA NonGen / NLR:

State District:

Higher Date Form Received by Agency: 2019-07-26 00:00:00.0

Handler Name: JUSTIN PANLASIGUI Actual:

Handler Address: 757 ft.

> Handler City, State, Zip: ESCONDIDO, CA 92026-1304 EPA ID: CAC003025994 Contact Name: JUSTIN PANLASIGUI Contact Address: 2107 PEPPER TREE PL Contact City, State, Zip: ESCONDIDO, CA 92026-1304

2107 PEPPER TREE PL

Contact Telephone: 760-505-2920 Contact Fax: Not reported

Contact Email: RTRIM@HSABATEMENT.COM

Contact Title: Not reported EPA Region: 09

Land Type: Not reported

Federal Waste Generator Description: Not a generator, verified

Non-Notifier: Not reported Biennial Report Cycle: Not reported Not reported Accessibility: Active Site Indicator: Handler Activities State District Owner: Not reported

Not reported Mailing Address: 2107 PEPPER TREE PL Mailing City, State, Zip: ESCONDIDO, CA 92026-1304 Owner Name: JUSTIN PANLASIGUI

Owner Type: Other

Operator Name: JUSTIN PANLASIGUI

Operator Type: Other Short-Term Generator Activity: No Importer Activity: No Mixed Waste Generator: No Transporter Activity: No Transfer Facility Activity: No Recycler Activity with Storage: No Small Quantity On-Site Burner Exemption: No Smelting Melting and Refining Furnace Exemption: No **Underground Injection Control:** No Off-Site Waste Receipt: No Universal Waste Indicator: Yes Universal Waste Destination Facility: Yes Federal Universal Waste: No

Active Site Fed-Reg Treatment Storage and Disposal Facility: Not reported Active Site Converter Treatment storage and Disposal Facility: Not reported Active Site State-Reg Treatment Storage and Disposal Facility: Not reported

Active Site State-Reg Handler: Federal Facility Indicator:

Not reported Hazardous Secondary Material Indicator: Ν

Sub-Part K Indicator: Not reported

Commercial TSD Indicator: No

Treatment Storage and Disposal Type: Not reported 2018 GPRA Permit Baseline: Not on the Baseline 2018 GPRA Renewals Baseline: Not on the Baseline Permit Renewals Workload Universe: Not reported

Distance Elevation Site EDR ID Number

Database(s) EPA ID Number

**JUSTIN PANLASIGUI (Continued)** 

1025846222

Permit Workload Universe:

Permit Progress Universe:

Post-Closure Workload Universe:

Closure Workload Universe:

Not reported
Not reported
Not reported

202 GPRA Corrective Action Baseline:

Corrective Action Workload Universe:

Subject to Corrective Action Universe:

No
Non-TSDFs Where RCRA CA has Been Imposed Universe:

TSDFs Potentially Subject to CA Under 3004 (u)/(v) Universe:

TSDFs Only Subject to CA under Discretionary Auth Universe:

No

Corrective Action Priority Ranking: No NCAPS ranking

Environmental Control Indicator:

Institutional Control Indicator:

Human Exposure Controls Indicator:

N/A

Groundwater Controls Indicator:

N/A

N/A

Operating TSDF Universe:

Full Enforcement Universe:

Not reported
Not reported

Significant Non-Complier Universe: No Unaddressed Significant Non-Complier Universe: No Addressed Significant Non-Complier Universe: No Significant Non-Complier With a Compliance Schedule Universe: No

Financial Assurance Required: Not reported

Handler Date of Last Change: 2019-07-29 17:13:38.0

Recognized Trader-Importer:

Recognized Trader-Exporter:

Importer of Spent Lead Acid Batteries:

Exporter of Spent Lead Acid Batteries:

No
Recycler Activity Without Storage:

Manifest Broker:

Sub-Part P Indicator:

No

Handler - Owner Operator:

Owner/Operator Indicator: Operator

Owner/Operator Name: JUSTIN PANLASIGUI

Legal Status: Other

Date Became Current:

Not reported

Not reported

Not reported

Owner/Operator Address: 2107 PEPPER TREE PL
Owner/Operator City, State, Zip: ESCONDIDO, CA 92026-1304

Owner/Operator Telephone: 760-505-2920
Owner/Operator Telephone Ext: Not reported
Owner/Operator Fax: Not reported
Owner/Operator Email: Not reported

Owner/Operator Indicator: Owner

Owner/Operator Name: JUSTIN PANLASIGUI

Legal Status:OtherDate Became Current:Not reportedDate Ended Current:Not reported

Owner/Operator Address: 2107 PEPPER TREE PL
Owner/Operator City, State, Zip: ESCONDIDO, CA 92026-1304

Owner/Operator Telephone: 760-550-7739
Owner/Operator Telephone Ext: Not reported
Owner/Operator Fax: Not reported
Owner/Operator Email: Not reported

MAP FINDINGS Map ID

Direction Distance

**EDR ID Number** Elevation Site Database(s) **EPA ID Number** 

**JUSTIN PANLASIGUI (Continued)** 

1025846222

Historic Generators:

2019-07-26 00:00:00.0 Receive Date:

JUSTIN PANLASIGUI Handler Name:

Not a generator, verified Federal Waste Generator Description:

State District Owner: Not reported

Large Quantity Handler of Universal Waste: No Recognized Trader Importer: No Recognized Trader Exporter: No Spent Lead Acid Battery Importer: No Spent Lead Acid Battery Exporter: No Current Record: Yes

Non Storage Recycler Activity: Not reported Electronic Manifest Broker: Not reported

List of NAICS Codes and Descriptions:

NAICS Code: 56299

NAICS Description: ALL OTHER WASTE MANAGEMENT SERVICES

Facility Has Received Notices of Violations:

No Violations Found Violations:

**Evaluation Action Summary:** 

**Evaluations:** No Evaluations Found

E19 **CORA GARLAND** RCRA NonGen / NLR 1025846459 WNW 2109 PEPPER TREE PL CAC003026295

1/8-1/4 ESCONDIDO, CA 92026

0.232 mi.

1224 ft. Site 2 of 2 in cluster E

Relative: RCRA NonGen / NLR:

Higher Date Form Received by Agency: 2019-07-29 00:00:00.0

Handler Name: **CORA GARLAND** Actual:

757 ft. Handler Address: 2109 PEPPER TREE PL Handler City, State, Zip: ESCONDIDO, CA 92026-1304

EPA ID: CAC003026295 Contact Name: **CORA GARLAND** Contact Address: 2109 PEPPER TREE PL Contact City, State, Zip: ESCONDIDO, CA 92026-1304

Contact Telephone: 760-877-9309 Contact Fax: Not reported

CINDYEDWARDS@ALLIANCE-ENVIRO.COM Contact Email:

Contact Title: Not reported

EPA Region: 09

Land Type: Not reported

Federal Waste Generator Description: Not a generator, verified

Not reported Non-Notifier: Biennial Report Cycle: Not reported Accessibility: Not reported Active Site Indicator: Not reported State District Owner: Not reported State District: Not reported

2109 PEPPER TREE PL Mailing Address: Mailing City, State, Zip: ESCONDIDO, CA 92026-1304

Owner Name: **CORA GARLAND**  Map ID MAP FINDINGS Direction

Universal Waste Indicator:

**EDR ID Number** Distance Elevation Site **EPA ID Number** Database(s)

**CORA GARLAND (Continued)** 1025846459

No

Owner Type: Other

**CORA GARLAND** Operator Name:

Operator Type: Other Short-Term Generator Activity: No Importer Activity: No Mixed Waste Generator: No Transporter Activity: No Transfer Facility Activity: Nο Recycler Activity with Storage: No Small Quantity On-Site Burner Exemption: No Smelting Melting and Refining Furnace Exemption: Nο **Underground Injection Control:** No Off-Site Waste Receipt: No

Universal Waste Destination Facility: No Federal Universal Waste: No Active Site Fed-Reg Treatment Storage and Disposal Facility: Not reported

Active Site Converter Treatment storage and Disposal Facility: Not reported Active Site State-Reg Treatment Storage and Disposal Facility: Not reported

Active Site State-Reg Handler:

Federal Facility Indicator: Not reported

Hazardous Secondary Material Indicator: Ν

Sub-Part K Indicator: Not reported

Commercial TSD Indicator: No

Treatment Storage and Disposal Type: Not reported 2018 GPRA Permit Baseline: Not on the Baseline Not on the Baseline 2018 GPRA Renewals Baseline: Permit Renewals Workload Universe: Not reported Permit Workload Universe: Not reported Not reported Permit Progress Universe:

Post-Closure Workload Universe: Not reported Closure Workload Universe: Not reported 202 GPRA Corrective Action Baseline: No Corrective Action Workload Universe: No

Subject to Corrective Action Universe: No Non-TSDFs Where RCRA CA has Been Imposed Universe: No TSDFs Potentially Subject to CA Under 3004 (u)/(v) Universe: No

TSDFs Only Subject to CA under Discretionary Auth Universe:

No NCAPS ranking Corrective Action Priority Ranking:

**Environmental Control Indicator:** No Institutional Control Indicator: No Human Exposure Controls Indicator: N/A Groundwater Controls Indicator: N/A

Operating TSDF Universe: Not reported Full Enforcement Universe: Not reported

Significant Non-Complier Universe: No Unaddressed Significant Non-Complier Universe: No Addressed Significant Non-Complier Universe: No Significant Non-Complier With a Compliance Schedule Universe: No

Financial Assurance Required: Not reported

Handler Date of Last Change: 2019-09-10 15:06:10.0

Recognized Trader-Importer: No Recognized Trader-Exporter: No Importer of Spent Lead Acid Batteries: No Exporter of Spent Lead Acid Batteries: No Recycler Activity Without Storage: No Manifest Broker: No

Direction Distance Elevation

e EDR ID Number on Site Database(s) EPA ID Number

No

**CORA GARLAND (Continued)** 

1025846459

Sub-Part P Indicator:

Handler - Owner Operator:

Owner/Operator Indicator: Owner

Owner/Operator Name: CORA GARLAND

Legal Status:OtherDate Became Current:Not reportedDate Ended Current:Not reported

Owner/Operator Address: 2109 PEPPER TREE PL
Owner/Operator City, State, Zip: ESCONDIDO, CA 92026-1304

Owner/Operator Telephone: 760-877-9309
Owner/Operator Telephone Ext: Not reported
Owner/Operator Fax: Not reported
Owner/Operator Email: Not reported

Owner/Operator Indicator: Operator

Owner/Operator Name: CORA GARLAND

Legal Status: Other
Date Became Current: Not reported
Date Ended Current: Not reported

Owner/Operator Address: 2109 PEPPER TREE PL
Owner/Operator City, State, Zip: ESCONDIDO, CA 92026-1304

Owner/Operator Telephone: 760-877-9309
Owner/Operator Telephone Ext: Not reported
Owner/Operator Fax: Not reported
Owner/Operator Email: Not reported

Historic Generators:

Receive Date: 2019-07-29 00:00:00.0

Handler Name: CORA GARLAND

Federal Waste Generator Description: Not a generator, verified

State District Owner: Not reported

Large Quantity Handler of Universal Waste:

Recognized Trader Importer:

No
Recognized Trader Exporter:

No
Spent Lead Acid Battery Importer:

No
Spent Lead Acid Battery Exporter:

No
Current Record:

Yes

Non Storage Recycler Activity: Not reported Electronic Manifest Broker: Not reported

List of NAICS Codes and Descriptions:

NAICS Code: 56299

NAICS Description: ALL OTHER WASTE MANAGEMENT SERVICES

Facility Has Received Notices of Violations:

Violations: No Violations Found

**Evaluation Action Summary:** 

Evaluations: No Evaluations Found

Direction Distance

Distance EDR ID Number
Elevation Site EPA ID Number

 20
 CALVIN CHRISTIAN SCHOOL
 RCRA NonGen / NLR
 1025856245

 ESE
 2000 N BROADWAY
 CAC003036557

ESE 2000 N BROADWAY 1/8-1/4 ESCONDIDO, CA 92026

0.239 mi. 1262 ft.

Relative: RCRA NonGen / NLR:

Lower Date Form Received by Agency: 2019-10-01 00:00:00.0

Actual: Handler Name: CALVIN CHRISTIAN SCHOOL

709 ft. Handler Address:

 Handler City, State, Zip:
 ESCONDIDO, CA 92026

 EPA ID:
 CAC003036557

 Contact Name:
 BILL STUTZMAN

 Contact Address:
 2000 N BROADWAY

 Contact City, State, Zip:
 ESCONDIDO, CA 92026

Contact Telephone: 760-489-6430
Contact Fax: Not reported

Contact Email: BILLSTUTZMAN@CALVINSOCAL.ORG

2000 N BROADWAY

Contact Title: Not reported EPA Region: 09

Land Type: Not reported

Federal Waste Generator Description: Not a generator, verified

Non-Notifier:

Biennial Report Cycle:
Accessibility:
Active Site Indicator:
State District Owner:
Not reported

Mailing Address:

Mailing Address:

Mailing City, State, Zip:

Owner Name:

CALVIN CHRISTIAN SCHOOL

Owner Type: Other

Operator Name: BILL STUTZMAN

Operator Type: Other Short-Term Generator Activity: No Importer Activity: No Mixed Waste Generator: No Transporter Activity: No Transfer Facility Activity: No Recycler Activity with Storage: No Small Quantity On-Site Burner Exemption: No Smelting Melting and Refining Furnace Exemption: No **Underground Injection Control:** No Off-Site Waste Receipt: No Universal Waste Indicator: No Universal Waste Destination Facility: No Federal Universal Waste: No

Active Site Fed-Reg Treatment Storage and Disposal Facility:

Active Site Converter Treatment storage and Disposal Facility:

Active Site State-Reg Treatment Storage and Disposal Facility:

Not reported

Not reported

Not reported

Active Site State-Reg Handler:

Federal Facility Indicator: Not reported

Hazardous Secondary Material Indicator: N

Sub-Part K Indicator: Not reported

Commercial TSD Indicator: No

Treatment Storage and Disposal Type:

2018 GPRA Permit Baseline:

2018 GPRA Renewals Baseline:

Permit Renewals Workload Universe:

Not reported

Not on the Baseline

Not reported

Distance
Elevation Site

Database(s) EPA ID Number

## **CALVIN CHRISTIAN SCHOOL (Continued)**

1025856245

**EDR ID Number** 

Permit Workload Universe:

Permit Progress Universe:

Post-Closure Workload Universe:

Closure Workload Universe:

Not reported
Not reported
Not reported

202 GPRA Corrective Action Baseline:

Corrective Action Workload Universe:

No Subject to Corrective Action Universe:

No Non-TSDFs Where RCRA CA has Been Imposed Universe:

TSDFs Potentially Subject to CA Under 3004 (u)/(v) Universe:

No TSDFs Only Subject to CA under Discretionary Auth Universe:

No

Corrective Action Priority Ranking: No NCAPS ranking

Environmental Control Indicator:

Institutional Control Indicator:

Human Exposure Controls Indicator:

N/A

Groundwater Controls Indicator:

N/A

N/A

Operating TSDF Universe:

Full Enforcement Universe:

Not reported

Not reported

Significant Non-Complier Universe: No Unaddressed Significant Non-Complier Universe: No Addressed Significant Non-Complier Universe: No Significant Non-Complier With a Compliance Schedule Universe: No

Financial Assurance Required: Not reported

Handler Date of Last Change: 2019-10-04 16:30:49.0

Recognized Trader-Importer:

Recognized Trader-Exporter:

No
Importer of Spent Lead Acid Batteries:

No
Exporter of Spent Lead Acid Batteries:

No
Recycler Activity Without Storage:

No
Manifest Broker:

No
Sub-Part P Indicator:

No

Handler - Owner Operator:

Owner/Operator Indicator: Owner

Owner/Operator Name: CALVIN CHRISTIAN SCHOOL

Legal Status: Other

Date Became Current: Not reported

Date Ended Current: Not reported

Owner/Operator Address: 2000 N BROA

Owner/Operator Address: 2000 N BROADWAY
Owner/Operator City, State, Zip: ESCONDIDO, CA 92026

Owner/Operator Telephone: 760-489-6430
Owner/Operator Telephone Ext: Not reported
Owner/Operator Fax: Not reported
Owner/Operator Email: Not reported

Owner/Operator Indicator: Operator
Owner/Operator Name: BILL STUTZMAN

Legal Status:OtherDate Became Current:Not reportedDate Ended Current:Not reportedOwner/Operator Address:2000 N BROADWAYOwner/Operator City, State, Zip:ESCONDIDO, CA 92026

Owner/Operator Telephone: 760-489-6430
Owner/Operator Telephone Ext: Not reported
Owner/Operator Fax: Not reported
Owner/Operator Email: Not reported

Map ID MAP FINDINGS Direction

Distance Elevation Site

Site Database(s) EPA ID Number

## **CALVIN CHRISTIAN SCHOOL (Continued)**

1025856245

**EDR ID Number** 

Historic Generators:

Receive Date: 2019-10-01 00:00:00.0

Handler Name: CALVIN CHRISTIAN SCHOOL

Federal Waste Generator Description: Not a generator, verified

State District Owner: Not reported

Large Quantity Handler of Universal Waste:

Recognized Trader Importer:

No
Recognized Trader Exporter:

No
Spent Lead Acid Battery Importer:

No
Spent Lead Acid Battery Exporter:

No
Current Record:

No

Non Storage Recycler Activity: Not reported Electronic Manifest Broker: Not reported

List of NAICS Codes and Descriptions:

NAICS Code: 611620

NAICS Description: SPORTS AND RECREATION INSTRUCTION

Facility Has Received Notices of Violations:

Violations: No Violations Found

**Evaluation Action Summary:** 

Evaluations: No Evaluations Found

Count: 0 records. ORPHAN SUMMARY

City EDR ID Site Name Site Address Zip Database(s)

NO SITES FOUND

To maintain currency of the following federal and state databases, EDR contacts the appropriate governmental agency on a monthly or quarterly basis, as required.

**Number of Days to Update:** Provides confirmation that EDR is reporting records that have been updated within 90 days from the date the government agency made the information available to the public.

## STANDARD ENVIRONMENTAL RECORDS

#### Federal NPL site list

NPL: National Priority List

National Priorities List (Superfund). The NPL is a subset of CERCLIS and identifies over 1,200 sites for priority cleanup under the Superfund Program. NPL sites may encompass relatively large areas. As such, EDR provides polygon coverage for over 1,000 NPL site boundaries produced by EPA's Environmental Photographic Interpretation Center (EPIC) and regional EPA offices.

Date of Government Version: 10/28/2020 Source: EPA
Date Data Arrived at EDR: 11/05/2020 Telephone: N/A

Date Made Active in Reports: 11/25/2020 Last EDR Contact: 01/14/2021

Number of Days to Update: 20 Next Scheduled EDR Contact: 04/12/2021
Data Release Frequency: Quarterly

**NPL Site Boundaries** 

Sources

EPA's Environmental Photographic Interpretation Center (EPIC)

Telephone: 202-564-7333

EPA Region 1 EPA Region 6

Telephone 617-918-1143 Telephone: 214-655-6659

EPA Region 3 EPA Region 7

Telephone 215-814-5418 Telephone: 913-551-7247

EPA Region 4 EPA Region 8

Telephone 404-562-8033 Telephone: 303-312-6774

EPA Region 5 EPA Region 9

Telephone 312-886-6686 Telephone: 415-947-4246

EPA Region 10

Telephone 206-553-8665

Proposed NPL: Proposed National Priority List Sites

A site that has been proposed for listing on the National Priorities List through the issuance of a proposed rule in the Federal Register. EPA then accepts public comments on the site, responds to the comments, and places on the NPL those sites that continue to meet the requirements for listing.

Date of Government Version: 10/28/2020 Source: EPA
Date Data Arrived at EDR: 11/05/2020 Telephone: N/A

Date Made Active in Reports: 11/25/2020 Last EDR Contact: 01/14/2021

Next Scheduled EDR Contact: 04/12/2021
Data Release Frequency: Quarterly

NPL LIENS: Federal Superfund Liens

Number of Days to Update: 20

Federal Superfund Liens. Under the authority granted the USEPA by CERCLA of 1980, the USEPA has the authority to file liens against real property in order to recover remedial action expenditures or when the property owner received notification of potential liability. USEPA compiles a listing of filed notices of Superfund Liens.

Date of Government Version: 10/15/1991 Date Data Arrived at EDR: 02/02/1994 Date Made Active in Reports: 03/30/1994

Number of Days to Update: 56

Source: EPA

Telephone: 202-564-4267 Last EDR Contact: 08/15/2011

Next Scheduled EDR Contact: 11/28/2011 Data Release Frequency: No Update Planned

#### Federal Delisted NPL site list

Delisted NPL: National Priority List Deletions

The National Oil and Hazardous Substances Pollution Contingency Plan (NCP) establishes the criteria that the EPA uses to delete sites from the NPL. In accordance with 40 CFR 300.425.(e), sites may be deleted from the NPL where no further response is appropriate.

Date of Government Version: 10/28/2020 Date Data Arrived at EDR: 11/05/2020 Date Made Active in Reports: 11/25/2020

Number of Days to Update: 20

Source: EPA Telephone: N/A

Last EDR Contact: 01/14/2021

Next Scheduled EDR Contact: 04/12/2021 Data Release Frequency: Quarterly

#### Federal CERCLIS list

FEDERAL FACILITY: Federal Facility Site Information listing

A listing of National Priority List (NPL) and Base Realignment and Closure (BRAC) sites found in the Comprehensive Environmental Response, Compensation and Liability Information System (CERCLIS) Database where EPA Federal Facilities Restoration and Reuse Office is involved in cleanup activities.

Date of Government Version: 04/03/2019 Date Data Arrived at EDR: 04/05/2019 Date Made Active in Reports: 05/14/2019

Number of Days to Update: 39

Source: Environmental Protection Agency Telephone: 703-603-8704

Last EDR Contact: 12/23/2020

Next Scheduled EDR Contact: 04/12/2021 Data Release Frequency: Varies

### SEMS: Superfund Enterprise Management System

SEMS (Superfund Enterprise Management System) tracks hazardous waste sites, potentially hazardous waste sites, and remedial activities performed in support of EPA's Superfund Program across the United States. The list was formerly know as CERCLIS, renamed to SEMS by the EPA in 2015. The list contains data on potentially hazardous waste sites that have been reported to the USEPA by states, municipalities, private companies and private persons, pursuant to Section 103 of the Comprehensive Environmental Response, Compensation, and Liability Act (CERCLA). This dataset also contains sites which are either proposed to or on the National Priorities List (NPL) and the sites which are in the screening and assessment phase for possible inclusion on the NPL.

Date of Government Version: 10/28/2020 Date Data Arrived at EDR: 11/05/2020 Date Made Active in Reports: 11/25/2020

Number of Days to Update: 20

Source: EPA

Telephone: 800-424-9346 Last EDR Contact: 01/14/2021

Next Scheduled EDR Contact: 04/26/2021 Data Release Frequency: Quarterly

#### Federal CERCLIS NFRAP site list

SEMS-ARCHIVE: Superfund Enterprise Management System Archive

SEMS-ARCHIVE (Superfund Enterprise Management System Archive) tracks sites that have no further interest under the Federal Superfund Program based on available information. The list was formerly known as the CERCLIS-NFRAP, renamed to SEMS ARCHIVE by the EPA in 2015. EPA may perform a minimal level of assessment work at a site while it is archived if site conditions change and/or new information becomes available. Archived sites have been removed and archived from the inventory of SEMS sites. Archived status indicates that, to the best of EPA's knowledge, assessment at a site has been completed and that EPA has determined no further steps will be taken to list the site on the National Priorities List (NPL), unless information indicates this decision was not appropriate or other considerations require a recommendation for listing at a later time. The decision does not necessarily mean that there is no hazard associated with a given site; it only means that based upon available information, the location is not judged to be potential NPL site.

Date of Government Version: 10/28/2020 Date Data Arrived at EDR: 11/05/2020 Date Made Active in Reports: 11/25/2020

Number of Days to Update: 20

Source: EPA

Telephone: 800-424-9346 Last EDR Contact: 01/14/2021

Next Scheduled EDR Contact: 04/26/2021 Data Release Frequency: Quarterly

#### Federal RCRA CORRACTS facilities list

CORRACTS: Corrective Action Report

CORRACTS identifies hazardous waste handlers with RCRA corrective action activity.

Date of Government Version: 12/14/2020 Date Data Arrived at EDR: 12/17/2020 Date Made Active in Reports: 12/22/2020

Number of Days to Update: 5

Source: EPA

Telephone: 800-424-9346 Last EDR Contact: 12/17/2020

Next Scheduled EDR Contact: 04/05/2021 Data Release Frequency: Quarterly

#### Federal RCRA non-CORRACTS TSD facilities list

RCRA-TSDF: RCRA - Treatment, Storage and Disposal

RCRAInfo is EPA's comprehensive information system, providing access to data supporting the Resource Conservation and Recovery Act (RCRA) of 1976 and the Hazardous and Solid Waste Amendments (HSWA) of 1984. The database includes selective information on sites which generate, transport, store, treat and/or dispose of hazardous waste as defined by the Resource Conservation and Recovery Act (RCRA). Transporters are individuals or entities that move hazardous waste from the generator offsite to a facility that can recycle, treat, store, or dispose of the waste. TSDFs treat, store, or dispose of the waste.

Date of Government Version: 12/14/2020 Date Data Arrived at EDR: 12/17/2020 Date Made Active in Reports: 12/22/2020

Number of Days to Update: 5

Source: Environmental Protection Agency

Telephone: (415) 495-8895 Last EDR Contact: 12/17/2020

Next Scheduled EDR Contact: 04/05/2021 Data Release Frequency: Quarterly

## Federal RCRA generators list

RCRA-LQG: RCRA - Large Quantity Generators

RCRAInfo is EPA's comprehensive information system, providing access to data supporting the Resource Conservation and Recovery Act (RCRA) of 1976 and the Hazardous and Solid Waste Amendments (HSWA) of 1984. The database includes selective information on sites which generate, transport, store, treat and/or dispose of hazardous waste as defined by the Resource Conservation and Recovery Act (RCRA). Large quantity generators (LQGs) generate over 1,000 kilograms (kg) of hazardous waste, or over 1 kg of acutely hazardous waste per month.

Date of Government Version: 12/14/2020 Date Data Arrived at EDR: 12/17/2020 Date Made Active in Reports: 12/22/2020

Number of Days to Update: 5

Source: Environmental Protection Agency

Telephone: (415) 495-8895 Last EDR Contact: 12/17/2020

Next Scheduled EDR Contact: 04/05/2021 Data Release Frequency: Quarterly

#### RCRA-SQG: RCRA - Small Quantity Generators

RCRAInfo is EPA's comprehensive information system, providing access to data supporting the Resource Conservation and Recovery Act (RCRA) of 1976 and the Hazardous and Solid Waste Amendments (HSWA) of 1984. The database includes selective information on sites which generate, transport, store, treat and/or dispose of hazardous waste as defined by the Resource Conservation and Recovery Act (RCRA). Small quantity generators (SQGs) generate between 100 kg and 1,000 kg of hazardous waste per month.

Date of Government Version: 12/14/2020 Date Data Arrived at EDR: 12/17/2020 Date Made Active in Reports: 12/22/2020

Number of Days to Update: 5

Source: Environmental Protection Agency

Telephone: (415) 495-8895 Last EDR Contact: 12/17/2020

Next Scheduled EDR Contact: 04/05/2021 Data Release Frequency: Quarterly

RCRA-VSQG: RCRA - Very Small Quantity Generators (Formerly Conditionally Exempt Small Quantity Generators)
RCRAInfo is EPA's comprehensive information system, providing access to data supporting the Resource Conservation
and Recovery Act (RCRA) of 1976 and the Hazardous and Solid Waste Amendments (HSWA) of 1984. The database
includes selective information on sites which generate, transport, store, treat and/or dispose of hazardous waste
as defined by the Resource Conservation and Recovery Act (RCRA). Very small quantity generators (VSQGs) generate
less than 100 kg of hazardous waste, or less than 1 kg of acutely hazardous waste per month.

Date of Government Version: 12/14/2020 Date Data Arrived at EDR: 12/17/2020 Date Made Active in Reports: 12/22/2020

Number of Days to Update: 5

Source: Environmental Protection Agency

Telephone: (415) 495-8895 Last EDR Contact: 12/17/2020

Next Scheduled EDR Contact: 04/05/2021 Data Release Frequency: Quarterly

#### Federal institutional controls / engineering controls registries

#### LUCIS: Land Use Control Information System

LUCIS contains records of land use control information pertaining to the former Navy Base Realignment and Closure properties.

Date of Government Version: 08/06/2020 Date Data Arrived at EDR: 08/21/2020 Date Made Active in Reports: 11/11/2020

Number of Days to Update: 82

Source: Department of the Navy Telephone: 843-820-7326 Last EDR Contact: 11/05/2020

Next Scheduled EDR Contact: 02/22/2021 Data Release Frequency: Varies

#### US ENG CONTROLS: Engineering Controls Sites List

A listing of sites with engineering controls in place. Engineering controls include various forms of caps, building foundations, liners, and treatment methods to create pathway elimination for regulated substances to enter environmental media or effect human health.

Date of Government Version: 10/28/2020 Date Data Arrived at EDR: 11/05/2020 Date Made Active in Reports: 11/18/2020

Number of Days to Update: 13

Source: Environmental Protection Agency

Telephone: 703-603-0695 Last EDR Contact: 11/05/2020

Next Scheduled EDR Contact: 03/08/2021 Data Release Frequency: Varies

#### US INST CONTROLS: Institutional Controls Sites List

A listing of sites with institutional controls in place. Institutional controls include administrative measures, such as groundwater use restrictions, construction restrictions, property use restrictions, and post remediation care requirements intended to prevent exposure to contaminants remaining on site. Deed restrictions are generally required as part of the institutional controls.

Date of Government Version: 10/28/2020 Date Data Arrived at EDR: 11/05/2020 Date Made Active in Reports: 11/18/2020

Number of Days to Update: 13

Source: Environmental Protection Agency

Telephone: 703-603-0695 Last EDR Contact: 11/05/2020

Next Scheduled EDR Contact: 03/08/2021

Data Release Frequency: Varies

#### Federal ERNS list

ERNS: Emergency Response Notification System

Emergency Response Notification System. ERNS records and stores information on reported releases of oil and hazardous substances.

Date of Government Version: 12/14/2020

Date Data Arrived at EDR: 12/15/2020 Date Made Active in Reports: 12/22/2020

Number of Days to Update: 7

Source: National Response Center, United States Coast Guard

Telephone: 202-267-2180 Last EDR Contact: 12/15/2020

Next Scheduled EDR Contact: 04/05/2021 Data Release Frequency: Quarterly

#### State- and tribal - equivalent NPL

RESPONSE: State Response Sites

Identifies confirmed release sites where DTSC is involved in remediation, either in a lead or oversight capacity.

These confirmed release sites are generally high-priority and high potential risk.

Date of Government Version: 10/26/2020 Date Data Arrived at EDR: 10/26/2020 Date Made Active in Reports: 01/13/2021

Number of Days to Update: 79

Source: Department of Toxic Substances Control

Telephone: 916-323-3400 Last EDR Contact: 01/26/2021

Next Scheduled EDR Contact: 05/10/2021 Data Release Frequency: Quarterly

## State- and tribal - equivalent CERCLIS

**ENVIROSTOR:** EnviroStor Database

The Department of Toxic Substances Control's (DTSC's) Site Mitigation and Brownfields Reuse Program's (SMBRP's) EnviroStor database identifes sites that have known contamination or sites for which there may be reasons to investigate further. The database includes the following site types: Federal Superfund sites (National Priorities List (NPL)); State Response, including Military Facilities and State Superfund; Voluntary Cleanup; and School sites. EnviroStor provides similar information to the information that was available in CalSites, and provides additional site information, including, but not limited to, identification of formerly-contaminated properties that have been released for reuse, properties where environmental deed restrictions have been recorded to prevent inappropriate land uses, and risk characterization information that is used to assess potential impacts to public health and the environment at contaminated sites.

Date of Government Version: 10/26/2020 Date Data Arrived at EDR: 10/26/2020 Date Made Active in Reports: 01/13/2021

Number of Days to Update: 79

Source: Department of Toxic Substances Control

Telephone: 916-323-3400 Last EDR Contact: 01/26/2021

Next Scheduled EDR Contact: 05/10/2021 Data Release Frequency: Quarterly

### State and tribal landfill and/or solid waste disposal site lists

SWF/LF (SWIS): Solid Waste Information System

Active, Closed and Inactive Landfills. SWF/LF records typically contain an inventory of solid waste disposal facilities or landfills. These may be active or inactive facilities or open dumps that failed to meet RCRA Section 4004 criteria for solid waste landfills or disposal sites.

Date of Government Version: 11/09/2020 Date Data Arrived at EDR: 11/10/2020 Date Made Active in Reports: 01/14/2021

Number of Days to Update: 65

Source: Department of Resources Recycling and Recovery

Telephone: 916-341-6320 Last EDR Contact: 11/10/2020

Next Scheduled EDR Contact: 02/22/2021 Data Release Frequency: Quarterly

## State and tribal leaking storage tank lists

LUST REG 9: Leaking Underground Storage Tank Report

Orange, Riverside, San Diego counties. For more current information, please refer to the State Water Resources

Control Board's LUST database.

Date of Government Version: 03/01/2001 Date Data Arrived at EDR: 04/23/2001 Date Made Active in Reports: 05/21/2001

Number of Days to Update: 28

Source: California Regional Water Quality Control Board San Diego Region (9)

Telephone: 858-637-5595 Last EDR Contact: 09/26/2011

Next Scheduled EDR Contact: 01/09/2012 Data Release Frequency: No Update Planned

LUST REG 3: Leaking Underground Storage Tank Database

Leaking Underground Storage Tank locations. Monterey, San Benito, San Luis Obispo, Santa Barbara, Santa Cruz counties.

Date of Government Version: 05/19/2003 Date Data Arrived at EDR: 05/19/2003 Date Made Active in Reports: 06/02/2003

Number of Days to Update: 14

Source: California Regional Water Quality Control Board Central Coast Region (3) Telephone: 805-542-4786

Last EDR Contact: 07/18/2011

Next Scheduled EDR Contact: 10/31/2011 Data Release Frequency: No Update Planned

LUST REG 6V: Leaking Underground Storage Tank Case Listing

Leaking Underground Storage Tank locations. Inyo, Kern, Los Angeles, Mono, San Bernardino counties.

Date of Government Version: 06/07/2005 Date Data Arrived at EDR: 06/07/2005 Date Made Active in Reports: 06/29/2005

Number of Days to Update: 22

Source: California Regional Water Quality Control Board Victorville Branch Office (6)

Telephone: 760-241-7365 Last EDR Contact: 09/12/2011

Next Scheduled EDR Contact: 12/26/2011 Data Release Frequency: No Update Planned

LUST REG 1: Active Toxic Site Investigation

Del Norte, Humboldt, Lake, Mendocino, Modoc, Siskiyou, Sonoma, Trinity counties. For more current information,

please refer to the State Water Resources Control Board's LUST database.

Date of Government Version: 02/01/2001 Date Data Arrived at EDR: 02/28/2001 Date Made Active in Reports: 03/29/2001

Number of Days to Update: 29

Source: California Regional Water Quality Control Board North Coast (1)

Telephone: 707-570-3769 Last EDR Contact: 08/01/2011

Next Scheduled EDR Contact: 11/14/2011 Data Release Frequency: No Update Planned

LUST REG 2: Fuel Leak List

Leaking Underground Storage Tank locations. Alameda, Contra Costa, Marin, Napa, San Francisco, San Mateo, Santa

Clara, Solano, Sonoma counties.

Date of Government Version: 09/30/2004 Date Data Arrived at EDR: 10/20/2004 Date Made Active in Reports: 11/19/2004

Number of Days to Update: 30

Source: California Regional Water Quality Control Board San Francisco Bay Region (2)

Telephone: 510-622-2433 Last EDR Contact: 09/19/2011

Next Scheduled EDR Contact: 01/02/2012 Data Release Frequency: No Update Planned

LUST REG 8: Leaking Underground Storage Tanks

California Regional Water Quality Control Board Santa Ana Region (8). For more current information, please refer to the State Water Resources Control Board's LUST database.

Date of Government Version: 02/14/2005 Date Data Arrived at EDR: 02/15/2005 Date Made Active in Reports: 03/28/2005

Number of Days to Update: 41

Source: California Regional Water Quality Control Board Santa Ana Region (8)

Telephone: 909-782-4496 Last EDR Contact: 08/15/2011

Next Scheduled EDR Contact: 11/28/2011 Data Release Frequency: No Update Planned

LUST: Leaking Underground Fuel Tank Report (GEOTRACKER)

Leaking Underground Storage Tank (LUST) Sites included in GeoTracker. GeoTracker is the Water Boards data management system for sites that impact, or have the potential to impact, water quality in California, with emphasis on groundwater.

Date of Government Version: 09/08/2020 Date Data Arrived at EDR: 09/08/2020 Date Made Active in Reports: 11/30/2020

Number of Days to Update: 83

Source: State Water Resources Control Board

Telephone: see region list Last EDR Contact: 12/04/2020

Next Scheduled EDR Contact: 03/22/2021 Data Release Frequency: Quarterly

LUST REG 4: Underground Storage Tank Leak List

Los Angeles, Ventura counties. For more current information, please refer to the State Water Resources Control

Board's LUST database.

Date of Government Version: 09/07/2004 Date Data Arrived at EDR: 09/07/2004 Date Made Active in Reports: 10/12/2004

Number of Days to Update: 35

Source: California Regional Water Quality Control Board Los Angeles Region (4)

Telephone: 213-576-6710 Last EDR Contact: 09/06/2011

Next Scheduled EDR Contact: 12/19/2011
Data Release Frequency: No Update Planned

LUST REG 5: Leaking Underground Storage Tank Database

Leaking Underground Storage Tank locations. Alameda, Alpine, Amador, Butte, Colusa, Contra Costa, Calveras, El Dorado, Fresno, Glenn, Kern, Kings, Lake, Lassen, Madera, Mariposa, Merced, Modoc, Napa, Nevada, Placer, Plumas, Sacramento, San Joaquin, Shasta, Solano, Stanislaus, Sutter, Tehama, Tulare, Tuolumne, Yolo, Yuba counties.

Date of Government Version: 07/01/2008 Date Data Arrived at EDR: 07/22/2008 Date Made Active in Reports: 07/31/2008

Number of Days to Update: 9

Source: California Regional Water Quality Control Board Central Valley Region (5)

Telephone: 916-464-4834 Last EDR Contact: 07/01/2011

Next Scheduled EDR Contact: 10/17/2011 Data Release Frequency: No Update Planned

LUST REG 7: Leaking Underground Storage Tank Case Listing

Leaking Underground Storage Tank locations. Imperial, Riverside, San Diego, Santa Barbara counties.

Date of Government Version: 02/26/2004 Date Data Arrived at EDR: 02/26/2004 Date Made Active in Reports: 03/24/2004

Number of Days to Update: 27

Source: California Regional Water Quality Control Board Colorado River Basin Region (7)

Telephone: 760-776-8943 Last EDR Contact: 08/01/2011

Next Scheduled EDR Contact: 11/14/2011 Data Release Frequency: No Update Planned

LUST REG 6L: Leaking Underground Storage Tank Case Listing

For more current information, please refer to the State Water Resources Control Board's LUST database.

Date of Government Version: 09/09/2003 Date Data Arrived at EDR: 09/10/2003 Date Made Active in Reports: 10/07/2003

Number of Days to Update: 27

Source: California Regional Water Quality Control Board Lahontan Region (6)

Telephone: 530-542-5572 Last EDR Contact: 09/12/2011

Next Scheduled EDR Contact: 12/26/2011 Data Release Frequency: No Update Planned

INDIAN LUST R10: Leaking Underground Storage Tanks on Indian Land LUSTs on Indian land in Alaska, Idaho, Oregon and Washington.

Date of Government Version: 04/14/2020 Date Data Arrived at EDR: 05/20/2020 Date Made Active in Reports: 08/12/2020

Number of Days to Update: 84

Source: EPA Region 10 Telephone: 206-553-2857 Last EDR Contact: 12/16/2020

Next Scheduled EDR Contact: 05/03/2021 Data Release Frequency: Varies

INDIAN LUST R1: Leaking Underground Storage Tanks on Indian Land
A listing of leaking underground storage tank locations on Indian Land.

Date of Government Version: 04/29/2020 Date Data Arrived at EDR: 05/20/2020 Date Made Active in Reports: 08/12/2020

Number of Days to Update: 84

Source: EPA Region 1 Telephone: 617-918-1313 Last EDR Contact: 12/16/2020

Next Scheduled EDR Contact: 05/03/2021 Data Release Frequency: Varies

INDIAN LUST R5: Leaking Underground Storage Tanks on Indian Land

Leaking underground storage tanks located on Indian Land in Michigan, Minnesota and Wisconsin.

Date of Government Version: 04/14/2020 Date Data Arrived at EDR: 05/20/2020 Date Made Active in Reports: 08/12/2020

Number of Days to Update: 84

Source: EPA, Region 5 Telephone: 312-886-7439 Last EDR Contact: 12/16/2020

Next Scheduled EDR Contact: 05/03/2021 Data Release Frequency: Varies

INDIAN LUST R4: Leaking Underground Storage Tanks on Indian Land LUSTs on Indian land in Florida, Mississippi and North Carolina.

Date of Government Version: 04/14/2020 Date Data Arrived at EDR: 05/26/2020 Date Made Active in Reports: 08/12/2020

Number of Days to Update: 78

Source: EPA Region 4 Telephone: 404-562-8677 Last EDR Contact: 12/16/2020

Next Scheduled EDR Contact: 05/03/2021 Data Release Frequency: Varies

INDIAN LUST R9: Leaking Underground Storage Tanks on Indian Land LUSTs on Indian land in Arizona, California, New Mexico and Nevada

Date of Government Version: 04/08/2020 Date Data Arrived at EDR: 05/20/2020 Date Made Active in Reports: 08/12/2020

Number of Days to Update: 84

Source: Environmental Protection Agency Telephone: 415-972-3372

Next Scheduled EDR Contact: 05/03/2021 Data Release Frequency: Varies

INDIAN LUST R8: Leaking Underground Storage Tanks on Indian Land

LUSTs on Indian land in Colorado, Montana, North Dakota, South Dakota, Utah and Wyoming.

Date of Government Version: 04/14/2020 Date Data Arrived at EDR: 05/20/2020 Date Made Active in Reports: 08/12/2020

Number of Days to Update: 84

Source: EPA Region 8 Telephone: 303-312-6271 Last EDR Contact: 12/16/2020

Last EDR Contact: 12/16/2020

Next Scheduled EDR Contact: 05/03/2021 Data Release Frequency: Varies

INDIAN LUST R7: Leaking Underground Storage Tanks on Indian Land LUSTs on Indian land in Iowa, Kansas, and Nebraska

Date of Government Version: 04/15/2020 Date Data Arrived at EDR: 05/20/2020 Date Made Active in Reports: 08/12/2020

Number of Days to Update: 84

Source: EPA Region 7 Telephone: 913-551-7003 Last EDR Contact: 12/16/2020

Next Scheduled EDR Contact: 05/03/2021 Data Release Frequency: Varies

INDIAN LUST R6: Leaking Underground Storage Tanks on Indian Land

LUSTs on Indian land in New Mexico and Oklahoma.

Date of Government Version: 04/08/2020 Date Data Arrived at EDR: 05/20/2020 Date Made Active in Reports: 08/12/2020

Number of Days to Update: 84

Source: EPA Region 6 Telephone: 214-665-6597 Last EDR Contact: 12/16/2020

Next Scheduled EDR Contact: 05/03/2021 Data Release Frequency: Varies

CPS-SLIC: Statewide SLIC Cases (GEOTRACKER)

Cleanup Program Sites (CPS; also known as Site Cleanups [SC] and formerly known as Spills, Leaks, Investigations, and Cleanups [SLIC] sites) included in GeoTracker. GeoTracker is the Water Boards data management system for sites that impact, or have the potential to impact, water quality in California, with emphasis on groundwater.

Date of Government Version: 09/08/2020 Date Data Arrived at EDR: 09/08/2020 Date Made Active in Reports: 11/30/2020

Number of Days to Update: 83

Source: State Water Resources Control Board Telephone: 866-480-1028

Last EDR Contact: 12/04/2020

Next Scheduled EDR Contact: 03/22/2021

Data Release Frequency: Varies

SLIC REG 1: Active Toxic Site Investigations

The SLIC (Spills, Leaks, Investigations and Cleanup) program is designed to protect and restore water quality

from spills, leaks, and similar discharges.

Date of Government Version: 04/03/2003 Date Data Arrived at EDR: 04/07/2003 Date Made Active in Reports: 04/25/2003

Number of Days to Update: 18

Source: California Regional Water Quality Control Board, North Coast Region (1)

Telephone: 707-576-2220 Last EDR Contact: 08/01/2011

Next Scheduled EDR Contact: 11/14/2011 Data Release Frequency: No Update Planned

SLIC REG 2: Spills, Leaks, Investigation & Cleanup Cost Recovery Listing

The SLIC (Spills, Leaks, Investigations and Cleanup) program is designed to protect and restore water quality

from spills, leaks, and similar discharges.

Date of Government Version: 09/30/2004 Date Data Arrived at EDR: 10/20/2004 Date Made Active in Reports: 11/19/2004

Number of Days to Update: 30

Source: Regional Water Quality Control Board San Francisco Bay Region (2)

Telephone: 510-286-0457 Last EDR Contact: 09/19/2011

Next Scheduled EDR Contact: 01/02/2012 Data Release Frequency: No Update Planned

SLIC REG 3: Spills, Leaks, Investigation & Cleanup Cost Recovery Listing

The SLIC (Spills, Leaks, Investigations and Cleanup) program is designed to protect and restore water quality

from spills, leaks, and similar discharges.

Date of Government Version: 05/18/2006 Date Data Arrived at EDR: 05/18/2006 Date Made Active in Reports: 06/15/2006

Number of Days to Update: 28

Source: California Regional Water Quality Control Board Central Coast Region (3)

Telephone: 805-549-3147 Last EDR Contact: 07/18/2011

Next Scheduled EDR Contact: 10/31/2011 Data Release Frequency: No Update Planned

SLIC REG 4: Spills, Leaks, Investigation & Cleanup Cost Recovery Listing

The SLIC (Spills, Leaks, Investigations and Cleanup) program is designed to protect and restore water quality

from spills, leaks, and similar discharges.

Date of Government Version: 11/17/2004 Date Data Arrived at EDR: 11/18/2004 Date Made Active in Reports: 01/04/2005

Number of Days to Update: 47

Source: Region Water Quality Control Board Los Angeles Region (4)

Telephone: 213-576-6600 Last EDR Contact: 07/01/2011

Next Scheduled EDR Contact: 10/17/2011
Data Release Frequency: No Update Planned

SLIC REG 5: Spills, Leaks, Investigation & Cleanup Cost Recovery Listing

The SLIC (Spills, Leaks, Investigations and Cleanup) program is designed to protect and restore water quality

from spills, leaks, and similar discharges.

Date of Government Version: 04/01/2005 Date Data Arrived at EDR: 04/05/2005 Date Made Active in Reports: 04/21/2005

Number of Days to Update: 16

Source: Regional Water Quality Control Board Central Valley Region (5)

Telephone: 916-464-3291 Last EDR Contact: 09/12/2011

Next Scheduled EDR Contact: 12/26/2011 Data Release Frequency: No Update Planned

SLIC REG 6V: Spills, Leaks, Investigation & Cleanup Cost Recovery Listing

The SLIC (Spills, Leaks, Investigations and Cleanup) program is designed to protect and restore water quality

from spills, leaks, and similar discharges.

Date of Government Version: 05/24/2005 Date Data Arrived at EDR: 05/25/2005 Date Made Active in Reports: 06/16/2005

Number of Days to Update: 22

Source: Regional Water Quality Control Board, Victorville Branch

Telephone: 619-241-6583 Last EDR Contact: 08/15/2011

Next Scheduled EDR Contact: 11/28/2011 Data Release Frequency: No Update Planned

SLIC REG 6L: SLIC Sites

The SLIC (Spills, Leaks, Investigations and Cleanup) program is designed to protect and restore water quality

from spills, leaks, and similar discharges.

Date of Government Version: 09/07/2004 Date Data Arrived at EDR: 09/07/2004 Date Made Active in Reports: 10/12/2004

Number of Days to Update: 35

Source: California Regional Water Quality Control Board, Lahontan Region

Telephone: 530-542-5574 Last EDR Contact: 08/15/2011

Next Scheduled EDR Contact: 11/28/2011 Data Release Frequency: No Update Planned

SLIC REG 7: SLIC List

The SLIC (Spills, Leaks, Investigations and Cleanup) program is designed to protect and restore water quality

from spills, leaks, and similar discharges.

Date of Government Version: 11/24/2004 Date Data Arrived at EDR: 11/29/2004 Date Made Active in Reports: 01/04/2005

Number of Days to Update: 36

Source: California Regional Quality Control Board, Colorado River Basin Region

Telephone: 760-346-7491 Last EDR Contact: 08/01/2011

Next Scheduled EDR Contact: 11/14/2011 Data Release Frequency: No Update Planned

SLIC REG 8: Spills, Leaks, Investigation & Cleanup Cost Recovery Listing

The SLIC (Spills, Leaks, Investigations and Cleanup) program is designed to protect and restore water quality

from spills, leaks, and similar discharges.

Date of Government Version: 04/03/2008 Date Data Arrived at EDR: 04/03/2008 Date Made Active in Reports: 04/14/2008

Number of Days to Update: 11

Source: California Region Water Quality Control Board Santa Ana Region (8)

Telephone: 951-782-3298 Last EDR Contact: 09/12/2011

Next Scheduled EDR Contact: 12/26/2011 Data Release Frequency: No Update Planned

SLIC REG 9: Spills, Leaks, Investigation & Cleanup Cost Recovery Listing

The SLIC (Spills, Leaks, Investigations and Cleanup) program is designed to protect and restore water quality

from spills, leaks, and similar discharges.

Date of Government Version: 09/10/2007 Date Data Arrived at EDR: 09/11/2007 Date Made Active in Reports: 09/28/2007

Number of Days to Update: 17

Source: California Regional Water Quality Control Board San Diego Region (9)

Telephone: 858-467-2980 Last EDR Contact: 08/08/2011

Next Scheduled EDR Contact: 11/21/2011
Data Release Frequency: No Update Planned

### State and tribal registered storage tank lists

FEMA UST: Underground Storage Tank Listing

A listing of all FEMA owned underground storage tanks.

Date of Government Version: 07/21/2020 Date Data Arrived at EDR: 09/03/2020 Date Made Active in Reports: 11/25/2020

Number of Days to Update: 83

Source: FEMA

Telephone: 202-646-5797 Last EDR Contact: 01/04/2021

Next Scheduled EDR Contact: 04/19/2021 Data Release Frequency: Varies

UST CLOSURE: Proposed Closure of Underground Storage Tank (UST) Cases

UST cases that are being considered for closure by either the State Water Resources Control Board or the Executive Director have been posted for a 60-day public comment period. UST Case Closures being proposed for consideration by the State Water Resources Control Board. These are primarily UST cases that meet closure criteria under the decisional framework in State Water Board Resolution No. 92-49 and other Board orders. UST Case Closures proposed for consideration by the Executive Director pursuant to State Water Board Resolution No. 2012-0061. These are cases that meet the criteria of the Low-Threat UST Case Closure Policy. UST Case Closure Review Denials and Approved Orders.

Date of Government Version: 09/03/2020 Date Data Arrived at EDR: 09/08/2020 Date Made Active in Reports: 12/03/2020

Number of Days to Update: 86

Source: State Water Resources Control Board

Telephone: 916-327-7844 Last EDR Contact: 12/08/2020

Next Scheduled EDR Contact: 03/22/2021 Data Release Frequency: Varies

MILITARY UST SITES: Military UST Sites (GEOTRACKER)

Military ust sites

Date of Government Version: 09/08/2020 Date Data Arrived at EDR: 09/08/2020 Date Made Active in Reports: 11/30/2020

Number of Days to Update: 83

Source: State Water Resources Control Board

Telephone: 866-480-1028 Last EDR Contact: 12/04/2020

Next Scheduled EDR Contact: 03/22/2021 Data Release Frequency: Varies

UST: Active UST Facilities

Active UST facilities gathered from the local regulatory agencies

Date of Government Version: 09/08/2020 Date Data Arrived at EDR: 09/08/2020 Date Made Active in Reports: 11/30/2020

Number of Days to Update: 83

Source: SWRCB Telephone: 916-341-5851 Last EDR Contact: 12/04/2020

Next Scheduled EDR Contact: 03/22/2021 Data Release Frequency: Semi-Annually

AST: Aboveground Petroleum Storage Tank Facilities

A listing of aboveground storage tank petroleum storage tank locations.

Date of Government Version: 07/06/2016 Date Data Arrived at EDR: 07/12/2016 Date Made Active in Reports: 09/19/2016

Number of Days to Update: 69

Source: California Environmental Protection Agency

Telephone: 916-327-5092 Last EDR Contact: 12/09/2020

Next Scheduled EDR Contact: 03/29/2021 Data Release Frequency: Varies

INDIAN UST R7: Underground Storage Tanks on Indian Land

The Indian Underground Storage Tank (UST) database provides information about underground storage tanks on Indian land in EPA Region 7 (Iowa, Kansas, Missouri, Nebraska, and 9 Tribal Nations).

Date of Government Version: 04/03/2020 Date Data Arrived at EDR: 05/20/2020 Date Made Active in Reports: 08/12/2020

Number of Days to Update: 84

Source: EPA Region 7 Telephone: 913-551-7003 Last EDR Contact: 12/16/2020

Next Scheduled EDR Contact: 05/03/2021 Data Release Frequency: Varies

INDIAN UST R9: Underground Storage Tanks on Indian Land

The Indian Underground Storage Tank (UST) database provides information about underground storage tanks on Indian land in EPA Region 9 (Arizona, California, Hawaii, Nevada, the Pacific Islands, and Tribal Nations).

Date of Government Version: 04/08/2020 Date Data Arrived at EDR: 05/20/2020 Date Made Active in Reports: 08/12/2020

Number of Days to Update: 84

Source: EPA Region 9 Telephone: 415-972-3368 Last EDR Contact: 12/16/2020

Next Scheduled EDR Contact: 05/03/2021 Data Release Frequency: Varies

INDIAN UST R10: Underground Storage Tanks on Indian Land

The Indian Underground Storage Tank (UST) database provides information about underground storage tanks on Indian land in EPA Region 10 (Alaska, Idaho, Oregon, Washington, and Tribal Nations).

Date of Government Version: 04/14/2020 Date Data Arrived at EDR: 05/20/2020 Date Made Active in Reports: 08/12/2020

Number of Days to Update: 84

Source: EPA Region 10 Telephone: 206-553-2857 Last EDR Contact: 12/15/2020

Next Scheduled EDR Contact: 05/03/2021 Data Release Frequency: Varies

INDIAN UST R1: Underground Storage Tanks on Indian Land

The Indian Underground Storage Tank (UST) database provides information about underground storage tanks on Indian land in EPA Region 1 (Connecticut, Maine, Massachusetts, New Hampshire, Rhode Island, Vermont and ten Tribal Nations).

Date of Government Version: 04/29/2020 Date Data Arrived at EDR: 05/20/2020 Date Made Active in Reports: 08/12/2020

Number of Days to Update: 84

Source: EPA, Region 1 Telephone: 617-918-1313 Last EDR Contact: 12/16/2020

Next Scheduled EDR Contact: 05/03/2021 Data Release Frequency: Varies

INDIAN UST R8: Underground Storage Tanks on Indian Land

The Indian Underground Storage Tank (UST) database provides information about underground storage tanks on Indian land in EPA Region 8 (Colorado, Montana, North Dakota, South Dakota, Utah, Wyoming and 27 Tribal Nations).

Date of Government Version: 04/14/2020 Date Data Arrived at EDR: 05/20/2020 Date Made Active in Reports: 08/13/2020

Number of Days to Update: 85

Source: EPA Region 8 Telephone: 303-312-6137 Last EDR Contact: 12/16/2020

Next Scheduled EDR Contact: 05/03/2021 Data Release Frequency: Varies

INDIAN UST R4: Underground Storage Tanks on Indian Land

The Indian Underground Storage Tank (UST) database provides information about underground storage tanks on Indian land in EPA Region 4 (Alabama, Florida, Georgia, Kentucky, Mississippi, North Carolina, South Carolina, Tennessee and Tribal Nations)

Date of Government Version: 04/14/2020 Date Data Arrived at EDR: 05/26/2020 Date Made Active in Reports: 08/12/2020

Number of Days to Update: 78

Source: EPA Region 4 Telephone: 404-562-9424 Last EDR Contact: 12/16/2020

Next Scheduled EDR Contact: 05/03/2021 Data Release Frequency: Varies

INDIAN UST R6: Underground Storage Tanks on Indian Land

The Indian Underground Storage Tank (UST) database provides information about underground storage tanks on Indian land in EPA Region 6 (Louisiana, Arkansas, Oklahoma, New Mexico, Texas and 65 Tribes).

Date of Government Version: 04/08/2020 Date Data Arrived at EDR: 05/20/2020 Date Made Active in Reports: 08/12/2020

Number of Days to Update: 84

Source: EPA Region 6 Telephone: 214-665-7591 Last EDR Contact: 12/16/2020

Next Scheduled EDR Contact: 05/03/2021 Data Release Frequency: Varies

INDIAN UST R5: Underground Storage Tanks on Indian Land

The Indian Underground Storage Tank (UST) database provides information about underground storage tanks on Indian land in EPA Region 5 (Michigan, Minnesota and Wisconsin and Tribal Nations).

Date of Government Version: 04/14/2020 Date Data Arrived at EDR: 05/20/2020 Date Made Active in Reports: 08/12/2020

Number of Days to Update: 84

Source: EPA Region 5 Telephone: 312-886-6136 Last EDR Contact: 12/16/2020

Next Scheduled EDR Contact: 05/03/2021 Data Release Frequency: Varies

State and tribal voluntary cleanup sites

INDIAN VCP R1: Voluntary Cleanup Priority Listing

A listing of voluntary cleanup priority sites located on Indian Land located in Region 1.

Date of Government Version: 07/27/2015 Date Data Arrived at EDR: 09/29/2015 Date Made Active in Reports: 02/18/2016

Number of Days to Update: 142

Source: EPA, Region 1 Telephone: 617-918-1102 Last EDR Contact: 12/15/2020

Next Scheduled EDR Contact: 04/05/2021 Data Release Frequency: Varies

INDIAN VCP R7: Voluntary Cleanup Priority Lisitng

A listing of voluntary cleanup priority sites located on Indian Land located in Region 7.

Date of Government Version: 03/20/2008 Date Data Arrived at EDR: 04/22/2008 Date Made Active in Reports: 05/19/2008

Number of Days to Update: 27

Source: EPA, Region 7 Telephone: 913-551-7365 Last EDR Contact: 04/20/2009

Next Scheduled EDR Contact: 07/20/2009 Data Release Frequency: Varies

VCP: Voluntary Cleanup Program Properties

Contains low threat level properties with either confirmed or unconfirmed releases and the project proponents have request that DTSC oversee investigation and/or cleanup activities and have agreed to provide coverage for DTSC's costs.

Date of Government Version: 10/26/2020 Date Data Arrived at EDR: 10/26/2020 Date Made Active in Reports: 01/13/2021

Number of Days to Update: 79

Source: Department of Toxic Substances Control

Telephone: 916-323-3400 Last EDR Contact: 01/26/2021

Next Scheduled EDR Contact: 05/10/2021 Data Release Frequency: Quarterly

#### State and tribal Brownfields sites

BROWNFIELDS: Considered Brownfieds Sites Listing

A listing of sites the SWRCB considers to be Brownfields since these are sites have come to them through the MOA Process

Date of Government Version: 09/21/2020 Date Data Arrived at EDR: 09/22/2020 Date Made Active in Reports: 12/11/2020

Number of Days to Update: 80

Source: State Water Resources Control Board

Telephone: 916-323-7905 Last EDR Contact: 12/17/2020

Next Scheduled EDR Contact: 04/05/2021 Data Release Frequency: Quarterly

#### ADDITIONAL ENVIRONMENTAL RECORDS

#### Local Brownfield lists

US BROWNFIELDS: A Listing of Brownfields Sites

Brownfields are real property, the expansion, redevelopment, or reuse of which may be complicated by the presence or potential presence of a hazardous substance, pollutant, or contaminant. Cleaning up and reinvesting in these properties takes development pressures off of undeveloped, open land, and both improves and protects the environment. Assessment, Cleanup and Redevelopment Exchange System (ACRES) stores information reported by EPA Brownfields grant recipients on brownfields properties assessed or cleaned up with grant funding as well as information on Targeted Brownfields Assessments performed by EPA Regions. A listing of ACRES Brownfield sites is obtained from Cleanups in My Community. Cleanups in My Community provides information on Brownfields properties for which information is reported back to EPA, as well as areas served by Brownfields grant programs.

Date of Government Version: 09/14/2020 Date Data Arrived at EDR: 09/15/2020 Date Made Active in Reports: 12/10/2020

Number of Days to Update: 86

Source: Environmental Protection Agency

Telephone: 202-566-2777 Last EDR Contact: 12/11/2020

Next Scheduled EDR Contact: 03/29/2021 Data Release Frequency: Semi-Annually

## Local Lists of Landfill / Solid Waste Disposal Sites

WMUDS/SWAT: Waste Management Unit Database

Waste Management Unit Database System. WMUDS is used by the State Water Resources Control Board staff and the Regional Water Quality Control Boards for program tracking and inventory of waste management units. WMUDS is composed of the following databases: Facility Information, Scheduled Inspections Information, Waste Management Unit Information, SWAT Program Information, SWAT Report Summary Information, SWAT Report Summary Data, Chapter 15 (formerly Subchapter 15) Information, Chapter 15 Monitoring Parameters, TPCA Program Information, RCRA Program Information, Closure Information, and Interested Parties Information.

Date of Government Version: 04/01/2000 Date Data Arrived at EDR: 04/10/2000 Date Made Active in Reports: 05/10/2000

Number of Days to Update: 30

Source: State Water Resources Control Board

Telephone: 916-227-4448 Last EDR Contact: 01/25/2021

Next Scheduled EDR Contact: 05/10/2021 Data Release Frequency: No Update Planned

SWRCY: Recycler Database

A listing of recycling facilities in California.

Date of Government Version: 09/08/2020 Date Data Arrived at EDR: 09/08/2020 Date Made Active in Reports: 11/30/2020

Number of Days to Update: 83

Source: Department of Conservation

Telephone: 916-323-3836 Last EDR Contact: 12/08/2020

Next Scheduled EDR Contact: 03/22/2021 Data Release Frequency: Quarterly

HAULERS: Registered Waste Tire Haulers Listing A listing of registered waste tire haulers.

Date of Government Version: 05/28/2020 Date Data Arrived at EDR: 05/29/2020 Date Made Active in Reports: 08/12/2020

Number of Days to Update: 75

Source: Integrated Waste Management Board

Telephone: 916-341-6422 Last EDR Contact: 11/05/2020

Next Scheduled EDR Contact: 02/22/2021 Data Release Frequency: Varies

INDIAN ODI: Report on the Status of Open Dumps on Indian Lands

Location of open dumps on Indian land.

Date of Government Version: 12/31/1998 Date Data Arrived at EDR: 12/03/2007 Date Made Active in Reports: 01/24/2008

Number of Days to Update: 52

Source: Environmental Protection Agency

Telephone: 703-308-8245 Last EDR Contact: 01/25/2021

Next Scheduled EDR Contact: 05/10/2021 Data Release Frequency: Varies

ODI: Open Dump Inventory

An open dump is defined as a disposal facility that does not comply with one or more of the Part 257 or Part 258

Subtitle D Criteria.

Date of Government Version: 06/30/1985 Date Data Arrived at EDR: 08/09/2004 Date Made Active in Reports: 09/17/2004

Number of Days to Update: 39

Source: Environmental Protection Agency

Telephone: 800-424-9346 Last EDR Contact: 06/09/2004 Next Scheduled EDR Contact: N/A

Data Release Frequency: No Update Planned

DEBRIS REGION 9: Torres Martinez Reservation Illegal Dump Site Locations

A listing of illegal dump sites location on the Torres Martinez Indian Reservation located in eastern Riverside County and northern Imperial County, California.

Date of Government Version: 01/12/2009 Date Data Arrived at EDR: 05/07/2009 Date Made Active in Reports: 09/21/2009

Number of Days to Update: 137

Source: EPA, Region 9 Telephone: 415-947-4219 Last EDR Contact: 01/19/2021

Next Scheduled EDR Contact: 05/03/2021 Data Release Frequency: No Update Planned

IHS OPEN DUMPS: Open Dumps on Indian Land

A listing of all open dumps located on Indian Land in the United States.

Date of Government Version: 04/01/2014 Date Data Arrived at EDR: 08/06/2014 Date Made Active in Reports: 01/29/2015

Number of Days to Update: 176

Source: Department of Health & Human Serivces, Indian Health Service

Telephone: 301-443-1452 Last EDR Contact: 10/30/2020

Next Scheduled EDR Contact: 02/08/2021

Data Release Frequency: Varies

#### Local Lists of Hazardous waste / Contaminated Sites

US HIST CDL: National Clandestine Laboratory Register

A listing of clandestine drug lab locations that have been removed from the DEAs National Clandestine Laboratory Register.

Date of Government Version: 03/18/2020 Date Data Arrived at EDR: 03/19/2020 Date Made Active in Reports: 06/09/2020

Number of Days to Update: 82

Source: Drug Enforcement Administration

Telephone: 202-307-1000 Last EDR Contact: 11/16/2020

Next Scheduled EDR Contact: 03/08/2021 Data Release Frequency: No Update Planned

HIST CAL-SITES: Calsites Database

The Calsites database contains potential or confirmed hazardous substance release properties. In 1996, California EPA reevaluated and significantly reduced the number of sites in the Calsites database. No longer updated by the state agency. It has been replaced by ENVIROSTOR.

Date of Government Version: 08/08/2005 Date Data Arrived at EDR: 08/03/2006 Date Made Active in Reports: 08/24/2006

Number of Days to Update: 21

Source: Department of Toxic Substance Control

Telephone: 916-323-3400 Last EDR Contact: 02/23/2009

Next Scheduled EDR Contact: 05/25/2009 Data Release Frequency: No Update Planned

SCH: School Property Evaluation Program

This category contains proposed and existing school sites that are being evaluated by DTSC for possible hazardous materials contamination. In some cases, these properties may be listed in the CalSites category depending on the level of threat to public health and safety or the environment they pose.

Date of Government Version: 10/26/2020 Date Data Arrived at EDR: 10/26/2020 Date Made Active in Reports: 01/13/2021

Number of Days to Update: 79

Source: Department of Toxic Substances Control

Telephone: 916-323-3400 Last EDR Contact: 01/26/2021

Next Scheduled EDR Contact: 05/10/2021 Data Release Frequency: Quarterly

CDL: Clandestine Drug Labs

A listing of drug lab locations. Listing of a location in this database does not indicate that any illegal drug lab materials were or were not present there, and does not constitute a determination that the location either requires or does not require additional cleanup work.

Date of Government Version: 06/30/2019 Date Data Arrived at EDR: 05/28/2020 Date Made Active in Reports: 08/12/2020

Number of Days to Update: 76

Source: Department of Toxic Substances Control

Telephone: 916-255-6504 Last EDR Contact: 01/19/2021

Next Scheduled EDR Contact: 04/19/2021 Data Release Frequency: Varies

CERS HAZ WASTE: CERS HAZ WASTE

List of sites in the California Environmental Protection Agency (CalEPA) Regulated Site Portal which fall under the Hazardous Chemical Management, Hazardous Waste Onsite Treatment, Household Hazardous Waste Collection, Hazardous Waste Generator, and RCRA LQ HW Generator programs.

Date of Government Version: 10/19/2020 Date Data Arrived at EDR: 10/19/2020 Date Made Active in Reports: 01/07/2021

Number of Days to Update: 80

Source: CalEPA Telephone: 916-323-2514 Last EDR Contact: 01/20/2021

Next Scheduled EDR Contact: 05/03/2021 Data Release Frequency: Quarterly

TOXIC PITS: Toxic Pits Cleanup Act Sites

Toxic PITS Cleanup Act Sites. TOXIC PITS identifies sites suspected of containing hazardous substances where cleanup has not yet been completed.

Date of Government Version: 07/01/1995 Date Data Arrived at EDR: 08/30/1995 Date Made Active in Reports: 09/26/1995

Number of Days to Update: 27

Source: State Water Resources Control Board

Telephone: 916-227-4364 Last EDR Contact: 01/26/2009

Next Scheduled EDR Contact: 04/27/2009 Data Release Frequency: No Update Planned

#### US CDL: Clandestine Drug Labs

A listing of clandestine drug lab locations. The U.S. Department of Justice ("the Department") provides this web site as a public service. It contains addresses of some locations where law enforcement agencies reported they found chemicals or other items that indicated the presence of either clandestine drug laboratories or dumpsites. In most cases, the source of the entries is not the Department, and the Department has not verified the entry and does not guarantee its accuracy. Members of the public must verify the accuracy of all entries by, for example, contacting local law enforcement and local health departments.

Date of Government Version: 03/18/2020 Date Data Arrived at EDR: 03/19/2020 Date Made Active in Reports: 06/09/2020

Number of Days to Update: 82

Source: Drug Enforcement Administration

Telephone: 202-307-1000 Last EDR Contact: 11/16/2020

Next Scheduled EDR Contact: 03/08/2021 Data Release Frequency: Quarterly

## PFAS: PFAS Contamination Site Location Listing

A listing of PFAS contaminated sites included in the GeoTracker database.

Date of Government Version: 09/08/2020 Date Data Arrived at EDR: 09/08/2020 Date Made Active in Reports: 12/01/2020

Number of Days to Update: 84

Source: State Water Resources Control Board

Telephone: 866-480-1028 Last EDR Contact: 12/08/2020

Next Scheduled EDR Contact: 03/22/2021

Data Release Frequency: Varies

## Local Lists of Registered Storage Tanks

## SWEEPS UST: SWEEPS UST Listing

Statewide Environmental Evaluation and Planning System. This underground storage tank listing was updated and maintained by a company contacted by the SWRCB in the early 1990's. The listing is no longer updated or maintained. The local agency is the contact for more information on a site on the SWEEPS list.

Date of Government Version: 06/01/1994 Date Data Arrived at EDR: 07/07/2005 Date Made Active in Reports: 08/11/2005

Number of Days to Update: 35

Source: State Water Resources Control Board

Telephone: N/A

Last EDR Contact: 06/03/2005 Next Scheduled EDR Contact: N/A

Data Release Frequency: No Update Planned

### UST MENDOCINO: Mendocino County UST Database

A listing of underground storage tank locations in Mendocino County.

Date of Government Version: 05/20/2020 Date Data Arrived at EDR: 05/20/2020 Date Made Active in Reports: 08/06/2020

Number of Days to Update: 78

Source: Department of Public Health Telephone: 707-463-4466

Last EDR Contact: 11/16/2020

Next Scheduled EDR Contact: 03/08/2021 Data Release Frequency: Annually

## HIST UST: Hazardous Substance Storage Container Database

The Hazardous Substance Storage Container Database is a historical listing of UST sites. Refer to local/county source for current data.

Date of Government Version: 10/15/1990 Date Data Arrived at EDR: 01/25/1991 Date Made Active in Reports: 02/12/1991

Number of Days to Update: 18

Source: State Water Resources Control Board

Telephone: 916-341-5851 Last EDR Contact: 07/26/2001 Next Scheduled EDR Contact: N/A

Data Release Frequency: No Update Planned

SAN FRANCISCO AST: Aboveground Storage Tank Site Listing

Aboveground storage tank sites

Date of Government Version: 11/05/2020 Date Data Arrived at EDR: 11/06/2020 Date Made Active in Reports: 01/26/2021

Number of Days to Update: 81

Source: San Francisco County Department of Public Health

Telephone: 415-252-3896 Last EDR Contact: 10/28/2020

Next Scheduled EDR Contact: 02/15/2021 Data Release Frequency: Varies

CA FID UST: Facility Inventory Database

The Facility Inventory Database (FID) contains a historical listing of active and inactive underground storage tank locations from the State Water Resource Control Board. Refer to local/county source for current data.

Date of Government Version: 10/31/1994 Date Data Arrived at EDR: 09/05/1995 Date Made Active in Reports: 09/29/1995

Number of Days to Update: 24

Source: California Environmental Protection Agency

Telephone: 916-341-5851 Last EDR Contact: 12/28/1998 Next Scheduled EDR Contact: N/A

Data Release Frequency: No Update Planned

CERS TANKS: California Environmental Reporting System (CERS) Tanks

List of sites in the California Environmental Protection Agency (CalEPA) Regulated Site Portal which fall under the Aboveground Petroleum Storage and Underground Storage Tank regulatory programs.

Date of Government Version: 10/19/2020 Date Data Arrived at EDR: 10/19/2020 Date Made Active in Reports: 01/07/2021

Number of Days to Update: 80

Source: California Environmental Protection Agency

Telephone: 916-323-2514 Last EDR Contact: 01/20/2021

Next Scheduled EDR Contact: 05/03/2021 Data Release Frequency: Quarterly

#### Local Land Records

LIENS: Environmental Liens Listing

A listing of property locations with environmental liens for California where DTSC is a lien holder.

Date of Government Version: 08/26/2020 Date Data Arrived at EDR: 08/28/2020 Date Made Active in Reports: 11/17/2020

Number of Days to Update: 81

Source: Department of Toxic Substances Control

Telephone: 916-323-3400 Last EDR Contact: 11/23/2020

Next Scheduled EDR Contact: 03/15/2021

Data Release Frequency: Varies

LIENS 2: CERCLA Lien Information

A Federal CERCLA ('Superfund') lien can exist by operation of law at any site or property at which EPA has spent Superfund monies. These monies are spent to investigate and address releases and threatened releases of contamination. CERCLIS provides information as to the identity of these sites and properties.

Date of Government Version: 10/28/2020 Date Data Arrived at EDR: 11/05/2020 Date Made Active in Reports: 11/25/2020

Number of Days to Update: 20

Source: Environmental Protection Agency

Telephone: 202-564-6023 Last EDR Contact: 01/14/2021

Next Scheduled EDR Contact: 04/12/2021 Data Release Frequency: Semi-Annually

**DEED: Deed Restriction Listing** 

Site Mitigation and Brownfields Reuse Program Facility Sites with Deed Restrictions & Hazardous Waste Management Program Facility Sites with Deed / Land Use Restriction. The DTSC Site Mitigation and Brownfields Reuse Program (SMBRP) list includes sites cleaned up under the program's oversight and generally does not include current or former hazardous waste facilities that required a hazardous waste facility permit. The list represents deed restrictions that are active. Some sites have multiple deed restrictions. The DTSC Hazardous Waste Management Program (HWMP) has developed a list of current or former hazardous waste facilities that have a recorded land use restriction at the local county recorder's office. The land use restrictions on this list were required by the DTSC HWMP as a result of the presence of hazardous substances that remain on site after the facility (or part of the facility) has been closed or cleaned up. The types of land use restriction include deed notice, deed restriction, or a land use restriction that binds current and future owners.

Date of Government Version: 08/31/2020 Date Data Arrived at EDR: 08/31/2020 Date Made Active in Reports: 11/20/2020

Number of Days to Update: 81

Source: DTSC and SWRCB Telephone: 916-323-3400 Last EDR Contact: 12/01/2020

Next Scheduled EDR Contact: 03/15/2021 Data Release Frequency: Semi-Annually

### Records of Emergency Release Reports

HMIRS: Hazardous Materials Information Reporting System

Hazardous Materials Incident Report System. HMIRS contains hazardous material spill incidents reported to DOT.

Date of Government Version: 09/20/2020 Date Data Arrived at EDR: 09/22/2020 Date Made Active in Reports: 12/14/2020

Number of Days to Update: 83

Source: U.S. Department of Transportation

Telephone: 202-366-4555 Last EDR Contact: 12/17/2020

Next Scheduled EDR Contact: 04/05/2021 Data Release Frequency: Quarterly

CHMIRS: California Hazardous Material Incident Report System

California Hazardous Material Incident Reporting System. CHMIRS contains information on reported hazardous material incidents (accidental releases or spills).

Date of Government Version: 09/30/2020 Date Data Arrived at EDR: 10/19/2020 Date Made Active in Reports: 01/07/2021

Number of Days to Update: 80

Source: Office of Emergency Services

Telephone: 916-845-8400 Last EDR Contact: 01/20/2021

Next Scheduled EDR Contact: 05/03/2021 Data Release Frequency: Semi-Annually

LDS: Land Disposal Sites Listing (GEOTRACKER)

Land Disposal sites (Landfills) included in GeoTracker. GeoTracker is the Water Boards data management system for sites that impact, or have the potential to impact, water quality in California, with emphasis on groundwater.

Date of Government Version: 09/08/2020 Date Data Arrived at EDR: 09/08/2020 Date Made Active in Reports: 11/30/2020

Number of Days to Update: 83

Source: State Water Qualilty Control Board

Telephone: 866-480-1028 Last EDR Contact: 12/04/2020

Next Scheduled EDR Contact: 03/22/2021 Data Release Frequency: Quarterly

MCS: Military Cleanup Sites Listing (GEOTRACKER)

Military sites (consisting of: Military UST sites; Military Privatized sites; and Military Cleanup sites [formerly known as DoD non UST]) included in GeoTracker. GeoTracker is the Water Boards data management system for sites that impact, or have the potential to impact, water quality in California, with emphasis on groundwater.

Date of Government Version: 09/08/2020 Date Data Arrived at EDR: 09/08/2020 Date Made Active in Reports: 11/30/2020

Number of Days to Update: 83

Source: State Water Resources Control Board

Telephone: 866-480-1028 Last EDR Contact: 12/04/2020

Next Scheduled EDR Contact: 03/22/2021 Data Release Frequency: Quarterly

#### SPILLS 90: SPILLS90 data from FirstSearch

Spills 90 includes those spill and release records available exclusively from FirstSearch databases. Typically, they may include chemical, oil and/or hazardous substance spills recorded after 1990. Duplicate records that are already included in EDR incident and release records are not included in Spills 90.

Date of Government Version: 06/06/2012 Date Data Arrived at EDR: 01/03/2013 Date Made Active in Reports: 02/22/2013

Number of Days to Update: 50

Source: FirstSearch Telephone: N/A

Last EDR Contact: 01/03/2013 Next Scheduled EDR Contact: N/A

Data Release Frequency: No Update Planned

#### Other Ascertainable Records

#### RCRA NonGen / NLR: RCRA - Non Generators / No Longer Regulated

RCRAInfo is EPA's comprehensive information system, providing access to data supporting the Resource Conservation and Recovery Act (RCRA) of 1976 and the Hazardous and Solid Waste Amendments (HSWA) of 1984. The database includes selective information on sites which generate, transport, store, treat and/or dispose of hazardous waste as defined by the Resource Conservation and Recovery Act (RCRA). Non-Generators do not presently generate hazardous waste.

Date of Government Version: 12/14/2020 Date Data Arrived at EDR: 12/17/2020 Date Made Active in Reports: 12/22/2020

Number of Days to Update: 5

Source: Environmental Protection Agency

Telephone: (415) 495-8895 Last EDR Contact: 12/17/2020

Next Scheduled EDR Contact: 04/05/2021 Data Release Frequency: Quarterly

#### FUDS: Formerly Used Defense Sites

The listing includes locations of Formerly Used Defense Sites properties where the US Army Corps of Engineers is actively working or will take necessary cleanup actions.

Date of Government Version: 09/29/2020 Date Data Arrived at EDR: 11/17/2020 Date Made Active in Reports: 01/25/2021

Number of Days to Update: 69

Source: U.S. Army Corps of Engineers

Telephone: 202-528-4285 Last EDR Contact: 11/17/2020

Next Scheduled EDR Contact: 03/01/2021 Data Release Frequency: Varies

## DOD: Department of Defense Sites

This data set consists of federally owned or administered lands, administered by the Department of Defense, that have any area equal to or greater than 640 acres of the United States, Puerto Rico, and the U.S. Virgin Islands.

Date of Government Version: 12/31/2005 Date Data Arrived at EDR: 11/10/2006 Date Made Active in Reports: 01/11/2007

Number of Days to Update: 62

Source: USGS

Telephone: 888-275-8747 Last EDR Contact: 01/15/2021

Next Scheduled EDR Contact: 04/26/2021 Data Release Frequency: Semi-Annually

### FEDLAND: Federal and Indian Lands

Federally and Indian administrated lands of the United States. Lands included are administrated by: Army Corps of Engineers, Bureau of Reclamation, National Wild and Scenic River, National Wildlife Refuge, Public Domain Land, Wilderness, Wilderness Study Area, Wildlife Management Area, Bureau of Indian Affairs, Bureau of Land Management, Department of Justice, Forest Service, Fish and Wildlife Service, National Park Service.

Date of Government Version: 04/02/2018
Date Data Arrived at EDR: 04/11/2018
Date Made Active in Reports: 11/06/2019

Number of Days to Update: 574

Source: U.S. Geological Survey Telephone: 888-275-8747 Last EDR Contact: 01/07/2021

Next Scheduled EDR Contact: 04/19/2021

Data Release Frequency: N/A

## SCRD DRYCLEANERS: State Coalition for Remediation of Drycleaners Listing

The State Coalition for Remediation of Drycleaners was established in 1998, with support from the U.S. EPA Office of Superfund Remediation and Technology Innovation. It is comprised of representatives of states with established drycleaner remediation programs. Currently the member states are Alabama, Connecticut, Florida, Illinois, Kansas, Minnesota, Missouri, North Carolina, Oregon, South Carolina, Tennessee, Texas, and Wisconsin.

Date of Government Version: 01/01/2017 Date Data Arrived at EDR: 02/03/2017 Date Made Active in Reports: 04/07/2017

Number of Days to Update: 63

Source: Environmental Protection Agency

Telephone: 615-532-8599 Last EDR Contact: 11/09/2020

Next Scheduled EDR Contact: 02/22/2021 Data Release Frequency: Varies

## US FIN ASSUR: Financial Assurance Information

All owners and operators of facilities that treat, store, or dispose of hazardous waste are required to provide proof that they will have sufficient funds to pay for the clean up, closure, and post-closure care of their facilities.

Date of Government Version: 09/21/2020 Date Data Arrived at EDR: 09/22/2020 Date Made Active in Reports: 12/14/2020

Number of Days to Update: 83

Source: Environmental Protection Agency

Telephone: 202-566-1917 Last EDR Contact: 12/17/2020

Next Scheduled EDR Contact: 04/05/2021 Data Release Frequency: Quarterly

#### EPA WATCH LIST: EPA WATCH LIST

EPA maintains a "Watch List" to facilitate dialogue between EPA, state and local environmental agencies on enforcement matters relating to facilities with alleged violations identified as either significant or high priority. Being on the Watch List does not mean that the facility has actually violated the law only that an investigation by EPA or a state or local environmental agency has led those organizations to allege that an unproven violation has in fact occurred. Being on the Watch List does not represent a higher level of concern regarding the alleged violations that were detected, but instead indicates cases requiring additional dialogue between EPA, state and local agencies - primarily because of the length of time the alleged violation has gone unaddressed or unresolved.

Date of Government Version: 08/30/2013
Date Data Arrived at EDR: 03/21/2014
Date Made Active in Reports: 06/17/2014

Number of Days to Update: 88

Source: Environmental Protection Agency

Telephone: 617-520-3000 Last EDR Contact: 11/02/2020

Next Scheduled EDR Contact: 02/15/2021 Data Release Frequency: Quarterly

## 2020 COR ACTION: 2020 Corrective Action Program List

The EPA has set ambitious goals for the RCRA Corrective Action program by creating the 2020 Corrective Action Universe. This RCRA cleanup baseline includes facilities expected to need corrective action. The 2020 universe contains a wide variety of sites. Some properties are heavily contaminated while others were contaminated but have since been cleaned up. Still others have not been fully investigated yet, and may require little or no remediation. Inclusion in the 2020 Universe does not necessarily imply failure on the part of a facility to meet its RCRA obligations.

Date of Government Version: 09/30/2017 Date Data Arrived at EDR: 05/08/2018 Date Made Active in Reports: 07/20/2018

Number of Days to Update: 73

Source: Environmental Protection Agency

Telephone: 703-308-4044 Last EDR Contact: 11/06/2020

Next Scheduled EDR Contact: 02/15/2021 Data Release Frequency: Varies

#### TSCA: Toxic Substances Control Act

Toxic Substances Control Act. TSCA identifies manufacturers and importers of chemical substances included on the TSCA Chemical Substance Inventory list. It includes data on the production volume of these substances by plant site.

Date of Government Version: 12/31/2016 Date Data Arrived at EDR: 06/17/2020 Date Made Active in Reports: 09/10/2020

Number of Days to Update: 85

Source: EPA

Telephone: 202-260-5521 Last EDR Contact: 12/18/2020

Next Scheduled EDR Contact: 03/29/2021 Data Release Frequency: Every 4 Years

## TRIS: Toxic Chemical Release Inventory System

Toxic Release Inventory System. TRIS identifies facilities which release toxic chemicals to the air, water and land in reportable quantities under SARA Title III Section 313.

Date of Government Version: 12/31/2018 Date Data Arrived at EDR: 08/14/2020 Date Made Active in Reports: 11/04/2020

Number of Days to Update: 82

Source: EPA

Telephone: 202-566-0250 Last EDR Contact: 11/17/2020

Next Scheduled EDR Contact: 03/01/2021 Data Release Frequency: Annually

SSTS: Section 7 Tracking Systems

Section 7 of the Federal Insecticide, Fungicide and Rodenticide Act, as amended (92 Stat. 829) requires all registered pesticide-producing establishments to submit a report to the Environmental Protection Agency by March 1st each year. Each establishment must report the types and amounts of pesticides, active ingredients and devices being produced, and those having been produced and sold or distributed in the past year.

Date of Government Version: 10/19/2020 Date Data Arrived at EDR: 10/19/2020 Date Made Active in Reports: 01/04/2021

Number of Days to Update: 77

Source: EPA

Telephone: 202-564-4203 Last EDR Contact: 01/21/2021

Next Scheduled EDR Contact: 05/03/2021 Data Release Frequency: Annually

ROD: Records Of Decision

Record of Decision. ROD documents mandate a permanent remedy at an NPL (Superfund) site containing technical and health information to aid in the cleanup.

Date of Government Version: 10/28/2020 Date Data Arrived at EDR: 11/05/2020 Date Made Active in Reports: 11/25/2020

Number of Days to Update: 20

Source: EPA

Telephone: 703-416-0223 Last EDR Contact: 01/14/2021

Next Scheduled EDR Contact: 03/15/2021 Data Release Frequency: Annually

RMP: Risk Management Plans

When Congress passed the Clean Air Act Amendments of 1990, it required EPA to publish regulations and guidance for chemical accident prevention at facilities using extremely hazardous substances. The Risk Management Program Rule (RMP Rule) was written to implement Section 112(r) of these amendments. The rule, which built upon existing industry codes and standards, requires companies of all sizes that use certain flammable and toxic substances to develop a Risk Management Program, which includes a(n): Hazard assessment that details the potential effects of an accidental release, an accident history of the last five years, and an evaluation of worst-case and alternative accidental releases; Prevention program that includes safety precautions and maintenance, monitoring, and employee training measures; and Emergency response program that spells out emergency health care, employee training measures and procedures for informing the public and response agencies (e.g the fire department) should an accident occur.

Date of Government Version: 11/02/2020 Date Data Arrived at EDR: 11/12/2020 Date Made Active in Reports: 01/25/2021

Number of Days to Update: 74

Source: Environmental Protection Agency

Telephone: 202-564-8600 Last EDR Contact: 01/19/2021

Next Scheduled EDR Contact: 05/03/2021 Data Release Frequency: Varies

RAATS: RCRA Administrative Action Tracking System

RCRA Administration Action Tracking System. RAATS contains records based on enforcement actions issued under RCRA pertaining to major violators and includes administrative and civil actions brought by the EPA. For administration actions after September 30, 1995, data entry in the RAATS database was discontinued. EPA will retain a copy of the database for historical records. It was necessary to terminate RAATS because a decrease in agency resources made it impossible to continue to update the information contained in the database.

Date of Government Version: 04/17/1995 Date Data Arrived at EDR: 07/03/1995 Date Made Active in Reports: 08/07/1995

Number of Days to Update: 35

Source: EPA

Telephone: 202-564-4104 Last EDR Contact: 06/02/2008

Next Scheduled EDR Contact: 09/01/2008 Data Release Frequency: No Update Planned

PRP: Potentially Responsible Parties

A listing of verified Potentially Responsible Parties

Date of Government Version: 04/27/2020 Date Data Arrived at EDR: 05/06/2020 Date Made Active in Reports: 06/09/2020

Number of Days to Update: 34

Source: EPA

Telephone: 202-564-6023 Last EDR Contact: 01/14/2021

Next Scheduled EDR Contact: 02/15/2021 Data Release Frequency: Quarterly

PADS: PCB Activity Database System

PCB Activity Database. PADS Identifies generators, transporters, commercial storers and/or brokers and disposers of PCB's who are required to notify the EPA of such activities.

Date of Government Version: 10/09/2019 Date Data Arrived at EDR: 10/11/2019 Date Made Active in Reports: 12/20/2019

Number of Days to Update: 70

Source: EPA

Telephone: 202-566-0500 Last EDR Contact: 01/08/2021

Next Scheduled EDR Contact: 04/19/2021 Data Release Frequency: Annually

ICIS: Integrated Compliance Information System

The Integrated Compliance Information System (ICIS) supports the information needs of the national enforcement and compliance program as well as the unique needs of the National Pollutant Discharge Elimination System (NPDES) program.

Date of Government Version: 11/18/2016 Date Data Arrived at EDR: 11/23/2016 Date Made Active in Reports: 02/10/2017

Number of Days to Update: 79

Source: Environmental Protection Agency

Telephone: 202-564-2501 Last EDR Contact: 12/30/2020

Next Scheduled EDR Contact: 04/19/2021 Data Release Frequency: Quarterly

FTTS: FIFRA/ TSCA Tracking System - FIFRA (Federal Insecticide, Fungicide, & Rodenticide Act)/TSCA (Toxic Substances Control Act)

FTTS tracks administrative cases and pesticide enforcement actions and compliance activities related to FIFRA, TSCA and EPCRA (Emergency Planning and Community Right-to-Know Act). To maintain currency, EDR contacts the Agency on a quarterly basis.

Date of Government Version: 04/09/2009 Date Data Arrived at EDR: 04/16/2009 Date Made Active in Reports: 05/11/2009

Number of Days to Update: 25

Source: EPA/Office of Prevention, Pesticides and Toxic Substances

Telephone: 202-566-1667 Last EDR Contact: 08/18/2017

Next Scheduled EDR Contact: 12/04/2017 Data Release Frequency: No Update Planned

FTTS INSP: FIFRA/ TSCA Tracking System - FIFRA (Federal Insecticide, Fungicide, & Rodenticide Act)/TSCA (Toxic Substances Control Act) A listing of FIFRA/TSCA Tracking System (FTTS) inspections and enforcements.

Date of Government Version: 04/09/2009 Date Data Arrived at EDR: 04/16/2009 Date Made Active in Reports: 05/11/2009

Number of Days to Update: 25

Source: EPA

Telephone: 202-566-1667 Last EDR Contact: 08/18/2017

Next Scheduled EDR Contact: 12/04/2017 Data Release Frequency: No Update Planned

MLTS: Material Licensing Tracking System

MLTS is maintained by the Nuclear Regulatory Commission and contains a list of approximately 8,100 sites which possess or use radioactive materials and which are subject to NRC licensing requirements. To maintain currency, EDR contacts the Agency on a quarterly basis.

Date of Government Version: 08/05/2020 Date Data Arrived at EDR: 08/10/2020 Date Made Active in Reports: 10/08/2020

Number of Days to Update: 59

Source: Nuclear Regulatory Commission

Telephone: 301-415-7169 Last EDR Contact: 01/19/2021

Next Scheduled EDR Contact: 05/03/2021 Data Release Frequency: Quarterly

COAL ASH DOE: Steam-Electric Plant Operation Data
A listing of power plants that store ash in surface ponds.

Date of Government Version: 12/31/2018 Date Data Arrived at EDR: 12/04/2019 Date Made Active in Reports: 01/15/2020

Number of Days to Update: 42

Source: Department of Energy Telephone: 202-586-8719 Last EDR Contact: 12/01/2020

Next Scheduled EDR Contact: 03/15/2021 Data Release Frequency: Varies

COAL ASH EPA: Coal Combustion Residues Surface Impoundments List

A listing of coal combustion residues surface impoundments with high hazard potential ratings.

Date of Government Version: 01/12/2017 Date Data Arrived at EDR: 03/05/2019 Date Made Active in Reports: 11/11/2019

Number of Days to Update: 251

Source: Environmental Protection Agency

Telephone: N/A

Last EDR Contact: 11/30/2020

Next Scheduled EDR Contact: 03/15/2021 Data Release Frequency: Varies

PCB TRANSFORMER: PCB Transformer Registration Database

The database of PCB transformer registrations that includes all PCB registration submittals.

Date of Government Version: 09/13/2019 Date Data Arrived at EDR: 11/06/2019 Date Made Active in Reports: 02/10/2020

Number of Days to Update: 96

Source: Environmental Protection Agency

Telephone: 202-566-0517 Last EDR Contact: 11/06/2021

Next Scheduled EDR Contact: 02/15/2021 Data Release Frequency: Varies

RADINFO: Radiation Information Database

The Radiation Information Database (RADINFO) contains information about facilities that are regulated by U.S. Environmental Protection Agency (EPA) regulations for radiation and radioactivity.

Date of Government Version: 07/01/2019 Date Data Arrived at EDR: 07/01/2019 Date Made Active in Reports: 09/23/2019

Number of Days to Update: 84

Source: Environmental Protection Agency

Telephone: 202-343-9775 Last EDR Contact: 01/08/2021

Next Scheduled EDR Contact: 04/12/2021 Data Release Frequency: Quarterly

HIST FTTS: FIFRA/TSCA Tracking System Administrative Case Listing

A complete administrative case listing from the FIFRA/TSCA Tracking System (FTTS) for all ten EPA regions. The information was obtained from the National Compliance Database (NCDB). NCDB supports the implementation of FIFRA (Federal Insecticide, Fungicide, and Rodenticide Act) and TSCA (Toxic Substances Control Act). Some EPA regions are now closing out records. Because of that, and the fact that some EPA regions are not providing EPA Headquarters with updated records, it was decided to create a HIST FTTS database. It included records that may not be included in the newer FTTS database updates. This database is no longer updated.

Date of Government Version: 10/19/2006 Date Data Arrived at EDR: 03/01/2007 Date Made Active in Reports: 04/10/2007

Number of Days to Update: 40

Source: Environmental Protection Agency

Telephone: 202-564-2501 Last EDR Contact: 12/17/2007

Next Scheduled EDR Contact: 03/17/2008

Data Release Frequency: No Update Planned

HIST FTTS INSP: FIFRA/TSCA Tracking System Inspection & Enforcement Case Listing

A complete inspection and enforcement case listing from the FIFRA/TSCA Tracking System (FTTS) for all ten EPA regions. The information was obtained from the National Compliance Database (NCDB). NCDB supports the implementation of FIFRA (Federal Insecticide, Fungicide, and Rodenticide Act) and TSCA (Toxic Substances Control Act). Some EPA regions are now closing out records. Because of that, and the fact that some EPA regions are not providing EPA Headquarters with updated records, it was decided to create a HIST FTTS database. It included records that may not be included in the newer FTTS database updates. This database is no longer updated.

Date of Government Version: 10/19/2006 Date Data Arrived at EDR: 03/01/2007 Date Made Active in Reports: 04/10/2007

Number of Days to Update: 40

Source: Environmental Protection Agency

Telephone: 202-564-2501 Last EDR Contact: 12/17/2008

Next Scheduled EDR Contact: 03/17/2008 Data Release Frequency: No Update Planned

DOT OPS: Incident and Accident Data

Department of Transporation, Office of Pipeline Safety Incident and Accident data.

Date of Government Version: 01/02/2020 Date Data Arrived at EDR: 01/28/2020 Date Made Active in Reports: 04/17/2020

Number of Days to Update: 80

Source: Department of Transporation, Office of Pipeline Safety

Telephone: 202-366-4595 Last EDR Contact: 01/27/2021

Next Scheduled EDR Contact: 05/10/2021 Data Release Frequency: Quarterly

CONSENT: Superfund (CERCLA) Consent Decrees

Major legal settlements that establish responsibility and standards for cleanup at NPL (Superfund) sites. Released periodically by United States District Courts after settlement by parties to litigation matters.

Date of Government Version: 09/30/2020 Date Data Arrived at EDR: 10/08/2020 Date Made Active in Reports: 01/04/2021

Number of Days to Update: 88

Source: Department of Justice, Consent Decree Library

Telephone: Varies

Last EDR Contact: 01/04/2021

Next Scheduled EDR Contact: 04/19/2021

Data Release Frequency: Varies

**BRS: Biennial Reporting System** 

The Biennial Reporting System is a national system administered by the EPA that collects data on the generation and management of hazardous waste. BRS captures detailed data from two groups: Large Quantity Generators (LQG) and Treatment, Storage, and Disposal Facilities.

Date of Government Version: 12/31/2017 Date Data Arrived at EDR: 06/22/2020 Date Made Active in Reports: 11/20/2020

Number of Days to Update: 151

Source: EPA/NTIS Telephone: 800-424-9346 Last EDR Contact: 12/23/2020

Next Scheduled EDR Contact: 04/05/2021 Data Release Frequency: Biennially

INDIAN RESERV: Indian Reservations

This map layer portrays Indian administered lands of the United States that have any area equal to or greater than 640 acres.

Date of Government Version: 12/31/2014 Date Data Arrived at EDR: 07/14/2015 Date Made Active in Reports: 01/10/2017

Number of Days to Update: 546

Source: USGS

Telephone: 202-208-3710 Last EDR Contact: 01/08/2021

Next Scheduled EDR Contact: 04/19/2021 Data Release Frequency: Semi-Annually

FUSRAP: Formerly Utilized Sites Remedial Action Program

DOE established the Formerly Utilized Sites Remedial Action Program (FUSRAP) in 1974 to remediate sites where radioactive contamination remained from Manhattan Project and early U.S. Atomic Energy Commission (AEC) operations.

Date of Government Version: 08/08/2017 Date Data Arrived at EDR: 09/11/2018 Date Made Active in Reports: 09/14/2018

Number of Days to Update: 3

Source: Department of Energy Telephone: 202-586-3559 Last EDR Contact: 11/06/2020

Next Scheduled EDR Contact: 02/15/2021 Data Release Frequency: Varies

UMTRA: Uranium Mill Tailings Sites

Uranium ore was mined by private companies for federal government use in national defense programs. When the mills shut down, large piles of the sand-like material (mill tailings) remain after uranium has been extracted from the ore. Levels of human exposure to radioactive materials from the piles are low; however, in some cases tailings were used as construction materials before the potential health hazards of the tailings were recognized.

Date of Government Version: 08/30/2019 Date Data Arrived at EDR: 11/15/2019 Date Made Active in Reports: 01/28/2020

Number of Days to Update: 74

Source: Department of Energy Telephone: 505-845-0011 Last EDR Contact: 11/20/2020

Next Scheduled EDR Contact: 03/01/2021 Data Release Frequency: Varies

LEAD SMELTER 1: Lead Smelter Sites

A listing of former lead smelter site locations.

Date of Government Version: 10/28/2020 Date Data Arrived at EDR: 11/05/2020 Date Made Active in Reports: 11/25/2020

Number of Days to Update: 20

Source: Environmental Protection Agency

Telephone: 703-603-8787 Last EDR Contact: 01/14/2021

Next Scheduled EDR Contact: 04/12/2021 Data Release Frequency: Varies

LEAD SMELTER 2: Lead Smelter Sites

A list of several hundred sites in the U.S. where secondary lead smelting was done from 1931and 1964. These sites

may pose a threat to public health through ingestion or inhalation of contaminated soil or dust

Date of Government Version: 04/05/2001 Date Data Arrived at EDR: 10/27/2010 Date Made Active in Reports: 12/02/2010

Number of Days to Update: 36

Source: American Journal of Public Health Telephone: 703-305-6451

Last EDR Contact: 12/02/2009 Next Scheduled EDR Contact: N/A

Data Release Frequency: No Update Planned

US AIRS (AFS): Aerometric Information Retrieval System Facility Subsystem (AFS)

The database is a sub-system of Aerometric Information Retrieval System (AIRS). AFS contains compliance data on air pollution point sources regulated by the U.S. EPA and/or state and local air regulatory agencies. This information comes from source reports by various stationary sources of air pollution, such as electric power plants, steel mills, factories, and universities, and provides information about the air pollutants they produce. Action, air program, air program pollutant, and general level plant data. It is used to track emissions and compliance data from industrial plants.

Date of Government Version: 10/12/2016 Date Data Arrived at EDR: 10/26/2016 Date Made Active in Reports: 02/03/2017

Number of Days to Update: 100

Source: EPA

Telephone: 202-564-2496 Last EDR Contact: 09/26/2017

Next Scheduled EDR Contact: 01/08/2018 Data Release Frequency: Annually

US AIRS MINOR: Air Facility System Data A listing of minor source facilities.

Date of Government Version: 10/12/2016 Date Data Arrived at EDR: 10/26/2016 Date Made Active in Reports: 02/03/2017

Number of Days to Update: 100

Source: EPA

Telephone: 202-564-2496 Last EDR Contact: 09/26/2017

Next Scheduled EDR Contact: 01/08/2018 Data Release Frequency: Annually

US MINES: Mines Master Index File

Contains all mine identification numbers issued for mines active or opened since 1971. The data also includes violation information.

Date of Government Version: 11/03/2020 Date Data Arrived at EDR: 11/23/2020 Date Made Active in Reports: 01/25/2021

Number of Days to Update: 63

Source: Department of Labor, Mine Safety and Health Administration

Telephone: 303-231-5959 Last EDR Contact: 11/23/2020

Next Scheduled EDR Contact: 03/08/2021 Data Release Frequency: Semi-Annually

MINES VIOLATIONS: MSHA Violation Assessment Data

Mines violation and assessment information. Department of Labor, Mine Safety & Health Administration.

Date of Government Version: 11/24/2020 Date Data Arrived at EDR: 11/30/2020 Date Made Active in Reports: 01/25/2021

Number of Days to Update: 56

Source: DOL, Mine Safety & Health Admi

Telephone: 202-693-9424 Last EDR Contact: 11/24/2020

Next Scheduled EDR Contact: 03/15/2021 Data Release Frequency: Quarterly

#### US MINES 2: Ferrous and Nonferrous Metal Mines Database Listing

This map layer includes ferrous (ferrous metal mines are facilities that extract ferrous metals, such as iron ore or molybdenum) and nonferrous (Nonferrous metal mines are facilities that extract nonferrous metals, such as gold, silver, copper, zinc, and lead) metal mines in the United States.

Date of Government Version: 05/06/2020 Date Data Arrived at EDR: 05/27/2020 Date Made Active in Reports: 08/13/2020

Number of Days to Update: 78

Source: USGS

Telephone: 703-648-7709 Last EDR Contact: 11/25/2020

Next Scheduled EDR Contact: 03/08/2021 Data Release Frequency: Varies

## US MINES 3: Active Mines & Mineral Plants Database Listing

Active Mines and Mineral Processing Plant operations for commodities monitored by the Minerals Information Team of the USGS.

Date of Government Version: 04/14/2011 Date Data Arrived at EDR: 06/08/2011 Date Made Active in Reports: 09/13/2011

Number of Days to Update: 97

Source: USGS

Telephone: 703-648-7709 Last EDR Contact: 11/25/2020

Next Scheduled EDR Contact: 03/08/2021 Data Release Frequency: Varies

#### ABANDONED MINES: Abandoned Mines

An inventory of land and water impacted by past mining (primarily coal mining) is maintained by OSMRE to provide information needed to implement the Surface Mining Control and Reclamation Act of 1977 (SMCRA). The inventory contains information on the location, type, and extent of AML impacts, as well as, information on the cost associated with the reclamation of those problems. The inventory is based upon field surveys by State, Tribal, and OSMRE program officials. It is dynamic to the extent that it is modified as new problems are identified and existing problems are reclaimed.

Date of Government Version: 09/16/2020 Date Data Arrived at EDR: 09/17/2020 Date Made Active in Reports: 12/10/2020

Number of Days to Update: 84

Source: Department of Interior Telephone: 202-208-2609 Last EDR Contact: 12/10/2020

Next Scheduled EDR Contact: 03/22/2021 Data Release Frequency: Quarterly

## FINDS: Facility Index System/Facility Registry System

Facility Index System. FINDS contains both facility information and 'pointers' to other sources that contain more detail. EDR includes the following FINDS databases in this report: PCS (Permit Compliance System), AIRS (Aerometric Information Retrieval System), DOCKET (Enforcement Docket used to manage and track information on civil judicial enforcement cases for all environmental statutes), FURS (Federal Underground Injection Control), C-DOCKET (Criminal Docket System used to track criminal enforcement actions for all environmental statutes), FFIS (Federal Facilities Information System), STATE (State Environmental Laws and Statutes), and PADS (PCB Activity Data System).

Date of Government Version: 11/04/2020 Date Data Arrived at EDR: 12/01/2020 Date Made Active in Reports: 01/25/2021

Number of Days to Update: 55

Source: EPA

Telephone: (415) 947-8000 Last EDR Contact: 12/01/2020

Next Scheduled EDR Contact: 03/15/2021 Data Release Frequency: Quarterly

UXO: Unexploded Ordnance Sites

A listing of unexploded ordnance site locations

Date of Government Version: 12/31/2018 Date Data Arrived at EDR: 07/02/2020 Date Made Active in Reports: 09/17/2020

Number of Days to Update: 77

Source: Department of Defense Telephone: 703-704-1564 Last EDR Contact: 01/15/2021

Next Scheduled EDR Contact: 04/26/2021 Data Release Frequency: Varies

DOCKET HWC: Hazardous Waste Compliance Docket Listing

A complete list of the Federal Agency Hazardous Waste Compliance Docket Facilities.

Date of Government Version: 05/31/2018 Date Data Arrived at EDR: 07/26/2018 Date Made Active in Reports: 10/05/2018

Number of Days to Update: 71

Source: Environmental Protection Agency

Telephone: 202-564-0527 Last EDR Contact: 11/17/2020

Next Scheduled EDR Contact: 03/08/2021 Data Release Frequency: Varies

ECHO: Enforcement & Compliance History Information

ECHO provides integrated compliance and enforcement information for about 800,000 regulated facilities nationwide.

Date of Government Version: 10/03/2020 Date Data Arrived at EDR: 10/06/2020 Date Made Active in Reports: 01/04/2021

Number of Days to Update: 90

Source: Environmental Protection Agency

Telephone: 202-564-2280 Last EDR Contact: 01/08/2021

Next Scheduled EDR Contact: 04/19/2021 Data Release Frequency: Quarterly

FUELS PROGRAM: EPA Fuels Program Registered Listing

This listing includes facilities that are registered under the Part 80 (Code of Federal Regulations) EPA Fuels

Programs. All companies now are required to submit new and updated registrations.

Date of Government Version: 11/13/2020 Date Data Arrived at EDR: 11/13/2020 Date Made Active in Reports: 01/25/2021

Number of Days to Update: 73

Source: EPA
Telephone: 800-38

Telephone: 800-385-6164 Last EDR Contact: 11/13/2020

Next Scheduled EDR Contact: 03/01/2021 Data Release Frequency: Quarterly

CA BOND EXP. PLAN: Bond Expenditure Plan

Department of Health Services developed a site-specific expenditure plan as the basis for an appropriation of

Hazardous Substance Cleanup Bond Act funds. It is not updated.

Date of Government Version: 01/01/1989 Date Data Arrived at EDR: 07/27/1994 Date Made Active in Reports: 08/02/1994

Number of Days to Update: 6

Source: Department of Health Services

Telephone: 916-255-2118 Last EDR Contact: 05/31/1994 Next Scheduled EDR Contact: N/A

Data Release Frequency: No Update Planned

CORTESE: "Cortese" Hazardous Waste & Substances Sites List

The sites for the list are designated by the State Water Resource Control Board (LUST), the Integrated Waste

Board (SWF/LS), and the Department of Toxic Substances Control (Cal-Sites).

Date of Government Version: 06/22/2020 Date Data Arrived at EDR: 06/22/2020 Date Made Active in Reports: 09/04/2020

Number of Days to Update: 74

Source: CAL EPA/Office of Emergency Information

Telephone: 916-323-3400 Last EDR Contact: 12/17/2020

Next Scheduled EDR Contact: 04/05/2021 Data Release Frequency: Quarterly

CUPA LIVERMORE-PLEASANTON: CUPA Facility Listing

list of facilities associated with the various CUPA programs in Livermore-Pleasanton

Date of Government Version: 05/01/2019 Date Data Arrived at EDR: 05/14/2019 Date Made Active in Reports: 07/17/2019

Number of Days to Update: 64

Source: Livermore-Pleasanton Fire Department

Telephone: 925-454-2361 Last EDR Contact: 11/13/2020

Next Scheduled EDR Contact: 02/22/2021 Data Release Frequency: Varies

DRYCLEAN AVAQMD: Antelope Valley Air Quality Management District Drycleaner Listing A listing of dry cleaners in the Antelope Valley Air Quality Management District.

Date of Government Version: 08/25/2020 Date Data Arrived at EDR: 08/26/2020 Date Made Active in Reports: 11/13/2020

Number of Days to Update: 79

Source: Antelope Valley Air Quality Management District

Telephone: 661-723-8070 Last EDR Contact: 11/23/2020

Next Scheduled EDR Contact: 03/15/2021 Data Release Frequency: Varies

DRYCLEAN SOUTH COAST: South Coast Air Quality Management District Drycleaner Listing

A listing of dry cleaners in the South Coast Air Quality Management District

Date of Government Version: 08/19/2020 Date Data Arrived at EDR: 08/21/2020 Date Made Active in Reports: 09/04/2020

Number of Days to Update: 14

Source: South Coast Air Quality Management District

Telephone: 909-396-3211 Last EDR Contact: 11/16/2020

Next Scheduled EDR Contact: 03/08/2021 Data Release Frequency: Varies

DRYCLEANERS: Cleaner Facilities

A list of drycleaner related facilities that have EPA ID numbers. These are facilities with certain SIC codes: power laundries, family and commercial; garment pressing and cleaner's agents; linen supply; coin-operated laundries and cleaning; drycleaning plants, except rugs; carpet and upholster cleaning; industrial launderers; laundry and garment services.

Date of Government Version: 08/06/2020 Date Data Arrived at EDR: 08/28/2020 Date Made Active in Reports: 11/17/2020

Number of Days to Update: 81

Source: Department of Toxic Substance Control

Telephone: 916-327-4498 Last EDR Contact: 11/23/2020

Next Scheduled EDR Contact: 03/15/2021 Data Release Frequency: Annually

EMI: Emissions Inventory Data

Toxics and criteria pollutant emissions data collected by the ARB and local air pollution agencies.

Date of Government Version: 12/31/2018 Date Data Arrived at EDR: 06/16/2020 Date Made Active in Reports: 08/28/2020

Number of Days to Update: 73

Source: California Air Resources Board

Telephone: 916-322-2990 Last EDR Contact: 12/18/2020

Next Scheduled EDR Contact: 03/29/2021 Data Release Frequency: Varies

ENF: Enforcement Action Listing

A listing of Water Board Enforcement Actions. Formal is everything except Oral/Verbal Communication, Notice of Violation, Expedited Payment Letter, and Staff Enforcement Letter.

Date of Government Version: 10/16/2020 Date Data Arrived at EDR: 10/19/2020 Date Made Active in Reports: 01/07/2021

Number of Days to Update: 80

Source: State Water Resoruces Control Board

Telephone: 916-445-9379 Last EDR Contact: 01/20/2021

Next Scheduled EDR Contact: 05/03/2021 Data Release Frequency: Varies

Financial Assurance 1: Financial Assurance Information Listing

Financial Assurance information

Date of Government Version: 10/13/2020 Date Data Arrived at EDR: 10/14/2020 Date Made Active in Reports: 01/04/2021

Number of Days to Update: 82

Source: Department of Toxic Substances Control

Telephone: 916-255-3628 Last EDR Contact: 01/22/2021

Next Scheduled EDR Contact: 05/03/2021 Data Release Frequency: Varies

Financial Assurance 2: Financial Assurance Information Listing

A listing of financial assurance information for solid waste facilities. Financial assurance is intended to ensure that resources are available to pay for the cost of closure, post-closure care, and corrective measures if the owner or operator of a regulated facility is unable or unwilling to pay.

Date of Government Version: 08/05/2020 Date Data Arrived at EDR: 08/05/2020 Date Made Active in Reports: 10/23/2020

Number of Days to Update: 79

Source: California Integrated Waste Management Board

Telephone: 916-341-6066 Last EDR Contact: 11/04/2020

Next Scheduled EDR Contact: 02/22/2021 Data Release Frequency: Varies

HAZNET: Facility and Manifest Data

Facility and Manifest Data. The data is extracted from the copies of hazardous waste manifests received each year by the DTSC. The annual volume of manifests is typically 700,000 - 1,000,000 annually, representing approximately 350,000 - 500,000 shipments. Data are from the manifests submitted without correction, and therefore many contain some invalid values for data elements such as generator ID, TSD ID, waste category, and disposal method. This database begins with calendar year 1993.

Date of Government Version: 12/31/2019 Date Data Arrived at EDR: 04/15/2020 Date Made Active in Reports: 07/02/2020

Number of Days to Update: 78

Source: California Environmental Protection Agency

Telephone: 916-255-1136 Last EDR Contact: 01/05/2021

Next Scheduled EDR Contact: 04/19/2021 Data Release Frequency: Annually

ICE: ICE

Contains data pertaining to the Permitted Facilities with Inspections / Enforcements sites tracked in Envirostor.

Date of Government Version: 08/17/2020 Date Data Arrived at EDR: 08/17/2020 Date Made Active in Reports: 11/05/2020

Number of Days to Update: 80

Source: Department of Toxic Subsances Control

Telephone: 877-786-9427 Last EDR Contact: 11/13/2020

Next Scheduled EDR Contact: 03/01/2021 Data Release Frequency: Quarterly

HIST CORTESE: Hazardous Waste & Substance Site List

The sites for the list are designated by the State Water Resource Control Board [LUST], the Integrated Waste Board [SWF/LS], and the Department of Toxic Substances Control [CALSITES]. This listing is no longer updated by the state agency.

Date of Government Version: 04/01/2001 Date Data Arrived at EDR: 01/22/2009 Date Made Active in Reports: 04/08/2009

Number of Days to Update: 76

Source: Department of Toxic Substances Control

Telephone: 916-323-3400 Last EDR Contact: 01/22/2009 Next Scheduled EDR Contact: N/A

Data Release Frequency: No Update Planned

HWP: EnviroStor Permitted Facilities Listing

Detailed information on permitted hazardous waste facilities and corrective action ("cleanups") tracked in EnviroStor.

Date of Government Version: 08/17/2020 Date Data Arrived at EDR: 08/17/2020 Date Made Active in Reports: 11/05/2020

Number of Days to Update: 80

Source: Department of Toxic Substances Control

Telephone: 916-323-3400 Last EDR Contact: 11/13/2020

Next Scheduled EDR Contact: 03/01/2021 Data Release Frequency: Quarterly

HWT: Registered Hazardous Waste Transporter Database

A listing of hazardous waste transporters. In California, unless specifically exempted, it is unlawful for any person to transport hazardous wastes unless the person holds a valid registration issued by DTSC. A hazardous waste transporter registration is valid for one year and is assigned a unique registration number.

Date of Government Version: 10/05/2020 Date Data Arrived at EDR: 10/06/2020 Date Made Active in Reports: 12/23/2020

Number of Days to Update: 78

Source: Department of Toxic Substances Control

Telephone: 916-440-7145 Last EDR Contact: 01/05/2021

Next Scheduled EDR Contact: 04/19/2021 Data Release Frequency: Quarterly

MINES: Mines Site Location Listing

A listing of mine site locations from the Office of Mine Reclamation.

Date of Government Version: 09/08/2020 Date Data Arrived at EDR: 09/08/2020 Date Made Active in Reports: 11/30/2020

Number of Days to Update: 83

Source: Department of Conservation Telephone: 916-322-1080

Last EDR Contact: 12/08/2020

Next Scheduled EDR Contact: 03/22/2021 Data Release Frequency: Quarterly

MWMP: Medical Waste Management Program Listing

The Medical Waste Management Program (MWMP) ensures the proper handling and disposal of medical waste by permitting and inspecting medical waste Offsite Treatment Facilities (PDF) and Transfer Stations (PDF) throughout the

state. MWMP also oversees all Medical Waste Transporters.

Date of Government Version: 08/31/2020 Date Data Arrived at EDR: 08/31/2020 Date Made Active in Reports: 11/20/2020

Number of Days to Update: 81

Source: Department of Public Health

Telephone: 916-558-1784 Last EDR Contact: 12/01/2020

Next Scheduled EDR Contact: 03/15/2021 Data Release Frequency: Varies

NPDES: NPDES Permits Listing

A listing of NPDES permits, including stormwater.

Date of Government Version: 11/09/2020 Date Data Arrived at EDR: 11/10/2020 Date Made Active in Reports: 01/27/2021

Number of Days to Update: 78

Source: State Water Resources Control Board

Telephone: 916-445-9379 Last EDR Contact: 11/09/2020

Next Scheduled EDR Contact: 02/22/2021 Data Release Frequency: Quarterly

PEST LIC: Pesticide Regulation Licenses Listing

A listing of licenses and certificates issued by the Department of Pesticide Regulation. The DPR issues licenses and/or certificates to: Persons and businesses that apply or sell pesticides; Pest control dealers and brokers;

Persons who advise on agricultural pesticide applications.

Date of Government Version: 08/31/2020 Date Data Arrived at EDR: 08/31/2020 Date Made Active in Reports: 11/20/2020

Number of Days to Update: 81

Source: Department of Pesticide Regulation

Telephone: 916-445-4038 Last EDR Contact: 12/01/2020

Next Scheduled EDR Contact: 03/15/2021 Data Release Frequency: Quarterly

PROC: Certified Processors Database A listing of certified processors.

> Date of Government Version: 09/08/2020 Date Data Arrived at EDR: 09/08/2020 Date Made Active in Reports: 12/01/2020

Number of Days to Update: 84

Source: Department of Conservation

Telephone: 916-323-3836 Last EDR Contact: 12/08/2020

Next Scheduled EDR Contact: 03/22/2021 Data Release Frequency: Quarterly

NOTIFY 65: Proposition 65 Records

Listings of all Proposition 65 incidents reported to counties by the State Water Resources Control Board and the Regional Water Quality Control Board. This database is no longer updated by the reporting agency.

Date of Government Version: 12/07/2020 Date Data Arrived at EDR: 12/09/2020 Date Made Active in Reports: 12/10/2020

Number of Days to Update: 1

Source: State Water Resources Control Board

Telephone: 916-445-3846 Last EDR Contact: 12/07/2020

Next Scheduled EDR Contact: 03/29/2021 Data Release Frequency: No Update Planned

UIC: UIC Listing

A listing of wells identified as underground injection wells, in the California Oil and Gas Wells database.

Date of Government Version: 09/08/2020 Date Data Arrived at EDR: 09/08/2020 Date Made Active in Reports: 12/01/2020

Number of Days to Update: 84

Source: Deaprtment of Conservation

Telephone: 916-445-2408 Last EDR Contact: 12/08/2020

Next Scheduled EDR Contact: 03/22/2021 Data Release Frequency: Varies

UIC GEO: Underground Injection Control Sites (GEOTRACKER)

Underground control injection sites

Date of Government Version: 09/08/2020 Date Data Arrived at EDR: 09/08/2020 Date Made Active in Reports: 11/30/2020

Number of Days to Update: 83

Source: State Water Resource Control Board

Telephone: 866-480-1028 Last EDR Contact: 12/04/2020

Next Scheduled EDR Contact: 03/22/2021

Data Release Frequency: Varies

WASTEWATER PITS: Oil Wastewater Pits Listing

Water officials discovered that oil producers have been dumping chemical-laden wastewater into hundreds of unlined pits that are operating without proper permits. Inspections completed by the Central Valley Regional Water Quality Control Board revealed the existence of previously unidentified waste sites. The water boards review found that more than one-third of the region's active disposal pits are operating without permission.

Date of Government Version: 11/19/2019 Date Data Arrived at EDR: 01/07/2020 Date Made Active in Reports: 03/09/2020

Number of Days to Update: 62

Source: RWQCB, Central Valley Region

Telephone: 559-445-5577 Last EDR Contact: 01/08/2021

Next Scheduled EDR Contact: 04/19/2021 Data Release Frequency: Varies

WDS: Waste Discharge System

Sites which have been issued waste discharge requirements.

Date of Government Version: 06/19/2007 Date Data Arrived at EDR: 06/20/2007 Date Made Active in Reports: 06/29/2007

Number of Days to Update: 9

Source: State Water Resources Control Board

Telephone: 916-341-5227 Last EDR Contact: 11/13/2020

Next Scheduled EDR Contact: 03/01/2021 Data Release Frequency: No Update Planned

WIP: Well Investigation Program Case List

Well Investigation Program case in the San Gabriel and San Fernando Valley area.

Date of Government Version: 07/03/2009 Date Data Arrived at EDR: 07/21/2009 Date Made Active in Reports: 08/03/2009

Number of Days to Update: 13

Source: Los Angeles Water Quality Control Board

Telephone: 213-576-6726 Last EDR Contact: 12/15/2020

Next Scheduled EDR Contact: 04/05/2021 Data Release Frequency: No Update Planned

MILITARY PRIV SITES: Military Privatized Sites (GEOTRACKER)

Military privatized sites

Date of Government Version: 09/08/2020 Date Data Arrived at EDR: 09/08/2020 Date Made Active in Reports: 11/30/2020

Number of Days to Update: 83

Source: State Water Resources Control Board

Telephone: 866-480-1028 Last EDR Contact: 12/04/2020

Next Scheduled EDR Contact: 03/22/2021

Data Release Frequency: Varies

PROJECT: Project Sites (GEOTRACKER)

Projects sites

Date of Government Version: 09/08/2020 Date Data Arrived at EDR: 09/08/2020 Date Made Active in Reports: 11/30/2020

Number of Days to Update: 83

Source: State Water Resources Control Board

Telephone: 866-480-1028 Last EDR Contact: 12/04/2020

Next Scheduled EDR Contact: 03/22/2021 Data Release Frequency: Varies

WDR: Waste Discharge Requirements Listing

In general, the Waste Discharge Requirements (WDRs) Program (sometimes also referred to as the "Non Chapter 15 (Non 15) Program") regulates point discharges that are exempt pursuant to Subsection 20090 of Title 27 and not subject to the Federal Water Pollution Control Act. Exemptions from Title 27 may be granted for nine categories of discharges (e.g., sewage, wastewater, etc.) that meet, and continue to meet, the preconditions listed for each specific exemption. The scope of the WDRs Program also includes the discharge of wastes classified as inert, pursuant to section 20230 of Title 27.

Date of Government Version: 09/08/2020 Date Data Arrived at EDR: 09/08/2020 Date Made Active in Reports: 12/01/2020

Number of Days to Update: 84

Source: State Water Resources Control Board

Telephone: 916-341-5810 Last EDR Contact: 12/08/2020

Next Scheduled EDR Contact: 03/22/2021 Data Release Frequency: Quarterly

CIWQS: California Integrated Water Quality System

The California Integrated Water Quality System (CIWQS) is a computer system used by the State and Regional Water Quality Control Boards to track information about places of environmental interest, manage permits and other orders, track inspections, and manage violations and enforcement activities.

Date of Government Version: 08/31/2020 Date Data Arrived at EDR: 08/31/2020 Date Made Active in Reports: 11/20/2020

Number of Days to Update: 81

Source: State Water Resources Control Board

Telephone: 866-794-4977 Last EDR Contact: 12/01/2020

Next Scheduled EDR Contact: 03/01/2021

Data Release Frequency: Varies

CERS: CalEPA Regulated Site Portal Data

The CalEPA Regulated Site Portal database combines data about environmentally regulated sites and facilities in California into a single database. It combines data from a variety of state and federal databases, and provides an overview of regulated activities across the spectrum of environmental programs for any given location in California. These activities include hazardous materials and waste, state and federal cleanups, impacted ground and surface waters, and toxic materials

Date of Government Version: 10/19/2020 Date Data Arrived at EDR: 10/19/2020 Date Made Active in Reports: 01/07/2021

Number of Days to Update: 80

Source: California Environmental Protection Agency

Telephone: 916-323-2514 Last EDR Contact: 01/20/2021

Next Scheduled EDR Contact: 05/03/2021 Data Release Frequency: Varies

NON-CASE INFO: Non-Case Information Sites (GEOTRACKER)

Non-Case Information sites

Date of Government Version: 09/08/2020 Date Data Arrived at EDR: 09/08/2020 Date Made Active in Reports: 11/30/2020

Number of Days to Update: 83

Source: State Water Resources Control Board

Telephone: 866-480-1028 Last EDR Contact: 12/04/2020

Next Scheduled EDR Contact: 03/22/2021 Data Release Frequency: Varies

OTHER OIL GAS: Other Oil & Gas Projects Sites (GEOTRACKER)

Other Oil & Gas Projects sites

Date of Government Version: 09/08/2020 Date Data Arrived at EDR: 09/08/2020 Date Made Active in Reports: 11/30/2020

Number of Days to Update: 83

Source: State Water Resources Control Board

Telephone: 866-480-1028 Last EDR Contact: 12/04/2020

Next Scheduled EDR Contact: 03/22/2021

Data Release Frequency: Varies

PROD WATER PONDS: Produced Water Ponds Sites (GEOTRACKER)

Produced water ponds sites

Date of Government Version: 09/08/2020 Date Data Arrived at EDR: 09/08/2020 Date Made Active in Reports: 11/30/2020

Number of Days to Update: 83

Source: State Water Resources Control Board

Telephone: 866-480-1028 Last EDR Contact: 12/04/2020

Next Scheduled EDR Contact: 03/22/2021 Data Release Frequency: Varies

SAMPLING POINT: Sampling Point? Public Sites (GEOTRACKER)

Sampling point - public sites

Date of Government Version: 09/08/2020 Date Data Arrived at EDR: 09/08/2020 Date Made Active in Reports: 11/30/2020

Number of Days to Update: 83

Source: State Water Resources Control Board

Telephone: 866-480-1028 Last EDR Contact: 12/04/2020

Next Scheduled EDR Contact: 03/22/2021

Data Release Frequency: Varies

WELL STIM PROJ: Well Stimulation Project (GEOTRACKER)

Includes areas of groundwater monitoring plans, a depiction of the monitoring network, and the facilities, boundaries, and subsurface characteristics of the oilfield and the features (oil and gas wells, produced water ponds, UIC

wells, water supply wells, etc?) being monitored

Date of Government Version: 09/08/2020 Date Data Arrived at EDR: 09/08/2020 Date Made Active in Reports: 11/30/2020

Number of Days to Update: 83

Source: State Water Resources Control Board

Telephone: 866-480-1028 Last EDR Contact: 12/04/2020

Next Scheduled EDR Contact: 03/22/2021

Data Release Frequency: Varies

HWTS: Hazardous Waste Tracking System

DTSC maintains the Hazardous Waste Tracking System that stores ID number information since the early 1980s and manifest data since 1993. The system collects both manifest copies from the generator and destination facility.

Date of Government Version: 10/13/2020 Date Data Arrived at EDR: 10/14/2020 Date Made Active in Reports: 11/03/2020

Number of Days to Update: 20

Source: Department of Toxic Substances Control

Telephone: 916-324-2444 Last EDR Contact: 01/19/2021

Next Scheduled EDR Contact: 04/19/2021 Data Release Frequency: Varies

MINES MRDS: Mineral Resources Data System

Mineral Resources Data System

Date of Government Version: 04/06/2018
Date Data Arrived at EDR: 10/21/2019
Date Made Active in Reports: 10/24/2019

Number of Days to Update: 3

Source: USGS

Telephone: 703-648-6533 Last EDR Contact: 11/25/2020

Next Scheduled EDR Contact: 03/08/2021 Data Release Frequency: Varies

PCS ENF: Enforcement data

No description is available for this data

Date of Government Version: 12/31/2014 Date Data Arrived at EDR: 02/05/2015 Date Made Active in Reports: 03/06/2015

Number of Days to Update: 29

Source: EPA

Telephone: 202-564-2497 Last EDR Contact: 12/30/2020

Next Scheduled EDR Contact: 04/19/2021 Data Release Frequency: Varies

PCS INACTIVE: Listing of Inactive PCS Permits

An inactive permit is a facility that has shut down or is no longer discharging.

Date of Government Version: 11/05/2014 Date Data Arrived at EDR: 01/06/2015 Date Made Active in Reports: 05/06/2015

Number of Days to Update: 120

Source: EPA

Telephone: 202-564-2496 Last EDR Contact: 01/04/2021

Next Scheduled EDR Contact: 04/19/2021 Data Release Frequency: Semi-Annually

PCS: Permit Compliance System

PCS is a computerized management information system that contains data on National Pollutant Discharge Elimination System (NPDES) permit holding facilities. PCS tracks the permit, compliance, and enforcement status of NPDES facilities.

Date of Government Version: 07/14/2011 Date Data Arrived at EDR: 08/05/2011 Date Made Active in Reports: 09/29/2011

Number of Days to Update: 55

Source: EPA, Office of Water Telephone: 202-564-2496 Last EDR Contact: 01/04/2021

Next Scheduled EDR Contact: 04/19/2021 Data Release Frequency: Semi-Annually

#### **EDR HIGH RISK HISTORICAL RECORDS**

#### **EDR Exclusive Records**

## EDR MGP: EDR Proprietary Manufactured Gas Plants

The EDR Proprietary Manufactured Gas Plant Database includes records of coal gas plants (manufactured gas plants) compiled by EDR's researchers. Manufactured gas sites were used in the United States from the 1800's to 1950's to produce a gas that could be distributed and used as fuel. These plants used whale oil, rosin, coal, or a mixture of coal, oil, and water that also produced a significant amount of waste. Many of the byproducts of the gas production, such as coal tar (oily waste containing volatile and non-volatile chemicals), sludges, oils and other compounds are potentially hazardous to human health and the environment. The byproduct from this process was frequently disposed of directly at the plant site and can remain or spread slowly, serving as a continuous source of soil and groundwater contamination.

Date of Government Version: N/A Date Data Arrived at EDR: N/A Date Made Active in Reports: N/A Number of Days to Update: N/A

Source: EDR, Inc. Telephone: N/A Last EDR Contact: N/A

Next Scheduled EDR Contact: N/A

Data Release Frequency: No Update Planned

#### EDR Hist Auto: EDR Exclusive Historical Auto Stations

EDR has searched selected national collections of business directories and has collected listings of potential gas station/filling station/service station sites that were available to EDR researchers. EDR's review was limited to those categories of sources that might, in EDR's opinion, include gas station/filling station/service station establishments. The categories reviewed included, but were not limited to gas, gas station, gasoline station, filling station, auto, automobile repair, auto service station, service station, etc. This database falls within a category of information EDR classifies as "High Risk Historical Records", or HRHR. EDR's HRHR effort presents unique and sometimes proprietary data about past sites and operations that typically create environmental concerns, but may not show up in current government records searches.

Date of Government Version: N/A Date Data Arrived at EDR: N/A Date Made Active in Reports: N/A

Number of Days to Update: N/A

Source: EDR, Inc. Telephone: N/A Last EDR Contact: N/A

Next Scheduled EDR Contact: N/A Data Release Frequency: Varies

## EDR Hist Cleaner: EDR Exclusive Historical Cleaners

EDR has searched selected national collections of business directories and has collected listings of potential dry cleaner sites that were available to EDR researchers. EDR's review was limited to those categories of sources that might, in EDR's opinion, include dry cleaning establishments. The categories reviewed included, but were not limited to dry cleaners, cleaners, laundry, laundromat, cleaning/laundry, wash & dry etc. This database falls within a category of information EDR classifies as "High Risk Historical Records", or HRHR. EDR's HRHR effort presents unique and sometimes proprietary data about past sites and operations that typically create environmental concerns, but may not show up in current government records searches.

Date of Government Version: N/A
Date Data Arrived at EDR: N/A
Date Made Active in Reports: N/A
Number of Days to Update: N/A

Source: EDR, Inc. Telephone: N/A Last EDR Contact: N/A

Next Scheduled EDR Contact: N/A Data Release Frequency: Varies

#### **EDR RECOVERED GOVERNMENT ARCHIVES**

#### Exclusive Recovered Govt. Archives

RGA LF: Recovered Government Archive Solid Waste Facilities List

The EDR Recovered Government Archive Landfill database provides a list of landfills derived from historical databases and includes many records that no longer appear in current government lists. Compiled from Records formerly available from the Department of Resources Recycling and Recovery in California.

Date of Government Version: N/A
Date Data Arrived at EDR: 07/01/2013
Date Made Active in Reports: 01/13/2014
Number of Days to Update: 196

Source: Department of Resources Recycling and Recovery Telephone: N/A

Last EDR Contact: 06/01/2012 Next Scheduled EDR Contact: N/A Data Release Frequency: Varies

RGA LUST: Recovered Government Archive Leaking Underground Storage Tank

The EDR Recovered Government Archive Leaking Underground Storage Tank database provides a list of LUST incidents derived from historical databases and includes many records that no longer appear in current government lists. Compiled from Records formerly available from the State Water Resources Control Board in California.

Date of Government Version: N/A
Date Data Arrived at EDR: 07/01/2013
Date Made Active in Reports: 12/30/2013
Number of Days to Update: 182

Source: State Water Resources Control Board

Telephone: N/A

Last EDR Contact: 06/01/2012 Next Scheduled EDR Contact: N/A Data Release Frequency: Varies

## **COUNTY RECORDS**

## ALAMEDA COUNTY:

CS ALAMEDA: Contaminated Sites

A listing of contaminated sites overseen by the Toxic Release Program (oil and groundwater contamination from chemical releases and spills) and the Leaking Underground Storage Tank Program (soil and ground water contamination from leaking petroleum USTs).

Date of Government Version: 01/09/2019 Date Data Arrived at EDR: 01/11/2019 Date Made Active in Reports: 03/05/2019

Source: Alameda County Environmental Health Services

Source: Alameda County Environmental Health Services

Telephone: 510-567-6700 Last EDR Contact: 01/04/2021

Number of Days to Update: 53

Next Scheduled EDR Contact: 04/19/2021

Data Release Frequency: Semi-Annually

UST ALAMEDA: Underground Tanks

Underground storage tank sites located in Alameda county.

Date of Government Version: 10/01/2020 Date Data Arrived at EDR: 10/06/2020 Date Made Active in Reports: 12/23/2020

Telephone: 510-567-6700

Last EDR Contact: 01/04/2021

Number of Days to Update: 78 Next Scheduled EDR Contact: 04/19/2021
Data Release Frequency: Semi-Annually

## AMADOR COUNTY:

CUPA AMADOR: CUPA Facility List

Cupa Facility List

Date of Government Version: 10/19/2020 Date Data Arrived at EDR: 10/22/2020 Date Made Active in Reports: 01/12/2021

Number of Days to Update: 82

Source: Amador County Environmental Health

Telephone: 209-223-6439 Last EDR Contact: 10/19/2020

Next Scheduled EDR Contact: 02/15/2021

Data Release Frequency: Varies

#### **BUTTE COUNTY:**

CUPA BUTTE: CUPA Facility Listing

Cupa facility list.

Date of Government Version: 04/21/2017 Date Data Arrived at EDR: 04/25/2017 Date Made Active in Reports: 08/09/2017

Number of Days to Update: 106

Source: Public Health Department Telephone: 530-538-7149 Last EDR Contact: 12/30/2020

Next Scheduled EDR Contact: 04/19/2021 Data Release Frequency: No Update Planned

#### CALVERAS COUNTY:

CUPA CALVERAS: CUPA Facility Listing

Cupa Facility Listing

Date of Government Version: 12/15/2020 Date Data Arrived at EDR: 12/16/2020 Date Made Active in Reports: 12/24/2020

Number of Days to Update: 8

Source: Calveras County Environmental Health

Telephone: 209-754-6399 Last EDR Contact: 12/15/2020

Next Scheduled EDR Contact: 04/05/2021 Data Release Frequency: Quarterly

#### COLUSA COUNTY:

CUPA COLUSA: CUPA Facility List

Cupa facility list.

Date of Government Version: 04/06/2020 Date Data Arrived at EDR: 04/23/2020 Date Made Active in Reports: 07/10/2020

Number of Days to Update: 78

Source: Health & Human Services Telephone: 530-458-0396 Last EDR Contact: 10/28/2020

Next Scheduled EDR Contact: 02/15/2021 Data Release Frequency: Semi-Annually

### CONTRA COSTA COUNTY:

SL CONTRA COSTA: Site List

List includes sites from the underground tank, hazardous waste generator and business plan/2185 programs.

Date of Government Version: 10/19/2020 Date Data Arrived at EDR: 10/22/2020 Date Made Active in Reports: 01/13/2021

Number of Days to Update: 83

Source: Contra Costa Health Services Department

Telephone: 925-646-2286 Last EDR Contact: 01/25/2021

Next Scheduled EDR Contact: 05/10/2021 Data Release Frequency: Semi-Annually

## DEL NORTE COUNTY:

CUPA DEL NORTE: CUPA Facility List

Cupa Facility list

Date of Government Version: 06/08/2020 Date Data Arrived at EDR: 08/13/2020 Date Made Active in Reports: 10/22/2020

Number of Days to Update: 70

Source: Del Norte County Environmental Health Division

Telephone: 707-465-0426 Last EDR Contact: 01/25/2021

Next Scheduled EDR Contact: 05/10/2021

Data Release Frequency: Varies

#### EL DORADO COUNTY:

CUPA EL DORADO: CUPA Facility List

CUPA facility list.

Date of Government Version: 10/22/2020 Date Data Arrived at EDR: 11/03/2020 Date Made Active in Reports: 01/20/2021

Number of Days to Update: 78

Source: El Dorado County Environmental Management Department

Telephone: 530-621-6623 Last EDR Contact: 01/25/2021

Next Scheduled EDR Contact: 05/10/2021

Data Release Frequency: Varies

#### FRESNO COUNTY:

CUPA FRESNO: CUPA Resources List

Certified Unified Program Agency. CUPA's are responsible for implementing a unified hazardous materials and hazardous waste management regulatory program. The agency provides oversight of businesses that deal with hazardous materials, operate underground storage tanks or aboveground storage tanks.

Date of Government Version: 10/02/2020 Date Data Arrived at EDR: 10/06/2020 Date Made Active in Reports: 12/22/2020

Number of Days to Update: 77

Source: Dept. of Community Health Telephone: 559-445-3271 Last EDR Contact: 01/15/2021

Next Scheduled EDR Contact: 04/12/2021 Data Release Frequency: Semi-Annually

## **GLENN COUNTY:**

CUPA GLENN: CUPA Facility List

Cupa facility list

Date of Government Version: 01/22/2018 Date Data Arrived at EDR: 01/24/2018 Date Made Active in Reports: 03/14/2018

Number of Days to Update: 49

Source: Glenn County Air Pollution Control District

Telephone: 830-934-6500 Last EDR Contact: 01/19/2021

Next Scheduled EDR Contact: 05/03/2021 Data Release Frequency: No Update Planned

### **HUMBOLDT COUNTY:**

CUPA HUMBOLDT: CUPA Facility List

CUPA facility list.

Date of Government Version: 08/13/2020 Date Data Arrived at EDR: 08/17/2020 Date Made Active in Reports: 11/05/2020

Number of Days to Update: 80

Source: Humboldt County Environmental Health

Telephone: N/A

Last EDR Contact: 11/11/2020

Next Scheduled EDR Contact: 03/01/2021 Data Release Frequency: Semi-Annually

#### IMPERIAL COUNTY:

CUPA IMPERIAL: CUPA Facility List

Cupa facility list.

Date of Government Version: 10/14/2020 Date Data Arrived at EDR: 10/15/2020 Date Made Active in Reports: 01/05/2021

Number of Days to Update: 82

Source: San Diego Border Field Office

Telephone: 760-339-2777 Last EDR Contact: 01/19/2021

Next Scheduled EDR Contact: 05/03/2021 Data Release Frequency: Varies

INYO COUNTY:

CUPA INYO: CUPA Facility List

Cupa facility list.

Date of Government Version: 04/02/2018 Date Data Arrived at EDR: 04/03/2018 Date Made Active in Reports: 06/14/2018

Number of Days to Update: 72

Source: Inyo County Environmental Health Services

Telephone: 760-878-0238 Last EDR Contact: 11/11/2020

Next Scheduled EDR Contact: 03/01/2021

Data Release Frequency: Varies

KERN COUNTY:

CUPA KERN: CUPA Facility List

A listing of sites included in the Kern County Hazardous Material Business Plan.

Date of Government Version: 10/29/2020
Date Data Arrived at EDR: 10/30/2020
Date Made Active in Reports: 01/15/2021

Number of Days to Update: 77

Source: Kern County Public Health Telephone: 661-321-3000 Last EDR Contact: 01/15/2021

Next Scheduled EDR Contact: 02/15/2021

Data Release Frequency: Varies

UST KERN: Underground Storage Tank Sites & Tank Listing

Kern County Sites and Tanks Listing.

Date of Government Version: 07/28/2020 Date Data Arrived at EDR: 07/30/2020 Date Made Active in Reports: 10/14/2020

Number of Days to Update: 76

Source: Kern County Environment Health Services Department

Telephone: 661-862-8700 Last EDR Contact: 01/19/2021

Next Scheduled EDR Contact: 02/15/2021 Data Release Frequency: Quarterly

KINGS COUNTY:

CUPA KINGS: CUPA Facility List

A listing of sites included in the county's Certified Unified Program Agency database. California's Secretary for Environmental Protection established the unified hazardous materials and hazardous waste regulatory program as required by chapter 6.11 of the California Health and Safety Code. The Unified Program consolidates the administration, permits, inspections, and enforcement activities.

Date of Government Version: 05/11/2020 Date Data Arrived at EDR: 05/12/2020 Date Made Active in Reports: 07/27/2020

Number of Days to Update: 76

Source: Kings County Department of Public Health

Telephone: 559-584-1411 Last EDR Contact: 01/25/2021

Next Scheduled EDR Contact: 03/01/2021

Data Release Frequency: Varies

LAKE COUNTY:

CUPA LAKE: CUPA Facility List

Cupa facility list

Date of Government Version: 08/13/2020 Date Data Arrived at EDR: 08/13/2020 Date Made Active in Reports: 10/23/2020

Number of Days to Update: 71

Source: Lake County Environmental Health

Telephone: 707-263-1164 Last EDR Contact: 01/11/2021

Next Scheduled EDR Contact: 04/26/2021 Data Release Frequency: Varies

LASSEN COUNTY:

CUPA LASSEN: CUPA Facility List

Cupa facility list

Date of Government Version: 07/31/2020 Date Data Arrived at EDR: 08/21/2020 Date Made Active in Reports: 11/09/2020

Number of Days to Update: 80

Source: Lassen County Environmental Health

Telephone: 530-251-8528 Last EDR Contact: 01/19/2021

Next Scheduled EDR Contact: 05/03/2021

Data Release Frequency: Varies

LOS ANGELES COUNTY:

AOCONCERN: Key Areas of Concerns in Los Angeles County

San Gabriel Valley areas where VOC contamination is at or above the MCL as designated by region 9 EPA office. Date of Government Version: 3/30/2009 Exide Site area is a cleanup plan of lead-impacted soil surrounding the former

Exide Facility as designated by the DTSC. Date of Government Version: 7/17/2017

Date of Government Version: 03/30/2009 Date Data Arrived at EDR: 03/31/2009 Date Made Active in Reports: 10/23/2009

Number of Days to Update: 206

Source: N/A Telephone: N/A

Last EDR Contact: 12/09/2020

Next Scheduled EDR Contact: 03/29/2021 Data Release Frequency: No Update Planned

HMS LOS ANGELES: HMS: Street Number List

Industrial Waste and Underground Storage Tank Sites.

Date of Government Version: 10/19/2020 Date Data Arrived at EDR: 10/20/2020 Date Made Active in Reports: 01/12/2021

Number of Days to Update: 84

Source: Department of Public Works

Telephone: 626-458-3517 Last EDR Contact: 01/04/2021

Next Scheduled EDR Contact: 04/19/2021 Data Release Frequency: Semi-Annually

LF LOS ANGELES: List of Solid Waste Facilities Solid Waste Facilities in Los Angeles County.

> Date of Government Version: 10/09/2020 Date Data Arrived at EDR: 10/09/2020 Date Made Active in Reports: 12/29/2020

Number of Days to Update: 81

Source: La County Department of Public Works

Telephone: 818-458-5185 Last EDR Contact: 01/12/2021

Next Scheduled EDR Contact: 04/26/2021 Data Release Frequency: Varies

LF LOS ANGELES CITY: City of Los Angeles Landfills

Landfills owned and maintained by the City of Los Angeles.

Date of Government Version: 12/31/2019 Date Data Arrived at EDR: 08/17/2020 Date Made Active in Reports: 11/05/2020

Number of Days to Update: 80

Source: Engineering & Construction Division

Telephone: 213-473-7869 Last EDR Contact: 01/11/2021

Next Scheduled EDR Contact: 04/26/2021 Data Release Frequency: Varies

#### LOS ANGELES AST: Active & Inactive AST Inventory

A listing of active & inactive above ground petroleum storage tank site locations, located in the City of Los Angeles.

Date of Government Version: 06/01/2019 Date Data Arrived at EDR: 06/25/2019 Date Made Active in Reports: 08/22/2019

Number of Days to Update: 58

Source: Los Angeles Fire Department

Telephone: 213-978-3800 Last EDR Contact: 12/18/2020

Next Scheduled EDR Contact: 04/05/2021 Data Release Frequency: Varies

#### LOS ANGELES CO LF METHANE: Methane Producing Landfills

This data was created on April 30, 2012 to represent known disposal sites in Los Angeles County that may produce and emanate methane gas. The shapefile contains disposal sites within Los Angeles County that once accepted degradable refuse material. Information used to create this data was extracted from a landfill survey performed by County Engineers (Major Waste System Map, 1973) as well as historical records from CalRecycle, Regional Water Quality Control Board, and Los Angeles County Department of Public Health

Date of Government Version: 04/30/2012 Date Data Arrived at EDR: 04/17/2019 Date Made Active in Reports: 05/29/2019

Number of Days to Update: 42

Source: Los Angeles County Department of Public Works

Telephone: 626-458-6973 Last EDR Contact: 01/15/2021

Next Scheduled EDR Contact: 04/26/2021 Data Release Frequency: No Update Planned

### LOS ANGELES HM: Active & Inactive Hazardous Materials Inventory

A listing of active & inactive hazardous materials facility locations, located in the City of Los Angeles.

Date of Government Version: 06/01/2019 Date Data Arrived at EDR: 06/25/2019 Date Made Active in Reports: 08/22/2019

Number of Days to Update: 58

Source: Los Angeles Fire Department

Telephone: 213-978-3800 Last EDR Contact: 12/18/2020

Next Scheduled EDR Contact: 04/05/2021 Data Release Frequency: Varies

### LOS ANGELES UST: Active & Inactive UST Inventory

A listing of active & inactive underground storage tank site locations and underground storage tank historical sites, located in the City of Los Angeles.

Date of Government Version: 06/01/2019 Date Data Arrived at EDR: 06/25/2019 Date Made Active in Reports: 08/22/2019

Number of Days to Update: 58

Source: Los Angeles Fire Department

Telephone: 213-978-3800 Last EDR Contact: 12/18/2020

Next Scheduled EDR Contact: 04/05/2021 Data Release Frequency: Varies

## SITE MIT LOS ANGELES: Site Mitigation List

Industrial sites that have had some sort of spill or complaint.

Date of Government Version: 07/20/2020 Date Data Arrived at EDR: 10/09/2020 Date Made Active in Reports: 12/29/2020

Number of Days to Update: 81

Source: Community Health Services

Telephone: 323-890-7806 Last EDR Contact: 01/12/2021

Next Scheduled EDR Contact: 04/26/2021 Data Release Frequency: Annually

## UST EL SEGUNDO: City of El Segundo Underground Storage Tank

Underground storage tank sites located in El Segundo city.

Date of Government Version: 01/21/2017 Date Data Arrived at EDR: 04/19/2017 Date Made Active in Reports: 05/10/2017

Number of Days to Update: 21

Source: City of El Segundo Fire Department

Telephone: 310-524-2236 Last EDR Contact: 10/07/2020

Next Scheduled EDR Contact: 01/25/2021 Data Release Frequency: No Update Planned

UST LONG BEACH: City of Long Beach Underground Storage Tank
Underground storage tank sites located in the city of Long Beach.

Date of Government Version: 04/22/2019 Date Data Arrived at EDR: 04/23/2019 Date Made Active in Reports: 06/27/2019

Number of Days to Update: 65

Source: City of Long Beach Fire Department

Telephone: 562-570-2563 Last EDR Contact: 01/19/2021

Next Scheduled EDR Contact: 05/03/2021 Data Release Frequency: Varies

UST TORRANCE: City of Torrance Underground Storage Tank
Underground storage tank sites located in the city of Torrance.

Date of Government Version: 09/11/2020 Date Data Arrived at EDR: 10/07/2020 Date Made Active in Reports: 12/23/2020

Number of Days to Update: 77

Source: City of Torrance Fire Department

Telephone: 310-618-2973 Last EDR Contact: 01/19/2021

Next Scheduled EDR Contact: 05/03/2021 Data Release Frequency: Semi-Annually

#### MADERA COUNTY:

CUPA MADERA: CUPA Facility List

A listing of sites included in the county's Certified Unified Program Agency database. California's Secretary for Environmental Protection established the unified hazardous materials and hazardous waste regulatory program as required by chapter 6.11 of the California Health and Safety Code. The Unified Program consolidates the administration, permits, inspections, and enforcement activities.

Date of Government Version: 08/10/2020 Date Data Arrived at EDR: 08/12/2020 Date Made Active in Reports: 10/23/2020

Number of Days to Update: 72

Source: Madera County Environmental Health

Telephone: 559-675-7823 Last EDR Contact: 11/11/2020

Next Scheduled EDR Contact: 03/01/2021

Data Release Frequency: Varies

#### MARIN COUNTY:

UST MARIN: Underground Storage Tank Sites Currently permitted USTs in Marin County.

> Date of Government Version: 09/26/2018 Date Data Arrived at EDR: 10/04/2018 Date Made Active in Reports: 11/02/2018

Number of Days to Update: 29

Source: Public Works Department Waste Management

Telephone: 415-473-6647 Last EDR Contact: 12/21/2020

Next Scheduled EDR Contact: 04/12/2021 Data Release Frequency: Semi-Annually

### MERCED COUNTY:

CUPA MERCED: CUPA Facility List CUPA facility list.

Date of Government Version: 07/28/2020 Date Data Arrived at EDR: 07/30/2020 Date Made Active in Reports: 07/31/2020

Number of Days to Update: 1

Source: Merced County Environmental Health

Telephone: 209-381-1094 Last EDR Contact: 11/11/2020

Next Scheduled EDR Contact: 03/01/2021

Data Release Frequency: Varies

## MONO COUNTY:

CUPA MONO: CUPA Facility List CUPA Facility List

> Date of Government Version: 08/20/2020 Date Data Arrived at EDR: 08/24/2020 Date Made Active in Reports: 11/09/2020

Number of Days to Update: 77

Source: Mono County Health Department

Telephone: 760-932-5580 Last EDR Contact: 11/15/2020

Next Scheduled EDR Contact: 03/08/3021 Data Release Frequency: Varies

#### MONTEREY COUNTY:

CUPA MONTEREY: CUPA Facility Listing

CUPA Program listing from the Environmental Health Division.

Date of Government Version: 07/13/2020 Date Data Arrived at EDR: 07/15/2020 Date Made Active in Reports: 07/31/2020

Number of Days to Update: 16

Source: Monterey County Health Department

Telephone: 831-796-1297 Last EDR Contact: 12/21/2020

Next Scheduled EDR Contact: 04/12/2021

Data Release Frequency: Varies

#### NAPA COUNTY:

LUST NAPA: Sites With Reported Contamination

A listing of leaking underground storage tank sites located in Napa county.

Date of Government Version: 01/09/2017 Date Data Arrived at EDR: 01/11/2017 Date Made Active in Reports: 03/02/2017

Number of Days to Update: 50

Source: Napa County Department of Environmental Management

Telephone: 707-253-4269 Last EDR Contact: 11/16/2020

Next Scheduled EDR Contact: 03/08/2021 Data Release Frequency: No Update Planned

UST NAPA: Closed and Operating Underground Storage Tank Sites Underground storage tank sites located in Napa county.

Date of Government Version: 09/05/2019

Date Data Arrived at EDR: 09/09/2019 Date Made Active in Reports: 10/31/2019

Number of Days to Update: 52

Source: Napa County Department of Environmental Management

Telephone: 707-253-4269 Last EDR Contact: 11/16/2020

Next Scheduled EDR Contact: 03/08/2021 Data Release Frequency: No Update Planned

### **NEVADA COUNTY:**

CUPA NEVADA: CUPA Facility List CUPA facility list.

Date of Government Version: 10/26/2020 Date Data Arrived at EDR: 10/28/2020 Date Made Active in Reports: 01/15/2021

Number of Days to Update: 79

Source: Community Development Agency

Telephone: 530-265-1467 Last EDR Contact: 01/25/2021

Next Scheduled EDR Contact: 05/10/2021 Data Release Frequency: Varies

## ORANGE COUNTY:

IND\_SITE ORANGE: List of Industrial Site Cleanups

Petroleum and non-petroleum spills.

Date of Government Version: 09/01/2020 Date Data Arrived at EDR: 11/05/2020 Date Made Active in Reports: 01/26/2021

Number of Days to Update: 82

Source: Health Care Agency Telephone: 714-834-3446 Last EDR Contact: 11/02/2020

Next Scheduled EDR Contact: 02/15/2021 Data Release Frequency: Annually

LUST ORANGE: List of Underground Storage Tank Cleanups Orange County Underground Storage Tank Cleanups (LUST).

Date of Government Version: 09/01/2020 Date Data Arrived at EDR: 11/06/2020 Date Made Active in Reports: 01/26/2021

Number of Days to Update: 81

Source: Health Care Agency Telephone: 714-834-3446 Last EDR Contact: 11/02/2020

Next Scheduled EDR Contact: 02/15/2021 Data Release Frequency: Quarterly

UST ORANGE: List of Underground Storage Tank Facilities
Orange County Underground Storage Tank Facilities (UST).

Date of Government Version: 09/01/2020 Date Data Arrived at EDR: 11/03/2020 Date Made Active in Reports: 01/21/2021

Number of Days to Update: 79

Source: Health Care Agency Telephone: 714-834-3446 Last EDR Contact: 11/03/2020

Next Scheduled EDR Contact: 02/15/2021 Data Release Frequency: Quarterly

#### PLACER COUNTY:

MS PLACER: Master List of Facilities

List includes aboveground tanks, underground tanks and cleanup sites.

Date of Government Version: 11/24/2020 Date Data Arrived at EDR: 11/24/2020 Date Made Active in Reports: 11/25/2020

Number of Days to Update: 1

Source: Placer County Health and Human Services

Telephone: 530-745-2363 Last EDR Contact: 11/23/2020

Next Scheduled EDR Contact: 03/15/2021 Data Release Frequency: Semi-Annually

## PLUMAS COUNTY:

CUPA PLUMAS: CUPA Facility List

Plumas County CUPA Program facilities.

Date of Government Version: 03/31/2019 Date Data Arrived at EDR: 04/23/2019 Date Made Active in Reports: 06/26/2019

Number of Days to Update: 64

Source: Plumas County Environmental Health

Telephone: 530-283-6355 Last EDR Contact: 01/19/2021

Next Scheduled EDR Contact: 05/03/2021 Data Release Frequency: Varies

#### RIVERSIDE COUNTY:

LUST RIVERSIDE: Listing of Underground Tank Cleanup Sites

Riverside County Underground Storage Tank Cleanup Sites (LUST).

Date of Government Version: 10/06/2020 Date Data Arrived at EDR: 10/07/2020 Date Made Active in Reports: 11/03/2020

Number of Days to Update: 27

Source: Department of Environmental Health

Telephone: 951-358-5055 Last EDR Contact: 12/09/2020

Next Scheduled EDR Contact: 03/29/2021 Data Release Frequency: Quarterly

UST RIVERSIDE: Underground Storage Tank Tank List

Underground storage tank sites located in Riverside county.

Date of Government Version: 10/06/2020 Date Data Arrived at EDR: 10/07/2020 Date Made Active in Reports: 11/03/2020

Number of Days to Update: 27

Source: Department of Environmental Health

Telephone: 951-358-5055 Last EDR Contact: 12/09/2020

Next Scheduled EDR Contact: 03/29/2021 Data Release Frequency: Quarterly

#### SACRAMENTO COUNTY:

CS SACRAMENTO: Toxic Site Clean-Up List

List of sites where unauthorized releases of potentially hazardous materials have occurred.

Date of Government Version: 02/18/2020 Date Data Arrived at EDR: 03/31/2020 Date Made Active in Reports: 06/15/2020

Number of Days to Update: 76

Source: Sacramento County Environmental Management

Telephone: 916-875-8406 Last EDR Contact: 12/30/2020

Next Scheduled EDR Contact: 04/12/2021 Data Release Frequency: Quarterly

ML SACRAMENTO: Master Hazardous Materials Facility List

Any business that has hazardous materials on site - hazardous material storage sites, underground storage tanks,

waste generators.

Date of Government Version: 02/24/2020 Date Data Arrived at EDR: 03/31/2020 Date Made Active in Reports: 06/17/2020

Number of Days to Update: 78

Source: Sacramento County Environmental Management

Telephone: 916-875-8406 Last EDR Contact: 12/30/2020

Next Scheduled EDR Contact: 04/12/2021 Data Release Frequency: Quarterly

#### SAN BENITO COUNTY:

CUPA SAN BENITO: CUPA Facility List

Cupa facility list

Date of Government Version: 10/28/2020 Date Data Arrived at EDR: 10/30/2020 Date Made Active in Reports: 01/15/2021

Number of Days to Update: 77

Telephone: N/A

Last EDR Contact: 10/28/2020

Next Scheduled EDR Contact: 02/15/2021 Data Release Frequency: Varies

Source: San Benito County Environmental Health

## SAN BERNARDINO COUNTY:

PERMITS SAN BERNARDINO: Hazardous Material Permits

This listing includes underground storage tanks, medical waste handlers/generators, hazardous materials handlers, hazardous waste generators, and waste oil generators/handlers.

Date of Government Version: 08/04/2020 Date Data Arrived at EDR: 08/05/2020 Date Made Active in Reports: 10/26/2020

Number of Days to Update: 82

Source: San Bernardino County Fire Department Hazardous Materials Division

Telephone: 909-387-3041 Last EDR Contact: 10/28/2020

Next Scheduled EDR Contact: 02/15/2021 Data Release Frequency: Quarterly

#### SAN DIEGO COUNTY:

#### HMMD SAN DIEGO: Hazardous Materials Management Division Database

The database includes: HE58 - This report contains the business name, site address, business phone number, establishment 'H' permit number, type of permit, and the business status. HE17 - In addition to providing the same information provided in the HE58 listing, HE17 provides inspection dates, violations received by the establishment, hazardous waste generated, the quantity, method of storage, treatment/disposal of waste and the hauler, and information on underground storage tanks. Unauthorized Release List - Includes a summary of environmental contamination cases in San Diego County (underground tank cases, non-tank cases, groundwater contamination, and soil contamination are included.)

Date of Government Version: 08/31/2020 Date Data Arrived at EDR: 08/31/2020 Date Made Active in Reports: 11/23/2020

Number of Days to Update: 84

Source: Hazardous Materials Management Division

Telephone: 619-338-2268 Last EDR Contact: 12/01/2020

Next Scheduled EDR Contact: 03/15/2021 Data Release Frequency: Quarterly

LF SAN DIEGO: Solid Waste Facilities
San Diego County Solid Waste Facilities.

Date of Government Version: 04/18/2018 Date Data Arrived at EDR: 04/24/2018 Date Made Active in Reports: 06/19/2018

Number of Days to Update: 56

Source: Department of Health Services

Telephone: 619-338-2209 Last EDR Contact: 01/19/2021

Next Scheduled EDR Contact: 05/03/2021 Data Release Frequency: Varies

#### SAN DIEGO CO LOP: Local Oversight Program Listing

A listing of all LOP release sites that are or were under the County of San Diego's jurisdiction. Included are closed or transferred cases, open cases, and cases that did not have a case type indicated. The cases without a case type are mostly complaints; however, some of them could be LOP cases.

Date of Government Version: 07/14/2020 Date Data Arrived at EDR: 07/16/2020 Date Made Active in Reports: 09/29/2020

Number of Days to Update: 75

Source: Department of Environmental Health

Telephone: 858-505-6874 Last EDR Contact: 01/19/2021

Next Scheduled EDR Contact: 05/03/2021 Data Release Frequency: Varies

### SAN DIEGO CO SAM: Environmental Case Listing

The listing contains all underground tank release cases and projects pertaining to properties contaminated with hazardous substances that are actively under review by the Site Assessment and Mitigation Program.

Date of Government Version: 03/23/2010 Date Data Arrived at EDR: 06/15/2010 Date Made Active in Reports: 07/09/2010

Number of Days to Update: 24

Source: San Diego County Department of Environmental Health

Telephone: 619-338-2371 Last EDR Contact: 11/23/2020

Next Scheduled EDR Contact: 03/15/2021 Data Release Frequency: No Update Planned

### SAN FRANCISCO COUNTY:

### CUPA SAN FRANCISCO CO: CUPA Facility Listing

Cupa facilities

Date of Government Version: 11/05/2020 Date Data Arrived at EDR: 11/06/2020 Date Made Active in Reports: 01/27/2021

Number of Days to Update: 82

Source: San Francisco County Department of Environmental Health

Telephone: 415-252-3896 Last EDR Contact: 10/28/2020

Next Scheduled EDR Contact: 02/15/2021 Data Release Frequency: Varies

#### LUST SAN FRANCISCO: Local Oversite Facilities

A listing of leaking underground storage tank sites located in San Francisco county.

Date of Government Version: 09/19/2008 Date Data Arrived at EDR: 09/19/2008 Date Made Active in Reports: 09/29/2008

Number of Days to Update: 10

Source: Department Of Public Health San Francisco County

Telephone: 415-252-3920 Last EDR Contact: 10/28/2020

Next Scheduled EDR Contact: 02/15/2021 Data Release Frequency: No Update Planned

UST SAN FRANCISCO: Underground Storage Tank Information Underground storage tank sites located in San Francisco county.

Date of Government Version: 11/05/2020 Date Data Arrived at EDR: 11/06/2020 Date Made Active in Reports: 01/26/2021

Number of Days to Update: 81

Source: Department of Public Health Telephone: 415-252-3920 Last EDR Contact: 10/28/2020

Next Scheduled EDR Contact: 02/15/2021 Data Release Frequency: Quarterly

#### SAN JOAQUIN COUNTY:

UST SAN JOAQUIN: San Joaquin Co. UST

A listing of underground storage tank locations in San Joaquin county.

Date of Government Version: 06/22/2018 Date Data Arrived at EDR: 06/26/2018 Date Made Active in Reports: 07/11/2018

Number of Days to Update: 15

Source: Environmental Health Department

Telephone: N/A

Last EDR Contact: 12/09/2020

Next Scheduled EDR Contact: 03/29/2021 Data Release Frequency: Semi-Annually

#### SAN LUIS OBISPO COUNTY:

CUPA SAN LUIS OBISPO: CUPA Facility List Cupa Facility List.

Date of Government Version: 07/27/2020 Date Data Arrived at EDR: 08/12/2020 Date Made Active in Reports: 10/26/2020

Number of Days to Update: 75

Source: San Luis Obispo County Public Health Department

Telephone: 805-781-5596 Last EDR Contact: 11/11/2020

Next Scheduled EDR Contact: 03/01/2021

Data Release Frequency: Varies

### SAN MATEO COUNTY:

BI SAN MATEO: Business Inventory

List includes Hazardous Materials Business Plan, hazardous waste generators, and underground storage tanks.

Date of Government Version: 02/20/2020 Date Data Arrived at EDR: 02/20/2020 Date Made Active in Reports: 04/24/2020

Number of Days to Update: 64

Source: San Mateo County Environmental Health Services Division

Telephone: 650-363-1921 Last EDR Contact: 12/11/2020

Next Scheduled EDR Contact: 03/22/2021 Data Release Frequency: Annually

LUST SAN MATEO: Fuel Leak List

A listing of leaking underground storage tank sites located in San Mateo county.

Date of Government Version: 03/29/2019 Date Data Arrived at EDR: 03/29/2019 Date Made Active in Reports: 05/29/2019

Number of Days to Update: 61

Source: San Mateo County Environmental Health Services Division

Telephone: 650-363-1921 Last EDR Contact: 12/01/2020

Next Scheduled EDR Contact: 03/22/2021 Data Release Frequency: Semi-Annually

#### SANTA BARBARA COUNTY:

CUPA SANTA BARBARA: CUPA Facility Listing

CUPA Program Listing from the Environmental Health Services division.

Date of Government Version: 09/08/2011 Date Data Arrived at EDR: 09/09/2011 Date Made Active in Reports: 10/07/2011

Number of Days to Update: 28

Source: Santa Barbara County Public Health Department

Telephone: 805-686-8167 Last EDR Contact: 11/11/2020

Next Scheduled EDR Contact: 03/01/2021 Data Release Frequency: No Update Planned

SANTA CLARA COUNTY:

CUPA SANTA CLARA: Cupa Facility List

Cupa facility list

Date of Government Version: 08/20/2020 Date Data Arrived at EDR: 08/20/2020 Date Made Active in Reports: 11/09/2020

Number of Days to Update: 81

Source: Department of Environmental Health

Telephone: 408-918-1973 Last EDR Contact: 11/11/2020

Next Scheduled EDR Contact: 03/01/2021 Data Release Frequency: Varies

HIST LUST SANTA CLARA: HIST LUST - Fuel Leak Site Activity Report

A listing of open and closed leaking underground storage tanks. This listing is no longer updated by the county.

Leaking underground storage tanks are now handled by the Department of Environmental Health.

Date of Government Version: 03/29/2005 Date Data Arrived at EDR: 03/30/2005 Date Made Active in Reports: 04/21/2005

Number of Days to Update: 22

Source: Santa Clara Valley Water District

Telephone: 408-265-2600 Last EDR Contact: 03/23/2009

Next Scheduled EDR Contact: 06/22/2009 Data Release Frequency: No Update Planned

LUST SANTA CLARA: LOP Listing

A listing of leaking underground storage tanks located in Santa Clara county.

Date of Government Version: 03/03/2014 Date Data Arrived at EDR: 03/05/2014 Date Made Active in Reports: 03/18/2014

Number of Days to Update: 13

Source: Department of Environmental Health

Telephone: 408-918-3417 Last EDR Contact: 11/16/2020

Next Scheduled EDR Contact: 03/08/2021 Data Release Frequency: No Update Planned

SAN JOSE HAZMAT: Hazardous Material Facilities

Hazardous material facilities, including underground storage tank sites.

Date of Government Version: 11/03/2020 Date Data Arrived at EDR: 11/05/2020 Date Made Active in Reports: 01/26/2021

Number of Days to Update: 82

Source: City of San Jose Fire Department

Telephone: 408-535-7694 Last EDR Contact: 10/28/2020

Next Scheduled EDR Contact: 02/15/2021 Data Release Frequency: Annually

SANTA CRUZ COUNTY:

CUPA SANTA CRUZ: CUPA Facility List

CUPA facility listing.

Date of Government Version: 01/21/2017 Date Data Arrived at EDR: 02/22/2017 Date Made Active in Reports: 05/23/2017

Number of Days to Update: 90

Source: Santa Cruz County Environmental Health

Telephone: 831-464-2761 Last EDR Contact: 11/11/2020

Next Scheduled EDR Contact: 03/01/2021 Data Release Frequency: Varies

SHASTA COUNTY:

CUPA SHASTA: CUPA Facility List

Cupa Facility List.

Date of Government Version: 06/15/2017 Date Data Arrived at EDR: 06/19/2017 Date Made Active in Reports: 08/09/2017

Number of Days to Update: 51

Source: Shasta County Department of Resource Management

Telephone: 530-225-5789 Last EDR Contact: 11/11/2020

Next Scheduled EDR Contact: 03/01/2021 Data Release Frequency: Varies

#### SOLANO COUNTY:

LUST SOLANO: Leaking Underground Storage Tanks

A listing of leaking underground storage tank sites located in Solano county.

Date of Government Version: 06/04/2019 Date Data Arrived at EDR: 06/06/2019 Date Made Active in Reports: 08/13/2019

Number of Days to Update: 68

Source: Solano County Department of Environmental Management

Telephone: 707-784-6770 Last EDR Contact: 06/03/2019

Next Scheduled EDR Contact: 03/15/2021 Data Release Frequency: Quarterly

UST SOLANO: Underground Storage Tanks

Underground storage tank sites located in Solano county.

Date of Government Version: 08/25/2020 Date Data Arrived at EDR: 08/26/2020 Date Made Active in Reports: 09/16/2020

Number of Days to Update: 21

Source: Solano County Department of Environmental Management

Telephone: 707-784-6770 Last EDR Contact: 12/03/2020

Next Scheduled EDR Contact: 03/15/2021 Data Release Frequency: Quarterly

#### SONOMA COUNTY:

CUPA SONOMA: Cupa Facility List

Cupa Facility list

Date of Government Version: 12/15/2020 Date Data Arrived at EDR: 12/16/2020 Date Made Active in Reports: 12/23/2020

Number of Days to Update: 7

Source: County of Sonoma Fire & Emergency Services Department

Telephone: 707-565-1174 Last EDR Contact: 12/15/2020

Next Scheduled EDR Contact: 04/05/2021 Data Release Frequency: Varies

LUST SONOMA: Leaking Underground Storage Tank Sites

A listing of leaking underground storage tank sites located in Sonoma county.

Date of Government Version: 09/18/2020 Date Data Arrived at EDR: 09/22/2020 Date Made Active in Reports: 12/14/2020

Number of Days to Update: 83

Source: Department of Health Services

Telephone: 707-565-6565 Last EDR Contact: 12/15/2020

Next Scheduled EDR Contact: 04/05/2021 Data Release Frequency: Quarterly

#### STANISLAUS COUNTY:

CUPA STANISLAUS: CUPA Facility List

Cupa facility list

Date of Government Version: 10/01/2020 Date Data Arrived at EDR: 10/06/2020 Date Made Active in Reports: 12/22/2020

Number of Days to Update: 77

Source: Stanislaus County Department of Ennvironmental Protection

Telephone: 209-525-6751 Last EDR Contact: 01/11/2021

Next Scheduled EDR Contact: 04/26/2021 Data Release Frequency: Varies

SUTTER COUNTY:

UST SUTTER: Underground Storage Tanks

Underground storage tank sites located in Sutter county.

Date of Government Version: 08/25/2020 Date Data Arrived at EDR: 08/26/2020 Date Made Active in Reports: 11/17/2020

Number of Days to Update: 83

Source: Sutter County Environmental Health Services

Telephone: 530-822-7500 Last EDR Contact: 11/23/2020

Next Scheduled EDR Contact: 03/15/2021 Data Release Frequency: Semi-Annually

TEHAMA COUNTY:

CUPA TEHAMA: CUPA Facility List

Cupa facilities

Date of Government Version: 08/11/2020 Date Data Arrived at EDR: 08/12/2020 Date Made Active in Reports: 10/26/2020

Number of Days to Update: 75

Source: Tehama County Department of Environmental Health

Telephone: 530-527-8020 Last EDR Contact: 11/11/2020

Next Scheduled EDR Contact: 02/15/2021

Data Release Frequency: Varies

TRINITY COUNTY:

CUPA TRINITY: CUPA Facility List

Cupa facility list

Date of Government Version: 10/14/2020 Date Data Arrived at EDR: 10/15/2020 Date Made Active in Reports: 01/05/2021

Number of Days to Update: 82

Source: Department of Toxic Substances Control

Telephone: 760-352-0381 Last EDR Contact: 01/19/2021

Next Scheduled EDR Contact: 05/03/2021

Data Release Frequency: Varies

TULARE COUNTY:

CUPA TULARE: CUPA Facility List Cupa program facilities

> Date of Government Version: 10/30/2020 Date Data Arrived at EDR: 11/03/2020 Date Made Active in Reports: 01/20/2021

Number of Days to Update: 78

Source: Tulare County Environmental Health Services Division

Telephone: 559-624-7400 Last EDR Contact: 10/28/2020

Next Scheduled EDR Contact: 02/15/2021 Data Release Frequency: Varies

TUOLUMNE COUNTY:

CUPA TUOLUMNE: CUPA Facility List

Cupa facility list

Date of Government Version: 04/23/2018 Date Data Arrived at EDR: 04/25/2018 Date Made Active in Reports: 06/25/2018

Number of Days to Update: 61

Source: Divison of Environmental Health

Telephone: 209-533-5633 Last EDR Contact: 01/19/2021

Next Scheduled EDR Contact: 05/03/2021 Data Release Frequency: Varies

VENTURA COUNTY:

BWT VENTURA: Business Plan, Hazardous Waste Producers, and Operating Underground Tanks

The BWT list indicates by site address whether the Environmental Health Division has Business Plan (B), Waste

Producer (W), and/or Underground Tank (T) information.

Date of Government Version: 09/28/2020 Date Data Arrived at EDR: 10/22/2020 Date Made Active in Reports: 01/12/2021

Number of Days to Update: 82

Source: Ventura County Environmental Health Division

Telephone: 805-654-2813 Last EDR Contact: 01/19/2021

Next Scheduled EDR Contact: 05/02/2021 Data Release Frequency: Quarterly

LF VENTURA: Inventory of Illegal Abandoned and Inactive Sites

Ventura County Inventory of Closed, Illegal Abandoned, and Inactive Sites.

Date of Government Version: 12/01/2011 Date Data Arrived at EDR: 12/01/2011 Date Made Active in Reports: 01/19/2012

Number of Days to Update: 49

Source: Environmental Health Division

Telephone: 805-654-2813 Last EDR Contact: 12/21/2020

Next Scheduled EDR Contact: 04/12/2021 Data Release Frequency: No Update Planned

LUST VENTURA: Listing of Underground Tank Cleanup Sites

Ventura County Underground Storage Tank Cleanup Sites (LUST).

Date of Government Version: 05/29/2008 Date Data Arrived at EDR: 06/24/2008 Date Made Active in Reports: 07/31/2008

Number of Days to Update: 37

Source: Environmental Health Division

Telephone: 805-654-2813 Last EDR Contact: 11/05/2020

Next Scheduled EDR Contact: 02/22/2021 Data Release Frequency: No Update Planned

MED WASTE VENTURA: Medical Waste Program List

To protect public health and safety and the environment from potential exposure to disease causing agents, the Environmental Health Division Medical Waste Program regulates the generation, handling, storage, treatment and disposal of medical waste throughout the County.

Date of Government Version: 09/28/2020 Date Data Arrived at EDR: 10/22/2020 Date Made Active in Reports: 01/12/2021

Number of Days to Update: 82

Source: Ventura County Resource Management Agency

Telephone: 805-654-2813 Last EDR Contact: 01/20/2021

Next Scheduled EDR Contact: 05/03/2021 Data Release Frequency: Quarterly

UST VENTURA: Underground Tank Closed Sites List

Ventura County Operating Underground Storage Tank Sites (UST)/Underground Tank Closed Sites List.

Date of Government Version: 08/26/2020 Date Data Arrived at EDR: 09/08/2020 Date Made Active in Reports: 12/01/2020

Number of Days to Update: 84

Source: Environmental Health Division

Telephone: 805-654-2813 Last EDR Contact: 12/08/2020

Next Scheduled EDR Contact: 03/22/2021 Data Release Frequency: Quarterly

YOLO COUNTY:

UST YOLO: Underground Storage Tank Comprehensive Facility Report

Underground storage tank sites located in Yolo county.

Date of Government Version: 12/21/2020 Date Data Arrived at EDR: 12/23/2020 Date Made Active in Reports: 01/04/2021

Number of Days to Update: 12

Source: Yolo County Department of Health

Telephone: 530-666-8646 Last EDR Contact: 12/20/2020

Next Scheduled EDR Contact: 04/11/2021 Data Release Frequency: Annually

YUBA COUNTY:

CUPA YUBA: CUPA Facility List

CUPA facility listing for Yuba County.

Date of Government Version: 08/06/2020 Date Data Arrived at EDR: 08/07/2020 Date Made Active in Reports: 10/26/2020

Number of Days to Update: 80

Source: Yuba County Environmental Health Department

Telephone: 530-749-7523 Last EDR Contact: 01/25/2021

Next Scheduled EDR Contact: 05/10/2021 Data Release Frequency: Varies

#### OTHER DATABASE(S)

Depending on the geographic area covered by this report, the data provided in these specialty databases may or may not be complete. For example, the existence of wetlands information data in a specific report does not mean that all wetlands in the area covered by the report are included. Moreover, the absence of any reported wetlands information does not necessarily mean that wetlands do not exist in the area covered by the report.

CT MANIFEST: Hazardous Waste Manifest Data

Facility and manifest data. Manifest is a document that lists and tracks hazardous waste from the generator through transporters to a tsd facility.

Date of Government Version: 08/10/2020 Date Data Arrived at EDR: 10/20/2020 Date Made Active in Reports: 11/02/2020

Number of Days to Update: 13

Source: Department of Energy & Environmental Protection

Telephone: 860-424-3375 Last EDR Contact: 11/09/2020

Next Scheduled EDR Contact: 02/22/2021 Data Release Frequency: No Update Planned

NJ MANIFEST: Manifest Information

Hazardous waste manifest information.

Date of Government Version: 12/31/2018 Date Data Arrived at EDR: 04/10/2019 Date Made Active in Reports: 05/16/2019

Number of Days to Update: 36

Source: Department of Environmental Protection

Telephone: N/A

Last EDR Contact: 01/08/2021

Next Scheduled EDR Contact: 04/19/2021 Data Release Frequency: Annually

NY MANIFEST: Facility and Manifest Data

Manifest is a document that lists and tracks hazardous waste from the generator through transporters to a TSD facility.

Date of Government Version: 01/01/2019 Date Data Arrived at EDR: 04/29/2020 Date Made Active in Reports: 07/10/2020

Number of Days to Update: 72

Source: Department of Environmental Conservation

Telephone: 518-402-8651 Last EDR Contact: 10/30/2020

Next Scheduled EDR Contact: 02/08/2021 Data Release Frequency: Quarterly

PA MANIFEST: Manifest Information

Hazardous waste manifest information.

Date of Government Version: 06/30/2018 Date Data Arrived at EDR: 07/19/2019 Date Made Active in Reports: 09/10/2019

Number of Days to Update: 53

Source: Department of Environmental Protection

Telephone: 717-783-8990 Last EDR Contact: 01/11/2021

Next Scheduled EDR Contact: 04/26/2021 Data Release Frequency: Annually

RI MANIFEST: Manifest information

Hazardous waste manifest information

Date of Government Version: 12/31/2018 Date Data Arrived at EDR: 10/02/2019 Date Made Active in Reports: 12/10/2019

Number of Days to Update: 69

Source: Department of Environmental Management

Telephone: 401-222-2797 Last EDR Contact: 11/11/2020

Next Scheduled EDR Contact: 03/01/2021 Data Release Frequency: Annually

WI MANIFEST: Manifest Information

Hazardous waste manifest information.

Date of Government Version: 05/31/2018 Date Data Arrived at EDR: 06/19/2019 Date Made Active in Reports: 09/03/2019

Number of Days to Update: 76

Source: Department of Natural Resources

Telephone: N/A

Last EDR Contact: 12/03/2020

Next Scheduled EDR Contact: 03/22/2021 Data Release Frequency: Annually

#### Oil/Gas Pipelines

Source: Endeavor Business Media

Petroleum Bundle (Crude Oil, Refined Products, Petrochemicals, Gas Liquids (LPG/NGL), and Specialty Gases (Miscellaneous)) N = Natural Gas Bundle (Natural Gas, Gas Liquids (LPG/NGL), and Specialty Gases (Miscellaneous)). This map includes information copyrighted by Endeavor Business Media. This information is provided on a best effort basis and Endeavor Business Media does not guarantee its accuracy nor warrant its fitness for any particular purpose. Such information has been reprinted with the permission of Endeavor Business Media.

#### Electric Power Transmission Line Data

Source: Endeavor Business Media

This map includes information copyrighted by Endeavor Business Media. This information is provided on a best effort basis and Endeavor Business Media does not guarantee its accuracy nor warrant its fitness for any particular purpose. Such information has been reprinted with the permission of Endeavor Business Media.

Sensitive Receptors: There are individuals deemed sensitive receptors due to their fragile immune systems and special sensitivity to environmental discharges. These sensitive receptors typically include the elderly, the sick, and children. While the location of all sensitive receptors cannot be determined, EDR indicates those buildings and facilities - schools, daycares, hospitals, medical centers, and nursing homes - where individuals who are sensitive receptors are likely to be located.

#### AHA Hospitals:

Source: American Hospital Association, Inc.

Telephone: 312-280-5991

The database includes a listing of hospitals based on the American Hospital Association's annual survey of hospitals.

Medical Centers: Provider of Services Listing

Source: Centers for Medicare & Medicaid Services

Telephone: 410-786-3000

A listing of hospitals with Medicare provider number, produced by Centers of Medicare & Medicaid Services,

a federal agency within the U.S. Department of Health and Human Services.

## **Nursing Homes**

Source: National Institutes of Health

Telephone: 301-594-6248

Information on Medicare and Medicaid certified nursing homes in the United States.

#### **Public Schools**

Source: National Center for Education Statistics

Telephone: 202-502-7300

The National Center for Education Statistics' primary database on elementary

and secondary public education in the United States. It is a comprehensive, annual, national statistical database of all public elementary and secondary schools and school districts, which contains data that are comparable across all states.

Private Schools

Source: National Center for Education Statistics

Telephone: 202-502-7300

The National Center for Education Statistics' primary database on private school locations in the United States.

Daycare Centers: Licensed Facilities Source: Department of Social Services

Telephone: 916-657-4041

Flood Zone Data: This data was obtained from the Federal Emergency Management Agency (FEMA). It depicts 100-year and 500-year flood zones as defined by FEMA. It includes the National Flood Hazard Layer (NFHL) which incorporates Flood Insurance Rate Map (FIRM) data and Q3 data from FEMA in areas not covered by NFHL.

Source: FEMA

Telephone: 877-336-2627

Date of Government Version: 2003, 2015

NWI: National Wetlands Inventory. This data, available in select counties across the country, was obtained by EDR in 2002, 2005 and 2010 from the U.S. Fish and Wildlife Service.

State Wetlands Data: Wetland Inventory
Source: Department of Fish and Wildlife

Telephone: 916-445-0411

Current USGS 7.5 Minute Topographic Map Source: U.S. Geological Survey

## STREET AND ADDRESS INFORMATION

© 2015 TomTom North America, Inc. All rights reserved. This material is proprietary and the subject of copyright protection and other intellectual property rights owned by or licensed to Tele Atlas North America, Inc. The use of this material is subject to the terms of a license agreement. You will be held liable for any unauthorized copying or disclosure of this material.

# **GEOCHECK®-PHYSICAL SETTING SOURCE ADDENDUM**

#### **TARGET PROPERTY ADDRESS**

NORTH IRIS 2085 N IRIS LN ESCONDIDO, CA 92026

### **TARGET PROPERTY COORDINATES**

Latitude (North): 33.155541 - 33° 9' 19.95" Longitude (West): 117.09478 - 117° 5' 41.21"

Universal Tranverse Mercator: Zone 11 UTM X (Meters): 491161.4 UTM Y (Meters): 3668342.8

Elevation: 715 ft. above sea level

### **USGS TOPOGRAPHIC MAP**

Target Property Map: 5640948 VALLEY CENTER, CA

Version Date: 2012

EDR's GeoCheck Physical Setting Source Addendum is provided to assist the environmental professional in forming an opinion about the impact of potential contaminant migration.

Assessment of the impact of contaminant migration generally has two principle investigative components:

- 1. Groundwater flow direction, and
- 2. Groundwater flow velocity.

Groundwater flow direction may be impacted by surface topography, hydrology, hydrogeology, characteristics of the soil, and nearby wells. Groundwater flow velocity is generally impacted by the nature of the geologic strata.

## **GROUNDWATER FLOW DIRECTION INFORMATION**

Groundwater flow direction for a particular site is best determined by a qualified environmental professional using site-specific well data. If such data is not reasonably ascertainable, it may be necessary to rely on other sources of information, such as surface topographic information, hydrologic information, hydrogeologic data collected on nearby properties, and regional groundwater flow information (from deep aquifers).

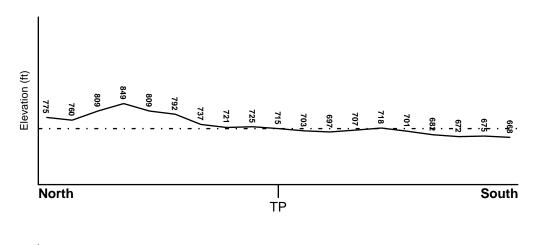
### **TOPOGRAPHIC INFORMATION**

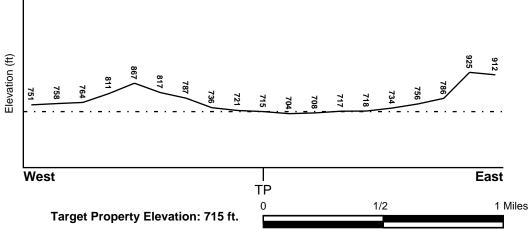
Surface topography may be indicative of the direction of surficial groundwater flow. This information can be used to assist the environmental professional in forming an opinion about the impact of nearby contaminated properties or, should contamination exist on the target property, what downgradient sites might be impacted.

#### TARGET PROPERTY TOPOGRAPHY

General Topographic Gradient: General SE

#### SURROUNDING TOPOGRAPHY: ELEVATION PROFILES





Source: Topography has been determined from the USGS 7.5' Digital Elevation Model and should be evaluated on a relative (not an absolute) basis. Relative elevation information between sites of close proximity should be field verified.

### HYDROLOGIC INFORMATION

Surface water can act as a hydrologic barrier to groundwater flow. Such hydrologic information can be used to assist the environmental professional in forming an opinion about the impact of nearby contaminated properties or, should contamination exist on the target property, what downgradient sites might be impacted.

Refer to the Physical Setting Source Map following this summary for hydrologic information (major waterways and bodies of water).

#### **FEMA FLOOD ZONE**

Flood Plain Panel at Target Property FEMA Source Type

06073C0813G FEMA FIRM Flood data

Additional Panels in search area: FEMA Source Type

06073C0811G FEMA FIRM Flood data 06073C0812G FEMA FIRM Flood data 06073C0814G FEMA FIRM Flood data

**NATIONAL WETLAND INVENTORY** 

NWI Quad at Target Property Data Coverage

VALLEY CENTER YES - refer to the Overview Map and Detail Map

## HYDROGEOLOGIC INFORMATION

Hydrogeologic information obtained by installation of wells on a specific site can often be an indicator of groundwater flow direction in the immediate area. Such hydrogeologic information can be used to assist the environmental professional in forming an opinion about the impact of nearby contaminated properties or, should contamination exist on the target property, what downgradient sites might be impacted.

## Site-Specific Hydrogeological Data\*:

Search Radius: 1.25 miles Status: Not found

## **AQUIFLOW**®

Search Radius: 1.000 Mile.

EDR has developed the AQUIFLOW Information System to provide data on the general direction of groundwater flow at specific points. EDR has reviewed reports submitted by environmental professionals to regulatory authorities at select sites and has extracted the date of the report, groundwater flow direction as determined hydrogeologically, and the depth to water table.

LOCATION GENERAL DIRECTION

MAP ID FROM TP GROUNDWATER FLOW

Not Reported

## **GROUNDWATER FLOW VELOCITY INFORMATION**

Groundwater flow velocity information for a particular site is best determined by a qualified environmental professional using site specific geologic and soil strata data. If such data are not reasonably ascertainable, it may be necessary to rely on other sources of information, including geologic age identification, rock stratigraphic unit and soil characteristics data collected on nearby properties and regional soil information. In general, contaminant plumes move more quickly through sandy-gravelly types of soils than silty-clayey types of soils.

## GEOLOGIC INFORMATION IN GENERAL AREA OF TARGET PROPERTY

Geologic information can be used by the environmental professional in forming an opinion about the relative speed at which contaminant migration may be occurring.

#### **ROCK STRATIGRAPHIC UNIT**

#### **GEOLOGIC AGE IDENTIFICATION**

Era: Mesozoic Category: Eugeosynclinal Deposits

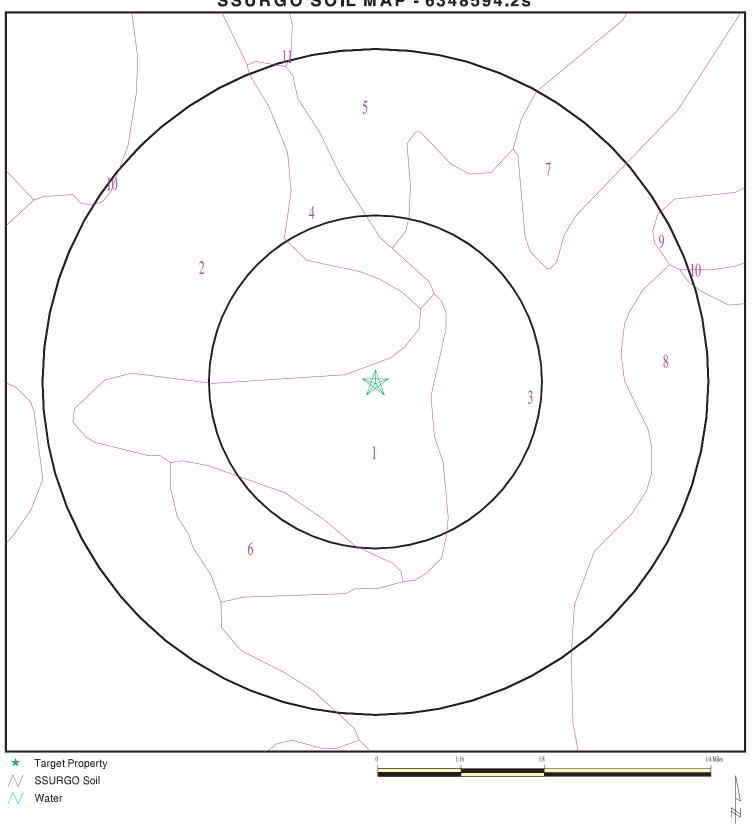
System: Lower Jurassic and Upper Triassic

Series: Lower Mesozoic

Code: IMze (decoded above as Era, System & Series)

Geologic Age and Rock Stratigraphic Unit Source: P.G. Schruben, R.E. Arndt and W.J. Bawiec, Geology of the Conterminous U.S. at 1:2,500,000 Scale - a digital representation of the 1974 P.B. King and H.M. Beikman Map, USGS Digital Data Series DDS - 11 (1994).

# **SSURGO SOIL MAP - 6348594.2s**



SITE NAME: North Iris ADDRESS: 2085 N Iri 2085 N Iris Ln

Escondido CA 92026 LAT/LONG: 33.155541 / 117.09478 CLIENT: Geocon Env. Consultants, Inc. CONTACT: Cole Mikesell INQUIRY #: 6348594.2s

January 28, 2021 6:37 pm DATE:

## DOMINANT SOIL COMPOSITION IN GENERAL AREA OF TARGET PROPERTY

The U.S. Department of Agriculture's (USDA) Soil Conservation Service (SCS) leads the National Cooperative Soil Survey (NCSS) and is responsible for collecting, storing, maintaining and distributing soil survey information for privately owned lands in the United States. A soil map in a soil survey is a representation of soil patterns in a landscape. The following information is based on Soil Conservation Service SSURGO data.

Soil Map ID: 1

Soil Component Name: PLACENTIA

Soil Surface Texture: sandy loam

Hydrologic Group: Class D - Very slow infiltration rates. Soils are clayey, have a high

water table, or are shallow to an impervious layer.

Soil Drainage Class: Moderately well drained

Hydric Status: Partially hydric

Corrosion Potential - Uncoated Steel: High

Depth to Bedrock Min: > 0 inches

Depth to Watertable Min: > 0 inches

			Soil Layer	r Information			
	Вои	ındary		Classi	fication	Saturated hydraulic	
Layer	Upper	Lower	Soil Texture Class	AASHTO Group	Unified Soil	conductivity micro m/sec	Oon Roadion
1	0 inches	12 inches	sandy loam	Silt-Clay Materials (more than 35 pct. passing No. 200), Silty Soils.	FINE-GRAINED SOILS, Silts and Clays (liquid limit less than 50%), Lean Clay	Max: 0.42 Min: 0.01	Max: 8.4 Min: 7.9
2	12 inches	33 inches	clay	Silt-Clay Materials (more than 35 pct. passing No. 200), Silty Soils.	FINE-GRAINED SOILS, Silts and Clays (liquid limit less than 50%), Lean Clay	Max: 0.42 Min: 0.01	Max: 8.4 Min: 7.9

### Soil Map ID: 2

Soil Component Name: ESCONDIDO

Soil Surface Texture: very fine sandy loam

Hydrologic Group: Class C - Slow infiltration rates. Soils with layers impeding downward

movement of water, or soils with moderately fine or fine textures.

Soil Drainage Class: Well drained

Hydric Status: Not hydric

Corrosion Potential - Uncoated Steel: Moderate

Depth to Bedrock Min: > 74 inches

Depth to Watertable Min: > 0 inches

			Soil Layer	r Information			
	Вои	ındary		Classi	fication	Saturated hydraulic	
Layer	Upper	Lower	Soil Texture Class	AASHTO Group	Unified Soil	conductivity micro m/sec	
1	0 inches	5 inches	very fine sandy loam	Silt-Clay Materials (more than 35 pct. passing No. 200), Silty Soils.	Not reported	Max: Min:	Max: Min:
2	5 inches	29 inches	silt loam	Silt-Clay Materials (more than 35 pct. passing No. 200), Silty Soils.	Not reported	Max: Min:	Max: Min:
3	29 inches	33 inches	unweathered bedrock	Silt-Clay Materials (more than 35 pct. passing No. 200), Silty Soils.	Not reported	Max: Min:	Max: Min:

Soil Map ID: 3

Soil Component Name: VISALIA

Soil Surface Texture: sandy loam

Hydrologic Group: Class B - Moderate infiltration rates. Deep and moderately deep,

moderately well and well drained soils with moderately coarse

textures.

Soil Drainage Class: Well drained

Hydric Status: Partially hydric

Corrosion Potential - Uncoated Steel: Moderate

Depth to Bedrock Min: > 0 inches

			Soil Layer	r Information			
	Воц	ındary		Classi	fication	Saturated hydraulic conductivity micro m/sec	
Layer	Upper	Lower	Soil Texture Class	AASHTO Group	Unified Soil		
1	0 inches	11 inches	sandy loam	Silt-Clay Materials (more than 35 pct. passing No. 200), Silty Soils.	FINE-GRAINED SOILS, Silts and Clays (liquid limit less than 50%), silt.	Max: 42 Min: 14	Max: 6.5 Min: 6.1
2	11 inches	40 inches	sandy loam	Silt-Clay Materials (more than 35 pct. passing No. 200), Silty Soils.	FINE-GRAINED SOILS, Silts and Clays (liquid limit less than 50%), silt.	Max: 42 Min: 14	Max: 6.5 Min: 6.1
3	40 inches	59 inches	very fine sandy loam	Silt-Clay Materials (more than 35 pct. passing No. 200), Silty Soils.	FINE-GRAINED SOILS, Silts and Clays (liquid limit less than 50%), silt.	Max: 42 Min: 14	Max: 6.5 Min: 6.1

## Soil Map ID: 4

Soil Component Name: **ESCONDIDO** 

Soil Surface Texture: very fine sandy loam

Class C - Slow infiltration rates. Soils with layers impeding downward movement of water, or soils with moderately fine or fine textures. Hydrologic Group:

Soil Drainage Class: Well drained

Hydric Status: Not hydric

Corrosion Potential - Uncoated Steel: Moderate

Depth to Bedrock Min: > 86 inches

			Soil Layer	r Information			
	Bou	ındary		Classi	fication	Saturated hydraulic conductivity micro m/sec	
Layer	Upper	Lower	Soil Texture Class	AASHTO Group	Unified Soil		Soil Reaction (pH)
1	0 inches	7 inches	very fine sandy loam	Silt-Clay Materials (more than 35 pct. passing No. 200), Silty Soils.	Not reported	Max: Min:	Max: Min:
2	7 inches	33 inches	silt loam	Silt-Clay Materials (more than 35 pct. passing No. 200), Silty Soils.	Not reported	Max: Min:	Max: Min:
3	33 inches	38 inches	unweathered bedrock	Silt-Clay Materials (more than 35 pct. passing No. 200), Silty Soils.	Not reported	Max: Min:	Max: Min:

Soil Map ID: 5

Soil Component Name: **PLACENTIA** 

Soil Surface Texture: sandy loam

Class D - Very slow infiltration rates. Soils are clayey, have a high water table, or are shallow to an impervious layer. Hydrologic Group:

Soil Drainage Class: Moderately well drained

Hydric Status: Partially hydric

Corrosion Potential - Uncoated Steel: High

Depth to Bedrock Min: > 0 inches

	Soil Layer Information									
	Вои	ındary		Classi	fication	Saturated hydraulic				
Layer	Upper	Lower	Soil Texture Class	AASHTO Group	Unified Soil	conductivity micro m/sec				
1	0 inches	12 inches	sandy loam	Silt-Clay Materials (more than 35 pct. passing No. 200), Silty Soils.	COARSE-GRAINED SOILS, Sands, Sands with fines, Clayey sand.	Max: 0.42 Min: 0.01	Max: 8.4 Min: 7.9			
2	12 inches	33 inches	sandy clay	Silt-Clay Materials (more than 35 pct. passing No. 200), Silty Soils.	COARSE-GRAINED SOILS, Sands, Sands with fines, Clayey sand.	Max: 0.42 Min: 0.01	Max: 8.4 Min: 7.9			
3	33 inches	62 inches	clay loam	Silt-Clay Materials (more than 35 pct. passing No. 200), Silty Soils.	COARSE-GRAINED SOILS, Sands, Sands with fines, Clayey sand.	Max: 0.42 Min: 0.01	Max: 8.4 Min: 7.9			

## Soil Map ID: 6

Soil Component Name: LAS POSAS

Soil Surface Texture: fine sandy loam

Hydrologic Group: Class C - Slow infiltration rates. Soils with layers impeding downward

movement of water, or soils with moderately fine or fine textures.

Soil Drainage Class: Well drained

Hydric Status: Not hydric

Corrosion Potential - Uncoated Steel: Moderate

Depth to Bedrock Min: > 0 inches

Soil Layer Information								
	Вои	ındary		Classi	fication	Saturated hydraulic		
Layer	Upper	Lower	Soil Texture Class	AASHTO Group	Unified Soil	conductivity micro m/sec	Soil Reaction (pH)	
1	0 inches	3 inches	fine sandy loam	Silt-Clay Materials (more than 35 pct. passing No. 200), Silty Soils.	Not reported	Max: Min:	Max: Min:	
2	3 inches	33 inches	clay loam	Silt-Clay Materials (more than 35 pct. passing No. 200), Silty Soils.	Not reported	Max: Min:	Max: Min:	
3	33 inches	37 inches	weathered bedrock	Silt-Clay Materials (more than 35 pct. passing No. 200), Silty Soils.	Not reported	Max: Min:	Max: Min:	

Soil Map ID: 7

Soil Component Name: PLACENTIA

Soil Surface Texture: sandy loam

Hydrologic Group: Class D - Very slow infiltration rates. Soils are clayey, have a high

water table, or are shallow to an impervious layer.

Soil Drainage Class: Moderately well drained

Hydric Status: Partially hydric

Corrosion Potential - Uncoated Steel: High

Depth to Bedrock Min: > 0 inches

	Soil Layer Information									
	Вои	ındary		Classi	fication	Saturated hydraulic				
Layer	Upper	Lower	Soil Texture Class	AASHTO Group	Unified Soil	conductivity micro m/sec	Soil Reaction (pH)			
1	0 inches	9 inches	sandy loam	Silt-Clay Materials (more than 35 pct. passing No. 200), Silty Soils.	FINE-GRAINED SOILS, Silts and Clays (liquid limit less than 50%), Lean Clay	Max: 0.42 Min: 0.01	Max: 8.4 Min: 7.9			
2	9 inches	31 inches	sandy clay	Silt-Clay Materials (more than 35 pct. passing No. 200), Silty Soils.	FINE-GRAINED SOILS, Silts and Clays (liquid limit less than 50%), Lean Clay	Max: 0.42 Min: 0.01	Max: 8.4 Min: 7.9			
3	31 inches	62 inches	clay loam	Silt-Clay Materials (more than 35 pct. passing No. 200), Silty Soils.	FINE-GRAINED SOILS, Silts and Clays (liquid limit less than 50%), Lean Clay	Max: 0.42 Min: 0.01	Max: 8.4 Min: 7.9			

## Soil Map ID: 8

Soil Component Name: **RAMONA** 

Soil Surface Texture: sandy loam

Class B - Moderate infiltration rates. Deep and moderately deep, moderately well and well drained soils with moderately coarse Hydrologic Group:

textures.

Soil Drainage Class: Well drained

Hydric Status: Not hydric

Corrosion Potential - Uncoated Steel: Moderate

Depth to Bedrock Min: > 0 inches

Soil Layer Information								
	Вои	ındary		Classi	fication	Saturated hydraulic	Oon Roadion	
Layer	Upper	Lower	Soil Texture Class	AASHTO Group	Unified Soil	conductivity micro m/sec		
1	0 inches	16 inches	sandy loam	Silt-Clay Materials (more than 35 pct. passing No. 200), Silty Soils.	COARSE-GRAINED SOILS, Sands, Sands with fines, Clayey sand.	Max: 4 Min: 1.4	Max: 7.3 Min: 6.6	
2	16 inches	59 inches	sandy clay loam	Silt-Clay Materials (more than 35 pct. passing No. 200), Silty Soils.	COARSE-GRAINED SOILS, Sands, Sands with fines, Clayey sand.	Max: 4 Min: 1.4	Max: 7.3 Min: 6.6	
3	59 inches	74 inches	sandy clay loam	Silt-Clay Materials (more than 35 pct. passing No. 200), Silty Soils.	COARSE-GRAINED SOILS, Sands, Sands with fines, Clayey sand.	Max: 4 Min: 1.4	Max: 7.3 Min: 6.6	

## Soil Map ID: 9

Soil Component Name: FALLBROOK

Soil Surface Texture: sandy loam

Hydrologic Group: Class C - Slow infiltration rates. Soils with layers impeding downward

movement of water, or soils with moderately fine or fine textures.

Soil Drainage Class: Well drained

Hydric Status: Not hydric

Corrosion Potential - Uncoated Steel: Moderate

Depth to Bedrock Min: > 0 inches

			Soil Layer	Information			
	Bou	ındary		Classification		Saturated hydraulic	
Layer	Upper	Lower	Soil Texture Class	AASHTO Group	Unified Soil	conductivity micro m/sec	Soil Reaction (pH)
1	0 inches	1 inches	sandy loam	Silt-Clay Materials (more than 35 pct. passing No. 200), Silty Soils.	Not reported	Max: Min:	Max: Min:
2	1 inches	24 inches	sandy clay loam	Silt-Clay Materials (more than 35 pct. passing No. 200), Silty Soils.	Not reported	Max: Min:	Max: Min:
3	24 inches	27 inches	sandy loam	Silt-Clay Materials (more than 35 pct. passing No. 200), Silty Soils.	Not reported	Max: Min:	Max: Min:
4	27 inches	31 inches	weathered bedrock	Silt-Clay Materials (more than 35 pct. passing No. 200), Silty Soils.	Not reported	Max: Min:	Max: Min:

Soil Map ID: 10

Soil Component Name: FALLBROOK
Soil Surface Texture: sandy loam

Hydrologic Group: Class B - Moderate infiltration rates. Deep and moderately deep,

moderately well and well drained soils with moderately coarse

textures.

Soil Drainage Class: Well drained

Hydric Status: Not hydric

Corrosion Potential - Uncoated Steel: Moderate

Depth to Bedrock Min: > 0 inches

			Soil Layer	Information			
	Вои	ındary	Soil Texture Class A	Classi	fication	Saturated hydraulic	Soil Reaction (pH)
Layer	Upper	Lower		AASHTO Group	Unified Soil	conductivity micro m/sec	
1	0 inches	5 inches	sandy loam	Silt-Clay Materials (more than 35 pct. passing No. 200), Silty Soils.	Not reported	Max: Min:	Max: Min:
2	5 inches	11 inches	loam	Silt-Clay Materials (more than 35 pct. passing No. 200), Silty Soils.	Not reported	Max: Min:	Max: Min:
3	11 inches	27 inches	sandy clay loam	Silt-Clay Materials (more than 35 pct. passing No. 200), Silty Soils.	Not reported	Max: Min:	Max: Min:
4	27 inches	46 inches	loam	Silt-Clay Materials (more than 35 pct. passing No. 200), Silty Soils.	Not reported	Max: Min:	Max: Min:
5	46 inches	51 inches	weathered bedrock	Silt-Clay Materials (more than 35 pct. passing No. 200), Silty Soils.	Not reported	Max: Min:	Max: Min:

# Soil Map ID: 11

Soil Component Name: PLACENTIA
Soil Surface Texture: sandy loam

Hydrologic Group: Class D - Very slow infiltration rates. Soils are clayey, have a high

water table, or are shallow to an impervious layer.

Soil Drainage Class: Moderately well drained

Hydric Status: Not hydric

Corrosion Potential - Uncoated Steel: High

Depth to Bedrock Min: > 0 inches

Soil Layer Information								
	Вои	ındary		Classi	fication	Saturated hydraulic conductivity micro m/sec	Soil Reaction (pH)	
Layer	Upper	Lower	Soil Texture Class	AASHTO Group	Unified Soil			
1	0 inches	9 inches	sandy loam	Silt-Clay Materials (more than 35 pct. passing No. 200), Silty Soils.	FINE-GRAINED SOILS, Silts and Clays (liquid limit less than 50%), Lean Clay	Max: 0.42 Min: 0.01	Max: 8.4 Min: 7.9	
2	9 inches	31 inches	clay	Silt-Clay Materials (more than 35 pct. passing No. 200), Silty Soils.	FINE-GRAINED SOILS, Silts and Clays (liquid limit less than 50%), Lean Clay	Max: 0.42 Min: 0.01	Max: 8.4 Min: 7.9	
3	31 inches	62 inches	clay loam	Silt-Clay Materials (more than 35 pct. passing No. 200), Silty Soils.	FINE-GRAINED SOILS, Silts and Clays (liquid limit less than 50%), Lean Clay	Max: 0.42 Min: 0.01	Max: 8.4 Min: 7.9	

LOCATION

## **LOCAL / REGIONAL WATER AGENCY RECORDS**

EDR Local/Regional Water Agency records provide water well information to assist the environmental professional in assessing sources that may impact ground water flow direction, and in forming an opinion about the impact of contaminant migration on nearby drinking water wells.

## WELL SEARCH DISTANCE INFORMATION

DATABASE SEARCH DISTANCE (miles)

Federal USGS 1.000

Federal FRDS PWS Nearest PWS within 1 mile

State Database 1.000

## FEDERAL USGS WELL INFORMATION

MAP ID	WELL ID	FROM TP
A1	USGS40000130352	1/8 - 1/4 Mile ENE
C8	USGS40000130353	1/2 - 1 Mile ENE
C10	USGS40000130354	1/2 - 1 Mile ENE

# FEDERAL FRDS PUBLIC WATER SUPPLY SYSTEM INFORMATION

MAP ID WELL ID FROM TP

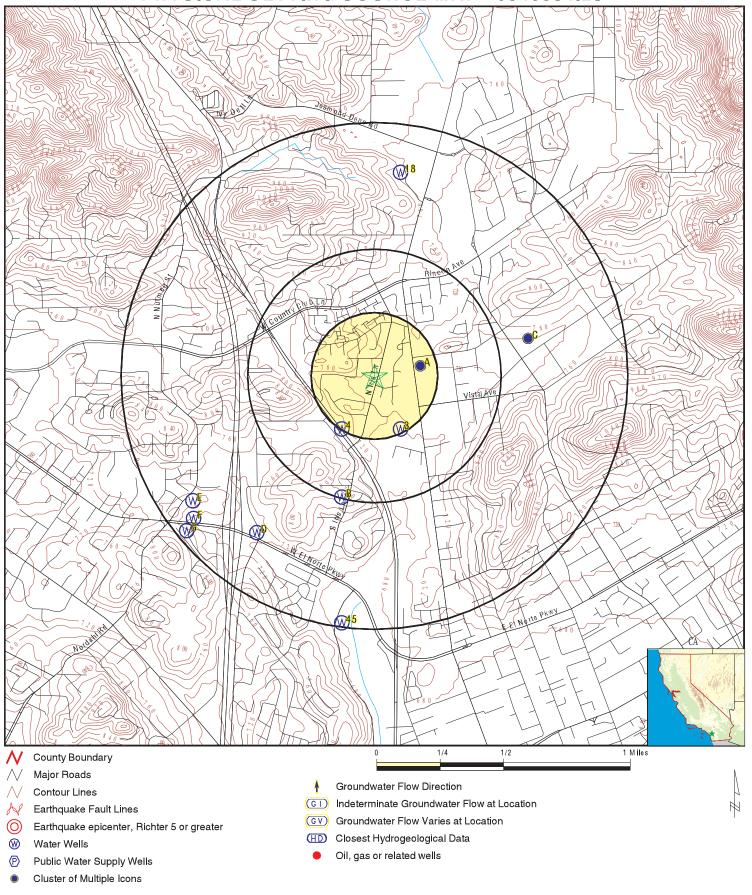
No PWS System Found

Note: PWS System location is not always the same as well location.

## STATE DATABASE WELL INFORMATION

MARIB	WELLIB	LOCATION
MAP ID	WELL ID	FROM TP
A2	CAUSGSN00010721	1/8 - 1/4 Mile ENE
3	CADWR0000021340	1/8 - 1/4 Mile SSE
4	CADWR0000004045	1/8 - 1/4 Mile SSW
B5	CADWR0000003758	1/4 - 1/2 Mile SSW
B6	CADWR0000030323	1/4 - 1/2 Mile SSW
C7	CADWR8000000827	1/2 - 1 Mile ENE
C9 C11	CADWR000002354	1/2 - 1 Mile ENE 1/2 - 1 Mile ENE
D12	CAUSGSN00010276 CAEDF0000119094	1/2 - 1 Mile ENE
D12 D13	CAEDF0000119094 CAEDF0000100099	1/2 - 1 Mile SW
D13	CAEDF0000100099 CAEDF0000116950	1/2 - 1 Mile SW
D14 D15	CAEDF0000110930	1/2 - 1 Mile SW
D16	CAEDF0000120207	1/2 - 1 Mile SW
D17	CAEDF0000015590	1/2 - 1 Mile SW
18	CADWR0000034316	1/2 - 1 Mile North
E19	CAEDF0000018032	1/2 - 1 Mile WSW
E20	CAEDF0000135616	1/2 - 1 Mile SW
E21	CAEDF0000075848	1/2 - 1 Mile WSW
F22	CAEDF0000068659	1/2 - 1 Mile SW
E23	CAEDF0000097174	1/2 - 1 Mile SW
E24	CAEDF0000005063	1/2 - 1 Mile SW
E25	CAEDF0000001328	1/2 - 1 Mile SW
F26	CAEDF0000077811	1/2 - 1 Mile SW
E27	CAEDF0000040921	1/2 - 1 Mile SW
E28 F29	CAEDF0000141574	1/2 - 1 Mile WSW 1/2 - 1 Mile SW
F30	CAEDF0000140957 CAEDF0000009729	1/2 - 1 Mile SW
F31	CAEDF0000009729 CAEDF0000109665	1/2 - 1 Mile SW
F32	CAEDF0000073923	1/2 - 1 Mile SW
F33	CAEDF0000115366	1/2 - 1 Mile SW
F34	CAEDF0000067615	1/2 - 1 Mile SW
F35	CAEDF0000142502	1/2 - 1 Mile SW
F36	CAEDF0000099649	1/2 - 1 Mile SW
F37	CAEDF0000043336	1/2 - 1 Mile SW
F38	CAEDF0000052554	1/2 - 1 Mile SW
F39	CAEDF0000078782	1/2 - 1 Mile SW
G40	CAEDF0000055993	1/2 - 1 Mile SW
G41	CAEDF0000011944	1/2 - 1 Mile SW
G42	CAEDF0000051460	1/2 - 1 Mile SW
G43	CAEDF0000107750	1/2 - 1 Mile SW
G44	CAEDF0000121850	1/2 - 1 Mile SW
45	CADWR0000023727	1/2 - 1 Mile South

# PHYSICAL SETTING SOURCE MAP - 6348594.2s



SITE NAME: North Iris CLIENT: Geocon Env. Consultants, Inc. ADDRESS: 2085 N Iris Ln CONTACT: Cole Mikesell

Escondido CA 92026 INQUIRY #: 6348594.2s DATE: January 28, 2021 6:37 pm

## **GEOCHECK®- PHYSICAL SETTING SOURCE MAP FINDINGS**

Map ID Direction Distance

Elevation Database EDR ID Number

A1 ENE

FED USGS USGS40000130352

1/8 - 1/4 Mile Lower

Organization ID: USGS-CA

Organization Name: USGS California Water Science Center Monitor Location: 012S002W04Q001S Well Type: Description: Not Reported HUC: 18070303 Drainage Area: Not Reported Drainage Area Units: Not Reported Contrib Drainage Area: Not Reported Contrib Drainage Area Unts: Not Reported Aquifer: Other aquifers Formation Type: Not Reported Construction Date: Aquifer Type: Not Reported Not Reported Well Depth: Well Depth Units: Not Reported Not Reported

Well Hole Depth: Not Reported Well Hole Depth Units: Not Reported

A2 ENE 1/8 - 1/4 Mile Lower

CA WELLS CAUSGSN00010721

UNK

Well ID: USGS-330922117052701

Source: United States Geological Survey

Other Name: USGS-330922117052701 GAMA PFAS Testing: Not Reported

Groundwater Quality Data: https://gamagroundwater.waterboards.ca.gov/gama/gamamap/public/GamaDataDisplay.asp?dataset=USGSNEW&s

amp\_date=&global\_id=&assigned\_name=USGS-330922117052701&store\_num=

Well Type:

GeoTracker Data: Not Reported

3 SSE CA WELLS CADWR0000021340

1/8 - 1/4 Mile Lower

Well ID: 12S02W04Q001S Well Type: UNK

Source: Department of Water Resources

Other Name: 12S02W04Q001S GAMA PFAS Testing: Not Reported

Groundwater Quality Data: https://gamagroundwater.waterboards.ca.gov/gama/gamamap/public/GamaDataDisplay.asp?dataset=DWR&samp\_

date=&global\_id=&assigned\_name=12S02W04Q001S&store\_num=

GeoTracker Data: Not Reported

4 SSW CA WELLS CADWR0000004045 1/8 - 1/4 Mile

Higher

Well ID: 12S02W04P003S Well Type: UNK

Source: Department of Water Resources

Other Name: 12S02W04P003S GAMA PFAS Testing: Not Reported

Groundwater Quality Data: https://gamagroundwater.waterboards.ca.gov/gama/gamamap/public/GamaDataDisplay.asp?dataset=DWR&samp\_

date=&global\_id=&assigned\_name=12S02W04P003S&store\_num=

GeoTracker Data: Not Reported

Map ID Direction Distance

Elevation Database EDR ID Number

B5 SSW

CA WELLS CADWR0000003758

1/4 - 1/2 Mile Higher

Well ID: 12S02W09C002S Well Type: UNK

Source: Department of Water Resources

Other Name: 12S02W09C002S GAMA PFAS Testing: Not Reported

Groundwater Quality Data: https://gamagroundwater.waterboards.ca.gov/gama/gamamap/public/GamaDataDisplay.asp?dataset=DWR&samp\_

date=&global\_id=&assigned\_name=12S02W09C002S&store\_num=

GeoTracker Data: Not Reported

B6
SSW CA WELLS CADWR0000030323

1/4 - 1/2 Mile Higher

Well ID: 12S02W09C003S Well Type: UNK

Source: Department of Water Resources

Other Name: 12S02W09C003S GAMA PFAS Testing: Not Reported

Groundwater Quality Data: https://gamagroundwater.waterboards.ca.gov/gama/gamamap/public/GamaDataDisplay.asp?dataset=DWR&samp\_

date=&global\_id=&assigned\_name=12S02W09C003S&store\_num=

GeoTracker Data: Not Reported

C7
ENE CA WELLS CADWR800000827

1/2 - 1 Mile Higher

 State Well #:
 12S02W03M001S
 Station ID:
 14029

 Well Name:
 Not Reported
 Well Use:
 Unknown

Well Type: Unknown Well Depth: 0

Basin Name: Not Reported Well Completion Rpt #: Not Reported

C8
ENE FED USGS USGS40000130353

ENE 1/2 - 1 Mile Higher

Organization ID: USGS-CA

Organization Name: USGS California Water Science Center

Monitor Location: 012S002W04J001S Type: Well 18070303 Description: Not Reported HUC: Drainage Area: Not Reported Not Reported Drainage Area Units: Contrib Drainage Area: Not Reported Contrib Drainage Area Unts: Not Reported Formation Type: Aquifer: Other aquifers Not Reported Aquifer Type: Not Reported Construction Date: Not Reported Well Depth: Not Reported Well Depth Units: Not Reported Well Hole Depth: Well Hole Depth Units: Not Reported Not Reported

Map ID Direction Distance

Elevation Database EDR ID Number

ENE

CA WELLS CADWR0000002354

1/2 - 1 Mile Higher

Well ID: 12S02W03M001S Well Type: UNK

Source: Department of Water Resources

Other Name: 12S02W03M001S GAMA PFAS Testing: Not Reported

Groundwater Quality Data: https://gamagroundwater.waterboards.ca.gov/gama/gamamap/public/GamaDataDisplay.asp?dataset=DWR&samp\_

date=&global\_id=&assigned\_name=12S02W03M001S&store\_num=

GeoTracker Data: Not Reported

1/2 - 1 Mile Higher

Organization ID: USGS-CA

Organization Name: USGS California Water Science Center

Monitor Location: 012S002W03M001S Well Type: Description: Not Reported HUC: 18070303 Drainage Area: Not Reported **Drainage Area Units:** Not Reported Contrib Drainage Area: Not Reported Contrib Drainage Area Unts: Not Reported Other aquifers Formation Type: Aquifer: Not Reported Aquifer Type: Not Reported Construction Date: Not Reported

Well Depth: 72 Well Depth Units: ft

Well Hole Depth: Not Reported Well Hole Depth Units: Not Reported

Ground water levels, Number of Measurements: 1 Level reading date: 1987-05-05
Feet below surface: 2 Feet to sea level: Not Reported

Note: Other conditions existed that would affect the measured water level.

C11
ENE CA WELLS CAUSGSN00010276

ENE 1/2 - 1 Mile Higher

Well ID: USGS-330928117045901 Well Type: UNK

Source: United States Geological Survey

Other Name: USGS-330928117045901 GAMA PFAS Testing: Not Reported

Groundwater Quality Data: https://gamagroundwater.waterboards.ca.gov/gama/gamamap/public/GamaDataDisplay.asp?dataset=USGSNEW&s

amp\_date=&global\_id=&assigned\_name=USGS-330928117045901&store\_num=

GeoTracker Data: Not Reported

D12 SW CA WELLS CAEDF0000119094

1/2 - 1 Mile Lower

Well ID: T0607302509-MW-7 Well Type: MONITORING

Source: EDF Other Name: MW-7

GAMA PFAS Testing: Not Reported

Groundwater Quality Data: https://gamagroundwater.waterboards.ca.gov/gama/gamamap/public/GamaDataDisplay.asp?dataset=EDF&samp\_

date=&global\_id=T0607302509&assigned\_name=MW-7&store\_num=

GeoTracker Data: https://geotracker.waterboards.ca.gov/profile\_report.asp?cmd=MWEDFResults&global\_id=T0607302509&assi

gned\_name=MW-7

D13 SW CA WELLS CAEDF0000100099

1/2 - 1 Mile Lower

Well ID: T0607302509-DD-5 Well Type: MONITORING

Source: EDF Other Name: DD-5

GAMA PFAS Testing: Not Reported

Groundwater Quality Data: https://gamagroundwater.waterboards.ca.gov/gama/gamamap/public/GamaDataDisplay.asp?dataset=EDF&samp\_

date=&global\_id=T0607302509&assigned\_name=DD-5&store\_num=

GeoTracker Data: https://geotracker.waterboards.ca.gov/profile\_report.asp?cmd=MWEDFResults&global\_id=T0607302509&assi

gned\_name=DD-5

SW CA WELLS CAEDF0000116950

1/2 - 1 Mil Lower

 Well ID:
 T0607302509-MW-6
 Well Type:
 MONITORING

 Source:
 EDF
 Other Name:
 MW-6

GAMA PFAS Testing: Not Reported

Groundwater Quality Data: https://gamagroundwater.waterboards.ca.gov/gama/gamamap/public/GamaDataDisplay.asp?dataset=EDF&samp\_

date=&global\_id=T0607302509&assigned\_name=MW-6&store\_num=

 $GeoTracker\ Data: \\ https://geotracker.waterboards.ca.gov/profile\_report.asp?cmd=MWEDFResults\&global\_id=T0607302509\&assings and the substitution of the substitution$ 

gned\_name=MW-6

D15 SW CA WELLS CAEDF0000126287

1/2 - 1 Mile Lower

Well ID: T0607302509-DD-4 Well Type: MONITORING

Source: EDF Other Name: DD-4

GAMA PFAS Testing: Not Reported

Groundwater Quality Data: https://gamagroundwater.waterboards.ca.gov/gama/gamamap/public/GamaDataDisplay.asp?dataset=EDF&samp\_

date=&global\_id=T0607302509&assigned\_name=DD-4&store\_num=

GeoTracker Data: https://geotracker.waterboards.ca.gov/profile\_report.asp?cmd=MWEDFResults&global\_id=T0607302509&assi

gned\_name=DD-4

D16 SW CA WELLS CAEDF0000119024

1/2 - 1 Mile Lower

Well ID: T0607302509-MW-2 Well Type: MONITORING

Source: EDF Other Name: MW-2

GAMA PFAS Testing: Not Reported

Groundwater Quality Data: https://gamagroundwater.waterboards.ca.gov/gama/gamamap/public/GamaDataDisplay.asp?dataset=EDF&samp\_

date=&global\_id=T0607302509&assigned\_name=MW-2&store\_num=

GeoTracker Data: https://geotracker.waterboards.ca.gov/profile\_report.asp?cmd=MWEDFResults&global\_id=T0607302509&assi

gned\_name=MW-2

Map ID Direction Distance

Elevation Database EDR ID Number

D17 SW

CA WELLS CAEDF0000015590

1/2 - 1 Mile Lower

Well ID: T0607302509-MW-5 Well Type: MONITORING

Source: EDF Other Name: MW-5

GAMA PFAS Testing: Not Reported

Groundwater Quality Data: https://gamagroundwater.waterboards.ca.gov/gama/gamamap/public/GamaDataDisplay.asp?dataset=EDF&samp\_

date=&global\_id=T0607302509&assigned\_name=MW-5&store\_num=

GeoTracker Data: https://geotracker.waterboards.ca.gov/profile\_report.asp?cmd=MWEDFResults&global\_id=T0607302509&assi

gned\_name=MW-5

18 North CA WELLS CADWR0000034316

1/2 - 1 Mile Higher

Well ID: 11S02W33Q001S Well Type: UNK

Source: Department of Water Resources

Other Name: 11S02W33Q001S GAMA PFAS Testing: Not Reported

Groundwater Quality Data: https://gamagroundwater.waterboards.ca.gov/gama/gamamap/public/GamaDataDisplay.asp?dataset=DWR&samp\_

date=&global\_id=&assigned\_name=11S02W33Q001S&store\_num=

GeoTracker Data: Not Reported

E19
WSW CA WELLS CAEDF0000018032

1/2 - 1 Mile Higher

 Well ID:
 T1000005890-MW-9T
 Well Type:
 MONITORING

 Source:
 EDF
 Other Name:
 MW-9T

GAMA PFAS Testing: Not Reported

Groundwater Quality Data: https://gamagroundwater.waterboards.ca.gov/gama/gamamap/public/GamaDataDisplay.asp?dataset=EDF&samp\_

date=&global\_id=T10000005890&assigned\_name=MW-9T&store\_num=

GeoTracker Data: https://geotracker.waterboards.ca.gov/profile\_report.asp?cmd=MWEDFResults&global\_id=T10000005890&ass

igned\_name=MW-9T

E20 SW CA WELLS CAEDF0000135616

1/2 - 1 Mile Higher

 Well ID:
 T1000005890-MW-3T
 Well Type:
 MONITORING

 Source:
 EDF
 Other Name:
 MW-3T

GAMA PFAS Testing: Not Reported

Groundwater Quality Data: https://gamagroundwater.waterboards.ca.gov/gama/gamamap/public/GamaDataDisplay.asp?dataset=EDF&samp\_

date=&global\_id=T10000005890&assigned\_name=MW-3T&store\_num=

GeoTracker Data: https://geotracker.waterboards.ca.gov/profile\_report.asp?cmd=MWEDFResults&global\_id=T10000005890&ass

igned\_name=MW-3T

Map ID Direction Distance

Elevation Database EDR ID Number

E21 WSW

1/2 - 1 Mile Higher

 Well ID:
 T1000005890-MW-5T
 Well Type:
 MONITORING

 Source:
 EDF
 Other Name:
 MW-5T

GAMA PFAS Testing: Not Reported

Groundwater Quality Data: https://gamagroundwater.waterboards.ca.gov/gama/gamamap/public/GamaDataDisplay.asp?dataset=EDF&samp\_

date=&global\_id=T10000005890&assigned\_name=MW-5T&store\_num=

GeoTracker Data: https://geotracker.waterboards.ca.gov/profile\_report.asp?cmd=MWEDFResults&global\_id=T10000005890&ass

igned\_name=MW-5T

F22 SW 1/2 - 1 Mile

CA WELLS CAEDF0000068659

Higher

 Well ID:
 T0619778483-MW-8
 Well Type:
 MONITORING

 Source:
 EDF
 Other Name:
 MW-8

GAMA PFAS Testing: Not Reported

Groundwater Quality Data: https://gamagroundwater.waterboards.ca.gov/gama/gamamap/public/GamaDataDisplay.asp?dataset=EDF&samp\_

date=&global\_id=T0619778483&assigned\_name=MW-8&store\_num=

GeoTracker Data: https://geotracker.waterboards.ca.gov/profile\_report.asp?cmd=MWEDFResults&global\_id=T0619778483&assi

gned\_name=MW-8

E23 SW CA WELLS CAEDF0000097174

1/2 - 1 Mile Higher

 Well ID:
 T1000005890-MW-2T
 Well Type:
 MONITORING

 Source:
 EDF
 Other Name:
 MW-2T

GAMA PFAS Testing: Not Reported

Groundwater Quality Data: https://gamagroundwater.waterboards.ca.gov/gama/gamamap/public/GamaDataDisplay.asp?dataset=EDF&samp\_date=&qlobal\_id=T10000005890&assigned\_name=MW-2T&store\_num=

GeoTracker Data: https://geotracker.waterboards.ca.gov/profile\_report.asp?cmd=MWEDFResults&global\_id=T10000005890&ass

igned\_name=MW-2T

E24 SW CA WELLS CAEDF000005063

1/2 - 1 Mile Higher

 Well ID:
 T1000005890-MW-4T
 Well Type:
 MONITORING

 Source:
 EDF
 Other Name:
 MW-4T

GAMA PFAS Testing: Not Reported

Groundwater Quality Data: https://gamagroundwater.waterboards.ca.gov/gama/gamamap/public/GamaDataDisplay.asp?dataset=EDF&samp\_

date=&global\_id=T10000005890&assigned\_name=MW-4T&store\_num=

GeoTracker Data: https://geotracker.waterboards.ca.gov/profile\_report.asp?cmd=MWEDFResults&global\_id=T10000005890&ass

igned\_name=MW-4T

Map ID Direction Distance

Elevation Database EDR ID Number

E25 SW

CA WELLS CAEDF0000001328

1/2 - 1 Mile Higher

 Well ID:
 T1000005890-MW-1T
 Well Type:
 MONITORING

 Source:
 EDF
 Other Name:
 MW-1T

GAMA PFAS Testing: Not Reported

Groundwater Quality Data: https://gamagroundwater.waterboards.ca.gov/gama/gamamap/public/GamaDataDisplay.asp?dataset=EDF&samp\_

date=&global\_id=T10000005890&assigned\_name=MW-1T&store\_num=

GeoTracker Data: https://geotracker.waterboards.ca.gov/profile\_report.asp?cmd=MWEDFResults&global\_id=T10000005890&ass

igned\_name=MW-1T

Higher

 Well ID:
 T0619778483-MW-3
 Well Type:
 MONITORING

 Source:
 EDF
 Other Name:
 MW-3

GAMA PFAS Testing: Not Reported

Groundwater Quality Data: https://gamagroundwater.waterboards.ca.gov/gama/gamamap/public/GamaDataDisplay.asp?dataset=EDF&samp\_

date=&global\_id=T0619778483&assigned\_name=MW-3&store\_num=

GeoTracker Data: https://geotracker.waterboards.ca.gov/profile\_report.asp?cmd=MWEDFResults&global\_id=T0619778483&assi

gned\_name=MW-3

E27
SW CA WELLS CAEDF000040921

1/2 - 1 Mile Higher

 Well ID:
 T1000005890-MW-10T
 Well Type:
 MONITORING

 Source:
 EDF
 Other Name:
 MW-10T

GAMA PFAS Testing: Not Reported

Groundwater Quality Data: https://gamagroundwater.waterboards.ca.gov/gama/gamamap/public/GamaDataDisplay.asp?dataset=EDF&samp\_

date=&global\_id=T10000005890&assigned\_name=MW-10T&store\_num=

GeoTracker Data: https://geotracker.waterboards.ca.gov/profile\_report.asp?cmd=MWEDFResults&global\_id=T10000005890&ass

igned\_name=MW-10T

E28
WSW
CA WELLS CAEDF0000141574
1/2 - 1 Mile

Higher

 Well ID:
 T1000005890-MW-8T
 Well Type:
 MONITORING

 Source:
 EDF
 Other Name:
 MW-8T

GAMA PFAS Testing: Not Reported

Groundwater Quality Data: https://gamagroundwater.waterboards.ca.gov/gama/gamamap/public/GamaDataDisplay.asp?dataset=EDF&samp\_

date=&global\_id=T10000005890&assigned\_name=MW-8T&store\_num=

GeoTracker Data: https://geotracker.waterboards.ca.gov/profile\_report.asp?cmd=MWEDFResults&global\_id=T10000005890&ass

igned\_name=MW-8T

Map ID Direction Distance

Elevation Database EDR ID Number

F29 SW

CA WELLS CAEDF0000140957

1/2 - 1 Mile Higher

Well ID: T0619778483-MW-7 Well Type: MONITORING

Source: EDF Other Name: MW-7

GAMA PFAS Testing: Not Reported

Groundwater Quality Data: https://gamagroundwater.waterboards.ca.gov/gama/gamamap/public/GamaDataDisplay.asp?dataset=EDF&samp\_

date=&global\_id=T0619778483&assigned\_name=MW-7&store\_num=

GeoTracker Data: https://geotracker.waterboards.ca.gov/profile\_report.asp?cmd=MWEDFResults&global\_id=T0619778483&assi

gned\_name=MW-7

F30 SW CA WELLS CAEDF0000009729

1/2 - 1 Mile Higher

Well ID: T0619778483-MW-1 Well Type: MONITORING

Source: EDF Other Name: MW-1

GAMA PFAS Testing: Not Reported

Groundwater Quality Data: https://gamagroundwater.waterboards.ca.gov/gama/gamamap/public/GamaDataDisplay.asp?dataset=EDF&samp\_

date=&global\_id=T0619778483&assigned\_name=MW-1&store\_num=

GeoTracker Data: https://geotracker.waterboards.ca.gov/profile\_report.asp?cmd=MWEDFResults&global\_id=T0619778483&assi

gned\_name=MW-1

F31
SW CA WELLS CAEDF0000109665

1/2 - 1 Mile Higher

Well ID: T1000000299-MW-9 Well Type: MONITORING

Source: EDF Other Name: MW-9

GAMA PFAS Testing: Not Reported

Groundwater Quality Data: https://gamagroundwater.waterboards.ca.gov/gama/gamamap/public/GamaDataDisplay.asp?dataset=EDF&samp\_

date=&global\_id=T10000000299&assigned\_name=MW-9&store\_num=

GeoTracker Data: https://geotracker.waterboards.ca.gov/profile\_report.asp?cmd=MWEDFResults&global\_id=T10000000299&ass

igned\_name=MW-9

F32 SW CA WELLS CAEDF000073923

1/2 - 1 Mile Higher

 Well ID:
 T0619778483-MW-6
 Well Type:
 MONITORING

 Source:
 EDF
 Other Name:
 MW-6

GAMA PFAS Testing: Not Reported

Gama PFAS Testing: Not Reported

Groundwater Quality Data: https://gamagroundwater.waterboards.ca.gov/gama/gamamap/public/GamaDataDisplay.asp?dataset=EDF&samp\_

date=&global\_id=T0619778483&assigned\_name=MW-6&store\_num=

GeoTracker Data: https://geotracker.waterboards.ca.gov/profile\_report.asp?cmd=MWEDFResults&global\_id=T0619778483&assi

gned\_name=MW-6

Map ID Direction Distance

EDR ID Number Elevation Database

F33 SW

1/2 - 1 Mile Higher

> Well ID: T0619778483-MW-5 Well Type: MONITORING

Source: **EDF** Other Name: MW-5

**GAMA PFAS Testing:** Not Reported

Groundwater Quality Data: https://gamagroundwater.waterboards.ca.gov/gama/gamamap/public/GamaDataDisplay.asp?dataset=EDF&samp\_

**CA WELLS** 

CAEDF0000115366

date=&global\_id=T0619778483&assigned\_name=MW-5&store\_num=

GeoTracker Data: https://geotracker.waterboards.ca.gov/profile\_report.asp?cmd=MWEDFResults&global\_id=T0619778483&assi

gned\_name=MW-5

F34 SW CAEDF0000067615 **CA WELLS** 

1/2 - 1 Mile Higher

> Well ID: T0619778483-MW-2 Well Type: MONITORING Source:

**EDF** Other Name: MW-2

GAMA PFAS Testing: Not Reported

Groundwater Quality Data: https://gamagroundwater.waterboards.ca.gov/gama/gamamap/public/GamaDataDisplay.asp?dataset=EDF&samp\_

date=&global\_id=T0619778483&assigned\_name=MW-2&store\_num=

https://geotracker.waterboards.ca.gov/profile\_report.asp?cmd=MWEDFResults&global\_id=T0619778483&assi GeoTracker Data:

gned\_name=MW-2

F35 SW **CA WELLS** CAEDF0000142502

1/2 - 1 Mile Higher

> **MONITORING** Well ID: T10000005890-MW-6T Well Type: **EDF** Other Name: MW-6T Source:

**GAMA PFAS Testing:** Not Reported

Groundwater Quality Data: https://gamagroundwater.waterboards.ca.gov/gama/gamamap/public/GamaDataDisplay.asp?dataset=EDF&samp\_

date=&global\_id=T10000005890&assigned\_name=MW-6T&store\_num=

GeoTracker Data: https://geotracker.waterboards.ca.gov/profile\_report.asp?cmd=MWEDFResults&global\_id=T10000005890&ass

igned\_name=MW-6T

F36 CAEDF0000099649 **CA WELLS** 

1/2 - 1 Mile Higher

> Well ID: T0619778483-MW-4 Well Type: **MONITORING EDF** Other Name: MW-4 Source:

GAMA PFAS Testing:

Groundwater Quality Data: https://gamagroundwater.waterboards.ca.gov/gama/gamamap/public/GamaDataDisplay.asp?dataset=EDF&samp\_

date=&global\_id=T0619778483&assigned\_name=MW-4&store\_num=

GeoTracker Data: https://geotracker.waterboards.ca.gov/profile\_report.asp?cmd=MWEDFResults&global\_id=T0619778483&assi

gned\_name=MW-4

Map ID Direction Distance

EDR ID Number Elevation Database

F37 SW

1/2 - 1 Mile Higher

> Well ID: T10000000299-MW-8 Well Type: MONITORING

**EDF** MW-8 Source: Other Name:

**GAMA PFAS Testing:** Not Reported

Groundwater Quality Data: https://gamagroundwater.waterboards.ca.gov/gama/gamamap/public/GamaDataDisplay.asp?dataset=EDF&samp\_

**CA WELLS** 

CAEDF0000043336

date=&global\_id=T10000000299&assigned\_name=MW-8&store\_num=

GeoTracker Data: https://geotracker.waterboards.ca.gov/profile\_report.asp?cmd=MWEDFResults&global\_id=T10000000299&ass

igned\_name=MW-8

F38 CAEDF0000052554 **CA WELLS** 

SW 1/2 - 1 Mile Higher

> Well ID: T10000000299-MW-5 Well Type: MONITORING Source: **FDF** Other Name: MW-5

GAMA PFAS Testing: Not Reported

Groundwater Quality Data: https://gamagroundwater.waterboards.ca.gov/gama/gamamap/public/GamaDataDisplay.asp?dataset=EDF&samp\_

date=&global\_id=T10000000299&assigned\_name=MW-5&store\_num=

https://geotracker.waterboards.ca.gov/profile\_report.asp?cmd=MWEDFResults&global\_id=T10000000299&ass GeoTracker Data:

igned\_name=MW-5

F39 SW **CA WELLS** CAEDF0000078782

1/2 - 1 Mile Higher

> **MONITORING** Well ID: T10000000299-MW-7 Well Type:

**EDF** Other Name: MW-7 Source:

**GAMA PFAS Testing:** Not Reported

Groundwater Quality Data: https://gamagroundwater.waterboards.ca.gov/gama/gamamap/public/GamaDataDisplay.asp?dataset=EDF&samp\_

date=&global\_id=T10000000299&assigned\_name=MW-7&store\_num=

GeoTracker Data: https://geotracker.waterboards.ca.gov/profile\_report.asp?cmd=MWEDFResults&global\_id=T10000000299&ass

igned\_name=MW-7

G40 CAEDF0000055993 **CA WELLS** 

1/2 - 1 Mile Higher

> Well ID: T10000000299-MW-4 Well Type: **MONITORING EDF** Other Name: MW-4 Source:

GAMA PFAS Testing:

Groundwater Quality Data: https://gamagroundwater.waterboards.ca.gov/gama/gamamap/public/GamaDataDisplay.asp?dataset=EDF&samp\_

date=&global\_id=T10000000299&assigned\_name=MW-4&store\_num=

GeoTracker Data: https://geotracker.waterboards.ca.gov/profile\_report.asp?cmd=MWEDFResults&global\_id=T10000000299&ass

igned name=MW-4

Map ID Direction Distance

EDR ID Number Elevation Database

G41 SW

1/2 - 1 Mile Higher

> Well ID: T10000000299-MW-3 Well Type: MONITORING

**EDF** Source: Other Name: MW-3

**GAMA PFAS Testing:** Not Reported

Groundwater Quality Data: https://gamagroundwater.waterboards.ca.gov/gama/gamamap/public/GamaDataDisplay.asp?dataset=EDF&samp\_

**CA WELLS** 

**CA WELLS** 

CAEDF0000011944

CAEDF0000051460

date=&global\_id=T10000000299&assigned\_name=MW-3&store\_num=

GeoTracker Data: https://geotracker.waterboards.ca.gov/profile\_report.asp?cmd=MWEDFResults&global\_id=T10000000299&ass

igned\_name=MW-3

G42

SW 1/2 - 1 Mile Higher

> Well ID: T10000000299-MW-6 Well Type: MONITORING Source: **FDF** Other Name: MW-6

GAMA PFAS Testing: Not Reported

Groundwater Quality Data: https://gamagroundwater.waterboards.ca.gov/gama/gamamap/public/GamaDataDisplay.asp?dataset=EDF&samp\_

date=&global\_id=T10000000299&assigned\_name=MW-6&store\_num=

https://geotracker.waterboards.ca.gov/profile\_report.asp?cmd=MWEDFResults&global\_id=T10000000299&ass GeoTracker Data:

igned\_name=MW-6

G43 SW **CA WELLS** CAEDF0000107750

1/2 - 1 Mile Higher

> **MONITORING** Well ID: T10000000299-MW-2 Well Type:

**EDF** Other Name: MW-2 Source:

**GAMA PFAS Testing:** Not Reported Groundwater Quality Data: https://gamagroundwater.waterboards.ca.gov/gama/gamamap/public/GamaDataDisplay.asp?dataset=EDF&samp\_

date=&global\_id=T10000000299&assigned\_name=MW-2&store\_num= GeoTracker Data:

https://geotracker.waterboards.ca.gov/profile\_report.asp?cmd=MWEDFResults&global\_id=T10000000299&ass

igned\_name=MW-2

CAEDF0000121850 **CA WELLS** 

1/2 - 1 Mile Higher

> Well ID: T10000000299-MW-1 Well Type: **MONITORING EDF** Other Name: MW-1 Source:

GAMA PFAS Testing:

Groundwater Quality Data: https://gamagroundwater.waterboards.ca.gov/gama/gamamap/public/GamaDataDisplay.asp?dataset=EDF&samp\_

date=&global\_id=T10000000299&assigned\_name=MW-1&store\_num=

GeoTracker Data: https://geotracker.waterboards.ca.gov/profile\_report.asp?cmd=MWEDFResults&global\_id=T10000000299&ass

igned name=MW-1

Map ID Direction Distance Elevation

Database EDR ID Number

45 South 1/2 - 1 Mile

**CA WELLS** CADWR0000023727

Lower

Well ID: 12S02W09L001S Well Type: UNK

Department of Water Resources Source:

Other Name: 12S02W09L001S GAMA PFAS Testing: Not Reported

https://gamagroundwater.waterboards.ca.gov/gama/gamamap/public/GamaDataDisplay.asp?dataset=DWR&samp\_date=&global\_id=&assigned\_name=12S02W09L001S&store\_num= Groundwater Quality Data:

GeoTracker Data: Not Reported

# AREA RADON INFORMATION

State Database: CA Radon

Radon Test Results

Zipcode	Num Tests	> 4 pCi/L	
92026	22	1	

Federal EPA Radon Zone for SAN DIEGO County: 3

Note: Zone 1 indoor average level > 4 pCi/L.

: Zone 2 indoor average level >= 2 pCi/L and <= 4 pCi/L.

: Zone 3 indoor average level < 2 pCi/L.

Federal Area Radon Information for Zip Code: 92026

Number of sites tested: 1

Area Average Activity % <4 pCi/L % 4-20 pCi/L % >20 pCi/L Living Area - 1st Floor 0.400 pCi/L 100% 0% 0% Living Area - 2nd Floor Not Reported Not Reported Not Reported Not Reported Not Reported Not Reported Basement Not Reported Not Reported

# PHYSICAL SETTING SOURCE RECORDS SEARCHED

#### **TOPOGRAPHIC INFORMATION**

USGS 7.5' Digital Elevation Model (DEM)

Source: United States Geologic Survey

EDR acquired the USGS 7.5' Digital Elevation Model in 2002 and updated it in 2006. The 7.5 minute DEM corresponds to the USGS 1:24,000- and 1:25,000-scale topographic quadrangle maps. The DEM provides elevation data with consistent elevation units and projection.

Current USGS 7.5 Minute Topographic Map Source: U.S. Geological Survey

#### HYDROLOGIC INFORMATION

Flood Zone Data: This data was obtained from the Federal Emergency Management Agency (FEMA). It depicts 100-year and 500-year flood zones as defined by FEMA. It includes the National Flood Hazard Layer (NFHL) which incorporates Flood Insurance Rate Map (FIRM) data and Q3 data from FEMA in areas not covered by NFHL.

Source: FEMA

Telephone: 877-336-2627

Date of Government Version: 2003, 2015

NWI: National Wetlands Inventory. This data, available in select counties across the country, was obtained by EDR in 2002, 2005 and 2010 from the U.S. Fish and Wildlife Service.

State Wetlands Data: Wetland Inventory Source: Department of Fish and Wildlife

Telephone: 916-445-0411

#### HYDROGEOLOGIC INFORMATION

AQUIFLOW<sup>R</sup> Information System

Source: EDR proprietary database of groundwater flow information

EDR has developed the AQUIFLOW Information System (AIS) to provide data on the general direction of groundwater flow at specific points. EDR has reviewed reports submitted to regulatory authorities at select sites and has extracted the date of the report, hydrogeologically determined groundwater flow direction and depth to water table information.

#### **GEOLOGIC INFORMATION**

Geologic Age and Rock Stratigraphic Unit

Source: P.G. Schruben, R.E. Arndt and W.J. Bawiec, Geology of the Conterminous U.S. at 1:2,500,000 Scale - A digital representation of the 1974 P.B. King and H.M. Beikman Map, USGS Digital Data Series DDS - 11 (1994).

STATSGO: State Soil Geographic Database

Source: Department of Agriculture, Natural Resources Conservation Service (NRCS)

The U.S. Department of Agriculture's (USDA) Natural Resources Conservation Service (NRCS) leads the national Conservation Soil Survey (NCSS) and is responsible for collecting, storing, maintaining and distributing soil survey information for privately owned lands in the United States. A soil map in a soil survey is a representation of soil patterns in a landscape. Soil maps for STATSGO are compiled by generalizing more detailed (SSURGO) soil survey maps.

SSURGO: Soil Survey Geographic Database

Source: Department of Agriculture, Natural Resources Conservation Service (NRCS)

Telephone: 800-672-5559

SSURGO is the most detailed level of mapping done by the Natural Resources Conservation Service, mapping scales generally range from 1:12,000 to 1:63,360. Field mapping methods using national standards are used to construct the soil maps in the Soil Survey Geographic (SSURGO) database. SSURGO digitizing duplicates the original soil survey maps. This level of mapping is designed for use by landowners, townships and county natural resource planning and management.

# PHYSICAL SETTING SOURCE RECORDS SEARCHED

#### LOCAL / REGIONAL WATER AGENCY RECORDS

FEDERAL WATER WELLS

PWS: Public Water Systems

Source: EPA/Office of Drinking Water

Telephone: 202-564-3750

Public Water System data from the Federal Reporting Data System. A PWS is any water system which provides water to at least 25 people for at least 60 days annually. PWSs provide water from wells, rivers and other sources.

PWS ENF: Public Water Systems Violation and Enforcement Data

Source: EPA/Office of Drinking Water

Telephone: 202-564-3750

Violation and Enforcement data for Public Water Systems from the Safe Drinking Water Information System (SDWIS) after August 1995. Prior to August 1995, the data came from the Federal Reporting Data System (FRDS).

USGS Water Wells: USGS National Water Inventory System (NWIS)

This database contains descriptive information on sites where the USGS collects or has collected data on surface water and/or groundwater. The groundwater data includes information on wells, springs, and other sources of groundwater.

#### OTHER STATE DATABASE INFORMATION

Groundwater Ambient Monitoring & Assessment Program

State Water Resources Control Board

Telephone: 916-341-5577

The GAMA Program is Californias comprehensive groundwater quality monitoring program. GAMA collects data by testing the untreated, raw water in different types of wells for naturally-occurring and man-made chemicals. The GAMA data includes Domestic, Monitoring and Municipal well types from the following sources, Department of Water Resources, Department of Heath Services, EDF, Agricultural Lands, Lawrence Livermore National Laboratory, Department of Pesticide Regulation, United States Geological Survey, Groundwater Ambient Monitoring and Assessment Program and Local Groundwater Projects.

Water Well Database

Source: Department of Water Resources

Telephone: 916-651-9648

California Drinking Water Quality Database Source: Department of Public Health

Telephone: 916-324-2319

The database includes all drinking water compliance and special studies monitoring for the state of California since 1984. It consists of over 3,200,000 individual analyses along with well and water system information.

California Oil and Gas Well Locations

Source: Dept of Conservation, Geologic Energy Management Division

Telephone: 916-323-1779

Oil and Gas well locations in the state.

California Earthquake Fault Lines

Source: California Division of Mines and Geology

The fault lines displayed on EDR's Topographic map are digitized quaternary fault lines prepared in 1975 by the United State Geological Survey. Additional information (also from 1975) regarding activity at specific fault lines comes from California's Preliminary Fault Activity Map prepared by the California Division of Mines and Geology.

**RADON** 

State Database: CA Radon

Source: Department of Public Health

Telephone: 916-210-8558 Radon Database for California

# PHYSICAL SETTING SOURCE RECORDS SEARCHED

Area Radon Information

Source: USGS

Telephone: 703-356-4020

The National Radon Database has been developed by the U.S. Environmental Protection Agency

(USEPA) and is a compilation of the EPA/State Residential Radon Survey and the National Residential Radon Survey. The study covers the years 1986 - 1992. Where necessary data has been supplemented by information collected at

private sources such as universities and research institutions.

EPA Radon Zones Source: EPA

Telephone: 703-356-4020

Sections 307 & 309 of IRAA directed EPA to list and identify areas of U.S. with the potential for elevated indoor

radon levels.

#### **OTHER**

Airport Landing Facilities: Private and public use landing facilities

Source: Federal Aviation Administration, 800-457-6656

Epicenters: World earthquake epicenters, Richter 5 or greater

Source: Department of Commerce, National Oceanic and Atmospheric Administration

California Earthquake Fault Lines: The fault lines displayed on EDR's Topographic map are digitized quaternary fault lines, prepared in 1975 by the United State Geological Survey. Additional information (also from 1975) regarding activity at specific fault lines comes from California's Preliminary Fault Activity Map prepared by the California Division of Mines and Geology.

#### STREET AND ADDRESS INFORMATION

© 2015 TomTom North America, Inc. All rights reserved. This material is proprietary and the subject of copyright protection and other intellectual property rights owned by or licensed to Tele Atlas North America, Inc. The use of this material is subject to the terms of a license agreement. You will be held liable for any unauthorized copying or disclosure of this material.



# **North Iris**

2085 N Iris Ln Escondido, CA 92026

Inquiry Number: 6348594.8

January 29, 2021

# The EDR Aerial Photo Decade Package



# **EDR Aerial Photo Decade Package**

01/29/21

Site Name: Client Name:

North Iris Geocon Env. Consultants, Inc.

2085 N Iris Ln 6960 Flanders Drive

Escondido, CA 92026 San Diego, CA 92121-0000 EDR Inquiry # 6348594.8 Contact: Cole Mikesell



Environmental Data Resources, Inc. (EDR) Aerial Photo Decade Package is a screening tool designed to assist environmental professionals in evaluating potential liability on a target property resulting from past activities. EDR's professional researchers provide digitally reproduced historical aerial photographs, and when available, provide one photo per decade.

#### Search Results:

<u>Year</u>	<u>Scale</u>	<u>Details</u>	Source
2016	1"=500'	Flight Year: 2016	USDA/NAIP
2012	1"=500'	Flight Year: 2012	USDA/NAIP
2009	1"=500'	Flight Year: 2009	USDA/NAIP
2005	1"=500'	Flight Year: 2005	USDA/NAIP
2002	1"=500'	Acquisition Date: January 01, 2002	USGS/DOQQ
1996	1"=500'	Acquisition Date: January 01, 1996	USGS/DOQQ
1995	1"=500'	Acquisition Date: January 01, 1995	USGS/DOQQ
1989	1"=500'	Flight Date: August 15, 1989	USDA
1985	1"=500'	Flight Date: February 24, 1985	USDA
1979	1"=500'	Flight Date: January 27, 1979	EDR Proprietary Landiscor
1970	1"=500'	Flight Date: March 06, 1970	EDR Proprietary Landiscor
1967	1"=500'	Flight Date: May 07, 1967	USGS
1964	1"=500'	Flight Date: April 09, 1964	USDA
1953	1"=500'	Flight Date: April 14, 1953	USDA
1946	1"=500'	Flight Date: December 30, 1946	USGS
1939	1"=500'	Flight Date: April 30, 1939	USDA

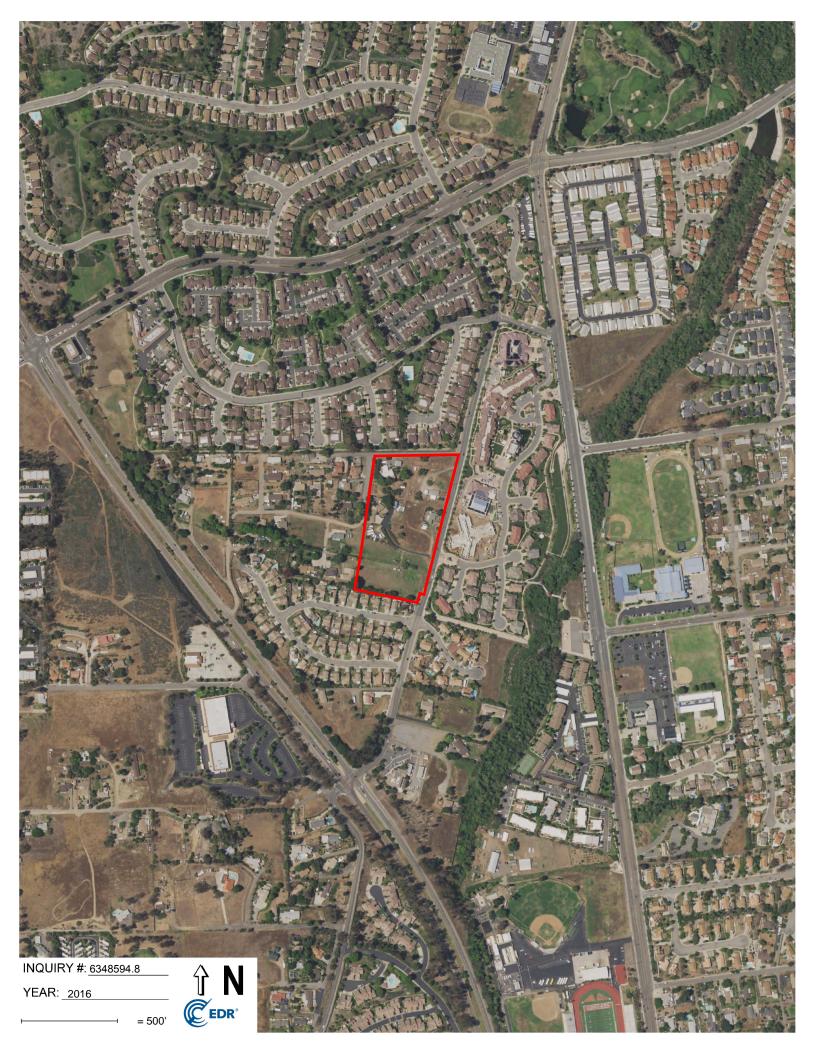
When delivered electronically by EDR, the aerial photo images included with this report are for ONE TIME USE ONLY. Further reproduction of these aerial photo images is prohibited without permission from EDR. For more information contact your EDR Account Executive.

#### **Disclaimer - Copyright and Trademark Notice**

This Report contains certain information obtained from a variety of public and other sources reasonably available to Environmental Data Resources, Inc. It cannot be concluded from this Report that coverage information for the target and surrounding properties does not exist from other sources. NO WARRANTY EXPRESSED OR IMPLIED, IS MADE WHATSOEVER IN CONNECTION WITH THIS REPORT. ENVIRONMENTAL DATA RESOURCES, INC. SPECIFICALLY DISCLAIMS THE MAKING OF ANY SUCH WARRANTIES, INCLUDING WITHOUT LIMITATION, MERCHANTABILITY OR FITNESS FOR A PARTICULAR USE OR PURPOSE. ALL RISK IS ASSUMED BY THE USER. IN NO EVENT SHALL ENVIRONMENTAL DATA RESOURCES, INC. BE LIABLE TO ANYONE, WHETHER ARISING OUT OF ERRORS OR OMISSIONS, NEGLIGENCE, ACCIDENT OR ANY OTHER CAUSE, FOR ANY LOSS OF DAMAGE, INCLUDING, WITHOUT LIMITATION, SPECIAL, INCIDENTAL, CONSEQUENTIAL, OR EXEMPLARY DAMAGES. ANY LIABILITY ON THE PART OF ENVIRONMENTAL DATA RESOURCES, INC. IS STRICTLY LIMITED TO A REFUND OF THE AMOUNT PAID FOR THIS REPORT. Purchaser accepts this Report "AS IS". Any analyses, estimates, ratings, environmental risk levels or risk codes provided in this Report are provided for illustrative purposes only, and are not intended to provide, nor should they be interpreted as providing any facts regarding, or prediction or forecast of, any environmental risk for any property. Only a Phase I Environmental Site Assessment performed by an environmental professional can provide information regarding the environmental risk for any property. Additionally, the information provided in this Report is not to be construed as legal advice.

Copyright 2021 by Environmental Data Resources, Inc. All rights reserved. Reproduction in any media or format, in whole or in part, of any report or map of Environmental Data Resources, Inc., or its affiliates, is prohibited without prior written permission.

EDR and its logos (including Sanborn and Sanborn Map) are trademarks of Environmental Data Resources, Inc. or its affiliates. All other trademarks used herein are the property of their respective owners.



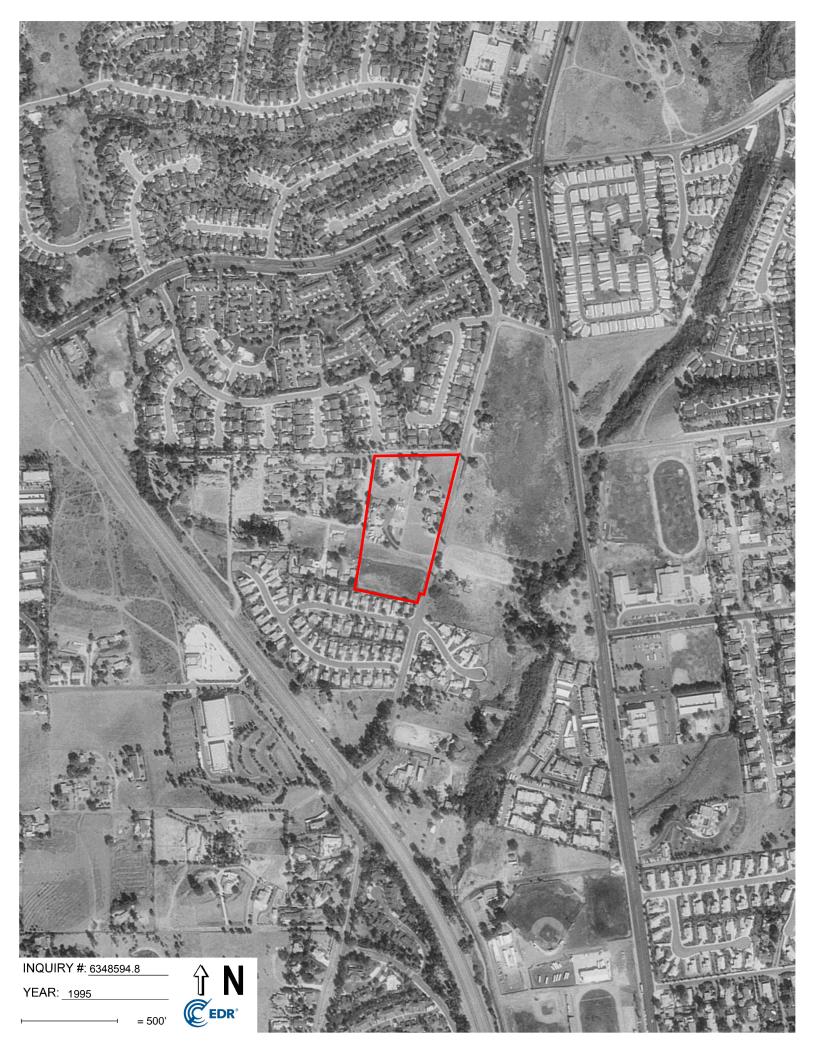






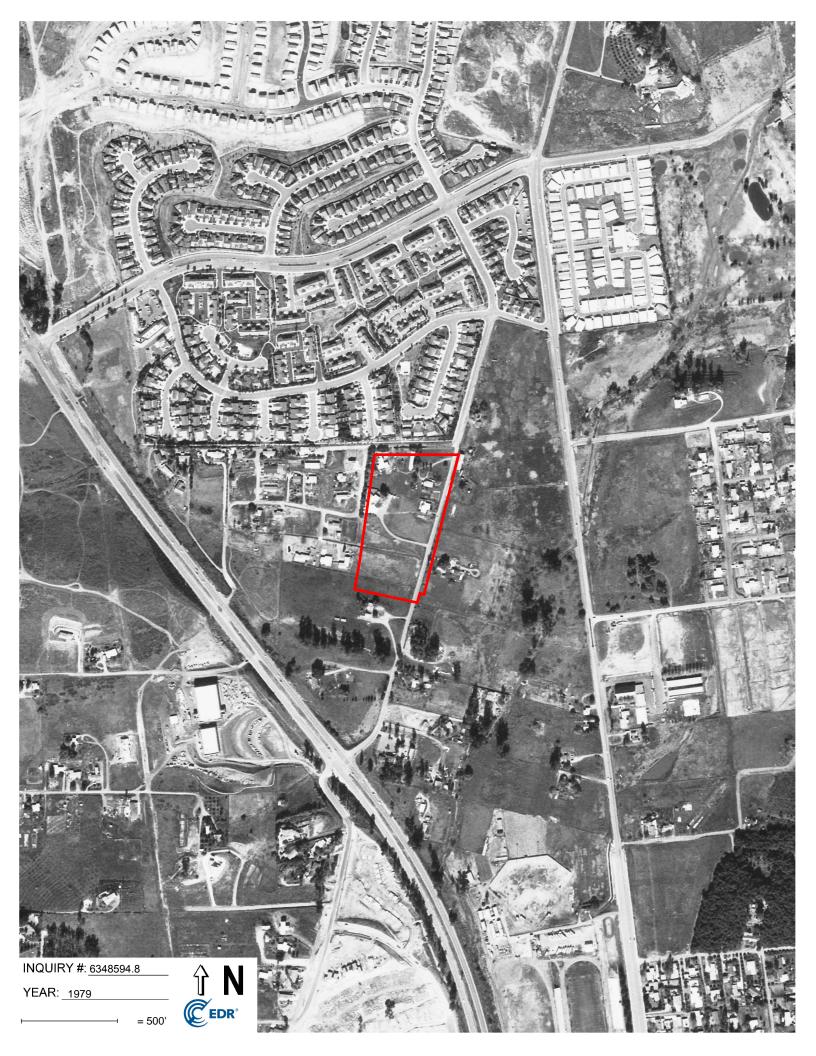




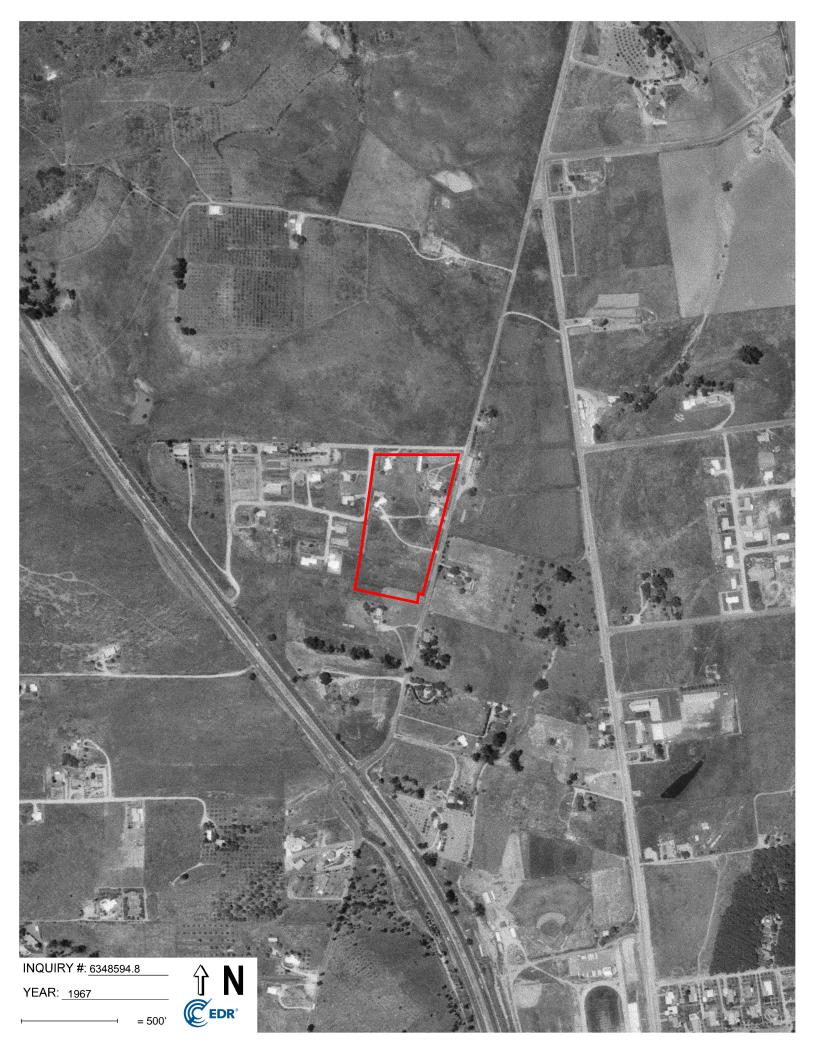






















North Iris 2085 N Iris Ln Escondido, CA 92026

Inquiry Number: 6348594.4

January 28, 2021

# **EDR Historical Topo Map Report**

with QuadMatch™



# **EDR Historical Topo Map Report**

01/28/21

Site Name: Client Name:

North Iris Geocon Env. Consultants, Inc.

2085 N Iris Ln 6960 Flanders Drive

Escondido, CA 92026 San Diego, CA 92121-0000 EDR Inquiry # 6348594.4 Contact: Cole Mikesell

EDR Topographic Map Library has been searched by EDR and maps covering the target property location as provided by Geocon Env. Consultants, Inc. were identified for the years listed below. EDR's Historical Topo Map Report is designed to assist professionals in evaluating potential liability on a target property resulting from past activities. EDRs Historical Topo Map Report includes a search of a collection of public and private color historical topographic maps, dating back to the late 1800s.

Search Results:		Coordinates:	Coordinates:		
P.O.#	G2670-62-02	Latitude:	33.155541 33° 9' 20" North		
Project:	North Iris	Longitude:	-117.09478 -117° 5' 41" West		
•		UTM Zone:	Zone 11 North		
		UTM X Meters:	491161.61		
		UTM Y Meters:	3668534.45		
		Elevation:	715.46' above sea level		
Maps Provid	ded:				

2012 1893 1996 1975 1968 1949 1948 1947 1901

#### Disclaimer - Copyright and Trademark Notice

This Report contains certain information obtained from a variety of public and other sources reasonably available to Environmental Data Resources, Inc. It cannot be concluded from this Report that coverage information for the target and surrounding properties does not exist from other sources. NO WARRANTY EXPRESSED OR IMPLIED, IS MADE WHATSOEVER IN CONNECTION WITH THIS REPORT. ENVIRONMENTAL DATA RESOURCES, INC. SPECIFICALLY DISCLAIMS THE MAKING OF ANY SUCH WARRANTIES, INCLUDING WITHOUT LIMITATION, MERCHANTABILITY OR FITNESS FOR A PARTICULAR USE OR PURPOSE. ALL RISK IS ASSUMED BY THE USER. IN NO EVENT SHALL ENVIRONMENTAL DATA RESOURCES, INC. BE LIABLE TO ANYONE, WHETHER ARISING OUT OF ERRORS OR OMISSIONS, NEGLIGENCE, ACCIDENT OR ANY OTHER CAUSE, FOR ANY LOSS OF DAMAGE, INCLUDING, WITHOUT LIMITATION, SPECIAL, INCIDENTAL, CONSEQUENTIAL, OR EXEMPLARY DAMAGES. ANY LIABILITY ON THE PART OF ENVIRONMENTAL DATA RESOURCES, INC. IS STRICTLY LIMITED TO A REFUND OF THE AMOUNT PAID FOR THIS REPORT. Purchaser accepts this Report "AS IS". Any analyses, estimates, ratings, environmental risk levels or risk codes provided in this Report are provided for illustrative purposes only, and are not intended to provide, nor should they be interpreted as providing any facts regarding, or prediction or forecast of, any environmental risk for any property. Only a Phase I Environmental Site Assessment performed by an environmental professional can provide information regarding the environmental risk for any property. Additionally, the information provided in this Report is not to be construed as legal advice.

Copyright 2021 by Environmental Data Resources, Inc. All rights reserved. Reproduction in any media or format, in whole or in part, of any report or map of Environmental Data Resources, Inc., or its affiliates, is prohibited without prior written permission.

EDR and its logos (including Sanborn and Sanborn Map) are trademarks of Environmental Data Resources, Inc. or its affiliates. All other trademarks used herein are the property of their respective owners.

# Topo Sheet Key

This EDR Topo Map Report is based upon the following USGS topographic map sheets.

#### 2012 Source Sheets



Valley Center 2012 7.5-minute, 24000

#### 1996 Source Sheets



Valley Center 1996 7.5-minute, 24000 Aerial Photo Revised 1996

#### 1975 Source Sheets



Valley Center 1975 7.5-minute, 24000 Aerial Photo Revised 1975

#### 1968 Source Sheets



Valley Center 1968 7.5-minute, 24000 Aerial Photo Revised 1967

# Topo Sheet Key

This EDR Topo Map Report is based upon the following USGS topographic map sheets.

#### 1949 Source Sheets



Valley Center 1949 7.5-minute, 24000 Aerial Photo Revised 1947

#### 1948 Source Sheets



Valley Center 1948 7.5-minute, 24000 Aerial Photo Revised 1947

#### 1947 Source Sheets



ESCONDIDO 1947 15-minute, 50000

#### 1901 Source Sheets



Escondido 1901 15-minute, 62500

# Topo Sheet Key

This EDR Topo Map Report is based upon the following USGS topographic map sheets.

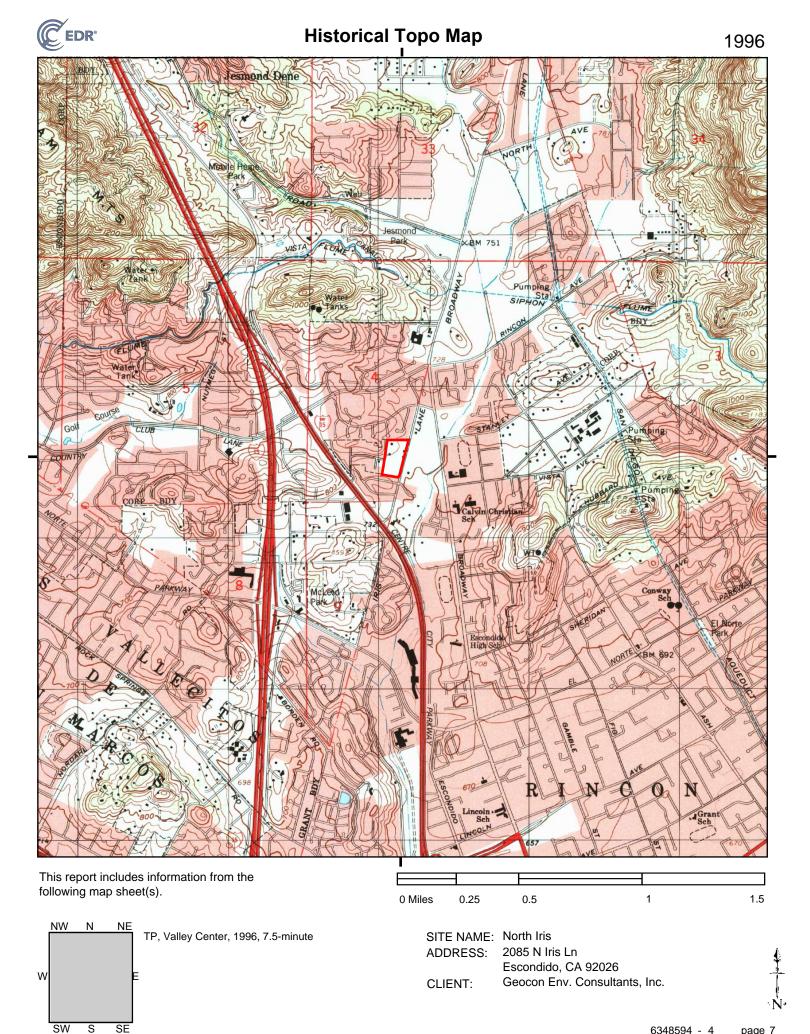
#### 1893 Source Sheets

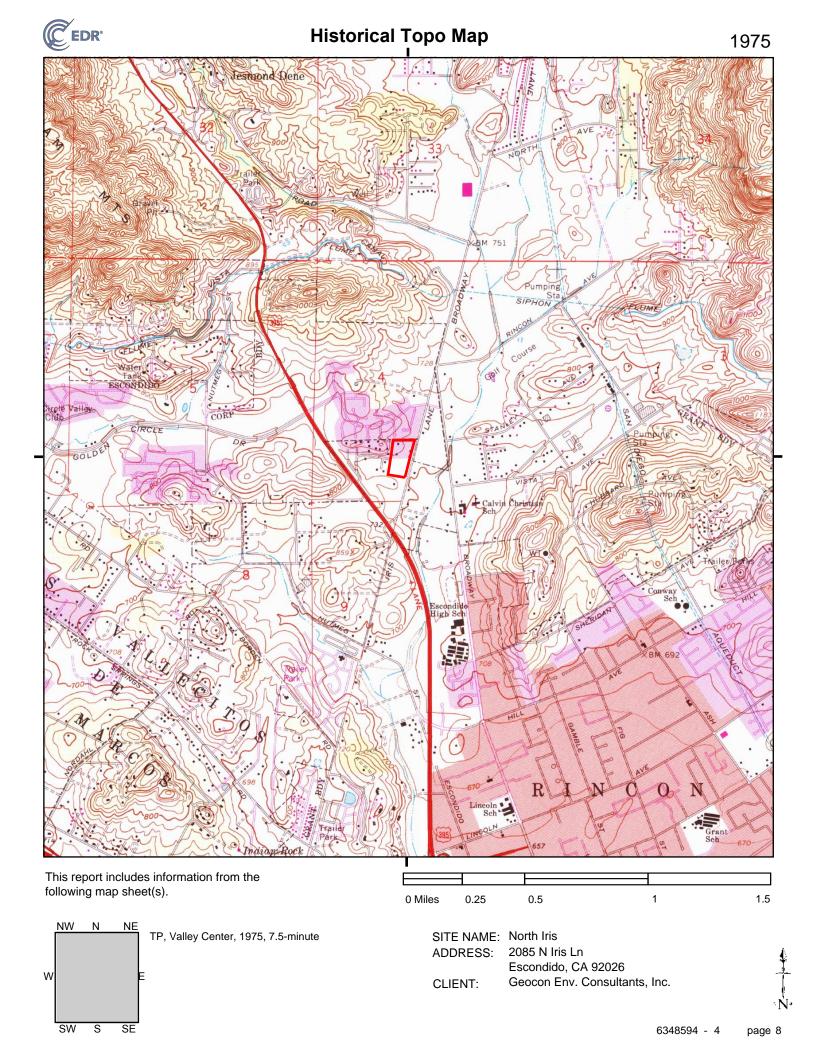


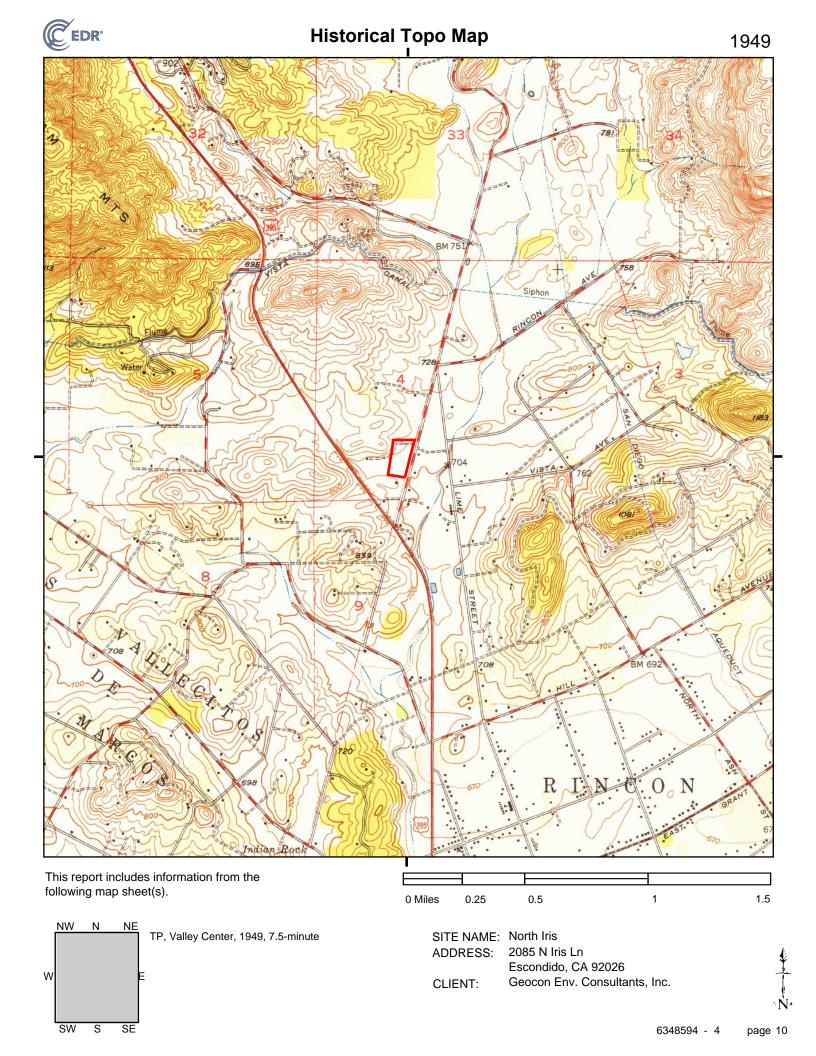
Escondido 1893 15-minute, 62500

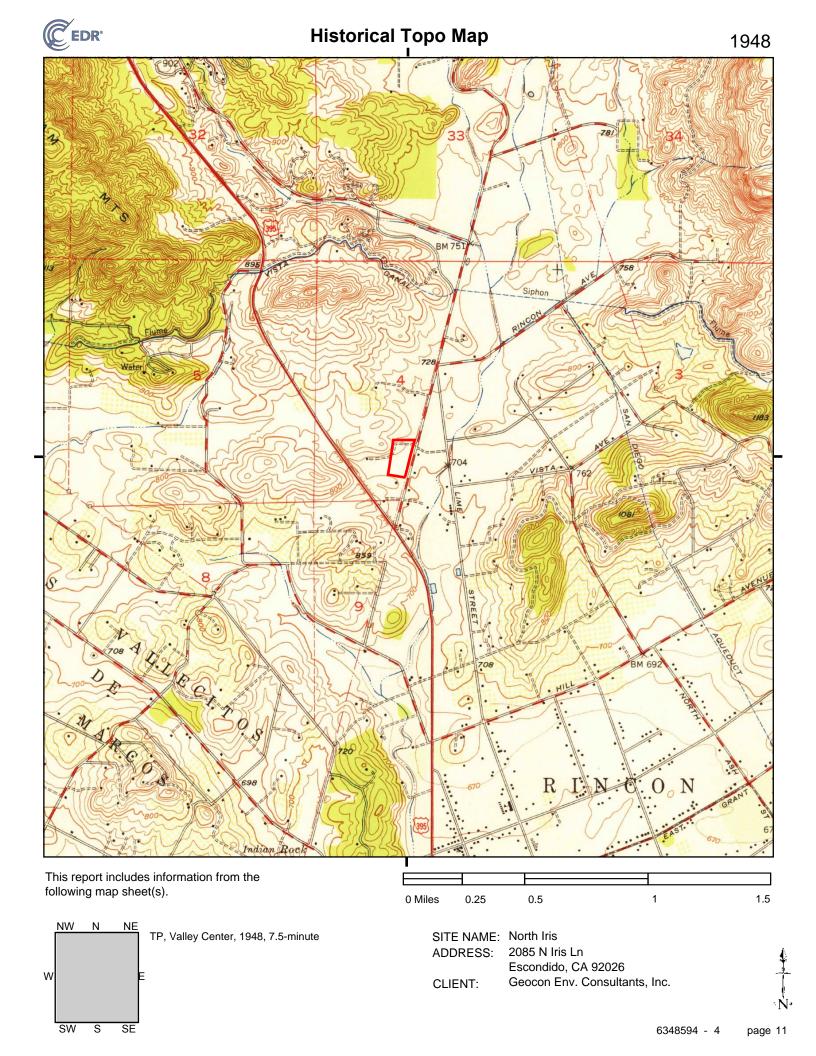
SW

S





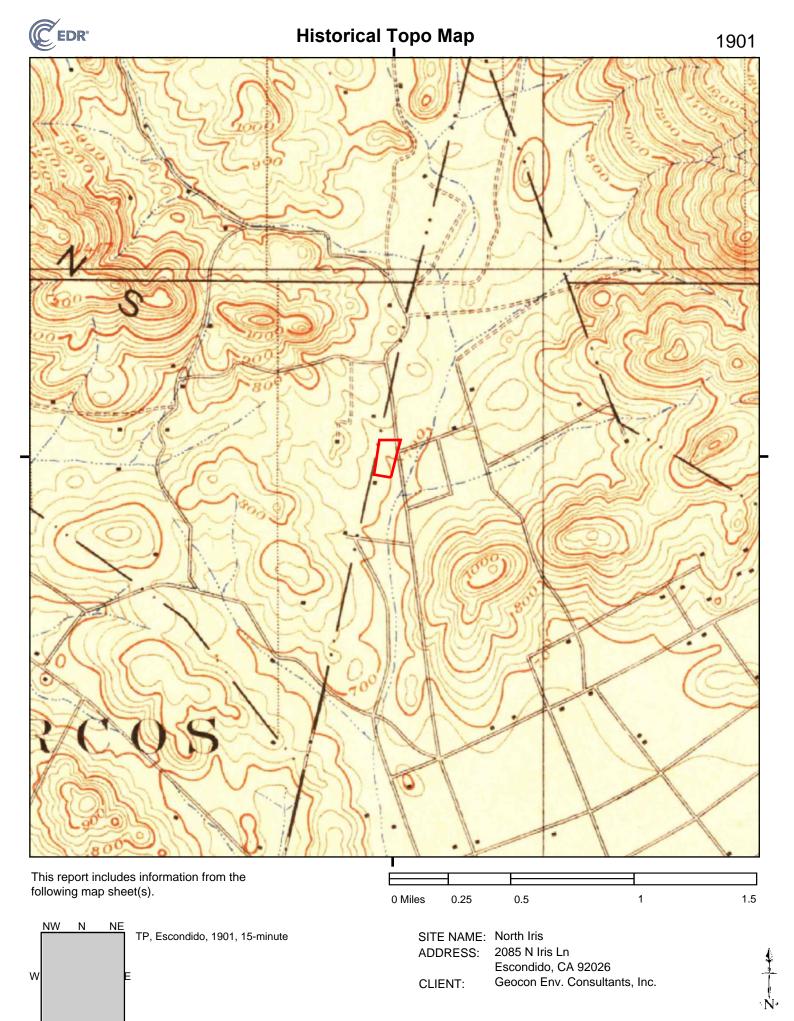


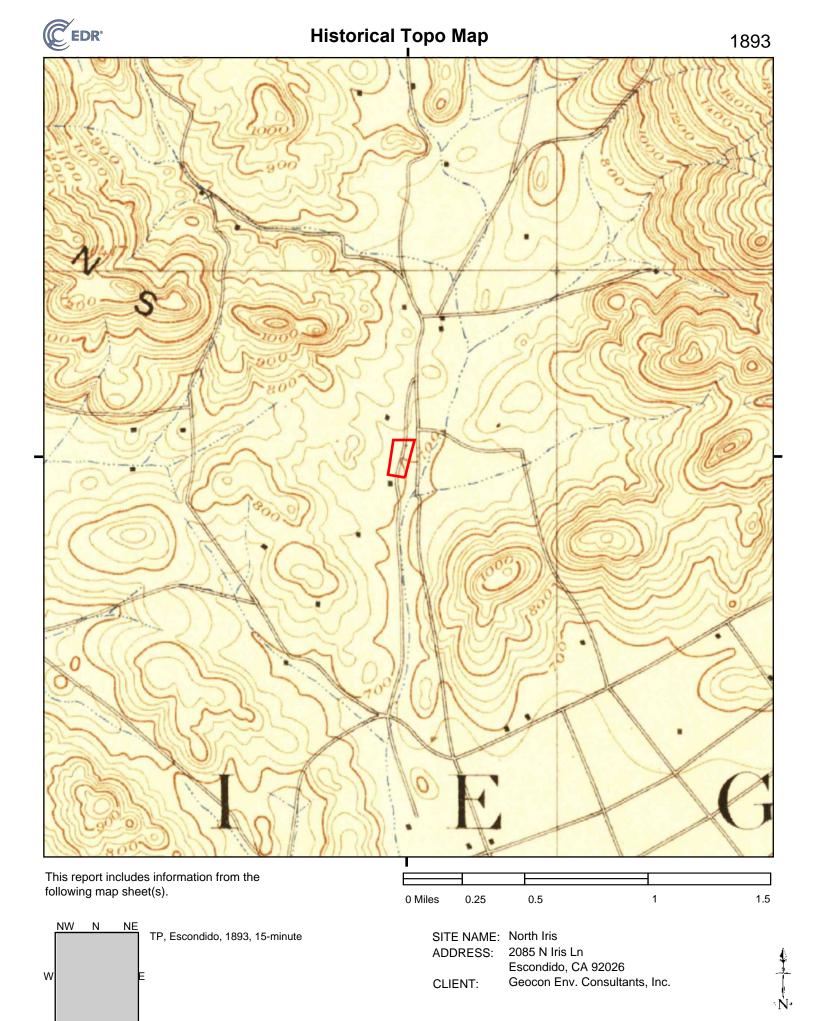


Escondido, CA 92026

CLIENT:

Geocon Env. Consultants, Inc.





# APPENDIX F

**North Iris** 

2085 N Iris Ln Escondido, CA 92026

Inquiry Number: 6348594.5 January 29, 2021

# **The EDR-City Directory Abstract**



#### **TABLE OF CONTENTS**

#### **SECTION**

**Executive Summary** 

**Findings** 

**City Directory Images** 

**Thank you for your business.**Please contact EDR at 1-800-352-0050 with any questions or comments.

#### **Disclaimer - Copyright and Trademark Notice**

This Report contains certain information obtained from a variety of public and other sources reasonably available to Environmental Data Resources, Inc. It cannot be concluded from this Report that coverage information for the target and surrounding properties does not exist from other sources. NO WARRANTY EXPRESSED OR IMPLIED, IS MADE WHATSOEVER IN CONNECTION WITH THIS REPORT. ENVIRONMENTAL DATA RESOURCES, INC. SPECIFICALLY DISCLAIMS THE MAKING OF ANY SUCH WARRANTIES, INCLUDING WITHOUT LIMITATION, MERCHANTABILITY OR FITNESS FOR A PARTICULAR USE OR PURPOSE. ALL RISK IS ASSUMED BY THE USER. IN NO EVENT SHALL ENVIRONMENTAL DATA RESOURCES, INC. BE LIABLE TO ANYONE, WHETHER ARISING OUT OF ERRORS OR OMISSIONS, NEGLIGENCE, ACCIDENT OR ANY OTHER CAUSE, FOR ANY LOSS OR DAMAGE, INCLUDING. WITHOUT LIMITATION, SPECIAL, INCIDENTAL, CONSEQUENTIAL, OR EXEMPLARY DAMAGES. ANY LIABILITY ON THE PART OF ENVIRONMENTAL DATA RESOURCES, INC. IS STRICTLY LIMITED TO A REFUND OF THE AMOUNT PAID FOR THIS REPORT. Purchaser accepts this Report "AS IS". Any analyses, estimates, ratings, environmental risk levels or risk codes provided in this Report are provided for illustrative purposes only, and are not intended to provide, nor should they be interpreted as providing any facts regarding, or prediction orforecast of, any environmental risk for any property. Only a Phase I Environmental Site Assessment performed by an environmental professional can provide information regarding the environmental risk for any property. Additionally, the information provided in this Report is not to be construed as legal advice.

Copyright 2020 by Environmental Data Resources, Inc. All rights reserved. Reproduction in any media or format, in whole or in part, of any report or map of Environmental Data Resources, Inc. or its affiliates is prohibited without prior written permission.

EDR and its logos (including Sanborn and Sanborn Map) are trademarks of Environmental Data Resources, Inc. or its affiliates. All other trademarks used herein are the property of their respective owners.

#### **EXECUTIVE SUMMARY**

#### **DESCRIPTION**

Environmental Data Resources, Inc.'s (EDR) City Directory Abstract is a screening tool designed to assist environmental professionals in evaluating potential liability on a target property resulting from past activities. EDR's City Directory Abstract includes a search and abstract of available city directory data. For each address, the directory lists the name of the corresponding occupant at five year intervals.

Business directories including city, cross reference and telephone directories were reviewed, if available, at approximately five year intervals for the years spanning 1903 through 2017. This report compiles information gathered in this review by geocoding the latitude and longitude of properties identified and gathering information about properties within 660 feet of the target property.

A summary of the information obtained is provided in the text of this report.

#### **RECORD SOURCES**

EDR's Digital Archive combines historical directory listings from sources such as Cole Information and Dun & Bradstreet. These standard sources of property information complement and enhance each other to provide a more comprehensive report.

EDR is licensed to reproduce certain City Directory works by the copyright holders of those works. The purchaser of this EDR City Directory Report may include it in report(s) delivered to a customer. Reproduction of City Directories without permission of the publisher or licensed vendor may be a violation of copyright.



#### **RESEARCH SUMMARY**

The following research sources were consulted in the preparation of this report. An "X" indicates where information was identified in the source and provided in this report.

<u>Year</u>	<u>Source</u>	<u>TP</u>	<u>Adjoining</u>	Text Abstract	Source Image
2017	Cole Information Services	-	Χ	X	-
2014	Cole Information Services	Χ	X	X	-
2009	Cole Information Services	Χ	X	X	-
2006	Haines Company, Inc.	-	X	X	X
	Haines Company, Inc.	Χ	X	X	X
2004	Cole Information Services	Χ	X	X	-
2000	Haines Company, Inc.	-	X	X	-
	Haines Company, Inc.	Χ	X	X	-
1999	Cole Information Services	Χ	X	X	-
1995	PACIFIC BELL WHITE PAGES	-	X	X	-
1994	Cole Information Services	Χ	X	X	-
1992	PACIFIC BELL WHITE PAGES	-	-	-	-

# **EXECUTIVE SUMMARY**

<u>Year</u>	Source	<u>TP</u>	<u>Adjoining</u>	Text Abstract	Source Image
1991	PACIFIC BELL WHITE PAGES	-	X	X	-
	PACIFIC BELL WHITE PAGES	Χ	X	X	-
1989	Pacific Bell	-	-	-	-
1985	PACIFIC BELL WHITE PAGES	-	X	X	-
	PACIFIC BELL WHITE PAGES	Χ	X	X	-
1984	R. L. Polk & Co.	-	-	-	-
1980	Pacific Telephone	-	X	X	-
	Pacific Telephone	Χ	X	X	-
1976	Luskey Blue Book	-	X	X	-
	Luskey Blue Book	Χ	X	X	-
1975	R. L. Polk Co.	-	-	-	-
1971	Community Directory Co.	-	X	X	-
1970	John M. Ducy	-	-	-	-
1966	R. L. Polk Co.	-	-	-	-
1965	Luskey Brothers Co., Inc.	-	-	-	-
1962	Community Directory Co.	-	-	-	-
1961	R. L. Polk & Co.	-	-	-	-
1960	The Pacific Telephone Telegraph Co.	-	-	-	-
1956	R. L. Polk & Co.	-	-	-	-
1955	R. L. Polk & Co.	-	-	-	-
1952	R. L. Polk & Co. of California	-	-	-	-
1950	The Pacific Telephone & Telegraph Co.	-	-	-	-
1948	San Diego Directory Co.	-	-	-	-
1945	San Diego Directory Co.	-	-	-	-
1943	San Diego Directory Co.	-	-	-	-
1940	San Diego Directory Co.	-	-	-	-
1938	San Diego Directory Co.	-	-	-	-
1933	San Diego Directory Co.	-	-	-	-
1927	San Diego Directory Co.	-	-	-	-
1921	San Diego Directory Co. Inc.	-	-	-	-
1907	San Diego Directory Co.	-	-	-	-
1903	San Diego Directory Co.	-	-	-	-

#### **RECORD SOURCES**

EDR's Digital Archive combines historical directory listings from sources such as Cole Information and Dun & Bradstreet. These standard sources of property information complement and enhance each other to provide a more comprehensive report.

EDR is licensed to reproduce certain City Directory works by the copyright holders of those works. The purchaser of this EDR City Directory Report may include it in report(s) delivered to a customer. Reproduction of City Directories without permission of the publisher or licensed vendor may be a violation of copyright.



#### TARGET PROPERTY INFORMATION

#### **ADDRESS**

2085 N Iris Ln

Escondido, CA 92026

#### **FINDINGS DETAIL**

Target Property research detail.

# <u>IRIS LN N</u>

#### 2085 IRIS LN N

<u>Year</u>	<u>Uses</u>	<u>Source</u>

2000 XXXX Haines Company, Inc.

#### N IRIS LN

#### 2085 N IRIS LN

<u>Year</u>	<u>Uses</u>	<u>Source</u>	
2014	JOHN PRICE	Cole Information Services	
2009	OCCUPANT UNKNOWN	Cole Information Services	
2006	XXXX	Haines Company, Inc.	Image pg. A1
2004	OCCUPANT UNKNOWN	Cole Information Services	
1999	OCCUPANT UNKNOWN	Cole Information Services	
1994	BEALS, JENNIE A	Cole Information Services	
1991	Beals J A	PACIFIC BELL WHITE PAGES	
	Beals S	PACIFIC BELL WHITE PAGES	
1985	BEALS J A	PACIFIC BELL WHITE PAGES	
1980	Beals J A	Pacific Telephone	
1976	Beals JA	Luskey Blue Book	
	Rockwood Warren	Luskey Blue Book	

#### **ADJOINING PROPERTY DETAIL**

The following Adjoining Property addresses were researched for this report. Detailed findings are provided for each address.

#### **BROADWAY N**

2077 BROADWAY N

<u>Year</u> <u>Uses</u> <u>Source</u>

1980 Porter Jack Pacific Telephone

2107 BROADWAY N

<u>Year</u> <u>Uses</u> <u>Source</u>

1980 Di Stefano Bros Pacific Telephone

**BROADWAY ST N** 

2088 BROADWAY ST N

<u>Year</u> <u>Uses</u> <u>Source</u>

2000 BRUEMMER Richard Haines Company, Inc.

2089 BROADWAY ST N

<u>Year</u> <u>Uses</u> <u>Source</u>

2000 EKBERG Helen Haines Company, Inc.

2097 BROADWAY ST N

<u>Year</u> <u>Uses</u> <u>Source</u>

2000 XXXX Haines Company, Inc.

2107 BROADWAY ST N

<u>Year</u> <u>Uses</u> <u>Source</u>

2000 XXXX Haines Company, Inc.

**COUNTRY PI LSC** 

2141 COUNTRY PILSC

<u>Year</u> <u>Uses</u> <u>Source</u>

1976 Widick Richard Luskey Blue Book

# **COUNTRY PL**

#### 2102 COUNTRY PL

<u>Year</u>	<u>Uses</u>	<u>Source</u>	
2017	JIMMIE OWENS	Cole Information Services	
2014	KRISTAN DYER	Cole Information Services	
2009	JEANNIE ALLEN	Cole Information Services	
2006	XXXX	Haines Company, Inc.	Image pg. A2
2004	JEANNIE ALLEN	Cole Information Services	
2000	ATCKISON Bruce	Haines Company, Inc.	
1999	JEANNIE ALLEN	Cole Information Services	
1991	Klingler Elmer W & Verla	PACIFIC BELL WHITE PAGES	
1985	STEPHENS G M	PACIFIC BELL WHITE PAGES	
1980	Stephens G M	Pacific Telephone	
1976	Kasdan Shelly Real Estate	Luskey Blue Book	
	Kasdan Shelley B	Luskey Blue Book	

#### 2104 COUNTRY PL

<u>Year</u>	<u>Uses</u>	Source	
2017	DANIELLE MCDONALD	Cole Information Services	
2014	RICHARD REVILLA	Cole Information Services	
2009	SEAN BOSTON	Cole Information Services	
2006	XXXX	Haines Company, Inc.	Image pg. A2
2004	OCCUPANT UNKNOWN	Cole Information Services	
2000	ANNELER Wasdyke	Haines Company, Inc.	
1999	SEAN BOSTON	Cole Information Services	

#### 2108 COUNTRY PL

<u>Year</u>	<u>Uses</u>	Source
2017	SHERYL RINGEL	Cole Information Services
2014	SHERYL RINGEL	Cole Information Services
2009	SHERYL RINGEL	Cole Information Services
2004	SHERYL RINGEL	Cole Information Services
1999	SHERYL RINGEL	Cole Information Services
1985	REISS DAN & DENISE	PACIFIC BELL WHITE PAGES

#### 2110 COUNTRY PL

<u>Year</u>	<u>Uses</u>	<u>Source</u>
2017	ROYCE RHEINHART	Cole Information Services
2014	ROYCE RHEINHART	Cole Information Services

<u>Year</u>	<u>Uses</u>	<u>Source</u>	
2009	OCCUPANT UNKNOWN	Cole Information Services	
2006	DEWINDT David	Haines Company, Inc.	Image pg. A2
2004	OCCUPANT UNKNOWN	Cole Information Services	
2000	DEWINDT David	Haines Company, Inc.	
	DEWINDT Diane	Haines Company, Inc.	
1999	OCCUPANT UNKNOWN	Cole Information Services	
1985	SMITH EDW R	PACIFIC BELL WHITE PAGES	
1980	Smith Edw R	Pacific Telephone	
1976	Smith Edward R	Luskey Blue Book	
2114 COL	JNTRY PL		
<u>Year</u>	<u>Uses</u>	Source	
2017	JENNIF YORK	Cole Information Services	
2014	OCCUPANT UNKNOWN	Cole Information Services	
2009	OCCUPANT UNKNOWN	Cole Information Services	
2006	SMITH Larry	Haines Company, Inc.	Image pg. A2
2004	LARRY SMITH	Cole Information Services	
2000	SMITH Larry	Haines Company, Inc.	
1999	OCCUPANT UNKNOWN	Cole Information Services	
1995	SMITH KIERSTEN	PACIFIC BELL WHITE PAGES	
1994	SMITH, LARRY	Cole Information Services	
1991	Smith Larry	PACIFIC BELL WHITE PAGES	
1985	SMITH LARRY	PACIFIC BELL WHITE PAGES	
1980	Nolen Larry & Karen	Pacific Telephone	
1976	Hirsch Georgia	Luskey Blue Book	
2116 COL	JNTRY PL		
<u>Year</u>	<u>Uses</u>	Source	
2017	GAUDENCIO DIEGO	Cole Information Services	
2014	OCCUPANT UNKNOWN	Cole Information Services	
2009	BRIAN GAMBERG	Cole Information Services	
	BPG ELECTRICAL CONSULTANTS	Cole Information Services	
2006	GAMBERG Brian	Haines Company, Inc.	Image pg. A2
2000	XXXX	Haines Company, Inc.	
1999	BRIAN GAMBERG	Cole Information Services	

Cole Information Services

Cole Information Services

PACIFIC BELL WHITE PAGES

PACIFIC BELL WHITE PAGES

OCCUPANT UNKNOWN

SIGURDSON, HAROLD

Sigurdson Harold & Patricia

Sigurdson James P .....

1994

1991

<u>Year</u>	<u>Uses</u>	<u>Source</u>	
1985	SIGURDSON HAROLD & PATRICIA	PACIFIC BELL WHITE PAGES	
1980	Madden Donn L	Pacific Telephone	
1976	Sands William H Jr	Luskey Blue Book	
2120 COL	JNTRY PL		
<u>Year</u>	<u>Uses</u>	Source	
2017	ROBERT ROSE	Cole Information Services	
2014	ROBERT ROSE	Cole Information Services	
2009	ROBERT ROSE	Cole Information Services	
2006	ROSE Susan	Haines Company, Inc.	Image pg. A2
2004	OCCUPANT UNKNOWN	Cole Information Services	
2000	KLOENNE Robt C	Haines Company, Inc.	
1999	ROBERT ROSE	Cole Information Services	
1995	KLOENNE ROBT C	PACIFIC BELL WHITE PAGES	
1994	KLOENNE, ROBERT C	Cole Information Services	
1991	Kloenne Robt C	PACIFIC BELL WHITE PAGES	
1980	Kloenne Robt C	Pacific Telephone	
1976	Shunk George F	Luskey Blue Book	
2121 COL	JNTRY PL		
<u>Year</u>	<u>Uses</u>	Source	
2017	DENNIS ENGSTROM	Cole Information Services	
2014	DENNIS ENGSTROM	Cole Information Services	
2009	DENNIS ENGSTROM	Cole Information Services	
2006	ENGSTROM Betsy	Haines Company, Inc.	Image pg. A2
2004	OCCUPANT UNKNOWN	Cole Information Services	
2000	ENGSTROM Dennis	Haines Company, Inc.	
1999	DENNIS ENGSTROM	Cole Information Services	
1991	i Harvey Clair	PACIFIC BELL WHITE PAGES	
1985	HARVEY CLAIR	PACIFIC BELL WHITE PAGES	
1980	Harvey Clair	Pacific Telephone	
1976	Harvey Clair	Luskey Blue Book	
2122 COL	JNTRY PL		
<u>Year</u>	<u>Uses</u>	Source	
2017	LISA UMLAUF	Cole Information Services	
2014	GRANT SINES	Cole Information Services	
2006	MONTES Jose	Haines Company, Inc.	Image pg. A2
2000	MERCURIO Richard	Haines Company, Inc.	

<u>Year</u>	<u>Uses</u>	<u>Source</u>	
1999	OCCUPANT UNKNOWN	Cole Information Services	
2125 CO	UNTRY PL		
<u>Year</u>	<u>Uses</u>	<u>Source</u>	
2017	ROBERT LEIERITZ	Cole Information Services	
2014	LANA TUNNELL	Cole Information Services	
2009	NORMAN WAELCHLI	Cole Information Services	
2006	KEENER Donna	Haines Company, Inc.	Image pg. A2
	KEENER James	Haines Company, Inc.	Image pg. A2
2004	JAMES KEENER	Cole Information Services	
2000	KEENER James L	Haines Company, Inc.	
	KEENER Donna I	Haines Company, Inc.	
1999	NORMAN WAELCHLI	Cole Information Services	
1985	BROWN JUNE S	PACIFIC BELL WHITE PAGES	
1980	Kivett Donna I	Pacific Telephone	
2126 CO	UNTRY PL		
<u>Year</u>	<u>Uses</u>	<u>Source</u>	
2017	CHARLOTTE NELSON	Cole Information Services	
2014	CHARLOTTE NELSON	Cole Information Services	
2009	CHARLOTTE NELSON	Cole Information Services	
2006	XXXX	Haines Company, Inc.	Image pg. A2
2004	CHARLOTTE NELSON	Cole Information Services	
2000	NELSON Charlotte	Haines Company, Inc.	
1999	OCCUPANT UNKNOWN	Cole Information Services	
	CHARLOTTE NELSON	Cole Information Services	
1985	NELSON SPENCER V	PACIFIC BELL WHITE PAGES	
1980	Nelson Spencer V	Pacific Telephone	
1976	Kossmani PA	Luskey Blue Book	
	Nelson Spencer V	Luskey Blue Book	
2128 CO	UNTRY PL		
<u>Year</u>	<u>Uses</u>	Source	
2017	RONALD ELLIOTT	Cole Information Services	
2014	RONALD ELLIOTT	Cole Information Services	
2009	RONALD ELLIOTT	Cole Information Services	
2006	ELLIOTT Ronald	Haines Company, Inc.	Image pg. A2
2004	RONALD ELLIOTT	Cole Information Services	
2000	ELLIOTT Ronald	Haines Company, Inc.	

<u>Year</u>	<u>Uses</u>	Source	
1999	RONALD ELLIOTT	Cole Information Services	
1991	Childs Craig & Joyce	PACIFIC BELL WHITE PAGES	
	Childs Clarence R	PACIFIC BELL WHITE PAGES	
	Childs Darren J	PACIFIC BELL WHITE PAGES	
1985	CHILDS CLARENCE R	PACIFIC BELL WHITE PAGES	
1980	Childs Clarence R	Pacific Telephone	
1976	Childs Clarence R	Luskey Blue Book	
2131 CO	UNTRY PL		
<u>Year</u>	<u>Uses</u>	<u>Source</u>	
2017	DIRK RITTINGHAUS	Cole Information Services	
2014	DIRK RITTINGHAUS	Cole Information Services	
2009	SAMAREH JAFARIEH	Cole Information Services	
2006	MARSHALL Thomas	Haines Company, Inc.	Image pg. A2
2004	TIMOTHY REILEY	Cole Information Services	
2000	POTTER Robert	Haines Company, Inc.	
1999	SAMAREH JAFARIEH	Cole Information Services	
	OCCUPANT UNKNOWN	Cole Information Services	
2132 CO	OUNTRY PL		
<u>Year</u>	<u>Uses</u>	Source	
2017	SCOTT KUNDINGER	Cole Information Services	
2014	SCOTT KUNDINGER	Cole Information Services	
2009	SCOTT KUNDINGER	Cole Information Services	
2006	KUNDINGER Scott	Haines Company, Inc.	Image pg. A2
2004	SALVATORE PETRONI	Cole Information Services	
2000	JONES Alan	Haines Company, Inc.	
1999	SCOTT KUNDINGER	Cole Information Services	
	OCCUPANT UNKNOWN	Cole Information Services	
1995	JONES MORGAN T	PACIFIC BELL WHITE PAGES	
1994	JONES, NORMAN F	Cole Information Services	
1991	Jones Norman F	PACIFIC BELL WHITE PAGES	
1985	JONES NORMAN F	PACIFIC BELL WHITE PAGES	
1980	Jones Norman F	Pacific Telephone	
1976	Jones Norman	Luskey Blue Book	
2134 CO	UNTRY PL		
<u>Year</u>	<u>Uses</u>	Source	
0047		0-1-1-1-1	

2017

DAVID PINSON

6348594-5 Page 8

Cole Information Services

<u>Year</u>	<u>Uses</u>	<u>Source</u>	
2014	DAVID PINSON	Cole Information Services	
2009	JOEL MALDONADO	Cole Information Services	
2006	MALDONADO Joel	Haines Company, Inc.	Image pg. A2
	GARCIA Jaime G	Haines Company, Inc.	Image pg. A2
2004	OCCUPANT UNKNOWN	Cole Information Services	
2000	BARRY David	Haines Company, Inc.	
1999	JOEL MALDONADO	Cole Information Services	
1985	MASTERS D	PACIFIC BELL WHITE PAGES	
1980	Hayes Cindy	Pacific Telephone	
	Hayes Ronald M	Pacific Telephone	

#### 2135 COUNTRY PL

<u>Year</u>	<u>Uses</u>	<u>Source</u>	
2017	SEAN COON	Cole Information Services	
2014	JANET COON	Cole Information Services	
2009	DARLENE COON	Cole Information Services	
2006	xxxx	Haines Company, Inc.	Image pg. A2
2004	DARLENE COON	Cole Information Services	
2000	XXXX	Haines Company, Inc.	
1999	OCCUPANT UNKNOWN	Cole Information Services	
	DARLENE COON	Cole Information Services	
1994	COON, KENNETH K	Cole Information Services	
1991	Coon Kenneth K	PACIFIC BELL WHITE PAGES	
1980	Coon Kenneth K	Pacific Telephone	

#### 2138 COUNTRY PL

<u>Year</u>	<u>Uses</u>	<u>Source</u>	
2017	ANDREW SERAFINI	Cole Information Services	
2014	OCCUPANT UNKNOWN	Cole Information Services	
2009	PHILIP DEFALCO	Cole Information Services	
2006	MCCUE Edward	Haines Company, Inc.	Image pg. A2
2004	PHILIP DEFALCO	Cole Information Services	
2000	MCCUE Edward	Haines Company, Inc.	
1999	PHILIP DEFALCO	Cole Information Services	
1995	MCCUE BROCK & WENDY	PACIFIC BELL WHITE PAGES	
1994	MCCUE, EDWARD	Cole Information Services	
1991	Mc Cue Edw	PACIFIC BELL WHITE PAGES	
	Mc Cue HDavey	PACIFIC BELL WHITE PAGES	
1985	BRACKEN GARY & JULIE	PACIFIC BELL WHITE PAGES	

<u>Year</u>	<u>Uses</u>	<u>Source</u>	
1980	Bracken Gary &Julie	Pacific Telephone	
1976	Paul RM	Luskey Blue Book	
2140 COL	JNTRY PL		
<u>Year</u>	<u>Uses</u>	<u>Source</u>	
2017	CARMEN PEREZ	Cole Information Services	
2014	ALICIA CURTIS	Cole Information Services	
2009	JAKE PARCHMAN	Cole Information Services	
2006	PALMER Michael	Haines Company, Inc.	Image pg. A2
2004	MICHAEL PALMER	Cole Information Services	
2000	RUSH Chris	Haines Company, Inc.	
1999	JAKE PARCHMAN	Cole Information Services	
1980	De Rosa J	Pacific Telephone	
1976	Shaw R	Luskey Blue Book	
2141 COL	JNTRY PL		
<u>Year</u>	<u>Uses</u>	<u>Source</u>	
2017	WILLIAM REA	Cole Information Services	
2014	WILLIAM REA	Cole Information Services	
2009	WILLIAM REA	Cole Information Services	
2006	REA William	Haines Company, Inc.	Image pg. A2
	ACADEME VIDEO PRODUCTIONS	Haines Company, Inc.	Image pg. A2
2004	OCCUPANT UNKNOWN	Cole Information Services	
	BLUE SKY MEDIA PRODUCTIONS	Cole Information Services	
	BLUE SKY MEDIA PRODUCTIONS	Cole Information Services	
	ACADEME VIDEO PRODUCTIONS	Cole Information Services	
2000	RAE William	Haines Company, Inc.	
1999	WILLIAM REA	Cole Information Services	
	OCCUPANT UNKNOWN	Cole Information Services	
1995	WOLFE AMIR	PACIFIC BELL WHITE PAGES	
1980	Shain Geo L	Pacific Telephone	
2143 COL	JNTRY PL		
<u>Year</u>	<u>Uses</u>	<u>Source</u>	
2017	ERIK RODRIGUEZ	Cole Information Services	
2014	ANDREA BOARDMAN	Cole Information Services	
2009	ANDREA BOARDMAN	Cole Information Services	
2006	BOARDMAN Andrea M	Haines Company, Inc.	Image pg. A2
2004	ANDREA BOARDMAN	Cole Information Services	

<u>Year</u>	<u>Uses</u>	<u>Source</u>	
2000	CUNNINGHAM Jerald	Haines Company, Inc.	
1999	OCCUPANT UNKNOWN	Cole Information Services	
	ANDREA BOARDMAN	Cole Information Services	
1980	Shafer S L	Pacific Telephone	
1976	Yett Robert A	Luskey Blue Book	
2144 CO	UNTRY PL		
<u>Year</u>	<u>Uses</u>	Source	
2014	OCCUPANT UNKNOWN	Cole Information Services	
2009	MICHAEL MCMULLEN	Cole Information Services	
2006	MCMULLEN Michael	Haines Company, Inc.	Image pg. A2
2000	UTTERBERGGU Gwen	Haines Company, Inc.	
1999	MICHAEL MCMULLEN	Cole Information Services	
1994	KILDARE, RUTH	Cole Information Services	
1991	Kildare RM	PACIFIC BELL WHITE PAGES	
	Kildare R F	PACIFIC BELL WHITE PAGES	
1985	MONROE JOHN R	PACIFIC BELL WHITE PAGES	
1980	Monroe John R	Pacific Telephone	
1976	Monroe John R	Luskey Blue Book	
2145 COI	UNTRY PL		
<u>Year</u>	Hoos	<u>Source</u>	
<u>r cur</u>	<u>Uses</u>	<u> 30urce</u>	
2017	ROBERT WALKER	Cole Information Services	
2017	ROBERT WALKER	Cole Information Services	
2017 2014	ROBERT WALKER ROBERT WALKER	Cole Information Services Cole Information Services	Image pg. A2
2017 2014 2009	ROBERT WALKER ROBERT WALKER ROBERT WALKER	Cole Information Services Cole Information Services Cole Information Services	Image pg. A2
2017 2014 2009 2006	ROBERT WALKER ROBERT WALKER ROBERT WALKER WALKER Robert	Cole Information Services Cole Information Services Cole Information Services Haines Company, Inc.	Image pg. A2
2017 2014 2009 2006 2004	ROBERT WALKER ROBERT WALKER ROBERT WALKER WALKER Robert ROBERT WALKER	Cole Information Services Cole Information Services Cole Information Services Haines Company, Inc. Cole Information Services	Image pg. A2
2017 2014 2009 2006 2004 2000	ROBERT WALKER ROBERT WALKER ROBERT WALKER WALKER Robert ROBERT WALKER WALKER Robert	Cole Information Services Cole Information Services Cole Information Services Haines Company, Inc. Cole Information Services Haines Company, Inc.	Image pg. A2
2017 2014 2009 2006 2004 2000 1999 1985	ROBERT WALKER ROBERT WALKER ROBERT WALKER WALKER Robert ROBERT WALKER WALKER Robert ROBERT WALKER	Cole Information Services Cole Information Services Cole Information Services Haines Company, Inc. Cole Information Services Haines Company, Inc. Cole Information Services	Image pg. A2
2017 2014 2009 2006 2004 2000 1999 1985	ROBERT WALKER ROBERT WALKER ROBERT WALKER WALKER Robert ROBERT WALKER WALKER Robert ROBERT WALKER STREET JEFFREY A	Cole Information Services Cole Information Services Cole Information Services Haines Company, Inc. Cole Information Services Haines Company, Inc. Cole Information Services	Image pg. A2
2017 2014 2009 2006 2004 2000 1999 1985	ROBERT WALKER ROBERT WALKER ROBERT WALKER WALKER Robert ROBERT WALKER WALKER Robert ROBERT WALKER STREET JEFFREY A	Cole Information Services Cole Information Services Cole Information Services Haines Company, Inc. Cole Information Services Haines Company, Inc. Cole Information Services PACIFIC BELL WHITE PAGES	Image pg. A2
2017 2014 2009 2006 2004 2000 1999 1985 2146 COL Year	ROBERT WALKER ROBERT WALKER ROBERT WALKER WALKER Robert ROBERT WALKER WALKER Robert ROBERT WALKER STREET JEFFREY A UNTRY PL Uses	Cole Information Services Cole Information Services Cole Information Services Haines Company, Inc. Cole Information Services Haines Company, Inc. Cole Information Services PACIFIC BELL WHITE PAGES	Image pg. A2
2017 2014 2009 2006 2004 2000 1999 1985 <b>2146 COI</b> <b>Year</b> 2017	ROBERT WALKER ROBERT WALKER ROBERT WALKER WALKER Robert ROBERT WALKER WALKER Robert ROBERT WALKER STREET JEFFREY A UNTRY PL USES EDWARD DECOURCEY	Cole Information Services Cole Information Services Cole Information Services Haines Company, Inc. Cole Information Services Haines Company, Inc. Cole Information Services PACIFIC BELL WHITE PAGES  Source Cole Information Services	Image pg. A2
2017 2014 2009 2006 2004 2000 1999 1985 <b>2146 COI</b> <b>Year</b> 2017 2014	ROBERT WALKER ROBERT WALKER ROBERT WALKER WALKER Robert ROBERT WALKER WALKER Robert ROBERT WALKER STREET JEFFREY A UNTRY PL USES EDWARD DECOURCEY EDWARD DECOURCEY	Cole Information Services Cole Information Services Cole Information Services Haines Company, Inc. Cole Information Services Haines Company, Inc. Cole Information Services PACIFIC BELL WHITE PAGES  Source Cole Information Services Cole Information Services	Image pg. A2
2017 2014 2009 2006 2004 2000 1999 1985 <b>2146 COI</b> <b>Year</b> 2017 2014 2009	ROBERT WALKER ROBERT WALKER ROBERT WALKER WALKER Robert ROBERT WALKER WALKER Robert ROBERT WALKER STREET JEFFREY A UNTRY PL USES EDWARD DECOURCEY EDWARD DECOURCEY	Cole Information Services Cole Information Services Cole Information Services Haines Company, Inc. Cole Information Services Haines Company, Inc. Cole Information Services PACIFIC BELL WHITE PAGES  Source Cole Information Services Cole Information Services Cole Information Services Cole Information Services	Image pg. A2

#### 2147 COUNTRY PL

<u>Year</u>	<u>Uses</u>	<u>Source</u>	
2017	M LEAP	Cole Information Services	
2014	M LEAP	Cole Information Services	
2006	LEAP M J	Haines Company, Inc.	Image pg. A2
2004	MARY LEAP	Cole Information Services	
2000	LEAP M J	Haines Company, Inc.	
1991	Leap M J	PACIFIC BELL WHITE PAGES	
1985	JACOBS M J	PACIFIC BELL WHITE PAGES	

#### 2150 COUNTRY PL

<u>Year</u>	<u>Uses</u>	<u>Source</u>	
2017	L LOCKWOOD	Cole Information Services	
2014	L LOCKWOOD	Cole Information Services	
2006	AZNEER Allan	Haines Company, Inc.	Image pg. A2
2004	TEMPLETON ENGINEERING INC	Cole Information Services	
2000	AZNEER Allan	Haines Company, Inc.	
1980	Quintrall Jas	Pacific Telephone	
1976	Quintrall James	Luskey Blue Book	

#### 2151 COUNTRY PL

<u>Year</u>	<u>Uses</u>	<u>Source</u>	
2017	HENRIK EK	Cole Information Services	
2014	CHUCK BRYANT	Cole Information Services	
2009	CHUCK BRYANT	Cole Information Services	
2006	BRYANT Chuck	Haines Company, Inc.	Image pg. A2
2004	CHUCK BRYANT	Cole Information Services	
2000	BRYANT Chuck	Haines Company, Inc.	
1999	CHUCK BRYANT	Cole Information Services	
1994	BRYANT, CHUCK	Cole Information Services	
1985	YAVANIAN KELLYA	PACIFIC BELL WHITE PAGES	
1980	Yavanian Douglas A	Pacific Telephone	
1976	Yavanian Douglas A	Luskey Blue Book	

#### 2152 COUNTRY PL

<u>Year</u>	<u>Uses</u>	<u>Source</u>	
2017	MICHAEL PARVIN	Cole Information Services	
2014	MICHAEL PARVIN	Cole Information Services	
2009	MICHAEL PARVIN	Cole Information Services	
2006	PARVIN Michael	Haines Company, Inc.	Image pg. A2

<u>Year</u>	<u>Uses</u>	Source	
2004	JAMES COOPER	Cole Information Services	
2000	COOPER Ethelyne J	Haines Company, Inc.	
1999	MICHAEL PARVIN	Cole Information Services	
1991	Roberts Mildred M	PACIFIC BELL WHITE PAGES	
1985	ROBERTS MILDRED M	PACIFIC BELL WHITE PAGES	
1980	Roberts Thos E & Mildred M	Pacific Telephone	
1976	Psinka William C	Luskey Blue Book	
2153 COU	NTRY PL		
<u>Year</u>	<u>Uses</u>	Source	
2017	KATHLEEN KRAUSE	Cole Information Services	
2014	KATHLEEN KRAUSE	Cole Information Services	
2009	KATHLEEN MCCORD	Cole Information Services	
2006	xxxx	Haines Company, Inc.	Image pg. A2
2000	MCCORD Kathleen	Haines Company, Inc.	
1999	KATHLEEN MCCORD	Cole Information Services	
	OCCUPANT UNKNOWN	Cole Information Services	
2156 COU	NTRY PL		
<u>Year</u>	<u>Uses</u>	Source	
<u><b>Year</b></u> 2017	<u>Uses</u> NEIL PAGE	Source Cole Information Services	
2017	NEIL PAGE	Cole Information Services	
2017 2014	NEIL PAGE OCCUPANT UNKNOWN	Cole Information Services Cole Information Services	Image pg. A2
2017 2014 2009	NEIL PAGE OCCUPANT UNKNOWN NEIL PAGE	Cole Information Services Cole Information Services Cole Information Services	Image pg. A2
2017 2014 2009 2006	NEIL PAGE OCCUPANT UNKNOWN NEIL PAGE PAGE Neil	Cole Information Services Cole Information Services Cole Information Services Haines Company, Inc.	Image pg. A2
2017 2014 2009 2006 2004	NEIL PAGE OCCUPANT UNKNOWN NEIL PAGE PAGE Neil NEIL PAGE	Cole Information Services Cole Information Services Cole Information Services Haines Company, Inc. Cole Information Services	Image pg. A2
2017 2014 2009 2006 2004 2000	NEIL PAGE OCCUPANT UNKNOWN NEIL PAGE PAGE Neil NEIL PAGE PAGE Neil	Cole Information Services Cole Information Services Cole Information Services Haines Company, Inc. Cole Information Services Haines Company, Inc.	Image pg. A2
2017 2014 2009 2006 2004 2000	NEIL PAGE OCCUPANT UNKNOWN NEIL PAGE PAGE Neil NEIL PAGE PAGE Neil NEIL PAGE	Cole Information Services Cole Information Services Cole Information Services Haines Company, Inc. Cole Information Services Haines Company, Inc. Cole Information Services	Image pg. A2
2017 2014 2009 2006 2004 2000 1999	NEIL PAGE OCCUPANT UNKNOWN NEIL PAGE PAGE Neil NEIL PAGE PAGE Neil NEIL PAGE OCCUPANT UNKNOWN	Cole Information Services Cole Information Services Cole Information Services Haines Company, Inc. Cole Information Services Haines Company, Inc. Cole Information Services Cole Information Services PACIFIC BELL WHITE PAGES Cole Information Services	Image pg. A2
2017 2014 2009 2006 2004 2000 1999	NEIL PAGE OCCUPANT UNKNOWN NEIL PAGE PAGE Neil NEIL PAGE PAGE Neil NEIL PAGE OCCUPANT UNKNOWN RUSSELL JAMES CATTY	Cole Information Services Cole Information Services Cole Information Services Haines Company, Inc. Cole Information Services Haines Company, Inc. Cole Information Services Cole Information Services PACIFIC BELL WHITE PAGES	Image pg. A2
2017 2014 2009 2006 2004 2000 1999 1995 1994 1991 1985	NEIL PAGE OCCUPANT UNKNOWN NEIL PAGE PAGE Neil NEIL PAGE PAGE Neil NEIL PAGE OCCUPANT UNKNOWN RUSSELL JAMES CATTY RUSSELL, JESSIE	Cole Information Services Cole Information Services Cole Information Services Haines Company, Inc. Cole Information Services Haines Company, Inc. Cole Information Services Cole Information Services PACIFIC BELL WHITE PAGES Cole Information Services	Image pg. A2
2017 2014 2009 2006 2004 2000 1999 1995 1994 1991	NEIL PAGE OCCUPANT UNKNOWN NEIL PAGE PAGE Neil NEIL PAGE PAGE Neil NEIL PAGE OCCUPANT UNKNOWN RUSSELL JAMES CATTY RUSSELL, JESSIE Russell Jessie	Cole Information Services Cole Information Services Cole Information Services Haines Company, Inc. Cole Information Services Haines Company, Inc. Cole Information Services Cole Information Services PACIFIC BELL WHITE PAGES Cole Information Services PACIFIC BELL WHITE PAGES	Image pg. A2
2017 2014 2009 2006 2004 2000 1999 1995 1994 1991 1985	NEIL PAGE OCCUPANT UNKNOWN NEIL PAGE PAGE Neil NEIL PAGE PAGE Neil NEIL PAGE OCCUPANT UNKNOWN RUSSELL JAMES CATTY RUSSELL, JESSIE Russell Jessie RUSSELL JESSIE Russell Jessie G	Cole Information Services Cole Information Services Cole Information Services Haines Company, Inc. Cole Information Services Haines Company, Inc. Cole Information Services Cole Information Services PACIFIC BELL WHITE PAGES PACIFIC BELL WHITE PAGES PACIFIC BELL WHITE PAGES	Image pg. A2
2017 2014 2009 2006 2004 2000 1999 1995 1994 1991 1985 1976	NEIL PAGE OCCUPANT UNKNOWN NEIL PAGE PAGE Neil NEIL PAGE PAGE Neil NEIL PAGE OCCUPANT UNKNOWN RUSSELL JAMES CATTY RUSSELL, JESSIE Russell Jessie RUSSELL JESSIE Russell Jessie G	Cole Information Services Cole Information Services Cole Information Services Haines Company, Inc. Cole Information Services Haines Company, Inc. Cole Information Services Cole Information Services PACIFIC BELL WHITE PAGES PACIFIC BELL WHITE PAGES PACIFIC BELL WHITE PAGES	Image pg. A2
2017 2014 2009 2006 2004 2000 1999 1995 1994 1991 1985 1976 2157 COU	NEIL PAGE OCCUPANT UNKNOWN NEIL PAGE PAGE Neil NEIL PAGE PAGE Neil NEIL PAGE OCCUPANT UNKNOWN RUSSELL JAMES CATTY RUSSELL, JESSIE Russell Jessie RUSSELL JESSIE Russell Jessie G	Cole Information Services Cole Information Services Cole Information Services Haines Company, Inc. Cole Information Services Haines Company, Inc. Cole Information Services Cole Information Services PACIFIC BELL WHITE PAGES Cole Information Services PACIFIC BELL WHITE PAGES PACIFIC BELL WHITE PAGES Luskey Blue Book	Image pg. A2
2017 2014 2009 2006 2004 2000 1999  1995 1994 1991 1985 1976 2157 COU Year	NEIL PAGE OCCUPANT UNKNOWN NEIL PAGE PAGE Neil NEIL PAGE PAGE Neil NEIL PAGE OCCUPANT UNKNOWN RUSSELL JAMES CATTY RUSSELL, JESSIE RUSSELL JESSIE RUSSELL JESSIE RUSSELL JESSIE RUSSELL JESSIE RUSSELL JESSIE	Cole Information Services Cole Information Services Cole Information Services Haines Company, Inc. Cole Information Services Haines Company, Inc. Cole Information Services Cole Information Services PACIFIC BELL WHITE PAGES Cole Information Services PACIFIC BELL WHITE PAGES PACIFIC BELL WHITE PAGES Luskey Blue Book	Image pg. A2

<u>Year</u>	<u>Uses</u>	Source	
2004	CHARLOTTE NELSON	Cole Information Services	
2000	GONZALEZ Hector	Haines Company, Inc.	
1999	KAREN GARCIA	Cole Information Services	
1994	GIBSON, KAY D	Cole Information Services	
1985	GIBSON K D	PACIFIC BELL WHITE PAGES	
1980	Gibson K D	Pacific Telephone	
2158 COU	NTRY PL		
<u>Year</u>	<u>Uses</u>	Source	
2017	SHELLA CORREA	Cole Information Services	
2014	MARIA SALAZAR	Cole Information Services	
2009	JOEL HOOLIHAN	Cole Information Services	
2006	HOOLIHAN Joel	Haines Company, Inc.	Image pg. A2
2004	JOEL HOOLIHAN	Cole Information Services	
2000	XXXX	Haines Company, Inc.	
1999	JOEL HOOLIHAN	Cole Information Services	
1991	Borer Arthur R	PACIFIC BELL WHITE PAGES	
1985	BORER ARTHUR R	PACIFIC BELL WHITE PAGES	
1980	Borer Arthur R	Pacific Telephone	
2159 COU	NTRY PL		
2159 COU <u>Year</u>	NTRY PL <u>Uses</u>	<u>Source</u>	
		Source Cole Information Services	
<u>Year</u>	<u>Uses</u>		
<b>Year</b> 2017	<u>Uses</u> ALEXANDER RODRIGUEZ	Cole Information Services	
<u>Year</u> 2017 2014	Uses ALEXANDER RODRIGUEZ ALEXANDER RODRIGUEZ	Cole Information Services Cole Information Services	Image pg. A2
<b>Year</b> 2017 2014 2009	Uses ALEXANDER RODRIGUEZ ALEXANDER RODRIGUEZ ALEXANDER RODRIGUEZ	Cole Information Services Cole Information Services Cole Information Services	Image pg. A2
<b>Year</b> 2017 2014 2009 2006	Uses  ALEXANDER RODRIGUEZ  ALEXANDER RODRIGUEZ  ALEXANDER RODRIGUEZ  XXXX	Cole Information Services Cole Information Services Cole Information Services Haines Company, Inc.	Image pg. A2
Year 2017 2014 2009 2006 2004	Uses  ALEXANDER RODRIGUEZ  ALEXANDER RODRIGUEZ  ALEXANDER RODRIGUEZ  XXXX  FLORENCE SPANKOVICH	Cole Information Services Cole Information Services Cole Information Services Haines Company, Inc. Cole Information Services	Image pg. A2
Year 2017 2014 2009 2006 2004 2000	Uses  ALEXANDER RODRIGUEZ  ALEXANDER RODRIGUEZ  ALEXANDER RODRIGUEZ  XXXX  FLORENCE SPANKOVICH  SPANKOVICH F	Cole Information Services Cole Information Services Cole Information Services Haines Company, Inc. Cole Information Services Haines Company, Inc.	Image pg. A2
Year 2017 2014 2009 2006 2004 2000	Uses  ALEXANDER RODRIGUEZ  ALEXANDER RODRIGUEZ  ALEXANDER RODRIGUEZ  XXXX  FLORENCE SPANKOVICH  SPANKOVICH F  OCCUPANT UNKNOWN	Cole Information Services Cole Information Services Cole Information Services Haines Company, Inc. Cole Information Services Haines Company, Inc. Cole Information Services	Image pg. A2
Year 2017 2014 2009 2006 2004 2000 1999	Uses  ALEXANDER RODRIGUEZ  ALEXANDER RODRIGUEZ  ALEXANDER RODRIGUEZ  XXXX  FLORENCE SPANKOVICH  SPANKOVICH F  OCCUPANT UNKNOWN  ALEXANDER RODRIGUEZ	Cole Information Services Cole Information Services Cole Information Services Haines Company, Inc. Cole Information Services Haines Company, Inc. Cole Information Services Cole Information Services	Image pg. A2
Year 2017 2014 2009 2006 2004 2000 1999	ALEXANDER RODRIGUEZ ALEXANDER RODRIGUEZ ALEXANDER RODRIGUEZ XXXX FLORENCE SPANKOVICH SPANKOVICH F OCCUPANT UNKNOWN ALEXANDER RODRIGUEZ SPANKOVICH, F Spankovich Florence	Cole Information Services Cole Information Services Cole Information Services Haines Company, Inc. Cole Information Services Haines Company, Inc. Cole Information Services Cole Information Services Cole Information Services	Image pg. A2
Year 2017 2014 2009 2006 2004 2000 1999 1994 1980	ALEXANDER RODRIGUEZ ALEXANDER RODRIGUEZ ALEXANDER RODRIGUEZ XXXX FLORENCE SPANKOVICH SPANKOVICH F OCCUPANT UNKNOWN ALEXANDER RODRIGUEZ SPANKOVICH, F Spankovich Florence	Cole Information Services Cole Information Services Cole Information Services Haines Company, Inc. Cole Information Services Haines Company, Inc. Cole Information Services Cole Information Services Cole Information Services	Image pg. A2
Year 2017 2014 2009 2006 2004 2000 1999 1994 1980 2162 COU	ALEXANDER RODRIGUEZ ALEXANDER RODRIGUEZ ALEXANDER RODRIGUEZ XXXX FLORENCE SPANKOVICH SPANKOVICH F OCCUPANT UNKNOWN ALEXANDER RODRIGUEZ SPANKOVICH, F Spankovich Florence	Cole Information Services Cole Information Services Cole Information Services Haines Company, Inc. Cole Information Services Haines Company, Inc. Cole Information Services Cole Information Services Cole Information Services Pacific Telephone	Image pg. A2
Year 2017 2014 2009 2006 2004 2000 1999 1994 1980 2162 COU Year	ALEXANDER RODRIGUEZ ALEXANDER RODRIGUEZ ALEXANDER RODRIGUEZ XXXX FLORENCE SPANKOVICH SPANKOVICH F OCCUPANT UNKNOWN ALEXANDER RODRIGUEZ SPANKOVICH, F Spankovich Florence NTRY PL Uses	Cole Information Services Cole Information Services Cole Information Services Haines Company, Inc. Cole Information Services Haines Company, Inc. Cole Information Services Cole Information Services Cole Information Services Pacific Telephone	Image pg. A2
Year 2017 2014 2009 2006 2004 2000 1999  1994 1980  2162 COU Year 2017	ALEXANDER RODRIGUEZ ALEXANDER RODRIGUEZ ALEXANDER RODRIGUEZ XXXX FLORENCE SPANKOVICH SPANKOVICH F OCCUPANT UNKNOWN ALEXANDER RODRIGUEZ SPANKOVICH, F Spankovich Florence NTRY PL Uses TANYA LOPEZ	Cole Information Services Cole Information Services Cole Information Services Haines Company, Inc. Cole Information Services Haines Company, Inc. Cole Information Services Cole Information Services Cole Information Services Pacific Telephone  Source Cole Information Services	Image pg. A2

<u>Year</u>	<u>Uses</u>	<u>Source</u>
2004	MIRYAM DELAROSA	Cole Information Services
2000	EVANS Eric R	Haines Company, Inc.
1999	ALEJANDRO LOPEZ	Cole Information Services
1995	SNYDER HOWARD	PACIFIC BELL WHITE PAGES
1991	Snyder Dave	PACIFIC BELL WHITE PAGES
	Snyder Darren & Denise	PACIFIC BELL WHITE PAGES
	Snyder Danica	PACIFIC BELL WHITE PAGES
	Snyder DA	PACIFIC BELL WHITE PAGES
1985	SNYDER D A	PACIFIC BELL WHITE PAGES
1980	Snyder D A	Pacific Telephone
1976	Snyder DA	Luskey Blue Book

#### 2164 COUNTRY PL

<u>Year</u>	<u>Uses</u>	<u>Source</u>	
2017	DIANE DUNLAVEY	Cole Information Services	
2014	DIANE DUNLAVEY	Cole Information Services	
2009	DAVE DUNLAVEY	Cole Information Services	
2006	DUNLAVEY D L	Haines Company, Inc.	Image pg. A2
2004	DAVE DUNLAVEY	Cole Information Services	
2000	DUNLAVEY D L	Haines Company, Inc.	
1999	DAVE DUNLAVEY	Cole Information Services	
1995	DUNLAVEY DL	PACIFIC BELL WHITE PAGES	
1994	DUNLAVEY, DIANE L	Cole Information Services	
1991	Dunlavey D L	PACIFIC BELL WHITE PAGES	
1985	DUNLAVEY D L	PACIFIC BELL WHITE PAGES	
1976	Bunker Hal	Luskey Blue Book	

# 2168 COUNTRY PL

<u>Year</u>	<u>Uses</u>	Source	
2017	CHARLES CLEVELAND	Cole Information Services	
2014	OCCUPANT UNKNOWN	Cole Information Services	
2009	MICHELE BROWN	Cole Information Services	
2006	BROWN Michele	Haines Company, Inc.	Image pg. A2
2004	OCCUPANT UNKNOWN	Cole Information Services	
2000	HAMNER James	Haines Company, Inc.	
1999	MICHELE BROWN	Cole Information Services	
1980	Zelssler Douglas C	Pacific Telephone	
	Servpro Of Escondido	Pacific Telephone	

#### 2170 COUNTRY PL

<u>Year</u>	<u>Uses</u>	Source	
2017	CATHERINE DAY	Cole Information Services	
2014	CATHERINE DAY	Cole Information Services	
2009	CATHERINE DAY	Cole Information Services	
2006	DAY Catherine	Haines Company, Inc.	Image pg. A2
2004	CATHERINE DAY	Cole Information Services	
	SANTAS COALS	Cole Information Services	
2000	DAY Catherine	Haines Company, Inc.	
1999	CATHERINE DAY	Cole Information Services	

#### <u>IRIS LN N</u>

#### 2039 IRIS LN N

<u>Year</u>	<u>Uses</u>	<u>Source</u>
2000	SWANSON Jas G	Haines Company, Inc.

#### 2047 IRIS LN N

<u>Year</u>	<u>Uses</u>	<u>Source</u>
2000	xxxx	Haines Company, Inc.

#### 2089 IRIS LN N

<u>Year</u>	<u>Uses</u>	<u>Source</u>
2000	PRICE Richard	Haines Company, Inc.
	PRICE Shirley	Haines Company, Inc.

#### **IRIS WAY**

#### 100 IRIS WAY

<u>Year</u>	<u>Uses</u>	<u>Source</u>
1991	Scritsmier Al & Florence I	PACIFIC BELL WHITE PAGES

#### **N BROADWAY**

#### 2074 N BROADWAY

<u>Year</u>	<u>Uses</u>	<u>Source</u>
1999	OCCUPANT UNKNOWN	Cole Information Services
2077 N B	ROADWAY	

<u>Year</u>	<u>Uses</u>	<u>Source</u>
1991	Paulle Michael C	PACIFIC BELL WHITE PAGES
	Paulin B A	PACIFIC BELL WHITE PAGES

#### 2085 N BROADWAY

<u>Year</u> <u>Uses</u> <u>Source</u>

1976 Light John Luskey Blue Book

2098 N BROADWAY

<u>Year</u> <u>Uses</u> <u>Source</u>

1976 Harris BB Luskey Blue Book

2107 N BROADWAY

<u>Year</u> <u>Uses</u> <u>Source</u>

1976 DiStefano Brothers Luskey Blue Book

1971 Di Stefano Bros h Community Directory Co.

2125 N BROADWAY

<u>Year</u> <u>Uses</u> <u>Source</u>

1991 Duarte Antonio PACIFIC BELL WHITE PAGES

**N BROADWAY ST** 

2088 N BROADWAY ST

<u>Year</u> <u>Uses</u> <u>Source</u>

2006 BRUEMMER Richard Haines Company, Inc. Image pg. A3

2089 N BROADWAY ST

<u>Year</u> <u>Uses</u> <u>Source</u>

2006 SOLIS Pablo Haines Company, Inc. Image pg. A3

N IRIS LN

187 N IRIS LN

<u>Year</u> <u>Uses</u> <u>Source</u>

1976 Ooley Robert Luskey Blue Book

2039 N IRIS LN

<u>Uses</u> **Source** <u>Year</u> 2017 FRANCES SWANSON Cole Information Services 2014 Cole Information Services FRANCES SWANSON 2009 Cole Information Services FRANCES SWANSON 2006 **SWANSON Jim** Haines Company, Inc. Image pg. A1 2004 JAMES SWANSON Cole Information Services Cole Information Services 1999 FRANCES SWANSON 1995 PACIFIC BELL WHITE PAGES SWANSON DONALD P

<u>Year</u>	<u>Uses</u>	Source
1994	SWANSON, JAMES G	Cole Information Services
1991	Swanson John	PACIFIC BELL WHITE PAGES
	Swanson Joel R	PACIFIC BELL WHITE PAGES
	Swanson Jas G	PACIFIC BELL WHITE PAGES
1985	SWANSON JAS G	PACIFIC BELL WHITE PAGES
1980	Swanson Jas G	Pacific Telephone
2047 N IRI	SLN	
<u>Year</u>	<u>Uses</u>	Source
2017	ROBERT WALKER	Cole Information Services
2014	ROBERT WALKER	Cole Information Services
2009	ROBERT WALKER	Cole Information Services
2006	xxxx	Haines Company, Inc. Image pg. A1
2004	DEBRA WALKER	Cole Information Services
1999	OCCUPANT UNKNOWN	Cole Information Services
	ROBERT WALKER	Cole Information Services
1991	Zickefoose Frances Mrs	PACIFIC BELL WHITE PAGES
2089 N IRI	SLN	
<u>Year</u>	<u>Uses</u>	Source
2017	RICHARD PRICE	Cole Information Services
2014	OCCUPANT UNKNOWN	Cole Information Services
2009	JOHN PRICE	Cole Information Services
2006	PRICE Richard	Haines Company, Inc. Image pg. A1
2004	OCCUPANT UNKNOWN	Cole Information Services
1999	JOHN PRICE	Cole Information Services
1995	PRISCILLA	PACIFIC BELL WHITE PAGES
1991	Price Richard & Shirley	PACIFIC BELL WHITE PAGES
1985	PRICE RICHARD & SHIRLEY	PACIFIC BELL WHITE PAGES
2110 N IRI	S LN	
<u>Year</u>	<u>Uses</u>	Source
2017	ELLEN LAWLER	Cole Information Services
2014	ELLEN LAWLER	Cole Information Services
2009	ELIZABETH CHARLERIE	Cole Information Services
2004	ELIZABETH CHARLERIE	Cole Information Services
1999	ELIZABETH CHARLERIE	Cole Information Services
1994	LLIZABLITTOTIANLLINIL	Colo illicinidadii Colvidoo

#### 2114 N IRIS LN

<u>Year</u>	<u>Uses</u>	<u>Source</u>
1999	OCCUPANT UNKNOWN	Cole Information Services

### 2120 N IRIS LN

<u>Year</u>	<u>Uses</u>	<u>Source</u>
2017	MAURICE MILLER	Cole Information Services
2014	OCCUPANT UNKNOWN	Cole Information Services
2009	MAURICE MILLER	Cole Information Services
2004	PEDRO YANEZ	Cole Information Services
	A PASSION FOR GARDENING	Cole Information Services
1999	MAURICE MILLER	Cole Information Services
1994	SMITH, HUBERT E	Cole Information Services

## **ROBIN HILL LN**

### 401 ROBIN HILL LN

<u>Year</u>	<u>Uses</u>	Source	
2017	ESTEBAN ZACARIAS	Cole Information Services	
2014	CARL MURRAY	Cole Information Services	
2009	CARL MURRAY	Cole Information Services	
2006	MURRAY Carl B	Haines Company, Inc.	Image pg. A4
2004	CARL MURRAY	Cole Information Services	
1999	CARL MURRAY	Cole Information Services	
1991	Thompson Robert W	PACIFIC BELL WHITE PAGES	
	Reynolds David	PACIFIC BELL WHITE PAGES	
	Reynolds Daniel	PACIFIC BELL WHITE PAGES	
	Reynolds Daniel G	PACIFIC BELL WHITE PAGES	

### 402 ROBIN HILL LN

<u>Year</u>	<u>Uses</u>	<u>Source</u>	
2017	DENNIS WOODS	Cole Information Services	
2014	DENNIS WOODS	Cole Information Services	
2009	OCCUPANT UNKNOWN	Cole Information Services	
2006	WOODS Gayle	Haines Company, Inc.	Image pg. A4
2004	OCCUPANT UNKNOWN	Cole Information Services	
1999	OCCUPANT UNKNOWN	Cole Information Services	

### 410 ROBIN HILL LN

<u>Year</u>	<u>Uses</u>	<u>Source</u>
2017	ROSA VALDIVIA	Cole Information Services

<u>Year</u>	<u>Uses</u>	Source	
2014	ROSA BALDIVIA	Cole Information Services	
2009	OCCUPANT UNKNOWN	Cole Information Services	
2006	KRULEVICH George	Haines Company, Inc.	Image pg. A4
2004	STEVE LARRABEE	Cole Information Services	
1999	OCCUPANT UNKNOWN	Cole Information Services	
1985	HOPKINS A E	PACIFIC BELL WHITE PAGES	
414 ROBI	N HILL LN		
<u>Year</u>	<u>Uses</u>	Source	
2017	ALLEN SCHERTZER	Cole Information Services	
2014	ALLEN SCHERTZER	Cole Information Services	
2009	ALLEN SCHERTZER	Cole Information Services	
2006	PONCE Rogelio	Haines Company, Inc.	Image pg. A4
	SOLER Lourdes	Haines Company, Inc.	Image pg. A4
2004	RAUL PONCE	Cole Information Services	
1999	ALLEN SCHERTZER	Cole Information Services	
	OCCUPANT UNKNOWN	Cole Information Services	
1995	HICKMAN BB	PACIFIC BELL WHITE PAGES	
1994	HICKMAN, GEORGE	Cole Information Services	
1991	Yost Harry W	PACIFIC BELL WHITE PAGES	
1985	YOST HARRY W	PACIFIC BELL WHITE PAGES	
1985 <b>430 ROBI</b>		PACIFIC BELL WHITE PAGES	
		PACIFIC BELL WHITE PAGES  Source	
430 ROBI	N HILL LN		
430 ROBI <u>Year</u>	N HILL LN <u>Uses</u>	<u>Source</u>	
<b>430 ROB</b> II <b>Year</b> 2017	N HILL LN <u>Uses</u> ROBERT OOLEY	Source Cole Information Services	
<b>Year</b> 2017 2014	N HILL LN  Uses  ROBERT OOLEY  JUDY FRIDONO-BENNETT	Source Cole Information Services Cole Information Services	Image pg. A4
<b>Year</b> 2017 2014 2009	N HILL LN  Uses  ROBERT OOLEY  JUDY FRIDONO-BENNETT  JUDY FRIDONO-BENNETT	Source Cole Information Services Cole Information Services Cole Information Services	Image pg. A4
<b>Year</b> 2017 2014 2009 2006	N HILL LN  Uses  ROBERT OOLEY  JUDY FRIDONO-BENNETT  JUDY FRIDONO-BENNETT  OOLEY Robt	Source Cole Information Services Cole Information Services Cole Information Services Haines Company, Inc.	Image pg. A4
<b>Year</b> 2017 2014 2009 2006 2004	N HILL LN  Uses  ROBERT OOLEY  JUDY FRIDONO-BENNETT  JUDY FRIDONO-BENNETT  OOLEY Robt  OCCUPANT UNKNOWN	Source  Cole Information Services  Cole Information Services  Cole Information Services  Haines Company, Inc.  Cole Information Services	Image pg. A4
<b>Year</b> 2017 2014 2009 2006 2004 1999	N HILL LN  Uses  ROBERT OOLEY  JUDY FRIDONO-BENNETT  JUDY FRIDONO-BENNETT  OOLEY Robt  OCCUPANT UNKNOWN  JUDY FRIDONO-BENNETT	Source  Cole Information Services  Cole Information Services  Cole Information Services  Haines Company, Inc.  Cole Information Services  Cole Information Services	Image pg. A4
Year 2017 2014 2009 2006 2004 1999 1995	N HILL LN  Uses  ROBERT OOLEY  JUDY FRIDONO-BENNETT  JUDY FRIDONO-BENNETT  OOLEY Robt  OCCUPANT UNKNOWN  JUDY FRIDONO-BENNETT  NORMAN & MARY	Source  Cole Information Services  Cole Information Services  Cole Information Services  Haines Company, Inc.  Cole Information Services  Cole Information Services  PACIFIC BELL WHITE PAGES	Image pg. A4
<b>Year</b> 2017 2014 2009 2006 2004 1999 1995 1994	N HILL LN  USES  ROBERT OOLEY  JUDY FRIDONO-BENNETT  JUDY FRIDONO-BENNETT  OOLEY ROBT  OCCUPANT UNKNOWN  JUDY FRIDONO-BENNETT  NORMAN & MARY  OOLEY, ROBERT  OOLEY ROBT	Source  Cole Information Services  Cole Information Services  Cole Information Services  Haines Company, Inc.  Cole Information Services  Cole Information Services  PACIFIC BELL WHITE PAGES  Cole Information Services	Image pg. A4
<b>Year</b> 2017 2014 2009 2006 2004 1999 1995 1994 1985	N HILL LN  USES  ROBERT OOLEY  JUDY FRIDONO-BENNETT  JUDY FRIDONO-BENNETT  OOLEY ROBT  OCCUPANT UNKNOWN  JUDY FRIDONO-BENNETT  NORMAN & MARY  OOLEY, ROBERT  OOLEY ROBT	Source  Cole Information Services  Cole Information Services  Cole Information Services  Haines Company, Inc.  Cole Information Services  Cole Information Services  PACIFIC BELL WHITE PAGES  Cole Information Services	Image pg. A4
<b>Year</b> 2017 2014 2009 2006 2004 1999 1995 1994 1985 <b>444 ROBI</b>	N HILL LN  USES  ROBERT OOLEY  JUDY FRIDONO-BENNETT  JUDY FRIDONO-BENNETT  OOLEY ROBT  N HILL LN	Source  Cole Information Services  Cole Information Services  Cole Information Services  Haines Company, Inc.  Cole Information Services  Cole Information Services  PACIFIC BELL WHITE PAGES  Cole Information Services  PACIFIC BELL WHITE PAGES	Image pg. A4
430 ROBII  Year  2017  2014  2009  2006  2004  1999  1995  1994  1985  444 ROBII  Year	N HILL LN  Uses  ROBERT OOLEY  JUDY FRIDONO-BENNETT  JUDY FRIDONO-BENNETT  OOLEY Robt  OCCUPANT UNKNOWN  JUDY FRIDONO-BENNETT  NORMAN & MARY  OOLEY, ROBERT  OOLEY ROBT  N HILL LN  Uses	Source  Cole Information Services  Cole Information Services  Cole Information Services  Haines Company, Inc.  Cole Information Services  Cole Information Services  PACIFIC BELL WHITE PAGES  Cole Information Services  PACIFIC BELL WHITE PAGES  Source	Image pg. A4
<b>Year</b> 2017 2014 2009 2006 2004 1999 1995 1994 1985 <b>444 ROBI Year</b> 2017	N HILL LN  Uses  ROBERT OOLEY  JUDY FRIDONO-BENNETT  JUDY FRIDONO-BENNETT  OOLEY ROBT  NORMAN & MARY  OOLEY, ROBERT  OOLEY ROBT  N HILL LN  Uses  HENRY RIVERA	Source  Cole Information Services Cole Information Services Cole Information Services Haines Company, Inc. Cole Information Services Cole Information Services PACIFIC BELL WHITE PAGES Cole Information Services PACIFIC BELL WHITE PAGES Cole Information Services PACIFIC BELL WHITE PAGES  Source Cole Information Services	Image pg. A4

<u>Year</u>	<u>Uses</u>	<u>Source</u>	
2006	RIVERA Henry	Haines Company, Inc.	Image pg. A4
2004	OCCUPANT UNKNOWN	Cole Information Services	
1999	OCCUPANT UNKNOWN	Cole Information Services	
	HENRY RIVERA	Cole Information Services	
1994	FISHER, LANCE	Cole Information Services	
1991	Fisher Lance	PACIFIC BELL WHITE PAGES	
	Fisher Larry	PACIFIC BELL WHITE PAGES	
1985	JESTER KENNETH	PACIFIC BELL WHITE PAGES	
	JESTER LANDSCAPE SERVICE	PACIFIC BELL WHITE PAGES	
461 ROBI	N HILL LN		
<u>Year</u>	<u>Uses</u>	Source	
2017	NICKOLAS DELETTO	Cole Information Services	
2014	NICKOLAS DELETTO	Cole Information Services	
2009	DANIEL DELETTO	Cole Information Services	
	DE LETTOS FABRICATION	Cole Information Services	
2006	DELETTO Daniel N	Haines Company, Inc.	Image pg. A4
2004	DANIEL DELETTO	Cole Information Services	
1999	DANIEL DELETTO	Cole Information Services	
1995	DELETTO DANIEL N	PACIFIC BELL WHITE PAGES	
1994	DELETTO, DANIEL N	Cole Information Services	
467 ROBI	N HILL LN		
<u>Year</u>	<u>Uses</u>	Source	
2017	HEATHER LAY	Cole Information Services	
2014	RUDY RAMIREZ	Cole Information Services	
2009	PRO AIR	Cole Information Services	
	RICHARD MACDONALD	Cole Information Services	
2006	MACDONALD Richard	Haines Company, Inc.	Image pg. A4
2004	RICHARD MACDONALD	Cole Information Services	
1999	RICHARD MACDONALD	Cole Information Services	
1994	NIELSEN, JAMES E	Cole Information Services	
1985	NIELSEN JAS E	PACIFIC BELL WHITE PAGES	
	NIELSEN JAS E	PACIFIC BELL WHITE PAGES	
1976	Nielsen James E	Luskey Blue Book	
471 ROBI	N HILL LN		
<u>Year</u>	<u>Uses</u>	Source	
2017	PAUL ANDERBERG	Cole Information Services	

<u>Year</u>	<u>Uses</u>	<u>Source</u>	
2014	PAUL ANDERBERG	Cole Information Services	
2009	PAUL ANDERBERG	Cole Information Services	
2006	ANDERBERG Janine	Haines Company, Inc.	Image pg. A4
2004	PAUL ANDERBERG	Cole Information Services	
1999	PAUL ANDERBERG	Cole Information Services	
473 ROE	BIN HILL LN		
<u>Year</u>	<u>Uses</u>	<u>Source</u>	
2017	FIDEL MARRON	Cole Information Services	
2014	FIDEL MARRON	Cole Information Services	

Cole Information Services

Image pg. A4

Image pg. A4

Haines Company, Inc.

Haines Company, Inc.

Cole Information Services

Cole Information Services

Cole Information Services

### **ROBINHILL LN**

2009

2006

2004

1999

#### **401 ROBINHILL LN**

FIDEL MARRON

RODRIGUEZ Anna MARRON Fidel

**ROY RODRIGUEZ** 

FIDEL MARRON

OCCUPANT UNKNOWN

<u>Year</u>	<u>Uses</u>	<u>Source</u>
2000	MURRAY Carl	Haines Company, Inc.

#### **402 ROBINHILL LN**

<u>Year</u>	<u>Uses</u>	<u>Source</u>
2000	WOODS Dennis	Haines Company, Inc.

#### 410 ROBINHILL LN

<u>Year</u>	<u>Uses</u>	<u>Source</u>
2000	KRULEVICH George	Haines Company, Inc.
1980	Hopkins A E A	Pacific Telephone

#### 414 ROBINHILL LN

<u>Year</u>	<u>Uses</u>	Source
2000	PONCE Raul	Haines Company, Inc.

#### 430 ROBINHILL LN

<u>Year</u>	<u>Uses</u>	<u>Source</u>
2000	OOLEY Robt	Haines Company, Inc.
1980	Ooley Robt	Pacific Telephone

#### 444 ROBINHILL LN

<u>Year</u> <u>Uses</u> <u>Source</u>

2000 FISHER Lance Haines Company, Inc.
 1980 Jester Kenneth Pacific Telephone

**461 ROBINHILL LN** 

<u>Year</u> <u>Uses</u> <u>Source</u>

2000 DELETTO Daniel N Haines Company, Inc.

**467 ROBINHILL LN** 

<u>Year</u> <u>Uses</u> <u>Source</u>

2000 MACDONALD Richard Haines Company, Inc.
 1980 Nielsen Jas E Pacific Telephone
 Bayes D Pacific Telephone

**471 ROBINHILL LN** 

<u>Year</u> <u>Uses</u> <u>Source</u>

2000 ANDERBERG Janine Haines Company, Inc.

**473 ROBINHILL LN** 

<u>Year</u> <u>Uses</u> <u>Source</u>

2000 HEDRICK Shawn Haines Company, Inc.
 1980 Wilkins J &Susan Pacific Telephone

**ROBINHTILL LN** 

430 ROBINHTILL LN

<u>Year</u> <u>Uses</u> <u>Source</u>

1991 Ooley Robt PACIFIC BELL WHITE PAGES

**STANLEY AVE** 

**108 STANLEY AVE** 

<u>Year</u> <u>Uses</u> <u>Source</u>

1976 Garrison Tom H Luskey Blue Book

**WOODBURY PL** 

2101 WOODBURY PL

<u>Year</u> <u>Uses</u> <u>Source</u>

2014 OCCUPANT UNKNOWN Cole Information Services
2009 JERET ROGERS Cole Information Services

<u>Year</u>	<u>Uses</u>	Source	
2006	ROGERS Jeret	Haines Company, Inc.	Image pg. A5
2004	OCCUPANT UNKNOWN	Cole Information Services	
2000	DITERS Janelle	Haines Company, Inc.	
	KOPP Bernard S	Haines Company, Inc.	
1999	JERET ROGERS	Cole Information Services	
2102 WO	ODBURY PL		
<u>Year</u>	<u>Uses</u>	Source	
2017	OLGA DEWITT	Cole Information Services	
2009	RYAN DEWITT	Cole Information Services	
2006	DEWITT Gary	Haines Company, Inc.	Image pg. A5
2004	RYAN DEWITT	Cole Information Services	
2000	SHEARIN Evelyn	Haines Company, Inc.	
1999	RYAN DEWITT	Cole Information Services	
	OCCUPANT UNKNOWN	Cole Information Services	
1985	SHEARIN JOE J	PACIFIC BELL WHITE PAGES	
1976	Shearin Joe J	Luskey Blue Book	
2107 WO	ODBURY PL		
<u>Year</u>	<u>Uses</u>	<u>Source</u>	
<u><b>Year</b></u> 2017	<u>Uses</u> JASON WOMACK	Source Cole Information Services	
2017	JASON WOMACK	Cole Information Services	
2017 2014	JASON WOMACK JASON WOMACK	Cole Information Services Cole Information Services	Image pg. A5
2017 2014 2009	JASON WOMACK JASON WOMACK OCCUPANT UNKNOWN	Cole Information Services Cole Information Services Cole Information Services	Image pg. A5
2017 2014 2009 2006	JASON WOMACK JASON WOMACK OCCUPANT UNKNOWN BREWER Mark	Cole Information Services Cole Information Services Cole Information Services Haines Company, Inc.	Image pg. A5
2017 2014 2009 2006 2004	JASON WOMACK JASON WOMACK OCCUPANT UNKNOWN BREWER Mark MARK BREWER	Cole Information Services Cole Information Services Cole Information Services Haines Company, Inc. Cole Information Services	Image pg. A5
2017 2014 2009 2006 2004	JASON WOMACK JASON WOMACK OCCUPANT UNKNOWN BREWER Mark MARK BREWER BREWER B	Cole Information Services Cole Information Services Cole Information Services Haines Company, Inc. Cole Information Services Haines Company, Inc.	Image pg. A5
2017 2014 2009 2006 2004 2000	JASON WOMACK JASON WOMACK OCCUPANT UNKNOWN BREWER Mark MARK BREWER BREWER B BREWER Mark	Cole Information Services Cole Information Services Cole Information Services Haines Company, Inc. Cole Information Services Haines Company, Inc. Haines Company, Inc.	Image pg. A5
2017 2014 2009 2006 2004 2000	JASON WOMACK JASON WOMACK OCCUPANT UNKNOWN BREWER Mark MARK BREWER BREWER B BREWER Mark OCCUPANT UNKNOWN	Cole Information Services Cole Information Services Cole Information Services Haines Company, Inc. Cole Information Services Haines Company, Inc. Haines Company, Inc. Cole Information Services	Image pg. A5
2017 2014 2009 2006 2004 2000 1999 1995	JASON WOMACK JASON WOMACK OCCUPANT UNKNOWN BREWER Mark MARK BREWER BREWER B BREWER Mark OCCUPANT UNKNOWN B & MARK	Cole Information Services Cole Information Services Cole Information Services Haines Company, Inc. Cole Information Services Haines Company, Inc. Haines Company, Inc. Cole Information Services PACIFIC BELL WHITE PAGES	Image pg. A5
2017 2014 2009 2006 2004 2000 1999 1995 1994	JASON WOMACK JASON WOMACK OCCUPANT UNKNOWN BREWER Mark MARK BREWER BREWER B BREWER Mark OCCUPANT UNKNOWN B & MARK BREWER, BETTY J	Cole Information Services Cole Information Services Cole Information Services Haines Company, Inc. Cole Information Services Haines Company, Inc. Haines Company, Inc. Cole Information Services PACIFIC BELL WHITE PAGES Cole Information Services	Image pg. A5
2017 2014 2009 2006 2004 2000 1999 1995 1994 1991	JASON WOMACK JASON WOMACK OCCUPANT UNKNOWN BREWER Mark MARK BREWER BREWER B BREWER Mark OCCUPANT UNKNOWN B & MARK BREWER, BETTY J Brewer B &Mark	Cole Information Services Cole Information Services Cole Information Services Haines Company, Inc. Cole Information Services Haines Company, Inc. Haines Company, Inc. Cole Information Services PACIFIC BELL WHITE PAGES Cole Information Services PACIFIC BELL WHITE PAGES	Image pg. A5
2017 2014 2009 2006 2004 2000 1999 1995 1994 1991 1985 1976	JASON WOMACK JASON WOMACK OCCUPANT UNKNOWN BREWER Mark MARK BREWER BREWER B BREWER Mark OCCUPANT UNKNOWN B & MARK BREWER, BETTY J Brewer B & MARK BREWER B & MARK	Cole Information Services Cole Information Services Cole Information Services Haines Company, Inc. Cole Information Services Haines Company, Inc. Haines Company, Inc. Cole Information Services PACIFIC BELL WHITE PAGES Cole Information Services PACIFIC BELL WHITE PAGES PACIFIC BELL WHITE PAGES	Image pg. A5
2017 2014 2009 2006 2004 2000 1999 1995 1994 1991 1985 1976	JASON WOMACK JASON WOMACK OCCUPANT UNKNOWN BREWER Mark MARK BREWER BREWER B BREWER Mark OCCUPANT UNKNOWN B & MARK BREWER, BETTY J Brewer B & MARK BREWER B & MARK Cooney John P	Cole Information Services Cole Information Services Cole Information Services Haines Company, Inc. Cole Information Services Haines Company, Inc. Haines Company, Inc. Cole Information Services PACIFIC BELL WHITE PAGES Cole Information Services PACIFIC BELL WHITE PAGES PACIFIC BELL WHITE PAGES	Image pg. A5
2017 2014 2009 2006 2004 2000 1999 1995 1994 1991 1985 1976	JASON WOMACK JASON WOMACK OCCUPANT UNKNOWN BREWER Mark MARK BREWER BREWER B BREWER Mark OCCUPANT UNKNOWN B & MARK BREWER, BETTY J Brewer B & MARK BREWER B & MARK Cooney John P	Cole Information Services Cole Information Services Cole Information Services Haines Company, Inc. Cole Information Services Haines Company, Inc. Haines Company, Inc. Cole Information Services PACIFIC BELL WHITE PAGES Cole Information Services PACIFIC BELL WHITE PAGES PACIFIC BELL WHITE PAGES Luskey Blue Book	Image pg. A5
2017 2014 2009 2006 2004 2000 1999 1995 1994 1991 1985 1976 2108 WOO	JASON WOMACK JASON WOMACK OCCUPANT UNKNOWN BREWER Mark MARK BREWER BREWER B BREWER Mark OCCUPANT UNKNOWN B & MARK BREWER, BETTY J Brewer B & MARK BREWER B & MARK Cooney John P	Cole Information Services Cole Information Services Cole Information Services Haines Company, Inc. Cole Information Services Haines Company, Inc. Haines Company, Inc. Cole Information Services PACIFIC BELL WHITE PAGES Cole Information Services PACIFIC BELL WHITE PAGES PACIFIC BELL WHITE PAGES PACIFIC BELL WHITE PAGES Luskey Blue Book	Image pg. A5

<u>Year</u>	<u>Uses</u>	<u>Source</u>
2004	MICHAEL FERGERSON	Cole Information Services
2000	GIBSON Kay	Haines Company, Inc.
1980	Vance Geo	Pacific Telephone

#### 2114 WOODBURY PL

<u>Year</u>	<u>Uses</u>	<u>Source</u>
2017	GEORGE SCHUSTER	Cole Information Services
2014	CHRISTOPHER BATLEY	Cole Information Services
2009	CASSANDRA OSSOWSKI	Cole Information Services
1999	CASSANDRA OSSOWSKI	Cole Information Services
	OCCUPANT UNKNOWN	Cole Information Services

#### 2115 WOODBURY PL

<u>Year</u>	<u>Uses</u>	<u>Source</u>	
2017	TONY MCLEAN	Cole Information Services	
2014	TONY MCLEAN	Cole Information Services	
2009	TONY MCLEAN	Cole Information Services	
2006	MCLEAN Hollie	Haines Company, Inc.	Image pg. A5
2004	WILLIAM LAWLESS	Cole Information Services	
2000	BETTS R	Haines Company, Inc.	
1999	TONY MCLEAN	Cole Information Services	
1991	Allen Gary & Mona	PACIFIC BELL WHITE PAGES	
1985	ELIAS L W	PACIFIC BELL WHITE PAGES	
1976	Parker Joyce A	Luskey Blue Book	

#### 2120 WOODBURY PL

<u>Year</u>	<u>Uses</u>	<u>Source</u>	
2017	JONATHAN ENGLES	Cole Information Services	
2014	JONATHAN ENGLES	Cole Information Services	
2009	JOHN ENGLES	Cole Information Services	
2006	ENGLES Carolina	Haines Company, Inc.	Image pg. A5
2004	TIMOTHY NEWBERN	Cole Information Services	
2000	BARG Marjorie V	Haines Company, Inc.	
1999	JOHN ENGLES	Cole Information Services	
1994	BARG, C A	Cole Information Services	
1991	Barg MV	PACIFIC BELL WHITE PAGES	
	Barg C A	PACIFIC BELL WHITE PAGES	
1985	BARG M V	PACIFIC BELL WHITE PAGES	
	BARG C A	PACIFIC BELL WHITE PAGES	

<u>Year</u>	<u>Uses</u>	<u>Source</u>
1976	Challman Stephen C	Luskey Blue Book

### 2121 WOODBURY PL

<u>Year</u>	<u>Uses</u>	<u>Source</u>
2014	LAURA JANSON	Cole Information Services
2009	DOUGLAS EISBERG	Cole Information Services
2004	DOUGLAS EISBERG	Cole Information Services
2000	EISBERG Douglas	Haines Company, Inc.
1999	DOUGLAS EISBERG	Cole Information Services
1991	Gibson Roger W	PACIFIC BELL WHITE PAGES
1980	Donatelli Carlos	Pacific Telephone
1976	Piva Robert F	Luskey Blue Book

### 2126 WOODBURY PL

<u>Year</u>	<u>Uses</u>	Source	
2017	SOOJAYHINDRA KANHYE	Cole Information Services	
2014	DIONNE GALACE	Cole Information Services	
	JUSTICE LONDON	Cole Information Services	
2009	CASEY SKRIVSETH	Cole Information Services	
2006	MONAHAN Tiana	Haines Company, Inc.	Image pg. A5
2000	LUNN Rose	Haines Company, Inc.	
1999	CASEY SKRIVSETH	Cole Information Services	
1976	Lunn Rose	Luskey Blue Book	
	Lyons James P	Luskey Blue Book	

#### 2127 WOODBURY PL

<u>Year</u>	<u>Uses</u>	Source	
2017	VICTOR ORTEGA	Cole Information Services	
2014	VICTOR ORTEGA	Cole Information Services	
2009	OCCUPANT UNKNOWN	Cole Information Services	
2006	XXXX	Haines Company, Inc.	Image pg. A5
2004	NASTASHA PONTBRIAND	Cole Information Services	
2000	HINRICHS Ronald W	Haines Company, Inc.	
1999	OCCUPANT UNKNOWN	Cole Information Services	
1995	HAZEL C	PACIFIC BELL WHITE PAGES	
1994	HINRICHS, RONALD W	Cole Information Services	
1991	Hinrichs Ronald W	PACIFIC BELL WHITE PAGES	
1985	HINRICHS RONALD W	PACIFIC BELL WHITE PAGES	

### 2134 WOODBURY PL

<u>Year</u>	<u>Uses</u>	<u>Source</u>	
2017	FRANCISCO TRUJILLO	Cole Information Services	
2014	JUSTIN COOPER	Cole Information Services	
2009	CHANCE MENDIVIL	Cole Information Services	
2006	BALLINGER Bill	Haines Company, Inc.	Image pg. A5
2004	NANETTE NEMETH	Cole Information Services	
2000	CHAMBERS Beverly	Haines Company, Inc.	
1999	OCCUPANT UNKNOWN	Cole Information Services	
	CHANCE MENDIVIL	Cole Information Services	
1995	FRANK AM	PACIFIC BELL WHITE PAGES	
1994	FRANK, ANTHONY M	Cole Information Services	
1991	Dri Fas Co	PACIFIC BELL WHITE PAGES	
1985	BESSTER PAULA	PACIFIC BELL WHITE PAGES	
1976	LaCour Gladys	Luskey Blue Book	
	L& W Printory Inc	Luskey Blue Book	

### 2135 WOODBURY PL

<u>Year</u>	<u>Uses</u>	<u>Source</u>	
2017	MICHAEL BAGSTAD	Cole Information Services	
2014	MICHAEL BAGSTAD	Cole Information Services	
2009	OCCUPANT UNKNOWN	Cole Information Services	
2006	BAGSTAD Michael	Haines Company, Inc.	Image pg. A5
2004	OCCUPANT UNKNOWN	Cole Information Services	
2000	BAGSTAD Michael	Haines Company, Inc.	
1999	OCCUPANT UNKNOWN	Cole Information Services	
1991	Fish L	PACIFIC BELL WHITE PAGES	
1980	Bagstad Michael 0D	Pacific Telephone	

### 2140 WOODBURY PL

<u>Year</u>	<u>Uses</u>	<u>Source</u>	
2017	DOMINIC VITRANO	Cole Information Services	
2014	DOMINIC VITRANO	Cole Information Services	
2009	DOMINIC VITRANO	Cole Information Services	
2006	ROUSE Timothy	Haines Company, Inc.	Image pg. A5
2004	OCCUPANT UNKNOWN	Cole Information Services	
2000	ROUSE Williams	Haines Company, Inc.	
1999	OCCUPANT UNKNOWN	Cole Information Services	
	DOMINIC VITRANO	Cole Information Services	
1995	RONALD W	PACIFIC BELL WHITE PAGES	

Voor	Uses	Source	
<u>Year</u>	<u>Uses</u>	Source  Cole Information Services	
1994 1991	ROUSE, W T	PACIFIC BELL WHITE PAGES	
1991	Roush Bill & Cindy	PACIFIC BELL WHITE PAGES  PACIFIC BELL WHITE PAGES	
	Roust BJ	PACIFIC BELL WHITE PAGES  PACIFIC BELL WHITE PAGES	
1985	Rouse W T	PACIFIC BELL WHITE PAGES  PACIFIC BELL WHITE PAGES	
1980	ROUSE W T	Pacific Telephone	
	Rouse W T	racilic releptione	
	ODBURY PL	Sauras	
<u>Year</u>	<u>Uses</u>	Source	
2017	RYAN INGRAM	Cole Information Services	
2014	RYAN INGRAM	Cole Information Services	
2009	MARCIAL AGUIAR	Cole Information Services	
2006	HARRISON Georgie	Haines Company, Inc.	Image pg. A5
2004	GEORGIE HARRISON	Cole Information Services	
2000	CAWLEY Nancy	Haines Company, Inc.	
1999	OCCUPANT UNKNOWN	Cole Information Services	
	MARCIAL AGUIAR	Cole Information Services	
1995	MCLAUGHLIN DOUG	PACIFIC BELL WHITE PAGES	
1994	MCLAUGHLIN, GERALD E	Cole Information Services	
1991	Mc Laughlin Gregory P	PACIFIC BELL WHITE PAGES	
	Mc Laughlin Graig	PACIFIC BELL WHITE PAGES	
	Mc Laughlin Gerald E	PACIFIC BELL WHITE PAGES	
1985	RADIO A L	PACIFIC BELL WHITE PAGES	
1980	Mc Naughton Brian A M	Pacific Telephone	
1976	McNaughton Brian	Luskey Blue Book	
2144 WO	ODBURY PL		
<u>Year</u>	<u>Uses</u>	<u>Source</u>	
2017	BRIAN BAUMAN	Cole Information Services	
2014	ROBERT BAUMAN	Cole Information Services	
2009	ROBERT BAUMAN	Cole Information Services	
2006	BAUMAN Jan R	Haines Company, Inc.	Image pg. A5
2004	ROBERT BAUMAN	Cole Information Services	
2000	BAUMAN Jan R	Haines Company, Inc.	
1999	ROBERT BAUMAN	Cole Information Services	
1995	BAUMAN CS	PACIFIC BELL WHITE PAGES	
1994	BAUMAN, JAN R	Cole Information Services	
1985	BERHMAN JOHN P	PACIFIC BELL WHITE PAGES	

1980

Berhman John P P

6348594-5 Page 28

Pacific Telephone

<u>Year</u>	<u>Uses</u>	Source	
1976	Berhman John P	Luskey Blue Book	
2147 WO	ODBURY PL		
<u>Year</u>	<u>Uses</u>	Source	
2017	NICK GILLIAND	Cole Information Services	
2014	JENNIFER WALDVOGEL	Cole Information Services	
2009	JENNIFER WALDVOGEL	Cole Information Services	
2004	RENATE RADTKE	Cole Information Services	
2000	GILLIAND Michael	Haines Company, Inc.	
1999	OCCUPANT UNKNOWN	Cole Information Services	
	JENNIFER WALDVOGEL	Cole Information Services	
1985	SCHUMACHER DON L	PACIFIC BELL WHITE PAGES	
1980	Liatsos John	Pacific Telephone	
1976	Laing John F	Luskey Blue Book	
2148 WO	ODBURY PL		
<u>Year</u>	<u>Uses</u>	Source	
2017	JEFFREY STRICKLAND	Cole Information Services	
2014	OCCUDANT UNIONAL		
0000	OCCUPANT UNKNOWN	Cole Information Services	
2009	JAMES STRICKLAND	Cole Information Services Cole Information Services	
2009			Image pg. A5
	JAMES STRICKLAND	Cole Information Services	Image pg. A5
2006	JAMES STRICKLAND STRICKLAND Jas W	Cole Information Services Haines Company, Inc.	Image pg. A5
2006 2004	JAMES STRICKLAND STRICKLAND Jas W JAMES STRICKLAND	Cole Information Services Haines Company, Inc. Cole Information Services	Image pg. A5
2006 2004 2000	JAMES STRICKLAND STRICKLAND Jas W JAMES STRICKLAND STRICKLAND Jas W	Cole Information Services Haines Company, Inc. Cole Information Services Haines Company, Inc.	Image pg. A5
2006 2004 2000 1999	JAMES STRICKLAND STRICKLAND Jas W JAMES STRICKLAND STRICKLAND Jas W JAMES STRICKLAND	Cole Information Services Haines Company, Inc. Cole Information Services Haines Company, Inc. Cole Information Services	Image pg. A5
2006 2004 2000 1999 1995	JAMES STRICKLAND STRICKLAND Jas W JAMES STRICKLAND STRICKLAND Jas W JAMES STRICKLAND STRICKLAND CHARLES	Cole Information Services Haines Company, Inc. Cole Information Services Haines Company, Inc. Cole Information Services PACIFIC BELL WHITE PAGES	Image pg. A5
2006 2004 2000 1999 1995 1994	JAMES STRICKLAND STRICKLAND Jas W JAMES STRICKLAND STRICKLAND Jas W JAMES STRICKLAND STRICKLAND CHARLES STRICKLAND, JAMES W	Cole Information Services Haines Company, Inc. Cole Information Services Haines Company, Inc. Cole Information Services PACIFIC BELL WHITE PAGES Cole Information Services	Image pg. A5
2006 2004 2000 1999 1995 1994	JAMES STRICKLAND STRICKLAND Jas W JAMES STRICKLAND STRICKLAND Jas W JAMES STRICKLAND STRICKLAND CHARLES STRICKLAND, JAMES W Strickland K	Cole Information Services Haines Company, Inc. Cole Information Services Haines Company, Inc. Cole Information Services PACIFIC BELL WHITE PAGES Cole Information Services PACIFIC BELL WHITE PAGES	Image pg. A5

#### 2151 WOODBURY PL

1985

1976

Strickland Jas W

Strickland W Jr

STRICKLAND JAS W

<u>Year</u>	<u>Uses</u>	<u>Source</u>
1995	BRISTLIN KENNETH	PACIFIC BELL WHITE PAGES

### 2154 WOODBURY PL

<u>Year</u>	<u>Uses</u>	<u>Source</u>
2014	KEITH MCNEELY	Cole Information Services

6348594-5 Page 29

PACIFIC BELL WHITE PAGES

PACIFIC BELL WHITE PAGES

Luskey Blue Book

<u>Year</u>	<u>Uses</u>	Source	
2009	WADE JOSEY	Cole Information Services	
2006	JOSEY Wade A	Haines Company, Inc.	Image pg. A5
2004	OCCUPANT UNKNOWN	Cole Information Services	
2000	PITTS W	Haines Company, Inc.	
1999	WADE JOSEY	Cole Information Services	
1994	BRISTLIN, KENNETH	Cole Information Services	
1991	Bristlin Kenneth	PACIFIC BELL WHITE PAGES	
1985	BRISTLIN KENNETH	PACIFIC BELL WHITE PAGES	
1980	Mc Cormack Myra J	Pacific Telephone	

### ADJOINING PROPERTY: ADDRESSES NOT IDENTIFIED IN RESEARCH SOURCE

The following Adjoining Property addresses were researched for this report, and the addresses were not identified in research source.

Address Researched	Address Not Identified in Research Source
100 IRIS WAY	2017, 2014, 2009, 2006, 2004, 2000, 1999, 1995, 1994, 1992, 1989, 1985, 1984, 1980, 1976, 1975, 1971, 1970, 1966, 1965, 1962, 1961, 1960, 1956, 1955, 1952, 1950, 1948, 1945, 1943, 1940, 1938, 1933, 1927, 1921, 1907, 1903
108 STANLEY AVE	2017, 2014, 2009, 2006, 2004, 2000, 1999, 1995, 1994, 1992, 1991, 1989, 1985, 1984, 1980, 1975, 1971, 1970, 1966, 1965, 1962, 1961, 1960, 1956, 1955, 1952, 1950, 1948, 1945, 1943, 1940, 1938, 1933, 1927, 1921, 1907, 1903
187 N IRIS LN	2017, 2014, 2009, 2006, 2004, 2000, 1999, 1995, 1994, 1992, 1991, 1989, 1985, 1984, 1980, 1975, 1971, 1970, 1966, 1965, 1962, 1961, 1960, 1956, 1955, 1952, 1950, 1948, 1945, 1943, 1940, 1938, 1933, 1927, 1921, 1907, 1903
2039 IRIS LN N	2017, 2014, 2009, 2006, 2004, 1999, 1995, 1994, 1992, 1991, 1989, 1985, 1984, 1980, 1976, 1975, 1971, 1970, 1966, 1965, 1962, 1961, 1960, 1956, 1955, 1952, 1950, 1948, 1945, 1943, 1940, 1938, 1933, 1927, 1921, 1907, 1903
2039 N IRIS LN	2017, 2014, 2009, 2004, 2000, 1999, 1994, 1992, 1989, 1984, 1976, 1975, 1971, 1970, 1966, 1965, 1962, 1961, 1960, 1956, 1955, 1952, 1950, 1948, 1945, 1943, 1940, 1938, 1933, 1927, 1921, 1907, 1903
2039 N IRIS LN	2006, 2000, 1995, 1992, 1991, 1989, 1985, 1984, 1980, 1976, 1975, 1971, 1970, 1966, 1965, 1962, 1961, 1960, 1956, 1955, 1952, 1950, 1948, 1945, 1943, 1940, 1938, 1933, 1927, 1921, 1907, 1903
2047 IRIS LN N	2017, 2014, 2009, 2006, 2004, 1999, 1995, 1994, 1992, 1991, 1989, 1985, 1984, 1980, 1976, 1975, 1971, 1970, 1966, 1965, 1962, 1961, 1960, 1956, 1955, 1952, 1950, 1948, 1945, 1943, 1940, 1938, 1933, 1927, 1921, 1907, 1903
2047 N IRIS LN	2017, 2014, 2009, 2004, 2000, 1999, 1995, 1994, 1992, 1989, 1985, 1984, 1980, 1976, 1975, 1971, 1970, 1966, 1965, 1962, 1961, 1960, 1956, 1955, 1952, 1950, 1948, 1945, 1943, 1940, 1938, 1933, 1927, 1921, 1907, 1903
2047 N IRIS LN	2006, 2000, 1995, 1994, 1992, 1991, 1989, 1985, 1984, 1980, 1976, 1975, 1971, 1970, 1966, 1965, 1962, 1961, 1960, 1956, 1955, 1952, 1950, 1948, 1945, 1943, 1940, 1938, 1933, 1927, 1921, 1907, 1903
2074 N BROADWAY	2017, 2014, 2009, 2006, 2004, 2000, 1995, 1994, 1992, 1991, 1989, 1985, 1984, 1980, 1976, 1975, 1971, 1970, 1966, 1965, 1962, 1961, 1960, 1956, 1955, 1952, 1950, 1948, 1945, 1943, 1940, 1938, 1933, 1927, 1921, 1907, 1903
2077 BROADWAY N	2017, 2014, 2009, 2006, 2004, 2000, 1999, 1995, 1994, 1992, 1991, 1989, 1985, 1984, 1976, 1975, 1971, 1970, 1966, 1965, 1962, 1961, 1960, 1956, 1955, 1952, 1950, 1948, 1945, 1943, 1940, 1938, 1933, 1927, 1921, 1907, 1903
2077 N BROADWAY	2017, 2014, 2009, 2006, 2004, 2000, 1999, 1995, 1994, 1992, 1989, 1985, 1984, 1980, 1976, 1975, 1971, 1970, 1966, 1965, 1962, 1961, 1960, 1956, 1955, 1952, 1950, 1948, 1945, 1943, 1940, 1938, 1933, 1927, 1921, 1907, 1903
2085 N BROADWAY	2017, 2014, 2009, 2006, 2004, 2000, 1999, 1995, 1994, 1992, 1991, 1989, 1985, 1984, 1980, 1975, 1971, 1970, 1966, 1965, 1962, 1961, 1960, 1956, 1955, 1952, 1950, 1948, 1945, 1943, 1940, 1938, 1933, 1927, 1921, 1907, 1903
2088 BROADWAY ST N	2017, 2014, 2009, 2006, 2004, 1999, 1995, 1994, 1992, 1991, 1989, 1985, 1984, 1980, 1976, 1975, 1971, 1970, 1966, 1965, 1962, 1961, 1960, 1956, 1955, 1952, 1950, 1948, 1945, 1943, 1940, 1938, 1933, 1927, 1921, 1907, 1903
2088 N BROADWAY ST	2017, 2014, 2009, 2004, 2000, 1999, 1995, 1994, 1992, 1991, 1989, 1985, 1984, 1980, 1976, 1975, 1971, 1970, 1966, 1965, 1962, 1961, 1960, 1956, 1955, 1952, 1950, 1948, 1945, 1943, 1940, 1938, 1933, 1927, 1921, 1907, 1903

Address Researched	Address Not Identified in Research Source
2089 BROADWAY ST N	2017, 2014, 2009, 2006, 2004, 1999, 1995, 1994, 1992, 1991, 1989, 1985, 1984, 1980, 1976, 1975, 1971, 1970, 1966, 1965, 1962, 1961, 1960, 1956, 1955, 1952, 1950, 1948, 1945, 1943, 1940, 1938, 1933, 1927, 1921, 1907, 1903
2089 IRIS LN N	2017, 2014, 2009, 2006, 2004, 1999, 1995, 1994, 1992, 1991, 1989, 1985, 1984, 1980, 1976, 1975, 1971, 1970, 1966, 1965, 1962, 1961, 1960, 1956, 1955, 1952, 1950, 1948, 1945, 1943, 1940, 1938, 1933, 1927, 1921, 1907, 1903
2089 N BROADWAY ST	2017, 2014, 2009, 2004, 2000, 1999, 1995, 1994, 1992, 1991, 1989, 1985, 1984, 1980, 1976, 1975, 1971, 1970, 1966, 1965, 1962, 1961, 1960, 1956, 1955, 1952, 1950, 1948, 1945, 1943, 1940, 1938, 1933, 1927, 1921, 1907, 1903
2089 N IRIS LN	2017, 2014, 2009, 2004, 2000, 1999, 1994, 1992, 1989, 1984, 1980, 1976, 1975, 1971, 1970, 1966, 1965, 1962, 1961, 1960, 1956, 1955, 1952, 1950, 1948, 1945, 1943, 1940, 1938, 1933, 1927, 1921, 1907, 1903
2089 N IRIS LN	2006, 2000, 1995, 1994, 1992, 1991, 1989, 1985, 1984, 1980, 1976, 1975, 1971, 1970, 1966, 1965, 1962, 1961, 1960, 1956, 1955, 1952, 1950, 1948, 1945, 1943, 1940, 1938, 1933, 1927, 1921, 1907, 1903
2097 BROADWAY ST N	2017, 2014, 2009, 2006, 2004, 1999, 1995, 1994, 1992, 1991, 1989, 1985, 1984, 1980, 1976, 1975, 1971, 1970, 1966, 1965, 1962, 1961, 1960, 1956, 1955, 1952, 1950, 1948, 1945, 1943, 1940, 1938, 1933, 1927, 1921, 1907, 1903
2098 N BROADWAY	2017, 2014, 2009, 2006, 2004, 2000, 1999, 1995, 1994, 1992, 1991, 1989, 1985, 1984, 1980, 1975, 1971, 1970, 1966, 1965, 1962, 1961, 1960, 1956, 1955, 1952, 1950, 1948, 1945, 1943, 1940, 1938, 1933, 1927, 1921, 1907, 1903
2101 WOODBURY PL	2017, 2014, 2009, 2004, 1999, 1995, 1994, 1992, 1991, 1989, 1985, 1984, 1980, 1976, 1975, 1971, 1970, 1966, 1965, 1962, 1961, 1960, 1956, 1955, 1952, 1950, 1948, 1945, 1943, 1940, 1938, 1933, 1927, 1921, 1907, 1903
2101 WOODBURY PL	2017, 2006, 2000, 1995, 1994, 1992, 1991, 1989, 1985, 1984, 1980, 1976, 1975, 1971, 1970, 1966, 1965, 1962, 1961, 1960, 1956, 1955, 1952, 1950, 1948, 1945, 1943, 1940, 1938, 1933, 1927, 1921, 1907, 1903
2102 COUNTRY PL	2017, 2014, 2009, 2004, 1999, 1995, 1994, 1992, 1989, 1984, 1975, 1971, 1970, 1966, 1965, 1962, 1961, 1960, 1956, 1955, 1952, 1950, 1948, 1945, 1943, 1940, 1938, 1933, 1927, 1921, 1907, 1903
2102 COUNTRY PL	2006, 2000, 1995, 1994, 1992, 1991, 1989, 1985, 1984, 1980, 1976, 1975, 1971, 1970, 1966, 1965, 1962, 1961, 1960, 1956, 1955, 1952, 1950, 1948, 1945, 1943, 1940, 1938, 1933, 1927, 1921, 1907, 1903
2102 WOODBURY PL	2017, 2014, 2009, 2004, 1999, 1995, 1994, 1992, 1991, 1989, 1984, 1980, 1975, 1971, 1970, 1966, 1965, 1962, 1961, 1960, 1956, 1955, 1952, 1950, 1948, 1945, 1943, 1940, 1938, 1933, 1927, 1921, 1907, 1903
2102 WOODBURY PL	2014, 2006, 2000, 1995, 1994, 1992, 1991, 1989, 1985, 1984, 1980, 1976, 1975, 1971, 1970, 1966, 1965, 1962, 1961, 1960, 1956, 1955, 1952, 1950, 1948, 1945, 1943, 1940, 1938, 1933, 1927, 1921, 1907, 1903
2104 COUNTRY PL	2006, 2000, 1995, 1994, 1992, 1991, 1989, 1985, 1984, 1980, 1976, 1975, 1971, 1970, 1966, 1965, 1962, 1961, 1960, 1956, 1955, 1952, 1950, 1948, 1945, 1943, 1940, 1938, 1933, 1927, 1921, 1907, 1903
2104 COUNTRY PL	2017, 2014, 2009, 2004, 1999, 1995, 1994, 1992, 1991, 1989, 1985, 1984, 1980, 1976, 1975, 1971, 1970, 1966, 1965, 1962, 1961, 1960, 1956, 1955, 1952, 1950, 1948, 1945, 1943, 1940, 1938, 1933, 1927, 1921, 1907, 1903
2107 BROADWAY N	2017, 2014, 2009, 2006, 2004, 2000, 1999, 1995, 1994, 1992, 1991, 1989, 1985, 1984, 1976, 1975, 1971, 1970, 1966, 1965, 1962, 1961, 1960, 1956, 1955, 1952, 1950, 1948, 1945, 1943, 1940, 1938, 1933, 1927, 1921, 1907, 1903
2107 BROADWAY ST N	2017, 2014, 2009, 2006, 2004, 1999, 1995, 1994, 1992, 1991, 1989, 1985, 1984, 1980, 1976, 1975, 1971, 1970, 1966, 1965, 1962, 1961, 1960, 1956, 1955, 1952, 1950, 1948, 1945, 1943, 1940, 1938, 1933, 1927, 1921, 1907, 1903

Address Researched	Address Not Identified in Research Source
2107 N BROADWAY	2017, 2014, 2009, 2006, 2004, 2000, 1999, 1995, 1994, 1992, 1991, 1989, 1985, 1984, 1980, 1975, 1970, 1966, 1965, 1962, 1961, 1960, 1956, 1955, 1952, 1950, 1948, 1945, 1943, 1940, 1938, 1933, 1927, 1921, 1907, 1903
2107 WOODBURY PL	2017, 2014, 2009, 2004, 1999, 1994, 1992, 1989, 1984, 1980, 1975, 1971, 1970, 1966, 1965, 1962, 1961, 1960, 1956, 1955, 1952, 1950, 1948, 1945, 1943, 1940, 1938, 1933, 1927, 1921, 1907, 1903
2107 WOODBURY PL	2006, 2000, 1995, 1992, 1991, 1989, 1985, 1984, 1980, 1976, 1975, 1971, 1970, 1966, 1965, 1962, 1961, 1960, 1956, 1955, 1952, 1950, 1948, 1945, 1943, 1940, 1938, 1933, 1927, 1921, 1907, 1903
2108 COUNTRY PL	2017, 2014, 2009, 2006, 2004, 2000, 1999, 1995, 1994, 1992, 1991, 1989, 1984, 1980, 1976, 1975, 1971, 1970, 1966, 1965, 1962, 1961, 1960, 1956, 1955, 1952, 1950, 1948, 1945, 1943, 1940, 1938, 1933, 1927, 1921, 1907, 1903
2108 COUNTRY PL	2006, 2000, 1995, 1994, 1992, 1991, 1989, 1985, 1984, 1980, 1976, 1975, 1971, 1970, 1966, 1965, 1962, 1961, 1960, 1956, 1955, 1952, 1950, 1948, 1945, 1943, 1940, 1938, 1933, 1927, 1921, 1907, 1903
2108 WOODBURY PL	2017, 2014, 2009, 2004, 1999, 1995, 1994, 1992, 1991, 1989, 1985, 1984, 1976, 1975, 1971, 1970, 1966, 1965, 1962, 1961, 1960, 1956, 1955, 1952, 1950, 1948, 1945, 1943, 1940, 1938, 1933, 1927, 1921, 1907, 1903
2108 WOODBURY PL	2009, 2006, 2000, 1999, 1995, 1994, 1992, 1991, 1989, 1985, 1984, 1980, 1976, 1975, 1971, 1970, 1966, 1965, 1962, 1961, 1960, 1956, 1955, 1952, 1950, 1948, 1945, 1943, 1940, 1938, 1933, 1927, 1921, 1907, 1903
2110 COUNTRY PL	2017, 2014, 2009, 2004, 1999, 1995, 1994, 1992, 1991, 1989, 1984, 1975, 1971, 1970, 1966, 1965, 1962, 1961, 1960, 1956, 1955, 1952, 1950, 1948, 1945, 1943, 1940, 1938, 1933, 1927, 1921, 1907, 1903
2110 COUNTRY PL	2006, 2000, 1995, 1994, 1992, 1991, 1989, 1985, 1984, 1980, 1976, 1975, 1971, 1970, 1966, 1965, 1962, 1961, 1960, 1956, 1955, 1952, 1950, 1948, 1945, 1943, 1940, 1938, 1933, 1927, 1921, 1907, 1903
2110 N IRIS LN	2006, 2000, 1995, 1992, 1991, 1989, 1985, 1984, 1980, 1976, 1975, 1971, 1970, 1966, 1965, 1962, 1961, 1960, 1956, 1955, 1952, 1950, 1948, 1945, 1943, 1940, 1938, 1933, 1927, 1921, 1907, 1903
2114 COUNTRY PL	2006, 2000, 1995, 1992, 1991, 1989, 1985, 1984, 1980, 1976, 1975, 1971, 1970, 1966, 1965, 1962, 1961, 1960, 1956, 1955, 1952, 1950, 1948, 1945, 1943, 1940, 1938, 1933, 1927, 1921, 1907, 1903
2114 COUNTRY PL	2017, 2014, 2009, 2004, 1999, 1994, 1992, 1989, 1984, 1975, 1971, 1970, 1966, 1965, 1962, 1961, 1960, 1956, 1955, 1952, 1950, 1948, 1945, 1943, 1940, 1938, 1933, 1927, 1921, 1907, 1903
2114 N IRIS LN	2017, 2014, 2009, 2006, 2004, 2000, 1995, 1994, 1992, 1991, 1989, 1985, 1984, 1980, 1976, 1975, 1971, 1970, 1966, 1965, 1962, 1961, 1960, 1956, 1955, 1952, 1950, 1948, 1945, 1943, 1940, 1938, 1933, 1927, 1921, 1907, 1903
2114 WOODBURY PL	2006, 2004, 2000, 1995, 1994, 1992, 1991, 1989, 1985, 1984, 1980, 1976, 1975, 1971, 1970, 1966, 1965, 1962, 1961, 1960, 1956, 1955, 1952, 1950, 1948, 1945, 1943, 1940, 1938, 1933, 1927, 1921, 1907, 1903
2115 WOODBURY PL	2006, 2000, 1995, 1994, 1992, 1991, 1989, 1985, 1984, 1980, 1976, 1975, 1971, 1970, 1966, 1965, 1962, 1961, 1960, 1956, 1955, 1952, 1950, 1948, 1945, 1943, 1940, 1938, 1933, 1927, 1921, 1907, 1903
2115 WOODBURY PL	2017, 2014, 2009, 2004, 1999, 1995, 1994, 1992, 1989, 1984, 1980, 1975, 1971, 1970, 1966, 1965, 1962, 1961, 1960, 1956, 1955, 1952, 1950, 1948, 1945, 1943, 1940, 1938, 1933, 1927, 1921, 1907, 1903
2116 COUNTRY PL	2017, 2014, 2009, 2004, 1999, 1995, 1994, 1992, 1989, 1984, 1975, 1971, 1970, 1966, 1965, 1962, 1961, 1960, 1956, 1955, 1952, 1950, 1948, 1945, 1943, 1940, 1938, 1933, 1927, 1921, 1907, 1903

Address Researched	Address Not Identified in Research Source
2116 COUNTRY PL	2006, 2004, 2000, 1995, 1992, 1991, 1989, 1985, 1984, 1980, 1976, 1975, 1971, 1970, 1966, 1965, 1962, 1961, 1960, 1956, 1955, 1952, 1950, 1948, 1945, 1943, 1940, 1938, 1933, 1927, 1921, 1907, 1903
2120 COUNTRY PL	2006, 2000, 1995, 1992, 1991, 1989, 1985, 1984, 1980, 1976, 1975, 1971, 1970, 1966, 1965, 1962, 1961, 1960, 1956, 1955, 1952, 1950, 1948, 1945, 1943, 1940, 1938, 1933, 1927, 1921, 1907, 1903
2120 COUNTRY PL	2017, 2014, 2009, 2004, 1999, 1994, 1992, 1989, 1985, 1984, 1975, 1971, 1970, 1966, 1965, 1962, 1961, 1960, 1956, 1955, 1952, 1950, 1948, 1945, 1943, 1940, 1938, 1933, 1927, 1921, 1907, 1903
2120 N IRIS LN	2006, 2000, 1995, 1992, 1991, 1989, 1985, 1984, 1980, 1976, 1975, 1971, 1970, 1966, 1965, 1962, 1961, 1960, 1956, 1955, 1952, 1950, 1948, 1945, 1943, 1940, 1938, 1933, 1927, 1921, 1907, 1903
2120 WOODBURY PL	2017, 2014, 2009, 2004, 1999, 1995, 1994, 1992, 1989, 1984, 1980, 1975, 1971, 1970, 1966, 1965, 1962, 1961, 1960, 1956, 1955, 1952, 1950, 1948, 1945, 1943, 1940, 1938, 1933, 1927, 1921, 1907, 1903
2120 WOODBURY PL	2006, 2000, 1995, 1992, 1991, 1989, 1985, 1984, 1980, 1976, 1975, 1971, 1970, 1966, 1965, 1962, 1961, 1960, 1956, 1955, 1952, 1950, 1948, 1945, 1943, 1940, 1938, 1933, 1927, 1921, 1907, 1903
2121 COUNTRY PL	2017, 2014, 2009, 2004, 1999, 1995, 1994, 1992, 1989, 1984, 1975, 1971, 1970, 1966, 1965, 1962, 1961, 1960, 1956, 1955, 1952, 1950, 1948, 1945, 1943, 1940, 1938, 1933, 1927, 1921, 1907, 1903
2121 COUNTRY PL	2006, 2000, 1995, 1994, 1992, 1991, 1989, 1985, 1984, 1980, 1976, 1975, 1971, 1970, 1966, 1965, 1962, 1961, 1960, 1956, 1955, 1952, 1950, 1948, 1945, 1943, 1940, 1938, 1933, 1927, 1921, 1907, 1903
2121 WOODBURY PL	2017, 2014, 2009, 2006, 2004, 1999, 1995, 1994, 1992, 1989, 1985, 1984, 1975, 1971, 1970, 1966, 1965, 1962, 1961, 1960, 1956, 1955, 1952, 1950, 1948, 1945, 1943, 1940, 1938, 1933, 1927, 1921, 1907, 1903
2121 WOODBURY PL	2017, 2006, 2000, 1995, 1994, 1992, 1991, 1989, 1985, 1984, 1980, 1976, 1975, 1971, 1970, 1966, 1965, 1962, 1961, 1960, 1956, 1955, 1952, 1950, 1948, 1945, 1943, 1940, 1938, 1933, 1927, 1921, 1907, 1903
2122 COUNTRY PL	2017, 2014, 2009, 2004, 1999, 1995, 1994, 1992, 1991, 1989, 1985, 1984, 1980, 1976, 1975, 1971, 1970, 1966, 1965, 1962, 1961, 1960, 1956, 1955, 1952, 1950, 1948, 1945, 1943, 1940, 1938, 1933, 1927, 1921, 1907, 1903
2122 COUNTRY PL	2009, 2006, 2004, 2000, 1995, 1994, 1992, 1991, 1989, 1985, 1984, 1980, 1976, 1975, 1971, 1970, 1966, 1965, 1962, 1961, 1960, 1956, 1955, 1952, 1950, 1948, 1945, 1943, 1940, 1938, 1933, 1927, 1921, 1907, 1903
2125 COUNTRY PL	2017, 2014, 2009, 2004, 1999, 1995, 1994, 1992, 1991, 1989, 1984, 1976, 1975, 1971, 1970, 1966, 1965, 1962, 1961, 1960, 1956, 1955, 1952, 1950, 1948, 1945, 1943, 1940, 1938, 1933, 1927, 1921, 1907, 1903
2125 COUNTRY PL	2006, 2000, 1995, 1994, 1992, 1991, 1989, 1985, 1984, 1980, 1976, 1975, 1971, 1970, 1966, 1965, 1962, 1961, 1960, 1956, 1955, 1952, 1950, 1948, 1945, 1943, 1940, 1938, 1933, 1927, 1921, 1907, 1903
2125 N BROADWAY	2017, 2014, 2009, 2006, 2004, 2000, 1999, 1995, 1994, 1992, 1989, 1985, 1984, 1980, 1976, 1975, 1971, 1970, 1966, 1965, 1962, 1961, 1960, 1956, 1955, 1952, 1950, 1948, 1945, 1943, 1940, 1938, 1933, 1927, 1921, 1907, 1903
2126 COUNTRY PL	2017, 2014, 2009, 2004, 1999, 1995, 1994, 1992, 1991, 1989, 1984, 1975, 1971, 1970, 1966, 1965, 1962, 1961, 1960, 1956, 1955, 1952, 1950, 1948, 1945, 1943, 1940, 1938, 1933, 1927, 1921, 1907, 1903
2126 COUNTRY PL	2006, 2000, 1995, 1994, 1992, 1991, 1989, 1985, 1984, 1980, 1976, 1975, 1971, 1970, 1966, 1965, 1962, 1961, 1960, 1956, 1955, 1952, 1950, 1948, 1945, 1943, 1940, 1938, 1933, 1927, 1921, 1907, 1903

Address Researched	Address Not Identified in Research Source
2126 WOODBURY PL	2006, 2004, 2000, 1995, 1994, 1992, 1991, 1989, 1985, 1984, 1980, 1976, 1975, 1971, 1970, 1966, 1965, 1962, 1961, 1960, 1956, 1955, 1952, 1950, 1948, 1945, 1943, 1940, 1938, 1933, 1927, 1921, 1907, 1903
2126 WOODBURY PL	2017, 2014, 2009, 2004, 1999, 1995, 1994, 1992, 1991, 1989, 1985, 1984, 1980, 1975, 1971, 1970, 1966, 1965, 1962, 1961, 1960, 1956, 1955, 1952, 1950, 1948, 1945, 1943, 1940, 1938, 1933, 1927, 1921, 1907, 1903
2127 WOODBURY PL	2017, 2014, 2009, 2004, 1999, 1994, 1992, 1989, 1984, 1980, 1976, 1975, 1971, 1970, 1966, 1965, 1962, 1961, 1960, 1956, 1955, 1952, 1950, 1948, 1945, 1943, 1940, 1938, 1933, 1927, 1921, 1907, 1903
2127 WOODBURY PL	2006, 2000, 1995, 1992, 1991, 1989, 1985, 1984, 1980, 1976, 1975, 1971, 1970, 1966, 1965, 1962, 1961, 1960, 1956, 1955, 1952, 1950, 1948, 1945, 1943, 1940, 1938, 1933, 1927, 1921, 1907, 1903
2128 COUNTRY PL	2017, 2014, 2009, 2004, 1999, 1995, 1994, 1992, 1989, 1984, 1975, 1971, 1970, 1966, 1965, 1962, 1961, 1960, 1956, 1955, 1952, 1950, 1948, 1945, 1943, 1940, 1938, 1933, 1927, 1921, 1907, 1903
2128 COUNTRY PL	2006, 2000, 1995, 1994, 1992, 1991, 1989, 1985, 1984, 1980, 1976, 1975, 1971, 1970, 1966, 1965, 1962, 1961, 1960, 1956, 1955, 1952, 1950, 1948, 1945, 1943, 1940, 1938, 1933, 1927, 1921, 1907, 1903
2131 COUNTRY PL	2006, 2000, 1995, 1994, 1992, 1991, 1989, 1985, 1984, 1980, 1976, 1975, 1971, 1970, 1966, 1965, 1962, 1961, 1960, 1956, 1955, 1952, 1950, 1948, 1945, 1943, 1940, 1938, 1933, 1927, 1921, 1907, 1903
2131 COUNTRY PL	2017, 2014, 2009, 2004, 1999, 1995, 1994, 1992, 1991, 1989, 1985, 1984, 1980, 1976, 1975, 1971, 1970, 1966, 1965, 1962, 1961, 1960, 1956, 1955, 1952, 1950, 1948, 1945, 1943, 1940, 1938, 1933, 1927, 1921, 1907, 1903
2132 COUNTRY PL	2017, 2014, 2009, 2004, 1999, 1994, 1992, 1989, 1984, 1975, 1971, 1970, 1966, 1965, 1962, 1961, 1960, 1956, 1955, 1952, 1950, 1948, 1945, 1943, 1940, 1938, 1933, 1927, 1921, 1907, 1903
2132 COUNTRY PL	2006, 2000, 1995, 1992, 1991, 1989, 1985, 1984, 1980, 1976, 1975, 1971, 1970, 1966, 1965, 1962, 1961, 1960, 1956, 1955, 1952, 1950, 1948, 1945, 1943, 1940, 1938, 1933, 1927, 1921, 1907, 1903
2134 COUNTRY PL	2006, 2000, 1995, 1994, 1992, 1991, 1989, 1985, 1984, 1980, 1976, 1975, 1971, 1970, 1966, 1965, 1962, 1961, 1960, 1956, 1955, 1952, 1950, 1948, 1945, 1943, 1940, 1938, 1933, 1927, 1921, 1907, 1903
2134 COUNTRY PL	2017, 2014, 2009, 2004, 1999, 1995, 1994, 1992, 1991, 1989, 1984, 1976, 1975, 1971, 1970, 1966, 1965, 1962, 1961, 1960, 1956, 1955, 1952, 1950, 1948, 1945, 1943, 1940, 1938, 1933, 1927, 1921, 1907, 1903
2134 WOODBURY PL	2017, 2014, 2009, 2004, 1999, 1994, 1992, 1989, 1984, 1980, 1975, 1971, 1970, 1966, 1965, 1962, 1961, 1960, 1956, 1955, 1952, 1950, 1948, 1945, 1943, 1940, 1938, 1933, 1927, 1921, 1907, 1903
2134 WOODBURY PL	2006, 2000, 1995, 1992, 1991, 1989, 1985, 1984, 1980, 1976, 1975, 1971, 1970, 1966, 1965, 1962, 1961, 1960, 1956, 1955, 1952, 1950, 1948, 1945, 1943, 1940, 1938, 1933, 1927, 1921, 1907, 1903
2135 COUNTRY PL	2017, 2014, 2009, 2004, 1999, 1995, 1994, 1992, 1989, 1985, 1984, 1976, 1975, 1971, 1970, 1966, 1965, 1962, 1961, 1960, 1956, 1955, 1952, 1950, 1948, 1945, 1943, 1940, 1938, 1933, 1927, 1921, 1907, 1903
2135 COUNTRY PL	2006, 2000, 1995, 1992, 1991, 1989, 1985, 1984, 1980, 1976, 1975, 1971, 1970, 1966, 1965, 1962, 1961, 1960, 1956, 1955, 1952, 1950, 1948, 1945, 1943, 1940, 1938, 1933, 1927, 1921, 1907, 1903
2135 WOODBURY PL	2017, 2014, 2009, 2004, 1999, 1995, 1994, 1992, 1989, 1985, 1984, 1976, 1975, 1971, 1970, 1966, 1965, 1962, 1961, 1960, 1956, 1955, 1952, 1950, 1948, 1945, 1943, 1940, 1938, 1933, 1927, 1921, 1907, 1903

Address Researched	Address Not Identified in Research Source
2135 WOODBURY PL	2006, 2000, 1995, 1994, 1992, 1991, 1989, 1985, 1984, 1980, 1976, 1975, 1971, 1970, 1966, 1965, 1962, 1961, 1960, 1956, 1955, 1952, 1950, 1948, 1945, 1943, 1940, 1938, 1933, 1927, 1921, 1907, 1903
2138 COUNTRY PL	2017, 2014, 2009, 2004, 1999, 1994, 1992, 1989, 1984, 1975, 1971, 1970, 1966, 1965, 1962, 1961, 1960, 1956, 1955, 1952, 1950, 1948, 1945, 1943, 1940, 1938, 1933, 1927, 1921, 1907, 1903
2138 COUNTRY PL	2006, 2000, 1995, 1992, 1991, 1989, 1985, 1984, 1980, 1976, 1975, 1971, 1970, 1966, 1965, 1962, 1961, 1960, 1956, 1955, 1952, 1950, 1948, 1945, 1943, 1940, 1938, 1933, 1927, 1921, 1907, 1903
2140 COUNTRY PL	2006, 2000, 1995, 1994, 1992, 1991, 1989, 1985, 1984, 1980, 1976, 1975, 1971, 1970, 1966, 1965, 1962, 1961, 1960, 1956, 1955, 1952, 1950, 1948, 1945, 1943, 1940, 1938, 1933, 1927, 1921, 1907, 1903
2140 COUNTRY PL	2017, 2014, 2009, 2004, 1999, 1995, 1994, 1992, 1991, 1989, 1985, 1984, 1975, 1971, 1970, 1966, 1965, 1962, 1961, 1960, 1956, 1955, 1952, 1950, 1948, 1945, 1943, 1940, 1938, 1933, 1927, 1921, 1907, 1903
2140 WOODBURY PL	2017, 2014, 2009, 2004, 1999, 1994, 1992, 1989, 1984, 1976, 1975, 1971, 1970, 1966, 1965, 1962, 1961, 1960, 1956, 1955, 1952, 1950, 1948, 1945, 1943, 1940, 1938, 1933, 1927, 1921, 1907, 1903
2140 WOODBURY PL	2006, 2000, 1995, 1992, 1991, 1989, 1985, 1984, 1980, 1976, 1975, 1971, 1970, 1966, 1965, 1962, 1961, 1960, 1956, 1955, 1952, 1950, 1948, 1945, 1943, 1940, 1938, 1933, 1927, 1921, 1907, 1903
2141 COUNTRY PI LSC	2017, 2014, 2009, 2006, 2004, 2000, 1999, 1995, 1994, 1992, 1991, 1989, 1985, 1984, 1980, 1975, 1971, 1970, 1966, 1965, 1962, 1961, 1960, 1956, 1955, 1952, 1950, 1948, 1945, 1943, 1940, 1938, 1933, 1927, 1921, 1907, 1903
2141 COUNTRY PL	2017, 2014, 2009, 2004, 1999, 1994, 1992, 1991, 1989, 1985, 1984, 1976, 1975, 1971, 1970, 1966, 1965, 1962, 1961, 1960, 1956, 1955, 1952, 1950, 1948, 1945, 1943, 1940, 1938, 1933, 1927, 1921, 1907, 1903
2141 COUNTRY PL	2006, 2000, 1995, 1994, 1992, 1991, 1989, 1985, 1984, 1980, 1976, 1975, 1971, 1970, 1966, 1965, 1962, 1961, 1960, 1956, 1955, 1952, 1950, 1948, 1945, 1943, 1940, 1938, 1933, 1927, 1921, 1907, 1903
2141 WOODBURY PL	2017, 2014, 2009, 2004, 1999, 1994, 1992, 1989, 1984, 1975, 1971, 1970, 1966, 1965, 1962, 1961, 1960, 1956, 1955, 1952, 1950, 1948, 1945, 1943, 1940, 1938, 1933, 1927, 1921, 1907, 1903
2141 WOODBURY PL	2006, 2000, 1995, 1992, 1991, 1989, 1985, 1984, 1980, 1976, 1975, 1971, 1970, 1966, 1965, 1962, 1961, 1960, 1956, 1955, 1952, 1950, 1948, 1945, 1943, 1940, 1938, 1933, 1927, 1921, 1907, 1903
2143 COUNTRY PL	2017, 2014, 2009, 2004, 1999, 1995, 1994, 1992, 1991, 1989, 1985, 1984, 1975, 1971, 1970, 1966, 1965, 1962, 1961, 1960, 1956, 1955, 1952, 1950, 1948, 1945, 1943, 1940, 1938, 1933, 1927, 1921, 1907, 1903
2143 COUNTRY PL	2006, 2000, 1995, 1994, 1992, 1991, 1989, 1985, 1984, 1980, 1976, 1975, 1971, 1970, 1966, 1965, 1962, 1961, 1960, 1956, 1955, 1952, 1950, 1948, 1945, 1943, 1940, 1938, 1933, 1927, 1921, 1907, 1903
2144 COUNTRY PL	2017, 2006, 2004, 2000, 1995, 1992, 1991, 1989, 1985, 1984, 1980, 1976, 1975, 1971, 1970, 1966, 1965, 1962, 1961, 1960, 1956, 1955, 1952, 1950, 1948, 1945, 1943, 1940, 1938, 1933, 1927, 1921, 1907, 1903
2144 COUNTRY PL	2017, 2014, 2009, 2004, 1999, 1995, 1994, 1992, 1989, 1984, 1975, 1971, 1970, 1966, 1965, 1962, 1961, 1960, 1956, 1955, 1952, 1950, 1948, 1945, 1943, 1940, 1938, 1933, 1927, 1921, 1907, 1903
2144 WOODBURY PL	2017, 2014, 2009, 2004, 1999, 1994, 1992, 1991, 1989, 1984, 1975, 1971, 1970, 1966, 1965, 1962, 1961, 1960, 1956, 1955, 1952, 1950, 1948, 1945, 1943, 1940, 1938, 1933, 1927, 1921, 1907, 1903

Address Researched	Address Not Identified in Research Source
2144 WOODBURY PL	2006, 2000, 1995, 1992, 1991, 1989, 1985, 1984, 1980, 1976, 1975, 1971, 1970, 1966, 1965, 1962, 1961, 1960, 1956, 1955, 1952, 1950, 1948, 1945, 1943, 1940, 1938, 1933, 1927, 1921, 1907, 1903
2145 COUNTRY PL	2017, 2014, 2009, 2004, 1999, 1995, 1994, 1992, 1991, 1989, 1984, 1980, 1976, 1975, 1971, 1970, 1966, 1965, 1962, 1961, 1960, 1956, 1955, 1952, 1950, 1948, 1945, 1943, 1940, 1938, 1933, 1927, 1921, 1907, 1903
2145 COUNTRY PL	2006, 2000, 1995, 1994, 1992, 1991, 1989, 1985, 1984, 1980, 1976, 1975, 1971, 1970, 1966, 1965, 1962, 1961, 1960, 1956, 1955, 1952, 1950, 1948, 1945, 1943, 1940, 1938, 1933, 1927, 1921, 1907, 1903
2146 COUNTRY PL	2006, 2000, 1995, 1994, 1992, 1991, 1989, 1985, 1984, 1980, 1976, 1975, 1971, 1970, 1966, 1965, 1962, 1961, 1960, 1956, 1955, 1952, 1950, 1948, 1945, 1943, 1940, 1938, 1933, 1927, 1921, 1907, 1903
2146 COUNTRY PL	2017, 2014, 2009, 2006, 2004, 1999, 1995, 1994, 1992, 1991, 1989, 1985, 1984, 1980, 1976, 1975, 1971, 1970, 1966, 1965, 1962, 1961, 1960, 1956, 1955, 1952, 1950, 1948, 1945, 1943, 1940, 1938, 1933, 1927, 1921, 1907, 1903
2147 COUNTRY PL	2017, 2014, 2009, 2004, 1999, 1995, 1994, 1992, 1989, 1984, 1980, 1976, 1975, 1971, 1970, 1966, 1965, 1962, 1961, 1960, 1956, 1955, 1952, 1950, 1948, 1945, 1943, 1940, 1938, 1933, 1927, 1921, 1907, 1903
2147 COUNTRY PL	2009, 2006, 2000, 1999, 1995, 1994, 1992, 1991, 1989, 1985, 1984, 1980, 1976, 1975, 1971, 1970, 1966, 1965, 1962, 1961, 1960, 1956, 1955, 1952, 1950, 1948, 1945, 1943, 1940, 1938, 1933, 1927, 1921, 1907, 1903
2147 WOODBURY PL	2017, 2014, 2009, 2006, 2004, 1999, 1995, 1994, 1992, 1991, 1989, 1984, 1975, 1971, 1970, 1966, 1965, 1962, 1961, 1960, 1956, 1955, 1952, 1950, 1948, 1945, 1943, 1940, 1938, 1933, 1927, 1921, 1907, 1903
2147 WOODBURY PL	2006, 2000, 1995, 1994, 1992, 1991, 1989, 1985, 1984, 1980, 1976, 1975, 1971, 1970, 1966, 1965, 1962, 1961, 1960, 1956, 1955, 1952, 1950, 1948, 1945, 1943, 1940, 1938, 1933, 1927, 1921, 1907, 1903
2148 WOODBURY PL	2006, 2000, 1995, 1992, 1991, 1989, 1985, 1984, 1980, 1976, 1975, 1971, 1970, 1966, 1965, 1962, 1961, 1960, 1956, 1955, 1952, 1950, 1948, 1945, 1943, 1940, 1938, 1933, 1927, 1921, 1907, 1903
2148 WOODBURY PL	2017, 2014, 2009, 2004, 1999, 1994, 1992, 1989, 1984, 1980, 1975, 1971, 1970, 1966, 1965, 1962, 1961, 1960, 1956, 1955, 1952, 1950, 1948, 1945, 1943, 1940, 1938, 1933, 1927, 1921, 1907, 1903
2150 COUNTRY PL	2017, 2014, 2009, 2004, 1999, 1995, 1994, 1992, 1991, 1989, 1985, 1984, 1975, 1971, 1970, 1966, 1965, 1962, 1961, 1960, 1956, 1955, 1952, 1950, 1948, 1945, 1943, 1940, 1938, 1933, 1927, 1921, 1907, 1903
2150 COUNTRY PL	2009, 2006, 2000, 1999, 1995, 1994, 1992, 1991, 1989, 1985, 1984, 1980, 1976, 1975, 1971, 1970, 1966, 1965, 1962, 1961, 1960, 1956, 1955, 1952, 1950, 1948, 1945, 1943, 1940, 1938, 1933, 1927, 1921, 1907, 1903
2151 COUNTRY PL	2006, 2000, 1995, 1992, 1991, 1989, 1985, 1984, 1980, 1976, 1975, 1971, 1970, 1966, 1965, 1962, 1961, 1960, 1956, 1955, 1952, 1950, 1948, 1945, 1943, 1940, 1938, 1933, 1927, 1921, 1907, 1903
2151 COUNTRY PL	2017, 2014, 2009, 2004, 1999, 1995, 1994, 1992, 1991, 1989, 1984, 1975, 1971, 1970, 1966, 1965, 1962, 1961, 1960, 1956, 1955, 1952, 1950, 1948, 1945, 1943, 1940, 1938, 1933, 1927, 1921, 1907, 1903
2151 WOODBURY PL	2017, 2014, 2009, 2006, 2004, 2000, 1999, 1994, 1992, 1991, 1989, 1985, 1984, 1980, 1976, 1975, 1971, 1970, 1966, 1965, 1962, 1961, 1960, 1956, 1955, 1952, 1950, 1948, 1945, 1943, 1940, 1938, 1933, 1927, 1921, 1907, 1903
2152 COUNTRY PL	2017, 2014, 2009, 2004, 1999, 1995, 1994, 1992, 1989, 1984, 1975, 1971, 1970, 1966, 1965, 1962, 1961, 1960, 1956, 1955, 1952, 1950, 1948, 1945, 1943, 1940, 1938, 1933, 1927, 1921, 1907, 1903

Address Researched	Address Not Identified in Research Source
2152 COUNTRY PL	2006, 2000, 1995, 1994, 1992, 1991, 1989, 1985, 1984, 1980, 1976, 1975, 1971, 1970, 1966, 1965, 1962, 1961, 1960, 1956, 1955, 1952, 1950, 1948, 1945, 1943, 1940, 1938, 1933, 1927, 1921, 1907, 1903
2153 COUNTRY PL	2006, 2004, 2000, 1995, 1994, 1992, 1991, 1989, 1985, 1984, 1980, 1976, 1975, 1971, 1970, 1966, 1965, 1962, 1961, 1960, 1956, 1955, 1952, 1950, 1948, 1945, 1943, 1940, 1938, 1933, 1927, 1921, 1907, 1903
2153 COUNTRY PL	2017, 2014, 2009, 2004, 1999, 1995, 1994, 1992, 1991, 1989, 1985, 1984, 1980, 1976, 1975, 1971, 1970, 1966, 1965, 1962, 1961, 1960, 1956, 1955, 1952, 1950, 1948, 1945, 1943, 1940, 1938, 1933, 1927, 1921, 1907, 1903
2154 WOODBURY PL	2017, 2014, 2009, 2004, 1999, 1995, 1994, 1992, 1989, 1984, 1976, 1975, 1971, 1970, 1966, 1965, 1962, 1961, 1960, 1956, 1955, 1952, 1950, 1948, 1945, 1943, 1940, 1938, 1933, 1927, 1921, 1907, 1903
2154 WOODBURY PL	2017, 2006, 2000, 1995, 1992, 1991, 1989, 1985, 1984, 1980, 1976, 1975, 1971, 1970, 1966, 1965, 1962, 1961, 1960, 1956, 1955, 1952, 1950, 1948, 1945, 1943, 1940, 1938, 1933, 1927, 1921, 1907, 1903
2156 COUNTRY PL	2006, 2000, 1995, 1992, 1991, 1989, 1985, 1984, 1980, 1976, 1975, 1971, 1970, 1966, 1965, 1962, 1961, 1960, 1956, 1955, 1952, 1950, 1948, 1945, 1943, 1940, 1938, 1933, 1927, 1921, 1907, 1903
2156 COUNTRY PL	2017, 2014, 2009, 2004, 1999, 1994, 1992, 1989, 1984, 1980, 1975, 1971, 1970, 1966, 1965, 1962, 1961, 1960, 1956, 1955, 1952, 1950, 1948, 1945, 1943, 1940, 1938, 1933, 1927, 1921, 1907, 1903
2157 COUNTRY PL	2017, 2014, 2009, 2004, 1999, 1995, 1994, 1992, 1991, 1989, 1984, 1976, 1975, 1971, 1970, 1966, 1965, 1962, 1961, 1960, 1956, 1955, 1952, 1950, 1948, 1945, 1943, 1940, 1938, 1933, 1927, 1921, 1907, 1903
2157 COUNTRY PL	2017, 2006, 2000, 1995, 1992, 1991, 1989, 1985, 1984, 1980, 1976, 1975, 1971, 1970, 1966, 1965, 1962, 1961, 1960, 1956, 1955, 1952, 1950, 1948, 1945, 1943, 1940, 1938, 1933, 1927, 1921, 1907, 1903
2158 COUNTRY PL	2006, 2000, 1995, 1994, 1992, 1991, 1989, 1985, 1984, 1980, 1976, 1975, 1971, 1970, 1966, 1965, 1962, 1961, 1960, 1956, 1955, 1952, 1950, 1948, 1945, 1943, 1940, 1938, 1933, 1927, 1921, 1907, 1903
2158 COUNTRY PL	2017, 2014, 2009, 2004, 1999, 1995, 1994, 1992, 1989, 1984, 1976, 1975, 1971, 1970, 1966, 1965, 1962, 1961, 1960, 1956, 1955, 1952, 1950, 1948, 1945, 1943, 1940, 1938, 1933, 1927, 1921, 1907, 1903
2159 COUNTRY PL	2017, 2014, 2009, 2004, 1999, 1995, 1994, 1992, 1991, 1989, 1985, 1984, 1976, 1975, 1971, 1970, 1966, 1965, 1962, 1961, 1960, 1956, 1955, 1952, 1950, 1948, 1945, 1943, 1940, 1938, 1933, 1927, 1921, 1907, 1903
2159 COUNTRY PL	2006, 2000, 1995, 1992, 1991, 1989, 1985, 1984, 1980, 1976, 1975, 1971, 1970, 1966, 1965, 1962, 1961, 1960, 1956, 1955, 1952, 1950, 1948, 1945, 1943, 1940, 1938, 1933, 1927, 1921, 1907, 1903
2162 COUNTRY PL	2006, 2000, 1995, 1994, 1992, 1991, 1989, 1985, 1984, 1980, 1976, 1975, 1971, 1970, 1966, 1965, 1962, 1961, 1960, 1956, 1955, 1952, 1950, 1948, 1945, 1943, 1940, 1938, 1933, 1927, 1921, 1907, 1903
2162 COUNTRY PL	2017, 2014, 2009, 2004, 1999, 1994, 1992, 1989, 1984, 1975, 1971, 1970, 1966, 1965, 1962, 1961, 1960, 1956, 1955, 1952, 1950, 1948, 1945, 1943, 1940, 1938, 1933, 1927, 1921, 1907, 1903
2164 COUNTRY PL	2017, 2014, 2009, 2004, 1999, 1994, 1992, 1989, 1984, 1980, 1975, 1971, 1970, 1966, 1965, 1962, 1961, 1960, 1956, 1955, 1952, 1950, 1948, 1945, 1943, 1940, 1938, 1933, 1927, 1921, 1907, 1903
2164 COUNTRY PL	2006, 2000, 1995, 1992, 1991, 1989, 1985, 1984, 1980, 1976, 1975, 1971, 1970, 1966, 1965, 1962, 1961, 1960, 1956, 1955, 1952, 1950, 1948, 1945, 1943, 1940, 1938, 1933, 1927, 1921, 1907, 1903

Address Researched	Address Not Identified in Research Source
2168 COUNTRY PL	2006, 2000, 1995, 1994, 1992, 1991, 1989, 1985, 1984, 1980, 1976, 1975, 1971, 1970, 1966, 1965, 1962, 1961, 1960, 1956, 1955, 1952, 1950, 1948, 1945, 1943, 1940, 1938, 1933, 1927, 1921, 1907, 1903
2168 COUNTRY PL	2017, 2014, 2009, 2004, 1999, 1995, 1994, 1992, 1991, 1989, 1985, 1984, 1976, 1975, 1971, 1970, 1966, 1965, 1962, 1961, 1960, 1956, 1955, 1952, 1950, 1948, 1945, 1943, 1940, 1938, 1933, 1927, 1921, 1907, 1903
2170 COUNTRY PL	2017, 2014, 2009, 2004, 1999, 1995, 1994, 1992, 1991, 1989, 1985, 1984, 1980, 1976, 1975, 1971, 1970, 1966, 1965, 1962, 1961, 1960, 1956, 1955, 1952, 1950, 1948, 1945, 1943, 1940, 1938, 1933, 1927, 1921, 1907, 1903
2170 COUNTRY PL	2006, 2000, 1995, 1994, 1992, 1991, 1989, 1985, 1984, 1980, 1976, 1975, 1971, 1970, 1966, 1965, 1962, 1961, 1960, 1956, 1955, 1952, 1950, 1948, 1945, 1943, 1940, 1938, 1933, 1927, 1921, 1907, 1903
401 ROBIN HILL LN	2006, 2000, 1995, 1994, 1992, 1991, 1989, 1985, 1984, 1980, 1976, 1975, 1971, 1970, 1966, 1965, 1962, 1961, 1960, 1956, 1955, 1952, 1950, 1948, 1945, 1943, 1940, 1938, 1933, 1927, 1921, 1907, 1903
401 ROBIN HILL LN	2017, 2014, 2009, 2004, 2000, 1999, 1995, 1994, 1992, 1989, 1985, 1984, 1980, 1976, 1975, 1971, 1970, 1966, 1965, 1962, 1961, 1960, 1956, 1955, 1952, 1950, 1948, 1945, 1943, 1940, 1938, 1933, 1927, 1921, 1907, 1903
401 ROBINHILL LN	2017, 2014, 2009, 2006, 2004, 1999, 1995, 1994, 1992, 1991, 1989, 1985, 1984, 1980, 1976, 1975, 1971, 1970, 1966, 1965, 1962, 1961, 1960, 1956, 1955, 1952, 1950, 1948, 1945, 1943, 1940, 1938, 1933, 1927, 1921, 1907, 1903
402 ROBIN HILL LN	2017, 2014, 2009, 2004, 2000, 1999, 1995, 1994, 1992, 1991, 1989, 1985, 1984, 1980, 1976, 1975, 1971, 1970, 1966, 1965, 1962, 1961, 1960, 1956, 1955, 1952, 1950, 1948, 1945, 1943, 1940, 1938, 1933, 1927, 1921, 1907, 1903
402 ROBIN HILL LN	2006, 2000, 1995, 1994, 1992, 1991, 1989, 1985, 1984, 1980, 1976, 1975, 1971, 1970, 1966, 1965, 1962, 1961, 1960, 1956, 1955, 1952, 1950, 1948, 1945, 1943, 1940, 1938, 1933, 1927, 1921, 1907, 1903
402 ROBINHILL LN	2017, 2014, 2009, 2006, 2004, 1999, 1995, 1994, 1992, 1991, 1989, 1985, 1984, 1980, 1976, 1975, 1971, 1970, 1966, 1965, 1962, 1961, 1960, 1956, 1955, 1952, 1950, 1948, 1945, 1943, 1940, 1938, 1933, 1927, 1921, 1907, 1903
410 ROBIN HILL LN	2017, 2014, 2009, 2004, 2000, 1999, 1995, 1994, 1992, 1991, 1989, 1984, 1980, 1976, 1975, 1971, 1970, 1966, 1965, 1962, 1961, 1960, 1956, 1955, 1952, 1950, 1948, 1945, 1943, 1940, 1938, 1933, 1927, 1921, 1907, 1903
410 ROBIN HILL LN	2006, 2000, 1995, 1994, 1992, 1991, 1989, 1985, 1984, 1980, 1976, 1975, 1971, 1970, 1966, 1965, 1962, 1961, 1960, 1956, 1955, 1952, 1950, 1948, 1945, 1943, 1940, 1938, 1933, 1927, 1921, 1907, 1903
410 ROBINHILL LN	2017, 2014, 2009, 2006, 2004, 1999, 1995, 1994, 1992, 1991, 1989, 1985, 1984, 1976, 1975, 1971, 1970, 1966, 1965, 1962, 1961, 1960, 1956, 1955, 1952, 1950, 1948, 1945, 1943, 1940, 1938, 1933, 1927, 1921, 1907, 1903
414 ROBIN HILL LN	2017, 2014, 2009, 2004, 2000, 1999, 1994, 1992, 1989, 1984, 1980, 1976, 1975, 1971, 1970, 1966, 1965, 1962, 1961, 1960, 1956, 1955, 1952, 1950, 1948, 1945, 1943, 1940, 1938, 1933, 1927, 1921, 1907, 1903
414 ROBIN HILL LN	2006, 2000, 1995, 1992, 1991, 1989, 1985, 1984, 1980, 1976, 1975, 1971, 1970, 1966, 1965, 1962, 1961, 1960, 1956, 1955, 1952, 1950, 1948, 1945, 1943, 1940, 1938, 1933, 1927, 1921, 1907, 1903
414 ROBINHILL LN	2017, 2014, 2009, 2006, 2004, 1999, 1995, 1994, 1992, 1991, 1989, 1985, 1984, 1980, 1976, 1975, 1971, 1970, 1966, 1965, 1962, 1961, 1960, 1956, 1955, 1952, 1950, 1948, 1945, 1943, 1940, 1938, 1933, 1927, 1921, 1907, 1903
430 ROBIN HILL LN	2017, 2014, 2009, 2004, 2000, 1999, 1994, 1992, 1991, 1989, 1984, 1980, 1976, 1975, 1971, 1970, 1966, 1965, 1962, 1961, 1960, 1956, 1955, 1952, 1950, 1948, 1945, 1943, 1940, 1938, 1933, 1927, 1921, 1907, 1903

Address Researched	Address Not Identified in Research Source
430 ROBIN HILL LN	2006, 2000, 1995, 1992, 1991, 1989, 1985, 1984, 1980, 1976, 1975, 1971, 1970, 1966, 1965, 1962, 1961, 1960, 1956, 1955, 1952, 1950, 1948, 1945, 1943, 1940, 1938, 1933, 1927, 1921, 1907, 1903
430 ROBINHILL LN	2017, 2014, 2009, 2006, 2004, 1999, 1995, 1994, 1992, 1991, 1989, 1985, 1984, 1976, 1975, 1971, 1970, 1966, 1965, 1962, 1961, 1960, 1956, 1955, 1952, 1950, 1948, 1945, 1943, 1940, 1938, 1933, 1927, 1921, 1907, 1903
430 ROBINHTILL LN	2017, 2014, 2009, 2006, 2004, 2000, 1999, 1995, 1994, 1992, 1989, 1985, 1984, 1980, 1976, 1975, 1971, 1970, 1966, 1965, 1962, 1961, 1960, 1956, 1955, 1952, 1950, 1948, 1945, 1943, 1940, 1938, 1933, 1927, 1921, 1907, 1903
444 ROBIN HILL LN	2017, 2014, 2009, 2004, 2000, 1999, 1995, 1994, 1992, 1989, 1984, 1980, 1976, 1975, 1971, 1970, 1966, 1965, 1962, 1961, 1960, 1956, 1955, 1952, 1950, 1948, 1945, 1943, 1940, 1938, 1933, 1927, 1921, 1907, 1903
444 ROBIN HILL LN	2006, 2000, 1995, 1992, 1991, 1989, 1985, 1984, 1980, 1976, 1975, 1971, 1970, 1966, 1965, 1962, 1961, 1960, 1956, 1955, 1952, 1950, 1948, 1945, 1943, 1940, 1938, 1933, 1927, 1921, 1907, 1903
444 ROBINHILL LN	2017, 2014, 2009, 2006, 2004, 1999, 1995, 1994, 1992, 1991, 1989, 1985, 1984, 1976, 1975, 1971, 1970, 1966, 1965, 1962, 1961, 1960, 1956, 1955, 1952, 1950, 1948, 1945, 1943, 1940, 1938, 1933, 1927, 1921, 1907, 1903
461 ROBIN HILL LN	2017, 2014, 2009, 2004, 2000, 1999, 1994, 1992, 1991, 1989, 1985, 1984, 1980, 1976, 1975, 1971, 1970, 1966, 1965, 1962, 1961, 1960, 1956, 1955, 1952, 1950, 1948, 1945, 1943, 1940, 1938, 1933, 1927, 1921, 1907, 1903
461 ROBIN HILL LN	2006, 2000, 1995, 1992, 1991, 1989, 1985, 1984, 1980, 1976, 1975, 1971, 1970, 1966, 1965, 1962, 1961, 1960, 1956, 1955, 1952, 1950, 1948, 1945, 1943, 1940, 1938, 1933, 1927, 1921, 1907, 1903
461 ROBINHILL LN	2017, 2014, 2009, 2006, 2004, 1999, 1995, 1994, 1992, 1991, 1989, 1985, 1984, 1980, 1976, 1975, 1971, 1970, 1966, 1965, 1962, 1961, 1960, 1956, 1955, 1952, 1950, 1948, 1945, 1943, 1940, 1938, 1933, 1927, 1921, 1907, 1903
467 ROBIN HILL LN	2017, 2014, 2009, 2004, 2000, 1999, 1995, 1994, 1992, 1991, 1989, 1984, 1980, 1975, 1971, 1970, 1966, 1965, 1962, 1961, 1960, 1956, 1955, 1952, 1950, 1948, 1945, 1943, 1940, 1938, 1933, 1927, 1921, 1907, 1903
467 ROBIN HILL LN	2006, 2000, 1995, 1992, 1991, 1989, 1985, 1984, 1980, 1976, 1975, 1971, 1970, 1966, 1965, 1962, 1961, 1960, 1956, 1955, 1952, 1950, 1948, 1945, 1943, 1940, 1938, 1933, 1927, 1921, 1907, 1903
467 ROBINHILL LN	2017, 2014, 2009, 2006, 2004, 1999, 1995, 1994, 1992, 1991, 1989, 1985, 1984, 1976, 1975, 1971, 1970, 1966, 1965, 1962, 1961, 1960, 1956, 1955, 1952, 1950, 1948, 1945, 1943, 1940, 1938, 1933, 1927, 1921, 1907, 1903
471 ROBIN HILL LN	2017, 2014, 2009, 2004, 2000, 1999, 1995, 1994, 1992, 1991, 1989, 1985, 1984, 1980, 1976, 1975, 1971, 1970, 1966, 1965, 1962, 1961, 1960, 1956, 1955, 1952, 1950, 1948, 1945, 1943, 1940, 1938, 1933, 1927, 1921, 1907, 1903
471 ROBIN HILL LN	2006, 2000, 1995, 1994, 1992, 1991, 1989, 1985, 1984, 1980, 1976, 1975, 1971, 1970, 1966, 1965, 1962, 1961, 1960, 1956, 1955, 1952, 1950, 1948, 1945, 1943, 1940, 1938, 1933, 1927, 1921, 1907, 1903
471 ROBINHILL LN	2017, 2014, 2009, 2006, 2004, 1999, 1995, 1994, 1992, 1991, 1989, 1985, 1984, 1980, 1976, 1975, 1971, 1970, 1966, 1965, 1962, 1961, 1960, 1956, 1955, 1952, 1950, 1948, 1945, 1943, 1940, 1938, 1933, 1927, 1921, 1907, 1903
473 ROBIN HILL LN	2017, 2014, 2009, 2004, 2000, 1999, 1995, 1994, 1992, 1991, 1989, 1985, 1984, 1980, 1976, 1975, 1971, 1970, 1966, 1965, 1962, 1961, 1960, 1956, 1955, 1952, 1950, 1948, 1945, 1943, 1940, 1938, 1933, 1927, 1921, 1907, 1903
473 ROBIN HILL LN	2006, 2000, 1995, 1994, 1992, 1991, 1989, 1985, 1984, 1980, 1976, 1975, 1971, 1970, 1966, 1965, 1962, 1961, 1960, 1956, 1955, 1952, 1950, 1948, 1945, 1943, 1940, 1938, 1933, 1927, 1921, 1907, 1903

### **Address Researched**

### **Address Not Identified in Research Source**

473 ROBINHILL LN

2017, 2014, 2009, 2006, 2004, 1999, 1995, 1994, 1992, 1991, 1989, 1985, 1984, 1976, 1975, 1971, 1970, 1966, 1965, 1962, 1961, 1960, 1956, 1955, 1952, 1950, 1948, 1945, 1943, 1940, 1938, 1933, 1927, 1921, 1907, 1903

### TARGET PROPERTY: ADDRESS NOT IDENTIFIED IN RESEARCH SOURCE

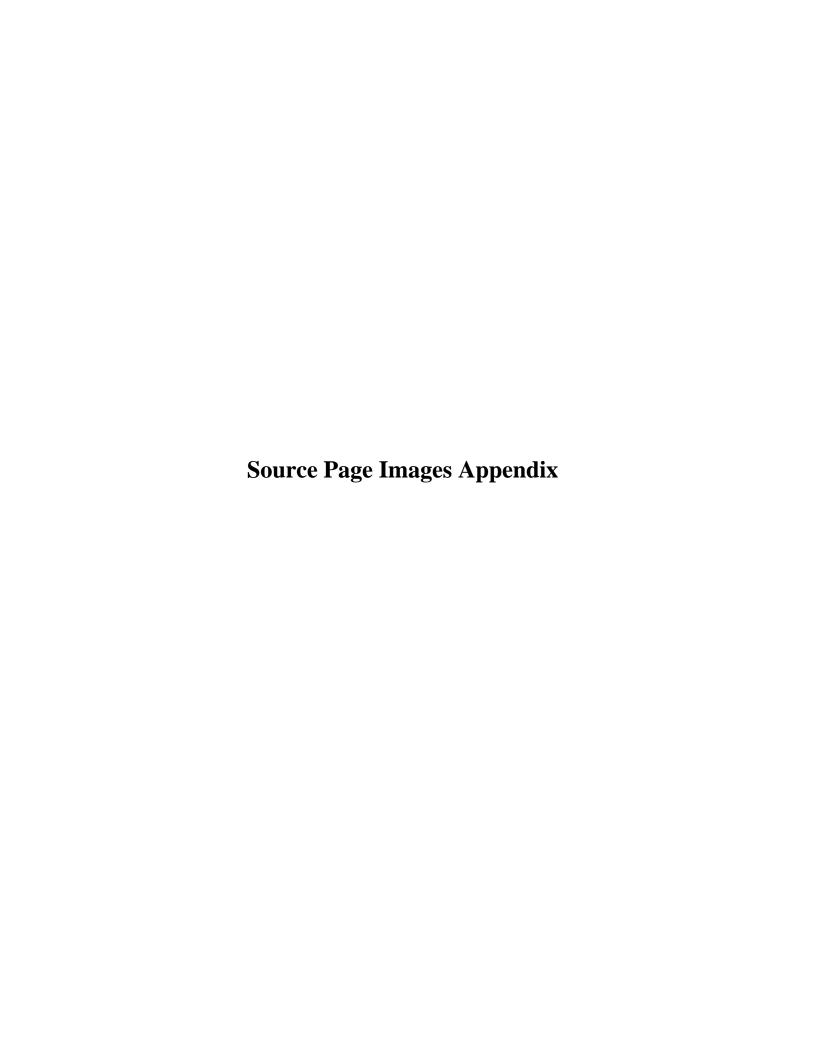
The following Target Property addresses were researched for this report, and the addresses were not identified in the research source.

#### **Address Researched**

#### **Address Not Identified in Research Source**

2085 N Iris Ln

2017, 1995, 1992, 1989, 1984, 1975, 1971, 1970, 1966, 1965, 1962, 1961, 1960, 1956, 1955, 1952, 1950, 1948, 1945, 1943, 1940, 1938, 1933, 1927, 1921, 1907, 1903



# N IRIS LN 2006


<u>Adjoining</u>

TP

Haines Company, Inc.

Source

### COUNTRY PL 2006



TP Adjoining Source
- Haines Company, Inc.

# N BROADWAY ST 2006

08 I BROADWAY	SAN DIEGO NORTH	THE HAINES	DIRECTORY	2006	
	SAN DIEGO NORTH    2005   Huldries Christman   00   4	166 **ABUNDON 760-144-1805 *6 ** **ATLAS SALES \$85-582-260 ** **ATLAS SALES \$85-582-260 ** **ATLAS SALES \$85-582-260 ** **ERET NO 500 ** **ATLAS SALES SALES ** **ATLAS SALES SALES ** **ATLAS SALES ** **ATLAS SALES S	1942	TILTING T DR	1491

<u>TP</u> <u>Adjoining</u>

<u>Source</u>

Haines Company, Inc.

# **ROBIN HILL LN 2006**

## ABBORNAME BROWNERS   STATE   STATE
## ALLEGEN OF STATE O
*** HAMILTONLN  2004 - CLAPSE wires  2004 - STAFFAR wires  2004 - STAFFAR wires  2005 - STAFFAR wires  2006 - STAFFAR wires  2007 -

TP Adjoining Source
- Haines Company, Inc.

# WOODBURY PL 2006

	1100.	DBUKT FL	2000		4
202		<b>~</b>			
862 WISTERIA AVE SAN DIEGO NORTH	THE HAINES	DIRECTORY	2006		
## SAN DIEGO NORTH  ## STERIA AVE  SAN DIEGO NORTH  ## SAN DIEGO N	\$252 \$ \$ \$ \$ \$ \$ \$ \$ \$ \$ \$ \$ \$ \$ \$ \$ \$ \$	WOMACK LN 92028 FALLBROOK  WEALTH CODE 4  X OLD STAGE RD  321	2006  2008  2008  2008  2019  2008  2019  2008  2019  2008  2019  2008  2019	1763	