Table 1: Special Status Plant Species Potentially Occurring on the Project Site

Scientific Name	Common Name	Status (Federal/State /CRPR)	Primary Habitat Associations/ Life Form/ Blooming Period/ Elevation Range (feet)	Potential to Occur
Abronia villosa var. aurita	chaparral sand- verbena	None/None/1B.1	Chaparral, Coastal scrub, Desert dunes; sandy/annual herb/(Jan)Mar-Sep/246-5,245	Not expected to occur. The project site lacks suitable habitat for this species.
Allium munzii	Munz's onion	FE/ST/1B.1	Chaparral, Cismontane woodland, Coastal scrub, Pinyon and juniper woodland, Valley and foothill grassland; mesic, clay/perennial bulbiferous herb/Mar–May/974–3,510	Not expected to occur. The project site lacks suitable habitat (mesic conditions or clay soils) for this species.
Ambrosia pumila	San Diego ambrosia	FE/None/1B.1	Chaparral, Coastal scrub, Valley and foothill grassland, Vernal pools; sandy loam or clay, often in disturbed areas, sometimes alkaline/perennial rhizomatous herb/Apr-Oct/66-1,360	Not expected to occur. The site is outside of the species' known elevation range.
Arenaria paludicola	marsh sandwort	FE/SE/1B.1	Marshes and swamps (freshwater or brackish); sandy, openings/perennial stoloniferous herb/May-Aug/10-560	Not expected to occur. The site is outside of the species' known elevation range.
Artemisia palmeri	San Diego sagewort	None/None/4.2	Chaparral, Coastal scrub, Riparian forest, Riparian scrub, Riparian woodland; sandy, mesic/perennial deciduous shrub/(Feb)May-Sep/49-3,000	Not expected to occur. The project site lacks suitable habitat for this species.
Asplenium vespertinum	western spleenwort	None/None/4.2	Chaparral, Cismontane woodland, Coastal scrub; rocky/perennial rhizomatous herb/Feb-June/591-3,280	Not expected to occur. The project site lacks suitable habitat for this species.
Astragalus hornii var. hornii	Horn's milk- vetch	None/None/1B.1	Meadows and seeps, Playas; lake margins, alkaline/annual herb/May-Oct/197-2,785	Not expected to occur. The project site lacks suitable habitat for this species.
Atriplex coronata var. notatior	San Jacinto Valley crownscale	FE/None/1B.1	Playas, Valley and foothill grassland (mesic), Vernal pools; alkaline/annual herb/Apr-Aug/456-1,640	Not expected to occur. The project site lacks suitable habitat (mesic conditions or alkaline soils for this species.
Atriplex pacifica	South Coast saltscale	None/None/1B.2	Coastal bluff scrub, Coastal dunes, Coastal scrub, Playas/annual herb/Mar-Oct/0-460	Not expected to occur. The site is outside of the species' known elevation range.
Atriplex parishii	Parish's brittlescale	None/None/1B.1	Chenopod scrub, Playas, Vernal pools; alkaline/annual herb/June-Oct/82-6,230	Not expected to occur. The project site lacks suitable habitat for this species.
Atriplex serenana var. davidsonii	Davidson's saltscale	None/None/1B.2	Coastal bluff scrub, Coastal scrub; alkaline/annual herb/Apr- Oct/33-655	Not expected to occur. The site is outside of the species' known elevation range.
Berberis nevinii	Nevin's barberry	FE/SE/1B.1	Chaparral, Cismontane woodland, Coastal scrub, Riparian scrub; sandy or gravelly/perennial evergreen shrub/(Feb)Mar–June/230–2,705	Not expected to occur. The project site lacks suitable habitat for this species.
Brodiaea filifolia	thread- leaved brodiaea	FT/SE/1B.1	Chaparral (openings), Cismontane woodland, Coastal scrub, Playas, Valley and foothill grassland, Vernal pools; often clay/perennial bulbiferous herb/Mar-June/82-3,670	Not expected to occur. The project site lacks suitable habitat (clay soils) for this species.

Scientific Name	Common Name	Status (Federal/State /CRPR)	Primary Habitat Associations/ Life Form/ Blooming Period/ Elevation Range (feet)	Potential to Occur
Calochortus plummerae	Plummer's mariposa lily	None/None/4.2	Chaparral, Cismontane woodland, Coastal scrub, Lower montane coniferous forest, Valley and foothill grassland; granitic, rocky/perennial bulbiferous herb/May–July/328–5,575	Not expected to occur. The project site lacks suitable habitat (granitic or rocky soils) for this species.
Carex comosa	bristly sedge	None/None/2B.1	Coastal prairie, Marshes and swamps (lake margins), Valley and foothill grassland/perennial rhizomatous herb/May–Sep/0–2,050	Not expected to occur. The project site lacks suitable habitat (native grassland or mesic conditions) for this species.
Caulanthus simulans	Payson's jewelflower	None/None/4.2	Chaparral, Coastal scrub; sandy, granitic/annual herb/(Feb)Mar-May(June)/295-7,215	Not expected to occur. The project site lacks suitable habitat for this species.
Centromadia pungens ssp. laevis	smooth tarplant	None/None/1B.1	Chenopod scrub, Meadows and seeps, Playas, Riparian woodland, Valley and foothill grassland; alkaline/annual herb/Apr-Sep/0-2,095	Moderate potential to occur. This species was documented 3.4 miles from the project site in 2013. The project site contains grassland vegetation but no seeps or playas. Species is known to occur in disturbed settings.
Chloropyron maritimum ssp. maritimum	salt marsh bird's-beak	FE/SE/1B.2	Coastal dunes, Marshes and swamps (coastal salt)/annual herb (hemiparasitic)/May-Oct(Nov)/0-100	Not expected to occur. The site is outside of the species' known elevation range.
Chorizanthe leptotheca	Peninsular spineflower	None/None/4.2	Chaparral, Coastal scrub, Lower montane coniferous forest; alluvial fan, granitic/annual herb/May-Aug/984-6,230	Not expected to occur. The project site lacks suitable habitat for this species.
Chorizanthe parryi var. parryi	Parry's spineflower	None/None/1B.1	Chaparral, Cismontane woodland, Coastal scrub, Valley and foothill grassland; sandy or rocky, openings/annual herb/Apr–June/902–4,000	Not expected to occur. The project site lacks suitable habitat (sandy or rocky opening) for this species.
Chorizanthe polygonoides var. longispina	long-spined spineflower	None/None/1B.2	Chaparral, Coastal scrub, Meadows and seeps, Valley and foothill grassland, Vernal pools; often clay/annual herb/Apr–July/98–5,015	Not expected to occur. The project site lacks suitable habitat (vernal pools or clay soils) for this species.
Convolvulus simulans	small- flowered morning- glory	None/None/4.2	Chaparral (openings), Coastal scrub, Valley and foothill grassland; clay, serpentinite seeps/annual herb/Mar–July/98–2,425	Not expected to occur. The project site lacks suitable habitat (clay or serpentine soils) for this species.
Cuscuta obtusiflora var. glandulosa	Peruvian dodder	None/None/2B.2	Marshes and swamps (freshwater)/annual vine (parasitic)/July-Oct/49-920	Not expected to occur. The site is outside of the species' known elevation range.
Cylindropunti a californica var. californica	snake cholla	None/None/1B.1	Chaparral, Coastal scrub/perennial stem succulent/Apr-May/98-490	Not expected to occur. The site is outside of the species' known elevation range.

Scientific Name	Common Name	Status (Federal/State /CRPR)	Primary Habitat Associations/ Life Form/ Blooming Period/ Elevation Range (feet)	Potential to Occur
Deinandra paniculata	paniculate tarplant	None/None/4.2	Coastal scrub, Valley and foothill grassland, Vernal pools; usually vernally mesic, sometimes sandy/annual herb/(Mar)Apr-Nov(Dec)/82-3,080	Moderate potential to occur. The project site contains grassland vegetation that could provide suitable habitat for this species; however vernal pools are absent from the project site. Species is known to occur in disturbed settings.
Dodecahema leptoceras	slender- horned spineflower	FE/SE/1B.1	Chaparral, Cismontane woodland, Coastal scrub (alluvial fan); sandy/annual herb/Apr-June/656-2,490	Not expected to occur. The project site lacks suitable habitat for this species.
Dudleya multicaulis	many- stemmed dudleya	None/None/1B.2	Chaparral, Coastal scrub, Valley and foothill grassland; often clay/perennial herb/Apr-July/49-2,590	Not expected to occur. The project site lacks suitable habitat (clay soils) for this species.
Eriastrum densifolium ssp. sanctorum	Santa Ana River woollystar	FE/SE/1B.1	Chaparral, Coastal scrub (alluvial fan); sandy or gravelly/perennial herb/Apr-Sep/299-2,000	Not expected to occur. The project site lacks suitable habitat for this species.
Galium californicum ssp. primum	Alvin Meadow bedstraw	None/None/1B.2	Chaparral, Lower montane coniferous forest; granitic, sandy/perennial herb/May-July/4,425-5,575	Not expected to occur. The site is outside of the species' known elevation range.
Harpagonella palmeri	Palmer's grapplingho ok	None/None/4.2	Chaparral, Coastal scrub, Valley and foothill grassland; Clay; open grassy areas within shrubland/annual herb/Mar–May/66–3,130	Not expected to occur. The project site lacks suitable habitat (clay soils) for this species.
Helianthus nuttallii ssp. parishii	Los Angeles sunflower	None/None/1A	Marshes and swamps (coastal salt and freshwater)/perennial rhizomatous herb/Aug-Oct/33-5,000	Not expected to occur. The project site lacks suitable habitat for this species.
Hordeum intercedens	vernal barley	None/None/3.2	Coastal dunes, Coastal scrub, Valley and foothill grassland (saline flats and depressions), Vernal pools/annual herb/Mar–June/16-3,280	Not expected to occur. The project site lacks suitable habitat (saline soils or depressions) for this species.
Horkelia cuneata var. puberula	mesa horkelia	None/None/1B.1	Chaparral (maritime), Cismontane woodland, Coastal scrub; sandy or gravelly/perennial herb/Feb-July(Sep)/230-2,655	Not expected to occur. The project site lacks suitable habitat for this species.
Imperata brevifolia	California satintail	None/None/2B.1	Chaparral, Coastal scrub, Mojavean desert scrub, Meadows and seeps (often alkali), Riparian scrub; mesic/perennial rhizomatous herb/Sep-May/0-3,985	Not expected to occur. The project site lacks suitable habitat for this species.
Lasthenia glabrata ssp. coulteri	Coulter's goldfields	None/None/1B.1	Marshes and swamps (coastal salt), Playas, Vernal pools/annual herb/Feb-June/3-4,000	Not expected to occur. The project site lacks suitable habitat for this species.
Lepidium virginicum	Robinson's pepper-grass	None/None/4.3	Chaparral, Coastal scrub/annual herb/Jan-July/3-2,900	Not expected to occur. The project site lacks suitable habitat for this species.

Scientific Name	Common Name	Status (Federal/State /CRPR)	Primary Habitat Associations/ Life Form/ Blooming Period/ Elevation Range (feet)	Potential to Occur
var. robinsonii				
Lycium parishii	Parish's desert- thorn	None/None/2B.3	Coastal scrub, Sonoran desert scrub/perennial shrub/Mar-Apr/443-3,280	Not expected to occur. The project site lacks suitable habitat for this species.
Malacotham nus parishii	Parish's bush- mallow	None/None/1A	Chaparral, Coastal scrub/perennial deciduous shrub/June- July/1,000-1,490	Not expected to occur. The site is outside of the species' known elevation range.
Microseris douglasii ssp. platycarpha	small- flowered microseris	None/None/4.2	Cismontane woodland, Coastal scrub, Valley and foothill grassland, Vernal pools; clay/annual herb/Mar-May/49-3,510	Not expected to occur. The project site lacks suitable habitat (clay soils) for this species.
Monardella pringlei	Pringle's monardella	None/None/1A	Coastal scrub (sandy)/annual herb/May-June/984-1,310	Not expected to occur. The site is outside of the species' known elevation range.
Myosurus minimus ssp. apus	little mousetail	None/None/3.1	Valley and foothill grassland, Vernal pools (alkaline)/annual herb/Mar-June/66-2,095	Not expected to occur. The project site lacks suitable habitat (alkaline soils) for this species.
Nasturtium gambelii	Gambel's water cress	FE/ST/1B.1	Marshes and swamps (freshwater or brackish)/perennial rhizomatous herb/Apr-Oct/16-1,080	Not expected to occur. The site is outside of the species' known elevation range.
Navarretia fossalis	spreading navarretia	FT/None/1B.1	Chenopod scrub, Marshes and swamps (assorted shallow freshwater), Playas, Vernal pools/annual herb/Apr-June/98-2,145	Not expected to occur. The project site lacks suitable habitat for this species.
Phacelia stellaris	Brand's star phacelia	None/None/1B.1	Coastal dunes, Coastal scrub/annual herb/Mar-June/3-1,310	Not expected to occur. The site is outside of the species' known elevation range.
Pseudognap halium leucocephalu m	white rabbit- tobacco	None/None/2B.2	Chaparral, Cismontane woodland, Coastal scrub, Riparian woodland; sandy, gravelly/perennial herb/(July)Aug-Nov(Dec)/0-6,885	Not expected to occur. The project site lacks suitable habitat for this species.
Ribes divaricatum var. parishii	Parish's gooseberry	None/None/1A	Riparian woodland/perennial deciduous shrub/Feb-Apr/213-985	Not expected to occur. The site is outside of the species' known elevation range.
Romneya coulteri	Coulter's matilija poppy	None/None/4.2	Chaparral, Coastal scrub; Often in burns/perennial rhizomatous herb/Mar–July(Aug)/66–3,935	Not expected to occur. The project site lacks suitable habitat for this species.
Senecio aphanactis	chaparral ragwort	None/None/2B.2	Chaparral, Cismontane woodland, Coastal scrub; sometimes alkaline/annual herb/Jan-Apr(May)/49-2,620	Not expected to occur. The project site lacks suitable habitat for this species.
Sidalcea neomexicana	salt spring checkerblo om	None/None/2B.2	Chaparral, Coastal scrub, Lower montane coniferous forest, Mojavean desert scrub, Playas; alkaline, mesic/perennial herb/Mar-June/49-5,015	Not expected to occur. The project site lacks suitable habitat for this species.

Scientific Name	Common Name	Status (Federal/State /CRPR)	Primary Habitat Associations/ Life Form/ Blooming Period/ Elevation Range (feet)	Potential to Occur	
Sphenopholis obtusata	prairie wedge grass	None/None/2B.2	Cismontane woodland, Meadows and seeps; mesic/perennial herb/Apr-July/984-6,560	Not expected to occur. The project site lacks suitable habitat for this species.	
Symphyotrich um defoliatum	San Bernardino aster	None/None/1B.2	Cismontane woodland, Coastal scrub, Lower montane coniferous forest, Meadows and seeps, Marshes and swamps, Valley and foothill grassland (vernally mesic); near ditches, streams, springs/perennial rhizomatous herb/July–Nov(Dec)/7-6,690	Not expected to occur. The project site lacks suitable habitat (vernally mesic conditions) for this species.	
Texosporium sancti-jacobi	woven- spored lichen	None/None/3	Chaparral (openings); On soil, small mammal pellets, dead twigs, and on Selaginella spp/crustose lichen (terricolous)/N.A./197-2,165	Not expected to occur. The project site lacks suitable habitat for this species.	
Trichocoronis wrightii var. wrightii	Wright's trichocoron is	None/None/2B.1	Meadows and seeps, Marshes and swamps, Riparian forest, Vernal pools; alkaline/annual herb/May-Sep/16-1,425	Not expected to occur. The site is outside of the species' known elevation range.	

Table 2: Special Status Wildlife Species Potentially Occurring on the Project Site

Scientific Name	Common Name	Status (Federal/ State)	Habitat	Potential to Occur	
Amphibians					
Rana muscosa	mountain yellow- legged frog	FE/SE, WL	Lakes, ponds, meadow streams, isolated pools, and open riverbanks; rocky canyons in narrow canyons and in chaparral	Not expected to occur. No suitable vegetation present.	
Spea hammondii	western spadefoot	None/SSC	Primarily grassland and vernal pools, but also in ephemeral wetlands that persist at least 3 weeks in chaparral, coastal scrub, valley-foothill woodlands, pastures, and other agriculture	Low potential to occur. This species was documented in 2017 approximately 1.8 miles north east from the project site (CNDDB). However, no ephemeral wetlands were identified onsite.	
Reptiles					
Actinemys marmorata	northwestern pond turtle	None/SSC	Slow-moving permanent or intermittent streams, ponds, small lakes, and reservoirs with emergent basking sites; adjacent uplands used for nesting and during winter	Not expected to occur. No suitable vegetation present.	
Anniella stebbinsi	southern California legless lizard	None/SSC	Coastal dunes, stabilized dunes, beaches, dry washes, valley-foothill, chaparral, and scrubs; pine, oak, and riparian woodlands; associated with sparse vegetation and moist sandy or loose, loamy soils	Not expected to occur. No suitable vegetation present.	
Arizona elegans occidentalis	California glossy snake	None/SSC	Commonly occurs in desert regions throughout southern California. Prefers open sandy areas with scattered brush. Also found in rocky areas.	Not expected to occur. No suitable vegetation present.	
Aspidoscelis hyperythra	orange-throated whiptail	None/WL	Low-elevation coastal scrub, chaparral, and valley-foothill hardwood	Not expected to occur. Though this species has been documented within approximately 4 miles of the project site with the most recent documentation in 1989 (CNDDB), the project site lacks suitable habitat for this species.	
Aspidoscelis tigris stejnegeri	San Diegan tiger whiptail	None/SSC	Hot and dry areas with sparse foliage, including chaparral, woodland, and riparian areas.	Not expected to occur. No suitable vegetation present.	
Coleonyx variegatus abbotti	San Diego banded gecko	None/SSC	Rocky areas within coastal scrub and chaparral	Not expected to occur. No suitable vegetation present.	
Crotalus ruber	red diamondback rattlesnake	None/SSC	Coastal scrub, chaparral, oak and pine woodlands, rocky grasslands, cultivated areas, and desert flats	Low potential to occur. Limited suitable vegetation present and site is isolated from larger habitat areas.	

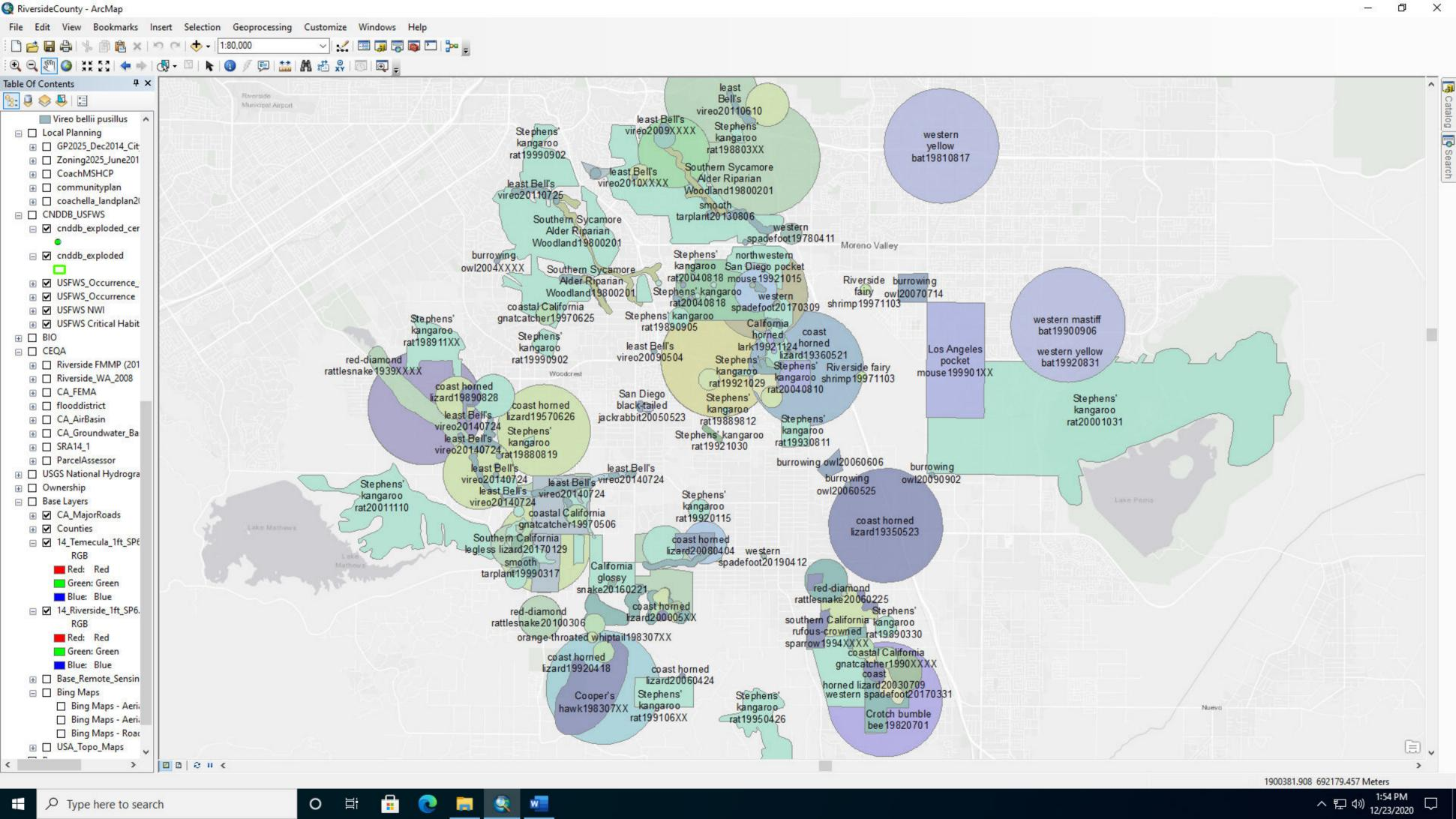
Scientific Name	Common Name	Status (Federal/ State)	Habitat	Potential to Occur
Diadophis punctatus modestus	San Bernardino ring- necked snake	None/None	Moist habitats including wet meadows, rocky hillsides, gardens, farmland grassland, chaparral, mixed-conifer forest, and woodland	Not expected to occur. No suitable habitat (moist conditions) present.
Phrynosoma blainvillii	Blainville's horned lizard	None/SSC	Open areas of sandy soil in valleys, foothills, and semi-arid mountains including coastal scrub, chaparral, valley-foothill hardwood, conifer, riparian, pine-cypress, juniper, and annual grassland habitats	Low potential to occur. No suitable vegetation present.
Salvadora hexalepis virgultea	coast patch-nosed snake	None/SSC	Brushy or shrubby vegetation; requires small mammal burrows for refuge and overwintering sites	Not expected to occur. No suitable vegetation present.
Thamnophis hammondii Birds	two-striped gartersnake	None/SSC	Streams, creeks, pools, streams with rocky beds, ponds, lakes, vernal pools	Not expected to occur. No suitable vegetation present.
		1		
Accipiter cooperii (nesting)	Cooper's hawk	None/WL	Nests and forages in dense stands of live oak, riparian woodlands, or other woodland habitats often near water	Not expected to occur. No suitable vegetation present.
Agelaius tricolor (nesting colony)	tricolored blackbird	BCC/SSC, ST	Nests near freshwater, emergent wetland with cattails or tules, but also in Himalayan blackberrry; forages in grasslands, woodland, and agriculture	Not expected to occur. No suitable nesting habitat present.
Aimophila ruficeps canescens	Southern California rufous-crowned sparrow	None/WL	Nests and forages in open coastal scrub and chaparral with low cover of scattered scrub interspersed with rocky and grassy patches	Not expected to occur. No suitable vegetation present.
Artemisiospiza belli belli	Bell's sage sparrow	BCC/WL	Nests and forages in coastal scrub and dry chaparral; typically in large, unfragmented patches dominated by chamise; nests in more dense patches but uses more open habitat in winter	Not expected to occur. No suitable vegetation present.
Asio otus (nesting)	long-eared owl	None/SSC	Nests in riparian habitat, live oak thickets, other dense stands of trees, edges of coniferous forest; forages in nearby open habitats	Not expected to occur. No suitable vegetation present.
Athene cunicularia (burrow sites & some wintering sites)	burrowing owl	BCC/SSC	Nests and forages in grassland, open scrub, and agriculture, particularly with ground squirrel burrows	Moderate potential to occur. This species was documented approximately 1.7 miles north west of the project site in 2006 (CNDDB). Ground squirrels activity was observed onsite.
Buteo regalis (wintering)	ferruginous hawk	BCC/WL	Winters and forages in open, dry country, grasslands, open fields, agriculture	Not expected to nest onsite. This species may forage on site but the site lacks suitable nesting habitat for this species.
Buteo swainsoni (nesting)	Swainson's hawk	BCC/ST	Nests in open woodland and savanna, riparian, and in isolated large trees; forages in nearby grasslands and	Not expected to nest onsite. Vegetation onsite is not

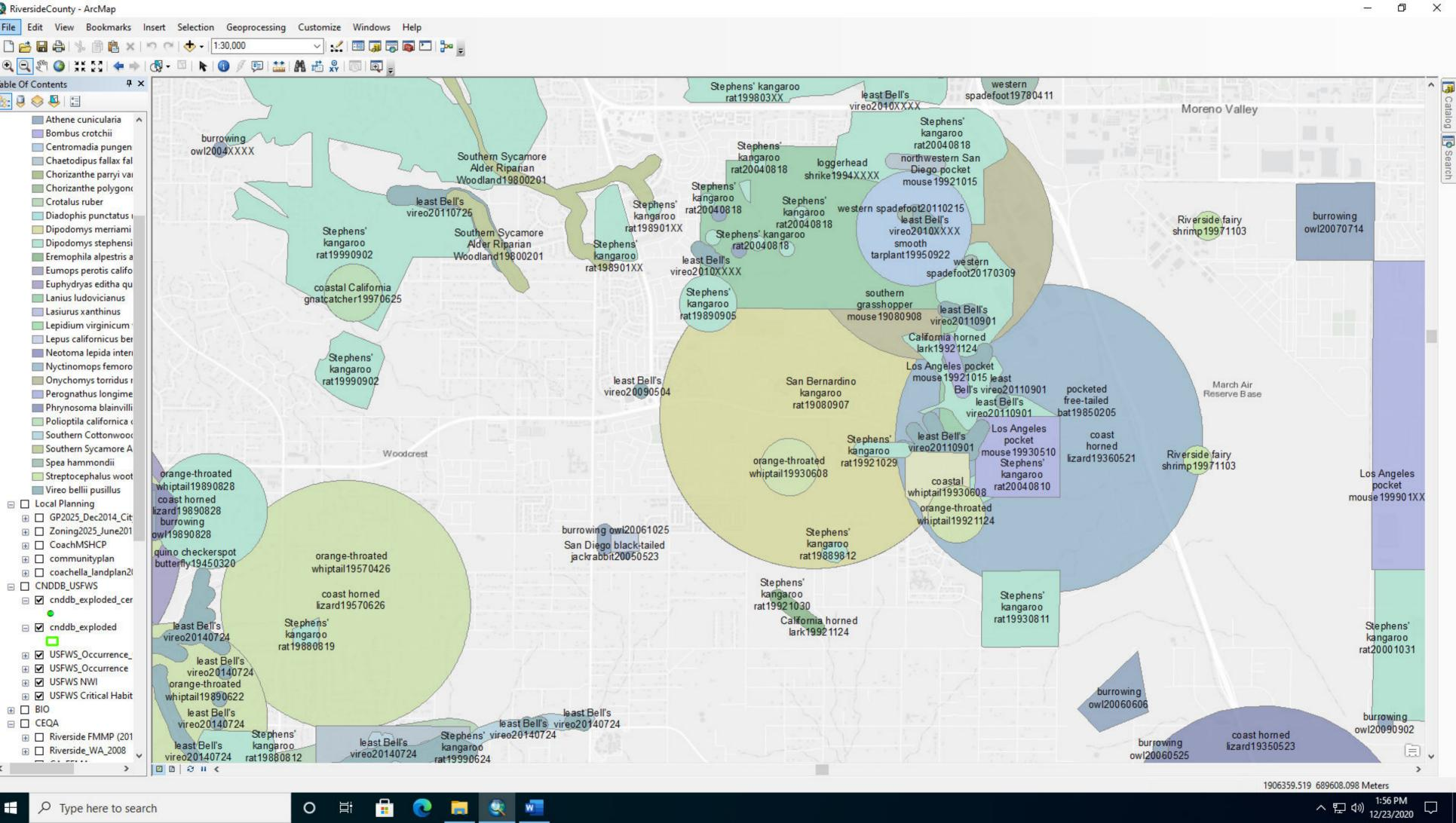
Scientific Name	ntific Name Common Name Status (Federal/ Habitat State)		Potential to Occur	
			agricultural areas such as wheat and alfalfa fields and pasture	suitable for nesting given surrounding urbanization.
Coccyzus americanus occidentalis (nesting)	western yellow-billed cuckoo	FT, BCC/SE	Nests in dense, wide riparian woodlands and forest with well-developed understories	Not expected to occur. No suitable vegetation present.
Coturnicops noveboracensis	yellow rail	BCC/SSC	Nesting requires wet marsh/sedge meadows or coastal marshes with wet soil and shallow, standing water	Not expected to occur. No suitable vegetation present.
Elanus leucurus (nesting)	white-tailed kite	None/FP	Nests in woodland, riparian, and individual trees near open lands; forages opportunistically in grassland, meadows, scrubs, agriculture, emergent wetland, savanna, and disturbed lands	Not expected to nest onsite. No suitable nesting vegetation present.
Empidonax traillii extimus (nesting)	southwestern willow flycatcher	FE/SE	Nests in dense riparian habitats along streams, reservoirs, or wetlands; uses variety of riparian and shrubland habitats during migration	Not expected to occur. No suitable vegetation present.
Eremophila alpestris actia	California horned lark	None/WL	This subspecies of horned lark occurs on the state's southern and central coastal slope and in the San Joaquin Valley. Nests and forages in grasslands, disturbed lands, agriculture, and beaches.	Moderate potential to occur. This species was documented approximate 1 mile northeast of the project site in 1992 (CNDDB).
Falco columbarius (wintering)	merlin	None/WL	Forages in semi-open areas, including coastline, grassland, agriculture, savanna, woodland, lakes, and wetlands	Not expected to nest onsite. Limited suitable vegetation present.
Haliaeetus leucocephalus (nesting & wintering)	bald eagle	FDL, BCC/FP, SE	Nests in forested areas adjacent to large bodies of water, including seacoasts, rivers, swamps, large lakes; winters near large bodies of water in lowlands and mountains	Not expected to occur. No suitable vegetation present.
Icteria virens (nesting)	yellow-breasted chat	None/SSC	Nests and forages in dense, relatively wide riparian woodlands and thickets of willows, vine tangles, and dense brush	Not expected to occur. No suitable vegetation present.
Lanius Iudovicianus (nesting)	loggerhead shrike	BCC/SSC	Nests and forages in open habitats with scattered shrubs, trees, or other perches	Low potential to occur. This species has been documented approximately 1.2 miles north of the project site in 1994(CNDDB).
Laterallus jamaicensis coturniculus	California black rail	BCC/FP, ST	Tidal marshes, shallow freshwater margins, wet meadows, and flooded grassy vegetation; suitable habitats are often supplied by canal leakage in Sierra Nevada foothill populations	Not expected to occur. No suitable vegetation present.
Pandion haliaetus (nesting)	osprey	None/WL	Large waters (lakes, reservoirs, rivers) supporting fish; usually near forest habitats, but widely observed along the coast	Not expected to occur. No suitable vegetation present.

Scientific Name	Common Name	Status (Federal/ State)	Habitat	Potential to Occur
Polioptila californica californica	coastal California gnatcatcher	FT/SSC	Nests and forages in various sage scrub communities, often dominated by California sagebrush and buckwheat; generally avoids nesting in areas with a slope of greater than 40%; majority of nesting at less than 1,000 feet above mean sea level	Not expected to occur. Though this species was documented within approximately 2 miles of the project site in 1997 (CNDDB), the project site lacks suitable vegetation for this species.
Setophaga petechia (nesting)	yellow warbler	BCC/SSC	Nests and forages in riparian and oak woodlands, montane chaparral, open ponderosa pine, and mixed-conifer habitats	Not expected to occur. No suitable vegetation present.
Spinus lawrencei (nesting) Vireo bellii	Lawrence's goldfinch least Bell's vireo	BCC/None FE/SE	Nests and forages in open oak, arid woodlands, and chaparral near water  Nests and forages in low, dense riparian thickets along water	Not expected to occur. No suitable vegetation present.  Not expected to occur.
pusillus (nesting)			or along dry parts of intermittent streams; forages in riparian and adjacent shrubland late in nesting season	Though this species was documented in 2009, 2010, and 2011 in close proximity to the project site (CNDDB), there is no suitable habitat for this species present within the study area.
Fishes				j
Catostomus santaanae	Santa Ana sucker	FT/None	Small, shallow, cool, clear streams less than 7 meters (23 feet) in width and a few centimeters to more than a meter (1.5 inches to more than 3 feet) in depth; substrates are generally coarse gravel, rubble, and boulder	Not expected to occur. No suitable stream habitat present.
Gila orcuttii	arroyo chub	None/SSC	Warm, fluctuating streams with slow-moving or backwater sections of warm to cool streams at depths >40 centimeters (16 inches); substrates of sand or mud	Not expected to occur. No suitable stream habitat present.
Oncorhynchus mykiss irideus pop. 10	southern steelhead - southern California DPS	FE/None	Clean, clear, cool, well-oxygenated streams; needs relatively deep pools in migration and gravelly substrate to spawn	Not expected to occur. No suitable stream habitat present.
Rhinichthys osculus ssp. 3	Santa Ana speckled dace	None/SSC	Headwaters of the Santa Ana and San Gabriel Rivers; may be extirpated from the Los Angeles River system	Not expected to occur. No suitable headwater habitat present.
Mammals				
Antrozous pallidus	pallid bat	None/SSC	Grasslands, shrublands, woodlands, forests; most common in open, dry habitats with rocky outcrops for roosting, but also roosts in man-made structures and trees	Low potential to roost and forage. The open, dry disturbed areas on site may provide suitable foraging habitat for this species.

Scientific Name	Common Name	Status (Federal/ State)	Habitat	Potential to Occur
Chaetodipus fallax fallax	northwestern San Diego pocket mouse	None/SSC	Coastal scrub, mixed chaparral, sagebrush, desert wash, desert scrub, desert succulent shrub, pinyon-juniper, and annual grassland	Low potential to occur. No suitable scrub habitat present.
Dipodomys merriami parvus	San Bernardino kangaroo rat	FE/SSC, PSE	Sparse scrub habitat, alluvial scrub/coastal scrub habitats on gravelly and sandy soils near river and stream terraces	Not expected to occur. No suitable vegetation present.
Dipodomys stephensi	Stephens' kangaroo rat	FE/ST	Annual and perennial grassland habitats, coastal scrub or sagebrush with sparse canopy cover, or in disturbed areas	Low potential to occur. This species has been documented multiple times in close proximity to the project site with the most recent nearby documentation in 2004. However, there are no dry desert washes or drainages on site, limiting the potential for this species to occur.
Eumops perotis californicus	western mastiff bat	None/SSC	Chaparral, coastal and desert scrub, coniferous and deciduous forest and woodland; roosts in crevices in rocky canyons and cliffs where the canyon or cliff is vertical or nearly vertical, trees, and tunnels	Not expected to occur. No suitable vegetation present.
Lasiurus xanthinus	western yellow bat	None/SSC	Valley-foothill riparian, desert riparian, desert wash, and palm oasis habitats; below 2,000 feet above mean sea level; roosts in riparian and palms	Not expected to occur. No suitable vegetation present.
Lepus californicus bennettii	San Diego black- tailed jackrabbit	None/SSC	Arid habitats with open ground; grasslands, coastal scrub, agriculture, disturbed areas, and rangelands	Moderate potential to occur. This species was documented within approximately 2 miles of the project site in 2005.
Myotis yumanensis	Yuma myotis	None/None	Riparian, arid scrublands and deserts, and forests associated with water (streams, rivers, tinajas); roosts in bridges, buildings, cliff crevices, caves, mines, and trees	Not expected to occur. No suitable habitat present.
Neotoma lepida intermedia	San Diego desert woodrat	None/SSC	Coastal scrub, desert scrub, chaparral, cacti, rocky areas	Not expected to occur. No suitable vegetation present.
Nyctinomops femorosaccus	pocketed free-tailed bat	None/SSC	Pinyon-juniper woodlands, desert scrub, desert succulent shrub, desert riparian, desert wash, alkali desert scrub, Joshua tree, and palm oases; roosts in high cliffs or rock outcrops with drop-offs, caverns, and buildings	Not expected to occur. No suitable vegetation present.
Onychomys torridus ramona	southern grasshopper mouse	None/SSC	Grassland and sparse coastal scrub	Low potential to occur. The majority of the project site does not contain suitable habitat for this species.

Scientific Name	Common Name	Status (Federal/ State)	Habitat	Potential to Occur	
Perognathus Iongimembris brevinasus	Los Angeles pocket mouse	None/SSC	Lower-elevation grassland, alluvial sage scrub, and coastal scrub	Low potential to occur. Though this species was documented within 1 mile of the project site in 1993, the project site lacks suitable habitat for this species.	
Taxidea taxus	American badger	None/SSC	Dry, open, treeless areas; grasslands, coastal scrub, agriculture, and pastures, especially with friable soils	Not expected to occur. Limited suitable vegetation present and existing urbanization likely precludes species occurrence onsite.	
Invertebrates					
Bombus crotchii	Crotch bumble bee	None/PSE	Open grassland and scrub communities supporting suitable floral resources.	Low potential to occur. The grassland habitat on site has been significantly disturbed.	
Carolella busckana	Busck's gallmoth	None/None	Coastal scrub dunes	Not expected to occur. No suitable vegetation present.	
Ceratochrysis Iongimala	Desert cuckoo wasp	None/None	(blank)	Not expected to occur. No suitable vegetation present.	
Cicindela tranquebarica viridissima	greenest tiger beetle	None/None	Inhabits the woodlands adjacent to the Santa Ana River basin	Not expected to occur. No suitable vegetation present.	
Euphydryas editha quino	quino checkerspot butterfly	FE/None	Annual forblands, grassland, open coastal scrub and chaparral; often soils with cryptogamic crusts and finetextured clay; host plants include Plantago erecta, Antirrhinum coulterianum, and Plantago patagonica (Silverado Occurrence Complex)	Not expected to occur. No suitable vegetation present. There was no plantago observed. There are no areas for hilltopping and it is outside the survey area for Quino.	
Neolarra alba	white cuckoo bee	None/None	Known only from 6 historical localities in Southern California; has not been collected since 1946	Not expected to occur. No suitable vegetation present.	
Rhaphiomidas terminatus abdominalis	Delhi Sands flower- loving fly	FE/None	Delhi fine sandy soils and dunes, scrub and ruderal vegetation in the sand verbena series with <50% cover	Not expected to occur. No suitable vegetation present.	
Streptocephalus woottoni	Riverside fairy shrimp	FE/None	Vernal pools, non-vegetated ephemeral pools	Not expected to occur. No suitable habitat present.	





#### CALIFORNIA DEPARTMENT OF

# FISH and WILDLIFE RareFind

Query Summary:
Quad IS (Fontana (3411714) OR San Bernardino South (3411713) OR Redlands (3411712) OR Riverside West (3311784) OR Sunnymead (3311782) OR Lake Mathews (3311774) OR Perris (3311772) OR Steele Peak (3311773) OR Riverside East (3311783))

	I		I	CN	NDDB Elem	ent Query Re	sults	1	1		I	I
Scientific Name	Common Name	Taxonomic Group	Element Code	Total Occs	Returned Occs	Federal Status	State Status	Global Rank	State Rank	CA Rare Plant Rank	Other Status	Habitats
Abronia villosa var. aurita	chaparral sand-verbena	Dicots	PDNYC010P1	98	3	None	None	G5T2?	S2	1B.1	BLM_S-Sensitive, SB_CalBG/RSABG- California/Rancho Santa Ana Botanic Garden, USFS_S- Sensitive	Chaparral, Coastal scrub, Desert dunes
Accipiter cooperii	Cooper's hawk	Birds	ABNKC12040	118	4	None	None	G5	S4	null	CDFW_WL-Watch List, IUCN_LC- Least Concern	Cismontane woodland, Riparian forest, Riparian woodland, Upper montane coniferous fores
Agelaius tricolor	tricolored blackbird	Birds	ABPBXB0020	955	7	None	Threatened	G2G3	S1S2	null	BLM_S-Sensitive, CDFW_SSC- Species of Special Concern, IUCN_EN- Endangered, NABCI_RWL-Red Watch List, USFWS_BCC-Birds of Conservation Concern	Freshwater marsh, Marsh & swamp, Swamp Wetland
Aimophila ruficeps canescens	southern California rufous- crowned sparrow	Birds	ABPBX91091	235	28	None	None	G5T3	S3	null	CDFW_WL-Watch List	Chaparral, Coastal scrub
Allium munzii	Munz's onion	Monocots	PMLIL022Z0	21	6	Endangered	Threatened	G1	S1	1B.1	SB_CalBG/RSABG- California/Rancho Santa Ana Botanic Garden	Chaparral, Cismontane woodland, Coastal scrub, Pinon & juniper woodlands, Valley & foothill grassland
Ambrosia pumila	San Diego ambrosia	Dicots	PDAST0C0M0	59	1	Endangered	None	G1	S1	1B.1	SB_CRES-San Diego Zoo CRES Native Gene Seed Bank	Chaparral, Coastal scrub, Valley & foothill grassland
Anniella stebbinsi	Southern California legless lizard	Reptiles	ARACC01060	417	47	None	None	G3	S3	null	CDFW_SSC- Species of Special Concern, USFS_S- Sensitive	Broadleaved upland forest, Chaparral, Coastal dunes, Coastal scrub
Antrozous pallidus	pallid bat	Mammals	AMACC10010	420	1	None	None	G5	S3	null	BLM_S-Sensitive, CDFW_SSC- Species of Special Concern, IUCN_LC- Least Concern, USFS_S-Sensitive, WBWG_H-High Priority	Chaparral, Coastal scrub, Desert wash, Great Basin grassland, Grea Basin scrub, Mojavean deser scrub, Riparian woodland, Sonoran desert scrub, Upper montane coniferous forest, Valley & foothill grassland
Arenaria paludicola	marsh sandwort	Dicots	PDCAR040L0	16	1	Endangered	Endangered	G1	S1	1B.1	SB_SBBG-Santa Barbara Botanic Garden	Freshwater marsh, Marsh & swamp, Wetland
Arizona elegans occidentalis	California glossy snake	Reptiles	ARADB01017	260	16	None	None	G5T2	S2	null	CDFW_SSC- Species of Special Concern	null
Artemisiospiza belli belli	Bell's sage sparrow	Birds	ABPBX97021	61	7	None	None	G5T2T3	S3	null	CDFW_WL-Watch List, USFWS_BCC- Birds of	Chaparral, Coastal scrub

23/2020						Print	View					
											Conservation Concern	
Asio otus	long-eared owl	Birds	ABNSB13010	48	2	None	None	G5	S3?	null	CDFW_SSC- Species of Special Concern, IUCN_LC- Least Concern	Cismontane woodland, Grea Basin scrub, Riparian forest, Riparian woodland, Upper montane coniferous fores
Aspidoscelis hyperythra	orange- throated whiptail	Reptiles	ARACJ02060	369	42	None	None	G5	S2S3	null	CDFW_WL-Watch List, IUCN_LC- Least Concern, USFS_S-Sensitive	Chaparral, Cismontane woodland, Coastal scrub
Aspidoscelis tigris stejnegeri	coastal whiptail	Reptiles	ARACJ02143	148	15	None	None	G5T5	S3	null	CDFW_SSC- Species of Special Concern	null
Astragalus hornii var. hornii	Horn's milk- vetch	Dicots	PDFAB0F421	28	1	None	None	GUT1	S1	1B.1	BLM_S-Sensitive	Alkali playa, Meadow & seep Wetland
Athene cunicularia	burrowing owl	Birds	ABNSB10010	2011	29	None	None	G4	S3	null	BLM_S-Sensitive, CDFW_SSC- Species of Special Concern, IUCN_LC- Least Concern, USFWS_BCC-Birds of Conservation Concern	Coastal prairie, Coastal scrub, Great Basin grassland, Great Basin scrub, Mojavean deser scrub, Sonoran desert scrub, Valley & foothill grassland
Atriplex coronata var. notatior	San Jacinto Valley crownscale	Dicots	PDCHE040C2	16	4	Endangered	None	G4T1	S1	1B.1	SB_CalBG/RSABG- California/Rancho Santa Ana Botanic Garden	Alkali playa, Valley & foothill grassland, Vernal pool, Wetland
Atriplex parishii	Parish's brittlescale	Dicots	PDCHE041D0	15	2	None	None	G1G2	S1	1B.1	SB_CRES-San Diego Zoo CRES Native Gene Seed Bank, USFS_S- Sensitive	Alkali playa, Chenopod scrub, Meadow & seep, Vernal pool, Wetland
Atriplex serenana var. davidsonii	Davidson's saltscale	Dicots	PDCHE041T1	27	2	None	None	G5T1	S1	1B.2	SB_CalBG/RSABG- California/Rancho Santa Ana Botanic Garden	Coastal bluff scrub, Coastal scrub
Berberis nevinii	Nevin's barberry	Dicots	PDBER060A0	32	4	Endangered	Endangered	G1	S1	1B.1	SB_CalBG/RSABG- California/Rancho Santa Ana Botanic Garden, SB_SBBG- Santa Barbara Botanic Garden	Chaparral, Cismontane woodland, Coastal scrub, Riparian scrub
Bombus crotchii	Crotch bumble bee	Insects	IIHYM24480	369	9	None	Candidate Endangered	G3G4	S1S2	null	null	null
Brodiaea filifolia	thread-leaved brodiaea	Monocots	PMLIL0C050	136	5	Threatened	Endangered	G2	S2	1B.1	SB_CalBG/RSABG- California/Rancho Santa Ana Botanic Garden, SB_CRES- San Diego Zoo CRES Native Gene Seed Bank	Chaparral, Cismontane woodland, Coastal scrub, Valley & foothill grassland, Vernal pool, Wetland
Buteo regalis	ferruginous hawk	Birds	ABNKC19120	107	1	None	None	G4	S3S4	null	CDFW_WL-Watch List, IUCN_LC- Least Concern, USFWS_BCC-Birds of Conservation Concern	Great Basin grassland, Great Basin scrub, Pinon & juniper woodlands, Valley & foothill grassland
Buteo swainsoni	Swainson's hawk	Birds	ABNKC19070	2535	2	None	Threatened	G5	S3	null	BLM_S-Sensitive, IUCN_LC-Least Concern, USFWS_BCC-Birds of Conservation Concern	Great Basin grassland, Riparian forest, Riparian woodland, Valley & foothill grassland
Calochortus plummerae	Plummer's mariposa-lily	Monocots	PMLIL0D150	230	5	None	None	G4	S4	4.2	SB_CalBG/RSABG- California/Rancho Santa Ana Botanic Garden	Chaparral, Cismontane woodland, Coastal scrub, Lower montane coniferous forest, Valley & foothill grassland
Carex comosa	bristly sedge	Monocots	PMCYP032Y0	29	1	None	None	G5	S2	2B.1	null	Coastal prairie, Freshwater marsh, Marsh & swamp, Valley & foothill grassland, Wetland

23/2020							view					
Carolella busckana	Busck's gallmoth	Insects	IILEM2X090	4	2	None	None	G1G3	SH	null	null	Coastal dunes, Coastal scrub
Catostomus santaanae	Santa Ana sucker	Fish	AFCJC02190	28	5	Threatened	None	G1	S1	null	AFS_TH- Threatened, IUCN_VU- Vulnerable	Aquatic, South coast flowing waters
Caulanthus simulans	Payson's jewelflower	Dicots	PDBRA0M0H0	31	1	None	None	G4	S4	4.2	USFS_S-Sensitive	Chaparral, Coastal scrub
Centromadia pungens ssp. laevis	smooth tarplant	Dicots	PDAST4R0R4	126	28	None	None	G3G4T2	S2	1B.1	SB_CalBG/RSABG- California/Rancho Santa Ana Botanic Garden	Alkali playa, Chenopod scrub, Meadov & seep, Ripari- woodland, Vall & foothill grassland, Wetland
Ceratochrysis Iongimala	Desert cuckoo wasp	Insects	IIHYM71040	2	1	None	None	G1	S1	null	null	null
Chaetodipus fallax fallax	northwestern San Diego pocket mouse	Mammals	AMAFD05031	101	32	None	None	G5T3T4	S3S4	null	CDFW_SSC- Species of Special Concern	Chaparral, Coastal scrub
Chloropyron maritimum ssp. maritimum	salt marsh bird's-beak	Dicots	PDSCR0J0C2	30	1	Endangered	Endangered	G4?T1	S1	1B.2	BLM S-Sensitive, SB CalBG/RSABG- California/Rancho Santa Ana Botanic Garden, SB_CRES- San Diego Zoo CRES Native Gene Seed Bank, SB_SBBG-Santa Barbara Botanic Garden	Coastal dunes Marsh & swam Salt marsh, Wetland
Chorizanthe parryi var. parryi	Parry's spineflower	Dicots	PDPGN040J2	150	22	None	None	G3T2	S2	1B.1	BLM_S-Sensitive, SB_CalBG/RSABG- California/Rancho Santa Ana Botanic Garden, USFS_S- Sensitive	Chaparral, Cismontane woodland, Coastal scrub, Valley & foothil grassland
Chorizanthe polygonoides var. longispina	long-spined spineflower	Dicots	PDPGN040K1	166	16	None	None	G5T3	S3	1B.2	BLM_S-Sensitive, SB_CalBG/RSABG- California/Rancho Santa Ana Botanic Garden, SB_CRES- San Diego Zoo CRES Native Gene Seed Bank	Chaparral, Coastal scrub, Meadow & see Ultramafic, Valley & foothi grassland, Vernal pool
Cicindela tranquebarica viridissima	greenest tiger beetle	Insects	IICOL02201	1	1	None	None	G5T1	S1	null	null	Riparian woodland
Coccyzus americanus occidentalis	western yellow-billed cuckoo	Birds	ABNRB02022	165	4	Threatened	Endangered	G5T2T3	S1	null	BLM_S-Sensitive, NABCI_RWL-Red Watch List, USFS_S-Sensitive, USFWS_BCC-Birds of Conservation Concern	Riparian fores
Coleonyx variegatus abbotti	San Diego banded gecko	Reptiles	ARACD01031	8	1	None	None	G5T3T4	S1S2	null	CDFW_SSC- Species of Special Concern	Chaparral, Coastal scrub
Coturnicops noveboracensis	yellow rail	Birds	ABNME01010	45	1	None	None	G4	S1S2	null	CDFW_SSC- Species of Special Concern, IUCN_LC- Least Concern, NABCI_RWL-Red Watch List, USFS_S-Sensitive, USFWS_BCC-Birds of Conservation Concern	Freshwater marsh, Meado & seep
Crotalus ruber	red-diamond rattlesnake	Reptiles	ARADE02090	192	53	None	None	G4	S3	null	CDFW_SSC- Species of Special Concern, USFS_S- Sensitive	Chaparral, Mojavean des scrub, Sonora desert scrub
Cuscuta obtusiflora var. glandulosa	Peruvian dodder	Dicots	PDCUS01111	6	1	None	None	G5T4?	SH	2B.2	null	Marsh & swan Wetland
Diadophis punctatus modestus	San Bernardino ringneck snake	Reptiles	ARADB10015	14	1	None	None	G5T2T3	S2?	null	USFS_S-Sensitive	null
Dipodomys merriami parvus	San Bernardino kangaroo rat	Mammals	AMAFD03143	81	20	Endangered	Candidate Endangered	G5T1	S1	null	CDFW_SSC- Species of Special Concern	Coastal scrub
Dipodomys stephensi	Stephens' kangaroo rat	Mammals	AMAFD03100	220	83	Endangered	Threatened	G2	S2	null	IUCN_EN- Endangered	Coastal scrub Valley & footh grassland
Dodecahema leptoceras	slender- horned	Dicots	PDPGN0V010	41	7	Endangered	Endangered	G1	S1	1B.1	SB_CalBG/RSABG- California/Rancho	Chaparral, Cismontane

23/2020						Print	VICVV					
		]									Santa Ana Botanic Garden	woodland, Coastal scrub
Dudleya multicaulis	many- stemmed dudleya	Dicots	PDCRA040H0	154	8	None	None	G2	S2	1B.2	SB_CalBG/RSABG-California/Rancho Santa Ana Botanic Garden, USFS_S- Sensitive	Chaparral, Coastal scrub, Valley & foothill grassland
Elanus leucurus	white-tailed kite	Birds	ABNKC06010	180	1	None	None	G5	S3S4	null	BLM_S-Sensitive, CDFW_FP-Fully Protected, IUCN_LC-Least Concern	Cismontane woodland, Marsh & swamp Riparian woodland, Valle & foothill grassland, Wetland
Empidonax traillii extimus	southwestern willow flycatcher	Birds	ABPAE33043	70	1	Endangered	Endangered	G5T2	S1	null	NABCI_RWL-Red Watch List	Riparian woodland
Emys marmorata	western pond turtle	Reptiles	ARAAD02030	1398	2	None	None	G3G4	S3	null	BLM_S-Sensitive, CDFW_SSC- Species of Special Concern, IUCN_VU- Vulnerable, USFS_S-Sensitive	Aquatic, Artificia flowing waters, Klamath/North coast flowing waters, Klamath/North coast standing waters, Marsh & swamp, Sacramento/Sa Joaquin flowing waters, Sacramento/Sa Joaquin standing waters South coast flowing waters, South coast standing waters
Eremophila alpestris actia	California horned lark	Birds	ABPAT02011	94	4	None	None	G5T4Q	S4	null	CDFW_WL-Watch List, IUCN_LC- Least Concern	Marine intertida & splash zone communities, Meadow & seep
Eriastrum densifolium ssp. sanctorum	Santa Ana River woollystar	Dicots	PDPLM03035	31	18	Endangered	Endangered	G4T1	S1	1B.1	SB_CalBG/RSABG- California/Rancho Santa Ana Botanic Garden	Chaparral, Coastal scrub
Eumops perotis californicus	western mastiff bat	Mammals	AMACD02011	296	9	None	None	G5T4	S3S4	null	BLM_S-Sensitive, CDFW_SSC- Species of Special Concern, WBWG_H-High Priority	Chaparral, Cismontane woodland, Coastal scrub, Valley & foothill grassland
Euphydryas editha quino	quino checkerspot butterfly	Insects	IILEPK405L	127	8	Endangered	None	G5T1T2	S1S2	null	null	Chaparral, Coastal scrub
Falco columbarius	merlin	Birds	ABNKD06030	37	1	None	None	G5	S3S4	null	CDFW_WL-Watch List, IUCN_LC- Least Concern	Estuary, Great Basin grassland Valley & foothill grassland
Galium californicum ssp. primum	Alvin Meadow bedstraw	Dicots	PDRUB0N0E6	12	1	None	None	G5T2	S2	1B.2	USFS_S-Sensitive	Chaparral, Lower montane coniferous fores
Gila orcuttii	arroyo chub	Fish	AFCJB13120	49	5	None	None	G2	S2	null	AFS_VU- Vulnerable, CDFW_SSC- Species of Special Concern, USFS_S- Sensitive	Aquatic, South coast flowing waters
Haliaeetus leucocephalus	bald eagle	Birds	ABNKC10010	329	5	Delisted	Endangered	G5	S3	null	BLM_S-Sensitive, CDF_S-Sensitive, CDFW_FP-Fully Protected, IUCN_LC-Least Concern, USFS_S- Sensitive, USFWS_BCC-Birds of Conservation Concern	Lower montane coniferous forest, Oldgrowth
Harpagonella palmeri	Palmer's grapplinghook	Dicots	PDBOR0H010	57	3	None	None	G4	S3	4.2	SB_CalBG/RSABG-California/Rancho Santa Ana Botanic Garden, SB_CRES- San Diego Zoo CRES Native Gene Seed Bank	Chaparral, Coastal scrub, Valley & foothill grassland
Helianthus nuttallii ssp. parishii	Los Angeles sunflower	Dicots	PDAST4N102	7	1	None	None	G5TX	sx	1A	null	Freshwater marsh, Marsh & swamp, Salt

/23/2020						Print	View					
var. puberula												Cismontane woodland, Coastal scrub
Icteria virens	yellow- breasted chat	Birds	ABPBX24010	100	5	None	None	G5	S3	null	CDFW_SSC- Species of Special Concern, IUCN_LC- Least Concern	Riparian forest, Riparian scrub, Riparian woodland
Imperata brevifolia	California satintail	Monocots	PMPOA3D020	32	1	None	None	G4	S3	2B.1	SB_CalBG/RSABG- California/Rancho Santa Ana Botanic Garden, SB_SBBG- Santa Barbara Botanic Garden, USFS_S-Sensitive	Chaparral, Coastal scrub, Meadow & seep Mojavean deser scrub, Riparian scrub, Wetland
Lanius Iudovicianus	loggerhead shrike	Birds	ABPBR01030	110	2	None	None	G4	S4	null	CDFW_SSC- Species of Special Concern, IUCN_LC- Least Concern, USFWS_BCC-Birds of Conservation Concern	Broadleaved upland forest, Desert wash, Joshua tree woodland, Mojavean deser scrub, Pinon & juniper woodlands, Riparian woodland, Sonoran desert scrub
Lasiurus xanthinus	western yellow bat	Mammals	AMACC05070	58	9	None	None	G5	S3	null	CDFW_SSC- Species of Special Concern, IUCN_LC- Least Concern, WBWG_H-High Priority	Desert wash
Lasthenia glabrata ssp. coulteri	Coulter's goldfields	Dicots	PDAST5L0A1	111	10	None	None	G4T2	S2	1B.1	BLM_S-Sensitive, SB_CalBG/RSABG- California/Rancho Santa Ana Botanic Garden, SB_SBBG- Santa Barbara Botanic Garden	Alkali playa, Marsh & swamp Salt marsh, Vernal pool, Wetland
Laterallus jamaicensis coturniculus	California black rail	Birds	ABNME03041	303	2	None	Threatened	G3G4T1	S1	null	BLM_S-Sensitive, CDFW_FP-Fully Protected, IUCN_NT-Near Threatened, NABCI_RWL-Red Watch List, USFWS_BCC-Birds of Conservation Concern	Brackish marsh, Freshwater marsh, Marsh & swamp, Salt marsh, Wetland
Lepidium virginicum var. robinsonii	Robinson's pepper-grass	Dicots	PDBRA1M114	142	11	None	None	G5T3	S3	4.3	null	Chaparral, Coastal scrub
Lepus californicus bennettii	San Diego black-tailed jackrabbit	Mammals	AMAEB03051	103	14	None	None	G5T3T4	S3S4	null	CDFW_SSC- Species of Special Concern	Coastal scrub
Lycium parishii	Parish's desert-thorn	Dicots	PDSOL0G0D0	21	1	None	None	G4	S1	2B.3	null	Coastal scrub, Sonoran desert scrub
Malacothamnus parishii	Parish's bush-mallow	Dicots	PDMAL0Q0C0	1	1	None	None	GXQ	sx	1A	null	Chaparral, Coastal scrub
Monardella pringlei	Pringle's monardella	Dicots	PDLAM180J0	2	2	None	None	GX	sx	1A	null	Coastal scrub
Myosurus minimus ssp. apus	little mousetail	Dicots	PDRAN0H031	24	1	None	None	G5T2Q	S2	3.1	SB_CRES-San Diego Zoo CRES Native Gene Seed Bank	Valley & foothill grassland, Vernal pool, Wetland
Myotis yumanensis	Yuma myotis	Mammals	AMACC01020	265	1	None	None	G5	S4	null	BLM_S-Sensitive, IUCN_LC-Least Concern, WBWG_LM-Low- Medium Priority	Lower montane coniferous forest, Riparian forest, Riparian woodland, Upper montane coniferous fores
Nasturtium gambelii	Gambel's water cress	Dicots	PDBRA270V0	13	1	Endangered	Threatened	G1	S1	1B.1	SB_CalBG/RSABG- California/Rancho Santa Ana Botanic Garden, SB_SBBG- Santa Barbara Botanic Garden	Brackish marsh, Freshwater marsh, Marsh & swamp, Wetland
Navarretia fossalis	spreading navarretia	Dicots	PDPLM0C080	78	7	Threatened	None	G2	S2	1B.1	SB_CalBG/RSABG- California/Rancho Santa Ana Botanic Garden, SB_CRES- San Diego Zoo CRES Native Gene Seed Bank	Alkali playa, Chenopod scrub, Marsh & swamp, Vernal pool, Wetland
Neolarra alba	white cuckoo	Insects	IIHYM81010	8	4	None	None	GH	SH	null	null	null
<del></del>	1	<del> </del>	1	+	<del>                                     </del>	<del>                                     </del>	-		<del>                                     </del>		1	

23/2020												
Neotoma lepida intermedia	San Diego desert woodrat	Mammals	AMAFF08041	132	3	None	None	G5T3T4	S3S4	null	CDFW_SSC- Species of Special Concern	Coastal scrub
Nyctinomops femorosaccus	pocketed free-tailed bat	Mammals	AMACD04010	90	4	None	None	G4	S3	null	CDFW_SSC- Species of Special Concern, IUCN_LC- Least Concern, WBWG_M-Medium Priority	Joshua tree woodland, Pin & juniper woodlands, Riparian scrub Sonoran dese scrub
Oncorhynchus mykiss irideus pop. 10	steelhead - southern California DPS	Fish	AFCHA0209J	20	1	Endangered	None	G5T1Q	S1	null	AFS_EN- Endangered	Aquatic, South coast flowing waters
Onychomys torridus ramona	southern grasshopper mouse	Mammals	AMAFF06022	28	3	None	None	G5T3	S3	null	CDFW_SSC- Species of Special Concern	Chenopod scr
Pandion haliaetus	osprey	Birds	ABNKC01010	504	1	None	None	G5	S4	null	CDF_S-Sensitive, CDFW_WL-Watch List, IUCN_LC- Least Concern	Riparian fores
Perognathus longimembris brevinasus	Los Angeles pocket mouse	Mammals	AMAFD01041	70	12	None	None	G5T1T2	S1S2	null	CDFW_SSC- Species of Special Concern	Coastal scrub
Phacelia stellaris	Brand's star phacelia	Dicots	PDHYD0C510	15	1	None	None	G1	S1	1B.1	SB_CalBG/RSABG- California/Rancho Santa Ana Botanic Garden	Coastal dunes Coastal scrub
Phrynosoma blainvillii	coast horned lizard	Reptiles	ARACF12100	784	29	None	None	G3G4	S3S4	null	BLM_S-Sensitive, CDFW_SSC- Species of Special Concern, IUCN_LC- Least Concern	Chaparral, Cismontane woodland, Coastal bluff scrub, Coastal scrub, Desert wash, Pinon & juniper woodlands, Riparian scrub Riparian woodland, Vall & foothill grassland
Polioptila californica californica	coastal California gnatcatcher	Birds	ABPBJ08081	907	56	Threatened	None	G4G5T2Q	S2	null	CDFW_SSC- Species of Special Concern, NABCI_YWL-Yellow Watch List	Coastal bluff scrub, Coastal scrub
Pseudognaphalium leucocephalum	white rabbit- tobacco	Dicots	PDAST440C0	62	3	None	None	G4	S2	2B.2	null	Chaparral, Cismontane woodland, Coastal scrub, Riparian woodland
Rana muscosa	southern mountain yellow-legged frog	Amphibians	AAABH01330	186	1	Endangered	Endangered	G1	S1	null	CDFW_WL-Watch List, IUCN_EN- Endangered, USFS_S-Sensitive	Aquatic
Rhaphiomidas terminatus abdominalis	Delhi Sands flower-loving fly	Insects	IIDIP05021	36	30	Endangered	None	G1T1	S1	null	null	Interior dunes
Rhinichthys osculus ssp. 3	Santa Ana speckled dace	Fish	AFCJB3705K	13	2	None	None	G5T1	S1	null	AFS_TH- Threatened, CDFW_SSC- Species of Special Concern, USFS_S- Sensitive	Aquatic, South coast flowing waters
Ribes divaricatum var. parishii	Parish's gooseberry	Dicots	PDGRO020F3	5	1	None	None	G5TX	sx	1A	null	Riparian woodland
Riversidian Alluvial Fan Sage Scrub	Riversidian Alluvial Fan Sage Scrub	Scrub	CTT32720CA	30	3	None	None	G1	S1.1	null	null	Coastal scrub
Salvadora hexalepis virgultea	coast patch- nosed snake	Reptiles	ARADB30033	34	1	None	None	G5T4	S2S3	null	CDFW_SSC- Species of Special Concern	Coastal scrub
Senecio aphanactis	chaparral ragwort	Dicots	PDAST8H060	98	3	None	None	G3	S2	2B.2	SB_CalBG/RSABG- California/Rancho Santa Ana Botanic Garden, SB_CRES- San Diego Zoo CRES Native Gene Seed Bank	Chaparral, Cismontane woodland, Coastal scrub
Setophaga petechia	yellow warbler	Birds	ABPBX03010	78	2	None	None	G5	S3S4		CDFW_SSC- Species of Special Concern, USFWS_BCC-Birds of Conservation Concern	Riparian fores Riparian scrub Riparian woodland
Sidalcea	salt spring	Dicots	PDMAL110J0	30	1	None	None	G4	S2	2B.2	USFS_S-Sensitive	Alkali playa,

23/2020						FIIII	View					
neomexicana	checkerbloom											Chaparral, Coastal scrub, Lower montane coniferous forest, Mojavear desert scrub, Wetland
Southern California Arroyo Chub/Santa Ana Sucker Stream	Southern California Arroyo Chub/Santa Ana Sucker Stream	Inland Waters	CARE2330CA	4	1	None	None	GNR	SNR	null	null	null
Southern Coast Live Oak Riparian Forest	Southern Coast Live Oak Riparian Forest	Riparian	CTT61310CA	246	4	None	None	G4	S4	null	null	Riparian forest
Southern Cottonwood Willow Riparian Forest	Southern Cottonwood Willow Riparian Forest	Riparian	CTT61330CA	111	8	None	None	G3	S3.2	null	null	Riparian forest
Southern Riparian Forest	Southern Riparian Forest	Riparian	CTT61300CA	20	1	None	None	G4	S4	null	null	Riparian forest
Southern Riparian Scrub	Southern Riparian Scrub	Riparian	CTT63300CA	56	1	None	None	G3	S3.2	null	null	Riparian scrub
Southern Sycamore Alder Riparian Woodland	Southern Sycamore Alder Riparian Woodland	Riparian	CTT62400CA	230	19	None	None	G4	S4	null	null	Riparian woodland
Southern Willow Scrub	Southern Willow Scrub	Riparian	CTT63320CA	45	2	None	None	G3	S2.1	null	null	Riparian scrub
Spea hammondii	western spadefoot	Amphibians	AAABF02020	1409	43	None	None	G3	S3	null	BLM_S-Sensitive, CDFW_SSC- Species of Special Concern, IUCN_NT- Near Threatened	Cismontane woodland, Coastal scrub, Valley & foothill grassland, Vernal pool, Wetland
Sphenopholis obtusata	prairie wedge grass	Monocots	PMPOA5T030	19	2	None	None	G5	S2	2B.2	null	Cismontane woodland, Meadow & seep Wetland
Spinus lawrencei	Lawrence's goldfinch	Birds	ABPBY06100	4	2	None	None	G3G4	S3S4	null	IUCN_LC-Least Concern, NABCI_YWL-Yellow Watch List, USFWS_BCC-Birds of Conservation Concern	Broadleaved upland forest, Chaparral, Pinon & juniper woodlands, Riparian woodland
Streptocephalus woottoni	Riverside fairy shrimp	Crustaceans	ICBRA07010	83	2	Endangered	None	G1G2	S1S2	null	IUCN_EN- Endangered	Coastal scrub, Valley & foothill grassland, Vernal pool, Wetland
Symphyotrichum defoliatum	San Bernardino aster	Dicots	PDASTE80C0	102	4	None	None	G2	S2	1B.2	SB_CalBG/RSABG-California/Rancho Santa Ana Botanic Garden, SB_CRES-San Diego Zoo CRES Native Gene Seed Bank, USFS_S-Sensitive	Cismontane woodland, Coastal scrub, Lower montane coniferous forest, Marsh & swamp, Meadow & seep Valley & foothill grassland
Taxidea taxus	American badger	Mammals	AMAJF04010	594	3	None	None	G5	S3	null	CDFW_SSC- Species of Special Concern, IUCN_LC- Least Concern	Alkali marsh, Alkali playa, Alpine, Alpine, Alpine, Alpine dwarf scrub, Bog & fen, Brackish marsh, Broadleaved upland forest, Chaparral, Chenopod scrub, Cismontane woodland, Closed-cone coniferous forest, Coastal bluff scrub, Coastal dunes, Coastal prairie, Coastal prairie, Coastal scrub, Desert dunes, Desert wash, Freshwater

2/23/2020						Print	View					
												marsh, Great Basin grassland, Great Basin grassland, Great Basin scrub, Interior dunes, Ione formation, Joshua tree woodland, Limestone, Lower montane coniferous forest, Marsh & swamp, Meadow & seep, Mojavean desert scrub, Montane dwarf scrub, Montane dwarf scrub, Toldgrowth, Pavement plain, Redwood, Riparian forest, Riparian scrub, Riparian scrub, Riparian woodland, Salt marsh, Sonoran desert scrub, Sonoran thorn woodland, Ultramafic, Upper montane coniferous forest, Upper Sonoran scrub, Valley & foothill grassland
Texosporium sancti-jacobi	woven-spored lichen	Lichens	NLTEST7980	19	1	None	None	G3	S2	3	null	Chaparral
Thamnophis hammondii	two-striped gartersnake	Reptiles	ARADB36160	184	2	None	None	G4	S3S4	null	BLM_S-Sensitive, CDFW_SSC- Species of Special Concern, IUCN_LC- Least Concern, USFS_S-Sensitive	Marsh & swamp, Riparian scrub, Riparian woodland, Wetland
Trichocoronis wrightii var. wrightii	Wright's trichocoronis	Dicots	PDAST9F031	12	3	None	None	G4T3	S1	2B.1	null	Marsh & swamp, Meadow & seep, Riparian forest, Vernal pool, Wetland
Vireo bellii pusillus	least Bell's vireo	Birds	ABPBW01114	503	49	Endangered	Endangered	G5T2	S2	null	IUCN_NT-Near Threatened, NABCI_YWL-Yellow Watch List	Riparian forest, Riparian scrub, Riparian woodland



\*The database used to provide updates to the Online Inventory is under construction. View updates and changes made since May 2019 here.

#### **Plant List**

52 matches found. Click on scientific name for details

#### Search Criteria

Found in Quads 3411714, 3411713, 3411712, 3311784, 3311782, 3311774, 3311772 3311773 and 3311783;

#### Q Modify Search Criteria **Export to Excel** Modify Columns Modify Sort Modify So

Scientific Name	Common Name	Family	Lifeform	Blooming Period	CA Rare Plant Rank	State Rank	Global Rank
Abronia villosa var. aurita	chaparral sand- verbena	Nyctaginaceae	annual herb	(Jan)Mar- Sep	1B.1	S2	G5T2?
Allium munzii	Munz's onion	Alliaceae	perennial bulbiferous herb	Mar-May	1B.1	S1	G1
Ambrosia pumila	San Diego ambrosia	Asteraceae	perennial rhizomatous herb	Apr-Oct	1B.1	S1	G1
Arenaria paludicola	marsh sandwort	Caryophyllaceae	perennial stoloniferous herb	May-Aug	1B.1	S1	G1
Artemisia palmeri	San Diego sagewort	Asteraceae	perennial deciduous shrub	(Feb)May- Sep	4.2	S3?	G3?
Asplenium vespertinum	western spleenwort	Aspleniaceae	perennial rhizomatous herb	Feb-Jun	4.2	S4	G4
Astragalus hornii var. hornii	Horn's milk-vetch	Fabaceae	annual herb	May-Oct	1B.1	S1	G4G5T1T2
Atriplex coronata var. notatior	San Jacinto Valley crownscale	Chenopodiaceae	annual herb	Apr-Aug	1B.1	S1	G4T1
Atriplex pacifica	South Coast saltscale	Chenopodiaceae	annual herb	Mar-Oct	1B.2	S2	G4
Atriplex parishii	Parish's brittlescale	Chenopodiaceae	annual herb	Jun-Oct	1B.1	S1	G1G2
<u>Atriplex serenana var.</u> <u>davidsonii</u>	Davidson's saltscale	Chenopodiaceae	annual herb	Apr-Oct	1B.2	S1	G5T1
Berberis nevinii	Nevin's barberry	Berberidaceae	perennial evergreen shrub	(Feb)Mar- Jun	1B.1	S1	G1
Brodiaea filifolia	thread-leaved brodiaea	Themidaceae	perennial bulbiferous herb	Mar-Jun	1B.1	S2	G2
Calochortus plummerae	Plummer's mariposa lily	Liliaceae	perennial bulbiferous herb	May-Jul	4.2	S4	G4
Carex comosa	bristly sedge	Cyperaceae	perennial rhizomatous herb	May-Sep	2B.1	S2	G5

12/23/2020		CINES	inventory Results				
Caulanthus simulans	Payson's jewelflower	Brassicaceae	annual herb	(Feb)Mar- May(Jun)	4.2	S4	G4
<u>Centromadia pungens ssp.</u> <u>laevis</u>	smooth tarplant	Asteraceae	annual herb	Apr-Sep	1B.1	S2	G3G4T2
<u>Chloropyron maritimum</u> <u>ssp. maritimum</u>	salt marsh bird's- beak	Orobanchaceae	annual herb (hemiparasitic)	May- Oct(Nov)	1B.2	S1	G4?T1
Chorizanthe leptotheca	Peninsular spineflower	Polygonaceae	annual herb	May-Aug	4.2	S3	G3
<u>Chorizanthe parryi var.</u> <u>parryi</u>	Parry's spineflower	Polygonaceae	annual herb	Apr-Jun	1B.1	S2	G3T2
<u>Chorizanthe polygonoides</u> <u>var. longispina</u>	long-spined spineflower	Polygonaceae	annual herb	Apr-Jul	1B.2	S3	G5T3
Convolvulus simulans	small-flowered morning-glory	Convolvulaceae	annual herb	Mar-Jul	4.2	S4	G4
<u>Cuscuta obtusiflora var.</u> g <u>landulosa</u>	Peruvian dodder	Convolvulaceae	annual vine (parasitic)	Jul-Oct	2B.2	SH	G5T4?
<u>Cylindropuntia californica</u> <u>var. californica</u>	snake cholla	Cactaceae	perennial stem succulent	Apr-May	1B.1	S1	G3T2
Deinandra paniculata	paniculate tarplant	Asteraceae	annual herb	(Mar)Apr- Nov(Dec)	4.2	S4	G4
Dodecahema leptoceras	slender-horned spineflower	Polygonaceae	annual herb	Apr-Jun	1B.1	S1	G1
<u>Dudleya multicaulis</u>	many-stemmed dudleya	Crassulaceae	perennial herb	Apr-Jul	1B.2	S2	G2
Eriastrum densifolium ssp. sanctorum	Santa Ana River woollystar	Polemoniaceae	perennial herb	Apr-Sep	1B.1	S1	G4T1
Galium californicum ssp. primum	Alvin Meadow bedstraw	Rubiaceae	perennial herb	May-Jul	1B.2	S2	G5T2
<u>Harpagonella palmeri</u>	Palmer's grapplinghook	Boraginaceae	annual herb	Mar-May	4.2	S3	G4
Helianthus nuttallii ssp. parishii	Los Angeles sunflower	Asteraceae	perennial rhizomatous herb	Aug-Oct	1A	SH	G5TH
Hordeum intercedens	vernal barley	Poaceae	annual herb	Mar-Jun	3.2	S3S4	G3G4
Horkelia cuneata var. puberula	mesa horkelia	Rosaceae	perennial herb	Feb- Jul(Sep)	1B.1	S1	G4T1
Imperata brevifolia	California satintail	Poaceae	perennial rhizomatous herb	Sep-May	2B.1	S3	G4
<u>Lasthenia glabrata ssp.</u> <u>coulteri</u>	Coulter's goldfields	Asteraceae	annual herb	Feb-Jun	1B.1	S2	G4T2
<u>Lepidium virginicum var.</u> <u>robinsonii</u>	Robinson's pepper- grass	Brassicaceae	annual herb	Jan-Jul	4.3	S3	G5T3
Malacothamnus parishii	Parish's bush- mallow	Malvaceae	perennial deciduous shrub	Jun-Jul	1A	SX	GXQ
<u>Microseris douglasii ssp.</u> <u>platycarpha</u>	small-flowered microseris	Asteraceae	annual herb	Mar-May	4.2	S4	G4T4
Monardella pringlei	Pringle's monardella	Lamiaceae	annual herb	May-Jun	1A	SX	GX
Myosurus minimus ssp. apus	little mousetail	Ranunculaceae	annual herb	Mar-Jun	3.1	S2	G5T2Q

12/23/2020		CNPS	Inventory Results				
Nasturtium gambelii	Gambel's water cress	Brassicaceae	perennial rhizomatous herb	Apr-Oct	1B.1	S1	G1
Navarretia fossalis	spreading navarretia	Polemoniaceae	annual herb	Apr-Jun	1B.1	S2	G2
Phacelia stellaris	Brand's star phacelia	Hydrophyllaceae	annual herb	Mar-Jun	1B.1	S1	G1
<u>Pseudognaphalium</u> <u>leucocephalum</u>	white rabbit- tobacco	Asteraceae	perennial herb	(Jul)Aug- Nov(Dec)	2B.2	S2	G4
Ribes divaricatum var. parishii	Parish's gooseberry	Grossulariaceae	perennial deciduous shrub	Feb-Apr	1A	SX	G5TX
Romneya coulteri	Coulter's matilija poppy	Papaveraceae	perennial rhizomatous herb	Mar- Jul(Aug)	4.2	S4	G4
Senecio aphanactis	chaparral ragwort	Asteraceae	annual herb	Jan- Apr(May)	2B.2	S2	G3
Sidalcea neomexicana	salt spring checkerbloom	Malvaceae	perennial herb	Mar-Jun	2B.2	S2	G4
Sphenopholis obtusata	prairie wedge grass	Poaceae	perennial herb	Apr-Jul	2B.2	S2	G5
<u>Symphyotrichum</u> <u>defoliatum</u>	San Bernardino aster	Asteraceae	perennial rhizomatous herb	Jul- Nov(Dec)	1B.2	S2	G2
Texosporium sancti-jacobi	woven-spored lichen	Caliciaceae	crustose lichen (terricolous)		3	S1	G3
<u>Trichocoronis wrightii var.</u> <u>wrightii</u>	Wright's trichocoronis	Asteraceae	annual herb	May-Sep	2B.1	S1	G4T3

#### **Suggested Citation**

California Native Plant Society, Rare Plant Program. 2020. Inventory of Rare and Endangered Plants of California (online edition, v8-03 0.39). Website http://www.rareplants.cnps.org [accessed 23 December 2020].

Search the Inventory	Information	Contributors
Simple Search	About the Inventory	The Calflora Database
Advanced Search	About the Rare Plant Program	The California Lichen Society
<u>Glossary</u>	CNPS Home Page	California Natural Diversity Database
	About CNPS	The Jepson Flora Project
	Join CNPS	The Consortium of California Herbaria
		<u>CalPhotos</u>

#### **Questions and Comments**

rareplants@cnps.org

© Copyright 2010-2018 California Native Plant Society. All rights reserved.

**IPaC** 

**U.S. Fish & Wildlife Service** 

## IPaC resource list

This report is an automatically generated list of species and other resources such as critical habitat (collectively referred to as *trust resources*) under the U.S. Fish and Wildlife Service's (USFWS) jurisdiction that are known or expected to be on or near the project area referenced below. The list may also include trust resources that occur outside of the project area, but that could potentially be directly or indirectly affected by activities in the project area. However, determining the likelihood and extent of effects a project may have on trust resources typically requires gathering additional site-specific (e.g., vegetation/species surveys) and project-specific (e.g., magnitude and timing of proposed activities) information.

Below is a summary of the project information you provided and contact information for the USFWS office(s) with jurisdiction in the defined project area. Please read the introduction to each section that follows (Endangered Species, Migratory Birds, USFWS Facilities, and NWI Wetlands) for additional information applicable to the trust resources addressed in that section.

### Location

Riverside County, California



## Local office

Carlsbad Fish And Wildlife Office

**\( (760) 431-9440** 

**(760)** 431-5901

2177 Salk Avenue - Suite 250 Carlsbad, CA 92008-7385

http://www.fws.gov/carlsbad/

## Endangered species

This resource list is for informational purposes only and does not constitute an analysis of project level impacts.

The primary information used to generate this list is the known or expected range of each species. Additional areas of influence (AOI) for species are also considered. An AOI includes areas outside of the species range if the species could be indirectly affected by activities in that area (e.g., placing a dam upstream of a fish population, even if that fish does not occur at the dam site, may indirectly impact the species by reducing or eliminating water flow downstream). Because species can move, and site conditions can change, the species on this list are not guaranteed to be found on or near the project area. To fully determine any potential effects to species, additional site-specific and project-specific information is often required.

Section 7 of the Endangered Species Act **requires** Federal agencies to "request of the Secretary information whether any species which is listed or proposed to be listed may be present in the area of such proposed action" for any project that is conducted, permitted, funded, or licensed by any Federal agency. A letter from the local office and a species list which fulfills this requirement can **only** be obtained by requesting an official species list from either the Regulatory Review section in IPaC (see directions below) or from the local field office directly.

For project evaluations that require USFWS concurrence/review, please return to the IPaC website and request an official species list by doing the following:

- 1. Draw the project location and click CONTINUE.
- 2. Click DEFINE PROJECT.
- 3. Log in (if directed to do so).
- 4. Provide a name and description for your project.
- 5. Click REQUEST SPECIES LIST.

Listed species<sup>1</sup> and their critical habitats are managed by the <u>Ecological Services Program</u> of the U.S. Fish and Wildlife Service (USFWS) and the fisheries division of the National Oceanic and Atmospheric Administration (NOAA Fisheries<sup>2</sup>).

Species and critical habitats under the sole responsibility of NOAA Fisheries are **not** shown on this list. Please contact <u>NOAA Fisheries</u> for <u>species under their jurisdiction</u>.

- 1. Species listed under the <u>Endangered Species Act</u> are threatened or endangered; IPaC also shows species that are candidates, or proposed, for listing. See the <u>listing status page</u> for more information.
- 2. <u>NOAA Fisheries</u>, also known as the National Marine Fisheries Service (NMFS), is an office of the National Oceanic and Atmospheric Administration within the Department of Commerce.

The following species are potentially affected by activities in this location:

### **Mammals**

NAME STATUS

12/23/2020

**Stephens' Kangaroo Rat** Dipodomys stephensi (incl. D. cascus) No critical habitat has been designated for this species.

https://ecos.fws.gov/ecp/species/3495

Endangered

### **Birds**

NAME STATUS

Coastal California Gnatcatcher Polioptila californica californica There is final critical habitat for this species. Your location is outside the critical habitat.

https://ecos.fws.gov/ecp/species/8178

Threatened

Least Bell's Vireo Vireo bellii pusillus

There is **final** critical habitat for this species. Your location is outside the critical habitat.

https://ecos.fws.gov/ecp/species/5945

Endangered

Southwestern Willow Flycatcher Empidonax traillii extimus

There is **final** critical habitat for this species. Your location is outside the critical habitat.

https://ecos.fws.gov/ecp/species/6749

**Endangered** 

### **Fishes**

NAME STATUS

Santa Ana Sucker Catostomus santaanae

There is **final** critical habitat for this species. Your location is outside the critical habitat.

https://ecos.fws.gov/ecp/species/3785

**Threatened** 

### Crustaceans

NAME

Riverside Fairy Shrimp Streptocephalus woottoni

There is **final** critical habitat for this species. Your location is outside the critical habitat.

https://ecos.fws.gov/ecp/species/8148

Endangered

Vernal Pool Fairy Shrimp Branchinecta lynchi

There is **final** critical habitat for this species. Your location is outside the critical habitat.

https://ecos.fws.gov/ecp/species/498

Threatened

## Flowering Plants

NAME STATUS

IPaC: Explore Location

Nevin's Barberry Berberis nevinii

the critical habitat.

There is **final** critical habitat for this species. Your location is outside

https://ecos.fws.gov/ecp/species/8025

San Diego Ambrosia Ambrosia pumila

There is **final** critical habitat for this species. Your location is outside the critical habitat.

https://ecos.fws.gov/ecp/species/8287

Endangered

Endangered

Santa Ana River Woolly-star Eriastrum densifolium ssp.

sanctorum

12/23/2020

No critical habitat has been designated for this species.

https://ecos.fws.gov/ecp/species/6575

Endangered

Spreading Navarretia Navarretia fossalis

There is **final** critical habitat for this species. Your location is outside the critical habitat.

https://ecos.fws.gov/ecp/species/1334

Threatened

Thread-leaved Brodiaea Brodiaea filifolia

There is **final** critical habitat for this species. Your location is outside the critical habitat.

https://ecos.fws.gov/ecp/species/6087

Threatened

## Critical habitats

Potential effects to critical habitat(s) in this location must be analyzed along with the endangered species themselves.

THERE ARE NO CRITICAL HABITATS AT THIS LOCATION.

## Migratory birds

Certain birds are protected under the Migratory Bird Treaty  $Act^{1}$  and the Bald and Golden Eagle Protection  $Act^{2}$ .

Any person or organization who plans or conducts activities that may result in impacts to migratory birds, eagles, and their habitats should follow appropriate regulations and consider implementing appropriate conservation measures, as described <u>below</u>.

- 1. The Migratory Birds Treaty Act of 1918.
- 2. The Bald and Golden Eagle Protection Act of 1940.

Additional information can be found using the following links:

- Birds of Conservation Concern <a href="http://www.fws.gov/birds/management/managed-species/">http://www.fws.gov/birds/management/managed-species/</a> birds-of-conservation-concern.php
- Measures for avoiding and minimizing impacts to birds http://www.fws.gov/birds/management/project-assessment-tools-and-guidance/ conservation-measures.php
- Nationwide conservation measures for birds http://www.fws.gov/migratorybirds/pdf/management/nationwidestandardconservationmeasures.pdf

The birds listed below are birds of particular concern either because they occur on the <u>USFWS Birds</u> of Conservation Concern (BCC) list or warrant special attention in your project location. To learn more about the levels of concern for birds on your list and how this list is generated, see the FAQ below. This is not a list of every bird you may find in this location, nor a guarantee that every bird on this list will be found in your project area. To see exact locations of where birders and the general public have sighted birds in and around your project area, visit the E-bird data mapping tool (Tip: enter your location, desired date range and a species on your list). For projects that occur off the Atlantic Coast, additional maps and models detailing the relative occurrence and abundance of bird species on your list are available. Links to additional information about Atlantic Coast birds, and other important information about your migratory bird list, including how to properly interpret and use your migratory bird report, can be found below.

For guidance on when to schedule activities or implement avoidance and minimization measures to reduce impacts to migratory birds on your list, click on the PROBABILITY OF PRESENCE SUMMARY at the top of your list to see when these birds are most likely to be present and breeding in your project area. TFORC

NAME

BREEDING SEASON (IF A BREEDING SEASON IS INDICATED FOR A BIRD ON YOUR LIST, THE BIRD MAY BREED IN YOUR PROJECT AREA SOMETIME WITHIN THE TIMEFRAME SPECIFIED, WHICH IS A VERY LIBERAL ESTIMATE OF THE DATES INSIDE WHICH THE BIRD BREEDS ACROSS ITS ENTIRE RANGE. "BREEDS ELSEWHERE" INDICATES THAT THE BIRD DOES NOT LIKELY BREED IN YOUR PROJECT AREA.)

**Burrowing Owl** Athene cunicularia

This is a Bird of Conservation Concern (BCC) only in particular Bird Conservation Regions (BCRs) in the continental USA https://ecos.fws.gov/ecp/species/9737

Breeds Mar 15 to Aug 31

Common Yellowthroat Geothlypis trichas sinuosa This is a Bird of Conservation Concern (BCC) only in particular Bird

Conservation Regions (BCRs) in the continental USA https://ecos.fws.gov/ecp/species/2084

Breeds May 20 to Jul 31

#### Costa's Hummingbird Calypte costae

This is a Bird of Conservation Concern (BCC) only in particular Bird Conservation Regions (BCRs) in the continental USA https://ecos.fws.gov/ecp/species/9470

Breeds Jan 15 to Jun 10

#### Golden Eagle Aquila chrysaetos

This is not a Bird of Conservation Concern (BCC) in this area, but warrants attention because of the Eagle Act or for potential susceptibilities in offshore areas from certain types of development or activities.

https://ecos.fws.gov/ecp/species/1680

Breeds Jan 1 to Aug 31

#### Lawrence's Goldfinch Carduelis lawrencei

This is a Bird of Conservation Concern (BCC) throughout its range in the continental USA and Alaska.

https://ecos.fws.gov/ecp/species/9464

Breeds Mar 20 to Sep 20

#### Nuttall's Woodpecker Picoides nuttallii

This is a Bird of Conservation Concern (BCC) only in particular Bird Conservation Regions (BCRs) in the continental USA <a href="https://ecos.fws.gov/ecp/species/9410">https://ecos.fws.gov/ecp/species/9410</a>

Breeds Apr 1 to Jul 20

#### Song Sparrow Melospiza melodia

This is a Bird of Conservation Concern (BCC) only in particular Bird Conservation Regions (BCRs) in the continental USA

Breeds Feb 20 to Sep 5

#### Spotted Towhee Pipilo maculatus clementae

This is a Bird of Conservation Concern (BCC) only in particular Bird Conservation Regions (BCRs) in the continental USA <a href="https://ecos.fws.gov/ecp/species/4243">https://ecos.fws.gov/ecp/species/4243</a>

Breeds Apr 15 to Jul 20

## **Probability of Presence Summary**

The graphs below provide our best understanding of when birds of concern are most likely to be present in your project area. This information can be used to tailor and schedule your project activities to avoid or minimize impacts to birds. Please make sure you read and understand the FAQ "Proper Interpretation and Use of Your Migratory Bird Report" before using or attempting to interpret this report.

#### Probability of Presence (■)

Each green bar represents the bird's relative probability of presence in the 10km grid cell(s) your project overlaps during a particular week of the year. (A year is represented as 12 4-week months.) A taller bar indicates a higher probability of species presence. The survey effort (see below) can be used to establish a level of confidence in the presence score. One can have higher confidence in the presence score if the corresponding survey effort is also high.

How is the probability of presence score calculated? The calculation is done in three steps:

- 1. The probability of presence for each week is calculated as the number of survey events in the week where the species was detected divided by the total number of survey events for that week. For example, if in week 12 there were 20 survey events and the Spotted Towhee was found in 5 of them, the probability of presence of the Spotted Towhee in week 12 is 0.25.
- 2. To properly present the pattern of presence across the year, the relative probability of presence is calculated. This is the probability of presence divided by the maximum probability of presence across all weeks. For example, imagine the probability of presence in week 20 for the Spotted Towhee is 0.05, and that the probability of presence at week 12 (0.25) is the maximum of any week of the year. The relative probability of presence on week 12 is 0.25/0.25 = 1; at week 20 it is 0.05/0.25 = 0.2.
- 3. The relative probability of presence calculated in the previous step undergoes a statistical conversion so that all possible values fall between 0 and 10, inclusive. This is the probability of presence score.

To see a bar's probability of presence score, simply hover your mouse cursor over the bar.

#### Breeding Season (=)

Yellow bars denote a very liberal estimate of the time-frame inside which the bird breeds across its entire range. If there are no yellow bars shown for a bird, it does not breed in your project area.

#### Survey Effort (1)

Vertical black lines superimposed on probability of presence bars indicate the number of surveys performed for that species in the 10km grid cell(s) your project area overlaps. The number of surveys is expressed as a range, for example, 33 to 64 surveys.

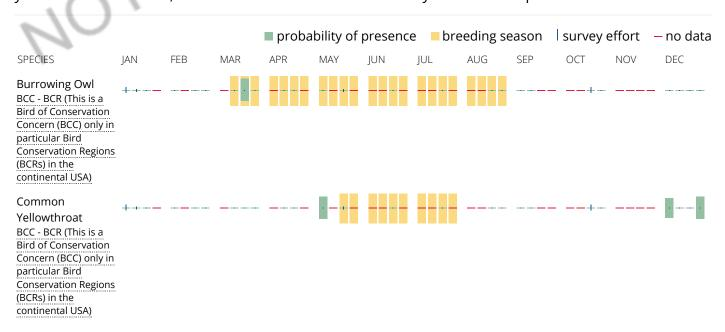
To see a bar's survey effort range, simply hover your mouse cursor over the bar.


#### No Data (–)

A week is marked as having no data if there were no survey events for that week.

#### **Survey Timeframe**

Surveys from only the last 10 years are used in order to ensure delivery of currently relevant information. The exception to this is areas off the Atlantic coast, where bird returns are based on all years of available data, since data in these areas is currently much more sparse.





Tell me more about conservation measures I can implement to avoid or minimize impacts to migratory birds.

<u>Nationwide Conservation Measures</u> describes measures that can help avoid and minimize impacts to all birds at any location year round. Implementation of these measures is particularly important when birds are most likely to occur in the project area. When birds may be breeding in the area, identifying the locations of any active nests and avoiding their destruction is a very helpful impact minimization measure. To see when birds are most likely to

occur and be breeding in your project area, view the Probability of Presence Summary. <u>Additional measures</u> and/or <u>permits</u> may be advisable depending on the type of activity you are conducting and the type of infrastructure or bird species present on your project site.

#### What does IPaC use to generate the migratory birds potentially occurring in my specified location?

The Migratory Bird Resource List is comprised of USFWS <u>Birds of Conservation Concern (BCC)</u> and other species that may warrant special attention in your project location.

The migratory bird list generated for your project is derived from data provided by the <u>Avian Knowledge Network (AKN)</u>. The AKN data is based on a growing collection of <u>survey</u>, <u>banding</u>, <u>and citizen science datasets</u> and is queried and filtered to return a list of those birds reported as occurring in the 10km grid cell(s) which your project intersects, and that have been identified as warranting special attention because they are a BCC species in that area, an eagle (<u>Eagle Act</u> requirements may apply), or a species that has a particular vulnerability to offshore activities or development.

Again, the Migratory Bird Resource list includes only a subset of birds that may occur in your project area. It is not representative of all birds that may occur in your project area. To get a list of all birds potentially present in your project area, please visit the AKN Phenology Tool.

## What does IPaC use to generate the probability of presence graphs for the migratory birds potentially occurring in my specified location?

The probability of presence graphs associated with your migratory bird list are based on data provided by the <u>Avian Knowledge Network (AKN)</u>. This data is derived from a growing collection of <u>survey</u>, <u>banding</u>, <u>and citizen science datasets</u>.

Probability of presence data is continuously being updated as new and better information becomes available. To learn more about how the probability of presence graphs are produced and how to interpret them, go the Probability of Presence Summary and then click on the "Tell me about these graphs" link.

#### How do I know if a bird is breeding, wintering, migrating or present year-round in my project area?

To see what part of a particular bird's range your project area falls within (i.e. breeding, wintering, migrating or year-round), you may refer to the following resources: The Cornell Lab of Ornithology All About Birds Bird Guide, or (if you are unsuccessful in locating the bird of interest there), the Cornell Lab of Ornithology Neotropical Birds guide. If a bird on your migratory bird species list has a breeding season associated with it, if that bird does occur in your project area, there may be nests present at some point within the timeframe specified. If "Breeds elsewhere" is indicated, then the bird likely does not breed in your project area.

#### What are the levels of concern for migratory birds?

Migratory birds delivered through IPaC fall into the following distinct categories of concern:

- 1. "BCC Rangewide" birds are <u>Birds of Conservation Concern</u> (BCC) that are of concern throughout their range anywhere within the USA (including Hawaii, the Pacific Islands, Puerto Rico, and the Virgin Islands);
- 2. "BCC BCR" birds are BCCs that are of concern only in particular Bird Conservation Regions (BCRs) in the continental USA; and
- 3. "Non-BCC Vulnerable" birds are not BCC species in your project area, but appear on your list either because of the <u>Eagle Act</u> requirements (for eagles) or (for non-eagles) potential susceptibilities in offshore areas from certain types of development or activities (e.g. offshore energy development or longline fishing).

Although it is important to try to avoid and minimize impacts to all birds, efforts should be made, in particular, to avoid and minimize impacts to the birds on this list, especially eagles and BCC species of rangewide concern. For more information on conservation measures you can implement to help avoid and minimize migratory bird impacts and requirements for eagles, please see the FAQs for these topics.

#### Details about birds that are potentially affected by offshore projects

For additional details about the relative occurrence and abundance of both individual bird species and groups of bird species within your project area off the Atlantic Coast, please visit the <u>Northeast Ocean Data Portal</u>. The Portal also offers data and information about other taxa besides birds that may be helpful to you in your project review. Alternately, you may download the bird model results files underlying the portal maps through the <u>NOAA NCCOS Integrative Statistical Modeling and Predictive Mapping of Marine Bird Distributions and Abundance on the Atlantic Outer Continental Shelf project webpage.</u>

Bird tracking data can also provide additional details about occurrence and habitat use throughout the year, including migration. Models relying on survey data may not include this information. For additional information on marine bird tracking data, see the <u>Diving Bird Study</u> and the <u>nanotag studies</u> or contact <u>Caleb Spiegel</u> or <u>Pam Loring</u>.

#### What if I have eagles on my list?

If your project has the potential to disturb or kill eagles, you may need to <u>obtain a permit</u> to avoid violating the Eagle Act should such impacts occur.

#### Proper Interpretation and Use of Your Migratory Bird Report

The migratory bird list generated is not a list of all birds in your project area, only a subset of birds of priority concern. To learn more about how your list is generated, and see options for identifying what other birds may be in your project area, please see the FAQ "What does IPaC use to generate the migratory birds potentially occurring in my specified location". Please be aware this report provides the "probability of presence" of birds within the 10 km grid cell(s) that overlap your project; not your exact project footprint. On the graphs provided, please also look carefully at the survey effort (indicated by the black vertical bar) and for the existence of the "no data" indicator (a red horizontal bar). A high survey effort is the key component. If the survey effort is high, then the probability of presence score can be viewed as more dependable. In contrast, a low survey effort bar or no data bar means a lack of data and, therefore, a lack of certainty about presence of the species. This list is not perfect; it is simply a starting point for identifying what birds of concern have the potential to be in your project area, when they might be there, and if they might be breeding (which means nests might be present). The list helps you know what to look for to confirm presence, and helps guide you in knowing when to implement conservation measures to avoid or minimize potential impacts from your project activities, should presence be confirmed. To learn more about conservation measures, visit the FAQ "Tell me about conservation measures I can implement to avoid or minimize impacts to migratory birds" at the bottom of your migratory bird trust resources page.

## Facilities

### Wildlife refuges and fish hatcheries

REFUGE AND FISH HATCHERY INFORMATION IS NOT AVAILABLE AT THIS TIME

## Wetlands in the National Wetlands Inventory

Impacts to <u>NWI wetlands</u> and other aquatic habitats may be subject to regulation under Section 404 of the Clean Water Act, or other State/Federal statutes.

For more information please contact the Regulatory Program of the local <u>U.S. Army Corps of Engineers District</u>.

THERE ARE NO KNOWN WETLANDS AT THIS LOCATION.

#### **Data limitations**

The Service's objective of mapping wetlands and deepwater habitats is to produce reconnaissance level information on the location, type and size of these resources. The maps are prepared from the analysis of high altitude imagery. Wetlands are identified based on vegetation, visible hydrology and geography. A margin of error is inherent in the use of imagery; thus, detailed on-the-ground inspection of any particular site may result in revision of the wetland boundaries or classification established through image analysis.

The accuracy of image interpretation depends on the quality of the imagery, the experience of the image analysts, the amount and quality of the collateral data and the amount of ground truth verification work conducted.

Metadata should be consulted to determine the date of the source imagery used and any mapping problems.

Wetlands or other mapped features may have changed since the date of the imagery or field work. There may be occasional differences in polygon boundaries or classifications between the information depicted on the map and the actual conditions on site.

#### **Data exclusions**

Certain wetland habitats are excluded from the National mapping program because of the limitations of aerial imagery as the primary data source used to detect wetlands. These habitats include seagrasses or submerged aquatic vegetation that are found in the intertidal and subtidal zones of estuaries and nearshore coastal waters. Some deepwater reef communities (coral or tuberficid worm reefs) have also been excluded from the inventory. These habitats, because of their depth, go undetected by aerial imagery.

#### **Data precautions**

Federal, state, and local regulatory agencies with jurisdiction over wetlands may define and describe wetlands in a different manner than that used in this inventory. There is no attempt, in either the design or products of this inventory, to define the limits of proprietary jurisdiction of any Federal, state, or local government or to establish the geographical scope of the regulatory programs of government agencies. Persons intending to engage in activities involving modifications within or adjacent to wetland areas should seek the advice of appropriate federal, state, or local agencies concerning specified agency regulatory programs and proprietary jurisdictions that may affect such activities.