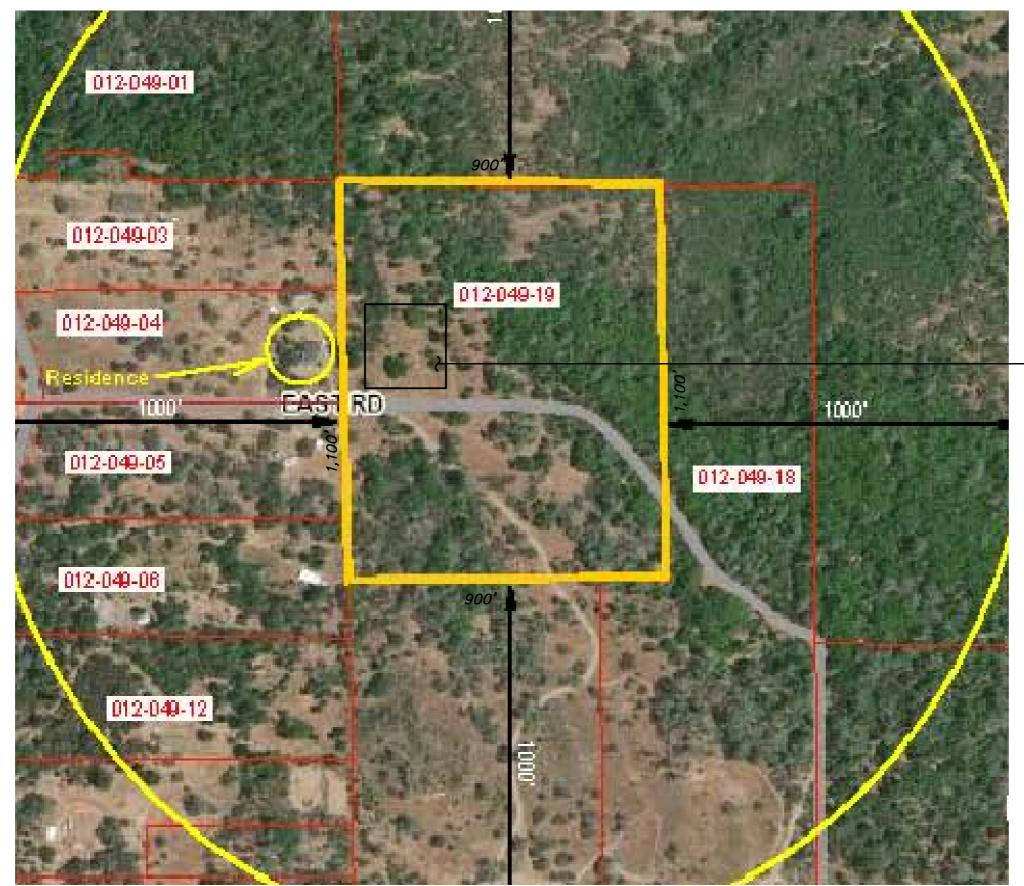
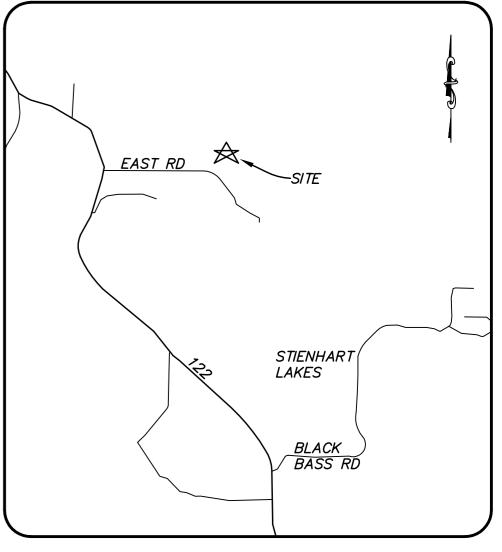
# EAST ROAD FARMS SITE PLAN SET COMMERCIAL CANNABIS CULTIVATION APPLICATION

JANUARY 2020





# VICINITY MAP

NOT TO SCALE

### SHEET INDEX

- COVER SHEET
- SURROUNDING AREA AERIAL
- EXISTING SITE PLAN SITE PLAN PROPOSED
- PROPOSED CANNABIS CULTIVATION SITE IMPROVEMENT DETAILS
- PROPOSED SECURITY MEASURES

### **OWNER**

ROGELIA & SERGIO OCHOA 1521 KEATS PLACE ROHNERT PARK, CALIFORNIA 94928 (707) 508-5656

# **APPLICANT**

NICHOLAS PAUL ROSALES 7807 FOPPIANO WAY WINDSOR, CA 95492 (707) 318-1758 nickrose217@gmail.com

## SITE ADDRESS

19658 EAST ROAD LOWER LAKE, CA 95457 APN 012-049-190

### PROPERTY AREA

SHEET

*OF* <u>7</u>

22.64 ACRES

BW DESIGNED BY: DRAFTED BY: <u>\_\_BW</u>\_ CHECKED BY:

WEST & ASSOCIATES ENGINEERING, INC.

Vacaville, Ca, Phone (707) 761-2307



	JANUARY 2020
	COMMERCIAL CANNABIS CULTIVATION APPLICATION
PROJECT:	EAST ROAD FARMS

SHEET TITLE: COVER SHEET

PROPOSED CANNABIS

CULTIVATION AREA

60,000 SQ. FT. WILL HOUSE 1 ACRE OF

MATURE CANNABIS

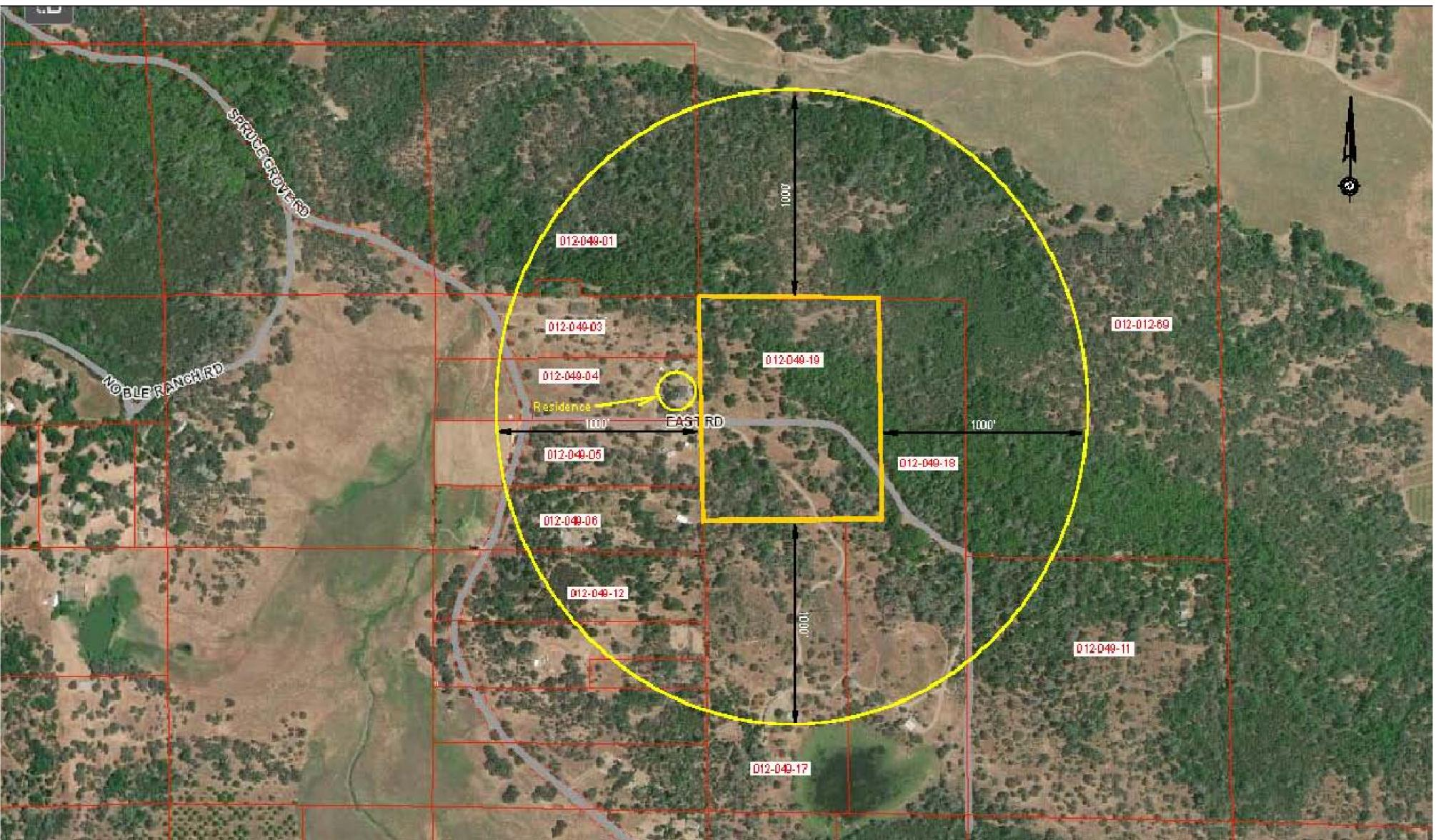
SCALE: DWG: 20-001 JOB NO: 20-001 XREF:

THERE ARE NO PUBLIC OR PRIVATE SCHOOLS, DEVELOPED PARKS, DRUG OR ALCOHOL REHABILITION FACILITIES, LICENSED CHILD CARE FACILITIES, OR CHURCH OR YOUTH—ORIENTED FACILITIES CATERING TO OR PROVIDING SERVICES PRIMARILY INTENDED FOR MINORS WITHIN 1,250 FEET OF THE EAST ROAD FARMS PROPERTY. NOTE 1:

NO DEFINED WATER COURSES EXIST WITHIN 1,000 FEET OF THE EAST ROAD FARMS PROPERTY.

SURROUNDING AREA AERIAL EAST ROAD FARMS COMMERCIAL CANNABIS CULTIVATION APPLICATION JANUARY 2020





\_*BW*\_ DESIGNED BY: <u>NRF</u> DRAFTED BY:

CHECKED BY:

\_*BW*\_

NOTE 2:

WEST & ASSOCIATES ENGINEERING, INC.

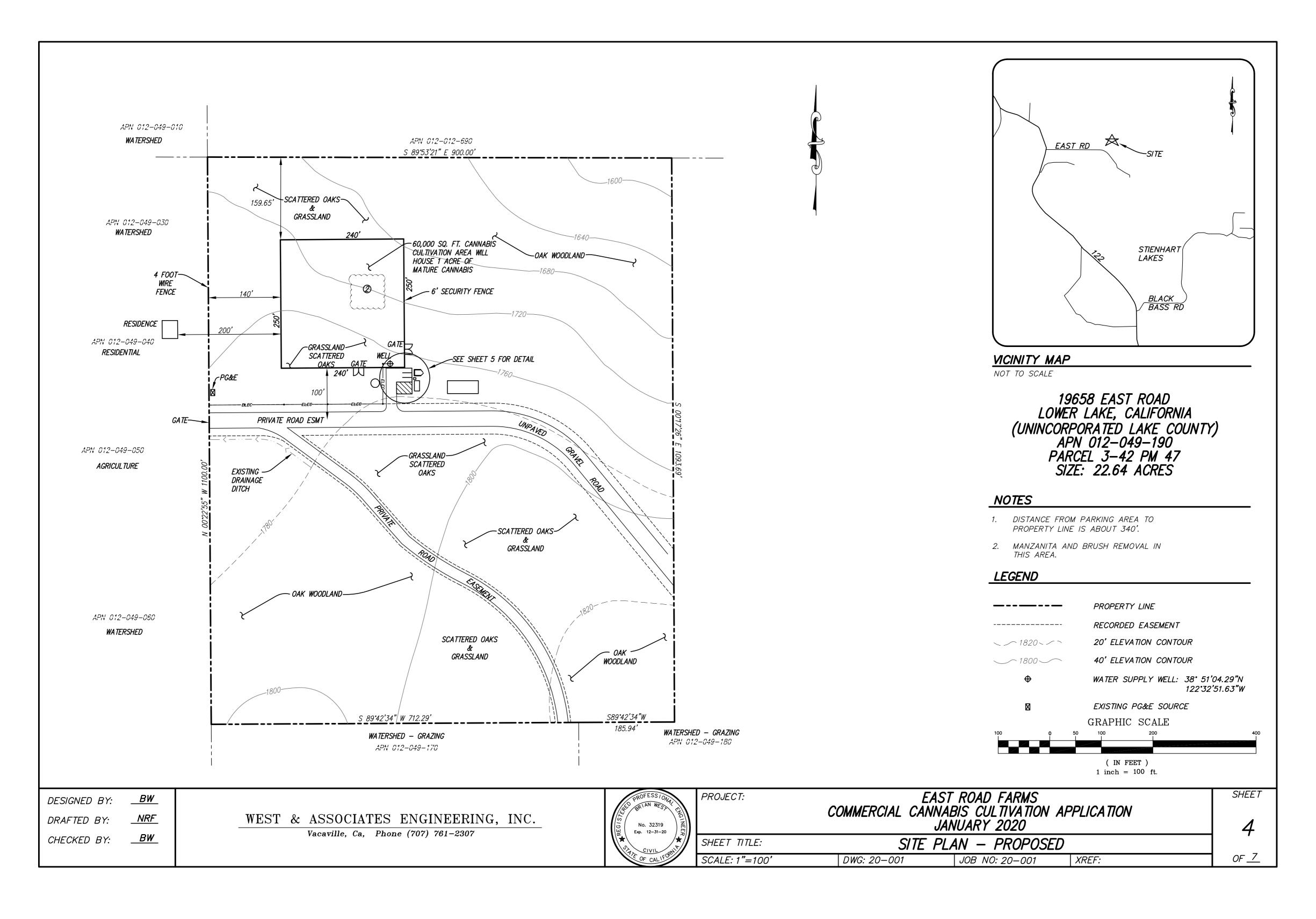
Vacaville, Ca, Phone (707) 761-2307

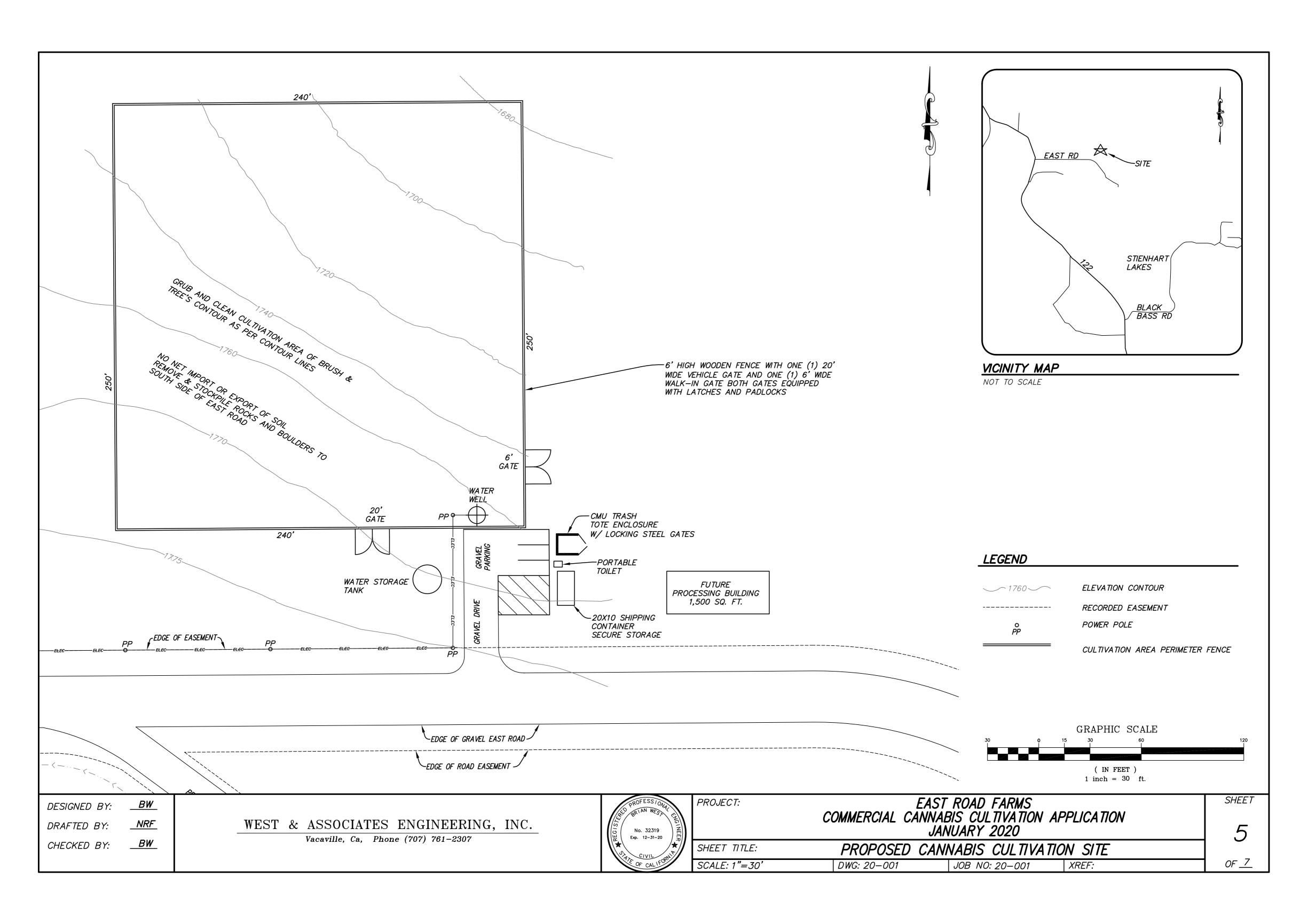


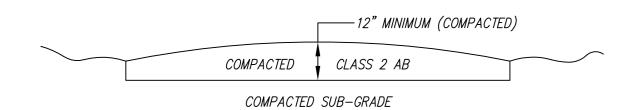
PROJECT:  COMMERCIAL CANNABIS CULTIVATION APPLICATION  JANUARY 2020					
SHEET TITLE:	SURROUNDING AREA AERIAL				
SCALE:	DWG: 20-001	JOB NO: 20-001	XREF:		

SHEET

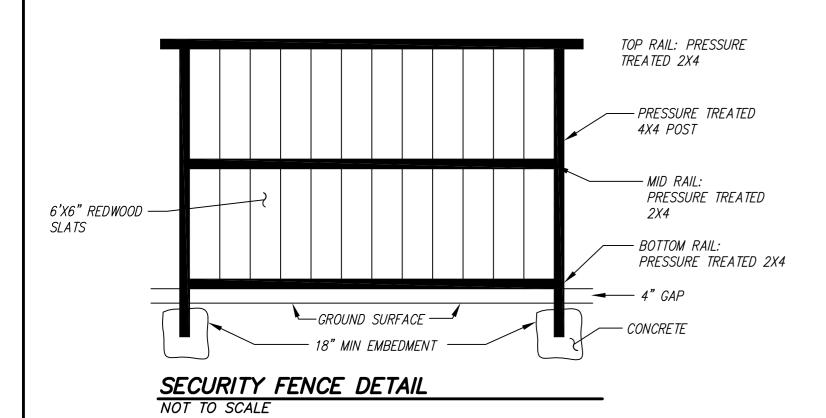
THERE ARE NO FLOOD ZONES OR KNOWN EARTHQUAKE FAULTS WITHIN OR ADJACENT TO THE EAST ROAD FARMS PROPERTY. DRAINAGE IS BY OVERLAND FLOW - THERE ARE NO DEFINED RUNOFF CHANNELS. APN 012-012-690 APN 012-049-010 **WATERSHED** EAST RD S 89°53'21" E 900.00' -SCATTERED OAKS-GRASSLAND APN 012-049-030 **WATERSHED** STIENHART LAKES 4 F00T-**FENCE** BLACK BASS RD APN 012-049-040 -GRASSLAND-RESIDENTIAL VICINITY MAP **SCATTERED** NOT TO SCALE ~PG&E 19658 EAST ROAD LOWER LAKE, CALIFORNIA (UNINCORPORATED LAKE COUNTY) APN 012-049-190 PARCEL 3-42 PM 47 SIZE: 22.64 ACRES GATE-PRIVATE ROAD ESMT APN 012-049-050 -GRASSLAND-SCATTERED OAKS **AGRICULTURE** SCATTERED OAKS GRASSLAND **LEGEND** PROPERTY LINE OAK WOODLAND-RECORDED EASEMENT APN 012-049-060 20' ELEVATION CONTOUR 1820 **WATERSHED** SCATTERED OAKS 40' ELEVATION CONTOUR 1800 & GRASSLAND OAK WATER SUPPLY WELL: 38° 51'04.29"N WOODLAND 122°32'51.63"W EXISTING PG&E SERVICE S89°42'34"W S 89°42'34" W 712.29' GRAPHIC SCALE 185.94 WATERSHED - GRAZING WATERSHED - GRAZING APN 012-049-180 APN 012-049-170 ( IN FEET ) 1 inch = 100 ft. EAST ROAD FARMS SHEET PROJECT: \_*BW*\_ DESIGNED BY: COMMERCIAL CANNABIS CULTIVATION APPLICATION WEST & ASSOCIATES ENGINEERING, INC. <u>NRF</u> DRAFTED BY: JANUARY 2020 No. 32319 Vacaville, Ca, Phone (707) 761-2307 \_\_*BW*\_ CHECKED BY: EXISTING SITE PLAN SHEET TITLE: *OF* <u>7</u> JOB NO: 20-001 SCALE: 1"=100' DWG: 20-001 XREF:

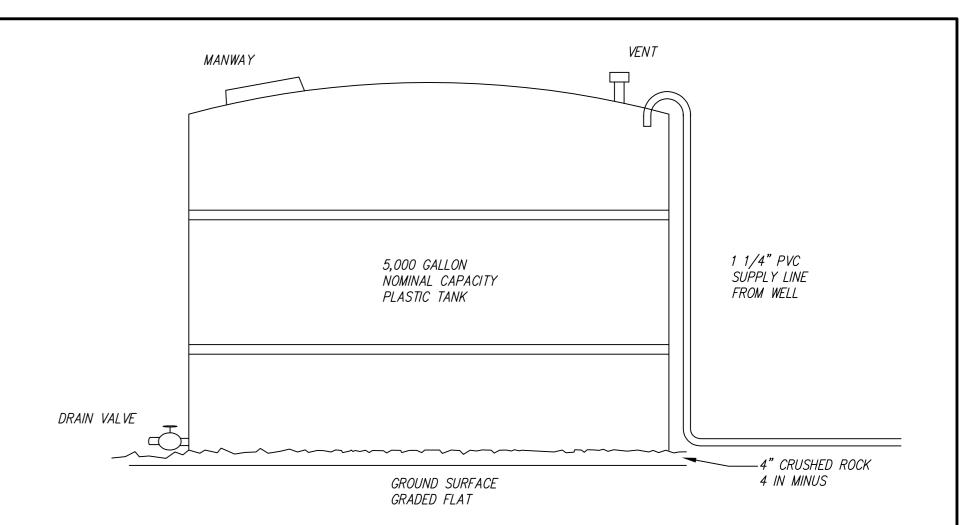




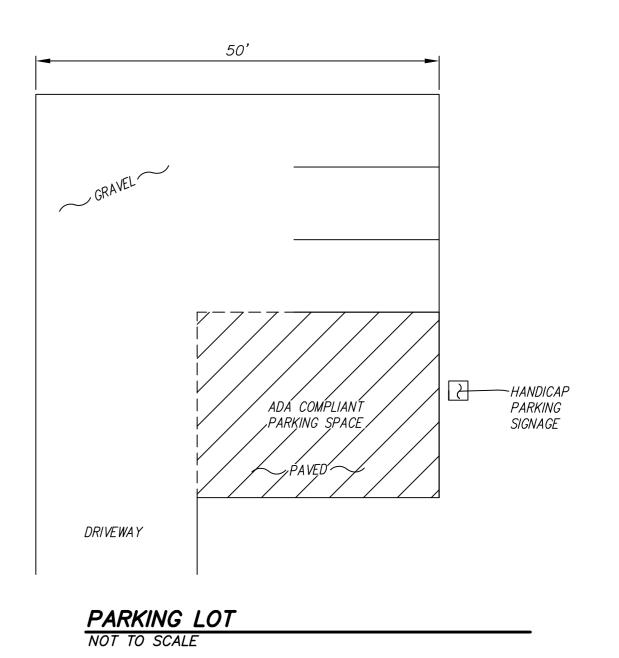


# DRIVE AND PARKING SECTION NOT TO SCALE





# WATER STORAGE TANK DETAIL NOT TO SCALE




DESIGNED BY: BW

DRAFTED BY: NRF

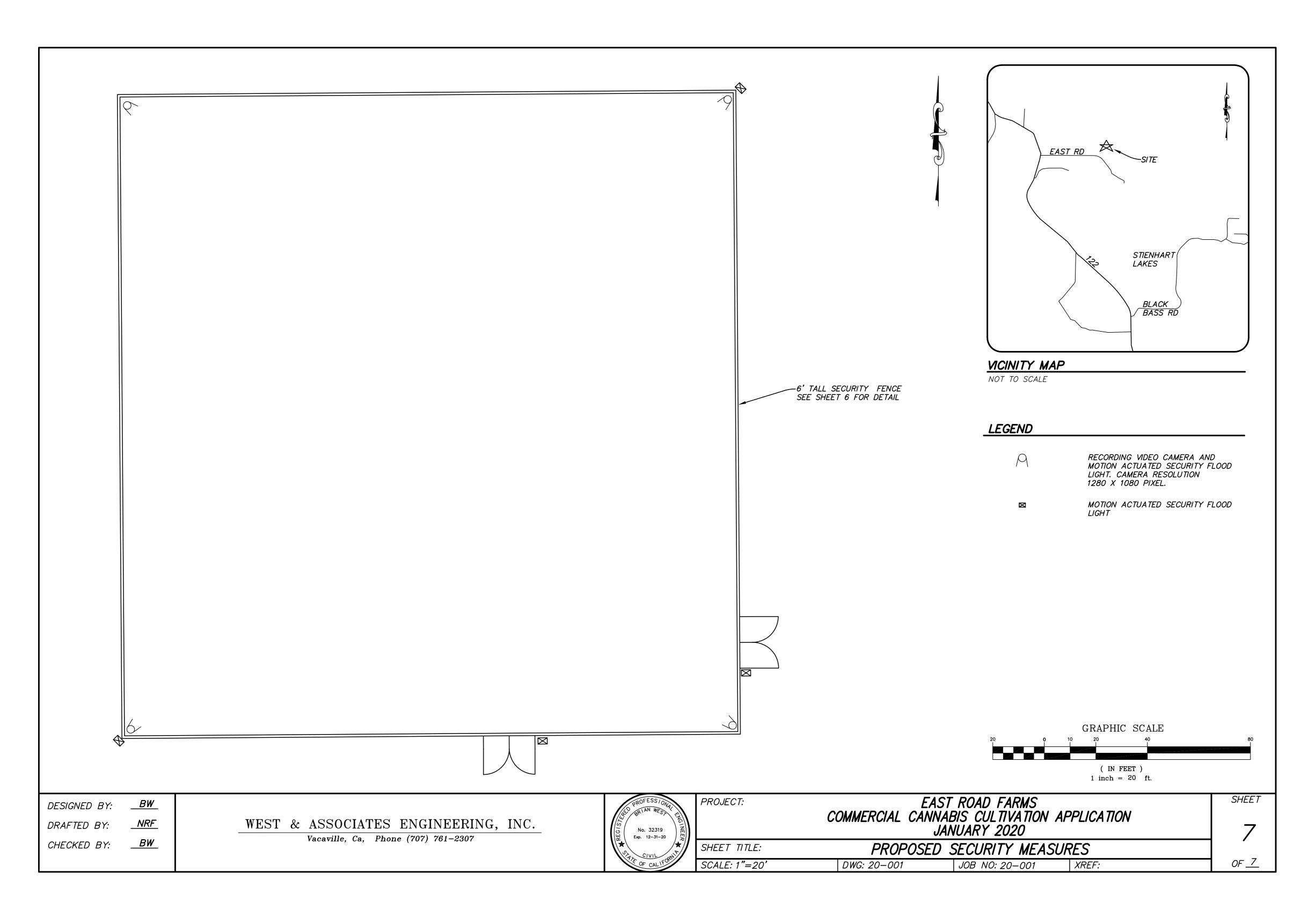
CHECKED BY: BW

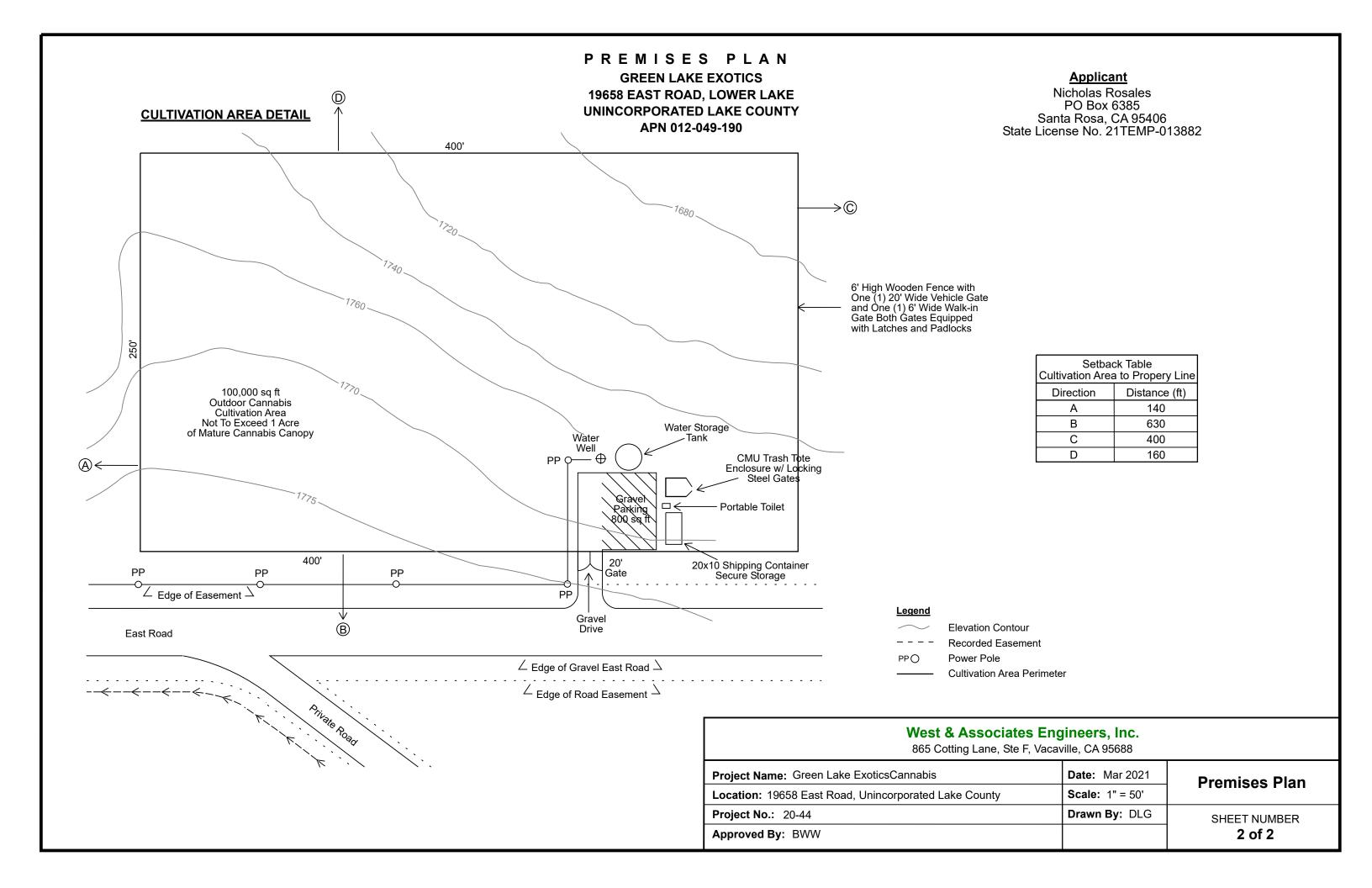
WEST & ASSOCIATES ENGINEERING, INC.

Vacaville, Ca, Phone (707) 761-2307



PROJECT:  EAST ROAD FARMS  COMMERCIAL CANNABIS CULTIVATION APPLICATION  JANUARY 2020				SHEET	
S	HEET TITLE:	IMPF	ROVEMENT DETAILS	S	
S	CALE: AS NOTED	DWG: 20-001	JOB NO: 20-001	XREF:	<i>OF _7</i>





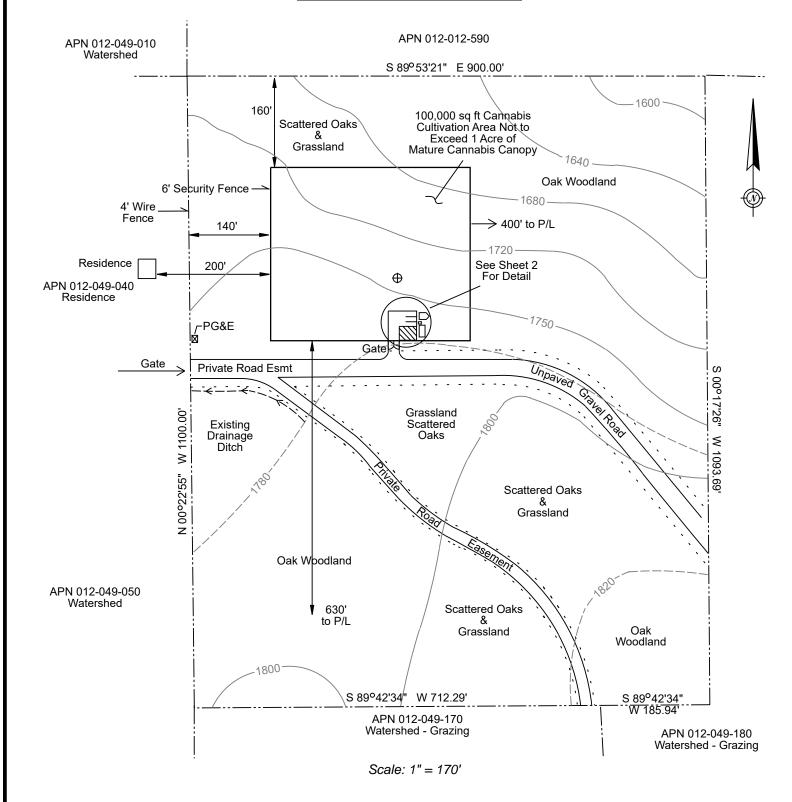
### PROPERTY DIAGRAM

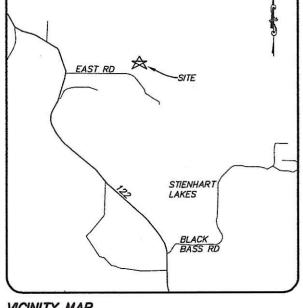
**GREEN LAKE EXOTICS** 19658 EAST ROAD, LOWER LAKE **UNINCORPORATED LAKE COUNTY** APN 012-049-190

### **Applicant**

Nicholas Rosales PO Box 6385 Santa Rosa, CA 95406 State License No. 21TEMP-013882

#### **GREEN LAKE EXOTICS PROPERTY**





### VICINITY MAP

NOT TO SCALE

#### <u>Legend</u>

Property Line Recorded Easement 20' Elevation Contour 40' Elevation Contour Existing PG&E Source Water Supply Well: 38°51'0.425"N 122°32'51.63W

### West & Associates Engineers, Inc.

865 Cotting Lane, Ste F, Vacaville, CA 95688

Project Name: Green Lake Exotics Cannabis	<b>Date</b> : Mar 2021	Property		
Location: 19658 East Road, Unincorporated Lake County	Scale: As Noted	Diagram		
Project No.: 20-44	Drawn By: DLG	SHEET NUMBER		
Approved By: BWW		1 of 2		