VICINITY MAP Not to Scale OAK FLAT RD

SITE MAP

BASIS OF BEARINGS

THE BASIS OF BEARINGS FOR THIS SURVEY IS GRID NORTH. CALIFORNIA STATE PLANE COORDINATE SYSTEM, ZONE 5, ACCORDING TO GPS OBSERVATION AND POST PROCESSING CALCULATION PROVIDED BY NATIONAL GEODETIC SURVEY OPUS SOFTWARE.

BENCH MARK

THE BASIS OF ELEVATIONS FOR THIS SURVEY IS NAVD88, ACCORDING TO GPS OBSERVATION AND POST PROCESSING CALCULATION PROVIDED BY NATIONAL GEODETIC SURVEY OPUS SOFTWARE.

SURVEYOR

DAKOS LAND SURVEYS 7600 MORRO ROAD ATASCADERO, CA 93422 (805) 466-2445

OWNER

DR. KIRK AZEVEDO 1375 KLAU MINE ROAD PASO ROBLES, CA 93446

APPLICABLE CODES

- 2019 Building Standards Codes
- California Energy Code California Building Code, Vols 1 & 2
- California Electrical Code
- California Fire Code
- California Green Building Code California Mechanical Code
- California Plumbing Code
- California Reference Standards Code
- California Residential Code County Building and Construction Ordinance - Title 19
- County Coastal Zone Land Use Ordinance Title 23
- County Fire Code Ordinance Title 16 County Land Use Ordinance - Title 22

PROJECT STATISTICS 1375 KLAU MINE RD (PARCEL A)

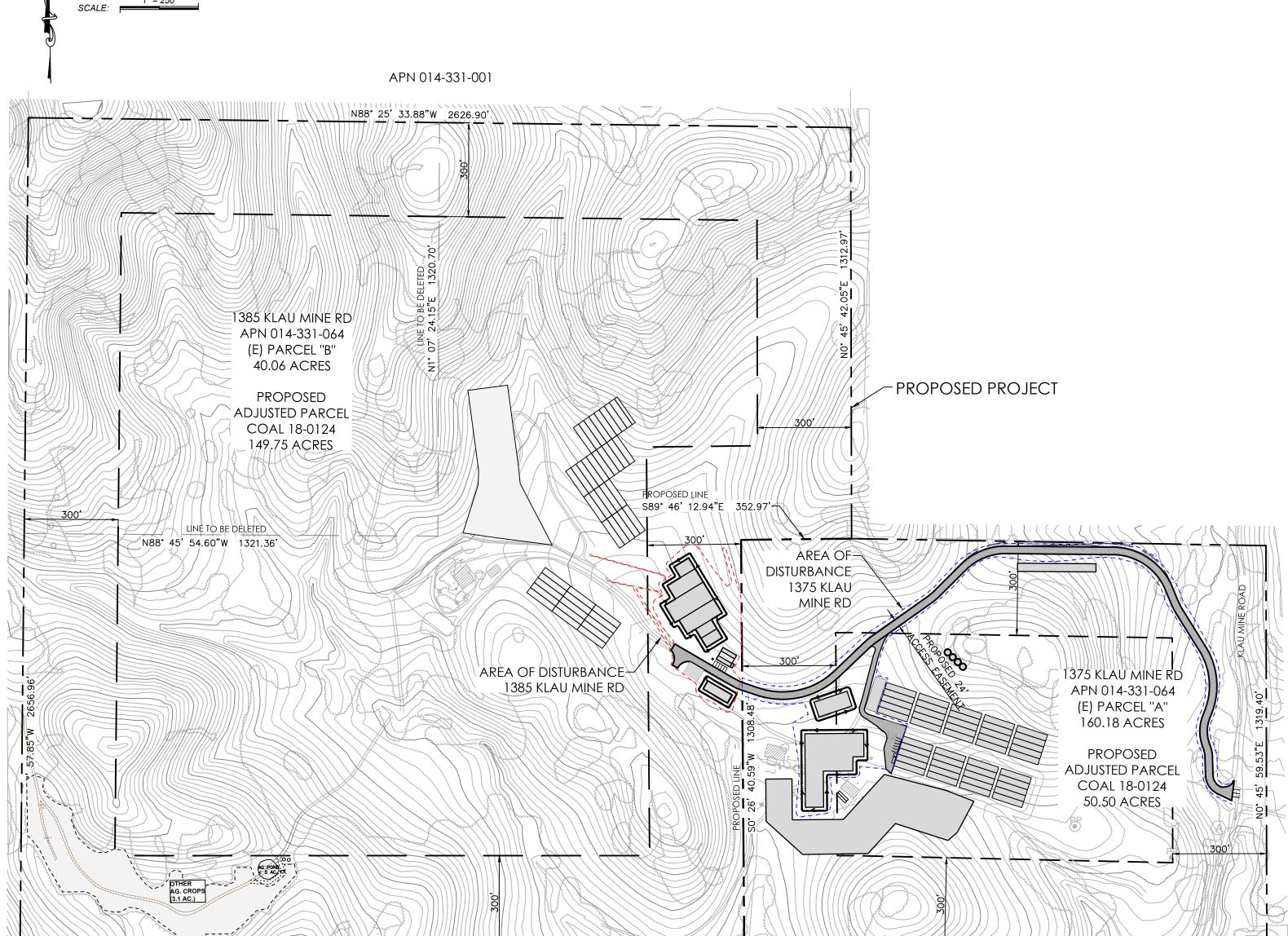
Cut 4428 CY± * , Fill 3650 CY± *, Total 8078 CY± Max. cut = 9 ft, Max. fill = 7 ftAverage slope > 10% Parcel Area = 50.50 ac± Pre-Project (sf ±) Impervious Area = 0 , Total Project Area = 215464 Post-Project (sf ±) Total Impervious Area = 33,000, Pervious Area = 182464 New Imp. Area = 33,000, Removed Imp. Area = 0 Replaced Imp. Surface = 0 Total Site Disturbance = 215464 *Quantities shown are unadjusted. When subsidence and losses are considered, the earthwork will balance on site.

PROJECT STATISTICS 1385 KLAU MINE RD (PARCEL B)

Cut 7,035 CY± * , Fill 5,635 CY± *, Total 12,760 CY± Max. cut = 16 ft, Max. fill = 8 ftAverage slope > 10% Parcel Area = 149.75 ac± Pre-Project (sf ±) Impervious Area = 0 , Total Project Area = 91,390 Total Impervious Area = 30,230, Pervious Area = 61,160 New Imp. Area = 30,230, Removed Imp. Area = 0 Replaced Imp. Surface = 0 Total Site Disturbance = 91,390 ^r Quantities shown are unadjusted. When subsidence and losses are considered,

the earthwork will balance on site.

Azevedo - 1385 Klau Mine Road, Paso Robles - Grading, Drainage, & Erosion Control Plan



APN 014-321-013

Area of Disturbance 1385 Klau Mine Road

S89° 06' 35.24"E 2658.63'

ABBREVIATIONS

AC AP CO CL CONC CONST DIA & Ø	Asphalt Concrete Paving Angle Point Clean-out Centerline Concrete Construction Diameter		Property Line Centerline Existing Ground Contour Finish Grade Contour
ELEV (E) & ()	Elevation Existing	4 4 4	Concrete
FF	Finished Floor		Edge of Pavement
FS FH	Finished Surface Fire Hydrant	————W———	Water Line
FL	Flow Line	w∨ ⋈	Water Valve
G GB	Gas Grade Break	X	Fire Hydrant
GR	Finished Grade	S	Sanitary Sewer Main
HDPE HP	Hi-density Polyethylene High Point	——— E ———	Electrical Line
INV	Invert Elevation	OH	Overhead Line
LT	Left	<i>⊙</i>	Utility Pole
LF LP	Linear Feet Low Point	7	Guy Anchor
MH	Manhole	Ē	Elec. Vault / Pedestal / Pull Box
P PC	Power Point Of Curvature	T	Telephone Line
PL	Property Line		•
PRC	Point Of Reverse Curvature	T	Tele. Vault / Pedestal / Pull Box
PT PUE	Point Of Tangency Public Utility Easement	×	Fence
PVC	Polyvinyl Chloride	——— G ———	Gas Main
R RT	Radius Right	 .	Flowline
RP	Radius Point	2%_	Proposed Grade & Direction
RW	Right-of-way	$\langle 1 \rangle$	Construction Note Reference
S SD	Slope Storm Drain		Spot Elevation
SS	Sanitary Sewer	100.0 ELEV	Spot Lievation
STA T	Station Telephone	$\overline{}$	Proposed Slope
TW	Top Of Wall		- 1
TYP	Typical		
W	Water		Area of Disturbance 1375 Klau Mine Road

LEGEND

GENERAL NOTES

- 1. No construction shall be started without plans approved by the County Building Department. The Building Department shall be notified at least 24 hours prior to starting of construction and of the time location of the preconstruction conference. Any construction performed without approved plans or prior notification to the Building Department will be rejected and will be at the contractor's and/or owner's risk.
- 2. For any construction performed that is not in compliance with plans or permits approved for the project the Building Department may revoke all active permits and recommend that County Code Enforcement provide a written notice or stop work order in accordance with Section 22.52.140 [23.10] of the Land Use Ordinance.
- 3. All construction work and installations shall conform to the most current County of San Luis Obispo Public Improvement Standards and all work shall be subject to the approval of the Building Department.
- 4. The project owner and contractor shall be responsible for providing and/or maintaining all weather access at all times to existing properties located in the vicinity of work. Additionally, they shall be responsible for maintaining all existing services, including utility, garbage collection, mail distribution, etc., to all existing properties located in the vicinity of work.
- 5. On-site hazards to public safety shall be shielded by construction fencing. Fencing shall be maintained by the project owner and contractor until such time that the project is completed and occupied, potential hazards have been mitigated, or alternative protective measures have been
- 6. Soils tests shall be done in accordance with the County Public Improvement Standards, Section 3.2.3. All tests must be made within 15 days prior to the placing material. The test results shall clearly indicate the location and source of the material.
- 7. Roadway compaction tests shall be made on subgrade material, aggregate base material, and material as specified by the Soils Engineer. Said tests shall be made prior to the placement of the next material lift.
- 8. Subgrade material shall be compacted to a relative compaction of 95% in the zone between finished subgrade elevation and a minimum of 1-foot below. All material in fill sections below the zone mentioned above shall be compacted to 90% relative compaction.
- 9. A registered civil engineer shall certify that the improvements when completed are in accordance with the plans prior to the request for a final inspection. Record Drawings shall be prepared after construction is completed. The civil engineer certifying the improvements and preparing as-built plans may be present when the final inspection is made by the
- 10. An Engineer of Work Agreement and an Engineer Checking and Inspection Agreement are required prior to the start of construction. The Building Department shall be notified in writing of any changes to the Engineer of Work Agreement. Construction shall not proceed without an
- 11. All utility companies shall be notified prior to the start of construction.
- 12. A County Encroachment Permit is required for all work done within the County right-ofway. The Encroachment Permit may establish additional construction, utility and traffic control requirements.
- 13. The County Inspector acting on behalf of the County Building Department may require revisions in the plans to solve unforeseen problems that may arise in the field. All revisions shall be subject to the approval of the Developer's Engineer of Work.
- 14. The structural section shall be based on soils tests taken at the time of UNDERGROUND UTILITY NOTES construction and using a Traffic Index of for (road name). The structural section shall be approved by the Building Department prior to road
- 15. Hydro-seeding or other permanent erosion control shall be placed and established with 90% coverage on all disturbed surfaces (other than paved or gravel surfaces) prior to the final inspection.
- 16. For any public improvements to be maintained by the County, if environmental permits from the U.S. Army Corps of Engineers, the California Regional Water Quality Control Board/State Water Resources Control Board, or the California Department of Fish & Game are required, the Developer shall: a. submit a copy of all such completed permits to the County Building Department OR, b. document that the regulatory agencies determined that said permit is not required; prior to acceptance of the completed improvements for County maintenance and release of improvement security. Any mitigation monitoring required by said permits will remain the responsibility of the Developer.
- 17. When the project site earthwork is not intended to balance then a separate grading permit for the sending or receiving property may be required. A copy of the permit/s or evidence that no permits are required shall be submitted to the Department prior to commencing project
- 18. A final report from the designing engineer is required for the engineered

GRADING NOTES

- 1. All grading construction shall conform to the applicable codes as noted under "Applicable Codes" heading.
- 2. The developer shall be responsible for scheduling a pre-construction meeting with the County and other affected agencies. The contractor shall notify the County Building Department at least 24 hours prior to any work being performed, and arrange for inspection.
- 3. Grading shall comply with the recommendations of the preliminary soils report by Geo Solutions, Inc., filed with the County of San Luis Obispo.
- 4. Estimated earth quantities: Cut: 7,035 CY± Fill: 5,635 CY±

Note: exact shrinkage, consolidation, and subsidence factors and losses due to clearing operations are not included. Estimated earthwork quantities are based upon the difference between existing ground surface and proposed finish grades, or sub grades as shown on the plan, and should vary according to these factors. The contractor shall be responsible for site inspection and quantity take off, and shall bid accordingly.


- 5. Soils engineer to determine the soil is suitable to support the intended structure. Such report including progress and/or compaction reports shall be submitted to the field inspector prior to final inspection when a soils report is obtained. The County policy regarding pad certification shall be followed. When applicable the engineer shall observe the grading operation(s) and provide the field inspector with required compaction reports and a report stating that the grading performed has been observed and is in conformance with the UBC and County ordinances.
- 6. No cut or fill slopes will be constructed steeper than two horizontal to one
- 7. Dust control is to be maintained at all times during construction.
- 8. Areas of fill shall be scarified, benched and recompacted prior to replacing fill and observed by a soil or civil engineer.
- 9. Fill material will be recompacted to 90% of maximum density.
- 10. Remove any deleterious material encountered before placing fill.
- 11. All disturbed areas shall be hydro seeded or planted with approved erosion control vegetation as soon as practical after construction is complete.
- 12. Minimum setback to creeks and bluffs shall be maintained. Minimum setback of two feet from all property lines will be maintained for all
- 13. Minimum slope away from buildings shall be 5% for the first ten feet around perimeter.
- 14. The contractor shall be responsible for the protection of all existing survey markers during construction. All such monuments or markers disturbed shall be reset at the contractor's expense.
- 15. All contractors and subcontractors working within the right of way shall have an appropriate contractor's license, a local business license, and shall obtain an encroachment permit.
- 16. Engineering reports for cut or fill slope steeper than 2:1 shall be submitted

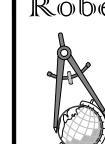
- 1. An effort has been made to define the location of underground facilities within the job site. However, all existing utility and other underground structures may not be shown on this plan and their location where shown is approximate. The construction contractor agrees that he shall assume sole and complete responsibility for locating or having located all underground utilities and other facilities and for protecting them during
- 2. All utility companies must be notified prior to the start of construction. The construction contractor shall contact underground service alert (USA) at 811 two to ten days prior to the start of excavation and shall verify the location of any known utilities and whether or not a representative of each company will be present during excavation.

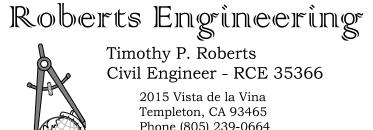


Azevedo - 1385 Klau Mine Road, Paso Robles Title Sheet Approved for County Requirements Record Drawings TR / SEB Development Services Engineer Timothy P. Roberts, RCE 35366 exp 09/30/21 County W.O. No. 1 in Robins 20-77 4/14/2021 11:57 AM mothy P. Roberts, RCE 35366 exp 10/21/21 alifornia Coordinates (CCS83, Zone 5) County Road # 2431561 N 5689484 E

Roberts Engineering, Inc.







2015 Vista de la Vina

Templeton, CA 93465

Phone (805) 239-0664

Email tim@robertsenginc.com

Website robertsenginc.com

Fax (805) 238-6148

EROSION CONTROL NOTES

- 1. The site shall be maintained as to prevent flow of sediments from the
- 2. All areas over 5% grade which are disturbed by grading activities shall be hydroseeded with an approved perennial mix prior to final acceptance. Areas with established growth at the time of final acceptance need not
- 3. Erosion control and sediment control measures shall be provided for any site work.
- 4. Erosion control and sediment control measures shall be provided after construction is completed until permanent measures are in place.
- 5. During rainy season, all paved areas shall be kept clear of soil and debris.
- All erosion protection measures shall be inspected and repaired as

necessary at the end of each work day, and after each rainfall event.

- An erosion control plan shall be prepared and approved by the County
- All projects involving site disturbance of one acre or greater shall comply with the requirements of the National Pollutant Discharge Elimination System (NPDES). The Developer shall submit a Notice of intent (NOI) to comply with the General Permit for Construction Activity with the Regional Water Quality Control Board (RWQCB). The Developer shall provide the County with the Waste Discharge Identification Number (WDID #) or with verification that an exemption has been granted by

WDID: TBD

Person to contact 24 hours a day in the event there is an erosion control/sedimentation problem (Storm Water Compliance Officer): Name: Helios Dayspring

9. Hydro Seeding Specifications:

20 LB/AC BROMUS CARINATUS CUCAMONGA SEED MIX 8 LB/AC FESTUCA MICROSTACHYS SEED MIX 3 LB/AC TRIFOLIUM WILLDENOVII SEED MIX

Mulch/Fertilizer/Binder:

1500 LB/AC WOOD FIBER MULCH 300 LB/AC 15/15/15 FERTILIZER 100 LB/AC ECOLOGY CONTROL M-BINDER TACKIFIER

SPECIAL INSPECTIONS

- All construction & inspections shall conform to 2019 California Building Code (CBC) Chapter 17.
- . Special inspection requirement are required for this project, the owner or registered design professional in responsible charge acting as the owner's agent shall employ one or more special inspectors to provide inspections during construction on all tasks identified below.
- Special inspectors shall be a qualified person who shall demonstrate competence, to the satisfaction of the County Building Department. Names and qualifications of special inspector(s) shall be submitted to the County Building Department for approval.
- Each contractor responsible for the construction of components listed in the special inspections shall submit a written statement of responsibility to the County Building Department and the owner prior to the commencement of work. The statement shall contain the items listed in
- A final report prepared by a soil or civil engineer shall be submitted to the field inspector stating the work performed is in substantial conformance with the approved plans, applicable codes, and is found to be suitable to support the intended structure. Such report shall include any field progress reports, compaction data etc.

Section 1705, Statement of Special Inspections:

- 1705.1 General. Where special inspection or testing is required by Section 1704, 1707 or 1708, the registered design professional in responsible charge shall prepare a statement of special inspections in accordance with Section 1705 for submittal by the permit application (see Section
- 1705.2 Content of statement of special inspections. The statement of special inspections shall identify the following:
- a) The materials, systems, components and work required to have special inspection or testing by the building official or by the registered design professional responsible for each portion of the work.
- b) The type and extent of each special inspection.
- c) The type and extent of each test.
- d) Additional requirements for special inspection or testing for seismic or wind resistance as specified in Section 1705.3, 1705.4, 1707 or 1708.
- e) For each type of special inspection, identification as to whether it will be

Section (table) 1705.6 Required Verification and Inspection of Soils.

continuous special inspection or periodic special inspection.

- a) Verify materials below footings are adequate to achieve the design bearing capacity shall be performed periodically during task.
- b) Verify excavations are extended to proper depth and have reached proper material, shall be performed periodically during task.
- c) Perform classification and testing of controlled fill materials, shall be performed periodically during task.
- d) Verify use of proper materials, densities and lift thicknesses during placement and compaction of controlled fill, shall be performed continuously during task.
- e) Prior to placement of controlled fill, observe subgrade and verify that site had been prepared properly, shall be performed periodically during task.

Observation & Testing Program.

- The project soils engineer shall perform the inspection & testing for the following tasks:
- Final plans
- Stripping and clearing of vegetation
- Recompaction of scarification soils
- Fill placement and compaction Over excavating
- Verification of soils type & depth
- Final report

The soil engineer of work shall be TBD

Soils Report # TBD

- The project engineer of work shall perform the inspection for the following
- Rough grading & site preparation
- Final grading inspection prior to final County inspection
- The project engineer of work shall be Tim Roberts of Roberts Engineering, Inc., RCE 35366, 2015 Vista de la Vina, Templeton, CA 93465, phone (805)
- The Engineer or work shall state in writing the work is in substantial conformance with the approved plans.

The person responsible for BMP inspection is: Helios Dayspring

TREE PROTECTION NOTES

- 1. Trees within 20 feet of grading or trenching shall be protected by placement of protective fencing as indicated.
- 2. Protective fencing shall be four feet high chain link or safety fence, and shall be placed at the dripline unless otherwise indicated
- 3. Trenching and excavation within tree driplines shall be hand dug or bored to minimize root disturbance. Any root encountered 1" diameter or greater, shall be hand cut and appropriately treated.
- 4. Pruning of lower limbs in the construction area shall occur prior to construction activities to minimize damage.
- 5. Tree protection fencing shall remain in place until the completion of construction.
- 6. No vehicle parking or storage of materials under oak canopies.

Hydroseeding

Description and Purpose

Suitable Applications

germination.

or high traffic.

Hydroseeding typically consists of applying a mixture of a

nydroseeding, is simply the method by which temporary or

erosion by water and wind. Hydraulic seeding, or

Hydroseeding is suitable for disturbed areas requiring

emporary protection until permanent stabilization is

established, for disturbed areas that will be re-disturbed

permanent stabilization measures. Hydroseeding without

a stand-alone erosion control BMP and should be combined

with additional measures until vegetation establishment.

mulch or other cover (e.g. EC-7, Erosion Control Blanket) is not

■ Disturbed soil/graded areas where permanent stabilization

or continued earthwork is not anticipated prior to seed

Areas not subject to heavy wear by construction equipment

■ Cleared and graded areas exposed to seasonal rains or

following an extended period of inactivity, or to apply

permanent seed is applied to the soil surface.

Typical applications for hydroseeding include:

ydraulic mulch, seed, fertilizer, and stabilizing emulsion with

a hydraulic mulcher, to temporarily protect exposed soils from



Description and Purpose Prevent, reduce, or eliminate the discharge of pollutants from material delivery and storage to the stormwater system or watercourses by minimizing the storage of hazardous materials onsite, storing materials in watertight containers and/or a

completely enclosed designated area, installing secondary

containment, conducting regular inspections, and training

This best management practice covers only material delivery and storage. For other information on materials, see WM-2, Material Use, or WM-4, Spill Prevention and Control. For information on wastes, see the waste management BMPs in this

employees and subcontractors.

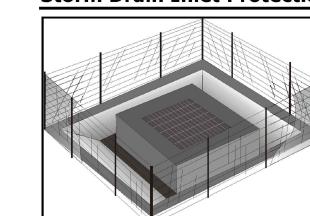
- These procedures are suitable for use at all construction sites with delivery and storage of the following materials:
- Soil stabilizers and binders
- Pesticides and herbicides
- Fertilizers
- Detergents
- Plaster Petroleum products such as fuel, oil, and grease

1310-

1300-

1290-

Storm Drain Inlet Protection



EC-4

EC Erosion Control

SE Sediment Control

Tracking Control

WE Wind Erosion Control

Non-Stormwater

☑ Primary Category

Oil and Grease

EC-3 Hydraulic Mulch

EC-5 Soil Binders

EC-6 Straw Mulch

EC-7 Geotextiles and Mats

EC-14 Compost Blanket

EC-16 Non-Vegetative Stabilization

If User/Subscriber modifies this fact

name/logo and footer below must be

WM-1

appear on the modified version.

EC Erosion Control SE Sediment Control

Tracking Control

WE Wind Erosion Control

☑ Primary Category

☑ Secondary Category

Targeted Constituents

Potential Alternatives

f User/Subscriber modifies this fact

name/logo and footer below must be

removed from each page and not

sheet in any way, the CASQA

appear on the modified version

Oil and Grease

Non-Stormwater

Management Control

Waste Management and Materials Pollution Control

✓ Secondary Category

Targeted Constituents

Potential Alternatives

Management Contro

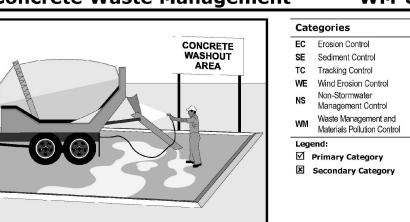
Waste Management and

Materials Pollution Control

inlet, or curb inlet. Storm drain inlet protection measures temporarily pond runoff before it enters the storm drain. allowing sediment to settle. Some filter configurations also remove sediment by filtering, but usually the ponding action results in the greatest sediment reduction. Temporary geotextile storm drain inserts attach underneath storm drain grates to capture and filter storm water.

Suitable Applications

- Every storm drain inlet receiving runoff from unstabilized or otherwise active work areas should be protected. Inlet protection should be used in conjunction with other erosion and sediment controls to prevent sediment-laden stormwater and non-stormwater discharges from entering
- Limitations
- Drainage area should not exceed 1 acre.
- encroaching into portions of the roadway subject to traffic.
- discharges in high flow conditions or if runoff is heavily sediment laden. If high flow conditions are expected, use



Description and Purpose

Prevent the discharge of pollutants to stormwater from concrete waste by conducting washout onsite or offsite in a designated area, and by employee and subcontractor training. The General Permit incorporates Numeric Action Levels (NAL) for pH (see Section 2 of this handbook to determine your project's risk level and if you are subject to these requirements). Many types of construction materials, including mortar, concrete, stucco, cement and block and their associated wastes

have basic chemical properties that can raise pH levels outside of the permitted range. Additional care should be taken when managing these materials to prevent them from coming into contact with stormwater flows and raising pH to levels outside the accepted range.

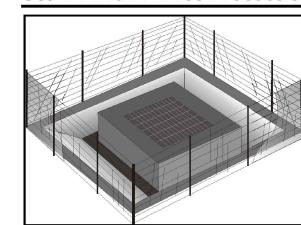
Suitable Applications

washed onsite.

NURSERY

PAD=1280.4

- implemented on construction projects where:
- Slurries containing portland cement concrete (PCC) are generated, such as from saw cutting, coring, grinding,
- Concrete trucks and other concrete-coated equipment are



Description and Purpose

Storm drain inlet protection consists of a sediment filter or an impounding area in, around or upstream of a storm drain, drop

- In general straw bales should not be used as inlet
- Requires an adequate area for water to pond without
- Sediment removal may be inadequate to prevent sediment

SE-10

Categories

C Erosion Control

TC Tracking Control

SE Sediment Control

WE Wind Erosion Control

☑ Primary Category

Secondary Category

Targeted Constituents

Potential Alternatives

SE-13 Compost Socks and Berms

If User/Subscriber modifies this fact

removed from each page and not

Management Control

☑ Primary Category

Secondary Category

Targeted Constituents

Potential Alternatives

appear on the modified version.

Oil and Grease

Materials Pollution Control

name/logo and footer below must be

WM-8

sheet in any way, the CASQA

Oil and Grease

SE-5 Fiber Rolls

SE-6 Gravel Bag Berm

SE-8 Sandbag Barrier

SE-14 Biofilter Bags

Non-Stormwater

Management Control

Materials Pollution Control

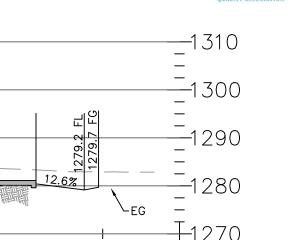
Waste Management and

Concrete Waste Management

Concrete waste management procedures and practices are

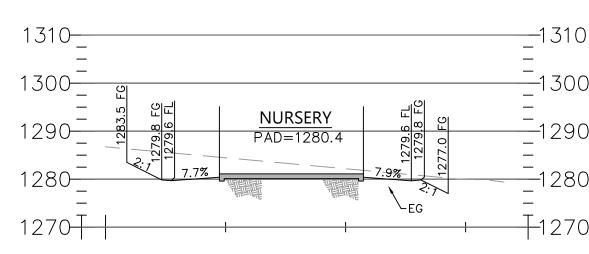
- Concrete is used as a construction material or where concrete dust and debris result from demolition activities.
- grooving, and hydro-concrete demolition.





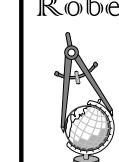
SECTION C-C

HORIZONTAL AND VERTICAL SCALE: 1"=20'



SECTION D-D

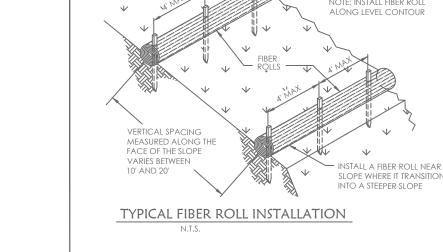
HORIZONTAL AND VERTICAL SCALE: 1"=20'

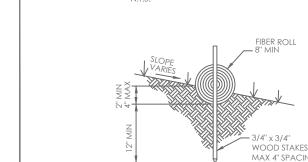


Roberts Engineering Timothy P. Roberts

Record Drawings

SECTION B - B 1. THE STRAW BALES SHALL BE PLACED ON SLOPE CONTOUR. 2. BALES TO BE PLACED IN A ROW WITH THE STRAW BALE DIKE NOTE: INSTALL FIBER ROLI





1. INSPECT AND REPAIR FIBER ROLLS AFTER EACH

DIVERSION RIDGE REQUIRED WHERE GRADE EXCEEDS 2%

SECTION A - A

PLAN

WHEELS IF NECESSARY

ENTRENCHMENT DETAIL

If User/Subscriber modifies this fact AREA THAT WILL NOT CONTRIBUTE SEDIMENT OFF-SITE AND CAN BE PERMANENTLY STABILIZED name/logo and footer below must be removed from each page and not SLOPE CONTOURS TO MAXIMIZE PONDING





REPAIR AND/OR CLEANOUT OF ANY MEASURES ISED TO TRAP SEDIMENT. I. WHEN NECESSARY, WHEELS SHALL BE CLEANED PRIOR TO ENTRANCE ONTO PUBLIC RIGHT-OF-WAY

TEMPORARY GRAVEL CONSTRUCTION **ENTRANCE/EXIT**

FIBER ROLLS

2 % OR GREATER

Azevedo - 1385 Klau Mine Road, Paso Robles

Roberts Engineering, Inc.

S. WHEN WASHING IS REQUIRED, IT SHALL BE DON ON AN AREA STABLIZED WITH CRUSHED STONE

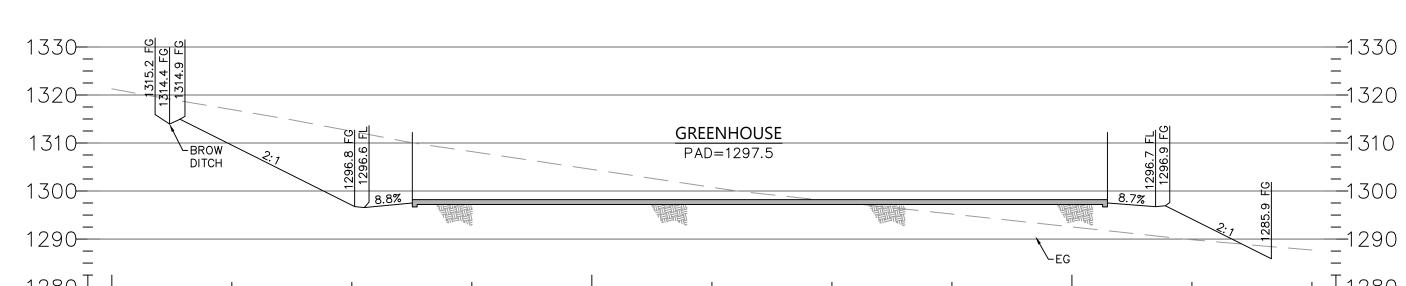
Notes & Details

Approved for County Requirements County Plan Checker TR / SEB Development Services Engineer County W.O. No. in Homis 20-77 4/14/2021 11:58 AM mothy P. Roberts, RCE 35366 exp 09/30/21

County Road

Timothy P. Roberts, RCE 35366 exp 09/30/21 Revisions This Sheet: Civil Engineer - RCE 35366 2015 Vista de la Vina Templeton, CA 93465 alifornia Coordinates (CCS83, Zone 5) Phone (805) 239-0664 Fax (805) 238-6148 Email tim@robertsenginc.com 2431561 N 5689484 E Website robertsenginc.com

1330-1320<u> </u> **GREENHOUSE** PAD=1297.5 1300-18.8% **SECTION A-A** HORIZONTAL AND VERTICAL SCALE: 1"=20'



SECTION B-B

HORIZONTAL AND VERTICAL SCALE: 1"=20'

