


FIGURE 3 Images of Structues

IQ Lattice Tower- Retracted on Trailer



ITC Telecom Site - Petrified Forest Rd without Carrier Equipment



Sample 60' Guyed Lattice Tower on Trailer with Outrigger Supports & Solar Panels



Sample Mid-Deployment Telescoping Lattice Tower Set on Center Support Pole



Sample Retracted Telescoping Lattice Tower Set on Center Support Pole



FIGURE 4 Representative Photos

Site #1 – Oakville Crossroad (Lat. 34.441317, Long. -122.393956)

Photos Taken March 2, 2021



From site facing south-east



From site facing north-east



From site facing south-west




From site facing north-west

Site #2 - Silverado Trail (Lat. 34.437003, Long. -122.349386) Photos Taken January 6, 2020



Date Submitted: 03-15-2021 11:17 AM Submitted By: rboisselle@illuminationtechnologies.com

Pole Survey Form 01-06-2020 06:08 PM





Date Submitted: 03-15-2021 11:17 AM Submitted By: rboisselle@illuminationtechnologies.com

Pole Survey Form 01-06-2020 06:08 PM



Page 4 of 19 Page 7 of 19

Site #3 – American Canyon (Lat. 38.163875, Long. -122.229336)



From site facing west



From site facing south-east (Photos taken March 3, 2020)

Site #4 – Spanish Flat (Lat. 38.532536, Long. -122.226802) Photos taken March 2, 2021



From site facing north-west



From site facing south-west



From site facing south-east



From site facing north

Site #5 – Imola/Skyline/Fourth Avenue (Lat. 38.286884, Long. -122.247059)




Date Submitted: 03-17-2021 03:41 PM Submitted By: rboisselle@illuminationtechnologies.com

fastfield

Date Submitted: 03-17-2021 03:41 PM Submitted By: rboisselle@illuminationtechnologies.com

Pole Survey Form 01-06-2020 06:08 PM



Pole Survey Form 01-06-2020 06:08 PM



Page 7 of 20 Page 8 of 20

Site #6/IQ 1 Berryessa Estates (Lat. 38.691072, Long. -122.373688) Photos taken March 19, 2021



From site facing north





From site facing west

Site #7 – Berryessa Pines (Lat. 38.607933, Long. -122.282128) Photos taken March 2, 2021



From site facing north-east



South of site facing north



From site facing north-west



From site facing south-west

Site #8 – Circle Oaks (Lat. 38.407847, Long. -122.216456) Photos taken March 19, 2021



South of site facing north



South-west of site facing north-west



South-east of site facing north



North of site facing south-east

Site #9/IQ 18 – Berryessa Highlands Water Tank (Lat. 38.508767, Long. -122.186729) Photos Taken March 19, 2021



From site facing south



South-east of site facing north-west



South of site facing north



Surrounding blue oak-foothill pine habitat

Site #10 – Pope Valley Corners (Lat. 38.615556, Long. -122.431389) Photos Taken May 6, 2021



From Site facing east



From Site facing west

Site #11 – Moskowite Corners/Steele Canyon (Lat. 38.446609, Long. -122.196676)



Date Submitted: 04-01-2021 02:21 PM Submitted By: rboisselle@illuminationtechnologies.com

fastfield

Date Submitted: 04-01-2021 02:21 PM Submitted By: rboisselle@illuminationtechnologies.com

Pole Survey Form 01-06-2020 06:08 PM



Pole Survey Form 01-06-2020 06:08 PM



Page 11 of 17 Page 6 of 17

Site #12 – Dry Creek Fire Station (Lat. 38.408344, Long. -122.428883) Photos Taken March 19, 2021



From Site facing east



From Site facing west

Site #13 – Oakville Grade (Lat. 38.422111, Long -122.417017) Photos Taken March 3, 2021



North of site facing south-west



North of site facing south-east



North of site facing south-south-west



South-east of site facing south-west

Site #14 – Skellenger Lane (Lat. 38.458361, Long. -122.389864)Photos Taken March 3, 2021



From site facing south-south-west



North of site facing north-east



South-west of site facing east-north-east



North of site facing south-west

Site #15 – Deer Park Road (Lat. 38.558175, Long. -122.472242) Photos Taken May 6, 2021



Site facing east



Habitat beyond Site facing south

Site #16 – Coombsville (Lat. 38.294039, Long. -122.254558) Photos Taken March 3, 2021



From site facing west



From site facing south-east



From site facing south-west



West of site facing east

Site #18 – Silverado Pratt (Lat. 38.519722, Long. -122.470497) Photos Taken February 26, 2021



From site facing east



From site facing north-east



From site facing west



From site facing north

Site #19 – Silverado Conn Creek (Lat. 38.487507, Long. -122.406589) Photos taken February 26, 2021



East of site facing south-east



East of site facing west



East of site facing east



From site facing north-east

Site #20 – Zinfandel Lane (Lat. 38.496758, Long. -122.424828) Photos Taken February 26, 2021



From site facing south-west



From site facing east



From site facing north-west



South-west of site facing north-east

Site #21 – Big Tree Road (Lat. 38.547297, Long. -122.510043) Photos Taken February 26, 2021



East of site facing west



South of site facing south-west



South of site facing west



South-west of site facing north-east

Site #22 – Silverado Deer Park (Lat. 38.524442, Long. -122.481475)



From site facing south-west



West of site facing east




From site facing north-east



West of site facing north-east

Site #23 – Silverado Hardman (Lat. 38.341178, Long. -122.282097) Photos Taken March 3, 2021



From site facing south-east



From site facing north-west



South of site facing north-east



East of site facing south-east

Site #24 – Airport Boulevard (Lat. 38. 220092, Long. -122.267113)



South-east of site facing north-west



South-west of site facing north-west



North-west of site facing south-east



South of site facing north-east

Site IQ 2 – Three Peaks (Lat. 38.613676, Long. -122.493652 Photos Taken April 1, 2021



Facing west across site



Facing south across site

Site #IQ 7 – Mount George (Lat. 38.338603, Long. -122.228011) Photos Taken April 1, 2021



South-east of site facing north-west



South-west of site facing north-west



North-west of site facing south-east



South of site facing north-east

Site #IQ 8 – Long Ranch Road (Lat. 38.469305, Long. -1022.351266) Photos Taken March 9, 2021

View of site facing South East



View of site facing West



P.O.Box 287 Fulton CA 95439 Office: (707) 894-3900 Email:Ben@cloverdalecomputer.com

Site #IQ 15 – Foss Valley (Lat. 38.415114, Long. -122.264947) Photo Taken April 1, 2021



Facing south over Site

Site #IQ 19 – Spring Mountain (Lat. 38.50662, Long. -122.5136) Photos Taken April 1, 2021



South-east of site facing north-west



North-west of site facing south-east