# **Biological Resource Assessment**

# Hearn Veterans Village 2149 West Hearn Avenue, Santa Rosa

December 7, 2020

Prepared for
Community Housing Sonoma County
131-A Stony Circle, Suite 500
Santa Rosa, California 95401

Prepared by
Wildlife Research Associates
1119 Burbank Avenue
Santa Rosa, CA 95407

And

Jane Valerius Environmental Consulting 6467 Eagle Ridge Road Penngrove, CA 94951

# Hearn Veterans Village Santa Rosa

# **Biological Resource Assessment**

# **TABLE OF CONTENTS**

SUMMAR	Y	IV
INTRODUCT	TION	7
Site Loca	ition	7
PROJECT D	ESCRIPTION	7
Construc	tion Equipment and Staging	8
Construc	tion Scheduling	8
Reasonat	ble and Prudent Measures for Avoidance and Minimization of Effects	8
METHODS		12
BIOLOGICA	L SITE CONDITIONS	13
Vegetatio	on Communities	14
	f the U.S. and State, Including Wetlands	
	Habitats	
	nt Corridors	
	TATUS BIOLOGICAL RESOURCES	
	ry Requirements	
	tatus Vegetation Communities	
	tatus Plant Species	
	tatus Animal Species	
	Habitat	
	<sup>7</sup> Plan	
	AND MITIGATION MEASURES	
	nd State Listed Plant Species	
	anked Plant Species	
	f the U.S. and State, Including Wetlands	
	nd State Listed Wildlife Species	
	CES	
	TS QUALIFICATIONS	
FIGURE	LIST OF FIGURES	D. CE
FIGURE	TITLE	PAGE
1	Project Location	35
2	Project Design	
3	Example of Non-native grasslands on the parcel	
4	Height of grasses in April 2020	37
5	Individual oak trees	
6	Drainage ditch in southwest corner of parcel	
7	Evidence of Botta's pocket gopher on site	39

# LIST OF TABLES

TABLE	E TITLE	PAGE
1.	Areas Impacted within Potential Upland Habitat for California Tiger Salaman	der8
2.	Mitigation Ratios for Impacts to Vernal Pool Plants	17
3.	Mitigation Ratios for Impacts to California Tiger Salamander	18
4.	Reported Sightings (CNDDB 2020) of California tiger salamander within one	mile 25
5.	Areas Impacted within Potential Upland Habitat for California Tiger Salaman	der 28
	LIST OF APPENDICES	
APPEN	IDIX TITLE	PAGE
A	Potentially Occurring Special Status Plant Species in the Study Area	40
В	Potentially Occurring Special Status Animal Species in the Study Area	47
C	CNDDB Map of Reported Locations of Plants and Wildlife	52
D	Plant Species Observed 2020	53
E	Wildlife Species Observed on April 27, 2020	54

#### **SUMMARY**

Community Housing Sonoma County (CHSC) contracted with Wildlife Research Associates and Jane Valerius Environmental Consulting to conduct a Biological Resource Assessment of 1.99-acre project on West Hearn Avenue, located west of Stony Point Road, east of Park Meadow Drive and south of Roseland Creek, in the southwestern portion of the City of Santa Rosa, in Sonoma County, California. Community Housing Sonoma County will subdivide the vacant portion of the land into four lots of approximately ½ acre each in support of development the Hearn Veterans Village. Under the Hearn Veterans Village development each lot will have a 6-bedroom home and a 2-bedroom Accessory Dwelling Unit.

The purpose of the Hearn Veterans Village is to provide 32 units of permanent supportive housing for homeless veterans under the state Veterans Housing & Homelessness Prevention (VHHP) program.

# Areas Impacted - Hearn Veterans Village

Impact Areas	Square Feet	Acres
Impervious surfaces	43,695	
Piping (utilities)	470, 405	
culverts	755 (linear feet)	
Pervious surfaces	45,149	
bioswales	2,550	
landscaping		
Overall Total	88,844	1.99

CHSC owns the 1.99-acre site, which has Hearn House, a 15-bed facility for homeless veterans seeking drug and alcohol treatment, a duplex housing two HUD-VASH veterans, and vacant, developable land. The existing Hearn House will be located on its own approximately 1 acre lot.

This Biological Resource Assessment presents the findings of our literature review (including scientific literature and previous reports detailing studies conducted in the area) and the California Department of Fish and Wildlife's (CDFW) Natural Diversity Data Base (CNDDB), the California Native Plant Society (CNPS) online electronic inventory of rare and endangered plants of California, and the U.S. Fish and Wildlife Service (USFWS) IPaC for reported occurrences of special status vegetation communities, plants and animals.

Three vegetation communities, comprising three wildlife habitat types, occur in the 1.99-acre study area. The vegetation communities are non-native grassland, seasonal wetlands and individual trees.

As part of this Biological Resource Assessment, we also evaluated the potential for occurrence of 51 special status plant species, and 42 special status wildlife species, including bats, as well as the potential for California tiger salamander (*Ambystoma californiense*) to occur on the parcel.

Floristic surveys for special status plants were conducted per CDFW and USFWS protocols which require that the surveys be conducted at the time when special status species were in flower and identifiable. As

required by the survey protocols, a list of all species identifiable at the time of the surveys was recorded. Reference site visits were conducted at the Alton Lane Preserve for the three listed vernal pool plants known to occur on the Santa Rosa Plain (SRP). The purpose of the reference site visits was to establish that one or more of the three listed vernal pool plants known to occur on the SRP were in flower at the time of the site survey. As required by the USFWS surveys, a minimum of 3 surveys were conducted.

# Summary of Reasonable and Prudent Measures for Avoidance and Minimization of Effects

The CHSC will incorporate general avoidance and minimization measures, Best Management Practices (BMPs) and additional species-specific avoidance measures to prevent mortality of individual listed species and avoid and minimize potential effects to biological resources. Below is a summary of these general and specific measures:

- Provide environmental awareness training
- Environmentally Sensitive Area fencing
- Implementation of Best Management Practices
- Construction site Best Management Practices
- Avoidance of entrapment
- Invasive plant removal
- Restoration of temporarily disturbed areas

Impacts to wetlands and waters of the U.S and state will be avoided through project design. A 20-foot buffer will be maintained around the 2 small seasonal wetlands mapped for the site. Since there will be no impacts to wetlands no mitigation for loss of wetlands or loss of habitat is required.

In addition to the species-specific avoidance measures, to prevent loss of California tiger salamander habitat within the Santa Rosa Plain, the USFWS and CDFW requires that mitigation lands be purchased for the acreage that is being developed. In the case of the proposed Hearn Veterans Village project, the required mitigation will be 3.98 acres. The mitigation will be purchased from a mitigation bank that is within the Critical Habitat for the species. Therefore, no net loss of California tiger salamander Critical Habitat will occur.

# List of Acronyms and Abbreviations

BRA	Biological Resource Assessment
CDFW	California Department of Fish and Wildlife
CEQA	California Environmental Quality Act
CESA	California Endangered Species Act
CHSC	Community Housing Sonoma County
CNDDB	California Natural Diversity Base
CNPS	California Native Plant Society
CTS	California tiger salamander
CWA	Clean Water Act
DPS	Distinct Population Segment
FEMA	Federal Emergency Management Agency
FESA	Federal Endangered Species Act
FGC	Fish and Game Code
NPDES	National Pollution Discharge Elimination System
RWQCB	Regional Water Quality Control Board
SSC	California Species of Special Concern
SWPPP	Stormwater Pollution Prevention Plan
USACE	US Army Corps of Engineers
USFWS	US Fish and Wildlife Service
UTM	Universal Trans Mercator

#### INTRODUCTION

Community Housing Sonoma County (CHSC) contracted with Wildlife Research Associates and Jane Valerius Environmental Consulting to prepare a Biological Resource Assessment of the 1.99-acre project site located at 2149 West Hearn Avenue, located west of Stony Point Road and south of Roseland Creek, in the southwestern portion of the City of Santa Rosa, Sonoma County, California. West Hearn Avenue dead ends approximately 737 feet to the west.

This Biological Resource Assessment was conducted to determine the potential for federal and State listed special status plant and animal species to occur within the parcel boundary and to identify the limitations to potential development, such as wetland avoidance. A specific analysis was conducted to determine potential direct and indirect impacts to Sonoma County Distinct Population Segment (DPS) of the California tiger salamander (*Ambystoma californiense*), a federal and State listed endangered species with Critical Habitat (USFWS 2011) and a Recovery Plan (USFWS 2015), and three federal and State listed vernal pool plants, Sonoma sunshine (*Blennosperma bakeri*), Burke's goldfields (*Lasthenia burkei*) and Sebastopol meadowfoam (*Limnanthes vinculans*), because the project site is located within the range of these species.

This Biological Resource Assessment is part of the preliminary analysis of both the existing environment and the potential impacts from the proposed project as required under the California Environmental Quality Act (CEQA) for new projects. Federal and state agencies that have purview over biological resources include the following:

- U.S. Army Corps of Engineers (USACE) regulates the discharge of dredged or fill material into waters of the United States,
- U.S. Fish and Wildlife Service (USFWS) regulatory authority over federally listed plant and animal species,
- California Regional Water Quality Control Board (RWQCB) protects all waters with special responsibility for wetlands, riparian areas, and headwaters, and the
- California Department of Fish and Wildlife (CDFW) regulatory authority over state listed plants and animals as well as streams and lakes within the State.

#### **Site Location**

The 1.99-acre 2149 West Hearn Avenue parcel (APN 134-011-012) is located in the central western portion of the Santa Rosa USGS 7.5-minute topographic quadrangle, within the Llano de Santa Rosa Rancheria in the area of Township 7N and Range 8W. The square-shaped parcel is situated on the north side of West Hearn Avenue, west of Stony Point Road and east of Park Meadow Drive, in the southwestern portion of the City of Santa Rosa (Figure 1). An emergency vehicle access road to Park Meadow Drive occurs along the western portion of the site.

# PROJECT DESCRIPTION

Community Housing Sonoma County is planning the development of Hearn Veterans Village to be located at 2149 West Hearn Avenue, Santa Rosa. CHSC owns the 1.99-acre site, which is adjacent to Hearn House, a 15-bed facility for homeless veterans seeking drug and alcohol treatment, a duplex housing two HUD-VASH veterans.

CHSC will subdivide the vacant portion of the land into four lots of approximately ½ acre each (Figure 2).

The Hearn Veterans Village will develop all four new lots with a 6-bedroom home and a 2-bedroom Accessory Dwelling Unit ("ADU") each.

When Hearn Veterans Village is complete, it will provide 32 units of permanent supportive housing for homeless veterans under the state Veterans Housing & Homelessness Prevention (VHHP) program, with services provided by HUD-VASH staff. The existing Hearn House will be located on its own approximately 1-acre lot.

Table 1: Areas Impacted within Potential Upland Habitat for California Tiger Salamander – Hearn Veterans Village Project

Impact Areas	Square Feet	Acres
Impervious surfaces	43,695	
Piping (utilities)	470, 405	
culverts	755 (linear feet)	
Pervious surfaces	45,149	
bioswales	2,550	
landscaping		
Overall Total	88,844	1.99

# **Construction Equipment and Staging**

A variety of construction equipment would be used to build the project. This would include, but not necessarily be limited to, excavators, backhoes, front end loaders, scrapers, graders, concrete saws, small cranes, jackhammers, chainsaws, rough terrain fork lifts, rollers, asphalt road pavers, compactors, air compressors, generator sets, and pneumatic tools. A variety of trucks including cement mixers, haul trucks, and water trucks would also be required. Portable lighting units would be needed during nighttime work. The equipment will be parked or staged on existing Park Meadow Drive paved area, plus the proposed parking area along Park Meadow Drive.

# **Construction Scheduling**

Scheduling for construction, start and finish, will occur between June 2022 and end June 2023.

# **Grading and Hauling**

Site preparation, including demolition, clearing and grading of the project site as necessary would include the removal and off-haul of materials. This would include, but not necessarily be limited to, vegetation, concrete and certain existing utilities that would be removed and replaced. In areas to be developed, vegetation and debris would be cleared, and any unstable soils would be excavated and replaced with properly compacted fill to raise levels to finished grade.

Vegetation removed from the project site would be off-hauled for recycling or composting.

#### Reasonable and Prudent Measures for Avoidance and Minimization of Effects

CHSC will incorporate general avoidance and minimization measures and *Best Management Practices* (BMPs) in the construction of the project that will avoid and minimize potential effects of the project to listed species, as described in the *Programmatic Biological Opinion* and *Reinitiation of the Programmatic Biological Opinion* (USFWS 2007 and 2020). These measures include, but are not limited to, the following:

1. Wildlife Exclusion Fencing (WEF). Prior to the start of construction, WEF will be installed at the edge of the project footprint in all areas where Sonoma County California tiger salamanders could enter the construction area. WEF with exit ramps, funnels, and cover boards may be required for one full rainy

season to allow any Sonoma County California tiger salamander onsite to move into an adjacent habitat offsite and will be determined on a case by case basis.

The location of the fencing shall be determined by the onsite project manager and the Service-approved biologist in cooperation with the Service prior to the start of staging or surface disturbing activities. A conceptual fencing plan shall be submitted to the Service for review and approval prior to WEF installation. The location, fencing materials, installation specifications, and monitoring and repair criteria shall be approved by the Service prior to start of construction. The applicant shall include the WEF specifications on the final project plans. The applicant shall include the WEF specifications including installation and maintenance criteria in the bid solicitation package special provisions. The WEF shall remain in place throughout the duration of the project and shall be inspected weekly and fully maintained. Repairs to the WEF shall be made within 24 hours of discovery. Upon project completion the WEF shall be completely removed, the area cleaned of debris and trash, and returned to natural conditions.

An exception to the foregoing fencing measure is that for work sites where the duration of work activities is very short (e.g., 3 days or less) and during the dry season. If installation will result in more ground disturbance than project activities, then the boundaries and access areas and sensitive habitats may be staked and flagged by the biological monitor prior to disturbance and species monitoring would occur during all project activities at that site.

- 2. Relocation Plan. The Corps through its Applicant shall prepare and submit a Relocation Plan for the Service's written approval. The Relocation Plan shall be consistent with the Guidelines for the relocation of California tiger salamanders (Ambystoma californiense) (Shaffer et. al. 2008). The Relocation Plan shall contain the name(s) of the Service-approved biologist(s) to relocate Sonoma County California tiger salamanders, method of relocation (if different than number 3 below), a map, and description of the proposed release site(s) and burrow(s), and written permission from the landowner to use their land as a relocation site. At various times, a conservation bank may be a desired location to relocate Sonoma County California tiger salamanders from a salvage site; however no conservation bank may receive relocated Sonoma County California tiger salamanders until all the bank's credits have been sold to prevent interfering with their performance criteria and credit release schedule.
- 3. Protocol for Species Observation, Handling, and Relocation. Only Service-approved biologists shall participate in activities associated with the capture, handling, relocation, and monitoring of Sonoma County California tiger salamanders. If a Sonoma County California tiger salamander is encountered, work activities within 50 feet of the individual shall cease immediately and the Onsite Project Manager and Service-approved biologist shall be notified. Based on the professional judgment of the Service-approved biologist, if project activities can be conducted without harming or injuring the individual(s), it may be left at the location of discovery and monitored by the Service-approved biologist. All project personnel shall be notified of the finding and at no time shall work occur within 50 feet of the Sonoma County California tiger salamander without a Service-approved biologist present. If relocation of the species to another site has been approved by the Service and CDFW prior to the start of the Project, the following steps shall be followed:
  - a. Prior to handling and relocation, the Service-approved biologist will take precautions to prevent introduction of amphibian diseases in accordance with the *Interim Guidance on Site Assessment and Field Surveys for Determining Presence or a Negative Finding of the California Tiger Salamander* (Service 2003). Disinfecting equipment and clothing is especially important when biologists are coming to the *Action Area* to handle amphibians after working in other aquatic habitats. Sonoma County California tiger salamanders shall also be handled and assessed according to the Restraint and Handling of Live Amphibians (USGS National Wildlife Health Center 2001).
  - b. Sonoma County California tiger salamanders shall be captured by hand, dipnet, or other Service-approved methodology, transported, relocated and released as soon as practicable the same day of capture. Individuals should be relocated to areas with one or more potential breeding pools and an active

burrow system (unless otherwise with written approved by the Service). The Service shall be notified within 24 hours of all capture, handling, and relocation efforts.

- c. If an injured Sonoma County California tiger salamander is encountered and the Service-approved biologist determines the injury is minor or healing and the salamander is likely to survive, the salamander shall be released as soon as possible, in accordance with the Service-approved Relocation Plan. The relocated Sonoma County California tiger salamander shall be monitored until it is determined that it is not threatened by predators or other dangers.
- d. If the Service-approved biologist determines that the Sonoma County California tiger salamander has serious injuries as a result of project-related activities the Service-approved biologist shall immediately take it to a licensed veterinarian, the Sonoma County Wildlife Rescue, or another Service-approved facility. If taken into captivity the individual shall remain in captivity and not be released into the wild unless it has been kept in quarantine and the release is authorized by the Service. The Applicant shall bear any costs associated with the care or treatment of such injured individuals.

The circumstances of the injury, the procedure followed and the final disposition of the injured animal shall be documented in a written incident report. e. Notification to the Service of an injured or dead Sonoma County California tiger salamander in the *Action Area* will be made within 2 calendar days of the finding. Written notification to the Service shall include the following information: the species, number of animals taken or injured, sex (if known), date, time, location of the incident or of the finding of a dead or injured animal, how the individual was taken, photographs of the specific animal, the names of the persons who observe the take and/or found the animal, and any other pertinent information. Dead specimens will be preserved, as appropriate, and held in a secure location until instructions are received from the Service regarding the disposition of the specimen.

4. *Biological Monitors*. Qualified biological monitor(s) will be on site each day during all earth moving activities. The biological monitor(s) shall conduct clearance surveys at the beginning of each day and regularly throughout the workday when construction activities are occurring that may displace, injure, or kill Sonoma County California tiger salamanders through contact with workers, vehicles, and equipment. All aquatic and upland habitat including refugia habitat such as small woody debris, refuse, burrow entries, etc., shall be duly inspected. Where feasible and only on a case-by-case basis, rodent burrows and other ground openings suspected to contain Sonoma County California tiger salamanders that would be destroyed from project activities may be carefully excavated with hand tools. Pre-soaking the area prior to ground disturbance may also increase emergence of the species for translocation. The Service will consider the implementation of specific project activities without the oversight of an on-site biological monitor on a case-by-case basis.

Before the start of work each day, the biological monitor will check for animals under all equipment such as vehicles and stored pipes. The biological monitor will check all excavated steep-walled holes or trenches greater than one foot deep for any Sonoma County California tiger salamanders. Sonoma County California tiger salamanders will be removed by the biological monitor and relocated according to the Relocation Plan. To prevent inadvertent entrapment of animals during construction, all excavated, steep-walled holes or trenches more than 6 inches deep will be covered with plywood (or similar materials) that leave no entry gaps at the close of each working day or provided with one or more escape ramps constructed of earth fill or wooden planks. The Service-approved biologist shall inspect all holes and trenches at the beginning of each workday and before such holes or trenches are filled. All replacement pipes, culverts, or similar structures stored in the project footprint overnight will be inspected before they are subsequently moved, capped, and/or buried.

5. Biological Monitoring Records. The biological monitor(s) shall maintain monitoring records that include: (1) the beginning and ending time of each day's monitoring effort; (2) a statement identifying the listed species encountered, including the time and location of the observation; (3) the time the specimen was identified and by whom and its condition; (4) the capture and release locations of each

individual; (5) photographs and measurements (snout to vent and total length) of each individual; and (6) a description of any actions taken. The biological monitor(s) shall maintain complete records in their possession while conducting monitoring activities and shall immediately provide records to the Service upon request. All monitoring records shall be provided to the Service within 30 days of the completion of monitoring work.

- 6. Work Windows. Ground disturbance will be conducted between April 15 and October 15, of any given year, depending on the level of rainfall and/or site conditions. However, grading and other disturbance in pools and ponds, if unavoidable, shall be conducted only when dry, typically between July 15 and October 15. Work within a pool or wetland may begin prior to July 15 if the pool or wetland has been dry for a minimum of 30 days prior to initiating work. Any work in pools and wetlands that are holding water shall be subject to approval of the Service. If work must continue when rain is forecast (greater than 40 percent chance of rain), a Service-approved biologist(s) shall survey the Project site before construction begins each day rain is forecast. If rain exceeds 0.5 inches during a 24-hour period, work shall cease until National Weather Service forecasts no further rain. This restriction is not applicable for areas within 1.3 miles of potential or known Sonoma County California tiger salamander breeding sites once the Applicant encircles the site with Wildlife Exclusion Fencing.
- 7. Proper Use of Erosion Control Materials. Plastic or synthetic monofilament netting will not be used in order to prevent Sonoma County California tiger salamanders from becoming entangled, trapped, or injured. This includes products that use photodegradable or biodegradable synthetic netting, which can take several months to decompose. Acceptable materials include natural fibers such as jute, coconut, twine or other similar fibers. Following site restoration, any materials left behind as part of the restoration, such as straw wattles, should not impede movement of this species.
- 8. Wildlife Passage Improvement. When constructing a road improvement, wherever possible, the Corps through the Applicant will enhance or construct wildlife passage for the Sonoma County California tiger salamander across roads, highways, or other anthropogenic barriers. This includes upland culverts, tunnels, and other crossings designed specifically for wildlife movement, as well as making accommodations in curbs, median barriers, and other impediments to terrestrial wildlife movement at locations most likely to provide a net benefit to wildlife.
- 9. Vegetation Removal. A Service-approved biologist will be present during all vegetation clearing and grubbing activities. Grasses and weedy vegetation should be mowed to a height no greater than 6 inches prior to ground-disturbing activities. All cleared vegetation will be removed from the project footprint to prevent attracting animals to the project site. Prior to vegetation removal, the Service-approved biologist shall thoroughly survey the area for Sonoma County California tiger salamanders. Once the qualified biologist has thoroughly surveyed the area, clearing and grubbing may continue without further restrictions on equipment; however, the qualified biologist shall remain onsite to monitor for Sonoma County California tiger salamanders until all clearing and grubbing activities are complete.
- 10. *Nighttime Activities*. Construction and ground disturbance will occur only during daytime hours, and will cease no less than 30 minutes before sunset and will not begin again prior to no less than 30 minutes after sunrise. Night lighting of Environmental Sensitive Areas should be avoided.
- 11. Avoidance of Entrainment. If a water body (e.g., pond or ditch) is to be temporarily dewatered by pumping, intakes shall be completely screened with wire mesh smaller than 5 millimeters and intake placed within a perforated bucket or other method to attenuate suction to prevent Sonoma County California tiger salamander larvae from entering the pump system. Pumped water shall be stored in a manner that does not degrade water quality and then upon completion released back into the water body, or at an appropriate location in a manner that does not cause erosion. No rewatering of the water body is necessary if sufficient surface or subsurface flow exists to fill it within a few days, or if work is completed during the time of year the water body would have dried naturally, or for predator control purposes. To avoid effects to eggs and larvae, work within breeding ponds should be conducted between August 31 and October 31, or when the pools have been dry at least 30 days. When working in breeding

ponds, this measure is to be implemented after implementing the required Relocation Plan described in number 2 above.

- 12. Reduce Non-Native Aquatic Predators/Competitors. A qualified individual shall permanently remove, from within the project area, any individuals of non-native species, such as bullfrogs, crayfish, and centrarchid fishes, to the maximum extent possible. The Applicant shall have the responsibility to ensure that these activities are in compliance with the California Fish and Game Code. For long-term management of aquatic breeding habitat, avoid converting seasonal breeding aquatic habitat to perennial aquatic breeding habitat, to avoid colonization by predators and non-native tiger salamanders or hybrids. Creation of new perennial water bodies in the vicinity of Sonoma County California tiger salamander shall also be avoided.
- 13. *Trash*. All foods and food-related trash items will be enclosed in sealed trash containers at the end of each day, and removed from the site every three days.
- 14. *Agency Access*. If verbally requested before, during, or upon completion of ground disturbance and construction activities, the Applicant will ensure the Service can immediately and without delay, access and inspect the project site for compliance with the project description, Conservation Measures, and reasonable and prudent measures of this programmatic biological opinion and appendage, and to evaluate project effects to the Sonoma County California tiger salamander and its habitat.

# **Project Contact Information**

For further questions regarding the proposed project, please contact the following person:

Paula Cook - Executive Director Community Housing Sonoma County 131-A Stony Circle, Suite 500 Santa Rosa, California 95401 707-578-2338 pcook@ch-sc.org

# **METHODS**

Literature Review: Background research was conducted prior to the initiation of field surveys. Information on special status plant species was compiled through a review of the California Natural Diversity Data Base (CNDDB 2020) for the Santa Rosa and Sebastopol 7.5-minute topographic quadrangles, which provided a 3-mile radius around the proposed project area. The following sources were reviewed to determine which special status plant and wildlife species have been documented in the vicinity of the project site:

- U.S. Fish and Wildlife Service (USFWS) Information on Planning and Conservation (IPaC) (USFWS 2020)
- California Natural Diversity Database records (CNDDB) (CNDDB 2020)
- California Department of Fish and Game's (CDFW) Special Animals List (CDFW 2020),
- State and Federally Listed Endangered and Threatened Animals of California (CDFW 2020)
- California Native Plant Society (CNPS) Electronic Inventory records (CNPS 2020)
- CDFG publication "California's Wildlife, Volumes I-III" (Zeiner, et al. 1990)

We also reviewed reports that have been conducted in the area. Botanical nomenclature used in this report conforms to Baldwin, et al. (2012) for plants and to Sawyer, et al. (2008) for vegetation communities. Appendix A presents a list of special status plant species reviewed for this project.

Nomenclature for special-status animal species conforms to CDFW (2020). Appendix B presents a list of special status animal species reviewed for this project. Appendix C provides a map of reported occurrences of special status plants and wildlife.

Field Work: Trish Tatarian, Wildlife Research Associates, and Jane Valerius, Jane Valerius Environmental Consulting, conducted a survey of the 1.99-acre project area on April 27, 2020. The survey entailed walking meandering transects over the entire parcel. For purposes of this report, the **study area** includes all lands within the 1.99-acre project area. Aerial photograph analysis was conducted of appropriate ponds and water bodies that could provide potential breeding habitat. Habitats within 1.24 miles were evaluated for their potential to provide connectivity between sites, which could enable California tiger salamander to move onto the site.

For this report, upland habitat suitability was based on the presence of small mammal burrows, primarily those created by Botta's pocket gophers (*Thomomys bottae*), or other suitable aestivation holes, such as soil cracks. Aquatic habitat suitability was based on the presence of depressions, including drainage ditches, and their depths.

Trish evaluated the parcel for small mammal burrows and surveyed for suitable potential habitat for nesting birds and roosting bat habitat using 8 x 42 roof-prism binoculars, noting presence of cavities, old bird nests and squirrel nests in trees. The reconnaissance-level site visit was intended only as an evaluation of on-site and adjacent habitat types, and no special status animal species surveys were conducted as part of this effort.

Jane Valerius, botanist, conducted seasonal, protocol level surveys for special status plants on March 17, April 8 and April 27, 2020. A total of 6 person-hours were spent surveying the site and also reviewing reference sites for the three listed vernal pool plants at the Alton Lane Conservation Bank. The surveys covered the entire project study area with special emphasis for any seasonal wetlands that could support habitat for any of the three federal and state listed vernal pool plants known to occur on the Santa Rosa Plain. As required by USFWS guidelines prior to the surveys a site visit was conducted to a reference site where the three listed plants are known to occur. The Alton Lane Preservation site was used as a reference as all three species occur at this location. At least one of the three species was in flower at the reference site which was visited on the same day at the project site survey.

Jane Valerius conducted a delineation of waters of the U.S. on October 15, 2009. The delineation map was stamped and verified by the USACE on January 25, 2010.

Impact Analysis: We reviewed the Reinitiation of Formal Consultation on Issuance of Clean Water Act, Section 404 Permits by the U.S. Army Corps of Engineers (Corps) on the Santa Rosa Plain, Sonoma County, California (USFWS 2020), which is based on the Santa Rosa Plain Conservation Strategy, Final (USFWS 2005) for required California tiger salamander mitigation measures for parcels located in the Santa Rosa Plain. We also evaluated the site for potential impacts caused by the project. Previous reports prepared for portions of this parcel include Preliminary Delineation of Waters of the U.S., Including Wetlands, for 2149 W. Hearn Avenue, Santa Rosa, Sonoma County, CA (Jane Valerius Environmental Consulting 2009) and California Tiger Salamander Site Assessment, West Hearn Avenue, City of Santa Rosa, California (Wildlife Research Associates 2009).

#### BIOLOGICAL SITE CONDITIONS

The project area is located within the North Coast Province (CDFW 2015). This province is located along the Pacific coast from the California-Oregon border to the San Francisco Bay watershed in the south (CDFW 2015). The eastern boundary includes the Cascade Range along the northern portion of the province and the transition to the Sacramento Valley along the southern portion. The coastal mountain ranges within the province are aligned somewhat parallel and rise from low to moderate elevation (i.e., up to about 7,500 feet) (CDFW 2015). The climate varies considerably across the province, with high precipitation levels and moderate temperatures in many coastal areas, and dry conditions with rain shadow effects and more extreme temperatures in some inland valleys. Overall, the province has a fairly wet climate and receives more rainfall than any other part of the state, feeding more than ten river systems (CDFW 2015).

The North Coast Province vegetation consists predominantly of conifer and mixed-conifer forests dissected by chaparral stands, riparian forests, and wetlands (CDFW 2015). Valley and foothill grassland and woodland communities emerge along the central and southern eastern border of the province, while coastal wetlands and marshes appear along the coastline (CDFW 2015). Specifically, Douglas-fir, mixed-evergreen, western hardwoods, and chaparral-mountain shrub dominate the province (CDFW 2015).

The polygon-shaped 1.99-acre project area contains relatively flat topography, with elevations above sea level ranging between 100 feet in the south to 103 feet in the north.

# **Vegetation Communities**

A total of three vegetation communities occur on the 1.99- acre project area and include non-native grassland, seasonal wetlands and individual trees. A description of each community is presented below.

Non-Native Grassland: Non-native grassland is the main vegetation type on the site and is composed of mostly non-native grasses such as wild oats (Avena barbata, A. fatua), tall fescue (Festuca arundinacea), Harding grass (Phalaris aquatica), annual ryegrass (Fesctuca perennis), Bermuda grass (Cynodon dactylon), and hare barley (Hordeum murinum ssp. leporinum) (Fig. 3 and 4). Forb species include teasel (Dipsacus fullonum), fennel (Foeniculum vulgare), bristly ox-tongue (Picris echioides), wild radish (Raphanus sativus), bindweed (Convolvulus arvensis), and knotweed (Polygonum aviculare). Two native grass species were also observed: meadow barley (Hordeum brachyantherum) and creeping wildrye (Elymus triticoides). These occur as small patches and not as separate community types. Native forb species observed include California poppy (Eschscholzia californica), lupines (Lupinus nanus, L. bicolor), and bedstraw (Galium aparine).

Individual Trees and Shrubs: The western and northern portion of the property is undeveloped and consists primarily of non-native grassland with some native valley oak (*Quercus lobata*) and coast live oak (*Quercus agrifolia*) trees (Fig. 5). A small stand of arroyo willow with oaks along occurs in the undeveloped portion as well as a thicket of Himalayan blackberry (*Rubus discolor*. Native shrubs noted include poison oak (*Toxicodendron diversilobum*), toyon (*Heteromeles arbutifolia*), and coyote brush (*Baccharis pilularis*). Other trees and shrubs on the site are primarily planted ornamentals and include fruit trees, magnolia, palm, and walnut.

Seasonal Wetlands: Two small seasonal wetland areas were mapped for the project area. The dominant plant species observed was common lippia (*Phyla nodiflora*) which is a facultative wetland (FACW) plant species. The wetland in the northwest corner also has a lot of creeping wildrye, a FAC species (Fig 6). Both areas are marginal wetlands and were mostly dry during the 2020 surveys. No special status plants were noted during the 2020 surveys. The plant species that occur are not typically associated with vernal pools so that it is unlikely that any of the listed vernal pool species would occur on site. However, the 2019 to 2020 rainfall season was much below average and not a good year for vernal pool plants.

# Waters of the U.S. and State, Including Wetlands.

A single linear drainage ditch runs along West Hearn Avenue on the north side of the road. Valerius (2009) states that the ditch was constructed in upland soils and does not support any wetland areas and therefore does not meet the criteria as a wetland based on the U. S. Army Corps of Engineers (USACE) criteria. However, the USACE did take jurisdiction over this drainage as a Section 404 waters of the U.S. All waters of the U.S. are also waters of the State. Two storm drains occur along the drainage ditch, one at the southwest corner and one on the northwest corner.

As described above, two small seasonal wetland areas were also mapped and verified by the USACE. The total acreage for the two wetlands areas is 525 sf or 0.012 acres.

Soils are mapped as Wright loam, wet, 0 to 2 percent slopes based on the Natural Resources Conservation Service (NRCS) websoil soil survey. This is a hydric soil type. In the project area the soils are nearly level and the wetlands occur in slightly concave areas. This soil type occurs mainly on the central area of the Santa Rosa Plain between 70-300 feet in elevation (USDA 1972). Wright series soils consist of somewhat poorly

drained and moderately well drained loams that have a clay subsoil. These soils are underlain by valley plain alluvium of mixed origin including volcanic and marine sediment. Wright series soils are typically associated with vernal pool type wetlands.

## Wildlife Habitats

Wildlife habitat classifications for this report are based on the California Department of Fish and Wildlife's Wildlife Habitat Relationships System (CDFG 1988), with electronic updates (www.dfg.ca.gov/biogeodata/cwhr), which places an emphasis on dominant vegetation, vegetation diversity and physiographic character of the habitat. The value of a site to wildlife is influenced by a combination of the physical and biological components of the immediate environment, and includes such features as type, size, and diversity of vegetation communities present and their degree of disturbance. As a plant community is degraded by loss of understory species, creation of openings, and a reduction in canopy area, a loss of structural diversity generally results. Degradation of the structural diversity of a community typically diminishes wildlife habitat quality, often resulting in a reduction of wildlife species diversity.

Vegetation communities are often classified based on the dominant plant species within the community. Wildlife habitats are typically distinguished by vegetation type, with varying combinations of plant species providing different resources for use by wildlife.

Annual grasslands: Non-native grasslands typically provide foraging, hunting and nesting habitat for a wide variety of wildlife species. Small species using this habitat as primary habitat include reptiles and amphibians, such as California alligator lizard (Elgaria multicarinata), western fence lizard (Sceloporus occidentalis) and Pacific slender salamander (Batrachoseps attenuatus), which feed on invertebrates found within and beneath vegetation and rocks within the vegetation community. The grasslands on the site are typical of cattle grazed non-native grasslands and provide habitat for small mammals, such as meadow vole (Microtis californicus), and Botta's pocket gopher (Thomomys bottae), the evidence of which was observed primarily on the west side of the parcel (Fig. 7). Other species potentially occurring on the site include opportunistic small mammals, such as western harvest mice (Reithrodontomys megalotis) and house mice (Mus musculus), which are attracted to nearby anthropogenic structures. Ground nesting passerines (perching birds), such as California quail (Callipepla californica), and mourning dove (Zenaida macroura) are a few seed-eaters that nest and forage in grasslands, if feral cats are not in high numbers. Avian species inured to human habitation, such as California towhee (*Melozone crissalis*), Anna's hummingbird (*Calypte anna*), American crow (Corvus brachyrhynchos), American kestrel (Falco sparverius), and western scrub-jay (Aphelocoma californica) forage and hunt in the grasslands but may nests in the trees, were observed in the project area and likely nest in the area. Special status amphibians are discussed in detail, below.

Within the grasslands are the seasonal wetlands. However, there were no indicators in the field to differentiate these wetlands from the grasslands. Water does not pond long enough to provide breeding habitat for any amphibians. The drainages along West Hearn Avenue do not pond water long enough to support breeding amphibians, as determined by reviewing Google Earth between 1993 and 2020.

Individual Trees. Several trees within the landscaped areas and the coast live oak savannah contained cavities that could be used as foraging and nesting habitat for passerines, and roosting habitat for bats. Smaller passerines, such as chestnut-backed chickadee (Poecile rufescens), bushtit (Psaltriparus minimus), oak titmouse (Baeolophus inornatus) and acorn woodpecker (Melanerpes formicivorus) may nest and forage in the larger trees, feeding on insects on the bark. No large cavities that may support the larger raptors, such as great horned owl (Bubo virginianus), were observed in any of the trees. Cavities in the oak trees may provide potential nesting habitat for tree swallows (Tachycineta bicolor) and white-breasted nuthatch (Sitta carolinensis).

Bats that use trees fall into three categories: 1) solitary, obligate tree-roosting bats that roost in the foliage or bark such as Western red-bat (*Lasiurus blossevillii*), a California Species of Special Concern (SSC), or hoary bat (*Lasiurus cinereus*); 2) colonial tree-roosting bats that form groups of varying size in tree cavities or

beneath exfoliating bark, such as silver-haired bats (*Lasionycteris noctivagans*), and 3) more versatile bat species that will use a wide variety of roosts from buildings to bridges to trees, such as various *Myotis* species, pallid bat (*Antrozous pallidus*), another SSC species, and others.

Solitary-roosting bats consist either of females either alone or with young, or solitary males. Colonial-roosting bats may form maternity colonies in tree cavities or crevices, caves, mines, bridges, or other manmade structures. During the day, these roosts provide shelter and protection for adult females and their young, which remain in the roost while females forage at night, returning to nurse and care for their young. Greater impacts to bats can occur as a result of removal of trees that support cavity-roosting bat species than those that provide habitat for solitary foliage-roosting species.

#### **Movement Corridors**

Wildlife movement includes migration (i.e., usually one way per season), inter-population movement (i.e., long-term genetic flow) and small travel pathways (i.e., daily movement corridors within an animal's territory). While small travel pathways usually facilitate movement for daily home range activities such as foraging or escape from predators, they also provide connection between outlying populations and the main corridor, permitting an increase in gene flow among populations.

These linkages among habitat types can extend for miles between primary habitat areas and occur on a large scale throughout California. Habitat linkages facilitate movement among populations located in discrete areas and populations located within larger habitat areas. The mosaic of habitats found within a large-scale landscape results in wildlife populations that consist of discrete sub-populations comprising a large single population, which is often referred to as a meta-population. Even where patches of pristine habitat are fragmented, such as occurs with coastal scrub, the movement between wildlife populations is facilitated through habitat linkages, migration corridors and movement corridors. Depending on the condition of the corridor, genetic flow between populations may be high in frequency, thus allowing high genetic diversity within the population, or may be low in frequency. Potentially low frequency genetic flow may lead to complete isolation, and if pressures are strong, potential extinction (McCullough 1996; Whittaker 1998).

As described in the *California Essential Connectivity Project* (Spencer, et al. 2010), the study area is located in North Coast Ecoregion (Spencer et al. 2010). The natural drainages in the area flow west and north into the Russian River, which then flows west into the Pacific Ocean. The Study Area is not within a Natural Landscape Block (defined as relatively natural habitat blocks that support native biodiversity). The study area is not located in an Essential Connectivity Area (defined as areas that are essential for ecological connectivity between blocks) (Spencer et al. 2010).

Barriers to movement include those structures that impede such movements, such as large scale development or major highways with no under crossings. Roads cause habitat fragmentation because they break large habitat areas into smaller habitat patches that support fewer individuals, which can increase loss of genetic diversity and risk of local extinction. Additionally, roads may prevent access to essential physical or biological features necessary for breeding, feeding, or sheltering.

Movement corridors for large and small mammals occur between this parcel and potentially occupied parcels to the west and south. Movement to the east is restricted by the presence of Stony Point Road. Movement to the west is not restricted. The proposed construction will not be an impediment to any movement corridors in this area based on the separated nature of the individual units and a lack of fencing around the proposed development.

Currently, there are no barriers to movement between this site and other undeveloped lands to the north, west and south. The FEMA Preserve is located 1,541 feet west of the site (CNDDB 2020). The Broadmore Preserve is located 2,092 feet west of the site (CNDDB 2020).

#### SPECIAL STATUS BIOLOGICAL RESOURCES

# **Regulatory Requirements**

# Federal Endangered Species Act (FESA) – US Fish and Wildlife Service

To determine whether the proposed project may result in adverse effects to special status species, the criteria used was based on guidelines established by the USFW under Section 7(a) of the FESA, in which a project that may have an adverse effect on listed biological resources must be assessed. FESA (16 U.S. Code [USC 1531–1544) provides for the conservation of species that are Endangered or Threatened throughout all or a significant portion of their range, as well as the protection of habitats on which they depend.

Section 7 requires federal agencies to consult with USFWS, before performing any action (including actions such as funding a program or issuing a permit) that may affect listed species or designated Critical Habitat. The section 7 consultations are designed to assist Federal agencies in fulfilling their duty to ensure federal actions "do not jeopardize" the continued existence of a species or destroy or adversely modify Critical Habitat.

The USFWS defines temporary and permanent effects as areas denuded, manipulated, or otherwise modified from their pre-project conditions, thereby removing one or more essential components of a listed species' habitat as a result of project activities that include, but are not limited to, construction, staging, storage, lay down, vehicle access, parking, etc. According to the USFWS, temporary effects are limited to one construction season and, at a minimum, are fully restored to baseline habitat values or better within one year following initial disturbance. Permanent effects are not temporally limited and include all effects not fulfilling the criteria for temporary effects.

# Reinitiation to the Programmatic Biological Opinion and the Santa Rosa Plain Conservation Strategy

The *Reinitiation* (USFWS 2020) is based on the *Programmatic Biological Opinion* (USFWS 2007) and Santa Rosa Plain Conservation Strategy (USFWS 2005) and identifies the habitat compensation ratios for the three listed vernal pool plant species, based on areas of impact, closest reported species to a proposed project, conservation bank location and management area.

1. *Mitigation Ratios*. Conservation for direct and indirect impacts to suitable habitat will be in accordance with the mitigation ratios in the following table (Table 2) reflect the *Reinitiation* (USFWS 2020).

	Habitat Compensation		
Impact	Mitigation Ratio Same Core Area as Impacts	Mitigation Ratio Different Core Area as Impacts	
Burkes' goldfields, Sebastopol Meadowfoam and Sonoma sunshine	1.5:1	3:1	

**Table 2: Mitigation Ratios for Impacts to Vernal Pool Plants** 

- 2. *Conservation Bank Credits*. Mitigation for Burke's goldfields, Sebastopol meadowfoam, or Sonoma sunshine can be achieved by purchasing credits at a Service-approved conservation bank.
- 3. *Determining Which Species to Conserve*. The plant species to be conserved will be determined as described below.
  - a. Proximity to a Species Occurrence: Suitable habitat will be conserved for the species that occurs nearest to the project site based on CNDDB occurrences (Figures 3-5). For example, project sites near the Town of Windsor have numerous occurrences of Burke's goldfields. Therefore, Burke's goldfields would be the species chosen for conservation.

- b. Multiple Species Occurrences Within a Core Area: Conservation for impacts to suitable habitat located within the Core Area of more than one listed plant species must be equally apportioned between those listed plant species (e.g., if there will be 1 acre of impacts to suitable habitat located in Sonoma sunshine and Burke's goldfields Core Areas, then 0.5 acre of Sonoma sunshine and 0.5 acre of Burke's goldfields will be subject to conservation goals in the table above). This latter conservation strategy equalizes conservation to best meet the conservation needs of the species as outlined in the Recovery Plan.
- 4. *Conservation Bank Location*. The selection of sites for conservation will be consistent with conservation objectives for each species in the Recovery Plan as follows:
  - a. Project Sites in a Core Area: For impacts to suitable listed plant habitat located in a Core Area, conservation will be within the same Core Area as first priority in order to maintain the current geographic, elevational, and ecological distribution (USFWS 2016). Conservation in a different Recovery Plan Core or Management area can be considered on a case by case basis as a second option but must be coordinated with and approved by the Corps and Service.
  - b. Project Sites in a Management Area: For impacts to suitable listed plant habitat located in a Management Area, conservation may be implemented within the same Management Area or the nearest Core Area.

Also identified in the *Reinitiation* (2020), and the *Programmatic Biological Opinion* (USFWS 2007), are the following ratios to compensate for loss of upland habitat for California tiger salamander, based on areas of impact (Table 3).

Table 3: Mitigation Ratios for Impacts to California Tiger Salamander

Impact	Habitat Compensation
Projects that are within 500 feet of a known breeding site	3:1
Projects that are greater than 500 feet and within 2,200 feet of a known breeding site, and for projects beyond 2,200 feet, but within 500 feet of an adult occurrence	2:1
Projects that are greater than 2,200 feet and within 1.3 miles of a known breeding site	1:1
Projects that are greater than 1.3 miles from a known breeding site and greater than 500 feet from an adult occurrence, but excluding the "no Effect" areas shown on Enclosure 1	0.2:1

#### Clean Water Act Sections 404 and 401 - U.S. Army Corps of Engineers

USACE regulates the discharge of dredged or fill material into waters of the United States under Section 404 of the CWA. Waters of the United States are defined as waters where use, degradation, or destruction could affect interstate or foreign commerce, tributaries to any of these waters, and wetlands that meet any of these criteria or that are somehow connected to any of these waters or their tributaries. Wetlands are defined as areas that are inundated or saturated by surface water or groundwater at a frequency and duration sufficient to support, and that under normal circumstances do support, a prevalence of vegetation typically adapted to life in saturated soil conditions. Wetlands falling under USACE jurisdiction must demonstrate the presence of three specific wetland parameters: hydric soils, hydrophytic vegetation, and sufficient wetland hydrology. Generally, wetlands include swamps, marshes, bogs, and similar areas. Lakes, rivers, and streams are defined as "other waters." Jurisdictional limits of these features are typically noted by the ordinary high-water mark (OHWM). The OHWM is the line on the shore or bank that is established by the fluctuations of water and indicated by physical characteristics, such as a clear, natural line impressed on the bank, shelving, changes in

soils, lack of woody or terrestrial vegetation, the presence of litter or debris, or other characteristics of the surrounding areas.

Isolated ponds or seasonal depressions had been previously regulated as waters of the United States. However, in Solid Waste Agency of Northwestern Cook County (SWANCC) v. United States Army Corps of Engineers et al. (January 8, 2001), the U.S. Supreme Court ruled that certain "isolated" wetlands (e.g., non-navigable, isolated, and intrastate) do not fall under the jurisdiction of the CWA and are no longer under USACE jurisdiction (although isolated wetlands are regulated by the State of California under the Porter-Cologne Water Quality Control Act—see discussion below). Some circuit courts (e.g., U.S. v. Deaton, 2003; U.S. v. Rapanos, 2003; Northern California River Watch v. City of Healdsburg, 2006), however, have ruled that the SWANCC opinion does not prevent CWA jurisdiction if a "significant nexus" such as a hydrologic connection exists, whether it be human-made (e.g., roadside ditch) or natural tributary to navigable waters, or direct seepage from the wetland to the navigable water, a surface or underground hydraulic connection, an ecological connection (e.g., the same bird, mammal, and fish populations are supported by both the wetland and the navigable water), and changes to chemical concentrations in the navigable water due to water from the wetland.

Section 404 prohibits the discharge of dredged or fill material into waters of the United States (including wetlands) without a permit from USACE. With respect to the proposed project, the discharge of dredged or fill material includes the following activities:

- placement of fill that is necessary for the construction of any structure or infrastructure in a water of the United States;
- the building of any structure, infrastructure, or impoundment requiring rock, sand, dirt, or other material for its construction;
- site-development fills for recreational, industrial, commercial, residential, or other uses; and
- construction of causeways or road fills.

The regulations and policies of USACE, the U.S. Environmental Protection Agency (EPA), and USFWS mandate that the filling of wetlands be avoided unless it can be demonstrated that no practicable alternatives (to filling wetlands) exist. If the placement of fill into waters of the U.S., including wetlands, meets certain criteria the project be permitted under one of the Nation Wide Permits (NWP), which is an expedited permit process.

Section 401 of the CWA requires an applicant for any federal permit that may result in a discharge into waters of the United States to obtain a certification from the state that the discharge will comply with provisions of the CWA. The regional water quality control boards (RWQCBs) administer this program. Any condition of water quality certification would be incorporated into the USACE permit. The state has a policy of no net loss of wetlands and typically requires mitigation for impacts on wetlands before it will issue a water quality certification.

#### California Environmental Quality Act (CEQA)

CEQA is a California statute passed in 1970, shortly after the United States federal government passed NEPA, to institute a statewide policy of environmental protection. CEQA does not directly regulate land uses, but instead requires state and local agencies within California to follow a protocol of analysis and public disclosure of environmental impacts of proposed projects and adopt all feasible measures to mitigate those impacts.

The CEQA statute, California Public Resources Code § 21000 et seq., codifies a statewide policy of environmental protection. According to CEQA, all state and local agencies must give major consideration to environmental protection in regulating public and private activities, and should not approve projects for which there exist feasible and environmentally superior mitigation measures or alternatives.

# California Endangered Species Act (CESA) – California Department of Fish and Wildlife

The California Endangered Species Act (CESA) (FGC §§ 2050–2116) is administered by the California Department of Fish and Wildlife. The CESA prohibits the "taking" of listed species except as otherwise provided in state law. The CESA includes FGC Sections 2050–2116, and policy of the state to conserve, protect, restore, and enhance any endangered species or any threatened species and its habitat. The CESA requires mitigation measures or alternatives to a proposed project to address impacts to any State listed endangered, threatened or candidate species, or if a project would jeopardize the continued existence of any endangered or threatened species or result in the destruction or adverse modification of habitat essential to the continued existence of those species, if there are reasonable and prudent alternatives available consistent with conserving the species or its habitat which would prevent jeopardy. Section 86 of the FGC defines take as "hunt, pursue, catch, capture, or kill, or attempt to hunt, pursue, catch, capture, or kill." Unlike the ESA, CESA applies the take prohibitions to species under petition for listing (state candidates) in addition to listed species. Section 2081 of the FGC expressly allows DFG to authorize the incidental take of endangered, threatened, and candidate species if all of the following conditions are met:

- The take is incidental to an otherwise lawful activity.
- The impacts of the authorized take are minimized and fully mitigated.
- Issuance of the permit will not jeopardize the continued existence of the species.
- The permit is consistent with any regulations adopted in accordance with §§ 2112 and 2114 (legislature-funded recovery strategy pilot programs in the affected area).
- The applicant ensures that adequate funding is provided for implementing mitigation measures and monitoring compliance with these measures and their effectiveness.

The CESA provides that if a person obtains an incidental take permit under specified provisions of the ESA for species also listed under the CESA, no further authorization is necessary under CESA if the federal permit satisfies all the requirements of CESA and the person follows specified steps (FGC § 2080.1).

# Species Protection under California Department of Fish and Wildlife

The CDFW is established under the Fish and Game Code (FGC) (FGC § 700) and states that the fish and wildlife resources of the state are held in trust for the people of the state by and through CDFW (FGC § 711.7(a)). All licenses, permits, tag reservations and other entitlements for the take of fish and game authorized by FGC are prepared and issued by CDFW (FGC § 1050 (a)).

Provisions of the FGC provide special protection to certain enumerated species such as:

- § 3503 protects eggs and nests of all birds.
- § 3503.5 protects birds of prey and their nests.
- § 3511 lists fully protected birds.
- § 3513 protects all birds covered under the federal Migratory Bird Treaty Act.
- § 3800 defines nongame birds.
- § 4150 defines nongame mammals.
- § 4700 lists fully protected mammals.
- § 5050 lists fully protected amphibians and reptiles.
- § 5515 lists fully protected fish species.

In addition, the Native Plant Protection Act (NPPA), directs the CDFW to carry out the Legislature's intent to "preserve, protect and enhance rare and endangered plants in this State." As a result, the NPPA allows the California Fish and Game Commission to designate native plants as endangered or rare, and to require permits for collecting, transporting, or selling such plants.

#### Waters of the State - California Regional Water Quality Control Board

The term "Waters of the State" is defined by the Porter-Cologne Act as "any surface water or groundwater, including saline waters, within the boundaries of the state." The Regional Water Quality Control Board (RWQCB) protects all waters in its regulatory scope, but has special responsibility for wetlands, riparian areas, and headwaters. These waterbodies have high resource value, are vulnerable to filling, and are not systematically protected by other programs. RWQCB jurisdiction includes "isolated" wetlands and waters

that may not be regulated by the USACE under Section 404. "Waters of the State" are regulated by the RWQCB under the State Water Quality Certification Program which regulates discharges of fill and dredged material under Section 401 of the Clean Water Act and the Porter-Cologne Water Quality Control Act. Projects that require a USACE permit, or fall under other federal jurisdiction, and have the potential to impact "Waters of the State," are required to comply with the terms of the Water Quality Certification determination.

If a proposed project does not require a federal permit, but does involve dredge or fill activities that may result in a discharge to "Waters of the State," the RWQCB has the option to regulate the dredge and fill activities under its state authority in the form of Waste Discharge Requirements.

# California Native Plant Society (CNPS)

The California Native Plant Society (CNPS) is a statewide non-profit organization dedicated to the monitoring and protection of sensitive species in California. The CNPS publishes and maintains an Inventory of Rare and Endangered Vascular Plants of California, focusing on geographic distribution and qualitative characterization of rare, threatened, or endangered vascular plant species of California. The list serves as the candidate list for listing as threatened and endangered by the CDFW. The Inventory assigns plants to the following ranks:

- 1A. Presumed extirpated in California and either rare or extinct elsewhere
- 1B. Rare, threatened or endangered in California and elsewhere
- 2A: Presumed extirpated in California but common elsewhere
- 2B: Rare, threatened or endangered in California but more common elsewhere
- 3: Plants for which more information is needed
- 4: Plants of limited distribution.

Additional rarity, endangerment, and distribution codes are assigned to each taxa.

Plants of Ranks 1A, 1B, and 2 of the CNPS Inventory consist of plants that may qualify for listing, and the Department recommends they be addressed in CEQA projects (CEQA Guidelines Section 15380). However, a plant need not be in the Inventory to be considered a rare, threatened, or endangered species under CEQA. In addition, the CDFW recommends, and local governments may require, protection of plants which are regionally significant, such as locally rare species, disjunct populations of more common plants, or plants on the CNPS Ranks 3 and 4.

# **Special Status Vegetation Communities**

Four special status vegetation communities have been reported in the CNDDB for the two topographic quadrangles, coastal and valley freshwater marsh, northern hardpan vernal pool, northern vernal pool and valley needlegrass grassland (CNDDB 2020). The Wright loam soils on the property are associated with vernal pool wetlands. However the plant species observed in these wetland areas were not typical of vernal pool type habitats. Based on the soils the wetlands could qualify as a northern vernal pool type. These areas will be avoided.

#### **Special Status Plant Species**

The CDFW has compiled a list of "Special Plants" (CDFW 2020), which include California Special Concern species. These designations are given to those plant species whose vegetation communities are seriously threatened. Although these species may be abundant elsewhere they are considered to be at some risk of extinction in California. Although Special Concern species are afforded no official legal status under FESA or CESA, they may receive special consideration during the planning stages of certain development projects and adverse impacts may be deemed significant under CEQA.

A total of 51 special status plant species have been reported occurring on the two topographic quadrangles (CNDDB 2020, CNPS 2020, USFWS 2020). Please refer to Appendix A for the table evaluating these species, for which the following set of criteria has been used to determine each species' potential for occurrence on the site:

- **Present**: Species is known to occur on the site, based on CNDDB records, and/or was observed onsite during the field survey(s).
- **High**: Species is known to occur on or near the site (based on CNDDB records within 5 miles, and/or based on professional experience) and there is suitable habitat onsite.
- Moderate/Low: Species is known to occur in the vicinity of the site, but there is only marginal habitat onsite -OR- species is not known to occur in the vicinity of the site, however, the site is within the species' range and there is suitable habitat onsite.
- **None**: There is no suitable habitat for the species onsite -OR- species was surveyed for during the appropriate season with negative results.

No special status plants were observed on the site during the single season surveys. The grassland and wetland habitats within the project area are marginal habitat for any of the listed vernal pool species as the wetland habitats do not support plants typically associated with vernal pools and the hydrology typical of vernal pool habitats also appears to be lacking. There are no freshwater marshes and swamps, meadows and seeps, bogs and fens, riparian scrub, chaparral, cismontane woodland, coastal prairie, coastal scrub, coastal bluff scrub, broadleafed upland forest, lower montane coniferous forest, closed-cone coniferous forest, North Coast coniferous forest in the project area. In addition, the site does not provide any specialized habitats such as serpentinite, volcanic, rhyolitic, rocky, clay, alkaline, sandy, acid marine sand or acidic sandy loam soils on site.

The surveys were timed to be at the flowering period for the three federal and state listed vernal pool plants. This was corroborated by a site visit to a reference site, as required by USFWS protocols. At least one or more of the listed species was observed at the reference site on the day of the survey which establishes a level of credibility and insurance that there will not be a false negative survey. Reference sites are not available for all species but the timing of the surveys was designed to encompass the flowering period for all potential special status plants. The 2019 to 2020 rainfall season was well below average and considered a drought year. All three of the listed vernal pool plants were observed at the Alton Lane site on the date of the site survey so if the plants had the potential to be present they should have been observed. As mentioned previously, the wetlands mapped for the site are marginal and do not support other associated vernal pool plants. The wetlands on site are considered to be marginal habitat for any of the listed or special status plants known to occur on the Santa Rosa Plain.

The project area is within a highly urbanized environment. The surrounding area is either developed as sidewalk, streets or housing with landscaped yards. The project area is mowed by the property owners in the late spring for fire control. There was no evidence of herbicide use. The vegetation is predominantly nonnative species that are common and have mostly naturalized in the landscape. Native species such as oaks, native grasses and a few native forbs were also observed. The site conditions observed during the 2020 survey were the normal conditions for the site.

The project site is located southeast of the North Point Mitigation Site and east of the FEMA Mitigation Site. The FEMA Mitigation Site is known to support one or more of the listed vernal pool plants. The project site itself is located within an area identified as County Service Islands (Figure 12, USFWS 2005). Although the project site is located near these mitigation sites and known populations of listed plants, the property itself is within a developed and urban area with limited opportunity for seeds from these sources to drift into the site.

The project area is located within the Santa Rosa Plain and three federal and stated listed endangered plants are known to occur in the area: Sonoma sunshine (*Blennosperma bakeri*), Burke's goldfields (*Lasthenia burkei*), and Sebastopol meadowfoam (*Limnanthes vinculans*). These species are discussed below.

Sonoma Sunshine (Blennosperma bakeri)

Status: Federal and state listed endangered; CNPS Rank 1B.1

*General Ecology and Distribution*: Sonoma sunshine occurs in vernal pools and valley and foothill grassland. Its' microhabitat is vernal pools and swales and it occurs at elevations from 10 to 110 meters. The blooming period is from March to May.

*Project Area Occurrence*: Recorded occurrences for this species that are close to the project site are from the southwestern portion of Santa Rosa (CNDDB 2020). This species has a low potential to occur within the project area. The wetlands habitats within the project area provide marginal habitat for this species as they are small, isolated, and lack associated vernal pool plants. This species was not observed within the project area. The wetlands on site will be avoided and a 20-foot buffer established to protect the wetland areas. No further studies are required.

#### Burke's Goldfields (Lasthenia burkei)

Status: Federal and state listed endangered; CNPS Rank 1B.1

*General Ecology and Distribution*: Burke's goldfields occurs in vernal pools, meadows and seeps. Its' microhabitat is vernal pools and swales at elevations of 15 to 600 meters. The blooming period is from April to June.

Project Area Occurrence: Recorded occurrences for this species are from Todd, Piner and Guerneville Roads, areas near Sebastopol and areas north of Highway 12 (CNDDB 2020). This species has a low potential to occur within the seasonal wetland on the site as the seasonal wetland habitat within the project area is marginal for this species. Burke's goldfields is more commonly found north of Highway 12. This species was not observed within the project area during the surveys. The wetlands on site will be avoided and a 20-foot buffer established to protect the wetland areas. No further studies are required.

# Sebastopol Meadowfoam (Limnanthes vinculans)

Status: Federal and state listed endangered; CNPS Rank 1B.1

General Ecology and Distribution: Sebastopol meadowfoam occurs in meadows and seeps, vernal pools and valley and foothill grassland. Its' microhabitat is swales, wet meadows and marshy areas in valley oak savanna on poorly drained soils of clays and sandy loam. It occurs at elevations from 15 to 115 meters. The blooming period is from April to May.

Project Area Occurrence: Sebastopol meadowfoam in general occurs south of Highway 12. Recorded occurrences on the Santa Rosa and Sebastopol quadrangles are from the Santa Rosa Air Park South to Todd Road; southeast of the intersection of S. Wright Road with Finley Avenue; at the Earle Baum Center for the blind; Draper Horse Ranch on Llano Rd; and other locations including the Alton Lane Preservation Area where this species was seeded into created vernal pools (CNDDB 2020). This species has a low potential to occur within the seasonal wetland on the site as the seasonal wetland habitat within the project area are marginal for this species. The wetlands on site will be avoided and a 20-foot buffer established to protect the wetland areas. No further studies are required.

#### **Special Status Animal Species**

Special status animal species include those listed by the USFWS (2020) and the CDFW (2020). The USFWS officially lists species as either Threatened or Endangered, and as candidates for listing. Additional species receive federal protection under the Bald Eagle Protection Act (*e.g.*, bald eagle, golden eagle), the Migratory Bird Treaty Act (MBTA), and state protection under CEQA Section 15380(d). In addition, many other species are considered by the CDFW to be species of special concern; these are listed in Shuford and Gardali (2008), Williams (1986), and Thomson et al. (2016). Although such species are afforded no official legal status, they may receive special consideration during the planning and CEQA review stages of certain development projects. The CDFW further classifies some species under the following categories: "fully protected", "protected fur-bearer", "protected amphibian", and "protected reptile". The designation

"protected" indicates that a species may not be taken or possessed except under special permit from the CDFW; "fully protected" indicates that a species can be taken for scientific purposes by permit only.

Of the 18 special status animal species identified as potentially occurring in the vicinity of the project area, including within a 3-mile radius (CNDDB 2020), several additional species were evaluated for their potential to occur within the study area, based on: 1) review of the Information for Planning and Conservation (IPaC) for the study area (USFWS 2020), 2) the "Special Animals" list (CDFW 2020) that includes those wildlife species whose breeding populations are in serious decline, and 3) the habitat present on site. For those species with no suitable potential habitat on the site (i.e. fish), no further analysis was conducted. See Appendix B for a list of the 32 species evaluated. The criteria used to determine each species' potential for occurrence is the same as for plants, as stated above.

Several of these species have a high potential for occurrence at the project site and are discussed below. Species that have no likelihood to occur on site but are prominent in today's regulatory environment (e.g., California tiger salamander) are also discussed below.

Insects: Western Bumble bee (Bombus occidentalis)

Status: Candidate for listing Endangered

General Ecology and Distribution: Bombus occidentalis, like most other species of bumble bees, typically nests underground in abandoned rodent burrows or other cavities (Williams, et al. 2014). Availability of nests sites for *B. occidentalis* may depend on rodent abundance. Bumble bees, including *B. occidentalis*, are generalist foragers and have been reported visiting a wide variety of flowering plants. Bumble bees require plants that bloom and provide adequate nectar and pollen throughout the colony's life cycle, which is from early February to late November for *B. occidentalis* (although the actual dates likely vary by elevation). Range wide, example food plants include Ceanothus, Centaurea, Chrysothamnus, Cirsium, Geranium, Grindellia, Lupinus, Melilotus, Monardella, Rubus, Solidago, and Trifolium (Williams, et al. 2014).

*Project Area Occurrence*: No specie specific surveys were conducted for this habitat assessment. These insects are closely tied to native plants and open ground for nesting. The dense non-native vegetation present on the site likely precludes presence of this species. Measures to retain native plants on the site will protect the bees. See Impacts and Mitigation Measures for recommendations to further enhance habitat for native bees.

# <u>California Tiger Salamander</u> (Ambystoma californiense) (CTS)

Status: In 2003, the USFWS listed the Sonoma County DPS of CTS as an endangered species (USFWS 2003), due to habitat destruction, degradation, and fragmentation, collection, invasive exotic species, and inadequate regulatory mechanisms due to development on the Santa Rosa Plain, which extends from Cotati north to Windsor (USFWS 2002). To remedy this the Santa Rosa Plain Conservation Strategy (Conservation Strategy) was created in 2005 to mitigate potential adverse effects on listed species on the Plain (USFWS 2005). The purpose of the Conservation Strategy was threefold: (1) to establish a long-term conservation program sufficient to mitigate potential adverse effects of future development on the Plain, and to conserve and contribute to the recovery of the listed species and the conservation of their sensitive habitat; (2) to accomplish the preceding in a fashion that protects stakeholders' (both public and private) land use interests, and (3) to support issuance of an authorization for incidental take of CTS and listed plants that may occur in the course of carrying out a broad range of activities on the Plain.

In 2011, Critical Habitat for CTS was finalized in Sonoma County (USFWS 2011) and a Recovery Plan finalized in 2014 (USFWS 2014). This area generally constitutes the same geographic footprint reflected by the final critical habitat designation, but extends farther to the southwest of Cotati to include parts of the Americano Creek and the Stemple Creek watersheds, where a new occurrence of Sonoma County California tiger salamander was documented in 2013 (USFWS 2014).

Based on the knowledge of the life history, biology, and ecology of the species and the requirements of the habitat to sustain the essential life-history functions of the species, the Service (USFWS 2011) determined that the primary constituent elements (PCE) for the California tiger salamander in Sonoma County are:

- (1) Standing bodies of fresh water (including natural and manmade (e.g., stock) ponds, vernal pools and other ephemeral or permanent water bodies that typically support inundation during winter/early spring and hold water for a minimum of 12 consecutive weeks in a year of average rainfall).
- (2) Upland habitats adjacent and accessible to and from breeding ponds that contain small mammal burrows or other underground refugia that California tiger salamanders depend upon for food, shelter, and protection from the elements and predation.
- (3) Accessible upland dispersal habitat between occupied locations that allow for movement between such sites.

The State listed the species Threatened throughout its range (CDFG 2010).

General Ecology and Distribution: California tiger salamanders spend most of the year underground in the burrows of California ground squirrels (Spermophilus beecheyi) and Botta's pocket gophers (Thomomys bottae), feeding on insects (Loredo, et al. 1996; Van Hattem 2004). Within Sonoma County, pocket gophers provide the majority of subterranean habitat for CTS. In general, gopher burrow systems consist of a main tunnel, generally 4 to 18 inches below the soil surface, and a variable number of lateral burrows extending from the main (UC Davis 2003). A burrow system may be linear to highly branched, may contain up to 200 yards of tunnels, and may have a hundred or more mounds. There is no correlation between the number of mounds observed above ground and the length of tunnels underground. Except during the breeding season (spring), only one gopher occupies one burrow system. In Monterey County, CTS were removed from burrows at depths between 8 inches and 3 feet (Trenham 2001). Upland terrestrial habitat for Ambystomids usually occurs within 300 meters of aquatic breeding sites, but movements have been reported as far away as 800 meters (Trenham 2001, Madison and Farrand 1998). Following heavy winter rains (normally December-March) adults emerge briefly to lay their eggs in ponds, preferring vernal pools, alkali sinks or cattle troughs that have muddy bottoms or contain some algal growth in the water for hiding in, but are devoid of fish. Although no studies have been conducted on the water quality requirements of CTS, it has been noted that turbid water is preferred (reduces predation), and water quality can prevent the transformation into the adult stage.

During the short breeding season, salamanders can be observed moving to temporary rain pools, ponds, and lakes nocturnally. Eggs are usually laid singly or may be in small clusters attached to vegetation in shallower water (Stebbins 1985). Larvae live in ponds until early or mid-summer, when they metamorphose into adults and emigrate from the pond during a summer storm (Dunn 1940, Loredo et al. 1996, Loredo and Van Vuren 1996; Holland, et al. 1990).

Project Area Occurrence: No surveys were conducted for this species as part of this assessment. A review of the occurrences within a three-mile radius required by the *Interim Guidance on Site Assessment and Field Surveys for Determining Presence or a Negative Finding of the California Tiger Salamander* (USFWS 2003), revealed 45 CTS locations are within the radius. Please refer to Table 4 for a detailed occurrence of the nearest sightings.

Table 4. Reported Sightings (CNDDB 2020) of CTS within one mile of the Hearn Veterans Village Project Site.

CTS I.D.	Location	UTM Coordinates (10 S)
345	Broadmore North Preserve, 1.4 mi NE of Ludwig Avenue and Wright Avenue, SE of Santa Rosa Air Center (1,893 feet SW)	N4250983 E521590
346	FEMA Preserve, Santa Rosa Air Center, 1.6 km NE of Ludwig Ave and Wright Ave (1,955 ft SW)	N4251344 E521583

650	Between Ludwig and Yuba Ave, 0.4 mi W of Stony Point Road (1,532 ft S)	N4250880 E521954
	, ,	

The Hearn Veterans Village project site is located within the Southwest Santa Rosa Preserve System, an area that occurs within the urban growth boundary of the City of Santa Rosa but is *not* identified as no effect (USFWS 2005). Based on Figure 12 of the Conservation Strategy, the North Point Mitigation site, which is connected to the FEMA Mitigation Site, is located at the northwest corner of the West Hearn Avenue parcel (USFWS 2005).

The proposed project site is in an area that is designated as being situated greater than 500 feet of a known occurrence but within 2,200 feet of a breeding population/habitat for CTS and will, therefore, require a 2:1 mitigation ratio that is consistent with the *Conservation Strategy*, the *Programmatic Biological Opinion* and *Reinitiation* (USFWS 2005, USFWS 2007, USFWS 2020).

The drainage ditches in the project area flow in response to rainfall events in general. No ponding was evident within the ditches of a duration to support wetland vegetation. No ponding occurred of a duration to support breeding habitat for CTS. Suitable breeding habitat for CTS are water bodies that typically support inundation during winter/spring and hold water for a minimum of 12 consecutive weeks in a year of average rainfall, which results in water remaining until May or longer. None of the drainage ditches within the proposed project area supported that type of ponding. As a result, the site is only suitable for upland habitat. See below, under Impacts and Mitigation Measures, for further details.

<u>Nesting Passerines</u> – including song sparrow, and spotted towhee among others *Status*: Protected under the Federal Migratory Bird Treaty Act and CDFW Code 3503.

General Ecology and Distribution: As early as February, passerines begin courtship and once paired, they begin nest building, often around the beginning of March. Nest structures vary in shapes, sizes and composition and can include stick nests, mud nests, matted reeds and cavity nests. For example, black phoebes may build a stick nest under the eaves of a building. Depending on environmental conditions, young birds may fledge from the nest as early as May and, if the prey base is large, the adults may lay a second clutch of eggs.

*Project Area Occurrence*: No surveys were conducted for these species as part of this habitat assessment. Several passerine (perching birds) species may nest on the site in the various habitats, including, but not limited to, spotted towhee and song sparrows in the shrubs, and oak titmouse in the trees. A nesting bird survey shall be conducted before removal of any of these habitats, and seasonal restrictions put into place for occupied habitats, to ensure no take of individuals will occur. See below for further details.

<u>Nesting Raptors</u> – red-shouldered hawk (*Buteo lineatus*), Cooper's hawk (*Accipiter cooperi*) *Status*: Protected under the Federal Migratory Bird Treaty Act and CDFW 3503.5

General Ecology and Distribution: Raptors nest in a variety of substrates including, cavities, ledges and stick nests. For example, Cooper's hawks are small bird hunters, hunting on the edges of forests in broken forest and grassland habitats where passerines forage for seeds and insects. Nests occur in heavily forested areas near a water source. Research sites on nesting Cooper's hawks rarely show the nests more than a quarter of a mile away from water, whether it is a cattle tank, stream or seep (Snyder and Snyder 1975). Trees typically used by Cooper's hawks include coast live oaks, cottonwoods, and black oaks (Call 1978), as well as second growth conifer stands or deciduous riparian areas. Most raptors build stick nests, except for American kestrels that nest in cavities. In general, the breeding season for raptors occurs in late March through June, depending on the climate, with young fledging by early August

*Project Area Occurrence*: No surveys were conducted for these species as part of this habitat assessment. A Cooper's hawk was observed on the south side of West Hearn Avenue at the time of the survey. A white-tailed kite was also observed nesting tin a valley oak tree located west of the site. However, the small size of the parcel and the lack of tall trees preclude the potential for raptors to nest on the site. No further action is required.

#### **Critical Habitat**

California tiger salamander: The proposed action is located within the California tiger salamander Critical Habitat unit SON 1 (Sonoma County) (USFWS 2011). This unit contains features that are essential for the conservation of California tiger salamander and include aquatic habitat, upland non-breeding habitat with underground refugia, and dispersal habitat connecting occupied California tiger salamander locations.

# **Recovery Plan**

The proposed action is located within the Recovery Plan for the Santa Rosa Plain (USFWS 2014) that covers the Sonoma sunshine, Burke's goldfields, Sebastopol meadowfoam and the Sonoma County Distinct Population Segment of California tiger salamander. The site is located within the Llano Crescent-Stony Point Core Area for California tiger salamander.

#### IMPACTS AND MITIGATION MEASURES

This section summarizes the potential biological impacts within the study area. The analysis of these impacts is based on a single reconnaissance-level survey of the study area, a review of existing databases and literature, and personal professional experience with biological resources of the region. Potential impacts to special status biotic resources are identified as resulting from parcel subdivision. Mitigations for biological impacts from future proposed development provided below.

# **Federal and State Listed Plant Species**

No federal or state listed species were observed during the appropriately timed, protocol level surveys for the site. The wetlands on site will be avoided and a 20-foot buffer will be established.

#### **CNPS Ranked Plant Species**

Appropriately timed spring surveys were conducted to determine if any special status plants occur in the project area. No special status plants were observed. The wetlands on site will be avoided and a 20-foot buffer will be established. Although this was a drought year for precipitation the conditions on site are considered to be the normal site conditions and it is unlikely that any CNPS ranked species occur within the project study area. The grassland habitat is marginal for these species as it is dominated by non-native grasses and forbs. The site is also maintained through mowing and is located in a highly urbanized environment that is isolated from native seed sources.

#### Waters of the U.S. and State, Including Wetlands

The wetlands and waters identified for the site will be avoided so there will be no impact.

# Federal and State Listed Wildlife Species Western Bumble bee

*Potential Impacts*: Loss of native forbs in the grasslands may impact the western bumble bee population in this portion of Santa Rosa.

Mitigation Measure: Replacement of grasslands lost to the proposed project is not feasible in the project area. Planting native shrubs and herbaceous (forb) species around the project area to support native bees will mitigate for the loss of grassland habitat. Plants known to benefit native bees include coyote brush (Baccharis pilularis), sage (Salvia spp.), lupines (Lupinus spp.), various species of Lotus and Acmispon, gumplant (Grindelia spp.), and Phacelia spp. A native wildflower mix could be seeded into areas around the construction site that would include many of these species and benefit the local flora.

#### California Tiger Salamander

*Impacts to Individuals*: The known location of breeding habitat 1,935 feet west of the site (CTS # FEMA Preserve) (CNDDB 2020) and individuals reported 1,532 feet south of the project area (CTS # 650) (CNDDB 2020) shows there is a high likelihood that individuals are within the general area on the proposed project site. Soil excavation for development may impact those individuals that are underground, within gopher burrows.

Mitigation Measure: The USFWS (2020) has established guidelines and accepted procedures for mitigating impacts to the CTS and its habitat. All of the measures to protect individual CTS are presented as part of the project's Reasonable and Prudent Measures for Avoidance and Minimization of Effects and will be adhered to prior to and during ground breaking of the 1.99 acres of development.

*Impact to CTS Habitat*: The proposed project site is in an area that is designated as being situated greater than 500 feet but within 2,200 feet of a breeding population/habitat for CTS and will therefore require a 2:1 mitigation ratio that is consistent with the *Conservation Strategy* and the *Programmatic Biological Opinion* (USFWS 2005, USFWS 2007).

A total of 1.99 acres of permanent impacts will occur from the Hearn Veterans Village project. See Table 5 for more details.

Table 5: Areas Impacted within Potential Upland Habitat for California Tiger Salamander – Hearn Veterans Village Project

Impact Areas	Square Feet	Acres	Mitigation Ratio
Impervious surfaces	43,695		2:1
Piping (utilities)	470, 405		
culverts	755 (linear feet)		
Pervious surfaces	45,149		2:1
bioswales	2,550		
landscaping			
Overall Total	88,844	1.99	3.98

*Mitigation Measure*: To prevent loss of CTS habitat within the Santa Rosa Plain, the USFWS and CDFW requires that mitigation lands be purchased for the acreage that is being developed. In the case of the proposed Hearn Veterans Village project, the required mitigation will be 3.98 acres, based on the mitigation ratios stated above. The mitigation will be purchased from a mitigation bank that is within the Critical Habitat for the species. Therefore, no net loss of CTS Critical Habitat will occur.

This species is listed Endangered by the USFWS. As a result, a Section 7 consultation will be required through the USFWS. Federal funding through the 404 permitting provides the federal nexus between agencies that allows for a Section 7 consultation.

This species is also listed by the State as Threatened. As a result, a 2081 Incidental Take permit will be required before development. The Incidental take permit will allow for authorized take if it is, 1) incidental to

an otherwise lawful activity, 2) the impacts are minimized and fully mitigated, 3) the mitigation measures are roughly proportional in extent to the impacts of taking the species, maintain the applicants objectives and are capable of successful implementation, 4) adequate funding is provided to implement the mitigation and 5) issuance of the permit will not jeopardize the continued existence of a State-listed species.

# **Direct Effects on Critical Habitat**

The Hearn Veterans Village will result in development of 1.99 acres of Critical Habitat at a 2:1 mitigation ratio. A total of 3.98 acres will be purchased at a mitigation bank located within Critical Habitat. Therefore, no net loss of CTS Critical Habitat will occur.

# **Project Direct Effect - Movement Corridor**

The density of development will not result in a barrier to movement for the species.

#### **Indirect Effects – California Tiger Salamander**

The USFWS defines indirect effects as effects that are caused by the proposed action and may occur later in time, but are reasonably certain to occur. Potential indirect effects to CTS include disturbances from a change in the human population, degradation of water quality from additional hardscape surface and increased vehicle-related mortality to individuals.

The proposed project will not result in an increase in the human population. No degradation to water quality will occur from the proposed project. The SWPPs and erosion control BMPs proposed will minimize and avoid any potential indirect effects to downstream resources from sedimentation that could result from construction activities in the action area.

#### **Passerines and Raptors**

*Impacts:* **Birds nesting** in the trees within and adjacent to the project area could be impacted if construction occurs during the nesting season (March through August).

*Mitigation*: The following mitigation measures should be followed in order to avoid or minimize impacts to passerines and raptors that may potentially nest in the trees:

- 1) Grading or removal of potentially occupied habitat should be conducted outside the nesting season, which occurs between approximately February 1 and August 31.
- 2) If grading between August 31 and February 1 is infeasible and groundbreaking must occur within the nesting season, a pre-construction nesting bird (both passerine and raptor) survey of the potentially occupied habitat shall be performed by a qualified biologist within 7 days of ground breaking. If no nesting birds are observed no further action is required and grading shall occur within one week of the survey to prevent "take" of individual birds that could begin nesting after the survey.
- 3) If active bird nests (either passerine and/or raptor) are observed during the pre-construction survey, a disturbance-free buffer zone shall be established around the occupied habitat until the young have fledged, as determined by a qualified biologist.
- 4) The radius of the required buffer zone can vary depending on the species, (i.e., 75-100 feet for passerines and 200-300 feet for raptors), with the dimensions of any required buffer zones to be determined by a qualified biologist in consultation with CDFW.
- 5) To delineate the buffer zone around the occupied habitat, orange construction fencing shall be placed at the specified radius from the nest within which no machinery or workers shall intrude.

After the fencing is in place there will be no restrictions on grading or construction activities outside the prescribed buffer zones.

#### REFERENCES

- ALSOP III, F. 2001. BIRDS OF NORTH AMERICA, WESTERN REGION. SMITHSONIAN HANDBOOKS. LONDON, NEW YORK.
- BAICICH, P. AND C. HARRISON. 1997. A GUIDE TO NESTS, EGGS AND NESTLINGS OF NORTH AMERICAN BIRDS. SECOND EDITION. NATURAL WORLD ACADEMIC PRESS. SAN DIEGO. 347 PP.
- CALIFORNIA DEPARTMENT OF FISH AND GAME (CDFG). 2007. SANTA ROSA PLAIN CONSERVATION STRATEGY MAP. REVISED FIGURE 3.
- CALIFORNIA DEPARTMENT OF FISH AND GAME (CDFG). 1988B. CALIFORNIA'S WILDLIFE AMPHIBIANS AND REPTILE. VOLUME I. CALIFORNIA DEPARTMENT OF FISH AND GAME. EDITORS, ZEINER, D.C., W.F. LAUDENSLAYER, JR., AND K.E. MAYER.
- CALIFORNIA DEPARTMENT OF FISH AND WILDLIFE (CDFW). 2020A. SPECIAL ANIMALS. NATURAL DIVERSITY DATA BASE, WILDLIFE AND HABITAT DATA ANALYSIS BRANCH. APRIL.
- CALIFORNIA DEPARTMENT OF FISH AND WILDLIFE (CDFW). 2020B. STATE AND FEDERALLY LISTED ENDANGERED AND THREATENED ANIMALS OF CALIFORNIA. NATURAL DIVERSITY DATA BASE, WILDLIFE AND HABITAT DATA ANALYSIS BRANCH. APRIL.
- CALIFORNIA DEPARTMENT OF FISH AND WILDLIFE (CDFW). 2015. CALIFORNIA STATE WILDLIFE ACTION PLAN, 2015 UPDATE: A CONSERVATION LEGACY FOR CALIFORNIANS. CHAPTER 5.1 NORTH COAST AND KLAMATH PROVINCE. EDITED BY ARMAND G. GONZALES AND JUNKO HOSHI, PHD. PREPARED WITH ASSISTANCE FROM ASCENT ENVIRONMENTAL, INC., SACRAMENTO, CA.
- CALIFORNIA NATURAL DIVERSITY DATA BASE (CNDDB). 2020. REPORTED OCCURRENCES FOR THE SANTA ROSA AND SEBASTOPOL 7.5-MINUTE TOPOGRAPHIC QUADRANGLES. WILDLIFE CONSERVATION DIVISION. SACRAMENTO, CALIFORNIA. APRIL.
- CALL, MAYO W. 1978. NEST SURVEYS. TECHNICAL NOTES-316. BUREAU OF LAND MANAGEMENT CARR, L. AND L. FAHRIG. 2001. EFFECT OF ROAD TRAFFIC ON TWO AMPHIBIAN SPECIES OF DIFFERING VAGILITY. CONSERVATION BIOLOGY VOL. 15(4): 1071-1078.
- CASE, R. AND B JASCH. 1994. POCKET GOPHERS: DAMAGE PREVENTION AND CONTROL METHODS. IN PREVENTION AND CONTROL OF WILDLIFE DAMAGE. EDS S. HYGNSTROM, R. TIMM AND G. LARSON. UNIVERSITY OF NEBRASKA COOPERATIVE EXTENSION, UNITED STATES DEPARTMENT OF AGRICULTURAL AND GREAT PLAINS AGRICULTURAL COUNCIL.
- DUNN, E. M. 1940. THE RACES OF AMBYSTOMA TIGRINUM. COPEIA 1940, No. 3, 154-162.
- GLISTA, D., T. DEVAULT AND A. DEWOODY. 2008. VERTEBRATE ROAD MORTALITY PREDOMINANTLY IMPACTS AMPHIBIANS. HERPETOLOGICAL CONSERVATION AND BIOLOGY 3(1):77-87.
- GRINNELL, J. AND A. MILLER. 1944. THE DISTRIBUTION OF THE BIRDS OF CALIFORNIA. ARTEMESIA PRESS, LEE VINING, CALIFORNIA.
- HOLLAND, D.C. 1992. A SYNOPSIS OF THE DISTRIBUTION AND CURRENT STATUS OF THE WESTERN POND TURTLE (CLEMMYS MARMORATA) IN OREGON. REPORT PREPARED FOR NON-GAME DIVISION OREGON DEPARTMENT OF FISH AND WILDLIFE.
- JANE VALERIUS ENVIRONMENTAL CONSULTING. 2009. LETTER TO U.S. ARMY CORPS OF ENGINEERS FOR A JURISDICTIONAL DETERMINATION FOR THE PROPERTY LOCATED AT 2149 WEST HEARN AVENUE, SANTA ROSA, SONOMA COUNTY, CALIFORNIA. PREPARED FOR COMMUNITY HOUSING SONOMA COUNTY. OCTOBER 27.
- LOREDO, I., D. VAN VUREN AND M. MORRISON. 1996. HABITAT USE AND MIGRATION BEHAVIOR OF THE CALIFORNIA TIGER SALAMANDER. JOURNAL OF HERPETOLOGY VOL 30 (2): 282-285.
- MADISON, D. AND L. FARRAND. 1998. HABITAT USE DURING BREEDING AND EMIGRATION IN RADIO-IMPLANTED TIGER SALAMANDERS, AMBYSTOMA TIGRINUM. COPEIA 2: 402-410.
- MAYER, K.E. AND W. F. LAUDENSLAYER, JR. EDS. 1988. A GUIDE TO WILDLIFE HABITATS OF CALIFORNIA. CALIFORNIA DEPARTMENT OF FORESTRY AND FIRE PROTECTION. SACRAMENTO. 166 PP.
- McCullough, D. 1996. Metapopulations and Wildlife Conservation. Island Press. 429pp.
- PETRANKA, J. 1998. SALAMANDERS OF THE UNITED STATES AND CANADA. SMITHSONIAN INSTITUTE PRESS, WASHINGTON.
- SAWYER, J.O., T. KEELER-WOLF AND JULIE EVENS. 2008. A MANUAL OF CALIFORNIA VEGETATION SECOND EDITION. CALIFORNIA NATIVE PLANT SOCIETY, SACRAMENTO. 471 PP.
- SHAFFER, H.B., R.N. FISHER, AND S.E. STANLEY. 1993. STATUS REPORT: THE CALIFORNIA TIGER

- SALAMANDER (*AMBYSTOMA CALIFORNIENSE*). A FINAL REPORT TO THE CALIFORNIA DEPARTMENT OF FISH AND GAME INLAND FISHERIES DIVISION. RANCHO CORDOVA, CALIFORNIA. UNDER CONTRACTS FG 9422 AND FG 1383.
- SHUFORD, W. D., AND GARDALI, T., EDITORS. 2008. CALIFORNIA BIRD SPECIES OF SPECIAL CONCERN: A RANKED ASSESSMENT OF SPECIES, SUBSPECIES, AND DISTINCT POPULATIONS OF BIRDS OF IMMEDIATE CONSERVATION CONCERN IN CALIFORNIA. STUDIES OF WESTERN BIRDS 1. WESTERN FIELD ORNITHOLOGISTS, CAMARILLO, CALIFORNIA, AND CALIFORNIA DEPARTMENT OF FISH AND GAME, SACRAMENTO.
- STEBBINS, R. C. 2003. A FIELD GUIDE TO WESTERN REPTILES AND AMPHIBIANS. HOUGHTON MIFFLIN COMPANY.
- SPENCER, W.D., P. BEIER, K. PENROD, K. WINTERS, C. PAULMAN, H. RUSTIGIAN-ROMSOS, J. STRITTHOLT, M. PARISI, AND A. PETTLER. 2010. CALIFORNIA ESSENTIAL HABITAT CONNECTIVITY PROJECT: A STRATEGY FOR CONSERVING A CONNECTED CALIFORNIA. PREPARED FOR CALIFORNIA DEPARTMENT OF TRANSPORTATION, CALIFORNIA DEPARTMENT OF FISH AND GAME, AND FEDERAL HIGHWAYS ADMINISTRATION.
- STORER, T. I. 1925. A SYNOPSIS OF THE AMPHIBIA OF CALIFORNIA. UNIVERSITY OF CALIFORNIA PUBLICATIONS IN ZOOLOGY 27:1-342.
- THOMSON, R.C., A. W. WRIGHT AND H. B. SHAFFER. 2016. CALIFORNIA AMPHIBIAN AND REPTILE SPECIES OF SPECIAL CONCERN. CALIFORNIA DEPARTMENT OF FISH AND WILDLIFE AND UNIVERSITY OF CALIFORNIA PRESS. XV + 390 PP.
- THORP, R. AND J. LEONG. 1998. SPECIALIST BEE POLLINATORS OF SHOWY VERNAL POOL FLOWERS. PAGES 169-179 IN: C.W. WITHAM, E.T. BAUDER, D. BELK, W.R. FERREN JR., AND R. ORNDUFF (EDITORS). ECOLOGY, CONSERVATION, AND MANAGEMENT OF VERNAL POOL ECOSYSTEMS PROCEEDINGS FROM A 1996 CONFERENCE. CALIFORNIA NATIVE PLANT SOCIETY, SACRAMENTO, CA.
- TRENHAM, P. 2001. TERRESTRIAL HABITAT USE BY ADULT CALIFORNIA TIGER SALAMANDERS. J. OF HERPETOLOGY VOL. 35 (2): 343-346.
- TRENHAM, P. AND B. SHAFFER. 2005. AMPHIBIAN UPLAND HABITAT USE AND ITS CONSEQUENCES FOR POPULATION VIABILITY. ECOLOGICAL APPLICATION, Vol. 15 (4):1158-1168.
- TRENHAM, P., H. B. SHAFFER, W. D. KOENIG, AND M.R. STROMBERG. 2000. LIFE HISTORY AND DEMOGRAPHIC VARIATION IN THE CALIFORNIA TIGER SALAMANDER (AMBYSTOMA CALIFORNIENSE). COPEIA (2): 365-377.
- U.S. FISH AND WILDLIFE SERVICE (USFWS). 2020. INFORMATION FOR PLANNING AND CONSERVATION (IPAC) AS OF 4/29/2020.
- U.S. FISH AND WILDLIFE SERVICE (USFWS). 2020. REINITIATION OF FORMAL CONSULTATION ON ISSUANCE OF CLEAN WATER ACT, SECTION 404 PERMITS BY THE U.S. ARMY CORPS OF ENGINEERS (CORPS) ON THE SANTA ROSA PLAIN, SONOMA COUNTY, CALIFORNIA. SACRAMENTO FISH AND WILDLIFE OFFICE. JUNE 11.
- U.S. FISH AND WILDLIFE SERVICE (USFWS). 2014. DRAFT RECOVERY PLAN FOR THE SANTA ROSA PLAIN: BLENNOSPERMA BAKERI (SONOMA SUNSHINE); LASTHENIA BURKEI (BURKE'S GOLDFIELDS); LIMNANTHES VINCULANS (SEBASTOPOL MEADOWFOAM); SONOMA COUNTY DISTINCT POPULATION SEGMENT OF THE CALIFORNIA TIGER SALAMANDER (AMBYSTOMA CALIFORNIENSE). PACIFIC SOUTHWEST REGION, SACRAMENTO, CALIFORNIA. VI + 132 PP.
- U.S. FISH AND WILDLIFE SERVICE (USFWS) 2011. REVISED DESIGNATION OF CRITICAL HABITAT FOR THE SONOMA COUNTY DISTINCT POPULATION SEGMENT OF CALIFORNIA TIGER SALAMANDER. FEDERAL REGISTER VOL 79 (169): 54346-54371. AUGUST 11.
- U.S. FISH AND WILDLIFE SERVICE (USFWS) 2010. ENDANGERED AND THREATENED WILDLIFE AND PLANTS; REVISED DESIGNATION OF CRITICAL HABITAT FOR THE CALIFORNIA RED-LEGGED FROG. FEDERAL REGISTER VOL. 75(51): 12816-12959.
- U.S. FISH AND WILDLIFE SERVICE (USFWS) 2009. PROPOSED RULE: DESIGNATION OF CRITICAL HABITAT FOR THE SONOMA COUNTY DISTINCT POPULATION SEGMENT OF CALIFORNIA TIGER SALAMANDER (AMBYSTOMA CALIFORNIENSE). FEDERAL REGISTER VOL. 74(158): 41662 41673. AUGUST 18.
- U.S. FISH AND WILDLIFE SERVICE (USFWS) 2007. PROGRAMMATIC BIOLOGICAL OPINION (PROGRAMMATIC) FOR U.S. ARMY CORPS OF ENGINEERS (CORPS) PERMITTED PROJECTS THAT MAY

- AFFECT CALIFORNIA TIGER SALAMANDER AND THREE ENDANGERED PLANT SPECIES ON THE SANTA ROSA PLAIN, CALIFORNIA (CORPS FILE NUMBER 223420N). NOVEMBER 19.
- U.S. FISH AND WILDLIFE SERVICE (USFWS) 2005. SANTA ROSA PLAIN CONSERVATION STRATEGY. FINAL. DECEMBER 2005.
- U.S. FISH AND WILDLIFE SERVICE (USFWS) 2003. INTERIM GUIDANCE ON SITE ASSESSMENT AND FIELD SURVEYS FOR DETERMINING PRESENCE OR A NEGATIVE FINDING OF THE CALIFORNIA TIGER SALAMANDER. SACRAMENTO FIELD OFFICE. OCTOBER 30.
- U.S. FISH AND WILDLIFE SERVICE (USFWS). 2002. ENDANGERED AND THREATENED WILDLIFE AND PLANTS: LISTING THE SONOMA COUNTY DISTINCT POPULATION SEGMENT OF THE CALIFORNIA TIGER SALAMANDER AS ENDANGERED. FEDERAL REGISTER VOL. 67, No. 140. July 22.
- WHITTAKER, R. 1998. ISLAND BIOGEOGRAPHY: ECOLOGY, EVOLUTION AND CONSERVATION. OXFORD UNIVERSITY PRESS. 285PP.
- WILDLIFE RESEARCH ASSOCIATES. 2009. CALIFORNIA TIGER SALAMANDER SITE ASSESSMENT, WEST HEARN AVENUE, CITY OF SANTA ROSA, CALIFORNIA. PREPARED FOR PAULA COOK, COMMUNITY HOUSING SANTA ROSA. 19 PP.
- WILLIAMS, D.F. 1986. MAMMALIAN SPECIES OF SPECIAL CONCERN IN CALIFORNIA. CALIFORNIA DEPARTMENT OF FISH AND GAME. WILDLIFE MANAGEMENT DIVISION ADMINISTRATIVE REPORT 86-1.
- WILLIAMS, P., R. THORP, L. RICHARDSON, AND S. COLLA. 2014. BUMBLE BEES OF NORTH AMERICA. PRINCETON, NJ. PRINCETON UNIVERSITY PRESS.

# **BIOLOGISTS QUALIFICATIONS**

Jane Valerius is a plant ecologist and wetlands specialist with more than 40 years of highly professional experience both in conducting field studies and in managing projects. Ms. Valerius is proficient in conducting vegetation and biotic surveys, rare plant surveys, and wetland delineations. Ms. Valerius has designed mitigation monitoring plans for wetlands, habitat restoration plans for endangered species and prepared environmental impact assessments to support development of public works projects, residential communities, landfill and mining expansion, and energy and water resource facilities.

- ⇒ Master of Science, Range Ecology, Colorado State University, Fort Collins, CO, May 1982
- ⇒ Bachelor of Arts, Environmental Biology, University of Colorado, Boulder, CO, December 1977
- ♦ Conducted ecological, botanical and wetland studies in California, Oregon, Nevada, Idaho, Colorado, Wyoming, Utah, Arizona, and North Dakota.
- ♦ Specialize in flora of the western United States; conducted special status plant surveys according to California Department of Fish and Game protocol for Marin, Sonoma, Mendocino, Napa, Solano, Contra Costa, Alameda, San Joaquin, Merced, Fresno, Butte, Eldorado, Amador, Sacramento, Yolo, San Bernardino, San Mateo, Siskiyou and other counties.
- Extensive experience with wetland delineations, permitting, mitigation plans, creation and construction of wetlands, including vernal pools.
- ♦ Work with the San Francisco, Sacramento and Los Angeles U. S. Army Corps of Engineers districts. Experience with NEPA/CEQA.
- Prepare restoration, revegetation, and reclamation plans. Prepare exotic pest plant control plans.
- ♦ Monitor environmental compliance of mining operations, transmission line, and residential development projects.
- ♦ Active in professional organizations including past Director-at-Large for the Society for Ecological Restoration (1994-1997), member of the California Native Plant Society, California Exotic Pest Plant Council and California Botanical Society.

**Trish Tatarian** is a general biologist with 28 years of experience working as project manager and technical biologist for consulting firms in the environmental consulting field. Co-founder of Wildlife Research Associates, Trish has been an independent wildlife consultant since 2001. She has built consensus with agency personnel and a variety of clients ranging from federal agencies to independent developers. Trish is a widely-experienced general ecologist, who focuses on conducting surveys for special status amphibians, birds, and mammals, conducting vegetation community and wildlife habitat characterization, and aerial photograph interpretation.

- ♦ M.Sc., Biology, Sonoma State University 2005
- ♦ B.S., Ecology, San Francisco State University 1992
- Holder of a 10(A)1(a) USFWS permit, since 1998, and a CDFW Scientific Collecting permit, since 1992, holds a permit for foothill yellow-legged frog (*Rana boylii*)
- Conducts research on the federally-listed Threatened California red-legged frog (*Rana draytonii*) and the Endangered Sonoma County population of the California tiger salamander (*Ambystoma californiense*).
- Between 2013 and 2018 taught 16 Workshops on California Red-legged Frog Biology in Santa Cruz, Livermore, Elkhorn Slough and Auburn
- Conducts presence absence surveys for California red-legged frog, California tiger salamander, foothill
  yellow-legged frog, western pond turtle, as well as construction monitoring. Has prepared numerous site
  Assessments, Biological Assessment, Mitigation and Monitoring plans and Habitat Conservation Plans
- Conducts nesting passerine and raptor surveys, bat habitat assessments and emergence surveys
- Experienced with CEQA/NEPA and has strong working relationship with various divisions of the USFWS, USFS and CDFW.

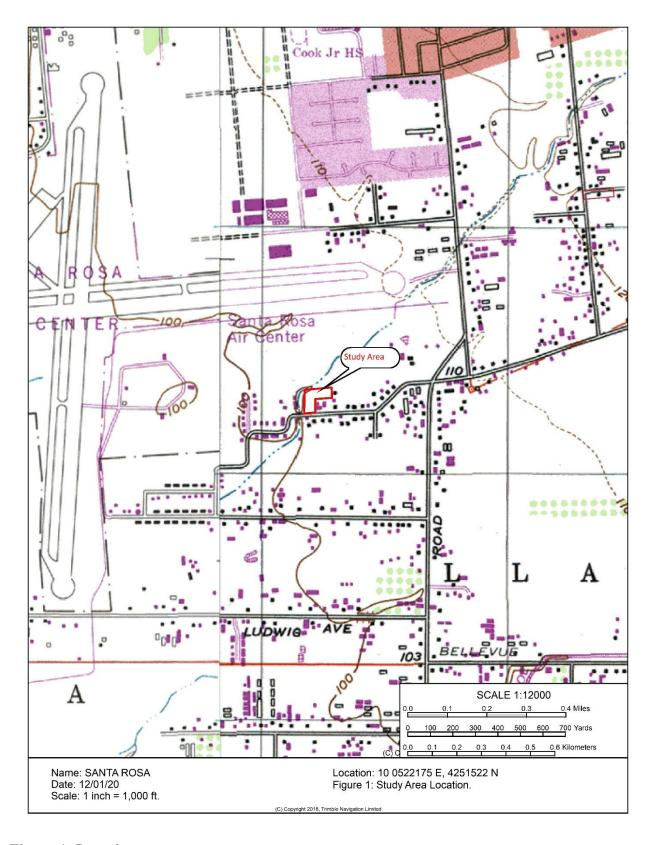


Figure 1: Location map



FIGURE 2: DESIGN DRAWINGS




Figure 3. Example of Non-native grasslands on the parcel.



Figure 4. Height of grasses in April 2020.



Figure 5. Individual oak trees.



Figure 6: Drainage ditch in southwest corner of parcel.



Figure 7: Evidence of Botta's pocket gopher on site.

Appendix A: Potentially Occurring Special Status Plant Species in the Study Area

Scientific Name Common Name	Status USFWS/ CDFW/ CNPS Rank	Habitat Affinities, Blooming Period/Life Form and Reported Localities in the Project Area	Habitat Present/Absent	Occurrence Potential
		Federally-Listed Species		
Alopecurus aequalis var. sonomensis Sonoma alopecurus	FE/-/1B	Freshwater marshes and swamps, riparian scrub. Microhabit is wet areas, marshes and riparian banks with other wetland species. May-July. Elevation: 5-365m.	А	None. No habitat on site. Not observed during 2020 spring surveys.
Astragalus claranus Clara Hunt's milk-vetch	FE/CT/1B	Openings in chaparral, cismontane woodland, valley and foothill grassland on serpentinite or volcanic, rocky or clay soils. Blooms March to May. Elevation: 75-275m.	А	None. No habitat on site. Not observed during 2020 spring surveys.
Blennosperma bakeri Sonoma sunshine	FE/CE/1B	Valley and foothill grassland (mesic), vernal pools. Blooms March to May. Elevation: 10-110m.	P	Low. Marginal habitat on site. Seasonal wetlands on site lack the typical vernal pool associates. Not observed during 2020 spring surveys.
Carex albida White sedge	FE/-/-	Freshwater marsh, meadows and seeps. Blooms May to June. Elevation: 45-60m.	А	None. No habitat on site. Not observed during 2020 spring surveys.
Chorizanthe valida Sonoma spineflower	FE/CE/1B	Coastal prairie, sandy. Blooms June to August. Elevation: 10-305m.	А	None. No habitat on site. Not observed during 2020 spring surveys.
Clarkia imbricata Vine Hill clarkia	FE/CE/1B	Chaparral, valley and foothill grassland on acidic sandy loam. Blooms June to August. Elevation 50-75m.	А	None. No habitat on site. Not observed during 2020 spring surveys.
<i>Delphinium luteum</i> Golden larkspur	FE/CR/1B	Chaparral, coastal prairie, coastal scrub/rocky. Blooms March to May. Elevation 0-100m.	А	None. No habitat on site. Not observed during 2020 spring surveys.
<i>Lasthenia burkei</i> Burke's goldfields	FE/CE/1B	Meadows and seeps (mesic), vernal pools. Blooms April to June. Elevation: 15-600m.	P	Low. Marginal habitat on site. Seasonal wetlands on site lack the typical vernal pool associates. Not observed during 2020 spring surveys.
<i>Lilium pardalinum</i> ssp. <i>pitkinense</i> Pitkin Marsh lily	FE/CE/1B	Cismontane woodland, meadows and seeps, freshwater marshes and swamps/mesic, sandy. Blooms June to July.  Elevation: 35-65m.	А	None. No habitat on site. Not observed during 2020 spring surveys.

Scientific Name Common Name	Status USFWS/ CDFW/ CNPS Rank	Habitat Affinities, Blooming Period/Life Form and Reported Localities in the Project Area	Habitat Present/Absent	Occurrence Potential
Limnanthes vinculans Sebastopol meadowfoam	FE/CE/1B	Vernally mesic meadows and seeps, valley and foothill grassland, vernal pools. Blooms April to May. Elevation: 15-305m.	P	Low. Marginal habitat on site. Seasonal wetlands on site lack the typical vernal pool associates. Not observed during 2020 spring surveys.
<i>Trifolium amoenum</i> Showy Rancheria clover	FE/-/1B	Coastal bluff scrub, valley and foothill grassland, sometimes on serpentinite. Blooms April to June. Elevation: 5-415m.	А	Low. Typical habitat not present on site. Not observed during 2020 spring surveys.
		State listed and other Species		
Amorpha californica var. napensis Napa false indigo	-/-/1B	Broadleafed upland forest (openings), chaparral, cismontane woodland. Blooms April-July. Elevation: 120-2000m.	А	None. No habitat on site. Not observed during 2020 spring surveys.
Anomobryum julaceum Slender silver moss	-/-/4	Damp rock and soil on outcrops, usually on roadcuts in broadleafed upland forest, lower montane coniferous forest, North Coast coniferous forest. Elevation: 100-1000m	P	None. Potential grassland habitat on site. Not observed during 2020 spring surveys.
Arctostaphylos densiflora Vine Hill manzanita	-/CE/1B	Chaparral on acid marine sand. Blooms February to April. Elevation: 50-120m.	А	None. No habitat on site. Not observed during 2020 spring surveys.
Arctostaphylos stanfordiana ssp. decumbens Rincon Ridge manzanita	-/-/1B	Chaparral on rhyolitic soils and cismontane woodland. Blooms February to April (sometimes May). Elevation: 75- 370m.	А	None. No habitat on site. Not observed during 2020 spring surveys.
Balsamorhiza macrolepis Big-scale balsamroot	-/-/1B	Chaparral, cismontane woodland, valley and foothill grassland/sometimes serpentinite. Blooms March to June. Elevation 90-1555m.	А	None. Typical habitat not present on site. Not observed during 2020 spring surveys.
<i>Brodiaea leptandra</i> Narrow-anthered brodiaea	-/-/1B	Broadleafed upland forest, chaparral, cismontane woodland, lower montane coniferous forest, valley and foothill grassland on volcanic soils. Blooms May to July. Elevation: 110-915m.	А	None. Typical habitat not present on site. Not observed during 2020 spring surveys.

Scientific Name Common Name	Status USFWS/ CDFW/ CNPS Rank	Habitat Affinities, Blooming Period/Life Form and Reported Localities in the Project Area	Habitat Present/Absent	Occurrence Potential
Calamagrostis bolanderi Bolander's reed-grass	-/-/4	Bogs and fens, broadleafed upland forest, closed-cone coniferous forest, coastal scrub, meadows and seeps (mesic), marshes and swamps (freshwater), North Coast coniferous forest/mesic. Blooms May to August. Elevation: 0-455m.	А	None. No habitat on site. Not observed during 2020 spring surveys.
Calamagrostis crassiglumis Thurber's reed grass	-/-/1B	Coastal scrub (mesic), marshes and swamps (freshwater). Blooms May to August. Elevation: 10-60m.	А	None. No habitat on site. Not observed during 2020 spring surveys.
Calochortus uniflorus Pink star tulip	-/-/4	Coastal prairie, coastal scrub, meadows and seeps, North Coast coniferous forest. Blooms April to June. Elevation: 10- 1070m.	А	None. No habitat on site. Not observed during 2020 spring surveys.
Campanula californica Swamp harebell	-/-/1B	Bogs and fens, closed-cone coniferous forest, coastal prairie, meadows and seeps, marshes and swamps (freshwater), North Coast coniferous forest/mesic. Blooms June to October. Elevation: 1-405m.	А	None. No habitat on site. Not observed during 2020 spring surveys.
Castilleja ambigua var. ambigua Johnny-nip	-/-/4	Coastal bluff scrub, coastal prairie, coastal scrub, marshes and swamps, valley and foothill grassland, vernal pools margins.  Blooms March to August. Elevation: 0-435m.	P	None. Potential grassland and seasonal wetland habitat on site. Not observed during 2020 spring surveys.
<i>Castilleja uliginosa</i> Pitkin Marsh paintbrush	-/CE/1B	Freshwater marshes and swamps. Blooms June to July. Elevation: 240m.	А	None. No habitat on site. Not observed during 2020 spring surveys.
Ceanothus confusus Rincon Ridge ceanothus	-/-/1B	Closed-cone coniferous forest, chaparral, cismontane woodland on volcanic or serpentinite. Blooms February to June. Elevation: 75-1065m.	А	None. No habitat on site. Not observed during 2020 spring surveys.
Ceanothus divergens Calistoga ceanothus	-/-/1B	Chaparral on serpentinite or volcanic, rocky soils. Blooms February to April. Elevation 170-950m.	А	None. No habitat on site. Not observed during 2020 spring surveys.

Scientific Name Common Name	Status USFWS/ CDFW/ CNPS Rank	Habitat Affinities, Blooming Period/Life Form and Reported Localities in the Project Area	Habitat Present/Absent	Occurrence Potential
Ceanothus foliosus var. vineatus Vine Hill ceanothus	-/-/1B	Chaparral. Blooms March to May. Elevation: 45-305m.	А	None. No habitat on site. Not observed during 2020 spring surveys.
Ceanothus gloriosus ssp. exaltatus Glory brush	-/-/4	Coastal bluff scrub, closed-cone coniferous forest, coastal dunes, coastal scrub/sandy. Blooms March to May.  Elevation: 5-520m.	А	None. No habitat on site. Not observed during 2020 spring surveys.
Ceanothus purpureus Holly-leaved ceanothus	-/-/1B	Chaparral, cismontane woodland on volcanic, rocky soils. Blooms February to June. Elevation: 120-640m.	А	None. No habitat on site. Not observed during 2020 spring surveys.
Ceanothus sonomensis Sonoma Ceanothus	-/-/1B	Chaparral on sandy, serpentinite or volcanic soils. Blooms February to April. Elevation: 215-800m.	А	None. No habitat on site. Not observed during 2020 spring surveys.
Cuscuta obtusiflora var. glandulosa Peruvian dodder	-/-/2B	Freshwater marshes and swamps. Blooms July to October. Elevation: 15-280m.	А	None. No habitat on site. Not observed during 2020 spring surveys.
Downingia pusilla Dwarf downingia	-/-/2B	Valley and foothill grassland (mesic), vernal pools. Blooms March to May. Elevation: 1-445m.	P	None. Marginal potential seasonal wetland and grassland habitat on site. Not observed during 2020 spring surveys.
Eriophorum gracile Slender cottongrass	-/-/4	Bogs and fens, meadows and seeps, upper montane coniferous forest/acidic. Blooms May to September. Elevation: 1280-2900m.	А	None. No habitat on site. Not observed during 2020 spring surveys.
Fritillaria liliacea Fragrant fritillary	-/-/1B	Cismontane woodland, coastal prairie, coastal scrub, valley and foothill grassland often on serpentinite. Blooms February to April. Elevation: 3-410m.	А	None. Typical habitat not present on site. Not observed during 2020 spring surveys.
Hemizonia congesta ssp. congesta Congested-headed hayfield tarplant	-/-/1B	Valley and foothill grassland, sometimes roadsides. Blooms April to November. Elevation: 20-560m.	P	None. Potential grassland habitat on site. Not observed during 2020 spring surveys.

Scientific Name Common Name	Status USFWS/ CDFW/ CNPS Rank	Habitat Affinities, Blooming Period/Life Form and Reported Localities in the Project Area	Habitat Present/Absent	Occurrence Potential
<i>Horkelia tenuiloba</i> Thin-lobed horkelia	-/-/1B	Broadleafed upland forest, chaparral, valley and foothill grassland/mesic openings, sandy. Blooms May to July (August). Elevation: 50-500m.	А	None. No habitat on site. No sandy soils. Not observed during 2020 spring surveys.
<i>Hosakia gracilis</i> Harlequin lotus	-/-/4	Broadleafed upland forest, coastal bluff scrub, closed-cone coniferous forest, cismontane woodland, coastal prairie, coastal scrub, meadows and seeps, marshes and swamps, North Coast coniferous forest, valley and foothill grassland/wetlands, roadside. Blooms March to July. Elevation: 0-700m.	А	None. No habitat on site. This is a coastal species and not found inland. Not observed during 2020 spring surveys.
Lasthenia californica ssp. bakeri Baker's goldfields	-/-/1B	Closed-cone coniferous forest (openings), coastal scrub, meadows and seeps, marshes and swamps. Blooms April-October. Elevation: 60-520m.	А	None. No habitat on site. Not observed during 2020 spring surveys.
Layia septentrionalis Colusa layia	-/-/1B	Chaparral, cismontane woodland, valley and foothill grassland on sandy or serpentintie soils. Blooms April to May. Elevation: 100-1095m.	А	None. No habitat on site. Not observed during 2020 spring surveys.
<i>Legenere limosa</i> Legenere	-/-/1B	Vernal pools. Blooms April to June. Elevation: 1-880m.	P	None. Marginal potential seasonal wetland habitat on site. Not observed during 2020 spring surveys.
<i>Leptosiphon jepsonii</i> Jepson's leptosiphon	-/-/1B	Chaparral, cismontane woodland, usually volcanic. Blooms March to May. Elevation: 100-500m.	А	None. No habitat on site. Not observed during 2020 spring surveys.
<i>Microseris paludosa</i> Marsh microseris	-/-/1B	Closed-cone coniferous forest, cismontane woodland, coastal scrub, valley and foothill grassland. Blooms April-June (July).  Elevation: 5-300m.	P	None. Potential grassland habitat on site. Not observed during 2020 spring surveys.
Navarretia leucocephala ssp. bakeri Baker's navarretia	-/-/1B	Cismontane woodland, lower montane coniferous forest, meadows and seeps, valley and foothill grassland, vernal pools/mesic. Blooms April to July. Elevation: 5-1740m.	P	None. Marginal potential grassland and seasonal wetland habitat on site. Not observed during 2020 spring surveys.

Scientific Name Common Name	Status USFWS/ CDFW/ CNPS Rank	Habitat Affinities, Blooming Period/Life Form and Reported Localities in the Project Area	Habitat Present/Absent	Occurrence Potential
Ranuculus lobbii Lobb's aquatic buttercup	-/-/4	Cismontane woodland, North Coast coniferous forest, valley and foothill grassland, vernal pools/mesic. Blooms February to May. Elevation: 15-470m.	P	None. Marginal potential grassland and seasonal wetland habitat on site. Not observed during 2020 spring surveys.
Rhynchospora alba White beaked-rush	-/-/2B	Bogs and fens, meadows and seeps, freshwater marshes and swamps. Blooms July to August. Elevation: 60-2040m.	А	None. No habitat on site. Not observed during 2020 spring surveys.
Rhynchospora californica California beaked-rush	-/-/1B	Bogs and fens, lower montane coniferous forest, meadows and seeps, freshwater marshes and swamps. Blooms May to July. Elevation: 45-1010m.	А	None. No habitat on site. Not observed during 2020 spring surveys.
Rhynchospora capitellata Brownish beaked-rush	-/-/2B	Lower montane coniferous forest, meadows and seeps, freshwater marshes and swamps. Blooms May to July. Elevation: 45-1010m.	А	None. No habitat on site. Not observed during 2020 spring surveys.
Rhyncospora globularis Round-headed beaked-rush	-/-/2B	Freshwater marshes and swamps. Blooms July to August. Elevation: 45-60m.	А	None. No habitat on site. Not observed during 2020 spring surveys.
Trifolium buckwestiorum Santa Cruz clover	-/-/1B	Broadleafed upland forest, cismontane woodland, coastal prairie/gravelly, margins. Blooms April to October. Elevation: 105-610m.	А	None. No habitat on site. Not observed during 2020 spring surveys.
<i>Trifolium hydrophilum</i> Saline clover	-/-/1B	Marshes and swamps, valley and foothill grassland (mesic, alkaline), vernal pools. Blooms April to June. Elevation: 0-300m.	А	None. No habitat on site – no alkaline soils. Not observed during 2020 spring surveys.
Triquetrella californica Coastal triquetrella	-/-/1B	Coastal bluff scrub, coastal scrub/soil. Elevation: 10-100m.	А	None. No habitat on site. Not observed during 2020 spring surveys.
Viburnum ellipticum Oval-leaved viburnum	-/-/2B	Chaparral, cismontane woodland, lower montane coniferous forest. Blooms May to June. Elevation: 215-1400m.	А	None. No habitat on site. Not observed during 2020 spring surveys.

Scientific Name Common Name	Status USFWS/ CDFW/ CNPS Rank	Habitat Affinities, Blooming Period/Life Form and Reported Localities in the Project Area	Habitat Present/Absent	Occurrence Potential
		Special Status Vegetation Communiti	es	
Coastal and Valley Freshwater Marsh			А	Not present
Northern Vernal Pool			P	Two small seasonal wetlands occur on site that, based on soils, meet the northern vernal pool description however vernal pool plants are lacking
Northern Hardpan Vernal Pool			А	Not present
Valley Needlegrass Grassland			А	Not present

Notes:

# U.S. FISH AND WILDLIFE SERVICE

FE = federally listed Endangered FT = federally listed Threatened

### CALIFORNIA DEPT. OF FISH AND WILDLIFE

CE = California listed Endangered

CR = California listed as Rare

CT = California listed as Threatened

### **CALIFORNIA NATIVE PLANT SOCIETY -**

Rank 1B: Plants rare and endangered in California and elsewhere

Rank 2B: Plants rare and endangered in California but more common elsewhere

Rank 4: Plant of limited distribution – a watch list.

Appendix B: Potentially Occurring Special Status Animal Species in the Project Area

Scientific Name Common Name	Status USFWS/ CDFW	Habitat Affinities and Reported Localities in the Project Area	Habitat Present/Absent	Occurrence Potential
		Federally-Listed Species		
San Bruno elfin butterfly Callophrys mossii bayensis	FE	The adult flight period is late February to mid-April, with the peak flight period occurring in March and early April. Eggs are laid in small clusters or strings on the upper or lower surface of broadleaf stonecrop (Sedum spathulifolium). Larvae hatch from the eggs within 5-7 days of being laid.	А	None: no suitable habitat present.
California freshwater shrimp Syncaris pacifica	FE/CE	Endemic to Marin, Napa and Sonoma counties in low elevation and low gradient streams with moderate to heavy riparian cover.	А	None: no suitable habitat present.
Coho salmon - Central California Coast DPS Onchorhynchus kisutch	FE/SE	Occurs from Punta Gorda, in northern California, to the San Lorenzo River, in Santa Cruz County, and includes coho salmon populations from several tributaries of San Francisco Bay (e.g., Corte Madera and Mill Valley Creek).	А	None: no suitable habitat present.
California tiger salamander Ambystoma californiense	FE/ST	Breeds in vernal pool and ponds and spends most of life terrestrially in small mammal burrows. Closest reported sighting 1,532 feet S (CNDDB 2020)	P	<b>High</b> : site provides upland habitat for the species.
California red-legged frog Rana draytonii	FT/-	Prefers semi-permanent and permanent stream pools, ponds and creeks with emergent and/or riparian vegetation. Occupies upland habitat especially during the wet winter months. Species occurs more than 3 miles E of the site (CNDDB 2020).	А	None: no suitable habitat present.
		State Listed and other Special Status Species		
Invertebrates				
Blennosperma Vernal pool andrenid bee Andrena blennospermatis	-/-	Oligolectic (specialist pollinator) on vernal pool Blennosperma and nests the uplands around vernal pools.	А	None: no suitable habitat present.

Scientific Name Common Name	Status USFWS/ CDFW	Habitat Affinities and Reported Localities in the Project Area	Habitat Present/Absent	Occurrence Potential
Obscure Bumble bee Bombus caliginosus	-/-	Food plants include Baccharis, Circium, Lupinus, Lotus, Grindelia and Phacelia	А	None: no suitable habitat present.
Western bumblebee Bombus occidentalis	-/SCE	Generalist foragers. They do not depend on any one flower type but they favor <i>Melilotus, Cirsium, Trifolium, Centaurea, Chrysothamnus, Eriogonum</i> . Historically from the Pacific coast to the Rocky Mountains; severe population decline west of the Sierra-Cascade Crest.	А	None: no suitable habitat present.
California linderiella Linderiella occidentalis	-/-	Seasonal pools in unplowed grasslands with old alluvial soils underlain by hardpan or in sandstone depressions.	А	None: no suitable habitat present.
Amphibians				
California giant salamander Dicamptodon ensatus	-/-	Known from wet coastal forests near streams and seeps. Larvae found in cold, clear streams and adults known from wet forests under rocks and logs near streams and lakes. Species occurs more than 3 miles NE of the site (CNDDB 2020)	А	None: no suitable habitat present.
foothill yellow-legged frog Rana boylii	-/SCT	Prefers permanent stream pools, and creeks with emergent and/or riparian vegetation Species occurs more than 3 miles NW of the site (CNDDB 2020).	А	None: no suitable habitat present.
Reptiles				
Western pond turtle Emys marmorata	SC/SPT	Prefers permanent, slow-moving creeks, streams, ponds, rivers, marshes and irrigation ditches with basking sites and a vegetated shoreline. Requires upland sites for egg-laying. Species occurs in Roseland Creek north of the project site (CNDDB 2020).	А	None: no suitable habitat present.
Birds				
<b>Cooper's hawk</b> Accipiter cooperi	MB/ SSC	Nests primarily in deciduous riparian forests. May also occupy dense canopied forests from gray pine-oak woodland to ponderosa pine. Forages in open woodlands.	P	Low: suitable nesting habitat present. Nesting observed adjacent to the site.

Scientific Name Common Name	Status USFWS/ CDFW	Habitat Affinities and Reported Localities in the Project Area	Habitat Present/Absent	Occurrence Potential
tricolored blackbird Agelaius tricolor	BCC/ST, SSC	Nests primarily in dense freshwater marshes with cattail or tules, but also known to nest in upland thistles. Forages in grasslands.	А	None: no suitable habitat present.
<b>golden eagle</b> Aquila chrysaetos	/ CFP	Forages in a variety of habitats including grasslands, chaparral and oak woodland supporting abundant mammals. Nests on cliffs and escarpments and tall trees.	А	None: no suitable habitat present.
<b>burrowing owl</b> Athene cunicularia hypugea	BCC/ SSC	Nests in open, dry grasslands, deserts, prairies, farmland and scrublands with abundant active and abandoned small mammal burrows. Prefers short grasses and moderate inclined hills.	А	None: no suitable habitat present.
<b>Oak titmouse</b> Baeolophus inornatus	BCC/ SSC	Breeds in cavities in oak woodlands, gleaning insects from the bark. Occurs from southern Oregon to northern Mexico along the Central Valley and xeric coastal foothills.	P	High: suitable habitat present.
<b>Wrentit</b> Chamaea fasciata	ВСС	Nests in coastal scrub and chaparral.	А	None: no suitable habitat present.
<b>Yellow rail</b> Coturnicops noveboracensis	-/SSC	Breeds in Canada. May winter in California in drier freshwater and brackish marshes, as well as dense deep grass and rice fields.	А	None: no suitable habitat present.
<b>White-tailed kite</b> Elanus leucurus	MB/SFP	Inhabits low rolling foothills and valley margins with scattered oaks and river bottom- lands or marshes adjacent to deciduous woodlands. Prefers open grasslands, meadows and marshes for foraging close to isolated, dense-topped trees for nesting and perching	oaks and river bottom- lands or marshes adjacent to deciduous woodlands. Prefers open grasslands, meadows and marshes for foraging close to isolated, dense-topped trees for nesting and	
common yellowthroat Geothylpis trichas sinuosa	BCC/SSC	Nests in fresh and salt marshes in tall grasses, tule patches and willows and forages in thick, continuous cover down to the water surface.	А	None: no suitable habitat present.
bald eagle Haliaeetus leucocephalus	BCC/CFP	Nests in tall snags near water and forages on fish. This species winters near large bodies of waters with fish.	А	None: no suitable habitat present.
Song sparrow Melospiza melodia	BCC/-	Primarily breeds in riparian habitat or wetlands, or coastal scrub along the fog belt where the lack of standing or running water is compensated by moisture from fog.	P	<b>High</b> : suitable habitat present

Scientific Name Common Name	Status USFWS/ CDFW	Habitat Affinities and Reported Localities in the Project Area	Habitat Present/Absent	Occurrence Potential
Nuttall's woodpecker Picoides nuttallii	BCC/-	Found primarily in oak woodlands and riparian woods. Cavity nester.	А	None: no suitable habitat present.
Spotted towhee Pipilo maculatus clementae	ВСС	Nests in shrubs and trees. Breeds April 15-July 20	P	High: suitable habitat present
rufous hummingbird Selasphorus rufus	BCC/-	Nests in chaparral, coniferous forest, scrub habitats and riparian habitats in Canada and winters in Mexico. Nests are placed on a downward drooping structure.	А	None: no suitable habitat present.
Allen's hummingbird Selasphorus sasin	BCC/-	Nests in wooded areas, meadows, or thickets along shaded streams, on a branch low down on stem, although placement height varies between 10 inches and 90 feet.		None: no suitable habitat present.
northern spotted owl Strix occidentalis caurina	FT, BCC/ST	Dense coniferous and hardwood forest, shaded, steep sided canyons.	А	None: no suitable habitat present.
California thrasher Toxostoma redivivum	ВСС	Nests in Lowland and coastal chaparral, and riparian woodland thickets.		None: no suitable habitat present.
Mammals				
<b>Pallid bat</b> Antrozous pallidus	-/SSC	Day roosts in crevices and cavities in rock outcrops, mines, caves, buildings, bridges, properly-designed bat houses, as well as hollows and cavities in a wide variety of tree species. May roost alone, in small groups (2 to 20 bats), or in 100s in maternity roosts, with males and non-reproductive subadults in other, smaller roosts.	А	None: no suitable habitat present.
Hoary bat Lasiurus cinereus	-/-, WBWG:M	Roosts singly except when females are with young (from 2 to 4 are born) in dense foliage of medium to large coniferous and deciduous trees.		None: no suitable habitat present.
American badger Taxidea taxus	-/SSC	Inhabits open grasslands, savannas and mountain meadows near timberline. Requires abundant burrowing mammals, their principal food source, and loose, friable soils.	А	None: no suitable habitat present.

# U.S. FISH AND WILDLIFE SERVICE (USFWS)

FE = federally listed Endangered

FT = federally listed Threatened

FC = federal candidate for listing

BCC = Bird of Conservation Concern

MBTA = Migratory Bird Treaty Act.

# CALIFORNIA DEPT. OF FISH AND WILDLIFE (CDFW)

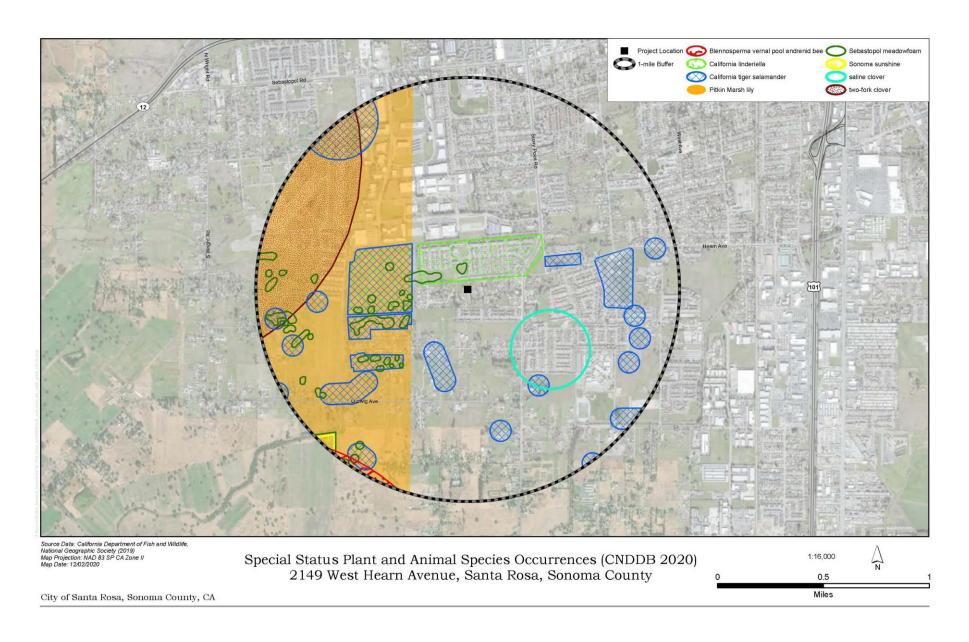
SE = California listed Endangered

ST = California listed as Threatened

SSC = California Species Special Concern

### **WESTERN BAT WORK GROUP (WBWG)- PRIORITY**

California includes multiple regions where a species may have different WBWG Priority ranks, therefore the CNNDB includes categories for Medium-High, and Low-Medium Priority.



Appendix C: CNDDB Map of Reported Locations of Plants and Wildlife

Appendix D: Plant species observed on March 17, April 8 and April 27, 2020.

Scientific Name	Common Name
Avena barbata	Wild oats
Avena fatua	Oats*
Baccharis pilularis	Coyote brush
Brassica nigra	Black mustard*
Brassica rapa	Field mustard*
Bromus catharticus	Brome*
Bromus diandrus	Ripgut brome*
Bromus hordaeceus	Soft chess*
Convolvulus arvensis	Bindweed*
Cottoneaster sp.	Cotoneaster*
Cyperus eragrostis	Tall flat sedge
Daucus carota	Queen Anne's lace*
Dipsacus fullonum	Teasel*
Elymus triticoides	Creeping wildrye
Erodium spp.	Filarees*
Eschscholzia californica	California poppy
Festuca arundinacea	Tall fescue*
Festuca perennis	Ryegrass*
Foeniculum vulgare	Fennel*
Gallium aparine	Bedstraw
Geranium dissectum	Cut-leaf geranium*
Glyceria x iccudebtakus	Western manna grass*
Helminthotheca echioides	Bristly ox-tongue*
Heteromeles arbutifolia	Toyon
Hordeum brachyantherum	Meadow barley
Hordeum marninum ssp. gussoneanum	Mediterranean barley*
Hordeum murinum ssp. leporinum	Hare barley*
Juglans hindsii	Northern California black walnut
Lactuca serriola	Prickly lettuce*
Lupinus bicolor	Dwarf lupine
Lupinus nanus	Sky lupine
Magnolia sp.	Magnolia*
Malva parviflora	Mallow*
Marrubium vulgare	White horehound*
Medicago polymorpha	Bur clover*
Phalaris aquatica	Harding grass*
Phyla nodiflora	Common lippia

Scientific Name	Common Name
Plantago lanceolata	English plantain*
Polygonum aviculare	Knotweed*
Populus alba	White poplar*
Prunus spp.	Fruit trees*
Quercus agrifolia	Coast live oak
Quercus lobata	Valley oak
Raphanus sativus	Wild radish*
Rubus armeniacus	Himalayan blackberry*
Rumex crispus	Curly dock*
Rumex pulcher	Fiddle dock*
Salix lasiolepis	Arroyo willow
Senecio vulgaris	Common groundsel*
Sonchus asper	Sowthistle*
Taraxacum officinale	Dandelion*
Toxicodendron diversilobum	Poison oak
Tragopogon porrifolius	Salsify*
Unknown palm	Palm*
Vicia sativa	Spring vetch*
Vicia villosa	Hairy vetch*

Species with an \* are non-native.

Appendix E: Wildlife Species observed on April 27, 2020.

Scientific Name	Common Name
Accipiter cooperi	Cooper's hawk
Aphelocoma californica	Western Scrub-Jay
Calypte anna	Anna's Hummingbird
Corvus brachyrhynchos	American Crow
Pipilo crissalis	California towhee
Psaltriparus minimus	Bushtit
Thomomys bottae	Botta's pocket gopher