Attachment 7 Phase I Environmental Site Assessment Report





5261 West Imperial Highway Los Angeles, California 90045 Telephone: 310-854-6300

Toll-free: 888-705-6300 Fax: 310-854-0199

Phase I Environmental Site Assessment Report

EFI Global Project No.: 045.01384

600 West Foothill Boulevard La Cañada Flintridge, California 91011

Date of Issuance: August 27, 2019

Prepared For:

600 Foothill Venture, LP

608 Durwood Drive La Cañada Flintridge, California 91011



TABLE OF CONTENTS

EXECU	ITIVE SUMMARY	4
1.0 IN	TRODUCTION	8
1.1	Significant Assumptions	9
1.2	2 Limitations and Exceptions	9
1.3	Reliance	10
1.4	User Responsibilities	10
2.0 SIT	E DESCRIPTION	11
2.1	Current and Historical Addresses	11
2.2	2 Legal Description	11
2.3	B Physical Setting	11
3.0 SIT	E RECONNAISSANCE/INTERVIEWS	12
3.1	Site Reconnaissance	12
	3.1.1 Exterior Observations	12
	3.1.2 Interior Observations	12
	3.1.3 Reconnaissance Limitations	13
3.2	2 Adjoining and Immediately Surrounding Properties	13
3.3	Surrounding Area Observations	13
	3.3.1 Surrounding Property Uses	14
	3.3.2 Surrounding Geography	14
3.4	Interviews	14
	3.4.1 Property Owner	14
	3.4.2 Key Site Manager	14
	3.4.3 Property Occupants	14
	3.4.4 Past Owners, Operators and Occupants	14
	3.4.5 Prospective Purchaser	14
	3.4.6 Neighboring Property Owners/Tenants	14
3.5	User Provided Information	15
	3.5.1 Lien Search	15
	3.5.2 Specialized Knowledge	15
	3.5.3 Commonly Known or Reasonably Ascertainable Information	15
	3.5.4 Property Valuation	15
	3.5.5 Purpose of Performing Phase I ESA	16



	3.6 User Provided Documents	16
4.0	HISTORICAL LAND USE	17
	4.1 Aerial Photography Review	17
	4.2 Building Department Records Review	18
	4.3 City Directory Review	19
	4.4 Sanborn Map Review	19
	4.5 Historical Summary	19
	4.5.1 Subject Property	20
	4.6 Historical Data Gaps	20
5.0	REGULATORY DATABASE REPORT	21
	5.1 Subject Property	21
	5.2 Adjoining and Immediately Surrounding Properties	22
	5.3 Surrounding Area	25
	5.4 Orphan Sites	25
6.0	AGENCY FILE REVIEWS	26
	6.1 State Agencies	26
	6.2 City/County Agencies	26
	6.3 Agency File Review Limitations	27
7.0	NON-SCOPE ENVIRONMENTAL RISKS	28
	7.1 Asbestos Containing Building Materials	28
	7.2 Lead-Based Paint	28
	7.3 Radon	29
	7.4 Wetlands	29
	7.5 Mold	30
	7.6 Methane Gas	30
8.0	FINDINGS	32
	8.1 CONCLUSIONS	32
	8.2 RECOMMENDATIONS	32
9.0	SIGNATURES	33
10	O REFERENCES	34



TABLE OF APPENDICES

APPENDIX I: ILLUSTRATIONS

APPENDIX II: PHOTOS

APPENDIX III: RADIUS MAP REPORT

APPENDIX IV: SUPPORTING DOCUMENTATION



EXECUTIVE SUMMARY

EFI Global, Inc. has performed a Phase I Environmental Site Assessment (Phase I) for 600 Foothill Venture, LP (Client) for a commercial property located at 600 West Foothill Boulevard, in Los Angeles County, and the City of La Cañada Flintridge, California, Assessor's Parcel Number (APN): 5814-028-009. The research conducted for this study and the report prepared are in conformance with the United States Environmental Protection Agency (USEPA) All Appropriate Inquiry (AAI) standard and the American Society for Testing and Materials (ASTM) E 1527-13 scope of work.

SITE DESCRIPTION

According to our research and information provided by the Client, the following addresses have been found to be associated with the subject property: 600 and 610 West Foothill Boulevard, La Cañada Flintridge, California. The subject property is located on the southwest corner of Foothill Boulevard and Woodleigh Lane, in the City of La Cañada Flintridge. The subject property is approximately 1.28 acres in size and is developed with two one-story commercial structures, which are approximately 37,182 square feet in total size. The eastern building is occupied by First Church of Christ, Scientist (600 West Foothill Boulevard) and the western building is occupied by Christian Science Reading Room (610 West Foothill Boulevard). The remaining portions of the property consist of an asphalt paved parking area on southern portion, concrete and stone paved walkways along the northern portion, and landscaping. The surrounding area is used for commercial and residential purposes. Groundwater is estimated to be approximately 45 to 50 feet below ground surface in the area of the site and is assumed to flow towards the east.

 No significant hazardous material storage or recognized environmental conditions were observed at the site. Those interviewed, as persons familiar with the site were not aware of any negative environmental conditions associated with the property.

HISTORICAL LAND USE

According to EFI Global, Inc.'s interpretation of the historical research data, the subject property was undeveloped land since sometime prior to 1928 through at least 1938. In 1949, the subject property was developed one of the two existing commercial structures on the northeast portion of the site. In 1959, the second existing commercial structure was constructed on the northwest corner. The remaining portions of the subject property have been utilized for parking purposes. The subject property has solely been utilized for religious and education purposes since 1949 through the present. The configuration of the subject property has remained the same through the present.

• Based on our review of the historical data, no significant data gaps were encountered during our research.

ENVIRONMENTAL DATA SEARCH

• The subject property is not listed on any of the regulatory databases researched.



- In our opinion, none of the other sites listed on the regulatory database report pose a significant threat to the subject property as there is no indication of a release at the respective sites, a release has occurred but groundwater has not been impacted, a release has occurred but the case is closed, or the sites are located cross or down gradient of the subject property and in excess of 1/10 mile from the subject property.
- The Los Angeles Regional Water Quality Control Board (LARWQCB), Department of Toxic Substances Control (DTSC), South Coast Air Quality Management District (SCAQMD), Los Angeles County Fire Department Health and Hazardous Materials Division (LACFD HHMD), Los Angeles County Department of Public Works (LACDPW), and the Los Angeles County Sanitation District (LACSD) were contacted regarding permits, site investigation files, air emissions, hazardous materials, underground storage tank, and industrial waste discharge records for the subject property. Additionally, the State Water Resources Control Board (SWRCB) GeoTracker, DTSC Hazardous Waste Tracking System (HWTS) and EnviroStor, SCAQMD Facility Information Detail (FIND), and the LACFD HHMD Active Certified Unified Program Agency (CUPA) Program Records, Inactive CUPA Program Records, Site Mitigation Unit (SMU) Case Records, and California Accidental Release Program (CalARP) online databases were reviewed for information pertaining to the subject property.
 - According to the responses to our requests from the SCAQMD, LACFD HHMD, LACDPW, and LACSD, there are no files for the subject property. Furthermore, the subject property was not listed on the GeoTracker, EnviroStor, FIND, or any of the LACFD HHMD online databases.
 - According to a response to our request from the LARWQCB, there are no files for 600 West Foothill Boulevard.
 - According to the HWTS online database, First Church of Christ Scientist at 600 Foothill Boulevard was issued the USEPA identification number CAC000564880 in February 1991. The hazardous waste manifest reviewed indicated that no reportable quantities of waste were generated by this business in 1994. The USEPA identification number was deactivated in October 2000. Based on the lack of hazardous waste generated, the operations conducted onsite are not expected to represent a significant environmental concern for the subject property.
 - At the time this report was issued, no response has been received from DTSC. Furthermore, the LARWQCB has not responded regarding 610 West Foothill Boulevard. Should relevant information be obtained from this agency subsequent to issuing this report, EFI Global will prepare and issue an addendum to the Client.
- The Division of Oil, Gas, and Geothermal Resources (DOGGR) Online Mapping System was reviewed for information pertaining to oil and gas exploration on or nearby the subject property. No oil wells were identified within 500 feet of the subject property.
- The User did not provide EFI Global any information either verbally or in writing (i.e. Title Report) regarding environmental cleanup liens or activity and use limitations encumbering the subject property. An environmental lien search was not requested by the User; however, based on our review of the DTSC EnviroStor Database, no environmental liens enforced by the DTSC were identified.



ADDITIONAL ISSUES

- Based on the age of the onsite structures, there is a potential for asbestos-containing building materials at the subject property; however, no testing was completed as part of this report. Suspect asbestos-containing materials (ACMs) were observed in the form of plaster partitions, some drywall, carpeting, twelve-inch linoleum floor tiles, and plaster ceiling and associated mastics. All building materials appeared in good condition at the time of site reconnaissance. Individual suspect materials would need to be tested as part of an asbestos survey prior to any renovation or demolition in order to confirm the presence or non-presence of asbestos.
- Based on the age of the onsite structures, there is a potential for lead-based paint at the site. All painted surfaces appeared in good condition at the time of site reconnaissance.
- The potential for radon at the subject property is considered to be low.
- EFI Global, Inc. did not observe visible or olfactory indications of the presence of mold, nor did EFI Global, Inc. observe obvious indications of significant water damage. No sampling was conducted as part of this assessment.
- The Los Angeles County Department of Public Works, Solid Waste Information System was reviewed to determine if the property is within 1,000 feet of a landfill or 300 feet of an oil well. According to the information reviewed, the subject property is not located within 1,000 feet of a landfill or 300 feet of an oil well. Therefore, the presence of methane beneath the property is considered low.

CONCLUSIONS

EFI Global, Inc. has performed a Phase I Environmental Site Assessment in conformance with the scope and limitations of ASTM Practice 1527-13, at 600 West Foothill Boulevard, La Cañada Flintridge, California, the subject property. Any exceptions to or deletions from this practice are described in the individual sections of this report. This assessment has revealed no evidence of recognized environmental conditions or *de minimis* conditions in connection with the subject property.

RECOGNIZED ENVIRONMENTAL CONDITIONS (REC)

In our opinion, no RECs were identified during the course of this assessment.

HISTORICAL RECOGNIZED ENVIRONMENTAL CONDITIONS (HREC)

In our opinion, no HRECs were identified during the course of this assessment.

CONTROLLED RECOGNIZED ENVIRONMENTAL CONDITIONS (CREC)

In our opinion, no CRECs were identified during the course of this assessment.

DE MINIMIS CONDITIONS

In our opinion, no *de minimis* conditions were identified during the course of this assessment.



RECOMMENDATIONS

Based on the foregoing, no additional investigation is recommended at this time.



1.0 INTRODUCTION

EFI Global, Inc. has performed a Phase I Environmental Site Assessment (Phase I) for the property located at 600 West Foothill Boulevard, in Los Angeles County, and the City of La Cañada Flintridge, California (Subject Property). This report has been prepared for the sole use of 600 Foothill Venture, LP (Client).

The research conducted for this study and the report prepared are in general conformance with the EPA "All Appropriate Inquiries" standard and the ASTM 1527-13 "Standard Practices for Environmental Site Assessments: Phase I Environmental Site Assessment Process". The primary purpose for performing a Phase I ESA is to "...permit a user to satisfy one of the requirements to qualify for the innocent landowner, contiguous property owner, or bona fide prospective purchaser limitations (commonly known as landowner liability protections) on Comprehensive Environmental Response Compensation and Liability Act (CERCLA) liability." (ASTM, 2013) An environmental site assessment meeting or exceeding this practice and completed less than 180 days prior to the date of acquisition is presumed to be valid under this standard. In order to maintain landowner liability protections, the User also has a "continuing obligation to not interfere with activity and use limitations associated with the property," must take "reasonable steps to prevent releases" and must "comply with legal release reporting obligations." (ASTM, 2013) Further, it is the goal of this study to identify business risks related to the property associated with environmental conditions. This investigation is not an environmental compliance audit and is not designed to determine if the operations of an existing facility are in compliance with applicable environmental laws and regulations.

The goal of this process is to identify any (1) recognized environmental conditions (RECs), (2) historic recognized environmental conditions (HRECs), (3) controlled recognized environmental conditions (CRECs), and/or (4) *de minimis* conditions associated with the subject property.

- A recognized environmental condition is defined as "...the presence or likely presence of any hazardous substances or petroleum products in, on, or at a property: (1) due to any release to the environment; (2) under conditions indicative of a release to the environment; or (3) under conditions that pose a material threat of a future release to the environment." This definition does not include de minimis conditions defined as "a condition that generally does not present a threat to human health or the environment and that generally would not be the subject of an enforcement action if brought to the attention of appropriate governmental agencies" (ASTM, 2013).
- A historical recognized environmental condition is defined as "a past release of any hazardous substances or petroleum products that has occurred in connection with the property and has been addressed to the satisfaction of the applicable regulatory authority or meeting unrestricted use criteria established by a regulatory authority, without subjecting the property to any required controls (for example, property use restrictions, activity and use limitations, institutional controls, or engineering controls)." (ASTM, 2013). The HREC designation requires the comparison of residual contamination concentrations, if any, to current regulatory standards.
- A controlled recognized environmental condition is defined as "a recognized environmental condition resulting from a past release of hazardous substances or petroleum products that has been addressed to the satisfaction of the applicable regulatory authority (for example, as evidenced by the issuance of a no further action letter or



equivalent, or meeting risk-based criteria established by regulatory authority), with hazardous substances or petroleum products allowed to remain in place subject to the implementation of required controls (for example, property use restrictions, activity and use limitations, institutional controls, or engineering controls)" (ASTM, 2013).

A *de minimis condition* is defined as "a condition that generally does not present a threat
to human health or the environment and that generally would not be the subject of an
enforcement action if brought to the attention of appropriate governmental agencies.
Conditions determined to be *de minimis* conditions are not recognized environmental
conditions nor controlled recognized environmental conditions" (ASTM, 2013).

In order to identify environmental conditions at the site, the Phase I ESA includes a site inspection, interviews with parties familiar with the property, historical research into the past uses of the property, and an environmental records search with regard to the subject property, adjoining and immediately surrounding properties, and the surrounding area. In addition, EFI Global, Inc. provides an opinion regarding the potential for asbestos containing materials, lead-based paints, mold, radon, oil and gas exploration, and methane as they relate to the subject property. Reviewing those documents that are publicly available, reasonably ascertainable, and practically reviewable controls the completeness of this assessment. The inability to review documents which do not exist or are not publicly available, reasonably ascertainable, or practically reviewable may result in a data gap.

1.1 Significant Assumptions

While this report provides an overview of potential environmental concerns, both past and present, the environmental assessment is limited by the availability of information at the time of the assessment. It is possible that unreported disposal of waste or illegal activities impairing the environmental status of the property may have occurred which could not be identified. The conclusions and recommendations regarding environmental conditions that are presented in this report are based on a scope of work authorized by the Client. Note, however, that virtually no scope of work, no matter how exhaustive, can identify all contaminants or all conditions above and below ground.

1.2 Limitations and Exceptions

This report has been prepared in accordance with generally accepted environmental methodologies referred to in ASTM 1527-2013, and contains all of the limitations inherent in these methodologies. No other warranties, expressed or implied, are made as to the professional services provided under the terms of our contract and included in this report. The conclusions of this report are based in part, on the information provided by others. The possibility remains that unexpected environmental conditions may be encountered at the site in locations not specifically investigated. The services performed and outlined in this report were based, in part, upon visual observations of the site and attendant structures. Our opinion cannot be extended to portions of the site that were unavailable for direct observation, reasonably beyond the control of EFI Global, Inc. The objective of this report was to assess environmental conditions at the site, within the context of our contract and existing environmental regulations within the applicable jurisdiction. Evaluating compliance of past or future owners with applicable local, provincial, and federal government laws and regulations was not included in our contract for services. Our observations relating to the condition of environmental media at the site are described in this report. It should be noted that compounds or materials other than those described could be present in the site environment.



1.3 Reliance

This report has been prepared for the sole use of 600 Foothill Venture, LP. The contents should not be relied upon by any other parties without the express written consent of 600 Foothill Venture, LP and EFI Global, Inc.

1.4 User Responsibilities

The United States Environmental Protection Agency (USEPA) All Appropriate Inquiry (AAI) and ASTM E 1527-13 Phase I Standards require that the User conduct independent research and consider certain information before purchasing a property:

- Obtain a recent (less than 180 days old) title report prepared for the subject property. The report should be reviewed to obtain information regarding environmental clean-up liens or activity and use limitations (AULs) with regard to the subject property. If environmental cleanup liens or AULs encumbering the subject property or in connection with the subject property are identified, the User should provide that information to the Environmental Professional (EFI Global, Inc.). If the User has actual knowledge of environmental cleanup liens or AULs encumbering the subject property or in connection with the subject property, the User should provide that information to the Environmental Professional (EFI Global, Inc.).
- The User should provide the Environmental Professional (EFI Global, Inc.) with any specialized knowledge the User has with regard to recognized environmental conditions in connection with the property.
- If the User is aware of any commonly known information in the community about the subject property with respect to recognized environmental conditions, the User should provide the information to the Environmental Professional (EFI Global, Inc.).
- If this Phase I ESA was prepared as due diligence for a property transaction, it is the
 responsibility of the User to consider the relationship of the purchase price to the fair
 market value of the property. If the purchase price is significantly lower than the fair market
 value, the User should identify the alternate reason for the low purchase price if the lower
 purchase price is not related to the property being affected by hazardous substances or
 petroleum products.



2.0 SITE DESCRIPTION

EFI Global, Inc. has performed a Phase I for a commercial property located at 600 West Foothill Boulevard, in Los Angeles County, and the City of La Cañada Flintridge, California. The subject property is located on the southwest corner of Foothill Boulevard and Woodleigh Lane, in the City of La Cañada Flintridge. The subject property is approximately 1.28 acres in size and is developed with two one-story commercial structures, which are approximately 37,182 square feet in total size. The eastern building is occupied by First Church of Christ, Scientist (600 West Foothill Boulevard) and the western building is occupied by Christian Science Reading Room (610 West Foothill Boulevard). The remaining portions of the property consist of an asphalt paved parking area on southern portion, concrete and stone paved walkways along the northern portion, and landscaping. The surrounding area is used for commercial and residential purposes.

Natural gas and electrical services are provided to the subject property by Southern California Gas Company and Southern California Edison, respectively. Potable water is provided by the Valley Water Company. Sewer services are provided by the Los Angeles County Sanitation District.

2.1 Current and Historical Addresses

According to our research and information provided by the Client, the following addresses have been found to be associated with the subject property: 600 and 610 West Foothill Boulevard, La Cañada Flintridge, California.

2.2 Legal Description

According to the Los Angeles County Assessor's Office, the subject property is located in the City of La Cañada Flintridge, and is described by the Assessor's Parcel Number: 5814-028-009.

2.3 Physical Setting

The elevation of the subject property is approximately 1,215 feet above sea level (United States Geological Survey Pasadena, California 7.5 minute topographic quadrangle). Based on our review of the GeoCheck Section of the Environmental Data Resources, Inc. (EDR) Radius report, the subject property is not situated within a 100-year Federal Environmental Management Agency (FEMA) Flood Zone. No wetlands were identified at the property or adjoining/immediately surrounding properties. Based on our review of groundwater data presented in the State Water Resources Control Board (SWRCB) GeoTracker website, groundwater was detected at a leaking underground storage tank site (623 Foothill Boulevard) approximately 115 feet north of the subject property at approximately 45 to 50 feet below ground surface. However, perched and semi-perched aquifers may be present beneath the site. Based on regional groundwater data, regional groundwater flow direction is estimated to be towards the east; however, local groundwater flow direction may vary.



3.0 SITE RECONNAISSANCE/INTERVIEWS

3.1 Site Reconnaissance

On August 21, 2019, Ms. Susana Corletto of EFI Global, Inc. conducted a site reconnaissance of the subject property. The site inspection was conducted to attempt to identify current site use(s), current hazardous materials storage, and evidence of past site uses and hazardous material storage and to identify evidence of other recognized environmental conditions. The following table summarizes our Site Reconnaissance observations:

Yes	No	Observed Feature(s)	
✓		Hazardous Substances and Petroleum Products Containers	
	~	Inderground and/or Aboveground Storage Tanks	
✓		Drains/Sumps/Clarifiers/Sewer Interceptors/Septic Systems	
	✓	Stained or Corroded Surfaces/Stained Soil or Stressed Vegetation	
	~	Pits/Ponds/Lagoons/Wetlands	
	~	Electrical Equipment with the Potential to contain Fluids	
✓		Production or Monitoring Wells	
	*	Evidence of Solid Waste Disposal/Dumping/Fill Areas	

3.1.1 Exterior Observations

The exterior portions of the site consist property consist of an asphalt paved parking area on southern portion, concrete and stone paved walkways along the northern portion, and landscaping. The asphalt and concrete pavement appeared to be in good condition. Minor cracking, patching, and former boring locations were observed in the asphalt parking lot. According to Mr. Graham Bothwell, a member of the owning entity, the boring locations are associated with a geophysical survey completed approximately 2 to 3 years ago. A trash dumpster containing non-hazardous debris was also observed in the parking lot. Stormwater drains for drainage of the property were observed between the structures and in the low areas of the parking lot. Based on their use for stormwater runoff and lack of hazardous materials observed at the subject property exterior, these drains are not of a significant environmental concern for the subject property. No pole or pad-mounted transformers or polychlorinated biphenyl (PCB) containing equipment were observed on-site.

A groundwater monitoring well was observed within the sidewalk to the north of the west adjoining property. The monitoring well (MW-5) was installed to assess the extent of the release from the north adjacent Chevron-branded gasoline station. For further discussion, refer to Section 5.2.

No recognized environmental conditions were observed in the exterior portions of the subject property.

3.1.2 Interior Observations

The subject property contains two one-story commercial structures. The eastern building is occupied by First Church of Christ, Scientist (600 West Foothill Boulevard) and the western building is occupied by Christian Science Reading Room (610 West Foothill Boulevard). The



structures are of wood frame construction, with concrete foundation, and pitched roofs with composite shingles. Building materials observed included wood and plaster partitions, some drywall, carpeting, twelve-inch linoleum floor tiles, and plaster ceiling.

The eastern structure is utilized for church services and primarily consisted of the auditorium meeting space with a few offices, restrooms, and a lobby observed on the north side and waiting rooms for service participants on the south side, behind the podium. A basement level room was observed at the southeast corner, which according to Mr. Bothwell, was utilized as a Sunday school at one time. The room was observed to be stripped of all improvements, with only wood framing and restrooms. A furnace room was also observed adjacent to the former Sunday school room. No staining or leaking was observed in the vicinity of the equipment. Limited quantities of paint containers (under 5-gallon capacity each) were observed in this room for maintenance. Based on the small quantity of materials, the observed paint is not a significant environmental concern for the subject property.

The western structure is utilized for Sunday school and as a reading room. This structure was divided into multiple rooms, with one large space observed centrally with cubicle spaces at the east perimeter. Two divided rooms were observed on the south along with restrooms. On the north side of the building was a reading room, a study room, and a retail sales area.

No significant hazardous material storage or recognized environmental conditions were observed in the interior portions of the subject property.

3.1.3 Reconnaissance Limitations

No significant limitations were encountered during our reconnaissance of the subject property.

3.2 Adjoining and Immediately Surrounding Properties

The adjoining and immediately surrounding properties (within 100-feet of the subject property boundary) were visually and physically observed from public right-of ways and the subject property in an attempt to identify recognized environmental conditions. Our observations are summarized in the following table:

Location	Address(es)	Uses/Observations
North	607 Foothill Boulevard	United States Postal Service
	623 Foothill Boulevard	Chevron gasoline station
South	No address	Parking lot for La Cañada Presbyterian Church
East	550 Foothill Boulevard	Arco gasoline station
West	626 Foothill Boulevard	La Cañada Presbyterian Church

• The adjoining/immediately surrounding properties to the north and east were listed on the regulatory database report and are further discussed in Section 5.2 below.

3.3 Surrounding Area Observations



3.3.1 Surrounding Property Uses

The surrounding area is mostly developed with commercial and residential structures. A Chevron-branded gasoline station was observed north of the subject property, across Foothill Boulevard and an Arco-branded gasoline station was observed to the east of the subject property, across Woodleigh Lane. For further discussion, refer to Section 5.2.

3.3.2 Surrounding Geography

The surrounding area is mostly flat with a slight topographic slope to the south-southeast. The subject property is located approximately 3,800 feet northeast of the base of the San Rafael Hills. No lakes, ponds, rivers or streams were observed in the surrounding area.

3.4 Interviews

3.4.1 Property Owner

Mr. Graham Bothwell, a member of the owning entity, provided access and was interviewed during the course of the site reconnaissance conducted on August 21, 2019. Mr. Bothwell also completed the environmental questionnaire on August 20, 2019 and noted that a septic system was utilized onsite prior to 2001. In 2001, the septic tanks for each building were filled and covered and the buildings were connected to the city sewer system. Mr. Bothwell was unaware of any environmental conditions associated with the property. Based on the historic and current use of the subject property for religious and educational purposes, the former septic system is not expected to represent a significant environmental concern for the subject property.

3.4.2 Key Site Manager

The owner of the property is the key site manager and was interviewed as the owner.

3.4.3 Property Occupants

No occupants were available for interview during the completion of this report.

3.4.4 Past Owners, Operators and Occupants

Past owners, operators and occupants were not able to be identified for an interview for this report.

3.4.5 Prospective Purchaser

Mr. Garret Weyand, the Prospective Purchaser, completed a potential purchaser questionnaire for the purpose of this report, dated August 20, 2019. Mr. Weyand was unaware of any recognized environmental conditions such as underground storage tanks or any generated hazardous materials associated with the property.

3.4.6 Neighboring Property Owners/Tenants

Per ASTM, an attempt to interview neighboring property owners/tenants should be conducted when the subject property is vacant and unsecured land.

As the subject property is currently developed and utilized for religious and education purposes, no neighboring property owners/tenants were interviewed during this assessment.



3.5 User Provided Information

The United States Environmental Protection Agency (USEPA) All Appropriate Inquiry (AAI) and ASTM 1527-13 Phase I Standards require that the Report User conduct independent research and consider certain information before purchasing a property. EFI Global, Inc. recommends that the User documents completion of the following items:

3.5.1 Lien Search

The User is required to obtain a recent (less than 180 days old) title report prepared for the subject property. The report should be reviewed to obtain information regarding environmental clean-up liens or activity and use limitations with regard to the subject property. If environmental cleanup liens or activity and use limitations encumbering the subject property or in connection with the subject property are identified, the User should provide that information to the Environmental Professional (EFI Global, Inc.). If the User has actual knowledge of environmental cleanup liens or activity and use limitations encumbering the subject property or in connection with the subject property, the User should provide that information to the Environmental Professional (EFI Global, Inc.).

The User did not provide EFI Global any information either verbally or in writing (i.e.
Title Report) regarding environmental cleanup liens or activity and use limitations
encumbering the subject property. An environmental lien search was not requested
by the User; however, based on our review of the DTSC EnviroStor Database, no
environmental liens enforced by the DTSC were identified.

3.5.2 Specialized Knowledge

The User should provide the Environmental Professional (EFI Global, Inc.) with any specialized knowledge the User has with regard to recognized environmental conditions in connection with the property.

• The User has no specialized knowledge with respect to recognized environmental conditions in connection with the property.

3.5.3 Commonly Known or Reasonably Ascertainable Information

If the User is aware of any commonly known information in the community about the subject property with respect to recognized environmental conditions, the User should provide the information to the Environmental Professional (EFI Global, Inc.).

• The User is not aware of any commonly known information in the community about the subject property with respect to recognized environmental conditions.

3.5.4 Property Valuation

If this Phase I ESA was prepared as due diligence for a property transaction, it is the responsibility of the User to consider the relationship of the purchase price to the fair market value of the property. If the purchase price is significantly lower than the fair market value, the User should identify the alternate reason for the low purchase price if the lower purchase price is not related to the property being affected by hazardous substances or petroleum products.



• According to the User, the purchase price generally reflects the fair market value of the property.

3.5.5 Purpose of Performing Phase I ESA

According to the User, the User is a prospective purchaser of the subject property and the Phase I is being performed to qualify for landowner liability protections under CERCLA as well as identify business risks related to the property associated with environmental conditions.

3.6 User Provided Documents

No documents were provided to EFI Global, Inc. by the Report User.



4.0 HISTORICAL LAND USE

A review of historical data derived from standard historical resources is provided in this section. The objective of consulting historical sources is to develop a history of the previous uses of the property and surrounding area, in order to help identify the likelihood of past uses having led to recognized environmental conditions in connection with the property. During our historical review, acute attention is paid to the subject property. Data relating to the adjoining and immediately surrounding properties (within 100-feet of the subject property boundary) and the surrounding area is reviewed to the extent that it is revealed in the course of researching the property itself.

4.1 Aerial Photography Review

Aerial Photography of many portions of the United States dates back to the 1920's. Items searched for in each photograph included, but were not limited to: evidence of tanks, gas stations, industrial site usage, water drainage pathways, areas which show evidence of drums or excessive debris, discolored or stained soils, areas of distressed vegetation, et cetera.

Aerial Photograph Coverage was available from EDR for the years: 1928, 1938, 1948, 1952, 1954, 1964, 1977, 1979, 1983, 1989, 1994, 2002, 2005, 2009, 2012, and 2016. A summary of our observations is presented in the following table. Due to the quality of the 1948 photograph, the subject property could not be identified and therefore, this photograph is not described below.

Year	Subject Property	Notable Adjoining Property Observations	Notable Observations of the Surrounding Area
1928 and 1938	Appears to be undeveloped land.	North: Foothill Boulevard and undeveloped land beyond; Agricultural land and residential beyond by 1938 South: Undeveloped land East: Woodleigh Lane and agricultural land beyond; Residential beyond by 1938 West: Undeveloped land	Appears to be mostly undeveloped/vacant and agricultural land with sparse residential development.



Year	Subject Property	Notable Adjoining Property Observations	Notable Observations of the Surrounding Area
1952 and 1954	Appears to be developed with the one of the two existing commercial structures on the northeast corner and undeveloped/vacant land on the western and southern portions.	North: Foothill Boulevard and agricultural land and residential beyond South: Agricultural land East: Woodleigh Lane and residential beyond West: Commercial	Appears to be mostly agricultural land, residential, and commercial.
1964, 1977, 1979, 1983, 1989, 1994, 2002, 2005, 2009, 2012, and 2016	Appears to be developed with the two existing commercial structures on the northern portion and parking areas on all remaining portions.	North: Foothill Boulevard and gasoline station and commercial beyond South: Parking lot East: Woodleigh Lane and gasoline station beyond West: Commercial	Appears to be residential and commercial.

• Aerial photographs indicate the north and east adjacent properties were developed with gasoline stations since at least 1964 through 2016. For further discussion, refer to Section 5.2.

4.2 Building Department Records Review

The addresses identified as current and historical addresses for the subject property were researched at the City of La Cañada Flintridge Building and Saftey Division. Items considered in the course of the building permit review are previous site usage, previous ownership, and the construction or demolition of any structures that may have had a negative environmental impact on the property. The following table summarizes all building permits obtained and reviewed:

600 West Foothill Boulevard			
Date	Owner/Occupant	Purpose	
04/21/1949	First Church of Christ, Scientist	New structure for use as a church	
03/20/1959		Certificate of Occupancy for the First Church of Christ, Scientist and Sunday School and Reading Room property	
03/30/1959	First Church of Christ, Scientist	Addition of Sunday school and reading room to existing church auditorium	



600 West Foothill Boulevard			
Date	Owner/Occupant	Purpose	
04/08/1991		Exterior masonry/cement paving; interior modifications of reading room/Sunday school	
09/30/1993	•	Re-roof and remove existing tile roof and install class a composition shingle	

No building permits were identified for 610 West Foothill Boulevard.

4.3 City Directory Review

City directories have been published since the 1800's and provide detailed occupant information for the property and its surrounding area at five-year intervals. The purpose of the City Directory research is to attempt to determine the businesses that historically occupied the subject property. Historical City Directories provided by EDR and reviewed by EFI Global, Inc. are listed below.

600 West Foothill Boulevard			
Date	Listing		
1973, 1975, 1985, 1990, 1996, 1999,	Christian Science Church		
2005, and 2010			

610 West Foothill Boulevard			
Date	Listing		
1973, 1975, 1985, and	Christian Science Church Reading Room		
1990			

• City directories indicate that the north and east adjacent properties were developed with gasoline service stations since at least 1973 through 2010. For further discussion, refer to Section 5.2.

4.4 Sanborn Map Review

Originally compiled by the Sanborn Map Company of Pelham, New York for fire insurance companies to assess fire risks related to building materials and hazardous materials storage, today Sanborn Maps are an invaluable tool for Environmental Professionals in determining historical site use and the potential for environmental conditions. Sanborn Map Coverage is available from as early as 1867 in some cities. Although Sanborn maps were created for approximately twelve thousand cities and towns in the United States, Canada, and Mexico, Sanborn Map Coverage is not available in newer and more rural communities.

• Sanborn Map Coverage was not available for the subject property. The remaining Historical Land Use data in our opinion is sufficient to accurately ascertain the historical site use.

4.5 Historical Summary



4.5.1 Subject Property

According to EFI Global, Inc.'s interpretation of the historical research data, the subject property was undeveloped land since sometime prior to 1928 through at least 1938. In 1949, the subject property was developed one of the two existing commercial structures on the northeast portion of the site. In 1959, the second existing commercial structure was constructed on the northwest corner. The remaining portions of the subject property have been utilized for parking purposes. The subject property has solely been utilized for religious and education purposes since 1949 through the present. The configuration of the subject property has remained the same through the present.

4.6 Historical Data Gaps

Based on our review of the historical data, no significant data gaps were encountered during our research.



5.0 REGULATORY DATABASE REPORT

A radial database search was conducted in accordance with the specifications defined in ASTM E 1527-13 which sets the radial search distances for each regulatory database. The radial database search was conducted by EDR on August 16, 2019. A copy of the database report is presented in Appendix II of this report. The following table summarizes required databases reviewed, the approximate search distances, and indicates if the subject site, adjoining/immediately surrounding properties or surrounding sites are listed on the respective database.

Following the table are summaries of the information found in the relevant database listings and our opinion regarding the potential for the subject property to be impacted. Our opinion is based on the information found in the database listings, through other historical and regulatory resources, "Standard Guide for Vapor Encroachment Screening on Property Involved in Real Estate Transactions" (ASTM E2600-15), and assumed groundwater flow direction. As discussed in Section 2.3, groundwater is estimated to be approximately 45 to 50 feet below ground surface in the area of the site and is assumed to flow towards the east.

DATABASE	Search Distance (Miles)	Site	Adjacent Site (Yes/No)	Listings
Federal National Priorities List (NPL)	1.0	No	No	0
Federal De-listed NPL	1.0	No	No	0
Federal CERCLIS	0.5	No	No	0
Federal CERCLIS NFRAP	0.5	No	No	4
Federal RCRA CORRACTS	1.0	No	No	0
Federal RCRA non-CORRACTS TSD	0.5	No	No	0
Federal RCRA Generators	0.25	No	Yes	6
Federal Institutional/Engineering Controls	0.5	No	No	0
Federal ERNS	Property	No	No	0
State/Tribal Equivalent NPL	1.0	No	No	0
State/Tribal Equivalent CERCLIS	1.0	No	No	5
State/Tribal Landfill	0.5	No	No	0
State/Tribal Underground Storage Tank (UST)	0.25	No	Yes	15
State/Tribal Leaking Underground Storage Tank (LUST/SLIC)	0.5	No	Yes	13
State/Tribal Institutional/Engineering Controls	0.5	No	No	0
State/Tribal Voluntary Clean-up Sites	0.5	No	No	0
State/Tribal Brownfield Sites	0.5	No	No	0

5.1 Subject Property

The subject property is not listed on any of the regulatory databases researched.



5.2 Adjoining and Immediately Surrounding Properties

La Canada Arco #1684/ Burkhalter's Arco Service/ Firstelement Fuel Inc./ Atlantic Richfield Station #1684/ BP West Coast Products LLC 01684/ Alberto Rodriguez (550 Foothill Boulevard)

- The adjacent property located approximately 50 feet east of the subject property (hydrologically down-gradient) across Woodleigh Lane is listed on the Resource Conservation and Recovery Act - Non Generator / No Longer Regulated (RCRA NonGen / NLR), California Hazardous Materials Information Reporting System (CHMIRS), Hazardous Waste & Substance Site List (HIST CORTESE), Leaking Underground Storage Tank (LUST), California Environmental Reporting System (CERS), EDR Exclusive Historic Gas Stations (EDR Hist Auto), Active Underground Storage Tank Facilities (UST), Los Angeles County Industrial Waste and Underground Tank Sites (LA Co. HMS), CERS Hazardous Waste (CERS HAZ WASTE), Statewide Environmental Evaluation and Planning System Underground Storage Tank (SWEEPS UST), CERS Tanks, Hazardous Substance Storage Container Database (HIST UST), and Facility and Manifest Data (HAZNET) databases. According to the EDR Hist Auto listing and historical research, this property has been occupied by a gasoline service station since 1963 through the present. According to the RCRA NonGen/NLR listings, La Canada Acro and Firstelement Fuel Inc. registered as handlers and transporters of hazardous wastes in November 2005 and April 2015, respectively. No violations were identified. According to the CHMIRS listing, an unspecified incident occurred onsite on May 16, 1990. According to the HAZNET listing, this facility generated approximately 0.63 ton of aqueous solution with total organic residues less than 10 percent in 2002, 1.25 tons of tank bottom waste in 2003, 0.525 ton of aqueous solution with total organic residues less than 10 percent and 0.015 ton of other organic solids in 2004, 0.25 ton of aqueous solution with total organic residues less than 10 percent in 2005, 1.35 tons of aqueous solution with total organic residues less than 10 percent in 2007, 0.033 ton of other organic solids and 0.17 ton of aqueous solution with total organic residues less than 10 percent in 2008, and between 0.0042 to 0.273 ton of aqueous solution with total organic residues less than 10 percent per year from 2009 to 2012. Disposal methods include other recovery for reclamation for reuse, landfill, discharge to the sewer, transfer station, and a recycler. According to the UST listings, a 6,000-gallon gasoline UST and two 8,000-gallon gasoline USTs were installed onsite in 1962, a 10,000-gallon gasoline UST was installed onsite in 1978 and a 280-gallon waste oil UST was installed onsite at an unspecified date. Five other USTs were reported in August 1989, including three 12,000-gallon gasoline USTs, a 550-gallon waste oil UST, and an unspecified UST. Arco Products #01684 and La Canada Arco are currently regulated by the Los Angeles County Fire Department (LACFD) under facility identification (ID) numbers 1695 and FA0011375, respectively. According to the LA Co. HMS listing, Arco #01684 was issued the facility ID 001620-037121 and permit number 000337791. The facility and permit status are listed as closed. La Canada Arco was issued the facility ID 001620-056471 and permit number 000709000. The facility and permit statuses are listed as "permit." According to the CERS listings, Firstelement Fuel was categorized as a hazardous waste generator and a chemical storage facility. Compliance evaluation inspections were conducted onsite in June 2016 by the Los Angeles County Fire Department (LACFD). No violations were found. La Canada Arco was categorized as a hazardous waste generator, UST, and a chemical storage facility. Compliance evaluation inspections were conducted onsite from March 2014 through October 2018 by the LACFD and the Los Angeles County Department of Public Works (LACDPW). Several violations were issued during inspections for failure of leak detection equipment to be located such that equipment is capable of detecting a leak at the earliest possible opportunity, failure to complete and/or submit Hazardous Materials Business Plan, to have a UST Monitoring Plan, to implement or maintain a written agreement between the UST permit holder and operator, to comply with one or more of the following designated operator (DO) monthly inspection requirements, to keep water out of secondary containment of UST systems, to comply with one or more of the overfill prevention



equipment requirements, and other minor and/or administrative violations similar in nature. Most violations were reported as returned to compliance. In addition, Arco #1684 was categorized as leaking underground storage tank (LUST) cleanup site.

According to the LUST listings and information from the State Water Resources Control Board (SWRCB) GeoTracker online database, an unauthorized release of gasoline that impacted groundwater was discovered onsite in 1991. Four soil boring (B-1 through B-4) were drilled onsite to a maximum depth of 25 feet below ground surface (bgs) in July 1989. A maximum concentration of 85 milligrams per kilogram (mg/kg) of total petroleum hydrocarbons as gasoline (TPHg) was identified in soil. Total recoverable petroleum hydrocarbons (TRPH) were not detected and benzene, toluene, ethylbenzene, and xylenes (BTEX) were not analyzed. In August 1989, four gasoline USTs (two 8,000-gallon, one 6,000-gallon, and one 10,000-gallon), one 550-gallon waste oil UST, and associated dispensers and product piping were removed from the east side of the property. Three 12,000-gallon gasoline USTs were subsequently installed on the northwest portion of the property, approximately 65 feet east of the subject property. Additional soil samples were collected 2 to 6 feet beneath the former gasoline USTs, beneath the former dispensers, and 1.5 feet beneath the former waste oil UST. The soil samples collected reported the maximum concentrations of TPHg at 6,290 mg/kg and benzene at 101 mg/kg at 4 feet bgs. Additional investigations completed in May 1992 revealed maximum concentrations of TPHg at 10 mg/kg (10 feet bgs) and benzene at 0.20 mg/kg (45 feet bgs) in soil. Two soil borings (VW-1 and VW-2) were converted as vapor wells. Between June 1993 and February 1994, three cone perimeter tests (CPT) borings and four groundwater monitoring wells (MW-1 through MW-4) were installed to a depth of 56 and 74 feet bgs, respectively. Quarterly groundwater monitoring and sampling commenced at the site in May 1994 and was completed in October 1996. The Third Quarter 1996 Groundwater Monitoring and Sampling Report dated August 1996 indicated a maximum gasoline range organics (GRO) concentration of 0.57 micrograms per liter (µg/ L) in MW-4, maximum benzene concentration of 25 µg/L in MW-1, and a maximum methyl tert-butyl ether (MTBE) concentration of 120 µg/L in MW-4. On December 19, 1996, the LARWQCB issued case closure and recommended no further action.

In 2001, SECOR collected 12 soil samples during an upgrade of the product and vapor return piping. The soil samples collected reported the maximum concentrations of GRO and MTBE as 1,100 mg/ kg and 0.043 mg/kg, respectively. SECOR conducted a limited remedial excavation of approximately 264 tons of hydrocarbon-impacted soil at the eastern end of the southern dispenser island and re-initiated quarterly groundwater sampling and monitoring events. Between September 2003 and July 2004, five additional groundwater monitoring wells (MW-5 through MW-9) and one soil boring (SB-1) were installed onsite. In July 2005, two air sparge and soil vapor extraction wells (AS/SVE-1 and AS/SVE-2) were installed. In August 2005, an AS/SVE pilot test was conducted. An estimated radius of influence (ROI) for AS was calculated at 25 feet and 40 feet ROI for SVE. Between April and May 2007, one soil boring (SB-3), five nested AS/SVE wells (AS/SVE-3 through AS/SVE-7), and three AS wells (AS-8 through AS-10) were advanced. The soil samples collected reported the maximum concentrations of TPHg at 1,300 mg/kg (40 feet bgs), benzene at 0.089 mg/kg (40 feet bgs), MTBE at 0.28 mg/kg, and tert-butyl alcohol (TBA) at 12 mg/kg (35 feet bgs). The most recent groundwater monitoring event conducted in April 2013 reported the maximum TPHg, MTBE, TBA, and ethyl tert-butyl ether (ETBE) concentrations in groundwater were 26 μg/L, 4.2 μg/L, 18 μg/L, and 9.9 μg/L, respectively. BTEX, di-isopropyl ether (DIPE), ethanol, and tert-amyl methyl ether (TAME) were all reported as nondetect. It should be noted that groundwater beneath this site is reported as moving away (east) of the subject property. Furthermore, all contaminants of concerns (COC) were nondetect in the monitoring wells closest to the subject property (MW-3 and MW-8). Dissolved oxygen (DO) was detected at 0.92 and 0.91 at MW-3 and MW-8, respectively. Soil samples were analyzed for volatile organic compounds



(VOCs) and semi-VOCs in December 2006. Concentrations of VOCs and semi-VOCs detected did not exceed regulatory screening criteria for residential/industrial use. On November 4, 2013, the LARWQCB issued case closure due to the contamination source being removed, remedial activities completed, and ongoing use as an active fuel dispensing station. Based on the closure issued by the LARWQCB and nondetect concentrations of COC at the closest monitoring wells to the subject property, the former releases from the east adjacent Arco-branded gasoline station are not expected to represent a significant environmental concern.

Chevron USA SS 096368/ La Canada Chevron/ Jensen Robert (623 Foothill Boulevard) - The adjacent property located approximately 115 feet north of the subject property (hydrologically cross to upgradient -gradient) across Foothill Boulevard is listed on the UST, LUST, LA Co. HMS, CERS, CERS HAZ WASTE, CERS Tanks, EDR Hist Auto, "Cortese" Hazardous Waste and Substances Sites List (CORTESE), Resource Conservation and Recovery Act - Large Quantity Generator (RCRA-LQG), CHMIRS, Facility Index System/Facility Registry System (FINDS), Enforcement Compliance History Online (ECHO), and HIST CORTESE databases. According to the EDR Hist Auto listing and historical research, this property has been occupied by a gasoline service station since 1964 through the present. According to the RCRA-LQG listing, Chevron 96368 registered as a small quantity generator of hazardous waste in June 2002 and February 2006 and as a large quantity generator of hazardous waste in February 2006, February 2008, and March 2014. Hazardous wastes generated include aqueous solution with less than ten percent total organic residues, off-specification, aged, or surplus organics, other organic solids, ignitable waste, and benzene. No violations were found. According to the CHMIRS listing, on September 8, 2013, a customer who was fueling their vehicle drove off with the nozzle still in the vehicle which caused a discharge of 7-gallons of gasoline. The spill was contained and the LACFD assisted with clean-up onsite. On April 19, 2017, a customer overfilled their gas tank causing 1-gallon of gasoline to spill into a storm drain. The spill was recovered by the clean up contractor. According to the UST listings, a 1,000-gallon waste oil UST and three 10,000-gallon product USTs were installed onsite at an unspecified date. The LACFD is the permitting agency for active USTs onsite. According to the LA Co. HMS listing, La Canada Chevron was issued facility ID 010065-028100 and the facility status is open. According to the CERS listings, this facility is categorized as a hazardous waste generator, UST, and a chemical storage facility. Compliance evaluation inspections were conducted onsite since April 2014 through September 2018 by the LACFD and LACDPW. Violations were issued in 2015 and 2017 for failure to maintain an approved monitoring plan onsite, comply with any of the applicable requirements of the permit issued for the operation of the UST system, and submit as-built plans for the location and orientation of the tanks and appurtenant piping systems for new installations. All the violations are listed as returned to compliance and no violations were issued at the most recent inspection conduction onsite. Additionally, this facility was categorized as a LUST cleanup site.

According to the LUST listings and information from the SWRCB GeoTracker online database, an unauthorized release of gasoline that impacted soil was discovered in November 1991. The responsible party was determined to be Chevron USA, Inc. The case was issued closure by the LARWQCB on December 30, 1992. No further information regarding this release was provided. In May 1998, a 1,000-gallon waste oil UST was removed from the site. TRPH was detected in all soil samples collected from the excavation at concentrations up to 11,000 mg/kg (TP-1 at 2 feet bgs). Confirmation soil borings (CB-1 and CB-2) were installed in March 1999 and analyzed for TPHg, BTEX, and MTBE. A maximum of 5.33 mg/kg of MTBE was detected in soil. TPHg and BTEX were nondetect in all samples. In 2011, the LACDPW requested more information regarding the release case. In July 2011, Wayne Perry, Inc. (WPI) advanced six soil borings (B-1 to B-6) and WPI determined that petroleum hydrocarbon and fuel oxygenate-impacted soil was limited in extent and



magnitude and that groundwater appeared to be impacted by petroleum hydrocarbons, MTBE, and TBA. The case was then referred to the LARWQCB. In December 2014, AECOM drilled three soil borings onsite (MW-1 to MW-3) that wereconverted into groundwater monitoring wells which were screened between 40 and 60 feet bgs. TBA in soil was detected at a maximum concentration of 310 mg/kg in MW-2 at 50 feet bgs. In the groundwater samples collected, TPH-d was detected at a maximum of 47 μg/L in MW-3, MTBE was detected at a maximum of 4.1 μg/L in MW-2, and TBA was detected at concentrations of 1,300 μg/L and 320 μg/L in MW-2 and MW-3, respectively. In September 2017, AECOM installed two additional groundwater monitoring wells onsite (MW-4 and MW-5) to further evaluate the down-gradient extent of dissolved-phase TBA. Based on groundwater analytical results, TBA was delineated in the predominant down-gradient direction (southwest) by MW-4, which is located approximately 170 feet northwest of the subject property. During the most recent monitoring event, conducted on June 19, 2019, maximum concentrations of TPHg and fuel oxygenates concentrations were detected in the southern portion of the site adjacent to the UST complex and dispenser island. The closest monitoring well to the subject property is MW-5, which is located approximately 120 feet north of the subject property. 170 µg/L of TPHg and 7,000 µg/L of TBA were detected at MW-5 during the latest monitoring event. The maximum concentration of TBA detected in MW-5 exceeds to Notification Level (NL) of 12 μg/L. TPHd, BTEX, MTBE,1,2-Dibromoethane (EDB), 1,2-Dichloroethane (EDC), DIPE, ETBE, TAME, ethanol, and naphthalene were nondetect at MW-5. The isoconcentration contour maps for TPHg and TBA do not depict impacts moving towards the subject property. On August 6, 2019, the LARWQCB approved Arcadis' request to install an additional offsite monitoring well to the east of the gasoline station to complete delineation of offsite groundwater impacts, particularly from TBA. Based on the relative distance across Foothill Boulevard (in excess of 100 feet), regulatory oversight provided by the LARWQCB, and lack of evidence suggesting that the subject property has been impacted by this release, the ongoing release case from the north adjacent Chevron-branded gasoline station is not expected to represent a significant environmental concern for the subject property.

No other adjoining/immediately surrounding properties (within 100-feet) were listed on any of the regulatory databases researched or the listings were not associated with the storage or disposal of hazardous wastes including aboveground or underground storage tanks, did not indicate a known chemical release, and did not indicate a property use where the use of hazardous chemicals would be expected.

5.3 Surrounding Area

In our opinion, none of the other sites listed on the regulatory database report pose a significant threat to the subject property as there is no indication of a release at the respective sites, a release has occurred but groundwater has not been impacted, a release has occurred but the case is closed, or the sites are located cross or down gradient of the subject property and in excess of 1/10 mile from the subject property.

5.4 Orphan Sites

Orphan sites are unmappable sites which appear in a list form in the Radius Map Report rather than on the standard Radius Map. No orphan sites were identified in the Radius Map Report prepared for this site.



6.0 AGENCY FILE REVIEWS

6.1 State Agencies

The Los Angeles Regional Water Quality Control Board (LARWQCB), Department of Toxic Substances Control (DTSC), and South Coast Air Quality Management District (SCAQMD) were contacted regarding permits, air emissions, and site investigation files for the subject property. Additionally, the State Water Resources Control Board (SWRCB) GeoTracker, DTSC Hazardous Waste Tracking System (HWTS) and EnviroStor, and SCAQMD Facility Information Detail (FIND) online databases were reviewed for information pertaining to the subject property.

- According to the responses to our requests from the SCAQMD, there are no files for the subject property. Furthermore, the subject property was not listed on the GeoTracker, EnviroStor, or FIND online databases.
- According to a response to our request from the LARWQCB, there are no files for 600 West Foothill Boulevard.
- According to the HWTS online database, First Church of Christ Scientist at 600 Foothill
 Boulevard was issued the USEPA identification number CAC000564880 in February 1991.
 The hazardous waste manifest reviewed indicated that no reportable quantities of waste
 were generated by this business in 1994. The USEPA identification number was deactivated
 in October 2000. Based on the lack of hazardous waste generated, the operations conducted
 onsite are not expected to represent a significant environmental concern for the subject
 property.

The Division of Oil, Gas, and Geothermal Resources (DOGGR) Online Mapping System was reviewed for information pertaining to oil and gas exploration on or nearby the subject property.

• No oil wells were identified within 500 feet of the subject property.

6.2 City/County Agencies

The Los Angeles County Fire Department Health and Hazardous Materials Division (LACFD HHMD), Los Angeles County Department of Public Works (LACDPW), and Los Angeles County Sanitation District (LACSD) were contacted regarding hazardous materials, underground storage tank, and industrial waste discharge records for the subject property. In addition, the LACFD HHMD Active Certified Unified Program Agency (CUPA) Program Records, Inactive CUPA Program Records, Site Mitigation Unit (SMU) Case Records, and California Accidental Release Program (CalARP) online databases were reviewed for additional information pertaining to the subject property.

According to responses to our requests from the LACFD HHMD, LACDPW, and LACSD, there
are no files for the subject property. Furthermore, the subject property was not listed on any
of the aforementioned online databases.



6.3 Agency File Review Limitations

At the time this report was issued, no response has been received from DTSC. Furthermore, the LARWQCB has not responded regarding 610 West Foothill Boulevard. Should relevant information be obtained from this agency subsequent to issuing this report, EFI Global will prepare and issue an addendum to the Client.



7.0 NON-SCOPE ENVIRONMENTAL RISKS

ASTM Standard E1527-13 identifies additional conditions which, should they exist at the subject property, may create a human health risk to the occupants of the site. These risks may also create additional costs to the property owner in the form of identification, operations & maintenance, and cleanup or remediation.

7.1 Asbestos Containing Building Materials

Asbestos is a group of naturally occurring minerals used in many products, including building materials vehicle brakes, insulation and other products that require resistance to heat and corrosion. Asbestos includes: chrysotile, amosite, crocidolite, tremolite asbestos, anthophyllite asbestos, actinolite asbestos, and any of these materials that have been chemically treated and/or altered.

The inhalation of asbestos fibers by workers can cause cancer and other serious diseases of the lungs and other organs that may not appear until years after the exposure has occurred. For instance, asbestosis can cause a buildup of scar-like tissue in the lungs and result in loss of lung function. Asbestos fibers associated with these health risks are too small to be seen with the naked eye, and smokers are at higher risk of developing some asbestos-related diseases.

Asbestos-containing materials (ACM) do not always pose a hazard to occupants and workers in buildings that contain these materials. Intact, undisturbed ACMs generally do not pose a health risk. ACMs may become hazardous and pose an inhalation risk when they are damaged, disturbed in some manner, or deteriorate over time and asbestos fibers are released into building air.

ACM can be found in a multitude of building products which include decorative and acoustical plaster texture, fire-proofing (Monokote), joint compound, attic and wall insulation, resilient floor covering, mastic, recessed lighting fixtures, wiring, elevator brakes, fire doors, pipe insulation, pipe gaskets, duct insulation, duct tape, siding and roofing materials (tar/shingles), textured paint, stucco, concrete, asphalt underlayment (Petromat) and plaster.

Local jurisdictions have specific laws and regulations regarding asbestos and actions including building renovations and building demolition.

 Based on the age of the onsite structures, there is a potential for asbestos-containing building materials at the subject property; however, no testing was completed as part of this report. Suspect asbestos-containing materials (ACMs) were observed in the form of plaster partitions, some drywall, carpeting, twelve-inch linoleum floor tiles, and plaster ceiling and associated mastics. All building materials appeared in good condition at the time of site reconnaissance. Individual suspect materials would need to be tested as part of an asbestos survey prior to any renovation or demolition in order to confirm the presence or non-presence of asbestos.

7.2 Lead-Based Paint

Although the use of lead-based paint in residential structures has been prohibited since 1978, it may still be used in commercial and industrial buildings. It is approximated that 80 percent of buildings built prior to 1978 contain lead paint. Even at low levels, lead poisoning can cause IQ deficiencies, reading and learning disabilities, impaired hearing, reduced attention spans, hyperactivity and other behavior problems with children under 6 years old being most at risk.



Lead is a highly toxic metal that was used for many years in products found in and around our homes and commercial buildings. Lead can be found in dust from friction surfaces of windows and doors that are painted with lead-based paint and from building components coated with lead-based paint that has begun peeling, flaking and chalking. There is also the potential for soil to have elevated lead levels due to leaching from lead based paint on nearby structures and deposition of airborne lead when leaded fuel was in use prior to the 1976 ban and phase out.

Since the 1980's, lead has been phased out in gasoline, reduced in drinking water, reduced in industrial air pollution, and banned or has been limited in use in consumer products.

Between the local, State and Federal agencies, including the Environmental Protection Agency (EPA), Department of Housing and Urban Development (HUD), Occupational Safety & Health Administration (OSHA) and the California Department of Public Health (CDPH), each state has various action limits that have been enacted with the intent to prevent human exposure and contamination of the surrounding environment.

• Based on the age of the onsite structures, there is a potential for lead-based paint at the site. All painted surfaces appeared in good condition at the time of site reconnaissance.

7.3 Radon

Radon is a radioactive gas that has been found in structures all over the United States. Radon is produced from the natural breakdown of uranium in soil, rock, and water. Radon typically moves up through the ground and into structures through cracks and other holes in the foundation. Movement of radon through the earth is strongly influenced by moisture content and permeability of soil, porosity, and degree of fracturing in rocks, as well as surface meteorological conditions. High levels of radon have been discovered in every state.

Radon cannot be seen, smelled, or tasted. Breathing air-containing radon may increase the risk of getting lung cancer. The Surgeon General of the United States has warned that radon is the second leading cause of lung cancer in the United States today after smoking.

Testing for the presence of radon is fairly inexpensive, simple and is the only way to be certain of the on-site concentrations. Various types of sampling methods exist to determine the concentration. On-site radon sampling was not performed during the completion of this assessment.

Based on our research at the United States Environmental Protection Agency (USEPA), the
average radon concentrations for Los Angeles County are between 2.0 picocuries per liter
(pCi/L) and 4.0 pCi/L, below the 4.0 pCi/L action level set by the USEPA. Further, the California
Geological Survey Radon Potential Radon Zone Map for Southern California, dated January
2005, shows no concentrations of radon in the vicinity of the subject property. Site specific
radon levels vary greatly within the EPA radon zones and on-site radon measurements would
need to be collected in order to determine the radon levels at the subject property.

7.4 Wetlands

According to the Clean Water Act, a wetland is "those areas that are inundated or saturated by surface or groundwater at a frequency and duration sufficient to support, and that under normal circumstances do support, a prevalence of vegetation typically adapted for life in saturated soil conditions." Wetland areas have been identified as ecologically diverse and sensitive areas and are generally subject to more stringent development, re-development, and building regulations.



• The U.S. Fish and Wildlife Service (USFWS) National Wetlands Inventory was reviewed to determine if the subject property is situated within an identified wetland. According to the USFWS, the subject property is not located within a wetland area.

7.5 Mold

Mold and mildew are simple, microscopic organisms in the Fungi kingdom that can grow virtually anywhere if they have adequate moisture, nutrients, air and appropriate temperatures. Depending on the particular mold or fungus, growing colonies can be almost any color. Most household molds and fungi (mildews) are white, black, grey, or brown colored. Spores of dozens of kinds of mold and fungus (mildew) are present at all times in indoor and outdoor air. These spores can settle, germinate and grow wherever good growth conditions are found. They can grow on soil, plants, dead plant materials, foods, fabrics, paper, wood and many other materials found within buildings. Many molds are not harmful and actually have a beneficial role in the environment and in living systems. In soil, molds play a crucial part in decomposition of organic matter and in making nutrients available to plants.

When mold and fungi (mildews) growth occurs in buildings, it can be very destructive to the materials on which they grow and cause high levels of airborne mold spores and volatile organic compounds associated with the characteristic musty / moldy odor. They cause staining, decomposition (rotting of materials) and objectionable, musty odors. Where colonies are extensive they can also produce enough spores, and by-products to be harmful to health. Many of the by-products of mold and fungus (mildew) are irritating to skin, eyes and respiratory tracts. Some molds produce true allergic sensitization and allergic reactions in susceptible people. Some molds produce toxic by-products that could be harmful to skin, and poisonous if ingested or inhaled in quantity. Persons with compromised immune systems may even experience systemic fungal infections of the respiratory tract.

EFI Global, Inc. observed a limited amount of interior areas of the subject buildings in order to identify the significant, visible presence of mold. This activity was not intended to discover all areas which may be affected by mold growth at the subject property. Potential areas of mold not observed as part of this limited assessment, include but are not limited to, pipe chases, HVAC systems and within enclosed wall and ceiling cavities that may be present in the subject property. A complete mold assessment, which may include various types of sampling, would be required to determine if mold levels within the subject buildings are at levels acceptable by industry standards.

• EFI Global, Inc. did not observe visible or olfactory indications of the presence of mold, nor did EFI Global, Inc. observe obvious indications of significant water damage. No sampling was conducted as part of this assessment.

7.6 Methane Gas

In response to growing concern regarding methane intrusion into buildings and to the potential for methane build-up underneath buildings, certain municipalities have established methane requirements for structures based on the proximity to oil wells and landfills. If a subject property is located in the proximity of active or abandoned oil wells or landfills, methane mitigation devices installed prior to construction activities at a subject property may be necessary.



 The Los Angeles County Department of Public Works, Solid Waste Information System was reviewed to determine if the property is within 1,000 feet of a landfill or 300 feet of an oil well. According to the information reviewed, the subject property is not located within 1,000 feet of a landfill or 300 feet of an oil well. Therefore, the presence of methane beneath the property is considered low.



8.0 FINDINGS

EFI Global, Inc. has performed a Phase I Environmental Site Assessment (Phase I) for 600 Foothill Venture, LP (Client) for a commercial property located at 600 West Foothill Boulevard, in Los Angeles County, and the City of La Cañada Flintridge, California, Assessor's Parcel Number: 5814-028-009. The research conducted for this study and the report prepared are in conformance with the United States Environmental Protection Agency (USEPA) All Appropriate Inquiry (AAI) standard and the American Society for Testing and Materials (ASTM) E 1527-13 scope of work.

8.1 CONCLUSIONS

EFI Global, Inc. has performed a Phase I Environmental Site Assessment in conformance with the scope and limitations of ASTM Practice 1527-13, at 600 West Foothill Boulevard, La Cañada Flintridge, California, the subject property. Any exceptions to or deletions from this practice are described in the individual sections of this report. This assessment has revealed no evidence of recognized environmental conditions or *de minimis* conditions in connection with the subject property.

Recognized Environmental Condition (REC)

In our opinion, no RECs were identified during the course of this assessment.

Historical Recognized Environmental Condition (HREC)

In our opinion, no HRECs were identified during the course of this assessment.

Controlled Recognized Environmental Condition (CREC)

In our opinion, no CRECs were identified during the course of this assessment.

De Minimis Condition

In our opinion, no *de minimis* conditions were identified during the course of this assessment.

8.2 RECOMMENDATIONS

Based on the foregoing, no additional investigation is recommended at this time.



9.0 SIGNATURES

I have the specific qualifications based on education, training, and experience to assess a property of the nature, history, and setting of the subject property. I have developed and performed the all appropriate inquiries in conformance with the standards and practices set forth in 40 CFR Part 312.

Prepared By: Date: August 27, 2019

Susana Corletto Project Manager

I declare that, to the best of my professional knowledge and belief, I meet the definition of Environmental Professional as defined in § 312.10 of 40 CFR 312. I have the specific qualifications based on education, training, and experience to assess a property of the nature, history, and setting of the subject property. I have developed and performed the all appropriate inquiries in conformance with the standards and practices set forth in 40 CFR Part 312.

Reviewed By: Date: August 27, 2019

Christopher Rude Senior Project Manager



10.0 REFERENCES

ASTM, 2013. Subcommittee E50.2 Commercial Real Estate Transactions, "Standard Practice for Environmental Site Assessments: Phase I Environmental Site Assessment Process", Designation E1527-13, West Conshohocken, PA 35 pp.

ASTM, 2015. Subcommittee E50.2 on Real Estate Assessment and Management, "Standard Guide for Vapor Encroachment Screening on Property Involved in Real Estate Transactions", Designation E2600-15, West Conshohocken, PA 34 pp.

Environmental Data Resources, Inc., 2019. The EDR – Radius Map with GeoCheck®, Inquiry No. 5755413.2s, Shelton CT, 423 pp.

Environmental Data Resources, Inc., 2019. The EDR – City Directory Abstract, Inquiry No. 5755413.5, Shelton CT, 9 pp.

Environmental Data Resources, Inc., 2019. Certified Sanborn® Map Report, Inquiry No. 5755413.3, Shelton CT 2 pp.

Environmental Data Resources, Inc., 2019. The EDR Aerial Photo Decade Package, Inquiry No. 5755413.8, Shelton CT, 18 pp.

California Department of Conservation, Division of Mines and Geology - http://gmw.consrv.ca.gov

California Department of Conservation, California Geologic Survey - http://www.consrv.ca.gov/CGS

California Department of Water Resources, Individual Basin Descriptions - http://www.groundwater.water.ca.gov/bulletin118

DTSC Hazardous Waste Tracking System (HWTS) Reports - http://hwts.dtsc.ca.gov/report_list.cfm

SCAQMD Facility Information Detail (FIND) - https://xappprod.aqmd.gov/find

EnviroStor- http://www.envirostor.dtsc.ca.gov/public/

GeoTracker - http://geotracker.waterboards.ca.gov/

Google Earth - http://earth.google.com/

Los Angeles County Office of the Assessor - http://maps.assessor.lacounty.gov/

LACDPW Solid Waste Information Management System (SWIMS) - https://pw.lacounty.gov/epd/swims/OnlineServices/search-methane-hazards-esri.aspx

APPENDIX I ILLUSTRATIONS

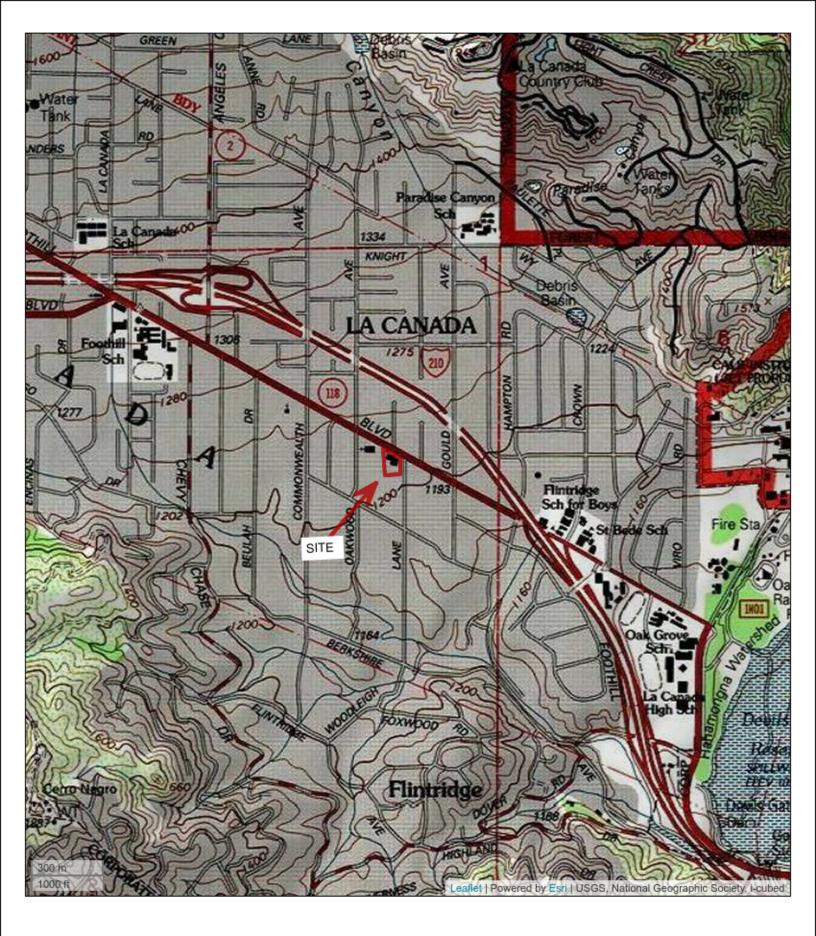




Figure 1: TOPOGRAPHIC MAP

600 West Foothill Boulevard, La Cañada Flintridge, California 91011 600 Foothill Venture, LP EFI Project Number: 045.01384








Figure 2: SITE LOCATION MAP

600 West Foothill Boulevard, La Cañada Flintridge, California 91011 600 Foothill Venture, LP EFI Project Number: 045.01384 (efi global



APPENDIX II PHOTOS





Photo 1: View of north side of the property looking west.



Photo 2: View of eastern structure (600 West Foothill Boulevard).





Photo 3: View of western structure (610 West Foothill Boulevard).



Photo 4: View of subject property looking northwest.





Photo 5: View of landscaping and walkways.



Photo 6: View of parking lot and former soil boring location.






Photo 7: View of auditorium.



Photo 8: View of former Sunday school room in the basement.





Photo 9: View of furnace room.




Photo 10: View of paint storage within furnace room.





Photo 11: View of exterior walkway between structures and storm drain.



Photo 12: View of reading room.






Photo 13: View of children's play area within the reading room.



Photo 14: View of additional reading area.





Photo 15: View of north adjacent properties.



Photo 16: View of northwest adjacent gasoline station.





Photo 17: View of east adjacent gasoline station.



Photo 18: View of west adjoining property.

APPENDIX III RADIUS MAP REPORT

045.01384 600 W FOOTHILL BLVD 600 W FOOTHILL BLVD LA CANADA FLINTRIDGE, CA 91011

Inquiry Number: 5755413.2s

August 16, 2019

The EDR Radius Map™ Report with GeoCheck®



6 Armstrong Road, 4th floor Shelton, CT 06484 Toll Free: 800.352.0050 www.edrnet.com

TABLE OF CONTENTS

SECTION	PAGE
Executive Summary	ES1
Overview Map.	2
Detail Map.	
Map Findings Summary.	4
Map Findings.	9
Orphan Summary.	257
Government Records Searched/Data Currency Tracking	GR-1
GEOCHECK ADDENDUM	
Physical Setting Source Addendum	A-1
Physical Setting Source Summary	A-2
Physical Setting Source Map.	A-7
Physical Setting Source Map Findings	A-8
Physical Setting Source Records Searched	PSGR-1

Thank you for your business. Please contact EDR at 1-800-352-0050 with any questions or comments.

Disclaimer - Copyright and Trademark Notice

This Report contains certain information obtained from a variety of public and other sources reasonably available to Environmental Data Resources, Inc. It cannot be concluded from this Report that coverage information for the target and surrounding properties does not exist from other sources. NO WARRANTY EXPRESSED OR IMPLIED, IS MADE WHATSOEVER IN CONNECTION WITH THIS REPORT. ENVIRONMENTAL DATA RESOURCES, INC. SPECIFICALLY DISCLAIMS THE MAKING OF ANY SUCH WARRANTIES, INCLUDING WITHOUT LIMITATION, MERCHANTABILITY OR FITNESS FOR A PARTICULAR USE OR PURPOSE. ALL RISK IS ASSUMED BY THE USER. IN NO EVENT SHALL ENVIRONMENTAL DATA RESOURCES, INC. BE LIABLE TO ANYONE, WHETHER ARISING OUT OF ERRORS OR OMISSIONS, NEGLIGENCE, ACCIDENT OR ANY OTHER CAUSE, FOR ANY LOSS OF DAMAGE, INCLUDING, WITHOUT LIMITATION, SPECIAL, INCIDENTAL, CONSEQUENTIAL, OR EXEMPLARY DAMAGES. ANY LIABILITY ON THE PART OF ENVIRONMENTAL DATA RESOURCES, INC. IS STRICTLY LIMITED TO A REFUND OF THE AMOUNT PAID FOR THIS REPORT. Purchaser accepts this Report "AS IS". Any analyses, estimates, ratings, environmental risk levels or risk codes provided in this Report are provided for illustrative purposes only, and are not intended to provide, nor should they be interpreted as providing any facts regarding, or prediction or forecast of, any environmental risk for any property. Only a Phase I Environmental Site Assessment performed by an environmental professional can provide information regarding the environmental risk for any property. Additionally, the information provided in this Report is not to be construed as legal advice.

Copyright 2019 by Environmental Data Resources, Inc. All rights reserved. Reproduction in any media or format, in whole or in part, of any report or map of Environmental Data Resources, Inc., or its affiliates, is prohibited without prior written permission.

EDR and its logos (including Sanborn and Sanborn Map) are trademarks of Environmental Data Resources, Inc. or its affiliates. All other trademarks used herein are the property of their respective owners.

A search of available environmental records was conducted by Environmental Data Resources, Inc (EDR). The report was designed to assist parties seeking to meet the search requirements of EPA's Standards and Practices for All Appropriate Inquiries (40 CFR Part 312), the ASTM Standard Practice for Environmental Site Assessments (E 1527-13), the ASTM Standard Practice for Environmental Site Assessments for Forestland or Rural Property (E 2247-16), the ASTM Standard Practice for Limited Environmental Due Diligence: Transaction Screen Process (E 1528-14) or custom requirements developed for the evaluation of environmental risk associated with a parcel of real estate.

TARGET PROPERTY INFORMATION

ADDRESS

600 W FOOTHILL BLVD LA CANADA FLINTRIDGE, CA 91011

COORDINATES

Latitude (North): 34.2001370 - 34° 12' 0.49" Longitude (West): 118.1919360 - 118° 11' 30.96"

Universal Tranverse Mercator: Zone 11 UTM X (Meters): 390180.7 UTM Y (Meters): 3784794.2

Elevation: 1216 ft. above sea level

USGS TOPOGRAPHIC MAP ASSOCIATED WITH TARGET PROPERTY

Target Property Map: 5636829 PASADENA, CA

Version Date: 2012

AERIAL PHOTOGRAPHY IN THIS REPORT

Portions of Photo from: 20140515 Source: USDA

MAPPED SITES SUMMARY

Target Property Address: 600 W FOOTHILL BLVD LA CANADA FLINTRIDGE, CA 91011

Click on Map ID to see full detail.

MAP ID	SITE NAME	ADDRESS	DATABASE ACRONYMS E	ELATIVE LEVATION	DIST (ft. & mi.) DIRECTION
A1	LA CANADA ARCO	550 FOOTHILL BLVD	RCRA NonGen / NLR	Lower	112, 0.021, ESE
A2	ARCO #1684	550 FOOTHILL	CHMIRS, HIST CORTESE	Lower	112, 0.021, ESE
A3	ARCO #1684	550 FOOTHILL BLVD W	LUST, CERS	Lower	112, 0.021, ESE
A4	BURKHALTER'S ARCO SE	550 FOOTHILL BLVD	EDR Hist Auto	Lower	112, 0.021, ESE
A5	LA CANADA ARCO	550 FOOTHILL BLVD	UST	Lower	112, 0.021, ESE
A6	FIRSTELEMENT FUEL IN	550 FOOTHILL BLVD	RCRA NonGen / NLR	Lower	112, 0.021, ESE
A7	ATLANTIC RICHFIELD S	550 FOOTHILL BLVD W.	LUST	Lower	112, 0.021, ESE
A8	ARCO #1684	550 W FOOTHILL BLVD	CERS HAZ WASTE, SWEEPS UST, CERS TANKS, LOS	Lower	112, 0.021, ESE
A9	BP WEST COAST PRODUC	550 W FOOTHILL BLVD	HIST UST, HAZNET	Lower	112, 0.021, ESE
A10	ALBERTO RODRIGUEZ	550 FOOTHILL BLVD	CERS HAZ WASTE, HIST UST, CERS	Lower	112, 0.021, ESE
B11	CHEVRON USA SS 09636	623 FOOTHILL BLVD	UST	Higher	126, 0.024, NNW
B12	LA CANADA CHEVRON	623 FOOTHILL BLVD	LUST, Cortese, LOS ANGELES CO. HMS, CERS	Higher	126, 0.024, NNW
B13	CHEVRON (STATION #96	623 W FOOTHILL BLVD	CERS HAZ WASTE, CERS TANKS, CERS	Higher	126, 0.024, NNW
B14	JENSEN ROBERT	623 FOOTHILL BLVD	EDR Hist Auto	Higher	126, 0.024, NNW
B15	CHEVRON (STATION #96	623 W FOOTHILL BLVD	UST	Higher	126, 0.024, NNW
B16	CHEVRON 96368	623 FOOTHILL BLVD	RCRA-LQG, LUST, CHMIRS, FINDS, ECHO, HIST CORTES	SE Higher	126, 0.024, NNW
B17	CHEVRON #9-6368	623 FOOTHILL BLVD	LUST, CERS	Higher	126, 0.024, NNW
B18	96368	623 FOOTHILL BLVD	HIST UST	Higher	126, 0.024, NNW
A19	SPORT CHALET INC	551 FOOTHILL BLVD	EDR Hist Auto	Higher	156, 0.030, ENE
A20	ETHAN L CLEANERS	542 FOOTHILL	EDR Hist Cleaner	Lower	217, 0.041, ESE
B21	VONS COMPANIES INC	635 FOOTHILL BLVD	CERS HAZ WASTE, EMI, LOS ANGELES CO. HMS, CERS	Higher	363, 0.069, North
B22	GELSON'S MARKETS	635 FOOTHILL BLVD	RCRA NonGen / NLR	Higher	363, 0.069, North
B23	CALIFORNIA TARGET #0	635 FOOTHILL BLVD E	LUST, HIST CORTESE, CERS	Higher	363, 0.069, North
C24	RITE AID #5529	647 FOOTHILL BLVD	CERS HAZ WASTE	Higher	407, 0.077, NW
C25	RITE AID NO 5529	647 FOOTHILL BLVD	RCRA-LQG	Higher	407, 0.077, NW
C26	FANSET CLEAERS & LAU	649 FOOTHILL BLVD	EDR Hist Cleaner	Higher	410, 0.078, NW
C27	REGAL DRY CLEANERS	649 FOOTHILL BLVD	DRYCLEANERS	Higher	410, 0.078, NW
D28	NU WAY CLEANERS	525 FOOTHILL BLVD	EDR Hist Cleaner	Lower	469, 0.089, East
D29	B & Z TRUCK BODIES I	501 W FOOTHILL BLVD	WIP	Lower	469, 0.089, East
D30	NU WAY CLEANERS	527 FOOTHILL BLVD	EDR Hist Cleaner	Lower	469, 0.089, East
D31	NU WAY CLEANERS	525 FOOTHILL BLVD.	ENVIROSTOR	Lower	469, 0.089, East
D32	RALPHS GROCERY #55	521 W FOOTHILL BLVD	RCRA NonGen / NLR	Lower	477, 0.090, East
D33	RALPHS GROCERY #55	521 W FOOTHILL BLVD	CERS HAZ WASTE, HAZNET, CERS	Lower	477, 0.090, East
D34	LA CANADA POLY CLEAN	516 FOOTHILL BLVD	EDR Hist Cleaner	Lower	491, 0.093, ESE
C35	UNOCAL #6395 FORMER	700 FOOTHILL BLVD	LUST, SWEEPS UST, HIST UST, HIST CORTESE, CERS	Higher	538, 0.102, NW
C36	KOTT'S BILL UNION SE	700 FOOTHILL BLVD	EDR Hist Auto	Higher	538, 0.102, NW
C37	UNION OIL 6395	700 FOOTHILL BLVD	HIST UST	Higher	538, 0.102, NW
D38	PALACE CLEANERS	510 FOOTHILL 1/2 BLV	DRYCLEANERS	Lower	543, 0.103, ESE
D39	PALACE CLEANERS	510 FOOTHILL BLVD	ENVIROSTOR, LOS ANGELES CO. HMS	Lower	543, 0.103, ESE

MAPPED SITES SUMMARY

Target Property Address: 600 W FOOTHILL BLVD LA CANADA FLINTRIDGE, CA 91011

Click on Map ID to see full detail.

Click 0	Click of Map ID to see full detail.					
MAP <u>ID</u>	SITE NAME	ADDRESS		RELATIVE ELEVATION	DIST (ft. & mi.) DIRECTION	
D40	PALACE CLEANERS	510 FOOTHILL 1/2 BLV	CERS HAZ WASTE, DRYCLEANERS	Lower	543, 0.103, ESE	
D41	PALACE CLEANER, YONG	510 FOOTHILL 1/2 BLV	DRYCLEANERS	Lower	543, 0.103, ESE	
D42	PALACE CLEANERS & LA	510 1/2 FOOTHILL BLV	DRYCLEANERS, LOS ANGELES CO. HMS	Lower	543, 0.103, ESE	
D43	PALACE CLEANERS	510 FOOTHILL BLVD	EDR Hist Cleaner	Lower	543, 0.103, ESE	
D44	PALACE CLEANERS	510 1/2 FOOTHILL BLV	RCRA NonGen / NLR	Lower	543, 0.103, ESE	
D45	PALACE CLEANERS	510 1/2 FOOTHILL BOU	SEMS-ARCHIVE, DRYCLEANERS, EMI	Lower	543, 0.103, ESE	
C46	JONES HARRY CHEVRON	704 FOOTHILL BLVD	EDR Hist Auto	Higher	561, 0.106, NW	
47	FLINTRIDGE DENTAL ST	4542 RINETTI LN	RCRA NonGen / NLR	Higher	616, 0.117, North	
E48	TJ MAXX 0790	663 FOOTHILL BLVD	RCRA NonGen / NLR	Higher	633, 0.120, NNW	
E49	TJ MAXX 0790	663 FOOTHILL BLVD	CERS HAZ WASTE, HAZNET	Higher	633, 0.120, NNW	
F50	FOOTHILL VW	475 FOOTHILL	RCRA-SQG, CERS HAZ WASTE, SWEEPS UST, HIST US	Γ, CALower	888, 0.168, East	
F51	AARON BROTHERS #0275	475 FOOTHILL BLVD	RCRA NonGen / NLR	Lower	888, 0.168, East	
F52	PETCO STORE #577	475 FOOTHILL BLVD	RCRA NonGen / NLR	Lower	888, 0.168, East	
F53	TRADER JOES 042	475 FOOTHILL BLVD	RCRA NonGen / NLR	Lower	888, 0.168, East	
F54	BOW TIE CLEANERS, YU	458 FOOTHILL BLVD	DRYCLEANERS	Lower	943, 0.179, ESE	
F55	BOW TIE CLEANERS	458 FOOTHILL BLVD	CPS-SLIC, CERS HAZ WASTE, FINDS, ECHO,	Lower	943, 0.179, ESE	
F56	BOWTIE CLEANERS, HEE	458 FOOTHILL BLVD	DRYCLEANERS	Lower	943, 0.179, ESE	
F57	BOW TIE CLEANING & L	458 FOOTHILL BOULEVA	SEMS-ARCHIVE, RCRA-SQG, HAZNET	Lower	943, 0.179, ESE	
F58	BOW-TIE CLEANERS	458 FOOTHILL BLVD	RCRA NonGen / NLR	Lower	943, 0.179, ESE	
F59	BOW-TIE CLEANING & L	458 FOOTHILL BLVD	DRYCLEANERS	Lower	943, 0.179, ESE	
F60	BOW TIE CLEANERS, YO	458 FOOTHILL BLVD	DRYCLEANERS	Lower	943, 0.179, ESE	
F61	LA CANADA TIRE	459 FOOTHILL BLVD	RCRA NonGen / NLR	Lower	1018, 0.193, ESE	
F62	LA CANADA FIRESTONE	459 FOOTHILL BLVD	LUST, CERS HAZ WASTE, LOS ANGELES CO. HMS, CER	S Lower	1018, 0.193, ESE	
G63	LA CANADA AUTO REPAI	743 FOOTHILL BLVD	CERS HAZ WASTE, LOS ANGELES CO. HMS, CERS	Higher	1087, 0.206, NW	
H64	CRYSTAL CLEANERS	444 446 FOOTHILL BLV	RCRA-SQG, HAZNET	Lower	1120, 0.212, ESE	
H65	CRYSTAL CLEANER, NAN	444 FOOTHILL -446 BL	DRYCLEANERS	Lower	1124, 0.213, ESE	
H66	CRYSTAL CLEANERS & A	444 FOOTHILL BOULEVA	SEMS-ARCHIVE	Lower	1124, 0.213, ESE	
H67	CRYSTAL CLEANERS	444 FOOTHILL BLVD.	ENVIROSTOR	Lower	1124, 0.213, ESE	
G68	CHASE BANK, FLINTRID	749 E FOOTHILL BLVD	RCRA NonGen / NLR	Higher	1128, 0.214, NW	
G69	PEDRO ROMERO DDS, IN	747 FOOTHILL BLVD	RCRA NonGen / NLR	Higher	1138, 0.216, NW	
G70	ASTRID SOEGAARD DMD	747 FOOTHILL BLVD ST	RCRA NonGen / NLR	Higher	1138, 0.216, NW	
H71	INDEPENDENT MERCEDES	440 FOOTHILL BLVD	RCRA-SQG, FINDS, ECHO	Lower	1224, 0.232, ESE	
72	MESSNER, ERNIE	4556 VINETA AVE	RCRA NonGen / NLR	Lower	1264, 0.239, ENE	
173	MOBIL #11-GJ3	801 FOOTHILL	HIST CORTESE	Higher	1414, 0.268, NW	
174	MOBIL #11-GJ3	801 FOOTHILL BLVD W	LUST, CERS	Higher	1414, 0.268, NW	
J75	FASHION CLEANERS #2	834 FOOTHILL BLVD	ENVIROSTOR, DRYCLEANERS, EMI	Higher	1678, 0.318, WNW	
J76	FASHION CLEANERS	834 FOOTHILL BOULEVA	SEMS-ARCHIVE, RCRA-SQG	Higher	1678, 0.318, WNW	
K77	CLAIRE BAILEY RESIDE	738 BERKSHIRE AVE	LUST, CERS	Lower	2363, 0.448, SSW	
K78	CLAIRE BAILEY RESIDE	738 BERKSHIRE AVE	LUST, HIST CORTESE	Lower	2363, 0.448, SSW	

MAPPED SITES SUMMARY

Target Property Address: 600 W FOOTHILL BLVD LA CANADA FLINTRIDGE, CA 91011

Click on Map ID to see full detail.

MAP				RELATIVE	DIST (ft. & mi.)
ID	SITE NAME	ADDRESS	DATABASE ACRONYMS	ELEVATION	DIRECTION
79	SPORTS CHALET RENTAL	975 FOOTHILL BLVD	LUST, HIST CORTESE, CERS	Higher	2635, 0.499, WNW
80	FLINTRIDGE CLEANERS	1121 FOOTHILL BLVD	RCRA-SQG, ENVIROSTOR, CERS HAZ WASTE, FINDS	, ECHO , ligher	3833, 0.726, WNW
81	JET PROPULSION LAB		FUDS	Higher	5090, 0.964, East

TARGET PROPERTY SEARCH RESULTS

The target property was not listed in any of the databases searched by EDR.

DATABASES WITH NO MAPPED SITES

No mapped sites were found in EDR's search of available ("reasonably ascertainable ") government records either on the target property or within the search radius around the target property for the following databases:

STANDARD ENVIRONMENTAL RECORDS

Federal NPL site list				
NPL Proposed NPL	National Priority List Proposed National Priority List Sites			
NPL LIENS	- Federal Superfund Liens			
Federal Delisted NPL site li	st			
Delisted NPL	National Priority List Deletions			
Federal CERCLIS list				
	Federal Facility Site Information listing Superfund Enterprise Management System			
Federal RCRA CORRACTS	facilities list			
CORRACTS	_ Corrective Action Report			
Federal RCRA non-CORRA	Federal RCRA non-CORRACTS TSD facilities list			
RCRA-TSDF	RCRA - Treatment, Storage and Disposal			
Federal RCRA generators li	ist			
RCRA-CESQG	RCRA - Conditionally Exempt Small Quantity Generator			
Federal institutional control	ls / engineering controls registries			
LUCIS	Land Use Control Information System			
	Engineering Controls Sites List Sites with Institutional Controls			
Federal ERNS list				
ERNS	Emergency Response Notification System			
State- and tribal - equivalen	nt NPL			
RESPONSE	_ State Response Sites			

State and tribal landfill and/or solid waste disposal site lists

SWF/LF..... Solid Waste Information System

State and tribal leaking storage tank lists

INDIAN LUST..... Leaking Underground Storage Tanks on Indian Land

State and tribal registered storage tank lists

FEMA UST...... Underground Storage Tank Listing

AST...... Aboveground Petroleum Storage Tank Facilities INDIAN UST...... Underground Storage Tanks on Indian Land

State and tribal voluntary cleanup sites

INDIAN VCP......Voluntary Cleanup Priority Listing VCP......Voluntary Cleanup Program Properties

State and tribal Brownfields sites

BROWNFIELDS..... Considered Brownfieds Sites Listing

ADDITIONAL ENVIRONMENTAL RECORDS

Local Brownfield lists

US BROWNFIELDS..... A Listing of Brownfields Sites

Local Lists of Landfill / Solid Waste Disposal Sites

WMUDS/SWAT_____ Waste Management Unit Database

SWRCY...... Recycler Database

HAULERS..... Registered Waste Tire Haulers Listing

INDIAN ODI...... Report on the Status of Open Dumps on Indian Lands

ODI...... Open Dump Inventory

DEBRIS REGION 9..... Torres Martinez Reservation Illegal Dump Site Locations

IHS OPEN DUMPS..... Open Dumps on Indian Land

Local Lists of Hazardous waste / Contaminated Sites

US HIST CDL..... Delisted National Clandestine Laboratory Register

HIST Cal-Sites..... Historical Calsites Database

SCH......School Property Evaluation Program

Local Land Records

LIENS..... Environmental Liens Listing

LIENS 2..... CERCLA Lien Information DEED...... Deed Restriction Listing

Records of Emergency Release Reports

HMIRS_____ Hazardous Materials Information Reporting System CHMIRS..... California Hazardous Material Incident Report System

LDS..... Land Disposal Sites Listing MCS..... Military Cleanup Sites Listing SPILLS 90 SPILLS 90 data from FirstSearch

Other Ascertainable Records

..... Department of Defense Sites

SCRD DRYCLEANERS...... State Coalition for Remediation of Drycleaners Listing

US FIN ASSUR..... Financial Assurance Information

EPA WATCH LIST..... EPA WATCH LIST

2020 COR ACTION........... 2020 Corrective Action Program List

TSCA..... Toxic Substances Control Act

TRIS...... Toxic Chemical Release Inventory System

SSTS..... Section 7 Tracking Systems ROD...... Records Of Decision RMP..... Risk Management Plans

RAATS...... RCRA Administrative Action Tracking System

PRP...... Potentially Responsible Parties PADS...... PCB Activity Database System

ICIS______Integrated Compliance Information System
FTTS______FIFRA/ TSCA Tracking System - FIFRA (Federal Insecticide, Fungicide, & Rodenticide

Act)/TSCA (Toxic Substances Control Act)

..... Material Licensing Tracking System COAL ASH DOE...... Steam-Electric Plant Operation Data

COAL ASH EPA..... Coal Combustion Residues Surface Impoundments List

PCB TRANSFORMER PCB Transformer Registration Database

RADINFO...... Radiation Information Database

HIST FTTS..... FIFRA/TSCA Tracking System Administrative Case Listing

DOT OPS..... Incident and Accident Data

CONSENT...... Superfund (CERCLA) Consent Decrees

INDIAN RESERV..... Indian Reservations

FUSRAP..... Formerly Utilized Sites Remedial Action Program

UMTRA..... Uranium Mill Tailings Sites

LEAD SMELTERS..... Lead Smelter Sites

US AIRS...... Aerometric Information Retrieval System Facility Subsystem

US MINES..... Mines Master Index File ABANDONED MINES..... Abandoned Mines

FINDS_____Facility Index System/Facility Registry System ECHO..... Enforcement & Compliance History Information

FUELS PROGRAM..... EPA Fuels Program Registered Listing

CA BOND EXP. PLAN..... Bond Expenditure Plan CUPA Listings_____ CUPA Resources List EMI..... Emissions Inventory Data ENF..... Enforcement Action Listing

Financial Assurance_____ Financial Assurance Information Listing

HAZNET..... Facility and Manifest Data

ICE.....ICE

LOS ANGELES CO. HMS.... HMS: Street Number List

HWP..... EnviroStor Permitted Facilities Listing

HWT...... Registered Hazardous Waste Transporter Database

MINES..... Mines Site Location Listing

MWMP..... Medical Waste Management Program Listing

NPDES...... NPDES Permits Listing

PEST LIC...... Pesticide Regulation Licenses Listing

PROC...... Certified Processors Database
Notify 65...... Proposition 65 Records

LA Co. Site Mitigation...... Site Mitigation List

UIC_____UIC Listing

UIC GEO (GEOTRACKER)
WASTEWATER PITS..... Oil Wastewater Pits Listing
WDS..... Waste Discharge System

MILITARY PRIV SITES...... MILITARY PRIV SITES (GEOTRACKER)

PROJECT......PROJECT (GEOTRACKER)

WDR______ Waste Discharge Requirements Listing CIWQS______ California Integrated Water Quality System

CERS..... CERS

LOS ANGELES CO LF METHAMEThane Producing Landfills

EDR HIGH RISK HISTORICAL RECORDS

EDR Exclusive Records

EDR MGP..... EDR Proprietary Manufactured Gas Plants

EDR RECOVERED GOVERNMENT ARCHIVES

Exclusive Recovered Govt. Archives

RGA LF...... Recovered Government Archive Solid Waste Facilities List

RGA LUST...... Recovered Government Archive Leaking Underground Storage Tank

SURROUNDING SITES: SEARCH RESULTS

Surrounding sites were identified in the following databases.

Elevations have been determined from the USGS Digital Elevation Model and should be evaluated on a relative (not an absolute) basis. Relative elevation information between sites of close proximity should be field verified. Sites with an elevation equal to or higher than the target property have been differentiated below from sites with an elevation lower than the target property.

Page numbers and map identification numbers refer to the EDR Radius Map report where detailed data on individual sites can be reviewed.

Sites listed in **bold italics** are in multiple databases.

Unmappable (orphan) sites are not considered in the foregoing analysis.

STANDARD ENVIRONMENTAL RECORDS

Federal CERCLIS NFRAP site list

SEMS-ARCHIVE: SEMS-ARCHIVE (Superfund Enterprise Management System Archive) tracks sites that have no further interest under the Federal Superfund Program based on available information. The list was formerly known as the CERCLIS-NFRAP, renamed to SEMS ARCHIVE by the EPA in 2015. EPA may perform a minimal level of assessment work at a site while it is archived if site conditions change and/or new information becomes available. Archived sites have been removed and archived from the inventory of SEMS sites. Archived status indicates that, to the best of EPA's knowledge, assessment at a site has been completed and that EPA has determined no further steps will be taken to list the site on the National Priorities List (NPL), unless information indicates this decision was not appropriate or other considerations require a recommendation for listing at a later time. The decision does not necessarily mean that there is no hazard associated with a given site; it only means that based upon available information, the location is not judged to be potential NPL site.

A review of the SEMS-ARCHIVE list, as provided by EDR, and dated 04/11/2019 has revealed that there are 4 SEMS-ARCHIVE sites within approximately 0.5 miles of the target property.

Equal/Higher Elevation	Address	Direction / Distance	Map ID	Page
FASHION CLEANERS	834 FOOTHILL BOULEVA	WNW 1/4 - 1/2 (0.318 mi.)	J76	234
Lower Elevation	Address	Direction / Distance	Map ID	Page
PALACE CLEANERS BOW TIE CLEANING & L Site ID: 0905746 EPA Id: CAD981672660	510 1/2 FOOTHILL BOU 458 FOOTHILL BOULEVA	ESE 0 - 1/8 (0.103 mi.) ESE 1/8 - 1/4 (0.179 mi.)	D45 F57	148 188
CRYSTAL CLEANERS & A	444 FOOTHILL BOULEVA	ESE 1/8 - 1/4 (0.213 mi.)	H66	220

Federal RCRA generators list

RCRA-LQG: RCRAInfo is EPA's comprehensive information system, providing access to data supporting the Resource Conservation and Recovery Act (RCRA) of 1976 and the Hazardous and Solid Waste Amendments (HSWA) of 1984. The database includes selective information on sites which generate, transport, store, treat and/or dispose of hazardous waste as defined by the Resource Conservation and Recovery Act (RCRA). Large quantity generators (LQGs) generate over 1,000 kilograms (kg) of hazardous waste, or over 1 kg of acutely hazardous waste per month.

A review of the RCRA-LQG list, as provided by EDR, and dated 03/25/2019 has revealed that there are 2 RCRA-LQG sites within approximately 0.25 miles of the target property.

Equal/Higher Elevation	Address	Direction / Distance	Map ID	Page
CHEVRON 96368 EPA ID:: CAD983652587	623 FOOTHILL BLVD	NNW 0 - 1/8 (0.024 mi.)	B16	89
RITE AID NO 5529 EPA ID:: CAR000249235	647 FOOTHILL BLVD	NW 0 - 1/8 (0.077 mi.)	C25	117

RCRA-SQG: RCRAInfo is EPA's comprehensive information system, providing access to data supporting the Resource Conservation and Recovery Act (RCRA) of 1976 and the Hazardous and Solid Waste Amendments (HSWA) of 1984. The database includes selective information on sites which generate, transport, store, treat and/or dispose of hazardous waste as defined by the Resource Conservation and Recovery Act (RCRA). Small quantity generators (SQGs) generate between 100 kg and 1,000 kg of hazardous waste per month.

A review of the RCRA-SQG list, as provided by EDR, and dated 03/25/2019 has revealed that there are 4 RCRA-SQG sites within approximately 0.25 miles of the target property.

Lower Elevation	Address	Direction / Distance	Map ID	Page
FOOTHILL VW EPA ID:: CAD981688914	475 FOOTHILL	E 1/8 - 1/4 (0.168 mi.)	F50	157
BOW TIE CLEANING & L EPA ID:: CAD981672660	458 FOOTHILL BOULEVA	ESE 1/8 - 1/4 (0.179 mi.)	F57	188
CRYSTAL CLEANERS EPA ID:: CAR000016691	444 446 FOOTHILL BLV	ESE 1/8 - 1/4 (0.212 mi.)	H64	217
INDEPENDENT MERCEDES EPA ID:: CAD982318545	440 FOOTHILL BLVD	ESE 1/8 - 1/4 (0.232 mi.)	H71	226

State- and tribal - equivalent CERCLIS

ENVIROSTOR: The Department of Toxic Substances Control's (DTSC's) Site Mitigation and Brownfields Reuse Program's (SMBRP's) EnviroStor database identifies sites that have known contamination or sites for which there may be reasons to investigate further. The database includes the following site types: Federal Superfund sites (National Priorities List (NPL)); State Response, including Military Facilities and State Superfund; Voluntary Cleanup; and School sites. EnviroStor provides similar information to the information that was available in CalSites, and provides additional site information, including, but not limited to, identification of formerly-contaminated properties that have been released for reuse, properties where environmental deed restrictions have been recorded to prevent inappropriate land uses, and risk characterization information that is used to assess potential impacts to public health and the environment at contaminated sites.

A review of the ENVIROSTOR list, as provided by EDR, and dated 04/29/2019 has revealed that there are 5 ENVIROSTOR sites within approximately 1 mile of the target property.

Equal/Higher Elevation	Address	Direction / Distance	Map ID	Page
FASHION CLEANERS #2 Facility Id: 60002259 Status: Refer: Local Agency	834 FOOTHILL BLVD	WNW 1/4 - 1/2 (0.318 mi.)	J75	232
FLINTRIDGE CLEANERS Facility Id: 19170003 Status: Inactive - Action Required	1121 FOOTHILL BLVD	WNW 1/2 - 1 (0.726 mi.)	80	243
Lower Elevation	Address	Direction / Distance	Map ID	Page
NU WAY CLEANERS Facility Id: 60001695 Status: No Further Action	525 FOOTHILL BLVD.	E 0 - 1/8 (0.089 mi.)	D31	123
PALACE CLEANERS Facility Id: 60001684	510 FOOTHILL BLVD	ESE 0 - 1/8 (0.103 mi.)	D39	138

Status: Refer: EPA

CRYSTAL CLEANERS 444 FOOTHILL BLVD. ESE 1/8 - 1/4 (0.213 mi.) H67 221

Facility Id: 19530004

Status: Case Closed

Status: Inactive - Action Required

State and tribal leaking storage tank lists

LUST: Leaking Underground Storage Tank (LUST) Sites included in GeoTracker. GeoTracker is the Water Boards data management system for sites that impact, or have the potential to impact, water quality in California, with emphasis on groundwater.

A review of the LUST list, as provided by EDR, has revealed that there are 12 LUST sites within approximately 0.5 miles of the target property.

Equal/Higher Elevation	Address	Direction / Distance	Map ID	Page
LA CANADA CHEVRON Database: LUST, Date of Government Status: Open - Site Assessment Global Id: T10000003396	623 FOOTHILL BLVD ent Version: 12/10/2018	NNW 0 - 1/8 (0.024 mi.)	B12	66
CHEVRON 96368 Database: LUST, Date of Governmentatus: Completed - Case Closed Global Id: T0603703528	623 FOOTHILL BLVD ent Version: 12/10/2018	NNW 0 - 1/8 (0.024 mi.)	B16	89
CHEVRON #9-6368 Database: LUST REG 4, Date of Go Facility Id: I-09924 Status: Case Closed Global ID: T0603703528	623 FOOTHILL BLVD overnment Version: 09/07/2004	NNW 0 - 1/8 (0.024 mi.)	B17	97
CALIFORNIA TARGET #0 Database: LUST REG 4, Date of Go Database: LUST, Date of Governmentations: Completed - Case Closed Facility Id: I-20762 Status: Case Closed Global Id: T0603704457 Global ID: T0603704457		N 0 - 1/8 (0.069 mi.)	B23	111
UNOCAL #6395 FORMER Database: LUST REG 4, Date of Go Database: LUST, Date of Governmentations: Completed - Case Closed Facility Id: I-11059 Status: Case Closed Global Id: T0603703724 Global ID: T0603703724		NW 0 - 1/8 (0.102 mi.)	C35	132
MOBIL #11-GJ3 Database: LUST REG 4, Date of Go Database: LUST, Date of Governme Status: Completed - Case Closed Facility Id: I-03299		NW 1/4 - 1/2 (0.268 mi.)	174	229

Global Id: T0603702903 Global ID: T0603702903

SPORTS CHALET RENTAL 975 FOOTHILL BLVD WNW 1/4 - 1/2 (0.499 mi.) 79 240

Database: LUST REG 4, Date of Government Version: 09/07/2004 Database: LUST, Date of Government Version: 12/10/2018

Status: Completed - Case Closed

Facility Id: I-15019 Status: Case Closed Global Id: T0603704246 Global ID: T0603704246

Lower Elevation	Address	Direction / Distance	Map ID	Page
ARCO #1684 Database: LUST REG 4, Date of Gover Database: LUST, Date of Government \(\) Status: Completed - Case Closed Facility ld: I-01695 Status: Case Closed Global ld: T0603702795 Global ld: T0603763485 Global ID: T0603702795		ESE 0 - 1/8 (0.021 mi.)	A3	11
ATLANTIC RICHFIELD S Database: LUST REG 4, Date of Gover Facility Id: I-01695A Status: Pollution Characterization Global ID: T0603763485	550 FOOTHILL BLVD W. nment Version: 09/07/2004	ESE 0 - 1/8 (0.021 mi.)	A7	26
LA CANADA FIRESTONE Database: LUST, Date of Government \ Status: Completed - Case Closed Global Id: T0603723047	459 FOOTHILL BLVD /ersion: 12/10/2018	ESE 1/8 - 1/4 (0.193 mi.)	F62	197
CLAIRE BAILEY RESIDE Database: LUST REG 4, Date of Gover Facility Id: R-21777 Status: Case Closed Global ID: T0603705340	738 BERKSHIRE AVE nment Version: 09/07/2004	SSW 1/4 - 1/2 (0.448 mi.)	K77	237
CLAIRE BAILEY RESIDE Database: LUST, Date of Government \ Status: Completed - Case Closed Global Id: T0603705340	738 BERKSHIRE AVE Version: 12/10/2018	SSW 1/4 - 1/2 (0.448 mi.)	K78	238

CPS-SLIC: Cleanup Program Sites (CPS; also known as Site Cleanups [SC] and formerly known as Spills, Leaks, Investigations, and Cleanups [SLIC] sites) included in GeoTracker. GeoTracker is the Water Boards data management system for sites that impact, or have the potential to impact, water quality in California, with emphasis on groundwater.

A review of the CPS-SLIC list, as provided by EDR, has revealed that there is 1 CPS-SLIC site within approximately 0.5 miles of the target property.

	Lower Elevation	Address	Direction / Distance	Map ID	Page
	BOW TIE CLEANERS	458 FOOTHILL BLVD	ESE 1/8 - 1/4 (0.179 mi.)	F55	175
Database: SLIC REG 4, Date of Government Version: 11/17/2004					
	Database: CPS-SLIC Date of Governme				

Facility Status: Open - Inactive Facility Status: Site Assessment Global Id: SLT43668666

State and tribal registered storage tank lists

UST: The Underground Storage Tank database contains registered USTs. USTs are regulated under Subtitle I of the Resource Conservation and Recovery Act (RCRA). The data come from the State Water Resources Control Board's Hazardous Substance Storage Container Database.

A review of the UST list, as provided by EDR, has revealed that there are 3 UST sites within approximately 0.25 miles of the target property.

Equal/Higher Elevation	Address	Direction / Distance	Map ID	Page
CHEVRON USA SS 09636 Database: UST, Date of Governme Facility Id: 9924	623 FOOTHILL BLVD nt Version: 06/10/2019	NNW 0 - 1/8 (0.024 mi.)	B11	66
CHEVRON (STATION #96 Database: UST, Date of Governme Facility Id: LACoFA0011310	623 W FOOTHILL BLVD nt Version: 06/10/2019	NNW 0 - 1/8 (0.024 mi.)	B15	89
Lower Elevation	Address	Direction / Distance	Map ID	Page
LA CANADA ARCO Database: UST, Date of Governme Facility Id: 1695 Facility Id: LACoFA0011375	550 FOOTHILL BLVD nt Version: 06/10/2019	ESE 0 - 1/8 (0.021 mi.)	A5	24

ADDITIONAL ENVIRONMENTAL RECORDS

Local Lists of Hazardous waste / Contaminated Sites

CERS HAZ WASTE: List of sites in the California Environmental Protection Agency (CalEPA) Regulated Site Portal which fall under the Hazardous Chemical Management, Hazardous Waste Onsite Treatment, Household Hazardous Waste Collection, Hazardous Waste Generator, and RCRA LQ HW Generator programs.

A review of the CERS HAZ WASTE list, as provided by EDR, and dated 04/09/2019 has revealed that there are 12 CERS HAZ WASTE sites within approximately 0.25 miles of the target property.

Equal/Higher Elevation	Address	Direction / Distance	Map ID	Page
CHEVRON (STATION #96	623 W FOOTHILL BLVD	NNW 0 - 1/8 (0.024 mi.)	B13	71
VONS COMPANIES INC	635 FOOTHILL BLVD	N 0 - 1/8 (0.069 mi.)	B21	100
RITE AID #5529	647 FOOTHILL BLVD	NW 0 - 1/8 (0.077 mi.)	C24	114
TJ MAXX 0790	663 FOOTHILL BLVD	NNW 0 - 1/8 (0.120 mi.)	E49	153
LA CANADA AUTO REPAI	743 FOOTHILL BLVD	NW 1/8 - 1/4 (0.206 mi.)	G63	212
Lower Elevation	Address	Direction / Distance	Map ID	Page
ARCO #1684	550 W FOOTHILL BLVD	ESE 0 - 1/8 (0.021 mi.)	A8	27
ALBERTO RODRIGUEZ	550 FOOTHILL BLVD	ESE 0 - 1/8 (0.021 mi.)	A10	60

Lower Elevation	Address	Direction / Distance	Map ID	Page
RALPHS GROCERY #55	521 W FOOTHILL BLVD	E 0 - 1/8 (0.090 mi.)	D33	125
PALACE CLEANERS	510 FOOTHILL 1/2 BLV	ESE 0 - 1/8 (0.103 mi.)	D40	139
FOOTHILL VW	475 FOOTHILL	E 1/8 - 1/4 (0.168 mi.)	F50	157
BOW TIE CLEANERS	458 FOOTHILL BLVD	ESE 1/8 - 1/4 (0.179 mi.)	F55	175
LA CANADA FIRESTONE	459 FOOTHILL BLVD	ESE 1/8 - 1/4 (0.193 mi.)	F62	197

Local Lists of Registered Storage Tanks

SWEEPS UST: Statewide Environmental Evaluation and Planning System. This underground storage tank listing was updated and maintained by a company contacted by the SWRCB in the early 1990's. The listing is no longer updated or maintained. The local agency is the contact for more information on a site on the SWEEPS list.

A review of the SWEEPS UST list, as provided by EDR, and dated 06/01/1994 has revealed that there are 3 SWEEPS UST sites within approximately 0.25 miles of the target property.

Equal/Higher Elevation	Address	Direction / Distance	Map ID	Page
UNOCAL #6395 FORMER Status: A Tank Status: A Comp Number: 11059	700 FOOTHILL BLVD	NW 0 - 1/8 (0.102 mi.)	C35	132
Lower Elevation	Address	Direction / Distance	Map ID	Page
ARCO #1684 Status: A Tank Status: A Comp Number: 1695	550 W FOOTHILL BLVD	ESE 0 - 1/8 (0.021 mi.)	A8	27
FOOTHILL VW Comp Number: 2828	475 FOOTHILL	E 1/8 - 1/4 (0.168 mi.)	F50	157

HIST UST: Historical UST Registered Database.

A review of the HIST UST list, as provided by EDR, and dated 10/15/1990 has revealed that there are 6 HIST UST sites within approximately 0.25 miles of the target property.

Equal/Higher Elevation	Address	Direction / Distance	Map ID	Page
96368 Facility Id: 00000062876	623 FOOTHILL BLVD	NNW 0 - 1/8 (0.024 mi.)	B18	98
UNOCAL #6395 FORMER Facility Id: 00000007828	700 FOOTHILL BLVD	NW 0 - 1/8 (0.102 mi.)	C35	132
UNION OIL 6395 Facility Id: 00000061022	700 FOOTHILL BLVD	NW 0 - 1/8 (0.102 mi.)	C37	137
Lower Elevation	Address	Direction / Distance	Map ID	Page
BP WEST COAST PRODUC ALBERTO RODRIGUEZ	550 W FOOTHILL BLVD 550 FOOTHILL BLVD	ESE 0 - 1/8 (0.021 mi.) ESE 0 - 1/8 (0.021 mi.)	A9 A10	58 60

Facility Id: 00000026602

FOOTHILL VW 475 FOOTHILL E 1/8 - 1/4 (0.168 mi.) F50 157

Facility Id: 00000064133

CERS TANKS: List of sites in the California Environmental Protection Agency (CalEPA) Regulated Site Portal which fall under the Aboveground Petroleum Storage and Underground Storage Tank regulatory programs.

A review of the CERS TANKS list, as provided by EDR, and dated 04/09/2019 has revealed that there are 2 CERS TANKS sites within approximately 0.25 miles of the target property.

Equal/Higher Elevation	Address	Direction / Distance	Map ID	Page
CHEVRON (STATION #96	623 W FOOTHILL BLVD	NNW 0 - 1/8 (0.024 mi.)	B13	71
Lower Elevation	Address	Direction / Distance	Map ID	Page
ARCO #1684	550 W FOOTHILL BLVD	ESE 0 - 1/8 (0.021 mi.)	A8	27

CA FID UST: The Facility Inventory Database contains active and inactive underground storage tank locations. The source is the State Water Resource Control Board.

A review of the CA FID UST list, as provided by EDR, and dated 10/31/1994 has revealed that there is 1 CA FID UST site within approximately 0.25 miles of the target property.

Lower Elevation	Address	Direction / Distance	Map ID	Page
FOOTHILL VW Facility Id: 19024178	475 FOOTHILL	E 1/8 - 1/4 (0.168 mi.)	F50	157
Status: I				

Other Ascertainable Records

RCRA NonGen / NLR: RCRAInfo is EPA's comprehensive information system, providing access to data supporting the Resource Conservation and Recovery Act (RCRA) of 1976 and the Hazardous and Solid Waste Amendments (HSWA) of 1984. The database includes selective information on sites which generate, transport, store, treat and/or dispose of hazardous waste as defined by the Resource Conservation and Recovery Act (RCRA). Non-Generators do not presently generate hazardous waste.

A review of the RCRA NonGen / NLR list, as provided by EDR, and dated 03/25/2019 has revealed that there are 16 RCRA NonGen / NLR sites within approximately 0.25 miles of the target property.

Equal/Higher Elevation	Address	Direction / Distance	Map ID	Page
GELSON'S MARKETS EPA ID:: CAL000410961	635 FOOTHILL BLVD	N 0 - 1/8 (0.069 mi.)	B22	110
FLINTRIDGE DENTAL ST EPA ID:: CAL000440955	4542 RINETTI LN	N 0 - 1/8 (0.117 mi.)	47	150
TJ MAXX 0790 EPA ID:: CAL000382925	663 FOOTHILL BLVD	NNW 0 - 1/8 (0.120 mi.)	E48	151
CHASE BANK, FLINTRID	749 E FOOTHILL BLVD	NW 1/8 - 1/4 (0.214 mi.)	G68	223

EPA ID:: CAC003000378				
PEDRO ROMERO DDS, IN EPA ID:: CAL000376944	747 FOOTHILL BLVD	NW 1/8 - 1/4 (0.216 mi.)	G69	224
ASTRID SOEGAARD DMD EPA ID:: CAL000181772	747 FOOTHILL BLVD ST	NW 1/8 - 1/4 (0.216 mi.)	G70	225
Lower Elevation	Address	Direction / Distance	Map ID	Page
LA CANADA ARCO EPA ID:: CAL000300317	550 FOOTHILL BLVD	ESE 0 - 1/8 (0.021 mi.)	A1	9
FIRSTELEMENT FUEL IN EPA ID:: CAL000406183	550 FOOTHILL BLVD	ESE 0 - 1/8 (0.021 mi.)	A6	25
RALPHS GROCERY #55 EPA ID:: CAD981580780	521 W FOOTHILL BLVD	E 0 - 1/8 (0.090 mi.)	D32	124
PALACE CLEANERS EPA ID:: CAL000434349	510 1/2 FOOTHILL BLV	ESE 0 - 1/8 (0.103 mi.)	D44	147
AARON BROTHERS #0275 EPA ID:: CAL000407532	475 FOOTHILL BLVD	E 1/8 - 1/4 (0.168 mi.)	F51	170
PETCO STORE #577 EPA ID:: CAL000388142	475 FOOTHILL BLVD	E 1/8 - 1/4 (0.168 mi.)	F52	171
TRADER JOES 042 EPA ID:: CAL000435371	475 FOOTHILL BLVD	E 1/8 - 1/4 (0.168 mi.)	F53	173
BOW-TIE CLEANERS EPA ID:: CAL000308557	458 FOOTHILL BLVD	ESE 1/8 - 1/4 (0.179 mi.)	F58	193
LA CANADA TIRE EPA ID:: CAL913403331	459 FOOTHILL BLVD	ESE 1/8 - 1/4 (0.193 mi.)	F61	196
MESSNER, ERNIE EPA ID:: CAC002966693	4556 VINETA AVE	ENE 1/8 - 1/4 (0.239 mi.)	72	228

FUDS: The Listing includes locations of Formerly Used Defense Sites Properties where the US Army Corps Of Engineers is actively working or will take necessary cleanup actions.

A review of the FUDS list, as provided by EDR, and dated 03/07/2019 has revealed that there is 1 FUDS site within approximately 1 mile of the target property.

Equal/Higher Elevation	Address	Direction / Distance	Map ID	Page
JET PROPULSION LAB		E 1/2 - 1 (0.964 mi.)	81	255

Cortese: The sites for the list are designated by the State Water Resource Control Board (LUST), the Integrated Waste Board (SWF/LS), and the Department of Toxic Substances Control (Cal-Sites).

A review of the Cortese list, as provided by EDR, and dated 03/25/2019 has revealed that there is 1 Cortese site within approximately 0.5 miles of the target property.

Equal/Higher Elevation	Address	Direction / Distance	Map ID	Page
LA CANADA CHEVRON	623 FOOTHILL BLVD	NNW 0 - 1/8 (0.024 mi.)	B12	66
Cleanup Status: OPEN - SITE ASSES	SMENT			

DRYCLEANERS: A list of drycleaner related facilities that have EPA ID numbers. These are facilities with certain SIC codes: power laundries, family and commercial; garment pressing and cleaners' agents; linen supply; coin-operated laundries and cleaning; drycleaning plants except rugs; carpet and upholster cleaning; industrial launderers; laundry and garment services.

A review of the DRYCLEANERS list, as provided by EDR, has revealed that there are 12 DRYCLEANERS sites within approximately 0.25 miles of the target property.

Equal/Higher Elevation	Address	Direction / Distance	Map ID	Page
REGAL DRY CLEANERS Database: DRYCLEAN SOUTH COA	0.0.00	,	C27	121
Lower Elevation	Address	Direction / Distance	Map ID	Page
PALACE CLEANERS Database: DRYCLEAN SOUTH COA	510 FOOTHILL 1/2 BLV AST, Date of Government Version: 03	,	D38	138
PALACE CLEANERS Database: DRYCLEAN SOUTH COA	510 FOOTHILL 1/2 BLV AST, Date of Government Version: 03	ESE 0 - 1/8 (0.103 mi.) 3/19/2019	D40	139
PALACE CLEANER, YONG Database: DRYCLEAN SOUTH COA	510 FOOTHILL 1/2 BLV AST, Date of Government Version: 03	,	D41	144
PALACE CLEANERS & LA Database: DRYCLEANERS, Date of EPA ld: CAL000434349	510 1/2 FOOTHILL BLV Government Version: 03/01/2019	ESE 0 - 1/8 (0.103 mi.)	D42	145
PALACE CLEANERS Database: DRYCLEANERS, Date of EPA ld: CAL000015633	510 1/2 FOOTHILL BOU Government Version: 03/01/2019	ESE 0 - 1/8 (0.103 mi.)	D45	148
BOW TIE CLEANERS, YU Database: DRYCLEAN SOUTH COA	100 T OOTHILL BLVB	ESE 1/8 - 1/4 (0.179 mi.) 3/19/2019	F54	174
BOW TIE CLEANERS Database: DRYCLEANERS, Date of EPA Id: CAL000280183 EPA Id: CAD981672660 EPA Id: CAL000308557	458 FOOTHILL BLVD Government Version: 03/01/2019	ESE 1/8 - 1/4 (0.179 mi.)	F55	175
BOWTIE CLEANERS, HEE Database: DRYCLEAN SOUTH COA	458 FOOTHILL BLVD AST, Date of Government Version: 03	,, . (*,	F56	188
BOW-TIE CLEANING & L Database: DRYCLEAN SOUTH COA	458 FOOTHILL BLVD AST, Date of Government Version: 03		F59	194
BOW TIE CLEANERS, YO Database: DRYCLEAN SOUTH COA	458 FOOTHILL BLVD AST, Date of Government Version: 03	ESE 1/8 - 1/4 (0.179 mi.) 3/19/2019	F60	195
CRYSTAL CLEANER, NAN Database: DRYCLEAN SOUTH COA		ESE 1/8 - 1/4 (0.213 mi.) 3/19/2019	H65	220

HIST CORTESE: The sites for the list are designated by the State Water Resource Control Board [LUST], the Integrated Waste Board [SWF/LS], and the Department of Toxic Substances Control [CALSITES]. This listing is no longer updated by the state agency.

A review of the HIST CORTESE list, as provided by EDR, and dated 04/01/2001 has revealed that there are 7 HIST CORTESE sites within approximately 0.5 miles of the target property.

Equal/Higher Elevation	Address	Direction / Distance	Map ID	Page
CHEVRON 96368	623 FOOTHILL BLVD	NNW 0 - 1/8 (0.024 mi.)	B16	89

Reg Id: I-09924				
CALIFORNIA TARGET #0 Reg ld: I-20762	635 FOOTHILL BLVD E	N 0 - 1/8 (0.069 mi.)	B23	111
UNOCAL #6395 FORMER Reg Id: I-11059	700 FOOTHILL BLVD	NW 0 - 1/8 (0.102 mi.)	C35	132
MOBIL #11-GJ3 Reg Id: I-03299	801 FOOTHILL	NW 1/4 - 1/2 (0.268 mi.)	173	229
SPORTS CHALET RENTAL Reg Id: I-15019	975 FOOTHILL BLVD	WNW 1/4 - 1/2 (0.499 mi.)	79	240
Lower Elevation	Address	Direction / Distance	Map ID	Page
ARCO #1684 Reg ld: I-01695	550 FOOTHILL	ESE 0 - 1/8 (0.021 mi.)	A2	10
CLAIRE BAILEY RESIDE Reg Id: R-2177	738 BERKSHIRE AVE	SSW 1/4 - 1/2 (0.448 mi.)	K78	238

WIP: Well Investigation Program case in the San Gabriel and San Fernando Valley area.

A review of the WIP list, as provided by EDR, and dated 07/03/2009 has revealed that there is 1 WIP site within approximately 0.25 miles of the target property.

Lower Elevation	Address	Direction / Distance	Map ID	Page
B & Z TRUCK BODIES I Facility Status: Historical	501 W FOOTHILL BLVD	E 0 - 1/8 (0.089 mi.)	D29	122

EDR HIGH RISK HISTORICAL RECORDS

EDR Exclusive Records

EDR Hist Auto: EDR has searched selected national collections of business directories and has collected listings of potential gas station/filling station/service station sites that were available to EDR researchers. EDR's review was limited to those categories of sources that might, in EDR's opinion, include gas station/filling station/service station establishments. The categories reviewed included, but were not limited to gas, gas station, gasoline station, filling station, auto, automobile repair, auto service station, service station, etc. This database falls within a category of information EDR classifies as "High Risk Historical Records", or HRHR. EDR's HRHR effort presents unique and sometimes proprietary data about past sites and operations that typically create environmental concerns, but may not show up in current government records searches.

A review of the EDR Hist Auto list, as provided by EDR, has revealed that there are 5 EDR Hist Auto sites within approximately 0.125 miles of the target property.

Equal/Higher Elevation	Address	Direction / Distance	Map ID	Page
JENSEN ROBERT	623 FOOTHILL BLVD	NNW 0 - 1/8 (0.024 mi.)	B14	88
SPORT CHALET INC	551 FOOTHILL BLVD	ENE 0 - 1/8 (0.030 mi.)	A19	99
KOTT'S BILL UNION SE	700 FOOTHILL BLVD	NW 0 - 1/8 (0.102 mi.)	C36	137
JONES HARRY CHEVRON	704 FOOTHILL BLVD	NW 0 - 1/8 (0.106 mi.)	C46	150
Lower Elevation	Address	Direction / Distance	Map ID	Page
BURKHALTER'S ARCO SE	550 FOOTHILL BLVD	ESE 0 - 1/8 (0.021 mi.)	A4	23

EDR Hist Cleaner: EDR has searched selected national collections of business directories and has collected listings of potential dry cleaner sites that were available to EDR researchers. EDR's review was limited to those categories of sources that might, in EDR's opinion, include dry cleaning establishments. The categories reviewed included, but were not limited to dry cleaners, cleaners, laundry, laundromat, cleaning/laundry, wash & dry etc. This database falls within a category of information EDR classifies as "High Risk Historical Records", or HRHR. EDR's HRHR effort presents unique and sometimes proprietary data about past sites and operations that typically create environmental concerns, but may not show up in current government records searches.

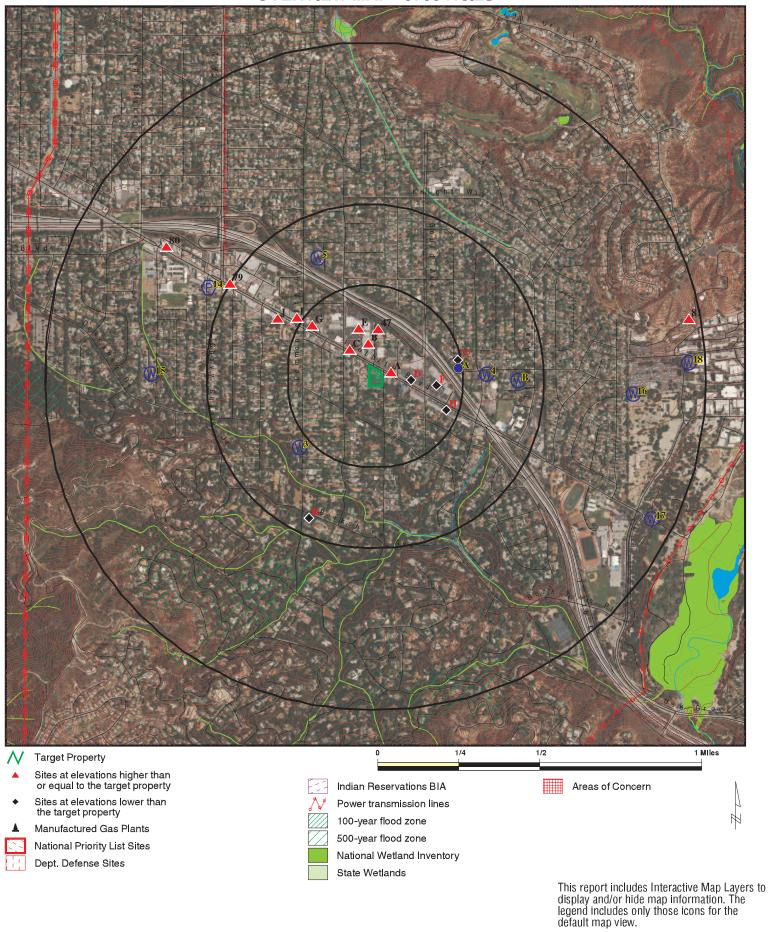
A review of the EDR Hist Cleaner list, as provided by EDR, has revealed that there are 6 EDR Hist Cleaner sites within approximately 0.125 miles of the target property.

Equal/Higher Elevation	Address	Direction / Distance	Map ID	Page
FANSET CLEAERS & LAU	649 FOOTHILL BLVD	NW 0 - 1/8 (0.078 mi.)	C26	120
Lower Elevation	Address	Direction / Distance	Map ID	Page
ETHAN L CLEANERS	542 FOOTHILL	ESE 0 - 1/8 (0.041 mi.)	A20	100
NU WAY CLEANERS	525 FOOTHILL BLVD	E 0 - 1/8 (0.089 mi.)	D28	122
NU WAY CLEANERS	527 FOOTHILL BLVD	E 0 - 1/8 (0.089 mi.)	D30	122
LA CANADA POLY CLEAN	516 FOOTHILL BLVD	ESE 0 - 1/8 (0.093 mi.)	D34	131
PALACE CLEANERS	510 FOOTHILL BLVD	ESE 0 - 1/8 (0.103 mi.)	D43	146

EXECUTIVE SUMMARY

There were no unmapped sites in this report.

OVERVIEW MAP - 5755413.2S



SITE NAME: 045.01384 600 W FOOTHILL BLVD ADDRESS: 600 W FOOTHILL BLVD

LA CANADA FLINTRIDGE CA 91011 LAT/LONG: 34.200137 / 118.191936 CLIENT: EFI Global Inc. CONTACT: Natalie Penado INQUIRY#: 5755413.2s

DATE: August 16, 2019 8:50 am

DETAIL MAP - 5755413.2S



CLIENT: CONTACT: EFI Global Inc. Natalie Penado 5755413.2s INQUIRY#: August 16, 2019 8:52 am DATE:

Copyright © 2019 EDR, Inc. © 2015 TomTom Rel. 2015.

LA CANADA FLINTRIDGE CA 91011

Database	Search Distance (Miles)	Target Property	< 1/8	1/8 - 1/4	1/4 - 1/2	1/2 - 1	> 1	Total Plotted
STANDARD ENVIRONMEN	TAL RECORDS							
Federal NPL site list								
NPL Proposed NPL NPL LIENS	1.000 1.000 1.000		0 0 0	0 0 0	0 0 0	0 0 0	NR NR NR	0 0 0
Federal Delisted NPL sit	e list							
Delisted NPL	1.000		0	0	0	0	NR	0
Federal CERCLIS list								
FEDERAL FACILITY SEMS	0.500 0.500		0 0	0 0	0 0	NR NR	NR NR	0 0
Federal CERCLIS NFRA	P site list							
SEMS-ARCHIVE	0.500		1	2	1	NR	NR	4
Federal RCRA CORRAC	TS facilities li	st						
CORRACTS	1.000		0	0	0	0	NR	0
Federal RCRA non-COR	RACTS TSD f	acilities list						
RCRA-TSDF	0.500		0	0	0	NR	NR	0
Federal RCRA generator	rs list							
RCRA-LQG RCRA-SQG RCRA-CESQG	0.250 0.250 0.250		2 0 0	0 4 0	NR NR NR	NR NR NR	NR NR NR	2 4 0
Federal institutional controls / engineering controls registries								
LUCIS US ENG CONTROLS US INST CONTROL	0.500 0.500 0.500		0 0 0	0 0 0	0 0 0	NR NR NR	NR NR NR	0 0 0
Federal ERNS list								
ERNS	TP		NR	NR	NR	NR	NR	0
State- and tribal - equiva	alent NPL							
RESPONSE	1.000		0	0	0	0	NR	0
State- and tribal - equiva	alent CERCLIS	6						
ENVIROSTOR	1.000		2	1	1	1	NR	5
State and tribal landfill a solid waste disposal site								
SWF/LF	0.500		0	0	0	NR	NR	0
State and tribal leaking	storage tank l	ists						
LUST	0.500		7	1	4	NR	NR	12

Database	Search Distance (Miles)	Target Property	< 1/8	1/8 - 1/4	1/4 - 1/2	1/2 - 1	> 1	Total Plotted
INDIAN LUST CPS-SLIC	0.500 0.500		0	0 1	0 0	NR NR	NR NR	0 1
State and tribal registere	ed storage tar	nk lists						
FEMA UST UST AST INDIAN UST	0.250 0.250 0.250 0.250		0 3 0 0	0 0 0 0	NR NR NR NR	NR NR NR NR	NR NR NR NR	0 3 0 0
State and tribal voluntary	y cleanup site	es						
INDIAN VCP VCP	0.500 0.500		0 0	0 0	0 0	NR NR	NR NR	0 0
State and tribal Brownfie	elds sites							
BROWNFIELDS	0.500		0	0	0	NR	NR	0
ADDITIONAL ENVIRONMEN	ITAL RECORD	<u>s</u>						
Local Brownfield lists								
US BROWNFIELDS	0.500		0	0	0	NR	NR	0
Local Lists of Landfill / Solid Waste Disposal Sites								
WMUDS/SWAT SWRCY HAULERS INDIAN ODI ODI DEBRIS REGION 9 IHS OPEN DUMPS	0.500 0.500 TP 0.500 0.500 0.500 0.500		0 0 NR 0 0 0	0 0 NR 0 0 0	0 0 NR 0 0 0	NR NR NR NR NR NR	NR NR NR NR NR NR	0 0 0 0 0 0
Local Lists of Hazardous waste / Contaminated Sites								
AOCONCERN US HIST CDL HIST Cal-Sites SCH CDL Toxic Pits CERS HAZ WASTE US CDL PFAS	1.000 TP 1.000 0.250 TP 1.000 0.250 TP 0.500		0 NR 0 0 NR 0 8 NR	0 NR 0 0 NR 0 4 NR	0 NR 0 NR NR 0 NR NR	0 NR 0 NR NR 0 NR NR	NR NR NR NR NR NR NR	0 0 0 0 0 0 0 12 0
Local Lists of Registered Storage Tanks								
SWEEPS UST HIST UST CERS TANKS CA FID UST	0.250 0.250 0.250 0.250		2 5 2 0	1 1 0 1	NR NR NR NR	NR NR NR NR	NR NR NR NR	3 6 2 1
Local Land Records								
LIENS	TP		NR	NR	NR	NR	NR	0

Database	Search Distance (Miles)	Target Property	< 1/8	1/8 - 1/4	1/4 - 1/2	1/2 - 1	> 1	Total Plotted
LIENS 2 DEED	TP 0.500		NR 0	NR 0	NR 0	NR NR	NR NR	0 0
Records of Emergency I	Release Repo	rts						
HMIRS CHMIRS LDS MCS SPILLS 90	TP TP TP TP TP		NR NR NR NR NR	NR NR NR NR NR	NR NR NR NR NR	NR NR NR NR NR	NR NR NR NR NR	0 0 0 0
Other Ascertainable Rec	cords							
RCRA NonGen / NLR FUDS DOD SCRD DRYCLEANERS US FIN ASSUR EPA WATCH LIST 2020 COR ACTION TSCA TRIS SSTS ROD RMP RAATS PRP PADS ICIS FTTS MLTS COAL ASH DOE COAL ASH DOE COAL ASH EPA PCB TRANSFORMER RADINFO HIST FTTS DOT OPS CONSENT INDIAN RESERV FUSRAP UMTRA LEAD SMELTERS US AIRS US MINES	0.250 1.000 1.000 0.500 TP TP 0.250 TP TP TP 1.000 TP		7 0 0 0 NR	9 0 0 0 RR 0 RRR 0 RR RR RR RR O RR RR O O O O	NOOORRRRRRORRRRRRORRROOOORRRR	NR 1 0 R R R R R R O R R R R R R R R R R R R	NR NR R R R R R R R R R R R R R R R R R	16 1 0 0 0 0 0 0 0 0 0 0 0 0 0 0 0 0 0 0
ABANDONED MINES FINDS ECHO UXO DOCKET HWC FUELS PROGRAM CA BOND EXP. PLAN Cortese CUPA Listings	0.250 TP TP 1.000 TP 0.250 1.000 0.500 0.250		0 NR NR 0 NR 0 1	0 NR NR 0 NR 0 0	NR NR NR O NR NR O O	NR NR NR 0 NR NR NR	NR NR NR NR NR NR NR	0 0 0 0 0 0 0 1

Database	Search Distance (Miles)	Target Property	< 1/8	1/8 - 1/4	1/4 - 1/2	1/2 - 1	> 1	Total Plotted
DRYCLEANERS	0.250		6	6	NR	NR	NR	12
EMI	TP		NR	NR	NR	NR	NR	0
ENF	TP		NR	NR	NR	NR	NR	0
Financial Assurance	TP		NR	NR	NR	NR	NR	0
HAZNET	TP		NR	NR	NR	NR	NR	0
ICE	TP		NR	NR	NR	NR	NR	0
HIST CORTESE	0.500		4	0	3	NR	NR	7
LOS ANGELES CO. HMS	TP		NR	NR	NR	NR	NR	0
HWP	1.000		0	0	0	0	NR	0
HWT	0.250		0	0	NR NR	NR	NR	0
MINES MWMP	0.250 0.250		0 0	0 0	NR NR	NR NR	NR NR	0 0
NPDES	0.230 TP		NR	NR	NR	NR	NR	0
PEST LIC	TP		NR	NR	NR	NR	NR	0
PROC	0.500		0	0	0	NR	NR	Ö
Notify 65	1.000		0	Ō	Ō	0	NR	Ö
LA Co. Site Mitigation	TP		NR	NR	NR	NR	NR	0
UIC	TP		NR	NR	NR	NR	NR	0
UIC GEO	TP		NR	NR	NR	NR	NR	0
WASTEWATER PITS	0.500		0	0	0	NR	NR	0
WDS	TP		NR	NR	NR	NR	NR	0
WIP	0.250		1	0	NR	NR	NR	1
MILITARY PRIV SITES PROJECT	TP TP		NR NR	NR NR	NR NR	NR NR	NR NR	0 0
WDR	TP		NR	NR	NR	NR	NR	0
CIWQS	TP		NR	NR	NR	NR	NR	0
CERS	TP		NR	NR	NR	NR	NR	0
NON-CASE INFO	TP		NR	NR	NR	NR	NR	Ö
OTHER OIL GAS	TP		NR	NR	NR	NR	NR	Ö
PROD WATER PONDS	TP		NR	NR	NR	NR	NR	0
SAMPLING POINT	TP		NR	NR	NR	NR	NR	0
WELL STIM PROJ	TP		NR	NR	NR	NR	NR	0
LOS ANGELES CO LF ME	THOA560EO		0	0	0	NR	NR	0
EDR HIGH RISK HISTORICAL	RECORDS							
EDR Exclusive Records								
EDR MGP	1.000		0	0	0	0	NR	0
EDR Hist Auto	0.125		5	NR	NR	NR	NR	5
EDR Hist Cleaner	0.125		6	NR	NR	NR	NR	6
EDR RECOVERED GOVERNMENT ARCHIVES								
Exclusive Recovered Gov								
RGA LF	TP		NR	NR	NR	NR	NR	0
RGA LUST	TP		NR	NR	NR	NR	NR	0
- Totals		0	62	31	9	2	0	104

Search

Distance (Miles)

Target Property

< 1/8 1/8 - 1/4

1/4 - 1/2

1/2 - 1

> 1

Total Plotted

NOTES:

Database

TP = Target Property

NR = Not Requested at this Search Distance

Sites may be listed in more than one database

Direction Distance

Elevation Site Database(s) EPA ID Number

A1 LA CANADA ARCO RCRA NonGen / NLR 1024812549
ESE 550 FOOTHILL BLVD CAL000300317

ESE 550 FOOTHILL BLVD < 1/8 LA CANADA, CA 91011

0.021 mi.

112 ft. Site 1 of 12 in cluster A

Relative: RCRA NonGen / NLR:

Lower Date form received by agency: 11/14/2005

Actual: Facility name: LA CANADA ARCO
1212 ft. Facility address: 550 FOOTHILL BLVD

LA CANADA, CA 91011-3506

EPA ID: CAL000300317
Contact: DAVID JENSEN
Contact address: 550 FOOTHILL BLVD

LA CANADA, CA 91011

Contact country: Not reported Contact telephone: 818-790-5520

Contact email: ARCO01684@GMAIL.COM

EPA Region: 09

Classification: Non-Generator

Description: Handler: Non-Generators do not presently generate hazardous waste

Owner/Operator Summary:

Owner/Op end date:

Owner/operator address: FOOTHILL 550 INC
Owner/operator address: 550 FOOTHILL BLVD

LA CANADA, CA 91011

Not reported

Owner/operator country: Not reported Owner/operator telephone: 818-790-5520 Owner/operator email: Not reported Owner/operator fax: Not reported Owner/operator extension: Not reported Legal status: Other Owner/Operator Type: Owner Owner/Op start date: Not reported

Owner/operator name: DAVID JENSEN
Owner/operator address: 550 FOOTHILL BLVD
LA CANADA, CA 91011

Owner/operator country: Not reported 818-790-5520 Owner/operator telephone: Owner/operator email: Not reported Owner/operator fax: Not reported Owner/operator extension: Not reported Legal status: Other Operator Owner/Operator Type: Owner/Op start date: Not reported Owner/Op end date: Not reported

Handler Activities Summary:

U.S. importer of hazardous waste: No Mixed waste (haz. and radioactive): No Recycler of hazardous waste: No Transporter of hazardous waste: Yes Treater, storer or disposer of HW: No Underground injection activity: No On-site burner exemption: No Furnace exemption: No

Direction Distance

EDR ID Number Elevation Site Database(s) **EPA ID Number**

LA CANADA ARCO (Continued)

1024812549

Used oil fuel burner: No Used oil processor: No User oil refiner: No Used oil fuel marketer to burner: No Used oil Specification marketer: No Used oil transfer facility: No Used oil transporter: No

No violations found Violation Status:

ARCO #1684 S100219849 **A2** CHMIRS **ESE** 550 FOOTHILL **HIST CORTESE** N/A

< 1/8 LA CANADA, CA 91011

0.021 mi.

112 ft. Site 2 of 12 in cluster A

CHMIRS: Relative: Lower Name: Not reported Address: 550 FOOTHILL Actual:

LA CANADA, CA 91011-3506 1212 ft. City,State,Zip:

OES Incident Number: 010799 OES notification: Not reported OES Date: Not reported OES Time: Not reported **Date Completed:** 16-MAY-90

Property Use: 500 Agency Id Number: 19110 Agency Incident Number: V-85 Time Notified: 1941 Time Completed: 2140 Surrounding Area: 500 **Estimated Temperature:** 70 **Property Management:** More Than Two Substances Involved?: Ν Resp Agncy Personel # Of Decontaminated: 0 Responding Agency Personel # Of Injuries: Responding Agency Personel # Of Fatalities: 0 Others Number Of Decontaminated: 0 Others Number Of Injuries: 0 Others Number Of Fatalities:

Vehicle Make/year: Not reported Vehicle License Number: Not reported Vehicle State: Not reported Vehicle Id Number: Not reported CA DOT PUC/ICC Number: Not reported Company Name: Not reported

CAPR. JOHN EVERETT HM-76 Reporting Officer Name/ID:

Report Date: 18-MAY-90 Facility Telephone: 213 267-2401 Waterway Involved: Not reported Not reported Waterway: Spill Site: Not reported Cleanup By: Not reported Containment: Not reported What Happened: Not reported Type: Not reported Measure: Not reported Other: Not reported Date/Time: Not reported

Direction Distance

EDR ID Number Elevation Site Database(s) **EPA ID Number**

ARCO #1684 (Continued) S100219849

Year: 88-92 Not reported Agency: Incident Date: 16-MAY-90 Admin Agency: Not reported Amount: Not reported Not reported Contained: Not reported Site Type: E Date: 15-MAY-91 Substance: Not reported Unknown: Not reported Substance #2: Not reported Substance #3: Not reported Evacuations: Not reported Number of Injuries: Not reported Number of Fatalities: Not reported #1 Pipeline: Not reported #2 Pipeline: Not reported #3 Pipeline: Not reported #1 Vessel >= 300 Tons: Not reported #2 Vessel >= 300 Tons: Not reported #3 Vessel >= 300 Tons: Not reported Evacs: Not reported Injuries: Not reported Fatals: Not reported

Comments:

Description: Not reported

HIST CORTESE:

edr_fname: ARCO #1684 edr_fadd1: 550 FOOTHILL City,State,Zip: LA CANADA, CA 91011

Region: **CORTESE** Facility County Code: 19 Reg By: **LTNKA** I-01695 Reg Id:

ARCO #1684 LUST S105051320 550 FOOTHILL BLVD W **CERS** N/A

LA CANADA-FLINTRIDGE, CA 91011 < 1/8

0.021 mi.

А3 **ESE**

112 ft. Site 3 of 12 in cluster A

LUST: Relative: Lower ARCO #1684 Name:

Address: 550 FOOTHILL BLVD W Actual:

City, State, Zip: LA CANADA-FLINTRIDGE, CA 91011 1212 ft.

Lead Agency: LOS ANGELES RWQCB (REGION 4)

Case Type: **LUST Cleanup Site**

Geo Track: http://geotracker.waterboards.ca.gov/profile_report.asp?global_id=T0603702795

Global Id: T0603702795 34.2000021 Latitude: Longitude: -118.1909314

Status: Completed - Case Closed

Status Date: 12/19/1996 Case Worker: Not reported RB Case Number: I-01695

LOS ANGELES COUNTY Local Agency:

Direction Distance

Elevation Site Database(s) EPA ID Number

ARCO #1684 (Continued) \$105051320

File Location: Not reported Local Case Number: Not reported

Potential Media Affect: Aquifer used for drinking water supply

Potential Contaminants of Concern: Gasoline Site History: Not reported

LUST:

Global Id: T0603702795

Contact Type: Local Agency Caseworker

Contact Name: JOHN AWUJO

Organization Name: LOS ANGELES COUNTY Address: 900 S FREMONT AVE

City: ALHAMBRA

Email: jawujo@dpw.lacounty.gov

Phone Number: 6264583507

LUST:

 Global Id:
 T0603702795

 Action Type:
 Other

 Date:
 06/26/1991

 Action:
 Leak Reported

LUST:

Global Id: T0603702795

Status: Open - Case Begin Date

Status Date: 08/07/1989

Global Id: T0603702795

Status: Open - Site Assessment

Status Date: 08/07/1989

Global Id: T0603702795

Status: Open - Site Assessment

Status Date: 08/16/1989

Global Id: T0603702795
Status: Open - Remediation

Status Date: 03/26/1992

Global Id: T0603702795

Status: Completed - Case Closed

Status Date: 12/19/1996

Name: ARCO #1684

Address: 550 FOOTHILL BLVD W. City, State, Zip: LA CANADA, CA 91011

Lead Agency: LOS ANGELES RWQCB (REGION 4)

Case Type: LUST Cleanup Site

Geo Track: http://geotracker.waterboards.ca.gov/profile_report.asp?global_id=T0603763485

Global Id: T0603763485
Latitude: 34.200017
Longitude: -118.191164

Status: Completed - Case Closed

Status Date: 11/04/2013
Case Worker: CET
RB Case Number: I-01695A

Direction Distance

Elevation Site Database(s) EPA ID Number

ARCO #1684 (Continued) \$105051320

Local Agency: LOS ANGELES COUNTY

File Location: Regional Board Local Case Number: Not reported

Potential Media Affect: Aquifer used for drinking water supply

Potential Contaminants of Concern: Gasoline Site History: Not reported

LUST:

Global Id: T0603763485

Contact Type: Local Agency Caseworker
Contact Name: CARL SJOBERG
Organization Name: LOS ANGELES COUNTY

Address: 900 SOUTH FREMONT AVENUE

City: ALHAMBRAD Email: Not reported Phone Number: 6264585100

Global Id: T0603763485

Contact Type: Regional Board Caseworker

Contact Name: CHANDRA TYLER

Organization Name: LOS ANGELES RWQCB (REGION 4)

Address: Not reported City: R4 UNKNOWN

Email: cetyler@waterboards.ca.gov

Phone Number: Not reported

LUST:

 Global Id:
 T0603763485

 Action Type:
 ENFORCEMENT

 Date:
 06/15/2009

 Action:
 Staff Letter

 Global Id:
 T0603763485

 Action Type:
 RESPONSE

 Date:
 07/15/2009

Action: Conceptual Site Model

 Global Id:
 T0603763485

 Action Type:
 RESPONSE

 Date:
 07/15/2009

Action: Monitoring Report - Semi-Annually

 Global Id:
 T0603763485

 Action Type:
 RESPONSE

 Date:
 01/15/2010

Action: Conceptual Site Model

 Global Id:
 T0603763485

 Action Type:
 RESPONSE

 Date:
 04/15/2010

Action: Conceptual Site Model

Global Id: T0603763485
Action Type: RESPONSE
Date: 02/04/2014

Action: Well Destruction Report

Distance

Elevation Site Database(s) EPA ID Number

ARCO #1684 (Continued) \$105051320

 Global Id:
 T0603763485

 Action Type:
 ENFORCEMENT

 Date:
 01/15/2001

 Action:
 Staff Letter

 Global Id:
 T0603763485

 Action Type:
 RESPONSE

 Date:
 04/15/2003

Action: Monitoring Report - Quarterly

 Global Id:
 T0603763485

 Action Type:
 RESPONSE

 Date:
 03/11/2003

Action: Soil and Water Investigation Workplan

 Global Id:
 T0603763485

 Action Type:
 RESPONSE

 Date:
 01/15/2003

Action: Monitoring Report - Quarterly

 Global Id:
 T0603763485

 Action Type:
 RESPONSE

 Date:
 07/15/2003

Action: Interim Remedial Action Plan

Global Id: T0603763485
Action Type: RESPONSE
Date: 07/15/2003

Action: Soil and Water Investigation Workplan

Global Id: T0603763485
Action Type: RESPONSE
Date: 10/15/2003

Action: Soil and Water Investigation Report

 Global Id:
 T0603763485

 Action Type:
 RESPONSE

 Date:
 08/31/2004

Action: Well Installation Report

 Global Id:
 T0603763485

 Action Type:
 RESPONSE

 Date:
 07/15/2004

Action: Monitoring Report - Quarterly

 Global Id:
 T0603763485

 Action Type:
 RESPONSE

 Date:
 01/15/2005

Action: Monitoring Report - Quarterly

Global Id: T0603763485
Action Type: RESPONSE
Date: 01/15/2005

Action: Soil and Water Investigation Report

Global Id: T0603763485 Action Type: RESPONSE

Direction Distance

EDR ID Number Elevation Site Database(s) **EPA ID Number**

ARCO #1684 (Continued) S105051320

Date: 10/15/2010

Monitoring Report - Semi-Annually Action:

Global Id: T0603763485 Action Type: **RESPONSE** 01/15/2010 Date:

Action: Monitoring Report - Semi-Annually

Global Id: T0603763485 Action Type: **RESPONSE** Date: 10/15/2010

Conceptual Site Model Action:

Global Id: T0603763485 Action Type: **RESPONSE** Date: 04/15/2010

Action: Monitoring Report - Semi-Annually

Global Id: T0603763485 **ENFORCEMENT** Action Type: Date: 02/25/2004 Action: Staff Letter

Global Id: T0603763485 Action Type: **ENFORCEMENT** Date: 06/21/2004 Action: Staff Letter

T0603763485 Global Id: Action Type: **ENFORCEMENT** Date: 05/26/2005 Action: Staff Letter

Global Id: T0603763485 **ENFORCEMENT** Action Type: Date: 12/07/2006 Action: Staff Letter

T0603763485 Global Id: **RESPONSE** Action Type: Date: 10/15/2003

Action: Soil and Water Investigation Report

Global Id: T0603763485 Action Type: **RESPONSE** Date: 07/15/2006

Action: Soil and Water Investigation Report

Global Id: T0603763485 Action Type: **RESPONSE** Date: 07/15/2006

Action: Monitoring Report - Quarterly

Global Id: T0603763485 Action Type: RESPONSE Date: 10/15/2004

Action: Soil and Water Investigation Report

Direction Distance

Elevation Site Database(s) EPA ID Number

ARCO #1684 (Continued) \$105051320

 Global Id:
 T0603763485

 Action Type:
 RESPONSE

 Date:
 08/31/2004

Action: Other Report / Document

 Global Id:
 T0603763485

 Action Type:
 RESPONSE

 Date:
 07/15/2003

Action: Monitoring Report - Quarterly

 Global Id:
 T0603763485

 Action Type:
 RESPONSE

 Date:
 01/15/2004

Action: Monitoring Report - Quarterly

Global Id: T0603763485
Action Type: RESPONSE
Date: 01/15/2004

Action: Soil and Water Investigation Report

Global Id: T0603763485
Action Type: RESPONSE
Date: 10/15/2003

Action: Monitoring Report - Quarterly

 Global Id:
 T0603763485

 Action Type:
 RESPONSE

 Date:
 04/15/2004

Action: Monitoring Report - Quarterly

 Global Id:
 T0603763485

 Action Type:
 Other

 Date:
 01/15/2001

 Action:
 Leak Discovery

 Global Id:
 T0603763485

 Action Type:
 RESPONSE

 Date:
 04/15/2004

Action: Soil and Water Investigation Report

 Global Id:
 T0603763485

 Action Type:
 RESPONSE

 Date:
 10/15/2004

Action: Soil and Water Investigation Report

 Global Id:
 T0603763485

 Action Type:
 RESPONSE

 Date:
 07/15/2005

Action: Soil and Water Investigation Report

 Global Id:
 T0603763485

 Action Type:
 RESPONSE

 Date:
 05/26/2005

Action: Other Report / Document

Global Id: T0603763485 Action Type: RESPONSE

Direction Distance

EDR ID Number Elevation Site Database(s) **EPA ID Number**

ARCO #1684 (Continued) S105051320

Date: 07/15/2005

Monitoring Report - Quarterly Action:

Global Id: T0603763485 Action Type: **RESPONSE** 10/15/2004 Date:

Action: Soil and Water Investigation Report

Global Id: T0603763485 Action Type: **RESPONSE** Date: 10/15/2004

Monitoring Report - Quarterly Action:

Global Id: T0603763485 Action Type: **RESPONSE** Date: 07/15/2011

Action: Monitoring Report - Semi-Annually

Global Id: T0603763485 **RESPONSE** Action Type: Date: 07/15/2011

Action: Conceptual Site Model

Global Id: T0603763485 Action Type: **RESPONSE** Date: 04/15/2005

Action: Soil and Water Investigation Report

T0603763485 Global Id: **RESPONSE** Action Type: 04/15/2005 Date:

Action: Monitoring Report - Quarterly

Global Id: T0603763485 **RESPONSE** Action Type: 10/15/2005 Date:

Action: Monitoring Report - Quarterly

T0603763485 Global Id: **RESPONSE** Action Type: Date: 10/15/2005

Action: Soil and Water Investigation Report

Global Id: T0603763485 **RESPONSE** Action Type: Date: 07/15/2007

Action: Monitoring Report - Quarterly

Global Id: T0603763485 Action Type: **RESPONSE** Date: 07/15/2007

Action: Soil and Water Investigation Report

Global Id: T0603763485 Action Type: RESPONSE Date: 01/15/2006

Action: Monitoring Report - Quarterly

Distance

Elevation Site Database(s) EPA ID Number

ARCO #1684 (Continued) \$105051320

 Global Id:
 T0603763485

 Action Type:
 RESPONSE

 Date:
 01/15/2006

Action: Soil and Water Investigation Report

 Global Id:
 T0603763485

 Action Type:
 RESPONSE

 Date:
 01/15/2012

Action: Conceptual Site Model

 Global Id:
 T0603763485

 Action Type:
 RESPONSE

 Date:
 04/15/2012

Action: Conceptual Site Model

Global Id: T0603763485
Action Type: RESPONSE
Date: 07/15/2013

Action: Request for Closure - Regulator Responded

Global Id: T0603763485
Action Type: REMEDIATION
Date: 04/01/2001
Action: Excavation

Global Id: T0603763485
Action Type: ENFORCEMENT
Date: 08/30/2013

Action: Notification - Preclosure

 Global Id:
 T0603763485

 Action Type:
 Other

 Date:
 01/15/2001

 Action:
 Leak Reported

 Global Id:
 T0603763485

 Action Type:
 RESPONSE

 Date:
 04/15/2006

Action: Soil and Water Investigation Report

 Global Id:
 T0603763485

 Action Type:
 RESPONSE

 Date:
 01/15/2007

Action: Soil and Water Investigation Report

Global Id: T0603763485
Action Type: RESPONSE
Date: 01/15/2007

Action: Monitoring Report - Quarterly

 Global Id:
 T0603763485

 Action Type:
 RESPONSE

 Date:
 02/28/2007

Action: Well Installation Report

Global Id: T0603763485 Action Type: RESPONSE

Direction Distance

EDR ID Number Elevation Site Database(s) **EPA ID Number**

ARCO #1684 (Continued) S105051320

Date: 10/15/2012

Action: Conceptual Site Model

Global Id: T0603763485 Action Type: **ENFORCEMENT** Date: 02/24/2003 Action: 13267 Requirement

Global Id: T0603763485 Action Type: **ENFORCEMENT** Date: 11/04/2013

Closure/No Further Action Letter Action:

Global Id: T0603763485 Action Type: **RESPONSE** Date: 10/15/2006

Action: Monitoring Report - Quarterly

Global Id: T0603763485 **RESPONSE** Action Type: Date: 10/15/2006

Action: Soil and Water Investigation Report

Global Id: T0603763485 **RESPONSE** Action Type: 04/15/2008 Date:

Action: Monitoring Report - Quarterly

T0603763485 Global Id: **RESPONSE** Action Type: 04/15/2008 Date:

Action: Soil and Water Investigation Report

Global Id: T0603763485 **RESPONSE** Action Type: Date: 10/15/2006

Action: CAP/RAP - Final Remediation / Design Plan

T0603763485 Global Id: RESPONSE Action Type: Date: 04/15/2007

Action: Monitoring Report - Quarterly

Global Id: T0603763485 **RESPONSE** Action Type: Date: 04/15/2007

Action: Soil and Water Investigation Report

Global Id: T0603763485 Action Type: **RESPONSE** Date: 12/15/2006 Action: Unknown

Global Id: T0603763485 Action Type: RESPONSE Date: 07/15/2013

Action: Conceptual Site Model

Distance

Elevation Site Database(s) EPA ID Number

ARCO #1684 (Continued) \$105051320

 Global Id:
 T0603763485

 Action Type:
 RESPONSE

 Date:
 10/15/2008

Action: Conceptual Site Model

 Global Id:
 T0603763485

 Action Type:
 RESPONSE

 Date:
 01/15/2009

Action: Conceptual Site Model

 Global Id:
 T0603763485

 Action Type:
 RESPONSE

 Date:
 01/15/2008

Action: Monitoring Report - Quarterly

Global Id: T0603763485
Action Type: RESPONSE
Date: 10/15/2007

Action: Soil and Water Investigation Report

 Global Id:
 T0603763485

 Action Type:
 RESPONSE

 Date:
 10/15/2007

Action: Monitoring Report - Quarterly

Global Id: T0603763485
Action Type: RESPONSE
Date: 07/15/2008

Action: Conceptual Site Model

Global Id: T0603763485
Action Type: RESPONSE
Date: 07/15/2008

Action: Monitoring Report - Quarterly

 Global Id:
 T0603763485

 Action Type:
 RESPONSE

 Date:
 01/15/2009

Action: Monitoring Report - Quarterly

 Global Id:
 T0603763485

 Action Type:
 RESPONSE

 Date:
 04/15/2009

Action: Conceptual Site Model

Global Id: T0603763485
Action Type: RESPONSE
Date: 04/15/2009

Action: Monitoring Report - Quarterly

 Global Id:
 T0603763485

 Action Type:
 RESPONSE

 Date:
 10/15/2008

Action: Monitoring Report - Quarterly

Global Id: T0603763485 Action Type: RESPONSE

Direction Distance

Elevation Site Database(s) EPA ID Number

ARCO #1684 (Continued) \$105051320

Date: 07/15/2003

Action: Soil and Water Investigation Report

Global Id: T0603763485
Action Type: RESPONSE
Date: 01/15/2004

Action: Soil and Water Investigation Report

 Global Id:
 T0603763485

 Action Type:
 RESPONSE

 Date:
 04/15/2006

Action: Monitoring Report - Quarterly

 Global Id:
 T0603763485

 Action Type:
 RESPONSE

 Date:
 01/15/2008

Action: Soil and Water Investigation Report

LUST:

Global Id: T0603763485

Status: Open - Case Begin Date

Status Date: 01/15/2001

Global Id: T0603763485

Status: Open - Site Assessment

Status Date: 01/15/2001

Global Id: T0603763485

Status: Open - Site Assessment

Status Date: 06/21/2004

Global Id: T0603763485
Status: Open - Remediation

Status Date: 11/27/2006

Global Id: T0603763485 Status: Open - Remediation

Status Date: 12/07/2006

Global Id: T0603763485

Status: Open - Eligible for Closure

Status Date: 12/05/2012

Global Id: T0603763485

Status: Completed - Case Closed

Status Date: 11/04/2013

LUST REG 4:

Region: 4 Regional Board: 04

County: Los Angeles
Facility Id: I-01695
Status: Case Closed
Substance: Gasoline
Substance Quantity: Not reported

Direction Distance

EDR ID Number Elevation Site Database(s) **EPA ID Number**

ARCO #1684 (Continued) S105051320

Local Case No: Not reported Groundwater Case Type:

Abatement Method Used at the Site: Not reported

Global ID: T0603702795 W Global ID: Not reported Not reported Staff: Local Agency: 19000 Cross Street: Not reported **Enforcement Type:** Not reported Date Leak Discovered: Not reported

Date Leak First Reported: 6/26/1991

Date Leak Record Entered: 7/26/1992 Date Confirmation Began: Not reported Date Leak Stopped: Not reported

Date Case Last Changed on Database: 2/4/1999 Date the Case was Closed: 12/19/1996

How Leak Discovered: Not reported How Leak Stopped: Not reported Cause of Leak: UNK UNK Leak Source:

Operator: Not reported Water System: Not reported Well Name: Not reported

Approx. Dist To Production Well (ft): 1073.7882509823001438637512312

Source of Cleanup Funding: UNK Preliminary Site Assessment Workplan Submitted: 8/7/1989 Preliminary Site Assessment Began: 8/16/1989 Pollution Characterization Began: Not reported 3/26/1992 Remediation Plan Submitted: Remedial Action Underway: Not reported Post Remedial Action Monitoring Began: Not reported **Enforcement Action Date:** Not reported Historical Max MTBE Date: 11/26/2003 Hist Max MTBE Conc in Groundwater: 400 Hist Max MTBE Conc in Soil: 3.8

Significant Interim Remedial Action Taken: Not reported

GW Qualifier: Soil Qualifier:

Organization: Not reported Owner Contact: Not reported

Responsible Party: ARCO PRODUCTS COMPANY

RP Address: P.O. BOX 5077, BUENA PARK CA 90622-5077

Program: LUST

34.2000021 / -1 Lat/Long: Local Agency Staff: Not reported Beneficial Use: Not reported Priority: Not reported Cleanup Fund Id: Not reported Suspended: Not reported Assigned Name: Not reported

10/17/96 QUARTER MONITORING REPORT Summary: 02/04/99

GW MON WELL ABANDONMENT

CERS:

Name: ARCO #1684

Address: 550 FOOTHILL BLVD W

LA CANADA-FLINTRIDGE, CA 91011 City, State, Zip:

Direction Distance

EDR ID Number Elevation Site Database(s) **EPA ID Number**

ARCO #1684 (Continued) S105051320

Site ID: 204068 T0603702795 CERS ID:

CERS Description: Leaking Underground Storage Tank Cleanup Site

Affiliation:

Affiliation Type Desc: Local Agency Caseworker

JOHN AWUJO - LOS ANGELES COUNTY **Entity Name:**

Entity Title: Not reported

Affiliation Address: 900 S FREMONT AVE

Affiliation City: ALHAMBRA Affiliation State: CA

Affiliation Country: Not reported Affiliation Zip: Not reported Affiliation Phone: 6264583507

ARCO #1684 Name:

550 FOOTHILL BLVD W. Address: City, State, Zip: LA CANADA, CA 91011

Site ID: 241582 CERS ID: T0603763485

CERS Description: Leaking Underground Storage Tank Cleanup Site

Affiliation:

Affiliation Type Desc: Local Agency Caseworker

CARL SJOBERG - LOS ANGELES COUNTY Entity Name:

Not reported Entity Title:

Affiliation Address: 900 SOUTH FREMONT AVENUE

Affiliation City: **ALHAMBRAD**

Affiliation State: CA

Affiliation Country: Not reported Affiliation Zip: Not reported Affiliation Phone: 6264585100

Affiliation Type Desc: Regional Board Caseworker

Entity Name: CHANDRA TYLER - LOS ANGELES RWQCB (REGION 4)

Entity Title: Not reported Affiliation Address: Not reported R4 UNKNOWN Affiliation City:

Affiliation State: CA

Affiliation Country: Not reported Affiliation Zip: Not reported Affiliation Phone: Not reported

Α4 **BURKHALTER'S ARCO SERVICE EDR Hist Auto** 1008994334 N/A

ESE 550 FOOTHILL BLVD < 1/8 LA CANADA, CA 91011

0.021 mi.

112 ft. Site 4 of 12 in cluster A

Relative: **EDR Hist Auto**

Lower

Year: Name: Type: Actual: ALLEN LYNN RICHFIELD SERVICE 1963 Not reported 1212 ft.

1969 APPLEGATE LYNDON B Gasoline Service Stations 1970 APPLEGATE LYNDON B **Gasoline Service Stations**

APPLEGATE LYNDON B 1971 Gasoline Service Stations

1974 **BURKHALTER'S ARCO SERVICE** Not reported

Direction Distance

EDR ID Number Elevation Site Database(s) **EPA ID Number**

BURKHALTER'S ARCO SERVICE (Continued)

1008994334

	,	
1975	BUCKHALTER'S ARCO SERVICE	Not reported
1979	LEONS ARCO	Gasoline Service Stations
1979	LEONS ARCO	Gasoline Service Stations
1980	LEONS ARCO	Gasoline Service Stations
1982	LEONS ARCO	Gasoline Service Stations
1983	LEONS ARCO	Gasoline Service Stations
1985	LEONS ARCO	Gasoline Service Stations
1986	LEONS ARCO	Gasoline Service Stations
1986	LEONS ARCO	Gasoline Service Stations
1987	LEONS ARCO	Gasoline Service Stations
1987	LEONS ARCO	Gasoline Service Stations
1988	LEONS ARCO	Gasoline Service Stations
1988	LEONS ARCO	Gasoline Service Stations
1989	LEONS ARCO	Gasoline Service Stations
1989	LA CANADA ARCO	Gasoline Service Stations, NEC
1989	LEONS ARCO	Gasoline Service Stations
1990	LEONS ARCO	Gasoline Service Stations
1990	LA CANADA ARCO	Gasoline Service Stations, NEC
1990	LEONS ARCO	Gasoline Service Stations
1991	LEONS ARCO	Gasoline Service Stations
1991	LEONS ARCO	Gasoline Service Stations
1991	LA CANADA ARCO	Gasoline Service Stations, NEC
1992	LEONS ARCO	Gasoline Service Stations
1992	LEONS ARCO	Gasoline Service Stations
1992	LA CANADA ARCO	Gasoline Service Stations, NEC
1993	LEONS ARCO	Gasoline Service Stations
1993	LA CANADA ARCO	Gasoline Service Stations, NEC
1993	LEONS ARCO	Gasoline Service Stations
1994	LA CANADA ARCO	Gasoline Service Stations, NEC
1994	LEONS ARCO	Gasoline Service Stations
1995	LA CANADA ARCO	Gasoline Service Stations, NEC
1996	LA CANADA ARCO	Gasoline Service Stations, NEC
1997	LA CANADA ARCO	Gasoline Service Stations, NEC
2008	LACANANDA ARCO	Gasoline Service Stations
2009	LACANANDA ARCO	Gasoline Service Stations
2010	LA CANADA ARCO	Gasoline Service Stations, NEC
2011	LA CANADA ARCO	Gasoline Service Stations, NEC
2012	LA CANADA ARCO	Gasoline Service Stations, NEC
2013	LA CANADA ARCO	Gasoline Service Stations, NEC
2014	LA CANADA ARCO	Gasoline Service Stations, NEC

UST U003938055 Α5 LA CANADA ARCO **ESE** 550 FOOTHILL BLVD N/A

< 1/8 LA CANADA FLINTRIDGE, CA 91011

0.021 mi.

Site 5 of 12 in cluster A 112 ft.

UST: Relative: Lower LA CANADA ARCO Name: Address: 550 FOOTHILL BLVD Actual:

City,State,Zip: LA CANADA FLINTRIDGE, CA 91011 1212 ft.

Facility ID: LACoFA0011375

Permitting Agency: Los Angeles County Fire Department

Latitude: 34.19998 Longitude: -118.19116

ARCO PRODUCTS #01684 Name: 550 FOOTHILL BLVD Address:

Direction Distance

EDR ID Number Elevation Site Database(s) **EPA ID Number**

LA CANADA ARCO (Continued)

U003938055

City, State, Zip: LA CANADA FLINTRIDGE, CA 91011

Facility ID: 1695

Permitting Agency: LOS ANGELES COUNTY

Latitude: 34.2013206 Longitude: -118.1898763

FIRSTELEMENT FUEL INC **RCRA NonGen / NLR** 1024849490 Α6 **ESE** 550 FOOTHILL BLVD CAL000406183

< 1/8

0.021 mi.

LA CANADA FLINTRIDGE, CA 91011

112 ft. Site 6 of 12 in cluster A

Relative: RCRA NonGen / NLR: Lower

Date form received by agency: 04/17/2015

Facility name: FIRSTELEMENT FUEL INC Actual: Facility address: 550 FOOTHILL BLVD 1212 ft.

LA CANADA FLINTRIDGE, CA 91011

EPA ID: CAL000406183

Mailing address: 5151 CALIFORNIA AVE STE 220

IRVINE, CA 92617

GHASSAN SLEIMAN Contact:

Contact address: 5151 CALIFORNIA AVE STE 220

IRVINE, CA 92617

Not reported Contact country: Contact telephone: 310-415-2189

GHASSAN.SLEIMAN@FEFUEL.COM Contact email:

EPA Region: 09

Classification: Non-Generator

Description: Handler: Non-Generators do not presently generate hazardous waste

Owner/Operator Summary:

Owner/operator name: FIRSTELEMENT FUEL INC 5151 CALIFORNIA AVE STE 220 Owner/operator address:

IRVINE, CA 92617

Owner/operator country: Not reported Owner/operator telephone: 949-205-5553 Owner/operator email: Not reported Owner/operator fax: Not reported Owner/operator extension: Not reported Other Legal status: Owner/Operator Type: Owner

Owner/Op start date: Not reported Owner/Op end date: Not reported

Owner/operator name: GHASSAN SLEIMAN

Owner/operator address: 5151 CALIFORNIA AVE STE 220

IRVINE, CA 92617

Owner/operator country: Not reported Owner/operator telephone: 310-415-2189 Owner/operator email: Not reported Owner/operator fax: Not reported Owner/operator extension: Not reported Legal status: Other Owner/Operator Type: Operator Owner/Op start date: Not reported Owner/Op end date: Not reported

Direction Distance

EDR ID Number Elevation Site Database(s) **EPA ID Number**

FIRSTELEMENT FUEL INC (Continued)

1024849490

LUST

S105691093

N/A

Handler Activities Summary:

U.S. importer of hazardous waste: No Mixed waste (haz. and radioactive): No Recycler of hazardous waste: No Transporter of hazardous waste: Yes Treater, storer or disposer of HW: No Underground injection activity: No On-site burner exemption: No Furnace exemption: No Used oil fuel burner: No Used oil processor: No User oil refiner: Nο Used oil fuel marketer to burner: No Used oil Specification marketer: No Used oil transfer facility: No Used oil transporter: No

Violation Status: No violations found

Α7 **ATLANTIC RICHFIELD STATION #1684**

ESE 550 FOOTHILL BLVD W. < 1/8 LA CANADA, CA 91011

0.021 mi.

Site 7 of 12 in cluster A 112 ft.

Relative: LUST REG 4: Lower Region:

Regional Board: 04 Actual: County: Los Angeles 1212 ft.

Facility Id: I-01695A

Status: Pollution Characterization

Substance: Gasoline Substance Quantity: Not reported Not reported Local Case No: Groundwater Case Type:

Abatement Method Used at the Site: Not reported

Global ID: T0603763485 W Global ID: Not reported Staff: MSH Local Agency: 19000 Cross Street: Not reported **Enforcement Type:** DLSEL 1/15/2001 Date Leak Discovered:

Date Leak First Reported: 1/15/2001

Date Leak Record Entered: Not reported Date Confirmation Began: Not reported Date Leak Stopped: Not reported

Date Case Last Changed on Database: Not reported Date the Case was Closed: Not reported

How Leak Discovered: **GWM** How Leak Stopped: Not reported UNK Cause of Leak: Leak Source: UNK Operator: Not reported Water System: Not reported Well Name: Not reported

Approx. Dist To Production Well (ft): Not reported UNK Source of Cleanup Funding:

Direction Distance

EDR ID Number Elevation Site Database(s) **EPA ID Number**

ATLANTIC RICHFIELD STATION #1684 (Continued)

S105691093

Preliminary Site Assessment Workplan Submitted: Not reported Preliminary Site Assessment Began: Not reported Pollution Characterization Began: 6/21/2004 Remediation Plan Submitted: Not reported Remedial Action Underway: Not reported Not reported Post Remedial Action Monitoring Began: Not reported **Enforcement Action Date:** Not reported Historical Max MTBE Date: Hist Max MTBE Conc in Groundwater: Not reported Hist Max MTBE Conc in Soil: Not reported Significant Interim Remedial Action Taken: Not reported

Not reported GW Qualifier: Soil Qualifier: Not reported Organization: Not reported Owner Contact: Not reported Responsible Party: RAYMOND VOSE

RP Address: 4 CENTERPOINTE DR., LPR4-462

Program: LUST Lat/Long: 0/0

Local Agency Staff: Not reported Beneficial Use: Not reported Priority: Not reported Cleanup Fund Id: Not reported Suspended: Not reported Assigned Name: Not reported Summary: Not reported

ARCO #1684 CERS HAZ WASTE S105421973 **A8**

ESE 550 W FOOTHILL BLVD **SWEEPS UST** N/A

< 1/8 LA CANADA, CA 91011 **CERS TANKS** 0.021 mi. LOS ANGELES CO. HMS

112 ft. Site 8 of 12 in cluster A **CERS**

CERS HAZ WASTE: Relative:

Lower Site ID: 128669 CERS ID: 10267843 Actual:

1212 ft. Name: LA CANADA ARCO 550 FOOTHILL BLVD Address:

> LA CANADA FLINTRIDGE, CA 91011 City,State,Zip:

Hazardous Waste Generator **CERS** Description:

Violations:

Site ID: 128669

LA CANADA ARCO Site Name:

Violation Date: 10-11-2017

Citation: 23 CCR 16 2641(a) - California Code of Regulations, Title 23, Chapter

16, Section(s) 2641(a)

Violation Description: Failure of leak detection equipment to be located such that equipment

is capable of detecting a leak at the earliest possible opportunity.

Violation Notes: Returned to compliance on 10/26/2017.

Violation Division: Los Angeles County Department of Public Works

UST Violation Program: Violation Source: **CERS**

Site ID: 128669

Site Name: LA CANADA ARCO Violation Date: 03-27-2014

Citation: HSC 6.95 25505(a) - California Health and Safety Code, Chapter 6.95,

Distance

EDR ID Number Elevation **EPA ID Number** Site Database(s)

ARCO #1684 (Continued) S105421973

Section(s) 25505(a)

Violation Description: Owner/Operator failed to complete and/or submit a Hazardous Materials

Business Plan when storing hazardous materials at or above the

thresholds quantities of 55 gallons/500 lbs/200 cubic feet.

Violation Notes: Returned to compliance on 06/01/2017. Failure to submit HMBP

Violation Division: Los Angeles County Fire Department

HMRRP Violation Program: Violation Source: **CERS**

Site ID: 128669

Site Name: LA CANADA ARCO

Violation Date: 10-11-2017

Citation: 23 CCR 16 2712(i) - California Code of Regulations, Title 23, Chapter

16, Section(s) 2712(i)

Violation Description: Failure to have a UST Monitoring Plan available on site.

Violation Notes: Returned to compliance on 10/26/2017.

Los Angeles County Department of Public Works Violation Division:

Violation Program: UST Violation Source: **CERS**

Site ID: 128669

LA CANADA ARCO Site Name:

Violation Date: 10-11-2017

Citation: HSC 6.7 25284(a)(3)(A) & (B); - California Health and Safety Code,

Chapter 6.7, Section(s) 25284(a)(3)(A) & (B);

Violation Description: Failure to implement or maintain a written agreement between the UST

permit holder and the operator (owner/operator agreement).

Violation Notes: Returned to compliance on 10/26/2017.

Violation Division: Los Angeles County Department of Public Works

UST Violation Program: **CERS** Violation Source:

Site ID: 128669

Site Name: LA CANADA ARCO

Violation Date: 10-13-2016

Citation: 23 CCR 16 2715(c) - California Code of Regulations, Title 23, Chapter

16, Section(s) 2715(c)

Violation Description: Failure to comply with one or more of the following designated

operator (DO) monthly inspection requirements: Be performed by an ICC certified DO. Inspect monthly alarm history report, check that alarms are documented and responded to appropriately, and attach a copy. Inspect for the presence of liquid/debris in spill containers. Inspect for the presence of liquid/debris in under dispenser containment (UDC) and ensure that the monitoring equipment is positioned correctly. Inspect for liquid or debris in containment sumps where an alarm occurred with no service visit. Check that all testing and maintenance has been completed and documented. Verify that all facility employees

have been properly trained.

Violation Notes: Not reported

Los Angeles County Department of Public Works Violation Division:

Violation Program: UST Violation Source: **CERS**

Site ID: 128669

LA CANADA ARCO Site Name:

Violation Date: 10-11-2017

Citation: 23 CCR 16 2641(h) - California Code of Regulations, Title 23, Chapter

Distance

Elevation Site Database(s) EPA ID Number

ARCO #1684 (Continued) \$105421973

16, Section(s) 2641(h)

Violation Description: Failure to have an approved UST Monitoring Plan.

Violation Notes: Returned to compliance on 10/26/2017.

Violation Division: Los Angeles County Department of Public Works

Violation Program: UST Violation Source: CERS

Site ID: 128669

Site Name: LA CANADA ARCO Violation Date: 10-14-2015

Violation Date: 10-14-2015 Citation: 23 CCR 16 2715(a) - California Code of Regulations, Title 23, Chapter

16, Section(s) 2715(a)

Violation Description: The owner/operator has failed to designate an UST operator or to

inform the CUPA or any change in the designated UST operator(s) within

30 days after a change.

Violation Notes: Returned to compliance on 10/14/2015.

Violation Division: Los Angeles County Department of Public Works

Violation Program: UST Violation Source: CERS

Site ID: 128669

Site Name: LA CANADA ARCO

Violation Date: 01-31-2017

Citation: HSC 6.7 25290.1(c)(3), 25290.2(c)(3) - California Health and Safety

Code, Chapter 6.7, Section(s) 25290.1(c)(3), 25290.2(c)(3)

Violation Description: Failure to keep water out of the secondary containment of UST systems

installed on or after July 1, 2003 and before July 1, 2004, or on or

after July 1, 2004.

Violation Notes: Returned to compliance on 10/11/2017.

Violation Division: Los Angeles County Department of Public Works

Violation Program: UST Violation Source: CERS

Site ID: 128669

Site Name: LA CANADA ARCO

Violation Date: 10-14-2015

Citation: 23 CCR 16 2712(i) - California Code of Regulations, Title 23, Chapter

16, Section(s) 2712(i)

Violation Description: Failure to maintain on site an approved monitoring plan.

Violation Notes: Returned to compliance on 10/14/2015.

Violation Division: Los Angeles County Department of Public Works

Violation Program: UST Violation Source: CERS

Site ID: 128669

Site Name: LA CANADA ARCO

Violation Date: 10-13-2016

Citation: 23 CCR 16 2637(e) - California Code of Regulations, Title 23, Chapter

16, Section(s) 2637(e)

Violation Description: Failure to submit a copy of the secondary containment test results to

the CUPA within 30 days after the test.

Violation Notes: Not reported

Violation Division: Los Angeles County Department of Public Works

Violation Program: UST Violation Source: CERS

Site ID: 128669

Distance

Elevation Site Database(s) EPA ID Number

ARCO #1684 (Continued) \$105421973

Site Name: LA CANADA ARCO

Violation Date: 10-14-2015

Citation: HSC 6.7 25299 - California Health and Safety Code, Chapter 6.7,

Section(s) 25299

Violation Description: Failure to comply with one or more of the operating permit conditions.

Violation Notes: Returned to compliance on 10/14/2015.

Violation Division: Los Angeles County Department of Public Works

Violation Program: UST Violation Source: CERS

Site ID: 128669

Site Name: LA CANADA ARCO

Violation Date: 10-11-2017

Citation: 23 CCR 16 2632(d)(1)(C), 2641(h), 2711(a)(8) - California Code of

Regulations, Title 23, Chapter 16, Section(s) 2632(d)(1)(C), 2641(h),

2711(a)(8)

Violation Description: Failure to submit or update a plot plan.
Violation Notes: Returned to compliance on 10/26/2017.

Violation Division: Los Angeles County Department of Public Works

Violation Program: UST Violation Source: CERS

Site ID: 128669

Site Name: LA CANADA ARCO

Violation Date: 10-11-2017

Citation: 23 CCR 6.7 25284, 25286 - California Code of Regulations, Title 23,

Chapter 6.7, Section(s) 25284, 25286

Violation Description: Failure to submit a complete and accurate application for a permit to

operate a UST, or for renewal of the permit.

Violation Notes: Returned to compliance on 10/26/2017.

Violation Division: Los Angeles County Department of Public Works

Violation Program: UST Violation Source: CERS

Site ID: 128669

Site Name: LA CANADA ARCO Violation Date: 10-11-2017

Citation: 23 CCR 16 2637(e) - California Code of Regulations, Title 23, Chapter

16, Section(s) 2637(e)

Violation Description: Failure to submit a copy of the secondary containment test results to

the CUPA within 30 days after the test.

Violation Notes: Returned to compliance on 10/26/2017.

Violation Division: Los Angeles County Department of Public Works

Violation Program: UST Violation Source: CERS

Site ID: 128669

Site Name: LA CANADA ARCO

Violation Date: 01-27-2017

Citation: 23 CCR 16 2637 - California Code of Regulations, Title 23, Chapter 16,

Section(s) 2637

Violation Description: Failure to conduct secondary containment testing, or one or more of

the following requirements: Perform the test within six months of installation and every 36 months thereafter. Use a procedure that demonstrates the system works as well as at installation. Use applicable manufacturer guidelines, industry codes, engineering standard, or professional engineer approval. Performed by a certified

Distance EDR ID Number Elevation Site EDR ID Number Database(s) EPA ID Number

ARCO #1684 (Continued) \$105421973

service technician or a licensed tank tester.

Violation Notes: Returned to compliance on 05/11/2017.

Violation Division: Los Angeles County Department of Public Works

Violation Program: UST Violation Source: CERS

Site ID: 128669

Site Name: LA CANADA ARCO Violation Date: 10-11-2018

Citation: 23 CCR 16 2712(b)(1)(G) - California Code of Regulations, Title 23,

Chapter 16, Section(s) 2712(b)(1)(G)

Violation Description: Failure to comply with one or more of the following overfill

prevention equipment requirements: Alert the transfer operator when the tank is 90 percent full by restricting the flow into the tank or triggering an audible and visual alarm; or Restrict delivery of flow to the tank at least 30 minutes before the tank overfills, provided the restriction occurs when the tank is filled to no more than 95 percent of capacity; and activate an audible alarm at least five minutes before the tank overfills; or Provide positive shut-off of flow to the tank when the tank is filled to no more than 95 percent of capacity; or Provide positive shut-off of flow to the tank so that none of the fittings located on the top of the tank are exposed to product due to overfilling. Install/retrofit overfill prevention equipment that does not use flow restrictors on vent piping to meet overfill prevention equipment requirements when the overfill prevention equipment is installed, repaired, or replaced on and after October 1,?2018. For USTs installed before October 1, 2018, perform an inspection by October 13, 2018 and every 36 months thereafter. For USTs installed on and after October?1,?2018, perform an inspection at installation and every 36 months thereafter. Inspected within 30 days after a repair to the overfill prevention equipment. Inspected using an applicable manufacturer guidelines, industry codes, engineering standards, or a method approved by a professional engineer. Inspected by a certified UST service technician. Maintain records of overfill

prevention equipment inspection for 36 months.

Violation Notes: Not reported

Violation Division: Los Angeles County Department of Public Works

Violation Program: UST Violation Source: CERS

Site ID: 128669

Site Name: LA CANADA ARCO

Violation Date: 10-13-2016

Citation: 23 CCR 16 2637(f), 2638(e), 2643(g), 2644.1(a)(4) - California Code of

Regulations, Title 23, Chapter 16, Section(s) 2637(f), 2638(e),

2643(g), 2644.1(a)(4)

Violation Description: Failure to notify the CUPA 48 hours prior to testing.

Violation Notes: Not reported

Violation Division: Los Angeles County Department of Public Works

128669

Violation Program: UST Violation Source: CERS

Site ID:

Site Name: LA CANADA ARCO

Violation Date: 10-11-2017

Citation: HSC 6.7 25290.1(c)(3), 25290.2(c)(3) - California Health and Safety

Code, Chapter 6.7, Section(s) 25290.1(c)(3), 25290.2(c)(3)

Direction Distance

Elevation Site Database(s) EPA ID Number

ARCO #1684 (Continued) \$105421973

Violation Description: Failure to keep water out of the secondary containment of UST systems

installed on or after July 1, 2003 and before July 1, 2004, or on or

after July 1, 2004.

Violation Notes: Returned to compliance on 10/26/2017.

Violation Division: Los Angeles County Department of Public Works

Violation Program: UST Violation Source: CERS

Evaluation:

Eval General Type: Compliance Evaluation Inspection

Eval Date: 10-14-2015

Violations Found: Yes

Eval Type: Routine done by local agency

Eval Notes: NOTICE ISSUED FOR MISSING ITEMS IN CERS; CORRECTED DURING INSPECTION

TANKS PASSING, V/R ALL NORMAL, SUMPS/UDC'S CLEAN, SENSORS CORRECT.

Eval Division: Los Angeles County Department of Public Works

Eval Program: UST Eval Source: CERS

Eval General Type: Other/Unknown
Eval Date: 10-14-2016
Violations Found: Yes

Eval Type: Other, not routine, done by local agency

Eval Notes: REJECTED SCTR NOTICE HAND DELIVERED TO NANCY JENSEN; WIFE OF OWNER.

SIGNED FOR ON 10/14/16 SEE V000844877

Eval Division: Los Angeles County Department of Public Works

Eval Program: UST Eval Source: CERS

Eval General Type: Other/Unknown
Eval Date: 10-14-2016

Violations Found: Yes

Eval Type: Other, not routine, done by local agency

Eval Notes: REJECTED TEST NOTICE HAND DELIVERED TO NANCY JENSEN; WIFE OF OWNER.

SIGNED FOR ON 10/14/16 SEE V000844876

Eval Division: Los Angeles County Department of Public Works

Eval Program: UST Eval Source: CERS

Eval General Type: Compliance Evaluation Inspection

Eval Date: 03-27-2014

Violations Found: No

Eval Type: Routine done by local agency

Eval Notes: Not reported

Eval Division: Los Angeles County Fire Department

Eval Program: HW Eval Source: CERS

Eval General Type: Compliance Evaluation Inspection

Eval Date: 06-02-2016

Violations Found: No

Eval Type: Routine done by local agency

Eval Notes: David Jensen

Eval Division: Los Angeles County Fire Department

Eval Program: HW
Eval Source: CERS

Direction Distance

Elevation Site Database(s) EPA ID Number

ARCO #1684 (Continued) \$105421973

Eval General Type: Other/Unknown
Eval Date: 01-31-2017
Violations Found: Yes

violations Found.

Eval Type: Other, not routine, done by local agency

Eval Notes: NOTICE ISSUED TO PULL A PERMIT, REPAIR, AND RETEST UDCS ,

Eval Division: Los Angeles County Department of Public Works

Eval Program: UST Eval Source: CERS

Eval General Type: Compliance Evaluation Inspection

Eval Date: 06-02-2016

Violations Found: No

Eval Type: Routine done by local agency

Eval Notes: David Jensen

Eval Division: Los Angeles County Fire Department

Eval Program: HMRRP Eval Source: CERS

Eval General Type: Compliance Evaluation Inspection

Eval Date: 10-11-2017 Violations Found: Yes

Eval Type: Routine done by local agency

Eval Notes: CERS ERRORS:LIQUID PRESENT IN ALL PIPING SUMPS:VR323 IN 87(AUX/WEST)

PIPING SUMP POSITIONED INCORRECTLY; UDC 1-8 SCTR NOT SUBMITTED.

Eval Division: Los Angeles County Department of Public Works

Eval Program: UST Eval Source: CERS

Eval General Type: Compliance Evaluation Inspection

Eval Date: 10-11-2018 Violations Found: Yes

Eval Type: Routine done by local agency

Eval Notes: NOVC: INSPECTION REPORT FOR BALL FLOAT INSPECTION NOT AVAILABLE-

PROVIDE INSPECTION REPORT OR SCHEDULE INSPECTION & SUBMIT REPORT

Eval Division: Los Angeles County Department of Public Works

Eval Program: UST Eval Source: CERS

Eval General Type: Compliance Evaluation Inspection

Eval Date: 10-12-2016 Violations Found: No

Eval Type: Routine done by local agency

Eval Notes: TWO NOTICES ISSUED V844877 TEST RESULTS, AND V844876 MUST RETEST DUE

TO NO NOTIFICATION. TANKS PASSING TESTING CERS ACCEPTED

Eval Division: Los Angeles County Department of Public Works

Eval Program: UST Eval Source: CERS

Eval General Type: Compliance Evaluation Inspection

Eval Date: 10-21-2014

Violations Found: No

Eval Type: Routine done by local agency

Eval Notes: SENSORS IN PLACE; SUMPS/UDCS/SPBK CLEAN AND DRY. ALL DOCUMENTS AND

CERTIFICATIONS WERE ONSITE AND CURRENT. CTLS TEST DURING INSPECTION

Eval Division: Los Angeles County Department of Public Works

Eval Program: UST Eval Source: CERS

Direction Distance

Elevation Site Database(s) EPA ID Number

ARCO #1684 (Continued) \$105421973

Eval General Type: Other/Unknown
Eval Date: 01-27-2017
Violations Found: Van

Violations Found: Yes

Eval Type: Other, not routine, done by local agency

Eval Notes: NOTICE ISSUED TO RETEST ALL 3 FILL SUMPS AT THE PROPER LEVEL,

Eval Division: Los Angeles County Department of Public Works

Eval Program: UST Eval Source: CERS

Eval General Type: Compliance Evaluation Inspection

Eval Date: 03-27-2014 Violations Found: Yes

Eval Type: Routine done by local agency

Eval Notes: Not reported

Eval Division: Los Angeles County Fire Department

Eval Program: HMRRP Eval Source: CERS

Enforcement Action:

Site ID: 128669

Site Name: LA CANADA ARCO
Site Address: 550 FOOTHILL BLVD
Site City: LA CANADA FLINTRIDGE

 Site Zip:
 91011

 Enf Action Date:
 03-27-2014

Enf Action Type: Notice of Violation (Unified Program)

Enf Action Description: Notice of Violation Issued by the Inspector at the Time of Inspection

Enf Action Notes: Not reported

Enf Action Division: Los Angeles County Fire Department

Enf Action Program: HMRRP
Enf Action Source: CERS

Coordinates:

Site ID: 128669

Facility Name: LA CANADA ARCO

Env Int Type Code: HWG
Program ID: 10267843
Coord Name: Not reported

Ref Point Type Desc: Center of a facility or station.

Latitude: 34.199980 Longitude: -118.191160

Affiliation:

Affiliation Type Desc: Facility Mailing Address
Entity Name: Mailing Address
Entity Title: Not reported

Affiliation Address: 550 FOOTHILL BLVD
Affiliation City: LA CANADA FLINTRIDGE

Affiliation State: CA
Affiliation Country: Not

Affiliation Country: Not reported
Affiliation Zip: 91011
Affiliation Phone: Not reported

Affiliation Type Desc: Identification Signer Entity Name: DAVID R. JENSEN

Entity Title: C.E.O.

Direction Distance Elevation

tion Site Database(s) EPA ID Number

ARCO #1684 (Continued) \$105421973

Affiliation Address: Not reported
Affiliation City: Not reported
Affiliation State: Not reported
Affiliation Country: Not reported
Affiliation Zip: Not reported
Affiliation Phone: Not reported

Affiliation Type Desc: UST Permit Applicant Entity Name: DAVID R. JENSEN

Entity Title: C.E.O.

Affiliation Address: Not reported

Affiliation City: Not reported

Affiliation State: Not reported

Affiliation Country: Not reported

Affiliation Zip: Not reported

Affiliation Phone: (818) 790-5520

Affiliation Type Desc: UST Property Owner Name Entity Name: FOOTHILL 91011 LLC

Entity Title: Not reported

Affiliation Address: 550 FOOTHILL BLVD
Affiliation City: LA CANADA FLINTRIDGE

Affiliation State: CA

Affiliation Country: United States
Affiliation Zip: 91011
Affiliation Phone: (818) 790-5520

Affiliation Type Desc: CUPA District

Entity Name: Los Angeles County Fire

Entity Title: Not reported

Affiliation Address: 5825 Rickenbacker Road

Affiliation City: Commerce
Affiliation State: CA

Affiliation Country: Not reported
Affiliation Zip: 90040-3027
Affiliation Phone: (323) 890-4045

Affiliation Type Desc: Environmental Contact
Entity Name: DAVID R. JENSEN
Entity Title: Not reported

Affiliation Address: 550 FOOTHILL BLVD
Affiliation City: LA CANADA FLINTRIDGE

Affiliation State: CA

Affiliation Country: Not reported
Affiliation Zip: 91011
Affiliation Phone: Not reported

Affiliation Type Desc: Parent Corporation
Entity Name: LA CANADA ARCO

Entity Title: Not reported
Affiliation Address: Not reported
Affiliation City: Not reported
Affiliation State: Not reported
Affiliation Country: Not reported
Affiliation Zip: Not reported
Affiliation Phone: Not reported

Direction Distance Elevation

EDR ID Number Site Database(s) **EPA ID Number**

ARCO #1684 (Continued) S105421973

Affiliation Type Desc: Operator

FOOTHILL 550 INC **Entity Name:** Entity Title: Not reported Affiliation Address: Not reported Affiliation City: Not reported Affiliation State: Not reported Affiliation Country: Not reported Affiliation Zip: Not reported Affiliation Phone: (818) 790-5520

Affiliation Type Desc: Property Owner Entity Name: FOOTHILL 91011 LLC Entity Title: Not reported

Affiliation Address: 550 FOOTHILL BLVD Affiliation City: LA CANADA FLINTRIDGE

Affiliation State:

Affiliation Country: **United States** Affiliation Zip: 91011

(818) 790-5520 Affiliation Phone:

Affiliation Type Desc: **Document Preparer** Entity Name: TERRI HARLAN **Entity Title:** Not reported Affiliation Address: Not reported Affiliation City: Not reported Not reported Affiliation State: Affiliation Country: Not reported Affiliation Zip: Not reported Affiliation Phone: Not reported

Legal Owner Affiliation Type Desc: **Entity Name:** FOOTHILL 550 INC Entity Title: Not reported

Affiliation Address: 550 FOOTHILL BLVD LA CANADA FLINTRIDGE Affiliation City:

Affiliation State: CA

Affiliation Country: **United States** Affiliation Zip: 91011 (818) 790-5520 Affiliation Phone:

UST Tank Operator Affiliation Type Desc: Entity Name: FOOTHILL 550 INC

Entity Title: Not reported

Affiliation Address: 550 FOOTHILL BLVD Affiliation City: LA CANADA FLINTRIDGE

Affiliation State: CA

Affiliation Country: **United States** Affiliation Zip: 91011

Affiliation Phone: (818) 790-5520

UST Tank Owner Affiliation Type Desc: Entity Name: FOOTHILL 91011 LLC Entity Title: Not reported

Affiliation Address: 550 FOOTHILL BLVD LA CANADA FLINTRIDGE Affiliation City:

Affiliation State: CA

Affiliation Country: **United States**

Direction Distance

Elevation Site Database(s) EPA ID Number

ARCO #1684 (Continued) \$105421973

Affiliation Zip: 91011

Affiliation Phone: (818) 790-5520

SWEEPS UST:

Name: ARCO #1684

Address: 550 W FOOTHILL BLVD

City: LA CANADA
Status: Active
Comp Number: 1695
Number: 1
Board Of Equalization: 44-000506
Referral Date: 08-28-89

 Board Of Equalization:
 44-000508

 Referral Date:
 08-28-89

 Action Date:
 08-28-89

 Created Date:
 06-30-89

 Owner Tank Id:
 Not reported

SWRCB Tank Id: 19-000-001695-000001

 Tank Status:
 A

 Capacity:
 12000

 Active Date:
 08-28-89

 Tank Use:
 M.V. FUEL

STG: P

Content: REG UNLEADED

Number Of Tanks: 5

Name: ARCO #1684

Address: 550 W FOOTHILL BLVD

City: LA CANADA Status: Active Comp Number: 1695 Number: 1

Board Of Equalization: 44-000506
Referral Date: 08-28-89
Action Date: 08-28-89
Created Date: 06-30-89
Owner Tank Id: Not reported

SWRCB Tank ld: 19-000-001695-000002

Tank Status: A
Capacity: 12000
Active Date: 08-28-89
Tank Use: M.V. FUEL

STG: P

Content: REG UNLEADED Number Of Tanks: Not reported

Name: ARCO #1684

Address: 550 W FOOTHILL BLVD

City: LA CANADA Status: Active Comp Number: 1695 Number: 1

Board Of Equalization: 44-000506
Referral Date: 08-28-89
Action Date: 08-28-89
Created Date: 06-30-89
Owner Tank Id: Not reported

SWRCB Tank ld: 19-000-001695-000003

MAP FINDINGS Map ID

Direction Distance

EDR ID Number Elevation Site Database(s) **EPA ID Number**

ARCO #1684 (Continued)

S105421973

Tank Status: Α 12000 Capacity: Active Date: 08-28-89 Tank Use: M.V. FUEL STG: Ρ

LEADED Content: Number Of Tanks: Not reported

Name: ARCO #1684

Address: 550 W FOOTHILL BLVD

City: LA CANADA Status: Active 1695 Comp Number: Number:

Board Of Equalization: 44-000506 Referral Date: 08-28-89 Action Date: 08-28-89 06-30-89 Created Date: Owner Tank Id: Not reported

19-000-001695-000004 SWRCB Tank Id:

Tank Status: Α Capacity: 550 Active Date: 08-28-89 Tank Use: OIL STG: W

Content: Not reported Number Of Tanks: Not reported

ARCO #1684 Name:

Address: 550 W FOOTHILL BLVD

LA CANADA City: Status: Active Comp Number: 1695 Number:

Board Of Equalization: 44-000506 Referral Date: 08-28-89 Action Date: 08-28-89 Created Date: 06-30-89 Owner Tank Id: Not reported

19-000-001695-000005 SWRCB Tank Id:

Tank Status: Α

Capacity: Not reported Active Date: 06-30-89 UNKNOWN Tank Use:

STG: W

Content: Not reported Number Of Tanks: Not reported

CERS TANKS:

LA CANADA ARCO Name: Address: 550 FOOTHILL BLVD

LA CANADA FLINTRIDGE, CA 91011 City,State,Zip:

128669 Site ID: CERS ID: 10267843

CERS Description: Underground Storage Tank

Violations:

Distance EDR ID Number Elevation Site EDR ID Number Database(s) EPA ID Number

ARCO #1684 (Continued) \$105421973

Site ID: 128669

Site Name: LA CANADA ARCO

Violation Date: 10-11-2017

Citation: 23 CCR 16 2641(a) - California Code of Regulations, Title 23, Chapter

16, Section(s) 2641(a)

Violation Description: Failure of leak detection equipment to be located such that equipment

is capable of detecting a leak at the earliest possible opportunity.

Violation Notes: Returned to compliance on 10/26/2017.

Violation Division: Los Angeles County Department of Public Works

Violation Program: UST Violation Source: CERS

Site ID: 128669

Site Name: LA CANADA ARCO Violation Date: 03-27-2014

Citation: HSC 6.95 25505(a) - California Health and Safety Code, Chapter 6.95,

Section(s) 25505(a)

Violation Description: Owner/Operator failed to complete and/or submit a Hazardous Materials

Business Plan when storing hazardous materials at or above the

thresholds quantities of 55 gallons/500 lbs/200 cubic feet.

Violation Notes: Returned to compliance on 06/01/2017. Failure to submit HMBP

Violation Division: Los Angeles County Fire Department

Violation Program: HMRRP Violation Source: CERS

Site ID: 128669

Site Name: LA CANADA ARCO

Violation Date: 10-11-2017

Citation: 23 CCR 16 2712(i) - California Code of Regulations, Title 23, Chapter

16, Section(s) 2712(i)

Violation Description: Failure to have a UST Monitoring Plan available on site.

Violation Notes: Returned to compliance on 10/26/2017.

Violation Division: Los Angeles County Department of Public Works

Violation Program: UST Violation Source: CERS

Site ID: 128669

Site Name: LA CANADA ARCO

Violation Date: 10-11-2017

Citation: HSC 6.7 25284(a)(3)(A) & (B); - California Health and Safety Code,

Chapter 6.7, Section(s) 25284(a)(3)(A) & (B);

Violation Description: Failure to implement or maintain a written agreement between the UST

permit holder and the operator (owner/operator agreement).

Violation Notes: Returned to compliance on 10/26/2017.

Violation Division: Los Angeles County Department of Public Works

Violation Program: UST Violation Source: CERS

Site ID: 128669

Site Name: LA CANADA ARCO

Violation Date: 10-13-2016

Citation: 23 CCR 16 2715(c) - California Code of Regulations, Title 23, Chapter

16, Section(s) 2715(c)

Violation Description: Failure to comply with one or more of the following designated

operator (DO) monthly inspection requirements: Be performed by an ICC certified DO. Inspect monthly alarm history report, check that alarms are documented and responded to appropriately, and attach a copy.

Distance EDR ID Number Elevation Site EDR ID Number Database(s) EPA ID Number

ARCO #1684 (Continued) \$105421973

Inspect for the presence of liquid/debris in spill containers. Inspect for the presence of liquid/debris in under dispenser containment (UDC) and ensure that the monitoring equipment is positioned correctly. Inspect for liquid or debris in containment sumps where an alarm occurred with no service visit. Check that all testing and maintenance has been completed and documented. Verify that all facility employees

have been properly trained.

Violation Notes: Not reported

Violation Division: Los Angeles County Department of Public Works

Violation Program: UST Violation Source: CERS

Site ID: 128669

Site Name: LA CANADA ARCO

Violation Date: 10-11-2017

Citation: 23 CCR 16 2641(h) - California Code of Regulations, Title 23, Chapter

16, Section(s) 2641(h)

Violation Description: Failure to have an approved UST Monitoring Plan.

Violation Notes: Returned to compliance on 10/26/2017.

Violation Division: Los Angeles County Department of Public Works

Violation Program: UST Violation Source: CERS

Site ID: 128669

Site Name: LA CANADA ARCO

Violation Date: 10-14-2015

Citation: 23 CCR 16 2715(a) - California Code of Regulations, Title 23, Chapter

16, Section(s) 2715(a)

Violation Description: The owner/operator has failed to designate an UST operator or to

inform the CUPA or any change in the designated UST operator(s) within

30 days after a change.

Violation Notes: Returned to compliance on 10/14/2015.

Violation Division: Los Angeles County Department of Public Works

Violation Program: UST Violation Source: CERS

Site ID: 128669

Site Name: LA CANADA ARCO

Violation Date: 01-31-2017

Citation: HSC 6.7 25290.1(c)(3), 25290.2(c)(3) - California Health and Safety

Code, Chapter 6.7, Section(s) 25290.1(c)(3), 25290.2(c)(3)

Violation Description: Failure to keep water out of the secondary containment of UST systems

installed on or after July 1, 2003 and before July 1, 2004, or on or

after July 1, 2004.

Violation Notes: Returned to compliance on 10/11/2017.

Violation Division: Los Angeles County Department of Public Works

Violation Program: UST
Violation Source: CERS

Site ID: 128669

Site Name: LA CANADA ARCO

Violation Date: 10-14-2015

Citation: 23 CCR 16 2712(i) - California Code of Regulations, Title 23, Chapter

16, Section(s) 2712(i)

Violation Description: Failure to maintain on site an approved monitoring plan.

Violation Notes: Returned to compliance on 10/14/2015.

Violation Division: Los Angeles County Department of Public Works

Distance

Elevation Site Database(s) EPA ID Number

ARCO #1684 (Continued) \$105421973

Violation Program: UST Violation Source: CERS

Site ID: 128669

Site Name: LA CANADA ARCO

Violation Date: 10-13-2016

Citation: 23 CCR 16 2637(e) - California Code of Regulations, Title 23, Chapter

16, Section(s) 2637(e)

Violation Description: Failure to submit a copy of the secondary containment test results to

the CUPA within 30 days after the test.

Violation Notes: Not reported

Violation Division: Los Angeles County Department of Public Works

Violation Program: UST Violation Source: CERS

Site ID: 128669

Site Name: LA CANADA ARCO

Violation Date: 10-14-2015

Citation: HSC 6.7 25299 - California Health and Safety Code, Chapter 6.7,

Section(s) 25299

Violation Description: Failure to comply with one or more of the operating permit conditions.

Violation Notes: Returned to compliance on 10/14/2015.

Violation Division: Los Angeles County Department of Public Works

Violation Program: UST Violation Source: CERS

Site ID: 128669

Site Name: LA CANADA ARCO

Violation Date: 10-11-2017

Citation: 23 CCR 16 2632(d)(1)(C), 2641(h), 2711(a)(8) - California Code of

Regulations, Title 23, Chapter 16, Section(s) 2632(d)(1)(C), 2641(h),

2711(a)(8)

Violation Description: Failure to submit or update a plot plan.
Violation Notes: Returned to compliance on 10/26/2017.

Violation Division: Los Angeles County Department of Public Works

Violation Program: UST Violation Source: CERS

Site ID: 128669

Site Name: LA CANADA ARCO

Violation Date: 10-11-2017

Citation: 23 CCR 6.7 25284, 25286 - California Code of Regulations, Title 23,

Chapter 6.7, Section(s) 25284, 25286

Violation Description: Failure to submit a complete and accurate application for a permit to

operate a UST, or for renewal of the permit. Returned to compliance on 10/26/2017.

Violation Division: Los Angeles County Department of Public Works

Violation Program: UST Violation Source: CERS

Violation Notes:

Site ID: 128669

Site Name: LA CANADA ARCO

Violation Date: 10-11-2017

Citation: 23 CCR 16 2637(e) - California Code of Regulations, Title 23, Chapter

16, Section(s) 2637(e)

Violation Description: Failure to submit a copy of the secondary containment test results to

the CUPA within 30 days after the test.

Distance EDR ID Number Elevation Site EDR ID Number Database(s) EPA ID Number

ARCO #1684 (Continued) S105421973

Violation Notes: Returned to compliance on 10/26/2017.

Violation Division: Los Angeles County Department of Public Works

Violation Program: UST Violation Source: CERS

Site ID: 128669

Site Name: LA CANADA ARCO Violation Date: 01-27-2017

Citation: 23 CCR 16 2637 - California Code of Regulations, Title 23, Chapter 16,

Section(s) 2637

Violation Description: Failure to conduct secondary containment testing, or one or more of

the following requirements: Perform the test within six months of installation and every 36 months thereafter. Use a procedure that demonstrates the system works as well as at installation. Use applicable manufacturer guidelines, industry codes, engineering standard, or professional engineer approval. Performed by a certified

service technician or a licensed tank tester. Returned to compliance on 05/11/2017.

Violation Division: Los Angeles County Department of Public Works

Violation Program: UST

Violation Source: CERS

Violation Notes:

Site ID: 128669

Site Name: LA CANADA ARCO

Violation Date: 10-11-2018

Citation: 23 CCR 16 2712(b)(1)(G) - California Code of Regulations, Title 23,

Chapter 16, Section(s) 2712(b)(1)(G)

Violation Description: Failure to comply with one or more of the following overfill

prevention equipment requirements: Alert the transfer operator when the tank is 90 percent full by restricting the flow into the tank or triggering an audible and visual alarm; or Restrict delivery of flow to the tank at least 30 minutes before the tank overfills, provided the restriction occurs when the tank is filled to no more than 95 percent of capacity; and activate an audible alarm at least five minutes before the tank overfills; or Provide positive shut-off of flow to the tank when the tank is filled to no more than 95 percent of capacity; or Provide positive shut-off of flow to the tank so that none of the fittings located on the top of the tank are exposed to product due to overfilling. Install/retrofit overfill prevention equipment that does not use flow restrictors on vent piping to meet

overfill prevention equipment requirements when the overfill prevention equipment is installed, repaired, or replaced on and after October 1, 2018. For USTs installed before October 1, 2018, perform an inspection by October 13, 2018 and every 36 months thereafter. For USTs installed on and after October?1,?2018, perform an inspection at installation and every 36 months thereafter. Inspected within 30 days after a repair to the overfill prevention equipment. Inspected using an applicable manufacturer guidelines, industry codes, engineering standards, or a method approved by a professional engineer. Inspected by a certified UST service technician. Maintain records of overfill

prevention equipment inspection for 36 months.

Violation Notes: Not reported

Violation Division: Los Angeles County Department of Public Works

Violation Program: UST Violation Source: CERS

Site ID: 128669

MAP FINDINGS Map ID

Direction Distance

EDR ID Number Elevation Site **EPA ID Number** Database(s)

ARCO #1684 (Continued) S105421973

Site Name: LA CANADA ARCO

Violation Date: 10-13-2016

23 CCR 16 2637(f), 2638(e), 2643(g), 2644.1(a)(4) - California Code of Citation:

Regulations, Title 23, Chapter 16, Section(s) 2637(f), 2638(e),

2643(g), 2644.1(a)(4)

Failure to notify the CUPA 48 hours prior to testing. Violation Description:

Violation Notes: Not reported

Violation Division: Los Angeles County Department of Public Works

Violation Program: UST Violation Source: **CERS**

Site ID: 128669

LA CANADA ARCO Site Name:

Violation Date: 10-11-2017

Citation: HSC 6.7 25290.1(c)(3), 25290.2(c)(3) - California Health and Safety

Code, Chapter 6.7, Section(s) 25290.1(c)(3), 25290.2(c)(3)

Failure to keep water out of the secondary containment of UST systems Violation Description:

installed on or after July 1, 2003 and before July 1, 2004, or on or

after July 1, 2004.

Returned to compliance on 10/26/2017. Violation Notes:

Violation Division: Los Angeles County Department of Public Works

Violation Program: UST Violation Source: **CERS**

Evaluation:

Eval General Type: Compliance Evaluation Inspection

10-14-2015 Eval Date: Violations Found: Yes

Eval Type: Routine done by local agency

NOTICE ISSUED FOR MISSING ITEMS IN CERS; CORRECTED DURING INSPECTION **Eval Notes:**

TANKS PASSING, V/R ALL NORMAL, SUMPS/UDC'S CLEAN, SENSORS CORRECT.

Eval Division: Los Angeles County Department of Public Works

Eval Program: UST **Eval Source: CERS**

Other/Unknown **Eval General Type:** Eval Date: 10-14-2016

Violations Found: Yes

Eval Type: Other, not routine, done by local agency

REJECTED SCTR NOTICE HAND DELIVERED TO NANCY JENSEN; WIFE OF OWNER. **Eval Notes:**

SIGNED FOR ON 10/14/16 SEE V000844877

Eval Division: Los Angeles County Department of Public Works

Eval Program: UST **CERS** Eval Source:

Other/Unknown Eval General Type: Eval Date: 10-14-2016 Violations Found: Yes

Other, not routine, done by local agency Eval Type:

REJECTED TEST NOTICE HAND DELIVERED TO NANCY JENSEN; WIFE OF OWNER. **Eval Notes:**

SIGNED FOR ON 10/14/16 SEE V000844876

Eval Division: Los Angeles County Department of Public Works

UST Eval Program: Eval Source: **CERS**

Eval General Type: Compliance Evaluation Inspection

Eval Date: 03-27-2014

Direction Distance

Elevation Site Database(s) EPA ID Number

ARCO #1684 (Continued) \$105421973

Violations Found: No

Eval Type: Routine done by local agency

Eval Notes: Not reported

Eval Division: Los Angeles County Fire Department

Eval Program: HW
Eval Source: CERS

Eval General Type: Compliance Evaluation Inspection

Eval Date: 06-02-2016

Violations Found: No

Eval Type: Routine done by local agency

Eval Notes: David Jensen

Eval Division: Los Angeles County Fire Department

Eval Program: HW
Eval Source: CERS

Eval General Type: Other/Unknown
Eval Date: 01-31-2017
Violations Found: Yes

Eval Type: Other, not routine, done by local agency

Eval Notes: NOTICE ISSUED TO PULL A PERMIT, REPAIR, AND RETEST UDCS,

Eval Division: Los Angeles County Department of Public Works

Eval Program: UST Eval Source: CERS

Eval General Type: Compliance Evaluation Inspection

Eval Date: 06-02-2016

Violations Found: No

Eval Type: Routine done by local agency

Eval Notes: David Jensen

Eval Division: Los Angeles County Fire Department

Eval Program: HMRRP Eval Source: CERS

Eval General Type: Compliance Evaluation Inspection

Eval Date: 10-11-2017 Violations Found: Yes

Eval Type: Routine done by local agency

Eval Notes: CERS ERRORS;LIQUID PRESENT IN ALL PIPING SUMPS;VR323 IN 87(AUX/WEST)

PIPING SUMP POSITIONED INCORRECTLY; UDC 1-8 SCTR NOT SUBMITTED.

Eval Division: Los Angeles County Department of Public Works

Eval Program: UST Eval Source: CERS

Eval General Type: Compliance Evaluation Inspection

Eval Date: 10-11-2018

Violations Found: Yes

Eval Type: Routine done by local agency

Eval Notes: NOVC: INSPECTION REPORT FOR BALL FLOAT INSPECTION NOT AVAILABLE-

PROVIDE INSPECTION REPORT OR SCHEDULE INSPECTION & SUBMIT REPORT

Eval Division: Los Angeles County Department of Public Works

Eval Program: UST Eval Source: CERS

Eval General Type: Compliance Evaluation Inspection

Eval Date: 10-12-2016

Violations Found: No

Direction Distance

Elevation Site Database(s) EPA ID Number

ARCO #1684 (Continued) \$105421973

Eval Type: Routine done by local agency

Eval Notes: TWO NOTICES ISSUED V844877 TEST RESULTS, AND V844876 MUST RETEST DUE

TO NO NOTIFICATION. TANKS PASSING TESTING CERS ACCEPTED

Eval Division: Los Angeles County Department of Public Works

Eval Program: UST Eval Source: CERS

Eval General Type: Compliance Evaluation Inspection

Eval Date: 10-21-2014

Violations Found: No

Eval Type: Routine done by local agency

Eval Notes: SENSORS IN PLACE; SUMPS/UDCS/SPBK CLEAN AND DRY. ALL DOCUMENTS AND

CERTIFICATIONS WERE ONSITE AND CURRENT. CTLS TEST DURING INSPECTION

EDR ID Number

Eval Division: Los Angeles County Department of Public Works

Eval Program: UST Eval Source: CERS

Eval General Type: Other/Unknown
Eval Date: 01-27-2017
Violations Found: Yes

Eval Type: Other, not routine, done by local agency

Eval Notes: NOTICE ISSUED TO RETEST ALL 3 FILL SUMPS AT THE PROPER LEVEL,

Eval Division: Los Angeles County Department of Public Works

Eval Program: UST Eval Source: CERS

Eval General Type: Compliance Evaluation Inspection

Eval Date: 03-27-2014 Violations Found: Yes

Eval Type: Routine done by local agency

Eval Notes: Not reported

Eval Division: Los Angeles County Fire Department

Eval Program: HMRRP Eval Source: CERS

Enforcement Action:

Site ID: 128669

Site Name: LA CANADA ARCO
Site Address: 550 FOOTHILL BLVD
Site City: LA CANADA FLINTRIDGE

 Site Zip:
 91011

 Enf Action Date:
 03-27-2014

Enf Action Type: Notice of Violation (Unified Program)

Enf Action Description: Notice of Violation Issued by the Inspector at the Time of Inspection

Enf Action Notes: Not reported

Enf Action Division: Los Angeles County Fire Department

Enf Action Program: HMRRP
Enf Action Source: CERS

Coordinates:

Site ID: 128669

Facility Name: LA CANADA ARCO

Env Int Type Code: HWG
Program ID: 10267843
Coord Name: Not reported

Ref Point Type Desc: Center of a facility or station.

MAP FINDINGS Map ID Direction

Distance

Elevation Site Database(s) **EPA ID Number**

ARCO #1684 (Continued) S105421973

Latitude: 34.199980 -118.191160 Longitude:

Affiliation:

Affiliation Type Desc: Facility Mailing Address Entity Name: Mailing Address Entity Title: Not reported Affiliation Address: 550 FOOTHILL BLVD Affiliation City: LA CANADA FLINTRIDGE

Affiliation State: CA Affiliation Country: Not reported Affiliation Zip: 91011 Affiliation Phone: Not reported

Affiliation Type Desc: Identification Signer DAVID R. JENSEN Entity Name:

Entity Title: C.E.O. Affiliation Address: Not reported Affiliation City: Not reported Affiliation State: Not reported Affiliation Country: Not reported Affiliation Zip: Not reported Affiliation Phone: Not reported

Affiliation Type Desc: **UST Permit Applicant** DAVID R. JENSEN Entity Name:

Entity Title: C.E.O. Affiliation Address: Not reported Affiliation City: Not reported Affiliation State: Not reported Affiliation Country: Not reported Affiliation Zip: Not reported (818) 790-5520 Affiliation Phone:

UST Property Owner Name Affiliation Type Desc: Entity Name: FOOTHILL 91011 LLC

Entity Title: Not reported

Affiliation Address: 550 FOOTHILL BLVD LA CANADA FLINTRIDGE Affiliation City:

Affiliation State: CA

Affiliation Country: **United States** Affiliation Zip: 91011

Affiliation Phone: (818) 790-5520

Affiliation Type Desc: **CUPA District**

Entity Name: Los Angeles County Fire

Entity Title: Not reported

Affiliation Address: 5825 Rickenbacker Road

Commerce Affiliation City: Affiliation State: CA

Affiliation Country: Not reported 90040-3027 Affiliation Zip: Affiliation Phone: (323) 890-4045

Environmental Contact Affiliation Type Desc: Entity Name: DAVID R. JENSEN Entity Title: Not reported

MAP FINDINGS Map ID

Direction Distance

EDR ID Number Elevation Site Database(s) **EPA ID Number**

ARCO #1684 (Continued) S105421973

Affiliation Address: 550 FOOTHILL BLVD Affiliation City: LA CANADA FLINTRIDGE

Affiliation State: CA

Affiliation Country: Not reported Affiliation Zip: 91011 Affiliation Phone: Not reported

Parent Corporation Affiliation Type Desc: Entity Name: LA CANADA ARCO **Entity Title:** Not reported Affiliation Address: Not reported Affiliation City: Not reported Affiliation State: Not reported Affiliation Country: Not reported Affiliation Zip: Not reported Not reported Affiliation Phone:

Affiliation Type Desc: Operator

FOOTHILL 550 INC Entity Name:

Entity Title: Not reported Affiliation Address: Not reported Affiliation City: Not reported Affiliation State: Not reported Affiliation Country: Not reported Not reported Affiliation Zip: Affiliation Phone: (818) 790-5520

Affiliation Type Desc: Property Owner FOOTHILL 91011 LLC **Entity Name:**

Entity Title: Not reported

Affiliation Address: 550 FOOTHILL BLVD Affiliation City: LA CANADA FLINTRIDGE

Affiliation State:

Affiliation Country: **United States** 91011 Affiliation Zip:

Affiliation Phone: (818) 790-5520

Affiliation Type Desc: **Document Preparer** TERRI HARLAN **Entity Name:** Entity Title: Not reported Affiliation Address: Not reported Affiliation City: Not reported Affiliation State: Not reported Affiliation Country: Not reported Affiliation Zip: Not reported Not reported Affiliation Phone:

Legal Owner Affiliation Type Desc: Entity Name: FOOTHILL 550 INC Entity Title: Not reported Affiliation Address: 550 FOOTHILL BLVD

Affiliation City: LA CANADA FLINTRIDGE

Affiliation State: CA

Affiliation Country: **United States** Affiliation Zip: 91011

Affiliation Phone: (818) 790-5520

Direction Distance

Elevation Site Database(s) EPA ID Number

ARCO #1684 (Continued) \$105421973

Affiliation Type Desc: UST Tank Operator Entity Name: FOOTHILL 550 INC Entity Title: Not reported

Affiliation Address: 550 FOOTHILL BLVD
Affiliation City: LA CANADA FLINTRIDGE

Affiliation State: CA

Affiliation Country: United States
Affiliation Zip: 91011

Affiliation Phone: (818) 790-5520

Affiliation Type Desc: UST Tank Owner Entity Name: FOOTHILL 91011 LLC

Entity Title: Not reported

Affiliation Address: 550 FOOTHILL BLVD
Affiliation City: LA CANADA FLINTRIDGE

Affiliation State: CA

Affiliation Country: United States
Affiliation Zip: 91011

Affiliation Phone: (818) 790-5520

LOS ANGELES CO. HMS:

Name: LA CANADA ARCO Address: 550 FOOTHILL BLVD

City, State, Zip: LA CANADA FLINTRIDGE, CA 910113506

Region: LA Permit Category: T

Facility Id: 001620-056471

Facility Type: 0
Facility Status: Permit
Area: 3Z
Permit Number: 000709000

Permit Status: Permit

Name: ARCO #01684 Address: 550 FOOTHILL BLVD

City,State,Zip: LA CANADA FLINTRIDGE, CA 910113506

Region: LA Permit Category: T

Facility Id: 001620-037121

Facility Type: 0
Facility Status: Closed
Area: 3Z
Permit Number: 000337791
Permit Status: Closed

CERS:

Name: LA CANADA ARCO Address: 550 FOOTHILL BLVD

City, State, Zip: LA CANADA FLINTRIDGE, CA 91011

 Site ID:
 128669

 CERS ID:
 10267843

CERS Description: Chemical Storage Facilities

Violations:

Site ID: 128669

Site Name: LA CANADA ARCO

Distance EDR ID Number Elevation Site EDR ID Number Database(s) EPA ID Number

ARCO #1684 (Continued) S105421973

Violation Date: 10-11-2017

Citation: 23 CCR 16 2641(a) - California Code of Regulations, Title 23, Chapter

16, Section(s) 2641(a)

Violation Description: Failure of leak detection equipment to be located such that equipment

is capable of detecting a leak at the earliest possible opportunity.

Violation Notes: Returned to compliance on 10/26/2017.

Violation Division: Los Angeles County Department of Public Works

Violation Program: UST Violation Source: CERS

Site ID: 128669

Site Name: LA CANADA ARCO Violation Date: 03-27-2014

Citation: HSC 6.95 25505(a) - California Health and Safety Code, Chapter 6.95,

Section(s) 25505(a)

Violation Description: Owner/Operator failed to complete and/or submit a Hazardous Materials

Business Plan when storing hazardous materials at or above the

thresholds quantities of 55 gallons/500 lbs/200 cubic feet.

Violation Notes: Returned to compliance on 06/01/2017. Failure to submit HMBP

Violation Division: Los Angeles County Fire Department

Violation Program: HMRRP
Violation Source: CERS

Site ID: 128669

Site Name: LA CANADA ARCO

Violation Date: 10-11-2017

Citation: 23 CCR 16 2712(i) - California Code of Regulations, Title 23, Chapter

16, Section(s) 2712(i)

Violation Description: Failure to have a UST Monitoring Plan available on site.

Violation Notes: Returned to compliance on 10/26/2017.

Violation Division: Los Angeles County Department of Public Works

Violation Program: UST Violation Source: CERS

Site ID: 128669

Site Name: LA CANADA ARCO

Violation Date: 10-11-2017

Citation: HSC 6.7 25284(a)(3)(A) & (B); - California Health and Safety Code,

Chapter 6.7, Section(s) 25284(a)(3)(A) & (B);

Violation Description: Failure to implement or maintain a written agreement between the UST

permit holder and the operator (owner/operator agreement).

Violation Notes: Returned to compliance on 10/26/2017.

Violation Division: Los Angeles County Department of Public Works

Violation Program: UST
Violation Source: CERS

Site ID: 128669

Site Name: LA CANADA ARCO

Violation Date: 10-13-2016

Citation: 23 CCR 16 2715(c) - California Code of Regulations, Title 23, Chapter

16, Section(s) 2715(c)

Violation Description: Failure to comply with one or more of the following designated

operator (DO) monthly inspection requirements: Be performed by an ICC certified DO. Inspect monthly alarm history report, check that alarms are documented and responded to appropriately, and attach a copy. Inspect for the presence of liquid/debris in spill containers. Inspect for the presence of liquid/debris in under dispenser containment (UDC)

Distance EDR ID Number Elevation Site EDR ID Number Database(s) EPA ID Number

ARCO #1684 (Continued) \$105421973

and ensure that the monitoring equipment is positioned correctly. Inspect for liquid or debris in containment sumps where an alarm occurred with no service visit. Check that all testing and maintenance has been completed and documented. Verify that all facility employees

have been properly trained.

Violation Notes: Not reported

Violation Division: Los Angeles County Department of Public Works

Violation Program: UST Violation Source: CERS

Site ID: 128669

Site Name: LA CANADA ARCO

Violation Date: 10-11-2017

Citation: 23 CCR 16 2641(h) - California Code of Regulations, Title 23, Chapter

16, Section(s) 2641(h)

Violation Description: Failure to have an approved UST Monitoring Plan.

Violation Notes: Returned to compliance on 10/26/2017.

Violation Division: Los Angeles County Department of Public Works

Violation Program: UST Violation Source: CERS

Site ID: 128669

Site Name: LA CANADA ARCO

Violation Date: 10-14-2015

Citation: 23 CCR 16 2715(a) - California Code of Regulations, Title 23, Chapter

16, Section(s) 2715(a)

Violation Description: The owner/operator has failed to designate an UST operator or to

inform the CUPA or any change in the designated UST operator(s) within

30 days after a change.

Violation Notes: Returned to compliance on 10/14/2015.

Violation Division: Los Angeles County Department of Public Works

Violation Program: UST Violation Source: CERS

Site ID: 128669

Site Name: LA CANADA ARCO

Violation Date: 01-31-2017

Citation: HSC 6.7 25290.1(c)(3), 25290.2(c)(3) - California Health and Safety

Code, Chapter 6.7, Section(s) 25290.1(c)(3), 25290.2(c)(3)

Violation Description: Failure to keep water out of the secondary containment of UST systems

installed on or after July 1, 2003 and before July 1, 2004, or on or

after July 1, 2004.

Violation Notes: Returned to compliance on 10/11/2017.

Violation Division: Los Angeles County Department of Public Works

Violation Program: UST Violation Source: CERS

Site ID: 128669

Site Name: LA CANADA ARCO

Violation Date: 10-14-2015

Citation: 23 CCR 16 2712(i) - California Code of Regulations, Title 23, Chapter

16, Section(s) 2712(i)

Violation Description: Failure to maintain on site an approved monitoring plan.

Violation Notes: Returned to compliance on 10/14/2015.

Violation Division: Los Angeles County Department of Public Works

Violation Program: UST Violation Source: CERS

MAP FINDINGS Map ID

Direction Distance

EDR ID Number Elevation Site **EPA ID Number** Database(s)

ARCO #1684 (Continued) S105421973

Site ID: 128669

Site Name: LA CANADA ARCO

Violation Date: 10-13-2016

23 CCR 16 2637(e) - California Code of Regulations, Title 23, Chapter Citation:

16, Section(s) 2637(e)

Violation Description: Failure to submit a copy of the secondary containment test results to

the CUPA within 30 days after the test.

Violation Notes: Not reported

Violation Division: Los Angeles County Department of Public Works

Violation Program: UST **CERS** Violation Source:

Site ID: 128669

Site Name: LA CANADA ARCO

Violation Date: 10-14-2015

Citation: HSC 6.7 25299 - California Health and Safety Code, Chapter 6.7,

Section(s) 25299

Violation Description: Failure to comply with one or more of the operating permit conditions.

Violation Notes: Returned to compliance on 10/14/2015.

Violation Division: Los Angeles County Department of Public Works

UST Violation Program: Violation Source: **CERS**

Site ID: 128669

LA CANADA ARCO Site Name:

Violation Date: 10-11-2017

Citation: 23 CCR 16 2632(d)(1)(C), 2641(h), 2711(a)(8) - California Code of

Regulations, Title 23, Chapter 16, Section(s) 2632(d)(1)(C), 2641(h),

Violation Description: Failure to submit or update a plot plan. Returned to compliance on 10/26/2017. Violation Notes:

Violation Division: Los Angeles County Department of Public Works

Violation Program: Violation Source: **CERS**

Site ID: 128669

LA CANADA ARCO Site Name: Violation Date: 10-11-2017

23 CCR 6.7 25284, 25286 - California Code of Regulations, Title 23, Citation:

Chapter 6.7, Section(s) 25284, 25286

Violation Description: Failure to submit a complete and accurate application for a permit to

operate a UST, or for renewal of the permit. Returned to compliance on 10/26/2017.

Violation Notes: Los Angeles County Department of Public Works Violation Division:

Violation Program: UST Violation Source: **CERS**

Site ID: 128669

Site Name: LA CANADA ARCO

Violation Date: 10-11-2017

Citation: 23 CCR 16 2637(e) - California Code of Regulations, Title 23, Chapter

16, Section(s) 2637(e)

Violation Description: Failure to submit a copy of the secondary containment test results to

the CUPA within 30 days after the test.

Violation Notes: Returned to compliance on 10/26/2017.

Los Angeles County Department of Public Works Violation Division:

Violation Program: UST

Distance EDR ID Number Elevation Site EDR ID Number Database(s) EPA ID Number

ARCO #1684 (Continued) \$105421973

Violation Source: CERS

Site ID: 128669

Site Name: LA CANADA ARCO

Violation Date: 01-27-2017

Citation: 23 CCR 16 2637 - California Code of Regulations, Title 23, Chapter 16,

Section(s) 2637

Violation Description: Failure to conduct secondary containment testing, or one or more of

the following requirements: Perform the test within six months of installation and every 36 months thereafter. Use a procedure that demonstrates the system works as well as at installation. Use applicable manufacturer guidelines, industry codes, engineering standard, or professional engineer approval. Performed by a certified

service technician or a licensed tank tester. Returned to compliance on 05/11/2017.

Violation Division: Los Angeles County Department of Public Works

Violation Program: UST Violation Source: CERS

Violation Notes:

Site ID: 128669

Site Name: LA CANADA ARCO

Violation Date: 10-11-2018

Citation: 23 CCR 16 2712(b)(1)(G) - California Code of Regulations, Title 23,

Chapter 16, Section(s) 2712(b)(1)(G)

Violation Description: Failure to comply with one or more of the following overfill

prevention equipment requirements: Alert the transfer operator when the tank is 90 percent full by restricting the flow into the tank or triggering an audible and visual alarm; or Restrict delivery of flow to the tank at least 30 minutes before the tank overfills, provided the restriction occurs when the tank is filled to no more than 95 percent of capacity; and activate an audible alarm at least five minutes before the tank overfills; or Provide positive shut-off of flow to the tank when the tank is filled to no more than 95 percent of capacity; or Provide positive shut-off of flow to the tank so that none of the fittings located on the top of the tank are exposed to product due to overfilling. Install/retrofit overfill prevention

equipment that does not use flow restrictors on vent piping to meet overfill prevention equipment requirements when the overfill prevention equipment is installed, repaired, or replaced on and after October 1,?2018. For USTs installed before October 1, 2018, perform an inspection by October 13, 2018 and every 36 months thereafter. For USTs installed on and after October?1,?2018, perform an inspection at installation and every 36 months thereafter. Inspected within 30 days after a repair to the overfill prevention equipment. Inspected using an applicable manufacturer guidelines, industry codes, engineering standards, or a method approved by a professional engineer. Inspected

by a certified UST service technician. Maintain records of overfill prevention equipment inspection for 36 months.

Violation Notes: Not reported

Violation Division: Los Angeles County Department of Public Works

Violation Program: UST Violation Source: CERS

Site ID: 128669

Site Name: LA CANADA ARCO

Violation Date: 10-13-2016

Citation: 23 CCR 16 2637(f), 2638(e), 2643(g), 2644.1(a)(4) - California Code of

Distance

Elevation Site Database(s) EPA ID Number

ARCO #1684 (Continued) \$105421973

Regulations, Title 23, Chapter 16, Section(s) 2637(f), 2638(e),

2643(g), 2644.1(a)(4)

Violation Description: Failure to notify the CUPA 48 hours prior to testing.

Violation Notes: Not reported

Violation Division: Los Angeles County Department of Public Works

Violation Program: UST Violation Source: CERS

Site ID: 128669

Site Name: LA CANADA ARCO

Violation Date: 10-11-2017

Citation: HSC 6.7 25290.1(c)(3), 25290.2(c)(3) - California Health and Safety

Code, Chapter 6.7, Section(s) 25290.1(c)(3), 25290.2(c)(3)

Violation Description: Failure to keep water out of the secondary containment of UST systems

installed on or after July 1, 2003 and before July 1, 2004, or on or

after July 1, 2004.

Violation Notes: Returned to compliance on 10/26/2017.

Violation Division: Los Angeles County Department of Public Works

Violation Program: UST Violation Source: CERS

Evaluation:

Eval General Type: Compliance Evaluation Inspection

Eval Date: 10-14-2015 Violations Found: Yes

Eval Type: Routine done by local agency

Eval Notes: NOTICE ISSUED FOR MISSING ITEMS IN CERS; CORRECTED DURING INSPECTION

TANKS PASSING, V/R ALL NORMAL, SUMPS/UDC'S CLEAN, SENSORS CORRECT.

Eval Division: Los Angeles County Department of Public Works

Eval Program: UST Eval Source: CERS

Eval General Type: Other/Unknown Eval Date: 10-14-2016

Violations Found: Yes

Eval Type: Other, not routine, done by local agency

Eval Notes: REJECTED SCTR NOTICE HAND DELIVERED TO NANCY JENSEN; WIFE OF OWNER.

SIGNED FOR ON 10/14/16 SEE V000844877

Eval Division: Los Angeles County Department of Public Works

Eval Program: UST Eval Source: CERS

Eval General Type: Other/Unknown
Eval Date: 10-14-2016
Violations Found: Yes

Eval Type: Other, not routine, done by local agency

Eval Notes: REJECTED TEST NOTICE HAND DELIVERED TO NANCY JENSEN; WIFE OF OWNER.

SIGNED FOR ON 10/14/16 SEE V000844876

Eval Division: Los Angeles County Department of Public Works

Eval Program: UST Eval Source: CERS

Eval General Type: Compliance Evaluation Inspection

Eval Date: 03-27-2014

Violations Found: No

Eval Type: Routine done by local agency

Eval Notes: Not reported

Direction Distance

Elevation Site Database(s) EPA ID Number

ARCO #1684 (Continued) \$105421973

Eval Division: Los Angeles County Fire Department

Eval Program: HW
Eval Source: CERS

Eval General Type: Compliance Evaluation Inspection

Eval Date: 06-02-2016

Violations Found: No

Eval Type: Routine done by local agency

Eval Notes: David Jensen

Eval Division: Los Angeles County Fire Department

Eval Program: HW
Eval Source: CERS

Eval General Type: Other/Unknown
Eval Date: 01-31-2017

Violations Found: Yes

Eval Type: Other, not routine, done by local agency

Eval Notes: NOTICE ISSUED TO PULL A PERMIT, REPAIR, AND RETEST UDCS,

Eval Division: Los Angeles County Department of Public Works

Eval Program: UST Eval Source: CERS

Eval General Type: Compliance Evaluation Inspection

Eval Date: 06-02-2016

Violations Found: No

Eval Type: Routine done by local agency

Eval Notes: David Jensen

Eval Division: Los Angeles County Fire Department

Eval Program: HMRRP Eval Source: CERS

Eval General Type: Compliance Evaluation Inspection

Eval Date: 10-11-2017 Violations Found: Yes

Eval Type: Routine done by local agency

Eval Notes: CERS ERRORS;LIQUID PRESENT IN ALL PIPING SUMPS;VR323 IN 87(AUX/WEST)

PIPING SUMP POSITIONED INCORRECTLY; UDC 1-8 SCTR NOT SUBMITTED.

Eval Division: Los Angeles County Department of Public Works

Eval Program: UST Eval Source: CERS

Eval General Type: Compliance Evaluation Inspection

Eval Date: 10-11-2018 Violations Found: Yes

Eval Type: Routine done by local agency

Eval Notes: NOVC: INSPECTION REPORT FOR BALL FLOAT INSPECTION NOT AVAILABLE-

PROVIDE INSPECTION REPORT OR SCHEDULE INSPECTION & SUBMIT REPORT

Eval Division: Los Angeles County Department of Public Works

Eval Program: UST Eval Source: CERS

Eval General Type: Compliance Evaluation Inspection

Eval Date: 10-12-2016 Violations Found: No

Eval Type: Routine done by local agency

Eval Notes: TWO NOTICES ISSUED V844877 TEST RESULTS, AND V844876 MUST RETEST DUE

TO NO NOTIFICATION. TANKS PASSING TESTING CERS ACCEPTED

Direction Distance

Elevation Site Database(s) EPA ID Number

ARCO #1684 (Continued) \$105421973

Eval Division: Los Angeles County Department of Public Works

Eval Program: UST Eval Source: CERS

Eval General Type: Compliance Evaluation Inspection

Eval Date: 10-21-2014

Violations Found: No

Eval Type: Routine done by local agency

Eval Notes: SENSORS IN PLACE; SUMPS/UDCS/SPBK CLEAN AND DRY. ALL DOCUMENTS AND

CERTIFICATIONS WERE ONSITE AND CURRENT. CTLS TEST DURING INSPECTION

EDR ID Number

Eval Division: Los Angeles County Department of Public Works

Eval Program: UST Eval Source: CERS

Eval General Type: Other/Unknown
Eval Date: 01-27-2017
Violations Found: Yes

Eval Type: Other, not routine, done by local agency

Eval Notes: NOTICE ISSUED TO RETEST ALL 3 FILL SUMPS AT THE PROPER LEVEL,

Eval Division: Los Angeles County Department of Public Works

Eval Program: UST Eval Source: CERS

Eval General Type: Compliance Evaluation Inspection

Eval Date: 03-27-2014

Violations Found: Yes

Eval Type: Routine done by local agency

Eval Notes: Not reported

Eval Division: Los Angeles County Fire Department

Eval Program: HMRRP Eval Source: CERS

Enforcement Action:

Site ID: 128669

Site Name: LA CANADA ARCO
Site Address: 550 FOOTHILL BLVD
Site City: LA CANADA FLINTRIDGE

 Site Zip:
 91011

 Enf Action Date:
 03-27-2014

Enf Action Type: Notice of Violation (Unified Program)

Enf Action Description: Notice of Violation Issued by the Inspector at the Time of Inspection

Enf Action Notes: Not reported

Enf Action Division: Los Angeles County Fire Department

Enf Action Program: HMRRP Enf Action Source: CERS

Coordinates:

Site ID: 128669

Facility Name: LA CANADA ARCO

Env Int Type Code: HWG
Program ID: 10267843
Coord Name: Not reported

Ref Point Type Desc: Center of a facility or station.

Latitude: 34.199980 Longitude: -118.191160

Direction Distance

Elevation Site Database(s) EPA ID Number

ARCO #1684 (Continued) \$105421973

Affiliation:

Affiliation Type Desc: Facility Mailing Address
Entity Name: Mailing Address
Entity Title: Not reported
Affiliation Address: 550 FOOTHILL BLVD

Affiliation Address: 550 FOOTHILL BLVD
Affiliation City: LA CANADA FLINTRIDGE

Affiliation State: CA

Affiliation Country: Not reported
Affiliation Zip: 91011
Affiliation Phone: Not reported

Affiliation Type Desc: Identification Signer Entity Name: DAVID R. JENSEN

Entity Title: C.E.O.

Affiliation Address: Not reported

Affiliation City: Not reported

Affiliation State: Not reported

Affiliation Country: Not reported

Affiliation Zip: Not reported

Affiliation Phone: Not reported

Affiliation Type Desc: UST Permit Applicant Entity Name: DAVID R. JENSEN

Entity Title: C.E.O.

Affiliation Address: Not reported

Affiliation City: Not reported

Affiliation State: Not reported

Affiliation Country: Not reported

Affiliation Zip: Not reported

Affiliation Phone: (818) 790-5520

Affiliation Type Desc:

Entity Name:
Entity Name:
Entity Title:
Entity Title:
Affiliation Address:

Affiliation City:

Affiliation State:

Affiliation State:

Affiliation CA

Affiliation State: CA
Affiliation Country: United States
Affiliation Zip: 91011
Affiliation Phone: (818) 790-5520

Affiliation Type Desc: CUPA District

Entity Name: Los Angeles County Fire

Entity Title: Not reported

Affiliation Address: 5825 Rickenbacker Road

Affiliation City: Commerce Affiliation State: CA

Affiliation Country: Not reported
Affiliation Zip: 90040-3027
Affiliation Phone: (323) 890-4045

Affiliation Type Desc: Environmental Contact Entity Name: DAVID R. JENSEN Entity Title: Not reported

Affiliation Address: 550 FOOTHILL BLVD
Affiliation City: LA CANADA FLINTRIDGE

Affiliation State: CA

MAP FINDINGS Map ID Direction

Distance

EDR ID Number Elevation Site Database(s) **EPA ID Number**

ARCO #1684 (Continued) S105421973

Affiliation Country: Not reported Affiliation Zip: 91011 Affiliation Phone: Not reported

Parent Corporation Affiliation Type Desc: Entity Name: LA CANADA ARCO Entity Title: Not reported Affiliation Address: Not reported Affiliation City: Not reported Affiliation State: Not reported Affiliation Country: Not reported Affiliation Zip: Not reported Affiliation Phone: Not reported

Affiliation Type Desc: Operator

Entity Name: FOOTHILL 550 INC Entity Title: Not reported Affiliation Address: Not reported Affiliation City: Not reported Affiliation State: Not reported Affiliation Country: Not reported Affiliation Zip: Not reported Affiliation Phone: (818) 790-5520

Affiliation Type Desc: **Property Owner** FOOTHILL 91011 LLC Entity Name:

Entity Title: Not reported

Affiliation Address: 550 FOOTHILL BLVD Affiliation City: LA CANADA FLINTRIDGE

Affiliation State: CA

Affiliation Country: **United States** Affiliation Zip: 91011

Affiliation Phone: (818) 790-5520

Affiliation Type Desc: **Document Preparer** Entity Name: TERRI HARLAN Entity Title: Not reported Affiliation Address: Not reported Affiliation City: Not reported Affiliation State: Not reported Affiliation Country: Not reported Affiliation Zip: Not reported Affiliation Phone: Not reported

Legal Owner Affiliation Type Desc: Entity Name: FOOTHILL 550 INC **Entity Title:** Not reported Affiliation Address: 550 FOOTHILL BLVD Affiliation City: LA CANADA FLINTRIDGE

Affiliation State: CA

United States Affiliation Country: Affiliation Zip: 91011 Affiliation Phone: (818) 790-5520

Affiliation Type Desc: **UST Tank Operator** Entity Name: FOOTHILL 550 INC Entity Title: Not reported

MAP FINDINGS Map ID

Direction Distance

EDR ID Number Elevation Site Database(s) **EPA ID Number**

ARCO #1684 (Continued) S105421973

Affiliation Address: 550 FOOTHILL BLVD Affiliation City: LA CANADA FLINTRIDGE

Affiliation State: CA

Affiliation Country: **United States** Affiliation Zip: 91011 Affiliation Phone: (818) 790-5520

Affiliation Type Desc: **UST Tank Owner** Entity Name: FOOTHILL 91011 LLC

Entity Title: Not reported

Affiliation Address: 550 FOOTHILL BLVD Affiliation City: LA CANADA FLINTRIDGE

Affiliation State: CA

Affiliation Country: **United States** Affiliation Zip: 91011 Affiliation Phone: (818) 790-5520

Α9 **BP WEST COAST PRODUCTS LLC 01684** HIST UST S113114064 **ESE** 550 W FOOTHILL BLVD **HAZNET** N/A

< 1/8 0.021 mi.

112 ft. Site 9 of 12 in cluster A

LA CANADA, CA 91011

Relative: HIST UST: Lower ALBERTO RODRIGUEZ Name:

Address: 550 W FOOTHILL BLVD Actual: City, State, Zip: LA CANADA, CA 91011 1212 ft.

> File Number: 0002645A

URL: http://geotracker.waterboards.ca.gov/ustpdfs/pdf/0002645A.pdf

Region: Not reported Facility ID: Not reported Facility Type: Not reported Not reported Other Type: Contact Name: Not reported Telephone: Not reported Owner Name: Not reported Not reported Owner Address: Owner City, St, Zip: Not reported Total Tanks: Not reported

Tank Num: Not reported Container Num: Not reported Not reported Year Installed: Tank Capacity: Not reported Tank Used for: Not reported Type of Fuel: Not reported Container Construction Thickness: Not reported Leak Detection: Not reported

Click here for Geo Tracker PDF:

HAZNET:

Name: BP WEST COAST PRODUCTS LLC 01684

Address: 550 W FOOTHILL BLVD City,State,Zip: LA CANADA, CA 910110000

2012 Year:

Direction Distance

EDR ID Number Elevation Site **EPA ID Number** Database(s)

BP WEST COAST PRODUCTS LLC 01684 (Continued)

S113114064

GEPAID: CAL000225690 Contact: Jackie Dougherty Telephone: 9494605200 Not reported Mailing Name: Mailing Address: PO BOX 80249

RCHO STA MARG, CA 926880000 Mailing City, St, Zip:

Gen County: Los Angeles TSD EPA ID: CAT080013352 TSD County: Los Angeles Tons: 0.0042

CA Waste Code: 134-Aqueous solution with total organic residues less than 10 percent H039-Other Recovery Of Reclamation For Reuse Including Acid Method:

Regeneration, Organics Recovery Ect

Facility County: Los Angeles

BP WEST COAST PRODUCTS LLC 01684 Name:

550 W FOOTHILL BLVD Address: City,State,Zip: LA CANADA, CA 910110000

Year: 2011

CAL000225690 GEPAID: Contact: Jackie Dougherty Telephone: 9494605200 Mailing Name: Not reported Mailing Address: PO BOX 80249

Mailing City, St, Zip: RCHO STA MARG, CA 926880000

Gen County: Los Angeles TSD EPA ID: CAT080013352 TSD County: Los Angeles Tons: 0.273

134-Aqueous solution with total organic residues less than 10 percent CA Waste Code: Method: H039-Other Recovery Of Reclamation For Reuse Including Acid

Regeneration, Organics Recovery Ect

Facility County: Los Angeles

BP WEST COAST PRODUCTS LLC 01684 Name:

550 W FOOTHILL BLVD Address: LA CANADA, CA 910110000 City, State, Zip:

Year: 2010

CAL000225690 GEPAID: Contact: Jackie Dougherty Telephone: 9494605200 Mailing Name: Not reported Mailing Address: PO BOX 80249

RCHO STA MARG, CA 926880000 Mailing City, St, Zip:

Gen County: Los Angeles TSD EPA ID: CAT080013352 TSD County: Los Angeles

Tons:

CA Waste Code: 134-Aqueous solution with total organic residues less than 10 percent H039-Other Recovery Of Reclamation For Reuse Including Acid Method:

Regeneration, Organics Recovery Ect

Facility County: Los Angeles

Name: BP WEST COAST PRODUCTS LLC 01684

Address: 550 W FOOTHILL BLVD LA CANADA, CA 910110000 City, State, Zip:

2009 Year:

Direction Distance

Elevation Site Database(s) EPA ID Number

BP WEST COAST PRODUCTS LLC 01684 (Continued)

S113114064

EDR ID Number

GEPAID: CAL000225690
Contact: Jackie Dougherty
Telephone: 9494605200
Mailing Name: Not reported
Mailing Address: PO BOX 80249

Mailing City, St, Zip: RCHO STA MARG, CA 926880000

Gen County: Los Angeles
TSD EPA ID: CAT080013352
TSD County: Los Angeles
Tons: 0.147

CA Waste Code: 134-Aqueous solution with total organic residues less than 10 percent Method: H039-Other Recovery Of Reclamation For Reuse Including Acid

Regeneration, Organics Recovery Ect

Facility County: Los Angeles

Name: BP WEST COAST PRODUCTS LLC 01684

Address: 550 W FOOTHILL BLVD
City,State,Zip: LA CANADA, CA 910110000

Year: 2008

GEPAID: CAL000225690
Contact: Jackie Dougherty
Telephone: 9494605200
Mailing Name: Not reported
Mailing Address: PO BOX 80249

Mailing City, St, Zip: RCHO STA MARG, CA 926880000

Gen County: Los Angeles
TSD EPA ID: CAT080013352
TSD County: Los Angeles
Tons: 0.1722

CA Waste Code: 134-Aqueous solution with total organic residues less than 10 percent Method: H039-Other Recovery Of Reclamation For Reuse Including Acid

Regeneration, Organics Recovery Ect

Facility County: Los Angeles

<u>Click this hyperlink</u> while viewing on your computer to access 8 additional CA_HAZNET: record(s) in the EDR Site Report.

A10 ALBERTO RODRIGUEZ CERS HAZ WASTE U001566498

ESE 550 FOOTHILL BLVD < 1/8 LA CANADA, CA 91011

0.021 mi.

112 ft. Site 10 of 12 in cluster A

Relative: CERS HAZ WASTE:
Lower Site ID:

 Lower
 Site ID:
 363789

 Actual:
 CERS ID:
 10657264

 1212 ft.
 Name:
 FIRSTELEMENT FUEL

Address: 550 FOOTHILL BLVD UNIT B
City,State,Zip: LA CANADA FLINTRIDGE, CA 91011

CERS Description: Hazardous Waste Generator

Evaluation:

Eval General Type: Compliance Evaluation Inspection

Eval Date: 06-02-2016

Violations Found: No

Eval Type: Routine done by local agency

Eval Notes: Joel Ewanick

Eval Division: Los Angeles County Fire Department

HIST UST

CERS

N/A

Direction Distance Elevation

evation Site Database(s) EPA ID Number

ALBERTO RODRIGUEZ (Continued)

U001566498

EDR ID Number

Eval Program: HMRRP Eval Source: CERS

Eval General Type: Compliance Evaluation Inspection

Eval Date: 06-02-2016

Violations Found: No

Eval Type: Routine done by local agency

Eval Notes: Not reported

Eval Division: Los Angeles County Fire Department

Eval Program: HW
Eval Source: CERS

Eval General Type: Other/Unknown Eval Date: 06-27-2016

Violations Found: No

Eval Type: Other, not routine, done by local agency

Eval Notes: Not reported

Eval Division: Los Angeles County Fire Department

Eval Program: HW
Eval Source: CERS

Affiliation:

Affiliation Type Desc: CUPA District

Entity Name: Los Angeles County Fire

Entity Title: Not reported

Affiliation Address: 5825 Rickenbacker Road

Affiliation City: Commerce
Affiliation State: CA
Affiliation Country: Not reported

Affiliation Country: Not reported
Affiliation Zip: 90040-3027
Affiliation Phone: (323) 890-4045

Affiliation Type Desc: Document Preparer

Entity Name: Tyler Furuya Entity Title: Not reported Affiliation Address: Not reported Not reported Affiliation City: Affiliation State: Not reported Affiliation Country: Not reported Affiliation Zip: Not reported Affiliation Phone: Not reported

Affiliation Type Desc: Parent Corporation FirstElement Fuel **Entity Name:** Entity Title: Not reported Affiliation Address: Not reported Affiliation City: Not reported Affiliation State: Not reported Affiliation Country: Not reported Affiliation Zip: Not reported Affiliation Phone: Not reported

Affiliation Type Desc: Environmental Contact Entity Name: Ghassan Sleiman Entity Title: Not reported

Affiliation Address: 5151 California Avenue Suite 220

Affiliation City: Irvine

MAP FINDINGS Map ID Direction

Distance

EDR ID Number Elevation Site Database(s) **EPA ID Number**

ALBERTO RODRIGUEZ (Continued)

U001566498

Affiliation State: CA

Affiliation Country: Not reported Affiliation Zip: 92617 Affiliation Phone: Not reported

Affiliation Type Desc: Facility Mailing Address Entity Name: Mailing Address Entity Title: Not reported

Affiliation Address: 5151 California Avenue Suite 220

Affiliation City: Irvine Affiliation State: CA

Affiliation Country: Not reported Affiliation Zip: 92617 Affiliation Phone: Not reported

Affiliation Type Desc: Identification Signer

Entity Name: Tim Brown Entity Title: COO

Affiliation Address: Not reported Affiliation City: Not reported Affiliation State: Not reported Affiliation Country: Not reported Affiliation Zip: Not reported Affiliation Phone: Not reported

Affiliation Type Desc: Legal Owner

Entity Name: FirstElement Fuel Inc

Entity Title: Not reported

Affiliation Address: 5151 California Avenue Suite 220

Affiliation City: Irvine Affiliation State: CA

Affiliation Country: **United States** Affiliation Zip: 92617

(949) 205-5553 Affiliation Phone:

Affiliation Type Desc: Operator

Entity Name: FirstElement Fuel - True Zero

Entity Title: Not reported Affiliation Address: Not reported Affiliation City: Not reported Affiliation State: Not reported Affiliation Country: Not reported Affiliation Zip: Not reported (844) 878-9376 Affiliation Phone:

Property Owner Affiliation Type Desc: Entity Name: David Jensen **Entity Title:** Not reported Affiliation Address: Not reported Affiliation City: Not reported Affiliation State: Not reported Affiliation Country: **United States** Affiliation Zip: Not reported Affiliation Phone: (626) 390-6534

Direction Distance

Elevation Site Database(s) EPA ID Number

ALBERTO RODRIGUEZ (Continued)

U001566498

EDR ID Number

HIST UST:

Name: ALBERTO RODRIGUEZ
Address: 550 FOOTHILL BLVD
City,State,Zip: LA CANADA, CA 91011

File Number: Not reported URL: Not reported Region: STATE Facility ID: 00000026602 Facility Type: Gas Station Other Type: Not reported Contact Name: Not reported Telephone: 000000000

Owner Name: ARCO PETROLEUM PRODUCTS CO.
Owner Address: 515 SOUTH FLOWER STREET
Owner City,St,Zip: LOS ANGELES, CA 90071

Total Tanks: 0005

Tank Num: 001

 Container Num:
 0000000001

 Year Installed:
 1962

 Tank Capacity:
 00006000

 Tank Used for:
 PRODUCT

 Type of Fuel:
 06

 Container Construction Thickness:
 0000240

Leak Detection: Stock Inventor, 10

Tank Num: 002

Container Num: 0000000002
Year Installed: 1962
Tank Capacity: 00008000
Tank Used for: PRODUCT
Type of Fuel: 06
Container Construction Thickness: 0000240

Leak Detection: Stock Inventor, 10

Tank Num: 003

Container Num: 0000000003
Year Installed: 1962
Tank Capacity: 00008000
Tank Used for: PRODUCT
Type of Fuel: 06
Container Construction Thickness: 0000240

Leak Detection: Stock Inventor, 10

Tank Num: 004

 Container Num:
 0000000004

 Year Installed:
 1978

 Tank Capacity:
 00010000

 Tank Used for:
 PRODUCT

 Type of Fuel:
 06

 Container Construction Thickness:
 0000240

Leak Detection: Stock Inventor, 10

Tank Num: 005

Container Num: 0000000005
Year Installed: Not reported
Tank Capacity: 00000280

Direction Distance

Elevation Site Database(s) EPA ID Number

ALBERTO RODRIGUEZ (Continued)

U001566498

EDR ID Number

Tank Used for: PRODUCT
Type of Fuel: WASTE OIL
Container Construction Thickness: 0000093
Leak Detection: Stock Inventor

CERS:

Name: FIRSTELEMENT FUEL
Address: 550 FOOTHILL BLVD UNIT B
City,State,Zip: LA CANADA FLINTRIDGE, CA 91011

Site ID: 363789 CERS ID: 10657264

CERS Description: Chemical Storage Facilities

Evaluation:

Eval General Type: Compliance Evaluation Inspection

Eval Date: 06-02-2016

Violations Found: No

Eval Type: Routine done by local agency

Eval Notes: Joel Ewanick

Eval Division: Los Angeles County Fire Department

Eval Program: HMRRP Eval Source: CERS

Eval General Type: Compliance Evaluation Inspection

Eval Date: 06-02-2016

Violations Found: No

Eval Type: Routine done by local agency

Eval Notes: Not reported

Eval Division: Los Angeles County Fire Department

Eval Program: HW
Eval Source: CERS

Eval General Type: Other/Unknown Eval Date: 06-27-2016

Violations Found: No

Eval Type: Other, not routine, done by local agency

Eval Notes: Not reported

Eval Division: Los Angeles County Fire Department

Eval Program: HW
Eval Source: CERS

Affiliation:

Affiliation Type Desc: CUPA District

Entity Name: Los Angeles County Fire

Entity Title: Not reported

Affiliation Address: 5825 Rickenbacker Road

Affiliation City: Commerce
Affiliation State: CA

Affiliation Country: Not reported
Affiliation Zip: 90040-3027
Affiliation Phone: (323) 890-4045

Affiliation Type Desc:
Entity Name:
Tyler Furuya
Entity Title:
Affiliation Address:
Affiliation City:
Document Preparer
Tyler Furuya
Not reported
Not reported
Not reported

Direction Distance

Elevation Site Database(s) EPA ID Number

ALBERTO RODRIGUEZ (Continued)

U001566498

EDR ID Number

Affiliation State: Not reported
Affiliation Country: Not reported
Affiliation Zip: Not reported
Affiliation Phone: Not reported

Affiliation Type Desc: Parent Corporation Entity Name: FirstElement Fuel Entity Title: Not reported Affiliation Address: Not reported Affiliation City: Not reported Affiliation State: Not reported Affiliation Country: Not reported Not reported Affiliation Zip: Affiliation Phone: Not reported

Affiliation Type Desc: Environmental Contact Entity Name: Ghassan Sleiman Not reported

Affiliation Address: 5151 California Avenue Suite 220

Affiliation City: Irvine
Affiliation State: CA

Affiliation Country: Not reported
Affiliation Zip: 92617
Affiliation Phone: Not reported

Affiliation Type Desc: Facility Mailing Address
Entity Name: Mailing Address
Entity Title: Not reported

Affiliation Address: 5151 California Avenue Suite 220

Affiliation City: Irvine Affiliation State: CA

Affiliation Country: Not reported
Affiliation Zip: 92617
Affiliation Phone: Not reported

Affiliation Type Desc: Identification Signer

Entity Name: Tim Brown **Entity Title:** COO Affiliation Address: Not reported Affiliation City: Not reported Not reported Affiliation State: Affiliation Country: Not reported Affiliation Zip: Not reported Not reported Affiliation Phone:

Affiliation Type Desc: Legal Owner
Entity Name: FirstElement Fuel Inc

Entity Title: Not reported

Affiliation Address: 5151 California Avenue Suite 220

Affiliation City: Irvine
Affiliation State: CA

Affiliation Country: United States
Affiliation Zip: 92617

Affiliation Phone: (949) 205-5553

Affiliation Type Desc: Operator

Entity Name: FirstElement Fuel - True Zero

Direction Distance

Distance Elevation Site EDR ID Number

EDR ID Number

EPA ID Number

ALBERTO RODRIGUEZ (Continued)

U001566498

Entity Title:

Affiliation Address:

Affiliation City:

Affiliation State:

Affiliation Country:

Affiliation Country:

Affiliation Zip:

Affiliation Phone:

Not reported

Not reported

Not reported

Not reported

Not reported

(844) 878-9376

Affiliation Type Desc: Property Owner Entity Name: David Jensen Entity Title: Not reported Affiliation Address: Not reported Affiliation City: Not reported Affiliation State: Not reported **United States** Affiliation Country: Affiliation Zip: Not reported Affiliation Phone: (626) 390-6534

B11 CHEVRON USA SS 096368 UST U003776414
NNW 623 FOOTHILL BLVD N/A

< 1/8 LA CANADA FLINTRIDGE, CA 91011

0.024 mi.

126 ft. Site 1 of 11 in cluster B

Relative: UST:

HigherName:CHEVRON USA SS 096368Actual:Address:623 FOOTHILL BLVD

1229 ft. City,State,Zip: LA CANADA FLINTRIDGE, CA 91011

Facility ID: 9924

Permitting Agency: LOS ANGELES COUNTY

Latitude: 34.2027293 Longitude: -118.190899

B12 LA CANADA CHEVRON LUST \$103943884

NNW 623 FOOTHILL BLVD Cortese N/A

< 1/8 LA CANADA FLINTRIDGE, CA 91011 LOS ANGELES CO. HMS 0.024 mi.

126 ft. Site 2 of 11 in cluster B

Relative: LUST: Higher Name:

Actual: Address: 623 FOOTHILL BLVD

1229 ft. City, State, Zip: LA CANADA FLINTRIDGE, CA 91011-3403

1229 ft. City, State, Zip: LA CANADA FLINTRIDGE, CA 91011-3403 Los ANGELES RWQCB (REGION 4)

Case Type: LUST Cleanup Site

Geo Track: http://geotracker.waterboards.ca.gov/profile_report.asp?global_id=T10000003396

CHEVRON SERVICE STATIONS #9-6368

 Global Id:
 T10000003396

 Latitude:
 34.2010525965577

 Longitude:
 -118.192157149315

 Status:
 Open - Site Assessment

Status Date: 11/16/2011
Case Worker: NB
RB Case Number: I-09924A

Local Agency: LOS ANGELES COUNTY

File Location: Not reported

Direction Distance

Elevation Site Database(s) EPA ID Number

LA CANADA CHEVRON (Continued)

S103943884

EDR ID Number

Local Case Number: 010065-009924

Potential Media Affect: Aquifer used for drinking water supply

Potential Contaminants of Concern: Gasoline Site History: Not reported

LUST:

Global Id: T10000003396

Contact Type: Regional Board Caseworker

Contact Name: NHAN BAO

Organization Name: LOS ANGELES RWQCB (REGION 4)
Address: 320 WEST 4TH STREET, SUITE 200

City: LOS ANGELES

Email: nbao@waterboards.ca.gov

Phone Number: 2135766703

Global Id: T10000003396

Contact Type: Local Agency Caseworker
Contact Name: PHILLIP GHARIBIANS-TABRIZI
Organization Name: LOS ANGELES COUNTY
Address: 900 S. FREMONT AVE.

City: ALHAMBRA

Email: pgharibians@dpw.lacounty.gov

Phone Number: Not reported

LUST:

 Global Id:
 T1000003396

 Action Type:
 ENFORCEMENT

 Date:
 09/05/2017

 Action:
 Staff Letter

 Global Id:
 T1000003396

 Action Type:
 ENFORCEMENT

 Date:
 05/14/2019

 Action:
 Staff Letter

 Global Id:
 T10000003396

 Action Type:
 ENFORCEMENT

 Date:
 08/27/2014

 Action:
 Staff Letter

Global Id: T10000003396
Action Type: RESPONSE
Date: 07/15/2015

Action: Monitoring Report - Quarterly

 Global Id:
 T10000003396

 Action Type:
 RESPONSE

 Date:
 04/15/2015

Action: Monitoring Report - Quarterly

Global Id: T10000003396
Action Type: RESPONSE
Date: 10/15/2015

Action: Monitoring Report - Quarterly

Global Id: T10000003396 Action Type: RESPONSE

Direction Distance

Elevation Site Database(s) EPA ID Number

LA CANADA CHEVRON (Continued)

S103943884

EDR ID Number

Date: 01/15/2016

Action: Monitoring Report - Quarterly

Global Id: T10000003396
Action Type: RESPONSE
Date: 01/15/2012

Action: Other Report / Document

 Global Id:
 T10000003396

 Action Type:
 RESPONSE

 Date:
 03/15/2012

Action: Other Report / Document

Global Id: T10000003396
Action Type: RESPONSE
Date: 01/15/2018

Action: Monitoring Report - Semi-Annually

Global Id: T10000003396
Action Type: RESPONSE
Date: 01/15/2019

Action: Monitoring Report - Semi-Annually

Global Id: T10000003396
Action Type: RESPONSE
Date: 04/15/2017

Action: Monitoring Report - Quarterly

Global Id: T10000003396
Action Type: RESPONSE
Date: 10/30/2017

Action: Soil and Water Investigation Report

Global Id: T10000003396
Action Type: RESPONSE
Date: 06/14/2019

Action: Soil and Water Investigation Workplan

Global Id: T10000003396
Action Type: RESPONSE
Date: 01/31/2017

Action: Monitoring Report - Quarterly

 Global Id:
 T10000003396

 Action Type:
 RESPONSE

 Date:
 07/15/2017

Action: Monitoring Report - Quarterly

 Global Id:
 T10000003396

 Action Type:
 RESPONSE

 Date:
 10/15/2016

Action: Monitoring Report - Quarterly

 Global Id:
 T10000003396

 Action Type:
 RESPONSE

 Date:
 07/15/2018

Action: Monitoring Report - Semi-Annually

Direction Distance

Elevation Site Database(s) EPA ID Number

LA CANADA CHEVRON (Continued)

S103943884

EDR ID Number

 Global Id:
 T10000003396

 Action Type:
 ENFORCEMENT

 Date:
 12/07/2016

 Action:
 Staff Letter

 Global Id:
 T10000003396

 Action Type:
 Other

 Date:
 05/01/1998

 Action:
 Leak Stopped

Global Id: T10000003396
Action Type: RESPONSE
Date: 04/15/2012

Action: Other Report / Document

Global Id: T10000003396
Action Type: RESPONSE
Date: 07/15/2016

Action: Monitoring Report - Quarterly

Global Id: T10000003396
Action Type: RESPONSE
Date: 07/15/2016

Action: Conceptual Site Model

Global Id: T10000003396
Action Type: RESPONSE
Date: 06/23/2014

Action: Soil and Water Investigation Workplan - Regulator Responded

 Global Id:
 T10000003396

 Action Type:
 RESPONSE

 Date:
 01/31/2017

Action: Soil and Water Investigation Workplan - Regulator Responded

 Global Id:
 T10000003396

 Action Type:
 ENFORCEMENT

 Date:
 12/05/2011

Action: Referral to Regional Board

 Global Id:
 T1000003396

 Action Type:
 ENFORCEMENT

 Date:
 01/27/2012

 Action:
 Staff Letter

Global Id: T10000003396
Action Type: RESPONSE
Date: 07/15/2012

Action: Other Report / Document

 Global Id:
 T10000003396

 Action Type:
 ENFORCEMENT

 Date:
 06/05/2017

 Action:
 Staff Letter

Global Id: T10000003396
Action Type: RESPONSE

Direction Distance

Elevation Site Database(s) EPA ID Number

LA CANADA CHEVRON (Continued)

S103943884

EDR ID Number

Date: 10/15/2013

Action: Other Report / Document

 Global Id:
 T10000003396

 Action Type:
 Other

 Date:
 11/09/2011

 Action:
 Leak Reported

 Global Id:
 T10000003396

 Action Type:
 RESPONSE

 Date:
 04/15/2014

Action: Other Report / Document

Global Id: T10000003396
Action Type: RESPONSE
Date: 12/15/2014

Action: Site Assessment Report

LUST:

Global Id: T10000003396

Status: Open - Case Begin Date

Status Date: 05/01/1998

Global Id: T10000003396

Status: Open - Site Assessment

Status Date: 11/16/2011

CORTESE:

Name: CHEVRON SERVICE STATIONS #9-6368

Address: 623 FOOTHILL BLVD

City,State,Zip: LA CANADA FLINTRIDGE, CA

Region: CORTESE
Envirostor Id: Not reported
Global ID: T1000003396
Site/Facility Type: LUST CLEANUP SITE

Cleanup Status: OPEN - SITE ASSESSMENT

Status Date: Not reported Site Code: Not reported Latitude: Not reported Longitude: Not reported Owner: Not reported Not reported Enf Type: Swat R: Not reported Flag: active Order No: Not reported

Waste Discharge System No:

Effective Date:

Region 2:

WID Id:

Solid Waste Id No:

Waste Management Uit Name:

Not reported
Not reported
Not reported
Not reported
Not reported
Not reported
Active Open

LOS ANGELES CO. HMS:

Name: LA CANADA CHEVRON

MAP FINDINGS Map ID

Direction Distance

EDR ID Number Elevation Site Database(s) **EPA ID Number**

LA CANADA CHEVRON (Continued)

S103943884

Address: 623 FOOTHILL BLVD

LA CANADA FLINTRIDGE, CA 910113403 City,State,Zip:

LA Region:

Permit Category: Not reported Facility Id: 010065-028100 Facility Type: Not reported Facility Status: OPEN 3Z Area:

Permit Number: Not reported Permit Status: Not reported

CERS:

CHEVRON SERVICE STATIONS #9-6368 Name:

Address: 623 FOOTHILL BLVD

City,State,Zip: LA CANADA FLINTRIDGE, CA 91011-3403

Site ID: 225008 CERS ID: T10000003396

CERS Description: Leaking Underground Storage Tank Cleanup Site

Affiliation:

Affiliation Type Desc: Local Agency Caseworker

PHILLIP GHARIBIANS-TABRIZI - LOS ANGELES COUNTY Entity Name:

Entity Title: Not reported

Affiliation Address: 900 S. FREMONT AVE.

Affiliation City: ALHAMBRA Affiliation State: CA Affiliation Country: Not reported Affiliation Zip: Not reported Affiliation Phone: Not reported

Regional Board Caseworker Affiliation Type Desc:

Entity Name: NHAN BAO - LOS ANGELES RWQCB (REGION 4)

Entity Title: Not reported

320 WEST 4TH STREET, SUITE 200 Affiliation Address:

LOS ANGELES Affiliation City:

Affiliation State: CA

Affiliation Country: Not reported Affiliation Zip: Not reported 2135766703 Affiliation Phone:

CHEVRON (STATION #96368/1958)

623 W FOOTHILL BLVD LA CANADA FLINTRIDGE, CA 91011

< 1/8 0.024 mi.

B13 NNW

126 ft. Site 3 of 11 in cluster B

Relative: CERS HAZ WASTE:

Higher Site ID: 18280 CERS ID: 10290529 Actual:

Name: CHEVRON (STATION #96368/1958) 1229 ft.

> Address: 623 W FOOTHILL BLVD

LA CANADA FLINTRIDGE, CA 91011 City,State,Zip:

CERS Description: Hazardous Waste Generator

Violations:

Site ID: 18280

Site Name: CHEVRON (STATION #96368/1958) CERS HAZ WASTE \$123504040

CERS

N/A

CERS TANKS

Direction Distance

Elevation Site Database(s) EPA ID Number

CHEVRON (STATION #96368/1958) (Continued)

S123504040

EDR ID Number

Violation Date: 02-06-2017

Citation: 23 CCR 16 2711(a)(8) - California Code of Regulations, Title 23,

Chapter 16, Section(s) 2711(a)(8)

Violation Description: Failure to submit as-built plans for the location and orientation of

the tanks and appurtenant piping systems for new installations and/or

with the permit application.

Violation Notes: Returned to compliance on 03/21/2017.

Violation Division: Los Angeles County Department of Public Works

Violation Program: UST Violation Source: CERS

Site ID: 18280

Site Name: CHEVRON (STATION #96368/1958)

Violation Date: 10-12-2015

Citation: HSC 6.7 25299 - California Health and Safety Code, Chapter 6.7,

Section(s) 25299

Violation Description: Failure to comply with one or more of the operating permit conditions.

Violation Notes: Returned to compliance on 11/19/2015.

Violation Division: Los Angeles County Department of Public Works

Violation Program: UST Violation Source: CERS

Site ID: 18280

Site Name: CHEVRON (STATION #96368/1958)

Violation Date: 03-01-2017

Citation: 23 CCR 16 2712 - California Code of Regulations, Title 23, Chapter 16,

Section(s) 2712

Violation Description: Failure to comply with any of the applicable requirements of the

permit issued for the operation of the UST system.

Violation Notes: Returned to compliance on 03/02/2017.

Violation Division: Los Angeles County Department of Public Works

Violation Program: UST Violation Source: CERS

Site ID: 18280

Site Name: CHEVRON (STATION #96368/1958)

Violation Date: 10-12-2015

Citation: 23 CCR 16 2712(i) - California Code of Regulations, Title 23, Chapter

16, Section(s) 2712(i)

Violation Description: Failure to maintain on site an approved monitoring plan.

Violation Notes: Returned to compliance on 11/19/2015.

Violation Division: Los Angeles County Department of Public Works

Violation Program: UST Violation Source: CERS

Evaluation:

Eval General Type: Compliance Evaluation Inspection

Eval Date: 09-14-2016 Violations Found: No

Eval Type: Routine done by local agency

Eval Notes: ALL 4 S/WALLED TANKS PASSING, V/R STATING ALL NORMAL, SUMPS/UDC'S

CLEAN/DRY. SENSORS CORRECT AT LOW POINTS. CERS COMPLETE AND ACCEPTED

Eval Division: Los Angeles County Department of Public Works

Eval Program: UST Eval Source: CERS

Eval General Type: Compliance Evaluation Inspection

Direction Distance

Elevation Site Database(s) EPA ID Number

CHEVRON (STATION #96368/1958) (Continued)

S123504040

EDR ID Number

Eval Date: 10-09-2014

Violations Found: No

Eval Type: Routine done by local agency

Eval Notes: CTLS-101613,SCTR-070513FAILED,PRINTOUTS W/PASSING 0.2GPH ONSITE,TLS

350R MON, VR 208-SUMPS&UDC, VR PLLD-ELLD, FLPRS, SMITH PIPING

Eval Division: Los Angeles County Department of Public Works

Eval Program: UST Eval Source: CERS

Eval General Type: Other/Unknown Eval Date: 10-16-2015

Violations Found: No

Eval Type: Other, not routine, done by local agency

Eval Notes: UDCS INSTALLED AS APPROVED; 89-UST CHANGED TO 87-UST; THE TWO 87 PRO

DUCT LINES MANIFOLDED BEFORE UDC.NOVC:WORK ON 89-UST VAPOR VENT LINE

Eval Division: Los Angeles County Department of Public Works

Eval Program: UST Eval Source: CERS

Eval General Type: Compliance Evaluation Inspection

Eval Date: 01-17-2018

Violations Found: No

Eval Type: Routine done by local agency
Eval Notes: Mauricio Tovar, Manager

Eval Division: Los Angeles County Fire Department

Eval Program: HMRRP Eval Source: CERS

Eval General Type: Compliance Evaluation Inspection

Eval Date: 01-17-2018

Violations Found: No

Eval Type: Routine done by local agency
Eval Notes: Mauricio Tovar, Manager

Eval Division: Los Angeles County Fire Department

Eval Program: HW
Eval Source: CERS

Eval General Type: Compliance Evaluation Inspection

Eval Date: 09-11-2018

Violations Found: No

Eval Type: Routine done by local agency

Eval Notes: ALL RECORDS COMPLETE (IN 3 DIFFERENT BOOKS) SUMPS/UDC'S CLEAN DRY

SENSORS CORRECT, AT LOW POINTS. V/R STATING ALL NORMAL.

Eval Division: Los Angeles County Department of Public Works

Eval Program: UST Eval Source: CERS

Eval General Type: Other/Unknown
Eval Date: 03-01-2017
Violations Found: Yes

Eval Type: Other, not routine, done by local agency

Eval Notes: CONTRACTOR FAILED TO APPLY FOR A PERMIT WITHIN 5 DAYS OF PERFORMING

WORK

Eval Division: Los Angeles County Department of Public Works

Eval Program: UST Eval Source: CERS

Direction Distance

Elevation Site Database(s) EPA ID Number

CHEVRON (STATION #96368/1958) (Continued)

S123504040

EDR ID Number

Eval General Type: Compliance Evaluation Inspection

Eval Date: 04-24-2014

Violations Found: No

Eval Type: Routine done by local agency

Eval Notes: Not reported

Eval Division: Los Angeles County Fire Department

Eval Program: HMRRP Eval Source: CERS

Eval General Type: Compliance Evaluation Inspection

Eval Date: 04-24-2014

Violations Found: No

Eval Type: Routine done by local agency

Eval Notes: Not reported

Eval Division: Los Angeles County Fire Department

Eval Program: HW
Eval Source: CERS

Eval General Type: Other/Unknown Eval Date: 05-13-2015

Violations Found: No

Eval Type: Other, not routine, done by local agency

Eval Notes: 5 UDCS REMOVED(1/2, 3/4, 5/6, 7/8, 9/10): ONE SOIL SAMPLE TAKEN 2-FT

BELOW EACH UDC BOTTOM. SAMPLING: JIM CARRINO, WAYNE PERRY GEOLOGIST

Eval Division: Los Angeles County Department of Public Works

Eval Program: UST Eval Source: CERS

Eval General Type: Compliance Evaluation Inspection

Eval Date: 10-02-2015 Violations Found: Yes

Eval Type: Routine done by local agency

Eval Notes: SUMPS CLEAN/NO LIQU; SENSORS AT LOW PT; SW TANKS-MONTHLY 0.2 GPH CSLD

TEST PASSED; NOVC ISSUED RE PPRWRK(OVERDUE PERMIT; SB989 6MO TEST; ETC)

Eval Division: Los Angeles County Department of Public Works

Eval Program: UST Eval Source: CERS

Eval General Type: Other/Unknown
Eval Date: 02-06-2017
Violations Found: Yes

Eval Type: Other, not routine, done by local agency

Eval Notes: SENSOR IN THE 87 TANK 2 STP SUMP DURING 9/14/16 MONITORING CERT.

Eval Division: Los Angeles County Department of Public Works

Eval Program: UST Eval Source: CERS

Eval General Type: Other/Unknown Eval Date: 08-01-2016

Violations Found: No

Eval Type: Other, not routine, done by local agency

Eval Notes: POST-CONST SB989 IN PROGRESS FOR REPAIRED 87 PENETRATION FITTINGS (3

ELEC & 1 PRODUCT). REPAIRS PER A834917. SB989 HAD 2 PASS TESTS

Eval Division: Los Angeles County Department of Public Works

Eval Program: UST Eval Source: CERS

Direction Distance

Elevation Site Database(s) EPA ID Number

CHEVRON (STATION #96368/1958) (Continued)

S123504040

EDR ID Number

Eval General Type: Compliance Evaluation Inspection

Eval Date: 09-13-2017

Violations Found: No

Eval Type: Routine done by local agency

Eval Notes: SUMPS/SPBK/UDCS WERE FREE OF DEBRIS/FLUID; SENSORS OK AND IN PLACE;

ATG CERT, MONTHLY ATG PRINTOUTS, ANNUAL TANK TEST.CERS ACCEPTED.

Eval Division: Los Angeles County Department of Public Works

Eval Program: UST Eval Source: CERS

Affiliation:

Affiliation Type Desc: CUPA District

Entity Name: Los Angeles County Fire

Entity Title: Not reported

Affiliation Address: 5825 Rickenbacker Road

Affiliation City: Commerce
Affiliation State: CA

Affiliation Country: Not reported
Affiliation Zip: 90040-3027
Affiliation Phone: (323) 890-4045

Affiliation Type Desc: Environmental Contact

Entity Name: CHEVRON PRODUCTS COMPANY (A DIVISION OF CHEVRON U.S.A. INC.)

Entity Title: Not reported

Affiliation Address: PO BOX 6004, ATTN: PERMIT DESK

Affiliation City: SAN RAMON

Affiliation State: CA

Affiliation Country: Not reported
Affiliation Zip: 94583
Affiliation Phone: Not reported

Affiliation Type Desc: Identification Signer Entity Name: Andrea Vilchis

Entity Title: RETAIL HES SPECIALIST

Affiliation Address: Not reported
Affiliation City: Not reported
Affiliation State: Not reported
Affiliation Country: Not reported
Affiliation Zip: Not reported
Affiliation Phone: Not reported

Affiliation Type Desc: UST Property Owner Name Entity Name: CARESIO FAMILY TRUST

Entity Title: Not reported

Affiliation Address: 2340 S EL CAMINO REAL STE 15

Affiliation City: SAN CLEMENTE

Affiliation State: CA

Affiliation Country: United States
Affiliation Zip: 92672
Affiliation Phone: (949) 492-5307

Affiliation Type Desc: UST Tank Operator

Entity Name: CHEVRON PRODUCTS COMPANY (A DIVISION OF CHEVRON U.S.A. INC.)

Entity Title: Not reported

Affiliation Address: P.O. BOX 6004, ATTN: PERMIT DESK

Affiliation City: SAN RAMON

Affiliation State: CA

Direction Distance

EDR ID Number Elevation Site Database(s) **EPA ID Number**

CHEVRON (STATION #96368/1958) (Continued)

S123504040

Affiliation Country: United States 94583 Affiliation Zip: Affiliation Phone: (925) 842-9002

Affiliation Type Desc: **Document Preparer** Entity Name: Andrea Vilchis Entity Title: Not reported Affiliation Address: Not reported Affiliation City: Not reported Affiliation State: Not reported Affiliation Country: Not reported Not reported Affiliation Zip: Affiliation Phone: Not reported

Affiliation Type Desc: Operator

CHEVRON #96368/1958 **Entity Name:**

Entity Title: Not reported Affiliation Address: Not reported Affiliation City: Not reported Affiliation State: Not reported Affiliation Country: Not reported Affiliation Zip: Not reported Affiliation Phone: (818) 790-2132

Affiliation Type Desc: Legal Owner

Entity Name: CHEVRON PRODUCTS COMPANY (A DIVISION OF CHEVRON U.S.A. INC.)

Entity Title: Not reported

Affiliation Address: PO BOX 6004, ATTN: PERMIT DESK

Affiliation City: SAN RAMON

Affiliation State: CA

Affiliation Country: **United States** Affiliation Zip: 94583-0904 Affiliation Phone: (925) 842-9002

Affiliation Type Desc: Parent Corporation

Entity Name: CHEVRON PRODUCTS COMPANY (A DIVISION OF CHEVRON U.S.A. INC.)

Entity Title: Not reported Affiliation Address: Not reported Affiliation City: Not reported Affiliation State: Not reported Not reported Affiliation Country: Affiliation Zip: Not reported Affiliation Phone: Not reported

Facility Mailing Address Affiliation Type Desc: Entity Name: Mailing Address **Entity Title:** Not reported

Affiliation Address: PO BOX 6004, ATTN: PERMIT DESK

SAN RAMON Affiliation City:

Affiliation State: CA

Affiliation Country: Not reported Affiliation Zip: 94583-0904 Affiliation Phone: Not reported

Affiliation Type Desc: Property Owner

Entity Name: CARESIO FAMILY TRUST

Entity Title: Not reported

Direction Distance

Elevation Site Database(s) EPA ID Number

CHEVRON (STATION #96368/1958) (Continued)

S123504040

EDR ID Number

Affiliation Address: 2340 S EL CAMINO REAL STE 15

Affiliation City: SAN CLEMENTE

Affiliation State: CA

Affiliation Country:

Affiliation Zip:

Affiliation Zip:

92672

Affiliation Phone:

(949) 492-5307

Affiliation Type Desc: UST Permit Applicant

Entity Name: CHARLES BITTLE - 10/16/2015

Entity Title:

Affiliation Address:

Affiliation City:

Affiliation State:

Affiliation Country:

Affiliation Country:

Affiliation Zip:

Affiliation Phone:

RETAIL HES

Not reported

Not reported

Not reported

(925) 842-9002

Affiliation Type Desc: UST Tank Owner

Entity Name: CHEVRON PRODUCTS COMPANY (A DIVISION OF CHEVRON U.S.A. INC.)

Entity Title: Not reported

Affiliation Address: P.O. BOX 6004, ATTN: PERMIT DESK

Affiliation City: SAN RAMON
Affiliation State: CA

Affiliation Country: United States
Affiliation Zip: 94583
Affiliation Phone: (925) 842-9002

CERS TANKS:

Name: CHEVRON (STATION #96368/1958)

Address: 623 W FOOTHILL BLVD

City,State,Zip: LA CANADA FLINTRIDGE, CA 91011

Site ID: 18280 CERS ID: 10290529

CERS Description: Underground Storage Tank

Violations:

Site ID: 18280

Site Name: CHEVRON (STATION #96368/1958)

Violation Date: 02-06-2017

Citation: 23 CCR 16 2711(a)(8) - California Code of Regulations, Title 23,

Chapter 16, Section(s) 2711(a)(8)

Violation Description: Failure to submit as-built plans for the location and orientation of

the tanks and appurtenant piping systems for new installations and/or

with the permit application.

Violation Notes: Returned to compliance on 03/21/2017.

Violation Division: Los Angeles County Department of Public Works

Violation Program: UST Violation Source: CERS

Site ID: 18280

Site Name: CHEVRON (STATION #96368/1958)

Violation Date: 10-12-2015

Citation: HSC 6.7 25299 - California Health and Safety Code, Chapter 6.7,

Section(s) 25299

Violation Description: Failure to comply with one or more of the operating permit conditions.

Violation Notes: Returned to compliance on 11/19/2015.

Direction Distance

Elevation Site Database(s) EPA ID Number

CHEVRON (STATION #96368/1958) (Continued)

S123504040

EDR ID Number

Violation Division: Los Angeles County Department of Public Works

Violation Program: UST Violation Source: CERS

Site ID: 18280

Site Name: CHEVRON (STATION #96368/1958)

Violation Date: 03-01-2017

Citation: 23 CCR 16 2712 - California Code of Regulations, Title 23, Chapter 16,

Section(s) 2712

Violation Description: Failure to comply with any of the applicable requirements of the

permit issued for the operation of the UST system.

Violation Notes: Returned to compliance on 03/02/2017.

Violation Division: Los Angeles County Department of Public Works

Violation Program: UST Violation Source: CERS

Site ID: 18280

Site Name: CHEVRON (STATION #96368/1958)

Violation Date: 10-12-2015

Citation: 23 CCR 16 2712(i) - California Code of Regulations, Title 23, Chapter

16, Section(s) 2712(i)

Violation Description: Failure to maintain on site an approved monitoring plan.

Violation Notes: Returned to compliance on 11/19/2015.

Violation Division: Los Angeles County Department of Public Works

Violation Program: UST Violation Source: CERS

Evaluation:

Eval General Type: Compliance Evaluation Inspection

Eval Date: 09-14-2016

Violations Found: No

Eval Type: Routine done by local agency

Eval Notes: ALL 4 S/WALLED TANKS PASSING, V/R STATING ALL NORMAL, SUMPS/UDC'S

CLEAN/DRY. SENSORS CORRECT AT LOW POINTS. CERS COMPLETE AND ACCEPTED

Eval Division: Los Angeles County Department of Public Works

Eval Program: UST Eval Source: CERS

Eval General Type: Compliance Evaluation Inspection

Eval Date: 10-09-2014

Violations Found: No

Eval Type: Routine done by local agency

Eval Notes: CTLS-101613,SCTR-070513FAILED,PRINTOUTS W/PASSING 0.2GPH ONSITE,TLS

350R MON, VR 208-SUMPS&UDC, VR PLLD-ELLD, FLPRS, SMITH PIPING

Eval Division: Los Angeles County Department of Public Works

Eval Program: UST Eval Source: CERS

Eval General Type: Other/Unknown Eval Date: 10-16-2015

Violations Found: No

Eval Type: Other, not routine, done by local agency

Eval Notes: UDCS INSTALLED AS APPROVED; 89-UST CHANGED TO 87-UST; THE TWO 87 PRO

DUCT LINES MANIFOLDED BEFORE UDC.NOVC:WORK ON 89-UST VAPOR VENT LINE

Eval Division: Los Angeles County Department of Public Works

Eval Program: UST Eval Source: CERS

Direction Distance

Elevation Site Database(s) EPA ID Number

CHEVRON (STATION #96368/1958) (Continued)

S123504040

EDR ID Number

Eval General Type: Compliance Evaluation Inspection

Eval Date: 01-17-2018

Violations Found: No

Eval Type: Routine done by local agency
Eval Notes: Mauricio Tovar, Manager

Eval Division: Los Angeles County Fire Department

Eval Program: HMRRP Eval Source: CERS

Eval General Type: Compliance Evaluation Inspection

Eval Date: 01-17-2018

Violations Found: No

Eval Type: Routine done by local agency Eval Notes: Mauricio Tovar, Manager

Eval Division: Los Angeles County Fire Department

Eval Program: HW
Eval Source: CERS

Eval General Type: Compliance Evaluation Inspection

Eval Date: 09-11-2018

Violations Found: No

Eval Type: Routine done by local agency

Eval Notes: ALL RECORDS COMPLETE (IN 3 DIFFERENT BOOKS) SUMPS/UDC'S CLEAN DRY

SENSORS CORRECT, AT LOW POINTS. V/R STATING ALL NORMAL.

Eval Division: Los Angeles County Department of Public Works

Eval Program: UST Eval Source: CERS

Eval General Type: Other/Unknown
Eval Date: 03-01-2017

Violations Found: Yes

Eval Type: Other, not routine, done by local agency

Eval Notes: CONTRACTOR FAILED TO APPLY FOR A PERMIT WITHIN 5 DAYS OF PERFORMING

WORK

Eval Division: Los Angeles County Department of Public Works

Eval Program: UST Eval Source: CERS

Eval General Type: Compliance Evaluation Inspection

Eval Date: 04-24-2014

Violations Found: No

Eval Type: Routine done by local agency

Eval Notes: Not reported

Eval Division: Los Angeles County Fire Department

Eval Program: HMRRP Eval Source: CERS

Eval General Type: Compliance Evaluation Inspection

Eval Date: 04-24-2014

Violations Found: No

Eval Type: Routine done by local agency

Eval Notes: Not reported

Eval Division: Los Angeles County Fire Department

Eval Program: HW
Eval Source: CERS

Eval General Type: Other/Unknown

Direction Distance

Elevation Site Database(s) EPA ID Number

CHEVRON (STATION #96368/1958) (Continued)

S123504040

EDR ID Number

Eval Date: 05-13-2015

Violations Found: No

Eval Type: Other, not routine, done by local agency

Eval Notes: 5 UDCS REMOVED(1/2, 3/4, 5/6, 7/8, 9/10): ONE SOIL SAMPLE TAKEN 2-FT

BELOW EACH UDC BOTTOM. SAMPLING: JIM CARRINO, WAYNE PERRY GEOLOGIST

Eval Division: Los Angeles County Department of Public Works

Eval Program: UST Eval Source: CERS

Eval General Type: Compliance Evaluation Inspection

Eval Date: 10-02-2015 Violations Found: Yes

Eval Type: Routine done by local agency

Eval Notes: SUMPS CLEAN/NO LIQU; SENSORS AT LOW PT; SW TANKS-MONTHLY 0.2 GPH CSLD

TEST PASSED; NOVC ISSUED RE PPRWRK(OVERDUE PERMIT; SB989 6MO TEST; ETC)

Eval Division: Los Angeles County Department of Public Works

Eval Program: UST Eval Source: CERS

Eval General Type: Other/Unknown Eval Date: 02-06-2017

Violations Found: Yes

Eval Type: Other, not routine, done by local agency

Eval Notes: SENSOR IN THE 87 TANK 2 STP SUMP DURING 9/14/16 MONITORING CERT.

Eval Division: Los Angeles County Department of Public Works

Eval Program: UST Eval Source: CERS

Eval General Type: Other/Unknown Eval Date: 08-01-2016

Violations Found: No

Eval Type: Other, not routine, done by local agency

Eval Notes: POST-CONST SB989 IN PROGRESS FOR REPAIRED 87 PENETRATION FITTINGS (3

ELEC & 1 PRODUCT). REPAIRS PER A834917. SB989 HAD 2 PASS TESTS

Eval Division: Los Angeles County Department of Public Works

Eval Program: UST Eval Source: CERS

Eval General Type: Compliance Evaluation Inspection

Eval Date: 09-13-2017 Violations Found: No

Eval Type: Routine done by local agency

Eval Notes: SUMPS/SPBK/UDCS WERE FREE OF DEBRIS/FLUID; SENSORS OK AND IN PLACE;

 ${\tt ATG\ CERT,\ MONTHLY\ ATG\ PRINTOUTS,\ ANNUAL\ TANK\ TEST.CERS\ ACCEPTED.}$

Eval Division: Los Angeles County Department of Public Works

Eval Program: UST Eval Source: CERS

Affiliation:

Affiliation Type Desc: CUPA District

Entity Name: Los Angeles County Fire

Entity Title: Not reported

Affiliation Address: 5825 Rickenbacker Road

Affiliation City: Commerce
Affiliation State: CA

Affiliation Country: Not reported Affiliation Zip: 90040-3027

Direction Distance

EDR ID Number Elevation Site Database(s) **EPA ID Number**

CHEVRON (STATION #96368/1958) (Continued)

S123504040

Affiliation Phone: (323) 890-4045

Affiliation Type Desc: **Environmental Contact**

Entity Name: CHEVRON PRODUCTS COMPANY (A DIVISION OF CHEVRON U.S.A. INC.)

Entity Title: Not reported

PO BOX 6004, ATTN: PERMIT DESK Affiliation Address:

Affiliation City: SAN RAMON

Affiliation State: CA

Affiliation Country: Not reported Affiliation Zip: 94583 Affiliation Phone: Not reported

Affiliation Type Desc: Identification Signer **Entity Name:** Andrea Vilchis

Entity Title: RETAIL HES SPECIALIST

Affiliation Address: Not reported Not reported Affiliation City: Affiliation State: Not reported Affiliation Country: Not reported Affiliation Zip: Not reported Affiliation Phone: Not reported

Affiliation Type Desc: **UST Property Owner Name** CARESIO FAMILY TRUST Entity Name:

Entity Title: Not reported

2340 S EL CAMINO REAL STE 15 Affiliation Address:

Affiliation City: SAN CLEMENTE

Affiliation State: CA

Affiliation Country: **United States** Affiliation Zip: 92672

Affiliation Phone: (949) 492-5307

Affiliation Type Desc: **UST Tank Operator**

CHEVRON PRODUCTS COMPANY (A DIVISION OF CHEVRON U.S.A. INC.) **Entity Name:**

Entity Title: Not reported

Affiliation Address: P.O. BOX 6004, ATTN: PERMIT DESK

Affiliation City: SAN RAMON

Affiliation State: CA

United States Affiliation Country: Affiliation Zip: 94583

Affiliation Phone: (925) 842-9002

Affiliation Type Desc: **Document Preparer Entity Name:** Andrea Vilchis Entity Title: Not reported Affiliation Address: Not reported Affiliation City: Not reported Affiliation State: Not reported Affiliation Country: Not reported Affiliation Zip: Not reported Affiliation Phone: Not reported

Affiliation Type Desc: Operator

CHEVRON #96368/1958 Entity Name:

Entity Title: Not reported Affiliation Address: Not reported Affiliation City: Not reported

Direction Distance

Elevation Site Database(s) EPA ID Number

CHEVRON (STATION #96368/1958) (Continued)

S123504040

EDR ID Number

Affiliation State: Not reported
Affiliation Country: Not reported
Affiliation Zip: Not reported
Affiliation Phone: (818) 790-2132

Affiliation Type Desc: Legal Owner

Entity Name: CHEVRON PRODUCTS COMPANY (A DIVISION OF CHEVRON U.S.A. INC.)

Entity Title: Not reported

Affiliation Address: PO BOX 6004, ATTN: PERMIT DESK

Affiliation City: SAN RAMON

Affiliation State: CA

Affiliation Country: United States
Affiliation Zip: 94583-0904
Affiliation Phone: (925) 842-9002

Affiliation Type Desc: Parent Corporation

Entity Name: CHEVRON PRODUCTS COMPANY (A DIVISION OF CHEVRON U.S.A. INC.)

Entity Title: Not reported
Affiliation Address: Not reported
Affiliation City: Not reported
Affiliation State: Not reported
Affiliation Country: Not reported
Affiliation Zip: Not reported
Affiliation Phone: Not reported

Affiliation Type Desc: Facility Mailing Address
Entity Name: Mailing Address
Entity Title: Not reported

Affiliation Address: PO BOX 6004, ATTN: PERMIT DESK

Affiliation City: SAN RAMON

Affiliation State: CA

Affiliation Country: Not reported Affiliation Zip: 94583-0904 Affiliation Phone: Not reported

Affiliation Type Desc: Property Owner

Entity Name: CARESIO FAMILY TRUST

Entity Title: Not reported

Affiliation Address: 2340 S EL CAMINO REAL STE 15

Affiliation City: SAN CLEMENTE

Affiliation State: CA

Affiliation Country: United States
Affiliation Zip: 92672
Affiliation Phone: (949) 492-5307

Affiliation Type Desc: UST Permit Applicant

Entity Name: CHARLES BITTLE - 10/16/2015

Entity Title: RETAIL HES
Affiliation Address: Not reported
Affiliation City: Not reported
Affiliation State: Not reported
Affiliation Country: Not reported
Affiliation Zip: Not reported
Affiliation Phone: (925) 842-9002

Affiliation Type Desc: UST Tank Owner

Entity Name: CHEVRON PRODUCTS COMPANY (A DIVISION OF CHEVRON U.S.A. INC.)

Direction Distance

Elevation Site Database(s) EPA ID Number

CHEVRON (STATION #96368/1958) (Continued)

S123504040

EDR ID Number

Entity Title: Not reported

Affiliation Address: P.O. BOX 6004, ATTN: PERMIT DESK

Affiliation City: SAN RAMON

Affiliation State: CA

Affiliation Country: United States
Affiliation Zip: 94583

Affiliation Phone: (925) 842-9002

CERS:

Name: CHEVRON (STATION #96368/1958)

Address: 623 W FOOTHILL BLVD

City, State, Zip: LA CANADA FLINTRIDGE, CA 91011

Site ID: 18280 CERS ID: 10290529

CERS Description: Chemical Storage Facilities

Violations:

Site ID: 18280

Site Name: CHEVRON (STATION #96368/1958)

Violation Date: 02-06-2017

Citation: 23 CCR 16 2711(a)(8) - California Code of Regulations, Title 23,

Chapter 16, Section(s) 2711(a)(8)

Violation Description: Failure to submit as-built plans for the location and orientation of

the tanks and appurtenant piping systems for new installations and/or

with the permit application.

Violation Notes: Returned to compliance on 03/21/2017.

Violation Division: Los Angeles County Department of Public Works

Violation Program: UST Violation Source: CERS

Site ID: 18280

Site Name: CHEVRON (STATION #96368/1958)

Violation Date: 10-12-2015

Citation: HSC 6.7 25299 - California Health and Safety Code, Chapter 6.7,

Section(s) 25299

Violation Description: Failure to comply with one or more of the operating permit conditions.

Violation Notes: Returned to compliance on 11/19/2015.

Violation Division: Los Angeles County Department of Public Works

Violation Program: UST Violation Source: CERS

Site ID: 18280

Site Name: CHEVRON (STATION #96368/1958)

Violation Date: 03-01-2017

Citation: 23 CCR 16 2712 - California Code of Regulations, Title 23, Chapter 16,

Section(s) 2712

Violation Description: Failure to comply with any of the applicable requirements of the

permit issued for the operation of the UST system.

Violation Notes: Returned to compliance on 03/02/2017.

Violation Division: Los Angeles County Department of Public Works

Violation Program: UST Violation Source: CERS

Site ID: 18280 Site Name: CHEVRON (STATION #96368/1958)

Violation Date: 10-12-2015

Direction Distance

EDR ID Number Elevation Site Database(s) **EPA ID Number**

CHEVRON (STATION #96368/1958) (Continued)

S123504040

Citation: 23 CCR 16 2712(i) - California Code of Regulations, Title 23, Chapter

16, Section(s) 2712(i)

Violation Description: Failure to maintain on site an approved monitoring plan.

Violation Notes: Returned to compliance on 11/19/2015.

Violation Division: Los Angeles County Department of Public Works

UST Violation Program: Violation Source: **CERS**

Evaluation:

Eval General Type: Compliance Evaluation Inspection

Eval Date: 09-14-2016

Violations Found: Nο

Eval Type: Routine done by local agency

ALL 4 S/WALLED TANKS PASSING, V/R STATING ALL NORMAL, SUMPS/UDC'S **Eval Notes:**

CLEAN/DRY. SENSORS CORRECT AT LOW POINTS. CERS COMPLETE AND ACCEPTED

Eval Division: Los Angeles County Department of Public Works

Eval Program: UST **Eval Source: CERS**

Eval General Type: Compliance Evaluation Inspection

10-09-2014 Eval Date:

Violations Found: No

Eval Type: Routine done by local agency

CTLS-101613,SCTR-070513FAILED,PRINTOUTS W/PASSING 0.2GPH ONSITE,TLS **Eval Notes:**

350R MON, VR 208-SUMPS&UDC, VR PLLD-ELLD, FLPRS, SMITH PIPING

Eval Division: Los Angeles County Department of Public Works

Eval Program: UST **Eval Source: CERS**

Other/Unknown Eval General Type: Eval Date: 10-16-2015

Violations Found: No

Eval Type: Other, not routine, done by local agency

UDCS INSTALLED AS APPROVED; 89-UST CHANGED TO 87-UST; THE TWO 87 PRO **Eval Notes:**

DUCT LINES MANIFOLDED BEFORE UDC.NOVC:WORK ON 89-UST VAPOR VENT LINE

Eval Division: Los Angeles County Department of Public Works

Eval Program: UST **Eval Source: CERS**

Eval General Type: Compliance Evaluation Inspection

01-17-2018 Eval Date:

Violations Found: No

Eval Type: Routine done by local agency **Eval Notes:** Mauricio Tovar, Manager

Eval Division: Los Angeles County Fire Department

HMRRP Eval Program: Eval Source: **CERS**

Eval General Type: Compliance Evaluation Inspection

01-17-2018 Eval Date:

Violations Found: No

Eval Type: Routine done by local agency Eval Notes: Mauricio Tovar, Manager

Eval Division: Los Angeles County Fire Department

Eval Program: HW **Eval Source: CERS**

Direction Distance

EDR ID Number Elevation Site Database(s) **EPA ID Number**

CHEVRON (STATION #96368/1958) (Continued)

S123504040

Eval General Type: Compliance Evaluation Inspection

09-11-2018 Eval Date:

Violations Found: No

Routine done by local agency Eval Type:

ALL RECORDS COMPLETE (IN 3 DIFFERENT BOOKS) SUMPS/UDC'S CLEAN DRY **Eval Notes:**

SENSORS CORRECT, AT LOW POINTS. V/R STATING ALL NORMAL.

Eval Division: Los Angeles County Department of Public Works

Eval Program: UST Eval Source: **CERS**

Eval General Type: Other/Unknown 03-01-2017 Eval Date: Violations Found: Yes

Eval Type: Other, not routine, done by local agency

Eval Notes: CONTRACTOR FAILED TO APPLY FOR A PERMIT WITHIN 5 DAYS OF PERFORMING

Eval Division: Los Angeles County Department of Public Works

Eval Program: UST Eval Source: **CERS**

Eval General Type: Compliance Evaluation Inspection

Eval Date: 04-24-2014

Violations Found:

Eval Type: Routine done by local agency

Eval Notes: Not reported

Los Angeles County Fire Department **Eval Division:**

Eval Program: **HMRRP Eval Source: CERS**

Compliance Evaluation Inspection **Eval General Type:**

04-24-2014 Eval Date:

Violations Found: No

Eval Type: Routine done by local agency

Eval Notes: Not reported

Los Angeles County Fire Department **Eval Division:**

HW Eval Program: **CERS Eval Source:**

Eval General Type: Other/Unknown 05-13-2015 Eval Date:

Violations Found: No

Eval Type: Other, not routine, done by local agency

Eval Notes: 5 UDCS REMOVED(1/2, 3/4, 5/6, 7/8, 9/10): ONE SOIL SAMPLE TAKEN 2-FT

BELOW EACH UDC BOTTOM. SAMPLING: JIM CARRINO, WAYNE PERRY GEOLOGIST

Eval Division: Los Angeles County Department of Public Works

Eval Program: UST **Eval Source: CERS**

Eval General Type: Compliance Evaluation Inspection

Eval Date: 10-02-2015

Violations Found: Yes

Eval Type: Routine done by local agency

SUMPS CLEAN/NO LIQU; SENSORS AT LOW PT; SW TANKS-MONTHLY 0.2 GPH CSLD **Eval Notes:**

TEST PASSED; NOVC ISSUED RE PPRWRK(OVERDUE PERMIT; SB989 6MO TEST; ETC)

Eval Division: Los Angeles County Department of Public Works

Eval Program: UST Eval Source: **CERS**

Direction Distance

Elevation Site Database(s) **EPA ID Number**

CHEVRON (STATION #96368/1958) (Continued)

S123504040

EDR ID Number

Eval General Type: Other/Unknown 02-06-2017 Eval Date: Violations Found: Yes

Other, not routine, done by local agency Eval Type:

SENSOR IN THE 87 TANK 2 STP SUMP DURING 9/14/16 MONITORING CERT. **Eval Notes:**

Eval Division: Los Angeles County Department of Public Works

Eval Program: UST Eval Source: **CERS**

Other/Unknown Eval General Type: 08-01-2016 Eval Date:

Violations Found: No

Eval Type: Other, not routine, done by local agency

POST-CONST SB989 IN PROGRESS FOR REPAIRED 87 PENETRATION FITTINGS (3 **Eval Notes:**

ELEC & 1 PRODUCT). REPAIRS PER A834917. SB989 HAD 2 PASS TESTS

Eval Division: Los Angeles County Department of Public Works

Eval Program: UST **CERS Eval Source:**

Eval General Type: Compliance Evaluation Inspection

Eval Date: 09-13-2017

Violations Found: No

Routine done by local agency Eval Type:

SUMPS/SPBK/UDCS WERE FREE OF DEBRIS/FLUID; SENSORS OK AND IN PLACE; **Eval Notes:**

ATG CERT, MONTHLY ATG PRINTOUTS, ANNUAL TANK TEST.CERS ACCEPTED.

Los Angeles County Department of Public Works **Eval Division:**

Eval Program: UST **Eval Source: CERS**

Affiliation:

Affiliation Type Desc: **CUPA** District

Entity Name: Los Angeles County Fire

Entity Title: Not reported

Affiliation Address: 5825 Rickenbacker Road

Commerce Affiliation City: Affiliation State: CA Not reported Affiliation Country: Affiliation Zip: 90040-3027 (323) 890-4045 Affiliation Phone:

Environmental Contact Affiliation Type Desc:

Entity Name: CHEVRON PRODUCTS COMPANY (A DIVISION OF CHEVRON U.S.A. INC.)

Entity Title: Not reported

Affiliation Address: PO BOX 6004, ATTN: PERMIT DESK

SAN RAMON Affiliation City:

Affiliation State: CA

Affiliation Country: Not reported 94583 Affiliation Zip: Affiliation Phone: Not reported

Affiliation Type Desc: Identification Signer Entity Name: Andrea Vilchis

Entity Title: RETAIL HES SPECIALIST

Affiliation Address: Not reported Affiliation City: Not reported Affiliation State: Not reported Affiliation Country: Not reported

Direction Distance

Elevation Site Database(s) EPA ID Number

CHEVRON (STATION #96368/1958) (Continued)

S123504040

EDR ID Number

Affiliation Zip: Not reported
Affiliation Phone: Not reported

Affiliation Type Desc: UST Property Owner Name Entity Name: CARESIO FAMILY TRUST

Entity Title: Not reported

Affiliation Address: 2340 S EL CAMINO REAL STE 15

Affiliation City: SAN CLEMENTE

Affiliation State: CA

Affiliation Country: United States
Affiliation Zip: 92672
Affiliation Phone: (949) 492-5307

Affiliation Type Desc: UST Tank Operator

Entity Name: CHEVRON PRODUCTS COMPANY (A DIVISION OF CHEVRON U.S.A. INC.)

Entity Title: Not reported

Affiliation Address: P.O. BOX 6004, ATTN: PERMIT DESK

Affiliation City: SAN RAMON

Affiliation State: CA

Affiliation Country: United States
Affiliation Zip: 94583

Affiliation Phone: (925) 842-9002

Affiliation Type Desc: **Document Preparer** Andrea Vilchis Entity Name: Entity Title: Not reported Affiliation Address: Not reported Affiliation City: Not reported Affiliation State: Not reported Affiliation Country: Not reported Affiliation Zip: Not reported Affiliation Phone: Not reported

Affiliation Type Desc: Operator

Entity Name: CHEVRON #96368/1958

Entity Title: Not reported
Affiliation Address: Not reported
Affiliation City: Not reported
Affiliation State: Not reported
Affiliation Country: Not reported
Affiliation Zip: Not reported
Affiliation Phone: (818) 790-2132

Affiliation Type Desc: Legal Owner

Entity Name: CHEVRON PRODUCTS COMPANY (A DIVISION OF CHEVRON U.S.A. INC.)

Entity Title: Not reported

Affiliation Address: PO BOX 6004, ATTN: PERMIT DESK

Affiliation City: SAN RAMON Affiliation State: CA

Affiliation Country: United States
Affiliation Zip: 94583-0904
Affiliation Phone: (925) 842-9002

Affiliation Type Desc: Parent Corporation

Entity Name: CHEVRON PRODUCTS COMPANY (A DIVISION OF CHEVRON U.S.A. INC.)

Entity Title: Not reported Affiliation Address: Not reported

Direction Distance

EDR ID Number Elevation Site Database(s) **EPA ID Number**

CHEVRON (STATION #96368/1958) (Continued)

S123504040

Affiliation City: Not reported Affiliation State: Not reported Affiliation Country: Not reported Affiliation Zip: Not reported Affiliation Phone: Not reported

Affiliation Type Desc: Facility Mailing Address Mailing Address **Entity Name:** Entity Title: Not reported

Affiliation Address: PO BOX 6004, ATTN: PERMIT DESK

Affiliation City: SAN RAMON

Affiliation State: CA

Affiliation Country: Not reported Affiliation Zip: 94583-0904 Affiliation Phone: Not reported

Affiliation Type Desc: **Property Owner**

CARESIO FAMILY TRUST **Entity Name:**

Entity Title: Not reported

2340 S EL CAMINO REAL STE 15 Affiliation Address:

Affiliation City: SAN CLEMENTE Affiliation State: CA Affiliation Country: **United States** Affiliation Zip: 92672 Affiliation Phone: (949) 492-5307

Affiliation Type Desc: **UST Permit Applicant**

Entity Name: CHARLES BITTLE - 10/16/2015

Entity Title: **RETAIL HES** Affiliation Address: Not reported Affiliation City: Not reported Affiliation State: Not reported Affiliation Country: Not reported Affiliation Zip: Not reported (925) 842-9002 Affiliation Phone:

Affiliation Type Desc: **UST Tank Owner**

Entity Name: CHEVRON PRODUCTS COMPANY (A DIVISION OF CHEVRON U.S.A. INC.)

Entity Title: Not reported

Affiliation Address: P.O. BOX 6004, ATTN: PERMIT DESK

Affiliation City: SAN RAMON

Affiliation State: CA

Affiliation Country: **United States** Affiliation Zip: 94583

Affiliation Phone: (925) 842-9002

B14 JENSEN ROBERT **EDR Hist Auto** 1020851539 N/A

NNW **623 FOOTHILL BLVD** < 1/8 LA CANADA, CA 91011

0.024 mi.

126 ft. Site 4 of 11 in cluster B

Relative: **EDR Hist Auto**

Higher

Actual: Year: Name: Type:

1987 LA CANADA CHAVRON Gasoline Service Stations 1229 ft. 1988 LA CANADA CHAVRON Gasoline Service Stations

Direction Distance

EDR ID Number Elevation **EPA ID Number** Site Database(s)

JENSEN ROBERT (Continued) 1020851539

1989 LA CANADA CHEVRON **Gasoline Service Stations** 1990 LA CANADA CHEVRON **Gasoline Service Stations** LA CANADA CHEVRON 1991 Gasoline Service Stations 1992 LA CANADA CHEVRON Gasoline Service Stations 1993 LA CANADA CHEVRON Gasoline Service Stations 1994 LA CANADA CHEVRON **Gasoline Service Stations** 1995 LA CANADA CHEVRON Gasoline Service Stations 1996 LA CANADA CHEVRON Gasoline Service Stations Gasoline Service Stations 1997 JENSEN ROBERT 1998 JENSEN ROBERT Gasoline Service Stations Gasoline Service Stations 1999 JENSEN ROBERT JENSEN ROBERT 2000 Gasoline Service Stations 2001 JENSEN ROBERT Gasoline Service Stations 2002 JENSEN ROBERT Gasoline Service Stations 2004 LACANADA FLINTRIDGE CHEVRON ST Gasoline Service Stations 2005 LACANADA FLINTRIDGE CHEVRON ST **Gasoline Service Stations** 2006 LACANADA FLINTRIDGE CHEVRON ST Gasoline Service Stations 2007 LACANADA FLINTRIDGE CHEVRON ST Gasoline Service Stations 2008 LACANADA FLINTRIDGE CHEVRON ST Gasoline Service Stations 2010 JENSEN ROBERT Gasoline Service Stations, NEC 2010 LACANADA FLINTRIDGE CHEVRON ST Gasoline Service Stations Gasoline Service Stations, NEC 2011 JENSEN ROBERT 2011 LACANADA FLINTRIDGE CHEVRON ST Gasoline Service Stations 2012 LACANADA FLINTRIDGE CHEVRON ST Gasoline Service Stations 2012 JENSEN ROBERT Gasoline Service Stations, NEC 2013 Gasoline Service Stations, NEC JENSEN ROBERT 2013 LACANADA FLINTRIDGE CHEVRON ST Gasoline Service Stations 2014 JENSEN ROBERT Gasoline Service Stations, NEC 2014 LACANADA FLINTRIDGE CHEVRON ST Gasoline Service Stations, NEC

B15 CHEVRON (STATION #96368/1958) UST U004265330 N/A

NNW **623 W FOOTHILL BLVD**

LA CANADA FLINTRIDGE, CA 91011 < 1/8

0.024 mi

Site 5 of 11 in cluster B 126 ft.

Relative: UST: Higher CHEVRON (STATION #96368/1958) Name:

Address: 623 W FOOTHILL BLVD Actual: LA CANADA FLINTRIDGE, CA 91011

City, State, Zip: 1229 ft. Facility ID: LACoFA0011310

Permitting Agency: Los Angeles County Fire Department

Latitude: 34.2009 -118.19218 Longitude:

B16 RCRA-LQG 1000819283 **CHEVRON 96368** NNW **623 FOOTHILL BLVD** LUST CAD983652587

LA CANADA, CA 91011 < 1/8 **CHMIRS** 0.024 mi. **FINDS** 126 ft. Site 6 of 11 in cluster B **ECHO**

HIST CORTESE Relative:

Higher RCRA-LQG:

Date form received by agency: 03/01/2014 Actual: Facility name: CHEVRON 96368 1229 ft. Facility address: 623 FOOTHILL BLVD

Direction Distance Elevation

ation Site Database(s) EPA ID Number

CHEVRON 96368 (Continued)

1000819283

EDR ID Number

LA CANADA, CA 91011

EPA ID: CAD983652587
Mailing address: FOOTHILL BLVE

s: FOOTHILL BLVD LA CANADA, CA 91011

Contact: KATHY NORRIS
Contact address: P.O. BOX 6004

SAN RAMON, CA 94583

Contact country: Not reported Contact telephone: 877-386-6044

Contact email: NAWTDESK@CHEVRON.COM

EPA Region: 09

Classification: Large Quantity Generator

Description: Handler: generates 1,000 kg or more of hazardous waste during any

calendar month; or generates more than 1 kg of acutely hazardous waste during any calendar month; or generates more than 100 kg of any residue or contaminated soil, waste or other debris resulting from the cleanup of a spill, into or on any land or water, of acutely hazardous waste during any calendar month; or generates 1 kg or less of acutely hazardous waste during any calendar month, and accumulates more than 1 kg of acutely hazardous waste at any time; or generates 100 kg or less of any residue or contaminated soil, waste or other debris resulting from the cleanup of a spill, into or on any land or water, of acutely hazardous waste during any calendar month, and accumulates more than

100 kg of that material at any time

Owner/Operator Summary:

Owner/operator name: CHEVRON USA INC.
Owner/operator address: PO BOX 6004

SAN RAMON, CA 94583

Owner/operator country: US

Owner/operator telephone: Not reported Owner/operator email: Not reported Owner/operator fax: Not reported Not reported Owner/operator extension: Legal status: Private Owner/Operator Type: Owner Owner/Op start date: 09/23/1955 Owner/Op end date: Not reported

Owner/operator name: CHEVRON USA INC Owner/operator address: P.O. BOX 6004

SAN RAMON, CA 94583

Owner/operator country: Not reported Owner/operator telephone: 925-842-1000 Owner/operator email: Not reported Owner/operator fax: Not reported Owner/operator extension: Not reported Legal status: Private Owner/Operator Type: Owner Owner/Op start date: 05/24/2007

Owner/operator name: CHEVRON USA INC

Owner/operator address: Not reported

Owner/Op end date:

Not reported

Not reported

Owner/operator country: Not reported Owner/operator telephone: Not reported

Distance Elevation

on Site Database(s) EPA ID Number

CHEVRON 96368 (Continued)

1000819283

EDR ID Number

Owner/operator email:

Owner/operator fax:

Owner/operator extension:

Legal status:

Owner/Operator Type:

Owner/Operator date:

Owner/Op start date:

Owner/Op end date:

Not reported

Private

Operator

Operator

O5/24/2007

Not reported

Owner/operator name: CHEVRON USA INC.

Owner/operator address: Not reported

Not reported

Owner/operator country: US

Owner/operator telephone: Not reported Owner/operator email: Not reported Owner/operator fax: Not reported Owner/operator extension: Not reported Private Legal status: Owner/Operator Type: Operator Owner/Op start date: 09/23/1955 Owner/Op end date: Not reported

Owner/operator name: CHEVRON PRODUCTS CO

Owner/operator address: P O BOX 6004

SAN RAMON, CA 94583

Owner/operator country: Not reported Owner/operator telephone: 925-842-5931 Owner/operator email: Not reported Owner/operator fax: Not reported Owner/operator extension: Not reported Legal status: Private Owner/Operator Type: Owner Owner/Op start date: Not reported Owner/Op end date: Not reported

Handler Activities Summary:

U.S. importer of hazardous waste: No Mixed waste (haz. and radioactive): No Recycler of hazardous waste: No Transporter of hazardous waste: No Treater, storer or disposer of HW: No Underground injection activity: No On-site burner exemption: No Furnace exemption: No Used oil fuel burner: No Used oil processor: No User oil refiner: No Used oil fuel marketer to burner: No Used oil Specification marketer: No Used oil transfer facility: No Used oil transporter: No

Historical Generators:

Date form received by agency: 02/19/2008
Site name: CHEVRON 96368
Classification: Large Quantity Generator

Direction Distance

Elevation Site Database(s) EPA ID Number

CHEVRON 96368 (Continued)

1000819283

EDR ID Number

Date form received by agency: 02/16/2006
Site name: CHEVRON 96368
Classification: Small Quantity Generator

Date form received by agency: 02/16/2006
Site name: CHEVRON 96368
Classification: Large Quantity Generator

Date form received by agency: 06/17/2002

Site name: CHEVRON STATION NO 96368
Classification: Small Quantity Generator

Hazardous Waste Summary:

Waste code: 134

Waste name: Aqueous solution with <10% total organic residues

. Waste code: 331

. Waste name: Off-specification, aged, or surplus organics

Waste code: 352

. Waste name: Other organic solids

Waste code: D001

Waste name: IGNITABLE WASTE

. Waste code: D018
. Waste name: BENZENE

Violation Status: No violations found

LUST:

Name: CHEVRON #9-6368 Address: 623 FOOTHILL BLVD

City, State, Zip: LA CANADA-FLINTRIDGE, CA 91011

Lead Agency: LOS ANGELES COUNTY
Case Type: LUST Cleanup Site

Geo Track: http://geotracker.waterboards.ca.gov/profile_report.asp?global_id=T0603703528

Global Id: T0603703528
Latitude: 34.200915
Longitude: -118.1920785

Status: Completed - Case Closed

Status Date: 12/30/1992 Case Worker: JOA RB Case Number: I-09924

Local Agency: LOS ANGELES COUNTY

File Location: Not reported Local Case Number: Not reported Potential Media Affect: Soil Potential Contaminants of Concern: Gasoline Site History: Not reported

LUST:

Global Id: T0603703528

Contact Type: Local Agency Caseworker

Contact Name: JOHN AWUJO

Organization Name: LOS ANGELES COUNTY Address: 900 S FREMONT AVE

Direction Distance

Elevation Site Database(s) EPA ID Number

CHEVRON 96368 (Continued)

1000819283

EDR ID Number

City: ALHAMBRA

Email: jawujo@dpw.lacounty.gov

Phone Number: 6264583507

Global Id: T0603703528

Contact Type: Regional Board Caseworker

Contact Name: YUE RONG

Organization Name: LOS ANGELES RWQCB (REGION 4)

Address: 320 W. 4TH ST., SUITE 200

City: Los Angeles

Email: yrong@waterboards.ca.gov

Phone Number: Not reported

LUST:

 Global Id:
 T0603703528

 Action Type:
 Other

 Date:
 11/12/1991

 Action:
 Leak Discovery

 Global Id:
 T0603703528

 Action Type:
 Other

 Date:
 11/19/1991

 Action:
 Leak Reported

LUST:

Global Id: T0603703528

Status: Open - Case Begin Date

Status Date: 11/12/1991

Global Id: T0603703528

Status: Open - Site Assessment

Status Date: 11/19/1991

Global Id: T0603703528

Status: Completed - Case Closed

Status Date: 12/30/1992

CHMIRS:

Name: Not reported
Address: 623 FOOTHILL BLVD
City,State,Zip: LA CANADA, CA

OES Incident Number: 13-5632 OES notification: 09/08/2013 OES Date: Not reported **OES Time:** Not reported **Date Completed:** Not reported Not reported Property Use: Not reported Agency Id Number: Agency Incident Number: Not reported Time Notified: Not reported Time Completed: Not reported Surrounding Area: Not reported Not reported **Estimated Temperature: Property Management:** Not reported More Than Two Substances Involved?: Not reported

Direction Distance Elevation

n Site Database(s) EPA ID Number

CHEVRON 96368 (Continued)

1000819283

EDR ID Number

Resp Agncy Personel # Of Decontaminated: Not reported Responding Agency Personel # Of Injuries: Not reported Responding Agency Personel # Of Fatalities: Not reported Others Number Of Decontaminated: Not reported Others Number Of Injuries: Not reported Others Number Of Fatalities: Not reported Not reported Vehicle Make/year: Vehicle License Number: Not reported Vehicle State: Not reported Vehicle Id Number: Not reported CA DOT PUC/ICC Number: Not reported Not reported Company Name: Reporting Officer Name/ID: Not reported Report Date: Not reported Facility Telephone: Not reported Waterway Involved: No

Waterway: Not reported Spill Site: Service Station Cleanup By: Reporting Party Containment: Not reported What Happened: Not reported Type: Not reported Measure: Gal(s) Other: Not reported Date/Time: 1215 Year: 2013 Agency: **NRC** Incident Date: 9/8/2013

Admin Agency: LACoFD Health Haz-Mat

Amount: Not reported Contained: Yes

Site Type:

E Date:

Substance:

Quantity Released:

Not reported

Not reported

Gasoline

7

Unknown: Not reported Substance #2: Not reported Substance #3: Not reported Evacuations: Not reported Number of Injuries: Not reported Not reported Number of Fatalities: #1 Pipeline: Not reported #2 Pipeline: Not reported #3 Pipeline: Not reported #1 Vessel >= 300 Tons: Not reported #2 Vessel >= 300 Tons: Not reported #3 Vessel >= 300 Tons: Not reported Evacs: Not reported Injuries: Not reported Fatals: Not reported Comments: Not reported

Description: Per NRC report: Caller is reporting that a

customer was fueling their vehicle and did a drive off with the nozzle still in the vehicle causing a discharge of gasoline. Local Fire Dept was on scene to assist with the clean up.

Distance Elevation

EDR ID Number
tion Site Database(s) EPA ID Number

CHEVRON 96368 (Continued)

1000819283

Name: Not reported

Address: 623 FOOTHILL BLVD
City, State, Zip: LOS ANGELES, CA 91011

OES Incident Number: 17-2916 OES notification: 04/19/2017 OES Date: Not reported OES Time: Not reported **Date Completed:** Not reported Not reported Property Use: Agency Id Number: Not reported Agency Incident Number: Not reported Time Notified: Not reported Time Completed: Not reported Surrounding Area: Not reported **Estimated Temperature:** Not reported **Property Management:** Not reported More Than Two Substances Involved?: Not reported Resp Agncy Personel # Of Decontaminated: Not reported Responding Agency Personel # Of Injuries: Not reported Responding Agency Personel # Of Fatalities: Not reported Others Number Of Decontaminated: Not reported Others Number Of Injuries: Not reported Others Number Of Fatalities: Not reported Vehicle Make/year: Not reported Vehicle License Number: Not reported Not reported Vehicle State: Vehicle Id Number: Not reported CA DOT PUC/ICC Number: Not reported Company Name: Not reported Reporting Officer Name/ID: Not reported Report Date: Not reported Facility Telephone: Not reported Waterway Involved: Yes Waterway: Storm Drain Spill Site: Service Station Cleanup By: Contractor Containment: Not reported What Happened: Not reported Type: Not reported Measure: Not reported

Other: Not reported **PETROLEUM** Type: Measure: Gal(s) Other: Not reported Date/Time: 1746 2017 Year: Agency: Chevron Incident Date: 04/19/2017

Admin Agency: Los Angeles City Fire Department

Amount: Not reported
Contained: Yes
Site Type: Storm Drain
E Date: Not reported
Substance: Gasoline
Quantity Released: 1

Unknown:

Substance #2:

Not reported

Not reported

Direction Distance Elevation

ce EDR ID Number on Site Database(s) EPA ID Number

CHEVRON 96368 (Continued)

1000819283

Substance #3: Not reported Evacuations: Not reported Number of Injuries: Not reported Number of Fatalities: Not reported

#1 Pipeline: No #2 Pipeline: No #3 Pipeline: No #1 Vessel >= 300 Tons: Nο #2 Vessel >= 300 Tons: No #3 Vessel >= 300 Tons: No Evacs: No Injuries: No Fatals: No

Comments: Not reported

Description: Per the caller a customer overfilled thier gas

tank causing the spill. The spill entered a storm drain and was recovered by the clean up contractor

Not reported

FINDS:

Registry ID: 110002887485

Environmental Interest/Information System

California Hazardous Waste Tracking System - Datamart (HWTS-DATAMART) provides California with information on hazardous waste shipments for generators, transporters, and treatment, storage, and disposal facilities.

RCRAInfo is a national information system that supports the Resource Conservation and Recovery Act (RCRA) program through the tracking of events and activities related to facilities that generate, transport, and treat, store, or dispose of hazardous waste. RCRAInfo allows RCRA program staff to track the notification, permit, compliance, and corrective action activities required under RCRA.

STATE MASTER

HAZARDOUS WASTE BIENNIAL REPORTER

<u>Click this hyperlink</u> while viewing on your computer to access additional FINDS: detail in the EDR Site Report.

ECHO:

Envid: 1000819283 Registry ID: 110002887485

DFR URL: http://echo.epa.gov/detailed-facility-report?fid=110002887485

HIST CORTESE:

 edr_fname:
 CHEVRON #9-6368

 edr_fadd1:
 623 FOOTHILL

 City,State,Zip:
 LA CANADA, CA 91011

Region: CORTESE Facility County Code: 19 Reg By: LTNKA

Direction Distance

EDR ID Number Elevation Site Database(s) **EPA ID Number**

CHEVRON 96368 (Continued)

1000819283

Reg Id: I-09924

S105051364 B17 **CHEVRON #9-6368** LUST NNW **623 FOOTHILL BLVD CERS** N/A

LA CANADA-FLINTRIDGE, CA 91011 < 1/8

0.024 mi.

Site 7 of 11 in cluster B 126 ft.

Relative: LUST REG 4: Higher Region:

Regional Board: 04 Actual: County: Los Angeles 1229 ft. Facility Id: I-09924 Status:

Case Closed Substance: Gasoline Substance Quantity: Not reported Local Case No: Not reported Case Type: Soil

Abatement Method Used at the Site: Not reported

4

Global ID: T0603703528 W Global ID: Not reported Staff: UNK 19000 Local Agency: Cross Street: **RINETTI Enforcement Type:** Not reported 11/12/1991 Date Leak Discovered:

Date Leak First Reported: 11/19/1991

Date Leak Record Entered: 12/22/1991 Date Confirmation Began: Not reported Date Leak Stopped: Not reported

Date Case Last Changed on Database: 4/25/2000 Date the Case was Closed: 12/30/1992

OM How Leak Discovered:

Not reported How Leak Stopped: UNK Cause of Leak: Leak Source: UNK

Operator: JENSEN, ROBERT Water System: Not reported Well Name: Not reported

Approx. Dist To Production Well (ft): 1436.1278029915814520297777531

Source of Cleanup Funding: Preliminary Site Assessment Workplan Submitted: Not reported Preliminary Site Assessment Began: 11/19/1991 Pollution Characterization Began: Not reported Remediation Plan Submitted: Not reported Remedial Action Underway: Not reported Post Remedial Action Monitoring Began: Not reported **Enforcement Action Date:** Not reported Historical Max MTBE Date: Not reported Hist Max MTBE Conc in Groundwater: Not reported Hist Max MTBE Conc in Soil: Not reported Significant Interim Remedial Action Taken: Not reported

GW Qualifier: Not reported Soil Qualifier: Not reported Organization: Not reported Owner Contact: Not reported CHEVRON USA INC. Responsible Party: RP Address: SAME AS ABOVE

Direction Distance

EDR ID Number Elevation Site Database(s) **EPA ID Number**

CHEVRON #9-6368 (Continued)

S105051364

Program: LUST 34.200915 / -1 Lat/Long: Local Agency Staff: Not reported Beneficial Use: Not reported Priority: Not reported Cleanup Fund Id: Not reported Suspended: Not reported Assigned Name: Not reported

CERS:

Summary:

Name: CHEVRON #9-6368 623 FOOTHILL BLVD Address:

LA CANADA-FLINTRIDGE, CA 91011 City, State, Zip:

Not reported

Site ID: 214027 CERS ID: T0603703528

CERS Description: Leaking Underground Storage Tank Cleanup Site

Affiliation:

Affiliation Type Desc: Regional Board Caseworker

YUE RONG - LOS ANGELES RWQCB (REGION 4) **Entity Name:**

Entity Title: Not reported

Affiliation Address: 320 W. 4TH ST., SUITE 200

Affiliation City: Los Angeles Affiliation State: CA

Affiliation Country: Not reported Affiliation Zip: Not reported Not reported Affiliation Phone:

Affiliation Type Desc: Local Agency Caseworker

Entity Name: JOHN AWUJO - LOS ANGELES COUNTY

Entity Title: Not reported

Affiliation Address: 900 S FREMONT AVE

ALHAMBRA Affiliation City:

Affiliation State: CA

Affiliation Country: Not reported Not reported Affiliation Zip: Affiliation Phone: 6264583507

HIST UST U001566496 **B18** 96368

NNW **623 FOOTHILL BLVD** < 1/8 LA CANADA, CA 91011

0.024 mi.

126 ft. Site 8 of 11 in cluster B

Relative: HIST UST: Higher 96368 Name:

623 FOOTHILL BLVD Address: Actual: City, State, Zip: LA CANADA, CA 91011 1229 ft.

File Number:

URL: http://geotracker.waterboards.ca.gov/ustpdfs/pdf/00026E2D.pdf

STATE Region: Facility ID: 00000062876 Facility Type: Gas Station Other Type: Not reported

SLAUGHTER, TOM B Contact Name:

Telephone: 2139529213 N/A

Direction Distance

Elevation Site Database(s) EPA ID Number

96368 (Continued) U001566496

Owner Name: CHEVRON U.S.A. INC.

Owner Address: 575 MARKET

Owner City, St, Zip: SAN FRANCISCO, CA 94105

Total Tanks: 0004

Tank Num: 001 Container Num: 1

Year Installed:

Tank Capacity:

Tank Used for:

Type of Fuel:

Container Construction Thickness:

Leak Detection:

Not reported

0000250

Stock Inventor

Tank Num: 002 Container Num: 2

Year Installed:

Tank Capacity:

Tank Used for:

Type of Fuel:

Container Construction Thickness:

Leak Detection:

Not reported

0000250

Stock Inventor

Tank Num: 003 Container Num: 3

Year Installed:

Tank Capacity:

Tank Used for:

Type of Fuel:

Container Construction Thickness:

Leak Detection:

Not reported

0000250

Stock Inventor

Tank Num: 004 Container Num: 4

Year Installed:
Tank Capacity:
O0010000
Tank Used for:
Type of Fuel:
Container Construction Thickness:
Leak Detection:
Not reported
0000250
Stock Inventor

Click here for Geo Tracker PDF:

A19 SPORT CHALET INC EDR Hist Auto 1021118642

ENE 551 FOOTHILL BLVD < 1/8 LA CANADA, CA 91011

0.030 mi.

156 ft. Site 11 of 12 in cluster A

Relative: EDR Hist Auto

Higher

Actual: Year: Name: Type:

1216 ft. 1976 SPORT CHALET INC Sporting Goods And Bicycle Shops

N/A

EDR ID Number

Direction **EDR ID Number** Distance Elevation Site **EPA ID Number** Database(s)

A20 **ETHAN L CLEANERS EDR Hist Cleaner** 1018799930

N/A

EMI

CERS

LOS ANGELES CO. HMS

N/A

542 FOOTHILL < 1/8 LA CANADA, CA 91011

0.041 mi.

ESE

217 ft. Site 12 of 12 in cluster A

Relative: Lower

EDR Hist Cleaner

Actual:

Year: Name: Type:

1986 **ETHAN L CLEANERS** 1209 ft.

Garment Pressing And Cleaners' Agents Garment Pressing And Cleaners' Agents 1987 ETHAN L CLEANERS 1988 ETHAN L CLEANERS Garment Pressing And Cleaners' Agents

B21 VONS COMPANIES INC CERS HAZ WASTE S105512057

North **635 FOOTHILL BLVD** < 1/8

LA CANADA FLINTRIDGE, CA 91011

0.069 mi.

Site 9 of 11 in cluster B 363 ft.

Relative: CERS HAZ WASTE:

Higher Site ID: 274324 CERS ID: 10625908 Actual:

Name: 1238 ft.

GELSON'S MARKET Address: 635 FOOTHILL BLVD

LA CANADA FLINTRIDGE, CA 91011 City,State,Zip:

CERS Description: Hazardous Waste Generator

Violations:

Site ID: 274324 Site Name: Gelson's Market 09-09-2014 Violation Date:

HSC 6.95 25507 - California Health and Safety Code, Chapter 6.95, Citation:

Section(s) 25507

Violation Description: Failure to adequately establish and implement a business plan when

storing/handling a hazardous material at or above reportable

quantities.

Violation Notes: Returned to compliance on 07/19/2016. Violation Division: Los Angeles County Fire Department

Violation Program: **HMRRP** Violation Source: CERS

Site ID: 274324 Site Name: Gelson's Market Violation Date: 09-09-2014

HSC 6.5 Multiple - California Health and Safety Code, Chapter 6.5, Citation:

Section(s) Multiple

Violation Description: Haz Waste Generator Program - Administration/Documentation - General

Violation Notes: Returned to compliance on 07/19/2016. Violation Division: Los Angeles County Fire Department

Violation Program: HW Violation Source: **CERS**

Evaluation:

Other/Unknown Eval General Type: 07-19-2016 Eval Date:

Violations Found: No

Eval Type: Other, not routine, done by local agency

Eval Notes: cers submitted

Los Angeles County Fire Department **Eval Division:**

Eval Program: **HMRRP**

Direction Distance

EDR ID Number Elevation Site Database(s) **EPA ID Number**

VONS COMPANIES INC (Continued)

S105512057

Eval Source: CERS

Eval General Type: Compliance Evaluation Inspection

Eval Date: 03-15-2018

Violations Found: No

Routine done by local agency Eval Type: Eval Notes: Jon Cook, Assistant Store Director Eval Division: Los Angeles County Fire Department

Eval Program: HW Eval Source: **CERS**

Eval General Type: Other/Unknown 09-04-2015 Eval Date:

Violations Found: No

Eval Type: Other, not routine, done by local agency

Eval Notes: NOV. was result of new ownership for this supermarket to establish HW

program. It will be checked on next inspection.

Eval Division: Los Angeles County Fire Department

Eval Program: HW **CERS** Eval Source:

Eval General Type: Compliance Evaluation Inspection

Eval Date: 09-09-2014

Violations Found: Yes

Eval Type: Routine done by local agency

Eval Notes: Not reported

Eval Division: Los Angeles County Fire Department

Eval Program: **HMRRP Eval Source:** CERS

Compliance Evaluation Inspection Eval General Type:

Eval Date: 09-09-2014 Violations Found: Yes

Eval Type: Routine done by local agency

Eval Notes: Not reported

Los Angeles County Fire Department Eval Division:

Eval Program: HW **Eval Source: CERS**

Eval General Type: Compliance Evaluation Inspection

Eval Date: 03-15-2018

Violations Found:

Eval Type: Routine done by local agency **Eval Notes:** Jon Cook, Assistant Store Director Los Angeles County Fire Department **Eval Division:**

HMRRP Eval Program: **Eval Source:** CERS

Eval General Type: Other/Unknown Eval Date: 07-19-2016

Violations Found: No

Eval Type: Other, not routine, done by local agency

Eval Notes: HW program progress will be checked on next inspection frequency.

Eval Division: Los Angeles County Fire Department

Eval Program: HW **Eval Source: CERS**

Direction Distance

EDR ID Number Elevation Site Database(s) **EPA ID Number**

VONS COMPANIES INC (Continued)

S105512057

Enforcement Action:

Site ID: 274324

Site Name: Gelson's Market Site Address: 635 FOOTHILL BLVD Site City: LA CANADA FLINTRIDGE

Site Zip: 91011 Enf Action Date: 09-09-2014

Notice of Violation (Unified Program) Enf Action Type:

Enf Action Description: Notice of Violation Issued by the Inspector at the Time of Inspection

Enf Action Notes: Not reported

Enf Action Division: Los Angeles County Fire Department

Enf Action Program: **HMRRP CERS** Enf Action Source:

Site ID: 274324 Site Name: Gelson's Market Site Address: 635 FOOTHILL BLVD Site City: LA CANADA FLINTRIDGE

Site Zip: 91011 09-09-2014 Enf Action Date:

Enf Action Type: Notice of Violation (Unified Program)

Enf Action Description: Notice of Violation Issued by the Inspector at the Time of Inspection

Enf Action Notes: Not reported

Enf Action Division: Los Angeles County Fire Department

Enf Action Program: HW Enf Action Source: **CERS**

Affiliation:

Affiliation Type Desc: **Document Preparer** Entity Name: Marie Kapla Entity Title: Not reported Affiliation Address: Not reported Affiliation City: Not reported Affiliation State: Not reported Affiliation Country: Not reported Not reported Affiliation Zip: Affiliation Phone: Not reported

Affiliation Type Desc: **Environmental Contact**

Entity Name: Marie Kapla Entity Title: Not reported

Affiliation Address: 16400 Ventura Blvd. Suite 240

Affiliation City: Encino Affiliation State: CA

Not reported Affiliation Country: Affiliation Zip: 91436 Affiliation Phone: Not reported

Affiliation Type Desc: Facility Mailing Address Entity Name: Mailing Address **Entity Title:** Not reported Affiliation Address: 635 W. Foothill Blvd

Affiliation City: La Canada Affiliation State: CA

Affiliation Country: Not reported Affiliation Zip: 91011

Direction Distance Elevation

ance EDR ID Number
vation Site Database(s) EPA ID Number

VONS COMPANIES INC (Continued)

S105512057

Affiliation Phone: Not reported

Identification Signer Affiliation Type Desc: Entity Name: Marie Kapla **Entity Title:** Not reported Affiliation Address: Not reported Affiliation City: Not reported Affiliation State: Not reported Affiliation Country: Not reported Affiliation Zip: Not reported Affiliation Phone: Not reported

Affiliation Type Desc: Legal Owner
Entity Name: Gelson's Markets
Entity Title: Not reported

Affiliation Address: 16400 Ventura Blvd. #240

Affiliation City: Encino
Affiliation State: CA

Affiliation Country: United States
Affiliation Zip: 91436

Affiliation Phone: (818) 906-5758

Affiliation Type Desc: CUPA District

Entity Name: Los Angeles County Fire

Entity Title: Not reported

Affiliation Address: 5825 Rickenbacker Road

Affiliation City: Commerce

Affiliation State: CA

Affiliation Country: Not reported
Affiliation Zip: 90040-3027
Affiliation Phone: (323) 890-4045

Affiliation Type Desc: Operator **Entity Name:** Gelson's Market Entity Title: Not reported Affiliation Address: Not reported Affiliation City: Not reported Affiliation State: Not reported Affiliation Country: Not reported Affiliation Zip: Not reported (818) 790-0563 Affiliation Phone:

Affiliation Type Desc: Parent Corporation **Entity Name:** Gelson's Markets Entity Title: Not reported Affiliation Address: Not reported Affiliation City: Not reported Affiliation State: Not reported Affiliation Country: Not reported Affiliation Zip: Not reported Affiliation Phone: Not reported

EMI:

Name: THE VONS COMPANIES INC #143

Address: 635 W FOOTHILL BLVD City,State,Zip: LA CANADA, CA 91011

Direction Distance

Elevation Site Database(s) EPA ID Number

VONS COMPANIES INC (Continued)

S105512057

EDR ID Number

 Year:
 1990

 County Code:
 19

 Air Basin:
 SC

 Facility ID:
 74279

 Air District Name:
 SC

 SIC Code:
 5411

Air District Name: SOUTH COAST AQMD

Community Health Air Pollution Info System: Not reported Consolidated Emission Reporting Rule: Not reported

Total Organic Hydrocarbon Gases Tons/Yr: 0
Reactive Organic Gases Tons/Yr: 0
Carbon Monoxide Emissions Tons/Yr: 0
NOX - Oxides of Nitrogen Tons/Yr: 0
SOX - Oxides of Sulphur Tons/Yr: 0
Particulate Matter Tons/Yr: 0
Part. Matter 10 Micrometers and Smllr Tons/Yr:0

LOS ANGELES CO. HMS:

Name: VONS COMPANIES INC Address: 635 FOOTHILL BLVD

City, State, Zip: LA CANADA FLINTRIDGE, CA 910113403

Region: LA Permit Category: I

Facility Id: 026870-037481

Facility Type: 01
Facility Status: Closed
Area: 3Z
Permit Number: 000342125

Permit Status: Closed

Name: VONS COMPANIES INC Address: 635 FOOTHILL BLVD

City, State, Zip: LA CANADA FLINTRIDGE, CA 910113403

Region: LA Permit Category: I

Facility Id: 026870-037481

Facility Type: 01
Facility Status: Closed
Area: 3Z
Permit Number: 000343855
Permit Status: Closed

Name: VONS COMPANIES INC Address: 635 FOOTHILL BLVD

City,State,Zip: LA CANADA FLINTRIDGE, CA 910113403

Region: LA Permit Category: I

Facility Id: 026870-037481

Facility Type: 01
Facility Status: Closed
Area: 3Z
Permit Number: 000642797
Permit Status: Closed

Name: GELSONS MARKET #023 Address: 635 FOOTHILL BLVD

City, State, Zip: LA CANADA FLINTRIDGE, CA 910113403

Direction Distance

Elevation Site Database(s) EPA ID Number

VONS COMPANIES INC (Continued)

S105512057

EDR ID Number

Region: LA Permit Category: I

Facility Id: 026870-058878

Facility Type: 01
Facility Status: Permit
Area: 3Z
Permit Number: 000802435
Permit Status: Permit

CERS:

Name: 2143 VONS A SAFEWAY COMPANY

Address: 635 W FOOTHILL BLVD City, State, Zip: LA CANADA, CA 91011

 Site ID:
 21518

 CERS ID:
 10173515

CERS Description: Chemical Storage Facilities

Affiliation:

Affiliation Type Desc: Facility Mailing Address

Entity Name: Mailing Address
Entity Title: Not reported
Affiliation Address: p.o. box 513338
Affiliation City: los angeles

Affiliation State: ca

Affiliation Country: Not reported
Affiliation Zip: 90051-1338
Affiliation Phone: Not reported

Affiliation Type Desc: Identification Signer

Entity Name: Mike Cliatt

Entity Title: Environmental Supervisor

Affiliation Address:

Affiliation City:

Affiliation State:

Affiliation Country:

Affiliation Country:

Affiliation Zip:

Affiliation Phone:

Not reported

Not reported

Not reported

Affiliation Type Desc: Legal Owner

Entity Name: VONS, A SAFEWAY CO

Entity Title: Not reported
Affiliation Address: p.o. box 513338
Affiliation City: los angeles

Affiliation State: ca

Affiliation Country: United States
Affiliation Zip: 90051-1338
Affiliation Phone: (626) 821-7000

Affiliation Type Desc: Parent Corporation Entity Name: Gelson's Market Entity Title: Not reported Affiliation Address: Not reported Affiliation City: Not reported Affiliation State: Not reported Affiliation Country: Not reported Affiliation Zip: Not reported Affiliation Phone: Not reported

Direction Distance

Elevation Site Database(s) EPA ID Number

VONS COMPANIES INC (Continued)

S105512057

EDR ID Number

Affiliation Type Desc: CUPA District

Entity Name: Los Angeles County Fire

Entity Title: Not reported

Affiliation Address: 5825 Rickenbacker Road

Affiliation City: Commerce
Affiliation State: CA

Affiliation Country: Not reported
Affiliation Zip: 90040-3027
Affiliation Phone: (323) 890-4045

Affiliation Type Desc: Document Preparer Entity Name: MONIQUE CESENA

Entity Title: Not reported
Affiliation Address: Not reported
Affiliation City: Not reported
Affiliation State: Not reported
Affiliation Country: Not reported
Affiliation Zip: Not reported
Affiliation Phone: Not reported

Affiliation Type Desc: Environmental Contact

Entity Name: mike cliatt
Entity Title: Not reported
Affiliation Address: PO BOX 513338
Affiliation City: LOS ANGELES

Affiliation State: CA

Affiliation Country: Not reported Affiliation Zip: 90051-1338
Affiliation Phone: Not reported

Affiliation Type Desc:

Entity Name:

Entity Title:

Affiliation Address:

Operator

vons

Not reported

Not reported

Affiliation City:

Affiliation City:

Not reported

Affiliation State:

Not reported

Affiliation Zip:

Not reported

Not reported

Affiliation Phone:

(626) 821-7000

Name: GELSON'S MARKET Address: 635 FOOTHILL BLVD

City, State, Zip: LA CANADA FLINTRIDGE, CA 91011

 Site ID:
 274324

 CERS ID:
 10625908

CERS Description: Chemical Storage Facilities

Violations:

 Site ID:
 274324

 Site Name:
 Gelson's Market

 Violation Date:
 09-09-2014

Citation: HSC 6.95 25507 - California Health and Safety Code, Chapter 6.95,

Section(s) 25507

Violation Description: Failure to adequately establish and implement a business plan when

storing/handling a hazardous material at or above reportable

quantities.

Violation Notes: Returned to compliance on 07/19/2016.

Direction Distance

Elevation Site Database(s) EPA ID Number

VONS COMPANIES INC (Continued)

S105512057

EDR ID Number

Violation Division: Los Angeles County Fire Department

Violation Program: HMRRP Violation Source: CERS

Site ID: 274324
Site Name: Gelson's Market
Violation Date: 09-09-2014

Citation: HSC 6.5 Multiple - California Health and Safety Code, Chapter 6.5,

Section(s) Multiple

Violation Description: Haz Waste Generator Program - Administration/Documentation - General

Violation Notes: Returned to compliance on 07/19/2016.
Violation Division: Los Angeles County Fire Department

Violation Program: HW
Violation Source: CERS

Evaluation:

Eval General Type: Other/Unknown Eval Date: 07-19-2016

Violations Found: No

Eval Type: Other, not routine, done by local agency

Eval Notes: cers submitted

Eval Division: Los Angeles County Fire Department

Eval Program: HMRRP Eval Source: CERS

Eval General Type: Compliance Evaluation Inspection

Eval Date: 03-15-2018

Violations Found: No

Eval Type: Routine done by local agency
Eval Notes: Jon Cook, Assistant Store Director
Eval Division: Los Angeles County Fire Department

Eval Program: HW
Eval Source: CERS

Eval General Type: Other/Unknown Eval Date: 09-04-2015

Violations Found: No

Eval Type: Other, not routine, done by local agency

Eval Notes: NOV. was result of new ownership for this supermarket to establish HW

program. It will be checked on next inspection.

Eval Division: Los Angeles County Fire Department

Eval Program: HW
Eval Source: CERS

Eval General Type: Compliance Evaluation Inspection

Eval Date: 09-09-2014 Violations Found: Yes

Eval Type: Routine done by local agency

Eval Notes: Not reported

Eval Division: Los Angeles County Fire Department

Eval Program: HMRRP Eval Source: CERS

Eval General Type: Compliance Evaluation Inspection

Eval Date: 09-09-2014 Violations Found: Yes

Eval Type: Routine done by local agency

Direction Distance

EDR ID Number Elevation Site Database(s) **EPA ID Number**

VONS COMPANIES INC (Continued)

S105512057

Eval Notes: Not reported

Eval Division: Los Angeles County Fire Department

Eval Program: HW Eval Source: **CERS**

Eval General Type: Compliance Evaluation Inspection

03-15-2018 Eval Date:

Violations Found: No

Eval Type: Routine done by local agency **Eval Notes:** Jon Cook, Assistant Store Director Los Angeles County Fire Department **Eval Division:**

HMRRP Eval Program: Eval Source: **CERS**

Eval General Type: Other/Unknown **Eval Date:** 07-19-2016

Violations Found: No

Eval Type: Other, not routine, done by local agency

Eval Notes: HW program progress will be checked on next inspection frequency.

Los Angeles County Fire Department Eval Division:

Eval Program: HW **Eval Source: CERS**

Enforcement Action:

Site ID: 274324 Site Name: Gelson's Market Site Address: 635 FOOTHILL BLVD

Site City: LA CANADA FLINTRIDGE

Site Zip: 91011 09-09-2014 Enf Action Date:

Enf Action Type: Notice of Violation (Unified Program)

Enf Action Description: Notice of Violation Issued by the Inspector at the Time of Inspection

Enf Action Notes:

Los Angeles County Fire Department Enf Action Division:

HMRRP Enf Action Program: **CERS** Enf Action Source:

Site ID: 274324 Site Name: Gelson's Market Site Address: 635 FOOTHILL BLVD LA CANADA FLINTRIDGE Site City:

Site Zip: 91011 Enf Action Date: 09-09-2014

Enf Action Type: Notice of Violation (Unified Program)

Enf Action Description: Notice of Violation Issued by the Inspector at the Time of Inspection

Enf Action Notes: Not reported

Enf Action Division: Los Angeles County Fire Department

HW Enf Action Program: Enf Action Source: **CERS**

Affiliation:

Document Preparer Affiliation Type Desc: Entity Name: Marie Kapla Entity Title: Not reported Affiliation Address: Not reported Affiliation City: Not reported

Distance

Elevation Site Database(s) EPA ID Number

VONS COMPANIES INC (Continued)

S105512057

EDR ID Number

Affiliation State: Not reported
Affiliation Country: Not reported
Affiliation Zip: Not reported
Affiliation Phone: Not reported

Affiliation Type Desc: Environmental Contact

Entity Name: Marie Kapla Entity Title: Not reported

Affiliation Address: 16400 Ventura Blvd. Suite 240

Affiliation City: Encino
Affiliation State: CA

Affiliation Country: Not reported
Affiliation Zip: 91436
Affiliation Phone: Not reported

Affiliation Type Desc: Facility Mailing Address

Entity Name: Mailing Address
Entity Title: Not reported
Affiliation Address: 635 W. Foothill Blvd

Affiliation City: La Canada

Affiliation State: CA

Affiliation Country: Not reported
Affiliation Zip: 91011
Affiliation Phone: Not reported

Affiliation Type Desc: Identification Signer

Entity Name: Marie Kapla **Entity Title:** Not reported Affiliation Address: Not reported Affiliation City: Not reported Affiliation State: Not reported Not reported Affiliation Country: Affiliation Zip: Not reported Affiliation Phone: Not reported

Affiliation Type Desc:

Entity Name:

Entity Title:

Legal Owner

Gelson's Markets

Not reported

Affiliation Address: 16400 Ventura Blvd. #240

Affiliation City: Encino
Affiliation State: CA

Affiliation Country: United States
Affiliation Zip: 91436

Affiliation Phone: (818) 906-5758

Affiliation Type Desc: CUPA District

Entity Name: Los Angeles County Fire

Entity Title: Not reported

Affiliation Address: 5825 Rickenbacker Road

Affiliation City: Commerce

Affiliation State: CA

Affiliation Country: Not reported
Affiliation Zip: 90040-3027
Affiliation Phone: (323) 890-4045

Affiliation Type Desc: Operator
Entity Name: Gelson's Market

Direction Distance

Distance Elevation Site EDR ID Number

Database(s) EPA ID Number

VONS COMPANIES INC (Continued)

S105512057

1024852047

CAL000410961

Entity Title:

Affiliation Address:

Affiliation City:

Affiliation State:

Affiliation Country:

Affiliation Country:

Affiliation Zip:

Affiliation Phone:

Not reported

Not reported

Not reported

Not reported

(818) 790-0563

Affiliation Type Desc: Parent Corporation Entity Name: Gelson's Markets Entity Title: Not reported Affiliation Address: Not reported Affiliation City: Not reported Affiliation State: Not reported Affiliation Country: Not reported Affiliation Zip: Not reported Affiliation Phone: Not reported

B22 GELSON'S MARKETS RCRA NonGen / NLR

B22 GELSON'S MARKETS
North 635 FOOTHILL BLVD
< 1/8 LA CANADA, CA 91011

0.069 mi.

363 ft. Site 10 of 11 in cluster B

Relative: RCRA NonGen / NLR:

Higher Date form received by agency: 10/07/2015

Actual: Facility name: GELSON'S MARKETS

1238 ft. Facility address: 635 FOOTHILL BLVD
LA CANADA, CA 91011

EPA ID: CAL000410961

Mailing address: 16400 VENTURA BLVD

SUITE 240

ENCINO, CA 91436-0000

Contact: MARIE KAPLA

Contact address: 16400 VENTURA BLVD SUITE 240

ENCINO, CA 91436 Not reported 818-906-5758

Contact email: MKAPLA@GELSONS.COM

EPA Region: 09

Classification: Non-Generator

Description: Handler: Non-Generators do not presently generate hazardous waste

Owner/Operator Summary:

Contact country:

Contact telephone:

Owner/operator name: GELSON'S MARKET
Owner/operator address: 13833 FREEWAY DRIVE
SANTA FE SPRINGS, CA 90670

Owner/operator country: Not reported Owner/operator telephone: 310-638-2842 Owner/operator email: Not reported Owner/operator fax: Not reported Owner/operator extension: Not reported Other Legal status: Owner/Operator Type: Owner Owner/Op start date: Not reported Owner/Op end date: Not reported

Direction Distance

Distance Elevation Site EDR ID Number

Database(s) EPA ID Number

GELSON'S MARKETS (Continued)

1024852047

Owner/operator name: MARIE KAPLA

Owner/operator address: 16400 VENTURA BLVD SUITE 240

ENCINO, CA 91436

Owner/operator country: Not reported Owner/operator telephone: 818-906-5758 Owner/operator email: Not reported Owner/operator fax: Not reported Owner/operator extension: Not reported Legal status: Other Owner/Operator Type: Operator Owner/Op start date: Not reported Owner/Op end date: Not reported

Handler Activities Summary:

U.S. importer of hazardous waste: No Mixed waste (haz. and radioactive): No Recycler of hazardous waste: No Transporter of hazardous waste: Yes Treater, storer or disposer of HW: No Underground injection activity: No On-site burner exemption: Nο Furnace exemption: No Used oil fuel burner: No Used oil processor: No User oil refiner: No Used oil fuel marketer to burner: No Used oil Specification marketer: No Used oil transfer facility: No Used oil transporter: No

Violation Status: No violations found

B23 CALIFORNIA TARGET #046/NATHAN LUST S101704335
North 635 FOOTHILL BLVD E HIST CORTESE N/A

< 1/8 AZUSA, CA 91702 0.069 mi.

363 ft. Site 11 of 11 in cluster B

Relative: LUST:

HigherName:CALIFORNIA TARGET #046/NATHANActual:Address:635 FOOTHILL BLVD E

1238 ft. City, State, Zip: AZUSA, CA 91702

Lead Agency: LOS ANGELES RWQCB (REGION 4)

Case Type: LUST Cleanup Site

Geo Track: http://geotracker.waterboards.ca.gov/profile_report.asp?global_id=T0603704457

Global Id: T0603704457
Latitude: 34.134457
Longitude: -117.899654

Status: Completed - Case Closed

Status Date: 05/01/1997 Case Worker: YR RB Case Number: I-20762

Local Agency: LOS ANGELES COUNTY

File Location: Not reported Local Case Number: Not reported

Potential Media Affect: Aquifer used for drinking water supply

Potential Contaminants of Concern: Gasoline
Site History: Not reported

CERS

Direction Distance Elevation

evation Site Database(s) EPA ID Number

CALIFORNIA TARGET #046/NATHAN (Continued)

S101704335

EDR ID Number

LUST:

Global Id: T0603704457

Contact Type: Local Agency Caseworker

Contact Name: JOHN AWUJO

Organization Name: LOS ANGELES COUNTY Address: 900 S FREMONT AVE

City: ALHAMBRA

Email: jawujo@dpw.lacounty.gov

Phone Number: 6264583507

Global Id: T0603704457

Contact Type: Regional Board Caseworker

Contact Name: YUE RONG

Organization Name: LOS ANGELES RWQCB (REGION 4)

Address: 320 W. 4TH ST., SUITE 200

City: Los Angeles

Email: yrong@waterboards.ca.gov

Phone Number: Not reported

LUST:

 Global Id:
 T0603704457

 Action Type:
 Other

 Date:
 02/07/1995

 Action:
 Leak Discovery

 Global Id:
 T0603704457

 Action Type:
 Other

 Date:
 02/07/1995

 Action:
 Leak Stopped

 Global Id:
 T0603704457

 Action Type:
 Other

 Date:
 02/07/1995

 Action:
 Leak Reported

LUST:

Global Id: T0603704457

Status: Open - Case Begin Date

Status Date: 02/07/1995

Global Id: T0603704457

Status: Open - Site Assessment

Status Date: 04/06/1995

Global Id: T0603704457
Status: Open - Remediation

Status Date: 04/01/1996

Global Id: T0603704457

Status: Completed - Case Closed

Status Date: 05/01/1997

LUST REG 4:

Region: 4

Direction Distance

Elevation Site Database(s) EPA ID Number

CALIFORNIA TARGET #046/NATHAN (Continued)

S101704335

EDR ID Number

Regional Board: 04

County: Los Angeles
Facility Id: I-20762
Status: Case Closed
Substance: Gasoline
Substance Quantity: Not reported
Local Case No: Not reported
Case Type: Groundwater

Abatement Method Used at the Site: Not reported

Global ID: T0603704457
W Global ID: W0603700015
Staff: UNK
Local Agency: 19000

Cross Street: PASADENA AVE
Enforcement Type: Not reported
Date Leak Discovered: 2/7/1995

Date Leak First Reported: 2/7/1995

Date Leak Record Entered: 4/6/1995
Date Confirmation Began: Not reported
Date Leak Stopped: 2/7/1995

Date Case Last Changed on Database: 7/11/1997
Date the Case was Closed: 5/1/1997

How Leak Discovered: Tank Closure
How Leak Stopped: Not reported
Cause of Leak: UNK
Leak Source: UNK

Operator: KREMS PROPERTY

Water System: HELLER FORD MITSUBISHI SUZUKI

Well Name: Not reported

Approx. Dist To Production Well (ft): 3478.01775963239048224950394

Source of Cleanup Funding: UNK Preliminary Site Assessment Workplan Submitted: 4/6/1995 Preliminary Site Assessment Began: Not reported Pollution Characterization Began: Not reported Remediation Plan Submitted: Not reported Remedial Action Underway: 4/1/1996 Post Remedial Action Monitoring Began: Not reported **Enforcement Action Date:** Not reported Historical Max MTBE Date: Not reported Hist Max MTBE Conc in Groundwater: Not reported Hist Max MTBE Conc in Soil: Not reported

Significant Interim Remedial Action Taken: Yes

GW Qualifier: Not reported
Soil Qualifier: Not reported
Organization: Not reported
Owner Contact: Not reported
Responsible Party: NATHAN KREMS

RP Address: 4267 MARINA CITY DR, PH4, MARINA DEL RAY, CA 90292

Program: LUST

Lat/Long: 34.1333676 / -1
Local Agency Staff: Not reported
Beneficial Use: Not reported
Priority: Not reported
Cleanup Fund Id: Not reported
Suspended: Not reported
Assigned Name: 1900015-001GEN

Summary: WE HAVE RECIEVED A LETTER DATED AUGUST 19, 1997, INDICATING THAT THE

MAP FINDINGS Map ID

Direction Distance

EDR ID Number Elevation Site Database(s) **EPA ID Number**

CALIFORNIA TARGET #046/NATHAN (Continued)

S101704335

CITY OF AZUSA (NEW OWNERS OF THE PROPERTY) WISH TO RETAIN FOUR GROUNDWATER MONITORING WELLS ON-SITE. THE CITY WILL BE RESPONSIBLE FOR THEIR ABANDONMENT.

HIST CORTESE:

CALIFORNIA TARGET #046/NA edr_fname:

edr_fadd1: 635 FOOTHILL City,State,Zip: CA 91011 Region: CORTESE Facility County Code: 19

Reg By: **LTNKA** Reg Id: I-20762

CERS:

CALIFORNIA TARGET #046/NATHAN Name:

Address: 635 FOOTHILL BLVD E AZUSA, CA 91702 City, State, Zip:

Site ID: 216557 T0603704457 CERS ID:

Leaking Underground Storage Tank Cleanup Site **CERS** Description:

Affiliation:

Affiliation Type Desc: Regional Board Caseworker

YUE RONG - LOS ANGELES RWQCB (REGION 4) Entity Name:

Entity Title: Not reported

320 W. 4TH ST., SUITE 200 Affiliation Address:

Affiliation City: Los Angeles

Affiliation State: CA

Affiliation Country: Not reported Not reported Affiliation Zip: Affiliation Phone: Not reported

Affiliation Type Desc: Local Agency Caseworker

JOHN AWUJO - LOS ANGELES COUNTY **Entity Name:**

Entity Title: Not reported

Affiliation Address: 900 S FREMONT AVE

ALHAMBRA Affiliation City:

Affiliation State: CA

Affiliation Country: Not reported Affiliation Zip: Not reported Affiliation Phone: 6264583507

C24 CERS HAZ WASTE S113802842 **RITE AID #5529**

NW **647 FOOTHILL BLVD** N/A

LA CANADA FLINTRIDGE, CA 91011 < 1/8

0.077 mi.

Site 1 of 8 in cluster C 407 ft. CERS HAZ WASTE: Relative:

Higher Site ID: 148022 CERS ID: 10291705 Actual: RITE AID #5529 Name: 1235 ft. 647 FOOTHILL BLVD Address:

> City,State,Zip: LA CANADA FLINTRIDGE, CA 91011

CERS Description: Hazardous Waste Generator

Direction Distance

Elevation Site Database(s) EPA ID Number

RITE AID #5529 (Continued)

S113802842

EDR ID Number

Evaluation:

Eval General Type: Compliance Evaluation Inspection

Eval Date: 06-23-2015

Violations Found: No

Eval Type: Routine done by local agency

Eval Notes: Nicole Smith

Eval Division: Los Angeles County Fire Department

Eval Program: HW Eval Source: CERS

Eval General Type: Compliance Evaluation Inspection

Eval Date: 06-23-2015

Violations Found: No

Eval Type: Routine done by local agency

Eval Notes: Nicole Smith

Eval Division: Los Angeles County Fire Department

Eval Program: HMRRP Eval Source: CERS

Eval General Type: Compliance Evaluation Inspection

Eval Date: 06-11-2018

Violations Found: No

Eval Type: Routine done by local agency

Eval Notes: Jaime Avila, Manager

Eval Division: Los Angeles County Fire Department

Eval Program: HWLQG Eval Source: CERS

Coordinates:

Site ID: 148022

Facility Name: RITE AID #5529

Env Int Type Code: HWG
Program ID: 10291705
Coord Name: Not reported

Ref Point Type Desc: Center of a facility or station.

Latitude: 34.201070 Longitude: -118.192560

Affiliation:

Affiliation Type Desc: Environmental Contact

Entity Name: David Crozier
Entity Title: Not reported
Affiliation Address: 30 Hunter Lane
Affiliation City: Camp Hill
Affiliation State: PA

Affiliation Country: Not reported
Affiliation Zip: 17011
Affiliation Phone: Not reported

Affiliation Type Desc: Parent Corporation
Entity Name: RITE AID CORPORATION

Entity Title: Not reported
Affiliation Address: Not reported
Affiliation City: Not reported
Affiliation State: Not reported
Affiliation Country: Not reported

Elevation Site

Distance

Site Database(s) EPA ID Number

RITE AID #5529 (Continued)

S113802842

EDR ID Number

Affiliation Zip: Not reported Affiliation Phone: Not reported

Affiliation Type Desc: Property Owner
Entity Name: ROIC California, LLC

Entity Title: Not reported

Affiliation Address: 8905 Towne Centre Drive, Suite 108

Affiliation City: San Diego
Affiliation State: CA

Affiliation Country: United States
Affiliation Zip: 92122

Affiliation Phone: (717) 975-8643

Affiliation Type Desc: CUPA District

Entity Name: Los Angeles County Fire

Entity Title: Not reported

Affiliation Address: 5825 Rickenbacker Road

Affiliation City: Commerce

Affiliation State: CA

Affiliation Country: Not reported
Affiliation Zip: 90040-3027
Affiliation Phone: (323) 890-4045

Affiliation Type Desc: **Document Preparer** Jordan Anderson Entity Name: Not reported Entity Title: Affiliation Address: Not reported Affiliation City: Not reported Affiliation State: Not reported Affiliation Country: Not reported Affiliation Zip: Not reported Affiliation Phone: Not reported

Affiliation Type Desc: Operator Entity Name: Rite Aid #5529 Entity Title: Not reported Affiliation Address: Not reported Affiliation City: Not reported Not reported Affiliation State: Affiliation Country: Not reported Affiliation Zip: Not reported Affiliation Phone: (818) 790-5577

Affiliation Type Desc: Facility Mailing Address
Entity Name: Mailing Address
Entity Title: Not reported

Affiliation Address: 30 Hunter Lane, attn EHS

Affiliation City: Camp Hill

Affiliation State: PA
Affiliation Country: Not reported
Affiliation Zip: 17011
Affiliation Phone: Not reported

Affiliation Type Desc:
Entity Name:
Entity Title:
Affiliation Address:
Legal Owner
Thrifty Payless, Inc
Not reported
30 HUNTER LANE

Direction Distance

Elevation Site Database(s) EPA ID Number

RITE AID #5529 (Continued) \$113802842

Affiliation City: CAMP HILL
Affiliation State: PA
Affiliation Country: United States
Affiliation Zip: 17011-2400
Affiliation Phone: (717) 761-2633

Affiliation Type Desc: Identification Signer **Entity Name: David Crozier** Entity Title: Manager, EHS Affiliation Address: Not reported Affiliation City: Not reported Affiliation State: Not reported Affiliation Country: Not reported Affiliation Zip: Not reported Affiliation Phone: Not reported

C25 RITE AID NO 5529 RCRA-LQG 1016955184
NW 647 FOOTHILL BLVD CAR000249235
< 1/8 LA CANADA FLINTRIDGE, CA 91011

0.077 mi.

407 ft. Site 2 of 8 in cluster C

Relative: RCRA-LQG:

HigherDate form received by agency: 02/02/2018Actual:Facility name:RITE AID NO 55291235 ft.Facility address:647 FOOTHILL BLVD

LA CANADA FLINTRIDGE, CA 91011-3403

EPA ID: CAR000249235
Mailing address: HUNTER LN

CAMP HILL, PA 17011
Contact: DAVID W CROZIER
Contact address: HUNTER LN

CAMP HILL, PA 17011

Contact country: US

Contact telephone: 717-975-8643 Contact email: EHS@RITEAID.COM

EPA Region: 09 Land type: Private

Classification: Large Quantity Generator

Description: Handler: generates 1,000 kg or more of hazardous waste during any

calendar month; or generates more than 1 kg of acutely hazardous waste during any calendar month; or generates more than 100 kg of any residue or contaminated soil, waste or other debris resulting from the cleanup of a spill, into or on any land or water, of acutely hazardous waste during any calendar month; or generates 1 kg or less of acutely hazardous waste during any calendar month, and accumulates more than 1 kg of acutely hazardous waste at any time; or generates 100 kg or less of any residue or contaminated soil, waste or other debris resulting from the cleanup of a spill, into or on any land or water, of acutely

hazardous waste during any calendar month, and accumulates more than

100 kg of that material at any time

Owner/Operator Summary:

Owner/operator name: THRIFTY PAYLESS, INC

Owner/operator address: HUNTER LN

CAMP HILL, PA 17011

EDR ID Number

Direction Distance

Elevation Site Database(s) EPA ID Number

RITE AID NO 5529 (Continued)

1016955184

EDR ID Number

Owner/operator country: US

Owner/operator telephone: 717-761-2633
Owner/operator email: EHS@RITEAID.COM
Owner/operator fax: Not reported

Owner/operator extension: Not reported Legal status: Private Owner/Operator Type: Operator Owner/Op start date: 05/06/1996 Owner/Op end date: Not reported

Owner/operator name: ROIC CALIFORNIA, LLC, C/O RETAIL OPP INVEST CORP.

Owner/operator address: TOWNE CENTRE DRIVE, STE 108

SAN DIEGO, CA 92122

Owner/operator country: US

Owner/operator telephone: 717-761-2633 Owner/operator email: EHS@RITEAID.COM

Owner/operator fax: Not reported
Owner/operator extension: Not reported
Legal status: Private
Owner/Operator Type: Owner
Owner/Op start date: 10/01/1968
Owner/Op end date: Not reported

Handler Activities Summary:

U.S. importer of hazardous waste: No Mixed waste (haz. and radioactive): No Recycler of hazardous waste: No Transporter of hazardous waste: No Treater, storer or disposer of HW: No Underground injection activity: No On-site burner exemption: No Furnace exemption: No Used oil fuel burner: No Used oil processor: No User oil refiner: No Used oil fuel marketer to burner: No Used oil Specification marketer: No Used oil transfer facility: No Used oil transporter: No

Historical Generators:

Date form received by agency: 04/14/2017 Site name: RITE AID NO 5529

Classification: Conditionally Exempt Small Quantity Generator

Date form received by agency: 08/05/2014
Site name: RITE AID NO 5529
Classification: Large Quantity Generator

Hazardous Waste Summary:

Waste code: 122

. Waste name: Alkaline solution without metals (pH > 12.5)

Waste code: 131

. Waste name: Aqueous solution (2 < pH < 12.5) containing reactive anions (azide,

Map ID MAP FINDINGS
Direction

Distance Elevation

Site Database(s) EPA ID Number

RITE AID NO 5529 (Continued)

1016955184

EDR ID Number

bromate, chlorate, cyanide, fluoride, hypochlorite, nitrite,

perchlorate, and sulfide anions)

. Waste code: 141

. Waste name: Off-specification, aged, or surplus inorganics

. Waste code: 181

Waste name: Other inorganic solid waste

Waste code: 214

Waste name: Unspecified solvent mixture

Waste code: 221

. Waste name: Waste oil and mixed oil

Waste code: 223

. Waste name: Unspecified oil-containing waste

Waste code: 232

. Waste name: Pesticides and other waste associated with pesticide production

Waste code: 261

Waste name: Polychlorinated biphenyls and material containing PCB's

Waste code: 291
Waste name: Latex waste

. Waste code: 311

Waste name: Pharmaceutical waste

. Waste code: 331

. Waste name: Off-specification, aged, or surplus organics

Waste code: 343

Waste name: Unspecified organic liquid mixture

. Waste code: 352

Waste name: Other organic solids

Waste code: 541

Waste name: Photochemicals / photo processing waste

. Waste code: 561

Waste name: Detergent and soap

Waste code: 791

. Waste name: Liquids with pH < 2

. Waste code: D001

Waste name: IGNITABLE WASTE

. Waste code: D002

. Waste name: CORROSIVE WASTE

Waste code: D007
Waste name: CHROMIUM

Direction Distance Elevation

stance EDR ID Number evation Site Database(s) EPA ID Number

RITE AID NO 5529 (Continued)

1016955184

. Waste code: D009
. Waste name: MERCURY

Waste code: D010
Waste name: SELENIUM

. Waste code: D011
. Waste name: SILVER
. Waste code: D024

. Waste code: D024 . Waste name: M-CRESOL

. Waste code: D026 . Waste name: CRESOL

. Waste code: P001

. Waste name: 2H-1-BENZOPYRAN-2-ONE, 4-HYDROXY-3-(3-OXO-1-PHENYLBUTYL)-, & SALTS,

WHEN PRESENT AT CONCENTRATIONS GREATER THAN 0.3% (OR) WARFARIN, &

SALTS, WHEN PRESENT AT CONCENTRATIONS GREATER THAN 0.3%

Waste code: P075

Waste name: NICOTINE, & SALTS (OR) PYRIDINE, 3-(1-METHYL-2-PYRROLIDINYL)-,(S)-, &

SALTS

. Waste code: U165

. Waste name: NAPHTHALENE

. Waste code: U188
. Waste name: PHENOL

Waste code: U201

. Waste name: 1,3-BENZENEDIOL (OR) RESORCINOL

Waste code: U279

Waste name: CARBARYL (OR) 1-NAPHTHALENOL, METHYLCARBAMATE

Violation Status: No violations found

Evaluation Action Summary:

Evaluation date: 06/11/2018

Evaluation: COMPLIANCE EVALUATION INSPECTION ON-SITE

Area of violation:

Date achieved compliance:

Evaluation lead agency:

Not reported

Not reported

State

C26 FANSET CLEAERS & LAUNDRY NW 649 FOOTHILL BLVD EDR Hist Cleaner 1009126722

N/A

< 1/8 LA CANADA, CA 91011

0.078 mi.

410 ft. Site 3 of 8 in cluster C

Relative: Higher EDR Hist Cleaner

Actual: Year: Name: Type: 1236 ft. 1974 FANSET CLEANERS & LAUNDRY Not reported

1975 FANSET CLEAERS & LAUNDRY Not reported

1991 REGAL CLEANERS
 1992 REGAL CLEANERS
 Laundry And Drycleaner Agents
 Laundry And Drycleaner Agents

Direction Distance

EDR ID Number Elevation Site Database(s) **EPA ID Number**

FANSET CLEAERS & LAUNDRY (Continued)

1009126722

REGAL CLEANERS	Laundry And Drycleaner Agents
REGAL CLEANERS	Laundry And Drycleaner Agents
REGAL CLEANERS	Laundry And Drycleaner Agents
REGAL CLEANERS	Laundry And Drycleaner Agents
REGAL CLEANERS	Laundry And Drycleaner Agents
REGAL CLEANERS	Laundry And Drycleaner Agents
REGAL CLEANERS	Laundry And Drycleaner Agents
REGAL CLEANERS	Laundry And Drycleaner Agents
REGAL CLEANERS	Laundry And Drycleaner Agents
REGAL CLEANERS	Laundry And Drycleaner Agents
REGAL CLEANERS	Laundry And Drycleaner Agents
REGAL CLEANERS	Laundry And Drycleaner Agents
REGAL CLEANERS	Laundry And Drycleaner Agents
REGAL CLEANERS	Laundry And Drycleaner Agents
REGAL CLEANERS	Laundry And Drycleaner Agents
REGAL CLEANERS	Laundry And Drycleaner Agents
REGAL CLEANERS	Laundry And Drycleaner Agents
REGAL CLEANERS	Laundry And Drycleaner Agents
REGAL CLEANERS	Laundry And Drycleaner Agents
REGAL CLEANERS	Laundry And Drycleaner Agents
REGAL CLEANERS	Laundry And Drycleaner Agents
REGAL CLEANERS	Laundry And Drycleaner Agents
	REGAL CLEANERS

C27 DRYCLEANERS \$121693740 **REGAL DRY CLEANERS** N/A

NW **649 FOOTHILL BLVD** < 1/8 LA CANADA, CA 91011

0.078 mi.

410 ft. Site 4 of 8 in cluster C

Relative: DRYCLEAN SOUTH COAST:

Higher Name: **REGAL DRY CLEANERS** Address: 649 FOOTHILL BLVD Actual: City,State,Zip: LA CANADA, CA 91011 1236 ft.

Facility ID: 107852 Application Number: 313019 Permit Number: D99753 Status:

HO-SEUNG KIM Representative Name: Representative Telephone: 818 2484407 Permit Status: **INACTIVE BCAT Number:** 000601

BCAT Description: DRY CLEANING, DRY-TO-DRY NON-VENT, PERC

CCAT Number:

CCAT Description: VAPOR RECOVERY UNIT COMPRESS & CONDENSE

UTM East: 390.33999634 3784.7700195 UTM North:

Direction Distance

EDR ID Number Elevation Site **EPA ID Number** Database(s)

D28 NU WAY CLEANERS EDR Hist Cleaner 1020051636 **East 525 FOOTHILL BLVD**

N/A

< 1/8 LA CANADA, CA 91011

0.089 mi.

469 ft. Site 1 of 15 in cluster D

Relative: Lower

EDR Hist Cleaner

Actual:

Year: Name: Type:

1203 ft.

1997 **NU WAY CLEANERS** Drycleaning Plants, Except Rugs **NU WAY CLEANERS** Drycleaning Plants, Except Rugs 1998 1999 **NU WAY CLEANERS** Drycleaning Plants, Except Rugs 2000 **NU WAY CLEANERS** Drycleaning Plants, Except Rugs 2001 Drycleaning Plants, Except Rugs **NU WAY CLEANERS** NU WAY CLEANERS Drycleaning Plants, Except Rugs 2002 2003 NU WAY CLEANERS Drycleaning Plants, Except Rugs Drycleaning Plants, Except Rugs 2004 **NU WAY CLEANERS NU WAY CLEANERS** Drycleaning Plants, Except Rugs 2005 Drycleaning Plants, Except Rugs 2006 **NU WAY CLEANERS NU WAY CLEANERS** Drycleaning Plants, Except Rugs 2007 2008 **NU WAY CLEANERS** Drycleaning Plants, Except Rugs Drycleaning Plants, Except Rugs 2009 **NU WAY CLEANERS** Drycleaning Plants, Except Rugs 2010 **NU WAY CLEANERS** 2011 **NU WAY CLEANERS** Drycleaning Plants, Except Rugs 2012 Drycleaning Plants, Except Rugs **NU WAY CLEANERS** 2013 NU WAY CLEANERS Drycleaning Plants, Except Rugs 2014 Drycleaning Plants, Except Rugs **NU WAY CLEANERS**

WIP 1000134965 **D29 B & Z TRUCK BODIES INC. East 501 W FOOTHILL BLVD** N/A

< 1/8 **AZUSA, CA 91702**

0.089 mi.

469 ft. Site 2 of 15 in cluster D

WIP: Relative:

Lower B & Z TRUCK BODIES INC. Name: Address: 501 W Foothill Blvd Actual:

City,State,Zip: AZUSA, CA 91702 1203 ft.

Region:

108.0701 File Number: File Status: Historical Staff: PAR

Facility Suite: Not reported

D30 1020051637 **NU WAY CLEANERS EDR Hist Cleaner** N/A

East 527 FOOTHILL BLVD < 1/8 LA CANADA, CA 91011

0.089 mi.

469 ft. Site 3 of 15 in cluster D

Relative:

EDR Hist Cleaner

Lower

Year: Name: Type: Actual:

1996 **NU WAY CLEANERS** Drycleaning Plants, Except Rugs 1203 ft.

Direction Distance

Elevation Site Database(s) EPA ID Number

D31 NU WAY CLEANERS ENVIROSTOR S112057182
East 525 FOOTHILL BLVD. N/A

< 1/8 LA CANADA, CA 91011

0.089 mi.

469 ft. Site 4 of 15 in cluster D

Relative: ENVIROSTOR:

LowerName:NU WAY CLEANERSActual:Address:525 FOOTHILL BLVD.1203 ft.City,State,Zip:LA CANADA, CA 91011

Facility ID: 60001695
Status: No Further Action
Status Date: 03/06/2000
Site Code: Not reported
Site Type: Evaluation
Site Type Detailed: Evaluation

Acres: 0 NPL: NO

Regulatory Agencies: LOS ANGELES COUNTY Lead Agency: LOS ANGELES COUNTY

Program Manager: Not reported
Supervisor: Douglas Bautista
Division Branch: Cleanup Cypress

Assembly: 44 Senate: 25

Special Program: Not reported

Restricted Use: NO

Site Mgmt Req: NONE SPECIFIED Funding: EPA Grant

Funding: EPA Grant Latitude: 34.20023 Longitude: -118.1903

APN: NONE SPECIFIED NONE, DRY CLEANING

Potential COC: NONE SPECIFIED No Contaminants found

Confirmed COC: No Contaminants found

Potential Description: NMA

Alias Name: 60001695

Alias Type: Envirostor ID Number

Completed Info:

Completed Area Name: PROJECT WIDE
Completed Sub Area Name: Not reported
Completed Document Type: Site Screening
03/06/2000
Comments: 03/06/2000
No Further Action

Future Area Name: Not reported Future Sub Area Name: Not reported Not reported Future Document Type: Future Due Date: Not reported Not reported Schedule Area Name: Not reported Schedule Sub Area Name: Schedule Document Type: Not reported Schedule Due Date: Not reported Schedule Revised Date: Not reported **EDR ID Number**

MAP FINDINGS Map ID

Direction Distance

Elevation Site Database(s) **EPA ID Number**

D32 **RALPHS GROCERY #55** RCRA NonGen / NLR 1024783121 CAD981580780

East 521 W FOOTHILL BLVD < 1/8 LA CANADA, CA 91011

0.090 mi.

477 ft. Site 5 of 15 in cluster D Relative: RCRA NonGen / NLR:

Lower Date form received by agency: 04/10/1987

Facility name: **RALPHS GROCERY #55** Actual: Facility address: 521 W FOOTHILL BLVD 1204 ft. LA CANADA, CA 91011-3507

> EPA ID: CAD981580780 Mailing address: P.O. BOX 54143

LOS ANGELES, CA 90054-0000

Contact: SHERRIE WALTERS Contact address: 1100 W. ARTESIA BLVD.

COMPTON, CA 90220

Contact country: Not reported 310-884-4016 Contact telephone:

Contact email: SHERRIE.WALTERS@RALPHS.COM

EPA Region: 09

Classification: Non-Generator

Description: Handler: Non-Generators do not presently generate hazardous waste

Owner/Operator Summary:

RALPHS GROCERY CO Owner/operator name:

Owner/operator address: PO BOX 54143

LOS ANGELES, CA 90054

Owner/operator country: Not reported Owner/operator telephone: 310-884-4016 Owner/operator email: Not reported Owner/operator fax: Not reported Owner/operator extension: Not reported Legal status: Other Owner/Operator Type: Owner Owner/Op start date: Not reported Owner/Op end date: Not reported

Owner/operator name: SHERRIE WALTERS Owner/operator address: 1100 W. ARTESIA BLVD. COMPTON, CA 90220

Not reported

Owner/operator country: Not reported Owner/operator telephone: 310-884-4016 Owner/operator email: Not reported Owner/operator fax: Not reported Owner/operator extension: Not reported Other Legal status: Owner/Operator Type: Operator Owner/Op start date: Not reported Owner/Op end date:

Handler Activities Summary:

U.S. importer of hazardous waste: No Mixed waste (haz. and radioactive): No Recycler of hazardous waste: No Transporter of hazardous waste: Yes Treater, storer or disposer of HW: No Underground injection activity: No

EDR ID Number

MAP FINDINGS Map ID

Direction Distance

EDR ID Number Elevation Site Database(s) **EPA ID Number**

RALPHS GROCERY #55 (Continued)

1024783121

On-site burner exemption: No Furnace exemption: No Used oil fuel burner: No Used oil processor: No User oil refiner: No Used oil fuel marketer to burner: No Used oil Specification marketer: No Used oil transfer facility: No Used oil transporter: No

Violation Status: No violations found

D33 **RALPHS GROCERY #55** CERS HAZ WASTE \$113007711 **East 521 W FOOTHILL BLVD HAZNET** N/A < 1/8 LA CANADA, CA 91011 **CERS**

0.090 mi.

Site 6 of 15 in cluster D 477 ft.

CERS HAZ WASTE: Relative: Lower Site ID: 400278 CERS ID: 10160183 Actual:

RALPHS GROCERY #055 Name: 1204 ft.

Address: 521 W FOOTHILL BLVD City,State,Zip: LA CANADA, CA 91011 **CERS** Description: Hazardous Waste Generator

Evaluation:

Eval General Type: Compliance Evaluation Inspection

Eval Date: 06-27-2017

Violations Found: No

Eval Type: Routine done by local agency

Eval Notes: Not reported

Eval Division: Los Angeles County Fire Department

Eval Program: HW **CERS** Eval Source:

Eval General Type: Compliance Evaluation Inspection

Eval Date: 03-27-2014 Violations Found: No

Eval Type: Routine done by local agency

Eval Notes: Not reported

Eval Division: Los Angeles County Fire Department

HMRRP Eval Program: **Eval Source: CERS**

Eval General Type: Compliance Evaluation Inspection

Eval Date: 03-27-2014

Violations Found:

Eval Type: Routine done by local agency

Eval Notes: Not reported

Eval Division: Los Angeles County Fire Department

Eval Program: **CERS** Eval Source:

Eval General Type: Compliance Evaluation Inspection

06-27-2017 Eval Date:

Violations Found:

Eval Type: Routine done by local agency

Eval Notes: Mark Martinec

Direction Distance

Elevation Site Database(s) EPA ID Number

RALPHS GROCERY #55 (Continued)

S113007711

EDR ID Number

Eval Division: Los Angeles County Fire Department

Eval Program: HMRRP Eval Source: CERS

Affiliation:

Affiliation Type Desc: CUPA District

Entity Name: Los Angeles County Fire

Entity Title: Not reported

Affiliation Address: 5825 Rickenbacker Road

Affiliation City: Commerce
Affiliation State: CA

Affiliation Country: Not reported
Affiliation Zip: 90040-3027
Affiliation Phone: (323) 890-4045

Affiliation Type Desc:
Entity Name:
Entity Title:
Affiliation Address:
Affiliation City:
Environmental Contact
Matthew Eaton
Not reported
P.O. Box 54143
Los Angeles

Affiliation State: CA

Affiliation Country: Not reported
Affiliation Zip: 90054-0143
Affiliation Phone: Not reported

Affiliation Type Desc: Parent Corporation
Entity Name: Ralphs Grocery Company

Entity Title: Not reported
Affiliation Address: Not reported
Affiliation City: Not reported
Affiliation State: Not reported
Affiliation Country: Not reported
Affiliation Zip: Not reported
Affiliation Phone: Not reported

Affiliation Type Desc: Property Owner

Entity Name: Karl Frankel and Irving Chorub c/o I & E Management Company

Entity Title: Not reported

Affiliation Address: 317 S Robertson Blvd

Affiliation City: Beverly Hills

Affiliation State: CA

Affiliation Country: United States
Affiliation Zip: 90211

Affiliation Phone: (310) 652-3710

Affiliation Type Desc: Document Preparer
Entity Name: Ralphs Grocery Company

Entity Title: Not reported
Affiliation Address: Not reported
Affiliation City: Not reported
Affiliation State: Not reported
Affiliation Country: Not reported
Affiliation Zip: Not reported
Affiliation Phone: Not reported

Affiliation Type Desc: Facility Mailing Address

Entity Name: Mailing Address

Direction Distance Elevation

levation Site Database(s) EPA ID Number

RALPHS GROCERY #55 (Continued)

S113007711

EDR ID Number

Entity Title: Not reported
Affiliation Address: P.O. Box 54143
Affiliation City: Los Angeles

Affiliation State: CA

Affiliation Country: Not reported Affiliation Zip: 90054-0143 Affiliation Phone: Not reported

Affiliation Type Desc: Identification Signer Entity Name: Matthew Eaton

Entity Title: Manager Environmental Affairs

Affiliation Address:

Affiliation City:

Affiliation State:

Affiliation Country:

Affiliation Zip:

Affiliation Phone:

Not reported

Not reported

Not reported

Not reported

Not reported

Not reported

Affiliation Type Desc: Legal Owner

Entity Name: Ralphs Grocery Company

Entity Title:

Affiliation Address:

Affiliation City:

Affiliation State:

Affiliation Country:

Not reported

P.O. Box 54143

Los Angeles

CA

United States

Affiliation Country: United States
Affiliation Zip: 90054-0143
Affiliation Phone: (310) 884-9000

Affiliation Type Desc: Operator

Entity Name: Ralphs Grocery Company

Entity Title: Not reported
Affiliation Address: Not reported
Affiliation City: Not reported
Affiliation State: Not reported
Affiliation Country: Not reported
Affiliation Zip: Not reported
Affiliation Phone: (310) 884-9000

HAZNET:

Name: RALPHS GROCERY #55
Address: 521 W FOOTHILL BLVD
City,State,Zip: LA CANADA, CA 910113507

Year: 2017

GEPAID: CAD981580780
Contact: SHERRIE WALTERS

Telephone: 3108844016
Mailing Name: Not reported
Mailing Address: P.O. BOX 54143

Mailing City, St, Zip: LOS ANGELES, CA 900540000

Gen County: Los Angeles
TSD EPA ID: NVT330010000

TSD County: 99 Tons: 0.003

CA Waste Code: 281-Adhesives

Method: H039-Other Recovery Of Reclamation For Reuse Including Acid

Regeneration, Organics Recovery Ect

Direction Distance

Elevation Site Database(s) EPA ID Number

RALPHS GROCERY #55 (Continued)

S113007711

EDR ID Number

Facility County: Los Angeles

Name: RALPHS GROCERY #55
Address: 521 W FOOTHILL BLVD
City,State,Zip: LA CANADA, CA 910113507

Year: 2017

GEPAID: CAD981580780
Contact: SHERRIE WALTERS

Telephone: 3108844016
Mailing Name: Not reported
Mailing Address: P.O. BOX 54143

Mailing City, St, Zip: LOS ANGELES, CA 900540000

Gen County: Los Angeles
TSD EPA ID: NVT330010000

TSD County: 99 Tons: 0.003

CA Waste Code: 122-Alkaline solution without metals pH >= 12.5

Method: H132-Landfill Or Surface Impoundment That Will Be Closed As Landfill(

To Include On-Site Treatment And/Or Stabilization)

Facility County: Los Angeles

Name: RALPHS GROCERY #55
Address: 521 W FOOTHILL BLVD
City,State,Zip: LA CANADA, CA 910113507

Year: 2017

GEPAID: CAD981580780
Contact: SHERRIE WALTERS

Telephone: 3108844016
Mailing Name: Not reported
Mailing Address: P.O. BOX 54143

Mailing City, St, Zip: LOS ANGELES, CA 900540000

Gen County: Los Angeles
TSD EPA ID: NVT330010000

TSD County: 99 Tons: 0.0015

CA Waste Code: 331-Off-specification, aged or surplus organics

Method: H141-Storage, Bulking, And/Or Transfer Off Site--No Treatment/Reovery

(H010-H129) Or (H131-H135)

Facility County: Los Angeles

Name: RALPHS GROCERY #55
Address: 521 W FOOTHILL BLVD
City,State,Zip: LA CANADA, CA 910113507

Year: 2016

GEPAID: CAD981580780
Contact: SHERRIE WALTERS

Telephone: 3108844016
Mailing Name: Not reported
Mailing Address: P.O. BOX 54143

Mailing City, St, Zip: LOS ANGELES, CA 900540000

Gen County: Los Angeles TSD EPA ID: NVT330010000

TSD County: 99 Tons: 0.0025

CA Waste Code: 331-Off-specification, aged or surplus organics

Method: H132-Landfill Or Surface Impoundment That Will Be Closed As Landfill(

To Include On-Site Treatment And/Or Stabilization)

Direction Distance

Elevation Site Database(s) EPA ID Number

RALPHS GROCERY #55 (Continued)

S113007711

EDR ID Number

Facility County: Los Angeles

Name: RALPHS GROCERY #55
Address: 521 W FOOTHILL BLVD
City,State,Zip: LA CANADA, CA 910113507

Year: 2016

GEPAID: CAD981580780
Contact: SHERRIE WALTERS

Telephone: 3108844016
Mailing Name: Not reported
Mailing Address: P.O. BOX 54143

Mailing City, St, Zip: LOS ANGELES, CA 900540000

Gen County: Los Angeles
TSD EPA ID: NVT330010000

TSD County: 99 Tons: 0.0015

CA Waste Code: 122-Alkaline solution without metals pH >= 12.5

Method: H039-Other Recovery Of Reclamation For Reuse Including Acid

Regeneration, Organics Recovery Ect

Facility County: Los Angeles

<u>Click this hyperlink</u> while viewing on your computer to access 31 additional CA_HAZNET: record(s) in the EDR Site Report.

CERS:

Name: RALPHS GROCERY #055
Address: 521 W FOOTHILL BLVD
City,State,Zip: LA CANADA, CA 91011

 Site ID:
 400278

 CERS ID:
 10160183

CERS Description: Chemical Storage Facilities

Evaluation:

Eval General Type: Compliance Evaluation Inspection

Eval Date: 06-27-2017 Violations Found: No

Eval Type: Routine done by local agency

Eval Notes: Not reported

Eval Division: Los Angeles County Fire Department

Eval Program: HW
Eval Source: CERS

Eval General Type: Compliance Evaluation Inspection

Eval Date: 03-27-2014

Violations Found: No

Eval Type: Routine done by local agency

Eval Notes: Not reported

Eval Division: Los Angeles County Fire Department

Eval Program: HMRRP Eval Source: CERS

Eval General Type: Compliance Evaluation Inspection

Eval Date: 03-27-2014

Violations Found: No

Eval Type: Routine done by local agency

Eval Notes: Not reported

Eval Division: Los Angeles County Fire Department

Direction Distance

Elevation Site Database(s) EPA ID Number

RALPHS GROCERY #55 (Continued)

S113007711

EDR ID Number

Eval Program: HW
Eval Source: CERS

Eval General Type: Compliance Evaluation Inspection

Eval Date: 06-27-2017 Violations Found: No

Eval Type: Routine done by local agency

Eval Notes: Mark Martinec

Eval Division: Los Angeles County Fire Department

Eval Program: HMRRP Eval Source: CERS

Affiliation:

Affiliation Type Desc: CUPA District

Entity Name: Los Angeles County Fire

Entity Title: Not reported

Affiliation Address: 5825 Rickenbacker Road

Affiliation City: Commerce Affiliation State: CA

Affiliation Country: Not reported
Affiliation Zip: 90040-3027
Affiliation Phone: (323) 890-4045

Affiliation Type Desc:
Entity Name:
Entity Title:
Affiliation Address:
Affiliation City:
Environmental Contact
Matthew Eaton
Not reported
P.O. Box 54143
Los Angeles

Affiliation State: CA

Affiliation Country: Not reported Affiliation Zip: 90054-0143
Affiliation Phone: Not reported

Affiliation Type Desc: Parent Corporation
Entity Name: Ralphs Grocery Company

Entity Title: Not reported
Affiliation Address: Not reported
Affiliation City: Not reported
Affiliation State: Not reported
Affiliation Country: Not reported
Affiliation Zip: Not reported
Affiliation Phone: Not reported

Affiliation Type Desc: Property Owner

Entity Name: Karl Frankel and Irving Chorub c/o I & E Management Company

Entity Title: Not reported

Affiliation Address: 317 S Robertson Blvd

Affiliation City: Beverly Hills

Affiliation State: CA

Affiliation Country: United States
Affiliation Zip: 90211

Affiliation Phone: (310) 652-3710

Affiliation Type Desc: Document Preparer
Entity Name: Ralphs Grocery Company

Entity Title: Not reported Affiliation Address: Not reported

Direction Distance

Elevation Site Database(s) EPA ID Number

RALPHS GROCERY #55 (Continued)

S113007711

EDR ID Number

Affiliation City: Not reported
Affiliation State: Not reported
Affiliation Country: Not reported
Affiliation Zip: Not reported
Affiliation Phone: Not reported

Affiliation Type Desc: Facility Mailing Address
Entity Name: Mailing Address
Entity Title: Not reported
Affiliation Address: P.O. Box 54143
Affiliation City: Los Angeles

Affiliation State: CA

Affiliation Country: Not reported Affiliation Zip: 90054-0143 Affiliation Phone: Not reported

Affiliation Type Desc: Identification Signer Entity Name: Matthew Eaton

Entity Title: Manager Environmental Affairs

Affiliation Address: Not reported
Affiliation City: Not reported
Affiliation State: Not reported
Affiliation Country: Not reported
Affiliation Zip: Not reported
Affiliation Phone: Not reported

Affiliation Type Desc: Legal Owner

Entity Name: Ralphs Grocery Company

Entity Title: Not reported
Affiliation Address: P.O. Box 54143
Affiliation City: Los Angeles

Affiliation State: CA

Affiliation Country: United States
Affiliation Zip: 90054-0143
Affiliation Phone: (310) 884-9000

Affiliation Type Desc: Operator

Entity Name: Ralphs Grocery Company

Entity Title: Not reported
Affiliation Address: Not reported
Affiliation City: Not reported
Affiliation State: Not reported
Affiliation Country: Not reported
Affiliation Zip: Not reported
Affiliation Phone: (310) 884-9000

D34 LA CANADA POLY CLEAN CENTER EDR Hist Cleaner 1020022802
ESE 516 FOOTHILL BLVD N/A

ESE 516 FOOTHILL BLVD < 1/8 LA CANADA, CA 91011

0.093 mi.

491 ft. Site 7 of 15 in cluster D

Relative: EDR Hist Cleaner

Lower

Actual: Year: Name: Type:

1200 ft. 1969 LA CANADA POLY CLEAN CENTER Drycleaning Plants, Except Rugs

1970 LA CANADA POLY CLEAN CENTER Drycleaning Plants, Except Rugs

MAP FINDINGS Map ID

Direction Distance

EDR ID Number Elevation Site Database(s) **EPA ID Number**

LA CANADA POLY CLEAN CENTER (Continued)

1020022802

HIST CORTESE

CERS

1971 LA CANADA POLY CLEAN CENTER Drycleaning Plants, Except Rugs 1972 LA CANADA POLY CLEAN CENTER Drycleaning Plants, Except Rugs 1973 LA CANADA POLY CLEAN CENTER Drycleaning Plants, Except Rugs LA CANADA POLY CLEAN CENTER Drycleaning Plants, Except Rugs 1974 1975 LA CANADA POLY CLEAN CENTER Drycleaning Plants, Except Rugs

C35 **UNOCAL #6395 FORMER** LUST 1000166720

UNOCAL #6395 FORMER

700 FOOTHILL BLVD

NW 700 FOOTHILL BLVD **SWEEPS UST** N/A **HIST UST**

LA CANADA-FLINTRIDGE, CA 91011 < 1/8

0.102 mi.

Site 5 of 8 in cluster C 538 ft.

LUST: Relative: Higher Name: Address: Actual:

City,State,Zip: LA CANADA-FLINTRIDGE, CA 91011 1234 ft. Lead Agency: LOS ANGELES RWQCB (REGION 4)

> Case Type: LUST Cleanup Site

Geo Track: http://geotracker.waterboards.ca.gov/profile_report.asp?global_id=T0603703724

Global Id: T0603703724 Latitude: 34.201343 Longitude: -118.1937905

Completed - Case Closed Status:

Status Date: 07/30/1996 Case Worker: YR RB Case Number: I-11059

Local Agency: LOS ANGELES COUNTY

File Location: Not reported Not reported Local Case Number:

Potential Media Affect: Aquifer used for drinking water supply

Potential Contaminants of Concern: Gasoline Site History: Not reported

LUST:

T0603703724 Global Id:

Contact Type: Local Agency Caseworker

Contact Name: JOHN AWUJO

LOS ANGELES COUNTY Organization Name: Address: 900 S FREMONT AVE

City: **ALHAMBRA**

jawujo@dpw.lacounty.gov Email:

Phone Number: 6264583507

Global Id: T0603703724

Contact Type: Regional Board Caseworker

Contact Name: YUE RONG

LOS ANGELES RWQCB (REGION 4) Organization Name:

Address: 320 W. 4TH ST., SUITE 200

Los Angeles City:

Email: yrong@waterboards.ca.gov

Phone Number: Not reported

LUST:

Global Id: T0603703724 Action Type: Other Date: 05/17/1993 Action: Leak Discovery

MAP FINDINGS Map ID

Direction Distance

EDR ID Number Elevation Site Database(s) **EPA ID Number**

UNOCAL #6395 FORMER (Continued)

1000166720

Global Id: T0603703724 Action Type: Other 06/04/1993 Date: Action: Leak Reported

LUST:

Global Id: T0603703724

Open - Case Begin Date Status:

Status Date: 05/17/1993

Global Id: T0603703724

Status: Open - Site Assessment

06/01/1993 Status Date:

Global Id: T0603703724

Completed - Case Closed Status:

07/30/1996 Status Date:

LUST REG 4:

Region: 4 Regional Board: 04

County: Los Angeles I-11059 Facility Id: Status: Case Closed Substance: Gasoline Substance Quantity: Not reported Local Case No: Not reported Case Type: Groundwater

Abatement Method Used at the Site: Not reported

Global ID: T0603703724 W Global ID: Not reported Staff: UNK Local Agency: 19000

Cross Street: OAKWOOD AVE Enforcement Type: Not reported Date Leak Discovered: 5/17/1993

Date Leak First Reported: 6/4/1993

Date Leak Record Entered: 7/22/1993 Date Confirmation Began: 6/1/1993 Date Leak Stopped: Not reported

Date Case Last Changed on Database: 12/4/1996 Date the Case was Closed: 7/30/1996

How Leak Discovered: OM

How Leak Stopped: Not reported Cause of Leak: UNK Leak Source: UNK Operator: Not reported Water System: Not reported Well Name: Not reported

Approx. Dist To Production Well (ft): 1972.2194294448323563370232848

Source of Cleanup Funding: UNK Preliminary Site Assessment Workplan Submitted: Not reported Preliminary Site Assessment Began: Not reported Pollution Characterization Began: 6/1/1993 Remediation Plan Submitted: Not reported

Direction
Distance

Elevation Site Database(s) EPA ID Number

UNOCAL #6395 FORMER (Continued)

1000166720

EDR ID Number

Remedial Action Underway:

Post Remedial Action Monitoring Began:

Enforcement Action Date:

Historical Max MTBE Date:

Hist Max MTBE Conc in Groundwater:

Hist Max MTBE Conc in Soil:

Significant Interim Remedial Action Taken:

Not reported

Not reported

Not reported

Not reported

GW Qualifier: Not reported Soil Qualifier: Not reported Organization: Not reported Owner Contact: Not reported

Responsible Party: UNCOAL CORPORATION

RP Address: 376 S. VALENCIA AVE, RM F-107, BREA, CA 92621

Program: LUST
Lat/Long: 34.201343 / -1
Local Agency Staff: Not reported
Beneficial Use: Not reported
Priority: Not reported
Cleanup Fund Id: Not reported
Suspended: Not reported
Assigned Name: Not reported

Summary: DPW WILL ACCEPT SITE, FOR SOILS ONLY, INTO DPW UST VOLUNTARYCLEANUP

PROGRAM, BASED ON 10AUG95 CONSULTANT'S REQUEST 23AUG95 GRNDWTR MONITORING REPORT MAXIMUMS:: TPH(G) 12 PPM; BTEX 730/19/670/230 PPB

SWEEPS UST:

Name: UNOCAL CORP SS 6395
Address: 700 FOOTHILL BLVD
City: LA CANADA-FLINTR

Status: Active Comp Number: 11059 Number: 9

Board Of Equalization: 44-001057
Referral Date: 08-22-90
Action Date: 08-22-90
Created Date: 06-30-89
Owner Tank Id: Not reported

SWRCB Tank Id: 19-000-011059-000001

Tank Status:

Capacity: Not reported
Active Date: 06-30-89
Tank Use: UNKNOWN

STG: W

Content: Not reported

Number Of Tanks: 3

Name: UNOCAL CORP SS 6395
Address: 700 FOOTHILL BLVD
City: LA CANADA-FLINTR

Status: Active
Comp Number: 11059
Number: 9

 Board Of Equalization:
 44-001057

 Referral Date:
 08-22-90

 Action Date:
 08-22-90

 Created Date:
 06-30-89

 Owner Tank Id:
 Not reported

Direction Distance

Elevation Site Database(s) EPA ID Number

UNOCAL #6395 FORMER (Continued)

1000166720

EDR ID Number

SWRCB Tank ld: 19-000-011059-000002

Tank Status:

Capacity: Not reported
Active Date: 06-30-89
Tank Use: UNKNOWN
STG: W

Content: Not reported Number Of Tanks: Not reported

Name: UNOCAL CORP SS 6395
Address: 700 FOOTHILL BLVD
City: LA CANADA-FLINTR

Status: Active
Comp Number: 11059
Number: 9
Board Of Equalization: 44-001

 Board Of Equalization:
 44-001057

 Referral Date:
 08-22-90

 Action Date:
 08-22-90

 Created Date:
 06-30-89

 Owner Tank Id:
 Not reported

SWRCB Tank Id: 19-000-011059-000003

Tank Status: A

Capacity: Not reported
Active Date: 06-30-89
Tank Use: UNKNOWN
STG: W

Content: Not reported Number Of Tanks: Not reported

HIST UST:

Name: SERVICE STATION 6395
Address: 700 FOOTHILL BLVD
City,State,Zip: LA CANADA, CA 91011

File Number: 00029052

URL: http://geotracker.waterboards.ca.gov/ustpdfs/pdf/00029052.pdf

Region: STATE
Facility ID: 00000007828
Facility Type: Gas Station
Other Type: Not reported

Other Type: Not reported
Contact Name: MARC E JOMINI
Telephone: 8187905171

Owner Name: UNION OIL COMPANY OF CALIFORNI
Owner Address: 3701 WILSHIRE BOULEVARD-SUITE

Owner City, St, Zip: LOS ANGELES, CA 90010

Total Tanks: 0003

Tank Num: 001
Container Num: 6395-4
Year Installed: 1972
Tank Capacity: 00000280
Tank Used for: WASTE
Type of Fuel: WASTE OIL
Container Construction Thickness: Not reported

Leak Detection: Stock Inventor, Pressure Test

Tank Num: 002 Container Num: 6395-1

Direction Distance

Elevation Site Database(s) EPA ID Number

UNOCAL #6395 FORMER (Continued)

1000166720

EDR ID Number

Year Installed: 1983
Tank Capacity: 00011763
Tank Used for: PRODUCT
Type of Fuel: UNLEADED
Container Construction Thickness: Not reported

Leak Detection: Stock Inventor, Pressure Test

Tank Num: 003
Container Num: 6395-2
Year Installed: 1983
Tank Capacity: 00011763
Tank Used for: PRODUCT
Type of Fuel: PREMIUM
Container Construction Thickness: Not reported

Leak Detection: Stock Inventor, Pressure Test

Click here for Geo Tracker PDF:

HIST CORTESE:

edr_fname: UNOCAL #6395 FORMER

edr_fadd1: 700 FOOTHILL City,State,Zip: LA CANADA, CA 91011

Region: CORTESE
Facility County Code: 19
Reg By: LTNKA
Reg Id: I-11059

CERS:

Name: UNOCAL #6395 FORMER Address: 700 FOOTHILL BLVD

City, State, Zip: LA CANADA-FLINTRIDGE, CA 91011

 Site ID:
 212239

 CERS ID:
 T0603703724

CERS Description: Leaking Underground Storage Tank Cleanup Site

Affiliation:

Affiliation Type Desc: Local Agency Caseworker

Entity Name: JOHN AWUJO - LOS ANGELES COUNTY

Entity Title: Not reported
Affiliation Address: 900 S FREMONT AVE

Affiliation City: ALHAMBRA

Affiliation State: CA

Affiliation Country: Not reported Affiliation Zip: Not reported Affiliation Phone: 6264583507

Affiliation Type Desc: Regional Board Caseworker

Entity Name: YUE RONG - LOS ANGELES RWQCB (REGION 4)

Entity Title: Not reported

Affiliation Address: 320 W. 4TH ST., SUITE 200

Affiliation City: Los Angeles

Affiliation State: CA

Affiliation Country: Not reported
Affiliation Zip: Not reported
Affiliation Phone: Not reported

Direction Distance

EDR ID Number Elevation Site Database(s) **EPA ID Number**

C36 **KOTT'S BILL UNION SERVICE EDR Hist Auto** 1008994414 NW

700 FOOTHILL BLVD N/A

< 1/8 LA CANADA, CA 91011

0.102 mi.

538 ft. Site 6 of 8 in cluster C

Relative: Higher

EDR Hist Auto

Year: Name: Type: Actual: 1974 KOTT'S BILL UNIOJN SERVICE Not reported 1234 ft.

1975 KOTT'S BILL UNION SERVICE Not reported

1982 MARCS UNION SERVICE Gasoline Service Stations 1983 MARCS UNION SERVICE **Gasoline Service Stations** 1985 MARCS UNION SERVICE Gasoline Service Stations Gasoline Service Stations 1986 MARCS UNION SERVICE 1987 MARCS UNION SERVICE Gasoline Service Stations 1988 MARCS UNION SERVICE Gasoline Service Stations MARCS UNION SERVICE 1989 Gasoline Service Stations 1990 MARCS UNION SERVICE Gasoline Service Stations 1991 MARCS UNION SERVICE **Gasoline Service Stations** 1992 MARCS UNION SERVICE Gasoline Service Stations 1993 MARCS UNOCAL SERVICE **Gasoline Service Stations** 1994 MARCS UNOCAL SERVICE Gasoline Service Stations

C37 **UNION OIL 6395** HIST UST U001566511 NW 700 FOOTHILL BLVD N/A

< 1/8 LA CANADA, CA 91011

0.102 mi.

538 ft. Site 7 of 8 in cluster C

Relative: HIST UST: Higher

UNION OIL 6395 Name: Address: 700 FOOTHILL BLVD Actual: City, State, Zip: LA CANADA, CA 91011 1234 ft.

File Number: 000283B9

URL: http://geotracker.waterboards.ca.gov/ustpdfs/pdf/000283B9.pdf

Region: STATE Facility ID: 00000061022 Facility Type: Gas Station Other Type: Not reported Contact Name: MARC E. JOMINI

Telephone: 8187905171 Owner Name: UNION OIL COMPANY OF CALIFORNI Owner Address: 3701 WILSHIRE BOULEVARD-SUITE

Owner City, St, Zip: LOS ANGELES, CA 90010

Total Tanks: 0001

Tank Num: 001 6395-00 Container Num: Not reported Year Installed: 00000607 Tank Capacity: Tank Used for: WASTE Type of Fuel: 06

Container Construction Thickness: Not reported Leak Detection: None

Click here for Geo Tracker PDF:

Direction Distance

Elevation Site Database(s) EPA ID Number

D38 PALACE CLEANERS DRYCLEANERS S121698012
ESE 510 FOOTHILL 1/2 BLVD N/A

< 1/8 LA CANADA FLINTRIDGE, CA 0

0.103 mi.

543 ft. Site 8 of 15 in cluster D

Relative: DRYCLEAN SOUTH COAST:

 Lower
 Name:
 PALACE CLEANERS

 Actual:
 Address:
 510 FOOTHILL 1/2 BLVD

 1199 ft.
 City,State,Zip:
 LA CANADA FLINTRIDGE, CA 0

Facility ID: 46813
Application Number: 130009
Permit Number: M44707
Status: S

Representative Name: ANDRE GUILANIANS

Representative Telephone: 818 9522165
Permit Status: INACTIVE
BCAT Number: 000234

BCAT Description: DRY CLEANING EQUIP PERCHLOROETHYLENE

CCAT Number: 04

CCAT Description: VAPOR RECOVERY UNIT COMPRESS & CONDENSE

UTM East: 0 UTM North: 0

D39 PALACE CLEANERS ENVIROSTOR S111842237
ESE 510 FOOTHILL BLVD LOS ANGELES CO. HMS N/A

< 1/8 0.103 mi.

543 ft. Site 9 of 15 in cluster D

LA CANADA, CA 91011

Facility ID:

Relative: ENVIROSTOR:

LowerName:PALACE CLEANERSActual:Address:510 FOOTHILL BLVD1199 ft.City,State,Zip:LA CANADA, CA 91011

Status: Refer: EPA 03/13/2000 Status Date: Site Code: Not reported Site Type: Evaluation Evaluation Site Type Detailed: Acres: 0 NPL: NO Regulatory Agencies: **US EPA** Lead Agency: **US EPA** Program Manager: Not reported Supervisor: Douglas Bautista Division Branch: Cleanup Cypress

60001684

Assembly: 59 Senate: 25

Special Program: Not reported

Restricted Use: NO

Site Mgmt Req: NONE SPECIFIED Funding: EPA Grant Latitude: 34.19955 Longitude: -118.1896

APN: NONE SPECIFIED Past Use: NONE SPECIFIED

Potential COC: Tetrachloroethylene (PCE Trichloroethylene (TCE Confirmed COC: Tetrachloroethylene (PCE Trichloroethylene (TCE

Potential Description: NONE SPECIFIED

EDR ID Number

Direction Distance

EDR ID Number Elevation Site Database(s) **EPA ID Number**

PALACE CLEANERS (Continued)

S111842237

Alias Name: 60001684

Alias Type: **Envirostor ID Number**

Completed Info:

Completed Area Name: **PROJECT WIDE** Completed Sub Area Name: Not reported Completed Document Type: Site Screening Completed Date: 03/13/2000 Comments: Not reported

Future Area Name: Not reported Future Sub Area Name: Not reported Not reported Future Document Type: Future Due Date: Not reported Schedule Area Name: Not reported Not reported Schedule Sub Area Name: Schedule Document Type: Not reported Schedule Due Date: Not reported Schedule Revised Date: Not reported

LOS ANGELES CO. HMS:

Name: PALACE CLEANERS & LAUNDRY

Address: 510 1/2 FOOTHILL BLVD

City, State, Zip: LA CANADA FLINTRIDGE, CA 910113506

Region: LA Permit Category: I

Facility Id: 018269-063964

Facility Type: Facility Status: Permit Area: 3Z Permit Number: 000878721 Permit Status: Permit

D40 **CERS HAZ WASTE** S121699806 **PALACE CLEANERS ESE** 510 FOOTHILL 1/2 BLVD **DRYCLEANERS** N/A

< 1/8 LA CANADA FLINTRIDGE, CA 91011

0.103 mi.

543 ft. Site 10 of 15 in cluster D **CERS HAZ WASTE:** Relative:

Lower Site ID: 55075 CERS ID: 10291753 Actual:

Name: PALACE CLEANERS INC 1199 ft. 510 1/2 FOOTHILL BLVD Address:

City, State, Zip: LA CANADA FLINTRIDGE, CA 91011

CERS Description: Hazardous Waste Generator

Violations:

Site ID: 55075

PALACE CLEANERS INC Site Name:

Violation Date: 12-14-2017

HSC 6.5 Multiple - California Health and Safety Code, Chapter 6.5, Citation:

Section(s) Multiple

Violation Description: Hazardous Waste Generator Program - Administration/Documentation -

General

Violation Notes: Returned to compliance on 03/28/2018. OBSERVATION: Owner/Operator

failed to submit the hazardous waste notification electronically to

CERS. CORRECTIVE ACTION: Owner/Operator shall submit a notification of

Direction Distance Elevation

on Site Database(s) EPA ID Number

PALACE CLEANERS (Continued)

S121699806

EDR ID Number

hazardous waste generated by the facility in accordance with HSC 25158 electronically to CERS. HSC 25404(e)(4) No later than three years after the statewide information management system is established, each CUPA, PA, and regulated business shall report program data electronically. The secretary shall work with the CUPAs to develop a

electronically. The secretary shall work with the CUPAs to develop a phased in schedule for the electronic collection and submittal of information to be included in the statewide information management system, giving first priority to information relating to those

chemicals determined by the secretary to be of greatest concern. The secretary, in making this determination shall consult with the CUPAs, the California Emergency Management Agency, the State Fire Marshal,

and the boards, departments, and offices within the California

[Truncated]

Violation Division: Los Angeles County Fire Department

Violation Program: HW
Violation Source: CERS

Site ID: 55075

Site Name: PALACE CLEANERS INC

Violation Date: 12-14-2017

Citation: 22 CCR 12 66262.12 - California Code of Regulations, Title 22, Chapter

12, Section(s) 66262.12

Violation Description: Failure to obtain an Identification Number prior to treating, storing,

disposing of, transporting or offering for transportation any

hazardous waste.

Violation Notes: Returned to compliance on 03/28/2018. OBSERVATION: The generator has

not obtained an active EPA ID number to manage hazardous waste. A hazardous waste generator shall not treat, store, dispose of,

transport or offer for transportation, hazardous waste without an active EPA ID number. An application was provided at the time of inspection to submit for a new EPA ID # for the site. CORRECTIVE

ACTION: Submit documentation to the CUPA demonstrating that you have

obtained an EPA ID number.

Violation Division: Los Angeles County Fire Department

Violation Program: HW
Violation Source: CERS

Evaluation:

Eval General Type: Other/Unknown Eval Date: 03-28-2018

Violations Found: No

Eval Type: Other, not routine, done by local agency

Eval Notes: Not reported

Eval Division: Los Angeles County Fire Department

Eval Program: HW Eval Source: CERS

Eval General Type: Compliance Evaluation Inspection

Eval Date: 04-04-2014

Violations Found: No

Eval Type: Routine done by local agency

Eval Notes: Not reported

Eval Division: Los Angeles County Fire Department

Eval Program: HW
Eval Source: CERS

Eval General Type: Compliance Evaluation Inspection

Distance

Elevation Site Database(s) EPA ID Number

PALACE CLEANERS (Continued)

S121699806

EDR ID Number

Eval Date: 12-14-2017

Violations Found: Yes

Eval Type: Routine done by local agency

Eval Notes: David Pak, Manager

Eval Division: Los Angeles County Fire Department

Eval Program: HW Eval Source: CERS

Eval General Type: Compliance Evaluation Inspection

Eval Date: 04-04-2014

Violations Found: No

Eval Type: Routine done by local agency

Eval Notes: Not reported

Eval Division: Los Angeles County Fire Department

Eval Program: HMRRP Eval Source: CERS

Eval General Type: Compliance Evaluation Inspection

Eval Date: 05-31-2017

Violations Found: No

Eval Type: Routine done by local agency

Eval Notes: Not reported

Eval Division: Los Angeles County Fire Department

Eval Program: HW
Eval Source: CERS

Eval General Type: Compliance Evaluation Inspection

Eval Date: 05-31-2017

Violations Found: No

Eval Type: Routine done by local agency

Eval Notes: YoonDong Kim

Eval Division: Los Angeles County Fire Department

Eval Program: HMRRP Eval Source: CERS

Affiliation:

Affiliation Type Desc: CUPA District

Entity Name: Los Angeles County Fire

Entity Title: Not reported

Affiliation Address: 5825 Rickenbacker Road

Affiliation City: Commerce
Affiliation State: CA

Affiliation Country: Not reported
Affiliation Zip: 90040-3027
Affiliation Phone: (323) 890-4045

Affiliation Type Desc: Environmental Contact
Entity Name: Terra Corcoran
Entity Title: Not reported
Affiliation Address: 640 Whitetail Dr

Affiliation City: Hailey
Affiliation State: ID

Affiliation Country: Not reported Affiliation Zip: 8333-8593
Affiliation Phone: Not reported

Affiliation Type Desc: Identification Signer

Direction Distance Elevation

Site Database(s) EPA ID Number

PALACE CLEANERS (Continued)

S121699806

EDR ID Number

Entity Name: Terra Corcoran Entity Title: owner Affiliation Address: Not reported Affiliation City: Not reported Affiliation State: Not reported Affiliation Country: Not reported Affiliation Zip: Not reported Affiliation Phone: Not reported

Affiliation Type Desc:

Entity Name:

Entity Title:

Affiliation Address:

Legal Owner

Terra Corcoran

Not reported

640 Whitetail Dr

Affiliation City: Hailey
Affiliation State: ID

Affiliation Country: United States
Affiliation Zip: 83333-8593
Affiliation Phone: (310) 880-8105

Affiliation Type Desc: Operator **Entity Name:** Terra Corcoran Entity Title: Not reported Affiliation Address: Not reported Affiliation City: Not reported Not reported Affiliation State: Affiliation Country: Not reported Affiliation Zip: Not reported Affiliation Phone: (310) 880-8105

Affiliation Type Desc: Parent Corporation
Entity Name: PALACE CLEANERS

Entity Title: Not reported
Affiliation Address: Not reported
Affiliation City: Not reported
Affiliation State: Not reported
Affiliation Country: Not reported
Affiliation Zip: Not reported
Affiliation Phone: Not reported

Affiliation Type Desc: **Document Preparer** Entity Name: Terra Corcoran Entity Title: Not reported Affiliation Address: Not reported Affiliation City: Not reported Affiliation State: Not reported Affiliation Country: Not reported Affiliation Zip: Not reported Affiliation Phone: Not reported

Affiliation Type Desc: Facility Mailing Address
Entity Name: Mailing Address
Entity Title: Not reported
Affiliation Address: 510 1/2 Foothill Blvd

Affiliation City: La Canada Affiliation State: CA

Affiliation Country: Not reported
Affiliation Zip: 91011

Direction Distance

Elevation Site Database(s) EPA ID Number

PALACE CLEANERS (Continued)

S121699806

EDR ID Number

Affiliation Phone: Not reported

DRYCLEAN SOUTH COAST:

Name: PALACE CLEANERS
Address: 510 FOOTHILL 1/2 BLVD

City, State, Zip: LA CANADA FLINTRIDGE, CA 91011

 Facility ID:
 83028

 Application Number:
 242635

 Permit Number:
 D37691

 Status:
 A

Representative Name: YOON DONG KIM
Representative Telephone: 818 9522165

Permit Status: INACTIVE BCAT Number: 000234

BCAT Description: DRY CLEANING EQUIP PERCHLOROETHYLENE

CCAT Number: Not reported CCAT Description: Not reported UTM East: 390.38198853 UTM North: 3784.7270508

Name: PALACE CLEANERS
Address: 510 FOOTHILL 1/2 BLVD

City, State, Zip: LA CANADA FLINTRIDGE, CA 91011

Facility ID: 83028
Application Number: 334012
Permit Number: F11144

Status: A

Representative Name: YOON DONG KIM
Representative Telephone: 818 9522165
Permit Status: INACTIVE
BCAT Number: 000601

BCAT Description: DRY CLEANING, DRY-TO-DRY NON-VENT, PERC

CCAT Number: Not reported
CCAT Description: Not reported
UTM East: 390.38198853
UTM North: 3784.7270508

Name: PALACE CLEANERS
Address: 510 FOOTHILL 1/2 BLVD

City, State, Zip: LA CANADA FLINTRIDGE, CA 91011

Facility ID: 83028
Application Number: 465946
Permit Number: Not reported

Status: A

Representative Name: YOON DONG KIM
Representative Telephone: 818 9522165
Permit Status: Not reported
BCAT Number: 000603

BCAT Description: DRY CLEANING, DRY-TO-DRY NV, W/ SIC, PERC

CCAT Number: Not reported CCAT Description: Not reported UTM East: 390.38198853 UTM North: 3784.7270508

Name: PALACE CLEANERS
Address: 510 FOOTHILL 1/2 BLVD

MAP FINDINGS Map ID

Direction Distance

EDR ID Number Elevation Site Database(s) **EPA ID Number**

PALACE CLEANERS (Continued)

S121699806

City, State, Zip: LA CANADA FLINTRIDGE, CA 91011

Facility ID: 83028 Application Number: 473319 Permit Number: F99378 Status: Α

YOON DONG KIM Representative Name: Representative Telephone: 818 9522165 Permit Status: **INACTIVE BCAT Number:** 000603

BCAT Description: DRY CLEANING, DRY-TO-DRY NV, W/SIC, PERC

Not reported **CCAT Number:** Not reported **CCAT** Description: 390.38198853 **UTM East:** UTM North: 3784.7270508

PALACE CLEANERS Name: 510 FOOTHILL 1/2 BLVD Address:

LA CANADA FLINTRIDGE, CA 91011 City, State, Zip:

Facility ID: 83028 Application Number: 574149 Permit Number: G35343 Status: Α

Representative Name: YOON DONG KIM Representative Telephone: 818 9522165 ACTIVE Permit Status: **BCAT Number:** 000605

BCAT Description: Dry Cleaning--HC Glycol Ethers

CCAT Number: Not reported **CCAT Description:** Not reported 390.38198853 **UTM East:** UTM North: 3784.7270508

PALACE CLEANER, YONG/SUK/JUN ETAL D41

ESE 510 FOOTHILL 1/2 BLVD < 1/8

LA CANADA FLINTRIDGE, CA 91011

0.103 mi.

Site 11 of 15 in cluster D 543 ft.

DRYCLEAN SOUTH COAST: Relative: Lower Name:

Address: 510 FOOTHILL 1/2 BLVD Actual:

1199 ft. City, State, Zip: LA CANADA FLINTRIDGE, CA 91011

Facility ID: 63102 Application Number: 175774 Permit Number: D04190 Status: S

Representative Name: ANDRE GUILANIANS

Representative Telephone: 818 9522165 INACTIVE Permit Status: **BCAT Number:** 000234

BCAT Description: DRY CLEANING EQUIP PERCHLOROETHYLENE

CCAT Number:

CCAT Description: VAPOR RECOVERY UNIT COMPRESS & CONDENSE

PALACE CLEANER, YONG/SUK/JUN ETAL

UTM East: 0 UTM North: 0 DRYCLEANERS \$121699008

N/A

Direction Distance

Elevation Site Database(s) EPA ID Number

D42 PALACE CLEANERS & LAUNDRY DRYCLEANERS S106668729
ESE 510 1/2 FOOTHILL BLVD LOS ANGELES CO. HMS N/A

< 1/8 LA CANADA FLINTRIDGE, CA 91011

0.103 mi.

543 ft. Site 12 of 15 in cluster D

Relative: DRYCLEANERS:

LowerName:PALACE CLEANERSActual:Address:510 1/2 FOOTHILL BLVD

1199 ft. City, State, Zip: LA CANADA FLINTRIDGE, CA 91011

EPA Id: CAL000434349
NAICS Code: 812320

NAICS Description: Drycleaning and Laundry Services (except Coin-Operated)

SIC Code: 7211

SIC Description: Power Laundries, Family and Commercial

Create Date: 03/19/2018
Facility Active: Yes

Inactive Date: Not reported Facility Addr2: Not reported

Owner Name: TERRA CORCORAN
Owner Address: 640 WHITETAIL DR
Owner Address 2: Not reported

Owner Address 2: Not reported
Owner Telephone: 3108808105
Contact Name: TERRA CORCORAN

Contact Address: 640 WHITETAIL DR
Contact Address 2: Not reported
Contact Telephone: 3108808105

Contact Telephone: 3108808105
Mailing Name: Not reported

Mailing Address 1: 510 1/2 FOOTHILL BLVD

Mailing Address 2: Not reported Mailing City: LA CA ADA Mailing State: CA

Mailing State: CA
Mailing Zip: 910110000
Owner Fax: Not reported

Region Code: 3

LOS ANGELES CO. HMS:

Name: PALACE CLEANERS & LAUNDRY

Address: 510 1/2 FOOTHILL BLVD

City, State, Zip: LA CANADA FLINTRIDGE, CA 910113506

Region: LA Permit Category: I

Facility Id: 018269-025415

Facility Type: 01
Facility Status: Closed
Area: 3Z
Permit Number: 000219786
Permit Status: Closed

Name: PALACE CLEANERS & LAUNDRY

Address: 510 1/2 FOOTHILL BLVD

City,State,Zip: LA CANADA FLINTRIDGE, CA 910113506

Region: LA Permit Category: I

Facility Id: 018269-025415

Facility Type: 05
Facility Status: Closed
Area: 3Z
Permit Number: 000222405

- 011111C1144111501. 000222 100

Direction Distance

EDR ID Number Elevation Site **EPA ID Number** Database(s)

PALACE CLEANERS & LAUNDRY (Continued)

S106668729

Permit Status: Closed

PALACE CLEANERS & LAUNDRY Name:

510 1/2 FOOTHILL BLVD Address:

City, State, Zip: LA CANADA FLINTRIDGE, CA 910113506

Region: LA

Permit Category: Not reported Facility Id: 018269-042169 Facility Type: Not reported Facility Status: **OPEN** 3Z Area:

Permit Number: Not reported Permit Status: Not reported

Name: PALACE CLEANERS & LAUNDRY

Address: 510 1/2 FOOTHILL BLVD

LA CANADA FLINTRIDGE, CA 910113506 City, State, Zip:

LA Region:

Permit Category: Not reported Facility Id: 018269-063584 Facility Type: Not reported Facility Status: **OPEN** Area:

Permit Number: Not reported Permit Status: Not reported

D43 **PALACE CLEANERS EDR Hist Cleaner** 1018747187 N/A

ESE 510 FOOTHILL BLVD < 1/8 LA CANADA, CA 91011

0.103 mi.

Site 13 of 15 in cluster D 543 ft.

Relative: **EDR Hist Cleaner**

Lower

Year: Name: Type: Actual: PALACE CLEANERS 1985 Drycleaning Plants, Except Rugs 1199 ft. 1986 PALACE CLEANERS Drycleaning Plants, Except Rugs Drycleaning Plants, Except Rugs 1987 PALACE CLEANERS 1988 Drycleaning Plants, Except Rugs PALACE CLEANERS Drycleaning Plants, Except Rugs 1989 PALACE CLEANERS

1990 PALACE CLEANERS Drycleaning Plants, Except Rugs 1991 PALACE CLEANERS Drycleaning Plants, Except Rugs Drycleaning Plants, Except Rugs 1992 PALACE CLEANERS Drycleaning Plants, Except Rugs 1993 PALACE CLEANERS Drycleaning Plants, Except Rugs 1994 PALACE CLEANERS Drycleaning Plants, Except Rugs 1995 PALACE CLEANERS 1996 Drycleaning Plants, Except Rugs PALACE CLEANERS Drycleaning Plants, Except Rugs 1997 PALACE CLEANERS 1998 PALACE CLEANERS Drycleaning Plants, Except Rugs Drycleaning Plants, Except Rugs 1999 PALACE CLEANERS 2000 PALACE CLEANERS Drycleaning Plants, Except Rugs

Drycleaning Plants, Except Rugs 2001 PALACE CLEANERS PALACE CLEANERS 2002 Drycleaning Plants, Except Rugs Drycleaning Plants, Except Rugs 2003 PALACE CLEANERS 2004 PALACE CLEANERS Drycleaning Plants, Except Rugs Drycleaning Plants, Except Rugs 2005 PALACE CLEANERS

2006 PALACE CLEANERS Drycleaning Plants, Except Rugs 2009 PALACE CLEANERS Drycleaning Plants, Except Rugs

Direction Distance

EDR ID Number Elevation Site Database(s) **EPA ID Number**

PALACE CLEANERS (Continued)

2010 PALACE CLEANERS Drycleaning Plants, Except Rugs 2011 Drycleaning Plants, Except Rugs PALACE CLEANERS 2012 Drycleaning Plants, Except Rugs PALACE CLEANERS PALACE CLEANERS Drycleaning Plants, Except Rugs 2013 2014 PALACE CLEANERS Drycleaning Plants, Except Rugs

D44 PALACE CLEANERS RCRA NonGen / NLR 1024865771 **ESE** 510 1/2 FOOTHILL BLVD CAL000434349

LA CANADA FLINTRIDGE, CA 91011 < 1/8

0.103 mi.

543 ft. Site 14 of 15 in cluster D Relative: RCRA NonGen / NLR:

Lower Date form received by agency: 03/19/2018

Facility name: PALACE CLEANERS Actual: Facility address: 510 1/2 FOOTHILL BLVD 1199 ft.

LA CANADA FLINTRIDGE, CA 91011

EPA ID: CAL000434349 Mailing address: 640 WHITETAIL DR

HAILEY, ID 83333

TERRA CORCORAN Contact: Contact address: 640 WHITETAIL DR HAILEY, ID 83333

Not reported

Contact country: Contact telephone: 310-880-8105

PARKTERRA@GMAIL.COM Contact email:

EPA Region: 09

Classification: Non-Generator

Description: Handler: Non-Generators do not presently generate hazardous waste

Owner/Operator Summary:

Owner/operator name: TERRA CORCORAN 640 WHITETAIL DR Owner/operator address:

HAILEY, ID 83333

Owner/operator country: Not reported Owner/operator telephone: 310-880-8105 Owner/operator email: Not reported Owner/operator fax: Not reported Owner/operator extension: Not reported Legal status: Other Owner/Operator Type: Operator

Owner/Op start date: Not reported Owner/Op end date: Not reported

Owner/operator name: TERRA CORCORAN Owner/operator address: 640 WHITETAIL DR HAILEY, ID 83333

Not reported Owner/operator country: Owner/operator telephone: 310-880-8105 Owner/operator email: Not reported Owner/operator fax: Not reported Owner/operator extension: Not reported Legal status: Other Owner/Operator Type: Owner Owner/Op start date: Not reported Owner/Op end date: Not reported

1018747187

Direction Distance

Distance Elevation Site EDR ID Number

Database(s) EPA ID Number

PALACE CLEANERS (Continued)

1024865771

Handler Activities Summary:

U.S. importer of hazardous waste: No Mixed waste (haz. and radioactive): No Recycler of hazardous waste: No Transporter of hazardous waste: Yes Treater, storer or disposer of HW: No Underground injection activity: No On-site burner exemption: No Furnace exemption: No Used oil fuel burner: No Used oil processor: No User oil refiner: Nο Used oil fuel marketer to burner: No Used oil Specification marketer: No Used oil transfer facility: No Used oil transporter: No

Violation Status: No violations found

violation status.

D45 PALACE CLEANERS SEMS-ARCHIVE 1003109089
ESE 510 1/2 FOOTHILL BOULEVARD DRYCLEANERS CAN000905742

< 1/8 LA CANADA, CA 91011

0.103 mi.

543 ft. Site 15 of 15 in cluster D

Relative: SEMS Archive:

 Lower
 Site ID:
 0905742

 Actual:
 EPA ID:
 CAN000905742

 1199 ft.
 Cong District:
 Not reported

 FIPS Code:
 06037

FF: N
NPL: Not on the NPL

Non NPL Status: NFRAP-Site does not qualify for the NPL based on existing information

SEMS Archive Detail:

 Region:
 09

 Site ID:
 0905742

 EPA ID:
 CAN000905742

 Site Name:
 PALACE CLEANERS

 NPL:
 N

 FF:
 N

 OU:
 00

 Action Code:
 VS

 Action Name:
 ARCH SITE

SEQ:

Start Date:

Finish Date:

Qual:

Current Action Lead:

Not reported

Not reported

EPA Perf In-Hse

 Region:
 09

 Site ID:
 0905742

 EPA ID:
 CAN000905742

 Site Name:
 PALACE CLEANERS

 NPL:
 N

 FF:
 N

 OU:
 00

 Action Code:
 DS

 Action Name:
 DISCVRY

Direction Distance

Elevation Site Database(s) EPA ID Number

PALACE CLEANERS (Continued)

1003109089

EDR ID Number

SEQ:

 Start Date:
 2000-11-22 05:00:00

 Finish Date:
 2000-11-22 05:00:00

 Qual:
 Not reported

 Current Action Lead:
 EPA Perf

 Region:
 09

 Site ID:
 0905742

 EPA ID:
 CAN000905742

 Site Name:
 PALACE CLEANERS

 NPL:
 N

 FF:
 N

 OU:
 00

 Action Code:
 PA

 Action Name:
 PA

 SEQ:
 1

Start Date: 2002-10-01 04:00:00 Finish Date: 2006-11-07 05:00:00

Qual:

Current Action Lead: EPA Perf

DRYCLEANERS:

Name: PALACE CLEANERS
Address: 510 1/2 FOOTHILL BLVD
City,State,Zip: LA CANADA, CA 910110000

EPA ld: CAL000015633

NAICS Code: 81232

NAICS Description: Drycleaning and Laundry Services (except Coin-Operated)

SIC Code: 7211

SIC Description: Power Laundries, Family and Commercial

Create Date: 11/14/1989
Facility Active: No

Inactive Date: 06/30/2017
Facility Addr2: Not reported
Owner Name: KIM YOON DONG
Owner Address: 510 1/2 FOOTHILL BLVD

Owner Address 2: Not reported
Owner Telephone: 8189522165
Contact Name: KIM YOON DONG
Contact Address: 510 1/2 FOOTHILL BLVD

Contact Address 2: Not reported Contact Telephone: 8189522165 Mailing Name: Not reported

Mailing Address 1: 510 1/2 FOOTHILL BLVD

Mailing Address 2: Not reported

Mailing City: LA CANADA FLINTRIDGE

 Mailing State:
 CA

 Mailing Zip:
 910113506

 Owner Fax:
 000000000

Region Code: 3

EMI:

Name: PALACE CLEANERS, ANDRIAS GUILA

Address: 510 1/2 FOOTHILL BL
City,State,Zip: LA CANADA, CA 910110000

Direction Distance

Distance Elevation Site EDR ID Number Database(s) EPA ID Number

PALACE CLEANERS (Continued)

1003109089

 Year:
 1987

 County Code:
 19

 Air Basin:
 SC

 Facility ID:
 46813

 Air District Name:
 SC

 SIC Code:
 7216

Air District Name: SOUTH COAST AQMD

Community Health Air Pollution Info System: Not reported Consolidated Emission Reporting Rule: Not reported

Total Organic Hydrocarbon Gases Tons/Yr: 2
Reactive Organic Gases Tons/Yr: 0
Carbon Monoxide Emissions Tons/Yr: 0
NOX - Oxides of Nitrogen Tons/Yr: 0
SOX - Oxides of Sulphur Tons/Yr: 0
Particulate Matter Tons/Yr: 0
Part. Matter 10 Micrometers and Smllr Tons/Yr:0

C46 JONES HARRY CHEVRON SERVICE EDR Hist Auto 1008994329

N/A

1024872308

CAL000440955

RCRA NonGen / NLR

NW 704 FOOTHILL BLVD < 1/8 LA CANADA, CA 91011

0.106 mi.

561 ft. Site 8 of 8 in cluster C

Relative: EDR Hist Auto

Higher

Actual: Year: Name: Type: 1235 ft. 1963 JONES HARRY CHEVRON SERVICE Not reported

47 FLINTRIDGE DENTAL STUDIO

North 4542 RINETTI LN < 1/8 LA CANADA FLINTRIDGE, CA 91011

0.117 mi. 616 ft.

Relative: RCRA NonGen / NLR:

Higher Date form received by agency: 11/20/2018

Actual: Facility name: FLINTRIDGE DENTAL STUDIO

1246 ft. Facility address: 4542 RINETTI LN

LA CANADA FLINTRIDGE, CA 91011

EPA ID: CAL000440955

Contact: HENRIK DERHARTONIAN

Contact address: 4542 RINETTI LN

LA CANADA FLINTRIDGE, CA 91011

Contact country: Not reported Contact telephone: 818-495-3144

Contact email: HENRIK@FLINTRIDGEDENTALSTUDIO.COM

EPA Region: 09

Classification: Non-Generator

Description: Handler: Non-Generators do not presently generate hazardous waste

Owner/Operator Summary:

Owner/operator name: HENRIK DERHARTONIAN

Owner/operator address: 4542 RINETTI LN

LA CANADA FLINTRIDGE, CA 91011

Owner/operator country: Not reported Owner/operator telephone: 818-495-3144

Direction Distance

Elevation Site Database(s) EPA ID Number

FLINTRIDGE DENTAL STUDIO (Continued)

1024872308

EDR ID Number

Owner/operator email: Not reported
Owner/operator fax: Not reported
Owner/operator extension: Not reported
Legal status: Other
Owner/Operator Type: Operator
Owner/Op start date: Not reported
Owner/Op end date: Not reported

Owner/operator name: DERHARTONIAN DENTAL CORP

Owner/operator address: 4542 RINETTI LN

LA CANADA FLINTRIDGE, CA 91011

Owner/operator country: Not reported 818-495-3144 Owner/operator telephone: Owner/operator email: Not reported Owner/operator fax: Not reported Owner/operator extension: Not reported Other Legal status: Owner/Operator Type: Owner Owner/Op start date: Not reported Owner/Op end date: Not reported

Handler Activities Summary:

U.S. importer of hazardous waste: No Mixed waste (haz. and radioactive): No Recycler of hazardous waste: No Transporter of hazardous waste: Yes Treater, storer or disposer of HW: No Underground injection activity: No On-site burner exemption: No Furnace exemption: No Used oil fuel burner: Nο Used oil processor: No User oil refiner: No Used oil fuel marketer to burner: No Used oil Specification marketer: No Used oil transfer facility: No Used oil transporter: No

Violation Status: No violations found

E48 TJ MAXX 0790 NNW 663 FOOTHILL BLVD

LA CANADA, CA 91011

< 1/8 0.120 mi.

633 ft. Site 1 of 2 in cluster E

Relative: RCRA NonGen / NLR:

Higher Date form received by agency: 02/28/2013

Actual: Facility name: TJ MAXX 0790

1248 ft. Facility address: 663 FOOTHILL BLVD
LA CANADA, CA 91011

EPA ID: CAL000382925

EPA ID: CAL000382925
Mailing address: 770 COCHITUATE RD

300.1AN

FRAMINGHAM, MA 01701

Contact: PAUL KANGAS

Contact address: 770 COCHITUATE RD 300.1AN

FRAMINGHAM, MA 01701

1024837453

CAL000382925

RCRA NonGen / NLR

Direction Distance

EDR ID Number Elevation Site Database(s) **EPA ID Number**

TJ MAXX 0790 (Continued)

1024837453

Contact country: Not reported 774-308-3651 Contact telephone:

PAUL_KANGAS@TJX.COM Contact email:

EPA Region:

Classification: Non-Generator

Description: Handler: Non-Generators do not presently generate hazardous waste

Owner/Operator Summary:

Owner/operator name: TJ MAXX OF CA LLC Owner/operator address: 770 COCHITUATE RD FRAMINGHAM, MA 01701

Owner/operator country: Not reported 774-308-3651 Owner/operator telephone: Owner/operator email: Not reported Owner/operator fax: Not reported Not reported Owner/operator extension: Legal status: Other Owner/Operator Type: Owner Owner/Op start date: Not reported Owner/Op end date: Not reported

Owner/operator name: PAUL KANGAS

Owner/operator address: 770 COCHITUATE RD 300.1AN

FRAMINGHAM, MA 01701

Owner/operator country: Not reported Owner/operator telephone: 774-308-3651 Owner/operator email: Not reported Owner/operator fax: Not reported Owner/operator extension: Not reported Legal status: Other Owner/Operator Type: Operator Owner/Op start date: Not reported Owner/Op end date: Not reported

Handler Activities Summary:

U.S. importer of hazardous waste: No Mixed waste (haz. and radioactive): No Recycler of hazardous waste: No Transporter of hazardous waste: Yes Treater, storer or disposer of HW: Nο Underground injection activity: No On-site burner exemption: No Furnace exemption: No Used oil fuel burner: No Used oil processor: No User oil refiner: No Used oil fuel marketer to burner: No Used oil Specification marketer: No Used oil transfer facility: No Used oil transporter: No

Violation Status: No violations found

Direction Distance

Elevation Site Database(s) EPA ID Number

E49 TJ MAXX 0790 CERS HAZ WASTE S117311123
NNW 663 FOOTHILL BLVD HAZNET N/A

< 1/8 LA CANADA FLINTRIDGE, CA 91011

0.120 mi.

633 ft. Site 2 of 2 in cluster E

Relative: CERS HAZ WASTE:

 Higher
 Site ID:
 76733

 Actual:
 CERS ID:
 10499767

 1248 ft.
 Name:
 TJ MAXX 0790

 Address:
 663 FOOTHILL BLVD

City, State, Zip: LA CANADA FLINTRIDGE, CA 91011

CERS Description: Hazardous Waste Generator

Evaluation:

Eval General Type: Compliance Evaluation Inspection

Eval Date: 06-23-2015

Violations Found: No

Eval Type: Routine done by local agency

Eval Notes: Ana Prieto

Eval Division: Los Angeles County Fire Department

Eval Program: HW
Eval Source: CERS

Eval General Type: Compliance Evaluation Inspection

Eval Date: 11-03-2018

Violations Found: No

Eval Type: Routine done by local agency
Eval Notes: Cornelia Failner, Manager

Eval Division: Los Angeles County Fire Department

Eval Program: HW
Eval Source: CERS

Coordinates:

Site ID: 76733
Facility Name: TJ Maxx 0790
Env Int Type Code: HWG
Program ID: 10499767
Coord Name: Not reported

Ref Point Type Desc: Center of a facility or station.

Latitude: 34.201190 Longitude: -118.192840

Affiliation:

Affiliation Type Desc: **Document Preparer** Entity Name: Susan Allen Entity Title: Not reported Affiliation Address: Not reported Affiliation City: Not reported Affiliation State: Not reported Affiliation Country: Not reported Affiliation Zip: Not reported Affiliation Phone: Not reported

Affiliation Type Desc: Parent Corporation
Entity Name: The TJX Companies, Inc.

Entity Title: Not reported Affiliation Address: Not reported Affiliation City: Not reported

Direction Distance

EDR ID Number Elevation Site Database(s) **EPA ID Number**

TJ MAXX 0790 (Continued)

S117311123

Affiliation State: Not reported Not reported Affiliation Country: Affiliation Zip: Not reported Affiliation Phone: Not reported

Affiliation Type Desc: **Environmental Contact**

Entity Name: Paul Kangas Entity Title: Not reported

Affiliation Address: 770 Cochituate Road

Affiliation City: Framingham

Affiliation State: MA

Affiliation Country: Not reported Affiliation Zip: 01701 Affiliation Phone: Not reported

Affiliation Type Desc: Legal Owner **Entity Name:** TJ Maxx of CA, LLC

Entity Title: Not reported

Affiliation Address: 770 Cochituate Road

Affiliation City: Framingham

Affiliation State: MA

United States Affiliation Country: Affiliation Zip: 01701

Affiliation Phone: (774) 308-3651

Affiliation Type Desc: **Property Owner**

Entity Name: THE VONS COMPANIES, INC., PROPERTY DEVELOPMENTCENTERS LLC

Entity Title:

Affiliation Address: C/O SAFEWAY, 5918 STONERIDGE MALL RD ATTN: VP, PDC FACILITY #88-2143

Affiliation City: **PLEASANTON**

Affiliation State: CA

Affiliation Country: **United States** Affiliation Zip: 94588

Affiliation Phone: (626) 821-7044

Affiliation Type Desc: **CUPA** District

Entity Name: Los Angeles County Fire

Entity Title: Not reported

Affiliation Address: 5825 Rickenbacker Road

Affiliation City: Commerce Affiliation State: CA

Affiliation Country: Not reported Affiliation Zip: 90040-3027 Affiliation Phone: (323) 890-4045

Facility Mailing Address Affiliation Type Desc: Entity Name: Mailing Address

Entity Title: Not reported Affiliation Address: 770 Cochituate Road

Affiliation City: Framingham

Affiliation State: MA Affiliation Country:

Not reported Affiliation Zip: 01701 Affiliation Phone: Not reported

Affiliation Type Desc: Identification Signer Entity Name: Paul Kangas

Direction Distance

Elevation Site Database(s) EPA ID Number

TJ MAXX 0790 (Continued)

Entity Title: SVP, Chief Compliance Officer

Affiliation Address: Not reported
Affiliation City: Not reported
Affiliation State: Not reported
Affiliation Country: Not reported
Affiliation Zip: Not reported
Affiliation Phone: Not reported

Affiliation Type Desc: Operator Entity Name: TJ Maxx Entity Title: Not reported Affiliation Address: Not reported Affiliation City: Not reported Affiliation State: Not reported Affiliation Country: Not reported Affiliation Zip: Not reported Affiliation Phone: (774) 308-3651

HAZNET:

Name: TJ MAXX 0790 Address: 663 FOOTHILL BLVD City,State,Zip: LA CANADA, CA 91011

Year: 2017

GEPAID: CAL000382925
Contact: PAUL KANGAS
Telephone: 7743083651
Mailing Name: Not reported

Mailing Address: 770 COCHITUATE RD
Mailing City, St, Zip: FRAMINGHAM, MA 01701

Gen County: Los Angeles
TSD EPA ID: CAD008364432
TSD County: Los Angeles

Tons: 0.001

CA Waste Code: 122-Alkaline solution without metals pH >= 12.5

Method: H141-Storage, Bulking, And/Or Transfer Off Site--No Treatment/Reovery

(H010-H129) Or (H131-H135)

Facility County: Los Angeles

Name: TJ MAXX 0790 Address: 663 FOOTHILL BLVD City,State,Zip: LA CANADA, CA 91011

Year: 2017

GEPAID: CAL000382925
Contact: PAUL KANGAS
Telephone: 7743083651
Mailing Name: Not reported

Mailing Address: 770 COCHITUATE RD
Mailing City,St,Zip: FRAMINGHAM, MA 01701

Gen County: Los Angeles
TSD EPA ID: CAD008364432
TSD County: Los Angeles
Tons: 0.0615

CA Waste Code: 331-Off-specification, aged or surplus organics

Method: H141-Storage, Bulking, And/Or Transfer Off Site--No Treatment/Reovery

(H010-H129) Or (H131-H135)

Facility County: Los Angeles

EDR ID Number

S117311123

Direction Distance

EDR ID Number Elevation Site Database(s) **EPA ID Number**

TJ MAXX 0790 (Continued)

S117311123

TJ MAXX 0790 Name: 663 FOOTHILL BLVD Address: City,State,Zip: LA CANADA, CA 91011

Year: 2016

GEPAID: CAL000382925 Contact: PAUL KANGAS Telephone: 7743083651 Mailing Name: Not reported

Mailing Address: 770 COCHITUATE RD Mailing City, St, Zip: FRAMINGHAM, MA 01701

Gen County: Los Angeles CAD008364432 TSD EPA ID: TSD County: Los Angeles 0.0435 Tons:

CA Waste Code:

Method: H141-Storage, Bulking, And/Or Transfer Off Site--No Treatment/Reovery

(H010-H129) Or (H131-H135)

Facility County: Los Angeles

TJ MAXX 0790 Name: 663 FOOTHILL BLVD Address: City,State,Zip: LA CANADA, CA 91011

Year: 2016

GEPAID: CAL000382925 Contact: PAUL KANGAS 7743083651 Telephone: Mailing Name: Not reported

Mailing Address: 770 COCHITUATE RD Mailing City, St, Zip: FRAMINGHAM, MA 01701

Gen County: Los Angeles TSD EPA ID: CAD008364432 TSD County: Los Angeles 0.035 Tons:

CA Waste Code: 331-Off-specification, aged or surplus organics

Method: H141-Storage, Bulking, And/Or Transfer Off Site--No Treatment/Reovery

(H010-H129) Or (H131-H135)

Los Angeles Facility County:

TJ MAXX 0790 Name: Address: 663 FOOTHILL BLVD City,State,Zip: LA CANADA, CA 91011

Year: 2015

GEPAID: CAL000382925 Contact: PAUL KANGAS Telephone: 7743083651 Mailing Name: Not reported

Mailing Address: 770 COCHITUATE RD Mailing City, St, Zip: FRAMINGHAM, MA 01701

Gen County: Los Angeles TSD EPA ID: CAD008364432 TSD County: Los Angeles Tons:

CA Waste Code: 181-Other inorganic solid waste

H141-Storage, Bulking, And/Or Transfer Off Site--No Treatment/Reovery Method:

(H010-H129) Or (H131-H135)

Facility County: Los Angeles

Direction Distance

Elevation Site Database(s) **EPA ID Number**

TJ MAXX 0790 (Continued) S117311123

> Click this hyperlink while viewing on your computer to access 8 additional CA_HAZNET: record(s) in the EDR Site Report.

F50 **FOOTHILL VW** 1000409510 RCRA-SQG East **475 FOOTHILL CERS HAZ WASTE** CAD981688914

1/8-1/4 LA CANADA, CA 91011

SWEEPS UST 0.168 mi. **HIST UST** 888 ft. Site 1 of 13 in cluster F **CA FID UST**

FINDS Relative: **ECHO** Lower **HAZNET**

Actual: LOS ANGELES CO. HMS 1202 ft. **CERS**

RCRA-SQG:

Date form received by agency: 10/30/1986 FOOTHILL VW Facility name: Facility address: 475 FOOTHILL

LA CANADA, CA 91011

CAD981688914 EPA ID: Mailing address: **FOOTHILL**

LA CANADA, CA 91011

Contact: ENVIRONMENTAL MANAGER

475 FOOTHILL Contact address:

LA CANADA, CA 91011

Contact country: US

Contact telephone: 818-790-3210 Contact email: Not reported

EPA Region: 09

Classification: Small Small Quantity Generator

Description: Handler: generates more than 100 and less than 1000 kg of hazardous

waste during any calendar month and accumulates less than 6000 kg of hazardous waste at any time; or generates 100 kg or less of hazardous waste during any calendar month, and accumulates more than 1000 kg of

hazardous waste at any time

Owner/Operator Summary:

Owner/operator name: JEFF DEWEY Owner/operator address: **NOT REQUIRED**

NOT REQUIRED, ME 99999

Owner/operator country: Not reported Owner/operator telephone: 415-555-1212 Owner/operator email: Not reported Owner/operator fax: Not reported Owner/operator extension: Not reported Legal status: Private Owner/Operator Type: Owner Owner/Op start date: Not reported Owner/Op end date: Not reported

NOT REQUIRED Owner/operator name: Owner/operator address: **NOT REQUIRED**

NOT REQUIRED, ME 99999

Owner/operator country: Not reported Owner/operator telephone: 415-555-1212 Owner/operator email: Not reported Owner/operator fax: Not reported

Direction Distance

EDR ID Number Elevation Site Database(s) **EPA ID Number**

FOOTHILL VW (Continued) 1000409510

Not reported Owner/operator extension: Legal status: Private Owner/Operator Type: Operator Owner/Op start date: Not reported Owner/Op end date: Not reported

Handler Activities Summary:

U.S. importer of hazardous waste: No Mixed waste (haz. and radioactive): No Recycler of hazardous waste: No Transporter of hazardous waste: No Treater, storer or disposer of HW: Nο Underground injection activity: No On-site burner exemption: No Furnace exemption: No Used oil fuel burner: No Used oil processor: No User oil refiner: No Used oil fuel marketer to burner: No Used oil Specification marketer: No Used oil transfer facility: No Used oil transporter: No

Violation Status: No violations found

CERS HAZ WASTE:

Site ID: 163127 CERS ID: 10298536

Name: TRADER JOE'S #42 475 FOOTHILL BLVD Address:

City,State,Zip: LA CANADA FLINTRIDGE, CA 91011

CERS Description: Hazardous Waste Generator

Violations:

Site ID: 163127

Site Name: TRADER JOE'S #42

Violation Date: 06-27-2016

Citation: HSC 6.95 25508.2 - California Health and Safety Code, Chapter 6.95,

Section(s) 25508.2

Violation Description: Failure to annually review and electronically certify that the

business plan is complete and accurate on or before the annual due

Violation Notes: Returned to compliance on 05/09/2017. OBSERVATION: The facility has

not annually reviewed and certified that the business plan is

complete, accurate, and up-to-date. A review of CERS revealed that the last HMBP submittal was on 9/19/14. CORRECTIVE ACTION: Review, revise,

and certify the business plan electronically in the California

Environmental Reporting System (CERS).

Violation Division: Los Angeles County Fire Department

HMRRP Violation Program: Violation Source: **CERS**

Site ID: 163127

Site Name: TRADER JOE'S #42

Violation Date: 05-04-2017

Citation: HSC 6.95 25508.2 - California Health and Safety Code, Chapter 6.95,

Section(s) 25508.2

Violation Description: Failure to annually review and electronically certify that the

Distance EDR ID Number
Elevation Site EDR ID Number
Database(s) EPA ID Number

FOOTHILL VW (Continued) 1000409510

business plan is complete and accurate on or before the annual due

date.

Violation Notes: Returned to compliance on 05/09/2017. The facility failed to annually

review the HMBP.

Violation Division: Los Angeles County Fire Department

Violation Program: HMRRP Violation Source: CERS

Evaluation:

Eval General Type: Other/Unknown Eval Date: 05-09-2017

Violations Found: No

Eval Type: Other, not routine, done by local agency

Eval Notes: Not reported

Eval Division: Los Angeles County Fire Department

Eval Program: HMRRP Eval Source: CERS

Eval General Type: Compliance Evaluation Inspection

Eval Date: 06-27-2016

Violations Found: Yes

Eval Type: Routine done by local agency
Eval Notes: Ryan Gillger, Assistant Manager
Eval Division: Los Angeles County Fire Department

Eval Program: HMRRP Eval Source: CERS

Eval General Type: Other/Unknown Eval Date: 05-04-2017

Violations Found: Yes

Eval Type: Other, not routine, done by local agency

Eval Notes: DAVE HETZEL

Eval Division: Los Angeles County Fire Department

Eval Program: HMRRP Eval Source: CERS

Eval General Type: Compliance Evaluation Inspection

Eval Date: 11-10-2018

Violations Found: No

Eval Type: Routine done by local agency

Eval Notes: Pat Seeker, Captain

Eval Division: Los Angeles County Fire Department

Eval Program: HMRRP Eval Source: CERS

Eval General Type: Compliance Evaluation Inspection

Eval Date: 11-10-2018

Violations Found: No

Eval Type: Routine done by local agency

Eval Notes: Pat Seeker, Captain

Eval Division: Los Angeles County Fire Department

Eval Program: HW Eval Source: CERS

Coordinates:

Site ID: 163127

Distance

Elevation Site Database(s) EPA ID Number

FOOTHILL VW (Continued)

1000409510

EDR ID Number

Facility Name: TRADER JOE'S #42

Env Int Type Code: HMBP
Program ID: 10298536
Coord Name: Not reported

Ref Point Type Desc: Center of a facility or station.

Latitude: 34.199780 Longitude: -118.188610

Affiliation:

Affiliation Type Desc: CUPA District

Entity Name: Los Angeles County Fire

Entity Title: Not reported

Affiliation Address: 5825 Rickenbacker Road

Affiliation City: Commerce

Affiliation State: CA

Affiliation Country: Not reported
Affiliation Zip: 90040-3027
Affiliation Phone: (323) 890-4045

Affiliation Type Desc: Identification Signer Entity Name: David Hetzel

Entity Title: Director of Construction

Affiliation Address: Not reported
Affiliation City: Not reported
Affiliation State: Not reported
Affiliation Country: Not reported
Affiliation Zip: Not reported
Affiliation Phone: Not reported

Affiliation Type Desc: Operator

Entity Name: Trader Joe's Company

Entity Title: Not reported
Affiliation Address: Not reported
Affiliation City: Not reported
Affiliation State: Not reported
Affiliation Country: Not reported
Affiliation Zip: Not reported
Affiliation Phone: (626) 599-3700

Affiliation Type Desc: Legal Owner

Entity Name: Trader Joe's Company

Entity Title: Not reported
Affiliation Address: P.O. Box 8000
Affiliation City: Monsey
Affiliation State: NY

Affiliation Country: United States Affiliation Zip: 10952

Affiliation Phone: (626) 599-3700

Affiliation Type Desc: Property Owner
Entity Name: Trader Joe's Company

Entity Title: Not reported
Affiliation Address: P.O. Box 8000
Affiliation City: Monsey
Affiliation State: NY

Affiliation Country: United States
Affiliation Zip: 10952

Direction Distance Elevation

tion Site Database(s) EPA ID Number

FOOTHILL VW (Continued) 1000409510

Affiliation Phone: (626) 599-3700

Parent Corporation Affiliation Type Desc: Entity Name: TRADER JOE'S **Entity Title:** Not reported Affiliation Address: Not reported Affiliation City: Not reported Affiliation State: Not reported Affiliation Country: Not reported Affiliation Zip: Not reported Affiliation Phone: Not reported

Affiliation Type Desc: **Document Preparer Entity Name:** David Hetzel Entity Title: Not reported Affiliation Address: Not reported Affiliation City: Not reported Affiliation State: Not reported Affiliation Country: Not reported Not reported Affiliation Zip: Affiliation Phone: Not reported

Affiliation Type Desc: Environmental Contact

Entity Name: Dave Hetzel Entity Title: Not reported Affiliation Address: P.O. Box 8000 Affiliation City: Monsey Affiliation State: NY Not reported Affiliation Country: Affiliation Zip: 10952 Affiliation Phone: Not reported

Affiliation Type Desc: Facility Mailing Address
Entity Name: Mailing Address
Entity Title: Not reported
Affiliation Address: P.O. Box 8000
Affiliation City: Monsey
Affiliation State: NY

Affiliation Country: Not reported
Affiliation Zip: 10952
Affiliation Phone: Not reported

 Site ID:
 369807

 CERS ID:
 10670905

Name: PETCO STORE #577

Address: 475 FOOTHILL BLVD STE G

City, State, Zip: LA CANADA FLINTRIDGE, CA 91011

CERS Description: Hazardous Waste Generator

Evaluation:

Eval General Type: Compliance Evaluation Inspection

Eval Date: 07-14-2016

Violations Found: No

Eval Type: Routine done by local agency

Eval Notes: Natalia Locicero

Eval Division: Los Angeles County Fire Department

Eval Program: HW

Direction Distance

Elevation Site Database(s) **EPA ID Number**

FOOTHILL VW (Continued) 1000409510

Eval Source: CERS

Affiliation:

Affiliation Type Desc: **CUPA District**

Entity Name: Los Angeles County Fire

Entity Title: Not reported

Affiliation Address: 5825 Rickenbacker Road

Affiliation City: Commerce

Affiliation State: CA

Affiliation Country: Not reported 90040-3027 Affiliation Zip: Affiliation Phone: (323) 890-4045

Affiliation Type Desc: Document Preparer Entity Name: **Daniel Landeros** Entity Title: Not reported Affiliation Address: Not reported Affiliation City: Not reported Affiliation State: Not reported Affiliation Country: Not reported Affiliation Zip: Not reported Affiliation Phone: Not reported

Affiliation Type Desc: Operator Petco Store #577 Entity Name: **Entity Title:** Not reported Not reported Affiliation Address: Affiliation City: Not reported Affiliation State: Not reported Affiliation Country: Not reported Affiliation Zip: Not reported Affiliation Phone: (818) 790-3165

Affiliation Type Desc: Identification Signer Entity Name: Amy Ebersole-Martinez

Entity Title: Mgr, Envrnmtl, Safety & Health

Not reported Affiliation Address: Affiliation City: Not reported Affiliation State: Not reported Affiliation Country: Not reported Affiliation Zip: Not reported Affiliation Phone: Not reported

Affiliation Type Desc: Parent Corporation

Entity Name: Petco Animal Supplies, Inc.

Entity Title: Not reported Affiliation Address: Not reported Affiliation City: Not reported Affiliation State: Not reported Not reported Affiliation Country: Affiliation Zip: Not reported Affiliation Phone: Not reported

Affiliation Type Desc: **Environmental Contact Entity Name: Daniel Landeros** Entity Title: Not reported

654 Richland Hills Drive Affiliation Address:

Direction Distance

EDR ID Number Elevation Site Database(s) **EPA ID Number**

FOOTHILL VW (Continued) 1000409510

Affiliation City: San Antonio

Affiliation State: TX

Affiliation Country: Not reported Affiliation Zip: 78245 Affiliation Phone: Not reported

Facility Mailing Address Affiliation Type Desc: Entity Name: Mailing Address Entity Title: Not reported Affiliation Address: 654 Richland Hills Affiliation City: San Antonio

Affiliation State: TX

Affiliation Country: Not reported Affiliation Zip: 78245 Affiliation Phone: Not reported

Legal Owner Affiliation Type Desc:

Petco Animal Supplies LLC **Entity Name:**

Entity Title: Not reported 654 Richland Hills Affiliation Address: Affiliation City: San Antonio Affiliation State: TX Affiliation Country: **United States** Affiliation Zip: 78245

(210) 201-9217 Affiliation Phone:

SWEEPS UST:

Name: FOOTHILL VOLKSWAGEN Address: 475 W FOOTHILL BLVD City: LA CANADA FLNTRDG

Status: Not reported Comp Number: 2828

Number: Not reported Board Of Equalization: 44-007674 Referral Date: Not reported Action Date: Not reported Created Date: Not reported Not reported Owner Tank Id:

SWRCB Tank Id: 19-000-002828-000001

Not reported Tank Status:

Capacity: 500

Active Date: Not reported Tank Use: OIL WASTE STG: Content: Not reported

Number Of Tanks:

HIST UST:

FOOTHILL VOLKSWAGEN Name: Address: 475 FOOTHILL BLVD City,State,Zip: LA CANADA, CA 91011

File Number: 00026819

URL: http://geotracker.waterboards.ca.gov/ustpdfs/pdf/00026819.pdf

Region: STATE Facility ID: 00000064133

Distance Elevation

on Site Database(s) EPA ID Number

FOOTHILL VW (Continued)

1000409510

EDR ID Number

Facility Type: Other

Other Type: AUTO AGENCY
Contact Name: W.A. DEWEY
Telephone: 8187903210

Owner Name: FOOTHILL VOLKSWAGEN
Owner Address: 475 FOOTHILL BLVD.
Owner City,St,Zip: LA CANADA, CA 91011

Total Tanks: 0001

Tank Num: 001
Container Num: 1
Year Installed: 1969
Tank Capacity: 00000500
Tank Used for: WASTE
Type of Fuel: WASTE OIL
Container Construction Thickness: Not reported
Leak Detection: None

Click here for Geo Tracker PDF:

CA FID UST:

Facility ID: 19024178
Regulated By: UTNKI
Regulated ID: CAX000231
Cortese Code: Not reported
SIC Code: Not reported
Facility Phone: 8187903210
Mail To: Not reported

Mailing Address: 475 W FOOTHILL BLVD

Mailing Address 2: Not reported

Mailing City, St, Zip: LA CANADA FLNTRDG 91011

Contact: Not reported
Contact Phone: Not reported
DUNs Number: Not reported
NPDES Number: Not reported
EPA ID: Not reported
Comments: Not reported
Status: Inactive

FINDS:

Registry ID: 110002753486

Environmental Interest/Information System

RCRAInfo is a national information system that supports the Resource Conservation and Recovery Act (RCRA) program through the tracking of events and activities related to facilities that generate, transport, and treat, store, or dispose of hazardous waste. RCRAInfo allows RCRA program staff to track the notification, permit, compliance, and corrective action activities required under RCRA.

<u>Click this hyperlink</u> while viewing on your computer to access additional FINDS: detail in the EDR Site Report.

Direction Distance

Elevation Site Database(s) EPA ID Number

FOOTHILL VW (Continued) 1000409510

ECHO:

Envid: 1000409510 Registry ID: 110002753486

DFR URL: http://echo.epa.gov/detailed-facility-report?fid=110002753486

HAZNET:

Name: AARON BROTHERS #0275 Address: 475 FOOTHILL BLVD City,State,Zip: LA CANADA, CA 91011

Year: 2017

GEPAID: CAL000407532
Contact: RYAN DRAPER
Telephone: 9724095786
Mailing Name: Not reported

Mailing Address: 8000 BENT BRANCH DR
Mailing City,St,Zip: IRVING, TX 75063
Gen County: Los Angeles
TSD EPA ID: CAD008364432
TSD County: Los Angeles

Tons: 0.089

CA Waste Code: 331-Off-specification, aged or surplus organics

Method: H141-Storage, Bulking, And/Or Transfer Off Site--No Treatment/Reovery

(H010-H129) Or (H131-H135)

Facility County: Los Angeles

Name: AARON BROTHERS #0275 Address: 475 FOOTHILL BLVD City,State,Zip: LA CANADA, CA 91011

Year: 2017

GEPAID: CAL000407532
Contact: RYAN DRAPER
Telephone: 9724095786
Mailing Name: Not reported

Mailing Address: 8000 BENT BRANCH DR
Mailing City,St,Zip: IRVING, TX 75063
Gen County: Los Angeles
TSD EPA ID: CAD008364432
TSD County: Los Angeles
Tons: 0.0085

CA Waste Code: 214-Unspecified solvent mixture

Method: H141-Storage, Bulking, And/Or Transfer Off Site--No Treatment/Reovery

(H010-H129) Or (H131-H135)

Facility County: Los Angeles

Name: AARON BROTHERS #0275
Address: 475 FOOTHILL BLVD
City,State,Zip: LA CANADA, CA 91011

Year: 2017

GEPAID: CAL000407532
Contact: RYAN DRAPER
Telephone: 9724095786
Mailing Name: Not reported

Mailing Address: 8000 BENT BRANCH DR
Mailing City,St,Zip: IRVING, TX 75063
Gen County: Los Angeles
TSD EPA ID: CAD008364432

Direction Distance

Elevation Site Database(s) EPA ID Number

FOOTHILL VW (Continued)

1000409510

EDR ID Number

TSD County: Los Angeles Tons: 0.0125

CA Waste Code: 352-Other organic solids

Method: H141-Storage, Bulking, And/Or Transfer Off Site--No Treatment/Reovery

(H010-H129) Or (H131-H135)

Facility County: Los Angeles

Name: AARON BROTHERS #0275 Address: 475 FOOTHILL BLVD City,State,Zip: LA CANADA, CA 91011

Year: 2017

GEPAID: CAL000407532
Contact: RYAN DRAPER
Telephone: 9724095786
Mailing Name: Not reported

Mailing Address: 8000 BENT BRANCH DR
Mailing City,St,Zip: IRVING, TX 75063
Gen County: Los Angeles
TSD EPA ID: NVD980895338

TSD County: 99
Tons: 0.1075
CA Waste Code: 331-

Method: H141-Storage, Bulking, And/Or Transfer Off Site--No Treatment/Reovery

(H010-H129) Or (H131-H135)

Facility County: Los Angeles

Name: AARON BROTHERS #0275 Address: 475 FOOTHILL BLVD City,State,Zip: LA CANADA, CA 91011

Year: 2017

GEPAID: CAL000407532
Contact: RYAN DRAPER
Telephone: 9724095786
Mailing Name: Not reported

Mailing Address: 8000 BENT BRANCH DR
Mailing City,St,Zip: IRVING, TX 75063
Gen County: Los Angeles
TSD EPA ID: NVD980895338

TSD County: 99 Tons: 0.465

CA Waste Code: 331-Off-specification, aged or surplus organics

Method: H141-Storage, Bulking, And/Or Transfer Off Site--No Treatment/Reovery

(H010-H129) Or (H131-H135)

Facility County: Los Angeles

Click this hyperlink while viewing on your computer to access 27 additional CA_HAZNET: record(s) in the EDR Site Report.

LOS ANGELES CO. HMS:

Name: FOOTHILL VOLKSWAGEN Address: 475 FOOTHILL BLVD

City, State, Zip: LA CANADA FLINTRIDGE, CA 91011

Region: LA Permit Category: I

Facility Id: 002739-I02828

Facility Type: 05
Facility Status: Closed

Direction Distance

EDR ID Number Elevation Site Database(s) **EPA ID Number**

FOOTHILL VW (Continued)

1000409510

Area: 3Z

000004630 Permit Number: Permit Status: Closed

Name: FOOTHILL VOLKSWAGEN 475 FOOTHILL BLVD Address:

City,State,Zip: LA CANADA FLINTRIDGE, CA 91011

Region: LA Permit Category: T

Facility Id: 002739-002828

Facility Type: 0 Facility Status:

Removed Area: 3Z Permit Number: 00002629T Permit Status: Removed

CERS:

Name: TRADER JOE'S #42 Address: 475 FOOTHILL BLVD

LA CANADA FLINTRIDGE, CA 91011 City,State,Zip:

Site ID: 163127 CERS ID: 10298536

CERS Description: Chemical Storage Facilities

Violations:

Site ID: 163127

Site Name: TRADER JOE'S #42

Violation Date: 06-27-2016

Citation: HSC 6.95 25508.2 - California Health and Safety Code, Chapter 6.95,

Section(s) 25508.2

Failure to annually review and electronically certify that the Violation Description:

business plan is complete and accurate on or before the annual due

Violation Notes: Returned to compliance on 05/09/2017. OBSERVATION: The facility has

not annually reviewed and certified that the business plan is

complete, accurate, and up-to-date. A review of CERS revealed that the last HMBP submittal was on 9/19/14. CORRECTIVE ACTION: Review, revise,

and certify the business plan electronically in the California

Environmental Reporting System (CERS). Los Angeles County Fire Department

Violation Division: Violation Program: **HMRRP**

Violation Source: **CERS**

Site ID: 163127

Site Name: TRADER JOE'S #42

Violation Date: 05-04-2017

Citation: HSC 6.95 25508.2 - California Health and Safety Code, Chapter 6.95,

Section(s) 25508.2

Violation Description: Failure to annually review and electronically certify that the

business plan is complete and accurate on or before the annual due

date.

Violation Notes: Returned to compliance on 05/09/2017. The facility failed to annually

review the HMBP.

Violation Division: Los Angeles County Fire Department

Violation Program: **HMRRP** Violation Source: **CERS**

Direction Distance

Elevation Site Database(s) EPA ID Number

FOOTHILL VW (Continued) 1000409510

Evaluation:

Eval General Type: Other/Unknown
Eval Date: 05-09-2017

Violations Found: No

Eval Type: Other, not routine, done by local agency

Eval Notes: Not reported

Eval Division: Los Angeles County Fire Department

Eval Program: HMRRP Eval Source: CERS

Eval General Type: Compliance Evaluation Inspection

Eval Date: 06-27-2016

Violations Found: Yes

Eval Type: Routine done by local agency
Eval Notes: Ryan Gillger, Assistant Manager
Eval Division: Los Angeles County Fire Department

Eval Program: HMRRP Eval Source: CERS

Eval General Type: Other/Unknown
Eval Date: 05-04-2017

Violations Found: Yes

Eval Type: Other, not routine, done by local agency

Eval Notes: DAVE HETZEL

Eval Division: Los Angeles County Fire Department

Eval Program: HMRRP Eval Source: CERS

Eval General Type: Compliance Evaluation Inspection

Eval Date: 11-10-2018

Violations Found: No

Eval Type: Routine done by local agency

Eval Notes: Pat Seeker, Captain

Eval Division: Los Angeles County Fire Department

Eval Program: HMRRP Eval Source: CERS

Eval General Type: Compliance Evaluation Inspection

Eval Date: 11-10-2018

Violations Found: No

Eval Type: Routine done by local agency

Eval Notes: Pat Seeker, Captain

Eval Division: Los Angeles County Fire Department

Eval Program: HW Eval Source: CERS

Coordinates:

Site ID: 163127

Facility Name: TRADER JOE'S #42

Env Int Type Code: HMBP
Program ID: 10298536
Coord Name: Not reported

Ref Point Type Desc: Center of a facility or station.

Latitude: 34.199780 Longitude: -118.188610

Distance Elevation Site

Site Database(s) EPA ID Number

FOOTHILL VW (Continued) 1000409510

Affiliation:

Affiliation Type Desc: CUPA District

Entity Name: Los Angeles County Fire

Entity Title: Not reported

Affiliation Address: 5825 Rickenbacker Road

Affiliation City: Commerce
Affiliation State: CA

Affiliation Country: Not reported
Affiliation Zip: 90040-3027
Affiliation Phone: (323) 890-4045

Affiliation Type Desc: Identification Signer

Entity Name: David Hetzel

Entity Title: Director of Construction

Affiliation Address:

Affiliation City:

Affiliation State:

Affiliation Country:

Affiliation Zip:

Affiliation Zip:

Affiliation Phone:

Not reported

Not reported

Not reported

Not reported

Affiliation Type Desc: Operator

Entity Name: Trader Joe's Company

Entity Title: Not reported
Affiliation Address: Not reported
Affiliation City: Not reported
Affiliation State: Not reported
Affiliation Country: Not reported
Affiliation Zip: Not reported
Affiliation Phone: (626) 599-3700

Affiliation Type Desc: Legal Owner

Entity Name: Trader Joe's Company

Entity Title: Not reported
Affiliation Address: P.O. Box 8000
Affiliation City: Monsey
Affiliation State: NY
Affiliation Country: United States
Affiliation Zip: 10952

Affiliation Zip: 10952 Affiliation Phone: (626) 599-3700

Affiliation Type Desc: Property Owner
Entity Name: Trader Joe's Company

Entity Title: Not reported
Affiliation Address: P.O. Box 8000
Affiliation City: Monsey
Affiliation State: NY

Affiliation Country: United States
Affiliation Zip: 10952

Affiliation Phone: (626) 599-3700

Affiliation Type Desc:
Entity Name:
Entity Title:
Affiliation Address:
Affiliation City:
Affiliation State:
Parent Corporation
TRADER JOE'S
Not reported
Not reported
Not reported
Not reported

Direction Distance

EDR ID Number Elevation Site Database(s) **EPA ID Number**

FOOTHILL VW (Continued) 1000409510

Affiliation Country: Not reported Not reported Affiliation Zip: Affiliation Phone: Not reported

Affiliation Type Desc: **Document Preparer** David Hetzel **Entity Name:** Entity Title: Not reported Affiliation Address: Not reported Affiliation City: Not reported Affiliation State: Not reported Affiliation Country: Not reported Affiliation Zip: Not reported Affiliation Phone: Not reported

Affiliation Type Desc: **Environmental Contact**

Entity Name: Dave Hetzel Entity Title: Not reported Affiliation Address: P.O. Box 8000 Affiliation City: Monsey

Affiliation State: NY Affiliation Country: Not reported Affiliation Zip: 10952

Affiliation Phone: Not reported

Affiliation Type Desc: **Facility Mailing Address**

Entity Name: Mailing Address **Entity Title:** Not reported Affiliation Address: P.O. Box 8000 Affiliation City: Monsey Affiliation State: NY

Affiliation Country: Not reported Affiliation Zip: 10952 Not reported Affiliation Phone:

F51 **AARON BROTHERS #0275** RCRA NonGen / NLR 1024850186 CAL000407532

East 475 FOOTHILL BLVD 1/8-1/4 LA CANADA, CA 91011

0.168 mi.

888 ft. Site 2 of 13 in cluster F Relative: RCRA NonGen / NLR:

Lower Date form received by agency: 06/05/2015

Facility name: AARON BROTHERS #0275 Actual: Facility address: 475 FOOTHILL BLVD 1202 ft.

LA CANADA, CA 91011

EPA ID: CAL000407532

8000 BENT BRANCH DR Mailing address:

> **IRVING, TX 75063** RYAN DRAPER

Contact: Contact address:

8000 BENT BRANCH DR

IRVING, TX 75063

Contact country: Not reported Contact telephone: 972-409-5786

Contact email: DRAPERR@MICHAELS.COM

EPA Region: 09

Classification: Non-Generator

Description: Handler: Non-Generators do not presently generate hazardous waste

Direction Distance

Elevation Site Database(s) **EPA ID Number**

AARON BROTHERS #0275 (Continued)

1024850186

EDR ID Number

Owner/Operator Summary:

MICHAELS INC Owner/operator name:

Owner/operator address: 8000 BENT BRANCH DR

IRVING, TX 75063

Owner/operator country: Not reported Owner/operator telephone: 972-409-5786 Owner/operator email: Not reported Owner/operator fax: Not reported Owner/operator extension: Not reported Legal status: Other Owner/Operator Type: Owner Not reported Owner/Op start date: Owner/Op end date: Not reported

Owner/operator name: RYAN DRAPER

Owner/operator address: 8000 BENT BRANCH DR

IRVING, TX 75063

Not reported

Owner/operator telephone: 972-409-5786 Owner/operator email: Not reported Owner/operator fax: Not reported Owner/operator extension: Not reported Legal status: Other Owner/Operator Type: Operator Owner/Op start date: Not reported Owner/Op end date: Not reported

Handler Activities Summary:

Owner/operator country:

U.S. importer of hazardous waste: No Mixed waste (haz. and radioactive): No Recycler of hazardous waste: No Transporter of hazardous waste: Yes Treater, storer or disposer of HW: No Underground injection activity: No On-site burner exemption: No Furnace exemption: No Used oil fuel burner: No Used oil processor: No User oil refiner: No Used oil fuel marketer to burner: No Used oil Specification marketer: No Used oil transfer facility: No Used oil transporter: Nο

Violation Status: No violations found

F52 PETCO STORE #577 **475 FOOTHILL BLVD East** 1/8-1/4 LA CANADA, CA 91011

0.168 mi.

888 ft. Site 3 of 13 in cluster F

Relative: RCRA NonGen / NLR:

Lower Date form received by agency: 08/05/2013

Facility name: PETCO STORE #577 Actual: Facility address: 475 FOOTHILL BLVD 1202 ft.

LA CANADA, CA 91011

EPA ID: CAL000388142 1024839842

CAL000388142

RCRA NonGen / NLR

Direction Distance

EDR ID Number Elevation Site Database(s) **EPA ID Number**

PETCO STORE #577 (Continued)

1024839842

Mailing address: 654 RICHLAND HILLS

SAN ANTONIO, TX 78245 AMY EBERSOLE-MARTINEZ Contact:

Contact address: 654 RICHLAND HILLS

SAN ANTONIO, TX 78245-0000

Contact country: Not reported Contact telephone: 858-761-5359

Contact email: SAFETY@PETCO.COM

EPA Region:

Classification: Non-Generator

Handler: Non-Generators do not presently generate hazardous waste Description:

Owner/Operator Summary:

Owner/operator name: AMY EBERSOLE-MARTINEZ Owner/operator address: 654 RICHLAND HILLS SAN ANTONIO, TX 78245

Owner/operator country: Not reported Owner/operator telephone: 858-761-5359 Owner/operator email: Not reported Owner/operator fax: Not reported Owner/operator extension: Not reported Legal status: Other Owner/Operator Type: Operator Owner/Op start date: Not reported Owner/Op end date: Not reported

PETCO ANIMALS SUPPLIES INC Owner/operator name:

Owner/operator address: 654 RICHLAND HILLS

SAN ANTONIO, TX 78245 Not reported

Owner/operator telephone: 858-201-9217 Owner/operator email: Not reported Owner/operator fax: Not reported Not reported Owner/operator extension: Other Legal status: Owner/Operator Type: Owner Owner/Op start date: Not reported Owner/Op end date: Not reported

Handler Activities Summary:

Owner/operator country:

U.S. importer of hazardous waste: No Mixed waste (haz. and radioactive): No Recycler of hazardous waste: No Transporter of hazardous waste: Yes Treater, storer or disposer of HW: No Underground injection activity: No On-site burner exemption: No Furnace exemption: No Used oil fuel burner: No Used oil processor: No User oil refiner: No Used oil fuel marketer to burner: No Used oil Specification marketer: No Used oil transfer facility: No Used oil transporter: No

Direction Distance

EDR ID Number Elevation Site Database(s) **EPA ID Number**

PETCO STORE #577 (Continued)

1024839842

Violation Status: No violations found

F53 **TRADER JOES 042 RCRA NonGen / NLR** 1024866780 **East 475 FOOTHILL BLVD** CAL000435371

1/8-1/4 LA CANADA, CA 91011

0.168 mi.

Relative:

888 ft. Site 4 of 13 in cluster F

Lower Date form received by agency: 04/30/2018

RCRA NonGen / NLR:

TRADER JOES 042 Facility name: Actual: Facility address: 475 FOOTHILL BLVD 1202 ft. LA CANADA, CA 91011

> EPA ID: CAL000435371 Mailing address: PO BOX 5049

MONROVIA, CA 91016

Contact: TRADER JOES FACILITIES DEPT

Contact address: PO BOX 5049

MONROVIA, CA 91016

Contact country: Not reported Contact telephone: 626-803-5207

Contact email: FACILITIESDEPARTMENT@TRADERJOES.COM

EPA Region:

Classification: Non-Generator

Description: Handler: Non-Generators do not presently generate hazardous waste

Owner/Operator Summary:

Owner/operator country:

Owner/operator name: TRADER JOES COMPANY

Owner/operator address: PO BOX 5049

MONROVIA, CA 91016 Not reported

Owner/operator telephone: 626-803-5207 Owner/operator email: Not reported Owner/operator fax: Not reported Not reported Owner/operator extension: Other Legal status: Owner/Operator Type: Owner Owner/Op start date: Not reported Owner/Op end date: Not reported

TRADER JOES FACILITIES DEPT Owner/operator name:

Owner/operator address: PO BOX 5049

> MONROVIA, CA 91016 Not reported

Owner/operator telephone: 626-803-5207 Owner/operator email: Not reported Owner/operator fax: Not reported Owner/operator extension: Not reported Other Legal status: Owner/Operator Type: Operator Owner/Op start date: Not reported Owner/Op end date: Not reported

Handler Activities Summary:

Owner/operator country:

U.S. importer of hazardous waste: No Mixed waste (haz. and radioactive): No Recycler of hazardous waste: No Transporter of hazardous waste: Yes

Direction Distance

Elevation Site Database(s) EPA ID Number

TRADER JOES 042 (Continued) 1024866780

Treater, storer or disposer of HW: No Underground injection activity: No On-site burner exemption: No Furnace exemption: No Used oil fuel burner: No Used oil processor: No User oil refiner: No Used oil fuel marketer to burner: No Used oil Specification marketer: No Used oil transfer facility: No Used oil transporter: No

Violation Status: No violations found

F54 BOW TIE CLEANERS, YUN MU & CHUN HEE YI DRYCLEANERS \$121694239

ESE 458 FOOTHILL BLVD N/A
1/8-1/4 LA CANADA, CA 91011

0.179 mi.

943 ft. Site 5 of 13 in cluster F

Relative: DRYCLEAN SOUTH COAST:
Lower Name: BOW TIE CLEANERS, YUN MU & CHUN HEE YI

 Actual:
 Address:
 458 FOOTHILL BLVD

 1190 ft.
 City,State,Zip:
 LA CANADA, CA 91011

Facility ID: 118316
Application Number: 348795
Permit Number: F18757
Status: S

Representative Name: YUN MU YI
Representative Telephone: 818 7903998
Permit Status: INACTIVE
BCAT Number: 000601

BCAT Description: DRY CLEANING, DRY-TO-DRY NON-VENT, PERC

CCAT Number: Not reported CCAT Description: Not reported UTM East: 390.50201416 UTM North: 3784.657959

Name: BOW TIE CLEANERS, YUN MU & CHUN HEE YI

Address: 458 FOOTHILL BLVD City,State,Zip: LA CANADA, CA 91011

Facility ID: 118316
Application Number: 406434
Permit Number: F55080
Status: S

Representative Name: YUN MU YI
Representative Telephone: 818 7903998
Permit Status: INACTIVE
BCAT Number: 000603

BCAT Description: DRY CLEANING, DRY-TO-DRY NV, W/ SIC, PERC

CCAT Number: Not reported CCAT Description: Not reported UTM East: 390.50201416 UTM North: 3784.657959

Direction Distance

Elevation Site Database(s) EPA ID Number

F55 BOW TIE CLEANERS CPS-SLIC 1000133896

ESE 458 FOOTHILL BLVD CERS HAZ WASTE N/A
1/8-1/4 LA CANADA, CA 91011 FINDS

0.179 mi. ECHO
943 ft. Site 6 of 13 in cluster F DRYCLEANERS

Relative: Los ANGELES CO. HMS

Lower LOS AN Actual:

1190 ft. CPS-SLIC:

Name: BOW TIE CLEANERS
Address: 458 FOOTHILL BLVD

City, State, Zip: LA CANADA FLINTRIDGE, CA 91011

 Region:
 STATE

 Facility Status:
 Open - Inactive

 Status Date:
 01/01/2013

 Global Id:
 SLT43668666

Lead Agency: LOS ANGELES RWQCB (REGION 4)

Lead Agency Case Number:

Not reported

34.1986256590753

Longitude:

Case Type:

Not reported

34.1986256590753

-118.18800508976

Cleanup Program Site

Case Worker: CH

Local Agency: Not reported
RB Case Number: 1027
File Location: Regional Board

Potential Media Affected: Indoor Air, Aquifer used for drinking water supply, Soil, Soil Vapor

Potential Contaminants of Concern: Tetrachloroethylene (PCE)

Site History: Dry Cleaning Facility since 1970s, still operating as dry cleaners.

Soil. soil vapor, and groundwater impacted from releases of

tetrachloroethene (PCE) at the subject site.

Click here to access the California GeoTracker records for this facility:

SLIC REG 4:

Region: 4

Facility Status: Site Assessment

SLIC: 1027 Substance: PCE Staff: DY

CERS HAZ WASTE:

 Site ID:
 99729

 CERS ID:
 10290157

Name: BOW TIE CLEANERS
Address: 458 FOOTHILL BLVD

City, State, Zip: LA CANADA FLINTRIDGE, CA 91011

CERS Description: Hazardous Waste Generator

Evaluation:

Eval General Type: Compliance Evaluation Inspection

Eval Date: 05-31-2017 Violations Found: No

Eval Type: Routine done by local agency

Eval Notes: Not reported

Eval Division: Los Angeles County Fire Department

Eval Program: HW
Eval Source: CERS

EDR ID Number

CERS

Direction Distance

EDR ID Number Elevation Site Database(s) **EPA ID Number**

BOW TIE CLEANERS (Continued)

1000133896

Eval General Type: Compliance Evaluation Inspection

04-04-2014 Eval Date:

Violations Found: No

Routine done by local agency Eval Type:

Eval Notes: Not reported

Eval Division: Los Angeles County Fire Department

Eval Program: HWEval Source: **CERS**

Eval General Type: Compliance Evaluation Inspection

05-31-2017 Eval Date:

Violations Found: No

Eval Type: Routine done by local agency

Eval Notes: Not reported

Eval Division: Los Angeles County Fire Department

Eval Program: **HMRRP** Eval Source: **CERS**

Eval General Type: Compliance Evaluation Inspection

04-04-2014 Eval Date:

Violations Found: No

Eval Type: Routine done by local agency

Eval Notes: Not reported

Eval Division: Los Angeles County Fire Department

HMRRP Eval Program: **Eval Source: CERS**

Coordinates:

Site ID: 99729

BOW TIE CLEANERS Facility Name:

Env Int Type Code: **HWG** Program ID: 10290157 Coord Name: Not reported

Ref Point Type Desc: Center of a facility or station.

34.198910 Latitude: -118.188310 Longitude:

Affiliation:

Affiliation Type Desc: **Document Preparer** HEE JOON LEE Entity Name: Entity Title: Not reported Affiliation Address: Not reported Affiliation City: Not reported Affiliation State: Not reported Affiliation Country: Not reported Affiliation Zip: Not reported Affiliation Phone: Not reported

Affiliation Type Desc: Parent Corporation Entity Name: **BOW TIE CLEANERS**

Entity Title: Not reported Affiliation Address: Not reported Affiliation City: Not reported Affiliation State: Not reported Affiliation Country: Not reported Affiliation Zip: Not reported

Direction Distance

EDR ID Number Elevation Site Database(s) **EPA ID Number**

BOW TIE CLEANERS (Continued)

1000133896

Affiliation Phone: Not reported

Affiliation Type Desc: Identification Signer Entity Name: YOUNG RAE RO **Entity Title: OWNER** Affiliation Address: Not reported Affiliation City: Not reported Affiliation State: Not reported Affiliation Country: Not reported Affiliation Zip: Not reported Not reported Affiliation Phone:

Affiliation Type Desc: Regional Board Caseworker

Entity Name: CHRISTINA HUMPHREYS - LOS ANGELES RWQCB (REGION 4)

Entity Title: Not reported

Affiliation Address: 320 West 4th Street, Suite 200

LOS ANGELES Affiliation City:

Affiliation State: CA

Affiliation Country: Not reported Affiliation Zip: Not reported Affiliation Phone: 2135766697

Affiliation Type Desc: **CUPA District**

Entity Name: Los Angeles County Fire

Entity Title: Not reported

Affiliation Address: 5825 Rickenbacker Road

Affiliation City: Commerce

Affiliation State: CA

Not reported Affiliation Country: 90040-3027 Affiliation Zip: Affiliation Phone: (323) 890-4045

Affiliation Type Desc: Facility Mailing Address **Entity Name:** Mailing Address Entity Title: Not reported

Affiliation Address: 458 FOOTHILL BLVD Affiliation City: LA CANADA-FLINT

Affiliation State: CA

Not reported Affiliation Country: Affiliation Zip: 91011 Affiliation Phone: Not reported

Affiliation Type Desc: Operator

YOUNG RAE RO Entity Name: Entity Title: Not reported Affiliation Address: Not reported Affiliation City: Not reported Affiliation State: Not reported Affiliation Country: Not reported Affiliation Zip: Not reported Affiliation Phone: (818) 790-3998

Affiliation Type Desc: **Environmental Contact** Entity Name: YOUNG RAE RO Entity Title: Not reported

Affiliation Address: 458 FOOTHILL BLVD. Affiliation City: LA CANADA FLINTRIDGE

Distance

Elevation Site Database(s) EPA ID Number

BOW TIE CLEANERS (Continued)

1000133896

EDR ID Number

Affiliation State: CA

Affiliation Country: Not reported
Affiliation Zip: 91011
Affiliation Phone: Not reported

Affiliation Type Desc:

Entity Name:

Entity Title:

Legal Owner
YOUNG RAE RO
Not reported

Affiliation Address: 458 FOOTHILL BLVD
Affiliation City: LA CANADA FLINTRIDGE

Affiliation State: CA

Affiliation Country: United States
Affiliation Zip: 91011
Affiliation Phone: (818) 790-3998

FINDS:

Registry ID: 110002745174

Environmental Interest/Information System

RCRAInfo is a national information system that supports the Resource Conservation and Recovery Act (RCRA) program through the tracking of events and activities related to facilities that generate, transport, and treat, store, or dispose of hazardous waste. RCRAInfo allows RCRA program staff to track the notification, permit, compliance, and corrective action activities required under RCRA.

STATE MASTER

<u>Click this hyperlink</u> while viewing on your computer to access additional FINDS: detail in the EDR Site Report.

ECHO:

Envid: 1000133896 Registry ID: 110002745174

DFR URL: http://echo.epa.gov/detailed-facility-report?fid=110002745174

DRYCLEANERS:

Name: BOW-TIE CLEANERS
Address: 458 FOOTHILL BLVD
City,State,Zip: LA CANADA, CA 91011

EPA ld: CAL000280183

NAICS Code: 81232

NAICS Description: Drycleaning and Laundry Services (except Coin-Operated)

SIC Code: 7211

SIC Description: Power Laundries, Family and Commercial

Create Date: 03/17/2004
Facility Active: No
Inactive Date: 06/30/2006
Facility Addr2: Not reported

Owner Name: SUE HEESOOK HUH
Owner Address: 458 FOOTHILL BLVD

Owner Address 2: Not reported Owner Telephone: 8187903998

Direction Distance

Elevation Site Database(s) **EPA ID Number**

BOW TIE CLEANERS (Continued)

1000133896

EDR ID Number

Contact Name: SUE HEESOOK HUH Contact Address: 458 FOOTHILL BLVD

Contact Address 2: Not reported Contact Telephone: 8187903998 Mailing Name: Not reported

Mailing Address 1: 458 FOOTHILL BLVD

Not reported Mailing Address 2: Mailing City: LA CANADA Mailing State: CA

Mailing Zip: 91011 Owner Fax: Not reported

Region Code:

Name: **BOW TIE CLEANERS** Address: 458 FOOTHILL BLVD City,State,Zip: LA CANADA, CA 910110000

EPA Id: CAD981672660

NAICS Code: 81232

NAICS Description: Drycleaning and Laundry Services (except Coin-Operated)

SIC Code:

SIC Description: Power Laundries, Family and Commercial

04/10/1987 Create Date: Facility Active: No Inactive Date: 06/30/1999 Facility Addr2: Not reported

Owner Name: CAROLYN VARIAN, OWNER

Owner Address: 458 FOOTHILL BLVD Owner Address 2: Not reported

000000000 Owner Telephone:

Contact Name: CAROLYN VARIAN, OWNER

Contact Address: INACT 99VQ FINAL NOTICE - BATCH

Contact Address 2: 4/11/00 Contact Telephone: 8187903998 Mailing Name: Not reported Mailing Address 1:

458 FOOTHILL BLVD

Mailing Address 2: Not reported

Mailing City: LA CANADA FLINTRIDGE

Mailing State: CA Mailing Zip: 910113503 Owner Fax: Not reported

Region Code: 3

Name: **BOW-TIE CLEANERS** Address: 458 FOOTHILL BLVD City,State,Zip: LA CANADA, CA 91011 EPA Id: CAL000308557

NAICS Code: 81232

NAICS Description: Drycleaning and Laundry Services (except Coin-Operated)

SIC Code:

SIC Description: Power Laundries, Family and Commercial

Create Date: 06/30/2006 Facility Active: Yes Inactive Date: Not reported

Facility Addr2: Not reported Owner Name: YOUNG R RO Owner Address: 458 FOOTHILL BLVD

Owner Address 2: Not reported

Direction Distance

EDR ID Number Elevation Site Database(s) **EPA ID Number**

BOW TIE CLEANERS (Continued)

1000133896

Owner Telephone: 8187903998 Contact Name: YOUNGRAE RO Contact Address: 458 FOOTHILL BLVD

Contact Address 2: Not reported Contact Telephone: 8187903998 Mailing Name: Not reported

Mailing Address 1: 458 FOOTHILL BLVD

Mailing Address 2: Not reported Mailing City: LA CANADA Mailing State: CA

Mailing Zip: 910110000 Owner Fax: Not reported

Region Code:

EMI:

BOW-TIE CLEANING & LAUNDRY INC Name:

458 FOOTHILL BLVD Address: City,State,Zip: LA CANADA, CA 91011

Year: 1987 County Code: 19 Air Basin: SC Facility ID: 21642 Air District Name: SC SIC Code: 7216

SOUTH COAST AQMD Air District Name:

Community Health Air Pollution Info System: Not reported Not reported Consolidated Emission Reporting Rule:

Total Organic Hydrocarbon Gases Tons/Yr: 5 Reactive Organic Gases Tons/Yr: 0 Carbon Monoxide Emissions Tons/Yr: 0 NOX - Oxides of Nitrogen Tons/Yr: 0 SOX - Oxides of Sulphur Tons/Yr: 0 Particulate Matter Tons/Yr: Part. Matter 10 Micrometers and Smllr Tons/Yr:0

BOW-TIE CLEANING & LAUNDRY INC Name:

Address: 458 FOOTHILL BLVD

City, State, Zip: LA CANADA FLINTRIDGE, CA 91011

1990 Year: County Code: 19 Air Basin: SC Facility ID: 21642 Air District Name: SC 7216 SIC Code:

SOUTH COAST AQMD Air District Name:

Community Health Air Pollution Info System: Not reported Consolidated Emission Reporting Rule: Not reported

Total Organic Hydrocarbon Gases Tons/Yr: 3 Reactive Organic Gases Tons/Yr: 0 Carbon Monoxide Emissions Tons/Yr: 0 NOX - Oxides of Nitrogen Tons/Yr: 0 SOX - Oxides of Sulphur Tons/Yr: 0 Particulate Matter Tons/Yr: Part. Matter 10 Micrometers and Smllr Tons/Yr:0

LOS ANGELES CO. HMS:

Direction Distance

Elevation Site Database(s) EPA ID Number

BOW TIE CLEANERS (Continued)

1000133896

EDR ID Number

Name: BOW TIE DRY CLEANERS Address: 458 FOOTHILL BLVD

City, State, Zip: LA CANADA FLINTRIDGE, CA 910113503

Region: LA Permit Category: I

Facility Id: 018268-025414

Facility Type: 05
Facility Status: Closed
Area: 3Z
Permit Number: 000271070
Permit Status: Removed

Name: BOW TIE DRY CLEANERS Address: 458 FOOTHILL BLVD

City, State, Zip: LA CANADA FLINTRIDGE, CA 910113503

Region: LA Permit Category: I

Facility Id: 018268-025414

Facility Type: 01
Facility Status: Closed
Area: 3Z
Permit Number: 000285052
Permit Status: Closed

Name: BOW TIE DRY CLEANERS Address: 458 FOOTHILL BLVD

City,State,Zip: LA CANADA FLINTRIDGE, CA 910113503

Region: LA

Permit Category: Not reported
Facility Id: 018268-045085
Facility Type: Not reported
Facility Status: OPEN
Area: 3Z

Permit Number: Not reported Permit Status: Not reported

Name: BOW TIE DRY CLEANERS Address: 458 FOOTHILL BLVD

City,State,Zip: LA CANADA FLINTRIDGE, CA 910113503

Region: LA Permit Category: I

Facility Id: 018268-047161

Facility Type: 01
Facility Status: Permit
Area: 3Z
Permit Number: 000501800
Permit Status: Permit

Name: BOW TIE DRY CLEANERS
Address: 458 FOOTHILL BLVD

City, State, Zip: LA CANADA FLINTRIDGE, CA 910113503

Region: LA Permit Category: I

Facility Id: 018268-044545

Facility Type: 01
Facility Status: Closed
Area: 3Z

Direction Distance

Elevation Site Database(s) EPA ID Number

BOW TIE CLEANERS (Continued)

1000133896

EDR ID Number

Permit Number: 000447250 Permit Status: Closed

Name: BOW TIE DRY CLEANERS
Address: 458 FOOTHILL BLVD

City, State, Zip: LA CANADA FLINTRIDGE, CA 910113503

Region: LA

Permit Category: Not reported
Facility Id: 018268-047053
Facility Type: Not reported
Facility Status: OPEN
Area: 3Z

Permit Number: Not reported Permit Status: Not reported

Name: BOW TIE DRY CLEANERS Address: 458 FOOTHILL BLVD

City, State, Zip: LA CANADA FLINTRIDGE, CA 910113503

Region: LA

Permit Category: Not reported
Facility Id: 018268-042172
Facility Type: Not reported
Facility Status: OPEN
Area: 3Z
Permit Number: Not reported

Permit Number: Not reported Not reported

Name: BOW TIE DRY CLEANERS
Address: 458 FOOTHILL BLVD

City, State, Zip: LA CANADA FLINTRIDGE, CA 910113503

Region: LA

Permit Category: Not reported
Facility Id: 018268-047054
Facility Type: Not reported
Facility Status: OPEN
Area: 3Z
Permit Number: Not reported

Permit Number: Not reported Permit Status: Not reported

CERS:

Name: BOW TIE CLEANERS Address: 458 FOOTHILL BLVD

City, State, Zip: LA CANADA FLINTRIDGE, CA 91011

Site ID: 99729
CERS ID: SLT43668666
CERS Description: Cleanup Program Site

Evaluation:

Eval General Type: Compliance Evaluation Inspection

Eval Date: 05-31-2017

Violations Found: No

Eval Type: Routine done by local agency

Eval Notes: Not reported

Eval Division: Los Angeles County Fire Department

Eval Program: HW
Eval Source: CERS

MAP FINDINGS Map ID

Direction Distance

EDR ID Number Elevation Site Database(s) **EPA ID Number**

BOW TIE CLEANERS (Continued)

1000133896

Eval General Type: Compliance Evaluation Inspection

04-04-2014 Eval Date:

Violations Found: No

Routine done by local agency Eval Type:

Eval Notes: Not reported

Eval Division: Los Angeles County Fire Department

Eval Program: HWEval Source: **CERS**

Eval General Type: Compliance Evaluation Inspection

05-31-2017 Eval Date:

Violations Found: No

Eval Type: Routine done by local agency

Eval Notes: Not reported

Eval Division: Los Angeles County Fire Department

Eval Program: **HMRRP** Eval Source: **CERS**

Eval General Type: Compliance Evaluation Inspection

04-04-2014 Eval Date:

Violations Found: No

Eval Type: Routine done by local agency

Eval Notes: Not reported

Eval Division: Los Angeles County Fire Department

HMRRP Eval Program: **Eval Source: CERS**

Coordinates:

Site ID: 99729

BOW TIE CLEANERS Facility Name:

Env Int Type Code: **HWG** Program ID: 10290157 Coord Name: Not reported

Ref Point Type Desc: Center of a facility or station.

34.198910 Latitude: -118.188310 Longitude:

Affiliation:

Affiliation Type Desc: **Document Preparer** HEE JOON LEE Entity Name: Entity Title: Not reported Affiliation Address: Not reported Affiliation City: Not reported Affiliation State: Not reported Affiliation Country: Not reported Affiliation Zip: Not reported Affiliation Phone: Not reported

Affiliation Type Desc: Parent Corporation Entity Name: **BOW TIE CLEANERS**

Entity Title: Not reported Affiliation Address: Not reported Affiliation City: Not reported Affiliation State: Not reported Affiliation Country: Not reported Affiliation Zip: Not reported

MAP FINDINGS Map ID

Direction Distance

EDR ID Number Elevation Site Database(s) **EPA ID Number**

BOW TIE CLEANERS (Continued)

1000133896

Affiliation Phone: Not reported

Affiliation Type Desc: Identification Signer Entity Name: YOUNG RAE RO **Entity Title: OWNER** Affiliation Address: Not reported Affiliation City: Not reported Affiliation State: Not reported Affiliation Country: Not reported Affiliation Zip: Not reported Affiliation Phone: Not reported

Affiliation Type Desc: Regional Board Caseworker

Entity Name: CHRISTINA HUMPHREYS - LOS ANGELES RWQCB (REGION 4)

Entity Title: Not reported

Affiliation Address: 320 West 4th Street, Suite 200

Affiliation City: LOS ANGELES

Affiliation State: CA

Affiliation Country: Not reported Affiliation Zip: Not reported Affiliation Phone: 2135766697

Affiliation Type Desc: **CUPA District**

Entity Name: Los Angeles County Fire

Entity Title: Not reported

Affiliation Address: 5825 Rickenbacker Road

Affiliation City: Commerce

Affiliation State: CA

Affiliation Country: Not reported 90040-3027 Affiliation Zip: Affiliation Phone: (323) 890-4045

Affiliation Type Desc: Facility Mailing Address **Entity Name:** Mailing Address Entity Title: Not reported

Affiliation Address: 458 FOOTHILL BLVD Affiliation City: LA CANADA-FLINT

Affiliation State: CA

Not reported Affiliation Country: Affiliation Zip: 91011 Affiliation Phone: Not reported

Affiliation Type Desc: Operator

YOUNG RAE RO Entity Name: Entity Title: Not reported Affiliation Address: Not reported Affiliation City: Not reported Affiliation State: Not reported Affiliation Country: Not reported Affiliation Zip: Not reported Affiliation Phone: (818) 790-3998

Affiliation Type Desc: **Environmental Contact** Entity Name: YOUNG RAE RO Entity Title: Not reported

Affiliation Address: 458 FOOTHILL BLVD. Affiliation City: LA CANADA FLINTRIDGE

MAP FINDINGS Map ID Direction

Distance

EDR ID Number Elevation Site Database(s) **EPA ID Number**

BOW TIE CLEANERS (Continued)

1000133896

Affiliation State: CA

Not reported Affiliation Country: Affiliation Zip: 91011 Affiliation Phone: Not reported

Affiliation Type Desc: Legal Owner YOUNG RAE RO Entity Name: Entity Title: Not reported

Affiliation Address: 458 FOOTHILL BLVD Affiliation City: LA CANADA FLINTRIDGE

Affiliation State: CA

Affiliation Country: **United States** Affiliation Zip: 91011 Affiliation Phone: (818) 790-3998

BOW TIE CLEANERS Name: Address: 458 FOOTHILL BLVD

City,State,Zip: LA CANADA FLINTRIDGE, CA 91011

99729 Site ID: CERS ID: 10290157

CERS Description: Chemical Storage Facilities

Evaluation:

Compliance Evaluation Inspection Eval General Type:

05-31-2017 Eval Date: Violations Found: No

Routine done by local agency Eval Type:

Eval Notes: Not reported

Eval Division: Los Angeles County Fire Department

Eval Program: HW Eval Source: **CERS**

Compliance Evaluation Inspection Eval General Type:

04-04-2014 Eval Date:

Violations Found: No

Eval Type: Routine done by local agency

Eval Notes: Not reported

Eval Division: Los Angeles County Fire Department

Eval Program: HW Eval Source: **CERS**

Eval General Type: Compliance Evaluation Inspection

Eval Date: 05-31-2017 Violations Found: No

Eval Type: Routine done by local agency

Eval Notes: Not reported

Eval Division: Los Angeles County Fire Department

HMRRP Eval Program: **CERS** Eval Source:

Eval General Type: Compliance Evaluation Inspection

04-04-2014 Eval Date:

Violations Found: No

Eval Type: Routine done by local agency

Eval Notes: Not reported

Eval Division: Los Angeles County Fire Department

HMRRP Eval Program:

Distance

Elevation Site Database(s) EPA ID Number

BOW TIE CLEANERS (Continued)

1000133896

EDR ID Number

Eval Source: CERS

Coordinates:

Site ID: 99729

Facility Name: BOW TIE CLEANERS

Env Int Type Code: HWG
Program ID: 10290157
Coord Name: Not reported

Ref Point Type Desc: Center of a facility or station.

Latitude: 34.198910 Longitude: -118.188310

Affiliation:

Affiliation Type Desc: **Document Preparer** Entity Name: HEE JOON LEE Entity Title: Not reported Affiliation Address: Not reported Affiliation City: Not reported Not reported Affiliation State: Affiliation Country: Not reported Affiliation Zip: Not reported Affiliation Phone: Not reported

Affiliation Type Desc: Parent Corporation
Entity Name: BOW TIE CLEANERS

Entity Title: Not reported
Affiliation Address: Not reported
Affiliation City: Not reported
Affiliation State: Not reported
Affiliation Country: Not reported
Affiliation Zip: Not reported
Affiliation Phone: Not reported

Affiliation Type Desc: Identification Signer Entity Name: YOUNG RAE RO

Entity Title: OWNER
Affiliation Address: Not reported
Affiliation City: Not reported
Affiliation State: Not reported
Affiliation Country: Not reported
Affiliation Zip: Not reported
Affiliation Phone: Not reported

Affiliation Type Desc: Regional Board Caseworker

Entity Name: CHRISTINA HUMPHREYS - LOS ANGELES RWQCB (REGION 4)

Entity Title: Not reported

Affiliation Address: 320 West 4th Street, Suite 200

Affiliation City: LOS ANGELES

Affiliation State: CA

Affiliation Country: Not reported Affiliation Zip: Not reported Affiliation Phone: 2135766697

Affiliation Type Desc: CUPA District

Entity Name: Los Angeles County Fire

Entity Title: Not reported

Distance

Elevation Site Database(s) EPA ID Number

BOW TIE CLEANERS (Continued)

1000133896

EDR ID Number

Affiliation Address: 5825 Rickenbacker Road

Affiliation City: Commerce

Affiliation State: CA

Affiliation Country: Not reported
Affiliation Zip: 90040-3027
Affiliation Phone: (323) 890-4045

Affiliation Type Desc: Facility Mailing Address
Entity Name: Mailing Address
Entity Title: Not reported

Affiliation Address: 458 FOOTHILL BLVD Affiliation City: LA CANADA-FLINT

Affiliation State: CA

Affiliation Country: Not reported
Affiliation Zip: 91011
Affiliation Phone: Not reported

Affiliation Type Desc: Operator

YOUNG RAE RO Entity Name: Entity Title: Not reported Affiliation Address: Not reported Affiliation City: Not reported Affiliation State: Not reported Affiliation Country: Not reported Not reported Affiliation Zip: Affiliation Phone: (818) 790-3998

Affiliation Type Desc: Environmental Contact
Entity Name: YOUNG RAE RO
Entity Title: Not reported

Affiliation Address: 458 FOOTHILL BLVD.
Affiliation City: LA CANADA FLINTRIDGE

Affiliation State: CA

Affiliation Country: Not reported
Affiliation Zip: 91011
Affiliation Phone: Not reported

Affiliation Type Desc: Legal Owner
Entity Name: YOUNG RAE RO
Entity Title: Not reported

Affiliation Address: 458 FOOTHILL BLVD
Affiliation City: LA CANADA FLINTRIDGE

Affiliation State: CA

Affiliation Country: United States
Affiliation Zip: 91011

Affiliation Phone: (818) 790-3998

MAP FINDINGS Map ID

Direction Distance

EDR ID Number Elevation Site Database(s) **EPA ID Number**

F56 **BOWTIE CLEANERS, HEE SOOK HUH DBA DRYCLEANERS** S121695438 **ESE**

458 FOOTHILL BLVD N/A

1/8-1/4 LA CANADA, CA 91011

0.179 mi.

943 ft. Site 7 of 13 in cluster F

DRYCLEAN SOUTH COAST: Relative:

Lower BOWTIE CLEANERS, HEE SOOK HUH DBA Name:

458 FOOTHILL BLVD Address: Actual: LA CANADA, CA 91011 City,State,Zip: 1190 ft.

Facility ID: 140114 Application Number: 427685 Permit Number: F67750 Status:

HEE SOOK HUH Representative Name: Representative Telephone: 818 7903998 Permit Status: **INACTIVE BCAT Number:** 000603

BCAT Description: DRY CLEANING, DRY-TO-DRY NV, W/SIC, PERC

CCAT Number: Not reported **CCAT Description:** Not reported 390.50201416 UTM East: UTM North: 3784.657959

F57 **BOW TIE CLEANING & LAUNDRY** SEMS-ARCHIVE 1015732881 CAD981672660 **ESE 458 FOOTHILL BOULEVARD** RCRA-SQG

1/8-1/4 0.179 mi.

Site 8 of 13 in cluster F 943 ft.

SEMS Archive: Relative:

LA CANADA, CA 91011

Lower Site ID: 0905746 EPA ID: CAD981672660 Actual: Cong District: Not reported 1190 ft. FIPS Code: 06037

FF:

NPL: Not on the NPL

Non NPL Status: NFRAP-Site does not qualify for the NPL based on existing information

SEMS Archive Detail:

09 Region: 0905746 Site ID: EPA ID: CAD981672660

Site Name: **BOW TIE CLEANING & LAUNDRY**

NPL: Ν FF: Ν OU: 00 Action Code:

Action Name: ARCH SITE SEQ: Start Date: Not reported 2003-06-12 04:00:00 Finish Date: Qual: Not reported **Current Action Lead:** EPA Perf In-Hse

Region: 09 Site ID: 0905746 EPA ID: CAD981672660

Site Name: **BOW TIE CLEANING & LAUNDRY**

NPL: Ν **HAZNET**

MAP FINDINGS Map ID

Direction Distance

EDR ID Number Elevation Site Database(s) **EPA ID Number**

BOW TIE CLEANING & LAUNDRY (Continued)

1015732881

FF: Ν OU: 00 Action Code: DS Action Name: **DISCVRY**

SEQ:

Start Date: 2000-11-22 05:00:00 2000-11-22 05:00:00 Finish Date: Qual: Not reported Current Action Lead: **EPA Perf**

Region: 09 Site ID: 0905746 EPA ID: CAD981672660

Site Name: **BOW TIE CLEANING & LAUNDRY**

NPL: FF: N OU: 00 Action Code: PΑ Action Name: PΑ SEQ:

Start Date: 2002-10-01 04:00:00 Finish Date: 2003-03-14 05:00:00

Qual:

Current Action Lead: EPA Perf

RCRA-SQG:

Date form received by agency: 11/12/1998

Facility name: **BOW TIE CLEANERS** Facility address: 458 FOOTHILL BLVD LA CANADA, CA 91011

EPA ID: CAD981672660 Contact: YI YUNMU

Contact address: 458 FOOTHILL BLVD LA CANADA, CA 91011

Contact country: US

Contact telephone: 818-790-3998 Contact email: Not reported

EPA Region: 09 Land type: Private

Classification: Small Small Quantity Generator

Description: Handler: generates more than 100 and less than 1000 kg of hazardous

waste during any calendar month and accumulates less than 6000 kg of hazardous waste at any time; or generates 100 kg or less of hazardous waste during any calendar month, and accumulates more than 1000 kg of

hazardous waste at any time

Owner/Operator Summary:

Owner/operator name: YUNMU YI

458 FOOTHILL BLVD Owner/operator address: LA CANADA, CA 91011

Owner/operator country: Not reported Owner/operator telephone: 818-790-3998 Owner/operator email: Not reported Owner/operator fax: Not reported Owner/operator extension: Not reported

Direction Distance Elevation

vation Site Database(s) EPA ID Number

BOW TIE CLEANING & LAUNDRY (Continued)

1015732881

EDR ID Number

Legal status: Private
Owner/Operator Type: Owner
Owner/Op start date: Not reported
Owner/Op end date: Not reported

Owner/operator name: NOT REQUIRED Owner/operator address: NOT REQUIRED

NOT REQUIRED, ME 99999

Owner/operator country: Not reported Owner/operator telephone: 415-555-1212 Owner/operator email: Not reported Owner/operator fax: Not reported Owner/operator extension: Not reported Legal status: Private Owner/Operator Type: Operator Not reported Owner/Op start date: Owner/Op end date: Not reported

Handler Activities Summary:

U.S. importer of hazardous waste: No Mixed waste (haz. and radioactive): No Recycler of hazardous waste: No Transporter of hazardous waste: No Treater, storer or disposer of HW: No Underground injection activity: No On-site burner exemption: Nο Furnace exemption: No Used oil fuel burner: No Used oil processor: No User oil refiner: No Used oil fuel marketer to burner: Nο Used oil Specification marketer: No Used oil transfer facility: No Used oil transporter: No

Historical Generators:

Date form received by agency: 09/01/1996

Site name: BOW TIE CLEANERS
Classification: Small Quantity Generator

Hazardous Waste Summary:

. Waste code: D000
. Waste name: Not Defined

Waste code: D039

Waste name: TETRACHLOROETHYLENE

Waste code: F002

Waste name: THE FOLLOWING SPENT HALOGENATED SOLVENTS: TETRACHLOROETHYLENE,

METHYLENE CHLORIDE, TRICHLOROETHYLENE, 1,1,1-TRICHLOROETHANE,

CHLOROBENZENE, 1,1,2-TRICHLORO-1,2,2-TRIFLUOROETHANE,

ORTHO-DICHLOROBENZENE, TRICHLOROFLUOROMETHANE, AND 1,1,2,

TRICHLOROETHANE; ALL SPENT SOLVENT MIXTURES/BLENDS CONTAINING, BEFORE USE, A TOTAL OF TEN PERCENT OR MORE (BY VOLUME) OF ONE OR MORE OF THE ABOVE HALOGENATED SOLVENTS OR THOSE SOLVENTS LISTED IN F001, F004, AND

Direction Distance

Elevation Site Database(s) EPA ID Number

BOW TIE CLEANING & LAUNDRY (Continued)

1015732881

EDR ID Number

F005; AND STILL BOTTOMS FROM THE RECOVERY OF THESE SPENT SOLVENTS AND SPENT SOLVENT MIXTURES.

Violation Status: No violations found

Evaluation Action Summary:

Evaluation date: 08/26/1994

Evaluation: COMPLIANCE EVALUATION INSPECTION ON-SITE

Area of violation: Not reported

Date achieved compliance: Not reported

Evaluation lead agency: State Contractor/Grantee

HAZNET:

Name: BOW TIE CLEANERS
Address: 458 FOOTHILL BLVD
City,State,Zip: LA CANADA, CA 910110000

Year: 2005

GEPAID: CAD981672660

Contact: CAROLYN VARIAN, OWNER

Telephone: 8187903998
Mailing Name: Not reported
Mailing Address: 458 FOOTHILL BLVD

Walling Address. 456 FOOTHILL BLVD

Mailing City, St, Zip: LA CANADA FLINTRIDGE, CA 910113503

Gen County: Los Angeles
TSD EPA ID: NVR000076158
TSD County: 99
Tons: Not reported

CA Waste Code:

Method: R01-Recycler Facility County: Los Angeles

Name: BOW TIE CLEANERS
Address: 458 FOOTHILL BLVD
City,State,Zip: LA CANADA, CA 910110000

Year: 2005

GEPAID: CAD981672660

Contact: CAROLYN VARIAN, OWNER

Telephone: 8187903998
Mailing Name: Not reported
Mailing Address: 458 FOOTHILL BLVD

Mailing City, St, Zip: LA CANADA FLINTRIDGE, CA 910113503

Gen County: Los Angeles TSD EPA ID: NVR000076158

TSD County: 99

Tons: Not reported

CA Waste Code: 134-Aqueous solution with total organic residues less than 10 percent

Method: R01-Recycler Facility County: Los Angeles

Name: BOW TIE CLEANERS
Address: 458 FOOTHILL BLVD
City,State,Zip: LA CANADA, CA 910110000

Year: 2005

GEPAID: CAD981672660

Contact: CAROLYN VARIAN, OWNER

Telephone: 8187903998 Mailing Name: Not reported

Direction Distance

EDR ID Number Elevation Site Database(s) **EPA ID Number**

BOW TIE CLEANING & LAUNDRY (Continued)

1015732881

Mailing Address: 458 FOOTHILL BLVD

LA CANADA FLINTRIDGE, CA 910113503 Mailing City, St, Zip:

Gen County: Los Angeles TSD EPA ID: NVR000076158

TSD County: 99 Tons: 0.22935

CA Waste Code: 211-Halogenated solvents (chloroforms, methyl chloride, perchloroethylene, etc)

Method: R01-Recycler Facility County: Los Angeles

Name: **BOW TIE CLEANERS** 458 FOOTHILL BLVD Address: City,State,Zip: LA CANADA, CA 910110000

2001 Year:

GEPAID: CAD981672660

Contact: CAROLYN VARIAN, OWNER

8187903998 Telephone: Mailing Name: Not reported

Mailing Address: 458 FOOTHILL BLVD

LA CANADA FLINTRIDGE, CA 910113503 Mailing City, St, Zip:

Gen County: Los Angeles TSD EPA ID: CAD008302903 TSD County: Los Angeles

Tons:

CA Waste Code: 211-Halogenated solvents (chloroforms, methyl chloride, perchloroethylene, etc)

Method:

Facility County: Los Angeles

BOW TIE CLEANERS Name: 458 FOOTHILL BLVD Address: City,State,Zip: LA CANADA, CA 910110000

Year: 2001

GEPAID: CAD981672660

Contact: CAROLYN VARIAN, OWNER

Telephone: 8187903998 Mailing Name: Not reported Mailing Address: 458 FOOTHILL BLVD

Mailing City, St, Zip: LA CANADA FLINTRIDGE, CA 910113503

Gen County: Los Angeles TSD EPA ID: CAD008302903 TSD County: Los Angeles

Tons: 0.06

CA Waste Code: 211-Halogenated solvents (chloroforms, methyl chloride, perchloroethylene, etc)

Method: H01-Transfer Station

Los Angeles Facility County:

> Click this hyperlink while viewing on your computer to access 13 additional CA_HAZNET: record(s) in the EDR Site Report.

Direction Distance

Distance Elevation Site EDR ID Number

EDR ID Number

EPA ID Number

F58 BOW-TIE CLEANERS RCRA NonGen / NLR 1024814328
ESE 458 FOOTHILL BLVD CAL000308557

1/8-1/4 LA CANADA, CA 91011

0.179 mi.

943 ft. Site 9 of 13 in cluster F

Relative: RCRA NonGen / NLR:

Lower Date form received by agency: 06/30/2006

Actual: Facility name: BOW-TIE CLEANERS
1190 ft. Facility address: 458 FOOTHILL BLVD

LA CANADA, CA 91011 EPA ID: CAL000308557

Contact: YOUNGRAE RO
Contact address: 458 FOOTHILL BLVD

LA CANADA, CA 91011-0000

Contact country: Not reported Contact telephone: 818-790-3998

Contact email: BOWTIE458@GMAIL.COM

EPA Region: 09

Classification: Non-Generator

Description: Handler: Non-Generators do not presently generate hazardous waste

Owner/Operator Summary:

Owner/operator name: YOUNG R RO
Owner/operator address: 458 FOOTHILL BLVD
LA CANADA, CA 91011

Owner/operator country:
Owner/operator telephone:
Owner/operator email:
Owner/operator fax:
Owner/operator extension:
Legal status:

Not reported
Not reported
Not reported
Other

Owner/Operator Type: Owner
Owner/Op start date: Not reported
Owner/Op end date: Not reported

Owner/operator name: YOUNGRAE RO
Owner/operator address: 458 FOOTHILL BLVD
LA CANADA, CA 91011

Owner/operator country: Not reported 818-790-3998 Owner/operator telephone: Owner/operator email: Not reported Owner/operator fax: Not reported Owner/operator extension: Not reported Legal status: Other Operator Owner/Operator Type: Owner/Op start date: Not reported Owner/Op end date: Not reported

Handler Activities Summary:

U.S. importer of hazardous waste: No Mixed waste (haz. and radioactive): No Recycler of hazardous waste: No Transporter of hazardous waste: Yes Treater, storer or disposer of HW: No Underground injection activity: No On-site burner exemption: No Furnace exemption: No

MAP FINDINGS Map ID

Direction Distance

EDR ID Number Elevation Site Database(s) **EPA ID Number**

BOW-TIE CLEANERS (Continued)

Used oil fuel burner: No Used oil processor: No User oil refiner: No Used oil fuel marketer to burner: No Used oil Specification marketer: No Used oil transfer facility: No Used oil transporter: No

Violation Status: No violations found

F59 **BOW-TIE CLEANING & LAUNDRY** DRYCLEANERS S121696971 N/A

458 FOOTHILL BLVD ESE

1/8-1/4 LA CANADA FLINTRIDGE, CA 91011

0.179 mi.

943 ft. Site 10 of 13 in cluster F

DRYCLEAN SOUTH COAST: Relative: Lower Name: **BOW-TIE CLEANING & LAUNDRY**

Address: 458 FOOTHILL BLVD Actual:

LA CANADA FLINTRIDGE, CA 91011 1190 ft. City,State,Zip:

Facility ID: 21642 **Application Number:** 134356 Permit Number: M46555 Status:

Representative Name: **CAROLYN VARIAN** Representative Telephone: 818 7903998 **INACTIVE** Permit Status: **BCAT Number:** 000234

BCAT Description: DRY CLEANING EQUIP PERCHLOROETHYLENE

CCAT Number: 02

CCAT Description: ADSORBER (DRY CLEANING) REGENERATIVE

UTM East: 391.25 3783.6499023 UTM North:

BOW-TIE CLEANING & LAUNDRY Name:

Address: 458 FOOTHILL BLVD

City,State,Zip: LA CANADA FLINTRIDGE, CA 91011

Facility ID: 21642 **Application Number:** C43325 Permit Number: M26696 Status:

Representative Name: **CAROLYN VARIAN** Representative Telephone: 818 7903998 Permit Status: **INACTIVE BCAT Number:** 000234

DRY CLEANING EQUIP PERCHLOROETHYLENE **BCAT Description:**

CCAT Number:

ADSORBER (DRY CLEANING) REGENERATIVE **CCAT Description:**

UTM East: 391.25 3783.6499023 **UTM North:**

Name: **BOW-TIE CLEANING & LAUNDRY**

Address: 458 FOOTHILL BLVD

LA CANADA FLINTRIDGE, CA 91011 City,State,Zip:

Facility ID: 21642 **Application Number:** 152088 Permit Number: M56758

Status:

Representative Name: **CAROLYN VARIAN** 1024814328

MAP FINDINGS Map ID

Direction Distance

EDR ID Number Elevation Site Database(s) **EPA ID Number**

BOW-TIE CLEANING & LAUNDRY (Continued)

S121696971

Representative Telephone: 818 7903998 INACTIVE Permit Status: **BCAT Number:** 000234

BCAT Description: DRY CLEANING EQUIP PERCHLOROETHYLENE

CCAT Number:

CCAT Description: ADSORBER (DRY CLEANING) REGENERATIVE

UTM East: 391.25 UTM North: 3783.6499023

F60 **BOW TIE CLEANERS, YOUNG RAE RO DBA** DRYCLEANERS \$121695857 **ESE** N/A

458 FOOTHILL BLVD

1/8-1/4 LA CANADA, CA 91011

0.179 mi.

Site 11 of 13 in cluster F 943 ft.

DRYCLEAN SOUTH COAST: Relative:

Lower Name: BOW TIE CLEANERS, YOUNG RAE RO DBA

Address: 458 FOOTHILL BLVD Actual: LA CANADA, CA 91011 1190 ft. City,State,Zip:

Facility ID: 147232 Application Number: 453585 Permit Number: F81885 Status:

YOUNG RAE RO Representative Name: Representative Telephone: 818 7903998 Permit Status: **INACTIVE BCAT Number:** 000603

DRY CLEANING, DRY-TO-DRY NV, W/SIC, PERC **BCAT Description:**

CCAT Number: Not reported **CCAT Description:** Not reported **UTM East:** 390.50201416 UTM North: 3784.657959

BOW TIE CLEANERS, YOUNG RAE RO DBA Name:

Address: 458 FOOTHILL BLVD City,State,Zip: LA CANADA, CA 91011

Facility ID: 147232 **Application Number:** 467805 Permit Number: F89574 Status:

Representative Name: YOUNG RAE RO Representative Telephone: 818 7903998 **ACTIVE** Permit Status: **BCAT Number:** 000603

BCAT Description: DRY CLEANING, DRY-TO-DRY NV, W/SIC, PERC

CCAT Number: Not reported Not reported **CCAT Description:** 390.50201416 **UTM East:** 3784.657959 **UTM North:**

Direction Distance

Distance Elevation Site EDR ID Number

EDR ID Number

EPA ID Number

F61 LA CANADA TIRE RCRA NonGen / NLR 1024875602
ESE 459 FOOTHILL BLVD CAL913403331

1/8-1/4 LA CANADA, CA 91011

0.193 mi.

1018 ft. Site 12 of 13 in cluster F
Relative: RCRA NonGen / NLR:

LowerDate form received by agency: 12/06/1991Actual:Facility name:LA CANADA TIRE1191 ft.Facility address:459 FOOTHILL BLVD

LA CANADA, CA 91011-0000

EPA ID: CAL913403331
Contact: PAUL BOBZIN
Contact address: 459 FOOTHILL BL

LA CANADA, CA 91011

Contact country: Not reported Contact telephone: 818-521-3726

Contact email: PBOBZIN459@GMAIL.COM

EPA Region: 09

Classification: Non-Generator

Description: Handler: Non-Generators do not presently generate hazardous waste

Owner/Operator Summary:

Owner/operator name: PAUL BOBZIN
Owner/operator address: 459 FOOTHILL BL
LA CANADA, CA 91011

Owner/operator country: Not reported Owner/operator telephone: 818-521-3726 Owner/operator email: Not reported Owner/operator fax: Not reported Owner/operator extension: Not reported Legal status: Other Owner/Operator Type: Operator Owner/Op start date: Not reported

Owner/Op end date: Not reported

Owner/operator name: PAUL BOBZIN

Owner/operator address: 3840 KESWICK RD LA CANADA, CA 91011

Owner/operator country:

Owner/operator telephone:

Owner/operator email:

Owner/operator fax:

Owner/operator extension:

Legal status:

Owner/Operator Type:

Not reported

Not reported

Not reported

Other

Owner

Owner/Op start date: Not reported Owner/Op end date: Not reported

Handler Activities Summary:

U.S. importer of hazardous waste: No Mixed waste (haz. and radioactive): No Recycler of hazardous waste: No Transporter of hazardous waste: Yes Treater, storer or disposer of HW: No Underground injection activity: No On-site burner exemption: No Furnace exemption: No

Direction Distance

Distance Elevation Site EDR ID Number

EDR ID Number

EPA ID Number

LA CANADA TIRE (Continued) 1024875602

Used oil fuel burner:

Used oil processor:

User oil refiner:

Used oil fuel marketer to burner:

Used oil Specification marketer:

Used oil transfer facility:

Used oil transporter:

No

Used oil transporter:

No

Violation Status: No violations found

F62 LA CANADA FIRESTONE LUST \$104912980

ESE 459 FOOTHILL BLVD CERS HAZ WASTE N/A

1/8-1/4 LA CANADA FLINTRIDGE, CA 91011 LOS ANGELES CO. HMS 0.193 mi.

1018 ft. Site 13 of 13 in cluster F

 Relative:
 LUST:

 Lower
 Name:
 LA CANADA FIRESTONE

 Actual:
 Address:
 459 FOOTHILL BLVD

1191 ft. City, State, Zip: LA CANADA FLINTRIDGE, CA 91011

Lead Agency: LOS ANGELES RWQCB (REGION 4)
Case Type: LUST Cleanup Site

Geo Track: http://geotracker.waterboards.ca.gov/profile_report.asp?global_id=T0603723047

Global Id: T0603723047
Latitude: 34.199107
Longitude: -118.188333

Status: Completed - Case Closed

 Status Date:
 02/27/2018

 Case Worker:
 NB

 RB Case Number:
 R-25707

Local Agency: LOS ANGELES COUNTY

File Location: Regional Board Local Case Number: Not reported

Potential Media Affect: Soil

Potential Contaminants of Concern: Waste Oil / Motor / Hydraulic / Lubricating

Site History: Not reported

LUST:

Global Id: T0603723047

Contact Type: Local Agency Caseworker
Contact Name: ABIGAIL FLORES
Organization Name: LOS ANGELES COUNTY
Address: 900 S. FREMONT AVE.

City: ALHAMBRA
Email: Not reported
Phone Number: Not reported

Global Id: T0603723047

Contact Type: Regional Board Caseworker

Contact Name: NHAN BAO

Organization Name: LOS ANGELES RWQCB (REGION 4)
Address: 320 WEST 4TH STREET, SUITE 200

City: LOS ANGELES

Email: nbao@waterboards.ca.gov

Phone Number: 2135766703

LUST:

Global Id: T0603723047
Action Type: ENFORCEMENT

Direction Distance

Elevation Site Database(s) EPA ID Number

LA CANADA FIRESTONE (Continued)

S104912980

EDR ID Number

Date: 05/26/2009

Action: Referral to Regional Board

 Global Id:
 T0603723047

 Action Type:
 ENFORCEMENT

 Date:
 09/29/2009

 Action:
 Staff Letter

 Global Id:
 T0603723047

 Action Type:
 RESPONSE

 Date:
 03/07/2016

Action: Other Report / Document

 Global Id:
 T0603723047

 Action Type:
 RESPONSE

 Date:
 01/29/2016

Action: Other Report / Document

 Global Id:
 T0603723047

 Action Type:
 ENFORCEMENT

 Date:
 04/19/2005

 Action:
 * No Action

Global Id: T0603723047
Action Type: ENFORCEMENT
Date: 01/05/2016

Action: Health and Safety Code Section 25296.10(c)

 Global Id:
 T0603723047

 Action Type:
 Other

 Date:
 05/28/1998

 Action:
 Leak Discovery

 Global Id:
 T0603723047

 Action Type:
 REMEDIATION

 Date:
 04/10/1998

Action: Permeable Reactive Barrier

 Global Id:
 T0603723047

 Action Type:
 Other

 Date:
 05/08/2000

 Action:
 Leak Reported

 Global Id:
 T0603723047

 Action Type:
 ENFORCEMENT

 Date:
 09/01/2017

Action: Notification - Preclosure

 Global Id:
 T0603723047

 Action Type:
 ENFORCEMENT

 Date:
 02/27/2018

Action: Closure/No Further Action Letter

 Global Id:
 T0603723047

 Action Type:
 RESPONSE

 Date:
 10/30/2009

Action: Other Report / Document

Direction Distance Elevation

ation Site Database(s) EPA ID Number

LA CANADA FIRESTONE (Continued)

S104912980

EDR ID Number

LUST:

Global Id: T0603723047

Status: Open - Case Begin Date

Status Date: 05/28/1998

 Global Id:
 T0603723047

 Status:
 Open - Referred

 Status Date:
 05/26/2009

Global Id: T0603723047

Status: Open - Site Assessment

Status Date: 09/29/2009

Global Id: T0603723047

Status: Open - Eligible for Closure

Status Date: 06/09/2017

Global Id: T0603723047

Status: Completed - Case Closed

Status Date: 02/27/2018

CERS HAZ WASTE:

Site ID: 42412 CERS ID: 10292104

Name: LA CANADA FIRESTONE Address: 459 FOOTHILL BLVD

City, State, Zip: LA CANADA FLINTRIDGE, CA 91011

CERS Description: Hazardous Waste Generator

Violations:

Site ID: 42412

Site Name: LA CANADA FIRESTONE

Violation Date: 12-06-2016

Citation: HSC 6.95 25508(a)(1) - California Health and Safety Code, Chapter

6.95, Section(s) 25508(a)(1)

Violation Description: Failure to complete and electronically submit a site map with all

required content.

Violation Notes: Returned to compliance on 02/16/2017. OBSERVATION: The annotated site

map submitted to the CUPA does not include scale of map, location and names of adjacent streets, location of hazardous materials, location of emergency response equipment, and all required information listed in CERS for site maps. CORRECTIVE ACTION: Revise the annotated Site

Map to include all required content and submit electronically in the

California Environmental Reporting System (CERS).

Violation Division: Los Angeles County Fire Department

Violation Program: HMRRP Violation Source: CERS

Site ID: 42412

Site Name: LA CANADA FIRESTONE

Violation Date: 12-06-2016

Citation: HSC 6.95 25508(a)(1) - California Health and Safety Code, Chapter

6.95, Section(s) 25508(a)(1)

Violation Description: Failure to complete and electronically submit hazardous material

inventory information for all reportable hazardous materials on site

at or above reportable quantities.

Direction Distance

Elevation Site Database(s) EPA ID Number

LA CANADA FIRESTONE (Continued)

S104912980

EDR ID Number

Violation Notes: Returned to compliance on 02/16/2017. OBSERVATION: The facility has

not submitted the Hazardous Materials Inventory Chemical Description page for 1 x 275 gallon AST and 1 x 55 gallon drum of waste oil, 5 x 55 gallon ATF, 2 x 55 gallon used oil filters and any hazardous materials of 55 gallons or more to the CUPA. CORRECTIVE ACTION: Complete and submit the Hazardous Materials Inventory Chemical Description page for all materials listed above electronically in the

California Environmental Reporting System (CERS).

Violation Division: Los Angeles County Fire Department

Violation Program: HMRRP Violation Source: CERS

Evaluation:

Eval General Type: Other/Unknown Eval Date: 01-26-2017

Violations Found: No

Eval Type: Other, not routine, done by local agency

Eval Notes: Not reported

Eval Division: Los Angeles County Fire Department

Eval Program: HMRRP Eval Source: CERS

Eval General Type: Compliance Evaluation Inspection

Eval Date: 10-23-2013

Violations Found: No

Eval Type: Routine done by local agency

Eval Notes: LaCanada Firestone

Eval Division: Los Angeles County Fire Department

Eval Program: HMRRP Eval Source: CERS

Eval General Type: Compliance Evaluation Inspection

Eval Date: 10-23-2013

Violations Found: No

Eval Type: Routine done by local agency

Eval Notes: LaCanada Firestone

Eval Division: Los Angeles County Fire Department

Eval Program: HW
Eval Source: CERS

Eval General Type: Compliance Evaluation Inspection

Eval Date: 12-06-2016 Violations Found: Yes

Eval Type: Routine done by local agency

Eval Notes: Mike Cadena

Eval Division: Los Angeles County Fire Department

Eval Program: HMRRP Eval Source: CERS

Eval General Type: Compliance Evaluation Inspection

Eval Date: 10-23-2013

Violations Found: No

Eval Type: Routine done by local agency

Eval Notes: Not reported

Eval Division: Los Angeles County Fire Department

Eval Program: HMRRP Eval Source: CERS

Distance

Elevation Site Database(s) EPA ID Number

LA CANADA FIRESTONE (Continued)

S104912980

EDR ID Number

Eval General Type: Compliance Evaluation Inspection

Eval Date: 12-06-2016

Violations Found: No

Eval Type: Routine done by local agency

Eval Notes: Mikie Cadena

Eval Division: Los Angeles County Fire Department

Eval Program: HW
Eval Source: CERS

Eval General Type: Compliance Evaluation Inspection

Eval Date: 10-23-2013

Violations Found: No

Eval Type: Routine done by local agency

Eval Notes: Not reported

Eval Division: Los Angeles County Fire Department

Eval Program: HW
Eval Source: CERS

Coordinates:

Site ID: 42412

Facility Name: LA CANADA FIRESTONE

Env Int Type Code: HWG
Program ID: 10292104
Coord Name: Not reported

Ref Point Type Desc: Center of a facility or station.

Latitude: 34.199080 Longitude: -118.188260

Affiliation:

Affiliation Type Desc: CUPA District

Entity Name: Los Angeles County Fire

Entity Title: Not reported

Affiliation Address: 5825 Rickenbacker Road

Affiliation City: Commerce
Affiliation State: CA

Affiliation Country: Not reported
Affiliation Zip: 90040-3027
Affiliation Phone: (323) 890-4045

Document Preparer Affiliation Type Desc: Entity Name: PAUL BOBZIN **Entity Title:** Not reported Not reported Affiliation Address: Affiliation City: Not reported Affiliation State: Not reported Affiliation Country: Not reported Affiliation Zip: Not reported Affiliation Phone: Not reported

Affiliation Type Desc: Parent Corporation
Entity Name: LA CANADA FIRESTONE

Entity Title: Not reported Affiliation Address: Not reported Affiliation City: Not reported Affiliation State: Not reported Affiliation Country: Not reported

Distance

Elevation Site Database(s) EPA ID Number

LA CANADA FIRESTONE (Continued)

S104912980

EDR ID Number

Affiliation Zip: Not reported
Affiliation Phone: Not reported

Affiliation Type Desc: Facility Mailing Address
Entity Name: Mailing Address
Entity Title: Not reported
Affiliation Address: 3840 KESWICK RD
Affiliation City: LA CANADA FLINTRE

Affiliation State: CA

Affiliation Country: Not reported
Affiliation Zip: 91011
Affiliation Phone: Not reported

Affiliation Type Desc: Identification Signer PAUL A BOBZIN Entity Name: Entity Title: **PRESIDENT** Affiliation Address: Not reported Affiliation City: Not reported Affiliation State: Not reported Affiliation Country: Not reported Affiliation Zip: Not reported Affiliation Phone: Not reported

Affiliation Type Desc: Operator PAUL BOBZIN Entity Name: Not reported Entity Title: Affiliation Address: Not reported Affiliation City: Not reported Affiliation State: Not reported Affiliation Country: Not reported Affiliation Zip: Not reported Affiliation Phone: (818) 521-3726

Affiliation Type Desc: Local Agency Caseworker

Entity Name: ABIGAIL FLORES - LOS ANGELES COUNTY

Entity Title: Not reported

Affiliation Address: 900 S. FREMONT AVE.

Affiliation City: ALHAMBRA

Affiliation State: CA

Affiliation Country: Not reported
Affiliation Zip: Not reported
Affiliation Phone: Not reported

Affiliation Type Desc: Regional Board Caseworker

Entity Name: NHAN BAO - LOS ANGELES RWQCB (REGION 4)

Entity Title: Not reported

Affiliation Address: 320 WEST 4TH STREET, SUITE 200

Affiliation City: LOS ANGELES

Affiliation State: CA

Affiliation Country: Not reported Affiliation Zip: Not reported Affiliation Phone: 2135766703

Affiliation Type Desc: Environmental Contact

Entity Name: PAUL BOBZIN
Entity Title: Not reported
Affiliation Address: 3840 Keswick Rd.

MAP FINDINGS Map ID

Direction Distance

EDR ID Number Elevation Site Database(s) **EPA ID Number**

LA CANADA FIRESTONE (Continued)

S104912980

Affiliation City: La Canada Affiliation State: CA Affiliation Country: Not reported Affiliation Zip: 91011 Affiliation Phone: Not reported

Affiliation Type Desc: Legal Owner Entity Name: PAUL A BOBZIN Entity Title: Not reported Affiliation Address: 3840 KESWICK RD LA CANADA FLINTRE Affiliation City:

Affiliation State: CA

Affiliation Country: **United States** Affiliation Zip: 91011 (818) 790-1228 Affiliation Phone:

Affiliation Type Desc: Property Owner PAUL BOBZIN **Entity Name:** Entity Title: Not reported Affiliation Address: 3840 KESWICK RD Affiliation City: LA CANADA Affiliation State: CA Affiliation Country: **United States** Affiliation Zip: 91011

(818) 790-1228 Affiliation Phone:

LOS ANGELES CO. HMS:

Name: LA CANADA FIRESTONE Address: 459 FOOTHILL BLVD

City,State,Zip: LA CANADA FLINTRIDGE, CA 91011

Region: LA Permit Category: T

Facility Id: 018388-025707 Facility Type: Facility Status: Removed Area: 3Z Permit Number: 000214625 Permit Status: Removed

LA CANADA FIRESTONE Name: Address: 459 FOOTHILL BLVD

City,State,Zip: LA CANADA FLINTRIDGE, CA 91011

Region: LA

Permit Category: Not reported Facility Id: 018388-028098 Facility Type: Not reported Facility Status: **OPEN** 3Z Area:

Permit Number: Not reported Permit Status: Not reported

CERS:

LA CANADA FIRESTONE Name: Address: 459 FOOTHILL BLVD

City,State,Zip: LA CANADA FLINTRIDGE, CA 91011

Direction Distance

Elevation Site Database(s) EPA ID Number

LA CANADA FIRESTONE (Continued)

S104912980

EDR ID Number

 Site ID:
 42412

 CERS ID:
 10292104

CERS Description: Chemical Storage Facilities

Violations:

Site ID: 42412

Site Name: LA CANADA FIRESTONE

Violation Date: 12-06-2016

Citation: HSC 6.95 25508(a)(1) - California Health and Safety Code, Chapter

6.95, Section(s) 25508(a)(1)

Violation Description: Failure to complete and electronically submit a site map with all

required content.

Violation Notes: Returned to compliance on 02/16/2017. OBSERVATION: The annotated site

map submitted to the CUPA does not include scale of map, location and names of adjacent streets, location of hazardous materials, location of emergency response equipment, and all required information listed in CERS for site maps. CORRECTIVE ACTION: Revise the annotated Site

Map to include all required content and submit electronically in the

California Environmental Reporting System (CERS).

Violation Division: Los Angeles County Fire Department

Violation Program: HMRRP
Violation Source: CERS

Site ID: 42412

Site Name: LA CANADA FIRESTONE

Violation Date: 12-06-2016

Citation: HSC 6.95 25508(a)(1) - California Health and Safety Code, Chapter

6.95, Section(s) 25508(a)(1)

Violation Description: Failure to complete and electronically submit hazardous material

inventory information for all reportable hazardous materials on site

at or above reportable quantities.

Violation Notes: Returned to compliance on 02/16/2017. OBSERVATION: The facility has

not submitted the Hazardous Materials Inventory Chemical Description page for 1 x 275 gallon AST and 1 x 55 gallon drum of waste oil, 5 x 55 gallon ATF, 2 x 55 gallon used oil filters and any hazardous materials of 55 gallons or more to the CUPA. CORRECTIVE ACTION: Complete and submit the Hazardous Materials Inventory Chemical Description page for all materials listed above electronically in the

California Environmental Reporting System (CERS).

Violation Division: Los Angeles County Fire Department

Violation Program: HMRRP
Violation Source: CERS

Evaluation:

Eval General Type: Other/Unknown Eval Date: 01-26-2017

Violations Found: No

Eval Type: Other, not routine, done by local agency

Eval Notes: Not reported

Eval Division: Los Angeles County Fire Department

Eval Program: HMRRP Eval Source: CERS

Eval General Type: Compliance Evaluation Inspection

Eval Date: 10-23-2013

Violations Found: No

Eval Type: Routine done by local agency

Direction Distance

Elevation Site Database(s) EPA ID Number

LA CANADA FIRESTONE (Continued)

S104912980

EDR ID Number

Eval Notes: LaCanada Firestone

Eval Division: Los Angeles County Fire Department

Eval Program: HMRRP Eval Source: CERS

Eval General Type: Compliance Evaluation Inspection

Eval Date: 10-23-2013 Violations Found: No

Eval Type: Routine done by local agency

Eval Notes: LaCanada Firestone

Eval Division: Los Angeles County Fire Department

Eval Program: HW
Eval Source: CERS

Eval General Type: Compliance Evaluation Inspection

Eval Date: 12-06-2016 Violations Found: Yes

Eval Type: Routine done by local agency

Eval Notes: Mike Cadena

Eval Division: Los Angeles County Fire Department

Eval Program: HMRRP Eval Source: CERS

Eval General Type: Compliance Evaluation Inspection

Eval Date: 10-23-2013

Violations Found: No

Eval Type: Routine done by local agency

Eval Notes: Not reported

Eval Division: Los Angeles County Fire Department

Eval Program: HMRRP Eval Source: CERS

Eval General Type: Compliance Evaluation Inspection

Eval Date: 12-06-2016

Violations Found: No

Eval Type: Routine done by local agency

Eval Notes: Mikie Cadena

Eval Division: Los Angeles County Fire Department

Eval Program: HW
Eval Source: CERS

Eval General Type: Compliance Evaluation Inspection

Eval Date: 10-23-2013

Violations Found: No

Eval Type: Routine done by local agency

Eval Notes: Not reported

Eval Division: Los Angeles County Fire Department

Eval Program: HW
Eval Source: CERS

Coordinates:

Site ID: 42412

Facility Name: LA CANADA FIRESTONE

Env Int Type Code: HWG
Program ID: 10292104
Coord Name: Not reported

Ref Point Type Desc: Center of a facility or station.

Distance

Elevation Site Database(s) EPA ID Number

LA CANADA FIRESTONE (Continued)

S104912980

EDR ID Number

Latitude: 34.199080 Longitude: -118.188260

Affiliation:

Affiliation Type Desc: CUPA District

Entity Name: Los Angeles County Fire

Entity Title: Not reported

Affiliation Address: 5825 Rickenbacker Road

Affiliation City: Commerce
Affiliation State: CA
Affiliation Country: Not reported
Affiliation Zip: 90040-3027
Affiliation Phone: (323) 890-4045

Affiliation Type Desc: **Document Preparer** PAUL BOBZIN Entity Name: Entity Title: Not reported Affiliation Address: Not reported Affiliation City: Not reported Affiliation State: Not reported Affiliation Country: Not reported Affiliation Zip: Not reported Affiliation Phone: Not reported

Affiliation Type Desc: Parent Corporation

Entity Name: LA CANADA FIRESTONE

Entity Title: Not reported
Affiliation Address: Not reported
Affiliation City: Not reported
Affiliation State: Not reported
Affiliation Country: Not reported
Affiliation Zip: Not reported
Affiliation Phone: Not reported

Affiliation Type Desc: Facility Mailing Address
Entity Name: Mailing Address
Entity Title: Not reported
Affiliation Address: 3840 KESWICK RD
Affiliation City: LA CANADA FLINTRE

Affiliation State: CA

Affiliation Country: Not reported
Affiliation Zip: 91011
Affiliation Phone: Not reported

Affiliation Type Desc: Identification Signer Entity Name: PAUL A BOBZIN **Entity Title: PRESIDENT** Affiliation Address: Not reported Not reported Affiliation City: Affiliation State: Not reported Affiliation Country: Not reported Affiliation Zip: Not reported Affiliation Phone: Not reported

Affiliation Type Desc:

Entity Name:

PAUL BOBZIN
Entity Title:

Not reported

Direction Distance

Elevation Site Database(s) EPA ID Number

LA CANADA FIRESTONE (Continued)

S104912980

EDR ID Number

Affiliation Address:

Affiliation City:

Affiliation State:

Affiliation Country:

Affiliation Country:

Affiliation Zip:

Affiliation Phone:

Not reported

Not reported

Not reported

(818) 521-3726

Affiliation Type Desc: Local Agency Caseworker

Entity Name: ABIGAIL FLORES - LOS ANGELES COUNTY

Entity Title: Not reported

Affiliation Address: 900 S. FREMONT AVE.

Affiliation City: ALHAMBRA

Affiliation State: CA

Affiliation Country: Not reported
Affiliation Zip: Not reported
Affiliation Phone: Not reported

Affiliation Type Desc: Regional Board Caseworker

Entity Name: NHAN BAO - LOS ANGELES RWQCB (REGION 4)

Entity Title: Not reported

Affiliation Address: 320 WEST 4TH STREET, SUITE 200

Affiliation City: LOS ANGELES
Affiliation State: CA

Affiliation Country: Not reported Affiliation Zip: Not reported Affiliation Phone: 2135766703

Affiliation Type Desc: Environmental Contact

Entity Name: PAUL BOBZIN
Entity Title: Not reported
Affiliation Address: 3840 Keswick Rd.

Affiliation City: La Canada

Affiliation State: CA

Affiliation Country: Not reported
Affiliation Zip: 91011
Affiliation Phone: Not reported

Affiliation Type Desc:

Entity Name:
Entity Title:
Affiliation Address:

Legal Owner
PAUL A BOBZIN
Not reported
3840 KESWICK RD

Affiliation City: LA CANADA FLINTRE

Affiliation State: CA

Affiliation Country: United States
Affiliation Zip: 91011

Affiliation Phone: (818) 790-1228

Affiliation Type Desc: Property Owner
Entity Name: PAUL BOBZIN
Entity Title: Not reported
Affiliation Address: 3840 KESWICK RD

Affiliation City: LA CANADA

Affiliation State: CA

Affiliation Country: United States
Affiliation Zip: 91011

Affiliation Phone: (818) 790-1228

Direction Distance

Elevation Site Database(s) EPA ID Number

LA CANADA FIRESTONE (Continued)

S104912980

EDR ID Number

Name: LA CANADA FIRESTONE Address: 459 FOOTHILL BLVD

City, State, Zip: LA CANADA FLINTRIDGE, CA 91011

Site ID: 42412 CERS ID: 70603723047

CERS Description: Leaking Underground Storage Tank Cleanup Site

Violations:

Site ID: 42412

Site Name: LA CANADA FIRESTONE

Violation Date: 12-06-2016

Citation: HSC 6.95 25508(a)(1) - California Health and Safety Code, Chapter

6.95, Section(s) 25508(a)(1)

Violation Description: Failure to complete and electronically submit a site map with all

required content.

Violation Notes: Returned to compliance on 02/16/2017. OBSERVATION: The annotated site

map submitted to the CUPA does not include scale of map, location and names of adjacent streets, location of hazardous materials, location of emergency response equipment, and all required information listed in CERS for site maps. CORRECTIVE ACTION: Revise the annotated Site

Map to include all required content and submit electronically in the

California Environmental Reporting System (CERS).

Violation Division: Los Angeles County Fire Department

Violation Program: HMRRP Violation Source: CERS

Site ID: 42412

Site Name: LA CANADA FIRESTONE

Violation Date: 12-06-2016

Citation: HSC 6.95 25508(a)(1) - California Health and Safety Code, Chapter

6.95, Section(s) 25508(a)(1)

Violation Description: Failure to complete and electronically submit hazardous material

inventory information for all reportable hazardous materials on site

at or above reportable quantities.

Violation Notes: Returned to compliance on 02/16/2017. OBSERVATION: The facility has

not submitted the Hazardous Materials Inventory Chemical Description page for 1 x 275 gallon AST and 1 x 55 gallon drum of waste oil, 5 x 55 gallon ATF, 2 x 55 gallon used oil filters and any hazardous materials of 55 gallons or more to the CUPA. CORRECTIVE ACTION: Complete and submit the Hazardous Materials Inventory Chemical Description page for all materials listed above electronically in the

California Environmental Reporting System (CERS).

Violation Division: Los Angeles County Fire Department

Violation Program: HMRRP Violation Source: CERS

Evaluation:

Eval General Type: Other/Unknown
Eval Date: 01-26-2017

Violations Found: No

Eval Type: Other, not routine, done by local agency

Eval Notes: Not reported

Eval Division: Los Angeles County Fire Department

Eval Program: HMRRP Eval Source: CERS

Eval General Type: Compliance Evaluation Inspection

Direction Distance

Elevation Site Database(s) EPA ID Number

LA CANADA FIRESTONE (Continued)

S104912980

EDR ID Number

Eval Date: 10-23-2013

Violations Found: No

Eval Type: Routine done by local agency

Eval Notes: LaCanada Firestone

Eval Division: Los Angeles County Fire Department

Eval Program: HMRRP Eval Source: CERS

Eval General Type: Compliance Evaluation Inspection

Eval Date: 10-23-2013

Violations Found: No

Eval Type: Routine done by local agency

Eval Notes: LaCanada Firestone

Eval Division: Los Angeles County Fire Department

Eval Program: HW
Eval Source: CERS

Eval General Type: Compliance Evaluation Inspection

Eval Date: 12-06-2016

Violations Found: Yes

Eval Type: Routine done by local agency

Eval Notes: Mike Cadena

Eval Division: Los Angeles County Fire Department

Eval Program: HMRRP Eval Source: CERS

Eval General Type: Compliance Evaluation Inspection

Eval Date: 10-23-2013

Violations Found: No

Eval Type: Routine done by local agency

Eval Notes: Not reported

Eval Division: Los Angeles County Fire Department

Eval Program: HMRRP Eval Source: CERS

Eval General Type: Compliance Evaluation Inspection

Eval Date: 12-06-2016

Violations Found: No

Eval Type: Routine done by local agency

Eval Notes: Mikie Cadena

Eval Division: Los Angeles County Fire Department

Eval Program: HW Eval Source: CERS

Eval General Type: Compliance Evaluation Inspection

Eval Date: 10-23-2013

Violations Found: No

Eval Type: Routine done by local agency

Eval Notes: Not reported

Eval Division: Los Angeles County Fire Department

Eval Program: HW
Eval Source: CERS

Coordinates:

Site ID: 42412

Facility Name: LA CANADA FIRESTONE

Env Int Type Code: HWG

Elevation Site

Distance

Site Database(s) EPA ID Number

LA CANADA FIRESTONE (Continued)

S104912980

EDR ID Number

Program ID: 10292104 Coord Name: Not reported

Ref Point Type Desc: Center of a facility or station.

Latitude: 34.199080 Longitude: -118.188260

Affiliation:

Affiliation Type Desc: CUPA District

Entity Name: Los Angeles County Fire

Entity Title: Not reported

Affiliation Address: 5825 Rickenbacker Road

Affiliation City: Commerce
Affiliation State: CA
Affiliation Country: Not reported
Affiliation Zip: 90040-3027
Affiliation Phone: (323) 890-4045

Affiliation Type Desc: **Document Preparer** Entity Name: PAUL BOBZIN Entity Title: Not reported Affiliation Address: Not reported Affiliation City: Not reported Affiliation State: Not reported Affiliation Country: Not reported Not reported Affiliation Zip: Affiliation Phone: Not reported

Affiliation Type Desc: Parent Corporation
Entity Name: LA CANADA FIRESTONE

Entity Title: Not reported
Affiliation Address: Not reported
Affiliation City: Not reported
Affiliation State: Not reported
Affiliation Country: Not reported
Affiliation Zip: Not reported
Affiliation Phone: Not reported

Affiliation Type Desc: Facility Mailing Address
Entity Name: Mailing Address
Entity Title: Not reported
Affiliation Address: 3840 KESWICK RD
Affiliation City: LA CANADA FLINTRE

Affiliation State: CA

Affiliation Country: Not reported
Affiliation Zip: 91011
Affiliation Phone: Not reported

Affiliation Type Desc: Identification Signer PAUL A BOBZIN Entity Name: Entity Title: **PRESIDENT** Affiliation Address: Not reported Affiliation City: Not reported Affiliation State: Not reported Not reported Affiliation Country: Affiliation Zip: Not reported Affiliation Phone: Not reported

Direction Distance

Elevation Site Database(s) EPA ID Number

LA CANADA FIRESTONE (Continued)

S104912980

EDR ID Number

Affiliation Type Desc: Operator PAUL BOBZIN **Entity Name:** Entity Title: Not reported Affiliation Address: Not reported Affiliation City: Not reported Affiliation State: Not reported Affiliation Country: Not reported Affiliation Zip: Not reported Affiliation Phone: (818) 521-3726

Affiliation Type Desc: Local Agency Caseworker

Entity Name: ABIGAIL FLORES - LOS ANGELES COUNTY

Entity Title: Not reported

Affiliation Address: 900 S. FREMONT AVE.

Affiliation City: ALHAMBRA

Affiliation State: CA

Affiliation Country: Not reported Affiliation Zip: Not reported Affiliation Phone: Not reported

Affiliation Type Desc: Regional Board Caseworker

Entity Name: NHAN BAO - LOS ANGELES RWQCB (REGION 4)

Entity Title: Not reported

Affiliation Address: 320 WEST 4TH STREET, SUITE 200

Affiliation City: LOS ANGELES

Affiliation State: CA

Affiliation Country: Not reported Affiliation Zip: Not reported Affiliation Phone: 2135766703

Affiliation Type Desc: Environmental Contact

Entity Name: PAUL BOBZIN
Entity Title: Not reported
Affiliation Address: 3840 Keswick Rd.

Affiliation City: La Canada

Affiliation State: CA

Affiliation Country: Not reported
Affiliation Zip: 91011
Affiliation Phone: Not reported

Affiliation Type Desc:

Entity Name:
Entity Title:
Affiliation Address:
Affiliation City:

Legal Owner
PAUL A BOBZIN
Not reported
3840 KESWICK RD
LA CANADA FLINTRE

Affiliation State: CA

Affiliation Country: United States
Affiliation Zip: 91011

Affiliation Phone: (818) 790-1228

Affiliation Type Desc: Property Owner
Entity Name: PAUL BOBZIN
Entity Title: Not reported
Affiliation Address: 3840 KESWICK RD
Affiliation City: LA CANADA

Affiliation City: LA
Affiliation State: CA

Affiliation Country: United States

Direction Distance

EDR ID Number Elevation Site **EPA ID Number** Database(s)

LA CANADA FIRESTONE (Continued)

S104912980

Affiliation Zip: 91011

Affiliation Phone: (818) 790-1228

LA CANADA AUTO REPAIR CERS HAZ WASTE S108239891 G63

NW 743 FOOTHILL BLVD LOS ANGELES CO. HMS N/A

1/8-1/4 LA CANADA FLINTRIDGE, CA 91011 **CERS**

0.206 mi.

1087 ft. Site 1 of 4 in cluster G

Relative: CERS HAZ WASTE: Higher Site ID: 128670 CERS ID: 10293004 Actual:

FLINTRIDGE AUTOMOTIVE 1253 ft. Name:

743 FOOTHILL BLVD Address:

City, State, Zip: LA CANADA FLINTRIDGE, CA 91011

CERS Description: Hazardous Waste Generator

Violations:

Site ID: 128670

Site Name: Flintridge Automotive

Violation Date: 05-26-2016

Citation: 19 CCR 6.95 25508(a)(1) - California Code of Regulations, Title 19,

Chapter 6.95, Section(s) 25508(a)(1)

Violation Description: Failure to complete and electronically submit the Business Activities

Page and/or Business Owner Operator Identification Page.

Violation Notes: Returned to compliance on 12/13/2016. OBSERVATION: The owner/operator

needOBSERVATION: The Business Activities page has not been submitted

to this department. CORRECTIVE ACTION: Complete the Business

Activities page and submit electronically in the California

Environmental Reporting System (CERS), to electronically submit a corrected business plan within 30 days from the date of the notice

from the unified program agency. CORRECTIVE ACTION: Make all necessary

corrections to CERS submittals by [00/00/14].HSC 25508(a)(2)

Violation Division: Los Angeles County Fire Department

HMRRP Violation Program: Violation Source: **CERS**

Evaluation:

Eval General Type: Compliance Evaluation Inspection

Eval Date: 05-26-2016

Violations Found: No

Eval Type: Routine done by local agency **Eval Notes:** Grigor Farmanyan, owner

Eval Division: Los Angeles County Fire Department

Eval Program: HW Eval Source: **CERS**

Eval General Type: Compliance Evaluation Inspection

05-26-2016 Eval Date: Violations Found:

Eval Type: Routine done by local agency **Eval Notes:** Grigor Farmanyan, owner

Eval Division: Los Angeles County Fire Department

Eval Program: **HMRRP Eval Source: CERS**

Eval General Type: Other/Unknown

Direction Distance

Elevation Site Database(s) EPA ID Number

LA CANADA AUTO REPAIR (Continued)

S108239891

EDR ID Number

Eval Date: 12-13-2016

Violations Found: No

Eval Type: Other, not routine, done by local agency

Eval Notes: Not reported

Eval Division: Los Angeles County Fire Department

Eval Program: HMRRP Eval Source: CERS

Coordinates:

Site ID: 128670

Facility Name: Flintridge Automotive

Env Int Type Code: HWG
Program ID: 10293004
Coord Name: Not reported

Ref Point Type Desc: Center of a facility or station.

Latitude: 34.202420 Longitude: -118.195180

Affiliation:

Affiliation Type Desc: **Document Preparer** Entity Name: greg fermanyan **Entity Title:** Not reported Affiliation Address: Not reported Not reported Affiliation City: Affiliation State: Not reported Affiliation Country: Not reported Affiliation Zip: Not reported Affiliation Phone: Not reported

Affiliation Type Desc: Environmental Contact Entity Name: GREG FERMANYAN

Entity Title: Not reported

Affiliation Address: 743 FOOTHILL BLVD

Affiliation City: LA CANADA

Affiliation State: CA

Affiliation Country: Not reported
Affiliation Zip: 91011
Affiliation Phone: Not reported

Affiliation Type Desc: Identification Signer Entity Name: greg fermanyan **Entity Title: OWNER** Affiliation Address: Not reported Affiliation City: Not reported Affiliation State: Not reported Affiliation Country: Not reported Affiliation Zip: Not reported Affiliation Phone: Not reported

Affiliation Type Desc: Parent Corporation

Entity Name: FLINTRIDGE AUTOMOTIVE

Entity Title: Not reported
Affiliation Address: Not reported
Affiliation City: Not reported
Affiliation State: Not reported
Affiliation Country: Not reported

Direction Distance

Elevation Site Database(s) EPA ID Number

LA CANADA AUTO REPAIR (Continued)

S108239891

EDR ID Number

Affiliation Zip: Not reported Affiliation Phone: Not reported

Affiliation Type Desc: Facility Mailing Address
Entity Name: Mailing Address
Entity Title: Not reported
Affiliation Address: 743 foothill blvd
Affiliation City: la canada
Affiliation State: CA

Affiliation Country: Not reported
Affiliation Zip: 91011
Affiliation Phone: Not reported

Affiliation Type Desc: Legal Owner
Entity Name: GREG FERMANYAN

Entity Title: Not reported

Affiliation Address: 4657 TUJUNGA AVE 102

Affiliation City: STUDIO CITY

Affiliation State: CA

Affiliation Country: United States
Affiliation Zip: 91602

Affiliation Phone: (818) 284-7271

Affiliation Type Desc: Operator

Entity Name: FLINTRIDGE AUTOMOTIVE

Entity Title: Not reported
Affiliation Address: Not reported
Affiliation City: Not reported
Affiliation State: Not reported
Affiliation Country: Not reported
Affiliation Zip: Not reported
Affiliation Phone: (818) 790-4900

Affiliation Type Desc: CUPA District

Entity Name: Los Angeles County Fire

Entity Title: Not reported

Affiliation Address: 5825 Rickenbacker Road

Affiliation City: Commerce
Affiliation State: CA
Affiliation Country: Not reported

Affiliation Zip: 90040-3027
Affiliation Phone: (323) 890-4045

LOS ANGELES CO. HMS:

Name: LA CANADA AUTO REPAIR Address: 743 FOOTHILL BLVD

City, State, Zip: LA CANADA FLINTRIDGE, CA 91011

Region: LA

Permit Category: Not reported
Facility Id: 019732-047136
Facility Type: Not reported
Facility Status: OPEN
Area: 3Z
Permit Number: Not reported

Permit Number: Not reported Permit Status: Not reported

Direction Distance

Elevation Site Database(s) EPA ID Number

LA CANADA AUTO REPAIR (Continued)

S108239891

EDR ID Number

CERS:

Name: FLINTRIDGE AUTOMOTIVE Address: 743 FOOTHILL BLVD

City, State, Zip: LA CANADA FLINTRIDGE, CA 91011

Site ID: 128670 CERS ID: 10293004

CERS Description: Chemical Storage Facilities

Violations:

Site ID: 128670

Site Name: Flintridge Automotive

Violation Date: 05-26-2016

Citation: 19 CCR 6.95 25508(a)(1) - California Code of Regulations, Title 19,

Chapter 6.95, Section(s) 25508(a)(1)

Violation Description: Failure to complete and electronically submit the Business Activities

Page and/or Business Owner Operator Identification Page.

Violation Notes: Returned to compliance on 12/13/2016. OBSERVATION: The owner/operator

needOBSERVATION: The Business Activities page has not been submitted

to this department. CORRECTIVE ACTION: Complete the Business

Activities page and submit electronically in the California

Environmental Reporting System (CERS). to electronically submit a corrected business plan within 30 days from the date of the notice

from the unified program agency. CORRECTIVE ACTION: Make all necessary

corrections to CERS submittals by [00/00/14].HSC 25508(a)(2)

Violation Division: Los Angeles County Fire Department

Violation Program: HMRRP Violation Source: CERS

Evaluation:

Eval General Type: Compliance Evaluation Inspection

Eval Date: 05-26-2016

Violations Found: No

Eval Type: Routine done by local agency
Eval Notes: Grigor Farmanyan, owner

Eval Division: Los Angeles County Fire Department

Eval Program: HW
Eval Source: CERS

Eval General Type: Compliance Evaluation Inspection

Eval Date: 05-26-2016 Violations Found: Yes

Eval Type: Routine done by local agency Eval Notes: Grigor Farmanyan, owner

Eval Division: Los Angeles County Fire Department

Eval Program: HMRRP Eval Source: CERS

Eval General Type: Other/Unknown Eval Date: 12-13-2016

Violations Found: No

Eval Type: Other, not routine, done by local agency

Eval Notes: Not reported

Eval Division: Los Angeles County Fire Department

Eval Program: HMRRP Eval Source: CERS

Direction Distance Elevation

n Site Database(s) EPA ID Number

LA CANADA AUTO REPAIR (Continued)

S108239891

EDR ID Number

Coordinates:

Site ID: 128670

Facility Name: Flintridge Automotive

Env Int Type Code: HWG
Program ID: 10293004
Coord Name: Not reported

Ref Point Type Desc: Center of a facility or station.

Latitude: 34.202420 Longitude: -118.195180

Affiliation:

Affiliation Type Desc: **Document Preparer** Entity Name: greg fermanyan Entity Title: Not reported Affiliation Address: Not reported Affiliation City: Not reported Affiliation State: Not reported Affiliation Country: Not reported Not reported Affiliation Zip: Affiliation Phone: Not reported

Affiliation Type Desc: Environmental Contact Entity Name: GREG FERMANYAN

Entity Title: Not reported

Affiliation Address: 743 FOOTHILL BLVD

Affiliation City: LA CANADA

Affiliation State: CA

Affiliation Country: Not reported
Affiliation Zip: 91011
Affiliation Phone: Not reported

Affiliation Type Desc: Identification Signer **Entity Name:** greg fermanyan Entity Title: **OWNER** Affiliation Address: Not reported Affiliation City: Not reported Affiliation State: Not reported Affiliation Country: Not reported Affiliation Zip: Not reported Affiliation Phone: Not reported

Affiliation Type Desc: Parent Corporation

Entity Name: FLINTRIDGE AUTOMOTIVE

Entity Title: Not reported
Affiliation Address: Not reported
Affiliation City: Not reported
Affiliation State: Not reported
Affiliation Country: Not reported
Affiliation Zip: Not reported
Affiliation Phone: Not reported

Affiliation Type Desc: Facility Mailing Address
Entity Name: Mailing Address
Entity Title: Not reported
Affiliation Address: 743 foothill blvd
Affiliation City: la canada

Direction Distance

Elevation Site Database(s) **EPA ID Number**

LA CANADA AUTO REPAIR (Continued)

S108239891

EDR ID Number

Affiliation State: CA

Affiliation Country: Not reported Affiliation Zip: 91011 Affiliation Phone: Not reported

Legal Owner Affiliation Type Desc: GREG FERMANYAN Entity Name: Entity Title: Not reported

Affiliation Address: 4657 TUJUNGA AVE 102

Affiliation City: STUDIO CITY

Affiliation State: CA

United States Affiliation Country: Affiliation Zip: 91602 Affiliation Phone: (818) 284-7271

Affiliation Type Desc: Operator

Entity Name: FLINTRIDGE AUTOMOTIVE

Entity Title: Not reported Affiliation Address: Not reported Affiliation City: Not reported Affiliation State: Not reported Affiliation Country: Not reported Affiliation Zip: Not reported Affiliation Phone: (818) 790-4900

Affiliation Type Desc: **CUPA District**

Entity Name: Los Angeles County Fire

Entity Title: Not reported

Affiliation Address: 5825 Rickenbacker Road

Affiliation City: Commerce Affiliation State: CA

Affiliation Country: Not reported Affiliation Zip: 90040-3027 Affiliation Phone: (323) 890-4045

H64 **CRYSTAL CLEANERS ESE** 444 446 FOOTHILL BLVD 1/8-1/4 LACANADA, CA 91011

0.212 mi.

1120 ft. Site 1 of 5 in cluster H

Relative: RCRA-SQG:

Lower Date form received by agency: 12/03/1996

CRYSTAL CLEANERS Facility name: Actual: Facility address: 444 446 FOOTHILL BLVD 1182 ft.

LACANADA, CA 91011 CAR000016691

EPA ID: Mailing address: 446 FOOTHILL BLVD LACANADA, CA 91011

Contact: NAM KIM

444 446 FOOTHILL BLVD Contact address:

LACANADA, CA 91011

Contact country: US

Contact telephone: 818-241-1155 Contact email: Not reported

EPA Region: 09

Classification: Small Small Quantity Generator RCRA-SQG

HAZNET

1001122831

CAR000016691

Direction Distance Elevation

ation Site Database(s) EPA ID Number

CRYSTAL CLEANERS (Continued)

1001122831

EDR ID Number

Description: Handler: generates more than 100 and less than 1000 kg of hazardous

waste during any calendar month and accumulates less than 6000 kg of hazardous waste at any time; or generates 100 kg or less of hazardous waste during any calendar month, and accumulates more than 1000 kg of

hazardous waste at any time

Owner/Operator Summary:

Owner/operator name: KIM NAM OK

Owner/operator address: 444 448 FOOTHILL BLVD LA CANADA, CA 91011

Owner/operator country: Not reported Owner/operator telephone: 818-241-1155 Owner/operator email: Not reported Owner/operator fax: Not reported Owner/operator extension: Not reported Private Legal status: Owner/Operator Type: Owner Owner/Op start date: Not reported Owner/Op end date: Not reported

Handler Activities Summary:

U.S. importer of hazardous waste: No Mixed waste (haz. and radioactive): No Recycler of hazardous waste: No Transporter of hazardous waste: No Treater, storer or disposer of HW: No Underground injection activity: No On-site burner exemption: No Furnace exemption: No Used oil fuel burner: No Used oil processor: No User oil refiner: No Used oil fuel marketer to burner: No Used oil Specification marketer: No Used oil transfer facility: No Used oil transporter: No

Violation Status: No violations found

HAZNET:

Name: CRYSTAL CLEANERS
Address: 444 446 FOOTHILL BLVD
City,State,Zip: LACANADA, CA 910110000

Year: 1999

GEPAID: CAR000016691 Contact: KIM NAM OK

Telephone: --

Mailing Name: Not reported

Mailing Address: 444 FOOTHILL BLVD
Mailing City,St,Zip: LA CANADA, CA 910110000

Gen County: Los Angeles
TSD EPA ID: CAD981375983
TSD County: Alameda
Tons: 0.06

CA Waste Code: 751-Solids or sludges with halogenated organic compounds >= 1,000 Mg./L

Method: R01-Recycler Facility County: Los Angeles

Direction Distance

Elevation Site Database(s) EPA ID Number

CRYSTAL CLEANERS (Continued)

1001122831

EDR ID Number

Name: CRYSTAL CLEANERS
Address: 444 446 FOOTHILL BLVD
City,State,Zip: LACANADA, CA 910110000

Year: 1999
GEPAID: CAR000016691
Contact: KIM NAM OK

Telephone: --

Mailing Name: Not reported
Mailing Address: 444 FOOTHILL BLVD
Mailing City,St,Zip: LA CANADA, CA 910110000

Gen County: Los Angeles
TSD EPA ID: CAD981375983
TSD County: Alameda

Tons: 0

CA Waste Code: 134-Aqueous solution with total organic residues less than 10 percent

Method: -

Facility County: Los Angeles

Name: CRYSTAL CLEANERS
Address: 444 446 FOOTHILL BLVD
City,State,Zip: LACANADA, CA 910110000

Year: 1999

GEPAID: CAR000016691
Contact: KIM NAM OK
Telephone: --

Mailing Name: Not reported

Mailing Address: 444 FOOTHILL BLVD
Mailing City,St,Zip: LA CANADA, CA 910110000

Gen County: Los Angeles
TSD EPA ID: CAD981375983
TSD County: Alameda

Tons: 0

CA Waste Code: 211-Halogenated solvents (chloroforms, methyl chloride, perchloroethylene, etc)

Method: R01-Recycler Facility County: Los Angeles

Name: CRYSTAL CLEANERS
Address: 444 446 FOOTHILL BLVD
City,State,Zip: LACANADA, CA 910110000

Year: 1998

GEPAID: CAR000016691 Contact: KIM NAM OK

Telephone: --

Mailing Name: Not reported

Mailing Address: 444 FOOTHILL BLVD
Mailing City,St,Zip: LA CANADA, CA 910110000

Gen County: Los Angeles
TSD EPA ID: CAD981375983
TSD County: Alameda
Tons: 0.1042

CA Waste Code: 751-Solids or sludges with halogenated organic compounds >= 1,000 Mg./L

Method: R01-Recycler Facility County: Los Angeles

Direction Distance

EDR ID Number Elevation Site Database(s) **EPA ID Number**

H65 CRYSTAL CLEANER, NAN OK KIM, DBA **DRYCLEANERS** S121693858 **ESE**

444 FOOTHILL -446 BLVD N/A

1/8-1/4 LA CANADA, CA 91011

0.213 mi.

1124 ft. Site 2 of 5 in cluster H

Relative: DRYCLEAN SOUTH COAST:

Lower CRYSTAL CLEANER, NAN OK KIM, DBA Name:

444 FOOTHILL -446 BLVD Address: Actual: City,State,Zip: LA CANADA, CA 91011 1182 ft.

Facility ID: 110613 Application Number: 322318 Permit Number: F4488 Status:

NAM OK KIM Representative Name: Representative Telephone: 818 2411155 Permit Status: INACT_NR **BCAT Number:** 000601

BCAT Description: DRY CLEANING, DRY-TO-DRY NON-VENT, PERC

CCAT Number: Not reported **CCAT Description:** Not reported 390.54699707 UTM East: UTM North: 3784.6311035

H66 **CRYSTAL CLEANERS & ALTERATIONS** SEMS-ARCHIVE 1003109091 CAN000905745

ESE 444 FOOTHILL BOULEVARD 1/8-1/4 LA CANADA, CA 91011

0.213 mi.

Site 3 of 5 in cluster H 1124 ft.

SEMS Archive: Relative:

Lower Site ID: 0905745 EPA ID: CAN000905745 Actual: Cong District: Not reported 1182 ft. FIPS Code: 06037

FF:

NPL: Not on the NPL

Non NPL Status: NFRAP-Site does not qualify for the NPL based on existing information

EPA Perf In-Hse

SEMS Archive Detail:

Current Action Lead:

Region: 09 0905745 Site ID: EPA ID: CAN000905745

Site Name: **CRYSTAL CLEANERS & ALTERATIONS**

NPL: Ν FF: Ν OU: 00 Action Code: ٧S

Action Name: ARCH SITE SEQ: Start Date: Not reported 2013-11-08 05:00:00 Finish Date: Qual: Not reported

Region: 09 Site ID: 0905745 EPA ID: CAN000905745

Site Name: **CRYSTAL CLEANERS & ALTERATIONS**

NPL: Ν

Direction Distance

EDR ID Number Elevation Site Database(s) **EPA ID Number**

CRYSTAL CLEANERS & ALTERATIONS (Continued)

1003109091

FF: Ν OU: 00 Action Code: PΑ Action Name: PΑ SEQ:

Start Date: Not reported Finish Date: 2007-04-20 04:00:00

Qual: Current Action Lead: **EPA Perf**

Region: 09 Site ID: 0905745 EPA ID: CAN000905745

Site Name: **CRYSTAL CLEANERS & ALTERATIONS**

NPL: FF: Ν OU: 00 Action Code: DS **DISCVRY** Action Name:

SEQ:

2000-11-22 05:00:00 Start Date: 2000-11-22 05:00:00 Finish Date: Qual: Not reported **Current Action Lead: EPA Perf**

Region: 09 Site ID: 0905745 EPA ID: CAN000905745

CRYSTAL CLEANERS & ALTERATIONS Site Name:

NPL: Ν FF: Ν OU: 00 Action Code: PΑ Action Name: PΑ SEQ:

Start Date: 2002-07-01 04:00:00 Finish Date: 2003-06-26 04:00:00

Qual: Н Current Action Lead: St Perf

CRYSTAL CLEANERS ENVIROSTOR S105954464 H67 **ESE** 444 FOOTHILL BLVD. 1/8-1/4 LA CANADA, CA 91011

0.213 mi.

1124 ft. Site 4 of 5 in cluster H

ENVIROSTOR: Relative: Lower Name: **CRYSTAL CLEANERS** Address: 444 FOOTHILL BLVD. Actual: 1182 ft. City,State,Zip: LA CANADA, CA 91011

Facility ID: 19530004

Status: Inactive - Action Required

Status Date: 06/26/2003 Site Code: Not reported Site Type: Evaluation Site Type Detailed: Evaluation Acres: 0.5

N/A

Direction Distance

Elevation Site Database(s) EPA ID Number

CRYSTAL CLEANERS (Continued)

S105954464

EDR ID Number

NPL: NO
Regulatory Agencies: US EPA
Lead Agency: US EPA
Program Manager: Not reported
Supervisor: Juli Propes

Division Branch: Cleanup Chatsworth

Assembly: 43 Senate: 25

Special Program: Not reported

Restricted Use: NO

Site Mgmt Req: NONE SPECIFIED Funding: EPA Grant Latitude: 34.19881 Longitude: -118.1880 APN: NONE SPECIFIED

Past Use: DRY CLEANING

Potential COC: * HALOGENATED ORGANIC COMPOUNDS

Confirmed COC: NONE SPECIFIED Potential Description: SOIL, SV, IA

Alias Name: CRYSTAL CLEANERS
Alias Type: Alternate Name
Alias Name: CAN000905745
Alias Type: CERCLIS ID
Alias Name: 19530004

Alias Type: Envirostor ID Number

Completed Info:

Completed Area Name: PROJECT WIDE Completed Sub Area Name: Not reported

Completed Document Type: Preliminary Assessment Report

Completed Date: 06/26/2003

Comments: A Preliminary Assessment was conducted for this site located in La

Canada. Potential contaminants of concern include PCE.

Completed Area Name: PROJECT WIDE
Completed Sub Area Name: Not reported
Completed Document Type: Site Screening
Completed Date: 11/22/2000

Comments: Site Screening Completed

Future Area Name: Not reported Not reported Future Sub Area Name: Future Document Type: Not reported Future Due Date: Not reported Schedule Area Name: Not reported Schedule Sub Area Name: Not reported Schedule Document Type: Not reported Schedule Due Date: Not reported Not reported Schedule Revised Date:

Direction Distance

Elevation Site Database(s) EPA ID Number

 G68
 CHASE BANK, FLINTRIDE
 RCRA NonGen / NLR
 1024780416

 NW
 749 E FOOTHILL BLVD
 CAC003000378

NW 749 E FOOTHILL BLVD 1/8-1/4 LA CANADA, CA 91011

0.214 mi.

1128 ft. Site 2 of 4 in cluster G

Relative: RCRA NonGen / NLR:

Higher Date form received by agency: 02/08/2019

Actual: Facility name: CHASE BANK, FLINTRIDE

1254 ft. Facility address: 749 E FOOTHILL BLVD

LA CANADA, CA 91011 EPA ID: CAC003000378

Mailing address: 1301 2ND AVE SEATTLE, WA 98101

Contact: CARL WESTERDAHL- PAUL SCHMUCK

Contact address: 1301 2ND AVE

SEATTLE, WA 98101

Contact country: Not reported Contact telephone: 206-500-5437

Contact email: DARYL.K.KEOGH@JPMCHASE.COM

EPA Region: 09

Classification: Non-Generator

Description: Handler: Non-Generators do not presently generate hazardous waste

Owner/Operator Summary:

Owner/operator name: JPMORGAN CHASE BANK N.A.

Owner/operator address: 1111 POLARIS PARKWAY 1111 POLARIS PARKWAY

COLUMBUS, OH 43240

Owner/operator country: Not reported Owner/operator telephone: 206-500-5437 Owner/operator email: Not reported Owner/operator fax: Not reported Owner/operator extension: Not reported Legal status: Other Owner/Operator Type: Owner Owner/Op start date: Not reported

Owner/Op end date: Not reported

Owner/operator name: CARL WESTERDAHL- PAUL SCHM

Owner/operator name: CARL WESTERDAHL- PAUL SCHMUCK Owner/operator address: 1301 2ND AVE

SEATTLE, WA 98101

Owner/operator country: Not reported Owner/operator telephone: 206-500-5437 Owner/operator email: Not reported Owner/operator fax: Not reported Owner/operator extension: Not reported Other Legal status: Owner/Operator Type: Operator Owner/Op start date: Not reported Owner/Op end date: Not reported

Handler Activities Summary:

U.S. importer of hazardous waste: No Mixed waste (haz. and radioactive): No Recycler of hazardous waste: No Transporter of hazardous waste: No Treater, storer or disposer of HW: No Underground injection activity: No

EDR ID Number

Direction Distance

Distance Elevation Site EDR ID Number

EDR ID Number

EPA ID Number

CHASE BANK, FLINTRIDE (Continued)

1024780416

1024835218

CAL000376944

On-site burner exemption: No Furnace exemption: No Used oil fuel burner: No Used oil processor: No User oil refiner: No Used oil fuel marketer to burner: No Used oil Specification marketer: No Used oil transfer facility: Nο Used oil transporter: No

Violation Status: No violations found

G69 PEDRO ROMERO DDS, INC RCRA NonGen / NLR

G69 PEDRO ROMERO DDS, INC NW 747 FOOTHILL BLVD 1/8-1/4 LA CANADA, CA 91011

0.216 mi.

1138 ft. Site 3 of 4 in cluster G

Relative: RCRA NonGen / NLR:
Higher Date form received by age

Contact:

Higher Date form received by agency: 08/03/2012

Actual:Facility name:PEDRO ROMERO DDS, INC1255 ft.Facility address:747 FOOTHILL BLVD

LA CANADA, CA 91011

EPA ID: CAL000376944

Mailing address: 747 FOOTHILL BLVD SUITE 1 LA CANADA, CA 91011-0000

PEDRO ROMERO

Contact address: 747 FOOTHILL BLVD SUITE ONE

LA CANADA, CA 91011

Contact country: Not reported Contact telephone: 818-790-1160

Contact email: PEDRODDS@LIVE.COM

EPA Region: 09

Classification: Non-Generator

Description: Handler: Non-Generators do not presently generate hazardous waste

Owner/Operator Summary:

Owner/operator name: PEDRO ROMERO DDS, INC Owner/operator address: 24137 WILLOWBROOKE CT

VALENCIA, CA 91354

Owner/operator country: Not reported Owner/operator telephone: 661-799-2881 Owner/operator email: Not reported Not reported Owner/operator fax: Not reported Owner/operator extension: Legal status: Other Owner/Operator Type: Owner Owner/Op start date: Not reported Owner/Op end date: Not reported

Owner/operator name: PEDRO ROMERO

Owner/operator address: 747 FOOTHILL BLVD SUITE ONE

LA CANADA, CA 91011

Owner/operator country: Not reported
Owner/operator telephone: 818-790-1160
Owner/operator email: Not reported
Owner/operator fax: Not reported
Owner/operator extension: Not reported

Direction Distance

EDR ID Number Elevation Site Database(s) **EPA ID Number**

PEDRO ROMERO DDS, INC (Continued)

1024835218

1024797047

CAL000181772

RCRA NonGen / NLR

Legal status: Other Owner/Operator Type: Operator Not reported Owner/Op start date: Owner/Op end date: Not reported

Handler Activities Summary:

U.S. importer of hazardous waste: No Mixed waste (haz. and radioactive): No Recycler of hazardous waste: No Transporter of hazardous waste: Yes Treater, storer or disposer of HW: No Underground injection activity: Nο On-site burner exemption: No Furnace exemption: No Used oil fuel burner: No Used oil processor: No User oil refiner: No Used oil fuel marketer to burner: No Used oil Specification marketer: No Used oil transfer facility: No Used oil transporter: Nο

Violation Status: No violations found

G70 ASTRID SOEGAARD DMD INC NW 747 FOOTHILL BLVD STE 2

LA CANADA, CA 91011

1/8-1/4 0.216 mi.

Site 4 of 4 in cluster G 1138 ft.

Relative: RCRA NonGen / NLR:

Date form received by agency: 07/16/1998 Higher

Facility name: ASTRID SOEGAARD DMD INC Actual: Facility address: 747 FOOTHILL BLVD STE 2 1255 ft.

LA CANADA, CA 91011-0000

EPA ID: CAL000181772

Contact: DR ASTRID SOEGAARD Contact address: 747 FOOTHILL BLVD STE 2 LA CANADA, CA 91011

Not reported Contact country:

818-790-5531 Contact telephone:

Contact email: ASOEGAARDDMD@SBCGLOBAL.NET

EPA Region: 09

Classification: Non-Generator

Description: Handler: Non-Generators do not presently generate hazardous waste

Owner/Operator Summary:

Owner/operator name: ASTRID SOEGAARD, D.M.D., INC. Owner/operator address: 747 FOOTHILL BLVD STE 2

LA CANADA, CA 91011

Owner/operator country: Not reported 818-790-5531 Owner/operator telephone: Owner/operator email: Not reported Owner/operator fax: Not reported Owner/operator extension: Not reported Legal status: Other Owner/Operator Type: Owner Owner/Op start date: Not reported

Direction Distance

Elevation Site Database(s) EPA ID Number

ASTRID SOEGAARD DMD INC (Continued)

1024797047

EDR ID Number

Owner/Op end date: Not reported

Owner/operator name: DR ASTRID SOEGAARD
Owner/operator address: 747 FOOTHILL BLVD STE 2

LA CANADA, CA 91011

Owner/operator country: Not reported 818-790-5531 Owner/operator telephone: Owner/operator email: Not reported Owner/operator fax: Not reported Owner/operator extension: Not reported Legal status: Other Operator Owner/Operator Type: Owner/Op start date: Not reported Owner/Op end date: Not reported

Handler Activities Summary:

U.S. importer of hazardous waste: No Mixed waste (haz. and radioactive): No Recycler of hazardous waste: No Transporter of hazardous waste: Yes Treater, storer or disposer of HW: Nο Underground injection activity: No On-site burner exemption: No Furnace exemption: No Used oil fuel burner: No Used oil processor: Nο User oil refiner: No Used oil fuel marketer to burner: No Used oil Specification marketer: No Used oil transfer facility: No Used oil transporter: No

Violation Status: No violations found

H71 INDEPENDENT MERCEDES ESE 440 FOOTHILL BLVD 1/8-1/4 LA CANADA, CA 91011

EPA ID:

FINDS ECHO 1000209528

CAD982318545

RCRA-SQG

0.232 mi.

1224 ft. Site 5 of 5 in cluster H

Relative: RCRA-SQG:

Lower Date form received by agency: 02/26/1988

Actual: Facility name: INDEPENDENT MERCEDES
1177 ft. Facility address: 440 FOOTHILL BLVD
LA CANADA, CA 91011

CAD982318545

Contact: ENVIRONMENTAL MANAGER

Contact address: 440 FOOTHILL BLVD LA CANADA, CA 91011

Contact country: US

Contact telephone: 818-790-7979
Contact email: Not reported

EPA Region: 09

Classification: Small Small Quantity Generator

Description: Handler: generates more than 100 and less than 1000 kg of hazardous

waste during any calendar month and accumulates less than 6000 kg of hazardous waste at any time; or generates 100 kg or less of hazardous waste during any calendar month, and accumulates more than 1000 kg of

Distance Elevation Site

ite Database(s)

EPA ID Number

INDEPENDENT MERCEDES (Continued)

1000209528

EDR ID Number

hazardous waste at any time

Owner/Operator Summary:

Owner/operator name: PECK ROSS
Owner/operator address: NOT REQUIRED

NOT REQUIRED, ME 99999

Owner/operator country: Not reported Owner/operator telephone: 415-555-1212 Owner/operator email: Not reported Owner/operator fax: Not reported Owner/operator extension: Not reported Private Legal status: Owner/Operator Type: Owner Owner/Op start date: Not reported Owner/Op end date: Not reported

Owner/operator name: NOT REQUIRED Owner/operator address: NOT REQUIRED

NOT REQUIRED, ME 99999

Owner/operator country: Not reported 415-555-1212 Owner/operator telephone: Owner/operator email: Not reported Owner/operator fax: Not reported Owner/operator extension: Not reported Legal status: Private Owner/Operator Type: Operator Owner/Op start date: Not reported Owner/Op end date: Not reported

Handler Activities Summary:

U.S. importer of hazardous waste: Nο Mixed waste (haz. and radioactive): No Recycler of hazardous waste: No Transporter of hazardous waste: No Treater, storer or disposer of HW: No Underground injection activity: No On-site burner exemption: No Furnace exemption: No Used oil fuel burner: No No Used oil processor: User oil refiner: No Used oil fuel marketer to burner: No Used oil Specification marketer: No Used oil transfer facility: No Used oil transporter: No

Violation Status: No violations found

FINDS:

Registry ID: 110002792737

Environmental Interest/Information System

RCRAInfo is a national information system that supports the Resource Conservation and Recovery Act (RCRA) program through the tracking of events and activities related to facilities that generate, transport, and treat, store, or dispose of hazardous waste. RCRAInfo allows RCRA

Direction Distance

EDR ID Number Elevation Site Database(s) **EPA ID Number**

INDEPENDENT MERCEDES (Continued)

1000209528

program staff to track the notification, permit, compliance, and corrective action activities required under RCRA.

Click this hyperlink while viewing on your computer to access additional FINDS: detail in the EDR Site Report.

ECHO:

Envid: 1000209528 Registry ID: 110002792737

DFR URL: http://echo.epa.gov/detailed-facility-report?fid=110002792737

72 MESSNER, ERNIE RCRA NonGen / NLR 1024746921 **ENE 4556 VINETA AVE** CAC002966693

1/8-1/4 LA CANADA, CA 91011

0.239 mi. 1264 ft.

Relative: RCRA NonGen / NLR:

Lower Date form received by agency: 06/15/2018 Facility name: MESSNER, ERNIE Actual: Facility address: 4556 VINETA AVE 1208 ft.

LA CANADA, CA 91011 EPA ID: CAC002966693 Contact: MESSNER, ERNIE Contact address: 4556 VINETA AVE LA CANADA, CA 91011

Contact country: Not reported

818-212-6232 Contact telephone: Contact email: SARAH@PWSEI.COM

EPA Region:

Classification: Non-Generator

Description: Handler: Non-Generators do not presently generate hazardous waste

Owner/Operator Summary:

Owner/operator name: MESSNER, ERNIE Owner/operator address: 4556 VINETA AVE

LA CANADA, CA 91011 Not reported

Owner/operator country: Owner/operator telephone: 818-212-6232 Owner/operator email: Not reported Owner/operator fax: Not reported Owner/operator extension: Not reported Legal status: Other Owner/Operator Type: Owner Owner/Op start date: Not reported Owner/Op end date: Not reported

Owner/operator name: MESSNER, ERNIE Owner/operator address: 4556 VINETA AVE

LA CANADA, CA 91011

Owner/operator country: Not reported Owner/operator telephone: 818-212-6232 Owner/operator email: Not reported Owner/operator fax: Not reported Not reported Owner/operator extension: Legal status: Other

Direction Distance

EDR ID Number Elevation Site Database(s) **EPA ID Number**

MESSNER, ERNIE (Continued) 1024746921

Owner/Operator Type: Operator Not reported Owner/Op start date: Owner/Op end date: Not reported

Handler Activities Summary:

U.S. importer of hazardous waste: No Mixed waste (haz. and radioactive): No Recycler of hazardous waste: No Transporter of hazardous waste: Yes Treater, storer or disposer of HW: No Underground injection activity: No On-site burner exemption: Nο Furnace exemption: No Used oil fuel burner: No Used oil processor: No User oil refiner: No Used oil fuel marketer to burner: No Used oil Specification marketer: No Used oil transfer facility: No Used oil transporter: No

Violation Status: No violations found

I73 HIST CORTESE S102433502 MOBIL #11-GJ3

801 FOOTHILL NW N/A

1/4-1/2 LA CANADA, CA 91011

0.268 mi.

1414 ft. Site 1 of 2 in cluster I HIST CORTESE: Relative:

Higher edr_fname: MOBIL #11-GJ3 edr fadd1: 801 FOOTHILL Actual: City, State, Zip: LA CANADA, CA 91011 1263 ft.

CORTESE Region: Facility County Code: 19 LTNKA Reg By: Reg Id: I-03299

174 **MOBIL #11-GJ3** LUST S103281783

NW 801 FOOTHILL BLVD W **CERS** N/A

1/4-1/2 LA CANADA-FLINTRIDGE, CA 91011

0.268 mi.

1414 ft. Site 2 of 2 in cluster I

LUST: Relative: Higher MOBIL #11-GJ3 Name: Address:

801 FOOTHILL BLVD W Actual: LA CANADA-FLINTRIDGE, CA 91011 City,State,Zip: 1263 ft.

Lead Agency: LOS ANGELES COUNTY Case Type: **LUST Cleanup Site**

Geo Track: http://geotracker.waterboards.ca.gov/profile_report.asp?global_id=T0603702903

Global Id: T0603702903 Latitude: 34.202583 Longitude: -118.1958306

Status: Completed - Case Closed

Status Date: 11/16/1992 Case Worker: JOA

Direction Distance

Elevation Site Database(s) EPA ID Number

MOBIL #11-GJ3 (Continued)

S103281783

EDR ID Number

RB Case Number: I-03299

Local Agency: LOS ANGELES COUNTY

File Location: Not reported Local Case Number: Not reported Potential Media Affect: Soil Potential Contaminants of Concern: Gasoline Site History: Not reported

LUST:

Global Id: T0603702903

Contact Type: Local Agency Caseworker

Contact Name: JOHN AWUJO
Organization Name: LOS ANGELES COUNTY
Address: 900 S FREMONT AVE

City: ALHAMBRA

Email: jawujo@dpw.lacounty.gov

Phone Number: 6264583507

Global Id: T0603702903

Contact Type: Regional Board Caseworker

Contact Name: YUE RONG

Organization Name: LOS ANGELES RWQCB (REGION 4)

Address: 320 W. 4TH ST., SUITE 200

City: Los Angeles

Email: yrong@waterboards.ca.gov

Phone Number: Not reported

LUST:

 Global Id:
 T0603702903

 Action Type:
 Other

 Date:
 08/04/1989

 Action:
 Leak Discovery

 Global Id:
 T0603702903

 Action Type:
 Other

 Date:
 03/13/1990

 Action:
 Leak Reported

LUST:

Global Id: T0603702903

Status: Open - Case Begin Date

Status Date: 08/04/1989

Global Id: T0603702903

Status: Open - Site Assessment

Status Date: 10/12/1989

Global Id: T0603702903

Status: Completed - Case Closed

Status Date: 11/16/1992

LUST REG 4:

Region: 4 Regional Board: 04

County: Los Angeles

Direction Distance

EDR ID Number Elevation Site Database(s) **EPA ID Number**

MOBIL #11-GJ3 (Continued)

S103281783

Facility Id: I-03299 Status: Case Closed Substance: Gasoline Substance Quantity: Not reported Local Case No: Not reported Case Type: Soil

Abatement Method Used at the Site: Not reported

Global ID: T0603702903 W Global ID: Not reported Staff: UNK 19000 Local Agency: Cross Street: Not reported **Enforcement Type:** Not reported Date Leak Discovered: 8/4/1989

Date Leak First Reported: 3/13/1990

Date Leak Record Entered: 3/5/1990 Date Confirmation Began: 10/12/1989 Date Leak Stopped: Not reported

Date Case Last Changed on Database: 12/23/1991 Date the Case was Closed: 11/16/1992

How Leak Discovered: Subsurface Monitoring

How Leak Stopped: Not reported Cause of Leak: UNK Leak Source: UNK

PFISTER, VAN ALEN Operator: Water System: Not reported

Well Name: Not reported

Approx. Dist To Production Well (ft): 2684.6311293366816680756566116

Source of Cleanup Funding: UNK Preliminary Site Assessment Workplan Submitted: Not reported Preliminary Site Assessment Began: Not reported Pollution Characterization Began: Not reported Remediation Plan Submitted: Not reported Remedial Action Underway: Not reported Not reported Post Remedial Action Monitoring Began: **Enforcement Action Date:** Not reported Historical Max MTBE Date: Not reported Hist Max MTBE Conc in Groundwater: Not reported Hist Max MTBE Conc in Soil: Not reported Significant Interim Remedial Action Taken: Not reported

GW Qualifier: Not reported Soil Qualifier: Not reported Organization: Not reported Owner Contact: Not reported

Responsible Party: MOBIL OIL CORPORATION

RP Address: 3800 W ALAMEDA, SUITE 700, BURBANK, 91505

Program: LUST Lat/Long: 34.202583 / -1 Local Agency Staff: Not reported Beneficial Use: Not reported Priority: Not reported Cleanup Fund Id: Not reported Not reported Suspended: Assigned Name: Not reported Summary: Not reported

Direction Distance

Distance Elevation Site EDR ID Number

Database(s) EPA ID Number

MOBIL #11-GJ3 (Continued)

S103281783

CERS:

Name: MOBIL #11-GJ3
Address: 801 FOOTHILL BLVD W

City, State, Zip: LA CANADA-FLINTRIDGE, CA 91011

 Site ID:
 222451

 CERS ID:
 T0603702903

CERS Description: Leaking Underground Storage Tank Cleanup Site

Affiliation:

Affiliation Type Desc: Regional Board Caseworker

Entity Name: YUE RONG - LOS ANGELES RWQCB (REGION 4)

Entity Title: Not reported

Affiliation Address: 320 W. 4TH ST., SUITE 200

Affiliation City: Los Angeles

Affiliation State: CA

Affiliation Country: Not reported
Affiliation Zip: Not reported
Affiliation Phone: Not reported

Affiliation Type Desc: Local Agency Caseworker

Entity Name: JOHN AWUJO - LOS ANGELES COUNTY

Entity Title: Not reported

Affiliation Address: 900 S FREMONT AVE

Affiliation City: ALHAMBRA
Affiliation State: CA
Affiliation Country: Not reported

Affiliation Country: Not reported Affiliation Zip: Not reported Affiliation Phone: 6264583507

J75 FASHION CLEANERS #2 WNW 834 FOOTHILL BLVD 1/4-1/2 LA CANADA, CA 91001 ENVIROSTOR S103964127 DRYCLEANERS N/A EMI

0.318 mi.

1678 ft. Site 1 of 2 in cluster J

Relative: Higher ENVIROSTOR:

HigherName:FASHION CLEANERSActual:Address:834 FOOTHILL BLVD.1267 ft.City,State,Zip:LA CANADA, CA 91011

Facility ID: 60002259

Status: Refer: Local Agency
Status Date: 12/14/2015
Site Code: Not reported
Site Type: Evaluation
Site Type Detailed: Evaluation

Acres: 0
NPL: NO
Regulatory Agencies: SMBRP
Lead Agency: SMBRP
Program Manager: Not reported

Supervisor: Sayareh Amirebrahimi Division Branch: Cleanup Chatsworth

Assembly: 43
Senate: 25
Special Program: EPA - PASI

Restricted Use: NO

Site Mgmt Req: NONE SPECIFIED

Direction Distance

Elevation Site Database(s) EPA ID Number

FASHION CLEANERS #2 (Continued)

S103964127

EDR ID Number

Funding: Not Applicable
Latitude: 34.20274
Longitude: -118.1971

APN: NONE SPECIFIED
Past Use: NONE SPECIFIED
Potential COC: NONE SPECIFIED
Confirmed COC: NONE SPECIFIED
Potential Description: NONE SPECIFIED
Alias Name: CAD981994858

Alias Type: EPA Identification Number

Alias Name: 60002259

Alias Type: Envirostor ID Number

Completed Info:

Completed Area Name: PROJECT WIDE
Completed Sub Area Name: Not reported
Completed Document Type: PA/SI Site Screening

Completed Date: 11/22/2000 Comments: Not reported

Future Area Name: Not reported Not reported Future Sub Area Name: Future Document Type: Not reported Future Due Date: Not reported Not reported Schedule Area Name: Schedule Sub Area Name: Not reported Schedule Document Type: Not reported Schedule Due Date: Not reported Schedule Revised Date: Not reported

DRYCLEANERS:

Name: FASHION CLEANERS #2
Address: 834 FOOTHILL BLVD
City,State,Zip: LA CANADA, CA 910010000

EPA Id: CAD981994858

NAICS Code: 81232

NAICS Description: Drycleaning and Laundry Services (except Coin-Operated)

SIC Code: 7211

SIC Description: Power Laundries, Family and Commercial

Create Date: 07/03/1987
Facility Active: No
Inactive Date: 06/30/2006
Facility Addr2: Not reported
Owner Name: JOHN M SON

Owner Address: 14915 HIAWATHA ST

Owner Address 2: Not reported
Owner Telephone: 8188380949
Contact Name: JOHN M SON
Contact Address: 834 FOOTHILL BLVD

Contact Address 2: Not reported
Contact Telephone: 8188090949
Mailing Name: Not reported

Mailing Address 1: 834 FOOTHILL BLVD

Mailing Address 2: Not reported

Mailing City: LA CANADA FLINTRIDGE

Mailing State: CA

Mailing Zip: 910113336

Direction Distance

Distance Elevation Site EDR ID Number

Database(s) EPA ID Number

FASHION CLEANERS #2 (Continued)

S103964127

Owner Fax: Not reported

Region Code: 3

EMI:

Name: FASHION CLEANERS # 2, WILLIAM

Address: 834 FOOTHILL BLVD

City, State, Zip: LA CANADA FLINTRIDGE, CA 910010000

 Year:
 1990

 County Code:
 19

 Air Basin:
 SC

 Facility ID:
 79810

 Air District Name:
 SC

 SIC Code:
 7216

Air District Name: SOUTH COAST AQMD

Community Health Air Pollution Info System: Not reported Consolidated Emission Reporting Rule: Not reported

Total Organic Hydrocarbon Gases Tons/Yr: 1
Reactive Organic Gases Tons/Yr: 0
Carbon Monoxide Emissions Tons/Yr: 0
NOX - Oxides of Nitrogen Tons/Yr: 0
SOX - Oxides of Sulphur Tons/Yr: 0
Particulate Matter Tons/Yr: 0
Part. Matter 10 Micrometers and Smllr Tons/Yr:0

J76 FASHION CLEANERS SEMS-ARCHIVE 1015730653
WNW 834 FOOTHILL BOULEVARD RCRA-SQG CAD981994858

1/4-1/2 0.318 mi.

1678 ft. Site 2 of 2 in cluster J

Relative: SEMS Archive:

 Higher
 Site ID:
 0905744

 Actual:
 EPA ID:
 CAD981994858

 1267 ft.
 Cong District:
 Not reported

 FIPS Code:
 06037

FF: N
NPL: Not on the NPL

Non NPL Status: NFRAP-Site does not qualify for the NPL based on existing information

SEMS Archive Detail:

LA CANADA, CA 91011

 Region:
 09

 Site ID:
 0905744

 EPA ID:
 CAD981994858

 Site Name:
 FASHION CLEANERS

 NPL:
 N

 FF:
 N

 OU:
 00

 Action Code:
 VS

Action Name: ARCH SITE

SEQ: 1

Start Date:

Finish Date:

Qual:

Current Action Lead:

Not reported

Not reported

EPA Perf In-Hse

 Region:
 09

 Site ID:
 0905744

 EPA ID:
 CAD981994858

Direction Distance

EDR ID Number Elevation Site Database(s) **EPA ID Number**

FASHION CLEANERS (Continued)

1015730653

Site Name: **FASHION CLEANERS**

NPL: Ν FF: Ν OU: 00 Action Code: DS **DISCVRY** Action Name:

SEQ:

Start Date: 2000-11-22 05:00:00 Finish Date: 2000-11-22 05:00:00 Qual: Not reported **EPA Perf** Current Action Lead:

Region: 09 Site ID: 0905744 EPA ID: CAD981994858 Site Name: **FASHION CLEANERS**

NPL: FF: Ν OU: 00 Action Code: PΑ Action Name: PΑ SEQ:

Start Date: 2002-10-01 04:00:00 Finish Date: 2006-07-24 04:00:00

Qual:

EPA Perf Current Action Lead:

RCRA-SQG:

Date form received by agency: 09/01/1996

Facility name: **FASHION CLEANERS** Facility address: 834 FOOTHILL BLVD

ARCADIA, CA 91006 CAD981994858

EPA ID: Not reported Contact: Contact address: Not reported Not reported Contact country: US

Contact telephone: Not reported Not reported Contact email:

EPA Region:

Land type: Facility is not located on Indian land. Additional information is not known.

Classification: Small Small Quantity Generator

Description: Handler: generates more than 100 and less than 1000 kg of hazardous

waste during any calendar month and accumulates less than 6000 kg of hazardous waste at any time; or generates 100 kg or less of hazardous waste during any calendar month, and accumulates more than 1000 kg of

hazardous waste at any time

Owner/Operator Summary:

Owner/operator name: TONY ARAMIAN Owner/operator address: NOT REQUIRED

NOT REQUIRED, ME 99999

Owner/operator country: Not reported Owner/operator telephone: 415-555-1212 Owner/operator email: Not reported

Direction Distance Elevation

vation Site Database(s) EPA ID Number

FASHION CLEANERS (Continued)

1015730653

EDR ID Number

Owner/operator fax: Not reported
Owner/operator extension: Not reported
Legal status: Private
Owner/Operator Type: Owner
Owner/Op start date: Not reported
Owner/Op end date: Not reported

Owner/operator name: NOT REQUIRED Owner/operator address: NOT REQUIRED

NOT REQUIRED, ME 99999

Owner/operator country: Not reported Owner/operator telephone: 415-555-1212 Owner/operator email: Not reported Owner/operator fax: Not reported Owner/operator extension: Not reported Legal status: Private Owner/Operator Type: Operator Owner/Op start date: Not reported Owner/Op end date: Not reported

Handler Activities Summary:

U.S. importer of hazardous waste: No Mixed waste (haz. and radioactive): No Recycler of hazardous waste: No Transporter of hazardous waste: No Treater, storer or disposer of HW: No Underground injection activity: No On-site burner exemption: No Furnace exemption: No Used oil fuel burner: No Used oil processor: No User oil refiner: No Used oil fuel marketer to burner: No Used oil Specification marketer: No Used oil transfer facility: No Used oil transporter: No

Historical Generators:

Date form received by agency: 03/13/1987

Site name: FASHION CLEANERS
Classification: Large Quantity Generator

Facility Has Received Notices of Violations:

Regulation violated: FR - 262.10-12.A Area of violation: Generators - General

Date violation determined: 05/11/1994 05/11/1999 Date achieved compliance: Violation lead agency: State Enforcement action: Not reported Not reported Enforcement action date: Enf. disposition status: Not reported Enf. disp. status date: Not reported Enforcement lead agency: Not reported Proposed penalty amount: Not reported Final penalty amount: Not reported Paid penalty amount: Not reported

Direction Distance

EDR ID Number Elevation Site Database(s) **EPA ID Number**

FASHION CLEANERS (Continued)

1015730653

Evaluation Action Summary:

Evaluation date: 05/11/1994

COMPLIANCE EVALUATION INSPECTION ON-SITE Evaluation:

Area of violation: Generators - General

Date achieved compliance: 05/11/1999

State Contractor/Grantee Evaluation lead agency:

K77 **CLAIRE BAILEY RESIDENT** LUST S105051417 SSW 738 BERKSHIRE AVE **CERS** N/A

LA CANADA-FLINTRIDGE, CA 91011 1/4-1/2

0.448 mi.

Site 1 of 2 in cluster K 2363 ft.

LUST REG 4: Relative: Lower Region: 4 Regional Board: 04 Actual:

County: Los Angeles 1169 ft. Facility Id: R-21777 Case Closed Status:

Substance:

Substance Quantity: Not reported Not reported Local Case No: Case Type: Soil

Abatement Method Used at the Site: Excavate and Dispose

Global ID: T0603705340 W Global ID: Not reported Staff: UNK 19000 Local Agency:

Cross Street: **COMMONWEALTH AVE**

Enforcement Type: Not reported Date Leak Discovered: 6/7/1994

Date Leak First Reported: 4/12/1995

Date Leak Record Entered: 12/7/1995 Not reported Date Confirmation Began: Date Leak Stopped: Not reported

Date Case Last Changed on Database: 12/7/1995 Date the Case was Closed: 4/12/1995

Tank Closure How Leak Discovered: How Leak Stopped: Not reported Cause of Leak: Not reported Leak Source:

Tank

Operator: OLD CASE #951207-07

Water System: Not reported Well Name: Not reported

Approx. Dist To Production Well (ft): 3291.3894232187465531867758773

Source of Cleanup Funding: Tank

Preliminary Site Assessment Workplan Submitted: Not reported Preliminary Site Assessment Began: Not reported Pollution Characterization Began: Not reported Remediation Plan Submitted: Not reported Remedial Action Underway: Not reported Not reported Post Remedial Action Monitoring Began: **Enforcement Action Date:** Not reported Historical Max MTBE Date: Not reported Hist Max MTBE Conc in Groundwater: Not reported Hist Max MTBE Conc in Soil: Not reported Significant Interim Remedial Action Taken: Not reported

GW Qualifier: Not reported

Direction Distance

EDR ID Number Elevation Site Database(s) **EPA ID Number**

CLAIRE BAILEY RESIDENT (Continued)

S105051417

Soil Qualifier: Not reported Organization: Not reported Not reported Owner Contact: Responsible Party: BAILEY, CLAIRE

RP Address: 738 BERKSHIRE AVE, LA CANADA CA 91011

Program: LUST Lat/Long: 34.1937353 / -1 Local Agency Staff: Not reported Beneficial Use: Not reported Priority: Not reported Cleanup Fund Id: Not reported Suspended: Not reported

Assigned Name: Not reported Summary: Not reported

CERS:

Name: CLAIRE BAILEY RESIDENT Address: 738 BERKSHIRE AVE

City,State,Zip: LA CANADA-FLINTRIDGE, CA 91011

Site ID: 239306 CERS ID: T0603705340

CERS Description: Leaking Underground Storage Tank Cleanup Site

Affiliation:

Regional Board Caseworker Affiliation Type Desc:

Entity Name: YUE RONG - LOS ANGELES RWQCB (REGION 4)

Entity Title: Not reported

Affiliation Address: 320 W. 4TH ST., SUITE 200

Affiliation City: Los Angeles

Affiliation State: CA

Affiliation Country: Not reported Affiliation Zip: Not reported Affiliation Phone: Not reported

Local Agency Caseworker Affiliation Type Desc:

JOHN AWUJO - LOS ANGELES COUNTY Entity Name:

Entity Title: Not reported

900 S FREMONT AVE Affiliation Address:

ALHAMBRA Affiliation City:

Affiliation State: CA

Affiliation Country: Not reported Affiliation Zip: Not reported Affiliation Phone: 6264583507

CLAIRE BAILEY RESIDENT LUST S101704493

738 BERKSHIRE AVE 1/4-1/2 LA CANADA-FLINTRIDGE, CA 91011

0.448 mi.

K78

SSW

2363 ft. Site 2 of 2 in cluster K

Relative: LUST: Lower CLAIRE BAILEY RESIDENT Name: Address: 738 BERKSHIRE AVE Actual:

City,State,Zip: LA CANADA-FLINTRIDGE, CA 91011 1169 ft.

LOS ANGELES COUNTY Lead Agency: Case Type: LUST Cleanup Site

 $http://geotracker.waterboards.ca.gov/profile_report.asp?global_id=T0603705340$ Geo Track:

N/A

HIST CORTESE

Direction Distance

Elevation Site Database(s) EPA ID Number

CLAIRE BAILEY RESIDENT (Continued)

S101704493

EDR ID Number

Global Id: T0603705340
Latitude: 34.1937353
Longitude: -118.1950625

Status: Completed - Case Closed

Status Date: 04/12/1995
Case Worker: JOA
RB Case Number: R-21777

Local Agency: LOS ANGELES COUNTY

File Location: Not reported Local Case Number: Not reported Potential Media Affect: Soil Potential Contaminants of Concern: Aviation Site History: Not reported

LUST:

Global Id: T0603705340

Contact Type: Local Agency Caseworker

Contact Name: JOHN AWUJO

Organization Name: LOS ANGELES COUNTY Address: 900 S FREMONT AVE

City: ALHAMBRA

Email: jawujo@dpw.lacounty.gov

Phone Number: 6264583507

Global Id: T0603705340

Contact Type: Regional Board Caseworker

Contact Name: YUE RONG

Organization Name: LOS ANGELES RWQCB (REGION 4)

Address: 320 W. 4TH ST., SUITE 200

City: Los Angeles

Email: yrong@waterboards.ca.gov

Phone Number: Not reported

LUST:

Global Id: T0603705340
Action Type: Other
Date: 06/07/1994
Action: Leak Discovery

 Global Id:
 T0603705340

 Action Type:
 Other

 Date:
 04/12/1995

 Action:
 Leak Reported

LUST:

Global Id: T0603705340

Status: Open - Case Begin Date

Status Date: 06/07/1994

Global Id: T0603705340

Status: Completed - Case Closed

Status Date: 04/12/1995

HIST CORTESE:

edr_fname: CLARIE BAILEY RESIDENT

Direction Distance

EDR ID Number Elevation Site Database(s) **EPA ID Number**

CLAIRE BAILEY RESIDENT (Continued)

S101704493

edr_fadd1: 738 BERKSHIRE

LA CANADA FLINTRIDGE, CA 91011 City,State,Zip:

CORTESE Region: Facility County Code: 19 Reg By: **LTNKA** Reg Id: R-2177

79 SPORTS CHALET RENTAL FACILITY LUST S101296495

HIST CORTESE 975 FOOTHILL BLVD N/A

WNW 1/4-1/2 LA CANADA-FLINTRIDGE, CA 91011 **CERS**

0.499 mi. 2635 ft.

Relative: LUST:

Higher SPORTS CHALET RENTAL FACILITY Name:

Address: 975 FOOTHILL BLVD Actual:

City, State, Zip: LA CANADA-FLINTRIDGE, CA 91011 1306 ft. Lead Agency: LOS ANGELES RWQCB (REGION 4)

> Case Type: LUST Cleanup Site

Geo Track: $http://geotracker.waterboards.ca.gov/profile_report.asp?global_id=T0603704246$

T0603704246 Global Id: Latitude: 34.2044069 -118.1998428 Longitude:

Completed - Case Closed Status:

Status Date: 04/25/1997 Case Worker: YR RB Case Number: I-15019

LOS ANGELES COUNTY Local Agency:

Not reported File Location: Local Case Number: Not reported Potential Media Affect: Soil Potential Contaminants of Concern: Gasoline Site History: Not reported

LUST:

Global Id: T0603704246

Contact Type: Local Agency Caseworker

JOHN AWUJO Contact Name:

Organization Name: LOS ANGELES COUNTY Address: 900 S FREMONT AVE

City: ALHAMBRA

Email: jawujo@dpw.lacounty.gov

Phone Number: 6264583507

Global Id: T0603704246

Contact Type: Regional Board Caseworker

YUE RONG Contact Name:

LOS ANGELES RWQCB (REGION 4) Organization Name:

320 W. 4TH ST., SUITE 200 Address:

City: Los Angeles

Email: yrong@waterboards.ca.gov

Phone Number: Not reported

LUST:

Global Id: T0603704246 Action Type: Other Date: 09/25/1991 Action: Leak Discovery

Direction Distance

Elevation Site Database(s) EPA ID Number

SPORTS CHALET RENTAL FACILITY (Continued)

S101296495

EDR ID Number

 Global Id:
 T0603704246

 Action Type:
 Other

 Date:
 09/25/1991

 Action:
 Leak Stopped

 Global Id:
 T0603704246

 Action Type:
 Other

 Date:
 11/04/1991

 Action:
 Leak Reported

LUST:

Global Id: T0603704246

Status: Open - Case Begin Date

Status Date: 09/25/1991

Global Id: T0603704246

Status: Open - Site Assessment

Status Date: 09/25/1991

Global Id: T0603704246

Status: Open - Site Assessment

Status Date: 10/18/1995

Global Id: T0603704246

Status: Completed - Case Closed

Status Date: 04/25/1997

LUST REG 4:

Region: 4 Regional Board: 04

County: Los Angeles
Facility Id: I-15019
Status: Case Closed
Substance: Gasoline
Substance Quantity: Not reported
Local Case No: Not reported
Case Type: Soil

Abatement Method Used at the Site: Not reported

Global ID: T0603704246
W Global ID: W0603700933
Staff: UNK
Local Agency: 19000

Cross Street: ANGELES CREST HWY

Enforcement Type: Not reported Date Leak Discovered: 9/25/1991

Date Leak First Reported: 11/4/1991

Date Leak Record Entered: 12/20/1991
Date Confirmation Began: Not reported
Date Leak Stopped: 9/25/1991

Date Case Last Changed on Database: 10/18/1995 Date the Case was Closed: 4/25/1997

How Leak Discovered: Tank Closure
How Leak Stopped: Not reported
Cause of Leak: UNK
Leak Source: UNK

Direction Distance

Distance Elevation Site EDR ID Number

Database(s) EPA ID Number

SPORTS CHALET RENTAL FACILITY (Continued)

S101296495

Operator: OLBERZ, NORBERT

Water System: PALOMAR MOUNTAIN MUTUAL WATER COMPANY

Well Name: Not reported

Approx. Dist To Production Well (ft): 1509.7040128871560402720671357

Source of Cleanup Funding: UNK Preliminary Site Assessment Workplan Submitted: 10/18/1995 Preliminary Site Assessment Began: 9/25/1991 Pollution Characterization Began: Not reported Remediation Plan Submitted: Not reported Remedial Action Underway: Not reported Post Remedial Action Monitoring Began: Not reported **Enforcement Action Date:** Not reported Historical Max MTBE Date: Not reported Hist Max MTBE Conc in Groundwater: Not reported Hist Max MTBE Conc in Soil: Not reported Significant Interim Remedial Action Taken: Not reported

GW Qualifier: Not reported Soil Qualifier: Not reported Organization: Not reported Owner Contact: Not reported

Responsible Party: SPORT CHALET CORP

RP Address: 920 FOOTHILL BLVD, LA CANADA CA 91011

Program: LUST

Lat/Long: 34.2044069 / -1
Local Agency Staff: Not reported
Beneficial Use: Not reported
Priority: Not reported
Cleanup Fund Id: Not reported
Suspended: Not reported
Assigned Name: 1900933-001GEN

Summary: 5 TANKS REMOVED. SOIL CONTAMINATION (40~80 FT). GW @ 166 FT.LOW

BENZENE CONC. NO SOIL CLEANUP NEEDED. LOW RISK SOIL ONLYCASE. (SEE

CLOSURE REVIEW FORM).

HIST CORTESE:

edr_fname: SPORTS CHALET RENTAL FACI

edr_fadd1: 975 FOOTHILL City,State,Zip: LA CANADA, CA 91011

Region: CORTESE
Facility County Code: 19
Reg By: LTNKA
Reg Id: I-15019

CERS:

Name: SPORTS CHALET RENTAL FACILITY

Address: 975 FOOTHILL BLVD

City, State, Zip: LA CANADA-FLINTRIDGE, CA 91011

Site ID: 191609 CERS ID: T0603704246

CERS Description: Leaking Underground Storage Tank Cleanup Site

Affiliation:

Affiliation Type Desc: Local Agency Caseworker

Entity Name: JOHN AWUJO - LOS ANGELES COUNTY

Entity Title: Not reported

Affiliation Address: 900 S FREMONT AVE

Affiliation City: ALHAMBRA

Direction Distance

EDR ID Number Elevation Site Database(s) **EPA ID Number**

SPORTS CHALET RENTAL FACILITY (Continued)

S101296495

CERS HAZ WASTE

DRYCLEANERS

FINDS

ECHO

EMI

Affiliation State: CA

Affiliation Country: Not reported Affiliation Zip: Not reported Affiliation Phone: 6264583507

Regional Board Caseworker Affiliation Type Desc:

YUE RONG - LOS ANGELES RWQCB (REGION 4) Entity Name:

Entity Title: Not reported

Affiliation Address: 320 W. 4TH ST., SUITE 200

Affiliation City: Los Angeles

Affiliation State: CA

Affiliation Country: Not reported Affiliation Zip: Not reported Affiliation Phone: Not reported

80 **FLINTRIDGE CLEANERS** RCRA-SQG 1000322754 WNW **ENVIROSTOR** CAD981978265 1121 FOOTHILL BLVD

LA CANADA, CA 91011 1/2-1 0.726 mi.

3833 ft. Relative: Higher

HAZNET Actual: LOS ANGELES CO. HMS 1351 ft. **CERS**

RCRA-SQG:

Date form received by agency: 09/01/1996

Facility name: FLINTRIDGE CLEANERS Facility address: 1121 FOOTHILL BLVD LA CANADA, CA 91011

EPA ID: CAD981978265 Contact: Not reported Contact address: Not reported Not reported

Contact country: US

Contact telephone: Not reported Contact email: Not reported

EPA Region:

Land type: Facility is not located on Indian land. Additional information is not known.

Small Small Quantity Generator Classification:

Description: Handler: generates more than 100 and less than 1000 kg of hazardous

> waste during any calendar month and accumulates less than 6000 kg of hazardous waste at any time; or generates 100 kg or less of hazardous waste during any calendar month, and accumulates more than 1000 kg of

hazardous waste at any time

Owner/Operator Summary:

Owner/operator name: JOSEPH MOURADIAN Owner/operator address: NOT REQUIRED

NOT REQUIRED, ME 99999

Owner/operator country: Not reported Owner/operator telephone: 415-555-1212 Owner/operator email: Not reported Owner/operator fax: Not reported Owner/operator extension: Not reported

Direction Distance Elevation

ation Site Database(s) EPA ID Number

FLINTRIDGE CLEANERS (Continued)

1000322754

EDR ID Number

Legal status: Private
Owner/Operator Type: Owner
Owner/Op start date: Not reported
Owner/Op end date: Not reported

Owner/operator name: NOT REQUIRED Owner/operator address: NOT REQUIRED

NOT REQUIRED, ME 99999

Owner/operator country: Not reported Owner/operator telephone: 415-555-1212 Owner/operator email: Not reported Not reported Owner/operator fax: Owner/operator extension: Not reported Legal status: Private Owner/Operator Type: Operator Not reported Owner/Op start date: Owner/Op end date: Not reported

Handler Activities Summary:

U.S. importer of hazardous waste: No Mixed waste (haz. and radioactive): No Recycler of hazardous waste: No Transporter of hazardous waste: No Treater, storer or disposer of HW: No Underground injection activity: No On-site burner exemption: No Furnace exemption: No Used oil fuel burner: No Used oil processor: No User oil refiner: No Used oil fuel marketer to burner: No Used oil Specification marketer: No Used oil transfer facility: No Used oil transporter: No

Historical Generators:

Date form received by agency: 04/15/1987

Site name: FLINTRIDGE CLEANERS
Classification: Large Quantity Generator

Violation Status: No violations found

Evaluation Action Summary:

Evaluation date: 07/13/1993

Evaluation: COMPLIANCE EVALUATION INSPECTION ON-SITE

Area of violation: Not reported Date achieved compliance: Not reported

Evaluation lead agency: State Contractor/Grantee

ENVIROSTOR:

Name: FLINTRIDGE CLEANERS
Address: 1121 FOOTHILL BLVD.
City,State,Zip: LA CANADA, CA 91011

Facility ID: 19170003

Status: Inactive - Action Required

Status Date: 04/22/2004

Direction Distance

Elevation Site Database(s) EPA ID Number

FLINTRIDGE CLEANERS (Continued)

1000322754

EDR ID Number

Site Code: 301212
Site Type: Evaluation
Site Type Detailed: Evaluation
Acres: 0.1
NPL: NO

Regulatory Agencies:
Lead Agency:
Program Manager:
Supervisor:
Division Branch:
NONE SPECIFIED
NONE SPECIFIED
Not reported
Juli Propes
Cleanup Chatsworth

Assembly: 43 Senate: 25

Special Program: Not reported

Restricted Use: NO

Site Mgmt Req: NONE SPECIFIED Funding: EPA Grant Latitude: 34.20602 Longitude: -118.2031 APN: 5812022012 Past Use: DRY CLEANING

Potential COC: Tetrachloroethylene (PCE Confirmed COC: Tetrachloroethylene (PCE

Potential Description: SOIL, SV
Alias Name: 5812022012
Alias Type: APN
Alias Name: CAN000905743
Alias Type: CERCLIS ID

Alias Type: CERCLIS I Alias Name: 301212

Alias Type: Project Code (Site Code)

Alias Name: 19170003

Alias Type: Envirostor ID Number

Completed Info:

Completed Area Name: PROJECT WIDE
Completed Sub Area Name: Not reported
Completed Document Type: Site Screening
Completed Date: 11/22/2000

Comments: Site Screening Completed

Future Area Name: Not reported Not reported Future Sub Area Name: Not reported Future Document Type: Future Due Date: Not reported Schedule Area Name: Not reported Schedule Sub Area Name: Not reported Schedule Document Type: Not reported Schedule Due Date: Not reported Schedule Revised Date: Not reported

CERS HAZ WASTE:

 Site ID:
 30635

 CERS ID:
 10292017

Name: FLINTRIDGE CLEANERS
Address: 1121 FOOTHILL BLVD

City, State, Zip: LA CANADA FLINTRIDGE, CA 91011

CERS Description: Hazardous Waste Generator

Direction Distance Elevation

ation Site Database(s) EPA ID Number

FLINTRIDGE CLEANERS (Continued)

1000322754

EDR ID Number

Evaluation:

Eval General Type: Compliance Evaluation Inspection

Eval Date: 06-12-2017

Violations Found: No

Eval Type: Routine done by local agency

Eval Notes: Not reported

Eval Division: Los Angeles County Fire Department

Eval Program: HMRRP Eval Source: CERS

Eval General Type: Compliance Evaluation Inspection

Eval Date: 06-12-2017

Violations Found: No

Eval Type: Routine done by local agency

Eval Notes: Not reported

Eval Division: Los Angeles County Fire Department

Eval Program: HW
Eval Source: CERS

Eval General Type: Compliance Evaluation Inspection

Eval Date: 02-21-2014

Violations Found: No

Eval Type: Routine done by local agency

Eval Notes: Not reported

Eval Division: Los Angeles County Fire Department

Eval Program: HW
Eval Source: CERS

Eval General Type: Compliance Evaluation Inspection

Eval Date: 02-21-2014

Violations Found: No

Eval Type: Routine done by local agency

Eval Notes: Not reported

Eval Division: Los Angeles County Fire Department

Eval Program: HMRRP Eval Source: CERS

Coordinates:

Site ID: 30635

Facility Name: FLINTRIDGE CLEANERS

Env Int Type Code: HWG
Program ID: 10292017
Coord Name: Not reported

Ref Point Type Desc: Center of a facility or station.

Latitude: 34.206090 Longitude: -118.203140

Affiliation:

Affiliation Type Desc: CUPA District

Entity Name: Los Angeles County Fire

Entity Title: Not reported

Affiliation Address: 5825 Rickenbacker Road

Affiliation City: Commerce
Affiliation State: CA

Affiliation Country: Not reported Affiliation Zip: 90040-3027

Distance

Elevation Site Database(s) EPA ID Number

FLINTRIDGE CLEANERS (Continued)

1000322754

EDR ID Number

Affiliation Phone: (323) 890-4045

Document Preparer Affiliation Type Desc: Entity Name: emin baltazar **Entity Title:** Not reported Affiliation Address: Not reported Affiliation City: Not reported Affiliation State: Not reported Affiliation Country: Not reported Affiliation Zip: Not reported Affiliation Phone: Not reported

Affiliation Type Desc: Environmental Contact Entity Name: edwin baltazar

Entity Title: Not reported

Affiliation Address: 1121 FOOTHILL BLVD
Affiliation City: LA CANADA FLINTRIDGE

Affiliation State: CA

Affiliation Country: Not reported
Affiliation Zip: 91011
Affiliation Phone: Not reported

Affiliation Type Desc: Property Owner
Entity Name: amin baltazar
Entity Title: Not reported

Affiliation Address: 1121 FOOTHILL BLVD
Affiliation City: LA CANADA FLINTRIDGE

Affiliation State: CA

Affiliation Country: United States
Affiliation Zip: 91011
Affiliation Phone: (818) 631-3102

Affiliation Type Desc: Facility Mailing Address
Entity Name: Mailing Address
Entity Title: Not reported

Affiliation Address: 1121 FOOTHILL BLVD
Affiliation City: LA CANADA FLINTRI

Affiliation State: CA

Affiliation Country: Not reported
Affiliation Zip: 91011
Affiliation Phone: Not reported

Affiliation Type Desc: Legal Owner

Entity Name: AMOSH MIYRZAEAN

Entity Title: Not reported

Affiliation Address: 1121 FOOTHILL BLVD
Affiliation City: LA CANADA FLINTRI

Affiliation State: CA
Affiliation Country: United States
Affiliation Zip: 91011
Affiliation Phone: (818) 952-1777

Affiliation Type Desc: Identification Signer
Entity Name: emin baltazar
Entity Title: owner

Affiliation City: owner

Not reported

Not reported

Not reported

Direction
Distance
Elevation

tion Site Database(s) EPA ID Number

FLINTRIDGE CLEANERS (Continued)

1000322754

EDR ID Number

Affiliation State: Not reported
Affiliation Country: Not reported
Affiliation Zip: Not reported
Affiliation Phone: Not reported

Affiliation Type Desc: Parent Corporation
Entity Name: FLINTRIDGE CLEANERS

Entity Title: Not reported
Affiliation Address: Not reported
Affiliation City: Not reported
Affiliation State: Not reported
Affiliation Country: Not reported
Affiliation Zip: Not reported
Affiliation Phone: Not reported

Affiliation Type Desc: Operator

Entity Name: AMOSH MIYRZAEAN

Entity Title: Not reported
Affiliation Address: Not reported
Affiliation City: Not reported
Affiliation State: Not reported
Affiliation Country: Not reported
Affiliation Zip: Not reported
Affiliation Phone: (818) 952-1777

FINDS:

Registry ID: 110002762564

Environmental Interest/Information System

California Hazardous Waste Tracking System - Datamart (HWTS-DATAMART) provides California with information on hazardous waste shipments for generators, transporters, and treatment, storage, and disposal facilities.

RCRAInfo is a national information system that supports the Resource Conservation and Recovery Act (RCRA) program through the tracking of events and activities related to facilities that generate, transport, and treat, store, or dispose of hazardous waste. RCRAInfo allows RCRA program staff to track the notification, permit, compliance, and corrective action activities required under RCRA.

STATE MASTER

<u>Click this hyperlink</u> while viewing on your computer to access additional FINDS: detail in the EDR Site Report.

ECHO:

Envid: 1000322754 Registry ID: 110002762564

DFR URL: http://echo.epa.gov/detailed-facility-report?fid=110002762564

DRYCLEANERS:

Name: FLINTRIDGE CLEANERS

Direction Distance

Elevation Site Database(s) EPA ID Number

FLINTRIDGE CLEANERS (Continued)

1000322754

EDR ID Number

Address: 1121 FOOTHILL BLVD
City,State,Zip: LA CANADA, CA 910110000

EPA ld: CAD981978265

NAICS Code: 81232

NAICS Description: Drycleaning and Laundry Services (except Coin-Operated)

SIC Code: 7211

SIC Description: Power Laundries, Family and Commercial

Create Date: 07/03/1987 Facility Active: Yes

Inactive Date: Not reported
Facility Addr2: Not reported
Owner Name: EMIN BALTAZAR
Owner Address: 1121 FOOTHILL BLVD

Owner Address 2: Not reported Owner Telephone: 8189521777

Contact Name: EMIL BALTAZAR MANAGER
Contact Address: 1121 FOOTHILL BLVD

Contact Address 2: Not reported Contact Telephone: 8189521777 Mailing Name: Not reported

Mailing Address 1: 1121 FOOTHILL BLVARD

Mailing Address 2: Not reported
Mailing City: LA CANADA
Mailing State: CA

Mailing Zip: 910110000 Owner Fax: 0000000000

Region Code: 3

DRYCLEAN SOUTH COAST:

Name: FLINTRIDGE CLEANERS
Address: 1121 FOOTHILL BLVD

City,State,Zip: LA CANADA FLINTRIDGE, CA 91011

 Facility ID:
 52120

 Application Number:
 142029

 Permit Number:
 M50903

 Status:
 S

Representative Name: JOSEPH MOUSADIAN

Representative Telephone: 818 9521777
Permit Status: INACTIVE
BCAT Number: 000234

BCAT Description: DRY CLEANING EQUIP PERCHLOROETHYLENE

CCAT Number: 04

CCAT Description: VAPOR RECOVERY UNIT COMPRESS & CONDENSE

UTM East: 389.42001343 UTM North: 3784.7800293

EMI:

Name: FLINTRIDGE CLEANERS, J. MOUSAD

Address: 1121 FOOTHILL BL
City, State, Zip: LA CANADA, CA 910110000

 Year:
 1987

 County Code:
 19

 Air Basin:
 SC

 Facility ID:
 52120

 Air District Name:
 SC

 SIC Code:
 7216

Direction Distance

Elevation Site Database(s) **EPA ID Number**

FLINTRIDGE CLEANERS (Continued)

1000322754

EDR ID Number

Air District Name: SOUTH COAST AQMD

Community Health Air Pollution Info System: Not reported Consolidated Emission Reporting Rule: Not reported

Total Organic Hydrocarbon Gases Tons/Yr: 2 Reactive Organic Gases Tons/Yr: 0 Carbon Monoxide Emissions Tons/Yr: 0 NOX - Oxides of Nitrogen Tons/Yr: 0 SOX - Oxides of Sulphur Tons/Yr: 0 Particulate Matter Tons/Yr: 0 Part. Matter 10 Micrometers and Smllr Tons/Yr:0

FLINTRIDGE CLEANERS, J. MOURAD Name:

Address: 1121 FOOTHILL BL

City, State, Zip: LA CANADA FLINTRIDGE, CA 910110000

Year: 1990 County Code: 19 SC Air Basin: Facility ID: 52120 Air District Name: SC SIC Code: 7216

Air District Name: SOUTH COAST AQMD

Community Health Air Pollution Info System: Not reported Consolidated Emission Reporting Rule: Not reported

Total Organic Hydrocarbon Gases Tons/Yr: Reactive Organic Gases Tons/Yr: 0 Carbon Monoxide Emissions Tons/Yr: 0 NOX - Oxides of Nitrogen Tons/Yr: 0 SOX - Oxides of Sulphur Tons/Yr: 0 Particulate Matter Tons/Yr: 0

Part. Matter 10 Micrometers and Smllr Tons/Yr:0

HAZNET:

Name: FLINTRIDGE CLEANERS Address: 1121 FOOTHILL BLVD City,State,Zip: LA CANADA, CA 910110000

Year: 2017

GEPAID: CAD981978265

Contact: EMIL BALTAZAR MANAGER

8189521777 Telephone: Mailing Name: Not reported

Mailing Address: 1121 FOOTHILL BLVARD Mailing City, St, Zip: LA CANADA, CA 910110000

Gen County: Los Angeles TSD EPA ID: NED981723513

TSD County: 99

Tons: Not reported

CA Waste Code:

H040-Incineration--Thermal Destruction Other Than Use As A Fuel Method:

Facility County: Los Angeles

Name: FLINTRIDGE CLEANERS Address: 1121 FOOTHILL BLVD City,State,Zip: LA CANADA, CA 910110000

Year: 2015

GEPAID: CAD981978265

Contact: **EDWIN BALTAZAR MANAGER**

Telephone: 8189521777

Direction Distance

Elevation Site Database(s) EPA ID Number

FLINTRIDGE CLEANERS (Continued)

1000322754

EDR ID Number

Mailing Name: Not reported

Mailing Address: 1121 FOOTHILL BLVARD
Mailing City,St,Zip: LA CANADA, CA 910110000

Gen County: Los Angeles TSD EPA ID: NED981723513

TSD County: 99 Tons: 0.06

CA Waste Code: 741-Liquids with halogenated organic compounds >= 1,000 Mg./L Method: H040-Incineration--Thermal Destruction Other Than Use As A Fuel

Facility County: Los Angeles

Name: FLINTRIDGE CLEANERS
Address: 1121 FOOTHILL BLVD
City,State,Zip: LA CANADA, CA 910110000

Year: 2014

GEPAID: CAD981978265

Contact: EDWIN BALTAZAR MANAGER

Telephone: 8189521777 Mailing Name: Not reported

Mailing Address: 1121 FOOTHILL BLVARD
Mailing City,St,Zip: LA CANADA, CA 910110000

Gen County: Los Angeles TSD EPA ID: NED981723513

TSD County: 99 Tons: 0.06

CA Waste Code: 741-Liquids with halogenated organic compounds >= 1,000 Mg./L

Method: H141-Storage, Bulking, And/Or Transfer Off Site--No Treatment/Reovery

(H010-H129) Or (H131-H135)

Facility County: Los Angeles

Name: FLINTRIDGE CLEANERS
Address: 1121 FOOTHILL BLVD
City,State,Zip: LA CANADA, CA 910110000

Year: 2014

GEPAID: CAD981978265

Contact: EDWIN BALTAZAR MANAGER

Telephone: 8189521777 Mailing Name: Not reported

Mailing Address: 1121 FOOTHILL BLVARD
Mailing City, St, Zip: LA CANADA, CA 910110000

Gen County: Los Angeles
TSD EPA ID: CAD044429835
TSD County: Los Angeles
Tons: 0.075

CA Waste Code: 741-Liquids with halogenated organic compounds >= 1,000 Mg./L

Method: H141-Storage, Bulking, And/Or Transfer Off Site--No Treatment/Reovery

(H010-H129) Or (H131-H135)

Facility County: Los Angeles

Name: FLINTRIDGE CLEANERS
Address: 1121 FOOTHILL BLVD
City,State,Zip: LA CANADA, CA 910110000

Year: 2013

GEPAID: CAD981978265

Contact: EDWIN BALTAZAR MANAGER

Telephone: 8189521777 Mailing Name: Not reported

Direction Distance

Elevation Site Database(s) EPA ID Number

FLINTRIDGE CLEANERS (Continued)

1000322754

EDR ID Number

Mailing Address: 1121 FOOTHILL BLVARD
Mailing City, St, Zip: LA CANADA, CA 910110000

Gen County: Los Angeles
TSD EPA ID: CAT000613893
TSD County: Los Angeles
Tons: 0.175

CA Waste Code: 741-Liquids with halogenated organic compounds >= 1,000 Mg./L
Method: H141-Storage, Bulking, And/Or Transfer Off Site--No Treatment/Reovery

(H010-H129) Or (H131-H135)

Facility County: Los Angeles

<u>Click this hyperlink</u> while viewing on your computer to access 31 additional CA_HAZNET: record(s) in the EDR Site Report.

LOS ANGELES CO. HMS:

Name: FLINTRIDGE CLEANERS Address: 1121 FOOTHILL BLVD

City, State, Zip: LA CANADA FLINTRIDGE, CA 910113207

Region: LA Permit Category: I

Facility Id: 018271-025418

Facility Type: 05
Facility Status: Permit
Area: 3Z
Permit Number: 000286615
Permit Status: Closed

Name: FLINTRIDGE CLEANERS Address: 1121 FOOTHILL BLVD

City, State, Zip: LA CANADA FLINTRIDGE, CA 910113207

Region: LA Permit Category: I

Facility Id: 018271-025418

Facility Type: 01
Facility Status: Permit
Area: 3Z
Permit Number: 000334078
Permit Status: Permit

Name: FLINTRIDGE CLEANERS Address: 1121 FOOTHILL BLVD

City, State, Zip: LA CANADA FLINTRIDGE, CA 910113207

Region: LA

Permit Category: Not reported
Facility Id: 018271-042173
Facility Type: Not reported
Facility Status: OPEN
Area: 3Z

Permit Number: Not reported Permit Status: Not reported

CERS:

Name: FLINTRIDGE CLEANERS
Address: 1121 FOOTHILL BLVD

City, State, Zip: LA CANADA FLINTRIDGE, CA 91011

Site ID: 30635

Map ID MAP FINDINGS

Direction Distance Elevation

evation Site Database(s) EPA ID Number

FLINTRIDGE CLEANERS (Continued)

1000322754

EDR ID Number

CERS ID: 10292017

CERS Description: Chemical Storage Facilities

Evaluation:

Eval General Type: Compliance Evaluation Inspection

Eval Date: 06-12-2017

Violations Found: No

Eval Type: Routine done by local agency

Eval Notes: Not reported

Eval Division: Los Angeles County Fire Department

Eval Program: HMRRP Eval Source: CERS

Eval General Type: Compliance Evaluation Inspection

Eval Date: 06-12-2017

Violations Found: No

Eval Type: Routine done by local agency

Eval Notes: Not reported

Eval Division: Los Angeles County Fire Department

Eval Program: HW
Eval Source: CERS

Eval General Type: Compliance Evaluation Inspection

Eval Date: 02-21-2014

Violations Found: No

Eval Type: Routine done by local agency

Eval Notes: Not reported

Eval Division: Los Angeles County Fire Department

Eval Program: HW
Eval Source: CERS

Eval General Type: Compliance Evaluation Inspection

Eval Date: 02-21-2014

Violations Found: No

Eval Type: Routine done by local agency

Eval Notes: Not reported

Eval Division: Los Angeles County Fire Department

Eval Program: HMRRP Eval Source: CERS

Coordinates:

Site ID: 30635

Facility Name: FLINTRIDGE CLEANERS

Env Int Type Code: HWG
Program ID: 10292017
Coord Name: Not reported

Ref Point Type Desc: Center of a facility or station.

Latitude: 34.206090 Longitude: -118.203140

Affiliation:

Affiliation Type Desc: CUPA District

Entity Name: Los Angeles County Fire

Entity Title: Not reported

Affiliation Address: 5825 Rickenbacker Road

Affiliation City: Commerce
Affiliation State: CA

Map ID MAP FINDINGS

Distance Elevation

vation Site Database(s) EPA ID Number

FLINTRIDGE CLEANERS (Continued)

1000322754

EDR ID Number

Affiliation Country: Not reported
Affiliation Zip: 90040-3027
Affiliation Phone: (323) 890-4045

Affiliation Type Desc: **Document Preparer** Entity Name: emin baltazar Entity Title: Not reported Affiliation Address: Not reported Affiliation City: Not reported Affiliation State: Not reported Not reported Affiliation Country: Not reported Affiliation Zip: Affiliation Phone: Not reported

Affiliation Type Desc: Environmental Contact Entity Name: edwin baltazar Entity Title: Not reported

Affiliation Address: 1121 FOOTHILL BLVD
Affiliation City: LA CANADA FLINTRIDGE

Affiliation State: CA

Affiliation Country: Not reported
Affiliation Zip: 91011
Affiliation Phone: Not reported

Affiliation Type Desc: Property Owner
Entity Name: amin baltazar
Entity Title: Not reported

Affiliation Address: 1121 FOOTHILL BLVD
Affiliation City: LA CANADA FLINTRIDGE

Affiliation State: CA

Affiliation Country: United States
Affiliation Zip: 91011

Affiliation Phone: (818) 631-3102

Affiliation Type Desc: Facility Mailing Address
Entity Name: Mailing Address
Entity Title: Not reported

Affiliation Address: 1121 FOOTHILL BLVD
Affiliation City: LA CANADA FLINTRI

Affiliation State: CA

Affiliation Country: Not reported
Affiliation Zip: 91011
Affiliation Phone: Not reported

Affiliation Type Desc: Legal Owner

Entity Name: AMOSH MIYRZAEAN

Entity Title: Not reported

Affiliation Address: 1121 FOOTHILL BLVD
Affiliation City: LA CANADA FLINTRI

Affiliation State: CA

Affiliation Country: United States
Affiliation Zip: 91011
Affiliation Phone: (818) 952-1777

Affiliation Type Desc: Identification Signer Entity Name: emin baltazar Entity Title: owner

MAP FINDINGS Map ID

Direction Distance

EDR ID Number Elevation Site Database(s) **EPA ID Number**

FLINTRIDGE CLEANERS (Continued)

1000322754

Affiliation Address: Not reported Not reported Affiliation City: Affiliation State: Not reported Affiliation Country: Not reported Affiliation Zip: Not reported Affiliation Phone: Not reported

Parent Corporation Affiliation Type Desc: Entity Name: FLINTRIDGE CLEANERS

Entity Title: Not reported Affiliation Address: Not reported Affiliation City: Not reported Affiliation State: Not reported Affiliation Country: Not reported Affiliation Zip: Not reported Not reported Affiliation Phone:

Affiliation Type Desc: Operator

Entity Name: AMOSH MIYRZAEAN

Entity Title: Not reported Affiliation Address: Not reported Affiliation City: Not reported Affiliation State: Not reported Affiliation Country: Not reported Not reported Affiliation Zip: Affiliation Phone: (818) 952-1777

81 **JET PROPULSION LAB** FUDS 1024903550 East N/A

CA99799F546700

1/2-1 LA CANADA/FLINTRIDGE, CA

0.964 mi. 5090 ft.

FUDS: Relative:

Higher EPA Region:

Installation ID: Actual: Congressional District Number: 28 1368 ft.

Facility Name: JET PROPULSION LAB

FUDS Number: J09CA0402

City: LA CANADA/FLINTRIDGE

State:

LOS ANGELES County: Telephone: 213-452-3920

USACE Division: South Pacific Division (SPD) **USACE** District: Los Angeles District (SPL)

Properties with all projects at site closeout Status:

Current Owner: State Government X Coord: -118.175000000249 Y Coord: 34.202777780171203 Latitude: 34.202777779999998

Longitude: -118.175

FUDS Detail as of Jan 2015:

Fiscal Year: 2013

Federal Facility ID: CA9799F5467 RAB: Not reported NPL Status: Listed

Map ID MAP FINDINGS Direction

Distance Elevation Site EDR ID Number

Database(s) EPA ID Number

JET PROPULSION LAB (Continued)

1024903550

Description: This site consists of 150 acres in the San Gabriel Mountain foothills

approximately 4 miles northwest of Pasadena. The property immediately

west of the site is residential. NASA still has custody of the

facility. CALTECH continues to operate the facility for research and

testing under NASA.

History: The facility was built for the Army Air Corps between 1945 and 1958 as

a research facility for rocketry and jet propulsion. In 1958, custody

and jurisdiction over the laboratory was transferred.

CTC: 1303.7
Current Program: Not reported
Future Program: Not reported
Institutional ID: 61089

Count: 0 records. ORPHAN SUMMARY

City EDR ID Site Name Site Address Zip Database(s)

NO SITES FOUND

To maintain currency of the following federal and state databases, EDR contacts the appropriate governmental agency on a monthly or quarterly basis, as required.

Number of Days to Update: Provides confirmation that EDR is reporting records that have been updated within 90 days from the date the government agency made the information available to the public.

STANDARD ENVIRONMENTAL RECORDS

Federal NPL site list

NPL: National Priority List

National Priorities List (Superfund). The NPL is a subset of CERCLIS and identifies over 1,200 sites for priority cleanup under the Superfund Program. NPL sites may encompass relatively large areas. As such, EDR provides polygon coverage for over 1,000 NPL site boundaries produced by EPA's Environmental Photographic Interpretation Center (EPIC) and regional EPA offices.

Date of Government Version: 04/11/2019 Source: EPA
Date Data Arrived at EDR: 04/18/2019 Telephone: N/A

Date Made Active in Reports: 05/14/2019 Last EDR Contact: 07/02/2019

Number of Days to Update: 26 Next Scheduled EDR Contact: 10/14/2019
Data Release Frequency: Quarterly

NPL Site Boundaries

Sources

EPA's Environmental Photographic Interpretation Center (EPIC)

Telephone: 202-564-7333

EPA Region 1 EPA Region 6

Telephone 617-918-1143 Telephone: 214-655-6659

EPA Region 3 EPA Region 7

Telephone 215-814-5418 Telephone: 913-551-7247

EPA Region 4 EPA Region 8

Telephone 404-562-8033 Telephone: 303-312-6774

EPA Region 5 EPA Region 9

Telephone 312-886-6686 Telephone: 415-947-4246

EPA Region 10

Telephone 206-553-8665

Proposed NPL: Proposed National Priority List Sites

A site that has been proposed for listing on the National Priorities List through the issuance of a proposed rule in the Federal Register. EPA then accepts public comments on the site, responds to the comments, and places on the NPL those sites that continue to meet the requirements for listing.

Source: EPA

Telephone: N/A

Date of Government Version: 04/11/2019 Date Data Arrived at EDR: 04/18/2019 Date Made Active in Reports: 05/14/2019

Number of Days to Update: 26

Next Scheduled EDR Contact: 10/14/2019 Data Release Frequency: Quarterly

NPL LIENS: Federal Superfund Liens

Federal Superfund Liens. Under the authority granted the USEPA by CERCLA of 1980, the USEPA has the authority to file liens against real property in order to recover remedial action expenditures or when the property owner received notification of potential liability. USEPA compiles a listing of filed notices of Superfund Liens.

Date of Government Version: 10/15/1991 Date Data Arrived at EDR: 02/02/1994 Date Made Active in Reports: 03/30/1994

Number of Days to Update: 56

Source: EPA

Telephone: 202-564-4267 Last EDR Contact: 08/15/2011

Next Scheduled EDR Contact: 11/28/2011 Data Release Frequency: No Update Planned

Federal Delisted NPL site list

Delisted NPL: National Priority List Deletions

The National Oil and Hazardous Substances Pollution Contingency Plan (NCP) establishes the criteria that the EPA uses to delete sites from the NPL. In accordance with 40 CFR 300.425.(e), sites may be deleted from the NPL where no further response is appropriate.

Date of Government Version: 04/11/2019 Date Data Arrived at EDR: 04/18/2019 Date Made Active in Reports: 05/14/2019

Number of Days to Update: 26

Source: EPA Telephone: N/A

Last EDR Contact: 07/02/2019

Next Scheduled EDR Contact: 10/14/2019 Data Release Frequency: Quarterly

Federal CERCLIS list

FEDERAL FACILITY: Federal Facility Site Information listing

A listing of National Priority List (NPL) and Base Realignment and Closure (BRAC) sites found in the Comprehensive Environmental Response, Compensation and Liability Information System (CERCLIS) Database where EPA Federal Facilities Restoration and Reuse Office is involved in cleanup activities.

Date of Government Version: 04/03/2019 Date Data Arrived at EDR: 04/05/2019 Date Made Active in Reports: 05/14/2019

Number of Days to Update: 39

Source: Environmental Protection Agency Telephone: 703-603-8704

Last EDR Contact: 07/03/2019

Next Scheduled EDR Contact: 10/14/2019 Data Release Frequency: Varies

SEMS: Superfund Enterprise Management System

SEMS (Superfund Enterprise Management System) tracks hazardous waste sites, potentially hazardous waste sites, and remedial activities performed in support of EPA's Superfund Program across the United States. The list was formerly know as CERCLIS, renamed to SEMS by the EPA in 2015. The list contains data on potentially hazardous waste sites that have been reported to the USEPA by states, municipalities, private companies and private persons, pursuant to Section 103 of the Comprehensive Environmental Response, Compensation, and Liability Act (CERCLA). This dataset also contains sites which are either proposed to or on the National Priorities List (NPL) and the sites which are in the screening and assessment phase for possible inclusion on the NPL.

Date of Government Version: 04/11/2019 Date Data Arrived at EDR: 04/18/2019 Date Made Active in Reports: 05/23/2019

Number of Days to Update: 35

Source: EPA Telephone: 800-424-9346 Last EDR Contact: 07/02/2019

Next Scheduled EDR Contact: 10/28/2019 Data Release Frequency: Quarterly

Federal CERCLIS NFRAP site list

SEMS-ARCHIVE: Superfund Enterprise Management System Archive

SEMS-ARCHIVE (Superfund Enterprise Management System Archive) tracks sites that have no further interest under the Federal Superfund Program based on available information. The list was formerly known as the CERCLIS-NFRAP, renamed to SEMS ARCHIVE by the EPA in 2015. EPA may perform a minimal level of assessment work at a site while it is archived if site conditions change and/or new information becomes available. Archived sites have been removed and archived from the inventory of SEMS sites. Archived status indicates that, to the best of EPA's knowledge, assessment at a site has been completed and that EPA has determined no further steps will be taken to list the site on the National Priorities List (NPL), unless information indicates this decision was not appropriate or other considerations require a recommendation for listing at a later time. The decision does not necessarily mean that there is no hazard associated with a given site; it only means that based upon available information, the location is not judged to be potential NPL site.

Date of Government Version: 04/11/2019 Date Data Arrived at EDR: 04/18/2019 Date Made Active in Reports: 05/23/2019

Number of Days to Update: 35

Source: EPA

Telephone: 800-424-9346 Last EDR Contact: 07/02/2019

Next Scheduled EDR Contact: 10/28/2019 Data Release Frequency: Quarterly

Federal RCRA CORRACTS facilities list

CORRACTS: Corrective Action Report

CORRACTS identifies hazardous waste handlers with RCRA corrective action activity.

Date of Government Version: 03/25/2019 Date Data Arrived at EDR: 03/27/2019 Date Made Active in Reports: 04/17/2019

Number of Days to Update: 21

Source: EPA

Telephone: 800-424-9346 Last EDR Contact: 06/26/2019

Next Scheduled EDR Contact: 10/07/2019 Data Release Frequency: Quarterly

Federal RCRA non-CORRACTS TSD facilities list

RCRA-TSDF: RCRA - Treatment, Storage and Disposal

RCRAInfo is EPA's comprehensive information system, providing access to data supporting the Resource Conservation and Recovery Act (RCRA) of 1976 and the Hazardous and Solid Waste Amendments (HSWA) of 1984. The database includes selective information on sites which generate, transport, store, treat and/or dispose of hazardous waste as defined by the Resource Conservation and Recovery Act (RCRA). Transporters are individuals or entities that move hazardous waste from the generator offsite to a facility that can recycle, treat, store, or dispose of the waste. TSDFs treat, store, or dispose of the waste.

Date of Government Version: 03/25/2019 Date Data Arrived at EDR: 03/27/2019 Date Made Active in Reports: 04/17/2019

Number of Days to Update: 21

Source: Environmental Protection Agency

Telephone: (415) 495-8895 Last EDR Contact: 06/26/2019

Next Scheduled EDR Contact: 10/07/2019 Data Release Frequency: Quarterly

Federal RCRA generators list

RCRA-LQG: RCRA - Large Quantity Generators

RCRAInfo is EPA's comprehensive information system, providing access to data supporting the Resource Conservation and Recovery Act (RCRA) of 1976 and the Hazardous and Solid Waste Amendments (HSWA) of 1984. The database includes selective information on sites which generate, transport, store, treat and/or dispose of hazardous waste as defined by the Resource Conservation and Recovery Act (RCRA). Large quantity generators (LQGs) generate over 1,000 kilograms (kg) of hazardous waste, or over 1 kg of acutely hazardous waste per month.

Date of Government Version: 03/25/2019 Date Data Arrived at EDR: 03/27/2019 Date Made Active in Reports: 04/17/2019

Number of Days to Update: 21

Source: Environmental Protection Agency Telephone: (415) 495-8895

Last EDR Contact: 06/26/2019

Next Scheduled EDR Contact: 10/07/2019 Data Release Frequency: Quarterly

RCRA-SQG: RCRA - Small Quantity Generators

RCRAInfo is EPA's comprehensive information system, providing access to data supporting the Resource Conservation and Recovery Act (RCRA) of 1976 and the Hazardous and Solid Waste Amendments (HSWA) of 1984. The database includes selective information on sites which generate, transport, store, treat and/or dispose of hazardous waste as defined by the Resource Conservation and Recovery Act (RCRA). Small quantity generators (SQGs) generate between 100 kg and 1,000 kg of hazardous waste per month.

Date of Government Version: 03/25/2019 Date Data Arrived at EDR: 03/27/2019 Date Made Active in Reports: 04/17/2019

Number of Days to Update: 21

Source: Environmental Protection Agency

Telephone: (415) 495-8895 Last EDR Contact: 06/26/2019

Next Scheduled EDR Contact: 10/07/2019
Data Release Frequency: Quarterly

RCRA-CESQG: RCRA - Conditionally Exempt Small Quantity Generators

RCRAInfo is EPA's comprehensive information system, providing access to data supporting the Resource Conservation and Recovery Act (RCRA) of 1976 and the Hazardous and Solid Waste Amendments (HSWA) of 1984. The database includes selective information on sites which generate, transport, store, treat and/or dispose of hazardous waste as defined by the Resource Conservation and Recovery Act (RCRA). Conditionally exempt small quantity generators (CESQGs) generate less than 100 kg of hazardous waste, or less than 1 kg of acutely hazardous waste per month.

Date of Government Version: 03/25/2019 Date Data Arrived at EDR: 03/27/2019 Date Made Active in Reports: 04/17/2019

Number of Days to Update: 21

Source: Environmental Protection Agency

Telephone: (415) 495-8895 Last EDR Contact: 06/26/2019

Next Scheduled EDR Contact: 10/07/2019 Data Release Frequency: Quarterly

Federal institutional controls / engineering controls registries

LUCIS: Land Use Control Information System

LUCIS contains records of land use control information pertaining to the former Navy Base Realignment and Closure properties.

Date of Government Version: 02/22/2019 Date Data Arrived at EDR: 03/07/2019 Date Made Active in Reports: 04/17/2019

Number of Days to Update: 41

Source: Department of the Navy Telephone: 843-820-7326 Last EDR Contact: 05/10/2019

Next Scheduled EDR Contact: 08/26/2019 Data Release Frequency: Varies

US ENG CONTROLS: Engineering Controls Sites List

A listing of sites with engineering controls in place. Engineering controls include various forms of caps, building foundations, liners, and treatment methods to create pathway elimination for regulated substances to enter environmental media or effect human health.

Date of Government Version: 01/31/2019 Date Data Arrived at EDR: 02/04/2019 Date Made Active in Reports: 03/08/2019

Number of Days to Update: 32

Source: Environmental Protection Agency

Telephone: 703-603-0695 Last EDR Contact: 05/29/2019

Next Scheduled EDR Contact: 09/09/2019 Data Release Frequency: Varies

US INST CONTROL: Sites with Institutional Controls

A listing of sites with institutional controls in place. Institutional controls include administrative measures, such as groundwater use restrictions, construction restrictions, property use restrictions, and post remediation care requirements intended to prevent exposure to contaminants remaining on site. Deed restrictions are generally required as part of the institutional controls.

Date of Government Version: 01/31/2019 Date Data Arrived at EDR: 02/04/2019 Date Made Active in Reports: 03/08/2019

Number of Days to Update: 32

Source: Environmental Protection Agency

Telephone: 703-603-0695 Last EDR Contact: 05/29/2019

Next Scheduled EDR Contact: 09/09/2019 Data Release Frequency: Varies

Federal ERNS list

ERNS: Emergency Response Notification System

Emergency Response Notification System. ERNS records and stores information on reported releases of oil and hazardous

substances.

Date of Government Version: 03/25/2019 Date Data Arrived at EDR: 03/26/2019 Date Made Active in Reports: 05/01/2019

Number of Days to Update: 36

Source: National Response Center, United States Coast Guard

Telephone: 202-267-2180 Last EDR Contact: 06/26/2019

Next Scheduled EDR Contact: 10/07/2019 Data Release Frequency: Quarterly

State- and tribal - equivalent NPL

RESPONSE: State Response Sites

Identifies confirmed release sites where DTSC is involved in remediation, either in a lead or oversight capacity.

These confirmed release sites are generally high-priority and high potential risk.

Date of Government Version: 04/29/2019
Date Data Arrived at EDR: 04/30/2019
Date Made Active in Reports: 06/27/2019

Number of Days to Update: 58

Source: Department of Toxic Substances Control

Telephone: 916-323-3400 Last EDR Contact: 04/30/2019

Next Scheduled EDR Contact: 08/12/2019 Data Release Frequency: Quarterly

State- and tribal - equivalent CERCLIS

ENVIROSTOR: EnviroStor Database

The Department of Toxic Substances Control's (DTSC's) Site Mitigation and Brownfields Reuse Program's (SMBRP's) EnviroStor database identifes sites that have known contamination or sites for which there may be reasons to investigate further. The database includes the following site types: Federal Superfund sites (National Priorities List (NPL)); State Response, including Military Facilities and State Superfund; Voluntary Cleanup; and School sites. EnviroStor provides similar information to the information that was available in CalSites, and provides additional site information, including, but not limited to, identification of formerly-contaminated properties that have been released for reuse, properties where environmental deed restrictions have been recorded to prevent inappropriate land uses, and risk characterization information that is used to assess potential impacts to public health and the environment at contaminated sites.

Date of Government Version: 04/29/2019 Date Data Arrived at EDR: 04/30/2019 Date Made Active in Reports: 06/27/2019

Number of Days to Update: 58

Source: Department of Toxic Substances Control

Telephone: 916-323-3400 Last EDR Contact: 04/30/2019

Next Scheduled EDR Contact: 08/12/2019 Data Release Frequency: Quarterly

State and tribal landfill and/or solid waste disposal site lists

SWF/LF (SWIS): Solid Waste Information System

Active, Closed and Inactive Landfills. SWF/LF records typically contain an inventory of solid waste disposal facilities or landfills. These may be active or inactive facilities or open dumps that failed to meet RCRA Section 4004 criteria for solid waste landfills or disposal sites.

Date of Government Version: 05/13/2019 Date Data Arrived at EDR: 05/14/2019 Date Made Active in Reports: 07/17/2019

Number of Days to Update: 64

Source: Department of Resources Recycling and Recovery

Telephone: 916-341-6320 Last EDR Contact: 05/14/2019

Next Scheduled EDR Contact: 08/26/2019 Data Release Frequency: Quarterly

State and tribal leaking storage tank lists

LUST REG 6L: Leaking Underground Storage Tank Case Listing

For more current information, please refer to the State Water Resources Control Board's LUST database.

Date of Government Version: 09/09/2003 Date Data Arrived at EDR: 09/10/2003 Date Made Active in Reports: 10/07/2003

Number of Days to Update: 27

Source: California Regional Water Quality Control Board Lahontan Region (6)

Telephone: 530-542-5572 Last EDR Contact: 09/12/2011

Next Scheduled EDR Contact: 12/26/2011 Data Release Frequency: No Update Planned

LUST REG 7: Leaking Underground Storage Tank Case Listing

Leaking Underground Storage Tank locations. Imperial, Riverside, San Diego, Santa Barbara counties.

Date of Government Version: 02/26/2004 Date Data Arrived at EDR: 02/26/2004 Date Made Active in Reports: 03/24/2004

Number of Days to Update: 27

Source: California Regional Water Quality Control Board Colorado River Basin Region (7)

Telephone: 760-776-8943 Last EDR Contact: 08/01/2011

Next Scheduled EDR Contact: 11/14/2011
Data Release Frequency: No Update Planned

LUST REG 8: Leaking Underground Storage Tanks

California Regional Water Quality Control Board Santa Ana Region (8). For more current information, please refer

to the State Water Resources Control Board's LUST database.

Date of Government Version: 02/14/2005 Date Data Arrived at EDR: 02/15/2005 Date Made Active in Reports: 03/28/2005

Number of Days to Update: 41

Source: California Regional Water Quality Control Board Santa Ana Region (8)

Telephone: 909-782-4496 Last EDR Contact: 08/15/2011

Next Scheduled EDR Contact: 11/28/2011 Data Release Frequency: No Update Planned

LUST REG 5: Leaking Underground Storage Tank Database

Leaking Underground Storage Tank locations. Alameda, Alpine, Amador, Butte, Colusa, Contra Costa, Calveras, El Dorado, Fresno, Glenn, Kern, Kings, Lake, Lassen, Madera, Mariposa, Merced, Modoc, Napa, Nevada, Placer, Plumas, Sacramento, San Joaquin, Shasta, Solano, Stanislaus, Sutter, Tehama, Tulare, Tuolumne, Yolo, Yuba counties.

Date of Government Version: 07/01/2008 Date Data Arrived at EDR: 07/22/2008 Date Made Active in Reports: 07/31/2008

Number of Days to Update: 9

Source: California Regional Water Quality Control Board Central Valley Region (5)

Telephone: 916-464-4834 Last EDR Contact: 07/01/2011

Next Scheduled EDR Contact: 10/17/2011 Data Release Frequency: No Update Planned

LUST REG 4: Underground Storage Tank Leak List

Los Angeles, Ventura counties. For more current information, please refer to the State Water Resources Control Board's LUST database.

Date of Government Version: 09/07/2004 Date Data Arrived at EDR: 09/07/2004 Date Made Active in Reports: 10/12/2004

Number of Days to Update: 35

Source: California Regional Water Quality Control Board Los Angeles Region (4)

Telephone: 213-576-6710 Last EDR Contact: 09/06/2011

Next Scheduled EDR Contact: 12/19/2011 Data Release Frequency: No Update Planned

LUST REG 3: Leaking Underground Storage Tank Database

Leaking Underground Storage Tank locations. Monterey, San Benito, San Luis Obispo, Santa Barbara, Santa Cruz counties.

Date of Government Version: 05/19/2003 Date Data Arrived at EDR: 05/19/2003 Date Made Active in Reports: 06/02/2003

Number of Days to Update: 14

Source: California Regional Water Quality Control Board Central Coast Region (3)

Telephone: 805-542-4786 Last EDR Contact: 07/18/2011

Next Scheduled EDR Contact: 10/31/2011 Data Release Frequency: No Update Planned

LUST: Leaking Underground Fuel Tank Report (GEOTRACKER)

Leaking Underground Storage Tank (LUST) Sites included in GeoTracker. GeoTracker is the Water Boards data management system for sites that impact, or have the potential to impact, water quality in California, with emphasis on groundwater.

Date of Government Version: 12/10/2018 Date Data Arrived at EDR: 12/11/2018 Date Made Active in Reports: 01/15/2019

Number of Days to Update: 35

Source: State Water Resources Control Board

Telephone: see region list Last EDR Contact: 06/11/2019

Next Scheduled EDR Contact: 09/23/2019 Data Release Frequency: Quarterly

LUST REG 6V: Leaking Underground Storage Tank Case Listing

Leaking Underground Storage Tank locations. Inyo, Kern, Los Angeles, Mono, San Bernardino counties.

Date of Government Version: 06/07/2005 Date Data Arrived at EDR: 06/07/2005 Date Made Active in Reports: 06/29/2005

Number of Days to Update: 22

Source: California Regional Water Quality Control Board Victorville Branch Office (6)

Telephone: 760-241-7365 Last EDR Contact: 09/12/2011

Next Scheduled EDR Contact: 12/26/2011 Data Release Frequency: No Update Planned

LUST REG 1: Active Toxic Site Investigation

Del Norte, Humboldt, Lake, Mendocino, Modoc, Siskiyou, Sonoma, Trinity counties. For more current information,

please refer to the State Water Resources Control Board's LUST database.

Date of Government Version: 02/01/2001 Date Data Arrived at EDR: 02/28/2001 Date Made Active in Reports: 03/29/2001

Number of Days to Update: 29

Source: California Regional Water Quality Control Board North Coast (1)

Telephone: 707-570-3769 Last EDR Contact: 08/01/2011

Next Scheduled EDR Contact: 11/14/2011
Data Release Frequency: No Update Planned

LUST REG 2: Fuel Leak List

Leaking Underground Storage Tank locations. Alameda, Contra Costa, Marin, Napa, San Francisco, San Mateo, Santa

Clara, Solano, Sonoma counties.

Date of Government Version: 09/30/2004 Date Data Arrived at EDR: 10/20/2004 Date Made Active in Reports: 11/19/2004

Number of Days to Update: 30

Source: California Regional Water Quality Control Board San Francisco Bay Region (2)

Telephone: 510-622-2433 Last EDR Contact: 09/19/2011

Next Scheduled EDR Contact: 01/02/2012
Data Release Frequency: No Update Planned

LUST REG 9: Leaking Underground Storage Tank Report

Orange, Riverside, San Diego counties. For more current information, please refer to the State Water Resources

Control Board's LUST database.

Date of Government Version: 03/01/2001 Date Data Arrived at EDR: 04/23/2001 Date Made Active in Reports: 05/21/2001

Number of Days to Update: 28

Source: California Regional Water Quality Control Board San Diego Region (9)

Telephone: 858-637-5595 Last EDR Contact: 09/26/2011

Next Scheduled EDR Contact: 01/09/2012 Data Release Frequency: No Update Planned

INDIAN LUST R10: Leaking Underground Storage Tanks on Indian Land LUSTs on Indian land in Alaska, Idaho, Oregon and Washington.

Date of Government Version: 10/17/2018 Date Data Arrived at EDR: 03/07/2019 Date Made Active in Reports: 05/01/2019

Number of Days to Update: 55

Source: EPA Region 10 Telephone: 206-553-2857 Last EDR Contact: 07/24/2019

Next Scheduled EDR Contact: 11/04/2019 Data Release Frequency: Varies

INDIAN LUST R9: Leaking Underground Storage Tanks on Indian Land LUSTs on Indian land in Arizona, California, New Mexico and Nevada

Date of Government Version: 10/10/2018 Date Data Arrived at EDR: 03/08/2019 Date Made Active in Reports: 05/01/2019

Number of Days to Update: 54

Source: Environmental Protection Agency Telephone: 415-972-3372

Last EDR Contact: 07/24/2019

Next Scheduled EDR Contact: 11/04/2019 Data Release Frequency: Varies

INDIAN LUST R8: Leaking Underground Storage Tanks on Indian Land

LUSTs on Indian land in Colorado, Montana, North Dakota, South Dakota, Utah and Wyoming.

Date of Government Version: 10/16/2018 Date Data Arrived at EDR: 03/07/2019 Date Made Active in Reports: 05/01/2019

Number of Days to Update: 55

Source: EPA Region 8 Telephone: 303-312-6271 Last EDR Contact: 07/24/2019

Next Scheduled EDR Contact: 11/04/2019 Data Release Frequency: Varies

INDIAN LUST R7: Leaking Underground Storage Tanks on Indian Land

LUSTs on Indian land in Iowa, Kansas, and Nebraska

Date of Government Version: 02/19/2019 Date Data Arrived at EDR: 03/07/2019 Date Made Active in Reports: 05/01/2019

Number of Days to Update: 55

Source: EPA Region 7 Telephone: 913-551-7003 Last EDR Contact: 07/24/2019

Next Scheduled EDR Contact: 11/04/2019 Data Release Frequency: Varies

INDIAN LUST R6: Leaking Underground Storage Tanks on Indian Land

LUSTs on Indian land in New Mexico and Oklahoma.

Date of Government Version: 11/01/2018 Date Data Arrived at EDR: 03/07/2019 Date Made Active in Reports: 05/01/2019

Number of Days to Update: 55

Source: EPA Region 6 Telephone: 214-665-6597 Last EDR Contact: 07/24/2019

Next Scheduled EDR Contact: 11/04/2019 Data Release Frequency: Varies

INDIAN LUST R4: Leaking Underground Storage Tanks on Indian Land LUSTs on Indian land in Florida, Mississippi and North Carolina.

Date of Government Version: 09/24/2018 Date Data Arrived at EDR: 03/12/2019 Date Made Active in Reports: 05/01/2019

Number of Days to Update: 50

Source: EPA Region 4 Telephone: 404-562-8677 Last EDR Contact: 07/23/2019

Next Scheduled EDR Contact: 11/04/2019 Data Release Frequency: Varies

INDIAN LUST R1: Leaking Underground Storage Tanks on Indian Land A listing of leaking underground storage tank locations on Indian Land.

Date of Government Version: 10/13/2018 Date Data Arrived at EDR: 03/07/2019 Date Made Active in Reports: 05/01/2019

Number of Days to Update: 55

Source: EPA Region 1 Telephone: 617-918-1313 Last EDR Contact: 07/24/2019

Next Scheduled EDR Contact: 11/04/2019 Data Release Frequency: Varies

INDIAN LUST R5: Leaking Underground Storage Tanks on Indian Land

Leaking underground storage tanks located on Indian Land in Michigan, Minnesota and Wisconsin.

Date of Government Version: 10/12/2018 Date Data Arrived at EDR: 03/07/2019 Date Made Active in Reports: 05/01/2019

Number of Days to Update: 55

Source: EPA, Region 5 Telephone: 312-886-7439 Last EDR Contact: 07/24/2019

Next Scheduled EDR Contact: 11/04/2019 Data Release Frequency: Varies

CPS-SLIC: Statewide SLIC Cases (GEOTRACKER)

Cleanup Program Sites (CPS; also known as Site Cleanups [SC] and formerly known as Spills, Leaks, Investigations, and Cleanups [SLIC] sites) included in GeoTracker. GeoTracker is the Water Boards data management system for sites that impact, or have the potential to impact, water quality in California, with emphasis on groundwater.

Date of Government Version: 12/10/2018 Date Data Arrived at EDR: 12/11/2018 Date Made Active in Reports: 01/15/2019

Number of Days to Update: 35

Source: State Water Resources Control Board Telephone: 866-480-1028

Last EDR Contact: 06/11/2019

Next Scheduled EDR Contact: 09/23/2019

Data Release Frequency: Varies

SLIC REG 1: Active Toxic Site Investigations

The SLIC (Spills, Leaks, Investigations and Cleanup) program is designed to protect and restore water quality

from spills, leaks, and similar discharges.

Date of Government Version: 04/03/2003 Date Data Arrived at EDR: 04/07/2003 Date Made Active in Reports: 04/25/2003

Number of Days to Update: 18

Source: California Regional Water Quality Control Board, North Coast Region (1)

Telephone: 707-576-2220 Last EDR Contact: 08/01/2011

Next Scheduled EDR Contact: 11/14/2011 Data Release Frequency: No Update Planned

SLIC REG 2: Spills, Leaks, Investigation & Cleanup Cost Recovery Listing

The SLIC (Spills, Leaks, Investigations and Cleanup) program is designed to protect and restore water quality

from spills, leaks, and similar discharges.

Date of Government Version: 09/30/2004 Date Data Arrived at EDR: 10/20/2004 Date Made Active in Reports: 11/19/2004

Number of Days to Update: 30

Source: Regional Water Quality Control Board San Francisco Bay Region (2)

Telephone: 510-286-0457 Last EDR Contact: 09/19/2011

Next Scheduled EDR Contact: 01/02/2012 Data Release Frequency: No Update Planned

SLIC REG 3: Spills, Leaks, Investigation & Cleanup Cost Recovery Listing

The SLIC (Spills, Leaks, Investigations and Cleanup) program is designed to protect and restore water quality

from spills, leaks, and similar discharges.

Date of Government Version: 05/18/2006 Date Data Arrived at EDR: 05/18/2006 Date Made Active in Reports: 06/15/2006

Number of Days to Update: 28

Source: California Regional Water Quality Control Board Central Coast Region (3)

Telephone: 805-549-3147 Last EDR Contact: 07/18/2011

Next Scheduled EDR Contact: 10/31/2011 Data Release Frequency: No Update Planned

SLIC REG 4: Spills, Leaks, Investigation & Cleanup Cost Recovery Listing

The SLIC (Spills, Leaks, Investigations and Cleanup) program is designed to protect and restore water quality

from spills, leaks, and similar discharges.

Date of Government Version: 11/17/2004 Date Data Arrived at EDR: 11/18/2004 Date Made Active in Reports: 01/04/2005

Number of Days to Update: 47

Source: Region Water Quality Control Board Los Angeles Region (4)

Telephone: 213-576-6600 Last EDR Contact: 07/01/2011

Next Scheduled EDR Contact: 10/17/2011 Data Release Frequency: No Update Planned

SLIC REG 5: Spills, Leaks, Investigation & Cleanup Cost Recovery Listing

The SLIC (Spills, Leaks, Investigations and Cleanup) program is designed to protect and restore water quality

from spills, leaks, and similar discharges.

Date of Government Version: 04/01/2005 Date Data Arrived at EDR: 04/05/2005 Date Made Active in Reports: 04/21/2005

Number of Days to Update: 16

Source: Regional Water Quality Control Board Central Valley Region (5)

Telephone: 916-464-3291 Last EDR Contact: 09/12/2011

Next Scheduled EDR Contact: 12/26/2011 Data Release Frequency: No Update Planned

SLIC REG 6V: Spills, Leaks, Investigation & Cleanup Cost Recovery Listing

The SLIC (Spills, Leaks, Investigations and Cleanup) program is designed to protect and restore water quality

from spills, leaks, and similar discharges.

Date of Government Version: 05/24/2005 Date Data Arrived at EDR: 05/25/2005 Date Made Active in Reports: 06/16/2005

Number of Days to Update: 22

Source: Regional Water Quality Control Board, Victorville Branch

Telephone: 619-241-6583 Last EDR Contact: 08/15/2011

Next Scheduled EDR Contact: 11/28/2011 Data Release Frequency: No Update Planned

SLIC REG 6L: SLIC Sites

The SLIC (Spills, Leaks, Investigations and Cleanup) program is designed to protect and restore water quality

from spills, leaks, and similar discharges.

Date of Government Version: 09/07/2004 Date Data Arrived at EDR: 09/07/2004 Date Made Active in Reports: 10/12/2004

Number of Days to Update: 35

Source: California Regional Water Quality Control Board, Lahontan Region

Telephone: 530-542-5574 Last EDR Contact: 08/15/2011

Next Scheduled EDR Contact: 11/28/2011 Data Release Frequency: No Update Planned

SLIC REG 7: SLIC List

The SLIC (Spills, Leaks, Investigations and Cleanup) program is designed to protect and restore water quality

from spills, leaks, and similar discharges.

Date of Government Version: 11/24/2004 Date Data Arrived at EDR: 11/29/2004 Date Made Active in Reports: 01/04/2005

Number of Days to Update: 36

Source: California Regional Quality Control Board, Colorado River Basin Region

Telephone: 760-346-7491 Last EDR Contact: 08/01/2011

Next Scheduled EDR Contact: 11/14/2011 Data Release Frequency: No Update Planned

SLIC REG 8: Spills, Leaks, Investigation & Cleanup Cost Recovery Listing

The SLIC (Spills, Leaks, Investigations and Cleanup) program is designed to protect and restore water quality

from spills, leaks, and similar discharges.

Date of Government Version: 04/03/2008 Date Data Arrived at EDR: 04/03/2008 Date Made Active in Reports: 04/14/2008

Number of Days to Update: 11

Source: California Region Water Quality Control Board Santa Ana Region (8)

Telephone: 951-782-3298 Last EDR Contact: 09/12/2011

Next Scheduled EDR Contact: 12/26/2011 Data Release Frequency: No Update Planned

SLIC REG 9: Spills, Leaks, Investigation & Cleanup Cost Recovery Listing

The SLIC (Spills, Leaks, Investigations and Cleanup) program is designed to protect and restore water quality

from spills, leaks, and similar discharges.

Date of Government Version: 09/10/2007 Date Data Arrived at EDR: 09/11/2007 Date Made Active in Reports: 09/28/2007

Number of Days to Update: 17

Source: California Regional Water Quality Control Board San Diego Region (9)

Telephone: 858-467-2980 Last EDR Contact: 08/08/2011

Next Scheduled EDR Contact: 11/21/2011 Data Release Frequency: No Update Planned

State and tribal registered storage tank lists

FEMA UST: Underground Storage Tank Listing

A listing of all FEMA owned underground storage tanks.

Date of Government Version: 05/15/2017 Date Data Arrived at EDR: 05/30/2017 Date Made Active in Reports: 10/13/2017

Number of Days to Update: 136

Source: FEMA

Telephone: 202-646-5797 Last EDR Contact: 07/10/2019

Next Scheduled EDR Contact: 10/21/2019 Data Release Frequency: Varies

MILITARY UST SITES: Military UST Sites (GEOTRACKER)

Military ust sites

Date of Government Version: 06/10/2019 Date Data Arrived at EDR: 06/11/2019 Date Made Active in Reports: 07/24/2019

Number of Days to Update: 43

Source: State Water Resources Control Board

Telephone: 866-480-1028 Last EDR Contact: 06/11/2019

Next Scheduled EDR Contact: 09/23/2019

Data Release Frequency: Varies

UST CLOSURE: Proposed Closure of Underground Storage Tank (UST) Cases

UST cases that are being considered for closure by either the State Water Resources Control Board or the Executive Director have been posted for a 60-day public comment period. UST Case Closures being proposed for consideration by the State Water Resources Control Board. These are primarily UST cases that meet closure criteria under the decisional framework in State Water Board Resolution No. 92-49 and other Board orders. UST Case Closures proposed for consideration by the Executive Director pursuant to State Water Board Resolution No. 2012-0061. These are cases that meet the criteria of the Low-Threat UST Case Closure Policy. UST Case Closure Review Denials and Approved Orders.

Date of Government Version: 06/10/2019 Date Data Arrived at EDR: 06/12/2019 Date Made Active in Reports: 07/23/2019

Number of Days to Update: 41

Source: State Water Resources Control Board

Telephone: 916-327-7844 Last EDR Contact: 06/12/2019

Next Scheduled EDR Contact: 09/23/2019 Data Release Frequency: Varies

UST: Active UST Facilities

Active UST facilities gathered from the local regulatory agencies

Date of Government Version: 06/10/2019 Date Data Arrived at EDR: 06/11/2019 Date Made Active in Reports: 07/23/2019

Number of Days to Update: 42

Source: SWRCB Telephone: 916-341-5851 Last EDR Contact: 06/11/2019

Next Scheduled EDR Contact: 09/23/2019 Data Release Frequency: Semi-Annually

AST: Aboveground Petroleum Storage Tank Facilities

A listing of aboveground storage tank petroleum storage tank locations.

Date of Government Version: 07/06/2016 Date Data Arrived at EDR: 07/12/2016 Date Made Active in Reports: 09/19/2016

Number of Days to Update: 69

Source: California Environmental Protection Agency

Telephone: 916-327-5092 Last EDR Contact: 06/17/2019

Next Scheduled EDR Contact: 09/30/2019 Data Release Frequency: Varies

INDIAN UST R1: Underground Storage Tanks on Indian Land

The Indian Underground Storage Tank (UST) database provides information about underground storage tanks on Indian land in EPA Region 1 (Connecticut, Maine, Massachusetts, New Hampshire, Rhode Island, Vermont and ten Tribal Nations).

Date of Government Version: 10/03/2018 Date Data Arrived at EDR: 03/07/2019 Date Made Active in Reports: 05/01/2019

Number of Days to Update: 55

Source: EPA, Region 1 Telephone: 617-918-1313 Last EDR Contact: 07/24/2019

Next Scheduled EDR Contact: 11/04/2019 Data Release Frequency: Varies

INDIAN UST R10: Underground Storage Tanks on Indian Land

The Indian Underground Storage Tank (UST) database provides information about underground storage tanks on Indian land in EPA Region 10 (Alaska, Idaho, Oregon, Washington, and Tribal Nations).

Date of Government Version: 10/17/2018 Date Data Arrived at EDR: 03/07/2019 Date Made Active in Reports: 05/01/2019

Number of Days to Update: 55

Source: EPA Region 10 Telephone: 206-553-2857 Last EDR Contact: 07/24/2019

Next Scheduled EDR Contact: 11/04/2019 Data Release Frequency: Varies

INDIAN UST R9: Underground Storage Tanks on Indian Land

The Indian Underground Storage Tank (UST) database provides information about underground storage tanks on Indian land in EPA Region 9 (Arizona, California, Hawaii, Nevada, the Pacific Islands, and Tribal Nations).

Date of Government Version: 10/10/2018 Date Data Arrived at EDR: 03/08/2019 Date Made Active in Reports: 05/01/2019

Number of Days to Update: 54

Source: EPA Region 9 Telephone: 415-972-3368 Last EDR Contact: 07/24/2019

Next Scheduled EDR Contact: 11/04/2019 Data Release Frequency: Varies

INDIAN UST R8: Underground Storage Tanks on Indian Land

The Indian Underground Storage Tank (UST) database provides information about underground storage tanks on Indian land in EPA Region 8 (Colorado, Montana, North Dakota, South Dakota, Utah, Wyoming and 27 Tribal Nations).

Date of Government Version: 10/16/2018 Date Data Arrived at EDR: 03/07/2019 Date Made Active in Reports: 05/01/2019

Number of Days to Update: 55

Source: EPA Region 8 Telephone: 303-312-6137 Last EDR Contact: 04/26/2019

Next Scheduled EDR Contact: 08/05/2019 Data Release Frequency: Varies

INDIAN UST R4: Underground Storage Tanks on Indian Land

The Indian Underground Storage Tank (UST) database provides information about underground storage tanks on Indian land in EPA Region 4 (Alabama, Florida, Georgia, Kentucky, Mississippi, North Carolina, South Carolina, Tennessee and Tribal Nations)

Date of Government Version: 09/24/2018 Date Data Arrived at EDR: 03/12/2019 Date Made Active in Reports: 05/01/2019

Number of Days to Update: 50

Source: EPA Region 4 Telephone: 404-562-9424 Last EDR Contact: 07/23/2019

Next Scheduled EDR Contact: 11/04/2019 Data Release Frequency: Varies

INDIAN UST R5: Underground Storage Tanks on Indian Land

The Indian Underground Storage Tank (UST) database provides information about underground storage tanks on Indian land in EPA Region 5 (Michigan, Minnesota and Wisconsin and Tribal Nations).

Date of Government Version: 10/12/2018 Date Data Arrived at EDR: 03/07/2019 Date Made Active in Reports: 05/01/2019

Number of Days to Update: 55

Source: EPA Region 5 Telephone: 312-886-6136 Last EDR Contact: 07/24/2019

Next Scheduled EDR Contact: 11/04/2019 Data Release Frequency: Varies

INDIAN UST R6: Underground Storage Tanks on Indian Land

The Indian Underground Storage Tank (UST) database provides information about underground storage tanks on Indian land in EPA Region 6 (Louisiana, Arkansas, Oklahoma, New Mexico, Texas and 65 Tribes).

Date of Government Version: 11/01/2018 Date Data Arrived at EDR: 03/07/2019 Date Made Active in Reports: 05/01/2019

Number of Days to Update: 55

Source: EPA Region 6 Telephone: 214-665-7591 Last EDR Contact: 07/24/2019

Next Scheduled EDR Contact: 11/04/2019 Data Release Frequency: Varies

INDIAN UST R7: Underground Storage Tanks on Indian Land

The Indian Underground Storage Tank (UST) database provides information about underground storage tanks on Indian land in EPA Region 7 (Iowa, Kansas, Missouri, Nebraska, and 9 Tribal Nations).

Date of Government Version: 11/07/2018 Date Data Arrived at EDR: 03/07/2019 Date Made Active in Reports: 05/01/2019

Number of Days to Update: 55

Source: EPA Region 7 Telephone: 913-551-7003 Last EDR Contact: 07/24/2019

Next Scheduled EDR Contact: 11/04/2019 Data Release Frequency: Varies

State and tribal voluntary cleanup sites

VCP: Voluntary Cleanup Program Properties

Contains low threat level properties with either confirmed or unconfirmed releases and the project proponents have request that DTSC oversee investigation and/or cleanup activities and have agreed to provide coverage for DTSC's costs.

Date of Government Version: 04/29/2019 Date Data Arrived at EDR: 04/30/2019 Date Made Active in Reports: 06/27/2019

Number of Days to Update: 58

Source: Department of Toxic Substances Control

Telephone: 916-323-3400 Last EDR Contact: 04/30/2019

Next Scheduled EDR Contact: 08/12/2019 Data Release Frequency: Quarterly

INDIAN VCP R7: Voluntary Cleanup Priority Lisitng

A listing of voluntary cleanup priority sites located on Indian Land located in Region 7.

Date of Government Version: 03/20/2008 Date Data Arrived at EDR: 04/22/2008 Date Made Active in Reports: 05/19/2008

Number of Days to Update: 27

Source: EPA, Region 7 Telephone: 913-551-7365 Last EDR Contact: 04/20/2009

Next Scheduled EDR Contact: 07/20/2009 Data Release Frequency: Varies

INDIAN VCP R1: Voluntary Cleanup Priority Listing

A listing of voluntary cleanup priority sites located on Indian Land located in Region 1.

Date of Government Version: 07/27/2015 Date Data Arrived at EDR: 09/29/2015 Date Made Active in Reports: 02/18/2016

Number of Days to Update: 142

Source: EPA, Region 1 Telephone: 617-918-1102 Last EDR Contact: 06/20/2019

Next Scheduled EDR Contact: 10/07/2019 Data Release Frequency: Varies

State and tribal Brownfields sites

BROWNFIELDS: Considered Brownfieds Sites Listing

A listing of sites the SWRCB considers to be Brownfields since these are sites have come to them through the MOA Process.

Date of Government Version: 03/25/2019 Date Data Arrived at EDR: 03/26/2019 Date Made Active in Reports: 04/29/2019

Number of Days to Update: 34

Source: State Water Resources Control Board

Telephone: 916-323-7905 Last EDR Contact: 06/25/2019

Next Scheduled EDR Contact: 10/07/2019 Data Release Frequency: Quarterly

ADDITIONAL ENVIRONMENTAL RECORDS

Local Brownfield lists

US BROWNFIELDS: A Listing of Brownfields Sites

Brownfields are real property, the expansion, redevelopment, or reuse of which may be complicated by the presence or potential presence of a hazardous substance, pollutant, or contaminant. Cleaning up and reinvesting in these properties takes development pressures off of undeveloped, open land, and both improves and protects the environment. Assessment, Cleanup and Redevelopment Exchange System (ACRES) stores information reported by EPA Brownfields grant recipients on brownfields properties assessed or cleaned up with grant funding as well as information on Targeted Brownfields Assessments performed by EPA Regions. A listing of ACRES Brownfield sites is obtained from Cleanups in My Community. Cleanups in My Community provides information on Brownfields properties for which information is reported back to EPA, as well as areas served by Brownfields grant programs.

Date of Government Version: 12/17/2018 Date Data Arrived at EDR: 12/18/2018 Date Made Active in Reports: 01/11/2019

Number of Days to Update: 24

Source: Environmental Protection Agency

Telephone: 202-566-2777 Last EDR Contact: 06/04/2019

Next Scheduled EDR Contact: 09/30/2019 Data Release Frequency: Semi-Annually

Local Lists of Landfill / Solid Waste Disposal Sites

WMUDS/SWAT: Waste Management Unit Database

Waste Management Unit Database System. WMUDS is used by the State Water Resources Control Board staff and the Regional Water Quality Control Boards for program tracking and inventory of waste management units. WMUDS is composed of the following databases: Facility Information, Scheduled Inspections Information, Waste Management Unit Information, SWAT Program Information, SWAT Report Summary Information, SWAT Report Summary Data, Chapter 15 (formerly Subchapter 15) Information, Chapter 15 Monitoring Parameters, TPCA Program Information, RCRA Program Information, Closure Information, and Interested Parties Information.

Date of Government Version: 04/01/2000 Date Data Arrived at EDR: 04/10/2000 Date Made Active in Reports: 05/10/2000

Number of Days to Update: 30

Source: State Water Resources Control Board

Telephone: 916-227-4448 Last EDR Contact: 04/25/2019

Next Scheduled EDR Contact: 08/12/2019
Data Release Frequency: No Update Planned

SWRCY: Recycler Database

A listing of recycling facilities in California.

Date of Government Version: 03/11/2019 Date Data Arrived at EDR: 03/13/2019 Date Made Active in Reports: 04/30/2019

Number of Days to Update: 48

Source: Department of Conservation

Telephone: 916-323-3836 Last EDR Contact: 06/12/2019

Next Scheduled EDR Contact: 09/23/2019 Data Release Frequency: Quarterly

HAULERS: Registered Waste Tire Haulers Listing A listing of registered waste tire haulers.

Date of Government Version: 03/26/2019 Date Data Arrived at EDR: 03/27/2019 Date Made Active in Reports: 04/30/2019

Number of Days to Update: 34

Source: Integrated Waste Management Board

Telephone: 916-341-6422 Last EDR Contact: 05/09/2019

Next Scheduled EDR Contact: 08/26/2019 Data Release Frequency: Varies

INDIAN ODI: Report on the Status of Open Dumps on Indian Lands

Location of open dumps on Indian land.

Date of Government Version: 12/31/1998 Date Data Arrived at EDR: 12/03/2007 Date Made Active in Reports: 01/24/2008

Number of Days to Update: 52

Source: Environmental Protection Agency

Telephone: 703-308-8245 Last EDR Contact: 04/26/2019

Next Scheduled EDR Contact: 08/12/2019 Data Release Frequency: Varies

ODI: Open Dump Inventory

An open dump is defined as a disposal facility that does not comply with one or more of the Part 257 or Part 258 Subtitle D Criteria.

Date of Government Version: 06/30/1985 Date Data Arrived at EDR: 08/09/2004 Date Made Active in Reports: 09/17/2004

Number of Days to Update: 39

Source: Environmental Protection Agency

Telephone: 800-424-9346 Last EDR Contact: 06/09/2004 Next Scheduled EDR Contact: N/A

Data Release Frequency: No Update Planned

DEBRIS REGION 9: Torres Martinez Reservation Illegal Dump Site Locations

A listing of illegal dump sites location on the Torres Martinez Indian Reservation located in eastern Riverside County and northern Imperial County, California.

Date of Government Version: 01/12/2009 Date Data Arrived at EDR: 05/07/2009 Date Made Active in Reports: 09/21/2009

Number of Days to Update: 137

Source: EPA, Region 9 Telephone: 415-947-4219 Last EDR Contact: 07/19/2019

Next Scheduled EDR Contact: 11/04/2019 Data Release Frequency: No Update Planned

IHS OPEN DUMPS: Open Dumps on Indian Land

A listing of all open dumps located on Indian Land in the United States.

Date of Government Version: 04/01/2014
Date Data Arrived at EDR: 08/06/2014
Date Made Active in Reports: 01/29/2015

Number of Days to Update: 176

Source: Department of Health & Human Serivces, Indian Health Service

Telephone: 301-443-1452 Last EDR Contact: 04/23/2019

Next Scheduled EDR Contact: 08/12/2019

Data Release Frequency: Varies

Local Lists of Hazardous waste / Contaminated Sites

US HIST CDL: National Clandestine Laboratory Register

A listing of clandestine drug lab locations that have been removed from the DEAs National Clandestine Laboratory Register.

Date of Government Version: 02/24/2019 Date Data Arrived at EDR: 02/26/2019 Date Made Active in Reports: 04/17/2019

Number of Days to Update: 50

Source: Drug Enforcement Administration

Telephone: 202-307-1000 Last EDR Contact: 05/24/2019

Next Scheduled EDR Contact: 09/09/2019
Data Release Frequency: No Update Planned

HIST CAL-SITES: Calsites Database

The Calsites database contains potential or confirmed hazardous substance release properties. In 1996, California EPA reevaluated and significantly reduced the number of sites in the Calsites database. No longer updated by the state agency. It has been replaced by ENVIROSTOR.

Date of Government Version: 08/08/2005 Date Data Arrived at EDR: 08/03/2006 Date Made Active in Reports: 08/24/2006

Number of Days to Update: 21

Source: Department of Toxic Substance Control

Telephone: 916-323-3400 Last EDR Contact: 02/23/2009

Next Scheduled EDR Contact: 05/25/2009 Data Release Frequency: No Update Planned

SCH: School Property Evaluation Program

This category contains proposed and existing school sites that are being evaluated by DTSC for possible hazardous materials contamination. In some cases, these properties may be listed in the CalSites category depending on the level of threat to public health and safety or the environment they pose.

Date of Government Version: 04/29/2019 Date Data Arrived at EDR: 04/30/2019 Date Made Active in Reports: 06/27/2019

Number of Days to Update: 58

Source: Department of Toxic Substances Control

Telephone: 916-323-3400 Last EDR Contact: 04/30/2019

Next Scheduled EDR Contact: 08/12/2019 Data Release Frequency: Quarterly

CDL: Clandestine Drug Labs

A listing of drug lab locations. Listing of a location in this database does not indicate that any illegal drug lab materials were or were not present there, and does not constitute a determination that the location either requires or does not require additional cleanup work.

Date of Government Version: 12/31/2017 Date Data Arrived at EDR: 06/12/2018 Date Made Active in Reports: 08/06/2018

Number of Days to Update: 55

Source: Department of Toxic Substances Control

Telephone: 916-255-6504 Last EDR Contact: 07/08/2019

Next Scheduled EDR Contact: 10/21/2019 Data Release Frequency: Varies

TOXIC PITS: Toxic Pits Cleanup Act Sites

Toxic PITS Cleanup Act Sites. TOXIC PITS identifies sites suspected of containing hazardous substances where cleanup has not yet been completed.

Date of Government Version: 07/01/1995 Date Data Arrived at EDR: 08/30/1995 Date Made Active in Reports: 09/26/1995

Number of Days to Update: 27

Source: State Water Resources Control Board

Telephone: 916-227-4364 Last EDR Contact: 01/26/2009

Next Scheduled EDR Contact: 04/27/2009 Data Release Frequency: No Update Planned

CERS HAZ WASTE: CERS HAZ WASTE

List of sites in the California Environmental Protection Agency (CalEPA) Regulated Site Portal which fall under the Hazardous Chemical Management, Hazardous Waste Onsite Treatment, Household Hazardous Waste Collection, Hazardous Waste Generator, and RCRA LQ HW Generator programs.

Date of Government Version: 04/09/2019 Date Data Arrived at EDR: 04/11/2019 Date Made Active in Reports: 05/08/2019

Number of Days to Update: 27

Source: CalEPA

Telephone: 916-323-2514 Last EDR Contact: 07/23/2019

Next Scheduled EDR Contact: 11/04/2019 Data Release Frequency: Quarterly

US CDL: Clandestine Drug Labs

A listing of clandestine drug lab locations. The U.S. Department of Justice ("the Department") provides this web site as a public service. It contains addresses of some locations where law enforcement agencies reported they found chemicals or other items that indicated the presence of either clandestine drug laboratories or dumpsites. In most cases, the source of the entries is not the Department, and the Department has not verified the entry and does not guarantee its accuracy. Members of the public must verify the accuracy of all entries by, for example, contacting local law enforcement and local health departments.

Date of Government Version: 02/24/2019 Date Data Arrived at EDR: 02/26/2019 Date Made Active in Reports: 04/17/2019

Number of Days to Update: 50

Source: Drug Enforcement Administration

Telephone: 202-307-1000 Last EDR Contact: 05/24/2019

Next Scheduled EDR Contact: 09/09/2019 Data Release Frequency: Quarterly

PFAS: PFAS Contamination Site Location Listing

A listing of PFAS contaminated sites included in the GeoTracker database.

Date of Government Version: 06/28/2019 Date Data Arrived at EDR: 06/28/2019 Date Made Active in Reports: 07/24/2019

Number of Days to Update: 26

Source: State Water Resources Control Board

Telephone: 866-480-1028 Last EDR Contact: 06/28/2019

Next Scheduled EDR Contact: 09/23/2019 Data Release Frequency: Varies

Local Lists of Registered Storage Tanks

SWEEPS UST: SWEEPS UST Listing

Statewide Environmental Evaluation and Planning System. This underground storage tank listing was updated and maintained by a company contacted by the SWRCB in the early 1990's. The listing is no longer updated or maintained. The local agency is the contact for more information on a site on the SWEEPS list.

The local agency is the contact of more information of

Date of Government Version: 06/01/1994 Date Data Arrived at EDR: 07/07/2005 Date Made Active in Reports: 08/11/2005

Number of Days to Update: 35

Source: State Water Resources Control Board

Telephone: N/A

Last EDR Contact: 06/03/2005 Next Scheduled EDR Contact: N/A

Data Release Frequency: No Update Planned

UST MENDOCINO: Mendocino County UST Database

A listing of underground storage tank locations in Mendocino County.

Date of Government Version: 12/04/2018 Date Data Arrived at EDR: 12/06/2018 Date Made Active in Reports: 12/14/2018

Number of Days to Update: 8

Source: Department of Public Health

Telephone: 707-463-4466 Last EDR Contact: 05/24/2019

Next Scheduled EDR Contact: 09/09/2019 Data Release Frequency: Annually

HIST UST: Hazardous Substance Storage Container Database

The Hazardous Substance Storage Container Database is a historical listing of UST sites. Refer to local/county source for current data.

Date of Government Version: 10/15/1990 Date Data Arrived at EDR: 01/25/1991 Date Made Active in Reports: 02/12/1991

Number of Days to Update: 18

Source: State Water Resources Control Board

Telephone: 916-341-5851 Last EDR Contact: 07/26/2001 Next Scheduled EDR Contact: N/A

Data Release Frequency: No Update Planned

SAN FRANCISCO AST: Aboveground Storage Tank Site Listing

Aboveground storage tank sites

Date of Government Version: 09/11/2018 Date Data Arrived at EDR: 09/12/2018 Date Made Active in Reports: 10/11/2018

Number of Days to Update: 29

Source: San Francisco County Department of Public Health

Telephone: 415-252-3896 Last EDR Contact: 05/02/2019

Next Scheduled EDR Contact: 08/19/2019 Data Release Frequency: Varies

CERS TANKS: California Environmental Reporting System (CERS) Tanks

List of sites in the California Environmental Protection Agency (CalEPA) Regulated Site Portal which fall under the Aboveground Petroleum Storage and Underground Storage Tank regulatory programs.

Date of Government Version: 04/09/2019 Date Data Arrived at EDR: 04/11/2019 Date Made Active in Reports: 05/08/2019

Number of Days to Update: 27

Source: California Environmental Protection Agency

Telephone: 916-323-2514 Last EDR Contact: 07/23/2019

Next Scheduled EDR Contact: 11/04/2019 Data Release Frequency: Quarterly

CA FID UST: Facility Inventory Database

The Facility Inventory Database (FID) contains a historical listing of active and inactive underground storage tank locations from the State Water Resource Control Board. Refer to local/county source for current data.

Date of Government Version: 10/31/1994 Date Data Arrived at EDR: 09/05/1995 Date Made Active in Reports: 09/29/1995

Number of Days to Update: 24

Source: California Environmental Protection Agency

Telephone: 916-341-5851 Last EDR Contact: 12/28/1998 Next Scheduled EDR Contact: N/A

Data Release Frequency: No Update Planned

Local Land Records

LIENS: Environmental Liens Listing

A listing of property locations with environmental liens for California where DTSC is a lien holder.

Date of Government Version: 02/28/2019 Date Data Arrived at EDR: 03/01/2019 Date Made Active in Reports: 04/02/2019

Number of Days to Update: 32

Source: Department of Toxic Substances Control

Telephone: 916-323-3400 Last EDR Contact: 06/03/2019

Next Scheduled EDR Contact: 09/16/2019

Data Release Frequency: Varies

LIENS 2: CERCLA Lien Information

A Federal CERCLA ('Superfund') lien can exist by operation of law at any site or property at which EPA has spent Superfund monies. These monies are spent to investigate and address releases and threatened releases of contamination. CERCLIS provides information as to the identity of these sites and properties.

Date of Government Version: 04/11/2019 Date Data Arrived at EDR: 04/18/2019 Date Made Active in Reports: 05/23/2019

Number of Days to Update: 35

Source: Environmental Protection Agency

Telephone: 202-564-6023 Last EDR Contact: 07/02/2019

Next Scheduled EDR Contact: 10/14/2019 Data Release Frequency: Semi-Annually

DEED: Deed Restriction Listing

Site Mitigation and Brownfields Reuse Program Facility Sites with Deed Restrictions & Hazardous Waste Management Program Facility Sites with Deed / Land Use Restriction. The DTSC Site Mitigation and Brownfields Reuse Program (SMBRP) list includes sites cleaned up under the program's oversight and generally does not include current or former hazardous waste facilities that required a hazardous waste facility permit. The list represents deed restrictions that are active. Some sites have multiple deed restrictions. The DTSC Hazardous Waste Management Program (HWMP) has developed a list of current or former hazardous waste facilities that have a recorded land use restriction at the local county recorder's office. The land use restrictions on this list were required by the DTSC HWMP as a result of the presence of hazardous substances that remain on site after the facility (or part of the facility) has been closed or cleaned up. The types of land use restriction include deed notice, deed restriction, or a land use restriction that binds current and future owners.

Date of Government Version: 03/04/2019 Date Data Arrived at EDR: 03/05/2019 Date Made Active in Reports: 04/01/2019

Number of Days to Update: 27

Source: DTSC and SWRCB Telephone: 916-323-3400 Last EDR Contact: 06/04/2019

Next Scheduled EDR Contact: 09/16/2019 Data Release Frequency: Semi-Annually

Records of Emergency Release Reports

HMIRS: Hazardous Materials Information Reporting System

Hazardous Materials Incident Report System. HMIRS contains hazardous material spill incidents reported to DOT.

Date of Government Version: 03/25/2019 Date Data Arrived at EDR: 03/26/2019 Date Made Active in Reports: 05/14/2019

Number of Days to Update: 49

Source: U.S. Department of Transportation

Telephone: 202-366-4555 Last EDR Contact: 06/26/2019

Next Scheduled EDR Contact: 10/07/2019 Data Release Frequency: Quarterly

CHMIRS: California Hazardous Material Incident Report System

California Hazardous Material Incident Reporting System. CHMIRS contains information on reported hazardous material incidents (accidental releases or spills).

Date of Government Version: 10/24/2018 Date Data Arrived at EDR: 01/24/2019 Date Made Active in Reports: 03/05/2019

Number of Days to Update: 40

Source: Office of Emergency Services

Telephone: 916-845-8400 Last EDR Contact: 06/24/2019

Next Scheduled EDR Contact: 08/05/2019 Data Release Frequency: Semi-Annually

LDS: Land Disposal Sites Listing (GEOTRACKER)

Land Disposal sites (Landfills) included in GeoTracker. GeoTracker is the Water Boards data management system for sites that impact, or have the potential to impact, water quality in California, with emphasis on groundwater.

Date of Government Version: 12/10/2018 Date Data Arrived at EDR: 12/11/2018 Date Made Active in Reports: 01/15/2019

Number of Days to Update: 35

Source: State Water Qualilty Control Board

Telephone: 866-480-1028 Last EDR Contact: 06/11/2019

Next Scheduled EDR Contact: 09/23/2019
Data Release Frequency: Quarterly

MCS: Military Cleanup Sites Listing (GEOTRACKER)

Military sites (consisting of: Military UST sites; Military Privatized sites; and Military Cleanup sites [formerly known as DoD non UST]) included in GeoTracker. GeoTracker is the Water Boards data management system for sites that impact, or have the potential to impact, water quality in California, with emphasis on groundwater.

Date of Government Version: 06/10/2019 Date Data Arrived at EDR: 06/11/2019 Date Made Active in Reports: 07/24/2019

Number of Days to Update: 43

Source: State Water Resources Control Board

Telephone: 866-480-1028 Last EDR Contact: 06/11/2019

Next Scheduled EDR Contact: 09/23/2019 Data Release Frequency: Quarterly

SPILLS 90: SPILLS90 data from FirstSearch

Spills 90 includes those spill and release records available exclusively from FirstSearch databases. Typically, they may include chemical, oil and/or hazardous substance spills recorded after 1990. Duplicate records that are already included in EDR incident and release records are not included in Spills 90.

Date of Government Version: 06/06/2012 Date Data Arrived at EDR: 01/03/2013 Date Made Active in Reports: 02/22/2013

Number of Days to Update: 50

Source: FirstSearch Telephone: N/A

Last EDR Contact: 01/03/2013 Next Scheduled EDR Contact: N/A

Data Release Frequency: No Update Planned

Other Ascertainable Records

RCRA NonGen / NLR: RCRA - Non Generators / No Longer Regulated

RCRAInfo is EPA's comprehensive information system, providing access to data supporting the Resource Conservation and Recovery Act (RCRA) of 1976 and the Hazardous and Solid Waste Amendments (HSWA) of 1984. The database includes selective information on sites which generate, transport, store, treat and/or dispose of hazardous waste as defined by the Resource Conservation and Recovery Act (RCRA). Non-Generators do not presently generate hazardous waste.

Date of Government Version: 03/25/2019 Date Data Arrived at EDR: 03/27/2019 Date Made Active in Reports: 04/17/2019

Number of Days to Update: 21

Source: Environmental Protection Agency

Telephone: (415) 495-8895 Last EDR Contact: 06/26/2019

Next Scheduled EDR Contact: 10/07/2019 Data Release Frequency: Quarterly

FUDS: Formerly Used Defense Sites

The listing includes locations of Formerly Used Defense Sites properties where the US Army Corps of Engineers is actively working or will take necessary cleanup actions.

Date of Government Version: 03/07/2019 Date Data Arrived at EDR: 04/03/2019 Date Made Active in Reports: 05/23/2019

Number of Days to Update: 50

Source: U.S. Army Corps of Engineers

Telephone: 202-528-4285 Last EDR Contact: 05/21/2019

Next Scheduled EDR Contact: 09/02/2019 Data Release Frequency: Varies

DOD: Department of Defense Sites

This data set consists of federally owned or administered lands, administered by the Department of Defense, that have any area equal to or greater than 640 acres of the United States, Puerto Rico, and the U.S. Virgin Islands.

Date of Government Version: 12/31/2005 Date Data Arrived at EDR: 11/10/2006 Date Made Active in Reports: 01/11/2007

Number of Days to Update: 62

Source: USGS

Telephone: 888-275-8747 Last EDR Contact: 07/09/2019

Next Scheduled EDR Contact: 10/21/2019 Data Release Frequency: Semi-Annually

FEDLAND: Federal and Indian Lands

Federally and Indian administrated lands of the United States. Lands included are administrated by: Army Corps of Engineers, Bureau of Reclamation, National Wild and Scenic River, National Wildlife Refuge, Public Domain Land, Wilderness, Wilderness Study Area, Wildlife Management Area, Bureau of Indian Affairs, Bureau of Land Management, Department of Justice, Forest Service, Fish and Wildlife Service, National Park Service.

Date of Government Version: 12/31/2005 Date Data Arrived at EDR: 02/06/2006 Date Made Active in Reports: 01/11/2007

Number of Days to Update: 339

Source: U.S. Geological Survey Telephone: 888-275-8747 Last EDR Contact: 07/10/2019

Next Scheduled EDR Contact: 10/21/2019

Data Release Frequency: N/A

SCRD DRYCLEANERS: State Coalition for Remediation of Drycleaners Listing

The State Coalition for Remediation of Drycleaners was established in 1998, with support from the U.S. EPA Office of Superfund Remediation and Technology Innovation. It is comprised of representatives of states with established drycleaner remediation programs. Currently the member states are Alabama, Connecticut, Florida, Illinois, Kansas, Minnesota, Missouri, North Carolina, Oregon, South Carolina, Tennessee, Texas, and Wisconsin.

Date of Government Version: 01/01/2017 Date Data Arrived at EDR: 02/03/2017 Date Made Active in Reports: 04/07/2017

Number of Days to Update: 63

Source: Environmental Protection Agency

Telephone: 615-532-8599 Last EDR Contact: 05/13/2019

Next Scheduled EDR Contact: 08/26/2019 Data Release Frequency: Varies

US FIN ASSUR: Financial Assurance Information

All owners and operators of facilities that treat, store, or dispose of hazardous waste are required to provide proof that they will have sufficient funds to pay for the clean up, closure, and post-closure care of their facilities.

Date of Government Version: 03/25/2019 Date Data Arrived at EDR: 03/26/2019 Date Made Active in Reports: 05/07/2019

Number of Days to Update: 42

Source: Environmental Protection Agency

Telephone: 202-566-1917 Last EDR Contact: 06/26/2019

Next Scheduled EDR Contact: 10/07/2019 Data Release Frequency: Quarterly

EPA WATCH LIST: EPA WATCH LIST

EPA maintains a "Watch List" to facilitate dialogue between EPA, state and local environmental agencies on enforcement matters relating to facilities with alleged violations identified as either significant or high priority. Being on the Watch List does not mean that the facility has actually violated the law only that an investigation by EPA or a state or local environmental agency has led those organizations to allege that an unproven violation has in fact occurred. Being on the Watch List does not represent a higher level of concern regarding the alleged violations that were detected, but instead indicates cases requiring additional dialogue between EPA, state and local agencies - primarily because of the length of time the alleged violation has gone unaddressed or unresolved.

Date of Government Version: 08/30/2013 Date Data Arrived at EDR: 03/21/2014 Date Made Active in Reports: 06/17/2014

Number of Days to Update: 88

Source: Environmental Protection Agency

Telephone: 617-520-3000 Last EDR Contact: 05/06/2019

Next Scheduled EDR Contact: 08/19/2019
Data Release Frequency: Quarterly

2020 COR ACTION: 2020 Corrective Action Program List

The EPA has set ambitious goals for the RCRA Corrective Action program by creating the 2020 Corrective Action Universe. This RCRA cleanup baseline includes facilities expected to need corrective action. The 2020 universe contains a wide variety of sites. Some properties are heavily contaminated while others were contaminated but have since been cleaned up. Still others have not been fully investigated yet, and may require little or no remediation. Inclusion in the 2020 Universe does not necessarily imply failure on the part of a facility to meet its RCRA obligations.

Date of Government Version: 09/30/2017 Date Data Arrived at EDR: 05/08/2018 Date Made Active in Reports: 07/20/2018

Number of Days to Update: 73

Source: Environmental Protection Agency

Telephone: 703-308-4044 Last EDR Contact: 05/10/2019

Next Scheduled EDR Contact: 08/19/2019

Data Release Frequency: Varies

TSCA: Toxic Substances Control Act

Toxic Substances Control Act. TSCA identifies manufacturers and importers of chemical substances included on the TSCA Chemical Substance Inventory list. It includes data on the production volume of these substances by plant site.

Date of Government Version: 12/31/2016
Date Data Arrived at EDR: 06/21/2017
Date Made Active in Reports: 01/05/2018

Number of Days to Update: 198

Source: EPA

Telephone: 202-260-5521 Last EDR Contact: 06/18/2019

Next Scheduled EDR Contact: 09/30/2019 Data Release Frequency: Every 4 Years

TRIS: Toxic Chemical Release Inventory System

Toxic Release Inventory System. TRIS identifies facilities which release toxic chemicals to the air, water and land in reportable quantities under SARA Title III Section 313.

Date of Government Version: 12/31/2016 Date Data Arrived at EDR: 01/10/2018 Date Made Active in Reports: 01/12/2018

Number of Days to Update: 2

Source: EPA

Telephone: 202-566-0250 Last EDR Contact: 05/24/2019

Next Scheduled EDR Contact: 09/02/2019 Data Release Frequency: Annually

SSTS: Section 7 Tracking Systems

Section 7 of the Federal Insecticide, Fungicide and Rodenticide Act, as amended (92 Stat. 829) requires all registered pesticide-producing establishments to submit a report to the Environmental Protection Agency by March 1st each year. Each establishment must report the types and amounts of pesticides, active ingredients and devices being produced, and those having been produced and sold or distributed in the past year.

Date of Government Version: 12/31/2009 Date Data Arrived at EDR: 12/10/2010 Date Made Active in Reports: 02/25/2011

Number of Days to Update: 77

Source: EPA Telephone: 202-564-4203

Last EDR Contact: 04/24/2019

Next Scheduled EDR Contact: 08/05/2019 Data Release Frequency: Annually

ROD: Records Of Decision

Record of Decision. ROD documents mandate a permanent remedy at an NPL (Superfund) site containing technical and health information to aid in the cleanup.

Date of Government Version: 04/11/2019 Date Data Arrived at EDR: 04/18/2019 Date Made Active in Reports: 05/23/2019

Number of Days to Update: 35

Source: EPA

Telephone: 703-416-0223 Last EDR Contact: 07/01/2019

Next Scheduled EDR Contact: 09/16/2019 Data Release Frequency: Annually

RMP: Risk Management Plans

When Congress passed the Clean Air Act Amendments of 1990, it required EPA to publish regulations and guidance for chemical accident prevention at facilities using extremely hazardous substances. The Risk Management Program Rule (RMP Rule) was written to implement Section 112(r) of these amendments. The rule, which built upon existing industry codes and standards, requires companies of all sizes that use certain flammable and toxic substances to develop a Risk Management Program, which includes a(n): Hazard assessment that details the potential effects of an accidental release, an accident history of the last five years, and an evaluation of worst-case and alternative accidental releases; Prevention program that includes safety precautions and maintenance, monitoring, and employee training measures; and Emergency response program that spells out emergency health care, employee training measures and procedures for informing the public and response agencies (e.g the fire department) should an accident occur.

Date of Government Version: 04/25/2019 Date Data Arrived at EDR: 05/02/2019 Date Made Active in Reports: 05/23/2019

Number of Days to Update: 21

Source: Environmental Protection Agency

Telephone: 202-564-8600 Last EDR Contact: 07/22/2019

Next Scheduled EDR Contact: 11/04/2019 Data Release Frequency: Varies

RAATS: RCRA Administrative Action Tracking System

RCRA Administration Action Tracking System. RAATS contains records based on enforcement actions issued under RCRA pertaining to major violators and includes administrative and civil actions brought by the EPA. For administration actions after September 30, 1995, data entry in the RAATS database was discontinued. EPA will retain a copy of the database for historical records. It was necessary to terminate RAATS because a decrease in agency resources made it impossible to continue to update the information contained in the database.

Date of Government Version: 04/17/1995 Date Data Arrived at EDR: 07/03/1995 Date Made Active in Reports: 08/07/1995

Number of Days to Update: 35

Source: EPA

Telephone: 202-564-4104 Last EDR Contact: 06/02/2008

Next Scheduled EDR Contact: 09/01/2008 Data Release Frequency: No Update Planned

PRP: Potentially Responsible Parties

A listing of verified Potentially Responsible Parties

Date of Government Version: 04/11/2019 Date Data Arrived at EDR: 04/18/2019 Date Made Active in Reports: 05/23/2019

Number of Days to Update: 35

Source: EPA

Telephone: 202-564-6023 Last EDR Contact: 07/01/2019

Next Scheduled EDR Contact: 08/19/2019 Data Release Frequency: Quarterly

PADS: PCB Activity Database System

PCB Activity Database. PADS Identifies generators, transporters, commercial storers and/or brokers and disposers of PCB's who are required to notify the EPA of such activities.

Date of Government Version: 03/20/2019 Date Data Arrived at EDR: 04/10/2019 Date Made Active in Reports: 05/14/2019

Number of Days to Update: 34

Source: EPA

Telephone: 202-566-0500 Last EDR Contact: 07/12/2019

Next Scheduled EDR Contact: 10/21/2019 Data Release Frequency: Annually

ICIS: Integrated Compliance Information System

The Integrated Compliance Information System (ICIS) supports the information needs of the national enforcement and compliance program as well as the unique needs of the National Pollutant Discharge Elimination System (NPDES) program.

Date of Government Version: 11/18/2016 Date Data Arrived at EDR: 11/23/2016 Date Made Active in Reports: 02/10/2017

Number of Days to Update: 79

Source: Environmental Protection Agency

Telephone: 202-564-2501 Last EDR Contact: 07/03/2019

Next Scheduled EDR Contact: 10/21/2019 Data Release Frequency: Quarterly

FTTS: FIFRA/ TSCA Tracking System - FIFRA (Federal Insecticide, Fungicide, & Rodenticide Act)/TSCA (Toxic Substances Control Act)

FTTS tracks administrative cases and pesticide enforcement actions and compliance activities related to FIFRA, TSCA and EPCRA (Emergency Planning and Community Right-to-Know Act). To maintain currency, EDR contacts the Agency on a quarterly basis.

Date of Government Version: 04/09/2009 Date Data Arrived at EDR: 04/16/2009 Date Made Active in Reports: 05/11/2009

Number of Days to Update: 25

Source: EPA/Office of Prevention, Pesticides and Toxic Substances

Telephone: 202-566-1667 Last EDR Contact: 08/18/2017

Next Scheduled EDR Contact: 12/04/2017 Data Release Frequency: No Update Planned

FTTS INSP: FIFRA/ TSCA Tracking System - FIFRA (Federal Insecticide, Fungicide, & Rodenticide Act)/TSCA (Toxic Substances Control Act) A listing of FIFRA/TSCA Tracking System (FTTS) inspections and enforcements.

Date of Government Version: 04/09/2009 Date Data Arrived at EDR: 04/16/2009 Date Made Active in Reports: 05/11/2009

Number of Days to Update: 25

Source: EPA

Telephone: 202-566-1667 Last EDR Contact: 08/18/2017

Next Scheduled EDR Contact: 12/04/2017 Data Release Frequency: No Update Planned

MLTS: Material Licensing Tracking System

MLTS is maintained by the Nuclear Regulatory Commission and contains a list of approximately 8,100 sites which possess or use radioactive materials and which are subject to NRC licensing requirements. To maintain currency, EDR contacts the Agency on a quarterly basis.

Date of Government Version: 08/30/2016 Date Data Arrived at EDR: 09/08/2016 Date Made Active in Reports: 10/21/2016

Number of Days to Update: 43

Source: Nuclear Regulatory Commission Telephone: 301-415-7169

Last EDR Contact: 07/22/2019

Next Scheduled EDR Contact: 11/04/2019 Data Release Frequency: Quarterly

COAL ASH DOE: Steam-Electric Plant Operation Data
A listing of power plants that store ash in surface ponds.

Date of Government Version: 12/31/2005 Date Data Arrived at EDR: 08/07/2009 Date Made Active in Reports: 10/22/2009

Number of Days to Update: 76

Source: Department of Energy Telephone: 202-586-8719 Last EDR Contact: 06/07/2019

Next Scheduled EDR Contact: 09/16/2019 Data Release Frequency: Varies

COAL ASH EPA: Coal Combustion Residues Surface Impoundments List

A listing of coal combustion residues surface impoundments with high hazard potential ratings.

Date of Government Version: 07/01/2014 Date Data Arrived at EDR: 09/10/2014 Date Made Active in Reports: 10/20/2014

Number of Days to Update: 40

Source: Environmental Protection Agency

Telephone: N/A

Last EDR Contact: 06/07/2019

Next Scheduled EDR Contact: 09/16/2019 Data Release Frequency: Varies

PCB TRANSFORMER: PCB Transformer Registration Database

The database of PCB transformer registrations that includes all PCB registration submittals.

Date of Government Version: 05/24/2017 Date Data Arrived at EDR: 11/30/2017 Date Made Active in Reports: 12/15/2017

Number of Days to Update: 15

Source: Environmental Protection Agency

Telephone: 202-566-0517 Last EDR Contact: 04/26/2019

Next Scheduled EDR Contact: 08/05/2019

Data Release Frequency: Varies

RADINFO: Radiation Information Database

The Radiation Information Database (RADINFO) contains information about facilities that are regulated by U.S. Environmental Protection Agency (EPA) regulations for radiation and radioactivity.

Date of Government Version: 04/02/2019 Date Data Arrived at EDR: 04/02/2019 Date Made Active in Reports: 05/14/2019

Number of Days to Update: 42

Source: Environmental Protection Agency

Telephone: 202-343-9775 Last EDR Contact: 07/01/2019

Next Scheduled EDR Contact: 10/14/2019 Data Release Frequency: Quarterly

HIST FTTS: FIFRA/TSCA Tracking System Administrative Case Listing

A complete administrative case listing from the FIFRA/TSCA Tracking System (FTTS) for all ten EPA regions. The information was obtained from the National Compliance Database (NCDB). NCDB supports the implementation of FIFRA (Federal Insecticide, Fungicide, and Rodenticide Act) and TSCA (Toxic Substances Control Act). Some EPA regions are now closing out records. Because of that, and the fact that some EPA regions are not providing EPA Headquarters with updated records, it was decided to create a HIST FTTS database. It included records that may not be included in the newer FTTS database updates. This database is no longer updated.

Date of Government Version: 10/19/2006 Date Data Arrived at EDR: 03/01/2007 Date Made Active in Reports: 04/10/2007

Number of Days to Update: 40

Source: Environmental Protection Agency

Telephone: 202-564-2501 Last EDR Contact: 12/17/2007

Next Scheduled EDR Contact: 03/17/2008

Data Release Frequency: No Update Planned

HIST FTTS INSP: FIFRA/TSCA Tracking System Inspection & Enforcement Case Listing

A complete inspection and enforcement case listing from the FIFRA/TSCA Tracking System (FTTS) for all ten EPA regions. The information was obtained from the National Compliance Database (NCDB). NCDB supports the implementation of FIFRA (Federal Insecticide, Fungicide, and Rodenticide Act) and TSCA (Toxic Substances Control Act). Some EPA regions are now closing out records. Because of that, and the fact that some EPA regions are not providing EPA Headquarters with updated records, it was decided to create a HIST FTTS database. It included records that may not be included in the newer FTTS database updates. This database is no longer updated.

Date of Government Version: 10/19/2006 Date Data Arrived at EDR: 03/01/2007 Date Made Active in Reports: 04/10/2007

Number of Days to Update: 40

Source: Environmental Protection Agency

Telephone: 202-564-2501 Last EDR Contact: 12/17/2008

Next Scheduled EDR Contact: 03/17/2008 Data Release Frequency: No Update Planned

DOT OPS: Incident and Accident Data

Department of Transporation, Office of Pipeline Safety Incident and Accident data.

Date of Government Version: 12/03/2018 Date Data Arrived at EDR: 01/29/2019 Date Made Active in Reports: 03/21/2019

Number of Days to Update: 51

Source: Department of Transporation, Office of Pipeline Safety

Telephone: 202-366-4595 Last EDR Contact: 04/30/2019

Next Scheduled EDR Contact: 08/12/2019 Data Release Frequency: Quarterly

CONSENT: Superfund (CERCLA) Consent Decrees

Major legal settlements that establish responsibility and standards for cleanup at NPL (Superfund) sites. Released periodically by United States District Courts after settlement by parties to litigation matters.

Date of Government Version: 03/31/2019 Date Data Arrived at EDR: 04/23/2019 Date Made Active in Reports: 05/23/2019

Number of Days to Update: 30

Source: Department of Justice, Consent Decree Library

Telephone: Varies

Last EDR Contact: 07/08/2019

Next Scheduled EDR Contact: 10/21/2019

Data Release Frequency: Varies

BRS: Biennial Reporting System

The Biennial Reporting System is a national system administered by the EPA that collects data on the generation and management of hazardous waste. BRS captures detailed data from two groups: Large Quantity Generators (LQG) and Treatment, Storage, and Disposal Facilities.

Date of Government Version: 12/31/2015 Date Data Arrived at EDR: 02/22/2017 Date Made Active in Reports: 09/28/2017

Number of Days to Update: 218

Source: EPA/NTIS Telephone: 800-424-9346 Last EDR Contact: 06/26/2019

Next Scheduled EDR Contact: 10/07/2019 Data Release Frequency: Biennially

INDIAN RESERV: Indian Reservations

This map layer portrays Indian administered lands of the United States that have any area equal to or greater than 640 acres.

Date of Government Version: 12/31/2014 Date Data Arrived at EDR: 07/14/2015 Date Made Active in Reports: 01/10/2017

Number of Days to Update: 546

Source: USGS

Telephone: 202-208-3710 Last EDR Contact: 07/10/2019

Next Scheduled EDR Contact: 10/21/2019 Data Release Frequency: Semi-Annually

FUSRAP: Formerly Utilized Sites Remedial Action Program

DOE established the Formerly Utilized Sites Remedial Action Program (FUSRAP) in 1974 to remediate sites where radioactive contamination remained from Manhattan Project and early U.S. Atomic Energy Commission (AEC) operations.

Date of Government Version: 08/08/2017 Date Data Arrived at EDR: 09/11/2018 Date Made Active in Reports: 09/14/2018

Number of Days to Update: 3

Source: Department of Energy Telephone: 202-586-3559 Last EDR Contact: 05/02/2019

Next Scheduled EDR Contact: 08/19/2019 Data Release Frequency: Varies

UMTRA: Uranium Mill Tailings Sites

Uranium ore was mined by private companies for federal government use in national defense programs. When the mills shut down, large piles of the sand-like material (mill tailings) remain after uranium has been extracted from the ore. Levels of human exposure to radioactive materials from the piles are low; however, in some cases tailings were used as construction materials before the potential health hazards of the tailings were recognized.

Date of Government Version: 06/23/2017 Date Data Arrived at EDR: 10/11/2017 Date Made Active in Reports: 11/03/2017

Number of Days to Update: 23

Source: Department of Energy Telephone: 505-845-0011 Last EDR Contact: 05/24/2019

Next Scheduled EDR Contact: 09/02/2019 Data Release Frequency: Varies

LEAD SMELTER 1: Lead Smelter Sites

A listing of former lead smelter site locations.

Date of Government Version: 04/11/2019 Date Data Arrived at EDR: 04/18/2019 Date Made Active in Reports: 05/14/2019

Number of Days to Update: 26

Source: Environmental Protection Agency

Telephone: 703-603-8787 Last EDR Contact: 07/01/2019

Next Scheduled EDR Contact: 10/14/2019 Data Release Frequency: Varies

LEAD SMELTER 2: Lead Smelter Sites

A list of several hundred sites in the U.S. where secondary lead smelting was done from 1931and 1964. These sites may pose a threat to public health through ingestion or inhalation of contaminated soil or dust

Date of Government Version: 04/05/2001 Date Data Arrived at EDR: 10/27/2010 Date Made Active in Reports: 12/02/2010

Number of Days to Update: 36

Source: American Journal of Public Health Telephone: 703-305-6451

Last EDR Contact: 12/02/2009 Next Scheduled EDR Contact: N/A

Data Release Frequency: No Update Planned

US AIRS (AFS): Aerometric Information Retrieval System Facility Subsystem (AFS)

The database is a sub-system of Aerometric Information Retrieval System (AIRS). AFS contains compliance data on air pollution point sources regulated by the U.S. EPA and/or state and local air regulatory agencies. This information comes from source reports by various stationary sources of air pollution, such as electric power plants, steel mills, factories, and universities, and provides information about the air pollutants they produce. Action, air program, air program pollutant, and general level plant data. It is used to track emissions and compliance data from industrial plants.

Date of Government Version: 10/12/2016 Date Data Arrived at EDR: 10/26/2016 Date Made Active in Reports: 02/03/2017

Number of Days to Update: 100

Source: EPA

Telephone: 202-564-2496 Last EDR Contact: 09/26/2017

Next Scheduled EDR Contact: 01/08/2018 Data Release Frequency: Annually

US AIRS MINOR: Air Facility System Data A listing of minor source facilities.

> Date of Government Version: 10/12/2016 Date Data Arrived at EDR: 10/26/2016 Date Made Active in Reports: 02/03/2017

Number of Days to Update: 100

Source: EPA

Telephone: 202-564-2496 Last EDR Contact: 09/26/2017

Next Scheduled EDR Contact: 01/08/2018 Data Release Frequency: Annually

US MINES: Mines Master Index File

Contains all mine identification numbers issued for mines active or opened since 1971. The data also includes violation information.

Date of Government Version: 11/27/2018 Date Data Arrived at EDR: 02/27/2019 Date Made Active in Reports: 04/01/2019

Number of Days to Update: 33

Source: Department of Labor, Mine Safety and Health Administration

Telephone: 303-231-5959 Last EDR Contact: 05/29/2019

Next Scheduled EDR Contact: 09/09/2019 Data Release Frequency: Semi-Annually

US MINES 2: Ferrous and Nonferrous Metal Mines Database Listing

This map layer includes ferrous (ferrous metal mines are facilities that extract ferrous metals, such as iron ore or molybdenum) and nonferrous (Nonferrous metal mines are facilities that extract nonferrous metals, such as gold, silver, copper, zinc, and lead) metal mines in the United States.

Date of Government Version: 12/05/2005 Date Data Arrived at EDR: 02/29/2008 Date Made Active in Reports: 04/18/2008

Number of Days to Update: 49

Source: USGS

Telephone: 703-648-7709 Last EDR Contact: 05/31/2019

Next Scheduled EDR Contact: 09/09/2019 Data Release Frequency: Varies

US MINES 3: Active Mines & Mineral Plants Database Listing

Active Mines and Mineral Processing Plant operations for commodities monitored by the Minerals Information Team of the USGS.

Date of Government Version: 04/14/2011 Date Data Arrived at EDR: 06/08/2011 Date Made Active in Reports: 09/13/2011

Number of Days to Update: 97

Source: USGS

Telephone: 703-648-7709 Last EDR Contact: 05/31/2019

Next Scheduled EDR Contact: 09/09/2019 Data Release Frequency: Varies

ABANDONED MINES: Abandoned Mines

An inventory of land and water impacted by past mining (primarily coal mining) is maintained by OSMRE to provide information needed to implement the Surface Mining Control and Reclamation Act of 1977 (SMCRA). The inventory contains information on the location, type, and extent of AML impacts, as well as, information on the cost associated with the reclamation of those problems. The inventory is based upon field surveys by State, Tribal, and OSMRE program officials. It is dynamic to the extent that it is modified as new problems are identified and existing problems are reclaimed.

Date of Government Version: 03/27/2019 Date Data Arrived at EDR: 03/28/2019 Date Made Active in Reports: 05/01/2019

Number of Days to Update: 34

Source: Department of Interior Telephone: 202-208-2609 Last EDR Contact: 06/19/2019

Next Scheduled EDR Contact: 09/23/2019 Data Release Frequency: Quarterly

FINDS: Facility Index System/Facility Registry System

Facility Index System. FINDS contains both facility information and 'pointers' to other sources that contain more detail. EDR includes the following FINDS databases in this report: PCS (Permit Compliance System), AIRS (Aerometric Information Retrieval System), DOCKET (Enforcement Docket used to manage and track information on civil judicial enforcement cases for all environmental statutes), FURS (Federal Underground Injection Control), C-DOCKET (Criminal Docket System used to track criminal enforcement actions for all environmental statutes), FFIS (Federal Facilities Information System), STATE (State Environmental Laws and Statutes), and PADS (PCB Activity Data System).

Date of Government Version: 02/15/2019 Date Data Arrived at EDR: 03/05/2019 Date Made Active in Reports: 03/15/2019

Number of Days to Update: 10

Source: EPA

Telephone: (415) 947-8000 Last EDR Contact: 06/05/2019

Next Scheduled EDR Contact: 09/16/2019 Data Release Frequency: Quarterly

DOCKET HWC: Hazardous Waste Compliance Docket Listing

A complete list of the Federal Agency Hazardous Waste Compliance Docket Facilities.

Date of Government Version: 05/31/2018 Date Data Arrived at EDR: 07/26/2018 Date Made Active in Reports: 10/05/2018

Number of Days to Update: 71

Source: Environmental Protection Agency

Telephone: 202-564-0527 Last EDR Contact: 05/24/2019

Next Scheduled EDR Contact: 09/09/2019 Data Release Frequency: Varies

UXO: Unexploded Ordnance Sites

A listing of unexploded ordnance site locations

Date of Government Version: 12/31/2017 Date Data Arrived at EDR: 01/17/2019 Date Made Active in Reports: 04/01/2019

Number of Days to Update: 74

Source: Department of Defense Telephone: 703-704-1564 Last EDR Contact: 07/15/2019

Next Scheduled EDR Contact: 10/28/2019 Data Release Frequency: Varies

ECHO: Enforcement & Compliance History Information

ECHO provides integrated compliance and enforcement information for about 800,000 regulated facilities nationwide.

Date of Government Version: 04/07/2019 Date Data Arrived at EDR: 04/09/2019 Date Made Active in Reports: 05/23/2019

Number of Days to Update: 44

Source: Environmental Protection Agency

Telephone: 202-564-2280 Last EDR Contact: 07/09/2019

Next Scheduled EDR Contact: 10/21/2019 Data Release Frequency: Quarterly

FUELS PROGRAM: EPA Fuels Program Registered Listing

This listing includes facilities that are registered under the Part 80 (Code of Federal Regulations) EPA Fuels

Programs. All companies now are required to submit new and updated registrations.

Date of Government Version: 02/19/2019 Date Data Arrived at EDR: 02/21/2019 Date Made Active in Reports: 04/01/2019

Number of Days to Update: 39

Source: EPA

Telephone: 800-385-6164 Last EDR Contact: 05/21/2019

Next Scheduled EDR Contact: 09/02/2019 Data Release Frequency: Quarterly

CA BOND EXP. PLAN: Bond Expenditure Plan

Department of Health Services developed a site-specific expenditure plan as the basis for an appropriation of

Hazardous Substance Cleanup Bond Act funds. It is not updated.

Date of Government Version: 01/01/1989 Date Data Arrived at EDR: 07/27/1994 Date Made Active in Reports: 08/02/1994

Number of Days to Update: 6

Source: Department of Health Services

Telephone: 916-255-2118 Last EDR Contact: 05/31/1994 Next Scheduled EDR Contact: N/A

Data Release Frequency: No Update Planned

CORTESE: "Cortese" Hazardous Waste & Substances Sites List

The sites for the list are designated by the State Water Resource Control Board (LUST), the Integrated Waste

Board (SWF/LS), and the Department of Toxic Substances Control (Cal-Sites).

Date of Government Version: 03/25/2019 Date Data Arrived at EDR: 03/26/2019 Date Made Active in Reports: 05/01/2019

Number of Days to Update: 36

Source: CAL EPA/Office of Emergency Information

Telephone: 916-323-3400 Last EDR Contact: 06/25/2019

Next Scheduled EDR Contact: 10/07/2019 Data Release Frequency: Quarterly

CUPA LIVERMORE-PLEASANTON: CUPA Facility Listing

list of facilities associated with the various CUPA programs in Livermore-Pleasanton

Date of Government Version: 05/01/2019 Date Data Arrived at EDR: 05/14/2019 Date Made Active in Reports: 07/17/2019

Number of Days to Update: 64

Source: Livermore-Pleasanton Fire Department

Telephone: 925-454-2361 Last EDR Contact: 05/14/2019

Next Scheduled EDR Contact: 08/26/2019 Data Release Frequency: Varies

CUPA SAN FRANCISCO CO: CUPA Facility Listing

Cupa facilities

Date of Government Version: 04/18/2019 Date Data Arrived at EDR: 04/19/2019 Date Made Active in Reports: 04/30/2019

Number of Days to Update: 11

Source: San Francisco County Department of Environmental Health

Telephone: 415-252-3896 Last EDR Contact: 04/18/2019

Next Scheduled EDR Contact: 08/19/2019 Data Release Frequency: Varies

DRYCLEAN SOUTH COAST: South Coast Air Quality Management District Drycleaner Listing

A listing of dry cleaners in the South Coast Air Quality Management District

Date of Government Version: 03/19/2019 Date Data Arrived at EDR: 03/22/2019 Date Made Active in Reports: 04/09/2019

Number of Days to Update: 18

Source: South Coast Air Quality Management District

Telephone: 909-396-3211 Last EDR Contact: 05/23/2019

Next Scheduled EDR Contact: 09/09/2019 Data Release Frequency: Varies

DRYCLEAN AVAQMD: Antelope Valley Air Quality Management District Drycleaner Listing A listing of dry cleaners in the Antelope Valley Air Quality Management District.

Date of Government Version: 02/27/2019 Date Data Arrived at EDR: 02/28/2019 Date Made Active in Reports: 04/01/2019

Number of Days to Update: 32

Source: Antelope Valley Air Quality Management District

Telephone: 661-723-8070 Last EDR Contact: 06/03/2019

Next Scheduled EDR Contact: 09/16/2019 Data Release Frequency: Varies

DRYCLEANERS: Cleaner Facilities

A list of drycleaner related facilities that have EPA ID numbers. These are facilities with certain SIC codes: power laundries, family and commercial; garment pressing and cleaner's agents; linen supply; coin-operated laundries and cleaning; drycleaning plants, except rugs; carpet and upholster cleaning; industrial launderers; laundry and garment services.

Date of Government Version: 03/01/2019 Date Data Arrived at EDR: 04/25/2019 Date Made Active in Reports: 05/30/2019

Number of Days to Update: 35

Source: Department of Toxic Substance Control

Telephone: 916-327-4498 Last EDR Contact: 06/03/2019

Next Scheduled EDR Contact: 09/16/2019 Data Release Frequency: Annually

EMI: Emissions Inventory Data

Toxics and criteria pollutant emissions data collected by the ARB and local air pollution agencies.

Date of Government Version: 12/31/2017 Date Data Arrived at EDR: 06/20/2018 Date Made Active in Reports: 08/06/2018

Number of Days to Update: 47

Source: California Air Resources Board

Telephone: 916-322-2990 Last EDR Contact: 06/24/2019

Next Scheduled EDR Contact: 09/30/2019 Data Release Frequency: Varies

ENF: Enforcement Action Listing

A listing of Water Board Enforcement Actions. Formal is everything except Oral/Verbal Communication, Notice of Violation, Expedited Payment Letter, and Staff Enforcement Letter.

Date of Government Version: 11/01/2018 Date Data Arrived at EDR: 11/02/2018 Date Made Active in Reports: 12/13/2018

Number of Days to Update: 41

Source: State Water Resoruces Control Board

Telephone: 916-445-9379 Last EDR Contact: 07/18/2019

Next Scheduled EDR Contact: 11/04/2019 Data Release Frequency: Varies

Financial Assurance 1: Financial Assurance Information Listing

Financial Assurance information

Date of Government Version: 04/22/2019 Date Data Arrived at EDR: 04/23/2019 Date Made Active in Reports: 06/26/2019

Number of Days to Update: 64

Source: Department of Toxic Substances Control

Telephone: 916-255-3628 Last EDR Contact: 07/19/2019

Next Scheduled EDR Contact: 11/04/2019 Data Release Frequency: Varies

Financial Assurance 2: Financial Assurance Information Listing

A listing of financial assurance information for solid waste facilities. Financial assurance is intended to ensure that resources are available to pay for the cost of closure, post-closure care, and corrective measures if the owner or operator of a regulated facility is unable or unwilling to pay.

Date of Government Version: 05/15/2019 Date Data Arrived at EDR: 05/16/2019 Date Made Active in Reports: 07/18/2019

Number of Days to Update: 63

Source: California Integrated Waste Management Board

Telephone: 916-341-6066 Last EDR Contact: 05/09/2019

Next Scheduled EDR Contact: 08/26/2019 Data Release Frequency: Varies

HAZNET: Facility and Manifest Data

Facility and Manifest Data. The data is extracted from the copies of hazardous waste manifests received each year by the DTSC. The annual volume of manifests is typically 700,000 - 1,000,000 annually, representing approximately 350,000 - 500,000 shipments. Data are from the manifests submitted without correction, and therefore many contain some invalid values for data elements such as generator ID, TSD ID, waste category, and disposal method. This database begins with calendar year 1993.

Date of Government Version: 12/31/2017 Date Data Arrived at EDR: 05/29/2019 Date Made Active in Reports: 07/22/2019

Number of Days to Update: 54

Source: California Environmental Protection Agency

Telephone: 916-255-1136 Last EDR Contact: 07/12/2019

Next Scheduled EDR Contact: 10/21/2019 Data Release Frequency: Annually

ICE: ICE

Contains data pertaining to the Permitted Facilities with Inspections / Enforcements sites tracked in Envirostor.

Date of Government Version: 05/20/2019 Date Data Arrived at EDR: 05/21/2019 Date Made Active in Reports: 07/18/2019

Number of Days to Update: 58

Source: Department of Toxic Subsances Control

Telephone: 877-786-9427 Last EDR Contact: 05/21/2019

Next Scheduled EDR Contact: 09/02/2019 Data Release Frequency: Quarterly

HIST CORTESE: Hazardous Waste & Substance Site List

The sites for the list are designated by the State Water Resource Control Board [LUST], the Integrated Waste Board [SWF/LS], and the Department of Toxic Substances Control [CALSITES]. This listing is no longer updated by the state agency.

Date of Government Version: 04/01/2001 Date Data Arrived at EDR: 01/22/2009 Date Made Active in Reports: 04/08/2009

Number of Days to Update: 76

Source: Department of Toxic Substances Control

Telephone: 916-323-3400 Last EDR Contact: 01/22/2009 Next Scheduled EDR Contact: N/A

Data Release Frequency: No Update Planned

HWP: EnviroStor Permitted Facilities Listing

Detailed information on permitted hazardous waste facilities and corrective action ("cleanups") tracked in EnviroStor.

Date of Government Version: 05/20/2019 Date Data Arrived at EDR: 05/21/2019 Date Made Active in Reports: 07/18/2019

Number of Days to Update: 58

Source: Department of Toxic Substances Control

Telephone: 916-323-3400 Last EDR Contact: 05/21/2019

Next Scheduled EDR Contact: 09/02/2019 Data Release Frequency: Quarterly

HWT: Registered Hazardous Waste Transporter Database

A listing of hazardous waste transporters. In California, unless specifically exempted, it is unlawful for any person to transport hazardous wastes unless the person holds a valid registration issued by DTSC. A hazardous waste transporter registration is valid for one year and is assigned a unique registration number.

Date of Government Version: 04/08/2019 Date Data Arrived at EDR: 04/09/2019 Date Made Active in Reports: 05/30/2019

Number of Days to Update: 51

Source: Department of Toxic Substances Control

Telephone: 916-440-7145 Last EDR Contact: 07/09/2019

Next Scheduled EDR Contact: 10/21/2019 Data Release Frequency: Quarterly

MINES: Mines Site Location Listing

A listing of mine site locations from the Office of Mine Reclamation.

Date of Government Version: 12/10/2018 Date Data Arrived at EDR: 12/12/2018 Date Made Active in Reports: 01/15/2019

Number of Days to Update: 34

Source: Department of Conservation Telephone: 916-322-1080

Last EDR Contact: 06/11/2019

Next Scheduled EDR Contact: 09/23/2019 Data Release Frequency: Quarterly

MWMP: Medical Waste Management Program Listing

The Medical Waste Management Program (MWMP) ensures the proper handling and disposal of medical waste by permitting and inspecting medical waste Offsite Treatment Facilities (PDF) and Transfer Stations (PDF) throughout the

state. MWMP also oversees all Medical Waste Transporters.

Date of Government Version: 02/20/2019 Date Data Arrived at EDR: 03/05/2019 Date Made Active in Reports: 04/02/2019

Number of Days to Update: 28

Source: Department of Public Health

Telephone: 916-558-1784 Last EDR Contact: 06/04/2019

Next Scheduled EDR Contact: 09/16/2019 Data Release Frequency: Varies

NPDES: NPDES Permits Listing

A listing of NPDES permits, including stormwater.

Date of Government Version: 05/13/2019 Date Data Arrived at EDR: 05/14/2019 Date Made Active in Reports: 07/17/2019

Number of Days to Update: 64

Source: State Water Resources Control Board

Telephone: 916-445-9379 Last EDR Contact: 05/14/2019

Next Scheduled EDR Contact: 08/26/2019 Data Release Frequency: Quarterly

PEST LIC: Pesticide Regulation Licenses Listing

A listing of licenses and certificates issued by the Department of Pesticide Regulation. The DPR issues licenses and/or certificates to: Persons and businesses that apply or sell pesticides; Pest control dealers and brokers; Persons who advise on agricultural pesticide applications.

Date of Government Version: 03/04/2019 Date Data Arrived at EDR: 03/05/2019 Date Made Active in Reports: 04/05/2019

Number of Days to Update: 31

Source: Department of Pesticide Regulation

Telephone: 916-445-4038 Last EDR Contact: 06/04/2019

Next Scheduled EDR Contact: 09/16/2019 Data Release Frequency: Quarterly

PROC: Certified Processors Database A listing of certified processors.

> Date of Government Version: 03/11/2019 Date Data Arrived at EDR: 03/13/2019 Date Made Active in Reports: 04/29/2019

Number of Days to Update: 47

Source: Department of Conservation

Telephone: 916-323-3836 Last EDR Contact: 06/12/2019

Next Scheduled EDR Contact: 09/23/2019 Data Release Frequency: Quarterly

NOTIFY 65: Proposition 65 Records

Listings of all Proposition 65 incidents reported to counties by the State Water Resources Control Board and the Regional Water Quality Control Board. This database is no longer updated by the reporting agency.

Date of Government Version: 03/18/2019 Date Data Arrived at EDR: 03/19/2019 Date Made Active in Reports: 04/29/2019

Number of Days to Update: 41

Source: State Water Resources Control Board

Telephone: 916-445-3846 Last EDR Contact: 06/17/2019

Next Scheduled EDR Contact: 09/30/2019 Data Release Frequency: No Update Planned

UIC: UIC Listing

A listing of wells identified as underground injection wells, in the California Oil and Gas Wells database.

Date of Government Version: 04/27/2018 Date Data Arrived at EDR: 06/13/2018 Date Made Active in Reports: 07/17/2018

Number of Days to Update: 34

Source: Deaprtment of Conservation

Telephone: 916-445-2408 Last EDR Contact: 06/11/2019

Next Scheduled EDR Contact: 09/23/2019 Data Release Frequency: Varies

UIC GEO: Underground Injection Control Sites (GEOTRACKER)

Underground control injection sites

Date of Government Version: 06/10/2019 Date Data Arrived at EDR: 06/11/2019 Date Made Active in Reports: 07/24/2019

Number of Days to Update: 43

Source: State Water Resource Control Board

Telephone: 866-480-1028 Last EDR Contact: 06/11/2019

Next Scheduled EDR Contact: 09/23/2019

Data Release Frequency: Varies

WASTEWATER PITS: Oil Wastewater Pits Listing

Water officials discovered that oil producers have been dumping chemical-laden wastewater into hundreds of unlined pits that are operating without proper permits. Inspections completed by the Central Valley Regional Water Quality Control Board revealed the existence of previously unidentified waste sites. The water boards review found that more than one-third of the region's active disposal pits are operating without permission.

Date of Government Version: 05/08/2018 Date Data Arrived at EDR: 07/11/2018 Date Made Active in Reports: 09/13/2018

Number of Days to Update: 64

Source: RWQCB, Central Valley Region

Telephone: 559-445-5577 Last EDR Contact: 07/12/2019

Next Scheduled EDR Contact: 10/21/2019

Data Release Frequency: Varies

WDS: Waste Discharge System

Sites which have been issued waste discharge requirements.

Date of Government Version: 06/19/2007 Date Data Arrived at EDR: 06/20/2007 Date Made Active in Reports: 06/29/2007

Number of Days to Update: 9

Source: State Water Resources Control Board

Telephone: 916-341-5227 Last EDR Contact: 05/16/2019

Next Scheduled EDR Contact: 09/02/2019 Data Release Frequency: No Update Planned

WIP: Well Investigation Program Case List

Well Investigation Program case in the San Gabriel and San Fernando Valley area.

Date of Government Version: 07/03/2009 Date Data Arrived at EDR: 07/21/2009 Date Made Active in Reports: 08/03/2009

Number of Days to Update: 13

Source: Los Angeles Water Quality Control Board

Telephone: 213-576-6726 Last EDR Contact: 06/19/2019

Next Scheduled EDR Contact: 10/07/2019 Data Release Frequency: No Update Planned

MILITARY PRIV SITES: Military Privatized Sites (GEOTRACKER)

Military privatized sites

Date of Government Version: 06/10/2019 Date Data Arrived at EDR: 06/11/2019 Date Made Active in Reports: 07/24/2019

Number of Days to Update: 43

Source: State Water Resources Control Board

Telephone: 866-480-1028 Last EDR Contact: 06/11/2019

Next Scheduled EDR Contact: 09/23/2019

Data Release Frequency: Varies

PROJECT: Project Sites (GEOTRACKER)

Projects sites

Date of Government Version: 06/10/2019 Date Data Arrived at EDR: 06/11/2019 Date Made Active in Reports: 07/24/2019

Number of Days to Update: 43

Source: State Water Resources Control Board

Telephone: 866-480-1028 Last EDR Contact: 06/11/2019

Next Scheduled EDR Contact: 09/23/2019 Data Release Frequency: Varies

WDR: Waste Discharge Requirements Listing

In general, the Waste Discharge Requirements (WDRs) Program (sometimes also referred to as the "Non Chapter 15 (Non 15) Program") regulates point discharges that are exempt pursuant to Subsection 20090 of Title 27 and not subject to the Federal Water Pollution Control Act. Exemptions from Title 27 may be granted for nine categories of discharges (e.g., sewage, wastewater, etc.) that meet, and continue to meet, the preconditions listed for each specific exemption. The scope of the WDRs Program also includes the discharge of wastes classified as inert, pursuant to section 20230 of Title 27.

Date of Government Version: 03/11/2019
Date Data Arrived at EDR: 03/13/2019
Date Made Active in Reports: 04/29/2019

Number of Days to Update: 47

Source: State Water Resources Control Board

Telephone: 916-341-5810 Last EDR Contact: 06/12/2019

Next Scheduled EDR Contact: 09/23/2019 Data Release Frequency: Quarterly

CIWQS: California Integrated Water Quality System

The California Integrated Water Quality System (CIWQS) is a computer system used by the State and Regional Water Quality Control Boards to track information about places of environmental interest, manage permits and other orders, track inspections, and manage violations and enforcement activities.

Date of Government Version: 03/05/2019 Date Data Arrived at EDR: 03/05/2019 Date Made Active in Reports: 04/02/2019

Number of Days to Update: 28

Source: State Water Resources Control Board

Telephone: 866-794-4977 Last EDR Contact: 06/04/2019

Next Scheduled EDR Contact: 09/16/2019

Data Release Frequency: Varies

CERS: CalEPA Regulated Site Portal Data

The CalEPA Regulated Site Portal database combines data about environmentally regulated sites and facilities in California into a single database. It combines data from a variety of state and federal databases, and provides an overview of regulated activities across the spectrum of environmental programs for any given location in California. These activities include hazardous materials and waste, state and federal cleanups, impacted ground and surface waters, and toxic materials

Date of Government Version: 04/09/2019 Date Data Arrived at EDR: 04/11/2019 Date Made Active in Reports: 05/08/2019

Number of Days to Update: 27

Source: California Environmental Protection Agency

Telephone: 916-323-2514 Last EDR Contact: 07/23/2019

Next Scheduled EDR Contact: 11/04/2019
Data Release Frequency: Varies

NON-CASE INFO: Non-Case Information Sites (GEOTRACKER)

Non-Case Information sites

Date of Government Version: 06/10/2019 Date Data Arrived at EDR: 06/11/2019 Date Made Active in Reports: 07/24/2019

Number of Days to Update: 43

Source: State Water Resources Control Board

Telephone: 866-480-1028 Last EDR Contact: 06/11/2019

Next Scheduled EDR Contact: 09/23/2019 Data Release Frequency: Varies

OTHER OIL GAS: Other Oil & Gas Projects Sites (GEOTRACKER)

Other Oil & Gas Projects sites

Date of Government Version: 06/10/2019 Date Data Arrived at EDR: 06/11/2019 Date Made Active in Reports: 07/24/2019

Number of Days to Update: 43

Source: State Water Resources Control Board

Telephone: 866-480-1028 Last EDR Contact: 06/11/2019

Next Scheduled EDR Contact: 09/23/2019 Data Release Frequency: Varies

PROD WATER PONDS: Produced Water Ponds Sites (GEOTRACKER)

Produced water ponds sites

Date of Government Version: 06/10/2019 Date Data Arrived at EDR: 06/11/2019 Date Made Active in Reports: 07/24/2019

Number of Days to Update: 43

Source: State Water Resources Control Board

Telephone: 866-480-1028 Last EDR Contact: 06/11/2019

Next Scheduled EDR Contact: 09/23/2019

Data Release Frequency: Varies

SAMPLING POINT: Sampling Point? Public Sites (GEOTRACKER)

Sampling point - public sites

Date of Government Version: 06/10/2019 Date Data Arrived at EDR: 06/11/2019 Date Made Active in Reports: 07/24/2019

Number of Days to Update: 43

Source: State Water Resources Control Board

Telephone: 866-480-1028 Last EDR Contact: 06/11/2019

Next Scheduled EDR Contact: 09/23/2019

Data Release Frequency: Varies

WELL STIM PROJ: Well Stimulation Project (GEOTRACKER)

Includes areas of groundwater monitoring plans, a depiction of the monitoring network, and the facilities, boundaries, and subsurface characteristics of the oilfield and the features (oil and gas wells, produced water ponds, UIC

wells, water supply wells, etc?) being monitored

Date of Government Version: 06/10/2019 Date Data Arrived at EDR: 06/11/2019 Date Made Active in Reports: 07/24/2019

Number of Days to Update: 43

Source: State Water Resources Control Board

Telephone: 866-480-1028 Last EDR Contact: 06/11/2019

Next Scheduled EDR Contact: 09/23/2019

Data Release Frequency: Varies

EDR HIGH RISK HISTORICAL RECORDS

EDR Exclusive Records

EDR MGP: EDR Proprietary Manufactured Gas Plants

The EDR Proprietary Manufactured Gas Plant Database includes records of coal gas plants (manufactured gas plants) compiled by EDR's researchers. Manufactured gas sites were used in the United States from the 1800's to 1950's to produce a gas that could be distributed and used as fuel. These plants used whale oil, rosin, coal, or a mixture of coal, oil, and water that also produced a significant amount of waste. Many of the byproducts of the gas production, such as coal tar (oily waste containing volatile and non-volatile chemicals), sludges, oils and other compounds are potentially hazardous to human health and the environment. The byproduct from this process was frequently disposed of directly at the plant site and can remain or spread slowly, serving as a continuous source of soil and groundwater contamination.

Date of Government Version: N/A Date Data Arrived at EDR: N/A Date Made Active in Reports: N/A

Number of Days to Update: N/A

Source: EDR, Inc. Telephone: N/A Last EDR Contact: N/A

Next Scheduled EDR Contact: N/A

Data Release Frequency: No Update Planned

EDR Hist Auto: EDR Exclusive Historical Auto Stations

EDR has searched selected national collections of business directories and has collected listings of potential gas station/filling station/service station sites that were available to EDR researchers. EDR's review was limited to those categories of sources that might, in EDR's opinion, include gas station/filling station/service station establishments. The categories reviewed included, but were not limited to gas, gas station, gasoline station, filling station, auto, automobile repair, auto service station, service station, etc. This database falls within a category of information EDR classifies as "High Risk Historical Records", or HRHR. EDR's HRHR effort presents unique and sometimes proprietary data about past sites and operations that typically create environmental concerns, but may not show up in current government records searches.

Date of Government Version: N/A Date Data Arrived at EDR: N/A Date Made Active in Reports: N/A Number of Days to Update: N/A

Source: EDR, Inc. Telephone: N/A Last EDR Contact: N/A

Next Scheduled EDR Contact: N/A Data Release Frequency: Varies

EDR Hist Cleaner: EDR Exclusive Historical Cleaners

EDR has searched selected national collections of business directories and has collected listings of potential dry cleaner sites that were available to EDR researchers. EDR's review was limited to those categories of sources that might, in EDR's opinion, include dry cleaning establishments. The categories reviewed included, but were not limited to dry cleaners, cleaners, laundry, laundromat, cleaning/laundry, wash & dry etc. This database falls within a category of information EDR classifies as "High Risk Historical Records", or HRHR. EDR's HRHR effort presents unique and sometimes proprietary data about past sites and operations that typically create environmental concerns, but may not show up in current government records searches.

Date of Government Version: N/A Source: EDR, Inc. Date Data Arrived at EDR: N/A Telephone: N/A Date Made Active in Reports: N/A Last EDR Contact: N/A

Next Scheduled EDR Contact: N/A Number of Days to Update: N/A Data Release Frequency: Varies

EDR RECOVERED GOVERNMENT ARCHIVES

Exclusive Recovered Govt. Archives

RGA LF: Recovered Government Archive Solid Waste Facilities List

The EDR Recovered Government Archive Landfill database provides a list of landfills derived from historical databases and includes many records that no longer appear in current government lists. Compiled from Records formerly available from the Department of Resources Recycling and Recovery in California.

Date of Government Version: N/A Date Data Arrived at EDR: 07/01/2013 Date Made Active in Reports: 01/13/2014

Number of Days to Update: 196

Source: Department of Resources Recycling and Recovery

Telephone: N/A

Last EDR Contact: 06/01/2012 Next Scheduled EDR Contact: N/A Data Release Frequency: Varies

RGA LUST: Recovered Government Archive Leaking Underground Storage Tank

The EDR Recovered Government Archive Leaking Underground Storage Tank database provides a list of LUST incidents derived from historical databases and includes many records that no longer appear in current government lists. Compiled from Records formerly available from the State Water Resources Control Board in California.

Date of Government Version: N/A Date Data Arrived at EDR: 07/01/2013 Date Made Active in Reports: 12/30/2013

Number of Days to Update: 182

Source: State Water Resources Control Board

Telephone: N/A

Last EDR Contact: 06/01/2012 Next Scheduled EDR Contact: N/A Data Release Frequency: Varies

COUNTY RECORDS

ALAMEDA COUNTY:

CS ALAMEDA: Contaminated Sites

A listing of contaminated sites overseen by the Toxic Release Program (oil and groundwater contamination from chemical releases and spills) and the Leaking Underground Storage Tank Program (soil and ground water contamination from leaking petroleum USTs).

Date of Government Version: 01/09/2019 Date Data Arrived at EDR: 01/11/2019 Date Made Active in Reports: 03/05/2019

Number of Days to Update: 53

Source: Alameda County Environmental Health Services

Telephone: 510-567-6700 Last EDR Contact: 07/08/2019

Next Scheduled EDR Contact: 10/21/2019 Data Release Frequency: Semi-Annually

UST ALAMEDA: Underground Tanks

Underground storage tank sites located in Alameda county.

Date of Government Version: 04/10/2019 Date Data Arrived at EDR: 04/11/2019 Date Made Active in Reports: 06/20/2019

Number of Days to Update: 70

Source: Alameda County Environmental Health Services

Telephone: 510-567-6700 Last EDR Contact: 07/19/2019

Next Scheduled EDR Contact: 04/24/2047 Data Release Frequency: Semi-Annually

AMADOR COUNTY:

CUPA AMADOR: CUPA Facility List

Cupa Facility List

Date of Government Version: 06/27/2019 Date Data Arrived at EDR: 06/28/2019 Date Made Active in Reports: 07/24/2019

Number of Days to Update: 26

Source: Amador County Environmental Health

Telephone: 209-223-6439 Last EDR Contact: 06/17/2019

Next Scheduled EDR Contact: 09/16/2019

Data Release Frequency: Varies

BUTTE COUNTY:

CUPA BUTTE: CUPA Facility Listing

Cupa facility list.

Date of Government Version: 04/21/2017 Date Data Arrived at EDR: 04/25/2017 Date Made Active in Reports: 08/09/2017

Number of Days to Update: 106

Source: Public Health Department Telephone: 530-538-7149 Last EDR Contact: 07/08/2019

Next Scheduled EDR Contact: 10/21/2019
Data Release Frequency: No Update Planned

CALVERAS COUNTY:

CUPA CALVERAS: CUPA Facility Listing

Cupa Facility Listing

Date of Government Version: 05/01/2019 Date Data Arrived at EDR: 05/02/2019 Date Made Active in Reports: 05/29/2019

Number of Days to Update: 27

Source: Calveras County Environmental Health

Telephone: 209-754-6399 Last EDR Contact: 06/24/2019

Next Scheduled EDR Contact: 10/07/2019 Data Release Frequency: Quarterly

COLUSA COUNTY:

CUPA COLUSA: CUPA Facility List

Cupa facility list.

Date of Government Version: 05/17/2019 Date Data Arrived at EDR: 05/21/2019 Date Made Active in Reports: 07/18/2019

Number of Days to Update: 58

Source: Health & Human Services Telephone: 530-458-0396 Last EDR Contact: 05/16/2019

Next Scheduled EDR Contact: 08/19/2019 Data Release Frequency: Semi-Annually

CONTRA COSTA COUNTY:

SL CONTRA COSTA: Site List

List includes sites from the underground tank, hazardous waste generator and business plan/2185 programs.

Date of Government Version: 05/22/2019 Date Data Arrived at EDR: 05/23/2019 Date Made Active in Reports: 07/18/2019

Number of Days to Update: 56

Source: Contra Costa Health Services Department

Telephone: 925-646-2286 Last EDR Contact: 04/29/2019

Next Scheduled EDR Contact: 08/12/2019 Data Release Frequency: Semi-Annually

DEL NORTE COUNTY:

CUPA DEL NORTE: CUPA Facility List

Cupa Facility list

Date of Government Version: 02/20/2019 Date Data Arrived at EDR: 05/01/2019 Date Made Active in Reports: 05/30/2019

Number of Days to Update: 29

Source: Del Norte County Environmental Health Division

Source: El Dorado County Environmental Management Department

Telephone: 707-465-0426 Last EDR Contact: 04/25/2019

Next Scheduled EDR Contact: 08/12/2019 Data Release Frequency: Varies

EL DORADO COUNTY:

CUPA EL DORADO: CUPA Facility List

CUPA facility list.

Date of Government Version: 06/05/2019 Date Data Arrived at EDR: 06/06/2019 Date Made Active in Reports: 07/23/2019

Number of Days to Update: 47

Telephone: 530-621-6623

Last EDR Contact: 04/29/2019

Next Scheduled EDR Contact: 08/12/2019

Data Release Frequency: Varies

FRESNO COUNTY:

CUPA FRESNO: CUPA Resources List

Certified Unified Program Agency. CUPA's are responsible for implementing a unified hazardous materials and hazardous waste management regulatory program. The agency provides oversight of businesses that deal with hazardous materials, operate underground storage tanks or aboveground storage tanks.

Date of Government Version: 04/10/2019 Date Data Arrived at EDR: 04/11/2019 Date Made Active in Reports: 04/30/2019

Number of Days to Update: 19

Source: Dept. of Community Health Telephone: 559-445-3271

Last EDR Contact: 06/26/2019

Next Scheduled EDR Contact: 10/14/2019 Data Release Frequency: Semi-Annually

GLENN COUNTY:

CUPA GLENN: CUPA Facility List

Cupa facility list

Date of Government Version: 01/22/2018 Date Data Arrived at EDR: 01/24/2018 Date Made Active in Reports: 03/14/2018

Number of Days to Update: 49

Source: Glenn County Air Pollution Control District

Telephone: 830-934-6500 Last EDR Contact: 07/19/2019

Next Scheduled EDR Contact: 11/04/2019
Data Release Frequency: No Update Planned

HUMBOLDT COUNTY:

CUPA HUMBOLDT: CUPA Facility List

CUPA facility list.

Date of Government Version: 12/11/2018 Date Data Arrived at EDR: 12/13/2018 Date Made Active in Reports: 01/15/2019

Number of Days to Update: 33

Source: Humboldt County Environmental Health

Telephone: N/A

Last EDR Contact: 05/20/2019

Next Scheduled EDR Contact: 09/02/2019 Data Release Frequency: Semi-Annually

IMPERIAL COUNTY:

CUPA IMPERIAL: CUPA Facility List

Cupa facility list.

Date of Government Version: 04/24/2019 Date Data Arrived at EDR: 04/25/2019 Date Made Active in Reports: 06/27/2019

Number of Days to Update: 63

Source: San Diego Border Field Office

Telephone: 760-339-2777 Last EDR Contact: 07/19/2019

Next Scheduled EDR Contact: 11/04/2019

Data Release Frequency: Varies

INYO COUNTY:

CUPA INYO: CUPA Facility List

Cupa facility list.

Date of Government Version: 04/02/2018 Date Data Arrived at EDR: 04/03/2018 Date Made Active in Reports: 06/14/2018

Number of Days to Update: 72

Source: Inyo County Environmental Health Services

Telephone: 760-878-0238 Last EDR Contact: 05/16/2019

Next Scheduled EDR Contact: 09/02/2019

Data Release Frequency: Varies

KERN COUNTY:

UST KERN: Underground Storage Tank Sites & Tank Listing

Kern County Sites and Tanks Listing.

Date of Government Version: 05/06/2019 Date Data Arrived at EDR: 05/07/2019 Date Made Active in Reports: 07/16/2019

Number of Days to Update: 70

Source: Kern County Environment Health Services Department

Telephone: 661-862-8700 Last EDR Contact: 05/02/2019

Next Scheduled EDR Contact: 08/19/2019 Data Release Frequency: Quarterly

KINGS COUNTY:

CUPA KINGS: CUPA Facility List

A listing of sites included in the county's Certified Unified Program Agency database. California's Secretary for Environmental Protection established the unified hazardous materials and hazardous waste regulatory program as required by chapter 6.11 of the California Health and Safety Code. The Unified Program consolidates the administration, permits, inspections, and enforcement activities.

Date of Government Version: 05/16/2019 Date Data Arrived at EDR: 05/17/2019 Date Made Active in Reports: 05/30/2019

Number of Days to Update: 13

Source: Kings County Department of Public Health

Telephone: 559-584-1411 Last EDR Contact: 05/16/2019

Next Scheduled EDR Contact: 09/02/2019 Data Release Frequency: Varies

LAKE COUNTY:

CUPA LAKE: CUPA Facility List

Cupa facility list

Date of Government Version: 05/30/2019 Date Data Arrived at EDR: 05/31/2019 Date Made Active in Reports: 07/23/2019

Number of Days to Update: 53

Source: Lake County Environmental Health

Telephone: 707-263-1164 Last EDR Contact: 07/15/2019

Next Scheduled EDR Contact: 10/28/2019 Data Release Frequency: Varies

LASSEN COUNTY:

CUPA LASSEN: CUPA Facility List

Cupa facility list

Date of Government Version: 01/17/2019 Date Data Arrived at EDR: 01/18/2019 Date Made Active in Reports: 03/05/2019

Number of Days to Update: 46

Source: Lassen County Environmental Health

Telephone: 530-251-8528 Last EDR Contact: 07/19/2019

Next Scheduled EDR Contact: 11/04/2019 Data Release Frequency: Varies

LOS ANGELES COUNTY:

AOCONCERN: Key Areas of Concerns in Los Angeles County

San Gabriel Valley areas where VOC contamination is at or above the MCL as designated by region 9 EPA office. Date of Government Version: 3/30/2009 Exide Site area is a cleanup plan of lead-impacted soil surrounding the former

Exide Facility as designated by the DTSC. Date of Government Version: 7/17/2017

Date of Government Version: 03/30/2009 Date Data Arrived at EDR: 03/31/2009 Date Made Active in Reports: 10/23/2009

Number of Days to Update: 206

Source: N/A Telephone: N/A

Last EDR Contact: 06/17/2019

Next Scheduled EDR Contact: 09/30/2019 Data Release Frequency: No Update Planned

HMS LOS ANGELES: HMS: Street Number List

Industrial Waste and Underground Storage Tank Sites.

Date of Government Version: 05/13/2019 Date Data Arrived at EDR: 05/16/2019 Date Made Active in Reports: 07/18/2019

Number of Days to Update: 63

Source: Department of Public Works

Telephone: 626-458-3517 Last EDR Contact: 07/08/2019

Next Scheduled EDR Contact: 10/21/2019 Data Release Frequency: Semi-Annually

LF LOS ANGELES: List of Solid Waste Facilities Solid Waste Facilities in Los Angeles County.

> Date of Government Version: 04/15/2019 Date Data Arrived at EDR: 04/16/2019 Date Made Active in Reports: 06/21/2019

Number of Days to Update: 66

Source: La County Department of Public Works

Telephone: 818-458-5185 Last EDR Contact: 07/17/2019

Next Scheduled EDR Contact: 10/28/2019

Data Release Frequency: Varies

LF LOS ANGELES CITY: City of Los Angeles Landfills

Landfills owned and maintained by the City of Los Angeles.

Date of Government Version: 01/01/2019 Date Data Arrived at EDR: 01/15/2019 Date Made Active in Reports: 03/07/2019

Number of Days to Update: 51

Source: Engineering & Construction Division

Telephone: 213-473-7869 Last EDR Contact: 07/12/2019

Next Scheduled EDR Contact: 10/28/2019 Data Release Frequency: Varies

LOS ANGELES AST: Active & Inactive AST Inventory

A listing of active & inactive above ground petroleum storage tank site locations, located in the City of Los Angeles.

Date of Government Version: 01/01/2019 Date Data Arrived at EDR: 04/05/2019 Date Made Active in Reports: 05/29/2019

Number of Days to Update: 54

Source: Los Angeles Fire Department Telephone: 213-978-3800

Last EDR Contact: 06/25/2019

Next Scheduled EDR Contact: 10/07/2019

Data Release Frequency: Varies

LOS ANGELES CO LF METHANE: Methane Producing Landfills

This data was created on April 30, 2012 to represent known disposal sites in Los Angeles County that may produce and emanate methane gas. The shapefile contains disposal sites within Los Angeles County that once accepted degradable refuse material. Information used to create this data was extracted from a landfill survey performed by County Engineers (Major Waste System Map, 1973) as well as historical records from CalRecycle, Regional Water Quality Control Board, and Los Angeles County Department of Public Health

Date of Government Version: 04/30/2012 Date Data Arrived at EDR: 04/17/2019 Date Made Active in Reports: 05/29/2019

Number of Days to Update: 42

Source: Los Angeles County Department of Public Works

Telephone: 626-458-6973 Last EDR Contact: 07/19/2019

Next Scheduled EDR Contact: 10/28/2019
Data Release Frequency: No Update Planned

LOS ANGELES HM: Active & Inactive Hazardous Materials Inventory

A listing of active & inactive hazardous materials facility locations, located in the City of Los Angeles.

Date of Government Version: 01/01/2019 Date Data Arrived at EDR: 04/05/2019 Date Made Active in Reports: 05/29/2019

Number of Days to Update: 54

Source: Los Angeles Fire Department

Telephone: 213-978-3800 Last EDR Contact: 06/25/2019

Next Scheduled EDR Contact: 10/07/2019 Data Release Frequency: Varies

LOS ANGELES UST: Active & Inactive UST Inventory

A listing of active & inactive underground storage tank site locations and underground storage tank historical sites, located in the City of Los Angeles.

Date of Government Version: 01/01/2019 Date Data Arrived at EDR: 04/05/2019 Date Made Active in Reports: 05/29/2019

Number of Days to Update: 54

Source: Los Angeles Fire Department

Telephone: 213-978-3800 Last EDR Contact: 06/25/2019

Next Scheduled EDR Contact: 10/07/2019 Data Release Frequency: Varies

SITE MIT LOS ANGELES: Site Mitigation List

Industrial sites that have had some sort of spill or complaint.

Date of Government Version: 04/08/2019 Date Data Arrived at EDR: 04/16/2019 Date Made Active in Reports: 06/21/2019

Number of Days to Update: 66

Source: Community Health Services Telephone: 323-890-7806 Last EDR Contact: 07/17/2019

Next Scheduled EDR Contact: 10/28/2019
Data Release Frequency: Annually

UST EL SEGUNDO: City of El Segundo Underground Storage Tank Underground storage tank sites located in El Segundo city.

Date of Government Version: 01/21/2017 Date Data Arrived at EDR: 04/19/2017 Date Made Active in Reports: 05/10/2017

Number of Days to Update: 21

Source: City of El Segundo Fire Department

Telephone: 310-524-2236 Last EDR Contact: 07/12/2019

Next Scheduled EDR Contact: 10/28/2019 Data Release Frequency: No Update Planned

UST LONG BEACH: City of Long Beach Underground Storage Tank Underground storage tank sites located in the city of Long Beach.

Date of Government Version: 04/22/2019 Date Data Arrived at EDR: 04/23/2019 Date Made Active in Reports: 06/27/2019

Number of Days to Update: 65

Source: City of Long Beach Fire Department Telephone: 562-570-2563

Last EDR Contact: 07/19/2019

Next Scheduled EDR Contact: 11/04/2019

Data Release Frequency: Varies

UST TORRANCE: City of Torrance Underground Storage Tank
Underground storage tank sites located in the city of Torrance.

Date of Government Version: 04/04/2019 Date Data Arrived at EDR: 04/23/2019 Date Made Active in Reports: 06/27/2019

Number of Days to Update: 65

Source: City of Torrance Fire Department

Telephone: 310-618-2973 Last EDR Contact: 07/19/2019

Next Scheduled EDR Contact: 11/04/2019 Data Release Frequency: Semi-Annually

MADERA COUNTY:

CUPA MADERA: CUPA Facility List

A listing of sites included in the county's Certified Unified Program Agency database. California's Secretary for Environmental Protection established the unified hazardous materials and hazardous waste regulatory program as required by chapter 6.11 of the California Health and Safety Code. The Unified Program consolidates the administration, permits, inspections, and enforcement activities.

Date of Government Version: 02/20/2019 Date Data Arrived at EDR: 02/22/2019 Date Made Active in Reports: 03/07/2019

Number of Days to Update: 13

Source: Madera County Environmental Health

Telephone: 559-675-7823 Last EDR Contact: 05/16/2019

Next Scheduled EDR Contact: 09/02/2019 Data Release Frequency: Varies

MARIN COUNTY:

UST MARIN: Underground Storage Tank Sites Currently permitted USTs in Marin County.

> Date of Government Version: 09/26/2018 Date Data Arrived at EDR: 10/04/2018 Date Made Active in Reports: 11/02/2018

Number of Days to Update: 29

Source: Public Works Department Waste Management

Telephone: 415-473-6647 Last EDR Contact: 06/26/2019

Next Scheduled EDR Contact: 10/14/2019 Data Release Frequency: Semi-Annually

MERCED COUNTY:

CUPA MERCED: CUPA Facility List CUPA facility list.

Date of Government Version: 05/29/2019 Date Data Arrived at EDR: 05/30/2019 Date Made Active in Reports: 07/22/2019

Number of Days to Update: 53

Source: Merced County Environmental Health

Telephone: 209-381-1094 Last EDR Contact: 05/16/2019

Next Scheduled EDR Contact: 09/02/2019 Data Release Frequency: Varies

MONO COUNTY:

CUPA MONO: CUPA Facility List CUPA Facility List

> Date of Government Version: 05/23/2019 Date Data Arrived at EDR: 05/30/2019 Date Made Active in Reports: 07/22/2019

Number of Days to Update: 53

Source: Mono County Health Department

Telephone: 760-932-5580 Last EDR Contact: 05/23/2019

Next Scheduled EDR Contact: 09/09/2019 Data Release Frequency: Varies

MONTEREY COUNTY:

CUPA MONTEREY: CUPA Facility Listing

CUPA Program listing from the Environmental Health Division.

Date of Government Version: 02/05/2019 Date Data Arrived at EDR: 02/07/2019 Date Made Active in Reports: 03/05/2019

Number of Days to Update: 26

Source: Monterey County Health Department

Telephone: 831-796-1297 Last EDR Contact: 06/28/2019

Next Scheduled EDR Contact: 10/14/2019 Data Release Frequency: Varies

NAPA COUNTY:

LUST NAPA: Sites With Reported Contamination

A listing of leaking underground storage tank sites located in Napa county.

Date of Government Version: 01/09/2017 Date Data Arrived at EDR: 01/11/2017 Date Made Active in Reports: 03/02/2017

Number of Days to Update: 50

Source: Napa County Department of Environmental Management

Telephone: 707-253-4269 Last EDR Contact: 05/24/2019

Next Scheduled EDR Contact: 09/09/2019 Data Release Frequency: No Update Planned

UST NAPA: Closed and Operating Underground Storage Tank Sites Underground storage tank sites located in Napa county.

Date of Government Version: 02/21/2019 Date Data Arrived at EDR: 02/22/2019 Date Made Active in Reports: 03/08/2019

Number of Days to Update: 14

Source: Napa County Department of Environmental Management

Telephone: 707-253-4269 Last EDR Contact: 05/24/2019

Next Scheduled EDR Contact: 09/09/2019
Data Release Frequency: No Update Planned

NEVADA COUNTY:

CUPA NEVADA: CUPA Facility List

CUPA facility list.

Date of Government Version: 05/20/2019 Date Data Arrived at EDR: 05/21/2019 Date Made Active in Reports: 05/30/2019

Number of Days to Update: 9

Source: Community Development Agency

Telephone: 530-265-1467 Last EDR Contact: 05/13/2019

Next Scheduled EDR Contact: 08/12/2019 Data Release Frequency: Varies

ORANGE COUNTY:

IND_SITE ORANGE: List of Industrial Site Cleanups

Petroleum and non-petroleum spills.

Date of Government Version: 05/01/2019 Date Data Arrived at EDR: 05/09/2019 Date Made Active in Reports: 05/30/2019

Number of Days to Update: 21

Source: Health Care Agency Telephone: 714-834-3446 Last EDR Contact: 05/06/2019

Next Scheduled EDR Contact: 08/19/2019 Data Release Frequency: Annually

LUST ORANGE: List of Underground Storage Tank Cleanups Orange County Underground Storage Tank Cleanups (LUST).

Date of Government Version: 05/01/2019 Date Data Arrived at EDR: 05/09/2019 Date Made Active in Reports: 05/30/2019

Number of Days to Update: 21

Source: Health Care Agency Telephone: 714-834-3446 Last EDR Contact: 05/06/2019

Next Scheduled EDR Contact: 08/19/2019 Data Release Frequency: Quarterly

UST ORANGE: List of Underground Storage Tank Facilities
Orange County Underground Storage Tank Facilities (UST).

Date of Government Version: 04/02/2019 Date Data Arrived at EDR: 05/07/2019 Date Made Active in Reports: 07/16/2019

Number of Days to Update: 70

Source: Health Care Agency Telephone: 714-834-3446 Last EDR Contact: 05/07/2019

Next Scheduled EDR Contact: 08/19/2019 Data Release Frequency: Quarterly

PLACER COUNTY:

MS PLACER: Master List of Facilities

List includes aboveground tanks, underground tanks and cleanup sites.

Date of Government Version: 02/28/2019 Date Data Arrived at EDR: 03/01/2019 Date Made Active in Reports: 04/12/2019

Number of Days to Update: 42

Source: Placer County Health and Human Services Telephone: 530-745-2363

Telephone: 530-745-2363 Last EDR Contact: 06/03/2019

Next Scheduled EDR Contact: 06/17/2019 Data Release Frequency: Semi-Annually

PLUMAS COUNTY:

CUPA PLUMAS: CUPA Facility List

Plumas County CUPA Program facilities.

Date of Government Version: 03/31/2019 Date Data Arrived at EDR: 04/23/2019 Date Made Active in Reports: 06/26/2019

Number of Days to Update: 64

Source: Plumas County Environmental Health

Telephone: 530-283-6355 Last EDR Contact: 07/19/2019

Next Scheduled EDR Contact: 11/04/2019

Data Release Frequency: Varies

RIVERSIDE COUNTY:

LUST RIVERSIDE: Listing of Underground Tank Cleanup Sites

Riverside County Underground Storage Tank Cleanup Sites (LUST).

Date of Government Version: 04/11/2019 Date Data Arrived at EDR: 04/12/2019 Date Made Active in Reports: 04/30/2019

Number of Days to Update: 18

Source: Department of Environmental Health

Telephone: 951-358-5055 Last EDR Contact: 06/17/2019

Next Scheduled EDR Contact: 09/30/2019 Data Release Frequency: Quarterly

UST RIVERSIDE: Underground Storage Tank Tank List

Underground storage tank sites located in Riverside county.

Date of Government Version: 04/11/2019 Date Data Arrived at EDR: 04/12/2019 Date Made Active in Reports: 06/20/2019

Number of Days to Update: 69

Source: Department of Environmental Health

Telephone: 951-358-5055 Last EDR Contact: 06/17/2019

Next Scheduled EDR Contact: 09/30/2019 Data Release Frequency: Quarterly

SACRAMENTO COUNTY:

CS SACRAMENTO: Toxic Site Clean-Up List

List of sites where unauthorized releases of potentially hazardous materials have occurred.

Date of Government Version: 02/05/2019 Date Data Arrived at EDR: 04/02/2019 Date Made Active in Reports: 06/18/2019

Number of Days to Update: 77

Source: Sacramento County Environmental Management

Telephone: 916-875-8406 Last EDR Contact: 06/28/2019

Next Scheduled EDR Contact: 10/14/2019 Data Release Frequency: Quarterly

ML SACRAMENTO: Master Hazardous Materials Facility List

Any business that has hazardous materials on site - hazardous material storage sites, underground storage tanks, waste generators.

Date of Government Version: 02/06/2019 Date Data Arrived at EDR: 04/02/2019 Date Made Active in Reports: 06/20/2019

Number of Days to Update: 79

Source: Sacramento County Environmental Management

Telephone: 916-875-8406 Last EDR Contact: 06/28/2019

Next Scheduled EDR Contact: 10/14/2019 Data Release Frequency: Quarterly

SAN BENITO COUNTY:

CUPA SAN BENITO: CUPA Facility List

Cupa facility list

Date of Government Version: 03/11/2019 Date Data Arrived at EDR: 03/13/2019 Date Made Active in Reports: 04/30/2019

Number of Days to Update: 48

Source: San Benito County Environmental Health

Telephone: N/A

Last EDR Contact: 07/16/2019

Next Scheduled EDR Contact: 08/19/2019

Data Release Frequency: Varies

SAN BERNARDINO COUNTY:

PERMITS SAN BERNARDINO: Hazardous Material Permits

This listing includes underground storage tanks, medical waste handlers/generators, hazardous materials handlers, hazardous waste generators, and waste oil generators/handlers.

Date of Government Version: 05/31/2019 Date Data Arrived at EDR: 05/31/2019 Date Made Active in Reports: 07/22/2019

Number of Days to Update: 52

Source: San Bernardino County Fire Department Hazardous Materials Division

Telephone: 909-387-3041 Last EDR Contact: 05/06/2019

Next Scheduled EDR Contact: 08/19/2019 Data Release Frequency: Quarterly

SAN DIEGO COUNTY:

HMMD SAN DIEGO: Hazardous Materials Management Division Database

The database includes: HE58 - This report contains the business name, site address, business phone number, establishment 'H' permit number, type of permit, and the business status. HE17 - In addition to providing the same information provided in the HE58 listing, HE17 provides inspection dates, violations received by the establishment, hazardous waste generated, the quantity, method of storage, treatment/disposal of waste and the hauler, and information on underground storage tanks. Unauthorized Release List - Includes a summary of environmental contamination cases in San Diego County (underground tank cases, non-tank cases, groundwater contamination, and soil contamination are included.)

Date of Government Version: 03/04/2019 Date Data Arrived at EDR: 03/05/2019 Date Made Active in Reports: 04/02/2019

Number of Days to Update: 28

Source: Hazardous Materials Management Division

Telephone: 619-338-2268 Last EDR Contact: 06/04/2019

Next Scheduled EDR Contact: 09/16/2019 Data Release Frequency: Quarterly

LF SAN DIEGO: Solid Waste Facilities

San Diego County Solid Waste Facilities.

Date of Government Version: 04/18/2018 Date Data Arrived at EDR: 04/24/2018 Date Made Active in Reports: 06/19/2018

Number of Days to Update: 56

Source: Department of Health Services

Telephone: 619-338-2209 Last EDR Contact: 07/19/2019

Next Scheduled EDR Contact: 11/04/2019 Data Release Frequency: Varies

SAN DIEGO CO LOP: Local Oversight Program Listing

A listing of all LOP release sites that are or were under the County of San Diego's jurisdiction. Included are closed or transferred cases, open cases, and cases that did not have a case type indicated. The cases without a case type are mostly complaints; however, some of them could be LOP cases.

Date of Government Version: 04/24/2019 Date Data Arrived at EDR: 04/25/2019 Date Made Active in Reports: 06/27/2019

Number of Days to Update: 63

Source: Department of Environmental Health

Telephone: 858-505-6874 Last EDR Contact: 07/19/2019

Next Scheduled EDR Contact: 11/04/2019

Data Release Frequency: Varies

SAN DIEGO CO SAM: Environmental Case Listing

The listing contains all underground tank release cases and projects pertaining to properties contaminated with hazardous substances that are actively under review by the Site Assessment and Mitigation Program.

Date of Government Version: 03/23/2010 Date Data Arrived at EDR: 06/15/2010 Date Made Active in Reports: 07/09/2010

Number of Days to Update: 24

Source: San Diego County Department of Environmental Health

Telephone: 619-338-2371 Last EDR Contact: 06/03/2019

Next Scheduled EDR Contact: 09/16/2019 Data Release Frequency: No Update Planned

SAN FRANCISCO COUNTY:

LUST SAN FRANCISCO: Local Oversite Facilities

A listing of leaking underground storage tank sites located in San Francisco county.

Date of Government Version: 09/19/2008 Date Data Arrived at EDR: 09/19/2008 Date Made Active in Reports: 09/29/2008

Number of Days to Update: 10

Source: Department Of Public Health San Francisco County

Telephone: 415-252-3920 Last EDR Contact: 05/02/2019

Next Scheduled EDR Contact: 08/19/2019
Data Release Frequency: No Update Planned

UST SAN FRANCISCO: Underground Storage Tank Information

Underground storage tank sites located in San Francisco county.

Date of Government Version: 11/05/2018 Date Data Arrived at EDR: 11/06/2018 Date Made Active in Reports: 12/14/2018

Number of Days to Update: 38

Source: Department of Public Health

Telephone: 415-252-3920 Last EDR Contact: 05/02/2019

Next Scheduled EDR Contact: 08/19/2019 Data Release Frequency: Quarterly

SAN JOAQUIN COUNTY:

UST SAN JOAQUIN: San Joaquin Co. UST

A listing of underground storage tank locations in San Joaquin county.

Date of Government Version: 06/22/2018 Date Data Arrived at EDR: 06/26/2018 Date Made Active in Reports: 07/11/2018

Number of Days to Update: 15

Source: Environmental Health Department

Telephone: N/A

Last EDR Contact: 06/17/2019

Next Scheduled EDR Contact: 09/30/2019 Data Release Frequency: Semi-Annually

SAN LUIS OBISPO COUNTY:

CUPA SAN LUIS OBISPO: CUPA Facility List

Cupa Facility List.

Date of Government Version: 05/20/2019 Date Data Arrived at EDR: 05/21/2019 Date Made Active in Reports: 07/18/2019

Number of Days to Update: 58

Source: San Luis Obispo County Public Health Department

Telephone: 805-781-5596 Last EDR Contact: 05/16/2019

Next Scheduled EDR Contact: 09/02/2019 Data Release Frequency: Varies

SAN MATEO COUNTY:

BI SAN MATEO: Business Inventory

List includes Hazardous Materials Business Plan, hazardous waste generators, and underground storage tanks.

Date of Government Version: 03/04/2019 Date Data Arrived at EDR: 03/13/2019 Date Made Active in Reports: 04/29/2019

Number of Days to Update: 47

Source: San Mateo County Environmental Health Services Division

Telephone: 650-363-1921 Last EDR Contact: 06/12/2019

Next Scheduled EDR Contact: 09/23/2019 Data Release Frequency: Annually

LUST SAN MATEO: Fuel Leak List

A listing of leaking underground storage tank sites located in San Mateo county.

Date of Government Version: 03/29/2019 Date Data Arrived at EDR: 03/29/2019 Date Made Active in Reports: 05/29/2019

Number of Days to Update: 61

Source: San Mateo County Environmental Health Services Division

Telephone: 650-363-1921 Last EDR Contact: 06/10/2019

Next Scheduled EDR Contact: 09/23/2019 Data Release Frequency: Semi-Annually

SANTA BARBARA COUNTY:

CUPA SANTA BARBARA: CUPA Facility Listing

CUPA Program Listing from the Environmental Health Services division.

Date of Government Version: 09/08/2011 Date Data Arrived at EDR: 09/09/2011 Date Made Active in Reports: 10/07/2011

Number of Days to Update: 28

Source: Santa Barbara County Public Health Department

Telephone: 805-686-8167 Last EDR Contact: 05/16/2019

Next Scheduled EDR Contact: 09/02/2019 Data Release Frequency: No Update Planned

SANTA CLARA COUNTY:

CUPA SANTA CLARA: Cupa Facility List

Cupa facility list

Date of Government Version: 05/16/2019 Date Data Arrived at EDR: 05/23/2019 Date Made Active in Reports: 07/18/2019

Number of Days to Update: 56

Source: Department of Environmental Health

Telephone: 408-918-1973 Last EDR Contact: 05/16/2019

Next Scheduled EDR Contact: 09/02/2019 Data Release Frequency: Varies

HIST LUST SANTA CLARA: HIST LUST - Fuel Leak Site Activity Report

A listing of open and closed leaking underground storage tanks. This listing is no longer updated by the county.

Leaking underground storage tanks are now handled by the Department of Environmental Health.

Date of Government Version: 03/29/2005 Date Data Arrived at EDR: 03/30/2005 Date Made Active in Reports: 04/21/2005

Number of Days to Update: 22

Source: Santa Clara Valley Water District

Telephone: 408-265-2600 Last EDR Contact: 03/23/2009

Next Scheduled EDR Contact: 06/22/2009 Data Release Frequency: No Update Planned

LUST SANTA CLARA: LOP Listing

A listing of leaking underground storage tanks located in Santa Clara county.

Date of Government Version: 03/03/2014 Date Data Arrived at EDR: 03/05/2014 Date Made Active in Reports: 03/18/2014

Number of Days to Update: 13

Source: Department of Environmental Health

Telephone: 408-918-3417 Last EDR Contact: 05/24/2019

Next Scheduled EDR Contact: 09/09/2019 Data Release Frequency: No Update Planned

SAN JOSE HAZMAT: Hazardous Material Facilities

Hazardous material facilities, including underground storage tank sites.

Date of Government Version: 05/19/2019 Date Data Arrived at EDR: 05/23/2019 Date Made Active in Reports: 07/22/2019

Number of Days to Update: 60

Source: City of San Jose Fire Department

Telephone: 408-535-7694 Last EDR Contact: 05/16/2019

Next Scheduled EDR Contact: 08/19/2019 Data Release Frequency: Annually

SANTA CRUZ COUNTY:

CUPA SANTA CRUZ: CUPA Facility List

CUPA facility listing.

Date of Government Version: 01/21/2017 Date Data Arrived at EDR: 02/22/2017 Date Made Active in Reports: 05/23/2017

Number of Days to Update: 90

Source: Santa Cruz County Environmental Health

Telephone: 831-464-2761 Last EDR Contact: 05/16/2019

Next Scheduled EDR Contact: 09/02/2019

Data Release Frequency: Varies

SHASTA COUNTY:

CUPA SHASTA: CUPA Facility List

Cupa Facility List.

Date of Government Version: 06/15/2017 Date Data Arrived at EDR: 06/19/2017 Date Made Active in Reports: 08/09/2017

Number of Days to Update: 51

Source: Shasta County Department of Resource Management

Telephone: 530-225-5789 Last EDR Contact: 05/16/2019

Next Scheduled EDR Contact: 09/02/2019 Data Release Frequency: Varies

SOLANO COUNTY:

LUST SOLANO: Leaking Underground Storage Tanks

A listing of leaking underground storage tank sites located in Solano county.

Date of Government Version: 03/05/2019 Date Data Arrived at EDR: 03/07/2019 Date Made Active in Reports: 04/29/2019

Number of Days to Update: 53

Source: Solano County Department of Environmental Management

Telephone: 707-784-6770 Last EDR Contact: 06/03/2019

Next Scheduled EDR Contact: 09/16/2019 Data Release Frequency: Quarterly

UST SOLANO: Underground Storage Tanks

Underground storage tank sites located in Solano county.

Date of Government Version: 06/04/2019 Date Data Arrived at EDR: 06/06/2019 Date Made Active in Reports: 07/23/2019

Number of Days to Update: 47

Source: Solano County Department of Environmental Management

Telephone: 707-784-6770 Last EDR Contact: 06/03/2019

Next Scheduled EDR Contact: 09/16/2019 Data Release Frequency: Quarterly

SONOMA COUNTY:

CUPA SONOMA: Cupa Facility List

Cupa Facility list

Date of Government Version: 06/18/2019 Date Data Arrived at EDR: 06/25/2019 Date Made Active in Reports: 07/24/2019

Number of Days to Update: 29

Source: County of Sonoma Fire & Emergency Services Department

Telephone: 707-565-1174 Last EDR Contact: 06/19/2019

Next Scheduled EDR Contact: 10/07/2019 Data Release Frequency: Varies

LUST SONOMA: Leaking Underground Storage Tank Sites

A listing of leaking underground storage tank sites located in Sonoma county.

Date of Government Version: 04/03/2019 Date Data Arrived at EDR: 04/11/2019 Date Made Active in Reports: 04/30/2019

Number of Days to Update: 19

Source: Department of Health Services

Telephone: 707-565-6565 Last EDR Contact: 06/19/2019

Next Scheduled EDR Contact: 10/07/2019 Data Release Frequency: Quarterly

STANISLAUS COUNTY:

CUPA STANISLAUS: CUPA Facility List

Cupa facility list

Date of Government Version: 12/11/2018 Date Data Arrived at EDR: 12/13/2018 Date Made Active in Reports: 01/15/2019

Number of Days to Update: 33

Source: Stanislaus County Department of Ennvironmental Protection

Telephone: 209-525-6751 Last EDR Contact: 07/15/2019

Next Scheduled EDR Contact: 10/28/2019 Data Release Frequency: Varies

SUTTER COUNTY:

UST SUTTER: Underground Storage Tanks

Underground storage tank sites located in Sutter county.

Date of Government Version: 06/03/2019 Date Data Arrived at EDR: 06/04/2019 Date Made Active in Reports: 07/23/2019

Number of Days to Update: 49

Source: Sutter County Environmental Health Services

Telephone: 530-822-7500 Last EDR Contact: 06/03/2019

Next Scheduled EDR Contact: 09/16/2019 Data Release Frequency: Semi-Annually

TEHAMA COUNTY:

CUPA TEHAMA: CUPA Facility List

Cupa facilities

Date of Government Version: 05/20/2019 Date Data Arrived at EDR: 05/21/2019 Date Made Active in Reports: 07/18/2019

Number of Days to Update: 58

Source: Tehama County Department of Environmental Health

Telephone: 530-527-8020 Last EDR Contact: 05/16/2019

Next Scheduled EDR Contact: 08/19/2019 Data Release Frequency: Varies

TRINITY COUNTY:

CUPA TRINITY: CUPA Facility List

Cupa facility list

Date of Government Version: 04/24/2019 Date Data Arrived at EDR: 04/25/2019 Date Made Active in Reports: 06/28/2019

Number of Days to Update: 64

Source: Department of Toxic Substances Control

Telephone: 760-352-0381 Last EDR Contact: 07/19/2019

Next Scheduled EDR Contact: 11/04/2019

Data Release Frequency: Varies

TULARE COUNTY:

CUPA TULARE: CUPA Facility List Cupa program facilities

Date of Government Version: 05/09/2019 Date Data Arrived at EDR: 05/10/2019 Date Made Active in Reports: 07/17/2019

Number of Days to Update: 68

Source: Tulare County Environmental Health Services Division

Telephone: 559-624-7400 Last EDR Contact: 05/06/2019

Next Scheduled EDR Contact: 08/19/2019

Data Release Frequency: Varies

TUOLUMNE COUNTY:

CUPA TUOLUMNE: CUPA Facility List

Cupa facility list

Date of Government Version: 04/23/2018 Date Data Arrived at EDR: 04/25/2018 Date Made Active in Reports: 06/25/2018

Number of Days to Update: 61

Source: Divison of Environmental Health

Telephone: 209-533-5633 Last EDR Contact: 07/19/2019

Next Scheduled EDR Contact: 11/04/2019

Data Release Frequency: Varies

VENTURA COUNTY:

BWT VENTURA: Business Plan, Hazardous Waste Producers, and Operating Underground Tanks

The BWT list indicates by site address whether the Environmental Health Division has Business Plan (B), Waste

Producer (W), and/or Underground Tank (T) information.

Date of Government Version: 03/26/2019 Date Data Arrived at EDR: 04/25/2019 Date Made Active in Reports: 06/27/2019

Number of Days to Update: 63

Source: Ventura County Environmental Health Division

Telephone: 805-654-2813 Last EDR Contact: 07/22/2019

Next Scheduled EDR Contact: 11/04/2019 Data Release Frequency: Quarterly

LF VENTURA: Inventory of Illegal Abandoned and Inactive Sites

Ventura County Inventory of Closed, Illegal Abandoned, and Inactive Sites.

Date of Government Version: 12/01/2011 Date Data Arrived at EDR: 12/01/2011 Date Made Active in Reports: 01/19/2012

Number of Days to Update: 49

Source: Environmental Health Division

Telephone: 805-654-2813 Last EDR Contact: 06/26/2019

Next Scheduled EDR Contact: 10/14/2019
Data Release Frequency: No Update Planned

LUST VENTURA: Listing of Underground Tank Cleanup Sites

Ventura County Underground Storage Tank Cleanup Sites (LUST).

Date of Government Version: 05/29/2008 Date Data Arrived at EDR: 06/24/2008 Date Made Active in Reports: 07/31/2008

Number of Days to Update: 37

Source: Environmental Health Division

Telephone: 805-654-2813 Last EDR Contact: 05/09/2019

Next Scheduled EDR Contact: 08/26/2019
Data Release Frequency: No Update Planned

MED WASTE VENTURA: Medical Waste Program List

To protect public health and safety and the environment from potential exposure to disease causing agents, the Environmental Health Division Medical Waste Program regulates the generation, handling, storage, treatment and disposal of medical waste throughout the County.

Date of Government Version: 03/26/2019 Date Data Arrived at EDR: 04/25/2019 Date Made Active in Reports: 05/30/2019

Number of Days to Update: 35

Source: Ventura County Resource Management Agency

Telephone: 805-654-2813 Last EDR Contact: 07/22/2019

Next Scheduled EDR Contact: 11/04/2019 Data Release Frequency: Quarterly

UST VENTURA: Underground Tank Closed Sites List

Ventura County Operating Underground Storage Tank Sites (UST)/Underground Tank Closed Sites List.

Date of Government Version: 06/10/2019 Date Data Arrived at EDR: 06/12/2019 Date Made Active in Reports: 07/24/2019

Number of Days to Update: 42

Source: Environmental Health Division

Telephone: 805-654-2813 Last EDR Contact: 06/12/2019

Next Scheduled EDR Contact: 09/23/2019 Data Release Frequency: Quarterly

YOLO COUNTY:

UST YOLO: Underground Storage Tank Comprehensive Facility Report Underground storage tank sites located in Yolo county.

Date of Government Version: 03/29/2019 Date Data Arrived at EDR: 04/05/2019 Date Made Active in Reports: 06/20/2019

Number of Days to Update: 76

Source: Yolo County Department of Health

Telephone: 530-666-8646 Last EDR Contact: 06/26/2019

Next Scheduled EDR Contact: 10/14/2019 Data Release Frequency: Annually

YUBA COUNTY:

CUPA YUBA: CUPA Facility List

CUPA facility listing for Yuba County.

Date of Government Version: 05/03/2019 Date Data Arrived at EDR: 05/07/2019 Date Made Active in Reports: 07/16/2019

Number of Days to Update: 70

Source: Yuba County Environmental Health Department

Telephone: 530-749-7523 Last EDR Contact: 04/25/2019

Next Scheduled EDR Contact: 08/12/2019

Data Release Frequency: Varies

OTHER DATABASE(S)

Depending on the geographic area covered by this report, the data provided in these specialty databases may or may not be complete. For example, the existence of wetlands information data in a specific report does not mean that all wetlands in the area covered by the report are included. Moreover, the absence of any reported wetlands information does not necessarily mean that wetlands do not exist in the area covered by the report.

CT MANIFEST: Hazardous Waste Manifest Data

Facility and manifest data. Manifest is a document that lists and tracks hazardous waste from the generator through transporters to a tsd facility.

Date of Government Version: 02/11/2019 Date Data Arrived at EDR: 02/12/2019 Date Made Active in Reports: 03/04/2019

Number of Days to Update: 20

Source: Department of Energy & Environmental Protection

Telephone: 860-424-3375 Last EDR Contact: 05/14/2019

Next Scheduled EDR Contact: 08/26/2019
Data Release Frequency: No Update Planned

NJ MANIFEST: Manifest Information

Hazardous waste manifest information.

Date of Government Version: 12/31/2018 Date Data Arrived at EDR: 04/10/2019 Date Made Active in Reports: 05/16/2019

Number of Days to Update: 36

Source: Department of Environmental Protection

Telephone: N/A

Last EDR Contact: 07/09/2019

Next Scheduled EDR Contact: 10/21/2019 Data Release Frequency: Annually

NY MANIFEST: Facility and Manifest Data

Manifest is a document that lists and tracks hazardous waste from the generator through transporters to a TSD

facility.

Date of Government Version: 01/01/2019 Date Data Arrived at EDR: 05/01/2019 Date Made Active in Reports: 06/21/2019

Number of Days to Update: 51

Source: Department of Environmental Conservation

Telephone: 518-402-8651 Last EDR Contact: 05/01/2019

Next Scheduled EDR Contact: 08/12/2019 Data Release Frequency: Quarterly

PA MANIFEST: Manifest Information

Hazardous waste manifest information.

Date of Government Version: 12/31/2017 Date Data Arrived at EDR: 10/23/2018 Date Made Active in Reports: 11/27/2018

Number of Days to Update: 35

Source: Department of Environmental Protection

Telephone: 717-783-8990 Last EDR Contact: 07/15/2019

Next Scheduled EDR Contact: 10/28/2019 Data Release Frequency: Annually

RI MANIFEST: Manifest information Hazardous waste manifest information

> Date of Government Version: 12/31/2017 Date Data Arrived at EDR: 02/23/2018 Date Made Active in Reports: 04/09/2018

Number of Days to Update: 45

Source: Department of Environmental Management

Telephone: 401-222-2797 Last EDR Contact: 05/17/2019

Next Scheduled EDR Contact: 09/02/2019 Data Release Frequency: Annually

WI MANIFEST: Manifest Information Hazardous waste manifest information.

> Date of Government Version: 12/31/2017 Date Data Arrived at EDR: 06/15/2018 Date Made Active in Reports: 07/09/2018

Number of Days to Update: 24

Source: Department of Natural Resources

Telephone: N/A

Last EDR Contact: 06/10/2019

Next Scheduled EDR Contact: 09/23/2019 Data Release Frequency: Annually

Oil/Gas Pipelines

Source: PennWell Corporation

Petroleum Bundle (Crude Oil, Refined Products, Petrochemicals, Gas Liquids (LPG/NGL), and Specialty Gases (Miscellaneous)) N = Natural Gas Bundle (Natural Gas, Gas Liquids (LPG/NGL), and Specialty Gases (Miscellaneous)). This map includes information copyrighted by PennWell Corporation. This information is provided on a best effort basis and PennWell Corporation does not guarantee its accuracy nor warrant its fitness for any particular purpose. Such information has been reprinted with the permission of PennWell.

Electric Power Transmission Line Data

Source: PennWell Corporation

This map includes information copyrighted by PennWell Corporation. This information is provided on a best effort basis and PennWell Corporation does not guarantee its accuracy nor warrant its fitness for any particular purpose. Such information has been reprinted with the permission of PennWell.

Sensitive Receptors: There are individuals deemed sensitive receptors due to their fragile immune systems and special sensitivity to environmental discharges. These sensitive receptors typically include the elderly, the sick, and children. While the location of all sensitive receptors cannot be determined, EDR indicates those buildings and facilities - schools, daycares, hospitals, medical centers, and nursing homes - where individuals who are sensitive receptors are likely to be located.

AHA Hospitals:

Source: American Hospital Association, Inc.

Telephone: 312-280-5991

The database includes a listing of hospitals based on the American Hospital Association's annual survey of hospitals.

Medical Centers: Provider of Services Listing

Source: Centers for Medicare & Medicaid Services

Telephone: 410-786-3000

A listing of hospitals with Medicare provider number, produced by Centers of Medicare & Medicaid Services,

a federal agency within the U.S. Department of Health and Human Services.

Nursing Homes

Source: National Institutes of Health

Telephone: 301-594-6248

Information on Medicare and Medicaid certified nursing homes in the United States.

Public Schools

Source: National Center for Education Statistics

Telephone: 202-502-7300

The National Center for Education Statistics' primary database on elementary

and secondary public education in the United States. It is a comprehensive, annual, national statistical database of all public elementary and secondary schools and school districts, which contains data that are comparable across all states.

Private Schools

Source: National Center for Education Statistics

Telephone: 202-502-7300

The National Center for Education Statistics' primary database on private school locations in the United States.

Daycare Centers: Licensed Facilities Source: Department of Social Services

Telephone: 916-657-4041

Flood Zone Data: This data was obtained from the Federal Emergency Management Agency (FEMA). It depicts 100-year and 500-year flood zones as defined by FEMA. It includes the National Flood Hazard Layer (NFHL) which incorporates Flood Insurance Rate Map (FIRM) data and Q3 data from FEMA in areas not covered by NFHL.

Source: FEMA

Telephone: 877-336-2627

Date of Government Version: 2003, 2015

NWI: National Wetlands Inventory. This data, available in select counties across the country, was obtained by EDR in 2002, 2005 and 2010 from the U.S. Fish and Wildlife Service.

State Wetlands Data: Wetland Inventory

Source: Department of Fish and Wildlife

Telephone: 916-445-0411

Current USGS 7.5 Minute Topographic Map Source: U.S. Geological Survey

STREET AND ADDRESS INFORMATION

© 2015 TomTom North America, Inc. All rights reserved. This material is proprietary and the subject of copyright protection and other intellectual property rights owned by or licensed to Tele Atlas North America, Inc. The use of this material is subject to the terms of a license agreement. You will be held liable for any unauthorized copying or disclosure of this material.

GEOCHECK®-PHYSICAL SETTING SOURCE ADDENDUM

TARGET PROPERTY ADDRESS

045.01384 600 W FOOTHILL BLVD 600 W FOOTHILL BLVD LA CANADA FLINTRIDGE, CA 91011

TARGET PROPERTY COORDINATES

Latitude (North): 34.200137 - 34° 12' 0.49" Longitude (West): 118.191936 - 118° 11' 30.97"

Universal Tranverse Mercator: Zone 11 UTM X (Meters): 390180.7 UTM Y (Meters): 3784794.2

Elevation: 1216 ft. above sea level

USGS TOPOGRAPHIC MAP

Target Property Map: 5636829 PASADENA, CA

Version Date: 2012

EDR's GeoCheck Physical Setting Source Addendum is provided to assist the environmental professional in forming an opinion about the impact of potential contaminant migration.

Assessment of the impact of contaminant migration generally has two principle investigative components:

- 1. Groundwater flow direction, and
- 2. Groundwater flow velocity.

Groundwater flow direction may be impacted by surface topography, hydrology, hydrogeology, characteristics of the soil, and nearby wells. Groundwater flow velocity is generally impacted by the nature of the geologic strata.

GROUNDWATER FLOW DIRECTION INFORMATION

Groundwater flow direction for a particular site is best determined by a qualified environmental professional using site-specific well data. If such data is not reasonably ascertainable, it may be necessary to rely on other sources of information, such as surface topographic information, hydrologic information, hydrogeologic data collected on nearby properties, and regional groundwater flow information (from deep aquifers).

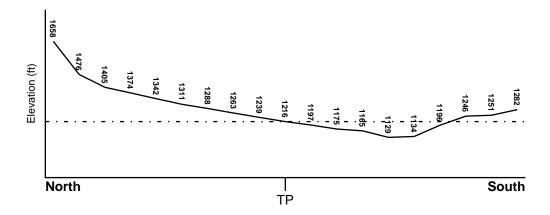
TOPOGRAPHIC INFORMATION

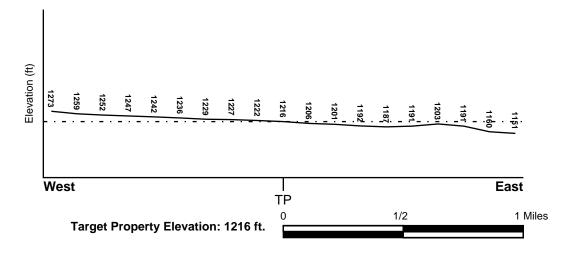
Surface topography may be indicative of the direction of surficial groundwater flow. This information can be used to assist the environmental professional in forming an opinion about the impact of nearby contaminated properties or, should contamination exist on the target property, what downgradient sites might be impacted.

TARGET PROPERTY TOPOGRAPHY

General Topographic Gradient: General SSE

SURROUNDING TOPOGRAPHY: ELEVATION PROFILES





Source: Topography has been determined from the USGS 7.5' Digital Elevation Model and should be evaluated on a relative (not an absolute) basis. Relative elevation information between sites of close proximity should be field verified.

HYDROLOGIC INFORMATION

Surface water can act as a hydrologic barrier to groundwater flow. Such hydrologic information can be used to assist the environmental professional in forming an opinion about the impact of nearby contaminated properties or, should contamination exist on the target property, what downgradient sites might be impacted.

Refer to the Physical Setting Source Map following this summary for hydrologic information (major waterways and bodies of water).

FEMA FLOOD ZONE

Flood Plain Panel at Target Property FEMA Source Type

06037C1375F FEMA FIRM Flood data

Additional Panels in search area: FEMA Source Type

Not Reported

NATIONAL WETLAND INVENTORY

NWI Quad at Target Property Data Coverage

PASADENA YES - refer to the Overview Map and Detail Map

HYDROGEOLOGIC INFORMATION

Hydrogeologic information obtained by installation of wells on a specific site can often be an indicator of groundwater flow direction in the immediate area. Such hydrogeologic information can be used to assist the environmental professional in forming an opinion about the impact of nearby contaminated properties or, should contamination exist on the target property, what downgradient sites might be impacted.

Site-Specific Hydrogeological Data*:

Search Radius: 1.25 miles Status: Not found

AQUIFLOW®

Search Radius: 1.000 Mile.

EDR has developed the AQUIFLOW Information System to provide data on the general direction of groundwater flow at specific points. EDR has reviewed reports submitted by environmental professionals to regulatory authorities at select sites and has extracted the date of the report, groundwater flow direction as determined hydrogeologically, and the depth to water table.

LOCATION GENERAL DIRECTION

MAP ID FROM TP GROUNDWATER FLOW

Not Reported

GROUNDWATER FLOW VELOCITY INFORMATION

Groundwater flow velocity information for a particular site is best determined by a qualified environmental professional using site specific geologic and soil strata data. If such data are not reasonably ascertainable, it may be necessary to rely on other sources of information, including geologic age identification, rock stratigraphic unit and soil characteristics data collected on nearby properties and regional soil information. In general, contaminant plumes move more quickly through sandy-gravelly types of soils than silty-clayey types of soils.

GEOLOGIC INFORMATION IN GENERAL AREA OF TARGET PROPERTY

Geologic information can be used by the environmental professional in forming an opinion about the relative speed at which contaminant migration may be occurring.

ROCK STRATIGRAPHIC UNIT

GEOLOGIC AGE IDENTIFICATION

Era: Mesozoic Category: Plutonic and Intrusive Rocks

System: Cretaceous

Series: Cretaceous granitic rocks

Code: Kg (decoded above as Era, System & Series)

Geologic Age and Rock Stratigraphic Unit Source: P.G. Schruben, R.E. Arndt and W.J. Bawiec, Geology of the Conterminous U.S. at 1:2,500,000 Scale - a digital representation of the 1974 P.B. King and H.M. Beikman Map, USGS Digital Data Series DDS - 11 (1994).

DOMINANT SOIL COMPOSITION IN GENERAL AREA OF TARGET PROPERTY

The U.S. Department of Agriculture's (USDA) Soil Conservation Service (SCS) leads the National Cooperative Soil Survey (NCSS) and is responsible for collecting, storing, maintaining and distributing soil survey information for privately owned lands in the United States. A soil map in a soil survey is a representation of soil patterns in a landscape. Soil maps for STATSGO are compiled by generalizing more detailed (SSURGO) soil survey maps. The following information is based on Soil Conservation Service STATSGO data.

Soil Component Name: URBAN LAND

Soil Surface Texture: variable

Hydrologic Group: Not reported

Soil Drainage Class: Not reported

Hydric Status: Soil does not meet the requirements for a hydric soil.

Corrosion Potential - Uncoated Steel: Not Reported

Depth to Bedrock Min: > 10 inches

Depth to Bedrock Max: > 10 inches

Soil Layer Information							
	Boui	ndary		Classif	ication		
Layer	Upper	Lower	Soil Texture Class	AASHTO Group	Unified Soil	Permeability Rate (in/hr)	Soil Reaction (pH)
1	0 inches	6 inches	variable	Not reported	Not reported	Max: 0.00 Min: 0.00	Max: 0.00 Min: 0.00

OTHER SOIL TYPES IN AREA

Based on Soil Conservation Service STATSGO data, the following additional subordinant soil types may appear within the general area of target property.

Soil Surface Textures: sandy loam

gravelly - sandy loam

silt loam clay fine sand gravelly - sand

sand

fine sandy loam

Surficial Soil Types: sandy loam

gravelly - sandy loam

silt loam clay fine sand gravelly - sand

sand

fine sandy loam

Shallow Soil Types: fine sandy loam

gravelly - loam sandy clay sandy clay loam

clay silty clay sand

Deeper Soil Types: gravelly - sandy loam

sandy loam

very gravelly - sandy loam

stratified

very fine sandy loam weathered bedrock

sand

gravelly - fine sandy loam

silty clay loam clay loam

LOCAL / REGIONAL WATER AGENCY RECORDS

EDR Local/Regional Water Agency records provide water well information to assist the environmental professional in assessing sources that may impact ground water flow direction, and in forming an opinion about the impact of contaminant migration on nearby drinking water wells.

WELL SEARCH DISTANCE INFORMATION

DATABASE SEARCH DISTANCE (miles)

Federal USGS 1.000

Federal FRDS PWS Nearest PWS within 1 mile

State Database 1.000

FEDERAL USGS WELL INFORMATION

MAP ID	WELL ID	LOCATION FROM TP
A1	USGS40000142467	1/8 - 1/4 Mile East
4	USGS40000142466	1/4 - 1/2 Mile East

FEDERAL FRDS PUBLIC WATER SUPPLY SYSTEM INFORMATION

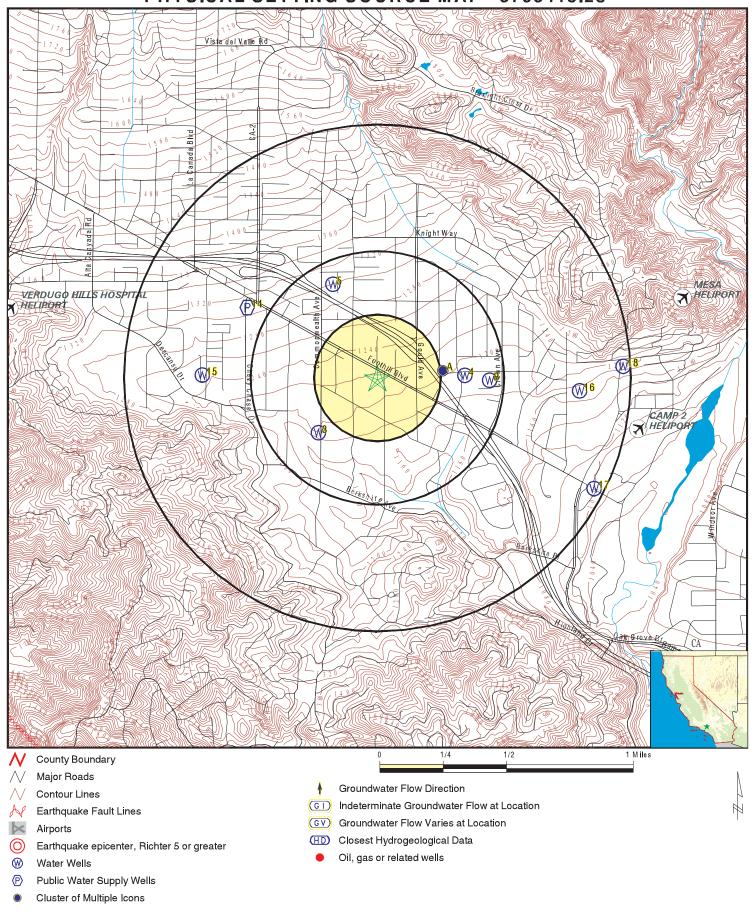
MAP ID	WELL ID	LOCATION FROM TP	
14	CA1910166	1/2 - 1 Mile WNW	

Note: PWS System location is not always the same as well location.

STATE DATABASE WELL INFORMATION

WELL ID	LOCATION FROM TP
501	1/4 - 1/2 Mile East
CADWR8000007506	1/4 - 1/2 Mile SW
CADWR8000007545	1/4 - 1/2 Mile NNW
450	1/4 - 1/2 Mile East
451	1/4 - 1/2 Mile East
500	1/4 - 1/2 Mile East
449	1/4 - 1/2 Mile East
446	1/4 - 1/2 Mile East
22931	1/4 - 1/2 Mile East
448	1/4 - 1/2 Mile East
447	1/4 - 1/2 Mile East
CADWR8000007522	1/2 - 1 Mile West
CADWR8000007518	1/2 - 1 Mile East
CADWR8000007486	1/2 - 1 Mile ESE
CADWR8000007525	1/2 - 1 Mile East
	501 CADWR8000007506 CADWR8000007545 450 451 500 449 446 22931 448 447 CADWR8000007522 CADWR8000007518 CADWR8000007486

PHYSICAL SETTING SOURCE MAP - 5755413.2s



SITE NAME: 045.01384 600 W FOOTHILL BLVD ADDRESS: 600 W FOOTHILL BLVD

LA CANADA FLINTRIDGE CA 91011 LAT/LONG: 34.200137 / 118.191936 CLIENT: EFI Global Inc. CONTACT: Natalie Penado INQUIRY#: 5755413.2s

DATE: August 16, 2019 8:52 am

GEOCHECK®- PHYSICAL SETTING SOURCE MAP FINDINGS

Map ID Direction Distance

Elevation Database EDR ID Number

East 1/8 - 1/4 Mile

FED USGS USGS40000142467

501

CA WELLS

1/8 - 1/4 Mile Lower

Organization ID: USGS-CA

 Organization Name:
 USGS California Water Science Center

 Monitor Location:
 001N013W01J001S
 Type:
 Well

 Description:
 Not Reported
 HUC:
 18070105

 Drainage Area:
 Not Reported
 Drainage Area Units:
 Not Reported

Contrib Drainage Area: Not Reported Contrib Drainage Area Unts: Not Reported

Aquifer: California Coastal Basin aquifers

Formation Type: Not Reported Aquifer Type: Not Reported

Construction Date: Not Reported Well Depth: 550

Well Depth Units: ft Well Hole Depth: Not Reported

Well Hole Depth Units: Not Reported

A2

East 1/4 - 1/2 Mile Lower

Seq: 501 Prim sta c: 01N/13W-01J02 S

 Frds no:
 1910054003
 County:
 19

 District:
 07
 User id:
 4TH

 System no:
 1910054
 Water type:
 G

Source nam: WELL 06 Station ty: WELL/AMBNT Latitude: 341203.0 Longitude: 1181110.0

Precision: 3 Status: AR
Comment 1: VIENETA & BAPTISTE Comment 2: Not

Comment 1: VIENETA & BAPTISTE Comment 2: Not Reported Comment 3: Not Reported Comment 4: Not Reported Comment 5: Not Reported Comment 6: Not Reported

Comment 7: Not Reported

System no: 1910054 System nam: LA CANADA IRRIGATION DIST.

Hqname: Not Reported Address: P.O. BOX 39

 City:
 LA CANADA
 State:
 CA

 Zip:
 91012
 Zip ext:
 0039

 Pop serv:
 9300
 Connection:
 2830

Area serve: LA CANADA -FLINTRDG

Sample date: 05-JUN-17 Finding: 820. Chemical: IRON Report units: UG/L

Chemical: IRON Report units: DIr: 100.

Sample date: 05-JUN-17 Finding: 10.
Chemical: NITRATE (AS N) Report units: MG/L

Dlr: 0.4

Sample date: 05-JUN-17 Finding: 1.1

Chemical: TRICHLOROETHYLENE Report units: UG/L

Dlr: 0.5

Sample date: 12-MAR-17 Finding: 830. Chemical: IRON Report units: UG/L

DIr: 100.

Sample date: 12-MAR-17 Finding: 0.31

GEOCHECK®-PHYSICAL SETTING SOURCE MAP FINDINGS

Chemical: Dlr:	FLUORIDE (F) (NATURAL-SOURCE) 0.1	Report units:	MG/L
Sample date: Chemical: Dlr:	12-MAR-17 NITRATE (AS N) 0.4	Finding: Report units:	10. MG/L
Sample date: Chemical: Dlr:	12-MAR-17 TRICHLOROETHYLENE 0.5	Finding: Report units:	0.93 UG/L
Sample date: Chemical: Dlr:	12-DEC-16 TRICHLOROETHYLENE 0.5	Finding: Report units:	1.1 UG/L
Sample date: Chemical: Dlr:	12-DEC-16 TETRACHLOROETHYLENE 0.5	Finding: Report units:	0.55 UG/L
Sample date: Chemical: Dlr:	12-DEC-16 MANGANESE 20.	Finding: Report units:	26. UG/L
Sample date: Chemical: Dlr:	12-DEC-16 IRON 100.	Finding: Report units:	740. UG/L
Sample date: Chemical: Dlr:	12-DEC-16 NITRATE (AS N) 0.4	Finding: Report units:	10. MG/L
Sample date: Chemical: Dlr:	12-DEC-16 TURBIDITY, LABORATORY 0.1	Finding: Report units:	4.9 NTU
Sample date: Chemical: Dlr:	12-SEP-16 NITRATE (AS N) 0.4	Finding: Report units:	8.8 MG/L
Sample date: Chemical: Dlr:	12-SEP-16 TRICHLOROETHYLENE 0.5	Finding: Report units:	1.4 UG/L
Sample date: Chemical: Dlr:	12-SEP-16 TETRACHLOROETHYLENE 0.5	Finding: Report units:	0.73 UG/L
Sample date: Chemical: Dlr:	12-SEP-16 IRON 100.	Finding: Report units:	1300. UG/L
Sample date: Chemical: Dlr:	07-JUL-16 NITRATE (AS N) 0.4	Finding: Report units:	11. MG/L
Sample date: Chemical: Dlr:	20-JUN-16 NITRATE (AS N) 0.4	Finding: Report units:	11. MG/L
Sample date: Chemical: Dlr:	20-JUN-16 TURBIDITY, LABORATORY 0.1	Finding: Report units:	3.6 NTU

GEOCHECK®-PHYSICAL SETTING SOURCE MAP FINDINGS

Sample date: Chemical: Dlr:	20-JUN-16 MANGANESE 20.	Finding: Report units:	29. UG/L
Sample date: Chemical: Dlr:	20-JUN-16 IRON 100.	Finding: Report units:	1000. UG/L
Sample date: Chemical: Dlr:	20-JUN-16 TRICHLOROETHYLENE 0.5	Finding: Report units:	1.1 UG/L
Sample date: Chemical: Dlr:	14-MAR-16 TRICHLOROETHYLENE 0.5	Finding: Report units:	0.78 UG/L
Sample date: Chemical: Dlr:	14-MAR-16 NITRATE (AS N) 0.4	Finding: Report units:	9.9 MG/L
Sample date: Chemical: Dlr:	24-DEC-15 NITRATE (AS N) 0.4	Finding: Report units:	8.5 MG/L
Sample date: Chemical: Dlr:	24-DEC-15 NITRATE (AS NO3) 2.	Finding: Report units:	38. MG/L
Sample date: Chemical: Dlr:	07-DEC-15 BICARBONATE ALKALINITY 0.	Finding: Report units:	220. MG/L
Sample date: Chemical: Dlr:	07-DEC-15 NITRATE + NITRITE (AS N) 0.4	Finding: Report units:	12000. MG/L
Sample date: Chemical: Dlr:	07-DEC-15 AGGRSSIVE INDEX (CORROSIVITY) 0.	Finding: Report units:	11.89 Not Reported
Sample date: Chemical: Dlr:	07-DEC-15 TURBIDITY, LABORATORY 0.1	Finding: Report units:	3.7 NTU
Sample date: Chemical: Dlr:	07-DEC-15 NITRATE (AS NO3) 2.	Finding: Report units:	54. MG/L
Sample date: Chemical: Dlr:	07-DEC-15 LANGELIER INDEX AT SOURCE TEMP. 0.	Finding: Report units:	5.e-002 Not Reported
Sample date: Chemical: Dlr:	07-DEC-15 LANGELIER INDEX @ 60 C 0.	Finding: Report units:	0.66 Not Reported
Sample date: Chemical: Dlr:	07-DEC-15 TOTAL DISSOLVED SOLIDS 0.	Finding: Report units:	550. MG/L
Sample date: Chemical:	07-DEC-15 TRICHLOROETHYLENE	Finding: Report units:	0.94 UG/L

GEOCHECK®- PHYSICAL SETTING SOURCE MAP FINDINGS

Dlr: 0.5

Sample date: 07-DEC-15 Finding: 0.23 Chemical: FOAMING AGENTS (MBAS) Report units: MG/L

Dlr: 0.

Sample date: 07-DEC-15 Finding: 9.9 Chemical: VANADIUM Report units: UG/L

Dlr: 3.

Sample date: 07-DEC-15 Finding: 340. Chemical: IRON Report units: UG/L

Dlr: 100.

Sample date: 07-DEC-15 Finding: 110. Chemical: BARIUM Report units: UG/L

Dir: 100.

Sample date: 07-DEC-15 Finding: 0.33

Chemical: FLUORIDE (F) (NATURAL-SOURCE) Report units: MG/L
DIr: 0.1

Sample date: 07-DEC-15 Finding: 84. Chemical: SULFATE Report units: MG/L

Dir: 0.5

Sample date: 07-DEC-15 Finding: 62.

Chemical: CHLORIDE Report units: MG/L DIr: 0.

Sample date: 07-DEC-15 Finding: 20.

Chemical: SOURCE TEMPERATURE C Report units: C
DIr: 0.

Sample date: 07-DEC-15 Finding: 7.5

Chemical: COLOR Report units: UNITS DIr: 0.

Sample date: 07-DEC-15 Finding: 760.

Chemical: SPECIFIC CONDUCTANCE Report units: US DIr: 0.

Sample date: 07-DEC-15 Finding: 7.3

Chemical: PH, LABORATORY Report units: Not Reported
DIr: 0.

Sample date: 07-DEC-15 Finding: 180.

Chemical: 07-DEC-15 Finding: 180.

Chemical: ALKALINITY (TOTAL) AS CACO3 Report units: MG/L

 DIr:
 0.

 Sample date:
 07-DEC-15
 Finding:
 12.

Chemical: NITRATE (AS N) Report units: MG/L
DIr: 0.4

Sample date: 07-DEC-15 Finding: 350.

Chemical: HARDNESS (TOTAL) AS CACO3 Report units: MG/L DIr: 0.

Sample date: 07-DEC-15 Finding: 89.

Chemical: CALCIUM Report units: MG/L DIr: 0.

GEOCHECK®-PHYSICAL SETTING SOURCE MAP FINDINGS

Sample date: Chemical: Dlr:	07-DEC-15 MAGNESIUM 0.	Finding: Report units:	30. MG/L
Sample date: Chemical: Dlr:	07-DEC-15 SODIUM 0.	Finding: Report units:	34. MG/L
Sample date: Chemical: Dlr:	07-DEC-15 POTASSIUM 0.	Finding: Report units:	2.7 MG/L
Sample date: Chemical: Dlr:	28-SEP-15 TRICHLOROETHYLENE 0.5	Finding: Report units:	0.8 UG/L
Sample date: Chemical: Dlr:	28-SEP-15 NITRATE (AS NO3) 2.	Finding: Report units:	32. MG/L
Sample date: Chemical: Dlr:	13-JUL-15 RADIUM 228 COUNTING ERROR 0.	Finding: Report units:	0.592 PCI/L
Sample date: Chemical: Dlr:	13-JUL-15 GROSS ALPHA COUNTING ERROR 0.	Finding: Report units:	3.2 PCI/L
Sample date: Chemical: Report units:	13-JUL-15 RADIUM, TOTAL, MDA95-NTNC ONLY, BY PCI/L	Finding: 903.0 DIr:	0.47
Sample date: Chemical: Dlr:	13-JUL-15 RA-226 OR TOTAL RA BY 903.0 C.E. 0.	Finding: Report units:	0.144 PCI/L
Sample date: Chemical: Dlr:	13-JUL-15 RADIUM 228 MDA95 0.	Finding: Report units:	0.2 PCI/L
Sample date: Chemical: Dlr:	13-JUL-15 GROSS ALPHA 3.	Finding: Report units:	9.5 PCI/L
Sample date: Chemical: Dlr:	13-JUL-15 RADIUM 228 1.	Finding: Report units:	5.2e-002 PCI/L
Sample date: Chemical: Dlr:	13-JUL-15 RADIUM 226 1.	Finding: Report units:	8.3e-002 PCI/L
Sample date: Chemical: Dlr:	13-JUL-15 URANIUM MDA95 0.	Finding: Report units:	0.88 PCI/L
Sample date: Chemical: Dlr:	13-JUL-15 GROSS ALPHA MDA95 0.	Finding: Report units:	2.6 PCI/L
Sample date: Chemical:	13-JUL-15 URANIUM COUNTING ERROR	Finding: Report units:	1.2 PCI/L

GEOCHECK®- PHYSICAL SETTING SOURCE MAP FINDINGS

Dlr: 0. Sample date: 13-JUL-15 Finding: 6.9 PCI/L Chemical: URANIUM (PCI/L) Report units: Dlr: Sample date: 08-JUN-15 Finding: 0.86 Chemical: **TRICHLOROETHYLENE** Report units: UG/L DIr: 0.5 Sample date: 08-JUN-15 Finding: 38. Chemical: NITRATE (AS NO3) Report units: MG/L DIr: Sample date: 09-MAR-15 Finding: 0.9 TRICHLOROETHYLENE Chemical: Report units: UG/L DIr: 0.5 09-MAR-15 Sample date: Finding: 44. Chemical: NITRATE (AS NO3) Report units: MG/L DIr: 22-DEC-14 Sample date: Finding: 34. Chemical: NITRATE (AS NO3) Report units: MG/L DIr: 15-DEC-14 Sample date: Finding: 45. Chemical: NITRATE (AS NO3) Report units: MG/L DIr: Sample date: 15-DEC-14 Finding: 0.97 Chemical: **TRICHLOROETHYLENE** Report units: UG/L DIr: 0.5 Sample date: 15-DEC-14 Finding: 0.52 Chemical: **TETRACHLOROETHYLENE** Report units: UG/L DIr: 0.5 18-SEP-14 Finding: Sample date: 42. NITRATE (AS NO3) Chemical: Report units: MG/L DIr: 15-SEP-14 Sample date: 0.64 Finding: **TETRACHLOROETHYLENE** Report units: UG/L Chemical: DIr: 0.5 15-SEP-14 Sample date: Finding: 46. Chemical: NITRATE (AS NO3) Report units: MG/L DIr: 2. Sample date: 15-SEP-14 Finding: 1.1 Chemical: **TRICHLOROETHYLENE** Report units: UG/L DIr: 0.5 Sample date: 09-JUN-14 Finding: 0.7 TRICHLOROETHYLENE Chemical: Report units: UG/L DIr: 0.5 Sample date: 09-JUN-14 Finding: 43. Chemical: NITRATE (AS NO3) Report units: MG/L

DIr:

2.

GEOCHECK®-PHYSICAL SETTING SOURCE MAP FINDINGS

Sample date: Chemical: Dlr:	17-MAR-14 NITRATE (AS NO3) 2.	Finding: Report units:	33. MG/L
Sample date: Chemical: Dlr:	17-MAR-14 TETRACHLOROETHYLENE 0.5	Finding: Report units:	0.63 UG/L
Sample date: Chemical: Dlr:	17-MAR-14 TRICHLOROETHYLENE 0.5	Finding: Report units:	1.4 UG/L
Sample date: Chemical: Dlr:	30-DEC-13 NITRATE (AS NO3) 2.	Finding: Report units:	31. MG/L
Sample date: Chemical: Dlr:	30-DEC-13 TRICHLOROETHYLENE 0.5	Finding: Report units:	0.84 UG/L
Sample date: Chemical: Dlr:	16-SEP-13 CHROMIUM, HEXAVALENT 1.	Finding: Report units:	2. UG/L
Sample date: Chemical: Dlr:	09-SEP-13 NITRATE (AS NO3) 2.	Finding: Report units:	32. MG/L
Sample date: Chemical: Dlr:	17-JUN-13 TRICHLOROETHYLENE 0.5	Finding: Report units:	0.81 UG/L
Sample date: Chemical: Dlr:	17-JUN-13 NITRATE (AS NO3) 2.	Finding: Report units:	33. MG/L
Sample date: Chemical: Dlr:	03-MAR-13 TRICHLOROETHYLENE 0.5	Finding: Report units:	0.61 UG/L
Sample date: Chemical: Dlr:	03-MAR-13 NITRATE (AS NO3) 2.	Finding: Report units:	31. MG/L
Sample date: Chemical: DIr:	27-JAN-13 NITRATE (AS NO3) 2.	Finding: Report units:	31. MG/L
Sample date: Chemical: Dlr:	17-DEC-12 AGGRSSIVE INDEX (CORROSIVITY) 0.	Finding: Report units:	12.13 Not Reported
Sample date: Chemical: Dlr:	17-DEC-12 TURBIDITY, LABORATORY 0.1	Finding: Report units:	0.7 NTU
Sample date: Chemical: Dlr:	17-DEC-12 NITRATE (AS NO3) 2.	Finding: Report units:	46. MG/L
Sample date: Chemical:	17-DEC-12 LANGELIER INDEX AT SOURCE TEMP.	Finding: Report units:	0.3 Not Reported

GEOCHECK®- PHYSICAL SETTING SOURCE MAP FINDINGS

Dlr: 0.

Sample date: 17-DEC-12 Finding: 0.9

LANGELIER INDEX @ 60 C Chemical: Report units: Not Reported

Dlr: 0.

Sample date: 17-DEC-12 Finding: 430.

Chemical: TOTAL DISSOLVED SOLIDS Report units: MG/L DIr:

17-DEC-12 0.89 Sample date: Finding: Chemical: TRICHLOROETHYLENE Report units: UG/L

DIr: 0.5

Sample date: 17-DEC-12 0.1 Finding:

FOAMING AGENTS (MBAS) Chemical: Report units: MG/L DIr:

17-DEC-12 Sample date: Finding: 170. Chemical: **IRON** Report units: UG/L

DIr: 100.

17-DEC-12 Finding: Sample date: 0.43

FLUORIDE (F) (NATURAL-SOURCE) MG/L Chemical: Report units: DIr:

17-DEC-12 67. Sample date: Finding:

Chemical: **SULFATE** Report units: MG/L DIr: 0.5

Sample date: 17-DEC-12 Finding: 57.

CHLORIDE Chemical: Report units: MG/L

DIr: 0.

Sample date: 17-DEC-12 Finding: 2.5 Chemical: **POTASSIUM** Report units: MG/L

DIr: 0.

17-DEC-12 Finding: Sample date: 29. Chemical: SODIUM Report units: MG/L

DIr: 0.

17-DEC-12 Sample date: Finding: 24. Report units: MG/L Chemical: MAGNESIUM

DIr:

Sample date: 17-DEC-12 Finding: 75. Chemical: **CALCIUM** Report units: MG/L

DIr:

Sample date: 17-DEC-12 280. Finding:

Chemical: HARDNESS (TOTAL) AS CACO3 Report units: MG/L DIr:

Sample date: 17-DEC-12 Finding: 220.

BICARBONATE ALKALINITY Chemical: Report units: MG/L DIr: 0.

Sample date: 17-DEC-12 Finding: 180.

ALKALINITY (TOTAL) AS CACO3 Chemical: Report units: MG/L DIr: 0.

GEOCHECK®-PHYSICAL SETTING SOURCE MAP FINDINGS

Sample date: Chemical: Dlr:	17-DEC-12 PH, LABORATORY 0.	Finding: Report units:	7.6 Not Reported
Sample date: Chemical: Dlr:	17-DEC-12 SOURCE TEMPERATURE C 0.	Finding: Report units:	20. C
Sample date: Chemical: Dlr:	17-DEC-12 NITRATE + NITRITE (AS N) 0.4	Finding: Report units:	10000. MG/L
Sample date: Chemical: Dlr:	17-DEC-12 SPECIFIC CONDUCTANCE 0.	Finding: Report units:	720. US
Sample date: Chemical: Report units:	09-OCT-12 RADIUM, TOTAL, MDA95-NTNC ONLY, BY PCI/L	Finding: 7903.0 Dlr:	0.439 0.
Sample date: Chemical: Dlr:	09-OCT-12 RA-226 OR TOTAL RA BY 903.0 C.E. 0.	Finding: Report units:	0.217 PCI/L
Sample date: Chemical: Report units:	09-OCT-12 RA-226 FOR CWS OR TOTAL RA FOR NT PCI/L	Finding: NC BY 903.0 Dlr:	0.235 0.
Sample date: Chemical: Dlr:	09-OCT-12 RADIUM 228 MDA95 0.	Finding: Report units:	0.248 PCI/L
Sample date: Chemical: Dlr:	09-OCT-12 RADIUM 228 COUNTING ERROR 0.	Finding: Report units:	0.662 PCI/L
Sample date: Chemical: Dlr:	09-OCT-12 GROSS ALPHA MDA95 0.	Finding: Report units:	2.1 PCI/L
Sample date: Chemical: Dlr:	09-OCT-12 URANIUM COUNTING ERROR 0.	Finding: Report units:	1.1 PCI/L
Sample date: Chemical: Dlr:	09-OCT-12 URANIUM (PCI/L) 1.	Finding: Report units:	7.4 PCI/L
Sample date: Chemical: Dlr:	09-OCT-12 GROSS ALPHA COUNTING ERROR 0.	Finding: Report units:	3. PCI/L
Sample date: Chemical: Dlr:	09-OCT-12 URANIUM MDA95 0.	Finding: Report units:	0.87 PCI/L
Sample date: Chemical: Dlr:	24-SEP-12 NITRATE (AS NO3) 2.	Finding: Report units:	37. MG/L
Sample date: Chemical:	24-SEP-12 TETRACHLOROETHYLENE	Finding: Report units:	0.82 UG/L

Dlr: 0.5

Sample date: 24-SEP-12 Finding: TRICHLOROETHYLENE UG/L Chemical: Report units:

DIr: 0.5

Sample date: 30-AUG-12 Finding: 0.87 Chemical: **URANIUM MDA95** Report units: PCI/L

DIr:

30-AUG-12 Sample date: Finding: 2.1 Chemical: **GROSS ALPHA MDA95** Report units: PCI/L

DIr:

Sample date: 30-AUG-12 0.98 Finding:

URANIUM COUNTING ERROR Chemical: Report units: PCI/L

30-AUG-12 Sample date: Finding:

5.6 Chemical: URANIUM (PCI/L) Report units: PCI/L

DIr:

30-AUG-12 Finding: Sample date: 3.3

GROSS ALPHA COUNTING ERROR PCI/L Chemical: Report units:

DIr:

30-JUN-12 Sample date: Finding: 0.86

Chemical: TRICHLOROETHYLENE Report units: UG/L

DIr: 0.5

Sample date: 23-MAR-12 Finding: 32. Report units: MG/L

Chemical: NITRATE (AS NO3) DIr:

Sample date: 23-MAR-12 Finding: 0.68 Chemical: TRICHLOROETHYLENE Report units: UG/L

DIr: 0.5

CA WELLS CADWR8000007506

1/4 - 1/2 Mile

State Well #: 01N13W01N001S Station ID: 48968 Well Name: D-13F Well Use: Observation Single Well Well Type: Well Depth: 120

Basin Name: Raymond Well Completion Rpt #: Not Reported

FED USGS USGS40000142466

1/4 - 1/2 Mile Lower

> Organization ID: USGS-CA

Organization Name: USGS California Water Science Center Monitor Location: 001N012W06M005S Type:

Well HUC: Description: Not Reported 18070105 Drainage Area Units: Drainage Area: Not Reported Not Reported Contrib Drainage Area: Not Reported Contrib Drainage Area Unts: Not Reported

Aquifer: California Coastal Basin aquifers

Formation Type: Not Reported Aquifer Type: Not Reported

Construction Date: Not Reported Well Depth: 492

Well Depth Units: ft Well Hole Depth: Not Reported Well Hole Depth Units: Not Reported

5 NNW CA WELLS CADWR8000007545

1/4 - 1/2 Mile Higher

> 01N13W01B001S State Well #: Station ID: 48969 Well Name: F-3LC Well Use: Observation Single Well Well Depth: Well Type: 195 Basin Name: Raymond Well Completion Rpt #: Not Reported

East CA WELLS 450 1/4 - 1/2 Mile

1/4 - 1/2 I Lower

 Seq:
 450
 Prim sta c:
 01N/12W-06M06 S

 Frds no:
 1910166002
 County:
 19

 Frds no:
 1910166002
 County:
 19

 District:
 07
 User id:
 4TH

 System no:
 1910166
 Water type:
 G

Source nam: WELL 01 Station ty: WELL/AMBNT/MUN/INTAKE/SUPPLY

 Latitude:
 341200.0
 Longitude:
 1181100.0

 Precision:
 8
 Status:
 AR

Comment 1: Not Reported Comment 2: Not Reported Comment 3: Not Reported Comment 4: Not Reported Comment 5: Not Reported Comment 6: Not Reported

Comment 7: Not Reported

System no: 1910166 System nam: VALLEY WATER CO.

Hqname: Not Reported Address: 4524 HAMPTON RD,BOX 706

City: LA CANADA FLINTRIGE State: CA

Zip: 91011 Zip ext: Not Reported

Pop serv: 13000 Connection: 3505
Area serve: Not Reported

Sample date: 12-MAR-18 Finding: 4.4
Chemical: NITRATE (AS N) Report units: MG/L

Chemical: NITRATE (AS N) Report units: MG DIr: 0.4

Sample date: 12-MAR-18 Finding: 77.

Chemical: CHLORIDE Report units: MG/L DIr: 0.

Sample date: 12-MAR-18 Finding: 110.
Chemical: SULFATE Report units: MG/L

Dir: 0.5

Sample date: 12-MAR-18 Finding: 3.9

Chemical: BROMODICHLOROMETHANE (THM) Report units: UG/L DIr: 1.

Sample date: 12-MAR-18 Finding: 4.4 Chemical: NITRATE + NITRITE (AS N) Report units: MG/L

DIr:	0.4		
Sample date: Chemical: Dlr:	12-MAR-18 CHLOROFORM (THM) 1.	Finding: Report units:	4.2 UG/L
Sample date: Chemical: Dlr:	12-MAR-18 TRICHLOROETHYLENE 0.5	Finding: Report units:	0.6 UG/L
Sample date: Chemical: Dlr:	12-MAR-18 TOTAL DISSOLVED SOLIDS 0.	Finding: Report units:	480. MG/L
Sample date: Chemical: Dlr:	12-MAR-18 TOTAL TRIHALOMETHANES 0.	Finding: Report units:	10. UG/L
Sample date: Chemical: Dlr:	12-MAR-18 DIBROMOCHLOROMETHANE (THM) 1.	Finding: Report units:	2.3 UG/L
Sample date: Chemical: Dlr:	02-NOV-17 TETRACHLOROETHYLENE 0.5	Finding: Report units:	1.4 UG/L
Sample date: Chemical: Dlr:	02-NOV-17 TRICHLOROETHYLENE 0.5	Finding: Report units:	2. UG/L
Sample date: Chemical: Dlr:	02-NOV-17 NITRATE (AS N) 0.4	Finding: Report units:	12. MG/L
Sample date: Chemical: Dlr:	02-NOV-17 NITRATE + NITRITE (AS N) 0.4	Finding: Report units:	12. MG/L
Sample date: Chemical: Dlr:	02-NOV-17 TOTAL TRIHALOMETHANES 0.	Finding: Report units:	0.97 UG/L
Sample date: Chemical: Dlr:	03-OCT-17 NITRATE (AS N) 0.4	Finding: Report units:	12. MG/L
Sample date: Chemical: Dlr:	03-OCT-17 TRICHLOROETHYLENE 0.5	Finding: Report units:	1.6 UG/L
Sample date: Chemical: Dlr:	03-OCT-17 TETRACHLOROETHYLENE 0.5	Finding: Report units:	1.3 UG/L
Sample date: Chemical: Dlr:	03-OCT-17 NITRATE + NITRITE (AS N) 0.4	Finding: Report units:	12. MG/L
Sample date: Chemical: Dlr:	03-OCT-17 TOTAL TRIHALOMETHANES 0.	Finding: Report units:	0.76 UG/L

Sample date: Chemical: Dlr:	28-SEP-17 TETRACHLOROETHYLENE 0.5	Finding: Report units:	1.2 UG/L
Sample date: Chemical: Dlr:	28-SEP-17 TRICHLOROETHYLENE 0.5	Finding: Report units:	1.6 UG/L
Sample date: Chemical: Dlr:	28-SEP-17 TOTAL TRIHALOMETHANES 0.	Finding: Report units:	0.82 UG/L
Sample date: Chemical: Dlr:	06-SEP-17 NITRATE (AS N) 0.4	Finding: Report units:	12. MG/L
Sample date: Chemical: Dlr:	02-AUG-17 NITRATE (AS N) 0.4	Finding: Report units:	12. MG/L
Sample date: Chemical: Dlr:	02-AUG-17 TETRACHLOROETHYLENE 0.5	Finding: Report units:	1.3 UG/L
Sample date: Chemical: Dlr:	02-AUG-17 TRICHLOROETHYLENE 0.5	Finding: Report units:	1.8 UG/L
Sample date: Chemical: Dlr:	13-JUL-17 SOURCE TEMPERATURE C 0.	Finding: Report units:	22.8 C
Sample date: Chemical: Dlr:	11-JUL-17 TOTAL DISSOLVED SOLIDS 0.	Finding: Report units:	700. MG/L
Sample date: Chemical: Dlr:	11-JUL-17 LANGELIER INDEX @ 60 C 0.	Finding: Report units:	0.618 Not Reported
Sample date: Chemical: Dlr:	11-JUL-17 AGGRSSIVE INDEX (CORROSIVITY) 0.	Finding: Report units:	12. Not Reported
Sample date: Chemical: Dlr:	11-JUL-17 TRICHLOROETHYLENE 0.5	Finding: Report units:	1.5 UG/L
Sample date: Chemical: Dlr:	11-JUL-17 TETRACHLOROETHYLENE 0.5	Finding: Report units:	1.2 UG/L
Sample date: Chemical: Dlr:	11-JUL-17 CHROMIUM, HEXAVALENT 1.	Finding: Report units:	1.9 UG/L
Sample date: Chemical: Dlr:	11-JUL-17 BARIUM 100.	Finding: Report units:	150. UG/L
Sample date: Chemical:	11-JUL-17 FLUORIDE (F) (NATURAL-SOURCE)	Finding: Report units:	0.26 MG/L

Sample date: 11-JUL-17 Chemical: SULFATE DIr: 0.5

0.1

Dlr:

Report units: MG/L

140.

96.

MG/L

Finding:

Finding:

Report units:

Sample date: 11-JUL-17 Chemical: CHLORIDE DIr: 0.

Sample date: 11-JUL-17 Finding: 3.1
Chemical: POTASSIUM Report units: MG/L

Dlr: 0

 Sample date:
 11-JUL-17
 Finding:
 45.

 Chemical:
 SODIUM
 Report units:
 MG/L

 DIr:
 0.

Sample date: 11-JUL-17 Finding: 37.4 Chemical: MAGNESIUM Report units: MG/L

Chemical: MAGNESIUM Report units: DIr: 0.

Sample date: 11-JUL-17 Finding: 112. Chemical: CALCIUM Report units: MG/L

Dlr: 0.

Sample date: 11-JUL-17 Finding: 432.

Chemical: HARDNESS (TOTAL) AS CACO3 Report units: MG/L DIr: 0.

Sample date: 11-JUL-17 Finding: 12.
Chemical: NITRATE (AS N) Report units: MG/L

Chemical: NITRATE (AS N)
DIr: 0.4

Sample date: 11-JUL-17 Finding: 280.

Chemical: BICARBONATE ALKALINITY Report units: MG/L

Dlr: 0.

Sample date: 11-JUL-17 Finding: 230. Chemical: ALKALINITY (TOTAL) AS CACO3 Report units: MG/L

Dir: 0.

Sample date: 11-JUL-17 Finding: 7.2 Chemical: PH, LABORATORY Report units: Not Reported

Dir: 0.

Sample date: 11-JUL-17 Finding: 1100.

Chemical: SPECIFIC CONDUCTANCE Report units: US DIr: 0.

Sample date: 11-JUL-17 Finding: 8.9

Chemical: URANIUM (PCI/L) Report units: PCI/L DIr: 1.

Sample date: 02-JUN-17 Finding: 1.4

Chemical: TETRACHLOROETHYLENE Report units: UG/L DIr: 0.5

Sample date: 02-JUN-17 Finding: 12.
Chemical: NITRATE (AS N) Report units: MG/L

Chemical: NITRATE (AS N) Report units: Dir: 0.4

Sample date: Chemical: Dlr:	02-JUN-17 TRICHLOROETHYLENE 0.5	Finding: Report units:	1.8 UG/L
Sample date: Chemical: Dlr:	17-MAY-17 TRICHLOROETHYLENE 0.5	Finding: Report units:	0.96 UG/L
Sample date: Chemical: Dlr:	17-MAY-17 TETRACHLOROETHYLENE 0.5	Finding: Report units:	1.4 UG/L
Sample date: Chemical: Dlr:	17-MAY-17 NITRATE (AS N) 0.4	Finding: Report units:	11. MG/L
Sample date: Chemical: Dlr:	08-NOV-16 PERCHLORATE 4.	Finding: Report units:	4.1 UG/L
Sample date: Chemical: Dlr:	18-OCT-16 TRICHLOROETHYLENE 0.5	Finding: Report units:	2.1 UG/L
Sample date: Chemical: Dlr:	18-OCT-16 TOTAL TRIHALOMETHANES 0.	Finding: Report units:	1.1 UG/L
Sample date: Chemical: Dlr:	18-OCT-16 TETRACHLOROETHYLENE 0.5	Finding: Report units:	1.9 UG/L
Sample date: Chemical: Dlr:	18-OCT-16 CHLOROFORM (THM) 1.	Finding: Report units:	1.1 UG/L
Sample date: Chemical: Dlr:	04-OCT-16 NITRATE (AS N) 0.4	Finding: Report units:	11. MG/L
Sample date: Chemical: Dlr:	03-AUG-16 TETRACHLOROETHYLENE 0.5	Finding: Report units:	1.1 UG/L
Sample date: Chemical: Dlr:	03-AUG-16 CHLOROFORM (THM) 1.	Finding: Report units:	1.7 UG/L
Sample date: Chemical: Dlr:	03-AUG-16 NITRATE (AS N) 0.4	Finding: Report units:	11. MG/L
Sample date: Chemical: Dlr:	03-AUG-16 TRICHLOROETHYLENE 0.5	Finding: Report units:	1.4 UG/L
Sample date: Chemical: Dlr:	01-JUL-16 BROMODICHLOROMETHANE (THM) 1.	Finding: Report units:	1.2 UG/L
Sample date: Chemical:	01-JUL-16 NITRATE (AS N)	Finding: Report units:	10. MG/L

DIr:	0.4		
Sample date: Chemical: Dlr:	01-JUL-16 CHLOROFORM (THM) 1.	Finding: Report units:	2.8 UG/L
Sample date: Chemical: Dlr:	01-JUL-16 TOTAL TRIHALOMETHANES 0.	Finding: Report units:	4.8 UG/L
Sample date: Chemical: Dlr:	01-JUL-16 TRICHLOROETHYLENE 0.5	Finding: Report units:	1.7 UG/L
Sample date: Chemical: Dlr:	01-JUL-16 TETRACHLOROETHYLENE 0.5	Finding: Report units:	1.3 UG/L
Sample date: Chemical: Dlr:	01-JUN-16 TRICHLOROETHYLENE 0.5	Finding: Report units:	0.68 UG/L
Sample date: Chemical: Dlr:	01-JUN-16 TETRACHLOROETHYLENE 0.5	Finding: Report units:	1.5 UG/L
Sample date: Chemical: Dlr:	01-JUN-16 NITRATE (AS N) 0.4	Finding: Report units:	10. MG/L
Sample date: Chemical: Dlr:	13-MAY-16 DIBROMOCHLOROMETHANE (THM) 1.	Finding: Report units:	1.4 UG/L
Sample date: Chemical: Dlr:	13-MAY-16 BROMODICHLOROMETHANE (THM) 1.	Finding: Report units:	1.8 UG/L
Sample date: Chemical: Dlr:	13-MAY-16 NITRATE (AS N) 0.4	Finding: Report units:	10. MG/L
Sample date: Chemical: Dlr:	13-MAY-16 CHLOROFORM (THM) 1.	Finding: Report units:	3.1 UG/L
Sample date: Chemical: Dlr:	13-MAY-16 TOTAL TRIHALOMETHANES 0.	Finding: Report units:	6.3 UG/L
Sample date: Chemical: Dlr:	13-MAY-16 TETRACHLOROETHYLENE 0.5	Finding: Report units:	1. UG/L
Sample date: Chemical: Dlr:	02-NOV-15 NITRATE + NITRITE (AS N) 0.4	Finding: Report units:	12000. MG/L
Sample date: Chemical: Dlr:	02-NOV-15 TOTAL TRIHALOMETHANES 0.	Finding: Report units:	0.85 UG/L

Sample date: Chemical: Dlr:	02-NOV-15 NITRATE (AS NO3) 2.	Finding: Report units:	53. MG/L
Sample date: Chemical: Dlr:	02-NOV-15 TRICHLOROETHYLENE 0.5	Finding: Report units:	1.6 UG/L
Sample date: Chemical: Dlr:	02-NOV-15 TETRACHLOROETHYLENE 0.5	Finding: Report units:	1.2 UG/L
Sample date: Chemical: Dlr:	02-NOV-15 NITRATE (AS N) 0.4	Finding: Report units:	12. MG/L
Sample date: Chemical: Dlr:	02-NOV-15 PERCHLORATE 4.	Finding: Report units:	4.3 UG/L
Sample date: Chemical: Dlr:	05-OCT-15 TETRACHLOROETHYLENE 0.5	Finding: Report units:	1.5 UG/L
Sample date: Chemical: Dlr:	05-OCT-15 PERCHLORATE 4.	Finding: Report units:	4.1 UG/L
Sample date: Chemical: Dlr:	05-OCT-15 NITRATE + NITRITE (AS N) 0.4	Finding: Report units:	12000. MG/L
Sample date: Chemical: Dlr:	05-OCT-15 TOTAL TRIHALOMETHANES 0.	Finding: Report units:	0.87 UG/L
Sample date: Chemical: Dlr:	05-OCT-15 NITRATE (AS NO3) 2.	Finding: Report units:	53. MG/L
Sample date: Chemical: Dlr:	05-OCT-15 TRICHLOROETHYLENE 0.5	Finding: Report units:	1.7 UG/L
Sample date: Chemical: Dlr:	09-SEP-15 TOTAL TRIHALOMETHANES 0.	Finding: Report units:	0.75 UG/L
Sample date: Chemical: Dlr:	09-SEP-15 TETRACHLOROETHYLENE 0.5	Finding: Report units:	1.3 UG/L
Sample date: Chemical: Dlr:	09-SEP-15 TRICHLOROETHYLENE 0.5	Finding: Report units:	1.4 UG/L
Sample date: Chemical: Dlr:	02-SEP-15 PERCHLORATE 4.	Finding: Report units:	4.5 UG/L
Sample date: Chemical:	02-SEP-15 NITRATE (AS NO3)	Finding: Report units:	53. MG/L

Dlr: 2. 04-AUG-15 Sample date: Finding: 4.2 **PERCHLORATE** UG/L Chemical: Report units: DIr: 4. Sample date: 04-AUG-15 Finding: 1.1 Chemical: **TETRACHLOROETHYLENE** Report units: UG/L DIr: 0.5 04-AUG-15 Sample date: Finding: 1.6 Chemical: TRICHLOROETHYLENE Report units: UG/L DIr: 0.5 Sample date: 04-AUG-15 Finding: 54. Chemical: NITRATE (AS NO3) Report units: MG/L DIr: 01-JUL-15 0.81 Sample date: Finding: TRICHLOROETHYLENE Chemical: Report units: UG/L DIr: 0.5 01-JUL-15 Sample date: Finding: 55. NITRATE (AS NO3) Chemical: Report units: MG/L DIr: 01-JUL-15 Sample date: Finding: Chemical: **TETRACHLOROETHYLENE** Report units: UG/L DIr: Sample date: 01-JUN-15 Finding: 4.3 Chemical: **PERCHLORATE** Report units: UG/L DIr: Sample date: 01-JUN-15 Finding: 1.1 Chemical: CHLOROFORM (THM) Report units: UG/L DIr: 01-JUN-15 Finding: Sample date: 1.1 Chemical: **TETRACHLOROETHYLENE** Report units: UG/L DIr: 0.5 Sample date: 01-JUN-15 0.77 Finding: TRICHLOROETHYLENE Report units: Chemical: UG/L DIr: 0.5 01-JUN-15 Sample date: Finding: 53. Chemical: NITRATE (AS NO3) Report units: MG/L DIr: Sample date: 07-MAY-15 Finding: 160. Chemical: SULFATE Report units: MG/L DIr: 0.5 Sample date: 07-MAY-15 Finding: 110. Chemical: CHLORIDE Report units: MG/L DIr: 0. Sample date: 07-MAY-15 Finding: 710. TOTAL DISSOLVED SOLIDS Chemical: Report units: MG/L DIr: 0.

Sample date: Chemical: Dlr:	07-MAY-15 PERCHLORATE 4.	Finding: Report units:	4.5 UG/L
Sample date: Chemical: Dlr:	10-APR-15 NITRATE + NITRITE (AS N) 0.4	Finding: Report units:	13000. MG/L
Sample date: Chemical: Dlr:	10-APR-15 NITRATE (AS NO3) 2.	Finding: Report units:	57. MG/L
Sample date: Chemical: Dlr:	10-APR-15 TRICHLOROETHYLENE 0.5	Finding: Report units:	2. UG/L
Sample date: Chemical: Dlr:	10-APR-15 TETRACHLOROETHYLENE 0.5	Finding: Report units:	1.4 UG/L
Sample date: Chemical: Dlr:	10-APR-15 TOTAL TRIHALOMETHANES 0.	Finding: Report units:	0.82 UG/L
Sample date: Chemical: Dlr:	06-APR-15 PERCHLORATE 4.	Finding: Report units:	5. UG/L
Sample date: Chemical: Dlr:	03-SEP-14 NITRATE (AS NO3) 2.	Finding: Report units:	51. MG/L
Sample date: Chemical: Dlr:	03-SEP-14 NITRATE + NITRITE (AS N) 0.4	Finding: Report units:	12000. MG/L
Sample date: Chemical: Dlr:	03-SEP-14 PERCHLORATE 4.	Finding: Report units:	4.1 UG/L
Sample date: Chemical: Dlr:	03-SEP-14 TOTAL TRIHALOMETHANES 0.	Finding: Report units:	1. UG/L
Sample date: Chemical: Dlr:	03-SEP-14 TETRACHLOROETHYLENE 0.5	Finding: Report units:	1.5 UG/L
Sample date: Chemical: Dlr:	03-SEP-14 TRICHLOROETHYLENE 0.5	Finding: Report units:	1.6 UG/L
Sample date: Chemical: Dlr:	05-AUG-14 NITRATE (AS NO3) 2.	Finding: Report units:	55. MG/L
Sample date: Chemical: Dlr:	05-AUG-14 CHLOROFORM (THM) 1.	Finding: Report units:	1.2 UG/L
Sample date: Chemical:	05-AUG-14 TETRACHLOROETHYLENE	Finding: Report units:	2. UG/L

Dlr: 0.5 Sample date: 05-AUG-14 Finding: 1.6 TRICHLOROETHYLENE UG/L Chemical: Report units: Dlr: 0.5 Sample date: 02-JUL-14 Finding: 370. Chemical: **BICARBONATE ALKALINITY** Report units: MG/L DIr: 559. Sample date: 02-JUL-14 Finding: Chemical: HARDNESS (TOTAL) AS CACO3 Report units: MG/L DIr: 02-JUL-14 Sample date: 142. Finding: CALCIUM Chemical: Report units: MG/L DIr: 02-JUL-14 49.5 Sample date: Finding: Chemical: **MAGNESIUM** Report units: MG/L DIr: 02-JUL-14 Finding: Sample date: 3.2 **POTASSIUM** Chemical: Report units: MG/L DIr: 02-JUL-14 Sample date: Finding: 140. CHLORIDE Chemical: Report units: MG/L DIr: Sample date: 02-JUL-14 Finding: 180. Chemical: SULFATE Report units: MG/L DIr: 0.5 Sample date: 02-JUL-14 Finding: 0.2 FLUORIDE (F) (NATURAL-SOURCE) Chemical: Report units: MG/L DIr: 0.1 02-JUL-14 Finding: 170. Sample date: **BARIUM** Chemical: Report units: UG/L DIr: 100. Sample date: 02-JUL-14 Finding: 2.1 **TETRACHLOROETHYLENE** Report units: UG/L Chemical: DIr: 0.5 Sample date: 02-JUL-14 Finding: 1.4 Chemical: TRICHLOROETHYLENE Report units: UG/L DIr: 0.5 Sample date: 02-JUL-14 900. Finding: Chemical: TOTAL DISSOLVED SOLIDS Report units: MG/L DIr: Sample date: 02-JUL-14 Finding: 0.564 LANGELIER INDEX @ 60 C Chemical: Report units: Not Reported DIr: 0. Sample date: 02-JUL-14 Finding: 2.3e-002 LANGELIER INDEX AT SOURCE TEMP. Chemical: Report units: Not Reported

DIr:

Sample date: Chemical: Dlr:	02-JUL-14 NITRATE (AS NO3) 2.	Finding: Report units:	48. MG/L
Sample date: Chemical: Dlr:	02-JUL-14 AGGRSSIVE INDEX (CORROSIVITY) 0.	Finding: Report units:	12. Not Reported
Sample date: Chemical: Dlr:	02-JUL-14 ALKALINITY (TOTAL) AS CACO3 0.	Finding: Report units:	300. MG/L
Sample date: Chemical: Dlr:	02-JUL-14 PH, FIELD 0.	Finding: Report units:	6.96 Not Reported
Sample date: Chemical: Dlr:	02-JUL-14 SPECIFIC CONDUCTANCE 0.	Finding: Report units:	1500. US
Sample date: Chemical: Dlr:	02-JUL-14 SOURCE TEMPERATURE C 0.	Finding: Report units:	17.9 C
Sample date: Chemical: Report units:	02-JUL-14 RADIUM, TOTAL, MDA95-NTNC ONLY, BY PCI/L	Finding: 903.0 Dlr:	0.418 0.
Sample date: Chemical: Dlr:	02-JUL-14 RA-226 OR TOTAL RA BY 903.0 C.E. 0.	Finding: Report units:	0.177 PCI/L
Sample date: Chemical: Report units:	02-JUL-14 RA-226 FOR CWS OR TOTAL RA FOR NTI PCI/L	Finding: NC BY 903.0 Dlr:	0.127 0.
Sample date: Chemical: DIr:	02-JUL-14 RADIUM 228 MDA95 0.	Finding: Report units:	0.253 PCI/L
Sample date: Chemical: Dlr:	02-JUL-14 RADIUM 228 COUNTING ERROR 0.	Finding: Report units:	0.579 PCI/L
Sample date: Chemical: Dlr:	02-JUL-14 SODIUM 0.	Finding: Report units:	62. MG/L
Sample date: Chemical: Dlr:	04-JUN-14 TETRACHLOROETHYLENE 0.5	Finding: Report units:	2.5 UG/L
Sample date: Chemical: Dlr:	04-JUN-14 NITRATE (AS NO3) 2.	Finding: Report units:	51. MG/L
Sample date: Chemical: Dlr:	07-MAY-14 GROSS ALPHA MDA95 0.	Finding: Report units:	1.6e-002 PCI/L
Sample date: Chemical:	07-MAY-14 TETRACHLOROETHYLENE	Finding: Report units:	2.6 UG/L

Dlr: 0.5 Sample date: 07-MAY-14 Finding: 1.6 CHLOROFORM (THM) Chemical: Report units: UG/L Dlr: Sample date: 07-MAY-14 Finding: 0.408 Chemical: GROSS ALPHA COUNTING ERROR Report units: PCI/L DIr: 07-MAY-14 6.33 Sample date: Finding: Chemical: **GROSS ALPHA** Report units: PCI/L DIr: Sample date: 03-OCT-13 Finding: 1.2 CHLOROFORM (THM) Chemical: Report units: UG/L DIr: 03-OCT-13 Sample date: Finding: 1.8 TETRACHLOROETHYLENE Chemical: Report units: UG/L DIr: 0.5 03-OCT-13 Sample date: Finding: 11000. NITRATE + NITRITE (AS N) Chemical: Report units: MG/L DIr: 0.4 03-OCT-13 1.2 Sample date: Finding: Chemical: TOTAL TRIHALOMETHANES Report units: UG/L DIr: Sample date: 03-OCT-13 Finding: 50. Chemical: NITRATE (AS NO3) Report units: MG/L DIr: Sample date: 03-OCT-13 Finding: 1.5 Chemical: TRICHLOROETHYLENE Report units: UG/L DIr: 0.5 03-SEP-13 Finding: Sample date: 1.3 CHLOROFORM (THM) Chemical: Report units: UG/L DIr: Sample date: 03-SEP-13 Finding: 1.8 **TETRACHLOROETHYLENE** Report units: UG/L Chemical: DIr: 0.5 Sample date: 03-SEP-13 Finding: 52. Chemical: NITRATE (AS NO3) Report units: MG/L DIr: 2. Sample date: 03-SEP-13 Finding: 1.3 Chemical: TOTAL TRIHALOMETHANES Report units: UG/L DIr: Sample date: 03-SEP-13 Finding: 5.2 Chemical: **PERCHLORATE** Report units: UG/L DIr: 4. Sample date: 03-SEP-13 Finding: 1.3 TRICHLOROETHYLENE Chemical: Report units: UG/L 0.5 DIr:

Sample date: Chemical: Dlr:	06-AUG-13 TRICHLOROETHYLENE 0.5	Finding: Report units:	1.1 UG/L
Sample date: Chemical: Dlr:	06-AUG-13 TETRACHLOROETHYLENE 0.5	Finding: Report units:	1.5 UG/L
Sample date: Chemical: Dlr:	06-AUG-13 CHLOROFORM (THM) 1.	Finding: Report units:	1.1 UG/L
Sample date: Chemical: Dlr:	06-AUG-13 CHROMIUM, HEXAVALENT 1.	Finding: Report units:	1.6 UG/L
Sample date: Chemical: Dlr:	06-AUG-13 NITRATE (AS NO3) 2.	Finding: Report units:	52. MG/L
Sample date: Chemical: Dlr:	02-JUL-13 CHLOROFORM (THM) 1.	Finding: Report units:	1.8 UG/L
Sample date: Chemical: Dlr:	02-JUL-13 BROMODICHLOROMETHANE (THM) 1.	Finding: Report units:	1.2 UG/L
Sample date: Chemical: Dlr:	02-JUL-13 PERCHLORATE 4.	Finding: Report units:	4.5 UG/L
Sample date: Chemical: Dlr:	02-JUL-13 TETRACHLOROETHYLENE 0.5	Finding: Report units:	2.2 UG/L
Sample date: Chemical: Dlr:	02-JUL-13 TOTAL TRIHALOMETHANES 0.	Finding: Report units:	3.8 UG/L
Sample date: Chemical: Dlr:	02-JUL-13 NITRATE (AS NO3) 2.	Finding: Report units:	49. MG/L
Sample date: Chemical: Dlr:	02-JUL-13 TRICHLOROETHYLENE 0.5	Finding: Report units:	1.2 UG/L
Sample date: Chemical: Dlr:	10-JUN-13 CHLOROFORM (THM) 1.	Finding: Report units:	2.4 UG/L
Sample date: Chemical: Dlr:	10-JUN-13 TETRACHLOROETHYLENE 0.5	Finding: Report units:	1.5 UG/L
Sample date: Chemical: Dlr:	10-JUN-13 TOTAL TRIHALOMETHANES 0.	Finding: Report units:	5.9 UG/L
Sample date: Chemical:	10-JUN-13 TRICHLOROETHYLENE	Finding: Report units:	1.1 UG/L

DIr: 0.5

Sample date: 10-JUN-13 Finding: 1.5
Chemical: DIBROMOCHLOROMETHANE (THM) Report units: UG/L

Dlr: 1.

Sample date: 10-JUN-13 Finding: 2. Chemical: BROMODICHLOROMETHANE (THM) Report units: UG/L

Dlr: 1.

Sample date: 10-JUN-13 Finding: 46. Chemical: NITRATE (AS NO3) Report units: MG/L

Dir: 2.

Sample date: 07-MAY-13 Finding: 1.4

Chemical: BROMODICHLOROMETHANE (THM) Report units: UG/L DIr: 1.

Sample date: 07-MAY-13 Finding: 1.5 Chemical: DIBROMOCHLOROMETHANE (THM) Report units: UG/L

Dir: 1.

Sample date: 07-MAY-13 Finding: 1.6

Chemical: TETRACHLOROETHYLENE Report units: UG/L DIr: 0.5

Sample date: 07-MAY-13 Finding: 46.

Chemical: NITRATE (AS NO3) Report units: MG/L

DIr: 2.

Sample date: 07-MAY-13 Finding: 1.9
Chemical: CHLOROFORM (THM) Report units: UG/L

Dir: 1.

Sample date: 04-JAN-13 Finding: 54.
Chemical: NITRATE (AS NO3) Report units: MG/L

Chemical: NITRATE (AS NO3) Report units: MG/L
Dir: 2.

Sample date: 04-JAN-13 Finding: 140.
Chemical: CHLORIDE Report units: MG/L

DIr: 0.

Sample date: 04-JAN-13 Finding: 180.
Chemical: SULFATE Report units: MG/L
DIr: 0.5

Sample date: 04-JAN-13 Finding: 900.

Chemical: TOTAL DISSOLVED SOLIDS Report units: MG/L

Dir: 0.

Sample date: 04-JAN-13 Finding: 12000.
Chemical: NITRATE + NITRITE (AS N) Report units: MG/L

Dlr: 0.4

Sample date: 08-NOV-12 Finding: 4.1
Chemical: PERCHLORATE Report units: UG/L
DIr: 4.

Sample date: 08-NOV-12 Finding: 56.

Chemical: NITRATE (AS NO3) Report units: MG/L DIr: 2.

Sample date: Chemical: Dlr:	08-NOV-12 CHLOROFORM (THM) 1.	Finding: Report units:	1.2 UG/L
Sample date: Chemical: Dlr:	08-NOV-12 TETRACHLOROETHYLENE 0.5	Finding: Report units:	2.1 UG/L
Sample date: Chemical: Dlr:	08-NOV-12 TRICHLOROETHYLENE 0.5	Finding: Report units:	1.6 UG/L
Sample date: Chemical: Dlr:	08-NOV-12 NITRATE + NITRITE (AS N) 0.4	Finding: Report units:	13000. MG/L
Sample date: Chemical: Dlr:	08-NOV-12 TOTAL TRIHALOMETHANES 0.	Finding: Report units:	1.2 UG/L
Sample date: Chemical: Dlr:	02-OCT-12 CHLORIDE 0.	Finding: Report units:	110. MG/L
Sample date: Chemical: Dlr:	02-OCT-12 SULFATE 0.5	Finding: Report units:	160. MG/L
Sample date: Chemical: Dlr:	02-OCT-12 CHLOROFORM (THM) 1.	Finding: Report units:	1.4 UG/L
Sample date: Chemical: Dlr:	02-OCT-12 TETRACHLOROETHYLENE 0.5	Finding: Report units:	1.9 UG/L
Sample date: Chemical: Dlr:	02-OCT-12 TRICHLOROETHYLENE 0.5	Finding: Report units:	1.4 UG/L
Sample date: Chemical: Dlr:	02-OCT-12 NITRATE (AS NO3) 2.	Finding: Report units:	55. MG/L
Sample date: Chemical: Dlr:	02-OCT-12 TOTAL TRIHALOMETHANES 0.	Finding: Report units:	1.4 UG/L
Sample date: Chemical: Dlr:	02-OCT-12 PERCHLORATE 4.	Finding: Report units:	4.3 UG/L
Sample date: Chemical: Dlr:	02-OCT-12 NITRATE + NITRITE (AS N) 0.4	Finding: Report units:	12000. MG/L
Sample date: Chemical: Dlr:	05-SEP-12 TRICHLOROETHYLENE 0.5	Finding: Report units:	1.4 UG/L
Sample date: Chemical:	05-SEP-12 TETRACHLOROETHYLENE	Finding: Report units:	2. UG/L

Dlr: 0.5 Sample date: 05-SEP-12 Finding: 1.3 CHLOROFORM (THM) UG/L Chemical: Report units: Dlr: Sample date: 05-SEP-12 Finding: 57. Chemical: NITRATE (AS NO3) Report units: MG/L DIr: 05-SEP-12 Sample date: Finding: 4.2 Chemical: **PERCHLORATE** Report units: UG/L DIr: Sample date: 05-SEP-12 Finding: 13000. NITRATE + NITRITE (AS N) Chemical: Report units: MG/L DIr: 0.4 05-SEP-12 Sample date: Finding: 1.3 Chemical: TOTAL TRIHALOMETHANES Report units: UG/L DIr: 02-AUG-12 Sample date: Finding: 1.8 **TETRACHLOROETHYLENE** Chemical: Report units: UG/L DIr: 0.5 02-AUG-12 Sample date: Finding: 1.3 Chemical: TRICHLOROETHYLENE Report units: UG/L DIr: 0.5 Sample date: 02-AUG-12 Finding: 58. Chemical: NITRATE (AS NO3) Report units: MG/L DIr: Sample date: 05-JUL-12 Finding: 58. Chemical: NITRATE (AS NO3) Report units: MG/L DIr: 05-JUL-12 Finding: Sample date: 1.3 Chemical: TRICHLOROETHYLENE Report units: UG/L DIr: 0.5 Sample date: 05-JUL-12 Finding: 2.4 **TETRACHLOROETHYLENE** Report units: UG/L Chemical: DIr: 0.5 Sample date: 05-JUL-12 Finding: 1.2 Chemical: CHLOROFORM (THM) Report units: UG/L DIr: 1. Sample date: 02-JUL-12 Finding: 4.2 Chemical: **PERCHLORATE** Report units: UG/L DIr: Sample date: 07-JUN-12 Finding: 1.8 CHLOROFORM (THM) Chemical: Report units: UG/L DIr: 1. Sample date: 07-JUN-12 Finding: 2.4 TETRACHLOROETHYLENE Chemical: Report units: UG/L

DIr:

0.5

Sample date: 07-JUN-12 Finding: 1.2 Chemical: TRICHLOROETHYLENE Report units: UG/L

Dlr: 0.5

Sample date: 07-JUN-12 Finding: 57. Chemical: NITRATE (AS NO3) Report units: MG/L

Dlr: 2.

Sample date: 23-MAY-12 Finding: 1.7

Chemical: CHLOROFORM (THM) Report units: UG/L DIr: 1.

DII. 1.

Sample date: 23-MAY-12 Finding: 2.2 Chemical: TETRACHLOROETHYLENE Report units: UG/L

Dir: 0.5

Sample date: 23-MAY-12 Finding: 0.62

Chemical: TRICHLOROETHYLENE Report units: UG/L

Dir: 0.5

Sample date: 23-MAY-12 Finding: 64.

Chemical: NITRATE (AS NO3) Report units: MG/L DIr: 2.

B7 East CA WELLS 451

1/4 - 1/2 Mile Lower

Seq: 451 Prim sta c: 01N/12W-06M09 S

 Frds no:
 1910166005
 County:
 19

 District:
 07
 User id:
 4TH

 System no:
 1910166
 Water type:
 G

Source nam: WELL 04 Station ty: WELL/AMBNT/MUN/INTAKE/SUPPLY

Latitude: 341200.0 Longitude: 1181100.0

Precision:8Status:ARComment 1:Not ReportedComment 2:Not ReportedComment 3:Not ReportedComment 4:Not Reported

Comment 5: Not Reported Comment 6: Not Reported Comment 7: Not Reported

System no: 1910166 System nam: VALLEY WATER CO.

Haname: Not Reported Address: 4524 HAMPTON RD,BOX 706

City: LA CANADA FLINTRIGE State: CA

Zip: 91011 Zip ext: Not Reported

Pop serv: 13000 Connection: 3505

Area serve: Not Reported Connection: 3505

Sample date: 12-MAR-18 Finding: 2.7

Chemical: NITRATE (AS N) Report units: MG/L

Dir: 0.4

 Sample date:
 12-MAR-18
 Finding:
 2.7

 Chemical:
 NITRATE + NITRITE (AS N)
 Report units:
 MG/L

Dir: 0.4

Sample date: 12-MAR-18 Finding: 100.

Chemical: SULFATE Report units: MG/L DIr: 0.5

Sample date: 12-MAR-18 Finding: 440.

Chemical: Dlr:	TOTAL DISSOLVED SOLIDS 0.	Report units:	MG/L
Sample date: Chemical: Dlr:	12-MAR-18 CHLORIDE 0.	Finding: Report units:	89. MG/L
Sample date: Chemical: Dlr:	02-AUG-17 GROSS ALPHA COUNTING ERROR 0.	Finding: Report units:	0.244 PCI/L
Sample date: Chemical: Dlr:	02-AUG-17 TETRACHLOROETHYLENE 0.5	Finding: Report units:	1.3 UG/L
Sample date: Chemical: Dlr:	02-AUG-17 TRICHLOROETHYLENE 0.5	Finding: Report units:	1.2 UG/L
Sample date: Chemical: Dlr:	02-AUG-17 GROSS ALPHA MDA95 0.	Finding: Report units:	3.4e-002 PCI/L
Sample date: Chemical: Dlr:	02-AUG-17 NITRATE (AS N) 0.4	Finding: Report units:	10. MG/L
Sample date: Chemical: Dlr:	02-AUG-17 GROSS ALPHA 3.	Finding: Report units:	4.3 PCI/L
Sample date: Chemical: Dlr:	13-JUL-17 SOURCE TEMPERATURE C 0.	Finding: Report units:	23.4 C
Sample date: Chemical: Dlr:	11-JUL-17 CALCIUM 0.	Finding: Report units:	100. MG/L
Sample date: Chemical: Dlr:	11-JUL-17 MAGNESIUM 0.	Finding: Report units:	32.8 MG/L
Sample date: Chemical: Dlr:	11-JUL-17 SODIUM 0.	Finding: Report units:	42. MG/L
Sample date: Chemical: Dlr:	11-JUL-17 POTASSIUM 0.	Finding: Report units:	2.8 MG/L
Sample date: Chemical: Dlr:	11-JUL-17 SULFATE 0.5	Finding: Report units:	110. MG/L
Sample date: Chemical: Dlr:	11-JUL-17 FLUORIDE (F) (NATURAL-SOURCE) 0.1	Finding: Report units:	0.29 MG/L
Sample date: Chemical: Dlr:	11-JUL-17 CHROMIUM, HEXAVALENT 1.	Finding: Report units:	1.7 UG/L

Sample date: Chemical: Dlr:	11-JUL-17 ZINC 50.	Finding: Report units:	52. UG/L
Sample date: Chemical: Dlr:	11-JUL-17 URANIUM (PCI/L) 1.	Finding: Report units:	7.5 PCI/L
Sample date: Chemical: Dlr:	11-JUL-17 TETRACHLOROETHYLENE 0.5	Finding: Report units:	1. UG/L
Sample date: Chemical: Dlr:	11-JUL-17 TRICHLOROETHYLENE 0.5	Finding: Report units:	0.83 UG/L
Sample date: Chemical: Dlr:	11-JUL-17 TOTAL DISSOLVED SOLIDS 0.	Finding: Report units:	630. MG/L
Sample date: Chemical: Dlr:	11-JUL-17 LANGELIER INDEX @ 60 C 0.	Finding: Report units:	0.623 Not Reported
Sample date: Chemical: Dlr:	11-JUL-17 TURBIDITY, LABORATORY 0.1	Finding: Report units:	0.13 NTU
Sample date: Chemical: Dlr:	11-JUL-17 AGGRSSIVE INDEX (CORROSIVITY) 0.	Finding: Report units:	12. Not Reported
Sample date: Chemical: Dlr:	11-JUL-17 HARDNESS (TOTAL) AS CACO3 0.	Finding: Report units:	385. MG/L
Sample date: Chemical: Dlr:	11-JUL-17 NITRATE (AS N) 0.4	Finding: Report units:	11. MG/L
Sample date: Chemical: Dlr:	11-JUL-17 BICARBONATE ALKALINITY 0.	Finding: Report units:	270. MG/L
Sample date: Chemical: Dlr:	11-JUL-17 ALKALINITY (TOTAL) AS CACO3 0.	Finding: Report units:	220. MG/L
Sample date: Chemical: Dlr:	11-JUL-17 PH, LABORATORY 0.	Finding: Report units:	7.26 Not Reported
Sample date: Chemical: Dlr:	11-JUL-17 SPECIFIC CONDUCTANCE 0.	Finding: Report units:	1000. US
Sample date: Chemical: Dlr:	11-JUL-17 CHLORIDE 0.	Finding: Report units:	89. MG/L
Sample date: Chemical:	02-JUN-17 TETRACHLOROETHYLENE	Finding: Report units:	0.9 UG/L

Dlr: 0.5 Sample date: 02-JUN-17 Finding: 9.7 Chemical: NITRATE (AS N) Report units: MG/L Dlr: 0.4 Sample date: 02-JUN-17 Finding: 0.72 Chemical: TRICHLOROETHYLENE Report units: UG/L DIr: 0.5 17-MAY-17 0.91 Sample date: Finding: Chemical: TRICHLOROETHYLENE Report units: UG/L DIr: 0.5 Sample date: 17-MAY-17 Finding: 0.94 TETRACHLOROETHYLENE Chemical: Report units: UG/L DIr: 0.5 17-MAY-17 Sample date: Finding: 11. Chemical: NITRATE (AS N) Report units: MG/L DIr: 0.4 08-NOV-16 Sample date: Finding: 4.3 **PERCHLORATE** Report units: UG/L Chemical: DIr: 03-AUG-16 Sample date: Finding: 11. Chemical: NITRATE (AS N) Report units: MG/L DIr: 0.4 Sample date: 03-AUG-16 Finding: 0.89 Chemical: **TETRACHLOROETHYLENE** Report units: UG/L DIr: 0.5 Sample date: 03-AUG-16 Finding: 0.82 Chemical: TRICHLOROETHYLENE Report units: UG/L DIr: 0.5 01-JUL-16 Finding: Sample date: 4.4 Chemical: **PERCHLORATE** Report units: UG/L DIr: 4. Sample date: 01-JUL-16 0.94 Finding: **TETRACHLOROETHYLENE** Report units: UG/L Chemical: DIr: 0.5 Sample date: 01-JUL-16 Finding: 0.9 Chemical: TRICHLOROETHYLENE Report units: UG/L DIr: 0.5 Sample date: 01-JUL-16 Finding: 11. Chemical: NITRATE (AS N) Report units: MG/L DIr: 0.4 Sample date: 01-JUN-16 Finding: 0.94 TETRACHLOROETHYLENE Chemical: Report units: UG/L DIr: 0.5 Sample date: 01-JUN-16 Finding: 11. Chemical: NITRATE (AS N) Report units: MG/L DIr: 0.4

Sample date: Chemical: Dlr:	01-JUN-16 TRICHLOROETHYLENE 0.5	Finding: Report units:	1.4 UG/L
Sample date: Chemical: Dlr:	13-MAY-16 NITRATE (AS N) 0.4	Finding: Report units:	9.6 MG/L
Sample date: Chemical: Dlr:	13-MAY-16 TOTAL TRIHALOMETHANES 0.	Finding: Report units:	8.4 UG/L
Sample date: Chemical: Dlr:	13-MAY-16 TRICHLOROETHYLENE 0.5	Finding: Report units:	0.9 UG/L
Sample date: Chemical: Dlr:	13-MAY-16 TETRACHLOROETHYLENE 0.5	Finding: Report units:	0.59 UG/L
Sample date: Chemical: Dlr:	13-MAY-16 CHLOROFORM (THM) 1.	Finding: Report units:	3.1 UG/L
Sample date: Chemical: Dlr:	13-MAY-16 DIBROMOCHLOROMETHANE (THM) 1.	Finding: Report units:	2.2 UG/L
Sample date: Chemical: Dlr:	13-MAY-16 BROMODICHLOROMETHANE (THM) 1.	Finding: Report units:	2.3 UG/L
Sample date: Chemical: Dlr:	04-MAY-16 CHLOROFORM (THM) 1.	Finding: Report units:	3.3 UG/L
Sample date: Chemical: Dlr:	04-MAY-16 TETRACHLOROETHYLENE 0.5	Finding: Report units:	0.69 UG/L
Sample date: Chemical: Dlr:	04-MAY-16 TRICHLOROETHYLENE 0.5	Finding: Report units:	0.89 UG/L
Sample date: Chemical: Dlr:	04-MAY-16 TOTAL TRIHALOMETHANES 0.	Finding: Report units:	8.4 UG/L
Sample date: Chemical: Dlr:	04-MAY-16 NITRATE + NITRITE (AS N) 0.4	Finding: Report units:	8.6 MG/L
Sample date: Chemical: Dlr:	04-MAY-16 BROMODICHLOROMETHANE (THM) 1.	Finding: Report units:	2.1 UG/L
Sample date: Chemical: Dlr:	04-MAY-16 DIBROMOCHLOROMETHANE (THM) 1.	Finding: Report units:	2.2 UG/L
Sample date: Chemical:	04-MAY-16 NITRATE (AS N)	Finding: Report units:	8.6 MG/L

04-APR-16 Sample date: Finding: 0.62 TRICHLOROETHYLENE Chemical: Report units: UG/L DIr: 0.5 Sample date: 04-APR-16 Finding: 20. Chemical: TOTAL TRIHALOMETHANES Report units: UG/L DIr: 04-APR-16 6.5 Sample date: Finding: Chemical: NITRATE + NITRITE (AS N) Report units: MG/L DIr: 0.4 Sample date: 04-APR-16 6.5 Finding: Chemical: NITRATE (AS N) Report units: MG/L DIr: 0.4

Dlr:

0.4

04-APR-16 Sample date: Finding: 5.8 Chemical: **BROMODICHLOROMETHANE (THM)** Report units: UG/L

DIr:

04-APR-16 Finding: Sample date: 2. **BROMOFORM (THM)** UG/L Chemical: Report units: DIr:

04-APR-16 Sample date: Finding: 5.9 DIBROMOCHLOROMETHANE (THM) Chemical: Report units: UG/L DIr:

Sample date: 04-APR-16 Finding: 0.61 **TETRACHLOROETHYLENE** Chemical: Report units: UG/L

DIr: 0.5

Sample date: 04-APR-16 Finding: 6. Chemical: CHLOROFORM (THM) Report units: UG/L

DIr:

09-SEP-15 Finding: Sample date: 8.0 Chemical: TOTAL TRIHALOMETHANES Report units: UG/L DIr:

09-SEP-15 Sample date: Finding: 1.5

TETRACHLOROETHYLENE Report units: Chemical: UG/L DIr: 0.5

Sample date: 09-SEP-15 Finding: 0.67

Chemical: TRICHLOROETHYLENE Report units: UG/L DIr: 0.5

Sample date: 02-SEP-15 Finding: 4.2 Chemical: **PERCHLORATE** Report units: UG/L

DIr:

Sample date: 02-SEP-15 Finding: 52. Chemical: NITRATE (AS NO3) Report units: MG/L DIr:

Sample date: 04-AUG-15 Finding: 51. Chemical: NITRATE (AS NO3) Report units: MG/L

DIr: 2.

Sample date: Chemical: Dlr:	04-AUG-15 TRICHLOROETHYLENE 0.5	Finding: Report units:	1.1 UG/L
Sample date: Chemical: Dlr:	04-AUG-15 TETRACHLOROETHYLENE 0.5	Finding: Report units:	0.71 UG/L
Sample date: Chemical: Dlr:	01-JUL-15 TRICHLOROETHYLENE 0.5	Finding: Report units:	1.2 UG/L
Sample date: Chemical: Dlr:	01-JUL-15 TETRACHLOROETHYLENE 0.5	Finding: Report units:	0.76 UG/L
Sample date: Chemical: Dlr:	01-JUL-15 NITRATE (AS NO3) 2.	Finding: Report units:	53. MG/L
Sample date: Chemical: Dlr:	01-JUN-15 TRICHLOROETHYLENE 0.5	Finding: Report units:	1.5 UG/L
Sample date: Chemical: Dlr:	01-JUN-15 TETRACHLOROETHYLENE 0.5	Finding: Report units:	0.69 UG/L
Sample date: Chemical: Dlr:	01-JUN-15 PERCHLORATE 4.	Finding: Report units:	4.7 UG/L
Sample date: Chemical: Dlr:	01-JUN-15 NITRATE (AS NO3) 2.	Finding: Report units:	56. MG/L
Sample date: Chemical: Dlr:	07-MAY-15 TOTAL DISSOLVED SOLIDS 0.	Finding: Report units:	730. MG/L
Sample date: Chemical: Dlr:	07-MAY-15 SULFATE 0.5	Finding: Report units:	150. MG/L
Sample date: Chemical: Dlr:	07-MAY-15 CHLORIDE 0.	Finding: Report units:	120. MG/L
Sample date: Chemical: Dlr:	05-AUG-14 NITRATE (AS NO3) 2.	Finding: Report units:	53. MG/L
Sample date: Chemical: Dlr:	05-AUG-14 TRICHLOROETHYLENE 0.5	Finding: Report units:	1.2 UG/L
Sample date: Chemical: Dlr:	05-AUG-14 TETRACHLOROETHYLENE 0.5	Finding: Report units:	0.98 UG/L
Sample date: Chemical:	05-AUG-14 CHLOROFORM (THM)	Finding: Report units:	3.4 UG/L

Dlr: 1. Sample date: 05-AUG-14 Finding: 2.6 DIBROMOCHLOROMETHANE (THM) UG/L Chemical: Report units: DIr: Sample date: 05-AUG-14 Finding: 1.8 Chemical: **BROMOFORM (THM)** Report units: UG/L DIr: 2.5 Sample date: 05-AUG-14 Finding: Chemical: **BROMODICHLOROMETHANE (THM)** Report units: UG/L DIr: Sample date: 05-AUG-14 Finding: 10. TOTAL TRIHALOMETHANES Chemical: Report units: UG/L DIr: 02-JUL-14 Sample date: Finding: 6.89 Chemical: PH, FIELD Report units: Not Reported DIr: 0. 02-JUL-14 Sample date: Finding: 310. ALKALINITY (TOTAL) AS CACO3 Chemical: Report units: MG/L DIr: 02-JUL-14 370. Sample date: Finding: Chemical: BICARBONATE ALKALINITY Report units: MG/L DIr: Sample date: 02-JUL-14 Finding: 564. Chemical: HARDNESS (TOTAL) AS CACO3 Report units: MG/L DIr: Sample date: 02-JUL-14 Finding: 146. Chemical: **CALCIUM** Report units: MG/L DIr: 0. 02-JUL-14 Finding: Sample date: 48.6 Chemical: MAGNESIUM Report units: MG/L DIr: 02-JUL-14 Sample date: 60. Finding: SODIUM Report units: MG/L Chemical: DIr: 0. Sample date: 02-JUL-14 Finding: 3.9 Chemical: **POTASSIUM** Report units: MG/L DIr: Sample date: 02-JUL-14 Finding: 140. Chemical: **CHLORIDE** Report units: MG/L DIr: Sample date: 02-JUL-14 Finding: 180. Chemical: SULFATE Report units: MG/L DIr: 0.5 Sample date: 02-JUL-14 Finding: 0.2 FLUORIDE (F) (NATURAL-SOURCE) Chemical: Report units: MG/L 0.1 DIr:

Sample date: Chemical: Dlr:	02-JUL-14 BARIUM 100.	Finding: Report units:	180. UG/L
Sample date: Chemical: Dlr:	02-JUL-14 IRON 100.	Finding: Report units:	1000. UG/L
Sample date: Chemical: Dlr:	02-JUL-14 ZINC 50.	Finding: Report units:	53. UG/L
Sample date: Chemical: Dlr:	02-JUL-14 TETRACHLOROETHYLENE 0.5	Finding: Report units:	1.5 UG/L
Sample date: Chemical: Dlr:	02-JUL-14 TRICHLOROETHYLENE 0.5	Finding: Report units:	1.2 UG/L
Sample date: Chemical: Dlr:	02-JUL-14 TOTAL DISSOLVED SOLIDS 0.	Finding: Report units:	920. MG/L
Sample date: Chemical: Dlr:	02-JUL-14 LANGELIER INDEX @ 60 C 0.	Finding: Report units:	0.517 Not Reported
Sample date: Chemical: DIr:	02-JUL-14 NITRATE (AS NO3) 2.	Finding: Report units:	57. MG/L
Sample date: Chemical: DIr:	02-JUL-14 TURBIDITY, LABORATORY 0.1	Finding: Report units:	2.7 NTU
Sample date: Chemical: Dlr:	02-JUL-14 AGGRSSIVE INDEX (CORROSIVITY) 0.	Finding: Report units:	11.9 Not Reported
Sample date: Chemical: Dlr:	02-JUL-14 SPECIFIC CONDUCTANCE 0.	Finding: Report units:	1500. US
Sample date: Chemical: Dlr:	02-JUL-14 COLOR 0.	Finding: Report units:	3. UNITS
Sample date: Chemical: Dlr:	02-JUL-14 SOURCE TEMPERATURE C 0.	Finding: Report units:	18.8 C
Sample date: Chemical: Report units:	02-JUL-14 RADIUM, TOTAL, MDA95-NTNC ONLY, BY PCI/L	Finding: 7903.0 Dlr:	0.418 0.
Sample date: Chemical: Dlr:	02-JUL-14 RA-226 OR TOTAL RA BY 903.0 C.E. 0.	Finding: Report units:	0.124 PCI/L
Sample date: Chemical:	02-JUL-14 RADIUM 228 MDA95	Finding: Report units:	0.2 PCI/L

DIr:	0.		
Sample date: Chemical: Dlr:	02-JUL-14 RADIUM 228 COUNTING ERROR 0.	Finding: Report units:	0.562 PCI/L
Sample date: Chemical: Dlr:	04-JUN-14 TRICHLOROETHYLENE 0.5	Finding: Report units:	2.1 UG/L
Sample date: Chemical: Dlr:	04-JUN-14 NITRATE (AS NO3) 2.	Finding: Report units:	52. MG/L
Sample date: Chemical: Dlr:	04-JUN-14 TETRACHLOROETHYLENE 0.5	Finding: Report units:	1.3 UG/L
Sample date: Chemical: Dlr:	07-MAY-14 PERCHLORATE 4.	Finding: Report units:	4.2 UG/L
Sample date: Chemical: Dlr:	07-MAY-14 TRICHLOROETHYLENE 0.5	Finding: Report units:	2. UG/L
Sample date: Chemical: Dlr:	07-MAY-14 TETRACHLOROETHYLENE 0.5	Finding: Report units:	1.5 UG/L
Sample date: Chemical: Dlr:	03-SEP-13 PERCHLORATE 4.	Finding: Report units:	4.6 UG/L
Sample date: Chemical: Dlr:	06-AUG-13 TETRACHLOROETHYLENE 0.5	Finding: Report units:	1.5 UG/L
Sample date: Chemical: Dlr:	06-AUG-13 NITRATE (AS NO3) 2.	Finding: Report units:	53. MG/L
Sample date: Chemical: Dlr:	06-AUG-13 CHROMIUM, HEXAVALENT 1.	Finding: Report units:	1.6 UG/L
Sample date: Chemical: Dlr:	06-AUG-13 TRICHLOROETHYLENE 0.5	Finding: Report units:	1.3 UG/L
Sample date: Chemical: Dlr:	02-JUL-13 PERCHLORATE 4.	Finding: Report units:	4.1 UG/L
Sample date: Chemical: Dlr:	02-JUL-13 TRICHLOROETHYLENE 0.5	Finding: Report units:	1.5 UG/L
Sample date: Chemical: Dlr:	02-JUL-13 NITRATE (AS NO3) 2.	Finding: Report units:	52. MG/L

Sample date: Chemical: Dlr:	02-JUL-13 TETRACHLOROETHYLENE 0.5	Finding: Report units:	2. UG/L
Sample date: Chemical: Dlr:	10-JUN-13 TRICHLOROETHYLENE 0.5	Finding: Report units:	1.3 UG/L
Sample date: Chemical: Dlr:	10-JUN-13 TETRACHLOROETHYLENE 0.5	Finding: Report units:	1.4 UG/L
Sample date: Chemical: Dlr:	10-JUN-13 CHLOROFORM (THM) 1.	Finding: Report units:	1.2 UG/L
Sample date: Chemical: Dlr:	10-JUN-13 NITRATE (AS NO3) 2.	Finding: Report units:	50. MG/L
Sample date: Chemical: Dlr:	07-MAY-13 DIBROMOCHLOROMETHANE (THM) 1.	Finding: Report units:	1.2 UG/L
Sample date: Chemical: Dlr:	07-MAY-13 BROMODICHLOROMETHANE (THM) 1.	Finding: Report units:	1.4 UG/L
Sample date: Chemical: DIr:	07-MAY-13 CHLOROFORM (THM) 1.	Finding: Report units:	2.2 UG/L
Sample date: Chemical: Dlr:	07-MAY-13 NITRATE (AS NO3) 2.	Finding: Report units:	47. MG/L
Sample date: Chemical: Dlr:	07-MAY-13 TRICHLOROETHYLENE 0.5	Finding: Report units:	1.7 UG/L
Sample date: Chemical: Dlr:	07-MAY-13 TETRACHLOROETHYLENE 0.5	Finding: Report units:	1.3 UG/L
Sample date: Chemical: Dlr:	01-MAY-13 NITRATE + NITRITE (AS N) 0.4	Finding: Report units:	10000. MG/L
Sample date: Chemical: Dlr:	01-MAY-13 TOTAL TRIHALOMETHANES 0.	Finding: Report units:	6.4 UG/L
Sample date: Chemical: Dlr:	01-MAY-13 NITRATE (AS NO3) 2.	Finding: Report units:	44. MG/L
Sample date: Chemical: Dlr:	01-MAY-13 TRICHLOROETHYLENE 0.5	Finding: Report units:	1.3 UG/L
Sample date: Chemical:	01-MAY-13 TETRACHLOROETHYLENE	Finding: Report units:	1. UG/L

Dlr: 0.5 Sample date: 01-MAY-13 Finding: 3.6 CHLOROFORM (THM) Chemical: Report units: UG/L DIr: Sample date: 01-MAY-13 Finding: 4.2 Chemical: **PERCHLORATE** Report units: UG/L DIr: 01-MAY-13 Sample date: Finding: 2. Chemical: **BROMODICHLOROMETHANE (THM)** Report units: UG/L DIr: Sample date: 04-JAN-13 53. Finding: Chemical: NITRATE (AS NO3) Report units: MG/L DIr: 04-JAN-13 Sample date: Finding: 100. **CHLORIDE** Chemical: Report units: MG/L DIr: 04-JAN-13 Finding: Sample date: 140. **SULFATE** Chemical: Report units: MG/L DIr: 0.5 04-JAN-13 Sample date: Finding: 740. TOTAL DISSOLVED SOLIDS Chemical: Report units: MG/L DIr: Sample date: 04-JAN-13 Finding: 12000. Chemical: NITRATE + NITRITE (AS N) Report units: MG/L DIr: 0.4 Sample date: 02-OCT-12 Finding: 100. **CHLORIDE** Chemical: Report units: MG/L DIr: 0. 02-OCT-12 Finding: Sample date: 13000. Chemical: NITRATE + NITRITE (AS N) Report units: MG/L DIr: 0.4 Sample date: 02-OCT-12 0.94 Finding: TOTAL TRIHALOMETHANES Report units: UG/L Chemical: DIr: Sample date: 02-OCT-12 Finding: 140. Chemical: **SULFATE** Report units: MG/L DIr: 0.5 Sample date: 02-OCT-12 Finding: 1.8 Chemical: **TETRACHLOROETHYLENE** Report units: UG/L DIr: 0.5 Sample date: 02-OCT-12 Finding: 1.5 TRICHLOROETHYLENE Chemical: Report units: UG/L DIr: 0.5 Sample date: 02-OCT-12 Finding: 56. Chemical: NITRATE (AS NO3) Report units: MG/L

DIr:

2.

Sample date: Chemical: Dlr:	02-OCT-12 PERCHLORATE 4.	Finding: Report units:	4.9 UG/L
Sample date: Chemical: Dlr:	05-SEP-12 NITRATE (AS NO3) 2.	Finding: Report units:	58. MG/L
Sample date: Chemical: Dlr:	05-SEP-12 TOTAL TRIHALOMETHANES 0.	Finding: Report units:	0.9 UG/L
Sample date: Chemical: Dlr:	05-SEP-12 NITRATE + NITRITE (AS N) 0.4	Finding: Report units:	13000. MG/L
Sample date: Chemical: Dlr:	05-SEP-12 PERCHLORATE 4.	Finding: Report units:	4.5 UG/L
Sample date: Chemical: Dlr:	05-SEP-12 TRICHLOROETHYLENE 0.5	Finding: Report units:	1.7 UG/L
Sample date: Chemical: Dlr:	05-SEP-12 TETRACHLOROETHYLENE 0.5	Finding: Report units:	2.2 UG/L
Sample date: Chemical: Dlr:	02-AUG-12 NITRATE (AS NO3) 2.	Finding: Report units:	58. MG/L
Sample date: Chemical: Dlr:	02-AUG-12 TETRACHLOROETHYLENE 0.5	Finding: Report units:	2. UG/L
Sample date: Chemical: Dlr:	02-AUG-12 PERCHLORATE 4.	Finding: Report units:	4.4 UG/L
Sample date: Chemical: Dlr:	02-AUG-12 TRICHLOROETHYLENE 0.5	Finding: Report units:	1.6 UG/L
Sample date: Chemical: Dlr:	05-JUL-12 NITRATE (AS NO3) 2.	Finding: Report units:	57. MG/L
Sample date: Chemical: Dlr:	05-JUL-12 TETRACHLOROETHYLENE 0.5	Finding: Report units:	1.8 UG/L
Sample date: Chemical: Dlr:	05-JUL-12 TRICHLOROETHYLENE 0.5	Finding: Report units:	1.5 UG/L
Sample date: Chemical: Dlr:	02-JUL-12 PERCHLORATE 4.	Finding: Report units:	4.5 UG/L
Sample date: Chemical:	07-JUN-12 PERCHLORATE	Finding: Report units:	4.3 UG/L

DIr: 4.

Sample date: 07-JUN-12 Finding:

Chemical: TRICHLOROETHYLENE Report units: UG/L

Dlr: 0.5

Sample date: 07-JUN-12 Finding: 57. Chemical: NITRATE (AS NO3) Report units: MG/L

Dlr: 2.

Sample date: 07-JUN-12 Finding: 2.

Chemical: TETRACHLOROETHYLENE Report units: UG/L

DIr: 0.5

Sample date: 23-MAY-12 Finding: 2.4

Chemical: TRICHLOROETHYLENE Report units: UG/L

Dlr: 0.5

Sample date: 23-MAY-12 Finding: 1.6

Chemical: TETRACHLOROETHYLENE Report units: UG/L DIr: 0.5

Sample date: 23-MAY-12 Finding: 4.5 Chemical: PERCHLORATE Report units: UG/L

DIr: 4.

Lower

Sample date: 23-MAY-12 Finding: 62.

Chemical: NITRATE (AS NO3) Report units: MG/L DIr: 2.

Seq: 500 Prim sta c: 01N/13W-01J01 S

 Frds no:
 1910054004
 County:
 19

 District:
 07
 User id:
 4TH

 System no:
 1910054
 Water type:
 G

Source nam: WELL 06 - ABANDONED Station ty: WELL/AMBNT/MUN/INTAKE/SUPPLY

1181100.0 341200.0 Longitude: Latitude: Status: Precision: 8 AB Not Reported Comment 2: Not Reported Comment 1: Comment 3: Not Reported Comment 4: Not Reported

Comment 5: Not Reported Comment 6: Not Reported Comment 7: Not Reported

System no: 1910054 System nam: LA CANADA IRRIGATION DIST.

Hqname: Not Reported Address: P.O. BOX 39

 City:
 LA CANADA
 State:
 CA

 Zip:
 91012
 Zip ext:
 0039

 Pop serv:
 9300
 Connection:
 2830

Area serve: LA CANADA -FLINTRDG

1.8

evation			Database	EDR ID Number
) ist 4 - 1/2 Mile ower			CA WELLS	449
Seq:	449	Prim sta c:	01N/12W-0	6M05 S
Frds no:	1910054002	County:	19	
District:	07	User id:	4TH	
System no:	1910054	Water type:	G	
Source nam:	WELL 01	Station ty:	WELL/AMB	NT/MUN/INTAKE/SUPPL
Latitude:	341200.0	Longitude:	1181100.0	
Precision:	8	Status:	AR	
Comment 1:	Not Reported	Comment 2:	Not Reporte	
Comment 3:	Not Reported	Comment 4:	Not Reporte	
Comment 5: Comment 7:	Not Reported Not Reported	Comment 6:	Not Reporte	ea
System no:	1910054	System nam:	1 A CANAD	A IRRIGATION DIST.
Haname:	Not Reported	Address:	P.O. BOX 3	
City:	LA CANADA	State:	CA	19
Zip:	91012	Zip ext:	0039	
Pop serv:	9300	Connection:	2830	
Area serve:	LA CANADA -FLINTRDG	0000	2000	
Sample date:	06-SEP-16	Finding:	6.3	
Chemical:	TURBIDITY, LABORATORY	Report units:	NTU	
DIr:	0.1			
Sample date:	06-SEP-16	Finding:	0.81	
Chemical: Dlr:	TETRACHLOROETHYLENE 0.5	Report units:	UG/L	
Sample date:	06-SEP-16	Finding:	1.2	
Chemical:	TRICHLOROETHYLENE	Report units:	UG/L	
DIr:	0.5	.,		
Sample date:	06-SEP-16	Finding:	1.4	
Chemical: Dlr:	NITRATE (AS N) 0.4	Report units:	MG/L	
		<u> </u>	0.40	
Sample date:	06-SEP-16	Finding: Report units:	640.	
Chemical: Dlr:	IRON 100.	Report units.	UG/L	
Sample date:	06-SEP-16	Finding:	56.	
Chemical:	MANGANESE	Report units:	UG/L	
DIr:	20.	.,		
Sample date:	06-JUN-16	Finding:	76.	
Chemical:	MANGANESE	Report units:	UG/L	
DIr:	20.			
Sample date:	06-JUN-16	Finding:	1400.	
Chemical:	IRON	Report units:	UG/L	
DIr:	100.	-		
Sample date:	06-JUN-16	Finding:	1.4	
Chemical:	BROMODICHLOROMETHANE (THM)	Report units:	UG/L	

Sample date: Chemical: Dlr:	06-JUN-16 DIBROMOCHLOROMETHANE (THM) 1.	Finding: Report units:	1.2 UG/L
Sample date: Chemical: Dlr:	06-JUN-16 CHLOROFORM (THM) 1.	Finding: Report units:	3.9 UG/L
Sample date: Chemical: Dlr:	06-JUN-16 TETRACHLOROETHYLENE 0.5	Finding: Report units:	0.55 UG/L
Sample date: Chemical: Dlr:	06-JUN-16 TURBIDITY, LABORATORY 0.1	Finding: Report units:	18. NTU
Sample date: Chemical: Dlr:	06-JUN-16 TOTAL TRIHALOMETHANES 0.	Finding: Report units:	6.5 UG/L
Sample date: Chemical: Dlr:	06-JUN-16 TRICHLOROETHYLENE 0.5	Finding: Report units:	0.56 UG/L
Sample date: Chemical: Dlr:	18-APR-16 TOTAL TRIHALOMETHANES 0.	Finding: Report units:	6.1 UG/L
Sample date: Chemical: Dlr:	18-APR-16 TURBIDITY, LABORATORY 0.1	Finding: Report units:	6. NTU
Sample date: Chemical: Dlr:	18-APR-16 TRICHLOROETHYLENE 0.5	Finding: Report units:	0.8 UG/L
Sample date: Chemical: Dlr:	18-APR-16 CHLOROFORM (THM) 1.	Finding: Report units:	3.2 UG/L
Sample date: Chemical: Dlr:	18-APR-16 DIBROMOCHLOROMETHANE (THM) 1.	Finding: Report units:	1.5 UG/L
Sample date: Chemical: Dlr:	18-APR-16 BROMODICHLOROMETHANE (THM) 1.	Finding: Report units:	1.4 UG/L
Sample date: Chemical: Dlr:	18-APR-16 MANGANESE 20.	Finding: Report units:	79. UG/L
Sample date: Chemical: Dlr:	18-APR-16 IRON 100.	Finding: Report units:	430. UG/L
Sample date: Chemical: Dlr:	18-APR-16 CHLORIDE 0.	Finding: Report units:	94. MG/L
Sample date: Chemical:	18-APR-16 SODIUM	Finding: Report units:	65. MG/L

Dlr: 0.

Sample date: 21-MAR-16 Finding: 3.3 **POTASSIUM** Report units: Chemical: MG/L

DIr: 0.

Sample date: 21-MAR-16 Finding: 94. Chemical: MANGANESE Report units: UG/L

DIr: 20.

21-MAR-16 Sample date: Finding: 34. Chemical: **MAGNESIUM** Report units: MG/L

DIr:

Sample date: 21-MAR-16 Finding: 73. Report units: MG/L

CALCIUM Chemical: DIr:

21-MAR-16 220. Sample date: Finding:

BICARBONATE ALKALINITY Chemical: Report units: MG/L DIr:

21-MAR-16 Sample date: Finding: 180.

ALKALINITY (TOTAL) AS CACO3 Chemical: Report units: MG/L DIr:

21-MAR-16 Sample date: Finding: 8.1

Chemical: PH, LABORATORY Report units: Not Reported

DIr:

Sample date: 21-MAR-16 Finding: 840.

SPECIFIC CONDUCTANCE Chemical: Report units: US

DIr:

Sample date: 21-MAR-16 Finding: 7.5 Chemical: COLOR Report units: **UNITS** DIr: 0.

21-MAR-16 Sample date: Finding: 120.

BORON Chemical: Report units: UG/L DIr: 100.

Sample date: 21-MAR-16 0.32 Finding:

FLUORIDE (F) (NATURAL-SOURCE) Report units: Chemical: MG/L DIr:

Sample date: 21-MAR-16 Finding: 160. Chemical: **SULFATE** Report units: MG/L

DIr: 0.5 Sample date: 21-MAR-16 90. Finding:

Chemical: CHLORIDE Report units: MG/L DIr: 0.

Sample date: 21-MAR-16 Finding: 510.

Chemical: **IRON** Report units: UG/L 100. DIr:

Sample date: 21-MAR-16 Finding: 5.6

TOTAL TRIHALOMETHANES Report units: Chemical: UG/L DIr: 0.

Sample date:	21-MAR-16	Finding:	6.6
Chemical: Dlr:	TURBIDITY, LABORATORY 0.1	Report units:	NTU
Sample date: Chemical: Dlr:	21-MAR-16 TOTAL DISSOLVED SOLIDS 0.	Finding: Report units:	510. MG/L
Sample date: Chemical: Dlr:	21-MAR-16 TRICHLOROETHYLENE 0.5	Finding: Report units:	1.2 UG/L
Sample date: Chemical: Dlr:	21-MAR-16 FOAMING AGENTS (MBAS) 0.	Finding: Report units:	0.21 MG/L
Sample date: Chemical: Dlr:	21-MAR-16 TETRACHLOROETHYLENE 0.5	Finding: Report units:	0.9 UG/L
Sample date: Chemical: Dlr:	21-MAR-16 CHLOROFORM (THM) 1.	Finding: Report units:	2.9 UG/L
Sample date: Chemical: Dlr:	21-MAR-16 DIBROMOCHLOROMETHANE (THM) 1.	Finding: Report units:	1.3 UG/L
Sample date: Chemical: Dlr:	21-MAR-16 BROMODICHLOROMETHANE (THM) 1.	Finding: Report units:	1.4 UG/L
Sample date: Chemical: DIr:	21-MAR-16 SODIUM 0.	Finding: Report units:	54. MG/L
Sample date: Chemical: DIr:	30-DEC-15 NITRATE (AS N) 0.4	Finding: Report units:	12. MG/L
Sample date: Chemical: Dlr:	14-DEC-15 NITRATE (AS NO3) 2.	Finding: Report units:	53. MG/L
Sample date: Chemical: DIr:	14-DEC-15 TRICHLOROETHYLENE 0.5	Finding: Report units:	1.6 UG/L
Sample date: Chemical: Dlr:	14-DEC-15 TETRACHLOROETHYLENE 0.5	Finding: Report units:	1.1 UG/L
Sample date: Chemical: DIr:	14-DEC-15 NITRATE (AS N) 0.4	Finding: Report units:	12. MG/L
Sample date: Chemical: DIr:	21-SEP-15 NITRATE (AS NO3) 2.	Finding: Report units:	37. MG/L
Sample date: Chemical:	14-SEP-15 TETRACHLOROETHYLENE	Finding: Report units:	1. UG/L

14-SEP-15 Sample date: Finding: 52. MG/L Chemical: NITRATE (AS NO3) Report units: DIr: Sample date: 14-SEP-15 Finding: 1.1 Chemical: TRICHLOROETHYLENE Report units: UG/L DIr: 0.5 09-JUN-15 Sample date: Finding: 53. Chemical: NITRATE (AS NO3) Report units: MG/L DIr: Sample date: 01-JUN-15 Finding: 1.6 TRICHLOROETHYLENE Chemical: Report units: UG/L DIr: 0.5 01-JUN-15 Sample date: Finding: 1.2 TETRACHLOROETHYLENE Chemical: Report units: UG/L DIr: 0.5 01-JUN-15 Sample date: Finding: 52. MG/L Chemical: NITRATE (AS NO3) Report units: DIr: 16-MAR-15 Sample date: Finding: Chemical: **TETRACHLOROETHYLENE** Report units: UG/L DIr: Sample date: 16-MAR-15 Finding: 43. Chemical: NITRATE (AS NO3) Report units: MG/L DIr: Sample date: 16-MAR-15 Finding: 2. Chemical: TRICHLOROETHYLENE Report units: UG/L DIr: 0.5 22-DEC-14 Finding: Sample date: 1.5

Sample date: 22-DEC-14 Finding: Chemical: NITRATE (AS NO3) Report units:

Report units:

TETRACHLOROETHYLENE

0.5

Dlr: 2.

Chemical:

DIr:

Dlr:

0.5

Sample date: 22-DEC-14 Finding: 2.2 Chemical: TRICHLOROETHYLENE Report units: UG/L

Dlr: 0.5

Sample date: 26-SEP-14 Finding: 43. Chemical: NITRATE (AS NO3) Report units: MG/L

DIr: 2.

Sample date: 22-SEP-14 Finding: 1.3 Chemical: TETRACHLOROETHYLENE Report units: UG/L

Dlr: 0.5

Sample date: 22-SEP-14 Finding: 1.9 Chemical: TRICHLOROETHYLENE Report units: UG/L

Dir: 0.5

UG/L

55.

MG/L

Sample date: Chemical: Dlr:	22-SEP-14 NITRATE (AS NO3) 2.	Finding: Report units:	55. MG/L
Sample date: Chemical: Dlr:	23-JUN-14 TRICHLOROETHYLENE 0.5	Finding: Report units:	0.6 UG/L
Sample date: Chemical: Dlr:	23-JUN-14 NITRATE (AS NO3) 2.	Finding: Report units:	43. MG/L
Sample date: Chemical: Dlr:	17-MAR-14 NITRATE (AS NO3) 2.	Finding: Report units:	44. MG/L
Sample date: Chemical: Dlr:	17-MAR-14 TETRACHLOROETHYLENE 0.5	Finding: Report units:	0.87 UG/L
Sample date: Chemical: Dlr:	17-MAR-14 TRICHLOROETHYLENE 0.5	Finding: Report units:	1.9 UG/L
Sample date: Chemical: Dlr:	15-JAN-14 NITRATE (AS NO3) 2.	Finding: Report units:	44. MG/L
Sample date: Chemical: Dlr:	22-DEC-13 RADIUM 228 COUNTING ERROR 0.	Finding: Report units:	0.655 PCI/L
Sample date: Chemical: Dlr:	22-DEC-13 RA-226 OR TOTAL RA BY 903.0 C.E. 0.	Finding: Report units:	0.166 PCI/L
Sample date: Chemical: Dlr:	22-DEC-13 URANIUM MDA95 0.	Finding: Report units:	0.88 PCI/L
Sample date: Chemical: Dlr:	22-DEC-13 GROSS ALPHA MDA95 0.	Finding: Report units:	2.1 PCI/L
Sample date: Chemical: Dlr:	22-DEC-13 URANIUM COUNTING ERROR 0.	Finding: Report units:	1.2 PCI/L
Sample date: Chemical: Dlr:	22-DEC-13 NITRATE (AS NO3) 2.	Finding: Report units:	49. MG/L
Sample date: Chemical: Dlr:	22-DEC-13 TRICHLOROETHYLENE 0.5	Finding: Report units:	2.2 UG/L
Sample date: Chemical: Dlr:	22-DEC-13 TETRACHLOROETHYLENE 0.5	Finding: Report units:	0.89 UG/L
Sample date: Chemical:	22-DEC-13 URANIUM (PCI/L)	Finding: Report units:	7.9 PCI/L

1. Sample date: 22-DEC-13 Finding: 3.4 **GROSS ALPHA COUNTING ERROR** PCI/L Chemical: Report units:

DIr:

Dlr:

Sample date: 22-DEC-13 Finding: 8.5e-002 Chemical: RADIUM 228 Report units: PCI/L

DIr:

22-DEC-13 Sample date: Finding: 0.418

Chemical: RADIUM, TOTAL, MDA95-NTNC ONLY, BY 903.0 Report units: PCI/L DIr:

0.

Finding: 22-DEC-13 0.2 Sample date: RADIUM 228 MDA95 Chemical: Report units: PCI/L

DIr:

03-SEP-13 0.72 Sample date: Finding: Chemical: **TETRACHLOROETHYLENE** Report units: UG/L

DIr: 0.5

03-SEP-13 Finding: Sample date: 1.9 UG/L Report units:

TRICHLOROETHYLENE Chemical:

0.5 DIr:

03-SEP-13 37. Sample date: Finding: Chemical: NITRATE (AS NO3) Report units: MG/L

DIr:

Sample date: 10-JUN-13 Finding: 42. NITRATE (AS NO3) Report units: MG/L

Chemical: DIr:

Sample date: 10-JUN-13 Finding: 1.7 TRICHLOROETHYLENE Report units: UG/L

Chemical: DIr: 0.5

10-JUN-13 Finding: Sample date: 0.62

Chemical: **TETRACHLOROETHYLENE** Report units: UG/L

DIr: 0.5

08-APR-13 Sample date: Finding: 41. Report units: MG/L Chemical: NITRATE (AS NO3)

DIr:

Sample date: 11-MAR-13 Finding: 0.7

Chemical: LANGELIER INDEX @ 60 C Report units: Not Reported

DIr:

Sample date: 11-MAR-13 Finding: 0.1 LANGELIER INDEX AT SOURCE TEMP.

Chemical: Report units: Not Reported

DIr: 0.

Sample date: 11-MAR-13 Finding: 8.0 TURBIDITY, LABORATORY Chemical: Report units: NTU

DIr: 0.1

Sample date: 11-MAR-13 Finding: 11.94

AGGRSSIVE INDEX (CORROSIVITY) Chemical: Report units: Not Reported

DIr: 0.

Sample date: Chemical: Dlr:	11-MAR-13 NITRATE + NITRITE (AS N) 0.4	Finding: Report units:	12000. MG/L
Sample date: Chemical: Dlr:	11-MAR-13 PERCHLORATE 4.	Finding: Report units:	4.9 UG/L
Sample date: Chemical: Dlr:	11-MAR-13 TOTAL DISSOLVED SOLIDS 0.	Finding: Report units:	590. MG/L
Sample date: Chemical: Dlr:	11-MAR-13 TRICHLOROETHYLENE 0.5	Finding: Report units:	2.2 UG/L
Sample date: Chemical: Dlr:	11-MAR-13 FOAMING AGENTS (MBAS) 0.	Finding: Report units:	0.13 MG/L
Sample date: Chemical: Dlr:	11-MAR-13 TETRACHLOROETHYLENE 0.5	Finding: Report units:	0.83 UG/L
Sample date: Chemical: Dlr:	11-MAR-13 VANADIUM 3.	Finding: Report units:	7. UG/L
Sample date: Chemical: Dlr:	11-MAR-13 IRON 100.	Finding: Report units:	120. UG/L
Sample date: Chemical: Dlr:	11-MAR-13 FLUORIDE (F) (NATURAL-SOURCE) 0.1	Finding: Report units:	0.33 MG/L
Sample date: Chemical: Dlr:	11-MAR-13 SULFATE 0.5	Finding: Report units:	110. MG/L
Sample date: Chemical: Dlr:	11-MAR-13 CHLORIDE 0.	Finding: Report units:	76. MG/L
Sample date: Chemical: Dlr:	11-MAR-13 POTASSIUM 0.	Finding: Report units:	2.9 MG/L
Sample date: Chemical: Dlr:	11-MAR-13 SODIUM 0.	Finding: Report units:	40. MG/L
Sample date: Chemical: Dlr:	11-MAR-13 MAGNESIUM 0.	Finding: Report units:	30. MG/L
Sample date: Chemical: Dlr:	11-MAR-13 CALCIUM 0.	Finding: Report units:	90. MG/L
Sample date: Chemical:	11-MAR-13 HARDNESS (TOTAL) AS CACO3	Finding: Report units:	350. MG/L

DIr: 0.

Sample date: 11-MAR-13 Finding: 250. Chemical: BICARBONATE ALKALINITY Report units: MG/L

Dlr: 0.

Sample date: 11-MAR-13 Finding: 200. Chemical: ALKALINITY (TOTAL) AS CACO3 Report units: MG/L

Dlr: 0

Sample date: 11-MAR-13 Finding: 7.3

Chemical: PH, LABORATORY Report units: Not Reported

Dlr: 0.

Sample date: 11-MAR-13 Finding: 910.

Chemical: SPECIFIC CONDUCTANCE Report units: US DIr: 0.

Sample date: 11-MAR-13 Finding: 20.

Chemical: SOURCE TEMPERATURE C Report units: C DIr: 0.

Sample date: 11-MAR-13 Finding: 51.

Chemical: NITRATE (AS NO3) Report units: MG/L DIr: 2.

Sample date: 28-JAN-13 Finding: 43. Chemical: NITRATE (AS NO3) Report units: MG/L

Dlr: 2.

Sample date: 26-DEC-12 Finding: 2.

Chemical: TRICHLOROETHYLENE Report units: UG/L

DIr: 0.5

Sample date: 26-DEC-12 Finding: 0.62

Chemical: TETRACHLOROETHYLENE Report units: UG/L DIr: 0.5

Sample date: 26-DEC-12 Finding: 44.
Chemical: NITRATE (AS NO3) Report units: MG/L

Chemical: NTRATE (AS NO3) Report units: MG/L
Dir: 2.

Sample date: 24-SEP-12 Finding: 0.77

Chemical: TETRACHLOROETHYLENE Report units: UG/L DIr: 0.5

Sample date: 24-SEP-12 Finding: 46.
Chemical: NITRATE (AS NO3) Report units: MG/L

Chemical: NTRATE (AS NO3) Report units: MG/L
DIr: 2.

Sample date: 24-SEP-12 Finding: 2.2

Chemical: TRICHLOROETHYLENE Report units: UG/L DIr: 0.5

Sample date: 27-AUG-12 Finding: 4.7

Chemical: PERCHLORATE Report units: UG/L DIr: 4.

Sample date: 30-JUN-12 Finding: 0.8

Chemical: TETRACHLOROETHYLENE Report units: UG/L DIr: 0.5

Sample date: 30-JUN-12 Finding: 1.9
Chemical: TRICHLOROETHYLENE Report units: UG/L

Dlr: 0.5

Sample date: 26-MAR-12 Finding: 1.7
Chemical: TRICHLOROETHYLENE Report units: UG/L

Dlr: 0.5

Sample date: 26-MAR-12 Finding: 0.56 Chemical: TETRACHLOROETHYLENE Report units: UG/L

Dlr: 0.5

Sample date: 26-MAR-12 Finding: 41. Chemical: NITRATE (AS NO3) Report units: MG/L

DIr: 2.

B10
East CA WELLS 446
1/4 - 1/2 Mile

Lower

 Seq:
 446
 Prim sta c:
 01N/12W-06M01 S

 Frds no:
 1910166004
 County:
 19

 District:
 07
 User id:
 4TH

 System no:
 1910166
 Water type:
 G

Source nam: WELL 03 Station ty: WELL/AMBNT/MUN/INTAKE/SUPPLY

 Latitude:
 341200.0
 Longitude:
 1181100.0

 Precision:
 8
 Status:
 AR

Comment 1: Not Reported Comment 2: Not Reported Comment 3: Not Reported Comment 4: Not Reported Comment 5: Not Reported Comment 6: Not Reported

Comment 7: Not Reported

System no: 1910166 System nam: VALLEY WATER CO.

Hqname: Not Reported Address: 4524 HAMPTON RD,BOX 706

City: LA CANADA FLINTRIGE State: CA

Zip:91011Zip ext:Not ReportedPop serv:13000Connection:3505

Area serve: Not Reported

Sample date: 12-MAR-18 Finding: 630.

Chemical: TOTAL DISSOLVED SOLIDS Report units: MG/L

Dlr: 0.

Sample date: 12-MAR-18 Finding: 130.
Chemical: SULFATE Report units: MG/L

Dlr: 0.5

Sample date: 12-MAR-18 Finding: 94.
Chemical: CHLORIDE Report units: MG/L

Dir: 0.

Sample date: 12-MAR-18 Finding: 9.2

Chemical: NITRATE (AS N) Report units: MG/L DIr: 0.4

Sample date: 12-MAR-18 Finding: 9.2

Chemical: NITRATE + NITRITE (AS N) Report units: MG/L DIr: 0.4

Sample date: 02-AUG-17 Finding: 8.4

NITRATE (AS N) MG/L Chemical: Report units: DIr: 0.4 13-JUL-17 Sample date: Finding: 11.9 AGGRSSIVE INDEX (CORROSIVITY) Chemical: Report units: Not Reported DIr: Sample date: 13-JUL-17 Finding: 12. TOTAL TRIHALOMETHANES UG/L Chemical: Report units: DIr: Sample date: 13-JUL-17 Finding: 2.6 Chemical: TURBIDITY, LABORATORY Report units: NTU DIr: 0.1 13-JUL-17 Sample date: Finding: 1.4 Chemical: **MERCURY** Report units: UG/L DIr: 1. Sample date: 13-JUL-17 Finding: 0.125 Chemical: LANGELIER INDEX AT SOURCE TEMP. Report units: Not Reported DIr: 13-JUL-17 Sample date: Finding: 0.571 Chemical: LANGELIER INDEX @ 60 C Report units: Not Reported DIr: Sample date: 13-JUL-17 450. Finding: Chemical: TOTAL DISSOLVED SOLIDS Report units: MG/L DIr: Sample date: 13-JUL-17 Finding: 4.4 Chemical: CHLOROFORM (THM) Report units: UG/L DIr: Sample date: 13-JUL-17 Finding: 2.7 DIBROMOCHLOROMETHANE (THM) Chemical: Report units: UG/L DIr: 1. Sample date: 13-JUL-17 Finding: 3.8 Chemical: **BROMODICHLOROMETHANE (THM)** Report units: UG/L Dlr: 13-JUL-17 420. Sample date: Finding: Chemical: **IRON** Report units: UG/L 100. Finding: Sample date: 13-JUL-17 1.4 Chemical: CHROMIUM, HEXAVALENT Report units: UG/L DIr: Sample date: 13-JUL-17 Finding: 0.37 FLUORIDE (F) (NATURAL-SOURCE) Chemical: Report units: MG/L DIr: 13-JUL-17 Sample date: Finding: 81. Chemical: Report units: **SULFATE** MG/L DIr: 0.5 Sample date: 13-JUL-17 Finding: 58. Chemical: **CHLORIDE** Report units: MG/L

DIr:

0.

Sample date: Chemical: Dlr:	13-JUL-17 POTASSIUM 0.	Finding: Report units:	2.4 MG/L
Sample date: Chemical: Dlr:	13-JUL-17 SODIUM 0.	Finding: Report units:	35. MG/L
Sample date: Chemical: Dlr:	13-JUL-17 MAGNESIUM 0.	Finding: Report units:	22.5 MG/L
Sample date: Chemical: Dlr:	13-JUL-17 CALCIUM 0.	Finding: Report units:	67.2 MG/L
Sample date: Chemical: Dlr:	13-JUL-17 HARDNESS (TOTAL) AS CACO3 0.	Finding: Report units:	261. MG/L
Sample date: Chemical: Dlr:	13-JUL-17 NITRATE (AS N) 0.4	Finding: Report units:	7. MG/L
Sample date: Chemical: Dlr:	13-JUL-17 BICARBONATE ALKALINITY 0.	Finding: Report units:	200. MG/L
Sample date: Chemical: Dlr:	13-JUL-17 ALKALINITY (TOTAL) AS CACO3 0.	Finding: Report units:	160. MG/L
Sample date: Chemical: Dlr:	13-JUL-17 PH, LABORATORY 0.	Finding: Report units:	7.48 Not Reported
Chemical:	PH, LABORATORY		-
Chemical: DIr: Sample date: Chemical:	PH, LABORATORY 0. 13-JUL-17 SPECIFIC CONDUCTANCE	Report units: Finding:	Not Reported 710.
Chemical: DIr: Sample date: Chemical: DIr: Sample date: Chemical:	PH, LABORATORY 0. 13-JUL-17 SPECIFIC CONDUCTANCE 0. 13-JUL-17 SOURCE TEMPERATURE C	Report units: Finding: Report units: Finding:	Not Reported 710. US 25.
Chemical: DIr: Sample date: Chemical: DIr: Sample date: Chemical: DIr: Sample date: Chemical: Chemical:	PH, LABORATORY 0. 13-JUL-17 SPECIFIC CONDUCTANCE 0. 13-JUL-17 SOURCE TEMPERATURE C 0. 02-JUN-17 TETRACHLOROETHYLENE	Report units: Finding: Report units: Finding: Report units: Finding: Finding:	Not Reported 710. US 25. C
Chemical: DIr: Sample date: Chemical: DIr:	PH, LABORATORY 0. 13-JUL-17 SPECIFIC CONDUCTANCE 0. 13-JUL-17 SOURCE TEMPERATURE C 0. 02-JUN-17 TETRACHLOROETHYLENE 0.5 02-JUN-17 NITRATE (AS N)	Report units: Finding: Report units: Finding: Report units: Finding: Report units: Finding: Finding: Report units:	Not Reported 710. US 25. C 0.51 UG/L
Chemical: DIr: Sample date: Chemical: DIr:	PH, LABORATORY 0. 13-JUL-17 SPECIFIC CONDUCTANCE 0. 13-JUL-17 SOURCE TEMPERATURE C 0. 02-JUN-17 TETRACHLOROETHYLENE 0.5 02-JUN-17 NITRATE (AS N) 0.4 17-MAY-17 NITRATE (AS N)	Report units: Finding: Finding: Finding: Finding: Finding: Finding:	Not Reported 710. US 25. C 0.51 UG/L 8.6 MG/L

08-NOV-16 Sample date: Finding: 4.2 **PERCHLORATE** UG/L Chemical: Report units: DIr: 4. Sample date: 03-AUG-16 Finding: 11. Chemical: NITRATE (AS N) Report units: MG/L DIr: 0.4 03-AUG-16 Sample date: Finding: 1.4

0.5

Dlr:

Chemical: TETRACHLOROETHYLENE Report units: UG/L DIr: 0.5

Sample date: 03-AUG-16 Finding: 0.8 Chemical: TRICHLOROETHYLENE Report units: UG/L

Dir: 0.5

 Sample date:
 01-JUL-16
 Finding:
 13.

 Chemical:
 NITRATE (AS N)
 Report units:
 MG/L

 DIr:
 0.4

Sample date: 01-JUL-16 Finding: 4.1
Chemical: PERCHLORATE Report units: UG/L
DIr: 4.

ы. т.

Sample date: 01-JUL-16 Finding: 1.6
Chemical: TETRACHLOROETHYLENE Report units: UG/L
DIr: 0.5

Sample date: 01-JUL-16 Finding: 0.92 Chemical: TRICHLOROETHYLENE Report units: UG/L DIr: 0.5

Dlr: 0.5

Sample date: 01-JUN-16 Finding: 11.
Chemical: NITRATE (AS N) Report units: MG/L

DIr: 0.4

Sample date: 01-JUN-16 Finding: 1.
Chemical: TETRACHLOROETHYLENE Report units: UG/L
DIr: 0.5

Sample date: 01-JUN-16 Finding: 0.84

Chemical: TRICHLOROETHYLENE Report units: UG/L DIr: 0.5

Sample date: 13-MAY-16 Finding: 0.86

Chemical: TRICHLOROETHYLENE Report units: UG/L DIr: 0.5

Sample date: 13-MAY-16 Finding: 1.1

Chemical: TETRACHLOROETHYLENE Report units: UG/L DIr: 0.5

Sample date: 13-MAY-16 Finding: 13.

Chemical: NITRATE (AS N) Report units: MG/L
DIr: 0.4

Sample date: 13-MAY-16 Finding: 2.6

Chemical: TOTAL TRIHALOMETHANES Report units: UG/L DIr: 0.

Sample date: Chemical: Dlr:	02-SEP-15 NITRATE (AS NO3) 2.	Finding: Report units:	57. MG/L
Sample date: Chemical: Dlr:	02-SEP-15 PERCHLORATE 4.	Finding: Report units:	4.4 UG/L
Sample date: Chemical: Dlr:	04-AUG-15 TETRACHLOROETHYLENE 0.5	Finding: Report units:	1. UG/L
Sample date: Chemical: Dlr:	04-AUG-15 NITRATE (AS NO3) 2.	Finding: Report units:	57. MG/L
Sample date: Chemical: Dlr:	04-AUG-15 TRICHLOROETHYLENE 0.5	Finding: Report units:	0.91 UG/L
Sample date: Chemical: Dlr:	01-JUL-15 TETRACHLOROETHYLENE 0.5	Finding: Report units:	0.86 UG/L
Sample date: Chemical: Dlr:	01-JUL-15 NITRATE (AS NO3) 2.	Finding: Report units:	57. MG/L
Sample date: Chemical: Dlr:	01-JUL-15 PERCHLORATE 4.	Finding: Report units:	4.3 UG/L
Sample date: Chemical: Dlr:	01-JUL-15 TRICHLOROETHYLENE 0.5	Finding: Report units:	0.95 UG/L
Sample date: Chemical: Dlr:	01-JUN-15 TRICHLOROETHYLENE 0.5	Finding: Report units:	0.98 UG/L
Sample date: Chemical: Dlr:	01-JUN-15 NITRATE (AS NO3) 2.	Finding: Report units:	57. MG/L
Sample date: Chemical: Dlr:	01-JUN-15 PERCHLORATE 4.	Finding: Report units:	4.8 UG/L
Sample date: Chemical: Dlr:	01-JUN-15 TETRACHLOROETHYLENE 0.5	Finding: Report units:	0.95 UG/L
Sample date: Chemical: Dlr:	07-MAY-15 CHLORIDE 0.	Finding: Report units:	99. MG/L
Sample date: Chemical: Dlr:	07-MAY-15 TOTAL DISSOLVED SOLIDS 0.	Finding: Report units:	670. MG/L
Sample date: Chemical:	07-MAY-15 SULFATE	Finding: Report units:	160. MG/L

Dlr: 0.5

03-SEP-14 Sample date: Finding: 4.7 **PERCHLORATE** UG/L Chemical: Report units:

DIr: 4.

Sample date: 05-AUG-14 Finding: 56. Chemical: NITRATE (AS NO3) Report units: MG/L

DIr:

05-AUG-14 0.98 Sample date: Finding: Chemical: TRICHLOROETHYLENE Report units: UG/L

DIr: 0.5

Sample date: 05-AUG-14 Finding: 1.1 TETRACHLOROETHYLENE Chemical: Report units: UG/L

DIr: 0.5

05-AUG-14 Sample date: Finding: 170.

Report units:

UG/L

IRON Chemical: DIr: 100.

02-JUL-14 Sample date: Finding: 40.2 **MAGNESIUM** Chemical: Report units: MG/L

DIr:

02-JUL-14 Sample date: Finding: 1.6e-002

Chemical: **GROSS ALPHA MDA95** Report units: PCI/L

DIr:

Sample date: 02-JUL-14 Finding: 11.8

Chemical: AGGRSSIVE INDEX (CORROSIVITY) Report units: Not Reported

DIr:

Sample date: 02-JUL-14 Finding: 0.78 NTU

TURBIDITY, LABORATORY Chemical: Report units:

DIr: 0.1

02-JUL-14 Finding: Sample date: 54. Chemical: NITRATE (AS NO3) Report units: MG/L

DIr:

Sample date: 02-JUL-14 0.403 Finding:

LANGELIER INDEX @ 60 C Report units: Chemical: Not Reported

DIr:

Sample date: 02-JUL-14 Finding: 720.

TOTAL DISSOLVED SOLIDS Chemical: Report units: MG/L

DIr:

Sample date: 02-JUL-14 Finding: 4.8 Chemical: **PERCHLORATE** Report units: UG/L

DIr:

Sample date: 02-JUL-14 Finding: 6.3e-002

RADIUM 228 Chemical: Report units: PCI/L

DIr: 1.

Sample date: 02-JUL-14 Finding: 0.53

RADIUM 228 COUNTING ERROR Chemical: Report units: PCI/L 0. DIr:

Sample date: Chemical: Dlr:	02-JUL-14 RADIUM 228 MDA95 0.	Finding: Report units:	0.253 PCI/L
Sample date: Chemical: Dlr:	02-JUL-14 RA-226 OR TOTAL RA BY 903.0 C.E. 0.	Finding: Report units:	0.108 PCI/L
Sample date: Chemical: Report units:	02-JUL-14 RADIUM, TOTAL, MDA95-NTNC ONLY, BY PCI/L	Finding: ′ 903.0 Dlr:	0.418 0.
Sample date: Chemical: Dlr:	02-JUL-14 SOURCE TEMPERATURE C 0.	Finding: Report units:	20.8 C
Sample date: Chemical: Dlr:	02-JUL-14 COLOR 0.	Finding: Report units:	3. UNITS
Sample date: Chemical: Dlr:	02-JUL-14 SPECIFIC CONDUCTANCE 0.	Finding: Report units:	1100. US
Sample date: Chemical: Dlr:	02-JUL-14 PH, FIELD 0.	Finding: Report units:	6.94 Not Reported
Sample date: Chemical: Dlr:	02-JUL-14 ALKALINITY (TOTAL) AS CACO3 0.	Finding: Report units:	240. MG/L
Sample date: Chemical: Dlr:	02-JUL-14 BICARBONATE ALKALINITY 0.	Finding: Report units:	300. MG/L
Sample date: Chemical: Dlr:	02-JUL-14 HARDNESS (TOTAL) AS CACO3 0.	Finding: Report units:	464. MG/L
Sample date: Chemical: Dlr:	02-JUL-14 CALCIUM 0.	Finding: Report units:	120. MG/L
Sample date: Chemical: Dlr:	02-JUL-14 SODIUM 0.	Finding: Report units:	46. MG/L
Sample date: Chemical: Dlr:	02-JUL-14 POTASSIUM 0.	Finding: Report units:	3.3 MG/L
Sample date: Chemical: Dlr:	02-JUL-14 CHLORIDE 0.	Finding: Report units:	95. MG/L
Sample date: Chemical: Dlr:	02-JUL-14 SULFATE 0.5	Finding: Report units:	150. MG/L
Sample date: Chemical:	02-JUL-14 FLUORIDE (F) (NATURAL-SOURCE)	Finding: Report units:	0.21 MG/L

DIr:	0.1		
Sample date: Chemical: Dlr:	02-JUL-14 BARIUM 100.	Finding: Report units:	180. UG/L
Sample date: Chemical: Dlr:	02-JUL-14 IRON 100.	Finding: Report units:	370. UG/L
Sample date: Chemical: Dlr:	02-JUL-14 GROSS ALPHA 3.	Finding: Report units:	4.36 PCI/L
Sample date: Chemical: Dlr:	02-JUL-14 GROSS ALPHA COUNTING ERROR 0.	Finding: Report units:	0.337 PCI/L
Sample date: Chemical: Dlr:	02-JUL-14 URANIUM (PCI/L) 1.	Finding: Report units:	7. PCI/L
Sample date: Chemical: Dlr:	02-JUL-14 TETRACHLOROETHYLENE 0.5	Finding: Report units:	1.5 UG/L
Sample date: Chemical: Dlr:	02-JUL-14 TRICHLOROETHYLENE 0.5	Finding: Report units:	1. UG/L
Sample date: Chemical: Dlr:	04-JUN-14 PERCHLORATE 4.	Finding: Report units:	4.7 UG/L
Sample date: Chemical: Dlr:	04-JUN-14 TETRACHLOROETHYLENE 0.5	Finding: Report units:	1.4 UG/L
Sample date: Chemical: Dlr:	04-JUN-14 NITRATE (AS NO3) 2.	Finding: Report units:	56. MG/L
Sample date: Chemical: Dlr:	04-JUN-14 TRICHLOROETHYLENE 0.5	Finding: Report units:	1. UG/L
Sample date: Chemical: Dlr:	07-MAY-14 TRICHLOROETHYLENE 0.5	Finding: Report units:	1.1 UG/L
Sample date: Chemical: Dlr:	07-MAY-14 PERCHLORATE 4.	Finding: Report units:	4.5 UG/L
Sample date: Chemical: Dlr:	07-MAY-14 TETRACHLOROETHYLENE 0.5	Finding: Report units:	1.8 UG/L
Sample date: Chemical: Dlr:	03-SEP-13 PERCHLORATE 4.	Finding: Report units:	4.1 UG/L

Sample date: Chemical: Dlr:	06-AUG-13 NITRATE (AS NO3) 2.	Finding: Report units:	56. MG/L
Sample date: Chemical: Dlr:	06-AUG-13 TRICHLOROETHYLENE 0.5	Finding: Report units:	1.1 UG/L
Sample date: Chemical: Dlr:	06-AUG-13 TETRACHLOROETHYLENE 0.5	Finding: Report units:	1.2 UG/L
Sample date: Chemical: Dlr:	06-AUG-13 CHROMIUM, HEXAVALENT 1.	Finding: Report units:	1.2 UG/L
Sample date: Chemical: Dlr:	02-JUL-13 PERCHLORATE 4.	Finding: Report units:	4.9 UG/L
Sample date: Chemical: Dlr:	02-JUL-13 NITRATE (AS NO3) 2.	Finding: Report units:	58. MG/L
Sample date: Chemical: Dlr:	02-JUL-13 TRICHLOROETHYLENE 0.5	Finding: Report units:	1.2 UG/L
Sample date: Chemical: Dlr:	02-JUL-13 TETRACHLOROETHYLENE 0.5	Finding: Report units:	1.6 UG/L
Sample date: Chemical: Dlr:	10-JUN-13 PERCHLORATE 4.	Finding: Report units:	4.2 UG/L
Sample date: Chemical: Dlr:	10-JUN-13 TETRACHLOROETHYLENE 0.5	Finding: Report units:	1.2 UG/L
Sample date: Chemical: Dlr:	10-JUN-13 NITRATE (AS NO3) 2.	Finding: Report units:	58. MG/L
Sample date: Chemical: Dlr:	10-JUN-13 TRICHLOROETHYLENE 0.5	Finding: Report units:	1.1 UG/L
Sample date: Chemical: Dlr:	07-MAY-13 TRICHLOROETHYLENE 0.5	Finding: Report units:	1.1 UG/L
Sample date: Chemical: Dlr:	07-MAY-13 TETRACHLOROETHYLENE 0.5	Finding: Report units:	1.5 UG/L
Sample date: Chemical: Dlr:	07-MAY-13 NITRATE (AS NO3) 2.	Finding: Report units:	56. MG/L
Sample date: Chemical:	05-SEP-12 NITRATE (AS NO3)	Finding: Report units:	63. MG/L

Dlr: 2. Sample date: 05-SEP-12 Finding: 14000. NITRATE + NITRITE (AS N) Chemical: Report units: MG/L DIr: 0.4 Sample date: 02-AUG-12 Finding: 61. Chemical: NITRATE (AS NO3) Report units: MG/L DIr: 02-AUG-12 Sample date: Finding: 1. Chemical: TRICHLOROETHYLENE Report units: UG/L DIr: 0.5 Sample date: 02-AUG-12 Finding: 1.5 TETRACHLOROETHYLENE Chemical: Report units: UG/L DIr: 0.5 02-AUG-12 4.6 Sample date: Finding: **PERCHLORATE** Chemical: Report units: UG/L DIr: 05-JUL-12 Sample date: Finding: 4.6 UG/L **PERCHLORATE** Chemical: Report units: DIr: 05-JUL-12 62. Sample date: Finding: Chemical: NITRATE (AS NO3) Report units: MG/L DIr: Sample date: 05-JUL-12 Finding: 0.86 TRICHLOROETHYLENE Chemical: Report units: UG/L DIr: 0.5 Sample date: 05-JUL-12 Finding: 1.6 **TETRACHLOROETHYLENE** Chemical: Report units: UG/L DIr: 0.5 07-JUN-12 Finding: Sample date: 4.7 Chemical: **PERCHLORATE** Report units: UG/L DIr: 4. 07-JUN-12 Sample date: Finding: 2.2 **TETRACHLOROETHYLENE** Report units: UG/L Chemical: DIr: 0.5 Sample date: 07-JUN-12 Finding: 62. Chemical: NITRATE (AS NO3) Report units: MG/L DIr: Sample date: 07-JUN-12 0.89 Finding: Chemical: TRICHLOROETHYLENE Report units: UG/L DIr: 0.5 Sample date: 23-MAY-12 Finding: 1.9 TETRACHLOROETHYLENE Chemical: Report units: UG/L DIr: 0.5 Sample date: 23-MAY-12 Finding: 4.7 PERCHLORATE Chemical: Report units: UG/L DIr: 4.

Sample date: 23-MAY-12 Finding: 67. Chemical: NITRATE (AS NO3) Report units: MG/L

Dlr: 2.

Sample date: 23-MAY-12 Finding: 0.99 Chemical: TRICHLOROETHYLENE Report units: UG/L

Dlr: 0.5

B11
East CA WELLS 22931
1/4 - 1/2 Mile

1/4 - 1/2 Mi Lower

Comment 6:

DIr:

Seq: 22931 Prim sta c: G19/166-VOASEF1

 Frds no:
 1910166008
 County:
 19

 District:
 07
 User id:
 4TH

 System no:
 1910166
 Water type:
 G

 Source nam:
 WELLS 1,2,3 & 4 AIR STRIPPING TOWER EFF

Station ty: WELLS/AMBNT/MUN/INTAKE Latitude: 341200.0 Longitude: 1181100.0 Precision: 3

Status: CT Comment 1: Not Reported Comment 2: Not Reported Comment 4: Not Reported Comment 5: Not Reported

System no: 1910166 System nam: VALLEY WATER CO.

Hqname: Not Reported Address: 4524 HAMPTON RD,BOX 706

Comment 7:

City: LA CANADA FLINTRIGE State: CA

Zip: 91011 Zip ext: Not Reported

Pop serv: 13000 Connection: 3505

Area serve: Not Reported

Not Reported

Sample date: 26-MAR-18 Finding: 1.8 Chemical: DIBROMOCHLOROMETHANE (THM) Report units: UG/L

Dlr: 1.

Sample date: 26-MAR-18 Finding: 1.8 Chemical: BROMOFORM (THM) Report units: UG/L

Dlr: 1.

Sample date: 26-MAR-18 Finding: 4.2

Chemical: TOTAL TRIHALOMETHANES Report units: UG/L

ы. О.

Sample date: 19-MAR-18 Finding: 2.7
Chemical: DIBROMOCHLOROMETHANE (THM) Report units: UG/L

Sample date: 19-MAR-18 Finding: 2.6
Chemical: BROMOFORM (THM) Report units: UG/L

Chemical: BROMOFORM (THM) Report units: UG
DIr: 1.

Sample date: 12-MAR-18 Finding: 3.7

Chemical: TOTAL TRIHALOMETHANES Report units: UG/L DIr: 0.

Sample date: 12-MAR-18 Finding: 1.6

Chemical: DIBROMOCHLOROMETHANE (THM) Report units: UG/L DIr: 1.

Sample date: 12-MAR-18 Finding: 2.1

Not Reported

BROMOFORM (THM) UG/L Chemical: Report units: DIr: 02-NOV-17 Sample date: Finding: 12. Chemical: NITRATE (AS N) Report units: MG/L DIr: 0.4 Sample date: 02-OCT-17 Finding: 11. Chemical: NITRATE (AS N) Report units: MG/L DIr: 0.4 Sample date: 02-OCT-17 Finding: 11. Chemical: NITRATE + NITRITE (AS N) Report units: MG/L DIr: 0.4 05-SEP-17 Sample date: Finding: 11. Chemical: NITRATE + NITRITE (AS N) Report units: MG/L DIr: 0.4 Sample date: 05-SEP-17 Finding: 11. Chemical: NITRATE (AS N) Report units: MG/L DIr: 0.4 01-AUG-17 Sample date: Finding: 12. Chemical: NITRATE + NITRITE (AS N) Report units: MG/L DIr: 0.4 Sample date: 01-AUG-17 Finding: 12. Chemical: NITRATE (AS N) Report units: MG/L DIr: 0.4 Sample date: 05-JUL-17 Finding: 12. Chemical: NITRATE + NITRITE (AS N) Report units: MG/L 0.4 DIr: 05-JUL-17 Sample date: Finding: 12. Chemical: NITRATE (AS N) Report units: MG/L DIr: 0.4 Sample date: 02-JUN-17 Finding: 11. Chemical: NITRATE (AS N) Report units: MG/L Dlr: 0.4 19-MAY-17 Sample date: Finding: 11. Chemical: NITRATE (AS N) Report units: MG/L 0.4 Finding: Sample date: 19-MAY-17 11. NITRATE + NITRITE (AS N) Chemical: Report units: MG/L DIr: Finding: 15-MAY-17 Sample date: 11. Chemical: NITRATE (AS N) Report units: MG/L DIr: 0.4 Sample date: 15-MAY-17 Finding: 11. Chemical: NITRATE + NITRITE (AS N) Report units: MG/L DIr: 0.4 Sample date: 03-OCT-16 Finding: 11. Chemical: NITRATE + NITRITE (AS N) Report units: MG/L DIr: 0.4

Sample date: Chemical: Dlr:	03-OCT-16 NITRATE (AS N) 0.4	Finding: Report units:	11. MG/L
Sample date: Chemical: Dlr:	02-AUG-16 NITRATE (AS N) 0.4	Finding: Report units:	11. MG/L
Sample date: Chemical: Dlr:	05-JUL-16 NITRATE + NITRITE (AS N) 0.4	Finding: Report units:	10. MG/L
Sample date: Chemical: Dlr:	05-JUL-16 NITRATE (AS N) 0.4	Finding: Report units:	10. MG/L
Sample date: Chemical: Dlr:	11-APR-16 TOTAL TRIHALOMETHANES 0.	Finding: Report units:	0.59 UG/L
Sample date: Chemical: Dlr:	01-MAR-16 TOTAL TRIHALOMETHANES 0.	Finding: Report units:	19. UG/L
Sample date: Chemical: Dlr:	01-MAR-16 BROMODICHLOROMETHANE (THM) 1.	Finding: Report units:	1.8 UG/L
Sample date: Chemical: Dlr:	01-MAR-16 BROMOFORM (THM) 1.	Finding: Report units:	9.9 UG/L
Sample date: Chemical: Dlr:	01-MAR-16 DIBROMOCHLOROMETHANE (THM) 1.	Finding: Report units:	6.9 UG/L
Sample date: Chemical: Dlr:	02-NOV-15 NITRATE (AS NO3) 2.	Finding: Report units:	53. MG/L
Sample date: Chemical: Dlr:	02-NOV-15 NITRATE (AS N) 0.4	Finding: Report units:	12. MG/L
Sample date: Chemical: Dlr:	02-NOV-15 NITRATE + NITRITE (AS N) 0.4	Finding: Report units:	12000. MG/L
Sample date: Chemical: Dlr:	05-OCT-15 NITRATE (AS NO3) 2.	Finding: Report units:	56. MG/L
Sample date: Chemical: Dlr:	05-OCT-15 NITRATE + NITRITE (AS N) 0.4	Finding: Report units:	13000. MG/L
Sample date: Chemical: Dlr:	10-SEP-15 NITRATE (AS NO3) 2.	Finding: Report units:	56. MG/L
Sample date: Chemical:	10-SEP-15 NITRATE + NITRITE (AS N)	Finding: Report units:	13000. MG/L

DIr: 0.4

Sample date: 31-AUG-15 Finding: 4.4 Chemical: PERCHLORATE Report units: UG/L

Dlr: 4.

Sample date: 03-AUG-15 Finding: 55.
Chemical: NITRATE (AS NO3) Report units: MG/L

Dlr: 2.

Sample date: 06-OCT-14 Finding: 12000.
Chemical: NITRATE + NITRITE (AS N) Report units: MG/L

Dlr: 0.4

Sample date: 06-OCT-14 Finding: 51. Chemical: NITRATE (AS NO3) Report units: MG/L

Dlr: 2.

Sample date: 09-SEP-14 Finding: 0.72

Chemical: TOTAL TRIHALOMETHANES Report units: UG/L DIr: 0.

Sample date: 02-SEP-14 Finding: 11000.

Chemical: NITRATE + NITRITE (AS N) Report units: MG/L DIr: 0.4

Sample date: 02-SEP-14 Finding: 49.

Chemical: NITRATE (AS NO3) Report units: MG/L

Dlr: 2.

Sample date: 04-AUG-14 Finding: 54.
Chemical: NITRATE (AS NO3) Report units: MG/L

Dir: 2. Report units: MG/L

DII. 2.

Sample date: 04-AUG-14 Finding: 12000.
Chemical: NITRATE + NITRITE (AS N) Report units: MG/L

Dlr: 0.4

Sample date: 02-JUL-14 Finding: 54.

Chemical: NITRATE (AS NO3) Report units: MG/L DIr: 2.

Sample date: 02-JUL-14 Finding: 12000.

Chemical: NITRATE + NITRITE (AS N) Report units: MG/L
DIr: 0.4

Sample date: 01-OCT-13 Finding: 12000.

Chemical: NITRATE + NITRITE (AS N) Report units: MG/L

DIr: 0.4

Sample date: 01-OCT-13 Finding: 52. Chemical: NITRATE (AS NO3) Report units: MG/L

Chemical: NITRATE (AS NO3) Report units: MG/L
DIr: 2.

Sample date: 03-SEP-13 Finding: 54.
Chemical: NITRATE (AS NO3) Report units: MG/L

Dir: 2. Report units: MG/L

Sample date: 03-SEP-13 Finding: 12000.

Chemical: NITRATE + NITRITE (AS N) Report units: MG/L

Dlr: 0.4

Sample date: Chemical: Dlr:	27-AUG-13 NITRATE (AS NO3) 2.	Finding: Report units:	57. MG/L
Sample date: Chemical: Dlr:	27-AUG-13 NITRATE + NITRITE (AS N) 0.4	Finding: Report units:	13000. MG/L
Sample date: Chemical: Dlr:	05-AUG-13 NITRATE (AS NO3) 2.	Finding: Report units:	50. MG/L
Sample date: Chemical: Dlr:	05-AUG-13 NITRATE + NITRITE (AS N) 0.4	Finding: Report units:	11000. MG/L
Sample date: Chemical: Dlr:	01-JUL-13 NITRATE + NITRITE (AS N) 0.4	Finding: Report units:	11000. MG/L
Sample date: Chemical: Dlr:	01-JUL-13 NITRATE (AS NO3) 2.	Finding: Report units:	49. MG/L
Sample date: Chemical: Dlr:	10-JUN-13 NITRATE + NITRITE (AS N) 0.4	Finding: Report units:	10000. MG/L
Sample date: Chemical: Dlr:	10-JUN-13 NITRATE (AS NO3) 2.	Finding: Report units:	46. MG/L
Sample date: Chemical: Dlr:	03-JUN-13 NITRATE + NITRITE (AS N) 0.4	Finding: Report units:	11000. MG/L
Sample date: Chemical: Dlr:	03-JUN-13 NITRATE (AS NO3) 2.	Finding: Report units:	50. MG/L
Sample date: Chemical: Dlr:	25-FEB-13 TOTAL TRIHALOMETHANES 0.	Finding: Report units:	9.2 UG/L
Sample date: Chemical: Dlr:	25-FEB-13 DIBROMOCHLOROMETHANE (THM) 1.	Finding: Report units:	4. UG/L
Sample date: Chemical: Dlr:	25-FEB-13 BROMOFORM (THM) 1.	Finding: Report units:	2.4 UG/L
Sample date: Chemical: Dlr:	25-FEB-13 BROMODICHLOROMETHANE (THM) 1.	Finding: Report units:	2. UG/L
Sample date: Chemical: Dlr:	21-FEB-13 BROMOFORM (THM) 1.	Finding: Report units:	1.8 UG/L
Sample date: Chemical:	21-FEB-13 DIBROMOCHLOROMETHANE (THM)	Finding: Report units:	4.6 UG/L

DIr:	1.		
Sample date: Chemical: Dlr:	21-FEB-13 TOTAL TRIHALOMETHANES 0.	Finding: Report units:	9.9 UG/L
Sample date: Chemical: Dlr:	21-FEB-13 CHLOROFORM (THM) 1.	Finding: Report units:	1.1 UG/L
Sample date: Chemical: Dlr:	21-FEB-13 BROMODICHLOROMETHANE (THM) 1.	Finding: Report units:	2.5 UG/L
Sample date: Chemical: Dlr:	15-OCT-12 NITRATE (AS NO3) 2.	Finding: Report units:	55. MG/L
Sample date: Chemical: Dlr:	15-OCT-12 NITRATE + NITRITE (AS N) 0.4	Finding: Report units:	12000. MG/L
Sample date: Chemical: Dlr:	10-SEP-12 NITRATE (AS NO3) 2.	Finding: Report units:	55. MG/L
Sample date: Chemical: Dlr:	10-SEP-12 NITRATE + NITRITE (AS N) 0.4	Finding: Report units:	13000. MG/L
Sample date: Chemical: Dlr:	04-SEP-12 NITRATE + NITRITE (AS N) 0.4	Finding: Report units:	12000. MG/L
Sample date: Chemical: Dlr:	04-SEP-12 NITRATE (AS NO3) 2.	Finding: Report units:	54. MG/L
Sample date: Chemical: Dlr:	13-AUG-12 NITRATE + NITRITE (AS N) 0.4	Finding: Report units:	12000. MG/L
Sample date: Chemical: Dlr:	13-AUG-12 NITRATE (AS NO3) 2.	Finding: Report units:	55. MG/L
Sample date: Chemical: Dlr:	06-AUG-12 NITRATE (AS NO3) 2.	Finding: Report units:	54. MG/L
Sample date: Chemical: Dlr:	06-AUG-12 NITRATE + NITRITE (AS N) 0.4	Finding: Report units:	12000. MG/L
Sample date: Chemical: Dlr:	16-JUL-12 NITRATE + NITRITE (AS N) 0.4	Finding: Report units:	13000. MG/L
Sample date: Chemical: Dlr:	16-JUL-12 NITRATE (AS NO3) 2.	Finding: Report units:	56. MG/L

02-JUL-12 Sample date:

Finding: Chemical: NITRATE + NITRITE (AS N) Report units: MG/L

DIr:

Sample date: 02-JUL-12 Finding: 59. Chemical: NITRATE (AS NO3) Report units: MG/L

DIr:

Sample date: 04-JUN-12 Finding: 13000.

Chemical: NITRATE + NITRITE (AS N) Report units: MG/L

DIr: 0.4

Sample date: 04-JUN-12 Finding: 59. MG/L

Chemical: NITRATE (AS NO3) Report units: DIr:

Sample date: 29-MAY-12 Finding: 58. NITRATE (AS NO3) Chemical: MG/L

Report units: DIr:

Sample date: 29-MAY-12 Finding: 13000.

Chemical: NITRATE + NITRITE (AS N) Report units: MG/L

DIr: 0.4

B12 CA WELLS 448

1/4 - 1/2 Mile Lower

448 Prim sta c: 01N/12W-06M04 S Seq:

Frds no: 1910166003 County: 19 User id: 4TH District: 07 Water type: System no: 1910166 G

Source nam: WELL 02 Station ty: WELL/AMBNT/MUN/INTAKE/SUPPLY

Latitude: 341200.0 Longitude: 1181100.0

Precision: 8 Status: AR Comment 1: Not Reported Comment 2: Not Reported Comment 4: Comment 3: Not Reported Not Reported

Not Reported Comment 5: Comment 6: Not Reported Comment 7: Not Reported

1910166 VALLEY WATER CO. System no: System nam:

4524 HAMPTON RD,BOX 706 Hqname: Not Reported Address:

City: LA CANADA FLINTRIGE State: CA

Zip: 91011 Zip ext: Not Reported

Pop serv: 13000 Connection: 3505

Area serve: Not Reported

Sample date: 12-MAR-18 Finding: 0.57

NITRATE (AS N) Chemical: Report units: MG/L

DIr: 0.4

Sample date: 12-MAR-18 Finding: 88.

Chemical: **CHLORIDE** Report units: MG/L

DIr: 0.

Sample date: 12-MAR-18 91. Finding: Chemical: **SULFATE** Report units: MG/L

DIr: 0.5

Sample date: 12-MAR-18 Finding: 4.9

13000.

Chemical: Dlr:	BROMODICHLOROMETHANE (THM) 1.	Report units:	UG/L
Sample date: Chemical: Dlr:	12-MAR-18 NITRATE + NITRITE (AS N) 0.4	Finding: Report units:	0.57 MG/L
Sample date: Chemical: Dlr:	12-MAR-18 DIBROMOCHLOROMETHANE (THM) 1.	Finding: Report units:	7.5 UG/L
Sample date: Chemical: Dlr:	12-MAR-18 CHLOROFORM (THM) 1.	Finding: Report units:	1.9 UG/L
Sample date: Chemical: Dlr:	12-MAR-18 TOTAL DISSOLVED SOLIDS 0.	Finding: Report units:	380. MG/L
Sample date: Chemical: Dlr:	12-MAR-18 TOTAL TRIHALOMETHANES 0.	Finding: Report units:	20. UG/L
Sample date: Chemical: Dlr:	12-MAR-18 BROMOFORM (THM) 1.	Finding: Report units:	6.1 UG/L
Sample date: Chemical: Dlr:	02-NOV-17 TETRACHLOROETHYLENE 0.5	Finding: Report units:	0.71 UG/L
Sample date: Chemical: Dlr:	02-NOV-17 TRICHLOROETHYLENE 0.5	Finding: Report units:	0.89 UG/L
Sample date: Chemical: Dlr:	02-NOV-17 NITRATE (AS N) 0.4	Finding: Report units:	11. MG/L
Sample date: Chemical: Dlr:	02-NOV-17 TOTAL TRIHALOMETHANES 0.	Finding: Report units:	0.66 UG/L
Sample date: Chemical: Dlr:	03-OCT-17 NITRATE (AS N) 0.4	Finding: Report units:	11. MG/L
Sample date: Chemical: Dlr:	03-OCT-17 TOTAL TRIHALOMETHANES 0.	Finding: Report units:	0.69 UG/L
Sample date: Chemical: Dlr:	03-OCT-17 TRICHLOROETHYLENE 0.5	Finding: Report units:	0.66 UG/L
Sample date: Chemical: Dlr:	03-OCT-17 TETRACHLOROETHYLENE 0.5	Finding: Report units:	0.56 UG/L
Sample date: Chemical: Dlr:	28-SEP-17 TETRACHLOROETHYLENE 0.5	Finding: Report units:	0.74 UG/L

Sample date: Chemical: Dlr:	28-SEP-17 TRICHLOROETHYLENE 0.5	Finding: Report units:	0.86 UG/L
Sample date: Chemical: Dlr:	28-SEP-17 TOTAL TRIHALOMETHANES 0.	Finding: Report units:	0.65 UG/L
Sample date: Chemical: Dlr:	06-SEP-17 NITRATE (AS N) 0.4	Finding: Report units:	11. MG/L
Sample date: Chemical: Dlr:	02-AUG-17 NITRATE (AS N) 0.4	Finding: Report units:	11. MG/L
Sample date: Chemical: Dlr:	02-AUG-17 TETRACHLOROETHYLENE 0.5	Finding: Report units:	0.68 UG/L
Sample date: Chemical: Dlr:	02-AUG-17 TRICHLOROETHYLENE 0.5	Finding: Report units:	0.85 UG/L
Sample date: Chemical: Dlr:	13-JUL-17 SOURCE TEMPERATURE C 0.	Finding: Report units:	24.4 C
Sample date: Chemical: Dlr:	11-JUL-17 TRICHLOROETHYLENE 0.5	Finding: Report units:	0.79 UG/L
Sample date: Chemical: Dlr:	11-JUL-17 TOTAL DISSOLVED SOLIDS 0.	Finding: Report units:	680. MG/L
Sample date: Chemical: Dlr:	11-JUL-17 LANGELIER INDEX @ 60 C 0.	Finding: Report units:	0.758 Not Reported
Sample date: Chemical: Dlr:	11-JUL-17 AGGRSSIVE INDEX (CORROSIVITY) 0.	Finding: Report units:	12.1 Not Reported
Sample date: Chemical: Dlr:	11-JUL-17 TETRACHLOROETHYLENE 0.5	Finding: Report units:	0.84 UG/L
Sample date: Chemical: Dlr:	11-JUL-17 BARIUM 100.	Finding: Report units:	160. UG/L
Sample date: Chemical: Dlr:	11-JUL-17 FLUORIDE (F) (NATURAL-SOURCE) 0.1	Finding: Report units:	0.26 MG/L
Sample date: Chemical: Dlr:	11-JUL-17 SULFATE 0.5	Finding: Report units:	120. MG/L
Sample date: Chemical:	11-JUL-17 CHLORIDE	Finding: Report units:	98. MG/L

DIr: 0.

Sample date: 11-JUL-17 Finding: 3.1 Chemical: POTASSIUM Report units: MG/L

Dlr: 0.

Sample date: 11-JUL-17 Finding: 45.
Chemical: SODIUM Report units: MG/L

DIr: 0.

Sample date: 11-JUL-17 Finding: 35.7 Chemical: MAGNESIUM Report units: MG/L

DIr: 0.

Sample date: 11-JUL-17 Finding: 106.

Chemical: CALCIUM Report units: MG/L DIr: 0.

Sample date: 11-JUL-17 Finding: 411.

Chemical: HARDNESS (TOTAL) AS CACO3 Report units: MG/L DIr: 0.

Sample date: 11-JUL-17 Finding: 12.

Chemical: NITRATE (AS N) Report units: MG/L DIr: 0.4

Sample date: 11-JUL-17 Finding: 280.

Chemical: BICARBONATE ALKALINITY Report units: MG/L DIr: 0.

Sample date: 11-JUL-17 Finding: 230.

Chemical: ALKALINITY (TOTAL) AS CACO3 Report units: MG/L DIr: 0.

VII. V.

Sample date: 11-JUL-17 Finding: 7.36
Chemical: PH, LABORATORY Report units: Not Reported

DIr: 0.

Sample date: 11-JUL-17 Finding: 1100.
Chemical: SPECIFIC CONDUCTANCE Report units: US

Chemical: SPECIFIC CONDUCTANCE Report units: US DIr: 0.

Sample date: 11-JUL-17 Finding: 2.1 Chemical: CHROMIUM, HEXAVALENT Report units: UG/L

Chemical: CHROMIUM, HEXAVALENT Report units: UG/L DIr: 1.

Sample date: 02-JUN-17 Finding: 0.78
Chemical: TETRACHLOROETHYLENE Report units: UG/L

Chemical: TETRACHLOROETHYLENE Report units: UG/L DIr: 0.5

 Sample date:
 02-JUN-17
 Finding:
 11.

 Chemical:
 NITRATE (AS N)
 Report units:
 MG/L

Chemical: NITRATE (AS N) Report units: MG/L
Dir: 0.4

Sample date: 02-JUN-17 Finding: 0.67 Chemical: TRICHLOROETHYLENE Report units: UG/L

Dir: 0.5

Sample date: 17-MAY-17 Finding: 0.61
Chemical: TRICHLOROFTHYLENE Report units: UG/

Chemical: TRICHLOROETHYLENE Report units: UG/L DIr: 0.5

Sample date: Chemical: Dlr:	17-MAY-17 TETRACHLOROETHYLENE 0.5	Finding: Report units:	0.77 UG/L
Sample date: Chemical: Dlr:	17-MAY-17 NITRATE (AS N) 0.4	Finding: Report units:	11. MG/L
Sample date: Chemical: Dlr:	18-OCT-16 TOTAL TRIHALOMETHANES 0.	Finding: Report units:	0.69 UG/L
Sample date: Chemical: Dlr:	18-OCT-16 TETRACHLOROETHYLENE 0.5	Finding: Report units:	0.78 UG/L
Sample date: Chemical: Dlr:	18-OCT-16 TRICHLOROETHYLENE 0.5	Finding: Report units:	0.76 UG/L
Sample date: Chemical: Dlr:	04-OCT-16 NITRATE (AS N) 0.4	Finding: Report units:	11. MG/L
Sample date: Chemical: Dlr:	03-AUG-16 TRICHLOROETHYLENE 0.5	Finding: Report units:	0.8 UG/L
Sample date: Chemical: Dlr:	03-AUG-16 CHLOROFORM (THM) 1.	Finding: Report units:	1.2 UG/L
Sample date: Chemical: Dlr:	03-AUG-16 TETRACHLOROETHYLENE 0.5	Finding: Report units:	0.86 UG/L
Sample date: Chemical: Dlr:	03-AUG-16 NITRATE (AS N) 0.4	Finding: Report units:	11. MG/L
Sample date: Chemical: Dlr:	01-JUL-16 NITRATE (AS N) 0.4	Finding: Report units:	10. MG/L
Sample date: Chemical: Dlr:	01-JUL-16 TRICHLOROETHYLENE 0.5	Finding: Report units:	0.84 UG/L
Sample date: Chemical: Dlr:	01-JUL-16 TETRACHLOROETHYLENE 0.5	Finding: Report units:	0.92 UG/L
Sample date: Chemical: Dlr:	01-JUL-16 CHLOROFORM (THM) 1.	Finding: Report units:	1.7 UG/L
Sample date: Chemical: Dlr:	01-JUN-16 TETRACHLOROETHYLENE 0.5	Finding: Report units:	0.85 UG/L
Sample date: Chemical:	01-JUN-16 TOTAL TRIHALOMETHANES	Finding: Report units:	5.5 UG/L

DIr:	0.		
Sample date: Chemical: Dlr:	01-JUN-16 CHLOROFORM (THM) 1.	Finding: Report units:	2.3 UG/L
Sample date: Chemical: Dlr:	01-JUN-16 TRICHLOROETHYLENE 0.5	Finding: Report units:	0.67 UG/L
Sample date: Chemical: Dlr:	01-JUN-16 DIBROMOCHLOROMETHANE (THM) 1.	Finding: Report units:	1.3 UG/L
Sample date: Chemical: Dlr:	01-JUN-16 NITRATE (AS N) 0.4	Finding: Report units:	9.4 MG/L
Sample date: Chemical: Dlr:	01-JUN-16 BROMODICHLOROMETHANE (THM) 1.	Finding: Report units:	1.9 UG/L
Sample date: Chemical: Dlr:	17-MAY-16 TOTAL TRIHALOMETHANES 0.	Finding: Report units:	5.1 UG/L
Sample date: Chemical: Dlr:	17-MAY-16 TETRACHLOROETHYLENE 0.5	Finding: Report units:	1.6 UG/L
Sample date: Chemical: Dlr:	17-MAY-16 CHLOROFORM (THM) 1.	Finding: Report units:	2.4 UG/L
Sample date: Chemical: Dlr:	17-MAY-16 BROMODICHLOROMETHANE (THM) 1.	Finding: Report units:	1.5 UG/L
Sample date: Chemical: Dlr:	17-MAY-16 NITRATE (AS N) 0.4	Finding: Report units:	11. MG/L
Sample date: Chemical: Dlr:	17-MAY-16 DIBROMOCHLOROMETHANE (THM) 1.	Finding: Report units:	1.2 UG/L
Sample date: Chemical: Dlr:	13-MAY-16 TETRACHLOROETHYLENE 0.5	Finding: Report units:	1.1 UG/L
Sample date: Chemical: Dlr:	13-MAY-16 NITRATE (AS N) 0.4	Finding: Report units:	13. MG/L
Sample date: Chemical: Dlr:	13-MAY-16 CHLOROFORM (THM) 1.	Finding: Report units:	1.3 UG/L
Sample date: Chemical: Dlr:	13-MAY-16 TOTAL TRIHALOMETHANES 0.	Finding: Report units:	2.5 UG/L

Sample date: Chemical: Dlr:	01-MAR-16 BROMODICHLOROMETHANE (THM) 1.	Finding: Report units:	17. UG/L
Sample date: Chemical: Dlr:	01-MAR-16 BROMOFORM (THM) 1.	Finding: Report units:	25. UG/L
Sample date: Chemical: Dlr:	01-MAR-16 NITRATE + NITRITE (AS N) 0.4	Finding: Report units:	0.84 MG/L
Sample date: Chemical: Dlr:	01-MAR-16 TOTAL TRIHALOMETHANES 0.	Finding: Report units:	79. UG/L
Sample date: Chemical: Dlr:	01-MAR-16 NITRATE (AS N) 0.4	Finding: Report units:	0.84 MG/L
Sample date: Chemical: Dlr:	01-MAR-16 DIBROMOCHLOROMETHANE (THM) 1.	Finding: Report units:	32. UG/L
Sample date: Chemical: Dlr:	01-MAR-16 CHLOROFORM (THM) 1.	Finding: Report units:	5.1 UG/L
Sample date: Chemical: Dlr:	02-NOV-15 NITRATE (AS N) 0.4	Finding: Report units:	12. MG/L
Sample date: Chemical: Dlr:	02-NOV-15 TETRACHLOROETHYLENE 0.5	Finding: Report units:	1.1 UG/L
Sample date: Chemical: Dlr:	02-NOV-15 TRICHLOROETHYLENE 0.5	Finding: Report units:	0.8 UG/L
Sample date: Chemical: Dlr:	02-NOV-15 NITRATE (AS NO3) 2.	Finding: Report units:	53. MG/L
Sample date: Chemical: Dlr:	02-NOV-15 TOTAL TRIHALOMETHANES 0.	Finding: Report units:	0.68 UG/L
Sample date: Chemical: Dlr:	02-NOV-15 NITRATE + NITRITE (AS N) 0.4	Finding: Report units:	12000. MG/L
Sample date: Chemical: Dlr:	02-NOV-15 PERCHLORATE 4.	Finding: Report units:	4.5 UG/L
Sample date: Chemical: Dlr:	05-OCT-15 TETRACHLOROETHYLENE 0.5	Finding: Report units:	1.6 UG/L
Sample date: Chemical:	05-OCT-15 NITRATE + NITRITE (AS N)	Finding: Report units:	13000. MG/L

Dlr: 0.4 05-OCT-15 Sample date: Finding: 4.2 **PERCHLORATE** UG/L Chemical: Report units: DIr: 4. Sample date: 05-OCT-15 Finding: 0.82 Chemical: TOTAL TRIHALOMETHANES Report units: UG/L DIr: 05-OCT-15 Sample date: Finding: 56. Chemical: NITRATE (AS NO3) Report units: MG/L DIr: Sample date: 05-OCT-15 0.69 Finding: TRICHLOROETHYLENE Chemical: Report units: UG/L DIr: 0.5 02-SEP-15 60. Sample date: Finding: Chemical: NITRATE (AS NO3) Report units: MG/L DIr: 02-SEP-15 Sample date: Finding: 0.65 TOTAL TRIHALOMETHANES Chemical: Report units: UG/L DIr: 02-SEP-15 2.2 Sample date: Finding: Chemical: TETRACHLOROETHYLENE Report units: UG/L DIr: 0.5 Sample date: 04-AUG-15 Finding: 2. Chemical: **TETRACHLOROETHYLENE** Report units: UG/L DIr: 0.5 Sample date: 04-AUG-15 Finding: 60. Chemical: NITRATE (AS NO3) Report units: MG/L DIr: 01-JUN-15 Finding: Sample date: 0.7 TRICHLOROETHYLENE Chemical: Report units: UG/L DIr: 0.5 01-JUN-15 Sample date: Finding: 1.8 **TETRACHLOROETHYLENE** Report units: UG/L Chemical: DIr: 0.5 Sample date: 01-JUN-15 Finding: 4.4 Chemical: **PERCHLORATE** Report units: UG/L DIr: Sample date: 01-JUN-15 Finding: 59. Chemical: NITRATE (AS NO3) Report units: MG/L DIr: Sample date: 07-MAY-15 Finding: 880. TOTAL DISSOLVED SOLIDS Chemical: Report units: MG/L DIr: 0. Sample date: 07-MAY-15 Finding: 200.

Chemical:

DIr:

SULFATE

0.5

MG/L

Report units:

Sample date: Chemical: Dlr:	07-MAY-15 CHLORIDE 0.	Finding: Report units:	140. MG/L
Sample date: Chemical: Dlr:	07-OCT-14 TRICHLOROETHYLENE 0.5	Finding: Report units:	1.4 UG/L
Sample date: Chemical: Dlr:	07-OCT-14 NITRATE (AS NO3) 2.	Finding: Report units:	52. MG/L
Sample date: Chemical: Dlr:	07-OCT-14 TOTAL TRIHALOMETHANES 0.	Finding: Report units:	0.81 UG/L
Sample date: Chemical: Dlr:	07-OCT-14 TETRACHLOROETHYLENE 0.5	Finding: Report units:	1.5 UG/L
Sample date: Chemical: Dlr:	07-OCT-14 NITRATE + NITRITE (AS N) 0.4	Finding: Report units:	12000. MG/L
Sample date: Chemical: Dlr:	03-SEP-14 CHLOROFORM (THM) 1.	Finding: Report units:	1.1 UG/L
Sample date: Chemical: Dlr:	03-SEP-14 TETRACHLOROETHYLENE 0.5	Finding: Report units:	1.5 UG/L
Sample date: Chemical: Dlr:	03-SEP-14 NITRATE (AS NO3) 2.	Finding: Report units:	50. MG/L
Sample date: Chemical: Dlr:	03-SEP-14 TRICHLOROETHYLENE 0.5	Finding: Report units:	1.1 UG/L
Sample date: Chemical: Dlr:	03-SEP-14 PERCHLORATE 4.	Finding: Report units:	4.4 UG/L
Sample date: Chemical: Dlr:	03-SEP-14 NITRATE + NITRITE (AS N) 0.4	Finding: Report units:	11000. MG/L
Sample date: Chemical: Dlr:	03-SEP-14 TOTAL TRIHALOMETHANES 0.	Finding: Report units:	1.1 UG/L
Sample date: Chemical: Dlr:	05-AUG-14 NITRATE (AS NO3) 2.	Finding: Report units:	55. MG/L
Sample date: Chemical: Dlr:	05-AUG-14 TRICHLOROETHYLENE 0.5	Finding: Report units:	1.3 UG/L
Sample date: Chemical:	05-AUG-14 TETRACHLOROETHYLENE	Finding: Report units:	1.7 UG/L

DIr: 0.5

Sample date: 05-AUG-14 Finding: 1.7
Chemical: CHLOROFORM (THM) Report units: UG/L

Dlr: 1.

Sample date: 02-JUL-14 Finding: 83. Chemical: CHLORIDE Report units: MG/L

Dlr: 0.

Sample date: 02-JUL-14 Finding: 130. Chemical: SULFATE Report units: MG/L

Dlr: 0.5

Sample date: 02-JUL-14 Finding: 0.24

Chemical: FLUORIDE (F) (NATURAL-SOURCE) Report units: MG/L

Sample date: 02-JUL-14 Finding: 160.
Chemical: BARIUM Report units: UG/L

DIr: 100.

Sample date: 02-JUL-14 Finding: 0.331

Chemical: GROSS ALPHA COUNTING ERROR Report units: PCI/L DIr: 0.

Sample date: 02-JUL-14 Finding: 6.8

Chemical: URANIUM (PCI/L) Report units: PCI/L DIr: 1.

Sample date: 02-JUL-14 Finding: 1.9

Chemical: TETRACHLOROETHYLENE Report units: UG/L
DIr: 0.5

Sample date: 02-JUL-14 Finding: 1.2
Chemical: TRICHLOROETHYLENE Report units: UG/L
DIr: 0.5

Sample date: 02-JUL-14 Finding: 690.

Chemical: TOTAL DISSOLVED SOLIDS Report units: MG/L DIr: 0.

Sample date: 02-JUL-14 Finding: 0.54

Chemical: LANGELIER INDEX @ 60 C Report units: Not Reported

Dir: 0.

Sample date: 02-JUL-14 Finding: 2.8e-002

Chamical: LANGELIER INDEX AT SOURCE TEMP Paget units: Not Paget units:

Chemical: LANGELIER INDEX AT SOURCE TEMP. Report units: Not Reported DIr: 0.

Sample date: 02-JUL-14 Finding: 50.

Chemical: NITRATE (AS NO3) Report units: MG/L DIr: 2.

Sample date: 02-JUL-14 Finding: 11.9

Chemical: AGGRSSIVE INDEX (CORROSIVITY) Report units: Not Reported DIr: 0.

Sample date: 02-JUL-14 Finding: 1.6e-002

Chemical: GROSS ALPHA MDA95 Report units: PCI/L DIr: 0.

Sample date: Chemical: Dlr:	02-JUL-14 PERCHLORATE 4.	Finding: Report units:	4.4 UG/L
Sample date: Chemical: Dlr:	02-JUL-14 POTASSIUM 0.	Finding: Report units:	3.3 MG/L
Sample date: Chemical: Dlr:	02-JUL-14 SODIUM 0.	Finding: Report units:	51. MG/L
Sample date: Chemical: Dlr:	02-JUL-14 MAGNESIUM 0.	Finding: Report units:	39.4 MG/L
Sample date: Chemical: Dlr:	02-JUL-14 CALCIUM 0.	Finding: Report units:	113. MG/L
Sample date: Chemical: Dlr:	02-JUL-14 HARDNESS (TOTAL) AS CACO3 0.	Finding: Report units:	443. MG/L
Sample date: Chemical: Dlr:	02-JUL-14 BICARBONATE ALKALINITY 0.	Finding: Report units:	300. MG/L
Sample date: Chemical: Dlr:	02-JUL-14 ALKALINITY (TOTAL) AS CACO3 0.	Finding: Report units:	250. MG/L
Sample date: Chemical: Dlr:	02-JUL-14 PH, FIELD 0.	Finding: Report units:	7.08 Not Reported
Sample date: Chemical:	PH, FIELD		
Sample date: Chemical: DIr: Sample date: Chemical:	PH, FIELD 0. 02-JUL-14 SPECIFIC CONDUCTANCE	Report units: Finding:	Not Reported 1100.
Sample date: Chemical: DIr: Sample date: Chemical: DIr: Sample date: Chemical:	PH, FIELD 0. 02-JUL-14 SPECIFIC CONDUCTANCE 0. 02-JUL-14 SOURCE TEMPERATURE C	Report units: Finding: Report units: Finding: Report units:	Not Reported 1100. US 20.1
Sample date: Chemical: Dlr: Sample date: Chemical: Dlr: Sample date: Chemical: Dlr: Sample date: Chemical: Dlr:	PH, FIELD 0. 02-JUL-14 SPECIFIC CONDUCTANCE 0. 02-JUL-14 SOURCE TEMPERATURE C 0. 02-JUL-14 RADIUM, TOTAL, MDA95-NTNC ONLY, BY	Report units: Finding: Report units: Finding: Report units: Finding: 903.0	Not Reported 1100. US 20.1 C 0.418
Sample date: Chemical: Dlr: Sample date: Chemical: Dlr: Sample date: Chemical: Dlr: Sample date: Chemical: Report units: Sample date: Chemical: Report units:	PH, FIELD 0. 02-JUL-14 SPECIFIC CONDUCTANCE 0. 02-JUL-14 SOURCE TEMPERATURE C 0. 02-JUL-14 RADIUM, TOTAL, MDA95-NTNC ONLY, BY PCI/L 02-JUL-14 RA-226 OR TOTAL RA BY 903.0 C.E.	Report units: Finding: Report units: Finding: Report units: Finding: 903.0 Dlr: Finding:	Not Reported 1100. US 20.1 C 0.418 0. 0.125
Sample date: Chemical: Dlr: Sample date: Chemical: Dlr: Sample date: Chemical: Dlr: Sample date: Chemical: Report units: Sample date: Chemical: Report units: Sample date: Chemical: Dlr: Sample date: Chemical: Dlr: Sample date: Chemical: Dlr:	PH, FIELD 0. 02-JUL-14 SPECIFIC CONDUCTANCE 0. 02-JUL-14 SOURCE TEMPERATURE C 0. 02-JUL-14 RADIUM, TOTAL, MDA95-NTNC ONLY, BY PCI/L 02-JUL-14 RA-226 OR TOTAL RA BY 903.0 C.E. 0. 02-JUL-14 RADIUM 228 MDA95	Report units: Finding: Report units: Finding: Report units: Finding: 903.0 Dlr: Finding: Report units:	Not Reported 1100. US 20.1 C 0.418 0. 0.125 PCI/L

Dlr: 1. Sample date: 02-JUL-14 Finding: 4.18 **GROSS ALPHA** Chemical: Report units: PCI/L DIr: Sample date: 04-JUN-14 Finding: 56. Chemical: NITRATE (AS NO3) Report units: MG/L DIr: 04-JUN-14 Sample date: Finding: 1.1 Chemical: TRICHLOROETHYLENE Report units: UG/L DIr: 0.5 Sample date: 04-JUN-14 Finding: 2. TETRACHLOROETHYLENE Chemical: Report units: UG/L 0.5 04-JUN-14 Sample date: Finding: 4.4 Chemical: **PERCHLORATE** Report units: UG/L 07-MAY-14 Sample date: Finding: 4.1 **PERCHLORATE** Chemical: Report units: UG/L DIr: 07-MAY-14 Sample date: Finding: 0.89 Chemical: TRICHLOROETHYLENE Report units: UG/L DIr: 0.5 Sample date: 07-MAY-14 Finding: 3.1 Chemical: **TETRACHLOROETHYLENE** Report units: UG/L DIr: 0.5 Sample date: 03-OCT-13 Finding: 12000. Chemical: NITRATE + NITRITE (AS N) Report units: MG/L DIr: 0.4 03-OCT-13 Finding: Sample date: 0.91 Chemical: TRICHLOROETHYLENE Report units: UG/L DIr: 0.5 Sample date: 03-OCT-13 Finding: 1.5 **TETRACHLOROETHYLENE** Report units: UG/L Chemical: DIr: 0.5 Sample date: 03-OCT-13 Finding: 54. Chemical: NITRATE (AS NO3) Report units: MG/L DIr: 2. Sample date: 03-OCT-13 Finding: 8.0 Chemical: TOTAL TRIHALOMETHANES Report units: UG/L DIr: Sample date: 03-SEP-13 Finding: 2.2 TETRACHLOROETHYLENE Chemical: Report units: UG/L DIr: 0.5 Sample date: 03-SEP-13 Finding: 0.76 TRICHLOROETHYLENE Chemical: Report units: UG/L 0.5 DIr:

Sample date: Chemical: Dlr:	03-SEP-13 PERCHLORATE 4.	Finding: Report units:	5.3 UG/L
Sample date: Chemical: Dlr:	03-SEP-13 TOTAL TRIHALOMETHANES 0.	Finding: Report units:	0.88 UG/L
Sample date: Chemical: Dlr:	03-SEP-13 NITRATE (AS NO3) 2.	Finding: Report units:	58. MG/L
Sample date: Chemical: Dlr:	06-AUG-13 TETRACHLOROETHYLENE 0.5	Finding: Report units:	3.3 UG/L
Sample date: Chemical: Dlr:	06-AUG-13 NITRATE (AS NO3) 2.	Finding: Report units:	63. MG/L
Sample date: Chemical: Dlr:	06-AUG-13 CHROMIUM, HEXAVALENT 1.	Finding: Report units:	1.7 UG/L
Sample date: Chemical: Dlr:	02-JUL-13 NITRATE (AS NO3) 2.	Finding: Report units:	63. MG/L
Sample date: Chemical: Dlr:	02-JUL-13 TETRACHLOROETHYLENE 0.5	Finding: Report units:	4.3 UG/L
Sample date: Chemical: Dlr:	02-JUL-13 PERCHLORATE 4.	Finding: Report units:	4.1 UG/L
Sample date: Chemical: Dlr:	02-JUL-13 TRICHLOROETHYLENE 0.5	Finding: Report units:	0.55 UG/L
Sample date: Chemical: Dlr:	10-JUN-13 TRICHLOROETHYLENE 0.5	Finding: Report units:	0.53 UG/L
Sample date: Chemical: Dlr:	10-JUN-13 TETRACHLOROETHYLENE 0.5	Finding: Report units:	3.4 UG/L
Sample date: Chemical: Dlr:	10-JUN-13 NITRATE (AS NO3) 2.	Finding: Report units:	63. MG/L
Sample date: Chemical: Dlr:	07-MAY-13 NITRATE (AS NO3) 2.	Finding: Report units:	59. MG/L
Sample date: Chemical: Dlr:	07-MAY-13 CHLOROFORM (THM) 1.	Finding: Report units:	1.2 UG/L
Sample date: Chemical:	07-MAY-13 TETRACHLOROETHYLENE	Finding: Report units:	3.8 UG/L

Dlr: 0.5 Sample date: 13-FEB-13 Finding: 17. DIBROMOCHLOROMETHANE (THM) UG/L Chemical: Report units: DIr: 1. Sample date: 13-FEB-13 Finding: 5.9 Chemical: **BROMOFORM (THM)** Report units: UG/L DIr: Sample date: 13-FEB-13 Finding: 15. Chemical: **BROMODICHLOROMETHANE (THM)** Report units: UG/L DIr: Sample date: 13-FEB-13 8.9 Finding: CHLOROFORM (THM) Chemical: Report units: UG/L DIr: 13-FEB-13 47. Sample date: Finding: Chemical: **TOTAL TRIHALOMETHANES** Report units: UG/L DIr: 13-FEB-13 Finding: Sample date: 410. NITRATE + NITRITE (AS N) Chemical: Report units: MG/L DIr: 0.4 05-SEP-12 Sample date: Finding: 67. Chemical: NITRATE (AS NO3) Report units: MG/L DIr: Sample date: 05-SEP-12 Finding: 15000. Chemical: NITRATE + NITRITE (AS N) Report units: MG/L DIr: 0.4 Sample date: 02-AUG-12 Finding: 4.4 **TETRACHLOROETHYLENE** Chemical: Report units: UG/L DIr: 0.5 02-AUG-12 Finding: Sample date: 68. NITRATE (AS NO3) Chemical: Report units: MG/L DIr: Sample date: 02-AUG-12 0.61 Finding: TRICHLOROETHYLENE Report units: Chemical: UG/L DIr: 0.5 Sample date: 05-JUL-12 Finding: 66. Chemical: NITRATE (AS NO3) Report units: MG/L DIr: 2. Sample date: 05-JUL-12 0.55 Finding: Chemical: TRICHLOROETHYLENE Report units: UG/L DIr: 0.5 Sample date: 05-JUL-12 Finding: 4.7 TETRACHLOROETHYLENE Chemical: Report units: UG/L DIr: 0.5 Sample date: 07-JUN-12 Finding: 0.67 TRICHLOROETHYLENE Chemical: Report units: UG/L 0.5 DIr:

Sample date: 07-JUN-12 Finding: 5.6 Chemical: TETRACHLOROETHYLENE Report units: UG/L

Dlr: 0.5

Sample date: 07-JUN-12 Finding: 65. Chemical: NITRATE (AS NO3) Report units: MG/L

Dlr: 2.

Sample date: 23-MAY-12 Finding: 0.74 Chemical: TRICHLOROETHYLENE Report units: UG/L

Dlr: 0.5

Sample date: 23-MAY-12 Finding: 4.7
Chemical: TETRACHLOROETHYLENE Report units: UG/L

DIr: 0.5

Sample date: 23-MAY-12 Finding: 4.1 Chemical: PERCHLORATE Report units: UG/L

Dlr: 4

Sample date: 23-MAY-12 Finding: 70. Chemical: NITRATE (AS NO3) Report units: MG/L

Dlr: 2.

B13 East CA WELLS 447

1/4 - 1/2 Mile Lower

Seq: 447 Prim sta c: 01N/12W-06M02 S

 Frds no:
 1910166001
 County:
 19

 District:
 07
 User id:
 4TH

 System no:
 1910166
 Water type:
 G

Source nam: FLINT WELL - DESTROYED Station ty: WELL/AMBNT/MUN/INTAKE/SUPPLY

 Latitude:
 341200.0
 Longitude:
 1181100.0

 Precision:
 8
 Status:
 DS

Comment 1: Not Reported Comment 2: Not Reported Comment 3: Not Reported Comment 4: Not Reported Comment 5: Not Reported Comment 6: Not Reported Comment 7: Not Reported

System no: 1910166 System nam: VALLEY WATER CO.

Haname: Not Reported Address: 4524 HAMPTON RD,BOX 706

City: LA CANADA FLINTRIGE State: CA

Zip:91011Zip ext:Not ReportedPop serv:13000Connection:3505

Area serve: Not Reported Connection: 3505

14 WNW FRDS PWS CA1910166

1/2 - 1 Mile Higher

Epa region: 09 State: CA

Pwsid: CA1910166 Pwsname: VALLEY WATER CO.

Cityserved:Not ReportedStateserved:CAZipserved:Not ReportedFipscounty:06037Status:ActiveRetpopsrvd:9900

Pwssvcconn: 3588 Psource longname: Purch_surface_water

Pwstype: CWS Owner: Private

Contact: FAN, BOB Contactorgname: FAN, BOB

Contactphone: 818-790-5516 Contactaddress1: 4524 HAMPTON ROAD Contactaddress2: Voltactaddress2: LA CANADA FLINTRIDGE

Contactstate: CA Contactzip: 91011

Pwsactivitycode: A

Pwsid: CA1910166 Facid: 5975

Facname: WELLS 1,2,3 & 4 AIR STRIPPING TOWER EFF

Factype: Treatment_plant Facactivitycode: A

Trtobjective: organics removal Trtprocess: aeration, packed tower

Factypecode: TF

Pwsid: CA1910166 Facid: 5975

Facname: WELLS 1,2,3 & 4 AIR STRIPPING TOWER EFF

Factype: Treatment_plant Facactivitycode: A

Trtobjective: disinfection Trtprocess: gaseous chlorination, post

Factypecode: TP

Pwsid: CA1910166 Facid: 6

Facname: AS TOWER EFFLUENT & FMWD-NITRATE - BLEND
Factype: Treatment_plant Facactivitycode: A

Trtobjective: inorganics removal Trtprocess: rapid mix

Factypecode: TP

Pwsid: CA1910166 Facid: 6035

Facname: AS TOWER EFFLUENT & FMWD-NITRATE - BLEND

Factype: Treatment_plant Facactivitycode: A
Trtobjective: inorganics removal Trtprocess: rapid mix

Factypecode: TP

Pwsid: CA1910166 Facid: CA1910166006

Facname: AS TOWER EFFLUENT & FMWD-NITRATE - BLEND

Factype: Treatment_plant Facactivitycode: A

Trtobjective: inorganics removal Trtprocess: rapid mix

Factypecode: TP

Pwsid: CA1910166 Facid: CA1910166008

Facname: WELLS 1,2,3 & 4 AIR STRIPPING TOWER EFF

Factype: Treatment_plant Facactivitycode: A

Trtobjective: disinfection Trtprocess: gaseous chlorination, post

Factypecode: TP

PWS ID: CA1910166 PWS name: VALLEY WATER CO.

Address: Not Reported Care of: Not Reported

City: LA CANADA FLINTRIGE State: CA

Zip: 91012 Owner: VALLEY WATER CO.

Source code: Purchases surface water Population: 9500

PWS ID: CA1910166 PWS type: Not Reported PWS name: Not Reported PWS address: Not Reported PWS city: Not Reported PWS state: Not Reported PWS zip: Not Reported County: Not Reported

Source: Ground water Treatment Objective: INORGANICS REMOVAL

Process: RAPID MIX Population: 9477

County: Not Reported Source: Ground water

Treatment Objective: ORGANICS REMOVAL Process: AERATION, PACKED TOWER

Population: 9477

PWS ID: CA1910166 Activity status: Active

Date system activated: 9205 Date system deactivated: Not Reported

Retail population: 00013000 System name: VALLEY WATER CO.

GEOCHECK®-PHYSICAL SETTING SOURCE MAP FINDINGS

System address: Not Reported System address: 4524 HAMPTON RD,BOX 706

System city: LA CANADA System state: CA

System zip: 91012

County FIPS: 037 City served: LA CANADA FLINT

Population served: 10,001 - 50,000 Persons Treatment: Mixed (treated and untreated)

Latitude: 341215 Longitude: 1181200

System Name: VALLEY WATER CO. Violation Type: 22

Contaminant:3100Compliance Begin:1994-06-01Compliance End:1994-06-30Violation ID:9407002Enforcement Date:1994-11-08Enforcement Action:SFJ

System Name: VALLEY WATER CO. Violation Type: 22

Contaminant:3100Compliance Begin:1994-06-01Compliance End:1994-06-30Violation ID:9407002Enforcement Date:1994-11-08Enforcement Action:SIF

System Name: VALLEY WATER CO. Violation Type: 22

 Contaminant:
 3100
 Compliance Begin:
 1994-06-01

 Compliance End:
 1994-06-30
 Violation ID:
 9407002

 Enforcement Date:
 1994-11-08
 Enforcement Action:
 SOX

15
West CA WELLS CADWR8000007522
1/2 - 1 Mile

Higher

 State Well #:
 01N13W01E001S
 Station ID:
 48967

 Well Name:
 D-6F
 Well Use:
 Observation

Well Type: Single Well Well Depth: 0

Basin Name: Raymond Well Completion Rpt #: Not Reported

16 East CA WELLS CADWR8000007518

1/2 - 1 Mile Lower

State Well #: Not Reported Station ID: 48954
Well Name: MW-14 Well Use: Observation

Well Type: Single Well Well Depth: 588

Basin Name: Raymond Well Completion Rpt #: Not Reported

17
ESE CA WELLS CADWR8000007486
1/2 - 1 Mile

Lower

 State Well #:
 Not Reported
 Station ID:
 48959

 Well Name:
 MW-21
 Well Use:
 Observation

 Well Type:
 Single Well
 Well Depth:
 416

Basin Name: Raymond Well Completion Rpt #: Not Reported

GEOCHECK®- PHYSICAL SETTING SOURCE MAP FINDINGS

Map ID Direction Distance Elevation

Database EDR ID Number

CADWR8000007525 **CA WELLS**

18 East 1/2 - 1 Mile Lower

> State Well #: Not Reported Station ID: 48960 MW-22 Well Name: Well Use: Observation

Well Type: Single Well Well Depth: 634

Basin Name: Raymond Well Completion Rpt #: Not Reported

GEOCHECK®- PHYSICAL SETTING SOURCE MAP FINDINGS RADON

AREA RADON INFORMATION

State Database: CA Radon

Radon Test Results

Zipcode	Num Tests	> 4 pCi/L
91011	57	2

Federal EPA Radon Zone for LOS ANGELES County: 2

Note: Zone 1 indoor average level > 4 pCi/L.

: Zone 2 indoor average level >= 2 pCi/L and <= 4 pCi/L.

: Zone 3 indoor average level < 2 pCi/L.

Federal Area Radon Information for LOS ANGELES COUNTY, CA

Number of sites tested: 63

Area	Average Activity	% <4 pCi/L	% 4-20 pCi/L	% >20 pCi/L
Living Area - 1st Floor Living Area - 2nd Floor	0.711 pCi/L Not Reported	98% Not Reported	2% Not Reported	0% Not Reported
Basement	0.933 pCi/L	100%	0%	0%

PHYSICAL SETTING SOURCE RECORDS SEARCHED

TOPOGRAPHIC INFORMATION

USGS 7.5' Digital Elevation Model (DEM)

Source: United States Geologic Survey

EDR acquired the USGS 7.5' Digital Elevation Model in 2002 and updated it in 2006. The 7.5 minute DEM corresponds to the USGS 1:24,000- and 1:25,000-scale topographic quadrangle maps. The DEM provides elevation data with consistent elevation units and projection.

Current USGS 7.5 Minute Topographic Map Source: U.S. Geological Survey

HYDROLOGIC INFORMATION

Flood Zone Data: This data was obtained from the Federal Emergency Management Agency (FEMA). It depicts 100-year and 500-year flood zones as defined by FEMA. It includes the National Flood Hazard Layer (NFHL) which incorporates Flood Insurance Rate Map (FIRM) data and Q3 data from FEMA in areas not covered by NFHL.

Source: FEMA

Telephone: 877-336-2627

Date of Government Version: 2003, 2015

NWI: National Wetlands Inventory. This data, available in select counties across the country, was obtained by EDR in 2002, 2005 and 2010 from the U.S. Fish and Wildlife Service.

State Wetlands Data: Wetland Inventory Source: Department of Fish and Wildlife

Telephone: 916-445-0411

HYDROGEOLOGIC INFORMATION

AQUIFLOW^R Information System

Source: EDR proprietary database of groundwater flow information

EDR has developed the AQUIFLOW Information System (AIS) to provide data on the general direction of groundwater flow at specific points. EDR has reviewed reports submitted to regulatory authorities at select sites and has extracted the date of the report, hydrogeologically determined groundwater flow direction and depth to water table information.

GEOLOGIC INFORMATION

Geologic Age and Rock Stratigraphic Unit

Source: P.G. Schruben, R.E. Arndt and W.J. Bawiec, Geology of the Conterminous U.S. at 1:2,500,000 Scale - A digital representation of the 1974 P.B. King and H.M. Beikman Map, USGS Digital Data Series DDS - 11 (1994).

STATSGO: State Soil Geographic Database

Source: Department of Agriculture, Natural Resources Conservation Service (NRCS)

The U.S. Department of Agriculture's (USDA) Natural Resources Conservation Service (NRCS) leads the national Conservation Soil Survey (NCSS) and is responsible for collecting, storing, maintaining and distributing soil survey information for privately owned lands in the United States. A soil map in a soil survey is a representation of soil patterns in a landscape. Soil maps for STATSGO are compiled by generalizing more detailed (SSURGO) soil survey maps.

SSURGO: Soil Survey Geographic Database

Source: Department of Agriculture, Natural Resources Conservation Service (NRCS)

Telephone: 800-672-5559

SSURGO is the most detailed level of mapping done by the Natural Resources Conservation Service, mapping scales generally range from 1:12,000 to 1:63,360. Field mapping methods using national standards are used to construct the soil maps in the Soil Survey Geographic (SSURGO) database. SSURGO digitizing duplicates the original soil survey maps. This level of mapping is designed for use by landowners, townships and county natural resource planning and management.

PHYSICAL SETTING SOURCE RECORDS SEARCHED

LOCAL / REGIONAL WATER AGENCY RECORDS

FEDERAL WATER WELLS

PWS: Public Water Systems

Source: EPA/Office of Drinking Water

Telephone: 202-564-3750

Public Water System data from the Federal Reporting Data System. A PWS is any water system which provides water to at least 25 people for at least 60 days annually. PWSs provide water from wells, rivers and other sources.

PWS ENF: Public Water Systems Violation and Enforcement Data

Source: EPA/Office of Drinking Water

Telephone: 202-564-3750

Violation and Enforcement data for Public Water Systems from the Safe Drinking Water Information System (SDWIS) after August 1995. Prior to August 1995, the data came from the Federal Reporting Data System (FRDS).

USGS Water Wells: USGS National Water Inventory System (NWIS)

This database contains descriptive information on sites where the USGS collects or has collected data on surface water and/or groundwater. The groundwater data includes information on wells, springs, and other sources of groundwater.

STATE RECORDS

Water Well Database

Source: Department of Water Resources

Telephone: 916-651-9648

California Drinking Water Quality Database Source: Department of Public Health

Telephone: 916-324-2319

The database includes all drinking water compliance and special studies monitoring for the state of California since 1984. It consists of over 3,200,000 individual analyses along with well and water system information.

OTHER STATE DATABASE INFORMATION

California Oil and Gas Well Locations Source: Department of Conservation

Telephone: 916-323-1779

Oil and Gas well locations in the state.

California Earthquake Fault Lines

Source: California Division of Mines and Geology

The fault lines displayed on EDR's Topographic map are digitized quaternary fault lines prepared in 1975 by the United State Geological Survey. Additional information (also from 1975) regarding activity at specific fault lines comes from California's Preliminary Fault Activity Map prepared by the California Division of Mines and Geology.

RADON

State Database: CA Radon

Source: Department of Public Health

Telephone: 916-210-8558 Radon Database for California

Area Radon Information

Source: USGS

Telephone: 703-356-4020

The National Radon Database has been developed by the U.S. Environmental Protection Agency

(USEPA) and is a compilation of the EPA/State Residential Radon Survey and the National Residential Radon Survey. The study covers the years 1986 - 1992. Where necessary data has been supplemented by information collected at

private sources such as universities and research institutions.

PHYSICAL SETTING SOURCE RECORDS SEARCHED

EPA Radon Zones Source: EPA

Telephone: 703-356-4020

Sections 307 & 309 of IRAA directed EPA to list and identify areas of U.S. with the potential for elevated indoor

radon levels.

OTHER

Airport Landing Facilities: Private and public use landing facilities

Source: Federal Aviation Administration, 800-457-6656

Epicenters: World earthquake epicenters, Richter 5 or greater

Source: Department of Commerce, National Oceanic and Atmospheric Administration

California Earthquake Fault Lines: The fault lines displayed on EDR's Topographic map are digitized quaternary fault lines, prepared in 1975 by the United State Geological Survey. Additional information (also from 1975) regarding activity at specific fault lines comes from California's Preliminary Fault Activity Map prepared by the California Division of Mines and Geology.

STREET AND ADDRESS INFORMATION

© 2015 TomTom North America, Inc. All rights reserved. This material is proprietary and the subject of copyright protection and other intellectual property rights owned by or licensed to Tele Atlas North America, Inc. The use of this material is subject to the terms of a license agreement. You will be held liable for any unauthorized copying or disclosure of this material.

APPENDIX IV SUPPORTING DOCUMENTATION

045.01384 600 W FOOTHILL BLVD

600 W FOOTHILL BLVD LA CANADA FLINTRIDGE, CA 91011

Inquiry Number: 5755413.8

August 19, 2019

The EDR Aerial Photo Decade Package



EDR Aerial Photo Decade Package

08/19/19

Site Name: **Client Name:**

045.01384 600 W FOOTHILL E 600 W FOOTHILL BLVD

EFI Global Inc. 5261 West Imperial Highway LA CANADA FLINTRIDGE, CA Los Angeles, CA 90045 EDR Inquiry # 5755413.8 Contact: Natalie Penado



Environmental Data Resources, Inc. (EDR) Aerial Photo Decade Package is a screening tool designed to assist environmental professionals in evaluating potential liability on a target property resulting from past activities. EDR's professional researchers provide digitally reproduced historical aerial photographs, and when available, provide one photo per decade.

Search Results:

<u>Year</u>	<u>Scale</u>	<u>Details</u>	Source
2016	1"=500'	Flight Year: 2016	USDA/NAIP
2012	1"=500'	Flight Year: 2012	USDA/NAIP
2009	1"=500'	Flight Year: 2009	USDA/NAIP
2005	1"=500'	Flight Year: 2005	USDA/NAIP
2002	1"=500'	Flight Date: June 06, 2002	USDA
1994	1"=500'	Acquisition Date: May 31, 1994	USGS/DOQQ
1989	1"=500'	Flight Date: August 22, 1989	USDA
1983	1"=500'	Flight Date: November 19, 1983	EDR Proprietary Brewster Pacific
1979	1"=500'	Flight Date: February 05, 1979	EDR Proprietary Brewster Pacific
1977	1"=500'	Flight Date: February 14, 1977	EDR Proprietary Brewster Pacific
1964	1"=500'	Flight Date: August 08, 1964	USGS
1954	1"=500'	Flight Date: March 02, 1954	USDA
1952	1"=500'	Flight Date: August 15, 1952	USGS
1948	1"=500'	Flight Date: July 13, 1948	USGS
1938	1"=500'	Flight Date: March 07, 1938	USDA
1928	1"=500'	Flight Date: January 01, 1928	FAIR

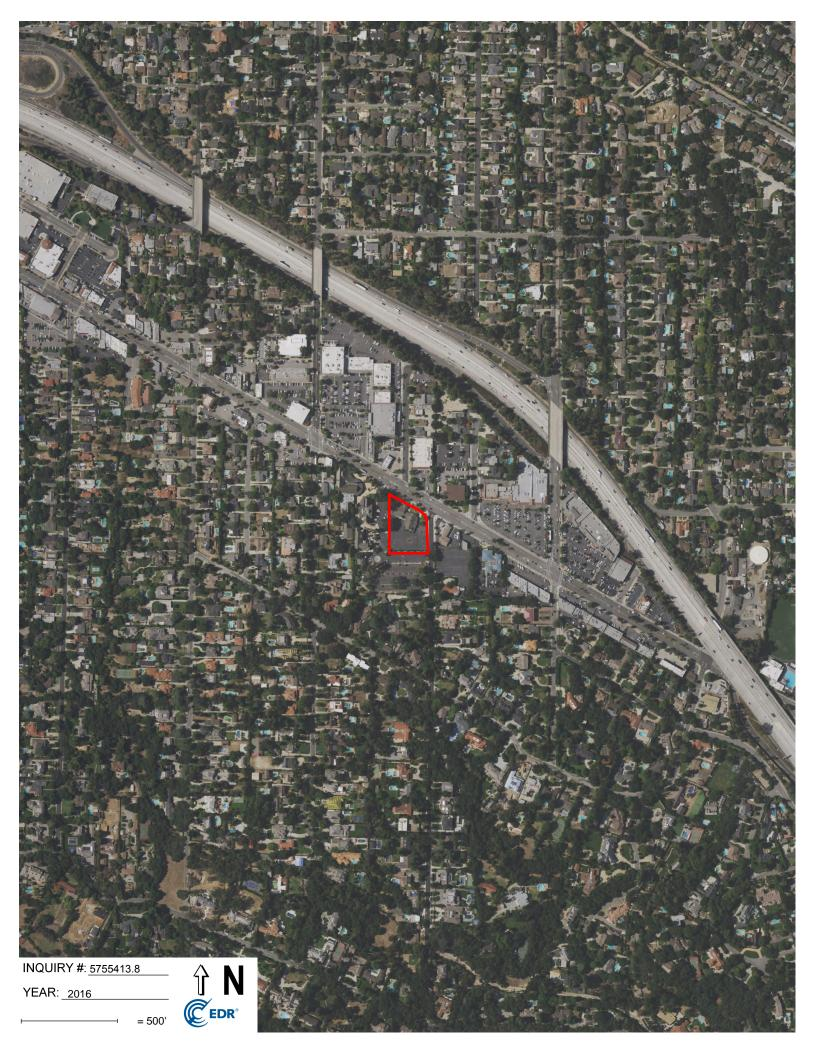
When delivered electronically by EDR, the aerial photo images included with this report are for ONE TIME USE ONLY. Further reproduction of these aerial photo images is prohibited without permission from EDR. For more information contact your EDR Account Executive.

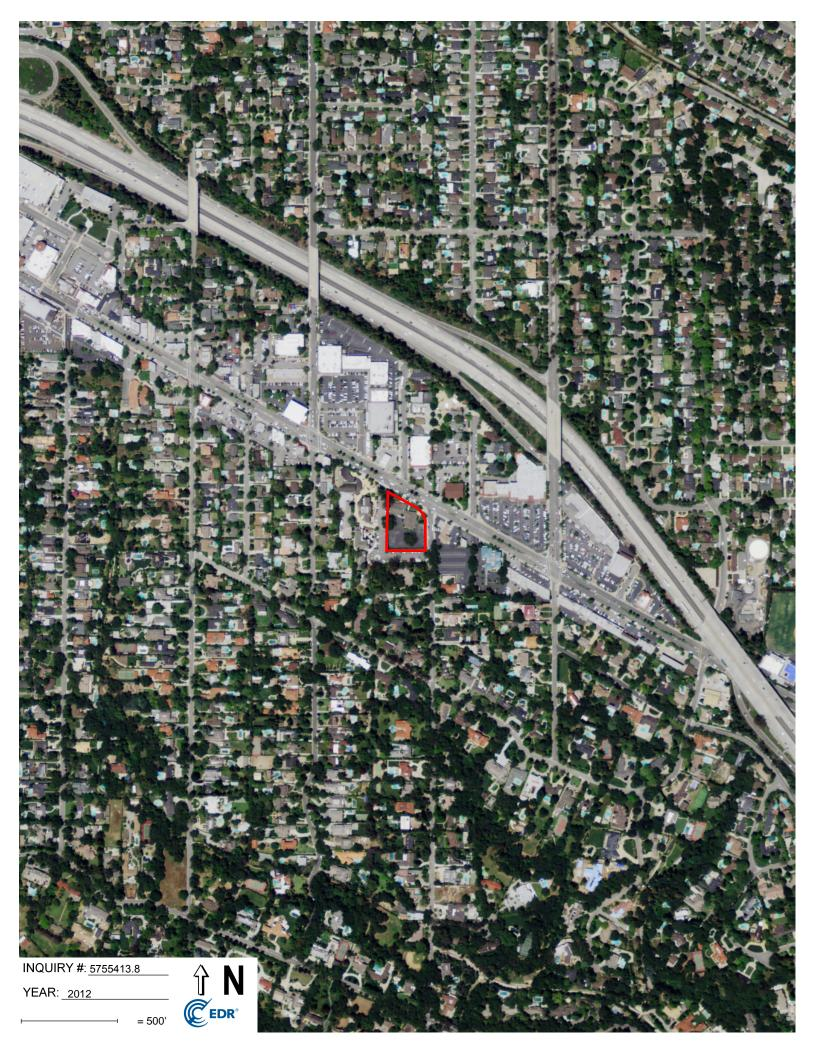
Disclaimer - Copyright and Trademark Notice

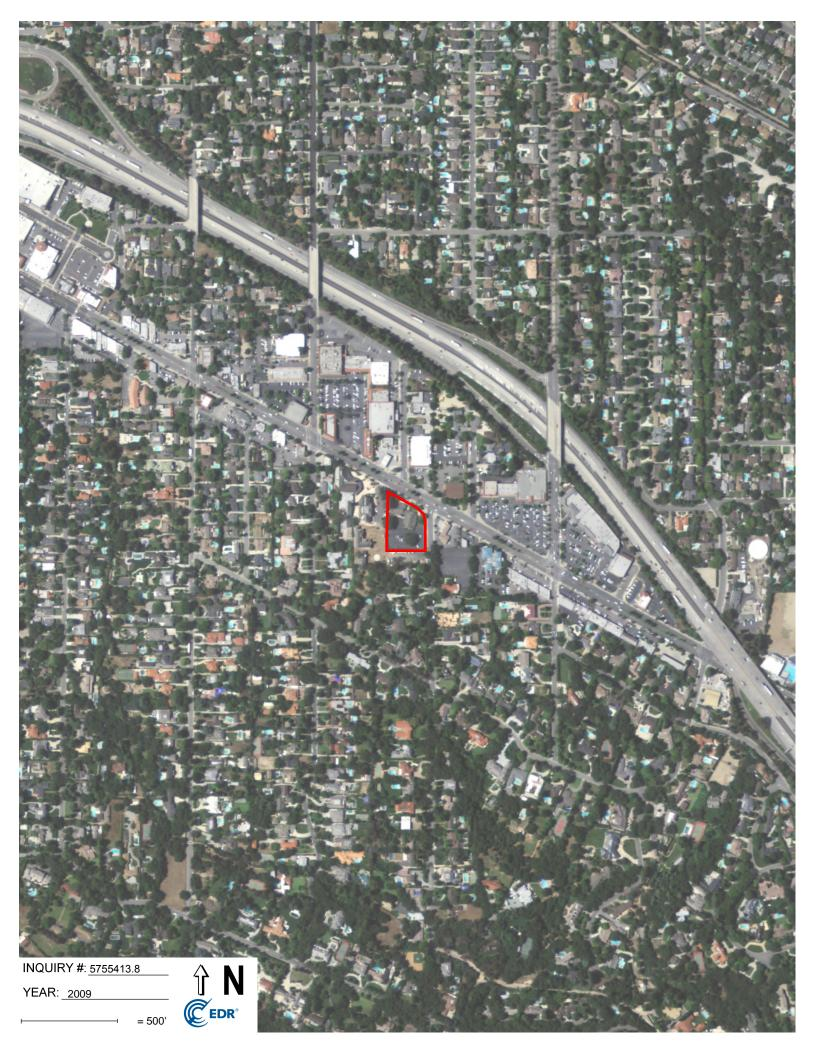
This Report contains certain information obtained from a variety of public and other sources reasonably available to Environmental Data Resources, Inc. It cannot be concluded from this Report that coverage information for the target and surrounding properties does not exist from other sources. NO WARRANTY EXPRESSED OR IMPLIED, IS MADE WHATSOEVER IN CONNECTION WITH THIS REPORT. ENVIRONMENTAL DATA RESOURCES, INC. SPECIFICALLY DISCLAIMS THE MAKING OF ANY SUCH WARRANTIES, INCLUDING WITHOUT LIMITATION, MERCHANTABILITY OR FITNESS FOR A PARTICULAR USE OR PURPOSE. ALL RISK IS ASSUMED BY THE USER. IN NO EVENT SHALL ENVIRONMENTAL DATA RESOURCES, INC. BE LIABLE TO ANYONE, WHETHER ARISING OUT OF ERRORS OR OMISSIONS, NEGLIGENCE, ACCIDENT OR ANY OTHER CAUSE, FOR ANY LOSS OF DAMAGE, INCLUDING, WITHOUT LIMITATION, SPECIAL, INCIDENTAL, CONSEQUENTIAL, OR EXEMPLARY DAMAGES. ANY LIABILITY ON THE PART OF ENVIRONMENTAL DATA RESOURCES, INC. IS STRICTLY LIMITED TO A REFUND OF THE AMOUNT PAID FOR THIS REPORT. Purchaser accepts this Report "AS IS". Any analyses, estimates, ratings, environmental risk levels or risk codes provided in this Report are provided for illustrative purposes only, and are not intended to provide, nor should they be interpreted as providing any facts regarding, or prediction or forecast of, any environmental risk for any property. Only a Phase I Environmental Site Assessment performed by an environmental professional can provide information regarding the environmental risk for any property. Additionally, the information provided in this Report is not to be construed as legal advice.

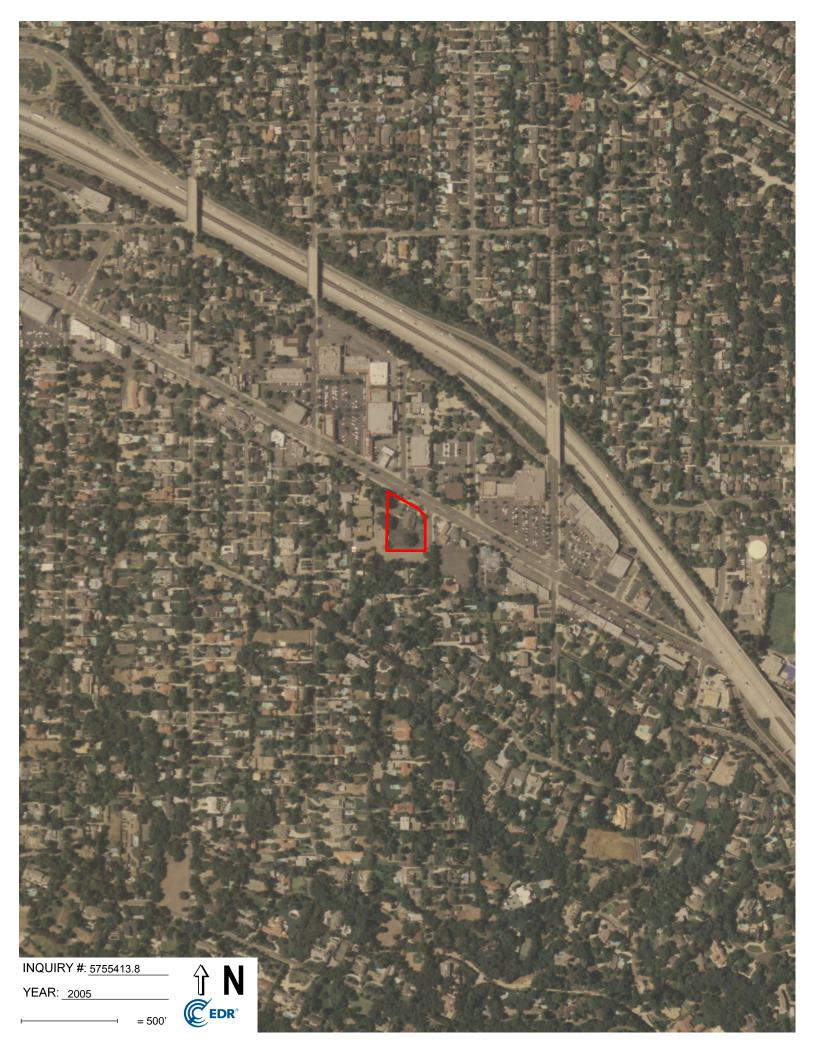
Copyright 2019 by Environmental Data Resources, Inc. All rights reserved. Reproduction in any media or format, in whole or in part, of any report or map of Environmental Data Resources, Inc., or its affiliates, is prohibited without prior written permission.

EDR and its logos (including Sanborn and Sanborn Map) are trademarks of Environmental Data Resources, Inc. or its affiliates. All other trademarks used herein are the property of their respective owners.


































045.01384 600 W FOOTHILL BLVD

600 W FOOTHILL BLVD LA CANADA FLINTRIDGE, CA 91011

Inquiry Number: 5755413.5

August 20, 2019

The EDR-City Directory Abstract



TABLE OF CONTENTS

SECTION

Executive Summary

Findings

City Directory Images

Thank you for your business.Please contact EDR at 1-800-352-0050 with any questions or comments.

Disclaimer - Copyright and Trademark Notice

This Report contains certain information obtained from a variety of public and other sources reasonably available to Environmental Data Resources, Inc. It cannot be concluded from this Report that coverage information for the target and surrounding properties does not exist from other sources. NO WARRANTY EXPRESSED OR IMPLIED, IS MADE WHATSOEVER IN CONNECTION WITH THIS REPORT. ENVIRONMENTAL DATA RESOURCES, INC. SPECIFICALLY DISCLAIMS THE MAKING OF ANY SUCH WARRANTIES, INCLUDING WITHOUT LIMITATION, MERCHANTABILITY OR FITNESS FOR A PARTICULAR USE OR PURPOSE. ALL RISK IS ASSUMED BY THE USER. IN NO EVENT SHALL ENVIRONMENTAL DATA RESOURCES, INC. BE LIABLE TO ANYONE, WHETHER ARISING OUT OF ERRORS OR OMISSIONS, NEGLIGENCE, ACCIDENT OR ANY OTHER CAUSE, FOR ANY LOSS OR DAMAGE, INCLUDING. WITHOUT LIMITATION, SPECIAL, INCIDENTAL, CONSEQUENTIAL, OR EXEMPLARY DAMAGES. ANY LIABILITY ON THE PART OF ENVIRONMENTAL DATA RESOURCES, INC. IS STRICTLY LIMITED TO A REFUND OF THE AMOUNT PAID FOR THIS REPORT. Purchaser accepts this Report "AS IS". Any analyses, estimates, ratings, environmental risk levels or risk codes provided in this Report are provided for illustrative purposes only, and are not intended to provide, nor should they be interpreted as providing any facts regarding, or prediction orforecast of, any environmental risk for any property. Only a Phase I Environmental Site Assessment performed by an environmental professional can provide information regarding the environmental risk for any property. Additionally, the information provided in this Report is not to be construed as legal advice.

Copyright 2017 by Environmental Data Resources, Inc. All rights reserved. Reproduction in any media or format, in whole or in part, of any report or map of Environmental Data Resources, Inc. or its affiliates is prohibited without prior written permission.

EDR and its logos (including Sanborn and Sanborn Map) are trademarks of Environmental Data Resources, Inc. or its affiliates. All other trademarks used herein are the property of their respective owners.

EXECUTIVE SUMMARY

DESCRIPTION

Environmental Data Resources, Inc.'s (EDR) City Directory Abstract is a screening tool designed to assist environmental professionals in evaluating potential liability on a target property resulting from past activities. EDR's City Directory Abstract includes a search and abstract of available city directory data. For each address, the directory lists the name of the corresponding occupant at five year intervals.

RECORD SOURCES

EDR's Digital Archive combines historical directory listings from sources such as Cole Information and Dun & Bradstreet. These standard sources of property information complement and enhance each other to provide a more comprehensive report.

EDR is licensed to reproduce certain City Directory works by the copyright holders of those works. The purchaser of this EDR City Directory Report may include it in report(s) delivered to a customer. Reproduction of City Directories without permission of the publisher or licensed vendor may be a violation of copyright.



RESEARCH SUMMARY

The following research sources were consulted in the preparation of this report. An "X" indicates where information was identified in the source and provided in this report.

<u>Year</u>	<u>Source</u>	<u>TP</u>	<u>Adjoining</u>	Text Abstract	Source Image
2010	Haines Criss-Cross Directory	X	Χ	X	-
2005	Haines Criss-Cross Directory	Χ	X	Χ	-
1999	Haines Criss-Cross Directory	Χ	X	X	-
1996	Haines Criss-Cross Directory	Χ	X	X	-
1990	Haines Criss-Cross Directory	Χ	X	X	-
1985	Haines Criss-Cross Directory	Χ	X	X	-
1980	Haines Criss-Cross Directory	Χ	X	X	-
1975	Haines Criss-Cross Directory	Χ	X	X	-
1973	Haines Criss-Cross Directory	Χ	X	X	-

EXECUTIVE SUMMARY

SELECTED ADDRESSES

The following addresses were selected by the client, for EDR to research. An "X" indicates where information was identified.

<u>Address</u>	<u>Type</u>	<u>Findings</u>
548 W FOOTHILL BLVD	Client Entered	
607 W FOOTHILL BLVD	Client Entered	X
626 W FOOTHILL BLVD	Client Entered	X

TARGET PROPERTY INFORMATION

ADDRESS

600 W FOOTHILL BLVD LA CANADA FLINTRIDGE, CA 91011

FINDINGS DETAIL

Target Property research detail.

W FOOTHILL BLVD

600 W FOOTHILL BLVD

<u>Year</u>	<u>Uses</u>	<u>Source</u>
2010	Christain Scn Chrchs & Rdng Rms	Haines Criss-Cross Directory
2005	Christain Scn Chrchs Rdng	Haines Criss-Cross Directory
1999	Christain Scn Ch	Haines Criss-Cross Directory
1996	Christain Scn Ch	Haines Criss-Cross Directory
1990	Christain Scn Ch	Haines Criss-Cross Directory
1985	Christain Scn L Can	Haines Criss-Cross Directory
1980	No Return	Haines Criss-Cross Directory
1975	Christain Scn Ch	Haines Criss-Cross Directory
1973	Christain Scn Ch	Haines Criss-Cross Directory

ADJOINING PROPERTY DETAIL

The following Adjoining Property addresses were researched for this report. Detailed findings are provided for each address.

W FOOTHILL BLVD

550 W FOOTHILL BLVD

<u>Year</u>	<u>Uses</u>	<u>Source</u>
2010	Smog Pros	Haines Criss-Cross Directory
2005	Arco	Haines Criss-Cross Directory
	Smog Pros	Haines Criss-Cross Directory
1999	Arco	Haines Criss-Cross Directory
	Smog Pros	Haines Criss-Cross Directory
1996	Arco	Haines Criss-Cross Directory
	Smog Pros	Haines Criss-Cross Directory
1990	Arco	Haines Criss-Cross Directory
1985	Ca Towing Co	Haines Criss-Cross Directory
	Leons Arco	Haines Criss-Cross Directory
1980	Atl Richfld Lacanad	Haines Criss-Cross Directory
	Leons Arco	Haines Criss-Cross Directory
1975	Atlantic Richfield	Haines Criss-Cross Directory
	Buckhalter G Arco	Haines Criss-Cross Directory
1973	Pauls Arco Service	Haines Criss-Cross Directory

555 W FOOTHILL BLVD

<u>Year</u>	<u>Uses</u>	<u>Source</u>
2010	World Savings	Haines Criss-Cross Directory
2005	World Savings	Haines Criss-Cross Directory
1999	Geart Western Invstmt	Haines Criss-Cross Directory
	Wash Mutual Bank	Haines Criss-Cross Directory
1996	Geart Western Bank	Haines Criss-Cross Directory
	Geart Western Invstmt	Haines Criss-Cross Directory
1990	Home Federal	Haines Criss-Cross Directory
1985	Home Federal	Haines Criss-Cross Directory
1980	Home Fdrl Svngs & Ln	Haines Criss-Cross Directory
1975	Home Fed Savng & Loan	Haines Criss-Cross Directory

5755413-5 Page 3

601 W FOOTHILL BLVD

<u>Year</u>	<u>Uses</u>	<u>Source</u>
2005	No Return	Haines Criss-Cross Directory
1999	No Return	Haines Criss-Cross Directory
1996	No Return	Haines Criss-Cross Directory
1990	No Return	Haines Criss-Cross Directory
1985	No Return	Haines Criss-Cross Directory
1980	No Return	Haines Criss-Cross Directory
1975	No Return	Haines Criss-Cross Directory
1973	Tahoe Christms Tree	Haines Criss-Cross Directory

607 W FOOTHILL BLVD

<u>Year</u>	<u>Uses</u>	<u>Source</u>
2005	No Return	Haines Criss-Cross Directory
1999	No Return	Haines Criss-Cross Directory
1996	Us Postal Sv	Haines Criss-Cross Directory
1990	Us Postal Sv	Haines Criss-Cross Directory
1985	Us Postal Sv	Haines Criss-Cross Directory
1980	Us Pstl Sv Lacanada	Haines Criss-Cross Directory
1975	Us Postal Service	Haines Criss-Cross Directory
1973	Us Postal Service	Haines Criss-Cross Directory

610 W FOOTHILL BLVD

<u>Year</u>	<u>Uses</u>	Source
1990	Christain Scn Ch	Haines Criss-Cross Directory
1985	Christain Scn Lacan	Haines Criss-Cross Directory
1980	No Return	Haines Criss-Cross Directory
1975	Christain Scn Rdg Rm	Haines Criss-Cross Directory
1973	Christain Scn Rdg Rm	Haines Criss-Cross Directory

623 W FOOTHILL BLVD

<u>Year</u>	<u>Uses</u>	<u>Source</u>
2010	Chevron Station	Haines Criss-Cross Directory
2005	Chevron Station	Haines Criss-Cross Directory
1999	Chevron Station	Haines Criss-Cross Directory
1996	Chevron Station	Haines Criss-Cross Directory
1990	Chevron Station	Haines Criss-Cross Directory
1985	Chevron Station	Haines Criss-Cross Directory
1980	No Return	Haines Criss-Cross Directory
1975	Chevron Stndrd Sta	Haines Criss-Cross Directory

5755413-5 Page 4

YearUsesSource1973Standard Oil Sv StnHaines Criss-Cross Directory

626 W FOOTHILL BLVD

<u>Year</u>	<u>Uses</u>	<u>Source</u>
2010	Lacanada Presby Ch Infnt Dycre	Haines Criss-Cross Directory
	Westrn Alta	Haines Criss-Cross Directory
2005	Lacanada Presby Ch Infnt Dycre	Haines Criss-Cross Directory
	Lacanada Presbyterian Church	Haines Criss-Cross Directory
	Presby Church Lacanada	Haines Criss-Cross Directory
1999	Lacanada Presby Ch	Haines Criss-Cross Directory
	Lacanada Presby Ch Daycare Ct	Haines Criss-Cross Directory
	Presby Ch La Canada	Haines Criss-Cross Directory
1996	Lacanada Presby Ch	Haines Criss-Cross Directory
	Presby Ch La Canada	Haines Criss-Cross Directory
1990	Lacanada Presby Ch	Haines Criss-Cross Directory
	Presby Ch La Canada	Haines Criss-Cross Directory
1985	Lacanada Presby Ch	Haines Criss-Cross Directory
	Presbyterian Church	Haines Criss-Cross Directory
1980	Lacanada Presby Ch	Haines Criss-Cross Directory
	Presby Ch Lacanada	Haines Criss-Cross Directory
1975	Lacanada Presby Ch	Haines Criss-Cross Directory
	Presbyterian Church	Haines Criss-Cross Directory
1973	Lacanada Presby Ch	Haines Criss-Cross Directory
	Presbyterian Church	Haines Criss-Cross Directory

5755413-5 Page 5

ADJOINING PROPERTY: ADDRESSES NOT IDENTIFIED IN RESEARCH SOURCE

The following Adjoining Property addresses were researched for this report, and the addresses were not identified in research source.

Address Researched	Address Not Identified in Research Source
548 W FOOTHILL BLVD	2010, 2005, 1999, 1996, 1990, 1985, 1980, 1975, 1973
550 W FOOTHILL BLVD	No Years Found
555 W FOOTHILL BLVD	1973
601 W FOOTHILL BLVD	No Years Found
607 W FOOTHILL BLVD	2010
610 W FOOTHILL BLVD	No Years Found
623 W FOOTHILL BLVD	No Years Found
626 W FOOTHILL BLVD	No Years Found

045.01384 600 W FOOTHILL BLVD 600 W FOOTHILL BLVD LA CANADA FLINTRIDGE, CA 91011

Inquiry Number: 5755413.3

August 16, 2019

Certified Sanborn® Map Report



61/91/80

Certified Sanborn® Map Report

Client Name:

Site Name:



EFI Global Inc. 5261 West Imperial Highway Los Angeles, CA 90045 Contact: Natalie Penado 045.01384 600 W FOOTHILL ELVD LA CANADA FLINTRIDGE, CA EDR Inquiry # 5755413.3

The Sanborn Library has been searched by EDR and maps covering the target property location as provided by EFI Global Inc. were identified for the years listed below. The Sanborn Library is the largest, most complete collection of fire insurance maps. The collection includes maps from Sanborn, Bromley, Perris & Browne, Hopkins, Barlow, and others. Only Environmental Data Resources Inc. (EDR) is suthorized to grant rights for commercial reproduction of maps by the Sanborn Library LLC, the copyright holder for the collection. Results can be suthenticated by visiting www.edrnet.com/sanborn.

The Sanborn Library is continually enhanced with newly identified map archives. This report accesses all maps in the collection as of the day this report was generated.



Sanborn® Library search results

Certification #: F0B6-4EA6-9518

The Sanborn Library includes more than 1.2 million fire insurance maps from Sanborn, Bromley, Perris & Browne, Hopkins, Barlow and others which track historical property usage in approximately 12,000 American cities and towns. Collections searched:

Library of Congress

University Publications of America

▼ EDR Private Collection

The Sanborn Library LLC Since 1866™

Certified Sanborn Results:

Certification # F0B6-4EA6-9518

∀N # **Od**

Project 045.01384

УТЯЗЧОЯЧ ОЗЧЧАМИО

This report certifies that the complete holdings of the Sanborn Library, LLC collection have been searched based on client supplied target property information, and fire insurance maps covering the target property were not found.

Limited Permission To Make Copies

EFI Global Inc. (the client) is permitted to make up to FIVE photocopies of this Sanborn Map transmittal and each fire insurance map accompanying this report solely to an EDR Account Executive, the client may be permitted use of its customer. No one other than the client is authorized to make copies. Upon request made directly to an EDR Account Executive, the client may be permitted to make a limited number of additional photocopies. This permission is conditioned upon compliance by the client, its customer and their agents with EDR's copy of which is available upon request.

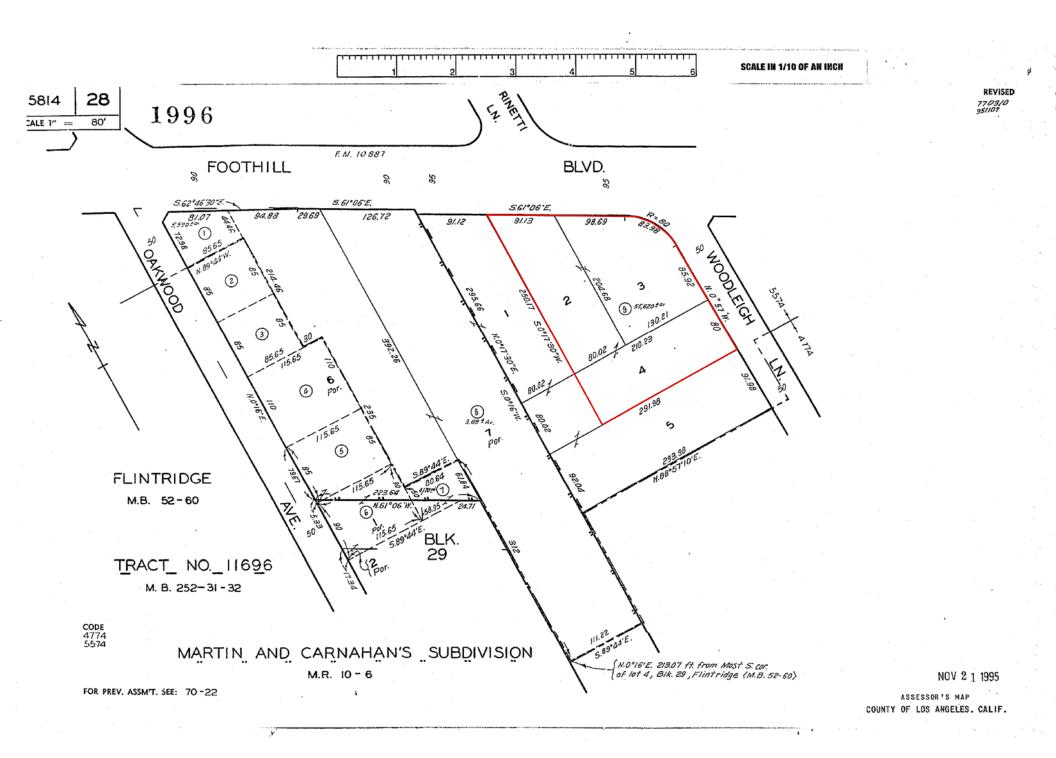
Disclaimer - Copyright and Trademark Notice

This Report contains certain information obtained from a variety of public and other sources reasonably available to Environmental Data Resources, Inc. It cannot be concluded from this Report that coverage information for the target and surrounding properties does not exist from other sources. NO WARRANTY BECOURCES, INC. SPECIFICALLY USES THE WARNING OF ANY SUCH WARRANTIES, INCLUDING WITHOUT LIMITATION, MERCHANTABILITY OR FITNESS FOR A PARTICULAR USE OR PURPOSE. ALL RISK IS ASSUMED BY THE USER, IN NO EVENT SHALL ENVIRONMENTAL DATA RESOURCES, INC. BE LIABLE TO ANYONE, WHETHER ARISING OUT OF ERRORS OR OMISSIONS, NEGLIGENCE, ACCIDENT OR ANY OTHER CAUSE, FOR ANY LOSS OF DAMAGE, INCLUDING, WITHOUT LIMITATION, SPECIAL, INCIDENTAL, CONSEQUENTIAL, OR EXEMPLARY DAMAGES. ANY LIABILITY ON THE PART OF ENVIRONMENTAL WITHOUT LIMITATION, SPECIAL, INCIDENTAL, CONSEQUENTIAL, OR ETHE AMOUNT PAID FOR THIS REPORT. PURPOSE OF DAMAGE, INCLUDING, WITHOUT LIMITATION, SPECIAL, INCIDENTAL, CONSEQUENTIAL, OR EXEMPLARY DAMAGES. ANY LIABILITY ON THE PART OF ENVIRONMENTAL WITHOUT LIMITATION, SPECIAL, INCIDENTAL, CONSEQUENTIAL, OR EXEMPLARY DAMAGES. ANY LIABILITY ON THE PART OF ENVIRONMENTAL WITHOUT LIMITATION, SPECIAL, INCIDENTAL, CONSEQUENTIAL, OR EXEMPLARY DAMAGES. ANY LIABILITY ON THE PART OF ENVIRONMENTAL ANY DAMAGE, INC. IS STRICTLY LIMITED TO A REFUND OF THE AMOUNT PAID FOR THIS REPORT. PURDSES ONLY, and are not intended to intended to any intended to an

Additionally, the information provided in this Report is not to be construed as legal advice.

Copyright 2019 by Environmental Data Resources, Inc. All rights reserved. Reproduction in any media or format, in whole or in part, of any report or map of Environmental Data Resources, Inc., or its affiliates, is prohibited without prior written permission.

EDR and its logos (including Sanborn and Sanborn Map) are trademarks of Environmental Data Resources, Inc. or its affiliates. All other trademarks used herein are the property of their respective owners.



♥ Summary

AIN: 5814-028-009 7

Situs Address:

600 FOOTHILL BLVD

LA CANAD-FLNTRDG CA 91011-3401

Use Type: Institutional Parcel Type: Regular Fee Parcel

Tax Rate Area: 05574

Parcel Status: Create Date:

ACTIVE

Delete Date:

Tax Status: CURRENT

Year Defaulted:

Exemption: Religious

Building (0103) & Land Overview

Use Code: 7100 Design Type: 7100 **Quality Class:** DX

of Units: Beds/Baths: 0/0 **Building SqFt:** 5,743 Year Built:

1949 Effective Year: 1949 Land SqFt: 55,590



(http://assessormap.co.la.ca.us/Geocortex/Essentials/REST/sites/PAIS/VirtualDirectory/AssessorMaps/ViewMap.html?val=5814-028)

Parcel Map (http://assessormap.co.la.ca.us/Geocortex/Essentials/REST/sites/PAIS/VirtualDirectory/AssessorMaps/ViewMap.html?val=5814-028) / Map Index (http://maps.assessor.lacounty.gov/Geocortex/Essentials/REST/sites/PAIS/VirtualDirectory/AssessorMaps/ViewMap.html?val=5814-NDX)

2020 Roll Preparation	2019 Current Roll	RC	Year	1975 Base Value
\$ 392,307 \$	384,615	G	1975	\$ 175,000
\$ 374,371 \$	367,031	G	1975	\$ 167,000
\$ 766,678 \$	751,646			\$ 342,000

Assessor's Responsible Division

District: North District Office

Region:

24633 GLENDALE Cluster:

North District Office (https://maps.google.com/?q=13800+Balboa+Blvd.+Sylmar%2C+CA+91342) ♀

13800 Balboa Blvd. Sylmar, CA 91342

Phone: (818) 833-6000 Toll Free: 1 (888) 807-2111 M-F 7:30 am to 5:00 pm



600 Foothill Blvd, La Canada Flintridge, CA 91011-3401



<

ð

Use Code = 7100 (Institutional)
Total SqFt (GIS): 55,590
Total SqFt (PDB): 55,617
Usable SqFt: 55,617

Acres: Land W' x D': 0 x 0

Sewers:
Flight Path:
X-Traffic:
Freeway:

Corner Lot: Golf Front: Horse Lot: View:

No No None

Zoning: LFR3-R15000* Code Split: No Impairment: None

Situs Address:

600 FOOTHILL BLVD LA CANAD-FLNTRDG CA 91011-3401

Legal Description (for assessment purposes):

TRACT # 11696 LOT COM AT SE COR OF LOT 4 TH N 0¢57' W 165.92 FT TH NW ON A CURVE CONCAVE TO SW RADIUS EQUALS 80 FT 83.98 FT TH N 61¢06' W 189.82 FT TH S $0 \not\in 17'30"$ W TO S LINE OF SD LOT TH E THEREON TO BEG PART OF LOT 4 AND ALL OF LOTS 2 AND LOT 3

Use Code: 7100 (Institutional)

7 = Institutional

1 = Church

0 = Unused or Unknown Code (No Meaning)

0 = One Story

Building Information

SUBPART: 0103 Design Type: 7100 **Quality Class:** DX # of Units: 0

Beds/Baths: 0/0 **Building SqFt:** 5,743

Year Built: 1949 1949 Effective Year: UC50 / / 0 Depreciation:

RCN Other: \$ 0 **RCN Other Trended:** \$0

Year Change:

Design Type: 7100 7 = Institutional 1 = Church

0 = Unused or Unknown Code (No Meaning) 0 = Unused or Unknown Code (No Meaning)

0

SUBPART: 0203 7200 Design Type: **Quality Class:** DX

Beds/Baths: 0/0 **Building SqFt:** 4,539 Year Built: 1958

Effective Year: 1958 Depreciation: UC50 / / 0

\$0 RCN Other: **RCN Other Trended:** \$0

Year Change:

of Units:

Design Type: 7200 7 = Institutional 2 = School

0 = Unused or Unknown Code (No Meaning)

0 = Unused or Unknown Code (No Meaning)

SUBPART: 0303 Design Type: 2700 **Quality Class:** $\mathsf{D}\mathsf{X}$

of Units: 0 Beds/Baths: 0/0 **Building SqFt:** 26,900

Year Built: 1953 Effective Year: 1953 Depreciation: UC20 / / 0

RCN Other: \$ 0 RCN Other Trended: \$ 0

Year Change:

Design Type: 2700

2 = Commercial

7 = Parking Lot (Commercial or Patron)

0 = Unused or Unknown Code (No Meaning)

0 = Unused or Unknown Code (No Meaning)

SUMMARY: Total

of Units: 0
Beds/Baths: 0/0
Building SqFt: 10,282

Avg SqFt/Unit:

▼ Events History

Ownership ()

Parcel Change ()

Show Re-Assessable Only: \Box

Recording Date	Seq. #	Re-Assessed	# Parcels	%	Ver. Code	DTT Sale Price		Assessed Value	
02/45/1967	50	Yes		00%-0		\$	0	\$	0

▼ Assessment History

Show All: Hide Inactive Rolls:

Showing 1 to 10 of 38 entries.

Bill Number	Bill Type	Bill Status	Date to Auditor	Recording Date	Total Value	Land Value	Improvement Value
220-PSEG				02/45/1967	\$ 766,678	\$ 392,307	\$ 374,371
2190000	R	Α	07/01/2019	02/45/1967	\$ 751,646	\$ 384,615	\$ 367,031
2180000	R	Α	07/19/2018	02/45/1967	\$ 736,909	\$ 377,074	\$ 359,835
2170000	R	Α	06/26/2017	02/45/1967	\$ 722,461	\$ 369,681	\$ 352,780
2160000	R	Α	07/05/2016	02/45/1967	\$ 708,296	\$ 362,433	\$ 345,863
2150000	R	Α	06/23/2015	02/45/1967	\$ 697,657	\$ 356,989	\$ 340,668
2140000	R	Α	06/24/2014	02/45/1967	\$ 683,992	\$ 349,997	\$ 333,995
2130000	R	Α	06/25/2013	02/45/1967	\$ 680,902	\$ 348,416	\$ 332,486
2120000	R	Α	06/27/2012	02/45/1967	\$ 667,552	\$ 341,585	\$ 325,967
2110000	R	Α	07/06/2011	02/45/1967	\$ 654,464	\$ 334,888	\$ 319,576

« 1 2 3 4 »

© 2017- Los Angeles County Assessor

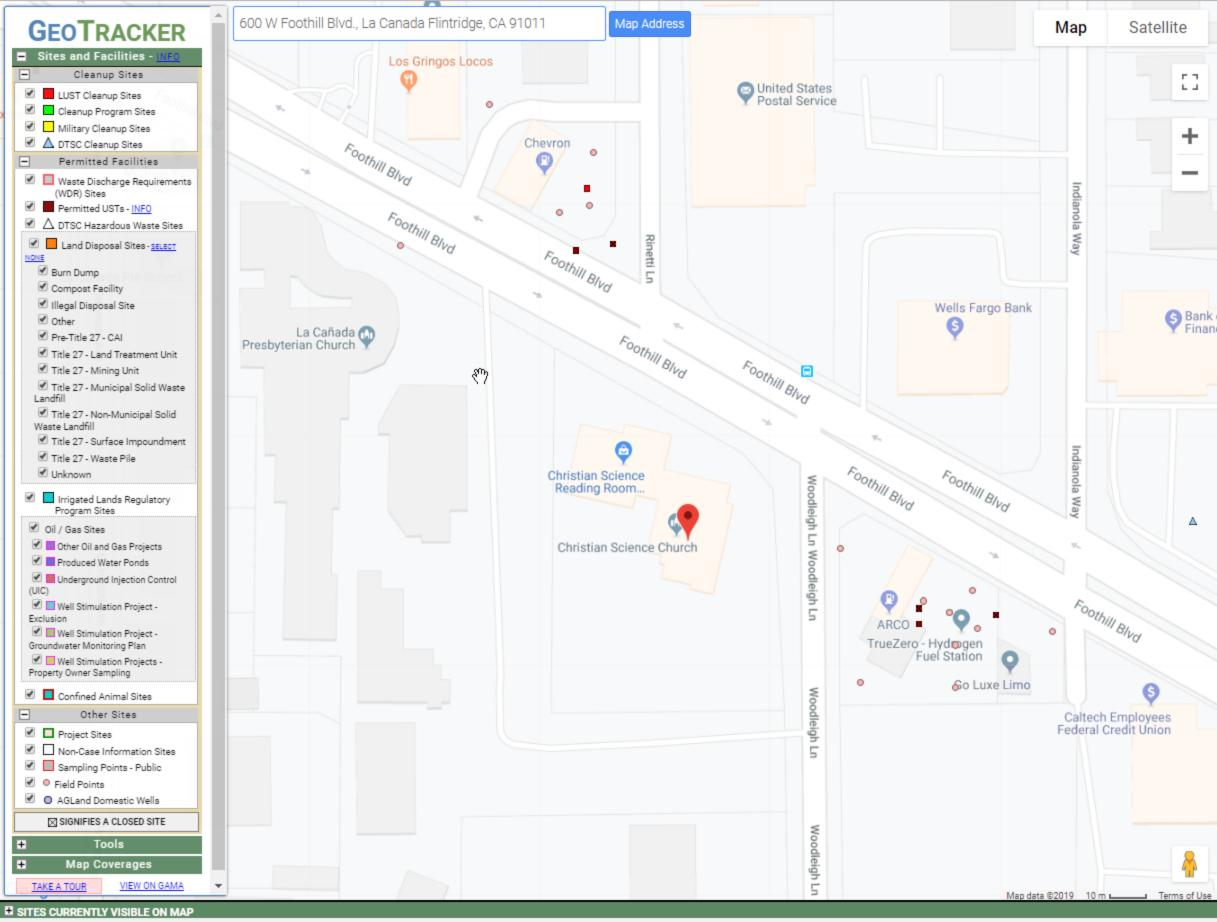
Contact Us (https://assessor.lacounty.gov/contact-us/) | Disclaimer (disclaimer) | FAQ (faq)

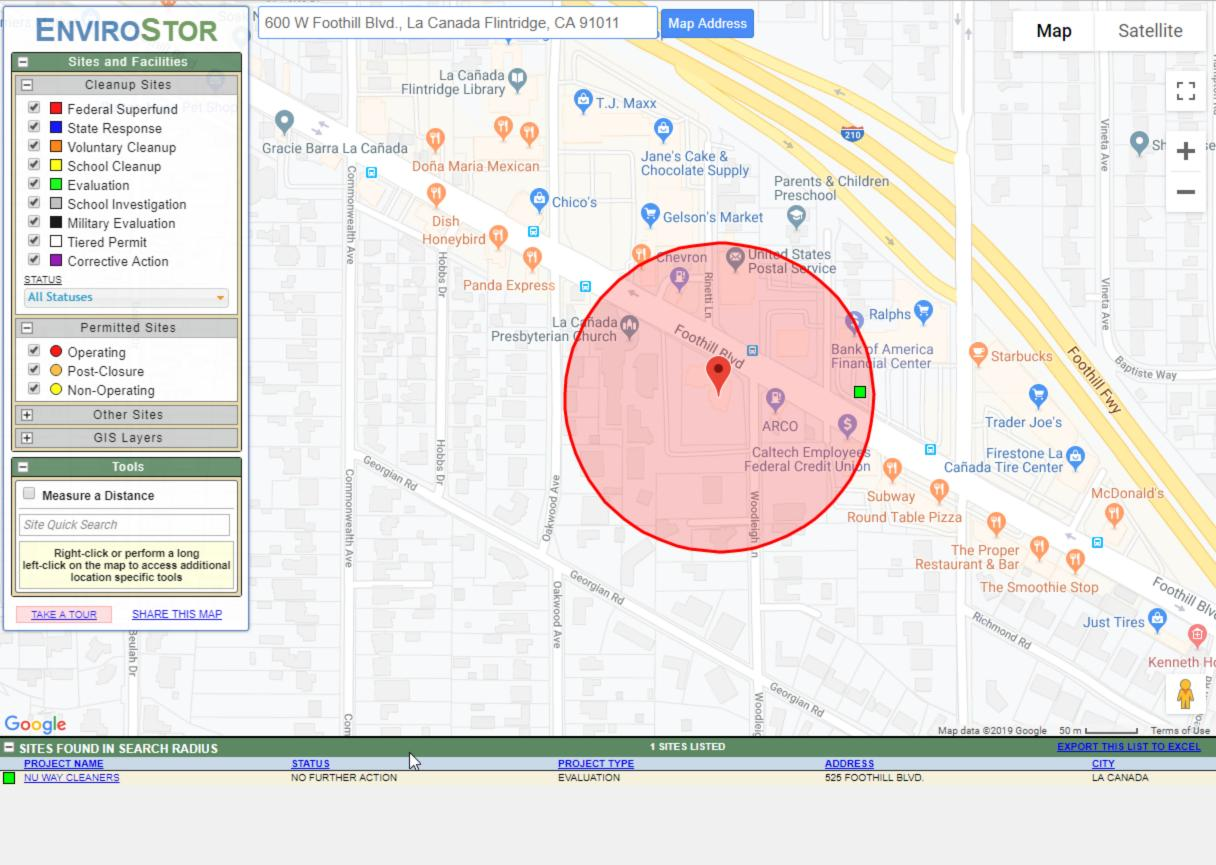
PDB Effective Date: 08/11/2019

f (https://facebook.com/LACAssessor)
 y (https://www.twitter.com/LACASSESSOR)

in (https://www.linkedin.com/company/los-angeles-county-office-of-the-assessor)

(https://youtube.com/u



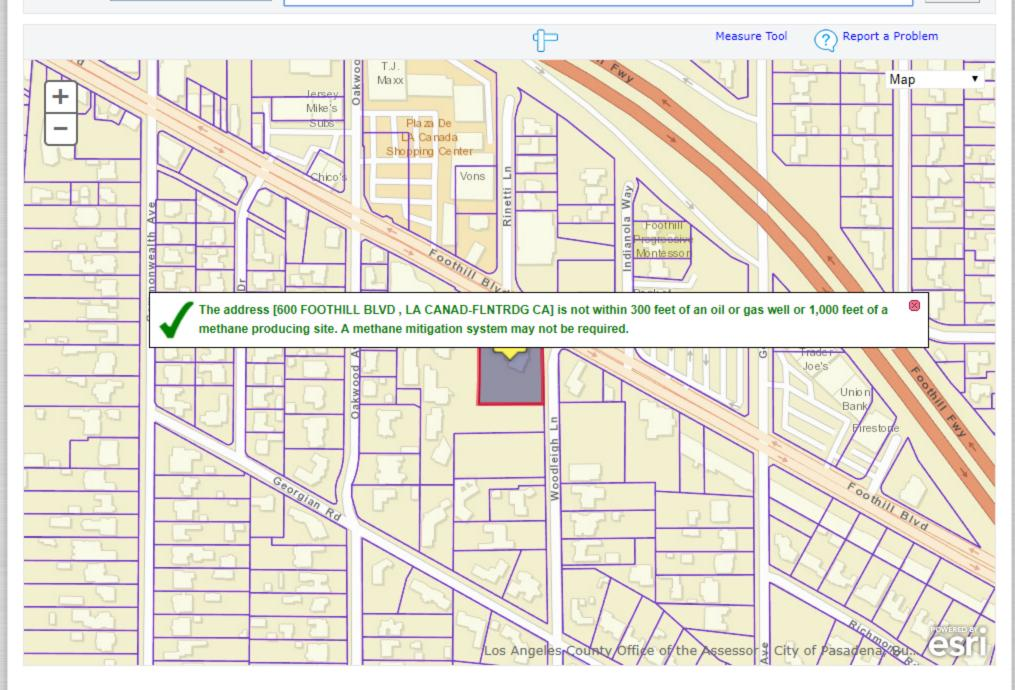


Online Services 3 Log In Residents * Businesses * News & Resources ▼ Help ▼ Home

Do I Need Methane Mitigation?

Find out if your property is within 1,000 feet of a methane producing site or 300 feet of an oil or gas well.

Search by: Address or Intersection ▼ 600 W Foothill Blvd., La Canada Flintridge, CA 91011 Search





B

1:4,514 34.199594 -118.19578



BASEMAPS >

National Wetlands Inventory

MAP LAYERS >

\checkmark	Wetlands	0	Θ
_	vveuarius	•	•

surface waters and wetlands

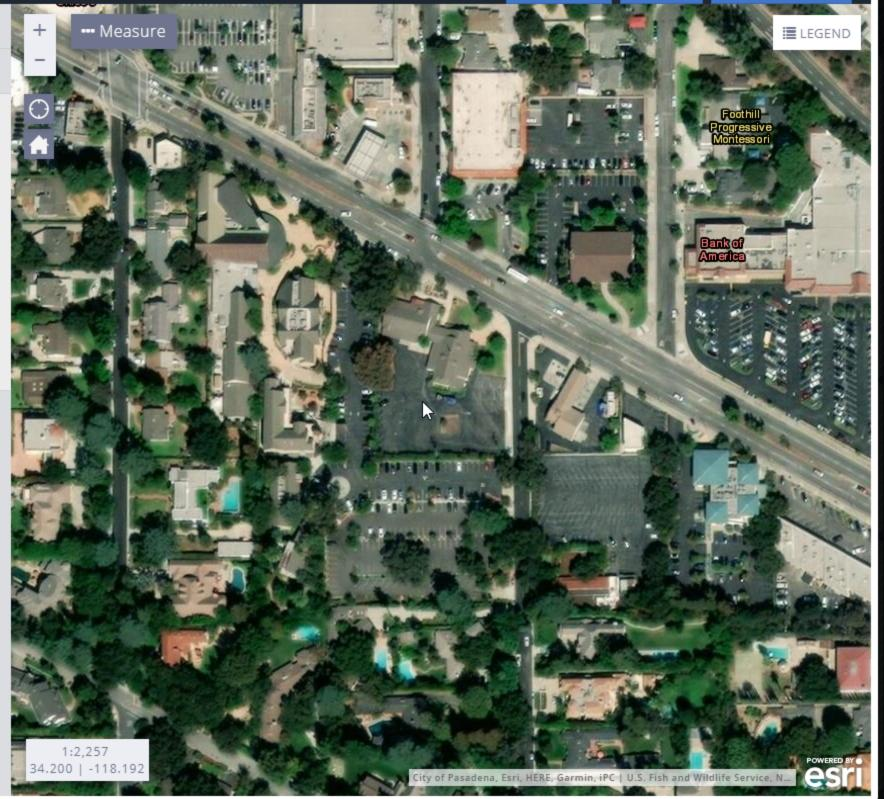
☐ Riparian **① ②**

☑ Data Source ① **②**

O Source Type

O Image Scale

O Image Year







Jared Blumenfeld
Secretary for
Environmental Protection

Department of Toxic Substances Control

Meredith Williams, Ph.D.
Acting Director
1001 "I" Street
P.O. Box 806
Sacramento, California 95812-0806



Facility Search Results

Selection Criteria:

Facility:

Search on: Physical Address

Street: Foothill Zip: 91011

Status: Active and Inactive

Sort Direction: asc Sorted By: Address Records Found: 188

EPA ID Number	Name	Address	City	Zip
CAL000169329	TOSCO CORPORATION STATION #30384	1001 FOOTHILL	LA CANADA	910110000
CAX000239194	UNION STATION (DAVE SILVERSTAR)	1001 FOOTHILL	LA CANADA	910110000
CAL000276960	CONOCO PHILLIPS # 251113	1001 FOOTHILL BLVD	LA CANADA	910113221
CAL000362718	WESTERN FUEL GROUP-LA CANADA-251113	3 1001 FOOTHILL BLVD	LA CANADA	910113221
CAD981644743	UNOCAL SERVICE STATION #1113	1001 FOOTHILL BLVD	LA CANADA	910110000
CAC002174729	ADELLE DAVIS FOUNDATION	1010 FOOTHILL BLVD	LA CANADA	910110000
CAC002646250	PETER WANIER	1010 FOOTHILL BLVD	LA CANADA	910113220
CAC001075240	1X PATRICIA REGHT	1019 FOOTHILL BLVD	LA CANADA	910110000
CAC002195169	LARRY MOSS	1029 FOOTHILL BLVD	LA CANADA	910110000
CAC002793263	HENRY SUAREZ	1030 FOOTHILL BLVD STE 20	1LA CANADA	910113241
CAL000069422	LA CANADA UNIFIED SCHOOL DISTRICT	1100 FOOTHILL BLVD	LA CANADA	910110000
CAL000022217	FLINTRIDGE CLEANERS	1121 FOOTHILL BLVD	LA CANADA	910110000
CAD981978265	FLINTRIDGE CLEANERS	1121 FOOTHILL BLVD	LA CANADA	910110000
CAP999002019	1X YOUR POOL PRODUCTS	1129 FOOTHILL BLVD	LA CANADA	910110000
CAP000000689	1X ABDUL'S MOBIL	1251 FOOTHILL BLVD	LA CANADA	910110000
CAL000123668	THOMAS SAWYER DC INC	1346 FOOTHILL #104	LA CANADA	910110000
CAL000156614	KEITH SERXNER D.D.S.,M.S.	1346 FOOTHILL BLVD	LA CANADA	910110000
CAL000308762	JOHN E PRATTE DDS, A PROFESSIONAL CORP.	1346 FOOTHILL BLVD STE 10	02LA CANADA	91011
CAL000197097	ROBERT WHEELER DDS	1346 FOOTHILL BLVD STE 30)2LA CANADA	910110000
CAL000302599	PETER S SUH DMD INC	1346 FOOTHILL BLVD STE 30	05LA CANADA FLINTRIDGE	91011
CAL000112170	ST CLAIRE CHIROPRACTIC	1369 FOOTHILL BLVD	LA CANADA	910110000
CAL000178203	LYTLE, TATE, & STAMPER	1370 FOOTHILL BLVD	LA CANADA	910110000
CAL000097116	LA CANADA PET CLINIC	1400 FOOTHILL BLVD	LA CANADA	910110000
CAL000157076	WILLIAM F. SCHUBERT MD	1407 FOOTHILL BLVD	LA CANADA	910110000
CAC002740167	WILLIAM F. SCHUBERT MD.	1407 FOOTHILL BLVD.	LA CANADA	91011
CAL000074551	D&L AUTO BODY	1420 FOOTHILL BLVD	LA CANADA	910110000
CAL000060085	G AND L SPORTS CAR SPECIALIST	1424 FOOTHILL BLVD	LA CANADA	910110000
CAC000087965	1X G & I SPORTS CAR	1424 FOOTHILL BLVD	LA CANADA	910110000
CAL000106700	LA CRESCENTA MEDICAL	1433 FOOTHILL BLVD	LA CANADA	910110000
CAL000144740	LA CANADA IRRIGATION DISTRICT	1443 FOOTHILL	LA CANADA	910110000
CAC000902672	1X LA CANADA IRRIGATION DISTRICT	1443 FOOTHILL BLVD	LA CANADA	910110000
CAL000080621	LELAND E WATKINS MD INC	1530 FOOTHILL BL	LA CANADA	910110000
CAC001350464	MARY HELEN JONES/BERKSHIRE TRAVELS	1530 FOOTHILL BLVD	LA CANADA	910110000
CAC002568178	ESTATE OF SEYMOUR FELDSHER	1535 FOOTHILL BLVD	LA CANADA FLINTRIDGE	910112918
CAL000332467	LA CANADA UNION INC	1540 FOOTHILL BLVD	LA CANADA	910112917
CAL000278197	CONOCO PHILLIPS #251210	1540 FOOTHILL BLVD	LA CANADA	91011

AD981645930				
	UNOCAL SERVICE STATION #1210	1540 FOOTHILL BLVD	LA CANADA	910110000
AL000137860	LA CANADA UNOCAL	1540 FOOTHILL BLVD	LA CANADA	910110000
AL000139042	TOSCO CORPORATION STATION #30390	1540 FOOTHILL BLVD	LA CANADA	910110000
AL930975389	LOS ANGELES COUNTY FIRE DEPARTMENT - FS 019	1729 W FOOTHILL BLVD - STATION 19	LA CANADA FLINTRIDGE	910112950
AL000139187	PATRICK MULLALLY DDS	1739 FOOTHILL BLVD	LA CANADA	910110000
AL000130245	RAYMOND LEE DDS INC	1739 FOOTHILL BLVD	LA CANADA	910110000
AL000167568	W FREDERICK STEPHENS DDS INC	1739 FOOTHILL BLVD	LA CANADA	910110000
AC001104280	FOWLIE, JACK	1739 FOOTHILL BLVD	LA CANADA	910110000
AL000080191	LA CANADA MEDICAL CENTER	1751 FOOTHILL BL	LA CANADA	910110000
AL000279401	DR DAVID H DETER DDS INC	1751 FOOTHILL BLVD STE 1		91011
AL000216027	THOMAS H SAWYER D.C		LA CANADA	910112950
AC000532104	1X L D S CHURCH	1830 FOOTHILL BLVD.	LA CANADA	910110000
AC000332104 AC002730296	JAMES KLIEGLE	1864 FOOTHILL BLVD.	LA CANADA	91011
	SAINT FRANCIS HIGH SCHOOL	200 FOOTHILL BLVD	LA CANADA	91011
AC002552991 AC002592502	CAPUCHIN FRANCISCAN SAINT FRANCIS HIGH SCHOOL	200 FOOTHILL BLVD	LA CANADA	91011
AC002180377	ST FRANCIS HIGH SCHOOL	200 FOOTHILL BLVD	LA CANADA FLINTRIDGE	910113798
AC002285289	ST FRANCIS HIGH SCHOOL	200 FOOTHILL BLVD	LA CANADA FLINTRIDGE	910113798
AC002409223	ST FRANCIS HIGH SCHOOL	200 FOOTHILL BLVD	LA CANADA FLINTRIDGE	910113798
AC002409223 AC002194169	ST. FRANCIS HIGH SCHOOL	200 FOOTHILL BLVD.	LA CANADA FLINTRIDGE	910113798
AC002194109 AC001481984		200 FOOTHILL BLVD.	LA CANADA FLINTRIDGE	910113798
AL000397385	ST. FRANCIS HIGH SCHOOL ROSS DRESS FOR LESS #0227	200 FOOTHILL BLVD.	LA CANADA FLINTRIDGE LA CANADA	910113798
AD981580293	RALPHS GROCERY CO #18	2111 FOOTHILL BLVD 2141 FOOTHILL BLVD	LA CANADA FLINTRIDGE LA CANADA	910111904
AL000248905	PALACE CLEANERS			910111904
AL000277773	PALACE CLEANERS	2141 FOOTHILL BLVD	LA CANADA ELINITRIDOE	91011
AL000433713	PALACE CLEANERS	2141 FOOTHILL BLVD	LA CANADA FLINTRIDGE	91011
AL000033112	PALACE CLEANER	2141 FOOTHILL BLVD	LA CANADA	910110000
AL000012907	PALACE CLEANERS	2141 FOOTHILL BLVD	LA CANADA	910110000
AC000758200	ST BEDE CHURCH	215 FOOTHILL BLVD	LA CANADA	910110000
\C002555460	ST BEDE CHURCH	215 FOOTHILL BLVD	LA CANADA	910110000
AC000188308	1X SAINT BEDE	215 FOOTHILL BLVD.	LA CANADA	910110000
AC000233673	1X LIPPMAN, LOUIS	2150 FOOTHILL BLVD.	LA CANADA	910110000
AL000015413	YOO'S SMOG AUTO CENTER	2151 FOOTHILL BLVD	LA CANADA	910110000
AX000135020	BARRY'S AUTOMOTIVE	2151 FOOTHILL BLVD	LA CANADA	910110000
AR000145979	SAINT BEDE THE VENERABLE	217 FOOTHILL BLVD	LA CANADA FLINTRIDGE	910110000
AX000072819	1X ST BEDE THE VENERABLE HIGH SCHOOL	217 FOOTHILL BLVD	LA CANADA	910110000
AL000128946	QUICK PHOTO FINISHING	2209 FOOTHILL BLVD	LA CANADA	910110000
AL000388669	LA CANADA SMILES DENTISTRY DENTAL GROUP	2220 FOOTHILL BLVD STE A	LA CANADA FLINTRIDGE	910111413
AL000384346	DUNN-EDWARDS PAINTS	2220 FOOTHILL BLVD UNIT B	LA CANADA FLINTRIDGE	910111413
<u> AL000158887</u>	MERGET PRINTING	2222 FOOTHILL BLVD	LA CANADA	910110000
AD983582024	FASHION CLEANERS	2222 FOOTHILL BLVD	LA CANADA	910110000
AL000027868	FASHION CLEANERS	2222 FOOTHILL BLVD	LA CANADA	
AL000033061	EACHION OF EAVIEDS #E	0000 50051111 511/5		910110000
	FASHION CLEANERS #5	2222 FOOTHILL BLVD	LA CANADA	910110000 910110000
AL000281461		2222 FOOTHILL BLVD 2222 FOOTHILL BLVD		910110000
	FASHION CLEANERS	2222 FOOTHILL BLVD	LA CANADA	910110000 91011
AL000391303	FASHION CLEANERS BIG LOTS #4049	2222 FOOTHILL BLVD 2243 FOOTHILL BLVD	LA CANADA LA CANADA	910110000 91011 91011
AL000391303 AC002363047	FASHION CLEANERS BIG LOTS #4049 JOHN PANERO	2222 FOOTHILL BLVD 2243 FOOTHILL BLVD 2251 FOOTHILL BLVD	LA CANADA LA CANADA LA CANADA	910110000 91011 91011 910110000
AL000391303 AC002363047 AC002217505	FASHION CLEANERS BIG LOTS #4049 JOHN PANERO COMFORT AUTO REPAIR	2222 FOOTHILL BLVD 2243 FOOTHILL BLVD 2251 FOOTHILL BLVD 2266 FOOTHILL BLVD	LA CANADA LA CANADA LA CANADA LA CANADA	910110000 91011 91011 910110000 910110000
AL000391303 AC002363047 AC002217505 AL000443772	FASHION CLEANERS BIG LOTS #4049 JOHN PANERO COMFORT AUTO REPAIR COMFORT AUTO LLC	2222 FOOTHILL BLVD 2243 FOOTHILL BLVD 2251 FOOTHILL BLVD 2266 FOOTHILL BLVD 2266 FOOTHILL BLVD	LA CANADA LA CANADA LA CANADA LA CANADA LA CANADA	910110000 91011 91011 910110000 910110000 91011
AL000391303 AC002363047 AC002217505 AL000443772 AL000100929	FASHION CLEANERS BIG LOTS #4049 JOHN PANERO COMFORT AUTO REPAIR COMFORT AUTO LLC CONFORT AUTO	2222 FOOTHILL BLVD 2243 FOOTHILL BLVD 2251 FOOTHILL BLVD 2266 FOOTHILL BLVD 2266 FOOTHILL BLVD 2266 FOOTHILL BLVD	LA CANADA LA CANADA LA CANADA LA CANADA LA CANADA LA CANADA	910110000 91011 91011 910110000 910110000 91011 910110000
AL000391303 AC002363047 AC002217505 AL000443772 AL000100929 AL000424588	FASHION CLEANERS BIG LOTS #4049 JOHN PANERO COMFORT AUTO REPAIR COMFORT AUTO LLC CONFORT AUTO JIFFY LUBE #1855	2222 FOOTHILL BLVD 2243 FOOTHILL BLVD 2251 FOOTHILL BLVD 2266 FOOTHILL BLVD 2266 FOOTHILL BLVD 2266 FOOTHILL BLVD 2304 FOOTHILL BLVD	LA CANADA	910110000 91011 91011 910110000 910110000 91011 910110000 91011
AL000391303 AC002363047 AC002217505 AL000443772 AL000100929 AL000424588 AC001239280	FASHION CLEANERS BIG LOTS #4049 JOHN PANERO COMFORT AUTO REPAIR COMFORT AUTO LLC CONFORT AUTO JIFFY LUBE #1855 FOUNTAIN HEAD	2222 FOOTHILL BLVD 2243 FOOTHILL BLVD 2251 FOOTHILL BLVD 2266 FOOTHILL BLVD 2266 FOOTHILL BLVD 2266 FOOTHILL BLVD 2304 FOOTHILL BLVD 2304 FOOTHILL BLVD	LA CANADA	910110000 91011 91011 910110000 910110000 91011 910110000 91011 910110000
AL000391303 AC002363047 AC002217505 AL000443772 AL000100929 AL000424588 AC001239280 AC001128688	FASHION CLEANERS BIG LOTS #4049 JOHN PANERO COMFORT AUTO REPAIR COMFORT AUTO LLC CONFORT AUTO JIFFY LUBE #1855 FOUNTAIN HEAD JAMES SHARP	2222 FOOTHILL BLVD 2243 FOOTHILL BLVD 2251 FOOTHILL BLVD 2266 FOOTHILL BLVD 2266 FOOTHILL BLVD 2266 FOOTHILL BLVD 2304 FOOTHILL BLVD 2304 FOOTHILL BLVD 2304 FOOTHILL BLVD	LA CANADA	910110000 91011 91011 910110000 910110000 91011 910110000 91011 910110000 910110000
AL000391303 AC002363047 AC002217505 AL000443772 AL000100929 AL000424588 AC001239280 AC001128688 AL000104404	FASHION CLEANERS BIG LOTS #4049 JOHN PANERO COMFORT AUTO REPAIR COMFORT AUTO LLC CONFORT AUTO JIFFY LUBE #1855 FOUNTAIN HEAD JAMES SHARP JIFFY LUBE #1855 TEAM CAR CARE WEST LLC DBA JIFFY	2222 FOOTHILL BLVD 2243 FOOTHILL BLVD 2251 FOOTHILL BLVD 2266 FOOTHILL BLVD 2266 FOOTHILL BLVD 2266 FOOTHILL BLVD 2304 FOOTHILL BLVD 2304 FOOTHILL BLVD	LA CANADA	910110000 91011 91011 910110000 910110000 91011 910110000 91011 910110000
AL000391303 AC002363047 AC002217505 AL000443772 AL000100929 AL000424588 AC001239280 AC001128688 AL000104404 AL000438422	FASHION CLEANERS BIG LOTS #4049 JOHN PANERO COMFORT AUTO REPAIR COMFORT AUTO LLC CONFORT AUTO JIFFY LUBE #1855 FOUNTAIN HEAD JAMES SHARP JIFFY LUBE #1855 TEAM CAR CARE WEST LLC DBA JIFFY LUBE	2222 FOOTHILL BLVD 2243 FOOTHILL BLVD 2251 FOOTHILL BLVD 2266 FOOTHILL BLVD 2266 FOOTHILL BLVD 2266 FOOTHILL BLVD 2304 FOOTHILL BLVD	LA CANADA	910110000 91011 910110000 910110000 91011 910110000 91011 910110000 910111401 910111401
AL000391303 AC002363047 AC002217505 AL000443772 AL000100929 AL000424588 AC001239280 AC001128688 AL000104404 AL000438422	FASHION CLEANERS BIG LOTS #4049 JOHN PANERO COMFORT AUTO REPAIR COMFORT AUTO LLC CONFORT AUTO JIFFY LUBE #1855 FOUNTAIN HEAD JAMES SHARP JIFFY LUBE #1855 TEAM CAR CARE WEST LLC DBA JIFFY LUBE SALUD SI INC	2222 FOOTHILL BLVD 2243 FOOTHILL BLVD 2251 FOOTHILL BLVD 2266 FOOTHILL BLVD 2266 FOOTHILL BLVD 2266 FOOTHILL BLVD 2304 FOOTHILL BLVD 2305 FOOTHILL BLVD	LA CANADA	910110000 91011 91011 910110000 910110000 91011 910110000 910110000 910111401 910110000
AL000391303 AC002363047 AC002217505 AL000443772 AL000100929 AL000424588 AC001239280 AC001128688 AL000104404 AL000438422 AL000221289 AL00092572	FASHION CLEANERS BIG LOTS #4049 JOHN PANERO COMFORT AUTO REPAIR COMFORT AUTO LLC CONFORT AUTO JIFFY LUBE #1855 FOUNTAIN HEAD JAMES SHARP JIFFY LUBE #1855 TEAM CAR CARE WEST LLC DBA JIFFY LUBE SALUD SI INC FOOTHILL CAR WASH LUBE & OIL CENTER	2222 FOOTHILL BLVD 2243 FOOTHILL BLVD 2251 FOOTHILL BLVD 2266 FOOTHILL BLVD 2266 FOOTHILL BLVD 2266 FOOTHILL BLVD 2304 FOOTHILL BLVD 2305 FOOTHILL BLVD 2355 FOOTHILL BLVD	LA CANADA	910110000 91011 91011 910110000 910110000 91011 910110000 910110000 910111401 910110000 910110000 910110000
AL000391303 AC002363047 AC002217505 AL000443772 AL000100929 AL000424588 AC001239280 AC001128688 AL000104404 AL000438422 AL000221289 AL00092572 AC000574744	FASHION CLEANERS BIG LOTS #4049 JOHN PANERO COMFORT AUTO REPAIR COMFORT AUTO LLC CONFORT AUTO JIFFY LUBE #1855 FOUNTAIN HEAD JAMES SHARP JIFFY LUBE #1855 TEAM CAR CARE WEST LLC DBA JIFFY LUBE SALUD SI INC FOOTHILL CAR WASH LUBE & OIL CENTER 1X FOOTHILL CAR WASH	2222 FOOTHILL BLVD 2243 FOOTHILL BLVD 2251 FOOTHILL BLVD 2266 FOOTHILL BLVD 2266 FOOTHILL BLVD 2266 FOOTHILL BLVD 2304 FOOTHILL BLVD 2305 FOOTHILL BLVD 2355 FOOTHILL BLVD 2355 FOOTHILL BLVD 2355 FOOTHILL BLVD	LA CANADA	910110000 91011 91011 910110000 910110000 91011 910110000 910110000 910111401 910110000 910110000 910110000 910110000
AL000391303 AC002363047 AC002217505 AL000443772 AL000100929 AL000424588 AC001239280 AC001128688 AL000104404 AL000438422 AL000221289 AL00092572 AC000574744 AL000318032	FASHION CLEANERS BIG LOTS #4049 JOHN PANERO COMFORT AUTO REPAIR COMFORT AUTO LLC CONFORT AUTO JIFFY LUBE #1855 FOUNTAIN HEAD JAMES SHARP JIFFY LUBE #1855 TEAM CAR CARE WEST LLC DBA JIFFY LUBE SALUD SI INC FOOTHILL CAR WASH LUBE & OIL CENTER 1X FOOTHILL CAR WASH LA CANADA ENTERPRISES INC	2222 FOOTHILL BLVD 2243 FOOTHILL BLVD 2251 FOOTHILL BLVD 2266 FOOTHILL BLVD 2266 FOOTHILL BLVD 2266 FOOTHILL BLVD 2304 FOOTHILL BLVD 2305 FOOTHILL BLVD 2355 FOOTHILL BLVD 2355 FOOTHILL BLVD 2384 FOOTHILL BLVD	LA CANADA	910110000 91011 91011 910110000 910110000 91011 910110000 910110000 910111401 910110000 910110000 910110000 910110000
AL000391303 AC002363047 AC002217505 AL000443772 AL000100929 AL000424588 AC001239280 AC001128688 AL000104404 AL000438422 AL000221289 AL00092572 AC000574744 AL000318032 AL000176032	FASHION CLEANERS BIG LOTS #4049 JOHN PANERO COMFORT AUTO REPAIR COMFORT AUTO LLC CONFORT AUTO JIFFY LUBE #1855 FOUNTAIN HEAD JAMES SHARP JIFFY LUBE #1855 TEAM CAR CARE WEST LLC DBA JIFFY LUBE SALUD SI INC FOOTHILL CAR WASH LUBE & OIL CENTER 1X FOOTHILL CAR WASH LA CANADA ENTERPRISES INC TOSCO CORPORATION STATION #31117	2222 FOOTHILL BLVD 2243 FOOTHILL BLVD 2251 FOOTHILL BLVD 2266 FOOTHILL BLVD 2266 FOOTHILL BLVD 2266 FOOTHILL BLVD 2304 FOOTHILL BLVD 2350 FOOTHILL BLVD 2355 FOOTHILL BLVD 2355 FOOTHILL BLVD 2354 FOOTHILL BLVD 2355 FOOTHILL BLVD 2384 FOOTHILL BLVD 2384 FOOTHILL BLVD	LA CANADA	910110000 91011 91011 910110000 910110000 91011 910110000 910110000 910110000 910110000 910110000 910110000 910110000 910110000
AL000221289 AL000221289 AL0002217502 AL000443772 AL000100929 AL0001239280 AC001128688 AL000104404 AL000438422 AL000221289 AL00092572 AC000574744 AL000318032 AL000176032 AL000330511	FASHION CLEANERS BIG LOTS #4049 JOHN PANERO COMFORT AUTO REPAIR COMFORT AUTO LLC CONFORT AUTO JIFFY LUBE #1855 FOUNTAIN HEAD JAMES SHARP JIFFY LUBE #1855 TEAM CAR CARE WEST LLC DBA JIFFY LUBE SALUD SI INC FOOTHILL CAR WASH LUBE & OIL CENTER 1X FOOTHILL CAR WASH LA CANADA ENTERPRISES INC TOSCO CORPORATION STATION #31117 RESOURCE ENVIRONMENTAL LLC	2222 FOOTHILL BLVD 2243 FOOTHILL BLVD 2251 FOOTHILL BLVD 2266 FOOTHILL BLVD 2266 FOOTHILL BLVD 2266 FOOTHILL BLVD 2304 FOOTHILL BLVD 2350 FOOTHILL #16 BLVD 2355 FOOTHILL BLVD 2355 FOOTHILL BLVD 2384 FOOTHILL BLVD 2384 FOOTHILL BLVD 2384 FOOTHILL BLVD 2384 FOOTHILL BLVD	LA CANADA	910110000 91011 91011 910110000 910110000 91011 910110000 910110000 910111401 910110000 910110000 910110000 910110000 910110000 910111459
AL000391303 AC002363047 AC002217505 AL000443772 AL000100929 AL000424588 AC001239280 AC001128688 AL000104404 AL000438422 AL000221289 AL00092572 AC000574744 AL000318032 AL000330511 AC002731936	FASHION CLEANERS BIG LOTS #4049 JOHN PANERO COMFORT AUTO REPAIR COMFORT AUTO LLC CONFORT AUTO JIFFY LUBE #1855 FOUNTAIN HEAD JAMES SHARP JIFFY LUBE #1855 TEAM CAR CARE WEST LLC DBA JIFFY LUBE SALUD SI INC FOOTHILL CAR WASH LUBE & OIL CENTER 1X FOOTHILL CAR WASH LA CANADA ENTERPRISES INC TOSCO CORPORATION STATION #31117	2222 FOOTHILL BLVD 2243 FOOTHILL BLVD 2251 FOOTHILL BLVD 2266 FOOTHILL BLVD 2266 FOOTHILL BLVD 2266 FOOTHILL BLVD 2304 FOOTHILL BLVD 2350 FOOTHILL BLVD 2355 FOOTHILL BLVD 2355 FOOTHILL BLVD 2354 FOOTHILL BLVD 2355 FOOTHILL BLVD 2384 FOOTHILL BLVD 2384 FOOTHILL BLVD	LA CANADA	910110000 91011 91011 910110000 910110000 91011 910110000 910110000 910110000 910110000 910110000 910110000 910110000 910110000
AL000391303 AC002363047 AC002217505 AL000443772 AL000100929 AL000424588 AC001239280 AC001128688 AL000104404 AL000438422 AL000221289 AL00092572 AC000574744 AL000318032 AL000176032 AL000330511	FASHION CLEANERS BIG LOTS #4049 JOHN PANERO COMFORT AUTO REPAIR COMFORT AUTO LLC CONFORT AUTO JIFFY LUBE #1855 FOUNTAIN HEAD JAMES SHARP JIFFY LUBE #1855 TEAM CAR CARE WEST LLC DBA JIFFY LUBE SALUD SI INC FOOTHILL CAR WASH LUBE & OIL CENTER 1X FOOTHILL CAR WASH LA CANADA ENTERPRISES INC TOSCO CORPORATION STATION #31117 RESOURCE ENVIRONMENTAL LLC	2222 FOOTHILL BLVD 2243 FOOTHILL BLVD 2251 FOOTHILL BLVD 2266 FOOTHILL BLVD 2266 FOOTHILL BLVD 2266 FOOTHILL BLVD 2304 FOOTHILL BLVD 2350 FOOTHILL #16 BLVD 2355 FOOTHILL BLVD 2355 FOOTHILL BLVD 2384 FOOTHILL BLVD 2384 FOOTHILL BLVD 2384 FOOTHILL BLVD 2384 FOOTHILL BLVD	LA CANADA	910110000 91011 91011 910110000 910110000 91011 910110000 910110000 910111401 910110000 910110000 910110000 910110000 910110000 910111459
AL000391303 AC002363047 AC002217505 AL000443772 AL000100929 AL000424588 AC001239280 AC001128688 AL000104404 AL000438422 AL000221289 AL000092572 AC000574744 AL000318032 AL000176032 AL000330511 AC002731936 AL931115396	FASHION CLEANERS BIG LOTS #4049 JOHN PANERO COMFORT AUTO REPAIR COMFORT AUTO LLC CONFORT AUTO JIFFY LUBE #1855 FOUNTAIN HEAD JAMES SHARP JIFFY LUBE #1855 TEAM CAR CARE WEST LLC DBA JIFFY LUBE SALUD SI INC FOOTHILL CAR WASH LUBE & OIL CENTER 1X FOOTHILL CAR WASH LA CANADA ENTERPRISES INC TOSCO CORPORATION STATION #31117 RESOURCE ENVIRONMENTAL LLC MIKE ROCHE INC. LOS ANGELES COUNTY FIRE DEPARTMENT	2222 FOOTHILL BLVD 2243 FOOTHILL BLVD 2251 FOOTHILL BLVD 2266 FOOTHILL BLVD 2266 FOOTHILL BLVD 2266 FOOTHILL BLVD 2304 FOOTHILL BLVD 2304 FOOTHILL BLVD 2304 FOOTHILL BLVD 2304 FOOTHILL BLVD 2305 FOOTHILL BLVD 2355 FOOTHILL BLVD 2355 FOOTHILL BLVD 2354 FOOTHILL BLVD 2384 FOOTHILL BLVD 2384 FOOTHILL BLVD 2384 FOOTHILL BLVD 2384 FOOTHILL BLVD	LA CANADA	910110000 91011 91011 910110000 91011 910110000 91011 910110000 910111401 910111401 910110000 910110000 910110000 910110000 910110000 910110000 910110000 910110000
AL000391303 AC002363047 AC002217505 AL00043772 AL000100929 AL000424588 AC001239280 AC001128688 AL000124404 AL000438422 AL000221289 AL00092572 AC000574744 AL000318032 AL000176032 AL000330511 AC002731936 AL931115396	FASHION CLEANERS BIG LOTS #4049 JOHN PANERO COMFORT AUTO REPAIR COMFORT AUTO LLC CONFORT AUTO JIFFY LUBE #1855 FOUNTAIN HEAD JAMES SHARP JIFFY LUBE #1855 TEAM CAR CARE WEST LLC DBA JIFFY LUBE SALUD SI INC FOOTHILL CAR WASH LUBE & OIL CENTER 1X FOOTHILL CAR WASH LA CANADA ENTERPRISES INC TOSCO CORPORATION STATION #31117 RESOURCE ENVIRONMENTAL LLC MIKE ROCHE INC. LOS ANGELES COUNTY FIRE DEPARTMENT - FS 082	2222 FOOTHILL BLVD 2243 FOOTHILL BLVD 2251 FOOTHILL BLVD 2266 FOOTHILL BLVD 2266 FOOTHILL BLVD 2266 FOOTHILL BLVD 2304 FOOTHILL BLVD 2304 FOOTHILL BLVD 2304 FOOTHILL BLVD 2304 FOOTHILL BLVD 2305 FOOTHILL BLVD 2355 FOOTHILL BLVD 2355 FOOTHILL BLVD 2384 FOOTHILL BLVD 352 FOOTHILL BLVD 352 FOOTHILL BLVD	LA CANADA LA CANADA	910110000 91011 91011 910110000 91011 910110000 91011 910110000 910111401 910110000 910111401 910110000 910110000 910110000 910110000 910110000 910110000 910110000 910110000 910110000
AL000391303 AC002363047 AC002217505 AL000443772 AL000100929 AL000424588 AC001239280 AC001128688 AL000104404 AL000438422 AL00092572 AC000574744 AL000318032 AL000330511 AC002731936	FASHION CLEANERS BIG LOTS #4049 JOHN PANERO COMFORT AUTO REPAIR COMFORT AUTO LLC CONFORT AUTO JIFFY LUBE #1855 FOUNTAIN HEAD JAMES SHARP JIFFY LUBE #1855 TEAM CAR CARE WEST LLC DBA JIFFY LUBE SALUD SI INC FOOTHILL CAR WASH LUBE & OIL CENTER 1X FOOTHILL CAR WASH LA CANADA ENTERPRISES INC TOSCO CORPORATION STATION #31117 RESOURCE ENVIRONMENTAL LLC MIKE ROCHE INC. LOS ANGELES COUNTY FIRE DEPARTMENT - FS 082 KENNETH C. HO, D.D.S., INC.	2222 FOOTHILL BLVD 2243 FOOTHILL BLVD 2251 FOOTHILL BLVD 2266 FOOTHILL BLVD 2266 FOOTHILL BLVD 2266 FOOTHILL BLVD 2304 FOOTHILL BLVD 2304 FOOTHILL BLVD 2304 FOOTHILL BLVD 2304 FOOTHILL BLVD 2305 FOOTHILL BLVD 2355 FOOTHILL BLVD 2355 FOOTHILL BLVD 2355 FOOTHILL BLVD 2384 FOOTHILL BLVD 352 FOOTHILL BLVD 352 FOOTHILL BLVD 352 W FOOTHILL BLVD 574710N 082 400 FOOTHILL BLVD STE 1	LA CANADA	910110000 91011 91011 910110000 910110000 91011 910110000 910110000 91011401 910110000 910110000 910110000 910110000 910110000 910110000 910110000 910110000

		r domity ocaron recou	110	
CAL000004499	INDEPENDENT MERCEDES SERVICE O	440 FOOTHILL BLVD	LA CANADA	910110000
CAD982318545	INDEPENDENT MERCEDES	440 FOOTHILL BLVD	LA CANADA	910110000
CAL000297746	INDEPENDENT MERCEDES	440 FOOTHILL BLVD	LA CANADA	910110000
CAL000404122	LA CANADA AUTOMOTIVE	440 FOOTHILL BLVD	LA CANADA	91011
CAL000309564	ABSOLUTE AUTOMOTIVE SERVICE INC.	440 FOOTHILL BLVD	LA CANADA	91011
CAR000016691	CRYSTAL CLEANERS	444 446 FOOTHILL BLVD	LACANADA	910110000
CAD981672660	BOW TIE CLEANERS	458 FOOTHILL BLVD	LA CANADA	910110000
CAL000308557	BOW-TIE CLEANERS	458 FOOTHILL BLVD	LA CANADA	91011
CAL000280183	BOW-TIE CLEANERS	458 FOOTHILL BLVD	LA CANADA	91011
CAL913403331	LA CANADA TIRE	459 FOOTHILL BLVD	LA CANADA	910110000
CAD981688914	FOOTHILL VW	475 FOOTHILL	LACANADA	910110000
CAL000407532	AARON BROTHERS #0275	475 FOOTHILL BLVD	LA CANADA	91011
CAL000388142	PETCO STORE #577	475 FOOTHILL BLVD	LA CANADA	91011
CAL000435371	TRADER JOES 042	475 FOOTHILL BLVD	LA CANADA	91011
CAX000231530	FOOTHILL VOLKSWAGEN	475 FOOTHILL BLVD	LA CANADA	910110000
CAL000434349	PALACE CLEANERS	510 1/2 FOOTHILL BLVD	LA CANADA FLINTRIDGE	91011
CAL000015633	PALACE CLEANERS	510 1/2 FOOTHILL BLVD	LA CANADA	910110000
CAD981651664	PALACE CLEANERS & LAUNDRY	510 1\2 FOOTHILL BLVD	LA CANADA	910110000
CAP000236570	510 1/2 FOOTHILL	510 HALF FOOTHILL BLVD	LA CANADA	910110000
CAD981580780	RALPHS GROCERY #55	521 W FOOTHILL BLVD	LA CANADA	910113507
CAC002889475	BANK OF AMERICA	537 FOOTHILL BOULEVARD	LA CANADA FLINTRIDGE	91011
CAL000406025	FIRST ELEMENT FUEL INC	550 FOOTHILL BLVD	LA CANADA FLINTRIDGE	91011
CAL000406023	FIRSTELEMENT FUEL INC	550 FOOTHILL BLVD	LA CANADA FLINTRIDGE	91011
CAC000629768	1X ARCO PETROLUM PRODUCT COMPANY		LACANADA PLINTRIDGE LACANADA	910110000
CAL000016064	ARCO PRODUCTS COMPANY	550 FOOTHILL BLVD	LA CANADA	910110000
CAL000021040	ARCO	550 FOOTHILL BLVD	LA CANADA	910110000
CAL000300317	LA CANADA ARCO	550 FOOTHILL BLVD	LA CANADA	910113506
CAL000225690	BP WEST COAST PRODUCTS LLC 01684	550 W FOOTHILL BLVD	LA CANADA	910110000
CAC000564880	1X FIRST CHURCH OF CHRIST SCIENTIST	600 FOOTHILL BLVD	LA CANADA	910110000
CAC001013568	LA CANADA MAIN POST OFFICE	607 FOOTHILL	LA CANADA	910119998
CAC002620323	US POSTAL SERVICE	607 FOOTHILL BLVD	LA CANADA	910113402
CAC002600992	US POSTAL SERVICE	607 FOOTHILL BLVD	LA CANADA	91011
CAC000650904	1X CHEVRON STATION 96368	623 FOOTHILL BLVD	LOS ANGELES	910110000
CAD983652587	CHEVRON 96368	623 FOOTHILL BLVD	LA CANADA	910110000
CAL000050129	LACANADA CHEVRON	623 FOOTHILL BLVD	LA CANADA	910110000
CAC002595301	LA CANADA PRESBYTERIAN CHURCH	626 FOOTHILL BLVD	LA CANADA	91011
CAC002632368	LA CANADA PRESBYTERIAN CHURCH	626 FOOTHILL BLVD	LA CANADA	91011
CAC002659389	LA CANADA PRESBYTERIAN CHURCH	626 FOOTHILL BLVD	LA CANADA	91011
CAC002669076	CONRADS RESTAURANT	631 FOOTHILL BLVD	LA CANADA	91011
CAL000410961	GELSON'S MARKETS	635 FOOTHILL BLVD	LA CANADA	91011
CAC002649685		635 FOOTHILL BLVD		910113403
	VONS #2143		LA CANADA	
CAL000361283	VONS #2143	635 FOOTHILL BLVD	LA CANADA	910113403
CAR000249235	RITE AID NO 5529	647 FOOTHILL BLVD	LA CANADA FLINTRIDGE	910113403
CAX000239699	ONE HOUR PHOTO LAB	647 FOOTHILL BLVD	LA CANADA	910110000
CAL000282552	RITE AID #5529	647 FOOTHILL BLVD	LA CANADA	91011
CAL000379746	RITE AID #5529	647 FOOTHILL BLVD	LA CANADA	91011
CAC002829991	RITE AID CORP.	647 FOOTHILL BLVD	LA CANADA FLINTRIDGE	91011
CAC001215864	THRIFTY DRUG STORE	647 FOOTHILL BLVD	LA CANADA	910110000
CAD981399355	ONE HR PHOTO LAB	647 FOOTHILL BLVD	LA CANADA	910110000
CAL000125552	PAYLESS DRUGS	647 FOOTHILL BLVD	LA CANADA	910110000
CAC002650015	VONS	651 FOOTHILL BLVD	LA CANADA	910113403
CAC002743856		659 FOOTHILL BLVD	LA CANADA	910113403
	SAFEWAY-VACANT SHOP 1	659 FOOTHILL BLVD 661 FOOTHILL BLVD	LA CANADA LA CANADA	910113403 910113403
CAC002743856 CAC002743860 CAC002743851	SAFEWAY-VACANT SHOP 1 SAFEWAY-PDA VACANT SHOP 2	661 FOOTHILL BLVD	LA CANADA	910113403
CAC002743860 CAC002743851	SAFEWAY-VACANT SHOP 1 SAFEWAY-PDA VACANT SHOP 2 SAFEWAY -TJ MAX BUILDING	661 FOOTHILL BLVD 663 FOOTHILL BLVD	LA CANADA LA CANADA	910113403 910113403
CAC002743860 CAC002743851 CAC002647292	SAFEWAY-VACANT SHOP 1 SAFEWAY-PDA VACANT SHOP 2 SAFEWAY -TJ MAX BUILDING TJ MAXX	661 FOOTHILL BLVD 663 FOOTHILL BLVD 663 FOOTHILL BLVD	LA CANADA LA CANADA LA CANADA FLINTRIDGE	910113403 910113403 910113403
CAC002743860 CAC002743851 CAC002647292 CAC000814528	SAFEWAY-VACANT SHOP 1 SAFEWAY-PDA VACANT SHOP 2 SAFEWAY -TJ MAX BUILDING TJ MAXX 1X PHILP KIRST	661 FOOTHILL BLVD 663 FOOTHILL BLVD 663 FOOTHILL BLVD 663 FOOTHILL BLVD	LA CANADA LA CANADA LA CANADA FLINTRIDGE LA CANDA FILNT	910113403 910113403 910113403 910110000
CAC002743860 CAC002743851 CAC002647292 CAC000814528 CAL000382925	SAFEWAY-VACANT SHOP 1 SAFEWAY-PDA VACANT SHOP 2 SAFEWAY -TJ MAX BUILDING TJ MAXX 1X PHILP KIRST TJ MAXX 0790	661 FOOTHILL BLVD 663 FOOTHILL BLVD 663 FOOTHILL BLVD 663 FOOTHILL BLVD 663 FOOTHILL BLVD	LA CANADA LA CANADA LA CANADA FLINTRIDGE LA CANDA FILNT LA CANADA	910113403 910113403 910113403 910110000 91011
CAC002743860 CAC002743851 CAC002647292 CAC000814528 CAL000382925 CAD981645831	SAFEWAY-VACANT SHOP 1 SAFEWAY-PDA VACANT SHOP 2 SAFEWAY -TJ MAX BUILDING TJ MAXX 1X PHILP KIRST TJ MAXX 0790 UNOCAL SERVICE STATION #6395	661 FOOTHILL BLVD 663 FOOTHILL BLVD 663 FOOTHILL BLVD 663 FOOTHILL BLVD 663 FOOTHILL BLVD 700 FOOTHILL BLVD	LA CANADA LA CANADA LA CANADA FLINTRIDGE LA CANDA FILNT LA CANADA LA CANADA	910113403 910113403 910113403 910110000 91011 910110000
CAC002743860 CAC002743851 CAC002647292 CAC000814528 CAL000382925 CAD981645831 CAC002552736	SAFEWAY-VACANT SHOP 1 SAFEWAY-PDA VACANT SHOP 2 SAFEWAY -TJ MAX BUILDING TJ MAXX 1X PHILP KIRST TJ MAXX 0790 UNOCAL SERVICE STATION #6395 UDI INVESTMENTS	661 FOOTHILL BLVD 663 FOOTHILL BLVD 663 FOOTHILL BLVD 663 FOOTHILL BLVD 700 FOOTHILL BLVD 707 FOOTHILL BLVD	LA CANADA LA CANADA FLINTRIDGE LA CANADA FILNT LA CANADA LA CANADA LA CANADA	910113403 910113403 910113403 910110000 91011 910110000 910110000
CAC002743860 CAC002743851 CAC002647292 CAC000814528 CAL000382925 CAD981645831 CAC002552736 CAC002649656	SAFEWAY-VACANT SHOP 1 SAFEWAY-PDA VACANT SHOP 2 SAFEWAY-TJ MAX BUILDING TJ MAXX 1X PHILP KIRST TJ MAXX 0790 UNOCAL SERVICE STATION #6395 UDI INVESTMENTS UDI INVESTMENTS	661 FOOTHILL BLVD 663 FOOTHILL BLVD 663 FOOTHILL BLVD 663 FOOTHILL BLVD 663 FOOTHILL BLVD 700 FOOTHILL BLVD 707 FOOTHILL BLVD 707 FOOTHILL BLVD	LA CANADA LA CANADA FLINTRIDGE LA CANADA FILNT LA CANADA LA CANADA LA CANADA LA CANADA LA CANADA	910113403 910113403 910113403 910110000 91011 910110000 910113452
	SAFEWAY-VACANT SHOP 1 SAFEWAY-PDA VACANT SHOP 2 SAFEWAY -TJ MAX BUILDING TJ MAXX 1X PHILP KIRST TJ MAXX 0790 UNOCAL SERVICE STATION #6395 UDI INVESTMENTS	661 FOOTHILL BLVD 663 FOOTHILL BLVD 663 FOOTHILL BLVD 663 FOOTHILL BLVD 700 FOOTHILL BLVD 707 FOOTHILL BLVD	LA CANADA LA CANADA FLINTRIDGE LA CANADA FILNT LA CANADA LA CANADA LA CANADA	910113403 910113403 910113403 910110000 91011 910110000 910110000
CAC002743860 CAC002743851 CAC002647292 CAC000814528 CAL000382925 CAD981645831 CAC002552736 CAC002649656	SAFEWAY-VACANT SHOP 1 SAFEWAY-PDA VACANT SHOP 2 SAFEWAY-TJ MAX BUILDING TJ MAXX 1X PHILP KIRST TJ MAXX 0790 UNOCAL SERVICE STATION #6395 UDI INVESTMENTS UDI INVESTMENTS	661 FOOTHILL BLVD 663 FOOTHILL BLVD 663 FOOTHILL BLVD 663 FOOTHILL BLVD 663 FOOTHILL BLVD 700 FOOTHILL BLVD 707 FOOTHILL BLVD 707 FOOTHILL BLVD	LA CANADA LA CANADA FLINTRIDGE LA CANADA FILNT LA CANADA LA CANADA LA CANADA LA CANADA LA CANADA	910113403 910113403 910113403 910110000 91011 910110000 910113452
CAC002743860 CAC002743851 CAC002647292 CAC000814528 CAL000382925 CAD981645831 CAC002552736 CAC002649656 CAL000297787 CAL000359024	SAFEWAY-VACANT SHOP 1 SAFEWAY-PDA VACANT SHOP 2 SAFEWAY -TJ MAX BUILDING TJ MAXX 1X PHILP KIRST TJ MAXX 0790 UNOCAL SERVICE STATION #6395 UDI INVESTMENTS UDI INVESTMENTS LA CANADA AUTO REPAIR	661 FOOTHILL BLVD 663 FOOTHILL BLVD 663 FOOTHILL BLVD 663 FOOTHILL BLVD 663 FOOTHILL BLVD 700 FOOTHILL BLVD 707 FOOTHILL BLVD 743 FOOTHILL BLVD	LA CANADA LA CANADA FLINTRIDGE LA CANADA FILNT LA CANADA	910113403 910113403 910113403 910110000 91011 910110000 910113452 910113405
CAC002743860 CAC002743851 CAC002647292 CAC000814528 CAL000382925 CAD981645831 CAC002552736 CAC002649656 CAL000297787	SAFEWAY-VACANT SHOP 1 SAFEWAY-PDA VACANT SHOP 2 SAFEWAY -TJ MAX BUILDING TJ MAXX 1X PHILP KIRST TJ MAXX 0790 UNOCAL SERVICE STATION #6395 UDI INVESTMENTS UDI INVESTMENTS LA CANADA AUTO REPAIR LA CANADA AUTO REPAIR	661 FOOTHILL BLVD 663 FOOTHILL BLVD 663 FOOTHILL BLVD 663 FOOTHILL BLVD 663 FOOTHILL BLVD 700 FOOTHILL BLVD 707 FOOTHILL BLVD 707 FOOTHILL BLVD 743 FOOTHILL BLVD 743 FOOTHILL BLVD	LA CANADA LA CANADA FLINTRIDGE LA CANDA FILNT LA CANADA	910113403 910113403 910113403 910110000 91011 910110000 910113452 910113405
CAC002743860 CAC002743851 CAC002647292 CAC000814528 CAL000382925 CAD981645831 CAC002552736 CAC002649656 CAL000297787 CAL000359024 CAL000418193	SAFEWAY-VACANT SHOP 1 SAFEWAY-PDA VACANT SHOP 2 SAFEWAY-TJ MAX BUILDING TJ MAXX 1X PHILP KIRST TJ MAXX 0790 UNOCAL SERVICE STATION #6395 UDI INVESTMENTS UDI INVESTMENTS LA CANADA AUTO REPAIR FLINTRIDGE AUTOMOTIVE	661 FOOTHILL BLVD 663 FOOTHILL BLVD 663 FOOTHILL BLVD 663 FOOTHILL BLVD 663 FOOTHILL BLVD 700 FOOTHILL BLVD 707 FOOTHILL BLVD 707 FOOTHILL BLVD 743 FOOTHILL BLVD 743 FOOTHILL BLVD 743 FOOTHILL BLVD	LA CANADA LA CANADA LA CANADA FLINTRIDGE LA CANDA FILNT LA CANADA LA CANADA FLINTRIDGE	910113403 910113403 910113403 910110000 91011 910110000 910113452 910113405 91011
CAC002743860 CAC002743851 CAC002647292 CAC000814528 CAL000382925 CAD981645831 CAC002552736 CAC002649656 CAL000297787 CAL000359024 CAL000418193 CAL00069031 CAL000197128	SAFEWAY-VACANT SHOP 1 SAFEWAY-PDA VACANT SHOP 2 SAFEWAY-TJ MAX BUILDING TJ MAXX 1X PHILP KIRST TJ MAXX 0790 UNOCAL SERVICE STATION #6395 UDI INVESTMENTS UDI INVESTMENTS LA CANADA AUTO REPAIR LA CANADA AUTO REPAIR FLINTRIDGE AUTOMOTIVE LA CANADA AUTOMOBILE SERVICE VIC'S LA CANADA AUTO SERVICE	661 FOOTHILL BLVD 663 FOOTHILL BLVD 663 FOOTHILL BLVD 663 FOOTHILL BLVD 663 FOOTHILL BLVD 700 FOOTHILL BLVD 707 FOOTHILL BLVD 707 FOOTHILL BLVD 743 FOOTHILL BLVD	LA CANADA LA CANADA LA CANADA FLINTRIDGE LA CANADA FILNT LA CANADA LA CANADA FLINTRIDGE LA CANADA LA CANADA LA CANADA	910113403 910113403 910113403 910110000 91011 910110000 910113452 910113405 91011 910110000
CAC002743860 CAC002743851 CAC002647292 CAC000814528 CAL000382925 CAD981645831 CAC002552736 CAC002649656 CAL000297787 CAL000359024 CAL000418193 CAL000197128 CAL000197128 CAL000100703	SAFEWAY-VACANT SHOP 1 SAFEWAY-PDA VACANT SHOP 2 SAFEWAY-TJ MAX BUILDING TJ MAXX 1X PHILP KIRST TJ MAXX 0790 UNOCAL SERVICE STATION #6395 UDI INVESTMENTS UDI INVESTMENTS LA CANADA AUTO REPAIR LA CANADA AUTO REPAIR FLINTRIDGE AUTOMOTIVE LA CANADA AUTOMOBILE SERVICE VIC'S LA CANADA AUTO SERVICE DONALD W KRAUS DDS INC	661 FOOTHILL BLVD 663 FOOTHILL BLVD 663 FOOTHILL BLVD 663 FOOTHILL BLVD 663 FOOTHILL BLVD 700 FOOTHILL BLVD 707 FOOTHILL BLVD 707 FOOTHILL BLVD 743 FOOTHILL BLVD 747 FOOTHILL BLVD	LA CANADA LA CANADA LA CANADA FLINTRIDGE LA CANADA FILNT LA CANADA LA CANADA FLINTRIDGE LA CANADA LA CANADA LA CANADA LA CANADA LA CANADA	910113403 910113403 910113403 910110000 91011 910110000 910113452 910113405 91011 910110000 910110000 910110000 910110000
CAC002743860 CAC002743851 CAC002647292 CAC000814528 CAL000382925 CAD981645831 CAC002552736 CAC002649656 CAL000297787 CAL000359024 CAL000418193 CAL000197128 CAL000197128 CAL000376944	SAFEWAY-VACANT SHOP 1 SAFEWAY-PDA VACANT SHOP 2 SAFEWAY-TJ MAX BUILDING TJ MAXX 1X PHILP KIRST TJ MAXX 0790 UNOCAL SERVICE STATION #6395 UDI INVESTMENTS UDI INVESTMENTS LA CANADA AUTO REPAIR LA CANADA AUTO REPAIR FLINTRIDGE AUTOMOTIVE LA CANADA AUTOMOBILE SERVICE VIC'S LA CANADA AUTO SERVICE DONALD W KRAUS DDS INC PEDRO ROMERO DDS, INC	661 FOOTHILL BLVD 663 FOOTHILL BLVD 663 FOOTHILL BLVD 663 FOOTHILL BLVD 663 FOOTHILL BLVD 700 FOOTHILL BLVD 707 FOOTHILL BLVD 707 FOOTHILL BLVD 743 FOOTHILL BLVD 747 FOOTHILL BLVD 747 FOOTHILL BLVD	LA CANADA LA CANADA LA CANADA FLINTRIDGE LA CANADA FILNT LA CANADA LA CANADA FLINTRIDGE LA CANADA LA CANADA LA CANADA LA CANADA LA CANADA LA CANADA	910113403 910113403 910113403 910110000 91011 910110000 910113452 910113405 91011 910110000 910110000 910110000 910110000 91011
CAC002743860 CAC002743851 CAC002647292 CAC000814528 CAL000382925 CAD981645831 CAC002552736 CAC002649656 CAL000297787 CAL000359024 CAL000418193 CAL000197128 CAL000197128 CAL000100703	SAFEWAY-VACANT SHOP 1 SAFEWAY-PDA VACANT SHOP 2 SAFEWAY-TJ MAX BUILDING TJ MAXX 1X PHILP KIRST TJ MAXX 0790 UNOCAL SERVICE STATION #6395 UDI INVESTMENTS UDI INVESTMENTS LA CANADA AUTO REPAIR LA CANADA AUTO REPAIR FLINTRIDGE AUTOMOTIVE LA CANADA AUTOMOBILE SERVICE VIC'S LA CANADA AUTO SERVICE DONALD W KRAUS DDS INC	661 FOOTHILL BLVD 663 FOOTHILL BLVD 663 FOOTHILL BLVD 663 FOOTHILL BLVD 663 FOOTHILL BLVD 700 FOOTHILL BLVD 707 FOOTHILL BLVD 707 FOOTHILL BLVD 743 FOOTHILL BLVD 747 FOOTHILL BLVD	LA CANADA LA CANADA LA CANADA FLINTRIDGE LA CANADA FILNT LA CANADA LA CANADA FLINTRIDGE LA CANADA LA CANADA LA CANADA LA CANADA	910113403 910113403 910113403 910110000 91011 910110000 910113452 910113405 91011 910110000 910110000 910110000

CAL000050423	FORMER MOBIL STATION	801 FOOTHILL BLVD	LA CANADA	910110000
CAX000134767	MOBIL OIL #14238	801 FOOTHILL BLVD	LA CANADA	910110000
CAC000189323	1X MOBIL OIL, STATION #11GJ3	801 FOOTHILL BLVD.	LA CANADA	910110000
CAC000095437	1X MOBIL OIL STATION #11GJ3	801 FOOTHILL BLVD.	LA CANADA	910110000
CAL000032730	FASHION CLEANERS #2	834 FOOTHILL BLVD	LA CANADA	910110000
CAL000078480	ROBERTS PRINTING	839 FOOTHILL BLVD	LA CANADA	910110000
CAL000110916	PRINT SMITH & GRAPHICS	839 FOOTHILL BLVD	LA CANADA	910110000
CAC002611800	LA CANADA PROPERTIES INC	901 FOOTHILL BLVD	LA CANADA FLINTRIDGE	91011
CAC002101200	LA CANADA PROPERTY INC	920 FOOTHILL	LA CANADA	910110000
CAC002671724	VACANT SPORTS CHALET	920 FOOTHILL BLVD	LA CANADA	910113338
CAL000180777	CANADA CAMERA	930 FOOTHILL BLVD	LA CANADA	910110000
CAL000264321	CANADA CAMERA	930 FOOTHILL BLVD	LA CANADA	910110000
CAL000383085	HOMEGOODS 0443	935 FOOTHILL BLVD	LA CANADA	91011
CAL000401826	HOMEGOODS 0443	935 FOOTHILL BLVD	LA CANADA	91011
CAC002641213	PAUL DAVIS RESTORATION	964 FOOTHILL BLVD	LA CANADA FLINTRIDGE	91011
CAL000028994	TOTTA AND SONS	964 FOOTHILL BLVD	LA CANADA	910110000
CAC000606136	1X SPORT CHALET_INC	975 FOOTHILL BLVD	LA CANADA	910110000

The Department of Toxics Substances Control (DTSC) takes every precaution to ensure the accuracy of data in the Hazardous Waste Tracking System (HWTS). However, because of the large number of manifests handled, inaccuracies in the submitted data, limitations of the manifest system and the technical limitations of the database, DTSC cannot guarantee that the data accurately reflect what was actually transported or produced.

Report Generation Date: 08/15/2019

8/15/2019 **EPA ID Profile**





Jared Blumenfeld Secretary for **Environmental Protection**

Department of Toxic Substances Control

Meredith Williams, Ph.D. **Acting Director** 1001 "I" Street P.O. Box 806 Sacramento, California 95812-0806



EPA ID PROFILE

<u> Map</u>

ID Number:

Name:

CAC000564880

N/A

1X FIRST CHURCH OF CHRIST SCIENTIST LOS ANGELES County:

NAICS:

Status: Inactive Date:

Record Entered: Last Updated:

INACTIVE

10/25/2000 12:00:00 AM 2/8/1991 12:00:00 AM 10/25/2000 12:00:00 AM

Zip City Name Address State Phone Code 1X FIRST CHURCH OF 600 FOOTHILL BLVD LA CANADA 910110000 Location CA CHRIST **SCIENTIST** Mailing 600 FOOTHILL BLVD LA CANADA CA 910110000 1ST CHURCH OF Owner CHRIST 99 000000000 **SCIENTIST EUNICE** 8187814910 Operator/Contact RICKLESS, 99 CONTRACTOR

Based Only Upon ID Number: CAC000564880

Calif. Manifests?	Non Calif. Manifests?	Transporter Registration?
Yes	N/A	N/A

California and Non California Manifest Tonnage Total and Waste Code by Year Matrix by Entity Type (if available) are on the next page

Calif. Manifest Counts and Total Tonnage

8/15/2019 EPA ID Profile

Top line represents Manifest Count and Bottom line represents Total Tonnage

Year	Generator	Trans. 1	Trans. 2	TSDF	ALT. TSDF
1994	1	0	0	0	0
1994	0.00000	0.00000	0.00000	0.00000	0.00000

Non California Manifest Total Tonnage

No Records Found

Waste Code Matrix						
California	<u>Generator</u>	<u>Trans. 1</u>	Trans. 2	TSDF	Alt. TSDF	
RCRA	<u>Generator</u>	<u>Trans. 1</u>	<u>Trans. 2</u>	TSDF	Alt. TSDF	

Waste Code Matrix as a spreadsheet

The Department of Toxics Substances Control (DTSC) takes every precaution to ensure the accuracy of data in the Hazardous Waste Tracking System (HWTS). However, because of the large number of manifests handled, inaccuracies in the submitted data, limitations of the manifest system and the technical limitations of the database, DTSC cannot guarantee that the data accurately reflect what was actually transported or produced.

Report Generation Date: 08/15/2019

Results for California Waste Codes, as a Generator, for EPA-ID: CAC000564880

Calif. Waste Code	Description	1994
***	Invalid Waste Code	0
	Grand Total	0

No results for California Waste Codes, as a Transporter 1, for EPA-ID: CAC000564880 No results for California Waste Codes, as a Transporter 2, for EPA-ID: CAC000564880

No results for California Waste Codes, as a TSDF, for EPA-ID: CAC000564880

No results for California Waste Codes, as a Alternate TSDF, for EPA-ID: CAC000564880

Results for RCRA, as a Generator, for EPA-ID: CAC000564880

RCRA Description 1994
Blank/Unknown 0
Grand Total 0

No results for RCRA, as a Transporter 1, for EPA-ID: CAC000564880 No results for RCRA, as a Transporter 2, for EPA-ID: CAC000564880

No results for RCRA, as a TSDF, for EPA-ID: CAC000564880

No results for RCRA, as a Alternate TSDF, for EPA-ID: CAC000564880

acility ID	Facility Name Reclaim Title	·	Facility Sta
1290	TV LAB INC	921 FOOTHILL BLVD, LA CANADA, CA 91011	
8941	FLINTRIDGE PREP SCH FOR BOYS	301 FOOTHILL BLVD, LA CANADA, CA 91011	
12727	HUNTINGTON IRON WKS	1428 FOOTHILL BLVD, LA CANADA, CA 91011	A CTIVE
17943	LA CO., FIRE STA #82	352 FOOTHILL BLVD, LA CANADA FLINTRIDGE, CA 91011	ACTIVE
20155	CRESTMONT CLEANERS	2255 FOOTHILL BLVD, LA CANADA, CA 91011	
21642	BOW-TIE CLEANING & LAUNDRY	458 FOOTHILL BLVD, LA CANADA FLINTRIDGE, CA 91011	
25919	CHEVRON DLR, WES GRAHAM Y	1030 W FOOTHILL BLVD, LA CANADA, CA 91011	
26133	CHEVRON DLR,	623 FOOTHILL & RINETTI BLVD, LA CANADA, CA 91011	
27135	LA CO., FIRE DEPT	1729 W FOOTHILL BLVD, LA CANADA FLINTRIDGE, CA 91011	ACTIVE
27916	MOBIL DLR, VAN ALLEN PHFISTER	801 FOOTHILL BLVD, LA CANADA, CA 91011	
29067	UNION DLR, PAUL SAWAN #01210	1540 FOOTHILL BLVD, LA CANADA, CA 91011	
29432	ARCO DLR, LEON JENNINGS	550 W FOOTHILL BLVD, LA CANADA, CA 91011	
29517	UNION DLR, MARC JOMINI #6395	700 FOOTHILL BLVD, LA CANADA FLINTRIDGE, CA 91011	
30216	UNION DLR,P HADLEY HADLEY'S SRV INC#6180	2384 FOOTHILL BLVD, LA CANADA FLINTRIDGE, CA 91011	
31860	FOOTHILL CARWASH, BERKMAN ENTER	2355 FOOTHILL BLVD, LA CANADA, CA 91011	ACTIVE
32865	UNION DLR, DAVID SILVERSPARRE; #01113	1001 FOOTHILL BLVD, LA CANADA FLINTRIDGE, CA 91011	
38557	CHEVRON DLR, TOM SLAUGHTER	623 W FOOTHILL BLVD, LA CANADA, CA 91011	
42196	MOBIL DLR, ABDUL K GHULAM	2151 FOOTHILL BLVD, LA CANADA, CA 91011	
51134	ARCO DLR, ALBERTO RODRIGUEZ	550 W FOOTHILL BLVD, LA CANADA, CA 91011	
52120	FLINTRIDGE CLEANERS	1121 FOOTHILL BLVD, LA CANADA FLINTRIDGE, CA 91011	
52738	CHEVRON DLR, ROBERT G JENSEN SS#9-6368	623 FOOTHILL BLVD, LA CANADA FLINTRIDGE, CA 91011	
53448	CRESTMONT CLEANERS	2255 FOOTHILL BLVD, LA CANADA FLINTRIDGE, CA 91011	ACTIVE
54496	FASHION CLEANERS	834 FOOTHILL BLVD, LA CANADA FLINTRIDGE, CA 91011	
59676	PALACE CLEANERS	2141 FOOTHILL BLVD, LA CANADA FLINTRIDGE, CA 91011	
60996	FASHION CLEANERS	2222 FOOTHILL BLVD, LA CANADA FLINTRIDGE, CA 91011	
63102	PALACE CLEANER, YONG/SUK/JUN ETAL	510 FOOTHILL BLVD, LA CANADA FLINTRIDGE, CA 91011	
65234	EL POLLO LOCO #5509	2230 FOOTHILL BLVD, LA CANADA FLINTRIDGE, CA 91011	ACTIVE
			ACTIVE
66090	LLOYD'S RESTAURANT INC	1004 FOOTHILL BLVD, LA CANADA FLINTRIDGE, CA 91011	
67046	CONRAD'S RESTAURANT	631 FOOTHILL BLVD, LA CANADA, CA 91011	
67047	FISH GROTTO	2383 FOOTHILL BLVD, LA CANADA, CA 91011	
67048	REFLECTIONS	734 FOOTHILL BLVD, LA CANADA, CA 91011	
67049	LLOYD'S RESTAURANT	1004 FOOTHILL BLVD, LA CANADA FLINTRIDGE, CA 91011	
67050	FENDER BENDERS	1101 FOOTHILL BLVD, LA CANADA FLINTRIDGE, CA 91011	
67051	MIN'S KITCHEN	1040 FOOTHILL BLVD, LA CANADA FLINTRIDGE, CA 91011	ACTIVE
67061	BURGER HOUSE #2	1446 FOOTHILL BLVD, LA CANADA FLINTRIDGE, CA 91011	
68564	ARCO DLR	550 W FOOTHILL BLVD, LA CANADA FLINTRIDGE, CA 91011	
71431	ARCO DLR, V ARUTYUNIYAN	2304 FOOTHILL BLVD, MONTROSE, CA 91011	
74279	VONS #2143	635 W FOOTHILL BLVD, LA CANADA FLINTRIDGE, CA 91011	ACTIVE
74395	CONVERSE ENVIRONMENTAL WEST	801 FOOTHILL BLVD, LA CANADA, CA 91011	
77088	LA CANADA/FLINTRIDGE CITY OF	1327 FOOTHILL BLVD, LA CANADA, CA 91011	ACTIVE
77637	EAGLE INVESTMENT GROUP, THE BARKLEY REST	1438 FOOTHILL BLVD, LA CANADA FLINTRIDGE, CA 91011	ACTIVE
77735	PALACE CLEANERS	2141 FOOTHILL BLVD, LA CANADA FLINTRIDGE, CA 91011	
78579	MR. BIG BURGER	1446 FOOTHILL BLVD, LA CANADA FLINTRIDGE, CA 91011	ACTIVE
79346	ROCKY ROAD DINER	1101 FOOTHILL BLVD, LA CANADA, CA 91011	
79810	FASHION CLEANERS # 2	834 FOOTHILL BLVD, LA CANADA FLINTRIDGE, CA 91011	
80661	FASHION CLEANERS	834 FOOTHILL BLVD, LA CANADA FLINTRIDGE, CA 91011	
83028	PALACE CLEANERS	510 FOOTHILL BLVD, LA CANADA FLINTRIDGE, CA 91011	ACTIVE
84456	LA CANADA UNIFIED SCHOOL DISTRICT	1100 FOOTHILL BLVD, LA CANADA FLINTRIDGE, CA 91011	ACTIVE
91289	LA CANADA COFFEE ROASTER	835 FOOTHILL BLVD, LA CANADA FLINTRIDGE, CA 91011	, CIIVL
92626	PALACE CLEANERS	2141 FOOTHILL BLVD, LA CANADA FLINTRIDGE, CA 91011	
95971			ACTIVE
	LA CANADA AUTOMOTIVE SERVICE & REPAIR	743 FOOTHILL BLVD, LA CANADA FLINTRIDGE, CA 91011	
96479	GOODYEAR TIRE & RUBBER CO	420 FOOTHILL BLVD, LA CANADA FLINTRIDGE, CA 91011	ACTIVE
101074	UNOCAL CORP	700 FOOTHILL BLVD, LA CANADA FLINTRIDGE, CA 91011	ACTIVE
104224	ALTON GEOSCIENCE	700 FOOTHILL BLVD, LA CANADA FLINTRIDGE, CA 91011	
107852	REGAL DRY CLEANERS	649 FOOTHILL BLVD, LA CANADA, CA 91011	ACTIVE
110613	CRYSTAL CLEANER, NAN OK KIM, DBA	444 FOOTHILL BLVD, LA CANADA, CA 91011	ACTIVE
111596	CONOCOPHILLIPS CO-251113 , D.S. UNION	1001 FOOTHILL BLVD, LA CANADA FLINTRIDGE, CA 91011	
111651	TOSCO CORP, HADLEY'S SVC INC SITE #31117	2384 FOOTHILL BLVD, LA CANADA FLINTRIDGE, CA 91011	
112044	TOSCO CORP, PAUL SAWAN SITE #30390	1540 FOOTHILL BLVD, LA CANADA, CA 91011	
113508	PALACE CLEANERS, LEE JAE WON DBA	2141 FOOTHILL BLVD, LA CANADA FLINTRIDGE, CA 91011	
114483	FASHION CLEANERS # 2	834 FOOTHILL BLVD, LA CANADA, CA 91011	ACTIVE
117366	THE SUPREME BEAN, K HOLT P HAND DBA	835 FOOTHILL BLVD, LA CANADA, CA 91011	ACTIVE
118316	BOW TIE CLEANERS, YUN MU & CHUN HEE YI	458 FOOTHILL BLVD, LA CANADA, CA 91011	
119297	FLINTRIDGE CLEANERS	1121 FOOTHILL BLVD, LA CANADA, CA 91011	ACTIVE
119407	FLINTRIDGE CLEANERS, EDWIN BALTAZAR DBA	1121 FOOTHILL BLVD, LA CANADA FLINTRIDGE, CA 91011	ACTIVE
120847	LA CANADA UNION INC.	1540 FOOTHILL BLVD, LA CANADA, CA 91011	
122866	RALPHS GROCERY #055	521 W FOOTHILL BLVD, LA CANADA, CA 91011	ACTIVE
123955	CONOCOPHILLIPS CO #256180,LA CANADA SERV	2384 FOOTHILL BLVD, LA CANADA FLINTRIDGE, CA 91011	, CIIVL
130889	ARCO FAC #01684 - ALFRED & CHRIS RAMIREZ	550 W FOOTHILL BLVD, LA CANADA FLINTRIDGE, CA 91011	
	PALACE CLEANERS, KWI SUK CHANG, DBA	2141 FOOTHILL BLVD, LA CANADA, CA 91011	
12171	FALACE CLEANERS, KWI SUK CHANG, DDA	ZIGI FOOTHILL BLVD, LA CANADA, CA STUTI	
131715		632 FOOTHILL BLVD LA CANADA CA 04044	A CTI / C
131715 134286 137266	CHEVRON STATION # 9-6368 RUBIO'S FRESH MEXICAN GRILL #158	623 FOOTHILL BLVD, LA CANADA, CA 91011 801 FOOTHILL BLVD, LA CANADA FLINTRIDGE, CA 91011	ACTIVE ACTIVE

138610	PALACE CLEANERS, SOO LEE DBA	2141 FOOTHILL BLVD, LA CANADA, CA 91011	ACTIVE
139711	DISH RESTAURANT	734 FOOTHILL BLVD, LA CANADA, CA 91011	ACTIVE
139896	FASHION CLEANERS, WON KYU PARK	2222 FOOTHILL BLVD, LA CANADA FLINTRIDGE, CA 91011	ACTIVE
140114	BOWTIE CLEANERS, HEE SOOK HUH DBA	458 FOOTHILL BLVD, LA CANADA, CA 91011	
141720	ARCO #01684 - DAVID R. JENSEN	550 W FOOTHILL BLVD, LA CANADA FLINTRIDGE, CA 91011	
147232	BOW TIE CLEANERS, YOUNG RAE RO DBA	458 FOOTHILL BLVD, LA CANADA, CA 91011	ACTIVE
151006	LCF FLINTRIDGE PROPERTIES, DANIEL WESLON	2530 FOOTHILL BLVD, LA CANADA, CA 91011	ACTIVE
151333	LA CANADA SERVICE INC., FOOTHILL 76	2384 FOOTHILL BLVD, LA CANADA FLINTRIDGE, CA 91011	
152384	LA CANADA ENTERPRISES, INC.	2384 FOOTHILL BLVD, LA CANADA, CA 91011	ACTIVE
156106	LA CANADA UNION, INC, CHARBEL KAMAR	1540 FOOTHILL BLVD, LA CANADA, CA 91011	ACTIVE
156317	ATLANTIC RICHFIELD COMPANY - REMEDIATION	550 W FOOTHILL BLVD, LA CANADA, CA 91011	
156389	TRADER JOE'S #42	475 FOOTHILL BLVD, LA CANADA FLINTRIDGE, CA 91011	ACTIVE
157356	LA CANADA ENT INC	2384 FOOTHILL BLVD, LA CANADA FLINTRIDGE, CA 91011	
160817	HILL STREET CAFE	1004 FOOTHILL BLVD, LA CANADA FLINTRIDGE, CA 91011	ACTIVE
162703	PALACE CLEANERS	2141 FOOTHILL BLVD, LA CANADA, CA 91011	ACTIVE
163621	LA CANADA FLINTRIDGE CITY HALL	1327 FOOTHILL BLVD, LA CANADA FLINTRIDGE, CA 91011	ACTIVE
164356	ST. FRANCIS HIGH SCHOOL	200 FOOTHILL BLVD, LA CANADA FLINTRIDGE, CA 91011	ACTIVE
164936	CRESCENTA-CANADA FAMILY VMCA	1930 FOOTHILL BLVD, LA CANADA FLINTRIDGE, CA 91011	ACTIVE
164979	WESTERN DEALER HOLDING COMPANY	1001 FOOTHILL BLVD, LA CANADA FLINTRIDGE, CA 91011	
170504	FOOTHILL 550 INC, LA CANADA ARCO	550 W FOOTHILL BLVD, LA CANADA FLINTRIDGE, CA 91011	ACTIVE
173424	SCHAFER CAPITAL CORP.	2384 FOOTHILL BLVD, LA CANADA FLINTRIDGE, CA 91011	ACTIVE
179653	GELSONS #23	635 W FOOTHILL BLVD, LA CANADA, CA 91011	ACTIVE
183766	GSE LA CANADA, GOLDEN STATE ENTERPRISES,	1001 FOOTHILL BLVD, LA CANADA FLINTRIDGE, CA 91011	ACTIVE
187917	PALACE CLEANERS	510 1/2 FOOTHILL BLVD, LA CANADA FLINTRIDGE, CA 91011	ACTIVE
189167	THE PROPER RESTAURANT & BAR	464 FOOTHILL BLVD, LA CANADA, CA 91011	ACTIVE
189592	CALTECH EMPLOYEES FEDERAL CREDIT UNION	528 FOOTHILL BLVD, LA CANADA FLINTRIDGE, CA 91011	ACTIVE

LOS ANGELES COUNTY CUPA ACTIVE - FACILITY INVENTORY

FACILITY NAME		SI	TE ADDRESS		CITY	ZIP	CERS ID	Facility ID	PE
ARCO AM PM/SONDH GLENDORA ENTERPRISES INC.	465	W	FOOTHILL	BLVD	GLENDORA	91741	10282666	FA0011440	7124
ARCO AM PM/SONDH GLENDORA ENTERPRISES INC.	465	W	FOOTHILL	BLVD	GLENDORA	91741	10282666	FA0011440	1001
TRADER JOE'S #42	475		FOOTHILL	BLVD	LA CANADA FLINTRIDGE	91011	10298536	FA0011399	3000
TRADER JOE'S #42	475		FOOTHILL	BLVD	LA CANADA FLINTRIDGE	91011	10298536	FA0011399	1001
TRADER JOE'S #214	475	W	FOOTHILL	BLVD	CLAREMONT	91711	10284592	FA0042932	3000
TRADER JOE'S #214	475	W	FOOTHILL	BLVD	CLAREMONT	91711	10284592	FA0042932	1001
PETCO STORE #577	475		FOOTHILL	BLVD G	LA CANADA FLINTRIDGE	91011	10670905	FA0047758	1001
AT&T CALIFORNIA - H2100	490	N	FOOTHILL	RD	BEVERLY HILLS	90210	10290913	FA0011439	3003
AT&T CALIFORNIA - H2100	490	N	FOOTHILL	RD	BEVERLY HILLS	90210	10290913	FA0011439	7124
AT&T CALIFORNIA - H2100	490	N	FOOTHILL	RD	BEVERLY HILLS	90210	10290913	FA0011439	1001
CLASS 8 TRUCK REPAIR LLC	501	W	FOOTHILL	BLVD	AZUSA	91702	10753528	FA0011332	1001
CLASS 8 TRUCK REPAIR LLC	501	W	FOOTHILL	BLVD	AZUSA	91702	10753528	FA0011332	3002
PALACE CLEANERS	510		FOOTHILL	BLVD	LA CANADA FLINTRIDGE	91011	10291753	FA0011350	1000
J & S AUTO BODY INC	517	W	FOOTHILL	BLVD	GLENDORA	91740	10265995	FA0011170	1002
J & S AUTO BODY INC	517	W	FOOTHILL	BLVD	GLENDORA	91740	10265995	FA0011170	3001
RALPHS GROCERY #055	521	W	FOOTHILL	BLVD	LA CANADA FLINTRIDGE	91011	10160183	FA0011411	3003
RALPHS GROCERY #055	521	W	FOOTHILL	BLVD	LA CANADA FLINTRIDGE	91011	10160183	FA0011411	1001
VILLAGE CAR WASH	530	E	FOOTHILL	BLVD	POMONA	91767	10294249	FA0011257	3001
VILLAGE CAR WASH	530	E	FOOTHILL	BLVD	POMONA	91767	10294249	FA0011257	7124
TESORO (ARCO) 63310	539	E	FOOTHILL	BLVD	POMONA	91767	10173289	FA0011424	3001
TESORO (ARCO) 63310	539	E	FOOTHILL	BLVD	POMONA	91767	10173289	FA0011424	1001
TESORO (ARCO) 63310	539	E	FOOTHILL	BLVD	POMONA	91767	10173289	FA0011424	7124
FIRST ELEMENT FUEL	550		FOOTHILL	BLVD	LA CANADA FLINTRIDGE	91011	10657264	FA0047803	1000
FIRST ELEMENT FUEL	550		FOOTHILL	BLVD	LA CANADA FLINTRIDGE	91011	10657264	FA0047803	3003
LA CANADA ARCO	550		FOOTHILL	BLVD	LA CANADA FLINTRIDGE	91011	10267843	FA0011375	3002
LA CANADA ARCO	550		FOOTHILL	BLVD	LA CANADA FLINTRIDGE	91011	10267843	FA0011375	1001
LA CANADA ARCO	550		FOOTHILL	BLVD	LA CANADA FLINTRIDGE	91011	10267843	FA0011375	7124
DOUGLASS & ZOOK	600	E	FOOTHILL	BLVD	MONROVIA	91016	10306021	FA0011271	7060
HALLMARK METALS INC	600	W	FOOTHILL	BLVD	GLENDORA	91741	10295938	FA0011348	1003
HALLMARK METALS INC	600	W	FOOTHILL	BLVD	GLENDORA	91741	10295938	FA0011348	3001
SOUTHWEST MACHINE & PLASTIC CO	620	W	FOOTHILL	BLVD	GLENDORA	91740	10266232	FA0011318	3002
SOUTHWEST MACHINE & PLASTIC CO	620	W	FOOTHILL	BLVD	GLENDORA	91740	10266232	FA0011318	1003
CHEVRON (STATION #96368/1958)	623	W	FOOTHILL	BLVD	LA CANADA FLINTRIDGE	91011	10290529	FA0011310	1001
CHEVRON (STATION #96368/1958)	623	W	FOOTHILL	BLVD	LA CANADA FLINTRIDGE	91011	10290529	FA0011310	3001
CHEVRON (STATION #96368/1958)	623	W	FOOTHILL	BLVD	LA CANADA FLINTRIDGE	91011	10290529	FA0011310	7124

LOS ANGELES COUNTY CUPA Inactive - FACILITY INVENTORY

FACILITY NAME										
FACILITY NAME		SIT	E ADDRESS			CITY	ZIP	CERS ID	Facility ID	PE
LA CANADA AUTOMOTIVE	440		FOOTHILL	BLVD		LA CANADA FLINTRIDGE	91011	10285741	FA0030954	1001
LA CANADA AUTOMOTIVE	440		FOOTHILL	BLVD		LA CANADA FLINTRIDGE	91011	10285741	FA0030954	3001
CHICKEN KING EXPRESS	445	W	FOOTHILL	BLVD		MONROVIA	91016	10305511	FA0040904	7060
CHICKEN KING EXPRESS	445	W	FOOTHILL	BLVD		MONROVIA	91016	10305511	FA0040904	7060
RIGO S MINI MART	448	W	FOOTHILL	BLVD		MONROVIA	91016	0	FA0037041	7124
RIGOS MEXICAN RESTAURANT	457	W	FOOTHILL	BLVD		MONROVIA	91016	10660258	FA0045161	7060
RIGOS MEXICAN RESTAURANT	457	W	FOOTHILL	BLVD		MONROVIA	91016	10660258	FA0045161	7060
T-MOBILE WEST SITE ID# SV00033A	490		FOOTHILL	RD	TM	BEVERLY HILLS	90210	10416775	FA0041207	3000
METROPCS CALIFORNIA, LLC LA0263	490	N	FOOTHILL	RD		BEVERLY HILLS	90210	10298650	FA0040038	3000
SPRINT NXTL PAC BELL SWITCH	490		FOOTHILL	RD	SPRNT	BEVERLY HILLS	90210	0	FA0038623	3000
ALDRIDGE ELECTRIC INC	505	W	FOOTHILL	BLVD		AZUSA	91702	10266538	FA0011372	1002
ALDRIDGE ELECTRIC INC	505	W	FOOTHILL	BLVD		AZUSA	91702	10266538	FA0011372	3002
ALDRIDGE ELECTRIC INC	505	W	FOOTHILL	BLVD		AZUSA	91702	10266538	FA0011372	3701
FIESTA PARADE FLOATS	505	W	FOOTHILL	BLVD	1	AZUSA	91702	0	FA0011397	3001
PACE SETTER PRINTING	505	W	FOOTHILL	BLVD	2	AZUSA	91702	0	FA0011398	3001
PALACE CLEANERS	510		FOOTHILL	BLVD		LA CANADA FLINTRIDGE	91011	10291753	FA0011350	3001
ZACATECAS TIRE & AUTO REPAIR	511	W	FOOTHILL	BLVD		GLENDORA	91741	0	FA0011400	1001
ZACATECAS TIRE & AUTO REPAIR	511	W	FOOTHILL	BLVD		GLENDORA	91741	0	FA0011400	3001
BURGER KING #2309	517	E	FOOTHILL	BLVD		POMONA	91767	0	FA0046117	3000
SPRINT CELL SITE	520	Е	FOOTHILL	BLVD		POMONA	91767	0	FA0038624	3000
SPRINT NXTL SITE #LA73XC006	520	E	FOOTHILL	BLVD		POMONA	91767	0	FA0038594	3000
VILLAGE CAR WASH	530	Е	FOOTHILL	BLVD		POMONA	91767	10294249	FA0011257	1001
NAKED JUICE CO OF GLENDORA INC	533	W	FOOTHILL	BLVD		GLENDORA	91741	10800271	FA0011353	1004
NAKED JUICE CO OF GLENDORA INC	533	W	FOOTHILL	BLVD		GLENDORA	91741	10800271	FA0011353	3003
TESORO (ARCO) 63310	539	E	FOOTHILL	BLVD		POMONA	91767	10173289	FA0011424	7124
LA CANADA ARCO	550		FOOTHILL	BLVD		LA CANADA FLINTRIDGE	91011	10267843	FA0011375	7124
DOUGLASS & ZOOK	600	Е	FOOTHILL	BLVD		MONROVIA	91016	10306021	FA0011271	7060
DOUGLASS & ZOOK	600	Е	FOOTHILL	BLVD		MONROVIA	91016	10306021	FA0011271	7060
DOUGLASS & ZOOK	600	Е	FOOTHILL	BLVD		MONROVIA	91016	10306021	FA0011271	7060
CONOCOPHILLIPS #253824	601	E	FOOTHILL	BLVD		CLAREMONT	91711	10796686	FA0011356	7124
CONOCOPHILLIPS #253824	601	E	FOOTHILL	BLVD		CLAREMONT	91711	10796686	FA0011356	1001
CONOCOPHILLIPS #253824	601	Е	FOOTHILL	BLVD		CLAREMONT	91711	10796686	FA0011356	3002
HALL MARK METALS INC	610	W	FOOTHILL	BLVD		GLENDORA	91741	0	FA0011453	1003
HALL MARK METALS INC	610	W	FOOTHILL	BLVD		GLENDORA	91741	0	FA0011453	3001
SOUTHWEST MACHINE & PLASTIC CO	620	W	FOOTHILL	BLVD		GLENDORA	91740	10266232	FA0011318	3500
SO CAL WATER CO	630	Е	FOOTHILL	BLVD		SAN DIMAS	91773	10642780	FA0011388	3001

LOS ANGELES COUNTY CUPA Site Mitigation Inventory

Site Mitigation Inventory									
Facility Name	Address	City	Zip Code	Site ID / C	ase ID	Status			
WESTERN TUBE & CONDUIT CORP	20740 S WILMINGTON AVE	CARSON	90810	SD0000138 R0	00000606				
NIKLOR CHEMICAL COMPANY INC	2060 E 220 ST	CARSON	90810	SD0000109 R0	00000113				
ALPERT & ALPERT IRON & METAL, INC	21930 S WILMINGTON AVE	CARSON	90810	SD0000083 R0	00000087				
MARK INDUSTRIES	2662 E DEL AMO BLVD	CARSON	90810	SD0010316 R0	00010316				
FORMER ALFLEX CORPORATION	2630 E EL PRESIDIO ST	CARSON	90810	SD0000493 R0	00001493				
WESTERN TUBE & CONDUIT CORPORATION	20740 S WILMINGTON AVE	CARSON	90810	SD0000334 R0	00001335				
CROSBY & OVERTON PLT #1	1630 W 17TH ST	LONG BEACH	90813	SD0012154 R0	00000389				
ARCADIA REDEV/COTTEN PROPERTY	153 E WHEELER AVE	ARCADIA	91006	SD0010304 R0	00000337				
KIEWIT CONSTRUCTION GROUP	301 E SANTA CLARA ST	ARCADIA	91006	SD0010249 R0	00000457				
KIEWITT PACIFIC CO.	401 E SANTA CLARA ST	ARCADIA	91006	SD0010183 R0	00000458				
CITY OF ARCADIA / BONG PROP.	301 E SANTA CLARA ST	ARCADIA	91006	SD0010155 R0	00000377				
CITY OF ARCADIA	153 E WHEELER AVE	ARCADIA	91006	SD0010159 R0	00000376				
DERBY RESTAURANT	233 E HUNTINGTON DR	ARCADIA	91006	SD0010179 R0	00000394				
PICK-A-PART	4414 E LIVE OAK AVE	MONROVIA	91006	SD0010259 R0	00000505				
RUSNAK MERCEDES	101-155 N SANTA ANITA AVE	ARCADIA	91006	SD0000670 R0	00001668				
SANTA ANITA VILLAGE MOBILE HOME PARK FORMER)	4241 E LIVE OAK AVE	UNINCORP LA CO	91006	SD0000739 R0	00001737	ACTIVE			
SHOPPING CENTER (FORMER)	17 LAS TUNAS DR	ARCADIA	91007	SD0000733 R0	00001731	ACTIVE			
/IVA O' HAVER TRUST	15 W SAINT JOSEPH ST	ARCADIA	91007	SD0000600 R0	00001598				
MONTGOMERY CLEANERS (FORMER)	637 W DUARTE RD	ARCADIA	91007	SD0000768 R0	00001766	ACTIVE			
JNITED READY MIX	2620 BUENA VISTA ST	IRWINDALE	91010	SD0010449 R0	00010449				
HUGO NEU-PROLER/IRWINDALE IRON	2401 BUENA VISTA ST	IRWINDALE	91010	SD0010534 R0	00000442				
ALDON CONCRETE PRODUCTS	2455 BUENA VISTA ST	IRWINDALE	91010	SD0010521 R0	00000324				
TDH PRECIOUS METAL REFINERY/TDH GOLD CLEANERS	2300 E CENTRAL AVE #1	DUARTE	91010	SD0000344 R0	00001345				
CRESTMONT CLEANERS	2255 FOOTHILL BLVD	LA CANADA FLINTRIDGE	91011	SD0000367 R0	00001368				
PROTO CIRCUITS	1307 S SHAMROCK AVE	MONROVIA	91016	SD0010151 R0	00000514				
BNSF-MONROVIA 1	1713 S CALIFORNIA AVE	MONROVIA	91016	SD0010580 R0	00010580				
MONROVIA FOOTHILL ASSOCIATES	104 W FOOTHILL BLVD	MONROVIA	91016	SD0000784 R0	00001782	ACTIVE			
ALL STAR CLEANERS	676 W HUNTINGTON DR	MONROVIA	91016	SD0000597 R0	00001595				
MRISE CIRCUITS	720 E HUNTINGTON DR	MONROVIA	91016	SD0000282 R0	00001283				
320 MISSION STREET	820 MISSION ST	SOUTH PASADENA	91030	SD0000583 R0	00001581				
TYCO ELECTRONICS	306 PASADENA AVE	SOUTH PASADENA	91030	SD0000387 R0	00001388				
BROOKSIDE GOLF COURSE MAINTENANCE FACILITY	1133 ROSEMONT AVE	PASADENA	91103	SD0000247 R0	00000251				
PACIFIC OAKS COLLEGE	425, 433 & 455 N FAIR OAKS AVE	PASADENA	91103	SD0000732 R0	00001730	ACTIVE			
MIRACLE CLEANERS	1277 N LAKE AVE	PASADENA	91104	SD0000150 R0	00000154				
RAYMOND AVENUE PROPERTY	707 S RAYMOND AVE	PASADENA	91105	SD0000080 R0	00000084				
MONITOR POLISHING & PLATING	390 S PASADENA AVE	PASADENA	91105	SD0000342 R0	00001343				
.00 E CALIFORNIA	100 E CALIFORNIA BLVD	PASADENA	91105	SD0000505 R0	00001505				
FORMER STANDARD SHOES	3120 E COLORADO BLVD	PASADENA	91107	SD0000229 R0	00000234				

LOS ANGELES COUNTY CUPA ACTIVE - CALARP FACILITY INVENTORY

FACILITY NAME			SITE ADDF	RESS		CITY	ZIP	CERS ID	FACILITY ID	PE
NORMAN FOX & CO	14970		DON JULIAN	RD		INDUSTRY	91746	10169877	FA0009162	3506
ALTAIR PARAMOUNT LLC	14700		DOWNEY	AVE		PARAMOUNT	90723	10153543	FA0009232	3505
CITY OF PARAMOUNT WELL 14	15966		DOWNEY	AVE		PARAMOUNT	90723	10289824	FA0009225	3501
HASA INC	23119		DRAYTON	ST		SAUGUS	91350	10123705	FA0009252	3509
ELITE COMFORT SOLUTIONS	4542	Ε	DUNHAM	ST		COMMERCE	90040	10154147	FA0009317	3508
THE GILL CORPORATION	4056		EASY	ST		EL MONTE	91731	10152147	FA0009555	3503
CUSTOM ALLOY LIGHT METALS	13329		ECTOR	ST		INDUSTRY	91746	10285303	FA0009560	3506
SWIGART RESERVOIR	4554		EL PRIETO	RD		ALTADENA	91001	10265608	FA0036902	3501
B.Y. INTERNATIONAL INC.	710		EPPERSON	DR		INDUSTRY	91748	10266631	FA0009890	3502
SANFORD M ANDERSON WATER TREATMT PL	359	Ν	EUCALYPTUS	AVE		INGLEWOOD	90302	10270522	FA0034778	3506
SAFEWAY INC	12844		EXCELSIOR	DR		NORWALK	90650	10282927	FA0009962	3502
CARGILL FOOD DISTRIBUTION, NORWALK	13034		EXCELSIOR	DR		NORWALK	90650	10275991	FA0009961	3502
SENTINEL PEAK RESOURCES	5640	S	FAIRFAX	AVE	Α	LOS ANGELES	90056	10397749	FA0010108	3503
FIGUEROA SUMP BASIN	263	W	FIGUEROA	DR		ALTADENA	91001	10274854	FA0010384	3501
CAPSTAN CALIFORNIA	16110	S	FIGUEROA	ST		CARSON	90248	10289926	FA0031625	3502
SCE - CENTER PEAKER GENERATING STATION	10639	Ε	FIRESTONE	BLVD		NORWALK	90650	10148699	FA0037183	3503
BEVERLY HILLS WATER TREATMENT	345		FOOTHILL	RD		BEVERLY HILLS	90210	10287253	FA0037065	3501
S & S FOODS LLC	1120	W	FOOTHILL	BLVD		AZUSA	91702	10285030	FA0031009	3503
READY PAC PRODUCE	4401		FOXDALE	AVE		IRWINDALE	91706	10282819	FA0011510	3505
ARTESIA ICE	11846		FRAMPTON	CT		ARTESIA	90701	10288390	FA0011523	3501
ALLOYS CLEANING INC	1960	Е	GAGE	AVE		LOS ANGELES	90001	10269067	FA0011749	3504
UNIVAR USA INC	2600	S	GARFIELD	AVE		COMMERCE	90040	10126384	FA0012234	3508
MONOGRAM AEROSPACE FASTENERS	3423	S	GARFIELD	AVE		COMMERCE	90040	10152725	FA0012073	3503
WORLD OIL REFINING	9301		GARFIELD	AVE		SOUTH GATE	90280	10295770	FA0012135	3510
ACE CLEARWATER ENTERPRISES	14105	S	GARFIELD	AVE		PARAMOUNT	90723	10263625	FA0012082	3501
ANAPLEX CORPORATION	15547		GARFIELD	AVE		PARAMOUNT	90723	10152287	FA0012108	3503
GLENROSE RESERVOIR	3205		GLENROSE	AVE		ALTADENA	91001	10265605	FA0036905	3502
VALLEY WATER CO	3640		HAMPSTEAD	RD		LA CANADA FLINTRIDGE	91011	10284652	FA0013223	3501
VALLEY WATER CO	4524		HAMPTON	RD		LA CANADA FLINTRIDGE	91011	10284655	FA0013225	3502
AES REDONDO BEACH LLC	1100	N	HARBOR	DR		REDONDO BEACH	90277	10153799	FA0013233	3506
LAC PW WATERWORKS DIST 36, VAL VERD, SITE 20	28909		HASLEY CANYON	RD		CASTAIC	91384	10287904	FA0044802	3503
MULTICHROME/MICROPLATE CO INC	1013	W	HILLCREST	BLVD		INGLEWOOD	90301	10263763	FA0013713	3501
POMONA WATER RECLAMATION PLANT	295		HUMANE	WAY		POMONA	91766	10313707	FA0013946	3502
SAPUTO CHEESE USA INC	5611	Е	IMPERIAL	HWY		SOUTH GATE	90280	10297510	FA0014374	3502
JSL FOODS INC	1478	N	INDIANA	ST		LOS ANGELES	90063	10270918	FA0014430	3503
VALENCE LYNWOOD DBA TRIUMPH PROCESSING, INC	2588		INDUSTRY	WAY		LYNWOOD	90262	10153899	FA0035071	3505
VALENCE LYNWOOD DBA TRIUMPH PROCESSING, INC	2605		INDUSTRY	WAY		LYNWOOD	90262	10153895	FA0014515	3501
PARAMOUNT ICELAND INC	8041		JACKSON	ST		PARAMOUNT	90723	10281787	FA0014687	3501

To: rb4-publicrecords@waterboards.ca.gov

Subject: Public Records Request

Hello,

This firm is performing a Phase I Environmental Site Assessment for the property with the following addresses:

600 W Foothill Blvd., La Canada Flintridge, CA 91011

ARCO #1684 (T0603763485) CASE#: I-01695A 550 FOOTHILL BLVD W. LA CANADA, CA 91011

ARCO #1684 (T0603702795)

CASE#: I-01695

550 FOOTHILL BLVD W

LA CANADA-FLINTRIDGE, CA 91011

CHEVRON SERVICE STATIONS #9-6368 (T10000003396)

CASE#: I-09924A 623 FOOTHILL BLVD LA CANADA FLINTRIDGE, CA 91011-3403

CHEVRON #9-6368 (T0603703528)

CASE#: I-09924 623 FOOTHILL BLVD

LA CANADA-FLINTRIDGE, CA 91011

We are requesting any information from your department pertaining to the addresses above.

Please feel free to contact Susana Corletto with any questions or concerns at 310-854-6300 or Susana.Corletto@efiglobal.com

Thank you,

Natalie Penado | Environmental Specialist, Phase I Department

EFI Global, Inc. Los Angeles, CA

DIRECT 310.854.6300 | FAX 310.854.0199

CELL 310.343.8696 | EMAIL Natalie.Penado@efiglobal.com

CSLB License #: 885902

www.efiglobal.com | Caring counts®



Corletto, Susana

From: Penado, Natalie

Sent: Friday, August 23, 2019 4:00 PM

To: Corletto, Susana

Subject: FW: File Review Request/Tracking No 2019081517

045.01384

Natalie Penado | Environmental Specialist, Phase I Department EFI Global, Inc.
Los Angeles, CA
DIRECT 310.854.6300 | FAX 310.854.0199
CELL 310.343.8696 | EMAIL Natalie.Penado@efiglobal.com
CSLB License #: 885902



www.efiglobal.com | Caring counts®

From: Gallardo, Laura@Waterboards <Laura.Gallardo@waterboards.ca.gov>

Sent: Friday, August 23, 2019 3:57 PM

To: Penado, Natalie < Natalie. Penado@efiglobal.com>

Cc: Gallardo, Laura@Waterboards <Laura.Gallardo@waterboards.ca.gov>

Subject: File Review Request/Tracking No 2019081517

Please submit future file review requests to the LARWQCB via e-mail to RB4-publicrecords@waterboards.ca.gov

Thank you for your request to review Regional Board records on

600 W FOOTHILLS BLVD., LA CANADA FLINTRIDGE, CA 91011 -- No records found 550 FOOTHILL BLVD W., LA CANADA, CA 91011-- records found 550 FOOTHILL BLVD W, LA CANADA-FLINTRIDGE, CA 91011-- records found 623 FOOTHILL BLVD, LA CANADA FLINTRIDGE, CA 91011-3403-- records found 623 FOOTHILL BLVD, LA CANADA-FLINTRIDGE, CA 91011 -- records found

The Regional Board has determined that it has documents that are responsive to your request and disclosable

To ensure that the records you wish to examine are available in the Regional Board's File Review Room and that you have sufficient desk space to review them, <u>please call Ms. Cindy Flores at 213.576.6633 to request files and schedule an appointment</u>. The File Review Room is found on the second floor of the Regional Board's Office, located at 320 West Fourth Street in Los Angeles, California.

You may make a copy of any document provided by utilizing one of the self-serve photocopying machines in the File Review Room. For your convenience, the Regional Board provides coin-operated copiers for public use. Copies can be made at a cost of \$0.15 per page. Please be advised, however, that the Regional Board

cannot make any change. Therefore, please bring plenty of coins and small bills if you intend on using the copy machines. Alternatively, you can bring a photocopying machine or arrange to have a bonded photocopying service come to the Regional Board and make the desired copies. In that the items being provided are official records, the Regional Board requests that appropriate care be taken when reviewing documents and making copies.

File code: UT

To: rb4-publicrecords@waterboards.ca.gov

Subject: Public Records Request

Hello,

This firm is performing a Phase I Environmental Site Assessment for the property with the following address:

610 W Foothill Blvd., La Canada Flintridge, CA 91011

We are requesting any information from your department pertaining to the address above.

Please feel free to contact Susana Corletto at 310-854-6300 or Susana.Corletto@efiglobal.com

Thank you,

Natalie Penado | Environmental Specialist, Phase I Department EFI Global, Inc.
Los Angeles, CA
DIRECT 310.854.6300 | FAX 310.854.0199
CELL 310.343.8696 | EMAIL Natalie.Penado@efiglobal.com
CSLB License #: 885902

www.efiglobal.com | Caring counts®



To: cypressfileroom@dtsc.ca.gov
Subject: Public Records Request

Hello,

This firm is performing a Phase I Environmental Site Assessment for the property with the following address:

600 W Foothill Blvd., La Canada Flintridge, CA 91011

We are requesting any information from your department pertaining to the address above.

Please feel free to contact Susana Corletto with any questions or concerns at 310-854-6300 or Susana.Corletto@efiglobal.com

Thank you,

Natalie Penado | Environmental Specialist, Phase I Department EFI Global, Inc.
Los Angeles, CA
DIRECT 310.854.6300 | FAX 310.854.0199
CELL 310.343.8696 | EMAIL Natalie.Penado@efiglobal.com
CSLB License #: 885902
www.efiglobal.com | Caring counts®



To: cypressfileroom@dtsc.ca.gov
Subject: Public Records Request

Hello,

This firm is performing a Phase I Environmental Site Assessment for the property with the following address:

610 W Foothill Blvd., La Canada Flintridge, CA 91011

We are requesting any information from your department pertaining to the address above.

Please feel free to contact Susana Corletto with any questions or concerns at 310-854-6300 or Susana.Corletto@efiglobal.com

Thank you,

Natalie Penado | Environmental Specialist, Phase I Department EFI Global, Inc.
Los Angeles, CA
DIRECT 310.854.6300 | FAX 310.854.0199
CELL 310.343.8696 | EMAIL Natalie.Penado@efiglobal.com
CSLB License #: 885902
www.efiglobal.com | Caring counts®





PUBLIC RECORDS REQUEST FORM

Request Information

Date Stored Time Stored

Public Record Request Nbr Public Record Request Tracking Nbr

103685

Attention Requestor

Please fill out this form completely. You may include an attachment to the form, if necessary.

Requestor Information

Requestor Name

SUSANA CORLETTO 045.01384

Requestor Company

EFI GLOBAL

Requestor Email*

SUSANA.CORLETTO@EFIGLOBAL.COM

Requestor Phone

(310)854-6300

Requestor Address

5261 W IMPERIAL HIGHWAY

Requestor City

LOS ANGELES

Requestor State

Requestor Zip Code

90045

Type of Requested Record(s).

REQUESTED RECORDS. Please be as specific as possible in describing the records you are seeking. The more specific you are, the easier it will be to determine if such records exist in District files. Please contact the Public Records Unit if you need assistance in identifying District records.

Note: Permits to Operate, Equipment Lists, Notices of Violation, Notices to Comply, and Emissions Summaries are available through SCAQMD's FIND page at

http://www3.aqmd.gov/webappl/fim/prog/search.aspx (you need to copy and paste this link into your browser).

Please Enter a description of the records you are requesting here:*

We are requesting any information from your departments pertaining to air emissions, including permits to operate, equipment lists and notices of violation on the property.

Time Period of Documents Requested

Start Date *

End Date* 8/15/2019

1/1/1900

Requested Facility or Site Information (if applicable)

Note: You may only include one Facility or Site per Form.

Facility ID (if known) Address

600 W Foothill Blvd.

Facility Name (if known) City

LA CANADA FLINTRIDGE 91011

Zip Code

Requested Application or Permit List. (if applicable)

Please click the Add Button to the right to enter a Application/Permit Number

Authorization Letter Attachment

Authorization Letter

Note: Please use the above button for attaching an Authorization Letter from the facility to release confidential information for your public records request.

Supplemental Attachments

Supplemental Documents

Note: Please use the above button for attaching additional documents that will help define your public records request.

INSTRUCTIONS FOR REQUESTING RECORDS

(California Public Records Act, Govt. Code Sections 6250-6276.48)

- 1. In order to expedite your request, please fill out the form completely. Requests may also be submitted by phone at (909) 396-3700, by facsimile to (909) 396-3330, or by email to PublicRecordsRequests@aqmd.gov.
- 2. Requests must be for records prepared, owned, used, or retained by the District (Gov. Code Sec. 6252(e)). Requests should be for clearly identifiable records. The District is not required to create a new record in response to a request. The District will assist the requestor in making a request that describes reasonably identifiable records (Gov. Code Sec. 6253.1). Documents will not be provided if disclosure would infringe upon a copyright, trade secret, or is otherwise exempt in accordance with state law.
- 3. A search for facility records can only be conducted by one or all of the following:
- -- a) Facility Name, Address, or Identification Number
- -- b) Facility Application Number, or Permit to Operate Number; or
- -- c) Facility Notice of Violation/Notice to Comply Number.
- 4. You will be notified within ten (10) days whether your request seeks copies of disclosable public records prepared, owned, used, or retained by this agency. In some cases, the District may need an additional 14 days to respond. If so, you will be notified in writing. You will also be provided an estimated date of when the records will be made available.
- 5. Communications regarding your request, and any records, will be provided by email, unless specified otherwise.
- 6. If the search for records finds the records voluminous, you will be notified of the approximate number of pages and/or length of time it will take to process your request.
- 7. If the records you requested have been marked confidential by the source of the record, you will be notified and given the option of continuing with the District's Trade Secret process.
- 8. If your request is to review records, rather than receive copies, the District will notify you once the records are gathered, and arrangements will be made for your review.
- 9. The charge for the direct cost of duplication is as follows: Paper Copies, \$0.15/page each over 10 pages (first 10 pages are free); Copied CD's or flash drives, no charge; and Copied Audio Tapes, \$5.00 each. After a preliminary estimate, advance payment may be required.
- 10. If the request is for information in an electronic format, the requestor shall bear the cost of producing a copy of the record, including the cost to construct the record and the cost of programming and computer services necessary to produce a copy of the record, when either of the following applies: (1) the District would be required to produce a copy of an electronic record and the record is one that is produced only at otherwise regularly scheduled intervals, or (2) the request would require data compilation, extraction, or programming to produce the record. (Gov. Code Sec. 6253.9(b)). The transfer of gathered electronic records onto CD, DVD or flash drive typically costs \$10.00 each. An invoice will accompany your records when completed.

Note: For further information, please refer to the District's Guidelines for Implementing the California Public Records Act. The Guidelines are available in the lobby of the District Headquarters or on the District's web site at www.aqmd.gov.

Note: If you have questions pertaining to the submittal of a Public Records Act request, you may contact the Public Records Unit, (909) 396-3700, Tuesday through Friday, 7:00 a.m. to 5:30 p.m. Our Fax number is (909) 396-3330. Our email address is PublicRecordsReguests@agmd.gov.

Information Management Public Records Unit

Direct Dial (909) 396-3700 Fax:(909) 396-3330

COMPLETION LETTER

August 20, 2019

SUSANA CORLETTO EFI GLOBAL, INC. 5261W. IMPERIAL HWY. LOS ANGELES, CA 90045

Ref.: CONTROL NO. 1398094

Received 8/16/2019

Re: P/O'S, EQL'S & NOV'S FOR 600 W FOOTHILL BLVD, LA CANADA FLINTRIDGE,

CA

After a thorough search of this agency's records:

NO REQUESTED RECORDS WERE FOUND FOR THE ABOVE-REFERENCED FACILITY OR FACILITY SITE.

If you have any questions, please do not hesitate to contact me, Tuesday through Friday, 8:00 a.m. to 4:30 p.m.

Sincerely,

LISA DALMATOFF x
For COLLEEN PAINE
Public Records Coordinator



PUBLIC RECORDS REQUEST FORM

Request Information

Date Stored

Time Stored

Public Record Request Nbr

Public Record Request Tracking Nbr

03765

Attention Requestor

Please fill out this form completely. You may include an attachment to the form, if necessary,

Requestor Information

Requestor Name

SUSANA CORLETTO 045.01384

Requestor Company

Requestor Email*

SUSANA.CORLETTO@EFIGLOBAL.COM

Requestor Phone (310)854-6300

Requestor Address 5261 W IMPERIAL HIGHWAY

Requestor City

Requestor State

CA

Requestor Zip Code

90045

Type of Requested Record(s).

REQUESTED RECORDS. Please be as specific as possible in describing the records you are seeking. The more specific you are, the easier it will be to determine if such records exist in District files. Please contact the Public Records Unit if you need assistance in identifying District records.

Note: Permits to Operate, Equipment Lists, Notices of Violation, Notices to Comply, and Emissions Summaries are available through SCAQMD's FIND page at http://www3.aqmd.gov/webappl/fim/prog/search.aspx (you need to copy and paste this link into your browser).

Please Enter a description of the records you are requesting here:*

We are requesting any information from your departments pertaining to air emissions, including permits to operate, equipment lists and notices of violation on the property.

Time Period of Documents Requested

Start Date*

End Date*

8/21/2019

Requested Facility or Site Information (if applicable)

Note: You may only include one Facility or Site per Form.

Facility ID (if known)

Address

610 W FOOTHILL BLVD

Facility Name (if known)

City LA CANADA FLINTRIDGE Zip Code 91011

Requested Application or Permit List. (if applicable)

Please click the Add Button to the right to enter a Application/Permit Number

Authorization Letter Attachment

Authorization Letter

Note: Please use the above button for attaching an Authorization Letter from the facility to release confidential information for your public records request.

Supplemental Attachments

Supplemental Documents

Note: Please use the above button for attaching additional documents that will help define your public records request.

INSTRUCTIONS FOR REQUESTING RECORDS

(California Public Records Act, Govt. Code Sections 6250-6276.48)

- 1. In order to expedite your request, please fill out the form completely. Requests may also be submitted by phone at (909) 396-3700, by facsimile to (909) 396-3330, or by email to PublicRecordsRequests@aqmd.gov.
- 2. Requests must be for records prepared, owned, used, or retained by the District (Gov. Code Sec. 6252(e)). Requests should be for clearly identifiable records. The District is not required to create a new record in response to a request. The District will assist the requestor in making a request that describes reasonably identifiable records (Gov. Code Sec. 6253.1). Documents will not be provided if disclosure would infringe upon a copyright, trade secret, or is otherwise exempt in accordance with state law.
- 3. A search for facility records can only be conducted by one or all of the following:
- -- a) Facility Name, Address, or Identification Number
- -- b) Facility Application Number, or Permit to Operate Number; or
- -- c) Facility Notice of Violation/Notice to Comply Number.
- 4. You will be notified within ten (10) days whether your request seeks copies of disclosable public records prepared, owned, used, or retained by this agency. In some cases, the District may need an additional 14 days to respond. If so, you will be notified in writing. You will also be provided an estimated date of when the records will be made available.
- 5. Communications regarding your request, and any records, will be provided by email, unless specified otherwise.
- 6. If the search for records finds the records voluminous, you will be notified of the approximate number of pages and/or length of time it will take to process your request.
- 7. If the records you requested have been marked confidential by the source of the record, you will be notified and given the option of continuing with the District's Trade Secret process.
- 8. If your request is to review records, rather than receive copies, the District will notify you once the records are gathered, and arrangements will be made for your review.
- 9. The charge for the direct cost of duplication is as follows: Paper Copies, \$0.15/page each over 10 pages (first 10 pages are free); Copied CD's or flash drives, no charge; and Copied Audio Tapes, \$5.00 each. After a preliminary estimate, advance payment may be required.
- 10. If the request is for information in an electronic format, the requestor shall bear the cost of producing a copy of the record, including the cost to construct the record and the cost of programming and computer services necessary to produce a copy of the record, when either of the following applies: (1) the District would be required to produce a copy of an electronic record and the record is one that is produced only at otherwise regularly scheduled intervals, or (2) the request would require data compilation, extraction, or programming to produce the record. (Gov. Code Sec. 6253.9(b)). The transfer of gathered electronic records onto CD, DVD or flash drive typically costs \$10.00 each. An invoice will accompany your records when completed.

Note: For further information, please refer to the District's Guidelines for Implementing the California Public Records Act. The Guidelines are available in the lobby of the District Headquarters or on the District's web site at www.agmd.gov.

Note: If you have questions pertaining to the submittal of a Public Records Act request, you may contact the Public Records Unit, (909) 396-3700, Tuesday through Friday, 7:00 a.m. to 5:30 p.m. Our Fax number is (909) 396-3330. Our email address is PublicRecordsRequests@aqmd.gov.

Information Management Public Records Unit

Direct Dial (909) 396-3700 Fax:(909) 396-3330

COMPLETION LETTER

August 22, 2019

SUSANA CORLETTO EFI GLOBAL, INC. 5261W. IMPERIAL HWY. LOS ANGELES, CA 90045

Ref.: CONTROL NO. 1398171

Received 8/21/2019

Re: P/O'S, EQL'S & NOV'S FOR 610 W FOOTHILL BLVD, LA CANADA FLINTRIDGE,

CA

After a thorough search of this agency's records:

NO REQUESTED RECORDS WERE FOUND FOR THE ABOVE-REFERENCED FACILITY OR FACILITY SITE.

If you have any questions, please do not hesitate to contact me, Tuesday through Friday, 8:00 a.m. to 4:30 p.m.

Sincerely,

LISA DALMATOFF x
For COLLEEN PAINE
Public Records Coordinator



(https://www.fire.lacounty.gov/)

■ MENU

Public Records Menu

FAQs

For businesses in Burbank, Culver City, Downey, City of LA, La Habra, Monrovia, Pasadena, Santa Monica, Torrance & Underground Storage Tanks in Los Angeles County jurisdiction click here. (https://uploads.govqa.us/LACOUNTYFIRE/Participating Agencies.pdf)

See All FAQs Q (FindAnswers.aspx)

What is a public record? (/WEBAPP/_rs/(S(wxogy565gmuzypn13wgmndfx))/AnswerDetail.aspx? sSessionID=&aid=122) NATALIE.PENADO@EFIGLOBAL.COM

PLEASE READ:

*Submit one site address per request. No address range allowed.

*Please enter street number first and allow a few seconds for the system to search thoroughly. Select the desired address from the drop down list. If the address is not found from the list, proceed with completing the request.

Address 1:

600 W FOOTHILL BLVD Suite #, Unit # (e.g., 1, 2, 3, A, B): City: LA CANADA FLINTRIDGE State/Province: $\mathsf{C}\mathsf{A}$

Zip/Postal Code:



Additional Information

Relationship to Request Subject:*

Owner

Law Firm

Consultant

Complainant

Contractor

Realtor

CUPA PROGRAM FACILITY INSPECTION RECORDS REPORTS:

California Accidental Release Prevention Onsite Hazardous Waste Treatment ✓ Aboveground Petroleum Tanks Hazardous Materials Handler Hazardous Waste Generator Underground Storage Tanks

SITE MITIGATION RECORDS:

Clean-up Oversight Reports

Method to Receive Records:*

Electronic via Records Center

Submit



Corletto, Susana

From: Penado, Natalie

Sent: Thursday, August 22, 2019 1:09 PM

To: Corletto, Susana

Subject: FW: LACoFD Public Records Center:: H013086-081519

045.01384

Hey Susy, the same thing happened where the database read it as Glendora.

Natalie Penado | Environmental Specialist, Phase I Department EFI Global, Inc.
Los Angeles, CA
DIRECT 310.854.6300 | FAX 310.854.0199
CELL 310.343.8696 | EMAIL Natalie.Penado@efiglobal.com
CSLB License #: 885902
www.efiglobal.com | Caring counts®



From: LACoFD <acountyfire@mycusthelp.net>Sent: Tuesday, August 20, 2019 2:05 PM

To: Penado, Natalie <Natalie.Penado@efiglobal.com> **Subject:** LACoFD Public Records Center:: H013086-081519

--- Please respond above this line ---

RE: PRA of August 15, 2019, Reference # H013086-081519.

Dear Natalie EFI Penado,

The Los Angeles County Fire Department, Health Hazardous Materials Division, being the custodian or keeper of records, certify that a thorough search for the records you requested has been carried out.

Re: 600 W FOOTHILL BLVD GLENDORA CA 91741

The records can be downloaded here: My Records Center.

The following information (if any) is exempted from disclosure due to various State and Federal regulations, and therefore has been redacted:

- Hazardous Material Locations and Site Maps CA Health & Safety Code (HSC) 25509(b)
- Trade Secret Information HSC 25512(c) & (d)
- Pending Enforcement/Litigation Records Government Code (GC) 6254(b), et al./Evidence Code 1040
- Personal Identifying Information (SSN/DL#)/Medical Records GC 6254(c)

- Financial Records GC 6254(n), et al.
- Complainant Identity GC 6254 (f)

For businesses in Burbank, Culver City, Downey, City of LA, La Habra, Monrovia, Pasadena, Santa Monica, Torrance & Underground Storage Tanks in Los Angeles County jurisdiction click here.

If you have any questions regarding your request, please contact our office at 626-430-3260.

Los Angeles County Fire Department

Health Hazardous Materials Division
Site Administrator

2



(https://www.fire.lacounty.gov/)

■ MENU

Public Records Menu

FAQs

For businesses in Burbank, Culver City, Downey, City of LA, La Habra, Monrovia, Pasadena, Santa Monica, Torrance & Underground Storage Tanks in Los Angeles County jurisdiction click here. (https://uploads.govqa.us/LACOUNTYFIRE/Participating Agencies.pdf)

See All FAQs **Q** (FindAnswers.aspx)

PLEASE READ:

*Submit one site address per request. No address range allowed.

*Please enter street number first and allow a few seconds for the system to search thoroughly. Select the desired address from the drop down list. If the address is not found from the list, proceed with completing the request.

Address 1:

Audiess i.	
610 W FOOTHILL BLVD	•
Suite #, Unit # (e.g.,1,2,3,A,B):	
City:	
La Canada Flintridge	
State/Province:	
CA	▼

Zip/Postal Code:



Additional Information

Relationship to Request Subject:*

Owner

Law Firm

Consultant

Contractor

Realtor

Complainant

CUPA PROGRAM FACILITY INSPECTION RECORDS REPORTS:

Hazardous Materials Handler

Onsite Hazardous Waste Treatment

✓ Aboveground Petroleum Tanks

California Accidental Release Prevention

Hazardous Waste Generator

Underground Storage Tanks

SITE MITIGATION RECORDS:

Clean-up Oversight Reports

Method to Receive Records:*

Electronic via Records Center

Submit

Cancel



https://lacountyfire.govqa.us/WEBAPP/_rs/(S(dxhj44jw2tk0nuriips4gvvu))/requestopen.aspx?sSessionID=19810110213NHCVNBCBJDEMQIBKWUR...

Penado, Natalie

From: LACoFD < lacountyfire@mycusthelp.net>
Sent: Tuesday, August 20, 2019 1:44 PM

To: Penado, Natalie

Subject: LACoFD Public Records Center:: H013122-081619

--- Please respond above this line ---

RE: PRA of August 16, 2019, Reference # H013122-081619.

Dear Natalie EFI Penado,

The Los Angeles County Fire Department, Health Hazardous Materials Division, being the custodian or keeper of records, certify that a thorough search for the records you requested has been carried out.

Re: 610 W FOOTHILL BLVD GLENDORA CA 91741

The search revealed that no records were found for the above noted address.

It should be understood that this does not mean that the records you requested do not exist. It is possible that such records may be misfiled; exist under another spelling, another name, or may have been destroyed based on this Department's Record Retention Policy. However, with the information furnished to our office, and to the best of our knowledge, no records were located.

For businesses in Burbank, CulverCity, Downey, City of LA, La Habra, Monrovia, Pasadena, Santa Monica, Torrance& Underground Storage Tanks in Los Angeles County jurisdiction click here.

If you have any questions regarding your request, please contact our office at 626-430-3260.

Los Angeles County Fire Department

Health Hazardous Materials Division

Site Administrator







Online Services ▼ About Us ▼ Contact Us Residents ▼ Businesses ▼ Projects

search our site..

Clean LA for Residents Clean LA for Business Clean LA for Government Clean LA is for ALL **Los Angeles County**

Reduce, Reuse, Recycle, Rethink

Trash Collection / Illegal **Dumping**

Household Hazardous Waste / Electronic Waste

Used Motor Oil Recycling

Industrial Waste

Underground Storage Tanks

Solid Waste

Stormwater

Water Conservation

Youth Education



Industrial Waste / Underground Storage Tanks / Stormwater

Back

SITE ADDRESS

600 E FOOTHILL BLVD MONROVIA 91016

Back





Home ▼ Residents ▼ Businesses ▼ Projects Online Services ▼ About Us ▼ Contact Us

search our site...

Clean LA for Residents Clean LA for Business Clean LA for Government Clean LA is for ALL Los Angeles County

Reduce, Reuse, Recycle, Rethink

Trash Collection / Illegal Dumping

Household Hazardous Waste / Electronic Waste

Used Motor Oil Recycling

Industrial Waste

Underground Storage Tanks

Solid Waste

Stormwater

Water Conservation

Youth Education

Online File Review

Industrial Waste / Underground Storage Tanks / Stormwater

Back

You searched the following address:

Street Number: 610 Street Name: foothill

Our office does not have any records (related to industrial waste/underground storage tanks/stormwater) for the requested site address.

Please double check the spelling of the street name or search a different address. Both street number and street name must be exact and spelled correctly as they appear for the facility on file. Do not include street direction prefix (i.e. N. S. E, W, etc...) or suffix (i.e. ST, AVE, RD, BLVD, etc...) unless they appear in the street name (i.e. AVENUE K, AVENIDA CESAR CHAVEZ, 10TH ST EAST, CROSSROADS PKWY N, etc...). Do not include any extra spaces after the street number or after the street name.

Back



PUBLIC RECORDS REQUEST FORM

<u>ATTENTION REQUESTOR</u>: To fulfill your request for records, please fill out this form completely, and identify specifically the type of records you are requesting. Requests must reasonably describe identifiable records prepared, owned, used, or retained by the Sanitation Districts.

REQUESTOR INFORMATION

Name:			Date:
Company:			
Mailing Address:			
City:	Stat	te:	Zip Code:
Phone Number:		Fax Numbe	er (optional):
Email Address (recommended):			
Please clearly de	escribe e	STED RECOR each requested r es of this form, o	ecord or document
Time Period of Document Requested	<u> </u>	From:	To:
Time Period of Document Requested	<u>u</u>	FIOIII:	10:
Time Period of Document Requested	d	From:	То:
Time Period of Document Requested	d	From:	To:
			ormation. If requested, the Sanitation District.
will assist you in making focused and effec new documents or records in response to a	ctive requ	ests for identifiable	ormation. If requested, the Santiation District. records. The Sanitation Districts will not crea
Signature of Requestor			
Submit requests by mail, email or fax	x to:		istrator on Districts of Los Angeles County
Only:		P.O. Box 4998	A607 4009
st received:		Whittier, CA 90	
response issued: st was closed:		recoras_aamini Fax (562) 699	istrator@lacsd.org 5422
st was closed.		Tux (304) 099	J 7 44

Penado, Natalie

To: records_administrator@lacsd.org

Subject: Public Records Request

Attachments: LACSD Form.pdf

Hello,

This firm is performing Phase I Environmental Site Assessment for the property with the following addresses:

600 and 610 W Foothill Blvd., La Canada Flintridge, CA 91011

We are requesting any information from your department pertaining to industrial wastewater discharge, clarifiers, storm water, or industrial waste water, including permits to operate and notices of violation on the property.

Please feel free to contact Susana Corletto with any questions or concerns at 310-854-6300 or Susana.Corletto@efiglobal.com

Thank you,

Natalie Penado | Environmental Specialist, Phase I Department EFI Global, Inc.
Los Angeles, CA
DIRECT 310.854.6300 | FAX 310.854.0199
CELL 310.343.8696 | EMAIL Natalie.Penado@efiglobal.com
CSLB License #: 885902



www.efiglobal.com | Caring counts®

PUBLIC RECORDS REQUEST FORM

<u>ATTENTION REQUESTOR</u>: To fulfill your request for records, please fill out this form completely, and identify specifically the type of records you are requesting. Requests must reasonably describe identifiable records prepared, owned, used, or retained by the Sanitation Districts.

Name: Susana Corletto

Company: EFI Global

Mailing Address: 5261 West Imperial Highway

City: Los Angeles

State: CA

Zip Code: 90045

Phone Number: 310-854-6300

Fax Number (optional): 310-854-0199

Email Address (recommended): Susana.Co	orletto@efiglobal.com	
	UESTED RECORDS	
	be each requested record	
	opies of this form, as nec	
In preparation for a Phase I Environmental Site Assess		files/records pertaining to below addresses
600 and 610 W Foothill Blvd., La Canada Fl	_	LD ID
	NO RECORD FO	
We are requesting all records pertaining to indus	trial wastewater discharge, c	larifiers, and storm water/waste water.
Time Period of Document Requested	From: Earliest	To: Present
		/
	D	T
Time Period of Document Requested	From:	To:
Time Period of Document Requested	From:	То:
* Requests that are not specific and focused will be		
will assist you in making focused and effective r new documents or records in response to a requ	equests for identifiable record	ls. The Sanitation Districts will not creat
Signature of Requestor		
	December Administration	
Submit requests by mail, email or fax to:	Records Administrat	
	County Conitation D	ictvicte of Los Angeles County
Only:		istricts of Los Angeles County
at magained.	P.O. Box 4998	
st received:	P.O. Box 4998 Whittier, CA 90607-	4998
response issued:	P.O. Box 4998	4998
	P.O. Box 4998 Whittier, CA 90607- records_administrate	4998

DOC # 150336416 19 '19 AM7:27

City of La Cañada Flintridge 1327 Foothill Boulevard La Cañada Flintridge, CA 91011 Phone 818-790-8880 Fax 818-790-7536



CLERK'S TIME STAMP

CITY OF LA CAÑADA FLINTRIDGE OFFICE OF THE CITY CLERK REQUEST FOR PUBLIC RECORDS

Received by:		☐ U.S. Mail		Over the Counter	Other
The California Pul accurately and effic	olic Records Ac	t (Government Code 62:	50. et.seq.) was enact 0 for the first page ar	ed to ensure public access	to public records. This form will enable us to . Audiotapes of Council meetings are \$5.00 per
Name:				Date of l	Request:
Address:					
Phone:			Ema	il:	
Information	Needed: F	or each record, descri	he tyne, date, subie	ect, title, etc. Please be v	ery specific
		,	•••	,	• •
VOLID DEOLIES	TWILL BE I	PDOCESSED IN COM	IDI IANCE WITH	THE PUBLIC RECOR	DS ACT
California Governm he request, in whole he determination an agency or his or her	ent Code Section e or in part, seeks d the reasons the designee to the	n 6253 c. Each agency, up s copies of disclosable pub prefore. In unusual circum	on request for a copy blic records in the possesstances*, the time limi st setting forth the reas	of records shall, within 10 dession of the agency and sha t prescribed in this section mons for the extension and the	ays from receipt of the request, determine whether ll promptly notify the person making the request of the extended by written notice by the head of the needate on which a determination is expected to be
If you need further a City Clerk	ssistance please	call the City Clerk's Office	e at 790-8880 ext. 109		
	. —			. – — – – — – – — – – —	
 Clerk will route t 	o Lead Departmen	t Public Records Request Forn t for respond. Ed response form to City Clerk	·		
_		tration City Clerk	Finance Time Spent:		Public Works Planning
CC: City			eads		ncil
Charge(s) (if any):	(include postage	e charge)		
Correspondence:					

^{*&}quot;Unusual Circumstances" means, but only to the extent reasonably necessary to the proper processing of the particular request: 1) The need to search for and collect the requested records from field facilities or other establishments that are separate from the office processing the request. 2) The need to search for, collect, and appropriately examine a voluminous amount of separate and distinct records which are demanded in a single request. 3) The need for consultation, which shall be conducted with all practicable speed, with another agency having substantial interest in the determination of the request or among two or more components of the agency having substantial subject matter interest therein.

Penado, Natalie

To: tmoreno@lcf.ca.gov
Subject: Public Records Request

Attachments: La Canada Flintridge Request for Public Records.pdf

Hello,

This firm is performing a Phase I Environmental Site Assessment for the property with the following address:

600 W Foothill Blvd., La Canada Flintridge, CA 91011; APN: 5814-028-009

We are requesting any information from your department pertaining to:

- building permit records including demolitions, construction, tenant improvements, major sewer installations/removals, and certificates of occupancy on the property
- industrial wastewater discharge, clarifiers, storm water, or industrial waste water, including permits to operate and notices of violation on the property

Please feel free to contact Susana Corletto with any questions or concerns at 310-854-6300 or Susana.Corletto@efiglobal.com

Thank you,

Natalie Penado | Environmental Specialist, Phase I Department EFI Global, Inc.
Los Angeles, CA
DIRECT 310.854.6300 | FAX 310.854.0199
CELL 310.343.8696 | EMAIL Natalie.Penado@efiglobal.com
CSLB License #: 885902
www.efiglobal.com | Caring counts®



City of La Cañada Flintridge 1327 Foothill Boulevard La Cañada Flintridge, CA 91011 Phone 818-790-8880 Fax 818-790-7536



CLERK'S TIME STAMP

CITY OF LA CAÑADA FLINTRIDGE OFFICE OF THE CITY CLERK REQUEST FOR PUBLIC RECORDS

Received by:		☐ U.S. Mail		Over the Counter	Other
The California Pul accurately and effic	olic Records Ac	t (Government Code 62:	50. et.seq.) was enact 0 for the first page ar	ed to ensure public access	to public records. This form will enable us to . Audiotapes of Council meetings are \$5.00 per
Name:				Date of l	Request:
Address:					
Phone:			Ema	il:	
Information	Needed: F	or each record, descri	he tyne, date, subie	ect, title, etc. Please be v	ery specific
		,	•••	,	• •
VOLID DEOLIES	TWILL BE I	PDOCESSED IN COM	IDI IANCE WITH	THE PUBLIC RECOR	DS ACT
California Governm he request, in whole he determination an agency or his or her	ent Code Section e or in part, seeks d the reasons the designee to the	n 6253 c. Each agency, up s copies of disclosable pub prefore. In unusual circum	on request for a copy blic records in the possesstances*, the time limi st setting forth the reas	of records shall, within 10 dession of the agency and sha t prescribed in this section mons for the extension and the	ays from receipt of the request, determine whether ll promptly notify the person making the request of the extended by written notice by the head of the needate on which a determination is expected to be
If you need further a City Clerk	ssistance please	call the City Clerk's Office	e at 790-8880 ext. 109		
	. —			. – — – – — – – — – – —	
 Clerk will route t 	o Lead Departmen	t Public Records Request Forn t for respond. Ed response form to City Clerk	·		
_		tration City Clerk	Finance Time Spent:		Public Works Planning
CC: City			eads		ncil
Charge(s) (if any):	(include postage	e charge)		
Correspondence:					

^{*&}quot;Unusual Circumstances" means, but only to the extent reasonably necessary to the proper processing of the particular request: 1) The need to search for and collect the requested records from field facilities or other establishments that are separate from the office processing the request. 2) The need to search for, collect, and appropriately examine a voluminous amount of separate and distinct records which are demanded in a single request. 3) The need for consultation, which shall be conducted with all practicable speed, with another agency having substantial interest in the determination of the request or among two or more components of the agency having substantial subject matter interest therein.

Penado, Natalie

To: tmoreno@lcf.ca.gov
Subject: Public Records Request

Attachments: La Canada Flintridge Request_610.pdf

Hello,

This firm is performing a Phase I Environmental Site Assessment for the property with the following address:

610 W Foothill Blvd., La Canada Flintridge, CA 91011; APN: 5814-028-009

We are requesting any information from your department pertaining to:

- building permit records including demolitions, construction, tenant improvements, major sewer installations/removals, and certificates of occupancy on the property
- industrial wastewater discharge, clarifiers, storm water, or industrial waste water, including permits to operate and notices of violation on the property

Please feel free to contact Susana Corletto with any questions or concerns at 310-854-6300 or Susana.Corletto@efiglobal.com

Thank you,

Natalie Penado | Environmental Specialist, Phase I Department EFI Global, Inc.
Los Angeles, CA
DIRECT 310.854.6300 | FAX 310.854.0199
CELL 310.343.8696 | EMAIL Natalie.Penado@efiglobal.com
CSLB License #: 885902
www.efiglobal.com | Caring counts®





Survey Questionnaire - Please Return to Fax Number Below

	GENERAL						
. Sul	bject Property Address 600 Foothill Blvd, La	Cañada Flintridge, CA					
. Na	Name of business(es) occupying the subject property						
F	irst Church of Christ, Scientist, La 0	Cañada Flintridge					
. Per	Person completing this questionnaire:						
	Graham Bothwell	6216-222-7798					
Na		Telephone Number					
Pr	roperty Development Cmtee	20 Aug 2019					
Tit	le	Date					
M	lember of the owning entity	32 years					
Rel	lationship to Property	How Long?					
D DI	DADEDTY DESCRIPTION	Purchase □ Sale □ Refinance □					
	ROPERTY DESCRIPTION	Purchase Sale Refinance					
	nd						
Laı	nd What is the approximate square footage of the land? Were there any buildings or other improvements on t	the property prior to the existing improvement Yes \(\Boxed{1}\) No \(\Disp\) DK \(\Disp\)					
. Lai	nd What is the approximate square footage of the land?	the property prior to the existing improvement Yes \(\Boxed{1}\) No \(\Disp\) DK \(\Disp\)					
. La	nd What is the approximate square footage of the land? Were there any buildings or other improvements on t	the property prior to the existing improvement Yes \(\Boxed{1}\) No \(\Disp\) DK \(\Disp\)					
. Lan	What is the approximate square footage of the land? Were there any buildings or other improvements on to the land of the land of the land? If yes, what were the buildings used for? Believed Is or has there been a well on the subject property?	55617 the property prior to the existing improvement Yes □ No □ DK ☑ d to be vacant land					
. La A. B.	What is the approximate square footage of the land? Were there any buildings or other improvements on to the land of the land of the land? If yes, what were the buildings used for? Believed Is or has there been a well on the subject property?	the property prior to the existing improvement Yes No DK d to be vacant land Yes No DK Intrigation, Monitoring, Dry Well					
A.B.	What is the approximate square footage of the land? Were there any buildings or other improvements on to the subject property? If yes, what were the buildings used for? Believed Is or has there been a well on the subject property? If yes, what type of well is it?:	the property prior to the existing improvement Yes No DK d to be vacant land Yes No DK Irrigation, Monitoring, Dry Well perty? Yes No DK piect property?					
. Laп А. В. С.	What is the approximate square footage of the land? Were there any buildings or other improvements on to the square for? Believed Is or has there been a well on the subject property? If yes, what type of well is it?: Drinking Water, Is or has there been a septic system on the subject property.	the property prior to the existing improvement Yes No DK 2 d to be vacant land Yes No DK The property prior to the existing improvement Yes No DK 2 DE D					
. Laп А. В. С.	What is the approximate square footage of the land? Were there any buildings or other improvements on to the subject property? If yes, what were the buildings used for? Believed Is or has there been a well on the subject property? If yes, what type of well is it?: Drinking Water, Is or has there been a septic system on the subject property. Has fill of unknown origin been imported onto the subject.	the property prior to the existing improvement Yes No DK Z do to be vacant land Yes No DK D The property prior to the existing improvement Yes No DK Z The property Period No DK D The property Period No DK D					

	A.	A. What is the approximate square footage of the onsite structure? 10282							
	B.	What year was the onsit	e structu	re built? 1949 an	d 1958				
	C.	Is there a heating system	at the s	ite?	Ŋ	es □ N	оп Г	OK 🛮	
		If yes, what is it fueled b	y?: □ N	Natural Gas, 🏻 🗖	Fuel Oil, 🛮 Electrici	ty, 🛮 Sol	ar		
	D.	Is there a boiler at the si	te?		7	es □ N	o 🛮 I	ок 🛮	
		If yes, what is it fueled b	y?: •N	Natural Gas, 🏻 🗈	Fuel Oil, □ Electric	city, 🛮 So	olar		
	E.	Do you have copies of the building specific			struction, site, and If so, please prov				and
C.		STORAGE TANKS							
1.		nere any registered or unre eground Storage Tanks (".						UST") (No Ø	
2.		a have any knowledge of l vere removed or abandone		ASTs that once	existed on the Subj			whethe	
D.		HAZARDOUS MAT	ERIALS	S					
1.	Are an	y regulated hazardous ma	terials, c	hemicals, or was	te stored/used on-s				
	If "yes	" please provide a copy of	f the che	mical inventory.		Ye	es 🛘	No 🛮	DK 🛮
2.		best of your knowledge, over taken place on the Sub			perations take place	e on the S	ubject	Propert	y or
	Dry Cl	eaning:	Yes □	No 🛮	Battery Storage/S	ales:	,	Yes □	No 🛮
	Paint S	Storage/Sales:	Yes □	No ☑	Petroleum Storag	e/Sales:	,	Yes □	No 🛮
	Landfi	ll/Dumping:	Yes □	No 🛮	Junkyard:		•	Yes □	No 🛮
	Photo	or X-Ray Finishing:	Yes □	No ☑	Electric Equip Ma	anufacturi	ng:	Yes □	No 🛮
	Solven	at Storage or Sales:	Yes □	No ☑	Chemical Manufa	cture/Sale	es:	Yes □	No 🛮
	Autom	obile Storage or Repair:	Yes □	No ☑	Agriculture:		,	Yes □	No 🛮
	Metals	Machining:	Yes 🗆	No 🛮	Metals Heat Treat	ting:	•	Yes □	No 🛮
		ther commercial or industr	-	ess which may ha		e of chem	icals: Y	∕es □	No 🛮

Page 2 of 3

E.	REGULATORY ACTION				
1.	Has the subject property ever been subject to any environmental en federal, or state entities?	forcement action	n by the l Yes □	_	
2.	Do you have any knowledge of pending or proposed environmental neighboring properties?	l actions against	the subjection Yes		
3.	Have there been any formal or informal citizen or tenant complaints in connection with the Subject Property?	s regarding envi	ronmenta Yes □	al or hea No Ø	
4.	Are you aware of any releases of hazardous materials on the Subject	et Property?	Yes 🛘	No 🛮	DK 🛮
F.	ADDITIONAL INFORMATION				
1.	Do you have knowledge of any previous environmental reports con Phase II ESA, Site Characterization, Removal or Remediation, Go Asbestos Survey or Removal, or other relevant material? Yes No If yes, please provide a copy.				
2.	Do you have a recent Title Report for the subject property? Yes ☑ No □ If yes, please provide a copy.				
3.	Can you provide the contact information of the former owner/occup If yes, please provide contact information below.	pant of the prope	erty?	Yes 🛘	No 🛮
	Name	Te	elephone	Numbe	er
	Business Name	Relatio	nship to	Property	 y

			: A(
	•		
			•
·			
•			



USER QUESTIONNAIRE

As part of the All Appropriate Inquiry (AAI) standard for conducting Phase I Environmental Site Assessments set by the Environmental Protection Agency (EPA), the following questions are to be asked of the prospective purchaser.

Please return to fax number below or e-mail to your project manager. Please also provide a **Title Report**, **previous** environmental reports including Phase I and Phase II, Site Characterization, Removal or Remediation, Geotechnical Reports, Lead Based Paint or Asbestos Survey or Removal, or other relevant material, as available.

A	. GENERAL
1.	Subject Property Address 600 Foothill Blud Lalanada Flintridge, (A 91011
2.	Person completing this questionnaire:
	Name Buyer Buyer
	Relationship to Property Date
3.	What is your intended use of the property? No Change Residential Development Commercial/Industrial Development
4.	What is the purpose of ordering a Phase I ESA? Purchase Refinance Other (please specify)
В	. AAI STANDARD QUESTIONS
1.	Are you aware of any environmental liens or activity and use limitations (AULs), such as engineering controls, land use
	restrictions or institutional controls that are in place at the property and/or have filed or recorded against the property
	under federal, tribal, state or local law? Yes 🛘 No I If Yes, Please Explain
2.	Do you have any specialized knowledge or experience that is material to recognized environmental conditions
	in connection with the property? Yes 🛘 No 🕻 If Yes, Please Explain
3.	Are you aware of any commonly known or reasonably ascertainable information within the local community
	about the property that is material to recognized environmental conditions in connection with the property?
	Yes No le If Yes, Please Explain
4.	Is the purchase price of the property comparable to the fair market value of the property? Yes No IN N/A II
	If the purchase price is significantly lower than the fair market value, the user must identify the alternate reason for
	the low purchase price if the lower purchase price is not related to the property being affected by hazardous
	substances or petroleum products.
	5261 West Imperial Highway, Los Angeles, California 90045

Toll Free: 888-705-6300 Phone: 310-854-6300 Fax: 310-854-0199 Web: https://www.efiglobal.com/our-services/environmental/



Susana Corletto | Project Manager

5261 West Imperial Highway, Los Angeles, CA, 90045

310-854-6300 ext. 236 susana.corletto@efiglobal.com

Professional Summary:

Ms. Corletto has been working professionally in the environmental industry since March 2017 as an Assistant Manager overseeing the Exide Project. Her initial responsibilities with Exide involved doing quality assurance and quality control (QA/QC) of field data and laboratory results as well as report and figures preparation. Today, Ms. Corletto continues to oversee the Exide Project in addition to working as a Project Manager in the Phase I Environmental Site Assessment (ESA) department.

Ms. Corletto has managed to perform both roles successfully and has taken on more responsibilities with the Exide Project. She is currently coordinates with the Department of Toxic Substances Control (DTSC) for scheduling and new assignment purposes. She manages all aspects of project creation as well as team members in the office and in the field. Ms. Corletto also acts as a lab liaison and is in charge of providing the lab with soil samples and reviewing lab reports for any potential errors. She continues to prepare reports to be submitted to the DTSC.

Ms. Corletto began working with the Phase I ESA department in August 2017 as an Environmental Specialist. Her duties involved setting up projects for Project Managers, conducting file reviews and site inspections, and performing historical research and regulatory database reviews for multi-family residential and commercial sites. In October 2018, Ms. Corletto was promoted to the Project Manager position as her expertise in environmental issues have allowed her to assess more complex sites including various industrial sites, waste transfer facilities, former landfills, and active and former gasoline station facilities. Ms. Corletto has prepared over 120 Phase I ESAs to date.

Licenses and Certifications:

OSHA 40-Hour Hazardous Waste Operations Certified, Safety Unlimited Inc, CA, #1709061209065

Project Experience:

EFI Global and Department of Toxic Substances Control (DTSC), Los Angeles, CA Soil Testing and Cleanup

The California DTSC has initiated a large-scale clean-up effort to address the lead contamination caused by the Exide battery recycling facility in Vernon, California. The Exide plant is accused of releasing over seven million pounds of lead into the atmosphere over 30 years. EFI Global was contracted by the DTSC to sample soil and paint at residential properties for evidence of lead contamination. Since mid-2016, EFI Global has sampled over 2,660 properties in various neighborhoods surrounding the Exide plant. Ms. Corletto has been an Assistant Manager overseeing this project since March 2017 through the present. She currently oversees all office work for this project.

©2018 EFI Global, Inc.



Affordable Housing Projects, Throughout California

Ms. Corletto conducted all research, investigation, interviews, agency communications, and final reports for dozens of affordable housing projects throughout California. Various government agencies including the Regional Water Quality Control Board (RWQCB) and DTSC were contacted regarding information pertaining to site history. Historical research including review of city directories and aerials photographs was conducted to identify any potential operations of concern at the sites.

Gas Station Projects, Throughout California

Ms. Corletto conducted all research, investigation, interviews, agency communications, and final reports for several former and existing gasoline service station properties throughout the state of California for lenders and private entities. Special challenges involved with specific projects included obtaining and reviewing tank fitness testing reports to comply with lender requirements and reviewing technical documents relating to prior underground storage tank removals, environmental sampling, remediation, and closure proceedings. The RWQCB, DTSC, and local certified unified program agencies (CUPA) were contacted for documentation pertaining to the gasoline station operations.

Release Case (LUST/SLIC) Projects, Throughout California

Ms. Corletto conducted all research, investigation, interviews, agency communications, and final reports for several properties with unauthorized releases throughout the state of California for lenders and private entities. Special challenges involved with these projects include determining the source and responsible party of the contamination. Sampling results need to be reviewed to determine whether contamination exists below an acceptable threshold limit. The RWQCB, DTSC, and local certified unified program agencies (CUPA) are contacted for monitoring and inspection reports, as well as copies of any former assessments conducted on the properties.

Education:

Bachelors of Science, Environmental Studies, University of California, Santa Barbara, Santa Barbara, CA 2016

©2018 EFI Global, Inc.



Christopher Rude | Senior Project Manager

5261 West Imperial Highway, Los Angeles, California

310-854-6300

Christopher.rude@efiglobal.com

Professional Summary:

Mr. Christopher Rude is an Environmental Professional with approximately twenty-seven years of experience in hazardous materials, lab packing of hazardous wastes, Phase I Environmental Site Assessments, and Phase II Environmental Site Assessments throughout the country. Mr. Rude has worked directly with clients and regulatory agencies' to determine and assess environmental impacts, develop plans by which mitigate such conditions, and carry out the planned approach for closure. Mr. Rude's experience includes all aspects of environmental projects including Phase I Environmental Site Assessments, soil, soil vapor and groundwater sampling - Phase II Subsurface Site Assessments, site characterization, removal of Underground Storage Tanks (USTs) and multi-stage clarifiers, and remedial cleanups of properties impacted by arsenic, organochlorine pesticides, chlorinated solvents, and fuel hydrocarbons. Mr. Rude has successfully obtained closure for numerous Brownfield sites on behalf of clients from DTSC, Los Angeles Regional Water Quality Control Board, Los Angeles County, Los Angeles City, and Ventura County Environmental Health. Mr. Rude has conducted numerous soot sampling assessments for insurance companies associated with the wildfires in Southern California.

- Environmental Consulting
- Environmental Compliance
- Management of all stages of environmental projects including Phase I/II environmental site assessments

Licenses and Certifications:

OSHA 40-Hour Hazardous Waste Operations Certified
OSHA 8-Hour Hazardous Waste Operations and Emergency Response Certified –
Supervisor Refresher Training, CA, #150110572348
Asbestos Building Inspector (AHERA), California ABIR0607180007N15492
Asbestos Contractor/Supervisor (AHERA), California ASR0608180009N15494
Lead Sampling Technician (California Department of Public Health)
Environmental Professional, per the CFR Title 40, Chapter I, Subchapter J, Part 312, Subpart C, Section 312.21

Project Experience:

Current responsibilities as Senior Project Manager include the preparation of Phase I and Phase II Environmental Site Assessments within Los Angeles, Ventura, Santa Barbara, San Luis Obispo, Tulare, Kern, Fresno, and Kings Counties. Additional responsibilities include managing, mentoring and training Project Managers in all aspects of Phase I Environmental Site Assessments, marketing, and client relations, business development and project management.

Sunflower Valley Farms LLC, Multiple Locations in Kings and Kerns Counties, CA Phase I Environmental Site Assessment

Senior Project Manager of a Phase I Environmental Site Assessment for a 12,685 acre ranch developed with agricultural land, 120 active or abandoned oil wells, active oil sumps, hazardous materials, pesticide storage areas, and aboveground storage tanks. Phase II recommendations were made for active oil wells and oil sumps.

©2018 EFI Global, Inc.



Primestor Development, Inc. Phase I Environmental Site Assessment

Served as the Senior Project Manager of a Phase I ESA and Asbestos/Lead Based Paint Survey of a 31-acre retail-commercial mall developed with twelve retail structures and medical clinic totaling approximately 383,000 square feet. The retail mall had undergone numerous subsurface assessments and remedial cleanup associated with a Leaking Underground Storage Tank (LUST) and Spills, Leaks, Investigations, and Cleanups (SLIC) cases associated with a former gasoline service station and former dry cleaning facilities. Case closure was issued by the overseeing regulatory agency for the LUST case. Review of available documentation indicated that the SLIC case was to be issued case closure for soil and groundwater.

LS Realty Group, Los Angeles, CA Phase I / II Environmental Site Assessment

Served as the Senior Project Manager of a Phase I Environmental Site Assessment report which was completed concurrently with a Phase II Environmental Site Assessment. The site was assessed due to the former underground storage tanks and long-term auto repair use of the property by multiple tenants. Results of the soil and soil vapor sampling assessment indicated that the former/current uses did not represent an unacceptable risk to human health for commercial use.

Has performed and provided project management on numerous Phase II Subsurface Site Assessments on properties impacted by chlorinated solvents, fuel hydrocarbons, agricultural pesticides, and heavy metals. Assessment activities also included oversight of geophysical surveys, sampling of soil, soil vapor, and groundwater using Geoprobe, hollow stem augers, and/or dual percussion air rotary rigs. Assessments also included monitoring for vapor intrusion and fixed gases. Conducted and prepared quarterly groundwater monitoring reports.

Professional Experience:

EFI Global Inc., Los Angeles, CA, Senior Project Manager, 2012 - Present California Environmental, Agoura Hills, CA, Environmental Scientist, 1997 – 2012 MSE Environmental, Camarillo, CA, Environmental Specialist, 1992 – 1996

Specialized Education:

Assessment of LNAPL Volume, Mobility, and Recoverability for Recovery Systems; Design and Risk-Based Corrective Action National Groundwater Association, Houston Texas – November 2007

Seminar on National Pollutant Discharge Elimination Systems (NPDES) Law Offices of Burke Williams & Sorensen LLP Riverside, California – 2004

Education:

Bachelors of Art, Environmental Studies and Planning, Sonoma State University, Rohnert Park, California, 1992

© 2018 EFI Global, Inc.