



# PHASE I ENVIRONMENTAL SITE ASSESSMENT REPORT

# **Rider North Assemblage**

Southwest Corner of East Rider Street & Wilson Avenue Perris, California 92571

Report Date: August 25, 2020 Partner Project No. 20-289852.1



Prepared for:

# **Core5 Industrial Partners**

300 Spectrum Center Drive, Suite 880 Irvine, California 92618



August 25, 2020

Mr. Jon Kelly Core5 Industrial Partners 300 Spectrum Center Drive, Suite 880 Irvine, California 92618

Subject: Phase I Environmental Site Assessment

Rider North Assemblage

Southwest Corner of East Rider Street & Wilson Avenue

Perris, California 92571

Partner Project No. 20-289852.1

Dear Mr. Kelly:

Partner Engineering and Science, Inc. (Partner) is pleased to provide the results of the *Phase I Environmental Site Assessment* (Phase I ESA) report of the abovementioned address (the "subject property"). This assessment was performed in conformance with the scope and limitations as detailed in the ASTM Practice E1527-13 Standard Practice for Environmental Site Assessments: Phase I Environmental Site Assessment Process.

This assessment included a site reconnaissance as well as research and interviews with representatives of the public, property ownership, site manager, and regulatory agencies. An assessment was made, conclusions stated, and recommendations outlined.

We appreciate the opportunity to provide environmental services to you. If you have any questions concerning this report, or if we can assist you in any other matter, please contact me at (818) 337-1203.

Sincerely,

Misty Ponce Principal

# **EXECUTIVE SUMMARY**

Partner Engineering and Science, Inc. (Partner) has performed a Phase I Environmental Site Assessment (ESA) in accordance with the scope of work and limitations of ASTM Standard Practice E1527-13, the Environmental Protection Agency Standards and Practices for All Appropriate Inquiries (AAI) (40 CFR Part 312) and set forth by Core5 Industrial Partners for the property located at the southwest corner (SWC) of East Rider Street and Wilson Avenue in Perris, Riverside County, California (the "subject property"). The Phase I Environmental Site Assessment is designed to provide Core5 Industrial Partners with an assessment concerning environmental conditions (limited to those issues identified in the report) as they exist at the subject property.

# **Property Description**

The subject property is located at the southwest intersection of East Rider Street and Wilson Avenue within a mixed commercial/residential area of Riverside County. Please refer to the table below for further description of the subject property:

Subject Property Data

Address(es): SWC East Rider Street and Wilson Avenue, Perris, California 92571

**Additional Address(es):** 3080, 3130 and 3140 Wilson Avenue

**Historical Address(es):**None Identified

Property Use: Vacant and Residential: current zoning is PVCC SP (Perris Valley

Commerce Center Specific Plan) for future commercial and

industrial land use

Land Acreage (Ac):  $11.71 \pm Ac$ 

Number of Buildings: Three modular homes with auxiliary storage sheds and chicken

coops

Number of Floors: One

Gross Building Area (SF):

Not determined

Not determined

**Date of Construction:** 1987/2002 (3080 Wilson); 1985 (3130 Wilson); 1981 (3140 Wilson)

**Assessor's Parcel Numbers** 300-210-029; 300-210-011; 300-210-012; 300-210-013

(APNs):

**Type of Construction:** Raised Brick Foundation/Wood-Framed

**Current Tenants:** Residential and vacant land **Site Assessment Performed By:** Margaret Thomas of Partner

**Site Assessment Conducted On:** August 19, 2020

The subject property includes four adjacent parcels of land, one of which is vacant with no address, and remaining three are each developed with a standard size modular home with surrounding patio slabs. Onsite operations include residential uses and truck parking at 3140 Wilson Avenue. In addition to the current structures, the subject property is also improved with auxiliary storage sheds, chicken coops, a small open-sided animal pen, and garden areas. Driveways and parking areas are primarily unpaved and covered with gravel. The properties were converted from septic tank to municipal sewer system circa 1986.



According to available historical sources, the subject property was formerly undeveloped as early as 1901; developed with agricultural land between 1938 and circa 1981; and developed with the current structures between 1981 and 2001. Tenants on the subject property have included various residential occupants, since 1981 when the first modular home was installed, until present.

The immediately surrounding properties consist of agricultural land to the north across East Rider Street; Planet Buds cannabis store to the south; an electricity substation and a commercial business to the east across Wilson Avenue; and residences and a commercial business to the west.

According to information obtained from the California State Water Resource Control Board online database, GeoTracker, for a nearby property (Case Number T0606592251 – National RV at 3411 Perris Boulevard) and topographic map interpretation, groundwater in the vicinity of the subject property is present at a depth greater than 65 feet below ground surface (bgs) and is inferred to flow toward the south/southeast.

# **Findings**

A recognized environmental condition (REC) refers to the presence or likely presence of any hazardous substances or petroleum products in, on, or at a property: due to release to the environment; under conditions indicative of a release to the environment; or under conditions that pose a material threat of a future release to the environment. The following was identified during the course of this assessment:

• Partner did not identify recognized environmental conditions during the course of this assessment.

A controlled recognized environmental condition (CREC) refers to a REC resulting from a past release of hazardous substances or petroleum products that has been addressed to the satisfaction of the applicable regulatory authority, with hazardous substances or petroleum products allowed to remain in place subject to the implementation of required controls. The following was identified during the course of this assessment:

 Partner did not identify controlled recognized environmental conditions during the course of this assessment.

A historical recognized environmental condition (HREC) refers to a past release of any hazardous substances or petroleum products that has occurred in connection with the property and has been addressed to the satisfaction of the applicable regulatory authority or meeting unrestricted use criteria established by a regulatory authority, without subjecting the property to any required controls. The following was identified during the course of this assessment:

• Partner did not identify historical recognized environmental conditions during the course of this assessment.

An *environmental issue* refers to environmental concerns identified by Partner, which do not qualify as RECs; however, warrant further discussion. The following was identified during the course of this assessment:



- The subject property parcel was historically used for agricultural purposes. There is a potential that agricultural related chemicals such as pesticides, herbicides, and fertilizers, may have been used and stored onsite. The subject property is either paved over or covered by building structures that minimize direct contact to any potential remaining concentrations in the soil. Additionally, during previous site development activities, near surface soils (where residual agricultural chemical concentrations would have most likely been present, if at all) were likely mixed with fill material or disturbed during grading. Also, it is common that engineered fill material is placed over underlying soils as part of the development activities. These additional variables serve to further reduce the potential for exposure to residual agricultural chemicals (if any). Based on these reasons, Partner concludes that the possible former use of agricultural chemicals is not expected to represent a significant environmental concern at this time.
- A records review of City of Perris Building Department documentation revealed that subject property parcel APN 300-210-013 (3080 Wilson Avenue) was cited for violations, including the discovery of a methamphetamine lab in an on-site mobile home in 1999. It is unknown how long this activity was conducted on the subject property. The process of this type of drug production has the potential for chemicals such as corrosive liquids, heavy metals, solvents, and other harmful materials to be used and/or disposed. The records show, however, that the subject property's original mobile home structures were permitted to be demolished thereafter (in 2001), and prior to installation of the now existing mobile home in 2001/2002, with no noted violations since 1999. Based on these reasons, Partner concludes that the possible former use of chemicals associated with drug-related production is not expected to represent a significant environmental concern.
- Due to the age of the subject property buildings, there is a potential that asbestos-containing materials (ACMs) are present. Readily visible suspect ACMs and painted surfaces were observed in good condition on exterior portions of the modular homes. Should these materials be replaced, the identified suspect ACMs would need to be sampled to confirm the presence or absence of asbestos prior to any renovation or demolition activities to prevent potential exposure to workers and/or building occupants.

# **Conclusions, Opinions and Recommendations**

Partner has performed a Phase I Environmental Site Assessment in conformance with the scope and limitations of ASTM Practice E1527-13 of SWC East Rider Street and Wilson Avenue in Perris, Riverside County, California (the "subject property"). Any exceptions to, or deletions from, this practice are described in Section 1.5 of this report.

This assessment has revealed no evidence of recognized environmental conditions in connection with the subject property. Based on the conclusions of this assessment, Partner recommends no further investigation of the subject property at this time.



# **TABLE OF CONTENTS**

1.0	INTRODUCTION	1
1.1	Purpose	1
1.2	Scope of Work	
1.3	Limitations	2
1.4	User Reliance	3
1.5	Limiting Conditions	3
2.0	SITE DESCRIPTION	5
2.1	Site Location and Legal Description	5
2.2	Current Property Use	5
2.3	Current Use of Adjacent Properties	5
2.4	Physical Setting Sources	5
2.	.4.1 Topography	5
2.	.4.2 Hydrology	6
2.	.4.3 Geology/Soils	6
2.	.4.4 Flood Zone Information	7
3.0	HISTORICAL INFORMATION	8
3.1	Aerial Photograph Review	8
3.2	Fire Insurance Maps	10
3.3	City Directories	10
3.4	Historical Topographic Maps	11
4.0	REGULATORY RECORDS REVIEW	13
4.1	Regulatory Agencies	13
4.	.1.1 State Department	13
	.1.2 Regional Water Quality Agency	13
	.1.3 Health Department	
	.1.4 Fire Department	
	.1.5 Air Pollution Control Agency	
	.1.6 Building Department	
	.1.7 Planning Department	
	.1.8 Oil & Gas Exploration	
	.1.9 Assessor's Office	
4.2	Mapped Database Records Search	
	.2.1 Regulatory Database Summary	
	.2.2 Subject Property Listings	
	.2.3 Adjacent Property Listings	
	.2.4 Sites of Concern Listings	
4.	.2.5 Orphan Listings	
5.0	USER PROVIDED INFORMATION AND INTERVIEWS	19
5.1	Interviews	
	.1.1 Interview with Owner	
	.1.2 Interview with Report User	
5	13 Interview with Key Site Manager	20



5.	1.4	Interviews with Past Owners, Operators and Occupants	20
5.	1.5	Interview with Others	20
5.2	Use	r Provided Information	20
5.7	2.1	Title Records, Environmental Liens, and AULs	20
5.7	2.2	Specialized Knowledge	20
5.7	2.3	Actual Knowledge of the User	21
5.7	2.4	Valuation Reduction for Environmental Issues	21
5.7	2.5	Commonly Known or Reasonably Ascertainable Information	21
5.7	2.6	Previous Reports and Other Provided Documentation	21
6.0	SITE	RECONNAISSANCE	22
6.1	Ger	neral Site Characteristics	22
6.2	Pot	ential Environmental Hazards	23
6.3	Nor	n-ASTM Services	24
6.3	3.1	Asbestos-Containing Materials (ACMs)	24
6.3	3.2	Lead-Based Paint (LBP)	25
6.3	3.3	Radon	25
6.3	3.4	Lead in Drinking Water	26
6.3	3.5	Mold	26
6.4	Adj	acent Property Reconnaissance	27
7.0	FIND	INGS AND CONCLUSIONS	28
8.0	SIGN	ATURES OF ENVIRONMENTAL PROFESSIONALS	30
9 N	REFE	RENCES	21

# **Figures**

Figure 1 Site Location Map

Figure 2 Site Plan

Figure 3 Topographic Map

# **Appendices**

**Appendix A** Site Photographs

**Appendix B** Historical/Regulatory Documentation

**Appendix C** Regulatory Database Report

**Appendix D** Qualifications



# 1.0 INTRODUCTION

Partner Engineering and Science, Inc. (Partner) has performed a Phase I Environmental Site Assessment (ESA) in conformance with the scope and limitations of ASTM Standard Practice E1527-13 and the Environmental Protection Agency Standards and Practices for All Appropriate Inquiries (AAI) (40 CFR Part 312) for the property located at SWC East Rider Street and Wilson Avenue in Perris, Riverside County, California (the "subject property"). Any exceptions to, or deletions from, this scope of work are described in the report.

# 1.1 Purpose

The purpose of this ESA is to identify existing or potential Recognized Environmental Conditions (as defined by ASTM Standard E1527-13) affecting the subject property that: 1) constitute or result in a material violation or a potential material violation of any applicable environmental law; 2) impose any material constraints on the operation of the subject property or require a material change in the use thereof; 3) require clean-up, remedial action or other response with respect to Hazardous Substances or Petroleum Products on or affecting the subject property under any applicable environmental law; 4) may affect the value of the subject property; and 5) may require specific actions to be performed with regard to such conditions and circumstances. The information contained in the ESA Report will be used by Client to: 1) evaluate its legal and financial liabilities for transactions related to foreclosure, purchase, sale, loan origination, loan workout or seller financing; 2) evaluate the subject property's overall development potential, the associated market value and the impact of applicable laws that restrict financial and other types of assistance for the future development of the subject property; and/or 3) determine whether specific actions are required to be performed prior to the foreclosure, purchase, sale, loan origination, loan workout or seller financing of the subject property.

This ESA was performed to permit the *User* to satisfy one of the requirements to qualify for the innocent landowner, contiguous property owner, or bona fide prospective purchaser limitations on scope of Comprehensive Environmental Response, Compensation and Liability Act (CERCLA) (42 U.S.C. §9601) liability (hereinafter, the "landowner liability protections," or "LLPs"). ASTM Standard E1527-13 constitutes "all appropriate inquiry into the previous ownership and uses of the property consistent with good commercial or customary practice" as defined at 42 U.S.C. §9601(35)(B).

# 1.2 Scope of Work

The scope of work for this ESA is in accordance with the requirements of ASTM Standard E1527-13. This assessment included: 1) a property and adjacent site reconnaissance; 2) interviews with key personnel; 3) a review of historical sources; 4) a review of regulatory agency records; and 5) a review of a regulatory database report provided by a third-party vendor. Partner contacted local agencies, such as environmental health departments, fire departments and building departments in order to determine any current and/or former hazardous substances usage, storage, and/or releases of hazardous substances on the subject property. Additionally, Partner researched information on the presence of activity and use limitations (AULs) at these agencies. As defined by ASTM E1527-13, AULs are the legal or physical restrictions or limitations on the use of, or access to, a site or facility: 1) to reduce or eliminate potential



exposure to hazardous substances or petroleum products in the soil or groundwater on the subject property; or 2) to prevent activities that could interfere with the effectiveness of a response action, in order to ensure maintenance of a condition of no significant risk to public health or the environment. These legal or physical restrictions, which may include institutional and/or engineering controls (IC/ECs), are intended to prevent adverse impacts to individuals or populations that may be exposed to hazardous substances and petroleum products in the soil or groundwater on the property.

If requested by Client, this report may also include the identification, discussion of, and/or limited sampling of asbestos-containing materials (ACMs), lead-based paint (LBP), mold, and/or radon.

### 1.3 Limitations

Partner warrants that the findings and conclusions contained herein were accomplished in accordance with the methodologies set forth in the Scope of Work. These methodologies are described as representing good commercial and customary practice for conducting an ESA of a property for the purpose of identifying recognized environmental conditions. There is a possibility that even with the proper application of these methodologies there may exist on the subject property conditions that could not be identified within the scope of the assessment or which were not reasonably identifiable from the available information. Partner believes that the information obtained from the record review and the interviews concerning the subject property is reliable. However, Partner cannot and does not warrant or guarantee that the information provided by these other sources is accurate or complete. The conclusions and findings set forth in this report are strictly limited in time and scope to the date of the evaluations. The conclusions presented in the report are based solely on the services described therein, and not on scientific tasks or procedures beyond the scope of agreed-upon services or the time and budgeting restraints imposed by the Client. No other warranties are implied or expressed.

Some of the information provided in this report is based upon personal interviews, and research of available documents, records, and maps held by the appropriate government and private agencies. This report is subject to the limitations of historical documentation, availability, and accuracy of pertinent records, and the personal recollections of those persons contacted.

This practice does not address requirements of any state or local laws or of any federal laws other than the all appropriate inquiry provisions of the LLPs. Further, this report does not intend to address all of the safety concerns, if any, associated with the subject property.

Environmental concerns, which are beyond the scope of a Phase I ESA as defined by ASTM include the following: ACMs, LBP, radon, and lead in drinking water. These issues may affect environmental risk at the subject property and may warrant discussion and/or assessment; however, are considered non-scope issues. If specifically requested by the Client, these non-scope issues are discussed in Section 6.3.



# 1.4 User Reliance

Core5 Industrial Partners engaged Partner to perform this assessment in accordance with an agreement governing the nature, scope, and purpose of the work as well as other matters critical to the engagement. All reports, both verbal and written, are for the sole use and benefit of Core5 Industrial Partners. Either verbally or in writing, third parties may come into possession of this report or all or part of the information generated as a result of this work. In the absence of a written agreement with Partner granting such rights, no third parties shall have rights of recourse or recovery whatsoever under any course of action against Partner, its officers, employees, vendors, successors or assigns. Any such unauthorized user shall be responsible to protect, indemnify and hold Partner, Client and their respective officers, employees, vendors, successors and assigns harmless from any and all claims, damages, losses, liabilities, expenses (including reasonable attorneys' fees) and costs attributable to such Use. Unauthorized use of this report shall constitute acceptance of and commitment to these responsibilities, which shall be irrevocable and shall apply regardless of the cause of action or legal theory pled or asserted. Additional legal penalties may apply.

This report has been completed under specific Terms and Conditions relating to scope, relying parties, limitations of liability, indemnification, dispute resolution, and other factors relevant to any reliance on this report.

# 1.5 Limiting Conditions

The findings and conclusions contain all of the limitations inherent in these methodologies that are referred to in ASTM E1527-13.

Specific limitations and exceptions to this ESA are more specifically set forth below:

- Interviews with past owners, operators and occupants were not reasonably ascertainable and thus constitute a data gap. Based on information obtained from other historical sources (as discussed in Section 3.0), this data gap is not expected to alter the findings of this assessment.
- Partner requested information relative to deed restrictions and environmental liens, a title search, and completion of the AAI User Questionnaire from the Report User. This information was not provided at the time of the assessment.
- Partner submitted a Freedom of Information Act (FOIA) request to County of Riverside Department of Environmental Health (DEH) for information pertaining to hazardous substances, underground storage tanks, releases, inspection records, etc. for the subject property. As of the date of this report, this agency has not completed Partner's public records request. In addition, the vacant parcel (APN 300-210-029) is not able to be researched by this agency, as a street address is required. Based on information obtained from other historical sources, this limitation is not expected to alter the overall findings of this assessment.



 Partner did not enter the private modular homes for observation as they were occupied by tenants or unoccupied and locked. In addition, Partner did not enter the property at 3080 Wilson Avenue due to a language barrier where the tenant would not unlock the gate for access; however, visual observations were conducted from adjacent areas. Based on the size and nature of use of the unobserved areas (residential), this limited method of survey is not expected to alter the overall findings of this assessment.

Due to time constraints associated with this report, the Client has requested the report despite the above-listed limitations.



# 2.0 SITE DESCRIPTION

# 2.1 Site Location and Legal Description

The subject property is located at the southwest corner of East Rider Street and Wilson Avenue in Perris, California. According to the Riverside County Assessor there are four parcels that make up the subject property with APNs 300-210-029, 300-210-011, 300-210-012, and 300-210-013. The legal descriptions for each parcel can be found in Appendix B of this report.

Please refer to Figure 1: Site Location Map, Figure 2: Site Plan, Figure 3: Topographic Map, and Appendix A: Site Photographs for the location and site characteristics of the subject property.

# 2.2 Current Property Use

The subject property includes four adjacent parcels of land, one of which is vacant with no assigned address, and the remaining three are each developed with a standard size modular home with surrounding patio slabs. Onsite operations include residential uses and truck parking at 3140 Wilson Avenue. In addition to the current structures, the subject property is also improved with auxiliary storage sheds, chicken coops, a small open-sided animal pen, and garden areas. Driveways and parking areas are primarily unpaved and covered with gravel. The properties were converted from septic tank to municipal sewer system circa 1986.

According to City of Perris Zoning Map all of the subject property is zoned as part of Perris City limits and Perris Commerce Center Specific Plan (PVCC SP) area.

The subject property was not identified in the regulatory database report of Section 4.2.

# 2.3 Current Use of Adjacent Properties

The subject property is located within a mixed commercial/residential area of Riverside County. During the vicinity reconnaissance, Partner observed the following land use on properties in the immediate vicinity of the subject property:

# Immediately Surrounding Properties

North: East Rider Street beyond which is vacant land (700-800 block of East Rider Street)

**South:** Planet Buds cannabis store (3060 Wilson Avenue)

East: Wilson Avenue beyond which is Southern California Edison Bunker Station (3100 block of

Wilson Avenue); and commercial farm business to the southeast (3175 Wilson Avenue)

West: Residential (475 East Rider Street and 3085 Redlands Avenue) and commercial plastering

business (3125 Redlands Avenue)

No adjacent properties were identified in the regulatory database report of Section 4.2.

# 2.4 Physical Setting Sources

# 2.4.1 Topography

The United States Geological Survey (USGS) *Perris, California* Quadrangle 7.5-minute series topographic map was reviewed for this ESA. According to the contour lines on the topographic map, the subject property is located at approximately 1,441 feet above mean sea level (MSL). The contour lines in the area



of the subject property indicate the area is sloping very gently toward the east-southeast. The subject property is depicted on the 2012 map with no buildings, only roadways, contours and water features.

A copy of the most recent topographic map is included as Figure 3 of this report.

# 2.4.2 Hydrology

According to information obtained from the California State Water Resource Control Board online database, GeoTracker, for a nearby property (Case Number T0606592251 – National RV at 3411 Perris Boulevard) and topographic map interpretation, groundwater in the vicinity of the subject property is present at a depth greater than 65 feet bgs and is inferred to flow toward the south/southeast.

According to available information, a public water system operated by the Eastern Municipal Water District (EMWD) serves the subject property vicinity. EMWD's potable (drinking) water is supplied by imported water from The Metropolitan Water District of Southern California through its Colorado River Aqueduct and its connections to the State Water Project and from local groundwater wells. The majority of the groundwater produced by EMWD comes from its wells in the Hemet and San Jacinto area. EMWD also has wells in the Moreno Valley, Perris Valley, and Murrieta areas.

The locations of the public water wells were not readily available in the records available for Partner's review. During the site visit, Partner did not find evidence of public drinking water wells at the subject property or on adjacent properties. In addition, no irrigation wells or private drinking water wells were observed at the subject property, although historical topographic maps depict an irrigation well on the adjacent property to the north. Therefore, it can be concluded that groundwater beneath the subject property is not used for domestic purposes.

No settling ponds, lagoons, surface impoundments, wetlands or natural catch basins were observed on the subject property during this assessment. The nearest surface water is the Perris Valley Storm Drain located approximately 800 to 1,000 feet to the east.

# 2.4.3 Geology/Soils

The subject property is centrally located within the Perris structural block between the Elsinore and San Jacinto fault zones in the northern part of the Peninsular Ranges Geomorphic Province. Steep, elongated valleys that trend west to northwest characterize the Peninsular Ranges. The northwest-trending topography is controlled by the Elsinore fault zone, which extends from the San Gabriel River Valley southeasterly to the United States/Mexico border. The Santa Ana Mountains lie along the western side of the Elsinore fault zone, while the Perris Block is located along the eastern side of the fault zone. Pre-Cretaceous, metasedimentary, and meta-volcanic rocks along with Cretaceous plutonic rocks of the Southern California Batholith underlie the mountainous regions of the Peninsular Ranges. Tertiary and Quaternary rocks within this area are generally comprised of non-marine sediments consisting of sandstone, mudstones, conglomerates, and occasional volcanic units.

Based on information obtained from the USDA Natural Resources Conservation Service Web Soil Survey online database, the subject property is mapped as Domino silt loam (Du) and Domino silt loam, saline-alkali (Dv). These soil types are found on alluvial fans with the parent material derived from granite. In a



typical profile for both Du and Dv soil types, silt loam, cemented, and loam, sandy loam are encountered from depths of 0 to 63 inches bgs.

# 2.4.4 Flood Zone Information

Partner performed a review of the Flood Insurance Rate Map, published by the Federal Emergency Management Agency. According to Community Panel Number 06065C1430H, dated August 18, 2014, the subject property appears to be located in shaded Zone X, an area between the limits of the base flood and the 0.2-percent-annual-chance (or 500-year) of flood.

A copy of the reviewed flood map is included in Appendix B of this report.



# 3.0 HISTORICAL INFORMATION

Partner obtained historical use information about the subject property from a variety of sources. A chronological listing of the historical data found is summarized in the table below:

Historical Use	Information	
Period/Date	Source	Description/Use
1901-1938	Aerial Photographs, Topographic Maps	Vacant Land
1938-1981	Aerial Photographs, Topographic Maps	Agricultural Land Use
1981-Present	Aerial Photographs, Building Records, City	Residential
	Directories, Interviews, Onsite Observations,	

Tenants on the subject property have included various residential occupants since 1981 when the first modular home was installed, until present. Prior to 1981 the subject property appeared to be agricultural land. No significant environmental concerns were identified in association with the current or former use of the subject property.

# 3.1 Aerial Photograph Review

Partner obtained available aerial photographs of the subject property and surrounding area from Environmental Data Resources (EDR) on August 14, 2020. The following was observed on the subject property and adjacent properties during the aerial photograph review:

Date: 1938,	1949 Scale: 1"=500'
Subject Property	Appears to be developed as agricultural land with a dry surface impoundment in the northwest corner
North:	Appears to be developed as agricultural land across East Rider Street
South:	Appears to be developed as agricultural land
East:	Appears to be developed as agricultural land across the precursor to Wilson Avenue
West:	Appears to be developed as agricultural land

Date: 1953, 19	961, 1967, 1974	Scale:	1"=500'
Subject Property:	No significant changes visible with the exception that the	surface imp	ooundment no
	longer appears to be present		
North:	No significant changes visible		
South:	No significant changes visible		
East:	No significant changes visible		

No significant changes visible



West:

Date: 1978 Scale: 1"=500'

Subject Property:No significant changes visibleNorth:No significant changes visibleSouth:No significant changes visible

**East:** No significant changes visible with the exception that there appears to be stacked

hay across from the northeast corner of the subject property

West: Appears to be developed with the currently existing property located to the

northwest (475 East Rider Street) including what appears to be a residence and

three additional smaller structures that may be sheds or garages

Date: 1985 Scale: 1"=500'

**Subject Property:** The central portion of the property (3130 and 3140 Wilson Avenue) appears developed

with the existing residential structures with the areas to the north and south remaining

vacant and possibly agricultural land

**North:** No significant changes visible

**South:** Appears to be developed with the existing residential structure (3060 Wilson

Avenue)

**East:** No significant changes visible across Wilson Avenue

West: Appears to be developed with currently existing properties beyond which is

Redlands Avenue (475 East Rider Street, 3125 Redlands Avenue, and 3085 Redlands

Avenue)

Date: 1989 Scale: 1"=500'

**Subject Property:** Appears developed with all existing residential structures including the one located to

the south (3080 Wilson Avenue), the northern area remains vacant and may be

agricultural land

North: No significant changes visible
South: No significant changes visible
East: No significant changes visible
West: No significant changes visible

Date: 1997 Scale: 1"=500'

Subject Property: No significant changesNorth: No significant changes visibleSouth: No significant changes visible

East: Appears developed with existing substation across Wilson Avenue

**West:** No significant changes visible

Date: 2006 Scale: 1"=500'

**Subject Property:** No significant changes visible North: No significant changes visible No significant changes visible

**East:** No significant changes visible with the exception that it appears that the currently

existing commercial structure has been developed

**West:** No significant changes visible



Date: 2009, 2012, 2016 Scale: 1"=500'

Subject Property: No significant changes visible with the exception that there appears to be many

vehicles parked on the southernmost property including what appears to be semi-

trucks in 2009, but they do not appear present in 2012 or 2016

North: No significant changes visible
South: No significant changes visible
East: No significant changes visible
West: No significant changes visible

Copies of reviewed aerial photographs are included in Appendix B of this report.

# 3.2 Fire Insurance Maps

Partner reviewed the information provided in Sanborn Fire insurance maps from EDR on August 14, 2020 which showed that Sanborn map coverage was not available for the subject property.

A copy of Sanborn Maps "No Coverage" certification is included in Appendix B of this report.

# 3.3 City Directories

Partner reviewed historical city directories obtained from EDR on August 19, 2020 for past names and businesses that were listed for the subject property and adjacent properties. The findings are presented in the following table:

# City Directory Search for SWC East Rider Street and Wilson Avenue (Subject Property)

Year(s)	Occupant Listed
1985	XXXX (3140 Wilson Avenue)
1992	Jesus Escobedo (3130 Wilson Avenue)
1995	F. Carrillo (3080 Wilson Avenue), Jesus Escobedo (3130 Wilson Avenue)
2000	Tony Hughes (3080 Wilson Avenue), Rafael Daniel (3130 Wilson Avenue)
2005	Lalos Home Repair, Maria Vaquero (3080 Wilson Avenue), Occupant Unknown (3130 Wilson
	Avenue), Leopoldo Calderon (3140 Wilson Avenue)
2010	Maria Vaquero (3080 Wilson Avenue), Occupant Unknown (3130 Wilson Avenue), Gloria
	Calderon (3140 Wilson Avenue), Highgrade Land LLC (3175 Wilson Avenue)
2014	Adriana Parra (3080 Wilson Avenue), Occupant Unknown (3140 Wilson Avenue), Highgrade
	Land LLC (3175 Wilson Avenue)
2017	Victor Daniel (3130 Wilson Avenue), Jose Escobedo (3140 Wilson Avenue)
* VVVV_ ^	phone number is present but is not registered to a tenant or is disconnected

<sup>\*</sup> XXXX= A phone number is present but is not registered to a tenant or is disconnected.

According to the city directory review, the subject property has been occupied by residents, some of whom may have operated home businesses. As indicated in reviewed aerial photographs, prior to 1985, the subject property was occupied by agricultural land.

# City Directory Search for Adjacent Properties

Year(s)	Occupant Listed
1992	J Yarger Wshr Dryer (475 East Rider Street), Maria D Solis (3085 Redlands Avenue)
1995	Jim Yarger Washer Dryer Repair (475 East Rider Street), Occupant Unknown (3085 Redlands
	Avenue), Daniel F Vasquez (3060 Wilson Avenue)
2000	Occupant Unknown (3085 Redlands Avenue), Charles B Stauffer (3060 Wilson Avenue)



# City Directory Search for Adjacent Properties Year(s) Occupant Listed Ramon C Reyes (475 East Rider Street), Maria D Solis (3085 Redlands Avenue), Occupant Unknown (3060 Wilson Avenue) Ramon M Reyes (475 East Rider Street), Fidel A Rivera (3085 Redlands Avenue), Jaime Aquino (3060 Wilson Avenue) Ramon C Reyes (475 East Rider Street), Maria D Solis (3085 Redlands Avenue), Family L Plastering (3125 Redlands Avenue), Juan Gaeta (3060 Wilson Avenue) Ramon L Reyes (475 East Rider Street), Maria D Solis (3085 Redlands Avenue), Family L Plastering (3125 Redlands Avenue), Maria Gaepa (3060 Wilson Avenue)

According to the city directory review, the adjacent properties have been occupied by residents, some of whom may have operated home businesses. As indicated in reviewed aerial photographs, some of the adjacent properties were occupied by agricultural land.

Copies of reviewed city directories are included in Appendix B of this report.

# 3.4 Historical Topographic Maps

Partner reviewed historical topographic maps obtained from EDR on August 14, 2020. The following was observed on the subject property and adjacent properties during the topographic map review:

Date: 1901	
Subject Property:	Depicted as undeveloped, not indicated whether it is agricultural land
North:	Depicted as undeveloped, not indicated whether it is agricultural land
South:	Depicted as undeveloped, not indicated whether it is agricultural land
East:	Depicted as undeveloped, not indicated whether it is agricultural land
West:	Depicted as undeveloped, not indicated whether it is agricultural land

### Date: 1942, 1943

Subject Property: Depicted as developed with a surface impoundment water feature (small reservoir) in

the northwest corner

**North:** Depicted as developed with an unnamed north-south road across East Rider Street

**South:** No significant changes depicted

**East:** Depicted as undeveloped across Wilson Avenue

**West:** Depicted as undeveloped beyond which is Redlands Avenue

Date: 1953, 1967, 1973

**Subject Property:** No significant changes depicted with the exception that the surface impoundment is

no longer present

**North:** No significant changes depicted with the exception that the north-south road is no

longer present

**South:** No significant changes depicted

**East:** No significant changes depicted with the exception that Wilson Avenue is no longer

depicted

West: No significant changes depicted



# Date: 1979, 2012

Subject Property:No significant changes depictedNorth:No significant changes depictedSouth:No significant changes depicted

**East:** No significant changes depicted with the exception that Wilson Avenue is depicted

West: No significant changes depicted

Copies of reviewed topographic maps are included in Appendix B of this report.



# 4.0 REGULATORY RECORDS REVIEW

# 4.1 Regulatory Agencies

# 4.1.1 State Department

**Regulatory Agency Data** 

Name of Agency: California Environmental Protection Agency (Cal EPA) California

Department of Toxic Substances Control (DTSC)

**Point of Contact:** http://www.envirostor.dtsc.ca.gov/public/

http://hwts.dtsc.ca.gov/report\_search.cfm?id=5

https://siteportal.calepa.ca.gov

**Agency Phone Number:** (800) 728-6942 **Date of Contact:** August 2020

**Method of Communication:** Online

**Summary of Communication:** No files are listed with the subject property on EnviroStor, no waste

was manifested under the Hazardous Water Tracking System (HWTS)

and no profile was present on the CalEPA Site Portal website

Copies of pertinent documents are included in Appendix B of this report.

# 4.1.2 Regional Water Quality Agency

**Regulatory Agency Data** 

Name of Agency: Regional Water Quality Control Board (RWQCB) via GeoTracker

**Point of Contact:** http://geotracker.waterboards.ca.gov/default.asp

Agency Phone Number: (916) 341-5791

Date of Contact: August 2020

Method of Communication: Online

**Summary of Communication:** GeoTracker is the State Water Boards' data management system for

sites that impact, or have the potential to impact, water quality in California, with emphasis on groundwater. GeoTracker contains records for sites that require cleanup, such as Leaking Underground Storage Tank (LUST) Sites, Department of Defense Sites, and Cleanup Program Sites. GeoTracker also contains records for various unregulated projects as well as permitted facilities including: Irrigated Lands, Oil and Gas production, operating Permitted USTs, and Land Disposal Sites. GeoTracker portals retrieve records and view integrated data sets from multiple State Water Board programs and other agencies. No information was identified for the subject

property on the GeoTracker database..

Copies of pertinent documents are included in Appendix B of this report.



# 4.1.3 Health Department

**Regulatory Agency Data** 

Name of Agency: Riverside County Department of Environmental Health (RCDEH)

**Point of Contact:** Records Coordinator

**Agency Address:** 4065 County Circle Drive, Room 104, Riverside, California

**Agency Phone Number:** (951) 358-5055 **Date of Contact:** August 14, 2020

**Method of Communication:** Email

**Summary of Communication:** As of the date of this report, Partner has not received a response

from the RCDEH for inclusion in this report.

# 4.1.4 Fire Department

# **Regulatory Agency Data**

Name of Agency: Riverside County Fire Department (RCFD)

**Point of Contact:** Records & Investigations Office

**Agency Address:** 210 W. San Jacinto Avenue, Perris, California

**Agency Phone Number:** (951) 943-4970 **Date of Contact:** August 18, 2020

**Method of Communication:** Email

Summary of Communication: According to RCFD's August 18, 2020 response to Partner's record

request, the RCFD maintains emergency response records and code violation information for buildings only and does not have records/files regarding hazardous materials, dumping activities, or other environmentally related information. This agency requires a

specific date or street address to conduct a search,

Copies of pertinent documents are included in Appendix B of this report.

# 4.1.5 Air Pollution Control Agency

# **Regulatory Agency Data**

Name of Agency: South Coast Air Quality Management District (AQMD)

Point of Contact: http://www3.agmd.gov/webappl/fim/prog/search.aspx

**Agency Phone Number:** (909) 396-2000 **Date of Contact:** August 2020

**Method of Communication:** Online Facility Information Detail (FINDS) database

**Summary of Communication:** No active or inactive permits were identified for the subject property.

# 4.1.6 Building Department

# **Regulatory Agency Data**

Name of Agency: City of Perris Building Department

**Point of Contact:** Building Records Request: cityclerk@cityofperris.org

**Agency Phone Number:** (951) 943-5003 **Date of Contact:** August 20, 2020

**Method of Communication:** Email

Summary of Communication: Records were available for review, as further discussed in the



# **Regulatory Agency Data**

following tables.

# Building Records Reviewed for 3080 Wilson Avenue (Subject Property)

Year(s)	Owner/Applicant	Description
1986/1987	Francisco Carrillo	Mobile Home Installation Permit
1999	Klaus Kupgisch (tenant)	Notice of Violation for trash and debris
1999	David Bybee (owner)	Code Violations, trash, debris, weeds, vehicles, unsafe living conditions of 2 mobile homes
1999	David Bybee (owner)	City inspection reveals tenants operating a meth lab
1999	David Bybee (owner)	City issues evacuation notice and requests discontinuing electrical service
2001	Roto Rooter	Confirmation that site is on city sewer
2001/2002	Maria Vaquero (owner)	Mobile Home (2) Demolition Permit
2001/2002	Maria Vaquero (owner)	Mobile Home Installation Permit
2002	Fabio Lopez (owner)	Patio Installation Permit

# **Building Records Reviewed for 3130 Wilson Avenue (Subject Property)**

Year(s)	Owner/Applicant	Description
1985	Jesus Escobedo	Mobile Home Installation Permit
1986	Jesus Escobedo	Wood Patio Covers Installation Permit

# **Building Records Reviewed for 3140 Wilson Avenue (Subject Property)**

Year(s)	Owner/Applicant	Description
1980/1981	Santiago Torres	Mobile Home Installation Permit
1986	Federico Escobedo	Convert from Septic to City Sewer Permit
1986	Federico Escobedo	Wood Patio Covers Installation Permit

Copies of pertinent documents are included in Appendix B of this report.

# 4.1.7 Planning Department

Regulatory Agency Data
------------------------

Name of Agency: Riverside County Planning Department

Point of Contact: https://planning.rctlma.org/Zoning-Information/Whats-My-Zoning

Agency Phone Number: (951) 955-3200

Date of Contact: August 2020

Method of Communication: Online

Summary of Communication: According to records reviewed, the subject properties with APNs

300-210-011, 300-210-012, and 300-210-013 are zoned as residential use zoned commercial by Riverside County. The subject property with APN 300-210-029 is zoned as a homesite of between 1 and 4.9-acres by Riverside County. According to City of Perris Zoning Map all of the subject property is zoned as part of Perris City limits and Perris Commerce Center Specific Plan (PVCC SP) area.



Copies of pertinent documents are included in Appendix B of this report.

# 4.1.8 Oil & Gas Exploration

# **Regulatory Agency Data**

Name of Agency: California Division of Oil, Gas and Geothermal Resources (CalGem)

**Point of Contact:** http://maps.conservation.ca.gov/doms/doms-app.html **Agency Address:** 801 K Street, MS 24-01, Sacramento, California 95814

Agency Phone Number: (916) 322-1080

Date of Contact: August 2020

Method of Communication: Online

**Summary of Communication:** According to CalGem, no oil or gas wells are located on or adjacent

to the subject property. .

# 4.1.9 Assessor's Office

# **Regulatory Agency Data**

Name of Agency: Riverside County Assessor (RCA)

**Point of Contact:** https://ca-riverside-acr.publicaccessnow.com/ **Agency Address:** 4080 Lemon Street, Riverside, CA 92501

**Agency Phone Number:** (951) 955-9553 **Date of Contact:** August 14, 2020

Method of Communication: Online

**Summary of Communication:** According to records reviewed, the subject property is identified by

Assessor Parcel Numbers (APNs) 300-210-029, 300-210-011, 300-210-012, and 300-210-013. Buildings that occupy three of the four parcels are modular homes. Installation information is found in the building records in Section 4.1.6. The total of the four parcels is an

approximately 11.71-acre lot.

Copies of pertinent documents are included in Appendix B of this report.

# 4.2 Mapped Database Records Search

Information from standard federal, state, county, and city environmental record sources was provided by Environmental Data Resources, Inc. (EDR). Data from governmental agency lists are updated and integrated into one database, which is updated as these data are released. The information contained in this report was compiled from publicly available sources and the locations of the sites are plotted utilizing a geographic information system, which geocodes the site addresses. The accuracy of the geocoded locations is approximately +/-300 feet.

Using the ASTM definition of migration, Partner considers the migration of hazardous substances or petroleum products in any form onto the subject property during the evaluation of each site listed on the radius report, which includes solid, liquid, and vapor.



# 4.2.1 Regulatory Database Summary

Radius Report Data				
Database	Search Radius (mile)	Subject Property	Adjacent Properties	Sites of Concern
Federal NPL or Delisted NPL Site	1.00	N	N	Ν
Federal CERCLIS Site	0.50	Ν	Ν	N
Federal CERCLIS-NFRAP Site	0.50	Ν	Ν	N
Federal RCRA CORRACTS Facility	1.00	Ν	Ν	Ν
Federal RCRA TSDF Facility	0.50	Ν	Ν	N
Federal RCRA Generators Site (LQG, SQG, CESQG)	0.25	N	N	N
Federal IC/EC Registries	0.50	Ν	Ν	N
Federal ERNS Site	Subject	Ν	Ν	N
	Property			
State/Tribal Equivalent NPL	1.00	Ν	Ν	Ν
State/Tribal Equivalent CERCLIS	1.00	Ν	N	N
State/Tribal Landfill/Solid Waste Disposal Site	0.50	Ν	N	N
State/Tribal Leaking Storage Tank Site	0.50	Ν	Ν	Ν
State/Tribal Registered Storage Tank Sites (UST/AST)	0.25	N	N	N
State/Tribal Voluntary Cleanup Sites (VCP)	0.50	Ν	Ν	N
State/Tribal Spills	0.50	Ν	Ν	Ν
Federal Brownfield Sites	0.50	Ν	Ν	Ν
State Brownfield Sites	0.50	Ν	Ν	N
EDR MGP	Varies	Ν	Ν	N
EDR US Hist Auto Station	Varies	Ν	Ν	Ν
EDR US Hist Cleaners	Varies	Ν	N	N

# 4.2.2 Subject Property Listings

The subject property is not identified in the regulatory database report.

# 4.2.3 Adjacent Property Listings

Although adjacent properties are not identified in the regulatory database report, the adjacent property to the east identified as SCE Bunker Station was listed as a California Environmental Reporting System (CERS) site while conducting regulatory research of the area surrounding the subject property. The site is listed for chemical storage of sulfur hexafluoride, petroleum distillates (hydrotreated light naphthenic), and lead acid batteries. It appears that this site is regularly inspected and no violations have been noted, with the latest inspection in 2018. Based on the regulatory oversight and compliance, this listing is not expected to represent a significant environmental concern and it is unlikely that a regulatory file review for this site would alter the findings of this assessment.

Based on the findings, vapor migration is not expected to represent a significant environmental concern at this time.



# 4.2.4 Sites of Concern Listings

No sites of concern are identified in the regulatory database report.

# 4.2.5 Orphan Listings

No orphan listings of concern are identified in the regulatory database report.

A copy of the regulatory database report is included in Appendix C of this report.



# 5.0 USER PROVIDED INFORMATION AND INTERVIEWS

In order to qualify for one of the *Landowner Liability Protections (LLPs)* offered by the Small Business Liability Relief and Brownfields Revitalization Act of 2001 (the *Brownfields Amendments*), the *User* must conduct the following inquiries required by 40 CFR 312.25, 312.28, 312.29, 312.30, and 312.31. The *User* should provide the following information to the *environmental professional*. Failure to provide this information could result in a determination that *all appropriate inquiries* is not complete. The *User* is asked to provide information or knowledge of the following:

- Review Title and Judicial Records for Environmental Liens and AULs
- Specialized Knowledge or Experience of the User
- Actual Knowledge of the User
- Reason for Significantly Lower Purchase Price
- Commonly Known or *Reasonably Ascertainable* information
- Degree of Obviousness
- Reason for Preparation of this Phase I ESA

Fulfillment of these user responsibilities is key to qualification for the identified defenses to CERCLA liability. Partner requested our Client to provide information to satisfy User Responsibilities as identified in Section 6 of the ASTM guidance.

Pursuant to ASTM E1527-13, Partner requested the following site information from Core5 Industrial Partners (User of this report).

User Responsibilities				
Item	Provided By User	Not Provided By User	Discussed Below	Does Not Apply
AAI User Questionnaire		X	X	
Title Records, Environmental Liens, and AULs		X	X	
Specialized Knowledge	X		X	
Actual Knowledge	X		X	
Valuation Reduction for Environmental Issues	X		X	
Identification of Key Site Manager	Section 5.1.3		X	
Reason for Performing Phase I ESA	Section 1.1		X	
Prior Environmental Reports		X	X	
Other		X	X	



# 5.1 Interviews

# 5.1.1 Interview with Owner

The owners of the subject property were not available to be interviewed at the time of the assessment. The lack of this information is not considered to represent a significant data gap, as information regarding past and present uses was obtained from other sources.

# 5.1.2 Interview with Report User

Please refer to Section 5.2 below for information requested from the Report User. The information requested was not received prior to the issuance of this report. Because the Report User (Client) is a lender, it is understood that the Report User would not have knowledge of the property that would significantly impact our ability to satisfy the objectives of this assessment. The lack of this information is not considered to represent a significant data gap.

# 5.1.3 Interview with Key Site Manager

The tenant at 3130 Wilson Avenue was interviewed during Partner's site reconnaissance, who has been a tenant for three years and who also provided information on the adjacent parcel at 3140 Wilson Avenue. The tenant operates Danny Party Rentals from the property at 3130 Wilson Avenue where tables, chairs, tents and other items are stored. The tenant stated that there are no USTs, ASTs, clarifiers, oil/water separators, groundwater monitoring wells, drinking water wells, septic tanks, or hazardous substance use/storage/generation on the subject property to the best of his knowledge.

Also, the tenant indicated that the modular home at 3140 Wilson Avenue is only sometimes occupied and that the property is used for parking only.

# 5.1.4 Interviews with Past Owners, Operators and Occupants

Interviews with past owners, operators and occupants were not conducted since information regarding the potential for contamination at the subject property was obtained from other sources.

### 5.1.5 Interview with Others

As the subject property is not an abandoned property as defined in ASTM 1527-13, interview with others were not performed.

# 5.2 User Provided Information

# 5.2.1 Title Records, Environmental Liens, and AULs

Partner was not provided with title records or environmental lien and AUL information for review as part of this assessment.

# 5.2.2 Specialized Knowledge

The User did not have specialized knowledge of environmental conditions associated with the subject property at the time of the assessment.



# 5.2.3 Actual Knowledge of the User

The User was not aware of environmental liens and/or AULs encumbering the subject property or in connection with the subject property at the time of the assessment.

# 5.2.4 Valuation Reduction for Environmental Issues

The User was not aware of any reductions in property value due to environmental issues.

# 5.2.5 Commonly Known or Reasonably Ascertainable Information

The User did not provide information that is commonly known or *reasonably ascertainable* within the local community about the subject property at the time of the assessment.

# 5.2.6 Previous Reports and Other Provided Documentation

No previous reports or other pertinent documentation was provided to Partner for review during the course of this assessment.



# 6.0 SITE RECONNAISSANCE

The weather at the time of the site visit was sunny and clear. Refer to Section 1.5 for limitations encountered during the field reconnaissance and Sections 2.1 and 2.2 for subject property operations. The table below provides the site assessment details:

# Site Assessment Data

Site Assessment Performed By: Margaret Thomas
Site Assessment Conducted On: August 19, 2020

The table below provides the subject property personnel interviewed during the field reconnaissance:

# Site Visit Personnel for SWC East Rider Street and Wilson Avenue (Subject Property)

	•	· , , , , , , , , , , , , , , , , , , ,	<b></b>	
Name	Title/Role	<b>Contact Number</b>	Site Walk*	
			Yes/No	
Not Provided	Resident at 3130 Wilson Avenue	Not Provided	Yes	

<sup>\*</sup> Accompanied Partner during the field reconnaissance activities and provided information pertaining to the current operations and maintenance of the subject property

No potential environmental concerns were identified during the onsite reconnaissance.

# 6.1 General Site Characteristics

# 6.1.1 Solid Waste Disposal

Solid waste generated at the subject property includes typical private residential trash. The independent solid waste disposal contractor for the City of Perris is CR&R Waste Services. No evidence of illegal dumping of solid waste was observed during Partner's site reconnaissance.

# 6.1.2 Sewage Discharge and Disposal

Sanitary discharges on the subject property are directed into the municipal sanitary sewer system. The City of Perris services the subject property vicinity. No wastewater treatment facilities or septic systems were observed or reported at the subject property at this time. According to building records reviewed, the properties with modular homes formerly had septic tanks. During the site visit, three short white PVC pipes approximately 18 inches in height were observed at 3080 and 3130 Wilson Avenue that appeared to be associated with the sewer line, as upon removal of the cap, a sewer gas smell was detected (see Photo Log Photos #19 and #20). Based on the apparent use of the pipes, they are not expected to present a significant environmental concern.

# 6.1.3 Surface Water Drainage

Storm water is removed from the subject property primarily through percolation into the ground or via sheet flow action to downgradient areas. The parcels are largely unpaved and covered with gravel in driveways and parking areas. Storm drain inlets were not observed except for one at the very northeast corner of the subject property along East Rider Street. The subject property is connected to a municipal owned and maintained sewer system.



The subject property does not appear to be a designated wetland area, based on information obtained from the United States Fish & Wildlife Service, National Wetlands Inventory database; however, a comprehensive wetlands survey would be required in order to formally determine actual wetlands on the subject property. No surface impoundments, wetlands, natural catch basins, settling ponds, or lagoons are located on the subject property. No drywells were identified on the subject property.

# 6.1.4 Source of Heating and Cooling

Heating and cooling systems as well as domestic hot water equipment are fueled by electricity and/or natural gas provided by Southern California Edison (SCE) and Southern California Gas Company. The mechanical system is comprised of interior wall heaters and window-mounted air conditioning units. Hot water is provided by individual hot water heaters.

# 6.1.5 Wells and Cisterns

A plywood-covered, brick-lined, subsurface pit approximately 4'x4' in dimension was observed near the former garden area located near the southwestern corner of the property at 3130 Wilson Avenue. The current use for this feature is not discernible and appears to have dirt and debris in it to a depth of about 3 feet, as shown in Photo #22 in Appendix A. The top of the feature is flush with ground surface. This feature may be a former/abandoned cistern for use in water collection associated with the former garden area nearby. No staining was observed in the pit, and it did not appear to represent a significant environmental concern.

No aboveground evidence of wells, or other possible cisterns, was observed during the site reconnaissance.

# 6.1.6 Wastewater

Domestic wastewater generated at the subject property is disposed by means of the sanitary sewer system. No industrial process is currently performed at the subject property.

# 6.1.7 Septic Systems

No septic systems were observed or reported on the subject property at this time. However, it was reported that the property was formerly on septic systems. It appears that the septic tanks may have been abandoned in place by filling with sand or gravel.

# 6.1.8 Additional Site Observations

No additional general site characteristics were observed during the site reconnaissance.

### 6.2 Potential Environmental Hazards

# 6.2.1 Hazardous Substances and Petroleum Products Used or Stored at the Site

No hazardous substances or petroleum products were observed on the subject property during the site reconnaissance.



# 6.2.2 Aboveground & Underground Hazardous Substance or Petroleum Product Storage Tanks (ASTs/USTs)

No evidence of current or former ASTs or USTs was observed during the site reconnaissance.

### 6.2.3 Evidence of Releases

No spills, stains or other indications that a surficial release has occurred at the subject property were observed.

# 6.2.4 Polychlorinated Biphenyls (PCBs)

No potential PCB-containing equipment (electrical transformers, oil-filled switches, hoists, lifts, dock levelers, hydraulic elevators, etc.) was observed on the subject property during Partner's reconnaissance.

# 6.2.5 Strong, Pungent or Noxious Odors

No strong, pungent or noxious odors were evident during the site reconnaissance.

# 6.2.6 Pools of Liquid

No pools of liquid were observed on the subject property during the site reconnaissance.

# 6.2.7 Drains, Sumps and Clarifiers

No drains, sumps, or clarifiers were observed on the subject property during the site reconnaissance.

# 6.2.8 Pits, Ponds and Lagoons

No pits, ponds or lagoons were observed on the subject property.

# 6.2.9 Stressed Vegetation

No stressed vegetation was observed on the subject property.

# 6.2.10 Additional Potential Environmental Hazards

No additional environmental hazards, including landfill activities or radiological hazards, were observed.

# 6.3 Non-ASTM Services

# 6.3.1 Asbestos-Containing Materials (ACMs)

Asbestos is the name given to a number of naturally occurring, fibrous silicate minerals mined for their useful properties such as thermal insulation, chemical and thermal stability, and high tensile strength. The Occupational Safety and Health Administration (OSHA) regulation 29 CFR 1926.1101 requires certain construction materials to be presumed to contain asbestos, for purposes of this regulation. All thermal system insulation (TSI), surfacing material, and asphalt/vinyl flooring that are present in a building that has not been appropriately tested are "presumed asbestos-containing material" (PACM).

The subject property modular homes were built in the 1980s and 2001. The modular homes will require sampling for ACMs for proper disposal purposes at the time of redevelopment. A limited, visual evaluation of accessible areas for the presence of suspect ACMs at the subject property was conducted.



The objective of this visual survey was to note the presence and condition of suspect ACM observed or suspected to be present. Please refer to the table below for identified and/or suspected ACMs:

Suspect ACMs			
Suspect ACM	Location	Friable Yes/No	Physical Condition
Partition Wall Systems	Throughout Building Interior	No	Good
Flooring Materials	Throughout Building Interior	No	Good
Various Mastics	Throughout Building Interior	No	Good
Caulking	Throughout Building Interior	No	Good
Insulations Materials/Siding	Throughout Building Interior	No	Good
Roofing	Throughout Building Exterior	No	Good

The limited visual survey consisted of noting observable materials (materials which were readily accessible and visible during the course of the site reconnaissance) that are commonly known to potentially contain asbestos. This activity was not designed to discover all sources of suspect ACM, PACM, or asbestos at the site; or to comply with any regulations and/or laws relative to planned disturbance of building materials such as renovation or demolition, or any other regulatory purpose. Rather, it is intended to give the User an indication if significant (significant due to quantity, accessibility, or condition) potential sources of ACM or PACM are present at the subject property. Additional sampling, assessment, and evaluation will be warranted for any other use.

# 6.3.2 Lead-Based Paint (LBP)

Lead is a highly toxic metal that affects virtually every system of the body. LBP is defined as any paint, varnish, stain, or other applied coating that has 1 mg/cm $^2$  (or 5,000  $\mu$ g/g or 0.5% by weight) or more of lead. Congress passed the Residential Lead-Based Paint Hazard Reduction Act of 1992, also known as "Title X," to protect families from exposure to lead from paint, dust, and soil. Under Section 1017 of Title X, intact LBP on most walls and ceilings is not considered a "hazard," although the condition of the paint should be monitored and maintained to ensure that it does not become deteriorated. Further, Section 1018 of this law directed the Housing and Urban Development (HUD) and the US EPA to require the disclosure of known information on LBP and LBP hazards before the sale or lease of most housing built before 1978.

It is unlikely that LBP is present in buildings constructed after 1977. Therefore, due to the age of the subject property buildings, it is unlikely that LBP is present.

# 6.3.3 Radon

Radon is a colorless, odorless, naturally occurring, radioactive, inert, gaseous element formed by radioactive decay of radium (Ra) atoms. The US EPA has prepared a map to assist National, State, and local organizations to target their resources and to implement radon-resistant building codes. The map divides the country into three Radon Zones, according to the table below:

EPA Radon Zone	es		
<b>EPA Zones</b>	Average Predicted Radon Levels	Potential	
Zone 1	Exceed 4.0 pCi/L	Highest	



EPA Radon Zones				
<b>EPA Zones</b>	Average Predicted Radon Levels	Potential		
Zone 2	Between 2.0 and 4.0 pCi/L	Moderate		
Zone 3	Less than 2.0 pCi/L	Low		

It is important to note that the EPA has found homes with elevated levels of radon in all three zones, and the US EPA recommends site-specific testing in order to determine radon levels at a specific location. However, the map does give a valuable indication of the propensity of radon gas accumulation in structures.

Radon sampling was not conducted as part of this assessment. Review of the US EPA Map of Radon Zones places the subject property in Zone 2. Based upon the radon zone classification, radon is not considered to be a significant environmental concern.

# 6.3.4 Lead in Drinking Water

According to available information, a public water system operated by the Eastern Municipal Water District (EMWD) serves the subject property vicinity. EMWD potable (drinking) water is supplied by imported water from The Metropolitan Water District of Southern California through its Colorado River Aqueduct and its connections to the State Water Project and from local groundwater wells. The majority of the groundwater produced by EMWD comes from its wells in the Hemet and San Jacinto area. EMWD also has wells in the Moreno Valley, Perris Valley, and Murrieta areas. According to the Perris and the 2019 Annual Water Quality Report, water supplied to the subject property is in compliance with all State and Federal regulations pertaining to drinking water standards, including lead and copper. Water sampling was not conducted to verify water quality.

### 6.3.5 Mold

Molds are microscopic organisms found virtually everywhere, indoors and outdoors. Mold will grow and multiply under the right conditions, needing only sufficient moisture (e.g., in the form of very high humidity, condensation, or water from a leaking pipe, etc.) and organic material (e.g., ceiling tile, drywall, paper, or natural fiber carpet padding).

Partner observed accessible exterior areas of the subject property buildings for significant evidence of mold growth with the exceptions detailed in Section 1.5 of this report; however, this ESA should not be used as a mold survey or inspection. Additionally, this limited assessment was not designed to assess all areas of potential mold growth that may be affected by mold growth on the subject property. Rather, it is intended to give the client an indication as to whether or not conspicuous (based on observed areas) mold growth is present at the subject property. This evaluation did not include a review of pipe chases, mechanical systems, or areas behind enclosed walls and ceilings.

No obvious indications of water damage or mold growth were observed during Partner's visual assessment.



# 6.4 Adjacent Property Reconnaissance

The adjacent property reconnaissance consisted of observing the adjacent properties from the subject property premises. No items of environmental concern were identified on the adjacent properties during the site assessment, including hazardous substances, petroleum products, ASTs, USTs, evidence of releases, strong or noxious odors, pools of liquids, sumps or clarifiers, pits or lagoons, stressed vegetation, or any other potential environmental hazards.

# 6.4.1 PCBs

A SCE electrical substation known as Bunker Substation is present to the adjacent east of the subject property across Wilson Avenue. This substation is an electrical distribution facility and appears to contain several large generators. No staining or leakage was observed in the vicinity of the facility. This facility was constructed after 1989; therefore, the equipment is not expected to contain PCBs and is not expected to represent a significant environmental concern at this time.



# 7.0 FINDINGS AND CONCLUSIONS

# **Findings**

A *REC* refers to the presence or likely presence of any hazardous substances or petroleum products in, on, or at a property: due to release to the environment; under conditions indicative of a release to the environment; or under conditions that pose a material threat of a future release to the environment. The following was identified during the course of this assessment:

 Partner did not identify recognized environmental conditions during the course of this assessment.

A *CREC* refers to a REC resulting from a past release of hazardous substances or petroleum products that has been addressed to the satisfaction of the applicable regulatory authority, with hazardous substances or petroleum products allowed to remain in place subject to the implementation of required controls. The following was identified during the course of this assessment:

• Partner did not identify controlled recognized environmental conditions during the course of this assessment.

A HREC refers to a past release of any hazardous substances or petroleum products that has occurred in connection with the property and has been addressed to the satisfaction of the applicable regulatory authority or meeting unrestricted use criteria established by a regulatory authority, without subjecting the property to any required controls. The following was identified during the course of this assessment:

• Partner did not identify historical recognized environmental conditions during the course of this assessment.

An *environmental issue* refers to environmental concerns identified by Partner, which do not qualify as RECs; however, warrant further discussion. The following was identified during the course of this assessment:

- The subject property parcel was historically used for agricultural purposes. There is a potential that agricultural related chemicals such as pesticides, herbicides, and fertilizers, may have been used and stored onsite. The subject property is either paved over or covered by building structures that minimize direct contact to any potential remaining concentrations in the soil. Additionally, during previous site development activities, near surface soils (where residual agricultural chemical concentrations would have most likely been present, if at all) were likely mixed with fill material or disturbed during grading. Also, it is common that engineered fill material is placed over underlying soils as part of the development activities. These additional variables serve to further reduce the potential for exposure to residual agricultural chemicals (if any). Based on these reasons, Partner concludes that the possible former use of agricultural chemicals is not expected to represent a significant environmental concern at this time.
- A records review of City of Perris Building Department documentation revealed that subject property parcel APN 300-210-013 (3080 Wilson Avenue) was cited for violations, including the



discovery of a methamphetamine lab in an on-site mobile home in 1999. It is unknown how long this activity was conducted on the subject property. The process of this type of drug production has the potential for chemicals such as corrosive liquids, heavy metals, solvents, and other harmful materials to be used and/or disposed. The records show, however, that the subject property's original mobile home structures were permitted to be demolished thereafter (in 2001), and prior to installation of the now existing mobile home in 2001/2002, with no noted violations since 1999. Based on these reasons, Partner concludes that the possible former use of chemicals associated with drug-related production is not expected to represent a significant environmental concern.

 Due to the age of the subject property buildings, there is a potential that asbestos-containing materials (ACMs) are present. Readily visible suspect ACMs and painted surfaces were observed in good condition on exterior portions of the modular homes. Should these materials be replaced, the identified suspect ACMs would need to be sampled to confirm the presence or absence of asbestos prior to any renovation or demolition activities to prevent potential exposure to workers and/or building occupants.

# **Conclusions, Opinions and Recommendations**

Partner has performed a Phase I Environmental Site Assessment in conformance with the scope and limitations of ASTM Practice E1527-13 of SWC East Rider Street and Wilson Avenue in Perris, Riverside County, California (the "subject property"). Any exceptions to, or deletions from, this practice are described in Section 1.5 of this report.

This assessment has revealed no evidence of recognized environmental conditions in connection
with the subject property. Based on the conclusions of this assessment, Partner recommends no
further investigation of the subject property at this time.



### 8.0 SIGNATURES OF ENVIRONMENTAL PROFESSIONALS

Partner has performed a Phase I Environmental Site Assessment of the property located at SWC East Rider Street and Wilson Avenue in Perris, Riverside County, California in conformance with the scope and limitations of the protocol and the limitations stated earlier in this report. Exceptions to or deletions from this protocol are discussed earlier in this report.

By signing below, Partner declares that, to the best of our professional knowledge and belief, we meet the definition of *Environmental Professional* as defined in §312.10 of 40 CFR §312. Partner has the specific qualifications based on education, training, and experience to assess a *property* of the nature, history, and setting of the subject *property*. Partner has developed and performed the all appropriate inquiries in conformance with the standards and practices set forth in 40 CFR Part 312.

Prepared By:

**Margaret Thomas** 

Moman

**Environmental Professional** 

Reviewed By:

Misty Ponce Principal



### 9.0 REFERENCES

### **Reference Documents**

American Society for Testing and Materials, Standard Practice for Environmental Site Assessments: Phase I Environmental Site Assessment Process, ASTM Designation: E1527-13.

Environmental Data Resources (EDR), Radius Report, August 2020

Federal Emergency Management Agency, Federal Insurance Administration, National Flood Insurance Program, Flood Insurance Map, accessed via internet, August 2020

United States Department of Agriculture, Natural Resources Conservation Service, accessed via internet, August 2020

United States Department of Agriculture, Natural Resources Conservation Service, Web Soil Survey, accessed via the internet, August 2020

United States Environmental Protection Agency, EPA Map of Radon Zones (Document EPA-402-R-93-071), accessed via the internet, August 2020

United States Geological Survey, accessed via the Internet, August 2020

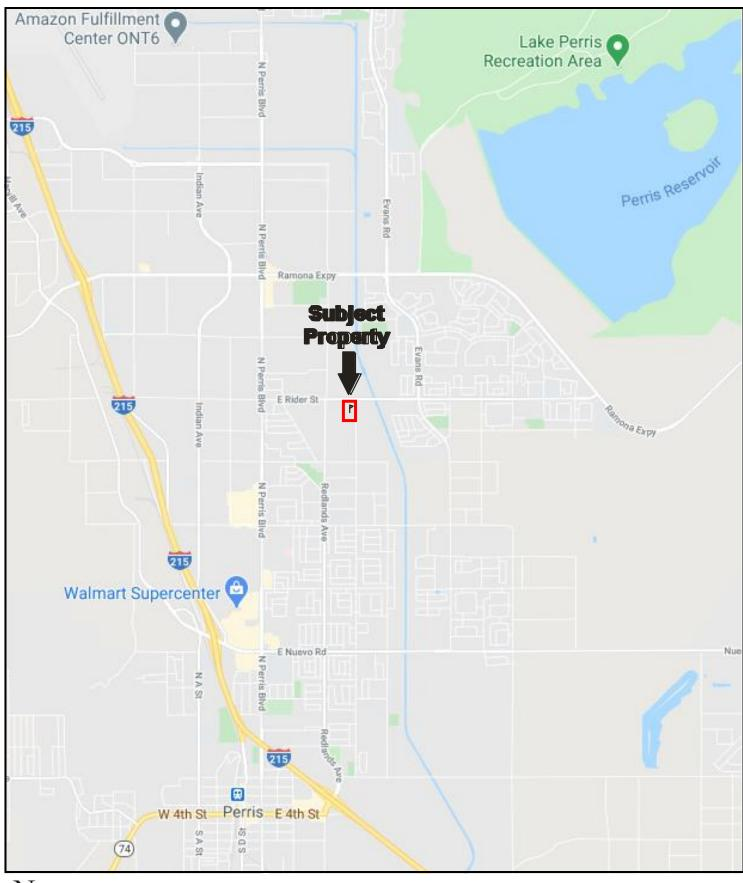
United States Geological Survey Topographic Map 1995, 7.5 minute series, accessed via internet, August 2020



## **FIGURES**

- 1 SITE LOCATION MAP
- 2 SITE PLAN
- 3 TOPOGRAPHIC MAP







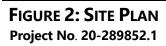
Drawing Not To Scale

KEY: Subject Property











N

USGS 7.5 Minute *Perris, California* Quadrangle Created: 2012

KEY: Subject Property





## **APPENDIX A: SITE PHOTOGRAPHS**





View of the front of the modular home at 3130
 Wilson looking southwest



3. View of 3130 Wilson looking west



5. View of items stored at 3130 Wilson looking north



2. View of the modular home at 3130 Wilson looking northwest



4. View of west side of 3130 Wilson looking north



6. View of window-mounted air conditioning unit at 3130 Wilson





7. View of modular home structure and raised foundation at 3130 Wilson



8. View of porch slab at 3130 Wilson looking west



9. View of yard area along west side of 3130 Wilson looking south



10. View of chicken coop at 3130 Wilson



11. View of former animal pens at 3130 Wilson looking north



12. View of same animal storage pens as Photo #11





13. View of fenced garden area at 3130 Wilson looking west



15. View of north side of modular home at 3130 Wilson looking south



17. View of storage shed at 3130 Wilson looking southwest



 View of loose sandy soil at 3130 Wilson inside fenced garden area



View of barbecue grill and empty tote at 3130
 Wilson on far west side of property looking west



18. View of contents of storage shed shown in Photo #17





19. View of PVC piping at 3130 Wilson



20. View of 3130 Wilson looking west



21. View of electric meter at 3130 Wilson



22. View of possible former cistern at 3130 Wilson near southwestern corner of property



23. View of 3130 Wilson looking west



24. View of mailbox along Wilson Avenue looking west





25. View of 3080 Wilson property looking southwest from Wilson Avenue



27. View of 3080 Wilson property looking southwest



29. View of modular home at 3080 Wilson looking south



26. View of 3080 Wilson property looking due west from Wilson Avenue



28. View of modular home at 3080 Wilson looking southwest



30. View of modular home at 3080 Wilson looking southwest





31. View of the west side of 3080 Wilson looking southeast



33. View of the modular home at 3140 Wilson looking southeast



35. View of foundation at 3140 Wilson



32. View of the west side of 3080 Wilson looking south along property line



34. View of the modular home at 3140 Wilson looking east



36. View of the front of the modular home at 3140 Wilson looking west





37. View of the south side of the modular home at 3140 Wilson looking west



38. View of yard area at 3140 Wilson looking southwest



39. View of concrete slab around modular home at 3140 Wilson looking north



40. View of storage shed at 3140 Wilson looking northwest



41. View of yard area at 3140 Wilson looking west



42. View of yard area at 3140 Wilson looking west





43. View of soil pile at 3140 Wilson looking northwest



44. View of yard area at 3140 Wilson looking west



45. View of parked vehicles at 3140 Wilson looking south



46. View of parked vehicles at 3140 Wilson looking south



47. View of parked trucks at 3140 Wilson looking west



48. View of parked vehicles at 3140 Wilson looking east





49. View of 3140 Wilson looking east across property



51. View of 3140 Wilson along Wilson Avenue looking south



53. View vacant land APN 300-210-029 looking north



50. View of typical ground cover at 3140 Wilson looking northeast



52. View of signage at vacant land APN 300-210-029 looking southwest



54. View of vacant land APN 300-210-029 looking northeast





55. View of vacant land APN 300-210-029 looking west



57. View of utility installations at vacant land APN 300-210-029 looking east along East Rider Street



59. View of storm drain inlet at vacant land APN 300-210-029 looking east along East Rider Street



56. View of vacant land APN 300-210-029 looking north along Wilson Avenue



58. View of utility installations at vacant land APN 300-210-029 looking west along East Rider Street



60. View of utility installations at vacant land APN 300-210-029 along East Rider Street





61. View of vacant land APN 300-210-029 looking south



62. View of vacant land APN 300-210-029 looking northwest



63. View of west side of vacant land APN 300-210-029 looking north



64. View of adjacent business to the south of the subject property looking west from Wilson Avenue



65. View of adjacent land to the north of the subject property looking north across E Rider Street



66. View of adjacent land to the north of the subject property looking north across E Rider Street





67. View of adjacent Bunker Substation looking east across Wilson Avenue



68. View of adjacent Bunker Substation looking east



69. View of adjacent land on the north side of Bunker Substation looking southwest



70. View of adjacent land on the south side of Bunker Substation looking east



71. View of adjacent property to the west of 3140 Wilson looking southwest




72. View of adjacent property to the west of 3140 Wilson looking west



## **APPENDIX B: HISTORICAL/REGULATORY DOCUMENTATION**







1000

2000

Key: Subject Property



APPENDIX B: AERIAL PHOTOGRAPHS







1000

2000


Key: Subject Property



APPENDIX B: AERIAL PHOTOGRAPHS







1000

2000


Key: Subject Property











1000

2000


Key: Subject Property



APPENDIX B: AERIAL PHOTOGRAPHS







1000

2000


Key: Subject Property



APPENDIX B: AERIAL PHOTOGRAPHS







1000

2000


Key: Subject Property



APPENDIX B: AERIAL PHOTOGRAPHS







1000

2000

Key: Subject Property













1000

2000

Key: Subject Property



APPENDIX B: AERIAL PHOTOGRAPHS







1000

2000

Key: Subject Property











1000

2000

Key: Subject Property











1000

2000

Key: Subject Property









1000

2000

Key: Subject Property











1000

2000

Key: Subject Property











1000

2000

Key: Subject Property





APPENDIX B: AERIAL PHOTOGRAPHS



Rider North Assemblage SWC E. Rider Street & Wilson Ave. PERRIS, CA 92571

Inquiry Number: 6157334.3

August 14, 2020

# **Certified Sanborn® Map Report**



6 Armstrong Road, 4th floor Shelton, CT 06484 Toll Free: 800.352.0050 www.edrnet.com

### **Certified Sanborn® Map Report**

08/14/20

Site Name: Client Name:

Rider North Assemblage Partner Engineering and Science, Inc. SWC E. Rider Street & Wilson 2154 Torrance Blvd, Suite 200 PERRIS, CA 92571 Torrance, CA 90501-0000

EDR Inquiry # 6157334.3 Contact: Karli Mcmurray



The Sanborn Library has been searched by EDR and maps covering the target property location as provided by Partner Engineering and Science, Inc. were identified for the years listed below. The Sanborn Library is the largest, most complete collection of fire insurance maps. The collection includes maps from Sanborn, Bromley, Perris & Browne, Hopkins, Barlow, and others. Only Environmental Data Resources Inc. (EDR) is authorized to grant rights for commercial reproduction of maps by the Sanborn Library LLC, the copyright holder for the collection. Results can be authenticated by visiting www.edrnet.com/sanborn.

The Sanborn Library is continually enhanced with newly identified map archives. This report accesses all maps in the collection as of the day this report was generated.

### Certified Sanborn Results:

Certification # FEA3-4761-9840

PO # 20-289852.1 Project 20-289852.1

### **UNMAPPED PROPERTY**

This report certifies that the complete holdings of the Sanborn Library, LLC collection have been searched based on client supplied target property information, and fire insurance maps covering the target property were not found.



Sanborn® Library search results

Certification #: FEA3-4761-9840

The Sanborn Library includes more than 1.2 million fire insurance maps from Sanborn, Bromley, Perris & Browne, Hopkins, Barlow and others which track historical property usage in approximately 12,000 American cities and towns. Collections searched:

✓ Library of Congress

University Publications of America

▼ EDR Private Collection

The Sanborn Library LLC Since 1866™

#### **Limited Permission To Make Copies**

Partner Engineering and Science, Inc. (the client) is permitted to make up to FIVE photocopies of this Sanborn Map transmittal and each fire insurance map accompanying this report solely for the limited use of its customer. No one other than the client is authorized to make copies. Upon request made directly to an EDR Account Executive, the client may be permitted to make a limited number of additional photocopies. This permission is conditioned upon compliance by the client, its customer and their agents with EDR's copyright policy; a copy of which is available upon request.

### **Disclaimer - Copyright and Trademark Notice**

This Report contains certain information obtained from a variety of public and other sources reasonably available to Environmental Data Resources, Inc. It cannot be concluded from this Report that coverage information for the target and surrounding properties does not exist from other sources. NO WARRANTY EXPRESSED OR IMPLIED, IS MADE WHATSOEVER IN CONNECTION WITH THIS REPORT. ENVIRONMENTAL DATA RESOURCES, INC. SPECIFICALLY DISCLAIMS THE MAKING OF ANY SUCH WARRANTIES, INCLUDING WITHOUT LIMITATION, MERCHANTABILITY OR FITNESS FOR A PARTICULAR USE OR PURPOSE. ALL RISK IS ASSUMED BY THE USER. IN NO EVENT SHALL ENVIRONMENTAL DATA RESOURCES, INC. BE LIABLE TO ANYONE, WHETHER ARISING OUT OF ERRORS OR OMISSIONS, NEGLIGENCE, ACCIDENT OR ANY OTHER CAUSE, FOR ANY LOSS OF DAMAGE, INCLUDING, WITHOUT LIMITATION, SPECIAL, INCIDENTAL, CONSEQUENTIAL, OR EXEMPLARY DAMAGES. ANY LIABILITY ON THE PART OF ENVIRONMENTAL DATA RESOURCES, INC. IS STRICTLY LIMITED TO A REFUND OF THE AMOUNT PAID FOR THIS REPORT. Purchaser accepts this Report "AS IS". Any analyses, estimates, ratings, environmental risk levels or risk codes provided in this Report are provided for illustrative purposes only, and are not intended to provide, nor should they be interpreted as providing any facts regarding, or prediction or forecast of, any environmental risk for any property. Only a Phase I Environmental Site Assessment performed by an environmental professional can provide information regarding the environmental risk for any property. Additionally, the information provided in this Report is not to be construed as legal advice.

Copyright 2020 by Environmental Data Resources, Inc. All rights reserved. Reproduction in any media or format, in whole or in part, of any report or map of Environmental Data Resources, Inc., or its affiliates, is prohibited without prior written permission.

EDR and its logos (including Sanborn and Sanborn Map) are trademarks of Environmental Data Resources, Inc. or its affiliates. All other trademarks used herein are the property of their respective owners.

#### **Rider North Assemblage**

SWC E. Rider Street & Wilson Ave. PERRIS, CA 92571

Inquiry Number: 6157334.5

August 19, 2020

# The EDR-City Directory Image Report



#### **TABLE OF CONTENTS**

#### **SECTION**

**Executive Summary** 

**Findings** 

**City Directory Images** 

**Thank you for your business.**Please contact EDR at 1-800-352-0050 with any questions or comments.

#### **Disclaimer - Copyright and Trademark Notice**

This Report contains certain information obtained from a variety of public and other sources reasonably available to Environmental Data Resources, Inc. It cannot be concluded from this Report that coverage information for the target and surrounding properties does not exist from other sources. NO WARRANTY EXPRESSED OR IMPLIED, IS MADE WHATSOEVER IN CONNECTION WITH THIS REPORT. ENVIRONMENTAL DATA RESOURCES, INC. SPECIFICALLY DISCLAIMS THE MAKING OF ANY SUCH WARRANTIES, INCLUDING WITHOUT LIMITATION, MERCHANTABILITY OR FITNESS FOR A PARTICULAR USE OR PURPOSE. ALL RISK IS ASSUMED BY THE USER. IN NO EVENT SHALL ENVIRONMENTAL DATA RESOURCES, INC. BE LIABLE TO ANYONE, WHETHER ARISING OUT OF ERRORS OR OMISSIONS, NEGLIGENCE, ACCIDENT OR ANY OTHER CAUSE, FOR ANY LOSS OR DAMAGE, INCLUDING. WITHOUT LIMITATION, SPECIAL, INCIDENTAL, CONSEQUENTIAL, OR EXEMPLARY DAMAGES. ANY LIABILITY ON THE PART OF ENVIRONMENTAL DATA RESOURCES, INC. IS STRICTLY LIMITED TO A REFUND OF THE AMOUNT PAID FOR THIS REPORT. Purchaser accepts this Report "AS IS". Any analyses, estimates, ratings, environmental risk levels or risk codes provided in this Report are provided for illustrative purposes only, and are not intended to provide, nor should they be interpreted as providing any facts regarding, or prediction orforecast of, any environmental risk for any property. Only a Phase I Environmental Site Assessment performed by an environmental professional can provide information regarding the environmental risk for any property. Additionally, the information provided in this Report is not to be construed as legal advice.

Copyright 2020 by Environmental Data Resources, Inc. All rights reserved. Reproduction in any media or format, in whole or in part, of any report or map of Environmental Data Resources, Inc. or its affiliates is prohibited without prior written permission.

EDR and its logos (including Sanborn and Sanborn Map) are trademarks of Environmental Data Resources, Inc. or its affiliates. All other trademarks used herein are the property of their respective owners.

#### **EXECUTIVE SUMMARY**

#### **DESCRIPTION**

Environmental Data Resources, Inc.'s (EDR) City Directory Report is a screening tool designed to assist environmental professionals in evaluating potential liability on a target property resulting from past activities. EDR's City Directory Report includes a search of available city directory data at 5 year intervals.

#### **RECORD SOURCES**

EDR's Digital Archive combines historical directory listings from sources such as Cole Information and Dun & Bradstreet. These standard sources of property information complement and enhance each other to provide a more comprehensive report.

EDR is licensed to reproduce certain City Directory works by the copyright holders of those works. The purchaser of this EDR City Directory Report may include it in report(s) delivered to a customer. Reproduction of City Directories without permission of the publisher or licensed vendor may be a violation of copyright.



#### **RESEARCH SUMMARY**

The following research sources were consulted in the preparation of this report. A check mark indicates where information was identified in the source and provided in this report.

<u>Year</u>	Target Street	Cross Street	<u>Source</u>
2017	abla		EDR Digital Archive
2014	$\overline{\checkmark}$		EDR Digital Archive
2010	$\square$	$\square$	EDR Digital Archive
2005	$\overline{\checkmark}$		EDR Digital Archive
2000	abla		EDR Digital Archive
1995	$\overline{\checkmark}$		EDR Digital Archive
1992	abla		EDR Digital Archive
1985	$\overline{\checkmark}$		Haines Criss-Cross Directory
1980	abla		Haines Criss-Cross Directory
1973			Haines Criss-Cross Directory
1971			Haines Criss-Cross Directory

#### **FINDINGS**

#### TARGET PROPERTY STREET

SWC E. Rider Street & Wilson Ave. PERRIS, CA 92571

<u>Year</u>	CD Image	Source	
E RIDER ST			
2017	pg A1	EDR Digital Archive	
2014	pg A4	EDR Digital Archive	
2010	pg A7	EDR Digital Archive	
2005	pg A10	EDR Digital Archive	
2000	pg A13	EDR Digital Archive	
1995	pg A16	EDR Digital Archive	
1992	pg A19	EDR Digital Archive	
1985	pg A22	Haines Criss-Cross Directory	
1980	pg A25	Haines Criss-Cross Directory	
1973	-	Haines Criss-Cross Directory	Target and Adjoining not listed in Source
1971	-	Haines Criss-Cross Directory	Street not listed in Source
WILSON AVE	=		
WILDON / WE	=		
2017	pg A3	EDR Digital Archive	
2014	pg A6	EDR Digital Archive	
2010	pg A9	EDR Digital Archive	
2005	pg A12	EDR Digital Archive	
2000	pg A15	EDR Digital Archive	
1995	pg A18	EDR Digital Archive	
1992	pg A21	EDR Digital Archive	
1985	pg A24	Haines Criss-Cross Directory	
1980	-	Haines Criss-Cross Directory	Street not listed in Source
1973	-	Haines Criss-Cross Directory	Street not listed in Source
1971	-	Haines Criss-Cross Directory	Street not listed in Source

6157334-5 Page 2

#### **FINDINGS**

#### **CROSS STREETS**

1971

<u>Year</u>	CD Image	<u>Source</u>	
REDLANDS AVE			
2017	pg. A2	EDR Digital Archive	
2014	pg. A5	EDR Digital Archive	
2010	pg. A8	EDR Digital Archive	
2005	pg. A11	EDR Digital Archive	
2000	pg. A14	EDR Digital Archive	
1995	pg. A17	EDR Digital Archive	
1992	pg. A20	EDR Digital Archive	
1985	pg. A23	Haines Criss-Cross Directory	
1980	-	Haines Criss-Cross Directory	Street not listed in Source
1973	-	Haines Criss-Cross Directory	Street not listed in Source

Haines Criss-Cross Directory

6157334-5 Page 3

Street not listed in Source



306	CANO, MAYRA S
316	GARCIA, CAROLINA E
326	MALDONADO, ALEJANDRA
336	VEUHOFF, SHIRLEY J
475	REYES, RAMON L
1644	CHAVEZ, ANJANETTE
1688	RAND, GARY C
1722	LARIOS, LUIS A
1746	RAINEY, MILO J
1770	YARBROUGH, RAUL M
1794	SALGADO, VICTOR H
1815	AVALON ELEMENTARY SCHOOL

2038	GODOY, KRISTOPHER I
2451	PRIETO, GENARO R
2471	DELEON, JAZLEENE
2481	SOSA, CHIMAN S
2491	VASQUEZ, MIGUEL C
2531	GUTIERREZ, MARGARITA
2551	RENTERIA, DANIEL
2571	RODRIGUEZ, OSCAR
2581	YESTE, JOSE M
2631	POWELL, DAVID
2641	HIGUERA, JUAN
2651	CABELLO, AURELIANO A
	ML PACKAGING
2661	PALACIOS, BRENDA
2671	GARCIA, MARK A
2681	PARRA, LETICIA
2741	CRAWFORD, JOSEPH N
2751	VEUHOFF, STEPHEN R
2761	RODRIGUEZ, CHRISTINA M
2771	ARAIZA, JUAN F
2781	MENDOZA, PEDRO S
2865	RAMIREZ, ALEJANDRO
3085	SOLIS, MARIA D
3125	FAMILY L PLASTERING

2718	FELIX, NADIA
2721	BARRAZA, ROSA
2730	CRUZ, ROSA
2731	CAMPBELL, JOSEPH A
2735	ARGUETA, TANIA
2740	HERNANDEZ, SUSANNA F
2753	JORGE, OSCAR
2761	AVILES, STEVEN J
2770	ZAMORA, ANTHONY J
2781	RICO, ERIKA
2790	CRUZ, BENEDICTO R
2791	JIMENEZ, JOSE C
3040	MORAN, ROSA
3060	GAEPA, MARIA
3130	DANIEL, VICTOR
3140	ESCOBEDO, JOSE)

306	CANO, MAYRA S
316	GARCIA, ROCIO C
326	SALAZAR, BALDOMERO
336	VEUHOFF, SHIRLEY J
475	REYES, RAMON C
1620	TELLES, ERNEST W
1644	LOPEZ, JOSE J
1688	RAND, GARY C
1722	LARIOS, LUIS A
1746	RAINEY, MILO J
1770	YARBROUGH, RAUL M
1794	SALGADO, VICTOR H
1815	AVALON ELEMENTARY SCHOOL

2032	GODOY, KRISTOPHER I
2038	OCCUPANT UNKNOWN,
2451	PRIETO, GENARO R
2471	CORZA, ROSIO
2481	OCCUPANT UNKNOWN,
2491	VASQUEZ, ISABELE
2531	GUTIERREZ, MARGARITA
2551	GUILKEY, RICHARD A
2561	NGUYEN, SIMON T
2571	RODRIGUEZ, OSCAR
2581	YESTE, JOSE M
2631	POWELL, DAVID
2641	HIGUERA, JUAN
2651	CABELLO, AURELIANO A
	ML PACKAGING
2661	LOPEZ, JORGE L
2671	GONZALEZ, FELIPE G
2681	PARRA, LETICIA
2741	SALDONA, ANTONIO
2751	VEUHOFF, STEPHEN R
2761	RODRIGUEZ, CHRISTINA M
2771	LEMESURIER, BERNARDA A
2781	WILLIAMS, ELIJAH J
2791	MATT, SUZANNE
2845	MORRISON, NICOLE
2865	RAMIREZ, ALEJANDRO
3055	
3085	SOLIS, MARIA D
3125	FAMILY L PLASTERING

2718	OCCUPANT UNKNOWN,
2721	MCFARLANE, SHANNON
2730	CRUZ, ROSA
2731	OROZCO, MARIO
2735	ARGUETA, TANIA
2740	HERNANDEZ, SUSANNA F
2741	PUENTE, ROCIO
2750	OCCUPANT UNKNOWN,
2751	RANGEL, MIGUEL J
2761	AVILES, STEVEN J
2770	ZAMORA, ANTHONY J
2771	OCCUPANT UNKNOWN,
2781	TORRES, MOISES
2790	CRUZ, BENEDICTO R
2791	MARTINEZ, FRANCISCO J
2960	BOSTWICK, SAMUEL
2980	OCCUPANT UNKNOWN,
3040	OCCUPANT UNKNOWN,
3060	GAETA, JUAN
3080	PARRA, ADRIANA
3140	OCCUPANT UNKNOWN,
3175	HIGHGRADE LAND LLC

	E	RIDER ST	2010
88 306 316 326 336 475 1620 1644 1688 1722 1734 1746 1770 1794	EEL PROPERTIES OCCUPANT UNKNOWN, GARCIA, ROCIO C ROMO, ALEJANDRA VEUHOFF, SHIRLEY J REYES, RAMON M) OCCUPANT UNKNOWN, LOPEZ, JOSE J RAND, GARY C LARIOS, LUIS GUERRERO, AARON RAINEY, MILO J YARBROUGH, RAUL M GUERRERO, MARIANO		2010

### **REDLANDS AVE 2010**

2032	GODOY, KRISTOPHER I
2038	OCCUPANT UNKNOWN,
2451	PRIETO, GENARO R
2471	PINEDA, ROSALINA
2481	SOSA, CHIMAN H
2491	VASQUEZ, CONSUELO C
2531	JONES, JIMMY
2541	RENTERIA, GABRIEL
2551	GUILKEY, RICHARD A
2561	DINH, NGUU V
2571	OCCUPANT UNKNOWN,
2581	YESTE, JOSE M
2631	NONTIVYEROS, AURORA
2641	OCCUPANT UNKNOWN,
2651	CABELLO, AURELIANO A
2661	BISHOP, MARIO
2671	GONZALEZ, FELIPE G
2681	ESTRADA, REBECCA
2741	CARMICHAEL, S
2751	VEUHOFF, STEPHEN R
2761	DURNELL, KEVIN
2771	PONCE, S
2781	WILLIAMS, ELIJAH J
2791	MATT, ELENA F
2845	VILLALTA, MARITZA E
2865	RAMIREZ, ALEJANDRO
3055	GONZALEZ, MARIA
3085	RIVERA, FIDEL A

GUTIERREZ, CARLOS

4744

2718	CISNEROS, ORTEGA B
2721	MCFARLANE, SHANNON
2730	OCCUPANT UNKNOWN,
2731	OROZCO, MARIO
2740	HERNANDEZ, SUSANNA F
2741	ALVARADO, ČESAR T
2750	ELAS CLEANING SVC
	OTERO, LUIS F
2751	RANGEL, MIGUEL J
2761	AVILES, STEVEN J
2770	ZAMORA, ANTHONY J
2771	TORRES, JOSE L
2781	GILL, MARIA A
2790	CRUZ, BENEDICTO R
2791	ZAMORA, DONATE M
2960	OCCUPANT UNKNOWN,
2980	OCCUPANT UNKNOWN,
3040	OCCUPANT UNKNOWN,
3060	AQUINO, JAIME
3080	VAQUERO, MARIA
3130	OCCUPANT UNKNOWN,
3140	CALDERON, GLORIA
3175	HIGHGRADE LAND LLC

	E RIDER ST	2005
306 316 326 336 4 <b>75</b> 820 1620 1688 1722 1734 1746 1770 1794	SALAZAR, BALDOMERO RODRIGUEZ, JULIETA L LOPEZ, BERNADETTE M VEUHOFF, SHIRLEY J REYES, RAMON C GOOD GUYS SPECIALTY CO TELLES, ERNEST W OCCUPANT UNKNOWN, BOICI, CAROLYN S GUERRERO, AARON RAINEY, MILO J YARBROUGH, RAUL M GUERRERO, MARIANO	2005

2451	HILL, CORNELL K	
2471	SILVA, JACOBO P	
2531	GUTIERREZ, EFRAIN	
2541	RENTERIA, GABRIEL	
2551	GUILKEY, RICHARD A	
2561	DINH, NGUYEN T	
2571	VALLE, HERIBERTO P	
2581	YESTE, JOSE M	
2631	NONTIVYEROS, AURORA	
2641	MUNIZ, JUAN	
2651	CABELLO, AURELIANO	
2661	HENRY, RENEE Y	
2671	GONZALEZ, FELIPE G	
2681	E Z TRANSPORT INC	
	NISTA, OVIDIU J	
2741	VALDOVINOS, EDGAR	
2751	VEUHOFF, STEPHEN R	
2761	SLAUGHTER, MABLE	
2771	ALVARADO, BERNARDA	
2781	WILLIAMS, ELIJAH J	
2791	MATT, ELENA F	
2845	PEREZ, YOLANDA	
2865	TALLENT, MARVIN D	
2905	OCCUPANT UNKNOWN,	
2920	MARTINEZ, VICTOR V	
3055	VASQUEZ, GIL R	
3085	SOLIS, MARIA D	
4744	EC AIRBRUSH	
	GONZALEZ, CLAUDIA	
18465	RAMIREZ, ANDRES I	

2718	REID, JOHN T
2730	JUAREZ, EDWIN D
2731	OROZCO, MARIO
2740	HERNANDEZ, SUSANNA
2750	CARLOS, JOSE L
2751	MARES, ISMAELA
2761	GRAY, MELISSA M
2770	ZAMORA, ANTHONY
2790	KING, RICHARD L
2791	ZAMORA, ANTHONY J
2960	OCCUPANT UNKNOWN,
2980	OCCUPANT UNKNOWN,
3040	ERICKSON, ARNOLD N
3060	OCCUPANT UNKNOWN,
3080	LALOS HOME REPAIR
	VAQUERO, MARIA
3130	OCCUPANT UNKNOWN,
3140	CALDERON, LEOPOLDO

	E KIDEK 31	2000
326 336 820 1644 1688 1722 1746 1770	RODRIGUEZ, SANDRA VEUHOFF, SHIRLEY GOOD GUYS SPECIALTY COMPANY SHARER, JOHN RAND, GARY ANTINE, HARRY J RAINEY, MILO J OCCUPANT UNKNOWN, GUERRERO, ELISA O	

2451	FLORES, DEBRA L
2471	ANGUIANO, HILDA
2531	OCCUPANT UNKNOWN,
2541	OCCUPANT UNKNOWN,
2551	GUILLEY, RICHARD A
2561	SOTO, JUAN
2571	PUENTE, H V
2581	YESTE, JOSE M
2631	SAUCEDO, MARIA A
2741	SALDANA, ANTONIO
2751	VEUHOFF, STEPHEN
2761	SLAUGHTER, SAMUEL D
2771	LEMESURIER, DONALD F
2781	WILLIAMS, ELIJAH
2791	GOOD, ISABEL
2845	OCCUPANT UNKNOWN,
2865	TALLENT, MARVIN D
2920	MANCILLA, C G
3085	OCCUPANT UNKNOWN,
4744	CANTRELL, THOMAS
18465	MISSION TREE COMPANY

2718	SMITH, MARGO
2730	OCCUPANT UNKNOWN
2731	OROZCO, MARIO
2740	OCCUPANT UNKNOWN
2741	LENSHAW, ALAN
2750	CARLOS, JOSE L
	QUESADA, MARIBEL
2751	RANGEL, MIGUEL J
2761	OCCUPANT UNKNOWN
2770	OCCUPANT UNKNOWN
2791	ZAMORA, ANTHONY
2960	RAVINE, DOROTHY
2980	OCCUPANT UNKNOWN
3040	ERICKSON, DONNA L
3060	STAUFFER, CHARLES E
3080	HUGHES, TONY
3130	DANIEL, RAFAEL

316 PAUL, COREY 336 VEUHOFF, RICHARD	
425 REPIZO, ISABEL G	
475 JIM YARGER WASHER DRYER REPAIR	
1620 TELLES, ERNEST W 1644 OCCUPANT UNKNOWNN	
1688 OCCUPANT UNKNOWNN	
1722 ANTINE, HARRY J	
1746 RAINEY, MILO J	
1770 KILLIAN, RONALD J	
1794 BARNUM, ONITA BRAMMER, ED	
DITAIVIMEN, ED	

2451	TOBIAS, MATT
2491	OCCUPANT UNKNOWNN
2531	SALCEDO, LEONOR L
2541	KUBE, ANNA
	PARISI, N J
2551	OCCUPANT UNKNOWNN
2561	SOTO, JUAN
2571	PETGRALIA, JUSTER P
2581	MARTINEZ, MARTHA
2631	FERNANDEZ, GARY
2641	DEGHIONNO, KATHY
2651	TILEY, ROBERT
2661	TRIGEROS, LEE B
2671	GONZALEZ, FELIPE G
2681	OCCUPANT UNKNOWNN
2751	VEUHOFF, STEPHEN
2761	SLAUGHTER, SAMUEL D
2771	BIGLER, WILLIAM R
2781	WILLIAMS, ELIJAH
2791	MASILLO, VICTOR
2845	MCCRACKEN, RICHARD H
2865	TALLENT, MARVIN D
2905	OCCUPANT UNKNOWNN
2920	SIMMON, VICKY L
2980	OCCUPANT UNKNOWNN
3085	OCCUPANT UNKNOWNN
4744	DENIS, GARY H
	GRAY, LEWIS E JR
18465	MISSION TREE CO

2718	OCCUPANT UNKNOWNN
2730	SAMPSON, OLIVIA
2/30	•
2731	GOOLD, ROBERT C
2740	OCCUPANT UNKNOWNN
2741	LENSHAW, ALAN
2750	CARLOS, JOSE L
2751	GARCIA, ALBINO
2761	HAWLEY, DOUGLAS J
2770	CRISAFULLI, DEBORAH
2791	ZAMORA, ANTHONY
2940	PATTON, RICHARD
2980	OCCUPANT UNKNOWNN
3040	ERICKSON, DONNA L
3060	VASQUEZ, DANIEL F
3080	CARRILLO, F
3130	ESCOBEDO, JESUS

		E RIDER ST	1992	
316	PAUL, COREY			
475	YARGER J WSHR D	RYER		
1644	SHARER, JOHN			
1688 1722	RAND, GARY SHEPPARD, TERRY	,		
1746	DUDEN, HERMAN			
1770	WELCH, ARTHUR			
1794	BARNUM, ONITA			
	BRAMMER, ED			

2451	LOZA, ROBERTO
2541	KUBE, ANNA
	PARISI, N J
2561	SOTO, JUAN
2571	SYKES, MARK
2581	ARMSTRONG, LORENA
2741	WOOLDRIDGE, BARBARA
2751	VEUHOFF, STEPHEN
2781	WILLIAMS, ELIJAH
2791	MASILLO, VICTOR
2920	SIMMON, JOHN A
3085	SOLIS, MARIA D
4744	DENIS, GARY H
	GRAY, LEWIS E JR
	GUTIERREZ, CECILIO
18465	MISSION TREE CO

#### WILSON AVE 1992

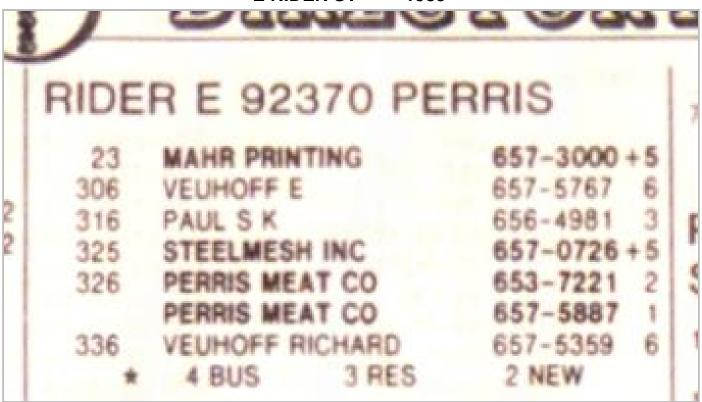
CARLOS, JOSE L 2750 2770 HOUTS, JIMMIE D 3030 CARRILLO, F ERICKSON, DONNA L 3040 3130 ESCOBEDO, JESUS

**Target Street** 

**Cross Street** 

<u>Source</u>

Haines Criss-Cross Directory



Haines Criss-Cross Directory

REDI	ANDS AV 9237	0
PERF	RIS	
2491	KLUMP TERRI	657-6935 +5
2791	XXXX	00
2810	XXXX	00
2845	GARCIA RICHARD	657-0876 +5
2920	ERNST EDWIN	657-8302 9
	SIMMON JOHN A	657-8302 9
2980	HOLLOWAY BILL	943-1618 3
3055	BLAKLEY JERRY	943-2619 +5
18085	GUTIERREZ CECILIO	657-6464 +5
18465	R&D LNDSCPNG&IRRGTN	943-1189+5
*	1 BUS 9 RES	5 NEW

Haines Criss-Cross Directory

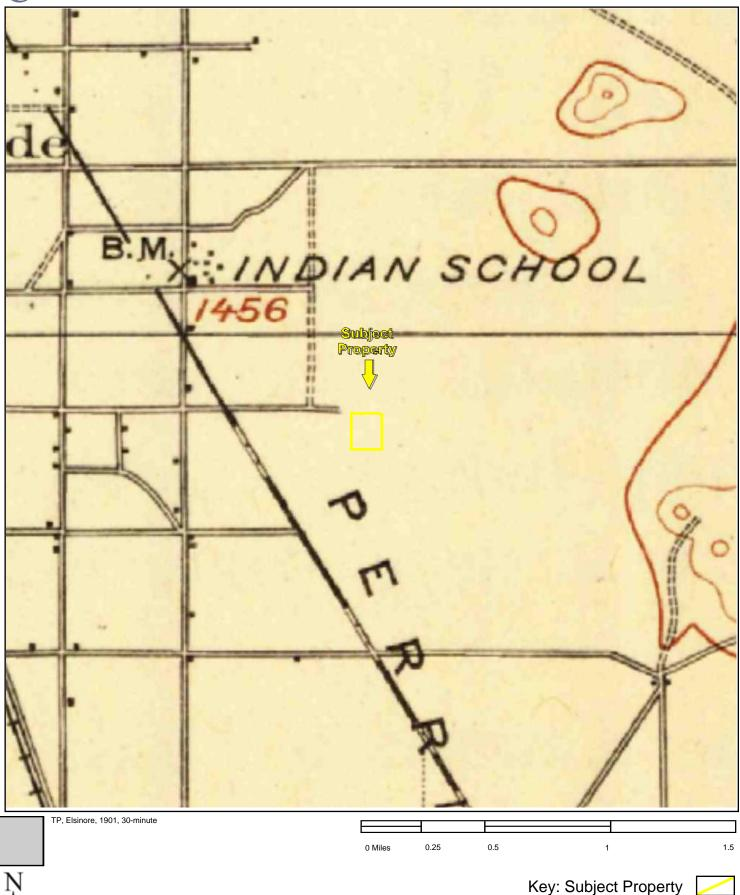
1251	MCCOY EDWIN	943-4358 +
1351	SAILOR R	943-3011 +
2450	BROWN W G	943-1336
2451	WAGSTAFF VICKIE	
2470	WALDON GREGOR	Y 943-1708 +
2490	OTIS LARRY	943-3676 +
2550	OLIVARES RINO	943-1837
2560	XXXX	00
2580	CERRETANI BRUC	E 657-6600 +
2591	PAKNEY BARBARA	AL 943-1746 +
2611	LOPEZ JOSE G	657-9314 +
3040	<b>ERICKSON DONNA</b>	657-4545
3140	XXXX	00
*	0 BUS 13	RES 8 NEW

<u>Target Street</u> <u>Cross Street</u> <u>Source</u>

✓ - Haines Criss-Cross Directory

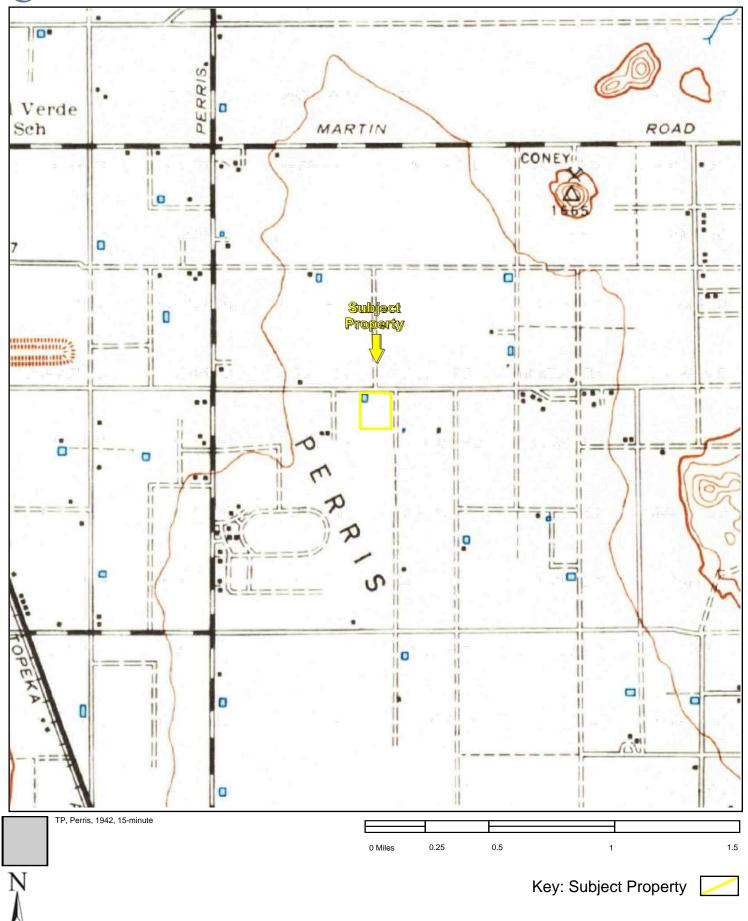
E RIBER OF 1000			
RIDER 92370 PESHIS			
303	PETSCH AMALIA D	657-2014 6	
	VEUHOFF E	657-577 6	
316	SERNA S K	657-5310 6	
326★	PERRIS MEAT CO	653-7211+0	
336	VEUHOFF D L	657-539 9	
Do I a	VEUHOFF RICHARD	657-5389 6	
20164	YOUNG ALFRED A	657-3459 4	
20296	XXXX	OC share o	
20333	WEBBER CHARLES	88 2854 9	





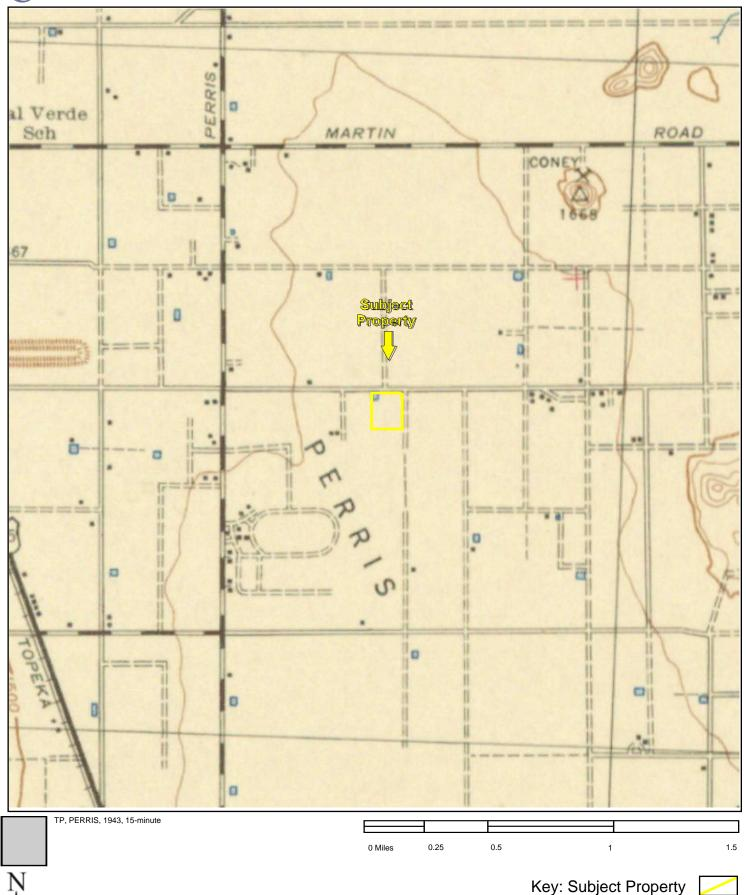






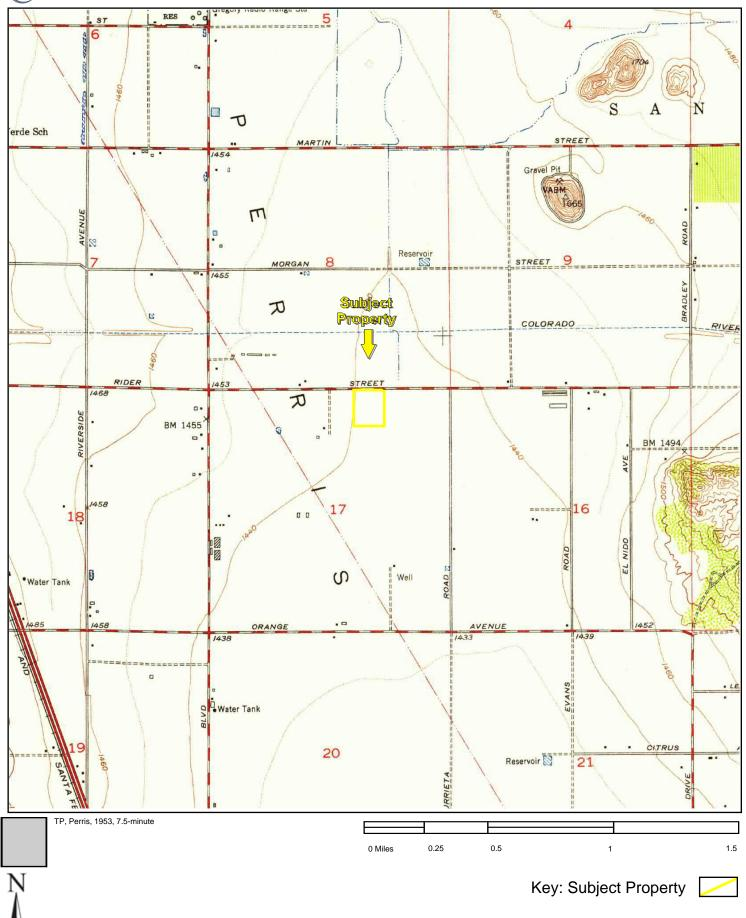






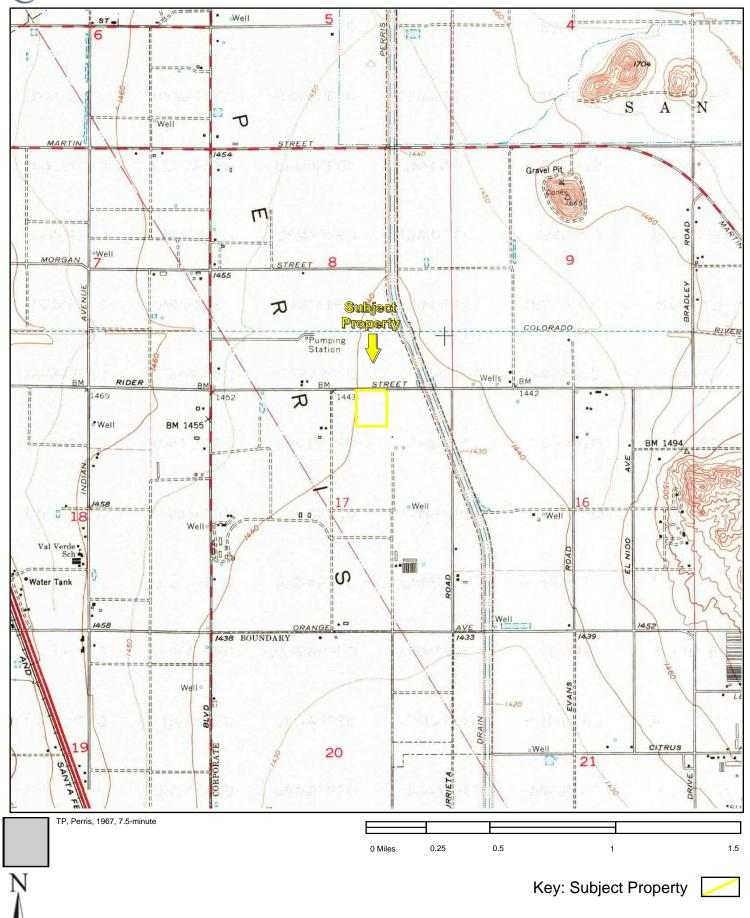






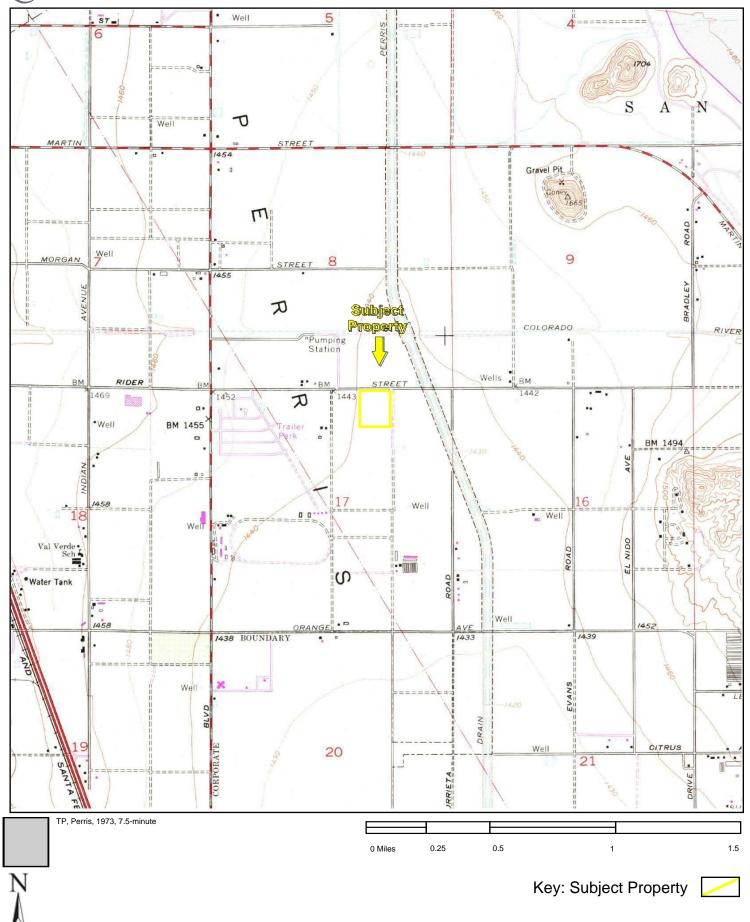








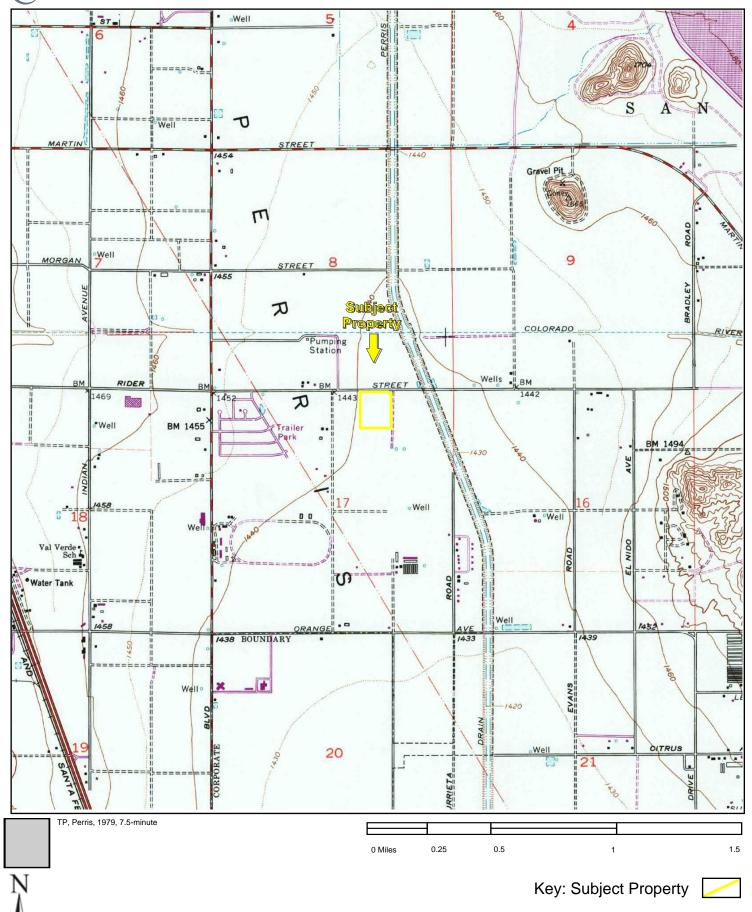








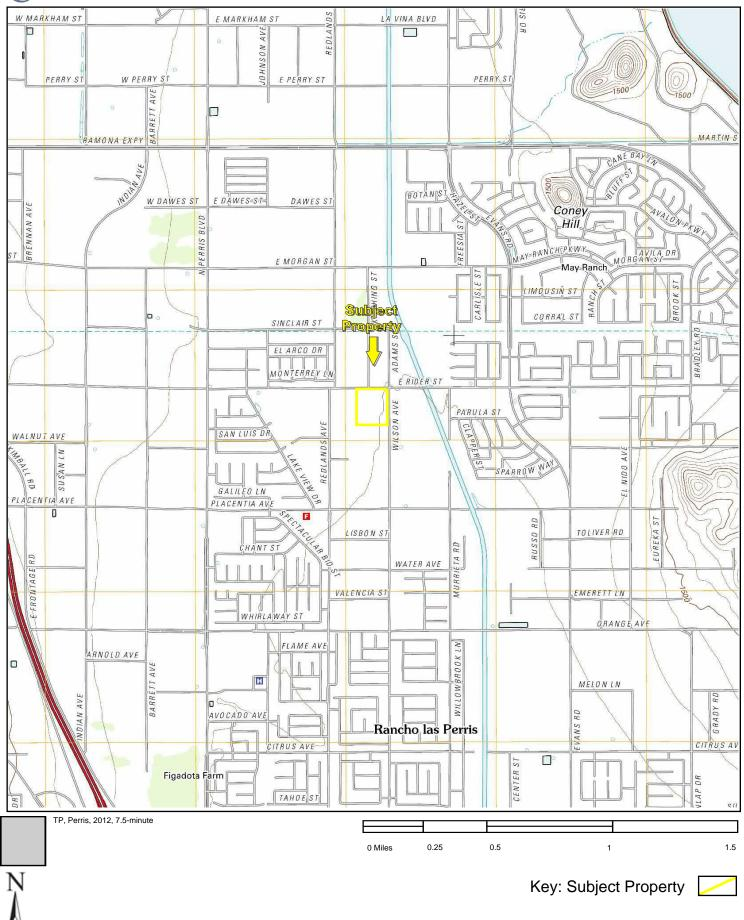




APPENDIX B: Topographic Maps Project No. 20-289852.1








APPENDIX B: Topographic Maps Project No. 20-289852.1



# National Flood Hazard Layer FIRMette



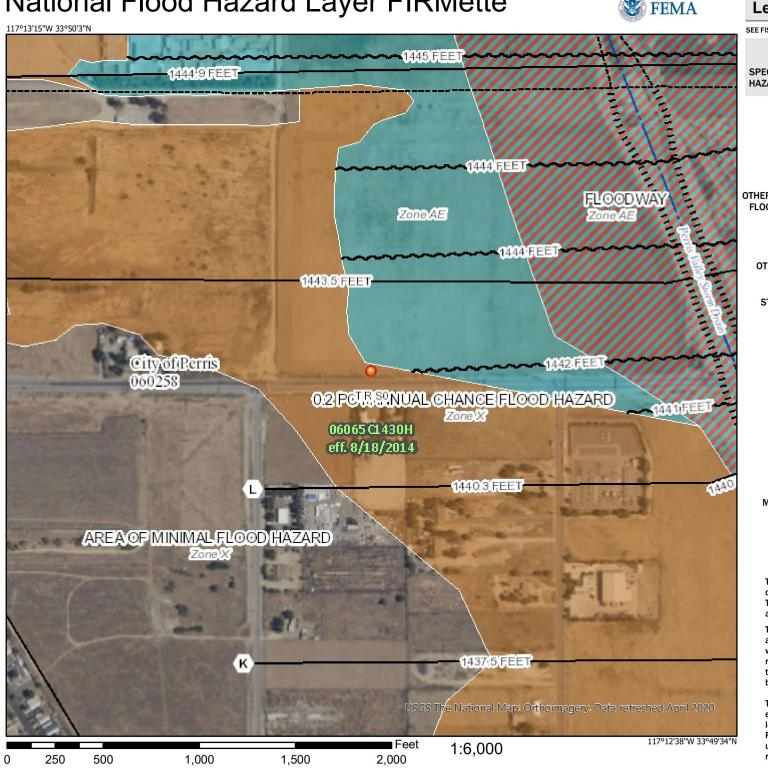


No Digital Data Available MAP PANELS Unmapped The pin displayed on the map is an approximate point selected by the user and does not represent an authoritative property location. This map complies with FEMA's standards for the use of digital flood maps if it is not void as described below. The basemap shown complies with FEMA's basemap

accuracy standards The flood hazard information is derived directly from the

authoritative NFHL web services provided by FEMA. This map was exported on 8/24/2020 at 4:18 PM and does not reflect changes or amendments subsequent to this date and time. The NFHL and effective information may change or become superseded by new data over time.

This map image is void if the one or more of the following map elements do not appear: basemap imagery, flood zone labels, legend, scale bar, map creation date, community identifiers, FIRM panel number, and FIRM effective date. Map images for unmapped and unmodernized areas cannot be used for regulatory purposes.





# Assessor - County Clerk - Recorder Riverside County, CA

HOME

PROPERTY SEARCH

E-FORMS

CONTACT US

ACR HOME

	ВАСК	VIEW TAX INFO	VIEW SIMILAR SALES	VALUE HISTORY	PROPERTY REPORT
U					

## **General Information**

- No Situs -
300210029
300210029
HOMESITE/1-4.9 ACRES
008-004 PERRIS
4.22

#### **Legal Description**

4.22 ACRES M/L IN POR PAR 1 PM 063/029 PM 12170
SubdivisionName PM 12170 Acres 004.22 M/L LotType Parcel Parcel 1
RecMapType Parcel Map MapPlatB 063 MapPlatP 029 PortionLot
Portion



# Transfer History

Date	Document #	Sale Price
6/25/2009	2009-0323527	\$0
1/1/2007	2007-0173111-RM	\$0
7/31/1990	1990-0282135	\$145,000
3/18/1988	1988-0072086	\$0
3/3/1988	1988-0056391-S	\$0
4/16/1984	1984-0077049	\$45,500

# Buildings

Buildings does not exist for this account.

Features does not exist for this account.

#### Land

Primary Use	Land Type	Acres	Eff. Frontage	Eff. Depth
Residential	LandLine 01 / 300210029 / Residential	4.22	0.00	0.00

Land Use Detail does not exist for this account.



# **Assessor - County Clerk - Recorder**Riverside County, CA

## **Property Detail**

Assessment No.

300210029

APN

300210029

**Property Type** 

HOMESITE/1-4.9 ACRES

Neighborhood

Land - Banning, Beaumont, Lake Elsinore, Perris,

Moreno Valley,

Acreage

4.22

## **Legal Description**

4.22 ACRES M/L IN POR PAR 1 PM 063/029 PM 12170 SubdivisionName PM 12170 Acres 004.22 M/L LotType Parcel Parcel 1 RecMapType Parcel Map MapPlatB 063 MapPlatP 029 PortionLot Portion

Value History (Part 1)										
Year	Reason Date		Mark	ket Value		Factored Base Year Value				
Teal	rear Reason Date	Land	Improvement	Living Improvement	Total	Land	Improvement	Living Improvement	Total	
2016	Other 01/01/2016					\$269,261			\$269,261	
2017	Other 01/01/2017					\$274,646			\$274,646	
2018	Other 01/01/2018					\$280,138			\$280,138	
2019	01/01/2019					\$285,740			\$285,740	
2020	01/01/2020					\$291,454			\$291,454	

	Value History (Part 2)										
Year		Restric	ted Value		Assessed Value Penalty Exemption			Net Taxable Value			
	Land	Improvement	Living Improvement	Total	Land	Improvement	Living Improvement	Total			
2016					\$269,261			\$269,261			\$269,261
2017					\$274,646			\$274,646			\$274,646
2018					\$280,138			\$280,138			\$280,138
2019					\$285,740			\$285,740			\$285,740
2020					\$291,454			\$291,454			\$291,454

Transfer History							
Doc #	Sales Price	Date	Vacant Land				
2009-0323527	\$0	6/25/2009	True				
2007-0173111-RM	\$0	1/1/2007	True				
1990-0282135	\$145,000	7/31/1990	True				
1988-0072086	\$0	3/18/1988	True				
1988-0056391-S	\$0	3/3/1988	True				
1984-0077049	\$65,500	4/16/1984	True				

#### **Features**

Land Details								
Primary Use	Land Type	Acres	Eff. Frontage	Eff. Depth				
Residential	LandLine 01 / 300210029 / Residential	4.22	0.00	0.00				

Riverside County is not liable for erroneous or incomplete data. California Revenue and Taxation Code Sec. 408.3 (d)

Date Printed: 8/15/2020



# Assessor - County Clerk - Recorder Riverside County, CA

HOME

PROPERTY SEARCH

E-FORMS

CONTACT US

ACR HOME

ВАСК	VIEW TAX INFO	VIEW SIMILAR SALES	VALUE HISTORY	PROPERTY REPORT

## **General Information**

Property Address	3140 WILSON ST PERRIS, CA 92571
Assessment No. (PIN)	300210011
APN (GeoCode)	300210011
Property Type	Residential Use Zoned Commercial
TAG	008-004 PERRIS
Acreage	2.50
Doing Business As	

#### **Legal Description**

2.50 ACRES GRS IN PARS B & 2 PM 063/029 PM 12170 SubdivisionName PM 12170 Acres 002.50 GRS LotType Parcel Parcel B RecMapType Parcel Map MapPlatB 063 MapPlatP 029 LotType Parcel Parcel 2



# **Transfer History**

Date	Document #	Sale Price
1/1/2007	2007-0173111-RM	\$0
8/16/1985	1985-0183302	\$0
12/19/1980	1980-0238006	\$0
4/12/1979	1979-0015234-RM	\$0
3/29/1979	1979-0062947	\$0

# Buildings

Building 1

Floor Areas Structural Elements Units/Costs							
DESCRIPTION	TYPE	GROSS	FINISHED	CONSTRUCTION			
Low-Rise Apart Residential Mul	Ground	0.00	0.00	Wood or Light Steel (D)			

**Total Area** 0.00

Address 3140 WILSON ST

Grade

Residential Use Zoned Commercial

Year Built

1981

## **Features**

Code	Code Description	Year	Size	Quality	Cond. Details	Percent
YARD IMPROVEMENT	Yard Improvement (RCN)	1981	Replacement Cost New - 1500.00	N/A	Average	100.00 %

# Land

Primary Use	Land Type	Acres	Eff. Frontage	Eff. Depth
Commercial	LandLine 01 / 300210011 / Commercial	2.50	0.00	0.00

Land Use Detail does not exist for this account.

Copyright 2020 by Aumentum Technologies

Privacy Statement CR2



# **Assessor - County Clerk - Recorder**Riverside County, CA

# **Property Detail**

Assessment No.

300210011

APN

300210011

**Property Type** 3140 WILSON ST PERRIS CA 92571

Residential Use Zoned Commercial

Neighborhood

Residential Use Zoned Commercial - Riverside

Acreage

2.50

# **Legal Description**

2.50 ACRES GRS IN PARS B & 2 PM 063/029 PM 12170 SubdivisionName PM 12170 Acres 002.50 GRS LotType Parcel Parcel B RecMapType Parcel Map MapPlatB 063 MapPlatP 029 LotType Parcel Parcel 2

	Value History (Part 1)								
Year	Reason Date		Mark	cet Value			Factored I	Base Year Value	
Teal	Reason Date	Land	Improvement	Living Improvement	Total	Land	Improvement	Living Improvement	Total
2016	Other 01/01/2016					\$58,826	\$61,588		\$120,414
2017	Other 01/01/2017					\$60,002	\$62,819		\$122,821
2018	Other 01/01/2018					\$61,202	\$64,075		\$125,277
2019	01/01/2019					\$62,425	\$65,357		\$127,782
2020	01/01/2020					\$63,673	\$66,664		\$130,337

	Value History (Part 2)										
Year	Year Restricted Value				Assessed Value			Penalty	Exemption	Net Taxable Value	
	Land	Improvement	Living Improvement	Total	Land	Improvement	Living Improvement	Total			
2016					\$58,826	\$61,588		\$120,414			\$120,414
2017					\$60,002	\$62,819		\$122,821			\$122,821
2018					\$61,202	\$64,075		\$125,277			\$125,277
2019					\$62,425	\$65,357		\$127,782			\$127,782
2020					\$63,673	\$66,664		\$130,337			\$130,337

Transfer History					
Doc #	Sales Price	Date	Vacant Land		
2007-0173111-RM	\$0	1/1/2007	False		
1985-0183302	\$8,000	8/16/1985	False		
1980-0238006	\$32,000	12/19/1980	False		
1979-0015234-RM	\$0	4/12/1979	False		
1979-0062947	\$0	3/29/1979	False		

Features								
Code	Code Descr.	Year	Building	Size	Size Descr.	Units	Cond. Details	Percent
YARD IMPROVEMENT	Yard Improvement (RCN)	1981	300210011	1500.00	Replacement Cost New	N/A	0.00 Average	100.00

Land Details						
Primary Use	Land Type	Acres	Eff. Frontage	Eff. Depth		
Commercial	LandLine 01 / 300210011 / Commercial	2.50	0.00	0.00		

# **Building 1 - Building Details**

Address 3140 WILSON ST

Type Residential Use Zoned Commercial

Year Built 1981

Image: Sketch Image

Structural Elements					
Use	Detail				
Basement	No Basement				
Bathroom Condition	Average				
Central Cooling	Yes				
Central Heating	Yes				
Foundation	Concrete				
Kitchen Condition	Average				
Lighting	Average				
Roof Cover	Rock/Composite				

Floor Areas						
Description	Level	Gross Area	Finished Area	Construction Type		
Low-Rise Apartments, Motels & Residential Multiples (MS12)	Ground	0.00	0.00	Wood or Light Steel (D)		

Unit Counts					
Units/Costs	Category	Description			
7	Bath Fixtures	Bathroom Fixtures			
1000	Building Additive	Heat and Cooling (Cost)			
2	MH Number of Units	Total MH Units			
1	Room Count	Bath - 3/4			
2	Room Count	Bedroom			
1	Room Count	Bath - Full			
1	Room Count	Kitchen			
1	Room Count	Living Room			
1	Room Count	Utility Room			

Riverside County is not liable for erroneous or incomplete data. California Revenue and Taxation Code Sec.  $408.3 \, (d)$ 

Date Printed: 8/15/2020



# Assessor - County Clerk - Recorder Riverside County, CA

 $\mathsf{HOME}$ 

PROPERTY SEARCH

E-FORMS

CONTACT US

ACR HOME

BACK VIEW TAX INFO VIEW SIMILAR SALES VALUE HISTORY PROPERTY REPOR	W SIMILAR SALES VALUE HISTORY PROPERTY R	VIEW SIMILAR SALES	VIEW TAX INFO	ВАСК
--	--	--------------------	---------------	------

## **General Information**

Property Address	3130 WILSON AVE PERRIS, CA 92571
Assessment No. (PIN)	300210012
APN (GeoCode)	300210012
Property Type	Residential Use Zoned Commercial
TAG	008-004 PERRIS
Acreage	2.50
Doing Business As	

#### **Legal Description**

2.50 ACRES GRS IN PARS A & 3 PM 063/029 PM 12170
SubdivisionName PM 12170 Acres 002.50 GRS LotType Parcel Parcel A
RecMapType Parcel Map MapPlatB 063 MapPlatP 029 LotType Parcel
Parcel 3 ManufName FLEETWOOD Make SANDALWOOD Model
SANDALWOOD Year 1984 SerialNumber CAFL2AE318085607 HCD
288398 SerialNumber CAFL2BE318085607 HCD 288399



# **Transfer History**

Date	Document #	Sale Price
12/13/2010	2010-0595942	\$0
1/1/2007	2007-0173111-RM	\$0
6/1/1984	1984-0116889	\$0
4/12/1979	1979-0015234-RM	\$0
3/29/1979	1979-0062947	\$0

# Buildings

Building 1

Floor Areas	Structural Elements Units/Costs					
DESCRIPTION	TYPE	GROSS	FINISHED	CONSTRUCTION		
Low-Rise Apar Residential Mu	Ground	0.00	0.00	Wood or Light Steel (D)		

Total Area 0.00

**Address** 3130 WILSON AVE

**Grade** Residential Use Zoned Commercial

Year Built 1985

Code	Code Description	Year	Size	Quality	Cond. Details	Percent
YARD IMPROVEMENT	Yard Improvement (RCN)	1985	Replacement Cost New - 2500.00	N/A	Average	100.00 %
MHCarport01	Carport (Attached) - MH	1985	Actual Area - 1156.00	Average	Average	100.00 %
MISC STRUCT RCN	Miscellaneous Structure (RCN) [R]	0	Replacement Cost New - 672.00	N/A	Average	100.00 %

# Land

Commercial LandLine 01 / 300210012 / Commercial 2.50 0.00	Primary Use	Land Type	Acres	Eff. Frontage	Eff. Depth
	Commercial	LandLine 01 / 300210012 / Commercial	2.50	0.00	0.00

Land Use Detail does not exist for this account.

Copyright 2020 by Aumentum Technologies

Privacy Statement CR2



3130 WILSON AVE PERRIS CA 92571

## **Assessor - County Clerk - Recorder**

Riverside County, CA

## **Property Detail**

Assessment No.

300210012

APN

300210012

Property Type

Residential Use Zoned Commercial

Neighborhood

Residential Use Zoned Commercial - Riverside

Distric

2.50

Acreage 2

# **Legal Description**

2.50 ACRES GRS IN PARS A & 3 PM 063/029 PM 12170 SubdivisionName PM 12170 Acres 002.50 GRS LotType Parcel Parcel A RecMapType Parcel Map MapPlatB 063
MapPlatP 029 LotType Parcel Parcel 3 ManufName FLEETWOOD Make SANDALWOOD Model SANDALWOOD Year 1984 SerialNumber CAFL2AE318085607 HCD 288398
SerialNumber CAFL2BE318085607 HCD 288399

	Value History (Part 1)												
Year	Reason Date		Mark	cet Value			Factored I	Base Year Value					
Teal	Reason Date	Land	Improvement	Living Improvement	Total	Land	Improvement	Living Improvement	Total				
2016	Other 01/01/2016					\$81,166	\$27,053		\$108,219				
2017	Other 01/01/2017					\$82,789	\$27,594		\$110,383				
2018	Other 01/01/2018					\$84,444	\$28,145		\$112,589				
2019	01/01/2019					\$86,133	\$28,706		\$114,839				
2020	01/01/2020					\$87,855	\$29,280		\$117,135				

	Value History (Part 2)											
Year	Year Restricted Value			Assessed Value				Penalty	Exemption	Net Taxable Value		
	Land	Improvement	Living Improvement	Total	Land	Improvement	Living Improvement	Total				
2016					\$81,166	\$27,053		\$108,219			\$108,219	
2017					\$82,789	\$27,594		\$110,383			\$110,383	
2018					\$84,444	\$28,145		\$112,589			\$112,589	
2019					\$86,133	\$28,706		\$114,839			\$114,839	
2020					\$87,855	\$29,280		\$117,135			\$117,135	

Transfer History								
Doc #	Sales Price	Date	Vacant Land					
2010-0595942	\$0	12/13/2010	False					
2007-0173111-RM	\$0	1/1/2007	False					
1984-0116889	\$32,950	6/1/1984	False					
1979-0015234-RM	\$0	4/12/1979	False					
1979-0062947	\$0	3/29/1979	False					

Features										
Code	Code Descr.	Year	Building	Size	Size Descr.	Units	Cond. Details	Percent		
YARD IMPROVEMENT	Yard Improvement (RCN)	1985	300210012	2500.00	Replacement Cost New	N/A	0.00 Average	100.00		
MHCarport01	Carport (Attached) - MH	1985	300210012	1156.00	Actual Area	Average	0.00 Average	100.00		
MISC STRUCT RCN	Miscellaneous Structure (RCN) [R]	0	300210012	672.00	Replacement Cost New	N/A	0.00 Average	100.00		

	Land Details									
Primary Use	Land Type	Acres	Eff. Frontage	Eff. Depth						
Commercial	LandLine 01 / 300210012 / Commercial	2.50	0.00	0.00						

# **Building 1 - Building Details**

Address 3130 WILSON AVE

Type Residential Use Zoned Commercial

Year Built 1985

Image: Sketch Image

Structural Elements							
Use	Detail						
Basement	No Basement						
Bathroom Condition	Average						
Central Cooling	Yes						
Central Heating	Yes						
Foundation	Concrete						
Kitchen Condition	Average						
Lighting	Average						
Roof Cover	Rock/Composite						

Floor Areas							
Description	Level	Gross Area	Finished Area	Construction Type			
Low-Rise Apartments, Motels & Residential Multiples (MS12)	Ground	0.00	0.00	Wood or Light Steel (D)			

Unit Counts									
Units/Costs	Category	Description							
8	Bath Fixtures	Bathroom Fixtures							
1500	Building Additive	Heat and Cooling (Cost)							
2	MH Number of Units	Total MH Units							
2	Room Count	Bedroom							
1	Room Count	Dining Room							
2	Room Count	Bath - Full							
1	Room Count	Kitchen							
1	Room Count	Living Room							
1	Room Count	Utility Room							

Riverside County is not liable for erroneous or incomplete data. California Revenue and Taxation Code Sec.  $408.3 \, (d)$ 

Date Printed: 8/15/2020



# Assessor - County Clerk - Recorder Riverside County, CA

 $\mathsf{HOME}$ 

PROPERTY SEARCH

E-FORMS

CONTACT US

ACR HOME

## **General Information**

Property Address	3080 WILSON AVE PERRIS, CA 92571
Assessment No. (PIN)	300210013
APN (GeoCode)	300210013
Property Type	Residential Use Zoned Commercial
TAG	008-004 PERRIS
Acreage	2.49
Doing Business As	

#### **Legal Description**

2.49 ACRES GRS IN PARS D & 1 PM 063/028 PM 11980
SubdivisionName PM 11980 Acres 002.49 GRS LotType Parcel Parcel D
RecMapType Parcel Map MapPlatB 063 MapPlatP 028 LotType Parcel
Parcel 1 ManufName GOLDENWEST Year 1989 SerialNumber
GW20CALCT12065A DecalNumber LAM9474 HCD 505865
SerialNumber GW20CALCT12065B HCD 505866



# Transfer History

Date	Document #	Sale Price
1/1/2007	2007-0173111-RM	\$0
8/19/1999	1999-0371846	\$0
8/19/1999	1999-0371845	\$0
8/19/1999	1999-0371844	\$0
8/19/1999	1999-0371843	\$0
2/10/1999	1999-0054792	\$0
2/23/1998	1998-0060783	\$0
2/9/1989	1989-0042025	\$0
12/1/1986	1986-0303790	\$0
2/28/1984	1984-0040132	\$0
9/22/1982	1982-0163797	\$0
8/6/1981	1981-0149033	\$0
4/12/1979	1979-0015234-RM	\$0
3/29/1979	1979-0062946	\$0

# Buildings

Goldenwest

Floor Are	as	Structural Elements Units/Costs				
DESCRIPTION			TYPE	GROSS	FINISHED	CONSTRUCTION
Low-Rise Apartments, Motels & Residential Multiples (MS12)			Ground	0.00	0.00	Wood or Light Steel (D)

Total Area 0.00

Address 3080 WILSON AVE

**Grade** Residential Use Zoned Commercial

Year Built 1989

# Features

Code	Code Description	Year	Size	Quality	Cond. Details	Percent
YARD IMPROVEMENT	Yard Improvement (RCN)	1970	Replacement Cost New - 2000.00	N/A	Average	100.00 %
MISC STRUCT RCN	Miscellaneous Structure (RCN) [R]	0	Replacement Cost New - 4000.00	N/A	Average	100.00 %

# Land

Primary Use	Land Type	Acres	Eff. Frontage	Eff. Depth
Commercial	LandLine 01 / 300210013 / Commercial	2.49	0.00	0.00

Land Use Detail does not exist for this account.

Copyright 2020 by Aumentum Technologies

Privacy Statement CR2



#### **Assessor - County Clerk - Recorder**

Riverside County, CA

## **Property Detail**

Assessment No.

Neighborhood

300210013

APN

300210013

**Property Type** 3080 WILSON AVE PERRIS CA 92571

Residential Use Zoned Commercial

District

Residential Use Zoned Commercial - Riverside

2.49 Acreage

# **Legal Description**

2.49 ACRES GRS IN PARS D & 1 PM 063/028 PM 11980 SubdivisionName PM 11980 Acres 002.49 GRS LotType Parcel Parcel D RecMapType Parcel Map MapPlatB 063 MapPlatP 028 LotType Parcel Parcel 1 ManufName GOLDENWEST Year 1989 SerialNumber GW20CALCT12065A DecalNumber LAM9474 HCD 505865 SerialNumber GW20CALCT12065B HCD 505866

Value History (Part 1)									
Year	Reason Date		Mark	cet Value			Factored E	Base Year Value	
Teal	Reason Date	Land	Improvement	Living Improvement	Total	Land	Improvement	Living Improvement	Total
2016	Other 01/01/2016					\$58,611	\$37,857		\$96,468
2017	Other 01/01/2017					\$59,783	\$38,614		\$98,397
2018	Other 01/01/2018					\$60,978	\$39,386		\$100,364
2019	01/01/2019					\$62,197	\$40,173		\$102,370
2020	01/01/2020					\$63,440	\$40,976		\$104,416

	Value History (Part 2)										
Year	Year Restricted Value				Assessed Value			Penalty	Exemption	Net Taxable Value	
	Land	Improvement	Living Improvement	Total	Land	Improvement	Living Improvement	Total			
2016					\$58,611	\$37,857		\$96,468			\$96,468
2017					\$59,783	\$38,614		\$98,397			\$98,397
2018					\$60,978	\$39,386		\$100,364			\$100,364
2019					\$62,197	\$40,173		\$102,370			\$102,370
2020					\$63,440	\$40,976		\$104,416			\$104,416

Transfer History								
Doc #	Sales Price	Date	Vacant Land					
2007-0173111-RM	\$0	1/1/2007	False					
1999-0371846	\$0	8/19/1999	False					
1999-0371845	\$0	8/19/1999	False					
1999-0371844	\$0	8/19/1999	False					
1999-0371843	\$0	8/19/1999	False					
1999-0054792	\$0	2/10/1999	False					
1998-0060783	\$0	2/23/1998	False					
1989-0042025	\$25,000	2/9/1989	False					
1986-0303790	\$1,500	12/1/1986	False					
1984-0040132	\$33,500	2/28/1984	False					
1982-0163797	\$0	9/22/1982	False					
1981-0149033	\$23,550	8/6/1981	False					
1979-0015234-RM	\$0	4/12/1979	False					
1979-0062946	\$0	3/29/1979	False					

Features								
Code	Code Descr.	Year	Building	Size	Size Descr.	Units	Cond. Details	Percent
YARD IMPROVEMENT	Yard Improvement (RCN)	1970	300210013	2000.00	Replacement Cost New	N/A	0.00 Average	100.00
MISC STRUCT RCN	Miscellaneous Structure (RCN) [R]	0	300210013	4000.00	Replacement Cost New	N/A	0.00 Average	100.00

Land Details						
Primary Use	Land Type	Acres	Eff. Frontage	Eff. Depth		
Commercial	LandLine 01 / 300210013 / Commercial	2.49	0.00	0.00		

# **Goldenwest - Building Details**

Address 3080 WILSON AVE

Type Residential Use Zoned Commercial

Year Built 1989

Image: Sketch Image

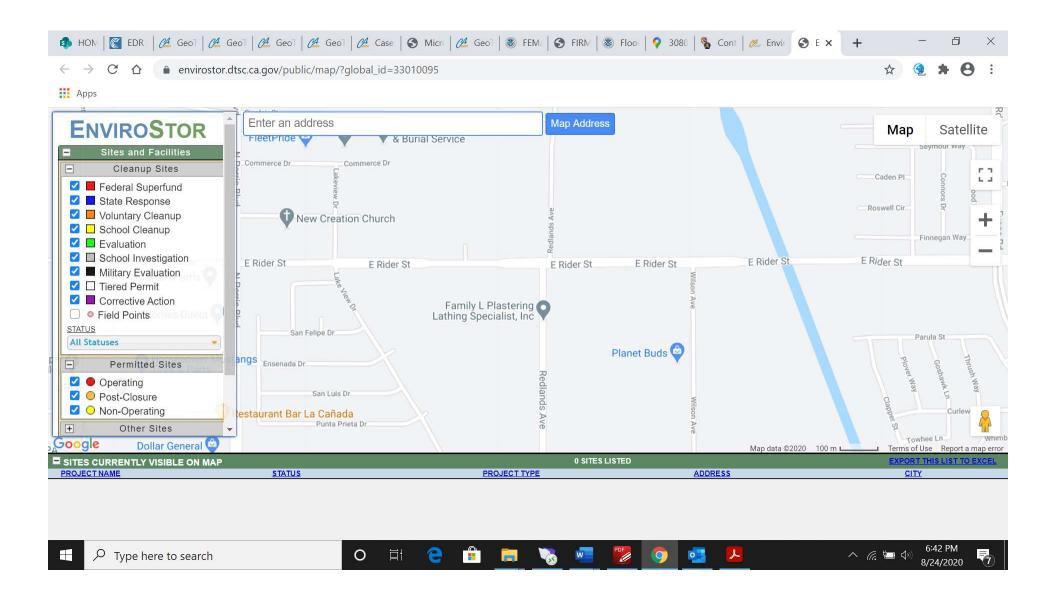
Structural Elements						
Use	Detail					
Basement	No Basement					
Bathroom Condition	Average					
Central Cooling	Yes					
Central Heating	Yes					
Foundation	Concrete					
Kitchen Condition	Average					
Lighting	Average					
Roof Cover	Rock/Composite					

	Floor A	reas		
Description	Level	Gross Area	Finished Area	Construction Type
Low-Rise Apartments, Motels & Residential Multiples (MS12)	Ground	0.00	0.00	Wood or Light Steel (D)

Unit Counts						
Units/Costs	Category	Description				
3	Bath Fixtures	Bathroom Fixtures				
1440	Building Additive	Heat and Cooling (Cost)				
1	MH Number of Units	Total MH Units				
2	Room Count	Bedroom				
1	Room Count	Dining Room				
1	Room Count	Family Room / Den				
1	Room Count	Bath - Full				
1	Room Count	Kitchen				
1	Room Count	Living Room				
1	Room Count	Utility Room				

Riverside County is not liable for erroneous or incomplete data. California Revenue and Taxation Code Sec.  $408.3 \ (d)$ 

Date Printed: 8/15/2020



CLOSE ✓

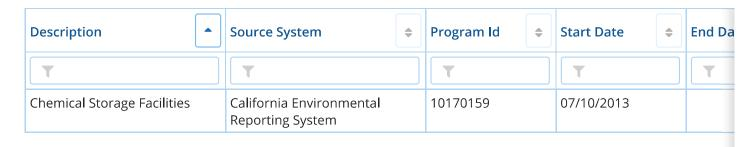
#### CalEPA Regulated Site Portal

# perris Close (2 sites) ★ ×

#### **SCE Bunker Substation**

3167 WILSON AVENUE PERRIS CA 92571

PROFILE REGULATORY PROGRAMS COMPLIANCE CHEMICALS



#### 

#### **≺** Close (2 sites)

#### **SCE Bunker Substation**

3167 WILSON AVENUE PERRIS CA 92571

PROFILE REGULATORY PROGRAMS COMPLIANCE CHEMICALS

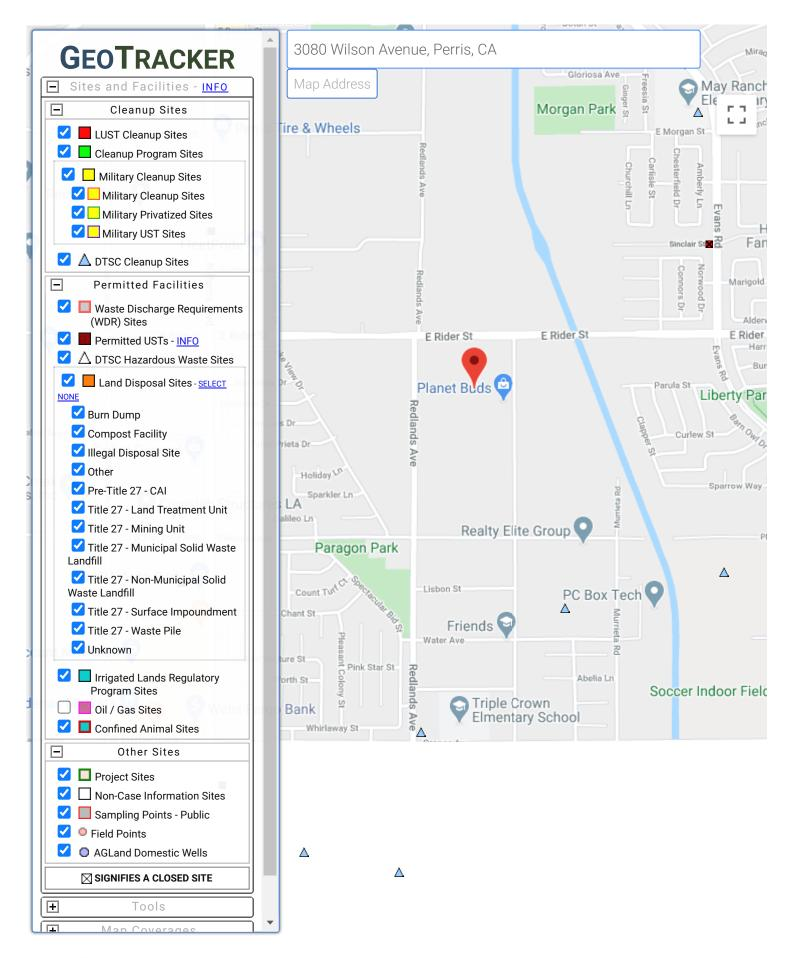
Chemical Storage

REPORTING PERIOD SUBMITTED ON 2018 05/09/2018

Chemicals

	Name	Max Daily Amount / Unit	Avg Daily Amour
	Y	Y	T
+	Sulfur Hexafluoride	0-2599 Cubic Feet	0-2599 Cubic Fee
+	Petroleum Distillates (Hydrotreated Light Naphthenic)	12000-59999 Gallons	12000-59999 Gal
+	Lead Acid Batteries	12-59 Gallons	12-59 Gallons







#### Thomas, Margaret

Margaret R. Thomas Senior Assessor

From: Records, RRU@CALFIRE < RRURecords@fire.ca.gov> Sent: Tuesday, August 18, 2020 8:43 AM To: Thomas, Margaret Ziegler, Caroline Cc: Subject: Re: Public Records Request - Riverside County Fire Good morning, As our previous response states, the Riverside County Fire Department does not have the environmental records you are looking for. I cannot tell you what any other offices may hold, you will have to contact them directly. Thank you, **CAL FIRE/Riverside County Fire Department Records & Investigations** Office: 951-943-4970 Fax: 951-657-5143 www.rvcfire.org | RRURecords@fire.ca.gov EMAIL CONFIDENTIALITY NOTICE: This email message, including any attachments, is intended for the sole viewing and use of the individual or entity to which it is addressed, and may contain confidential and privileged information, which is prohibited from disclosure. Any unauthorized review, use, disclosure, distribution, or the taking of any action in reliance on the information contained in this email, including attachments, is prohibited. If you are not the intended recipient, you are hereby notified that any dissemination or copy of this message, or any attachment, is strictly prohibited. If you have received a copy of this email in error, please notify the sender by reply email immediately, and remove all copies of the original message, including attachments, from your computer. From: Thomas, Margaret <mathomas@partneresi.com> Sent: Tuesday, August 18, 2020 8:41 AM To: Records, RRU@CALFIRE < RRURecords@fire.ca.gov> Cc: Ziegler, Caroline <cziegler@partneresi.com> Subject: RE: Public Records Request - Riverside County Fire Warning: this message is from an external user and should be treated with caution. Ok, thank you. Do you have a database where you can input an address or APN to search for any files? I have already contacted the County Env Health, but need to check with all local agencies for any potential records. The sites include the following: 3080 Wilson Avenue, Perris 92571 – APN 300-210-013 3130 Wilson Avenue, Perris 92571 – APN 300-210-012 3140 Wilson Avenue, Perris 92571 – APN 300-210-011 Vacant Land, Perris 92571 – APN 300-210-029 (SWC East Rider Street and Wilson Avenue). This parcel does not have a known address Thank you for your help Respectfully,

#### PARTNER ENGINEERING AND SCIENCE, INC. - CORPORATE OFFICE

2154 Torrance Boulevard, Suite 200, Torrance, CA 90501

T: Main 800-419-4923 | T: Direct 310-220-6191 | Cell: 310-927-5371

#### YOUR PARTNER - NATIONWIDE

Phase I ESAs/SBA | Phase II Subsurface Investigations | Remediation | Asbestos, Lead, & Radon Surveys | Property Condition Assessments | Seismic Evaluations | Geotechnical | ALTA Surveys | Structural Design



please consider the environment before printing this e-mail

From: Records, RRU@CALFIRE <RRURecords@fire.ca.gov>

Sent: Tuesday, August 18, 2020 8:35 AM

To: Thomas, Margaret <mathomas@partneresi.com> Cc: Ziegler, Caroline <cziegler@partneresi.com>

Subject: Re: Public Records Request - Riverside County Fire

#### Good morning,

Cal Fire/Riverside County Fire Department does not have the capabilities to provide the requested environmental records. Please contact the following:

**Environmental Resources Management Division** 3880 Lemon St., 2nd Floor Riverside, CA 92501 951-955-8980 or 951-955-8982

Hazardous Material Management Division (Business Plans/Right to Know/Waste Minimization/ Waste Generators/Underground Storage Tanks) 4065 County Circle Dr. Riverside, CA 92513 951-358-5055

Riverside County Code Enforcement 4080 Lemon St., 12th Floor Riverside, CA 92501 951-955-2004

Thank you,

**CAL FIRE/Riverside County Fire Department** 

Records & Investigations Office: 951-943-4970 Fax: 951-657-5143

www.rvcfire.org | RRURecords@fire.ca.gov

EMAIL CONFIDENTIALITY NOTICE: This email message, including any attachments, is intended for the sole viewing and use of the individual or entity to which it is addressed, and may contain confidential and privileged information, which is prohibited from disclosure. Any unauthorized review, use, disclosure, distribution, or the taking of any action in reliance on the information contained in this email, including attachments, is prohibited. If you are not the intended recipient, you are hereby notified that any dissemination or copy of this message, or any attachment, is strictly prohibited. If you have received a copy of this email in error, please notify the sender by reply email immediately, and remove all copies of the original message, including attachments, from your computer.

From: Thomas, Margaret <mathomas@partneresi.com>

Sent: Friday, August 14, 2020 6:18 PM

To: Burgo, Linda@CALFIRE < Linda. Burgo@fire.ca.gov> Cc: Ziegler, Caroline < cziegler@partneresi.com >

Subject: Public Records Request - Riverside County Fire

Warning: this message is from an external user and should be treated with caution.

Hello Linda,

I am doing an Environmental Site Assessment of four adjacent residential lots in Perris that are zoned for commercial uses, and I need to do a records search with your agency for any significant files pertaining to spills, dumping, incidents, hazardous materials, inspections, etc.

#### The sites include the following:

- 3080 Wilson Avenue, Perris 92571 APN 300-210-013
- 3130 Wilson Avenue, Perris 92571 APN 300-210-012
- 3140 Wilson Avenue, Perris 92571 APN 300-210-011
- Vacant Land, Perris 92571 APN 300-210-029 (SWC East Rider Street and Wilson Avenue). This parcel does not have a known address.

Thank you for any information you can provide.

Respectfully,

Margaret R. Thomas Senior Assessor

#### PARTNER ENGINEERING AND SCIENCE, INC. - CORPORATE OFFICE

2154 Torrance Boulevard, Suite 200, Torrance, CA 90501

T: Main 800-419-4923 | T: Direct 310-220-6191 | Cell: 310-927-5371

#### YOUR PARTNER - NATIONWIDE

Phase I ESAs/SBA I Phase II Subsurface Investigations I Remediation I Asbestos, Lead, & Radon Surveys I Property Condition Assessments | Seismic Evaluations | Geotechnical | ALTA Surveys | Structural Design



please consider the environment before printing this e-mail

# DEPARTMENT OF BUILDING & SAFETY

PERMIT NO.

2783

	PERRIS, CALIFORNIA		2100
CONSTRUCTION ESTIMATE	ELECTRICAL FEES	PLUMBING FEES	
IST FL. SQ. FT. @	NO.	NO.	
2ND FL SQ. FT. @			
POR. SOFT. @			
GAR. SQ. FT @	POLES		
CAR P. SQ. FT. Q	SIGNS TRANS AND /	DRAINAGE PIPING	
WALL SQ.FT @	TRANS, AND / OR T. CLK.	DRINKING FOUNTAIN	
ROOM ADD. SQ. FT. @	MOTOR H.P.	URINAL	-
AWNING SQ FT @	MOTOR H.P.	WATER PIPING	500
ESTIMATED VALUATION \$ 1500,00	MOTOR H.P.	FLOOR DRAIN	
MECHANICAL FEES	MOTOR H.P.	WATER SOFTENER	
VENTSYSTEM   FAN   EVAP COOL   HOOD	MOTOR H.P.	WASHER (AUTO) (DISH)	
APPLIANCE	FIXTURES	GARBAGE DISPOSAL	-
FURNACE UNIT WALL FLOOR SUSPENDED	OUTLETS	LAUNDRY TRAY	
AIR HANDLING UNIT O GAS PIPE  NATURAL  LP.G. OIL	SUB-PANEL	KITCHEN SINK	
		WATER CLOSET	_
APPLIANCE VENT	RANGE AND / OR OVEN	LAVATORY	2.00
INCINERATOR DOMESTIC   INDUS   COMM	WATER HEATER	SHOWER	
APPLIANCE VENT  INCINERATOR DOMESTIC   INDUS   COMM  HEATING SYSTEM   FORCED   GRAVITY	SPACE HEATER	BATH TUB	
SMOKE DETECTOR	CONSTRUCTION POLE	WATER HEATER	
FIRE PLACE	SERVICE ENTRANCE 500	SEWAGE DISPOSAL	1 27
PERMIT FEE	RESID 2½ SQ. FT	HOUSE SEWER	1000
	GARAGE 1½ SQ FT.	GAS PIPING	500
STRONG MOTION FEE   REN.   DBL   TOTAL FEES   MECHANIC	PERMIT FEE 3 00  CAL PLN CK FEE CONST. FEE ELI	PERMIT FEE	200
F S R LOT SIZE USE ZONE	JOB ADDRESS  JOB SHILLSON ANE.  USE OF BUILDING	Carrillo	907
STRONG MOTION FEE	MIH Sate 60X12		1/13/86
PLAN CHECK ISSUANCE FEE   5,50 FIRE ZONE 3	PERRIS DISTRICT F.C.	UNITS VALUATION 00	OFFICE
MECHANICAL FEE GROUP TYPE	249 acres in Pars. "D" 4/	PM 11930	2783
CONSTRUCTION FEE	306-380-016-5		O P E RIMIT
ELECTRICAL FEE SPEC INSP	BOND \$ BOND CASH PLAN FILE #	FINAL DATE INSPECTOR	aca
PLUMBING FEE 23	CITY OF PERRIS	PHONE 657-5115	ME)
TOTAL FEES \$46.50	THIS PERMIT SHALL BECOME VOID I DAYS. CESSATION OF WORK FOR 120		
CASH CHECK M.O. N.C. RECEIVED BY SEWAGE SYSTEM	BECOME VOID.  I HEREBY AGREE THAT ALL WORK IN DONE IN ACCORDANCE WITH THE ORDIN		
d) - T   H   P	STATE OF CALIFORNIA. I ALSO AGREE UPON MY EMPLOYEES. COMPLIANCE W	TO CARRY COMPENSATION IN	SURANCE
Must Mark ARMATION	COVERING CONTRACTORS IS ALSO GUA	ARANTEED.	
1) flat all couls.	OWNER CARLLES , M	CONTRACTOR	11
	ADDRESS DIADELA	ADDRESS	elder
	27913 Cottonwood are		
	Moren Caller Ca 9338	-	
	M85-9522 (MX)	TEL NO.	
	105-1000 (1PT)	LICENSE NO.	
Speediply * MCP * Parented	HEADQUARTERS Belalla		

# DEPARTMENT OF BUILDING & SAFETY CITY-DEPERIS

PERMIT NO.

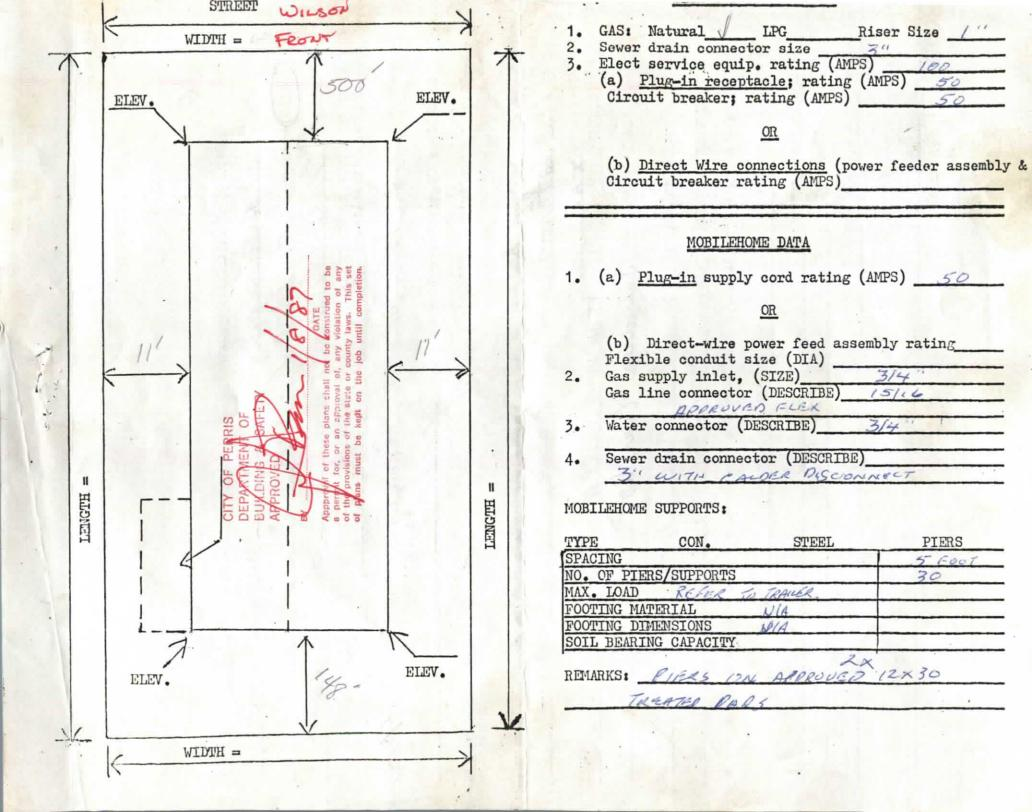
						PERRI	S, CALIFO	RNIA							fin l	10
	CONSTR	UCTION E	STIMA	TE			E	ECTRIC	CALFEE	S			PLUM	BING FEES		
1	ST FL	SQ. FT. 6	2			NO.						NO.				
. 2	ND FL	SO FT @	0													
F	OR	SO. FT @	0													
C	AR.	SO FF @	1	1			POLES									
C	AR P.	SQ. FT. @					SIGNS						DRAINAGE PIP	ING		
V	VALL	SQ FT 0	0				OR T. CL	AND/					DRINKING FOL	INTAIN		
F	OOM ADD.	SQ FT. 0	D				MOTOR		H.P.				LIRINAL			
A	WNING	SQ. FT @	0				MOTOR		HP				WATER PIPING		-5	70
	ESTIMATED VALUATION	ON S	15	100,0	10		MOTOR		HP				FLOOR DRAIN			
	MEC	CHANICAL	FEES				MOTOR		H.P.				WATER SOFTE	NER		
	VENTSYSTEM   FAN	EVAP. COO	∟ □ н	DOD			MOTOR		HP				WASHER (AL			
	APPLIANCE						FIXTURE	S					GARBAGE DISE			
	FURNACE UNIT WALL	FLOOR	SUSPE	ENDED			OUTLETS						LAUNDRY TRA			
>	AIR HANDLING UNIT						SUB-PAN						KITCHEN SINK			
ONLY	GAS PIPE   NATURAL	LPG [	OIL										WATER CLOSE			
	APPLIANCE VENT						RANGE A	ND/OR O	VEN				LAVATORY	-1		
5	INCINERATOR DOMESTIC	☐ INDUS	D COM	tM.			WATER		110111							
COMMERCIAL		RCED D G		1111.		+	SPACE H	in the second					SHOWER			
0	SMOKE DETECTOR								na i en				BATH TUB			
	FIRE PLACE					-		UCTION PO		-	00		WATER HEATE			
	PERMIT FEE				_	-		ENTRANC	ti.	~	EX EX		SEWAGE DISPO			4.0
	2 Little Park					-	RESID 2						HOUSE SEWER	2	10	00
						-		1½ SQ. FT			6.0		GAS PIPING		2	00
_	ONG MOTION FEE	Sell Test	T			1	PERMIT			0	50		PERMIT FEE		100	00
SIR	ONG MOTION FEE	REN. DBL	TOTAL	100	MECHANICA		LN CK FEE	-50	CONST. F	EE	ELE	C FEE	760	PLUMB FEE	20	197
_			16	4570				11				- 6	24.	- Cha	de	7
	SET BACK	LOT SIZE		USE ZON	F /	JOB AI	DDRESS	111		11		OWN	IER	200		
F	S R			1	1-1	O.	10	FREE	70	77	-	-	11211	110		
						USE O	FBUILDING	3		-6.	201				DAT	
ST	RONG MOTION FEE					11	1/11	de	to	ax)	1				177	2/1
	and the same of th		50	FIRE ZON		COMM			Di	STRICT	F.C.		JNITS VALI	JATION /	OFF	CE
PL	AN CHECK ISSUANCE FEE	111		OI IF OLD	3		PER							1500.		
				CHECKE	DBT	LEGAL	DESCRIPT	ION	1. 9	2.4	1		· time	PERMIT	NUMBER	100
ME	CHANICAL FEE	_		GROUE	TYPE	12.77	Wills	211	1000	0.0	41	1/1/	1180	4	210	15
-	INSTRUCTION FEE			GHOUR	t. Tittle:		- A.		70		-			SUPP. TO	PERMIT	
	INSTRUCTION FEE		200	SPE	C. INSP.		216	2 3	7 -1	160	2					
E	ECTRICAL FEE	8	50			BOND	\$	BOND	CASH PL	AN FILE			FINAL DATE	INSPECTOR		
EL	ECTRICALFEE	2 2	F115	PLAN	CHECKER									me.	ary	
DI	JMBING FEE	23	Par					CITY	OF P	FRR	15 .	PH	ONE 65	7-5115	116	7
FL	JMBING FEE	1										2.33	OIAL 05	7 3113	PPC	1
	TOTAL FEES	\$40	50	7		1	THIS PER	MIT SH	ALL BEC	OME V	OID IF	WOF	K IS NOT CO	OMMENCED '	WITHIN	1 60
_		170					S. CESS OME VO		OF WOR	V FOR	120		ALL ALS	O CAUSE P	ERMIT	TO
	ASH CHECK	M.		SYSTEM	N.C	-	HEREBY		0/				ON WITH	THIS PERMI	T WILL	BE
			MADE	JOJEM			TE OF C		26				THE CIT	Y OF PERRIS	AND	THE
	T		-	P		UPO	N MY EN	11 -					F THE S	STATE OF CA	LIFOR	NIA
	het Myest a	FORMATION	V /			cov	ERING C	4	SK							
13	JET // YELT CL	LLC	cal	-		OWNER	1//7	10	-1	,11	00	7	R		_	
1 1						1200		V	1116	150			1000	1/10	11	
						ADDRE	SS S						OCCU	areas is	166	Charles .
						200	V = 71									
						11/1	1211	Mer de	H FFA	11	1					
						1000		1								
						741	110	1111	160	10				1		
						TEL NO	D.	-	1			TEL	NO.	1		
						17	8-1	40 000		The state of				1		
	1							1 1	2.7	Jan 1		1				
								10 T	- 4	ry		LICEN	ISE NO			
						1		01	- 3	ry		LICEN	ISE NO.			

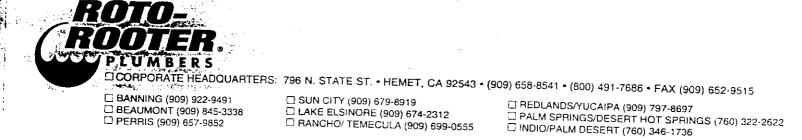
NO	OPERATION	DATE	INSPECTOR	NO	OPERATION	DATE	INSPECTOR
	BUILDING A	PPROVALS			MECHANIC	CAL APPROVALS	·
l	Set Back			33	Ventilation System		
2	FTGS & FRMS	<u> </u>		34	Plenums & Ducts		
3	Steer			35	Louvace Compart.		
	Grant Brocks			36	Inlets & Outlets		
٠,	Bond Beams			37	Combustion Aa		
6	Poof Dork		• "	38	Compressor		
7	France			39	Appl Clearance		
8	Verits			40	Fire Damp e	1	
- · · · · · · · · · · · · · · · · · · ·	Garage Fire Wal-			41	Smake Demotion Device		
10				42	Cenimer, ia Hood		
	Exterior Lath			43	Fir al		
. 2 - 3	Internal hath	•		. 47.54	PROGR	ESS CHECKS	4.4
13	Esenar Grade			<u> </u>		//	///2
14	Final		*····	16	NOT READY	1/9/87	H. Jenny
						· / /	/
					· ·	•	
	Awrense			` <b> </b>			
	PLUMBING .	APPROVALS	<b>.</b>	<b>-</b>			
1.5	Ground Plumb	1/2/07		7			
17.	Vores Espany	7 70 -	ļ				
17	Roaigh Panis			1	<del>.</del>		•
18	Vents						
 19	Sewage Disposal			┧			
20	Service	Malos	<del> </del>	7			
2!	Water Heater	4718		†	<u> </u>		
22	Water Softener						
- 11.2 . - 23	Water Service	. /	///			•	
24	Coas Test	1/2/27	1/1/2		'		
245		1701					
				1			
			<u> </u>				
	FLECTRICAL	APPROVALS			Tonk p <sub>1</sub> .	L. Leve	··· <del>- ·</del>
	T			<del> </del>	Tonk Pr	1, 1000	
26	Power Pole Conduct	-	01		QEMED NICE	OSAL LOCATION	V
. 27 	Conduit Service Entrance	lular	(1.1/2-	7	DENATURE ENDIN	S.AL LOCATION	<u>,                                      </u>
28	Service Entrance	117001	June -				j
29	Wiring	+		-			F
30	Fixtures Service		,,,	1	B		R
31		и		<b>-1</b>	A C		0
32	Final				ĸ		\\ \tau_{\pi}
				-			1
		<del> </del>		-			
		l	1	1			

# DEPARTMENT OF BUILDING AND SAFETY CITY OF PERRIS

#### MOBILEHOME INSTALLATION APPLICATION

TRAILER PARK			DISTRICT NO.	
INDIVIDUAL LOT				
Name of Park Not	apply			
Address Mot C	epply	7.40	Telephone #	6
Owner Agent - France	SCO CASS	illa		
Address 3080 Wil	lson st.		Space #	-0-
Mobilehome Installer		Cally	lla (Jery)	
Address 3080 Will	1	0	Telephone # 2	943 9481
Installers Contractor's Li			125/2	
Date of Manufacture of Mob			/2" Length	60
				(Less Hitch)
New Relocate	lanufacturer			
Model Floatrood S	State Insignia:	U-unit	X-un:	it
Serial No. X A A U 3065 APPLICANT (Print Name):	FRANCISCO (	Parrille	2	
APPLICANT (Signature): In	amusio La	willo		
PARK OWNER/MANAGER (Print	Name):	not i	apply	NIX I
PARK OWNER/MANAGER (Signa				A 1 3 1
******	*****	* * * * *	* * * * * * * * * * * * * * * * * * *	* * * * * *
COMMUNITY	ZONE		CASE #	
LEGAL DESCRIPTION				1.1848
		6 1		
SETBACKS: Front	Side		Rear	
DATE	SIGNATURE OF LANI	USE OFFIC	IAL	





October 19, 2001

Jesus Medina 3080 Wilson Rd Perris, CA. 92571

To Whom It May Concern:

Mike Burbank, Manager Roto Rooter, went out to the above address to determine if the property was on a septic system or on city sewer. After inspection it was determined that this property is on city sewer.

If you have any questions or concerns regarding this matter I can be contacted at (800) 491-7686.

Sincerely,

Mike Burbank
Manager

Mike Burbank

Mike Burbank

Mike Burbank

#### RECEIPT

RECEIPT NUMBER: R01001119

APD #:

TYPE: DEMOLITION PERMIT

APD #: 01-00699 SITE ADDRESS: 3080 WILSON AV PERR

OWNER:

VAQUERO MARIA

DEMO OF EXISTING MOBILE HOMES (2) DESCRIPTION:

TRANSACTION DATE: 09/17/2001 TOTAL PAYMENT: 102.45

TRANSACTION LIST:

Method Description Type Amount 

Payment Check 1770

ACCOUNT ITEM LIST:

Item# Description Account Code Tot Fee Paid Prv. Pmts Cur. Pmts Balance 4259 DATA PROCESSING 01-4259 8.45 8.45 .00 8.45 4437 BLDG INSPECTION 01-4437 94.00 94.00 .00 94.00 .00 .00

CS

ISSUED BY: COUNTER

DATE: 09/17/2001

04:46 PM





# **CITY OF PERRIS**

DEPARTMENT OF PLANNING AND COMMUNITY DEVELOPMENT BUILDING AND SAFETY DIVISION

101 N. D' STREET, PERRIS, CA 92570-2200 TEL.: (909) 943-5003 FAX: (909) 943-3293

V# 1770

# BUILDING PERMIT APPLICATION


		10
PROJECT	PERMIT NO	
INFORMATION	01-60	0699
Site Address: 3080	Wilson Aug	
Property Owner: Mo	ria vaquer	0
Address: 3.7 > W	Sandacing	0
Address: 332 W	State: C	a Zip: 92520
Phone: (907) 652	- 4882	
Job Description:	EMO	M-H (2)
		C
Applicant: MARIA V	AQUERO	
Address: 337 w.	San Jacinto	av.
Address: 337 W City: PERRIS	State: CA	L. Zip: 92570
Phone: 909 65	74882	
Contractor: OWNER Address: Same As A City:	/ BUILDER	
Address: Same As A	bovE	
City:	State:	Zip:
Phone:		
Business License:	Contractor's I	_icense:

	/-	CORI	RECT ALL VIOLATIONS	WITHIN
CITY OF PERRIS	( 🔀		☐ 30 DAYS√Z PLEAS	E CALL
NOTICE OF VIOLATION			943-5003 X <u>23</u>	<u>s</u>
CORRECTION NOTICE (P.M.C. CI	:hanter 1 1	18) CASE	NO CHILLE	1
, <u> </u>		Torus of h		
DATE: TIME: 0 3 0 2 9 9 1 3 2	- 1 1	END T		4
NAME: (FIRST, MIDDLE, LAST)				ľ
ADDRESS: CUPA ISCAT				
3080 WILSON AVE				
CITY:		STATE:	ZIP CODE:	
teers		CA.	9257/	
DRIVER'S LICENSE NUMBER STATE: CLASS: C	DATE OF 9	IRTH-	i JUVENILE (TELEPHO	ONE NO 1
	07	075	DN: (SCARS, TATOOS, ETC.)	
M Bay BL 5.3 136 12	7/			
LOCATION OF OCCURRENCE:			N/W COR. N/E COR. FRON	T OF
8-6				ss from
BOSO WILSON AVE			(CIRCLE ONE IF APPLICAB	LE)
MUNICIPAL	L CODE	VIOLATION	S	
VIOLATION F	FINES	, —	VIOLATION	FINES
1 5.04.010 BUSINESS LICENSE REQUIRED	11	12.12.010 E	NCROACHMENT WITHOUT PERMI	T
2 5.24.030 PLACING HANDBILLS ON VEHICLE	12	14.04.060	LLEGAL WATER CONNECTION	$\perp$
3 5.32.020 YARD SALE PERMIT REQUIRED	13	14 16.010	LLEGAL DISCHARGE OF SEWAGE	
4 7.06.030(A-2) EXPIRED PERMIT	14		-12) VIOLATION OF BUILDING COD	E
5 7.06.030(A-3) ACCESSIBLE STRUCTURE	15	16.12.220 FA	ILURE TO COMPLY W/ BZA ORDER	<u> </u>
6 7.06.030(B) ACCUMULATION OF WEEDS	16	<del>_</del>	LLEGAL CONSTRUCTION	ļ
7 7.06.030(E-1) TRASH AND DEBRIS	17	X 7.05	PnC	$\perp$
8 7.06.030(E-2) ABAN/DISCARDED OBJECTS	18	PROPE	RAY MAINT.	140
9 7.06.030(H) TRASH CONTAINERS VISIBLE	19			
10 7.18.020 HEALTH PERMIT REQUIRED	20			
		- 121	N'	,
SIGNATURE:	==Z\V.	X Juns	Kuppe we	
BEMARKS			7 7	
			7 7	

FIGURE TO COMPY WILL RESULT IN ROLLED

ABANETET:
CITY ENFORCEMENT
OFFICIAL'S SIGNATURE: (-) A MADNING! THIS NOTICE HAS BEEN ISSUED FOR THE PURPOSE OF

THIS NOTICE IS A WARNING! THIS NOTICE HAS BEEN ISSUED FOR THE PURPOSE OF WARNING THE RECIPIENT THAT THE CONDITIONS EXISTING UPON THE AFFECTED PROPERTY OR ACTIONS TAKEN BY THE RECIPIENT CONSTITUTE A VIOLATION OF THE CITY OF PERRIS MUNICIPAL CODE. THIS NOTICE MAY BE FOLLOWFD BY AN ADMINISTRATIVE CITATION WITH FINES IMPOSED EQUAL TO THOSE MARKED ABOVE WITHIN THE VIOLATION LIST SHOULD THE VIOLATIONS, CONTINUE. ALL VIOLATIONS MUST BE CORRECTED WITHIN THE TIME INDICATED AT THE TOP OF THIS WARNING NOTICE. COMPLIANCE MUST BE VERIFIED BY THE CODE ENFORCEMENT DIVISION. FOR MORE INFORMATION CONCERNING THIS NOTICE CONTACT THE CITY OF PERRIS CODE ENFORCEMENT DIVISION AT 155 E 4TH ST. SUITE 110 PERRIS CA 92570, 909-943-5003.



# CITY OF PERRIS

#### DEPARTMENT OF PLANNING AND COMMUNITY DEVELOPMENT

101 NORTH 'D' STREET, PERRIS, CA 92570-2200 TEL.: (909) 943-5003 FAX: (909) 943-3293

OLIVIA GUTIERREZ, DIRECTOR

April 20, 1999

Mr. David Bybee 5322 Centinela Avenue Los Angeles, CA 90066-6908

Mr. Bybee per our discussion on Monday, April 19, 1999, I agreed to provide you with a detailed description of the existing code violations regarding your property located at 3080 Wilson. In order for the property to meet compliance standards, the following problems must be corrected:

1.) P.MC. 7.06.03 A-1: Clean and remove trash, rubbish, and debris.

2.) P.M.C.7.06.03 A-2: Abandoned discarded machines household items, and appliances.

3.) P.M.C.7.08.150: Overgrowth of weeds and other vegetation.

4.) P.M.C.7.30.150: Abandoned vehicles.

5.) P.M.C.16.12.020 D8: Both Mobil homes are unsafe for habitation due to electrical and sewage problems, the one to the rear must

electrical and sewage problems, the one to the rear must

be removed.


If you have any further questions, please do not hesitate to contact me at 909-943-5003 Ext.231.

Sincerely,

Ralph G. Jenkins

Code Enforcement Officer I

Enclosure



## DEPARTMENT OF PLANNING AND COMMUNITY DEVELOPMENT BUILDING AND SAFETY DIVISION

101 NORTH 'D' STREET PERRIS, CA 92570-2200 TEL.: (909) 943-5003 FAX: (909) 943-3293

OLIVIA GUTIERREZ, DIRECTOR

### INSPECTION REPORT

INSPECTOR:

Rich Johnston, Building Inspector II M

DATE:

March 3, 1999

LOCATION:

3080 Wilson Avenue

Code Enforcement Officer Greg Lee requested that I come to this site because of health and safety issues.

Upon arriving at the location I found two singlewide mobile homes both with raw sewage leaking onto the ground from broken sewer pipes. Water pipes are also leaking from both units. I asked the occupant if I could look into a shed type structure attached to the rear of the mobile home, to the front of the property. He indicated he didn't want me to look into this structure. Mr. Lee asked the occupant what was inside and he responded that it was paint. There were open electrical wires, at this location, which Mr. Lee said creates a fire hazard. The occupant indicated for us to check it out and at that point a meth-lab was discovered.

The HAZMAT, County Fire Department and Perris Police were called to the site. The occupant was taken into custody. He indicated that the drug cooker lives on Rider Street, on the right in a mobile home, with all the vehicles. The mobile home at the rear of the property is where they manufacture the drugs. The mobile home is rusting and has water leaks throughout with open electric wiring (Ref photos).

RJ:kw

## NOTICE OF IMMEDIATE EVACUATION

# **DANGER** DO NOT ENTER

UNSAFE TO OCCUPY
BY ORDER OF THE BUILDING DIVISION OF THE CITY OF PERRIS PLANNING AND COMMUNITY DEVELOPMENT DEPARTMENT
BUILDING OFFICIAL: Charles Ray
PROPERTY ADDRESS: 3080 WILSON AVE ASSESSORS PARCEL NO. 306-380-016
This Structure is in violation of the following City of Perris Municipal Codes Section:
16.12.020 (D-12) PMC - Violation of city codes 16.12.020 (D-16) PMC - FIRE HAZARD 16.12.020 (D-15) PMC - Insufficient sanitation facilities
The City of Perris Building Official, in accordance with Section 16.12.080 of Perris Municipal Code Ordinance No. 929, has found this structure to be imminently dangerous and is HEREBY ordering the IMMEDIATE EVACUATION of this structure.
This notice shall remain posted until the required repairs, demolition or removal is completed and shall not be removed without written permission of the Building Official and no person or persons shall enter this building except for the purpose of making the required repairs or of demolishing this structure.
<b>No person</b> shall remain in or enter any building, which has been so posted, except that entry may be made to repair, demolish or remove such structure. No person shall remove or deface any such notice so posted until the required repairs, demolition or removal have been completed.
*ANY PERSON VIOLATING THIS SECTION IS GUILTY OF A MISDEMEANOR*
For further information contact the City of Perris Code Enforcement Division at Area Code 909-943-5003.
Date Posted: 3-2-99 Time Posted: (445 Initials: WL



## DEPARTMENT OF PLANNING AND COMMUNITY DEVELOPMENT BUILDING AND SAFETY DIVISION

155 EAST 4<sup>TH</sup> STREET, SUITE 110, PERRIS, CA 92570-2200 TEL.: (909) 943-5003 FAX: (909) 943-3293

OLIVIA GUTIERREZ, DIRECTOR

March 2, 1999

Southern California Edison 26100 Menifee Rd Romoland CA 92585

RE: Request to Discontinue Service

After conducting a recent inspection of 3080 Wilson Avenue, the City of Perris Building Division found code violations and a meth lab, which we feel constitute a safety hazard. We are requesting the service to be discontinued immediately. Thank you for your time and cooperation in this matter.

Sincerely,

Olivia Gutierrez Director of Planning and Community Development

Charles Ray Building Official

Parlem Po


CR:kw


S:\Building\FORMS\DISCONTINUE SCE.doc


# **Perris Inspection Form**

## FILE # <u>990233</u>


		WEEDS	TRASH 🗸	
PARCEL -	306 380 016 5			RUN MAP #
OWNER -	Bybee Helen L Trustee	;Bybce Basil L Trus		THOMAS BROS - 777 J4
MAIL ADDRESS -	6529 Riverside Ave #1	50		PHONE -
	Riverside	CA 92506		
	2000 1171	D 1- 02571		
SITE ADDRESS -		Ave Perris 92571	No. of the Control of	
LOCATION OF HA	AZARD - 3080 Wilson	Ave Pellis 92571		
ABATEMENT		Please remove all trash Vilson Ave Perris CA	rubbish and debris	from property located at 3080
	<u>-</u>	THIS OF THE STATE	RANGE	TRAILER NEWS to
			, , , , , ,	The Removed
CONTACT LC	to cooperate but th	e tenants have said they w copy of notice to both tena	ill not let him on the prop	sd.Spoke with Mr. Bybee who would like erty. I talked with Kenny and will have end me a letter fron attorney that he is
306 380 016 PARCEL	<u>5</u>			
FARGEL				
COMPLAINA	NT CONTACT LOG -			
INSDECTOR	NOTES: Complaint f	rom City		
INSPECTOR	NOTES: Complaine	ion city		
				11 (11 (2)
COURTESY LETT	TER SENT -			NCE - 11/11/33
COMPLAINT REC		·	EXTENSION	UNTIL - 3/12/99
FIRST INSPECTI	on - <u>2/18/99</u>			
COURTESY NOT	ICE SENT -		ASSIGNED	TO ABATEMENT -
COMPLAINT RES	SPONCE SENT	<del></del>	BILL SENT -	
REINSPECTION -			FINAL BILL	SENT
	ENT - 2/18/99		PAID -	
FINAL INSPECTION	- NC		LIEN PLACE	D -
C1 ' d			207.200	017.5
Shirl INSPECTORS NA	AME		306 380 ( PARCEL	010.5























# **City of Perris**

MOBILE HOME PERMIT
Permit No: 01-00700

### 101 NORTH "D" STREET, PERRIS, CALIFORNIA 92570-1998 • (909) 943-5003 • FAX (909) 943-3293

Issued: 09/17/2001 Job Address: 3080 WILSON AV PERR 03/16/2002 Parcel No: 306380016 Expires: VACIFERO MARTA Applicant: Owner: VAQUERO MARIA 3080 WILSON AV PERRIS 92570 INSTALL MOBILE HOME Description: Valuation: Occupancy Factor Sq Feet Totals \$0.00\* FEE SUMMARY Dev Fees-Community Fac \$0.00 \$23,00 Building \$0.00 \$20.00 Police Plan Check \$0.00 \$7.00 Fire Strong Motion : \$0.00 \$58.25 Parks/Rec Electrical \$0.00 Library Mechanical \$0.00 \$0.00 Streets Plumbing \$140.60 \$0.00 Master Drainage Fees \$8,45 Data Proc. Fee \$0.00 \$0.00 Stephens Kangaroo Rat Investigation Add'l Inspect \$0.00 5257.30 Total Calculated Fee \$0.00 Additional Fees \$257.30 Total Permit Fees \$257.30 Total Payments \$0.00 BALANCE DUE 1-11-02

This permit becomes null and void if work or construction is not commenced within 180 days, or if construction or work is suspended or abandoned for a period of 180 days at anytime after work is commenced. I hereby certify that I have read and examined this application and know the same to be true and correct. All provisions of laws and ordinances governing this type of work will be complied with whether specified herein or not. The granting of a permit does not presume to give authority to violate or cancel the provisions of any other state or local law regulating construction or the performance of construction.

CERTIFICATE OF EXCEPTION FROM WORKERS' COMPENSATION INSURANCE  This section read not be completed fill in pounds for one munder delang \$500 of rises, '					
Contributed to the performance of the work for which this permit is assued, I shall not employ any person is any mainter so as to decome subject to the work Compensation Law of Cilibrians.    Date		CERTIFICATE OF EXEMPTION FROM	WORKERS'	COMPENSATION INSURANCE	TRALE
Date Applicant Signature  NOTICE TO APPLICANT, It, after making this Certificate of Exemption, you should become subject to Workers' Compensation provisions of the Lubor Code, make fortified to provisions of the period state of the work for which this permit is issued (Sec. 3097, Civ. C.).  Lender's Name  Lander's Address  Lender's Compensation of Address Address  Lender's Compensation of Address  Lende	I certify th	at in the performance of the work for which this permit is issued, I s	(\$100) or less). shall not emplo	y any person in any manner so as to become subje-	ct to the Workers'
NOTICE TO APPLICATE, It, after making this certificate of Exercition, you should become subject to Workers' Compensation provisions of the Labor Code.  CONSTRUCTION LENDING AGENCY  I herby affirm that there is a construction lending agency for the performance of the work for which this permit is issued (Sec. 3097, Clv. C.).  Lander's Name  Londer's Address  Londer's Add					
The part with comply with such provisions or this parmit shall be deemed revoked.  Construction Lendor's Address  Landor's Address  Londy aftern that there is a construction lending agency for the performance of the work for which this parmit is issued (Sec. 3097, Civ. C.).  Landor's Address  Londy that I have read his application and state that the information contained herein is correct. Lagree to comply with all City ordinances and State laws relic to building construction, and hereby authorized representatives of fine City to enter upon the above-mentioned property for inspection purposes.  Signature of Applicant or Agent  HAZARDOUS MATERIAL OR A MINTURE CONTAINING A NO.  NO.  NO.  NO.  NO.  NO.  NO.  NO.					
Therby affirm that there is a construction fending agency for the performance of this work for which this permit is issued (Sec. 3097, Civ. C.).  Lender's Address  Lender's Lender's Address  Lender's L	NOTICE must fort	with comply with such provisions or this permit shall be deemed re-	voked.		Labor Code, you
Lender's Name  Londer's Address  Londer's Address  Londer's Address  Londer's Address  Londer's Address  Coretly that In hew read this application and state that the information contained herein is correct. I agree to comply with all City ordinances and State laws related to building construction, and hereby authorized representatives of this City to enter upon the above-mentioned property for inspection purposes.  Signature of Applicant or Agent  Date  HAZARDOUS MATERIAL OR A MIXTURE GONTAINING A MIXTURE GO					
Lender's Address  Lordy that I have read this application and state that the information contained haven is cornect. I agree to comply with all City ordinances and State lass related to building construction, and nereby euthorized representatives of this City to enter upon the above-mentioned property for respection purposes.    VES			of the work for	which this permit is issued (Sec. 3097, Civ. C.).	
Territy that I neve read this application and state that the information contained herein is correct. I agree to comply with all City cordinances and State have read to building construction, and hereby authorized representatives of this City to enter upon the above-mentioned property for inspection purposes.    Signature of Applicant or Agent   Date					
Signature of Applicant or Agent Date  HAZARDOUS MATERIAL OR A MIXTURE CONTAINING A DO THE HAZARDOUS MATERIAL OR A MIXTURE CONTAINING A DO THE HAZARDOUS MATERIAL OR A MIXTURE CONTAINING A DO THE HAZARDOUS MATERIAL OR A MIXTURE CONTAINING A DO THE HAZARDOUS MATERIAL OR A MIXTURE CONTAINING A DO THE HAZARDOUS MATERIAL OR A MIXTURE CONTAINING A DO THE HAZARDOUS MATERIAL OR A MIXTURE CONTAINING A DO THE HAZARDOUS MATERIAL OR A MIXTURE CONTAINING A DO THE HAZARDOUS MATERIAL OR A MIXTURE CONTAINING A DO THE HAZARDOUS MATERIAL OR A MIXTURE STATE OF CALIFORNIA TOO AMOUNTS SPECIFIED ON THE HAZARDOUS MATERIAL SPECIFIED ON THE APPLICANT OR CONTROL OF THE SOLOND PERMITTING CHECKLIST. TO CONTROL OF THE SOLOND PERMITTING CHECKLIST. AND CHECKLIST CONTROL OF THE SOLOND PERMITTING CHECKLIST. AND CHECKLIST CONTROL OF THE SOLOND PERMITTING CHECKLIST. AND CHECKLIST CHECKLIST. AND CHECKLIST. CHECKLIST. AND			and becoming in such	and I some to comply with all Olivi prelinances and S	State laur mietina
WILL THE APPLICANT OR FUTURE BUILDING OCCUPANT HANDLE  NO MAZARDOUS MATERIAL OR A MIXTURE CONTAINING A MODIFIED FACILITY BEW 1000 FEET OF THE OUTER BOUNDARY OF A SCHOOL?  NO MAZARDOUS MATERIAL EQUAL TO OR GREATER THAN THE MISTORY OF THE APPLICANT OR THE MISTORY OF THE APPLICANT OR THE MISTORY OF THE APPLICANT OR MINISTREE THAN THE MISTORY OF THE APPLIC	to bullding	g construction, and hereby authorized representatives of this City to	enter upon the	a above-mentioned property for inspection purposes	ide laws relating
WILL THE APPLICANT OR FUTURE BUILDING OCCUPANT HANDLE  NO MAZARDOUS MATERIAL OR A MIXTURE CONTAINING A MAZARDOUS MATERIAL OR A MIXTURE CONTAINING A MAZARDOUS MATERIAL EQUAL TO OR GREATER THAN THE MAZARDOUS MATERIAL SUBJECT OF THE DIFFERENCE OF THE APPLICANT MAZARDOUS MATERIAL SUBJECT OR SESSE, 25533, AND 25534 CONCER MAZARDOUS MATERIAL SUBJECT OR GREATER THAN THE MAZARDOUS MATERIAL SUBJECT					
WILL THE APPLICANT OR FUTURE BUILDING OCCUPANT HANDLE NAZARDOUS MATERIAL. OR A MIXTURE CONTAINING A NEFORMATION GUIDE? WILL THE INTENDED USE OF THE BUILDING BY THE APPLICANT OR FUTURE BUILDING OCCUPANT REQUIRE A PERMIT FOR NO CHECKLIST FOR GUIDELINES. ON ON OUTPUT MANAGEMENT DISTRICT (SCACIMD)? SEE PERMITTING CHECKLIST FOR GUIDELINES. PRIMT NAME  WORKERS' COMPENSATION DECLARATION Thereby affirm under penalty of perjury one of the following declarations:  In have and will maintain a certificate of consent to self-insure for workers' compensation, as provided for by Section 3700 of the Labor Code, for the performance of the work for which this permit is issued. In have and will maintain a certificate of consent to self-insure for workers' compensation, as provided for by Section 3700 of the Labor Code, for the performance of the work for which this permit is issued. In the work and will maintain a certificate of consent to self-insure for workers' compensation, as provided for by Section 3700 of the Labor Code, for the performance of the work for which this permit is issued. In the performance of the work for which this permit is leased, I shall not employ any person in any manner so as its become subject to the workers' compensation insure of California, and agree that if I should become subject to the workers' compensation provisions of Section 3700 of the Labor Code, I shall forth comply with those provisions.  Date:  WILL THE PROPOSED BUILDING ON MODERA OF THE PROPOSED BUILDING ON THE PROPOSED BUILDING ON THE PROPOSED BUILDING ON THE ABOR CODE, INTEREST, AND ATTORNEYS PEEB.  DATE OF THE LABOR CODE, INTEREST, AND ATTORNEYS PEEB.  ADDITION TO THE COST ON PERSON OF THE LABOR CODE, INTEREST, AND ATTORNEYS PEEB.  OWNER-BUILDER DECLARATION  The Declarations below are mandated by the State of California under Section 1982s and Section				Signature of Applicant or Agent	Date
YES   MAZAROUS MATERIAL OR A MIXTURE CONTAINING A MOUNTS SPECIFIED ON THE HAZAROUS MATERIALS   MACRADUS MATERIALS REPORTING		HAZARDOUS MA			
WILL THE INTERDED USE OF THE BUILDING BY THE APPLICANT ON CONSTRUCTION OR MODIFICATION FROM THE SCUTT ACADEMY ON CONSTRUCTION OR MODIFICATION FROM THE SCUTT CONTROL THE SCUTT		HAZARDOUS MATERIAL OR A MIXTURE CONTAINING A HAZARDOUS MATERIAL EQUAL TO OR GREATER THAN THE AMOUNTS SPECIFIED ON THE HAZARDOUS MATERIALS	□NO	1000 FEET OF THE OUTER BOUNDARY OF A S	ORMATION GUIDE
PRINT NAME  WORKERS' COMPENSATION DECLARATION  Thereby affirm under penalty of perjury one of the following declarations:  I have and will maintain a certificate of consent to self-insure for workers' compensation, as provided for by Section 3700 of the Labor Code, for the performance of the work for which this period of the work for which this period insurance, as required by Section 3700 of the Labor Code, for the performance of the work for which this period is issued. My workers' compensation insurance carrier and policy number are.  Carrier  Policy Number  (This section need not be completed if the permit is for on e hundred dollars (\$100) or less).  I certify that in the performance of the work for which this permit is issued, Ishall not employ any person in any manner so as to become subject to the work compensation insurance larger that if I should become subject to the work compensation insert California, and agree that if I should become subject to the workers' compensation provisions of Section 3700 of the Labor Code, I shall forth comply with those provisions.  Applicant:  WARNING: FAILURE TO SECURE WORKERS' COMPENSATION COVERAGE IS UNLAWFUL, AND SHALL SUBJECT AN EMPLOYER TO CRIMINAL PENALTIES, CYLL FINES UP TO ONE HUNDRED THOUSAND DOLLARS (\$100,000), IN ADDITION TO THE COST OF COMPENSATION, DAMAGES AS PROVIDED FOI SECTION 370s OF THE LABOR CODE, INTEREST, AND ATTORNEY'S FEES.  The Declarations below are mandated by the State of California under Section 19825 and Section 19826 of the Health and Safety Code.  LICENSED CONTRACTORS DECLARATION  Thereby affirm that I am licensed under provisions of Chapter 9 (commencing with Section 7000) of Division 3 of the Business and Professions Code, and my lice is in full force and effect.  LICENSED CONTRACTORS DECLARATION  Thereby affirm that I am exempt from the Contractor's License Law for the following reason (Sec. 7031.5 Business and Professions Code, any city or Country we requires a permit to construct, after, improve, demolish, or repair nay structure, pr		OR FUTURE BUILDING OCCUPANT REQUIRE A PERMIT FOR CONSTRUCTION OR MODIFICATION FROM THE SOUTH COAST AIR QUALITY MANAGEMENT DISTRICT (SCAOMD)? SEE PERMITTING		REQUIREMENTS UNDER THE STATE OF CALIFO SAFETY CODE, SECTION 25505, 25533, AND 25 HAZARDOUS MATERIALS REPORTING.	ORNIA HEALTH AND
WORKER's COMPENSATION DECLARATION  Thereby affirm under penalty of perjury one of the following declarations:  It have and will maintain a certificate of consent to self-insure for workers' compensation, as provided for by Section 3700 of the Labor Code, for the performance of the work for which this permit is issued.  It have and will maintain workers' compensation insurance, as required by Section 3700 of the Labor Code, for the performance of the work for which this perits is issued. My workers' compensation insurance carrier and policy number are.  Carrier  Policy Number  (This section need not be completed if the permit is for on e hundred dollars (\$100) or less).  I certify that in the performance of the work for which this permit is issued, I shall not employ any person in any manner so as to become subject to the workers' compensation have of California, and agree that If ishould become subject to the workers' compensation provisions of Section 3700 of the Labor Code, I shall forth comply with those provisions.  Applicant:  WARNING: FAILURE TO SECURE PRINCERS' COMPENSATION COVERAGE IS UNLAWFUL, AND SHALL SUBJECT AN EMPLOYER TO CRIMINAL PENALTIES, CYLL, TINES UP TO DIE HUNDRED THOUSAND DOLLARS (\$100,000), IN ADDITION TO THE COST OF COMPENSATION, DAMAGES AS PROVIDED FOR SECTION 3700 OF THE LABOR CODE, INTEREST, AND ATTORNEY'S FEES.  The Declarations below are mandated by the State of California under Section 19825 and Section 19826 of the Health and Safety Code.  LICENSED CONTRACTORS DECLARATION  Thereby affirm that I am licensed under provisions of Chapter 9 (commencing with Section 7000) of Division 3 of the Business and Professions Code, Any city or Cauntry we require a permit to construct, affer, improve, defined in the property, or my employees with wages as their sole compensation, will do the work, and the structure is not intended or offered for safe (7044 Business and Professions Code). The owner of the property, or my employees with wages as their sole compensation, will do the work, and the str		PRINT NAME			
I have and will maintain a certificate of consent to self-insure for workers' compensation, as provided for by Section 3700 of the Labor Code, for the performance of the work for which this permit is issued.  I have and will maintain workers' compensation insurance, as required by Section 3700 of the Labor Code, for the performance of the work for which this permit is issued.  If have and will maintain workers' compensation insurance, as required by Section 3700 of the Labor Code, for the performance of the work for which this permit is issued. My workers' compensation insurance carrier and policy number are.  Carrier  Policy Number  (This section need not be completed if the permit is for on e hundred dollars (\$100) or less).  I certify that in the performance of the work for which this permit is issued, I shall not employ any person in any manner so as to become subject to the work compansation laws of California, and agree that if I should become subject to the workers' compensation provisions of Section 3700 of the Labor Code, I shall forth comply with those provisions.  Date:  Applicant:  Applicant:  APPLICANT AND SHALL SUBJECT AN EMPLOYER TO CRIMINAL PENALTIES, I CIVIL FINES UP TO ONE HUNDRED THOUSAND DOLLARS (\$100,000), IN ADDITION TO THE COST OF COMPENSATION, DAMAGES AS PROVIDED FOR SECTION 3700 of THE LABOR CODE, INTEREST, AND ATTORNEY'S FEES.  The Declarations below are mandated by the State of California under Section 19825 and Section 19825 of the Health and Safety Code.  LICENSED CONTRACTORS DECLARATION  Thereby affirm that I am exempt from the Contractor's License Law for the following reason (Sec. 7031.5 Business and Professions Code, and my lice is full force and effect.  Use no construct, star, improve, dambilsh, or repair ney structure, prior to be issuance, also requires the applicant for such permit to file a significant with the persons of Code in the property, or repair my structure, prior to be the suance, also requires the applicant for such permit to file a significant with the persons					
Policy Number (This section need not be completed if the permit is for on e hundred dollars (\$100) or less).  I certify that in the performence of the work for which this permit is issued, I shall not employ any person in any manner so as to become subject to the work compensation faws of California, and agree that if I should become subject to the workers' compensation provisions of Section 3700 of the Labor Code, I shall forth comply with those provisions.  Applicant: WARNING: FAILURE TO SECURE WORKERS' COMPENSATION COVERAGE IS UNLAWFUL, AND SHALL SUBJECT AN EMPLOYER TO CRIMINAL PENALTIES, I COVID TO ONE HUNDRED THOUSAND DOLLARS (\$100,000), IN ADDITION TO THE COST OF COMPENSATION, DAMAGES AS PROVIDED FOR SECTION 3706 OF THE LABOR CODE, INTEREST, AND ATTORNEY'S FEES.  The Declarations below are mandated by the State of California under Section 19825 and Section 19825 of the Health and Safety Code.  LICENSED CONTRACTORS DECLARATION  I hereby affirm that I am licensed under provisions of Chapter 9 (commencing with Section 7000) of Division 3 of the Business and Professions Code, and my lice is in full force and effect.  License Class  Lic, No.  OWNER-BUILDER DECLARATION  I hereby affirm that I am exempt from the Contractor's License Law for the following reason (Sec. 7031.5 Business and Professions Code. Any city or Country we requires a permit to construct, effect, improve, demolish, or repair nay structure, prior to its issuance, also requires the applicant for such permit to file a significant that he or she is licensed pursuant to the provisions of the Contractor's License Law (Chapter 9 commencing with Section 7000) of Division 3 of Business and Professions Code) or that he or she is exempt therefrom and the basis for the alleged exemption, Any violation of Section 7031.5 by any applicant a permit subjects the applicant to a civil penalty or not more than five hundred dollars (\$500):  I as owner of the property, or my employees with wages as their sole compensation, will do the work, and the structure is no	I ha	we and will maintain workers' compensation insurance, as required by My workers' compensation insurance carrier and policy number are	y Section 3700	of the Labor Code, for the performance of the work to	r which this permit
This section need not be completed if the permit is for one hundred dollars (\$100) or less).  I certify that in the performance of the work for which this permit is issued, I shall not employ any person in any manner so as to become subject to the work compensation laws of California, and agree that if I should become subject to the workers' compensation provisions of Section 3700 of the Labor Code, I shall forth comply with those provisions.  Applicant:  WARNING: FAILURE TO SECURE WORKERS' COMPENSATION COVERAGE IS UNLAWFUL, AND SHALL SUBJECT AN EMPLOYER TO CRIMINAL PENALTIES, 2 (2011). FINES UP TO ONE HUNDRED THOUSAND DOLLARS (\$100,000), IN ADDITION TO THE COST OF COMPENSATION, DAMAGES AS PROVIDED FOR SECTION 3706 OF THE LABOR CODE, INTEREST, AND ATTORNEYS FEES.  The Declarations below are mandated by the State of California under Section 1982s and Section 1982s of the Health and Safety Code.  LICENSED CONTRACTORS DECLARATION  I hereby affirm that I am exempt from the Contractor's License Law for the following reason (Sec. 7031.5 Business and Professions Code, Any city or Country we requires a permit to construct, after, improve, demolish, or repair nay structure, prior to its feasurance, also requires the applicant for such permit to file a signeral statement that he or she is licensed pursuant to the provisions of the Contractor's License Law (Chapter 9 commencing with Section 7031.5 by any applicant a permit subjects the applicant for such permit to the provisions of the Contractor's License Law (Chapter 9 commencing with Section 7031.5 by any applicant a permit subjects the applicant to a civil penalty of norm more than five hundred dollars (\$500) of the contractor's License Law (Chapter 9 commencing with Section 7031.5 by any applicant a permit subjects the applicant to a civil penalty of norm more than five hundred dollars (\$500) of interest of refered for sale (formations License Law does not apply to an owner of property who builds or improves the reconstructive for such property, are exclusively conta	Carrier				
WARNING: FAILURE TO SECURE WORKERS' COMPENSATION COVERAGE IS UNLAWFUL, AND SHALL SUBJECT AN EMPLOYER TO CRIMINAL PENALTIES, CIVIL FINES UP TO ONE HUNDRED THOUSAND DOLLARS (\$100,000), IN ADDITION TO THE COST OF COMPENSATION, DAMAGES AS PROVIDED FOR SECTION 3708 OF THE LABOR CODE, INTEREST, AND ATTORNEY'S FEES.  The Declarations below are mandated by the State of California under Section 19825 and Section 19826 of the Health and Safety Code.  LICENSED CONTRACTORS DECLARATION  I hereby affirm that I am licensed under provisions of Chapter 9 (commencing with Section 7000) of Division 3 of the Business and Professions Code, and my lice is in full force and effect.  Ucense Class  Contractor Signature  OWNER-BUILDER DECLARATION  I hereby affirm that I am exempt from the Contractor's License Law for the following reason (Sec. 7031.5 Business and Professions Gode. Any city or Country w requires a permit to construct, after, improve, demolish, or repair nay structure, prior to its Issuance, also requires the applicant for such permit to file a significant of the contractor's License Law for the absist for the alleged exemption. Any violation of Section 7000) of Division 3 of Business and Professions Code) or that he or she is exempt therefrom and the basis for the alleged exemption. Any violation of Section 7031.5 by any applicant permit subjects the applicant to a civil penalty of not more than five hundred dollars (\$500):	This sec	tion need not be completed if the permit is for on a hundred dollars (\$ ritiy that in the performance of the work for which this permit is issued ration laws of California, and agree that if I should become subject to the rith those provisions.	f. I shall not em	ploy any person in any manner so as to become subj pensation provisions of Section 3700 of the Labor Co	ect to the workers' de, I shall forthwith
License Class  Lic. Nó.  Date  OWNER-BUILDER DECLARATION  I hereby affirm that I am exempt from the Contractor's License Law for the following reason (Sec. 7031.5 Business and Professions Code. Any city or Country we requires a permit to construct, after, improve, demolish, or repair nay structure, prior to its issuance, also requires the applicant for such permit to file a significant that he or she is licensed pursuant to the provisions of the Contractor's License Law (Chapter 9 commencing) with Section 7001 of Division 3 of Business and Professions Code) or that he or she is secure and the provisions of the Contractor's License Law (Chapter 9 commencing) with Section 7000 of Division 3 of Business and Professions Code) or that he or she is secure therefrom and the basis for the alleged exemption, Any violation of Section 7031.5 by any applicant a permit subjects the applicant to a civil penalty of not more than five hundred dollars (\$500):  1. as owner of the property, or my employees with wages as their sole compensation, will do the work, and the structure is not intended or offered for sale (\$7044 Business and Professions Code. The Contractors License Law does not apply to an owner of property who builds or improves thereon, and who does work himself or herself or through his or her own employees, provided that such improvements are not intended or offered for sale. If, however, the building improvement is sold within one year of completion, the owner-builder will have the burden of proving that he or she did not build or improve for the purpose of the purpose of the property, am exclusively contacting with licensed contractors to construct the project Sec. 7044 Business and Professions Code. Contractor 's License Law does not apply to an owner of property who builds or improves thereon and who contracts for such projects with a contractor (s) license Law does not apply to an owner of property who builds or improves thereon and who contracts for such projects with a contractor (s) license Law does not app	WARNING CIVIL FIN	G: FAILURE TO SECURE WORKERS' COMPENSATION COVERAGE I JES UP TO ONE HUNDRED THOUSAND DOLLARS (\$100,000), IN	S UNLAWFUL, ADDITION TO	AND SHALL SUBJECT AN EMPLOYER TO CRIMINAL THE COST OF COMPENSATION, DAMAGES AS P	PENALTIES, AND ROVIDED FOR IN
I hereby affirm that I am licensed under provisions of Chapter 9 (commencing with Section 7000) of Division 3 of the Business and Professions Code, and my lice is in full force and effect.  Lic, No	The Decl	arations below are mandated by the State of California under Section	on 19825 and S	ection 19826 of the Health and Safety Code.	
Contractor Signature  OWNER-BUILDER DECLARATION  I hereby affirm that I am exempt from the Contractor's License Law for the following reason ( Sec. 7031.5 Business and Professions Code. Any city or Country we requires a permit to construct, eiter, improve, demolish, or repair nay structure, prior to its issuance, also requires the applicant for such permit to file a significant statement that he or she is licensed pursuant to the provisions of the Contractor's License Law (Chapter 9 commencing with Section 7000) of Division 3 of Business and Professions Code) or that he or she is exempt therefrom and the basis for the alleged exemption. Any violation of Section 7031.5 by any applicant a permit subjects the applicant to a civil penalty of not more than five hundred dollars (\$500):  I, as owner of the property, or my employees with wages as their sole compensation, will do the work, and the structure is not intended or offered for sale (7044 Business and Professions Code. The Contractors License Law does not apply to an owner of property who builds or improves thereon, and who does a work himself or herself or through his or her own employees, provided that such improvements are not intended or offered for sale. If, however, the building improvement is sold within one year of completion, the owner-builder will have the burden of proving that he or she did not build or improve for the purpose of sold in the property, and exclusively contacting with licensed contractors to construct the project (Sec. 7044 Business and Professions Code. Contractor's License Law does not apply to an owner of property who builds or improves thereon and who contracts for such projects with a contractor(s) license Law does not apply to an owner of property who builds or improves thereon and who contracts for such projects with a contractor(s) license Law does not apply to an owner of property who builds or improves thereon and who contracts for such projects with a contractor(s) license.		LICENSED CONTI	RACTORS DE	CLARATION	
I hereby affirm that I am exempt from the Contractor's License Law for the following reason ( Sec. 7031.5 Business and Professions Gode. Any city or Country w requires a permit to construct, after, improve, demolish, or repair nay structure, prior to its issuance, also requires the applicant for such permit to file a significant statement that he or she is licensed pursuant to the provisions of the Contractor's License Law (Chapter 9 commencing with Section 7000) of Division 3 of Business and Professions Code) or that he or she is exempt therefrom and the basis for the alleged exemption. Any violation of Section 7031.5 by any applicant a permit subjects the applicant to a civil penalty of not more than five hundred dollars (\$500):	The second second second	The state of the s			
I hereby affirm that I am exempt from the Contractor's License Law for the following reason ( Sec. 7031.5 Business and Professions Gode. Any city or Country w requires a permit to construct, after, improve, demolish, or repair nay structure, prior to its issuance, also requires the applicant for such permit to file a significant statement that he or she is licensed pursuant to the provisions of the Contractor's License Law (Chapter 9 commencing with Section 7000) of Division 3 of Business and Professions Code) or that he or she is exempt therefrom and the basis for the alleged exemption. Any violation of Section 7031.5 by any applicant a permit subjects the applicant to a civil penalty of not more than five hundred dollars (\$500):	License	Class Lio, No.		Date	
I hereby affirm that I am exempt from the Contractor's License Law for the following reason ( Sec. 7031.5 Business and Professions Gode. Any city or Country w requires a permit to construct, after, improve, demolish, or repair nay structure, prior to its issuance, also requires the applicant for such permit to file a significant statement that he or she is licensed pursuant to the provisions of the Contractor's License Law (Chapter 9 commencing with Section 7000) of Division 3 of Business and Professions Code) or that he or she is exempt therefrom and the basis for the alleged exemption. Any violation of Section 7031.5 by any applicant a permit subjects the applicant to a civil penalty of not more than five hundred dollars (\$500):  I, as owner of the property, or my employees with wages as their sole compensation, will do the work, and the structure is not intended or offered for sale (7044 Business and Professions Code. The Contractors License Law does not apply to an owner of property who builds or improves thereon, and who does a work himself or herself or through his or her own employees, provided that such improvements are not intended or offered for sale. If, however, the building improvement is sold within one year of completion, the owner-builder will have the burden of proving that he or she did not build or improve for the purpose of such projects. It can be a such project of the property of the purpose of such projects with a contractor of property who builds or improves thereon and who contracts for such projects with a contractor (s) license Law does not apply to an owner of property who builds or improves thereon and who contracts for such projects with a contractor (s) license.	Contract	or Signature			
requires a permit to construct, elter, improve, demolish, or repair nay structure, prior to its issuance, also requires the applicant for such permit to file a sig statement that he or she is licensed pursuant to the provisions of the Contractor's License Law (Chapter 9 commencing with Section 7000) of Division 3 of Business and Professions Code) or that he or she is exempt therefrom and the basis for the alleged exemption. Any violation of Section 7031.5 by any applicant a permit subjects the applicant to a civil penalty of not more than five hundred dollars (\$500):  I, as owner of the property, or my employees with wages as their sole compensation, will do the work, and the structure is not intended or offered for sale (7044 Business and Professions Code. The Contractors License Law does not apply to an owner of property who builds or improves thereon, and who does work himself or herself or through his or her own employees, provided that such improvements are not intended or offered for sale. If, however, the building improvement is sold within one year of completion, the owner-builder will have the burden of proving that he or she did not build or improve for the purpose of such project. Sec. 7044 Business and Professions Code.  Contractor's License Law does not apply to an owner of property who builds or improves thereon and who contracts for such projects with a contractor(s) license.		OWNER-BUIL	LDER DECLAP	BATION	
7044 Business and Professions Code. The Contractors License Law does not apply to an owner of property who builds or improves thereon, and who does a work himself or herself or through his or her own employees, provided that such improvements are not intended or offered for sale. If, however, the building improvement is sold within one year of completion, the owner-builder will have the burden of proving that he or she did not build or improve for the purpose of such as owner of the property, am exclusively contacting with licensed contractors to construct the project (Sec. 7044 Business and Professions Code. Contractor's License Law does not apply to an owner of property who builds or improves thereon and who contracts for such projects with a contractor(s) license.	requires statemen Business a permit	a permit to construct, after, improve, demolish, or repair hay struct it that he or she is licensed pursuant to the provisions of the Control and Professions Code) or that he or she is exempt therefrom and the subjects the applicant to a civil penalty of not more than five hundre	ture, prior to its actor's License he basis for the ed dollars (\$500	Issuance, also requires the applicant for such permanencing with Section 7000) calleged exemption. Any violation of Section 7031.5 brob):	nit to file a signed of Division 3 of the y any applicant for
Contractor's License Law does not apply to an owner of property who builds or improves thereon and who contracts for such projects with a contractor(s) license	7044 But work him improves	siness and Professions Code. The Contractors License Law does no self or herself or through his or her own employees, provided that nent is sold within one year of completion, the owner-builder will have	ot apply to an o such improved the burden of	wher of property who builds or improves thereon, are ments are not intended or offered for sale. If, however, proving that he or she did not build or improve for the	ver, the building or e purpose of sale).
pursuant to the Contractors License Law.j.	Contract	or's License Law does not apply to an owner of property who builds to the Contractors License Law.).	or improves the	ereon and who contracts for such projects with a con	tractor(s) licenses
Tam exempted Section  B.& P.C. for this reason  American Variety  B. S. P.C. for this reason	l a	m exempted Section B.& I	P.C. for this reas	son'	



DEPARTMENT OF PLANNING AND COMMUNITY DEVELOPMENT BUILDING AND SAFETY DIVISION

101 N. 'D' STREET, PERRIS, CA 92570-2200 TEL.: (909) 943-5003 FAX: (909) 943-3293

OLIVIA GUTIERREZ, DIRECTOR

September 10, 2001

Maria Vaquero 337 W. San Jacinto Avenue Perris, CA 92570

RE: Mobile Home Compatibility Review #01-0130, 3080 Wilson Avenue, Perris

Dear Maria,

The City of Perris Planning and Community Development Division approved the above referenced project on September 10, 2001, subject to the Conditions of Approval. Please find enclosed a copy of the Conditions of Approval for the property located at 3080 Wilson Avenue.

Prior to the issuance of building or occupancy permits, all the respective Conditions of Approval must be met. By signing this letter and returning it to the Planning Department, the applicant and the property owner acknowledge the requirements of the City and agree to all the Conditions of Approval. Please sign and return one copy of this letter.

Anyone dissatisfied with this decision or the Conditions of Approval may appeal within ten working days from the date of this approval. Caution should be exercised in making any expenditure or commitments based on this approval until the expiration of the appeal period and disposition of any appeals that may be filed.

If you require any additional information, please do not hesitate to contact me at (909) 943-5003 x233.

Sincerely.

Project Planner

Owner

Date

Maria Vaguero 9-19-01
Applicant Date



# CITY OF PERRIS DEPARTMENT OF PLANNING AND COMMUNITY DEVELOPMENT

# STAFF REPORT AND CONDITIONS OF APPROVAL

## MINOR DEVELOPMENT PLAN REVIEW NO. P01-0130

Date: September 10, 2001

#### PROJECT REVIEW:

The applicant proposes to install a <u>1344</u> square foot mobilehome on a lot that was previously occupied by a <u>1440</u> square foot mobilehome, located at <u>3080 Wilson Avenue</u>. A mobile home compatibility review is required for the installation of a new mobilehome.

### PLANNING ISSUES:

### Site Design:

The proposed site of the mobile home has been used for the same purpose in the past, as evidenced by the existing utility stubs and cement pads. The installation of the newer unit must comply with the following setback requirements:

Yard	PROVIDED	REQUIRED:
Front	511	20
Side	12/92	5
Rear	148	25

The unit is a doublewide. The previous unit was a <u>double wide</u>. The applicant has proposed utilizing the same pad that was covered by the old unit.

### Elevations:

The proposed unit has <u>wood siding</u> and a <u>composition roof</u>. The unit is painted <u>white/bone with dark green trim</u>. The applicant will be required to provide accents including fascia and window trim that utilize complimentary colors. The mobilehome will be placed on a permanent foundation. The approval of this minor development plan review shall be conditioned accordingly.

In accordance with both the City's landscaping ordinance and landscape maintenance ordinance, the applicant will be required to provide and/or reestablish front yard landscaping at the project site, and the approval of this minor development plan review shall be conditioned accordingly.

Date: September 10,2001

#### **ENVIRONMENTAL CONSIDERATIONS:**

The proposed installation of the mobilehome is found to be exempt from the California Environmental Quality Act (CEQA) as a Class 2 categorical exemption for new construction of a small facility which is located in an area which was previously utilized for the same purpose.

### GENERAL PLAN CONSISTENCY:

The land use designation of the site is <u>RR/A (Rural Residential/Agricultural)</u>. The project is consistent with the General Plan.

### FINDINGS:

- 1. The project will not affect health, safety, and welfare.
- 2. The proposed project will not result in a significant adverse effect on the environment.
- 3. The proposed project is consistent with the existing land uses, and zoning designations in the area.
- 4. The proposed project has been found to be consistent with city standards, ordinances, and policies.
- 5. The proposed project is consistent with The General Plan.
- The proposed project is consistent with the <u>RR/A (Rural Residential/Agricultural)</u> Zone of the Perris Municipal Code.
- 7. The architecture proposed is compatible with community standards and protects the character of adjacent development.
- 8. The landscaping plan will ensure visual relief and provide an attractive environment for the city public's enjoyment.

### DETERMINATIONS:

APPROVAL of Minor Development Plan Review Number <u>P01-0130</u> based on the findings contained in the staff report, and subject to the following conditions of approval:

### General Requirements

- 1. The applicant shall comply with all Building Division requirements.
- 2. The project shall conform to all requirements of the City of Perris Municipal Code Title 19.
- 3. The project shall conform to the <u>RR/A (Rural Residential/Agricultural)</u> Zone regulations. S:\Planning\MHOMES\01-0130 \Wilson\MH Replacement approval.doc

- 4. All plans and improvements shall comply with city codes and requirements.
- 5. This approval shall be used within two (2) years of approval date; otherwise it shall become null and void and of no effect whatsoever. By use is meant the beginning of substantial construction contemplated by this approval within the two (2) year period which is thereafter diligently pursued to completion, or the beginning of substantial utilization contemplated by this approval.
- 6. Development of the project shall conform to the approved site plan and elevations, including materials. Any deviation shall require the appropriate Department of Planning and Community Development review and approval.
- 7. This Minor Development Plan Review shall adhere to all fire safety/emergency services requirements as mandated by the City Fire Marshall and any applicable city codes, ordinances, and the Uniform Fire Code.
- 8. This Minor Development Plan Review shall adhere to all applicable building and development codes, including the Uniform Building Code and any applicable city codes and ordinances, and State mandated requirements.
- 9. No structure shall encroach into the required rear, side or front yard setbacks of any and all lots.
- 10. No roof-mounted equipment shall be visible from the public right-of-way.
- The applicant shall maintain all required landscaping in a viable condition.

## Prior to the Issuance of Building Permits

- 12. The applicant shall submit approval letters from all appropriate agencies.
- 13. The applicant shall first obtain clearance from the Department of Planning and Community Development verifying that all pertinent conditions of approval have been met.
- 14. The applicant shall pay all appropriate mitigation fees.
- Renovations on site will consist of the replacement of one mobilehome with another creating less sq. ft. of habitable living space. This is <u>decrease</u> of the square footage of the existing structure. Capital Facilities Fees are/are not required. Expansion to existing structure is not greater than a 75%.
- Renovations on site will consist of the replacement of one mobile home with another, creating no additional square footage of habitable living space. This decrease is not greater than 500 square feet. Evidence of payment of mandated school mitigation fees may be required.
- 17. The applicant shall provide an impervious driveway from the curb cut located at the <u>east</u> end of the property, continuing <u>westerly</u> approximately <u>500 feet</u> to the mobile home location.

Attachments:

Exhibits "A" & "B"

## DEPARTMAMENTO DE CONSTRUCCIÓN Y SEGURIDAD CIUDAD DE PERRIS

## APLICACIÓN PARA INSTALACIÓN DE CASA MOBIBLE

□ PARKE DE TRAILA ○/-0070
LOTE INDIVIDUAL  NO. DEL DISTRITO
NOMBRE DEL PARKE
DIRECCIÓN# DE TELÉFONO
DUEÑO/AGENTE
INSTALADOR DE CASA MOBIBLE Fabio Lopez  337 W Sanjacinto  DIRECCIÓN perris ca 92520 # DE TELÉFONO 909) 657-4882
# DE LICENCIA DE LA FABRICACIÓN DE LA CASA MOBIBLE  LONGITUD 56 ANCHURA 24  (MENOS EL TRECHO)
NUEVA RELOCADA FABRICADOR
MODELOCT 566 A ESTADO DE INSIGNIA: UNIDAD-U UNIDAD-X NO. DE SERIAL Fabio LOPEZ  SOLICITANTE (LETRA DE MOLDE) Maria Vaguero
SOLICITANTE (LETRA DE MOLDE) Maria Vaguero
SOLICITANTE (FIRMA)
DUEÑO DEL PARKE/MANEGADOR (LETRA DE MOLDE)
DUEÑO DEL PARKE/MANEGADOR (FIRMA)
**************************************
COMUNIDAD ZONA # DEL CASO
DISCREPCIÓN LEGAL
DISTANCIA DE LA CASA A LA LINEA DE PROPIEDAD: AL FRENTE LADO FECHAFIRMA DE OFICIAL DE USO DE TIERRA

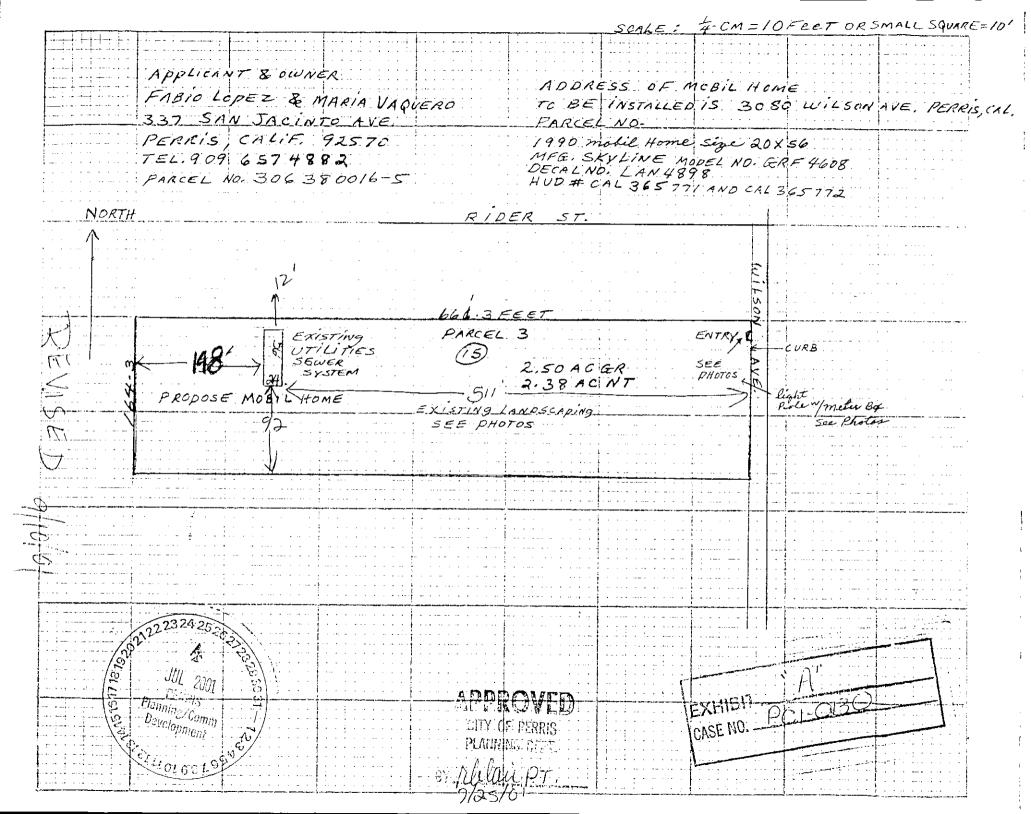


# DEPARTMENT OF BUILDING AND SAFETY CITY OF PERRIS

## MOBILEHOME INSTALLATION APPLICATION

☐ TRAILER PARK		DISTRI	CT NO
☐ INDIVIDUAL LOT		210114	
NAME OF PARK			
ADDRESS	TELEPHONE N	IO	
OWNER/AGENT			
MOBILEHOME INSTALLER_			
ADDRESS	TELEPHONE N	0	
INSTALLERS CONTRACTOR			
NEW RELOCATE M	IANUFACTURER		
MODEL STATE IN	SIGNIA: U-UNIT	X-UNIT_	
SERIAL NUMBER			
APPLICANT (PRINT NAME)			
APPLICANT (SIGNATURE)			
PARK OWNER/MANAGER (P	RINT NAME)		
PARK OWNER/MANGER (SIG	GNATURE)		
*****	******	******	*******
COMMUNITY	ZONE	CASE #	
LEGAL DESCRIPTION		· · · · · · · · · · · · · · · · · · ·	
<del></del>			<u>-</u>
SETBACKS: FRONT	SIDE		
DATE SIGNATI	TRE OF LAND LISE OF	FFICIAL	

						SOALE:	4-CM=	10	FEETORS	MALL SQUARE=
	Applican	T & OWNE			41004		10000			
			IARIA VAQU		. ADDRE	ESS OF A	10012 17	700	E	AVE. PERRIS,
	177070 20	PC C Q /	MRIA VAQU	IERO	FARCE	1	73. 30		2072307	
		N JACINI				obil Home	1 5000	N V	56	
	PERRIS,				MFG; SA	LYLINE M	DEL NO	1-0	E 46no	
	TEL.909			· · · · · · · · · · · · · · · · · · ·	DECALNO	LAN489 AL 36577	98		, , , , , , , , , , , , , , , , , , , ,	
	PARCEL A	0, 306.3	8 00/8 3		HUDSEC	7636577	1 AND CA	14.3	45772	
NORTH		•		RID	ER ST.					<u> </u>
Λ	ے ۔۔۔۔۔	_)								; ; ;
	: \ \ \ \ \ \ \ \ \ \ \ \ \ \ \ \ \ \ \	Ñ				:				• • · · · · · · · · · · · · · · · · · ·
	13									i
	; - J.C.	)					· · · · · · · · · · · · · · · · · · ·	<u>,                                    </u>		
	1			661 3 8	EET	· · · · · · · · · · · · · · · · · · ·				
	// then	Exi	STING	PARCEL	3°, 21°.	• • • • •	ENTRY			
		1 8 050	LitiES	(5)			SEE		20/20	
111	1400	y Sx	STEM	. – .	2,50AC	INT	PHOTOS	,		
X	PRODOSE	MOBILYTO	ME	5//:	4/36/10			- Ci	ole Mmeter B	<b>4.</b>
:(-)~				EXLITING L SEE DHO		<u>:                                    </u>			See Photo	
M		72		322 3710						
(		.: ::\/:::::::::::::::::::::::::::::::::						:    :		
	ļ	<u> </u>	<u> </u>	1		1		.		
						-,				
								-		
	; ; ; ; ; ; ; ; ; ; ; ; ; ; ; ; ; ; ;	• • • •								
	• • • • • • • • • • • • • • • • • • •									
<u></u>										
									·	
	2232425							:   <u> </u>		LD SEED
	122232723	3					1		ر در در در داران از منه حسیم روی را محمود از مسیم ماهیدی و در از در	
3	?`::::::::::::::::::::::::::::::::::::	6				1.				
13/3	JUL 2.10:	100 (S) 100 mm								\
1 1 1 1	JUL 2001 Cands Planning/Comm Development			APPI	OVED		EXHIBIT		7180	
(5)	Down J. Comm	-1.1 : <del>7.</del> /: 1 :22 1		THE STAN BY	Fibribbio III		CASE NO.	السا		
1	in a property of the second	~7/		PLANN	FUPERRIS NG DEPT.		CASE 1101			
1::::::::::::::::::::::::::::::::::::::	√ c /	. N /					1		المستونية	
	1010210			. By Mila	KUPT					
The second secon	<u> </u>			7/25/	/6-1	<del> </del>	1		<u> </u>	<del></del>



No. 09346

# City of Perris

MINOR STRUCTURAL PERMIT Permit No: 02-00432

101 NORTH "D" STREET, PERRIS, CALIFORNIA 92570-1998 • (909) 943-5003 • FAX (909) 943-3293

Job Site:

3080 WILSON AV

Issued: 05/24/2002

Parcel #:

306380016

Expire: 11/20/2002

Applicant:

LOPEZ FABIO

Owner:

LOPEZ FABIO

657-4882

3080 WILSON AVE

PERRIS, CA

Contractor:

Desc:

SOLID PATIO @ FRONT (12' X 36')

Occupancy PATIO/PORCH/CABANA

Type Solid Patio

Sq Feet Factor

672

\$8,064.00

Totals ..

672

\$8,064.00\*

### FEE SUMMARY

Building Fees Investigation Fees \$167.25 \$0.00

Add'l Inspection Fees Data Processing

\$0.00 \$8.45

Total Permit Fees

\$296.26 \$296.26

Total Payments

\$0.00

BALANCE DUE

This permit becomes null and void if work or construction is not commenced within 180 days, or if construction or work is suspended or abandoned for a period of 180 days at anytime after work is commenced. I hereby certify that I have read and examined this application and know the same to be true and correct. All provisions of laws and ordinances governing this type of work will be complied with whether specified herein or not. The granting of a permit does not presume to give authority to violate or cancel the provisions of any other state or local law regulating construction or the performance of construction.

## CERTIFICATE OF EXEMPTION FROM WORKERS' COMPENSATION INSURANCE

(This sec I certify th Compens	tion need not be completed if the permit is for one hundred dollars ( nat in the performance of the work for which this permit is issued, I s sation Laws of California.	\$100) or less). half not emplo	y any person in any manner so as to become subject to the Workers
Date	Applicant Signature		
NOTICE must forth		voked.	subject to Workers' Compensation provisions of the Labor Code, you
I herby at	firm that there is a construction lending agency for the performance		
Lender's			Les de la
Lender's	Address		
I certify the	at I have read this application and state that the information containe g construction, and hereby authorized representatives of this City to	d herein is con enter upon the	rect. I agree to comply with all City ordinances and State laws relating a above-mentioned property for inspection purposes.
			Signature of Applicant or Agent Date
	HAZARDOUS MA	TERIAL DECL	ARATION
YES	WILL THE APPLICANT OR FUTURE BUILDING OCCUPANT HANDLE HAZARDOUS MATERIAL OR A MIXTURE CONTAINING A HAZARDOUS MATERIAL EQUAL TO OR GREATER THAN THE	□ YES	WILL THE PROPOSED BUILDING OR MODIFIED FACILITY BE WITHIN 1000 FEET OF THE OUTER BOUNDARY OF A SCHOOL?
□YES	AMOUNTS SPECIFIED ON THE HAZARDOUS MATERIALS INFORMATION GUIDE?  WILL THE INTENDED USE OF THE BUILDING BY THE APPLICANT OR FUTURE BUILDING OCCUPANT REQUIRE A PERMIT FOR CONSTRUCTION OR MODIFICATION FROM THE SOUTH COAST AIR QUALITY MANAGEMENT DISTRICT (SCAQMD)? SEE PERMITTING CHECKLIST FOR GUIDELINES.	□ YES □ NO	L'HAVE READ THE HAZARDOUS MATERIAL INFORMATION GUID AND THE SCAOMD PERMITTING CHECKLIST. I UNDERSTAND M REQUIREMENTS UNDER THE STATE OF CALIFORNIA HEALTH AN SAFETY CODE, SECTION 25505, 25533, AND 25534 CONCERNIN HAZARDOUS MATERIALS REPORTING.
	PRINT NAME		OWNER OR AUTHORIZED AGENT X
	WORKERS' COMPE	NSATION DE	CLARATION
I hereby a	firm under penalty of perjury one of the following declarations:	The state of the s	
I hav	e and will maintain a certificate of consent to self-insure for workers' c	ompensation, a	is provided for by Section 3700 of the Labor Code, for the performance
of the wor	k for which this permit is issued.  /e and will maintain workers' compensation insurance, as required by		of the Labor Code, for the performance of the work for which this permit
	My workers' compensation insurance carrier and policy number are.		
Carrier Policy Nu	mber		
This sect	ion need not be completed if the permit is for on a hundred dollars (\$ tily that in the performance of the work for which this permit is issued.	I shall not emp	loy any person in any manner so as to become subject to the workers pensation provisions of Section 3700 of the Labor Code, I shall forthwith
CIVIL FIN	Applicant:  E FAILURE TO SECURE WORKERS' COMPENSATION COVERAGE IS ES UP TO ONE HUNDRED THOUSAND DOLLARS (\$100,000), IN / 3706 OF THE LABOR CODE, INTEREST, AND ATTORNEY'S FEES.	UNLAWFUL, ADDITION TO	AND SHALL SUBJECT AN EMPLOYER TO CRIMINAL PENALTIES, AND THE COST OF COMPENSATION, DAMAGES AS PROVIDED FOR IN
The Decla	arations below are mandated by the State of California under Section	19825 and Se	ction 19826 of the Health and Safety Code.
	LICENSED CONTR	ACTORS DEC	LARATION
is in full to	rce and effect.		00) of Division 3 of the Business and Professions Code, and my license
License C	r Signature OWNER-BUILI		Date /
Contracto	y Signature		
	OWNER-BUILI	DER DECLAR	ATION
I hereby a requires a statement Business	ifirm that I am exempt from the Contractor's License Law for the follow a permit to construct, alter, improve, demolish, or repair nay structual that he or she is licensed pursuant to the provisions of the Contract	wing reason (S re, prior to its ctor's License basis for the a	ec. 7031.5 Business and Professions Code. Any city or Country which issuance, also requires the applicant for such permit to file a signed Law (Chapter 9 commencing with Section 7000) of Division 3 of the illeged exemption. Any violation of Section 7031.5 by any applicant for
7044 Bus work hims	iness and Professions Code. The Contractors License Law does not self or herself or through his or her own employees, provided that s	apply to an ov such improven	do the work, and the structure is not intended or offered for sale (Sec wher of property who builds or improves thereon, and who does such tents are not intended or offered for sale. If, however, the building or proving that he or she did not build or improve for the purpose of sale).
Contracto	r's License Law does not apply to an owner of property who builds o	r improves ther	nstruct the project (Sec. 7044 Business and Professions Code. The eon and who contracts for such projects with a contractor(s) licenses
l am	exempted Section B.& P.	C. for this reas	on.
Date 5	/24/02 Owner Signature / Waggere	4	



DEPARTMENT OF PLANNING AND COMMUNITY DEVELOPMENT BUILDING AND SAFETY DIVISION

101 N. 'D' STREET, PERRIS, CA 92570-2200 TEL.: (909) 943-5003 FAX: (909) 943-3293

## **BUILDING PERMIT APPLICATION**

PROJECT	PERMIT NO:			
INFORMATION	02-00432			
Site Address:	,			
Property Owner: Fa	bio Lop	e),		
Property Owner: Fa	ON AVE			
City: Derris	State: Ca	Zip: 9257		
Phone:				
Job Description: PA 7	-10 /12×56,	)		
/	C			
Applicant: Fabio Lope Address: 3080 Wilso	3			
Address: 3080 Wilso	on AVE			
City. nerris	State. (a	Zip: 92571		
Phone: (909) 657-48	82			
Contractor:				
Address:				
City:	State:	Zip:		
Phone:				
Business License:	Contractor's Lice	ense:		



# CITY OF PERRIS DEPARTMENT OF PLANNING AND COMMUNITY DEVELOPMENT

# STAFF REPORT AND CONDITIONS OF APPROVAL

MINOR DEVELOPMENT PLAN REVIEW NO. P02-0110

Date: May 23, 2002

### **PROJECT REVIEW:**

Minor Development Plan Review <u>P02-0110</u> is a proposal to construct a patio cover at the rear of an existing single family residence, located at <u>3080 Wilson Avenue</u>. The proposed patio cover measures <u>12' X 56' (672 sq. ft.)</u> and is to be constructed along the front elevation of the home. The proposed patio will be visible from the public right-of-way and is therefore subject to the following architectural review for compatibility with the surrounding neighborhood.

#### **PLANNING ISSUES:**

### **Elevations:**

The proposed project is an open-air patio cover. The front elevations, as noted on the attached exhibits, will be constructed of (7) seven 4"X 4"square wooden posts and (6) six 4" X 8' beams to match the existing white trim color of the house. The roof will be constructed of 1/2" plywood solid roof and a 1' overhang with 4" fascia trim. To be architecturally compatible with the existing residence, the applicant shall follow the color scheme, materials, and roofline of the existing residence. The applicant is required to obtain the approval of the Department of Planning and Community Development Department in order to obtain building permits for the proposed patio.

### **Setbacks:**

The setbacks proposed with this project are consistent with the <u>RR/A</u> Zone of the Perris Municipal Code/<u>RR/A Rural Agricultural</u>. The <u>RR/A</u> Zone stipulates a minimum side yard setback of <u>5 feet</u>. The proposed patio cover will be <u>12/94 feet</u> from the side yard property lines. The <u>RR/A</u> Zone requires a minimum front yard setback of <u>25 feet</u>. The proposed patio will be <u>477 feet</u> from the front property line.

#### ENVIRONMENTAL CONSIDERATIONS:

The proposed exterior alteration to the single-family dwelling is found to be exempt from the requirements of the California Environmental Quality Act, as a Class 3 categorical exemption. The Class 3 categorical exemption is for the construction of minor accessory structures including porch/patio covers.

#### GENERAL PLAN CONSISTENCY:

The land use designation of the site is <u>RR/A</u> (<u>Rural Agricultural</u>). The project is consistent with the General Plan.

- 1. The project will not affect health, safety, and welfare.
- 2. The proposed project will not result in a significant adverse effect on the environment.
- 3. The proposed project is consistent with the existing land uses, and zoning designations in the area.
- 4. The proposed project has been found to be consistent with city standards, ordinances, and policies.
- 5. The proposed project is consistent with The General Plan.
- 6. The proposed project is consistent with the <u>RR/A</u> Zone of the Perris Municipal Code/ <u>Rural Agricultural</u>.
- 7. The architecture proposed is compatible with community standards and protects the character of adjacent development.

### **DETERMINATIONS:**

APPROVAL of Minor Development Plan Review Number <u>P02-0110</u> based on the findings contained in the staff report, and subject to the following conditions of approval:

- 1. The project shall conform to all requirements of the City of Perris Municipal Code Title 19.
- 2. The project shall conform to the <u>RR/A</u> Zone regulations of the Perris Municipal Code/ <u>Rural Agricultural</u>.
- 3. This approval shall be used within two (2) years of approval date; otherwise it shall become null and void and of no effect whatsoever. By use is meant the beginning of substantial construction contemplated by this approval within the two (2) year period which is thereafter diligently pursued to completion, or the beginning of substantial utilization contemplated by this approval.
- 4. The proposed patio cover shall conform substantially to the elevations, colors and materials noted on the approved set of plans. Any deviation shall require the appropriate Department of Planning and Community Development review and approval.
- 5. The Minor DPR shall adhere to all fire safety/emergency services requirements as mandated by the City Fire Marshall and any applicable city codes, ordinances, and the Uniform Fire Code.

Staff Report/Conditions of Approval

Date: May 21, 2002

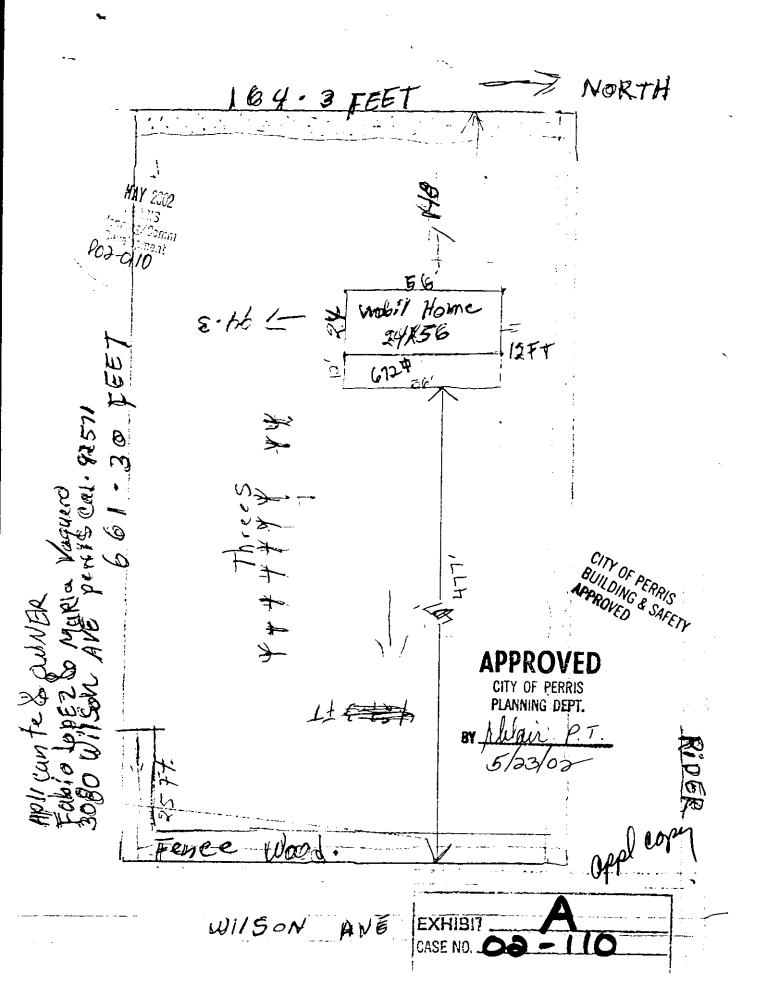
- The Minor DPR shall adhere to all applicable building and development codes, including 6. the Uniform Building Code and any applicable city codes and ordinances, and State mandated requirements.
- No roof-mounted equipment shall be visible from the public right-of-way. 7.

Prior to the issuance of building permits, the developer shall pay all appropriate fees. 8.

APPROVAL DATE

PROJECT PLANNER

Attachments: Exhibits "A", "B" & "C"



No. 09654

# City of Perris

MINOR STRUCTURAL PERMIT Permit No: 02-00709

101 NORTH "D" STREET, PERRIS, CALIFORNIA 92570-1998 • (909) 943-5003 • FAX (909) 943-3293

Job Site:

3080 WILSON AV

Parcel #:

306380016

Issued: 08/13/2002 Expire: 02/09/2003

Applicant:

LOPEZ FABIO

Owner:

LOPEZ FABIO

3080 WILSON AVE

PERRIS, CA

659-4882

Contractor:

Desc:

SOLID PATIO @ REAR (10' X 56')

Occupancy PATIO/PORCH/CABANA

Type Solid Patio

Sq Feet Factor 560

12.00

\$6,720.00

\$6,720.00\*

Totals ...

560

### FEE SUMMARY

Building Fees Investigation Fees Add'l Inspection Fees Data Processing Total Permit Fees Total Payments BALANCE DUE

\$0.00 \$0.00 \$8.45 \$248.09 \$248.09 \$0.00

\$139.25

This permit becomes null and void if work or construction is not commenced within 180 days, or if construction or work is suspended or abandoned for a period of 180 days at anytime after work is commenced. I hereby certify that I have read and examined this application and know the same to be true and correct. All provisions of laws and ordinances governing this type of work will be complied with whether specified herein or not. The granting of a permit does not presume to give authority to violate or cancel the provisions of any other state or local law regulating construction or the performance of construction.

	CENTIFICATE OF EXEMPTION FROM		MPENSATION INSURANCE
certify	ction need not be completed if the permit is for one hundred dollars () that in the performance of the work for which this permit is issued, I seation Laws of California.	\$100) or less). hall not employ	any person in any manner so as to become subject to the Workers
Date	Applicant Signature		
NOTICE must for	TO APPLICANT: If, after making this Certificate of Exemption, you sh thwith comply with such provisions or this permit shall be deemed rev	ould become si voked.	ubject to Workers' Compensation provisions of the Labor Code, you
	CONSTRUCTIO		
	ffirm that there is a construction lending agency for the performance	of the work for v	which this permit is issued (Sec. 3097, Civ. C.).
Lender's	Address		
Loertify I	hat I have read this application and state that the information contains	d harain is nome	ant I parson to comply with all Old and and a comply with all Old and and a comply with all Old and a comply with a comply with all Old and a comply with all Old and a comply with a comply win a comply with a comply with a comply with a comply with a compl
to buildin	ng construction, and hereby authorized representatives of this City to	enter upon the	above-mentioned property for inspection purposes.
			Signature of Applicant or Agent Date
	HAZARDOUS MA	TERIAL DECLA	
□ YES	WILL THE APPLICANT OR FUTURE BUILDING OCCUPANT HANDLE HAZARDOUS MATERIAL OR A MIXTURE CONTAINING A HAZARDOUS MATERIAL EQUAL TO OR GREATER THAN THE AMOUNTS SPECIFIED ON THE HAZARDOUS MATERIALS	□ YES □ NO	WILL THE PROPOSED BUILDING OR MODIFIED FACILITY BE WITHIN 1000 FEET OF THE OUTER BOUNDARY OF A SCHOOL?
□ YES	WILL THE INTENDED USE OF THE BUILDING BY THE APPLICANT OR FUTURE BUILDING OCCUPANT REQUIRE A PERMIT FOR CONSTRUCTION OR MODIFICATION FROM THE SOUTH COAST AIR QUALITY MANAGEMENT DISTRICT (SCAOMD)? SEE PERMITTING CHECKLIST FOR GUIDELINES.	□ YES □ NO	I HAVE READ THE HAZARDOUS MATERIAL INFORMATION GUIDE AND THE SCAQMD PERMITTING CHECKLIST. I UNDERSTAND MY REQUIREMENTS UNDER THE STATE OF CALIFORNIA HEALTH AND SAFETY CODE, SECTION 25505, 25583, AND 25584 CONCERNING HAZARDOUS MATERIALS REPORTING.
	PRINT NAME		OWNER OR AUTHORIZED AGENT X
	WORKERS' COMPE affirm under penalty of perjury one of the following declarations:	NSATION DECI	LARATION
of the wo	eve and will maintain a certificate of consent to self-insure for workers' control which this permit is issued.  It is and will maintain workers' compensation insurance, as required by the workers' compensation insurance carrier and policy number are.		
Policy No	umber		Self-inguistry and the Control of th
compens	tion need not be completed if the permit is for on a hundred dollars (\$1 ortify that in the performance of the work for which this permit is issued, sation laws of California, and agree that if I should become subject to the with those provisions.	I shall not emplo	by any person in any manner so as to become subject to the workers' ensation provisions of Section 3700 of the Labor Code, I shall forthwith
CIVIL FI	Applicant: G: FAILURE TO SECURE WORKERS' COMPENSATION COVERAGE IS NES UP TO ONE HUNDRED THOUSAND DOLLARS (\$100,000), IN A N 3706 OF THE LABOR CODE, INTEREST, AND ATTORNEY'S FEES.	UNLAWFUL, AN	ND SHALL SUBJECT AN EMPLOYER TO CRIMINAL PENALTIES, AND HE COST OF COMPENSATION, DAMAGES AS PROVIDED FOR IN
The Dec	larations below are mandated by the State of California under Section	19825 and Sec	tion 19826 of the Health and Safety Code.
	LICENSED CONTRA	ACTORS DECL	ARATION
	affirm that I am licensed under provisions of Chapter 9 (commencing w force and effect.	ith Section 7000	o) of Division 3 of the Business and Professions Code, and my license
License	Class Lic. No.		Date /
Contract	or Signature		
	OWNER-BUILD	DER DECLARA	TION
statemer Business	affirm that I am exempt from the Contractor's License Law for the follow a permit to construct, after, improve, demolish, or repair nay structure that he or she is licensed pursuant to the provisions of the Contracts and Professions Code) or that he or she is exempt therefrom and the subjects the applicant to a civil penalty of not more than five hundred	re, price to its is clor's Lkonse L basis for the alle	isuance, also requires the applicant for such permit to file a signed Law (Chapter 9 commencing with Section 7000) of Division 3 of the egged exemption. Any violation of Section 7031.5 by any applicant for
7044 Bu	s owner of the property, or my employees with wages as their sole com- siness and Professions Code. The Contractors License Law does not uself or herself or through his or her own employees, provided that a ment is sold within one year of completion, the owner-builder will have	apply to an own	her of property who builds or improves thereon, and who does such ants are not intended or offered for sale. If, however, the building or
Contrac	as owner of the property, am exclusively contacting with licensed cor for's License Law does not apply to an owner of property who builds of the Contractors License Law.).	r improves there	on and who contracts for such projects with a contractor(s) licenses
la	m exempted Section Alala +MB&RO	O. for this reason	
Date 8	m exempted Section  1/13/02 Owner Signature  1/13/02 Owner Signature		

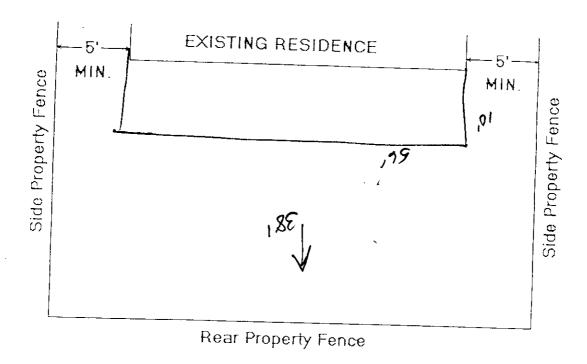


DEPARTMENT OF PLANNING AND COMMUNITY DEVELOPMENT BUILDING AND SAFETY DIVISION

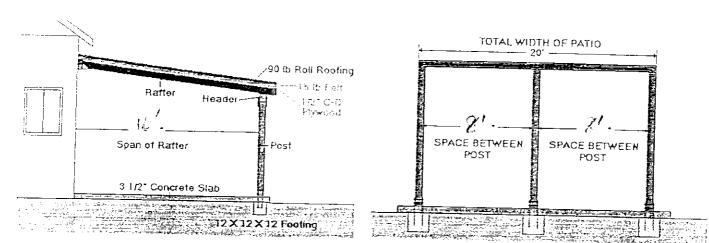
101 N. 'D' STREET, PERRIS, CA 92570-2200 TEL: (909) 943-5003 FAX: (909) 943-3293

# BUILDING PERMIT APPLICATION

PROJECT	PERMIT NO:
INFORMATION	02-709
Site Address:	
Property Owner: Fablo	State: Ca Zip: 92510
Address 34 w	3080 Wilson Are
City: perris	State: Ca Zip: 92510
Phone: 909) 659-	4882
Job Description: Build	lin a Patio (10×56')
Applicant: Fabio	lope &
Address: 337 W Son	njacinto AVE
City: pers	State: Ca Zip: 92520
Phone: (909) 657.	Jope 2/ njacinto AVE   State: ca   Zip: 92570 4882
Contractor:	
Address:	
City:	State: Zip:
Phone:	
Business License:	Contractor's License:



# PLOT PLAN Draw the location of the Patio with its width and length, also the measured distance to the fence lines.



Note: Prior to final inspection the Patio must be painted.

# City of Perris

MOBILE HOME PERMIT Permit No: 01-00824

101 NORTH "D" STREET, PERRIS, CALIFORNIA 92570-1998 • (909) 943-5003 • FAX (909) 943-3293

Job Address:

3080 WILSON

Issued: 10/31/2001

Parcel No:

306380016

Expires: 04/29/2002

Applicant:

MEDINA JESUS M

Owner:

VAQUERO MARIA

30440 SAN JACINTO

HEMET CA 92544

Description: M/H PERMANENT FOUNDATION

Valuation:

\$0.00 0

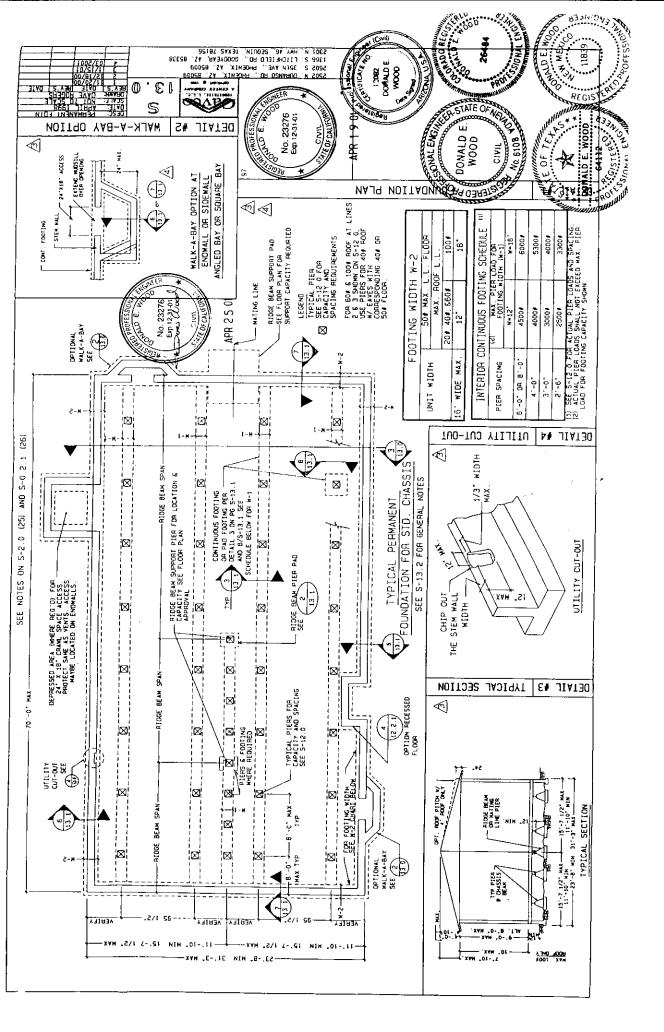
Building	\$123.00	Dev Fees-Community Fac	\$0.00
Plan Check	\$20.00	Police Police	\$0.00
Strong Motion	\$7.00	Fire	\$0.00
Electrical	\$0.00	Parks/Re	\$0.00
Mechanical	\$0.00	Library	\$0.00
Plumbing	\$0.00	Streets	\$0.00
Data Proc. Fee	\$8,45	Master Drainage Fees	\$0.00
Investigation	\$0.00	Stephens Kangaroo Rat	\$0.00
Add'l Inspect	\$0.00		

Total Calculated Fee Additional Fees Total Permit Fees Total Payments BALANCE DUE

\$158.45 \$0.00 \$158.45 \$158.45 \$0.00



This permit becomes null and void if work or construction is not commenced within 180 days, or if construction or work is suspended or abandoned for a period of 180 days at anytime after work is commenced. I hereby certify that I have read and examined this application and know the same to be true and correct. All provisions of laws and ordinances governing this type of work will be complied with whether specified herein or not. The granting of a permit does not presume to give authority to violate or cancel the provisions of any other state or local law regulating construction or the performance of construction.



3 site plans



# **CITY OF PERRIS**

DEPARTMENT OF PLANNING AND COMMUNITY DEVELOPMENT BUILDING AND SAFETY DIVISION

101 N. 'D' STREET, PERRIS, CA 92570-2200 TEL.: (909) 943-5003 FAX: (909) 943-3293

V# 1770

BUILDING PERMIT APPLICATION

1		
PROJECT	PERMIT NO:	
INFORMATION	01-60	699
Site Address: 3080	Univision Aug	
Property Owner: Mo	ria Vaguera	)
Address: 332 W.	Sandacinto	5
City: Perris	State: Co	Zip: 9252
Phone: (909) 652	- 4882	
Job Description:	EMO 1	1-H (2)
Applicant: MARIA V.	AQUERO	
Address: 337 w.	San Jacinto a	v-
Address: 337 W City: PERRIS	State: CAL.	Zip: 92570
Phone: 909 65	74882	
Contractor: OWNER	/ BUILDER	
Address: Same AS A	60VE	
Contractor: OWNER Address: Same AS A City:	State:	Zip:
Phone:		
Business License:	Contractor's Li	cense:




# CITY OF PERRIS

DEPARTMENT OF PLANNING AND COMMUNITY DEVELOPMENT BUILDING AND SAFETY DIVISION

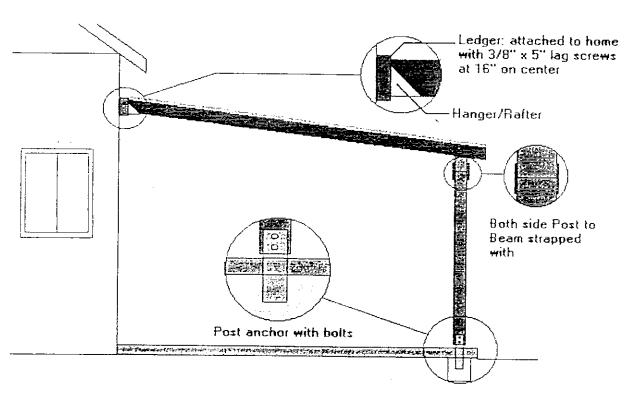
101 N. 'D' STREET, PERRIS, CA 92570-2200 TEL.: (909) 943-5003 FAX: (909) 943-3293

# **BUILDING PERMIT APPLICATION**

PROJECT	PERMIT NO:
INFORMATION	02-709
Site Address:	
Property Owner: Fable	s lover
Address: 35 W	3080 Wilson Am
City: Perris	State: Ca Zip: 92510
Phone: 909) 659-	4882
Job Description: Rui/a	lin a Patio (10×56')
•	
Applicant: Fabio	lope 2
Address: 337 W Saw	vacinto AVE
City: pers	Lope 2 njacinto AVE State: ca Zip: 92570 4889
Phone: (909) 657-	4882
Contractor:	
Address:	
City:	State: Zip:
Phone:	
Business License:	Contractor's License:



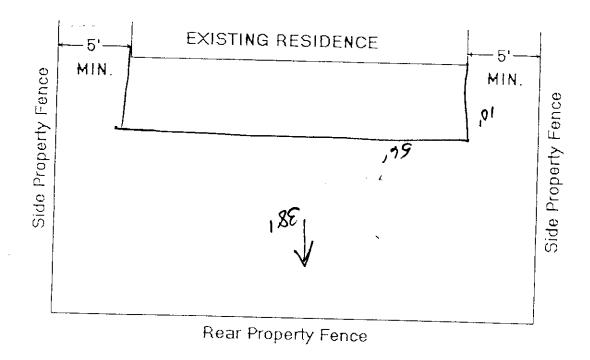
# SOLID PATIO DETAIL FOR ACCEPTABLE DESIGN



- Size and spacing between Rafters are based on the SPAN TABLE.
- Slab thickness is a of 3 ½".
- > Footing at each post is a minimum 12" deep by 12"wide.
- > Header Beam is based on the spacing between the vertical posts.
- Minimum size of vertical post is 4 " x 4".

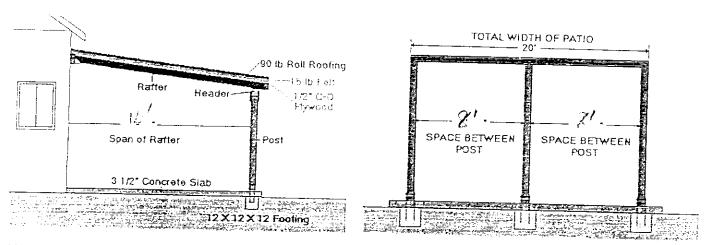
#### SPAN TABLE

SIZE	SPACING	SPAN OF RAFTER	HEADER BEAM SIZE	SPACE BETWEEN POSTS
2 X 6	12 " O.C.	15' 8"	4 X 6	4 TO 5'
2 X 6	16 "	13' 6"	4 X 8	6 TO 7'
X 2 X 6	24 "	11' 1"	→ 4 X 10	8 TO 9'
2 X 8	12 "	20' 7"	4 X 12	9 TO 11'
2 X 8	16 "	17' 9"	4 X 14	12 TO 13'
2 X 8	24 "	14' 7"	6 X 6	4 TO 7'
2 X 10	12 "	26' 3''	6 X 8	8 TO 11.
2 X 10	16 "	22' 9"	6 X 10	11 TO 14'
2 X 10	24 "	18' 7"		



PLOT PLAN

Draw the location of the Patio with its width and length, also the measured distance to the fence lines.



Note: Prior to final inspection the Patio must be painted.

# City of Perris

MOBILE HOME PERMIT Permit No: 01-00824

101 NORTH "D" STREET, PERRIS, CALIFORNIA 92570-1998 • (909) 943-5003 • FAX (909) 943-3293

Job Address:

3080 WILSON AV PERR

Issued: 10/31/2001

Parcel No:

306380016

Expires: 04/29/2002

Applicant:

MEDINA JESUS M

Owner:

VAQUERO MARIA

30440 SAN JACINTO ST

HEMET CA 92544

Description: M/H PERMANENT FOUNDATION

Valuation:


\$0.00 0

#### FEE SUMMARY

	THE STATE OF THE S		
Building	\$123.00	Dev Fees-Community Fac	\$0.00
Plan Check	\$20.00	Police	\$0.00
Strong Motion	\$7.00	Fire	\$0.00
Electrical	\$0.00	Parks/Re	\$0.00
Mechanical	\$0.00	Library	\$0.00
Plumbing	\$0.00	Streets	\$0.00
Data Proc. Fee	\$8,45	Master Drainage Fees	\$0.00
Investigation	\$0.00	Stephens Kangaroo Rat	\$0.00
Add'l Inspect	\$0.00		

Total Calculated Fee
Additional Fees
Total Permit Fees
Total Payments
BALANCE DUE

\$158.45 \$0.00 \$158.45 \$158.45 \$0.00



This permit becomes null and void if work or construction is not commenced within 180 days, or if construction or work is suspended or abandoned for a period of 180 days at anytime after work is commenced. I hereby certify that I have read and examined this application and know the same to be true and correct. All provisions of laws and ordinances governing this type of work will be complied with whether specified herein or not. The granting of a permit does not presume to give authority to violate or cancel the provisions of any other state or local law regulating construction or the performance of construction.

3 site plans



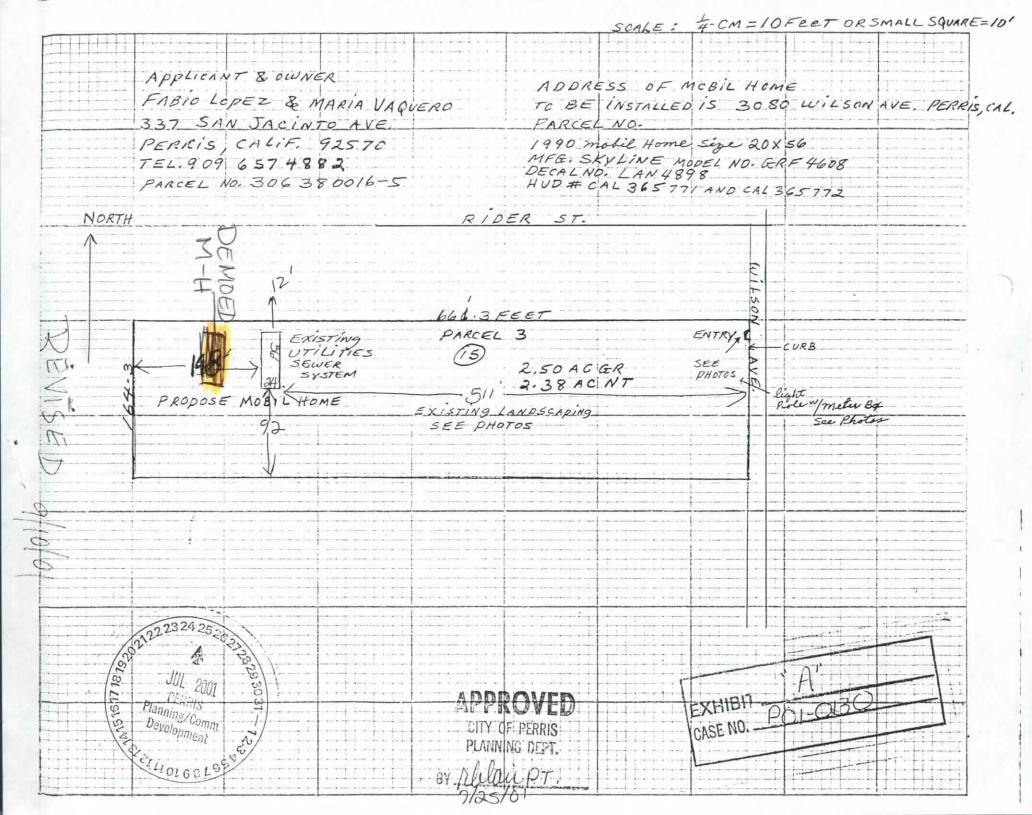
# **CITY OF PERRIS**

DEPARTMENT OF PLANNING AND COMMUNITY DEVELOPMENT BUILDING AND SAFETY DIVISION

101 N. 'D' STREET, PERRIS, CA 92570-2200 TEL.: (909) 943-5003 FAX: (909) 943-3293

1#1770

	* *****   DDY	YOUMYON
BUILDING PER	MIT APPI	Demo 10
7	_	Demo 10
PROJECT	PERMIT NO:	
INFORMATION	01-00	699
Site Address: 3080 W	-	
Property Owner: Mari	a vaguer	0
Address: 377 (D.	Sandacint	0
Address: 33> W. S	State:	Zip: 92520
Phone: (909) 652-		
Job Description: DE	MO	M-H (2)
Applicant: MARIA VAG	VERO	
Address: 337 W. Sas City: PERRIS	State: CAC	Zip: 92570
Phone: 909 657	4882	
7	7000	
With California and a second		
Contractor: OWNER /.	BUILDED	
Address: Same AS Abo		
City:	State:	Zip:
Phone:	0.000	1
Business License:	Contractor's L	icense:
Dustriess Dicertse.	Continuoto. O L	



No. 08970

# City of Perris

MOBILE HOME PERMIT Permit No: 01-00824

101 NORTH "D" STREET, PERRIS, CALIFORNIA 92570-1998 • (909) 943-5003 • FAX (909) 943-3293

Job Address:

3080 WILSON AV PERR

10/31/2001

Parcel No:

306380016

Issued:

Expires: 04/29/2002

Applicant:

MEDINA JESUS M

Owner:

VAQUERO MARIA

30440 SAN JACINTO ST

HEMET CA 92544

Description: M/H PERMANENT FOUNDATION

Valuation:

\$0.00 0

#### FEE SUMMARY

D. H.lina	\$123.00	Dev Fees-Community Fac	\$0.00
Building		Police	\$0.00
Plan Check	\$20.00		
Strong Motion	\$7.00	Fire	\$0.00
Electrical	\$0.00	Parks/Re	\$0.00
Mechanical	\$0.00	Library	\$0.00
Plumbing	\$0.00	Streets	\$0.00
Data Proc. Fee	\$8.45	Master Drainage Fees	\$0.00
Investigation	\$0.00	Stephens Kangaroo Rat	\$0.00
Add'l Inspect	\$0.00		

Total Calculated Fee Additional Fees Total Permit Fees Total Payments BALANCE DUE

\$158.45 \$0.00 \$158.45 \$158.45 \$0.00

BY 1-11-01

This permit becomes null and void if work or construction is not commenced within 180 days, or if construction or work is suspended or abandoned for a period of 180 days at anytime after work is commenced. I hereby certify that I have read and examined this application and know the same to be true and correct. All provisions of laws and ordinances governing this type of work will be complied with whether specified herein or not. The granting of a permit does not presume to give authority to violate or cancel the provisions of any other state or local law regulating construction or the performance of construction.

(This ea	CERTIFICATE OF EXEMPTION FROM			
certify	ction need not be completed if the permit is for one hundred dollars ( that in the performance of the work for which this permit is issued, I s resation Laws of California.	\$100) or less) shall not empl	oy any person in any manner so as to become subj	ect to the Workers'
Data	Applicant Signature		A LONG PART TOU	
NOTICE	TO APPLICANT: If, after making this Certificate of Exemption, you st	nould become	Publish to Workship Commonwells and Market	
must for	trivial comply with social provisions of this pointill shall be deemed te	voked.		e Labor Code, you
I herby a	CONSTRUCTIOn that there is a construction lending agency for the performance			
Lender's		Of the work to	which this permit is issued (Sec. 3097, Civ. C.).	
Lender's	s Address			
I certify to building	that I have read this application and state that the information containe ng construction, and hereby authorized representatives of this City to	ed herein is co enter upon th	rrect. I agree to comply with all City ordinances and se above-mentioned property for inspection purpose	State laws relating
			Signature of Applicant or Agent	Date
	HAZARDOUS MA	TERIAL DEC		Date
☐ YES	WILL THE APPLICANT OR FUTURE BUILDING OCCUPANT HANDLE HAZARDOUS MATERIAL OR A MIXTURE CONTAINING A HAZARDOUS MATERIAL EQUAL TO OR GREATER THAN THE AMOUNTS SPECIFIED ON THE HAZARDOUS MATERIALS	□ YES	WILL THE PROPOSED BUILDING OR MODIFIED 1000 FEET OF THE OUTER BOUNDARY OF A	SCHOOL?
□ YES	INFORMATION GUIDE? WILL THE INTENDED USE OF THE BUILDING BY THE APPLICANT	□ YES □ NO	I HAVE READ THE HAZARDOUS MATERIAL IN AND THE SCAOMD PERMITTING CHECKLIST. REQUIREMENTS UNDER THE STATE OF CALIFO SAFETY CODE, SECTION 25505, 25533, AND 2 HAZARDOUS MATERIALS REPORTING.	UNDERSTAND MY
	CHECKLIST FOR GUIDELINES.		CHINES OF	
	PRINT NAME Tesus m Medine		OWNER OR AUTHORIZED AGENT X	
	WORKERS' COMPE	NSATION DE	CLARATION	
I hereby	affirm under penalty of perjury one of the following declarations:		Table 1 to 1 to 1 to 1	
or the wo	eve and will maintain a certificate of consent to self-insure for workers' of ork for which this permit is issued.  Ave and will maintain workers' compensation insurance, as required by My workers' compensation insurance carrier and policy number are.	Section 3700		
Carrier	state Fond-			
comply v	umber  299-1897  Ition need not be completed if the permit is for on a hundred dollars (5) artify that in the performance of the work for which this permit is issued, sation laws of California, and agree that it I should become subject to the with those provisions.  Applicant	I shall not em workers' com	pensation provisions of Section 3700 of the Labor Co	de, I shall forthwith
SECTION	IG: FAILURE TO SECURE WORKERS' COMPENSATION COVERAGE IS NES UP TO ONE HUNDRED THOUSAND DOLLARS (\$100,000), IN A N 3706 OF THE LABOR CODE, INTEREST, AND ATTORNEY'S FEES.	ADDITION TO	THE COST OF COMPENSATION, DAMAGES AS F	PENALTIES, AND PROVIDED FOR IN
The Dec	larations below are mandated by the State of California under Section  LICENSED CONTR.			
Thereby	affirm that I am licensed under provisions of Chapter 9 (commencing w			de, and my license
is in tull t	orce and effect.			
License	class 247 Lic. No. 74240 for Signature Jesus m Woods.	-	Date /	0/3/01
Contract	or Signature Jesus m Wood 1.		ATION	
statemer Business	affirm that I am exempt from the Contractor's License Law for the follow a permit to construct, alter, improve, demolish, or repair nay structure at that he or she is licensed pursuant to the provisions of the Contract and Professions Code) or that he or she is exempt therefrom and the subjects the applicant to a civil penalty of not more than five hundred	re, prior to its ctor's License basis for the a	issuance, also requires the applicant for such perr Law (Chapter 9 commencing with Section 7000) of illeged exemption, Any violation of Section 7031.5 b	nit to file a signed
work him improver	s owner of the property, or my employees with wages as their sole com siness and Professions Code. The Contractors License Law does not neelf or herself or through his or her own employees, provided that s ment is sold within one year of completion, the owner-builder will have	apply to an or uch improven the burden of	wher of property who builds or improves thereon, a nents are not intended or offered for sale. If, howev proving that he or she did not build or improve for the	nd who does such er, the building or e purpose of sale).
Contract	as owner of the property, am exclusively contacting with licensed cor- or's License Law does not apply to an owner of property who builds of to the Contractors License Law.).	improves the	reon and who contracts for such projects with a cor	ssions Code. The tractor(s) licenses
l ar	m exempted Section B.& P.C	o. for this reas	ori de la companya de	
Data	131/0/ Owner Signature Jesus m n	edin	dy.	



## **CITY OF PERRIS**

DEPARTMENT OF PLANNING AND COMMUNITY DEVELOPMENT BUILDING AND SAFETY DIVISION

101 N. D'STREET, PERRIS, CA 92570-2200 TEL.: (909) 943-5003 FAX: (909) 943-3293

### **BUILDING PERMIT APPLICATION**

PROJECT	PERMIT NO:
INFORMATION	01-824
Site Address: 3080	1. WILSON AVE
	sero maria
Address: 3080 WI	SON AVE
City: parres	State: ca Zip: 92578
	0256. 909 65257 23
Job Description:	
Demanete	Fundation
Applicant: Tesus	medino
Address: 30440 Sa	NJacinso I T State: Ca Zip: 99.500
City: Hemer	State: Zip: 99.500
Phone: 909 239225	6. House 6525723
Contractor: Jesus	m Medine
Address: 30440 Sa	on Thein TO ST
City: Hemer	State: Ca Zip: 92548
Phone: 909 652 57	23-004 2392256
Business License:	Contractor's License: 742 402

PERMIT NO.

			PERRIS, CALIFORNIA				1070
CONS	STRUCTION ESTIMATE		ELECTR	ICAL FEES		PLUMBING FEES	
1ST FL.	SQ. FT. @	200	NO.		NO.		
2ND FL.	SQ. FT. @						1000
POR.	SQ FT @				S		
GAR	SQ. FT @		POLES				
CAR P. 70	O SQ FT @9.31	6517.	SIGNS			DRAINAGE PIPING	3 -
WALL	SQ. FT. @	- 0.	TRANS, AND/ OR T. CLK.			DRINKING FOUNTAIN	
ROOM ADD.	SQ FT @	A CHES	MOTOR	H.P.		URINAL	100
AWNING //73	S SQ FT. 69.3/	P10971 -	MOTOR	HP		WATER PIPING	
ESTIMATED VALU	71.01	- ·	MOTOR	H.P.		FLOOR DRAIN	
	MECHANICAL FEES	20.	MOTOR	HP.		WATER SOFTENER	
VENT SYSTEM   FAI	AN DEVAP COOL DHOOT		MOTOR	H.P.		WASHER (AUTO) (DISH)	
APPLIANCE			FIXTURES			GARBAGE DISPOSAL	1 1
	WALL   FLOOR   SUSPEND	DED.	OUTLETS			LAUNDRY TRAY	
The second secon	WALL DI FLOOR DISOSPERAL	JED .	SUB-PANEL			KITCHEN SINK	
	П. п. П. п.		SUB-PANEL				
	AL DEPG DOIL		DANICE AND OR	OVEN		WATER CLOSET	
APPLIANCE VENT			RANGE AND/OR	OVEN		LAVATORY	
INCINERATOR DOMESTI			WATER HEATER	1 10	74	SHOWER	
	FORCED GRAVITY		SPACE HEATER		- 2	BATH TUB	
SMOKE DETECTOR			CONSTRUCTION			WATER HEATER	
FIRE PLACE			SERVICE ENTRAN	ICE		SEWAGE DISPOSAL	
PERMIT FEE			RESID, 2½ SQ. FT			HOUSE SEWER	
A SULVERSE			GARAGE 11/2 SQ. F	T		GAS PIPING	
			PERMIT FEE			PERMIT FEE	
SET BACK	LOT SIZE	JSE ZONE	THE PROPERTY OF THE PARTY OF TH	1		1	
S R			3/30 W	12504		YSIS TSUB	DATE,
	122		USE OF BUILDING	12'X46	ism'	NOOD PATIO	Za/
	1.22	FIRE ZONE	1-13'6X4	12'X46'	1×50'	VSUS TSUS Was Paris	DATE / 28/20
STRONG MOTION FEE			1-13'6X4	12'X 46'	1×50'	VSUS TSCOE WOOD PAPER COLLES UNITS VALUATION	DATE 28
STRONG MOTION FEE	58.	FIRE ZONE  3 CHECKED BY	COMMUNITY PERRIS	12'X 46'	1×50'	17.438.	OFFICE
STRONG MOTION FEE	58.	3	COMMUNITY PERRIS LEGAL DESCRIPTION		1×50'	17438.	OFFICE NUMBER
STRONG MOTION FEE	58.	3 CHECKED BY	COMMUNITY PERRIS LEGAL DESCRIPTION		ix 50'	17438.	1923
STRONG MOTION FEE PLAN CHECK LIGHTANSE	58.	3	COMMUNITY PERRIS LEGAL DESCRIPTION		ix 50'	17438.	OFFICE NUMBER 1923 D PERMIT
STRONG MOTION FEE PLAN CHECK LIGHTANSE	58.	GROUP TYPE	COMMUNITY PERRIS LEGAL DESCRIPTION 2.50 AC 306 - 3	us 68 280-0	1×50'	77438. PERMIT 068- 029- SUPP TO	1923
STRONG MOTION FEE  PLAN CHECK LIGORATION MECHANICAL FEE  CONSTRUCTION FEE	58.	3 CHECKED BY	COMMUNITY PERRIS LEGAL DESCRIPTION 2.50 AC 306 - 3		1×50'	17438.	1923
PLAN CHECK LIGHTHEE MECHANICAL FEE CONSTRUCTION FEE	58.	GROUP TYPE	COMMUNITY PERRIS LEGAL DESCRIPTION 2.50 AC 306 - 3	us 68 280-0	1×50'	77438. PERMIT 068- 029- SUPP TO	1923
PLAN CHECK AGENTALES MECHANICAL FEE CONSTRUCTION FEE	58.	GROUP TYPE  SPEC INSP.	COMMUNITY PERRIS LEGAL DESCRIPTION 2.50 AC 306 - 3 BOND \$ BOND	45 68 380 - C CASH PLAN FILE	*	PERMIT PERMIT SUPP TO	1923
PLAN CHECK AGENTALES MECHANICAL FEE CONSTRUCTION FEE	58.	GROUP TYPE  SPEC INSP.	COMMUNITY PERRIS LEGAL DESCRIPTION 2.50 AC 306 - 3 BOND \$ BOND	45 68 380 - C CASH PLAN FILE	*	77438. PERMIT 068- 029- SUPP TO	1923
PLAN CHECK LIGHTANCE MECHANICAL FEE CONSTRUCTION FEE ELECTRICAL FEE	114.	GROUP TYPE  SPEC. INSP.  PLAN CHECKER	COMMUNITY PERRIS LEGAL DESCRIPTION  2.50 AC  306 - 3  BOND \$ BOND  CIT  THIS PERMIT S DAYS. CESSATION	SSO-C CASH PLAN FILE  Y OF PERF	RIS • PH	PERMIT PERMIT SUPP TO	1923  PERMIT  WITHIN 60
PLAN CHECK ACCUMANCE MECHANICAL FEE CONSTRUCTION FEE ELECTRICAL FEE PLUMBING FEE CASH CHECK	1/4. ————————————————————————————————————	GROUP TYPE  SPEC. INSP.  PLAN CHECKER  N.C.	COMMUNITY PERRIS LEGAL DESCRIPTION 2.50 AC 306 - 3 BOND \$ BOND  CIT THIS PERMIT S DAYS, CESSATION BECOME VOID.	CASH PLAN FILE  Y OF PERF  HALL BECOME  OF WORK FO	RIS • PH	PERMIT A+3 SUPPLICATION FINAL DATE INSPECTOR  FINAL DATE INSPECTOR  SINOT COMMENCED S SHALL ALSO CAUSE P	WITHIN 60 PERMIT TO
PLAN CHECK ACCUMANCE MECHANICAL FEE CONSTRUCTION FEE ELECTRICAL FEE PLUMBING FEE CASH CHECK	58.— 1/4.— S \$ 175.	GROUP TYPE  SPEC. INSP.  PLAN CHECKER  N.C.	COMMUNITY PERRIS LEGAL DESCRIPTION  2.50 AC  306 — 3  BOND \$ BOND  CIT  THIS PERMIT S DAYS, CESSATION BECOME VOID, I HEREBY AGRE DONE IN ACCORDA	CASH PLAN FILE  Y OF PERF  HALL BECOME  OF WORK FO	RIS • PH	FINAL DATE INSPECTO  FINAL DATE  FINAL	WITHIN 60 DERMIT TO
PLAN CHECK ACCUMANCE  MECHANICAL FEE  CONSTRUCTION FEE  ELECTRICAL FEE  PLUMBING FEE  CASH CHECK	1/4. ————————————————————————————————————	GROUP TYPE  SPEC. INSP.  PLAN CHECKER  N.C.	COMMUNITY PERRIS LEGAL DESCRIPTION 2.50 AC 306 - 3 BOND \$ BOND  CIT THIS PERMIT S DAYS. CESSATION BECOME VOID. I HEREBY AGRE DONE IN ACCORD. STATE OF CALIFO	CASH PLAN FILE  Y OF PERF HALL BECOME OF WORK FO	VOID IF WOOR 120 DAY	FINAL DATE INSPECTOR  SUPPLICATION  FINAL DATE INSPECTOR  SUPPLICATION	WITHIN 60 DERMIT TO IT WILL BE S AND THE ISURANCE
PLAN CHECK ACCUMINED  MECHANICAL FEE  CONSTRUCTION FEE  ELECTRICAL FEE  PLUMBING FEE  CASH CHECK ECCIVED BY	S\$ \$ 175.  K M.O.  SEWAGE SY	GROUP TYPE  SPEC INSP.  PLAN CHECKER  N.C.  STEM	COMMUNITY PERRIS LEGAL DESCRIPTION  2.50 AC  306 - 5  BOND \$ BOND  CIT  THIS PERMIT S DAYS. CESSATION BECOME VOID. I HEREBY AGRE DONE IN ACCORD STATE OF CALIFO UPON MY EMPLOY COVERING CONTR	CASH PLAN FILE  Y OF PERF  HALL BECOME  OF WORK FOR  EETHAT ALL WO  ANCE WITH THE  BRIAL I ALSO A  EES. COMPLIAN  EES. COMPLIAN	VOID IF WOOR 120 DAY	FINAL DATE INSPECTOR  FINAL DATE  FINA	WITHIN 60 DERMIT TO IT WILL BE S AND THE ISURANCE
PLAN CHECK AGRICATION FEE  MECHANICAL FEE  CONSTRUCTION FEE  PLUMBING FEE  TOTAL FEE  CASH CHECK ECCIVED BY  TOTAL FEE  CASH CHECK CONSTRUCTION FEE  CONSTRUCTION FE	S \$ 175.  K MO.  SEWAGE SY  T LL  OFF SITE IMPROV	GROUP TYPE  SPEC INSP.  PLAN CHECKER  PLAN CHECKER  EMENTS REQ:	COMMUNITY PERRIS LEGAL DESCRIPTION  2.50 AC  306 - 3  BOND \$ BOND  CIT  THIS PERMIT S DAYS. CESSATION BECOME VOID. I HEREBY AGRE DONE IN ACCORDA STATE OF CALIFO UPON MY EMPLOY COVERING CONTR	CASH PLAN FILE  Y OF PERF  HALL BECOME  OF WORK FOR  EETHAT ALL WO  ANCE WITH THE  BRIAL I ALSO A  EES. COMPLIAN  EES. COMPLIAN	VOID IF WO IR 120 DAY ORK IN CONI ORDINANCI GREE TO C ICE WITH LA	FINAL DATE INSPECTOR  SUPPLICATION  FINAL DATE INSPECTOR  SUPPLICATION  SUPPLICATION  SUPPLICATION  FINAL DATE INSPECTOR  SUPPLICATION  SUPPLICATION  SUPPLICATION  FINAL DATE INSPECTOR  SUPPLICATION  SUPPLICATION	WITHIN 60 PERMIT TO IT WILL BE S AND THE ISURANCE
PLAN CHECK AGRICATION FEE  MECHANICAL FEE  CONSTRUCTION FEE  PLUMBING FEE  TOTAL FEE  CASH CHECK ECCIVED BY  TOTAL FEE  CASH CHECK CONSTRUCTION FEE  CONSTRUCTION FE	S \$ 175.  K MO.  SEWAGE SY  T LL  OFF STIT IMPROV	GROUP TYPE  SPEC INSP.  PLAN CHECKER  N.C.  STEM	COMMUNITY PERRIS LEGAL DESCRIPTION 2.50 AC 306 - 3 BOND \$ BOND  CIT  THIS PERMIT S DAYS. CESSATION BECOME VOID. I HEREBY AGRE DONE IN ACCORDA STATE OF CALIFO UPON MY EMPLOY COVERING CONTR	CASH PLAN FILE  Y OF PERF  HALL BECOME  HOF WORK FOR  ENTER THAT ALL WO  ANCE WITH THE  BES. CAMPLIAN  ACTORS IS ALS	VOID IF WO IR 120 DAY ORK IN CONI ORDINANCI GREE TO LI ICE WITH LI	FINAL DATE INSPECTOR  FINAL DATE  FINA	WITHIN 60 PERMIT TO IT WILL BE S AND THE ISURANCE
PLAN CHECK ASSISTANCE	S\$ \$ /75.  K M.O.  SEWAGE SY  T LL  OFF SITE IMPROV	GROUP TYPE  SPEC INSP.  PLAN CHECKER  PLAN CHECKER  EMENTS REQ:	COMMUNITY PERRIS LEGAL DESCRIPTION 2.50 AC 306 - 3 BOND \$ BOND  CIT THIS PERMIT S DAYS. CESSATION BECOME VOID. I HEREBY AGRE DONE IN ACCORD. STATE OF CALIFO UPON MY EMPLOY COVERING CONTR	CASH PLAN FILE  Y OF PERF  HALL BECOME  OF WORK FOR  EETHAT ALL WO  ANCE WITH THE  BRIAL I ALSO A  EES. COMPLIAN  EES. COMPLIAN	VOID IF WO IR 120 DAY ORK IN CONI ORDINANCI GREE TO LI ICE WITH LI	FINAL DATE INSPECTOR  SUPPLICATION  FINAL DATE INSPECTOR  SUPPLICATION  SUPPLICATION  SUPPLICATION  FINAL DATE INSPECTOR  SUPPLICATION  SUPPLICATION  SUPPLICATION  FINAL DATE INSPECTOR  SUPPLICATION  SUPPLICATION	WITHIN 60 PERMIT TO IT WILL BE S AND THE ISURANCE
TALL CODES & B. GUTTER, 1910	S\$ \$ /75.  K M.O.  SEWAGE SY  T LL  OFF SITE IMPROV	GROUP TYPE  SPEC INSP.  PLAN CHECKER  PLAN CHECKER  EMENTS REQ:	COMMUNITY PERRIS LEGAL DESCRIPTION 2.50 AC 306 - 3 BOND \$ BOND  CIT  THIS PERMIT S DAYS. CESSATION BECOME VOID. I HEREBY AGRE DONE IN ACCORDA STATE OF CALIFO UPON MY EMPLOY COVERING CONTR	CASH PLAN FILE  Y OF PERF  HALL BECOME  HOF WORK FOR  ENTER THAT ALL WO  ANCE WITH THE  BES. CAMPLIAN  ACTORS IS ALS	VOID IF WO IR 120 DAY ORK IN CONI ORDINANCI GREE TO LI ICE WITH LI	FINAL DATE INSPECTOR  SUPPLICATION  FINAL DATE INSPECTOR  SUPPLICATION  SUPPLICATION  SUPPLICATION  FINAL DATE INSPECTOR  SUPPLICATION  SUPPLICATION  SUPPLICATION  FINAL DATE INSPECTOR  SUPPLICATION  SUPPLICATION	WITHIN 60 PERMIT TO IT WILL BE S AND THE ISURANCE
T ALL CODES & B. GUTTER STD	S \$ /75.  K M.O. SEWAGE SY  T LL  OFF SITE IMPROV  EWALK, 2 PAVED	GROUP TYPE  SPEC INSP.  PLAN CHECKER  PLAN CHECKER  EMENTS REQ:	COMMUNITY PERRIS LEGAL DESCRIPTION 2.50 AC 306 - 3 BOND \$ BOND  CIT THIS PERMIT S DAYS. CESSATION BECOME VOID. I HEREBY AGRE DONE IN ACCORD. STATE OF CALIFO UPON MY EMPLOY COVERING CONTR	CASH PLAN FILE  Y OF PERF  HALL BECOME  HOF WORK FOR  ENTER THAT ALL WO  ANCE WITH THE  BES. CAMPLIAN  ACTORS IS ALS	VOID IF WO IR 120 DAY ORK IN CONI ORDINANCI GREE TO LI ICE WITH LI	FINAL DATE INSPECTOR  SUPPLICATION  FINAL DATE INSPECTOR  SUPPLICATION  SUPPLICATION  SUPPLICATION  FINAL DATE INSPECTOR  SUPPLICATION  SUPPLICATION  SUPPLICATION  FINAL DATE INSPECTOR  SUPPLICATION  SUPPLICATION	WITHIN 60 DERMIT TO IT WILL BE S AND THE ISURANCE
T ALL CODES & B. GUTTER STD	S \$ /75.  K M.O. SEWAGE SY  T LL  OFF SITE IMPROV  EWALK, 2 PAVED	GROUP TYPE  SPEC INSP.  PLAN CHECKER  PLAN CHECKER  EMENTS REQ:	COMMUNITY PERRIS LEGAL DESCRIPTION 2.50 AC 306 - 3 BOND \$ BOND  CIT THIS PERMIT S DAYS. CESSATION BECOME VOID. I HEREBY AGRE DONE IN ACCORD. STATE OF CALIFO UPON MY EMPLOY COVERING CONTR	CASH PLAN FILE  Y OF PERF  HALL BECOME  HOF WORK FOR  ENTER THAT ALL WO  ANCE WITH THE  BES. CAMPLIAN  ACTORS IS ALS	VOID IF WO IR 120 DAY ORK IN CONI ORDINANCI GREE TO LI ICE WITH LI	FINAL DATE INSPECTOR  SUPPLICATION  FINAL DATE INSPECTOR  SUPPLICATION  SUPPLICATION  SUPPLICATION  FINAL DATE INSPECTOR  SUPPLICATION  SUPPLICATION  SUPPLICATION  FINAL DATE INSPECTOR  SUPPLICATION  SUPPLICATION	WITHIN 60 DERMIT TO IT WILL BE S AND THE ISURANCE
PLAN CHECK AGAINST MECHANICAL FEE  CONSTRUCTION FEE  PLUMBING FEE  CASH CHECK CASH CHECK COLUMBING FEE  CASH CHECK C	S \$ /75.  K M.O. SEWAGE SY  T LL  OFF SITE IMPROV  EWALK, 2 PAVED	GROUP TYPE  SPEC INSP.  PLAN CHECKER  PLAN CHECKER  EMENTS REQ:	COMMUNITY PERRIS LEGAL DESCRIPTION 2.50 AC 306 - 3 BOND \$ BOND  CIT THIS PERMIT S DAYS. CESSATION BECOME VOID. I HERBY AGRE DONE IN ACCORD STATE OF CALIFO UPON MY EMPLOY COVERING CONTR  OWNER  ADDRESS  3/30 AC WOOLA	CASH PLAN FILE  Y OF PERF  HALL BECOME  OF WORK FOR  ENTER THAT ALL WO  ANCE WITH THE  PRINIA. I ALSO A  EES. COMPLIAN  ACTORS IS ALS	VOID IF WOOR 120 DAY ORK IN CONTORDINANCI GREE TO CO	FINAL DATE INSPECTOR  SUPPLICATION  FINAL DATE INSPECTOR  SUPPLICATION  SUPPLICATION  SUPPLICATION  FINAL DATE INSPECTOR  SUPPLICATION  SUPPLICATION  SUPPLICATION  FINAL DATE INSPECTOR  SUPPLICATION  SUPPLICATION	WITHIN 60 DERMIT TO IT WILL BE S AND THE ISURANCE
T ALL CODES & B. GUTTER STD	S \$ /75.  K M.O. SEWAGE SY  T LL  OFF SITE IMPROV  EWALK, 2 PAVED	GROUP TYPE  SPEC INSP.  PLAN CHECKER  PLAN CHECKER  EMENTS REQ:	COMMUNITY PERRIS LEGAL DESCRIPTION  2.50 AC  306 - 3  BOND \$ BOND  CIT  THIS PERMIT S DAYS. CESSATION BECOME VOID. I HEREBY AGRE DONE IN ACCORD STATE OF CALIFO UPON MY EMPLOY COVERING CONTR  OWNER  ADDRESS  3/30 AC  1-2/3-6	CASH PLAN FILE  Y OF PERF  HALL BECOME  HOF WORK FOR  ENTER THAT ALL WO  ANCE WITH THE  BES. CAMPLIAN  ACTORS IS ALS	VOID IF WOOR 120 DAY ORK IN CONFORDINANCI GREE TO CO ICE WITH LA	FINAL DATE INSPECTO  FINAL DATE	WITHIN 60 DERMIT TO IT WILL BE S AND THE ISURANCE
TALL CODES & GUTTER STD	S \$ /75.  K M.O. SEWAGE SY  T LL  OFF SITE IMPROV  EWALK, 2 PAVED	GROUP TYPE  SPEC INSP.  PLAN CHECKER  PLAN CHECKER  EMENTS REQ:	COMMUNITY PERRIS LEGAL DESCRIPTION 2.50 AC 306 - 3 BOND \$ BOND  CIT THIS PERMIT S DAYS. CESSATION BECOME VOID. I HERBY AGRE DONE IN ACCORD STATE OF CALIFO UPON MY EMPLOY COVERING CONTR  OWNER  ADDRESS  3/30 AC WOOLA	CASH PLAN FILE  Y OF PERF  HALL BECOME  OF WORK FOR  ENTER THAT ALL WO  ANCE WITH THE  PRINIA. I ALSO A  EES. COMPLIAN  ACTORS IS ALS	VOID IF WOOR 120 DAY ORK IN CONFORDINANCI GREE TO CO ICE WITH LA	FINAL DATE INSPECTOR  SUPPLICATION  FINAL DATE INSPECTOR  SUPPLICATION  SUPPLICATION  SUPPLICATION  FINAL DATE INSPECTOR  SUPPLICATION  SUPPLICATION  SUPPLICATION  FINAL DATE INSPECTOR  SUPPLICATION  SUPPLICATION	WITHIN 60 DERMIT TO IT WILL BE S AND THE ISURANCE
T ALL CODES & B. GUTTER STD	S \$ /75.  K M.O. SEWAGE SY  T LL  OFF SITE IMPROV  EWALK, 2 PAVED	GROUP TYPE  SPEC INSP.  PLAN CHECKER  PLAN CHECKER  EMENTS REQ:	COMMUNITY PERRIS LEGAL DESCRIPTION  2.50 AC  306 - 3  BOND \$ BOND  CIT  THIS PERMIT S DAYS. CESSATION BECOME VOID. I HEREBY AGRE DONE IN ACCORD STATE OF CALIFO UPON MY EMPLOY COVERING CONTR  OWNER  ADDRESS  3/30 AC  1-2/3-6	CASH PLAN FILE  Y OF PERF  HALL BECOME  OF WORK FOR  ENTER THAT ALL WO  ANCE WITH THE  PRINIA. I ALSO A  EES. COMPLIAN  ACTORS IS ALS	VOID IF WOOR 120 DAY ORK IN CONFORDINANCI GREE TO CO ICE WITH LA	FINAL DATE INSPECTO  FINAL DATE	WITHIN 60 DERMIT TO IT WILL BE S AND THE ISURANCE
PLAN CHECK AGAINST MECHANICAL FEE  CONSTRUCTION FEE  PLUMBING FEE  CASH CHECK CASH CHECK COLUMBING FEE  CASH CHECK C	S \$ /75.  K M.O. SEWAGE SY  T LL  OFF SITE IMPROV  EWALK, 2 PAVED	GROUP TYPE  SPEC INSP.  PLAN CHECKER  PLAN CHECKER  EMENTS REQ:	COMMUNITY PERRIS LEGAL DESCRIPTION  2.50 AC  306 - 3  BOND \$ BOND  CIT  THIS PERMIT S DAYS. CESSATION BECOME VOID. I HEREBY AGRE DONE IN ACCORD STATE OF CALIFO UPON MY EMPLOY COVERING CONTR  OWNER  ADDRESS  3/30 AC  1-2/3-6	CASH PLAN FILE  Y OF PERF  HALL BECOME  OF WORK FOR  ENTER THAT ALL WO  ANCE WITH THE  PRINIA. I ALSO A  EES. COMPLIAN  ACTORS IS ALS	VOID IF WOOR 120 DAY ORK IN CONTORDINANCI ORGEN TO CONTORDINANCI ORG	FINAL DATE INSPECTO  FINAL DATE	WITHIN 60 DERMIT TO IT WILL BE S AND THE ISURANCE
STRONG MOTION FEE  PLAN CHECK ASSESSED FOR THE PLUMBING FEE  CONSTRUCTION FEE  ELECTRICAL FEE  PLUMBING FEE  CASH CHECK ECCIVED BY  ARE PROTACTION FEE  (10c st. 1t.)	S\$ \$ /75.  K M.O.  SEWAGE SY  T LL  OFF SITE IMPROV	GROUP TYPE  SPEC INSP.  PLAN CHECKER  PLAN CHECKER  EMENTS REQ:	COMMUNITY PERRIS LEGAL DESCRIPTION  2.50 AC  306 - 3  BOND \$ BOND  CIT  THIS PERMIT S DAYS. CESSATION BECOME VOID. I HEREBY AGRE DONE IN ACCORD STATE OF CALIFO UPON MY EMPLOY COVERING CONTR  OWNER  ADDRESS  3/30 AC  1-2/3-6	CASH PLAN FILE  Y OF PERF  HALL BECOME  OF WORK FOR  ENTER THAT ALL WO  ANCE WITH THE  PRINIA. I ALSO A  EES. COMPLIAN  ACTORS IS ALS	VOID IF WOOR 120 DAY ORK IN CONTORDINANCI ORGEN TO CONTORDINANCI ORG	FINAL DATE INSPECTOR  FINAL DATE  FINAL DATE INSPECTOR  FINAL DATE  FINAL	WITHIN 60 DERMIT TO IT WILL BE S AND THE ISURANCE

DEPARTMENT OF BUILDING & SAFE CITY OF PERRIS PERRIS, CALIFORNIA

PERMIT NO.

1923

						_							alle No	
-		CONSTRUC	CTION ESTIMA	TE			ELECTRIC	AL FEES	5		PLUM	BING FEES		
	Is	TFL S	Q FT. Ø			NO.				NO.				
	21	ND FL S	Q FT. @											
	PC	OR. S	Q FT. @											
	G	AR	Q. FT. @				POLES			-				9
	C		Q FT. @ 7 57				SIGNS			-			-	
	W		Q FT. @		25/7.					_	DRAINAGE PIPI	ING		
							OR T. CLK.				DRINKING FOL	INTAIN		
			Q FT @	,			MOTOR	H.P.			URINAL			
	AV		Q. FT. 0 1 3/	300	3-1-		MOTOR	H.P.			WATER PIPING			
		ESTIMATED VALUATION	N 5	trans	-		MOTOR	HP			FLOOR DRAIN			
		MECH	ANICAL FEES				MOTOR	H.P.			WATER SOFTE	NED		
		VENT SYSTEM   FAN	EVAP COOL   HO	OOD			MOTOR	HP		_				
		APPLIANCE						111		-	WASHER (AL			
		FURNACE UNIT WALL	TEOOR TRUST	ALCO CO.			FIXTURES			_	GARBAGE DISP	POSAL		
	>	AIR HANDLING UNIT	J FLOOR [] SUSPE	NUELI			OUTLETS				LAUNDRY TRAY	Y		
	ONLY						SUB PANEL				KITCHEN SINK			
	14	GAS PIPE NATURAL 1	LPG LI OIL								WATER CLOSE	T		
	O.	APPLIANCE VENT					RANGE AND OR OV	EN			LAVATORY			
	COMMERCIAL	INCINERATOR DOMESTIC	INDUS COM	M.			WATER HEATER				SHOWER			
	Σ	HEATING SYSTEM   FORCE	ED GRAVITY				SPACE HEATER				BATH TUB			
	8	SMOKE DETECTOR					CONSTRUCTION PO	E						
		FIRE PLACE					SERVICE ENTRANCE				WATER HEATER			
		PERMIT FEE							_	-	SEWAGE DISPO			
							RESID. 21/2 SQ. FT.			-	HOUSE SEWER	2		
							GARAGE 11/2 SQ. FT.				GAS PIPING			
-	_						PERMIT FEE				PERMIT FEE			
9	TRO	NG MOTION FEE THEOL RE	N DBL TOTAL F		MECHANICAL	PL	N CK FEE	CONST, FE	E	ELEC FEE		PLUMB FEE		
00		-1.1.22mg	175	22		1	SUMINCE SS.	11/2	_					
-	-	SET BACK LO	T SIZE	USE ZONE		IOE AD	DRESS			Lewis				
	·C)	HSH FI								OWI	NER			
-		S R				11000	2 4/1	2 500	/		700	ESCEN	EXE	
							BUILDING	2 4 3				29110	DATE	1
-	STR	RONG MOTION FEE	1.22			1-	15 2 XVX	1-	1.018	50	The same	ere	13/	
				FIRE ZONE										
			Contract Contract			COMML		DIS	TRICT F.C			JATION	OFFIC	CE
	PLA	N CHECK /ISSUANCE FEE	58		3	СОММІ	PERRIS	DIS	TRICT   F.C		UNITS VALU	JATION	OFFIC	CE
	PLA	N CHECK / ISSUANCE FEE	58.	CHECKED	3	LEGAL	PERRIS				UNITS VALU	JATION PERMIT N		
		CHANICAL FEE	58.		3	LEGAL	PERRIS				UNITS VALU	JATION PERMIT N		
_			58.		3	LEGAL	PERRIS				UNITS VALU	PERMIT N	UMBER 92	3
	MEC			CHECKED	<b>3</b>	LEGAL	PERRIS DESCRIPTION TO ALCAY	4 × / X	E m	Res	Aus Th	JATION PERMIT N	UMBER 92	3
	MEC	CHANICAL FEE	116.	CHECKED	BY TYPE	LEGAL	PERRIS DESCRIPTION TO ALCAS  06 - 33	80 -	25 m	Res	A437	PERMIT N SUPP. TO	UMBER 92	3
-	MEC	CHANICAL FEE		CHECKED	BY TYPE	LEGAL	PERRIS DESCRIPTION TO ALCAS  06 - 33	4 × / X	25 m	Res	Aus Th	PERMIT N	UMBER 92	3
-	MEC	CHANICAL FEE		GROUP SPEC	TYPE	LEGAL	PERRIS DESCRIPTION TO ALCAS  06 - 33	80 -	25 m	Res	A437	PERMIT N SUPP. TO	UMBER 92	3
E	CON	CHANICAL FEE  NSTRUCTION FEE  CTRICAL FEE		CHECKED	TYPE	LEGAL	PERRIS DESCRIPTION  BOND C	SC -	O/S	200	PINAL DATE	PERMIT N SUPP. TO	UMBER 92 PERMIT	3
E	CON	CHANICAL FEE		GROUP SPEC	TYPE	LEGAL	PERRIS DESCRIPTION  BOND C	SC -	O/S	200	A437	PERMIT N SUPP. TO	UMBER 92 PERMIT	3
E	CON	CHANICAL FEE  NSTRUCTION FEE  CTRICAL FEE  MBING FEE	116.	GROUP SPEC	TYPE	BOND	PERRIS DESCRIPTION  SO ALCA  BOND C	SO - ASH PLAN	O IN FILE #	• PH	FINAL DATE	PERMIT N SUPP. TO INSPECTOR	UMBER 92 PERMIT	3
E	CON	CHANICAL FEE  NSTRUCTION FEE  CTRICAL FEE		GROUP SPEC	TYPE	BOND	PERRIS DESCRIPTION  BOND C  CITY  HIS PERMIT SHA	OF PE	NFILE #	• PH	FINAL DATE  ONE 657	PERMIT N SUPP. TO INSPECTOR	92 PERMIT	3
E	CON	CHANICAL FEE  NSTRUCTION FEE  CTRICAL FEE  MBING FEE	116.	GROUP SPEC	TYPE	BOND TO DAYS BECC	PERRIS DESCRIPTION  BOND C  CITY  HIS PERMIT SHALE  C. CESSATION O  DIME VOID.	OF PE	RRIS ME VOID FOR 12	• PH	FINAL DATE  ONE 657  RK IS NOT COS SHALL ALS	PERMIT N  SUPP. TO  INSPECTOR  OMMENCED WOO CAUSE PE	UMBER 92 PERMIT	3 60 TO
E	CA	CHANICAL FEE  ISTRUCTION FEE  CTRICAL FEE  MBING FEE  TOTAL FEES	\$ 175.	GROUP  SPEC  PLAN CH	BY  TYPE  INSP.	BOND TO DAYS BECO	PERRIS DESCRIPTION  BOND C  CITY  HIS PERMIT SHALE C. CESSATION OF COME VOID. HEREBY AGREET	OF PE	RRIS ME VOID FOR 12	• PH  IF WOI  O DAYS	FINAL DATE  ONE 657  RK IS NOT COS SHALL ALSO	PERMIT N  SUPP. TO  INSPECTOR  OMMENCED W  O CAUSE PE	92 PERMIT	3 60 TO
E	CA	CHANICAL FEE  CTRICAL FEE  MBING FEE  TOTAL FEES  ISH   CHECK   VED BY	\$ /75. MO. SEWAGE S	GROUP  SPEC  PLAN CH	BY  TYPE  INSP.	BOND TO DAYS BECO	PERRIS DESCRIPTION  BOND C  CITY  HIS PERMIT SHAIL  CESSATION O  DIME VOID. HEREBY AGREE T  EIN ACCORDANC  E OF CALIFORN	OF PE LL BECON F WORK THAT ALL IA. I ALS	ME VOID FOR 12	• PH  IF WOI 0 DAYS N CONNINANCE FTO C.	FINAL DATE  ONE 657  RK IS NOT COS SHALL ALSO ECTION WITH S OF THE CIT	PERMIT N  SUPP. TO  INSPECTOR  OF STATE  OF ST	UMBER 92 PERMIT WILL AND T	3 60 TO BE
F	CAR	CHANICAL FEE  INSTRUCTION FEE  CTRICAL FEE  MBING FEE  TOTAL FEES  ISH CHECK VED BY	\$ /75.  MO. SEWAGE S	GROUP  SPEC  PLAN CH	TYPE INSP.	BOND TO DAYS BECCO	PERRIS DESCRIPTION  BOND C  CITY  HIS PERMIT SHAI  COME VOID. HEREBY AGREE TO EIN ACCORDANCE TO F CALIFORN  MY EMPLOYEES	OF PE  LL BECON  F WORK  THAT ALL  CE WITH T  IA. I ALS  S. COMPL	ME VOID FOR 12 WORK IN THE ORD O AGRE!	PH  IF WOR  O DAYS  N CONN  INANCE  EVITH LA	FINAL DATE  ONE 657  RK IS NOT CO S SHALL ALSI ECTION WITH S OF THE CIT ARRY COMPE	PERMIT N  SUPP. TO  INSPECTOR  OF STATE  OF ST	UMBER 92 PERMIT WILL AND T	3 60 TO BE
F	CAR	CHANICAL FEE  INSTRUCTION FEE  CTRICAL FEE  MBING FEE  TOTAL FEES  ISH CHECK VED BY	\$ /75.  MO. SEWAGE S	GROUP  SPEC  PLAN CH	TYPE INSP.	BOND TO DAYS BECCO	PERRIS DESCRIPTION  BOND C  CITY  HIS PERMIT SHAIL  CESSATION O  DIME VOID. HEREBY AGREE T  EIN ACCORDANC  E OF CALIFORN	OF PE  LL BECON  F WORK  THAT ALL  CE WITH T  IA. I ALS  S. COMPL	ME VOID FOR 12 WORK IN THE ORD O AGRE!	PH  IF WOR  O DAYS  N CONN  INANCE  EVITH LA	FINAL DATE  ONE 657  RK IS NOT CO S SHALL ALSI ECTION WITH S OF THE CIT ARRY COMPE	PERMIT N  SUPP. TO  INSPECTOR  OF STATE  OF ST	UMBER 92 PERMIT WILL AND T	3 60 TO BE
F	CANCELLE	CHANICAL FEE  INSTRUCTION FEE  CTRICAL FEE  MBING FEE  TOTAL FEES  SH CHECK VED BY  T  ALL CODES & OTIFS	\$ MO. SEWAGES	GROUP  SPEC  PLAN CH  N  YSTEM  P	TYPE INSP. HECKER	BOND TO DAYS BECCO	PERRIS DESCRIPTION  BOND C  CITY  HIS PERMIT SHALE S. CESSATION OF CASSATION OF CAS	OF PE  LL BECON  F WORK  THAT ALL  CE WITH T  IA. I ALS  S. COMPL	ME VOID FOR 12 WORK IN THE ORD O AGRE!	PH  IF WOID  O DAYS  N CONNINANCE  E TO COVITH LA	FINAL DATE  ONE 657  RK IS NOT CO S SHALL ALSI ECTION WITH S OF THE CIT ARRY COMPE WS OF THE S EED.	PERMIT N  SUPP. TO  INSPECTOR  OF STATE  OF ST	UMBER 92 PERMIT	3 60 TO BE
F	CANCELLE	CHANICAL FEE  INSTRUCTION FEE  CTRICAL FEE  MBING FEE  TOTAL FEES  ISH CHECK VED BY	\$ MO. SEWAGES	GROUP  SPEC  PLAN CH  N  YSTEM  P	TYPE INSP. HECKER	BOND TO DAYS BECO III DONE STATUPONE COVE	PERRIS DESCRIPTION  BOND C  CITY  HIS PERMIT SHALE S. CESSATION OF CASSATION OF CAS	OF PE  LL BECON  F WORK  THAT ALL  CE WITH T  IA. I ALS  S. COMPL	ME VOID FOR 12 WORK IN THE ORD O AGRE!	PH  IF WOID  O DAYS  N CONNINANCE  E TO COVITH LA	FINAL DATE  ONE 657  RK IS NOT CO S SHALL ALSI ECTION WITH S OF THE CIT ARRY COMPE	PERMIT N  SUPP. TO  INSPECTOR  OF STATE  OF ST	UMBER 92 PERMIT	3 60 TO BE
REE	CAA CAECEI	CHANICAL FEE  INSTRUCTION FEE  CTRICAL FEE  MBING FEE  TOTAL FEES  SH CHECK VED BY  T  ALL CODES & OFF S  GUTTER, SIDEWALK	\$ MO. SEWAGES	GROUP  SPEC  PLAN CH  N  YSTEM  P	TYPE INSP. ICC. S. REQ:	EOND TO DAYS BECO III DONE STATUPON COVE	PERRIS DESCRIPTION  BOND C  CITY  HIS PERMIT SHALE CESSATION OF CASSATION OF CASSAT	OF PE  LL BECON  F WORK  THAT ALL  CE WITH T  IA. I ALS  S. COMPL	ME VOID FOR 12 WORK IN THE ORD O AGRE!	IF WORD DAYS	FINAL DATE  ONE 657  RK IS NOT CO S SHALL ALSO ECTION WITH S OF THE CIT ARRY COMPE WS OF THE S EED.	PERMIT N  SUPP. TO  INSPECTOR  OF STATE  OF ST	UMBER 92 PERMIT	3 60 TO BE
REELER	CAN CAR	CHANICAL FEE  INSTRUCTION FEE  CTRICAL FEE  MBING FEE  TOTAL FEES  SH   CHECK   VED BY  T  ALL CODES & OFF S  GUTTER, SIDEWALK  PROTECTION FEE:	\$ MO. SEWAGES	GROUP  SPEC  PLAN CH  N  YSTEM  P	TYPE INSP. ICC. S. REQ:	BOND TO DAYS BECO III DONE STATUPONE COVE	PERRIS DESCRIPTION  BOND C  CITY  HIS PERMIT SHALE CESSATION OF CASSATION OF CASSAT	OF PE  LL BECON  F WORK  THAT ALL  CE WITH T  IA. I ALS  S. COMPL	ME VOID FOR 12 WORK IN THE ORD O AGRE!	PH  IF WOID  O DAYS  N CONNINANCE  E TO COVITH LA	FINAL DATE  ONE 657  RK IS NOT CO S SHALL ALSO ECTION WITH S OF THE CIT ARRY COMPE WS OF THE S EED.	PERMIT N  SUPP. TO  INSPECTOR  OF STATE  OF ST	UMBER 92 PERMIT	3 60 TO BE
REELER	CAN CAR	CHANICAL FEE  INSTRUCTION FEE  CTRICAL FEE  MBING FEE  TOTAL FEES  SH CHECK VED BY  T  ALL CODES & OFF S  GUTTER, SIDEWALK	\$ MO. SEWAGES	GROUP  SPEC  PLAN CH  N  YSTEM  P	TYPE INSP. ICC. S. REQ:	EOND TO DAYS BECO III DONE STATUPON COVE	PERRIS DESCRIPTION  BOND C  CITY  HIS PERMIT SHALE CESSATION OF CASSATION OF CASSAT	OF PE  LL BECON  F WORK  THAT ALL  CE WITH T  IA. I ALS  S. COMPL	ME VOID FOR 12 WORK IN THE ORD O AGRE!	IF WORD DAYS	FINAL DATE  ONE 657  RK IS NOT CO S SHALL ALSO ECTION WITH S OF THE CIT ARRY COMPE WS OF THE S EED.	PERMIT N  SUPP. TO  INSPECTOR  OF STATE  OF ST	UMBER 92 PERMIT	3 60 TO BE
REE UR	CAN CAR	CHANICAL FEE  INSTRUCTION FEE  CTRICAL FEE  MBING FEE  TOTAL FEES  SH   CHECK   VED BY  T  ALL CODES & OFF S  GUTTER, SIDEWALK  PROTECTION FEE:	\$ MO. SEWAGES	GROUP  SPEC  PLAN CH  N  YSTEM  P	TYPE INSP. IC. S. REQ:	EOND TO DAYS BECO III DONE STATUPON COVE	PERRIS DESCRIPTION  BOND C  CITY  HIS PERMIT SHALE CESSATION OF CASSATION OF CASSAT	OF PE  LL BECON  F WORK  THAT ALL  CE WITH T  IA. I ALS  S. COMPL	ME VOID FOR 12 WORK IN THE ORD O AGRE!	IF WORD DAYS	FINAL DATE  ONE 657  RK IS NOT CO S SHALL ALSO ECTION WITH S OF THE CIT ARRY COMPE WS OF THE S EED.	PERMIT N  SUPP. TO  INSPECTOR  OF STATE  OF ST	UMBER 92 PERMIT	3 60 TO BE
REE UR	CAN CAR	CHANICAL FEE  INSTRUCTION FEE  CTRICAL FEE  MBING FEE  TOTAL FEES  SH   CHECK   VED BY  T  ALL CODES & OFF S GUTTER, SIDEWALK  PROTECTION FEE:	\$ MO. SEWAGES	GROUP  SPEC  PLAN CH  N  YSTEM  P	TYPE INSP. ICC. S. REQ:	EOND TO DAYS BECO III DONE STATUPON COVE	PERRIS DESCRIPTION  BOND C  CITY  HIS PERMIT SHALE CESSATION OF CASSATION OF CASSAT	OF PE  LL BECON  F WORK  THAT ALL  CE WITH T  IA. I ALS  S. COMPL	ME VOID FOR 12 WORK IN THE ORD O AGRE!	IF WORD DAYS	FINAL DATE  ONE 657  RK IS NOT CO S SHALL ALSO ECTION WITH S OF THE CIT ARRY COMPE WS OF THE S EED.	PERMIT N  SUPP. TO  INSPECTOR  OF STATE  OF ST	UMBER 92 PERMIT	3 60 TO BE
REE UR	CAN CAR	CHANICAL FEE  INSTRUCTION FEE  CTRICAL FEE  MBING FEE  TOTAL FEES  SH   CHECK   VED BY  T  ALL CODES & OFF S GUTTER, SIDEWALK  PROTECTION FEE:	\$ MO. SEWAGES	GROUP  SPEC  PLAN CH  N  YSTEM  P	TYPE INSP. HECKER	BOND TO DAYS BECO TO DONE STAT UPON COVE	PERRIS DESCRIPTION  CITY HIS PERMIT SHAIS. CESSATION OF OME VOID. HEREBY AGREE TO THE OF CALIFORN MY EMPLOYEES ERING CONTRACTION OF CONTRACTION OF CONTRACTION OF CONTRACTION OF CONTRACTION OF CALIFORN OF CALIFORN OF CONTRACTION OF CONTRACTION OF CONTRACTION OF CALIFORN	OF PE  LL BECON  F WORK  THAT ALL  CE WITH T  IA. I ALS  S. COMPL	ME VOID FOR 12 WORK IN THE ORD O AGRE!	IF WORD DAYS	FINAL DATE  ONE 657  RK IS NOT CO S SHALL ALSO ECTION WITH S OF THE CIT ARRY COMPE WS OF THE S EED.	PERMIT N  SUPP. TO  INSPECTOR  OF STATE  OF ST	UMBER 92 PERMIT	3 60 TO BE
REE UR	CAN CAR	CHANICAL FEE  INSTRUCTION FEE  CTRICAL FEE  MBING FEE  TOTAL FEES  SH   CHECK   VED BY  T  ALL CODES & OFF S GUTTER, SIDEWALK  PROTECTION FEE:	\$ MO. SEWAGES	GROUP  SPEC  PLAN CH  N  YSTEM  P	TYPE INSP. HECKER	EOND TO DAYS BECO III DONE STATUPON COVE	PERRIS DESCRIPTION  CITY HIS PERMIT SHAIS. CESSATION OF OME VOID. HEREBY AGREE TO THE OF CALIFORN MY EMPLOYEES ERING CONTRACTION OF CONTRACTION OF CONTRACTION OF CONTRACTION OF CONTRACTION OF CALIFORN OF CALIFORN OF CONTRACTION OF CONTRACTION OF CONTRACTION OF CALIFORN	OF PE  LL BECON  F WORK  THAT ALL  CE WITH T  IA. I ALS  S. COMPL	ME VOID FOR 12 WORK IN THE ORD O AGRE!	IF WORD DAYS	FINAL DATE  ONE 657  RK IS NOT CO S SHALL ALS!  ECTION WITH S OF THE CIT ARRY COMPE WS OF THE S EED.	PERMIT N  SUPP. TO  INSPECTOR  OF STATE  OF ST	UMBER 92 PERMIT	3 60 TO BE
REE UR	CAN CAR	CHANICAL FEE  INSTRUCTION FEE  CTRICAL FEE  MBING FEE  TOTAL FEES  SH   CHECK   VED BY  T  ALL CODES & OFF S GUTTER, SIDEWALK  PROTECTION FEE:	\$ MO. SEWAGES	GROUP  SPEC  PLAN CH  N  YSTEM  P	TYPE INSP. HECKER	BOND TO DAYS BECO TO DONE STAT UPON COVE	PERRIS DESCRIPTION  CITY HIS PERMIT SHAIS. CESSATION OF OME VOID. HEREBY AGREE TO THE OF CALIFORN MY EMPLOYEES ERING CONTRACTION OF CONTRACTION OF CONTRACTION OF CONTRACTION OF CONTRACTION OF CALIFORN OF CALIFORN OF CONTRACTION OF CONTRACTION OF CONTRACTION OF CALIFORN	OF PE  LL BECON  F WORK  THAT ALL  CE WITH T  IA. I ALS  S. COMPL	ME VOID FOR 12 WORK IN THE ORD O AGRE!	PH  IF WORD  O DAYS  N CONNINANCE  E TO CONTINANCE  TO CONTINANCE  ADDR	FINAL DATE  ONE 657  RK IS NOT CO S SHALL ALS!  ECTION WITH S OF THE CIT ARRY COMPE WS OF THE S EED.	PERMIT N  SUPP. TO  INSPECTOR  OF STATE  OF ST	UMBER 92 PERMIT	3 60 TO BE
REE UR	CAN CAR	CHANICAL FEE  INSTRUCTION FEE  CTRICAL FEE  MBING FEE  TOTAL FEES  SH   CHECK   VED BY  T  ALL CODES & OFF S GUTTER, SIDEWALK  PROTECTION FEE:	\$ MO. SEWAGES	GROUP  SPEC  PLAN CH  N  YSTEM  P	TYPE INSP. HECKER	BOND TO DAYS BECO TO DONE STAT UPON COVE	PERRIS DESCRIPTION  CITY HIS PERMIT SHAIS. CESSATION OF OME VOID. HEREBY AGREE TO THE OF CALIFORN MY EMPLOYEES ERING CONTRACTION OF CONTRACTION OF CONTRACTION OF CONTRACTION OF CONTRACTION OF CALIFORN OF CALIFORN OF CONTRACTION OF CONTRACTION OF CONTRACTION OF CALIFORN	OF PE  LL BECON  F WORK  THAT ALL  CE WITH T  IA. I ALS  S. COMPL	ME VOID FOR 12 WORK IN THE ORD O AGRE!	IF WORD DAYS N CONNINANCE TO CONTINANCE TO C	FINAL DATE  ONE 65  RK IS NOT COS SHALL ALSO ECTION WITH SOF THE CIT ARRY COMPE WS OF THE S FEED.  TRACTOR	PERMIT N  SUPP. TO  INSPECTOR  OF STATE  OF ST	UMBER 92 PERMIT	3 60 TO BE
REE UR	CAN CAR	CHANICAL FEE  INSTRUCTION FEE  CTRICAL FEE  MBING FEE  TOTAL FEES  SH   CHECK   VED BY  T  ALL CODES & OFF S GUTTER, SIDEWALK  PROTECTION FEE:	\$ MO. SEWAGES	GROUP  SPEC  PLAN CH  N  YSTEM  P	TYPE INSP. HECKER	BOND TO DAYS BECO TO DONE STAT UPON COVE	PERRIS DESCRIPTION  CITY HIS PERMIT SHAIS. CESSATION OF OME VOID. HEREBY AGREE TO THE OF CALIFORN MY EMPLOYEES ERING CONTRACTION OF CONTRACTION OF CONTRACTION OF CONTRACTION OF CONTRACTION OF CALIFORN OF CALIFORN OF CONTRACTION OF CONTRACTION OF CONTRACTION OF CALIFORN	OF PE  LL BECON  F WORK  THAT ALL  CE WITH T  IA. I ALS  S. COMPL	ME VOID FOR 12 WORK IN THE ORD O AGRE!	IF WORD DAYS N CONNINANCE TO CONTINANCE TO C	FINAL DATE  ONE 657  RK IS NOT CO S SHALL ALS!  ECTION WITH S OF THE CIT ARRY COMPE WS OF THE S EED.	PERMIT N  SUPP. TO  INSPECTOR  OF STATE  OF ST	UMBER 92 PERMIT WILL AND T	3 60 TO BE

0	OPERATION	DATE	INSPECTOR	NO.	OPERATION	DATE	INSPECTOR
_	BUILDING A	PPROVALS			MECHAN	NICAL APPROVAL	S
_				33	Ventilation System		
	Set Back FTGS & ERMS	1-34-86	CO.	34	Plenums & Ducts		
-	Steel	1-20-86	201-1	35	Furnace Compart.		
3	Grout Blocks			36	Inlets & Outlets		
	Bond Beams			37	Combustion Air		
	Roof Deck			38	Compressor		
	Framing	0		39	Appl. Clearance		
	Vents	1		40	Fire Damper		
	Garage Fire Wall		July X	41	Smoke Detention Device		
0	Fireplace P/L 🗆 T/O 🗆 X	0	0 15	42	Commercial Hood		
1	Exterior Lath	V	100	43	Final		
2	Internal Lath		DAY VIA	OPN	PROC	SRESS CHECKS	
3	Exterior Grade	1	MILI	NO.	116 - 200.		
4	Final		My Julio				
7/	1		110 6/11	1			
	N N		1 3/				
	Awning					00#	4311 01/28
		APPROVALS				PH	\$17
		ATTROVALS		-			CASH \$1
5	Ground Plumb		-11				
6	Water Piping						
7	Rough Plumb						
8	Vents Sewage Disposal					X-	
0	Sewer Sewer						
	Water Heater					-	
1	District Control of Co			<b>—</b>			
3	Water Softener Water Service						
4	Gas Test						
5	Final		×	1			
.5	Tillot			_			
-			The Control of the Co				
_	FLECTRICAL	APPROVALS			P	f Wee	
	ELECTRICAL	AFFROVALS	1		Tank Pit	L. Line	
26	Power Pole			-		COCCUI I COLTIV	201
7	Conduit			-	SEWER DI	SPOSAL LOCATION	JIN
8	Service Entrance			-			
9	Wiring			-			
10	Fixtures				В		
31	Service				A		
32	Final			-	C K		
_		1		1	2		
				-			

N/A	MEET PLOT PLAN R	EVIEW REQUIREMENTS		COMPLETION
	OFF SITE IMPROVE	MENTS: TO INCLUDE DE	DICATIONS, BONDING AND	<del></del>
		•	THE CITY	
			COMPENSATION	
	INSULATION CERTI	FICATE TO BE POSTED	IN DWELLING AND ONE COPY	το
·	OTHER	••••••	•••••••••	
FEES:		REQUIRED YES NO	DATE PAID	RECEIPT NO.
. Gradi	ng			
. Build	ing			
. Elect	rical		<del>-</del>	
. Plumb	ing			
. Mecha	nical			
. Fence	s/Walls			· · · · · · · · · · · · · · · · · · ·
. Cover	ed Parking			•
. Sprin	klers			•
. Septi	c Cert.			·
. Fire	Fees			<del></del>
. City	Sewer	,		· <del></del>
. City	Water		<del></del>	•
. E.M.W	J.D.			
. Plant	ning			
. Park				····
	ic Signal Fee			·
. Traff				

### BUILDING PERMIT CHECKLIST

DDI	RESS OF JOB:	3/30 41/	SON			
.EG	AL DESCRIPTION:	66-380-	)5			
WX!	ERS NAME:	Jesu's S	SCOP	EDO		
ON'	TRACTOR:	O Coller			<del>-</del>	
ΥP	E OF CONSTRUCTION:	This Course	ved P	ATIOS	PERMIT #	
L <b>.</b>	Make one copy for	REQUIRED Plan Check Report	<del> </del>	UIRED	PLANNING DEPT. RESIDENTIAL	PARCEL REVIEWED
2.	Two sets of Plans Preliminary Engineered F	to include: Soils Report Plans listing all C Report upon complet	out and F	ill Quantities	·	
3.	REOUIREMENTS FOR Compaction Report Two sets of Plans	BUILDING PERMIT Received to include:	NOT APP	PLICABLE		DATE
	PLOT PLAN ROOF TRUSS PLBG. SWIM POOLS ON SITE PLBG.	FOUND. PLAN ELEVATIONS ENERGY CALCS. FIRE SPRINK/ALA	<del></del>	CNSTR.PLN. ELECT. SEPTIC CERT. LANDSCAPING	FLOOR PLAN / MECH. FENCES COVERED PRKG.	<del></del>
		RECEIVED	<del>-</del>		<del></del>	
	Professional Engings of convention  b. State of Des: Title 24, Part 2	require engineers'ineers Act. 1957. onal wood frame cor ign Compliance for , Chapter 2-53. hts, Food Retailers	Also, al astruction	Il buildings ot on require the cial Buildings:	her than one or signature of ar Requirements p	two story dwel n engineer. per]
	Approval and Cert		s, bakell	les, Public Swi	m roots require	e nearth bept.
	d. Issue necessa	ary Contractor/Owne	er Forms	to be filled o	out before Permi	lt Issu-
	ance				······	• • • •
	OTHER INC O	7. 1. 1. 1. 1. 1. 1. 1. 1. 1. 1. 1. 1. 1.		101 6	5 / F	(A.
	Just Cicin	- DIPLO	77 5		+ 12 . · · · · · · · ·	<del></del>
		,, <u>-</u>	<del> </del>		<del></del>	<del></del>
			<del></del>	<del> </del>		
				<del></del>		
					·	
				<del></del>	<del></del>	
4.	WHEN THE ABOVE H	AS BEEN RECEIVED,	PLAN CHE	CKED AND APPRO	VED; PERMIT MAY	BE ISSUED.
	APPROVAL DATE		ISS	UANCE DATE		
	TCCHED		700	HANCE NO		

ý.	14'	46'	
FREESTANDIN PATIO COURS. POST + BEAM SUPPORTED	2×6 € 16" o.c.	ZXC @ ZH" OC. (SHED ROOF) 4X8 HEADER W.	12
ALL ENDS TO BE BLOCKED.	4×14	HX4 POSTS @ 8'OC.	1
	ZX6 C 16"0c.		
(GABLE ROOF)	4X8 RIOGE	MH	24'
	2x6 @ 16" o.c.		
	4×14	1	+
	ZX6@ 16" o.c.	SHED ROOF)  ZXG @ 12" OC.  4X4 @ 4' O.C. (POSTS)  SPLICED ZXG SHALL BE 3/8  BOLTED @ 12' O.C. STAGGERED	13'4
1	AXIA	, POLIES & 12 OD SINGER	1

_	C. St. Market		المتحصيتين	PERRIS	S, CALIFORNIA		Р	ERMIT NO.		12	85
	CONSTR	UCTION ESTIMATE			ELECTRICAL FEES	5		PLUMI	BING FEES		774
15	ST FL.	SQ. FT. @		NO.			NO.			1	
2	ND FL	SQ. FT. @							1/12/10	-	
	OR.	SQ. FT. @	· Ao			24			60		3.5
	AR.	SQ. FT. @	u	1	POLES						
	AR P.	SPOVET OF L			SIGNS			DRAINAGE PIPIN	NG		
W	ALL	SQ. FT @			TRANS, AND / OR T, CLK.			DRINKING FOU	NTAIN		74
R	OOM ADD.	SQ FT @			MOTOR H.P.			URINAL			
A	WNING	SQ FT @		130	MOTOR H.P.			WATER PIPING	The last		1
_	ESTIMATED VALUATI		00-		MOTOR HP			FLOOR DRAIN			
		CHANICAL FEES			MOTOR H.P.		100	WATER SOFTEN	NER	367	-
	VENTSYSTEM   FAN [	EVAP COOL HOOD			MOTOR H.P.			WASHER TAU	TO) (DISH)		FIF
	APPLIANCE				FIXTURES			GARBAGE DISPO	DSAL		
-	FURNACE UNIT WALL	FLOOR SUSPENDE	ED		OUTLETS			LAUNDRY TRAY			
ONLY	AIR HANDLING UNIT				SUB-PANEL			KITCHEN SINK			
	GAS PIPE NATURAL [	LPG DOIL					- 22 7	WATER CLOSET			260
COMMERCIAL	APPLIANCE VENT			100	RANGE AND/OR OVEN		7-1	LAVATORY			
IER.	INCINERATOR DOMESTIC	□ INDUS □ COMM.			WATER HEATER			SHOWER		1	
W	HEATING SYSTEM   FOI	RCED GRAVITY			SPACE HEATER			BATH TUB	Try was		
Ö	SMOKE DETECTOR				CONSTRUCTION POLE			WATER HEATER			
	FIRE PLACE				SERVICE ENTRANCE			SEWAGE DISPO	SAL		
	PERMIT FEE				RESID 21/2 SQ. FT.			HOUSE SEWER		25	-
			TREE SE		GARAGE 11/2 SQ. FT.			GAS PIPING		5	-
	The same of the sa				PERMIT FEE			PERMIT FEE		3	_
STR	ONG MOTION FEE	REN. DBL TOTAL FEE	MECHANICAL		N CK FEE CONST. FE	E ELE	C. FEE	50	PLUMB FEE		
_		60:	-		10-		10		25		
МЕ	CHANICAL FEE  NSTRUCTION FEE	10	GROUP TYPE  SPEC INSP.  PLAN CHECKER	LEGAL 2.5 BOND	PERRIS  DESCRIPTION  OACH PLA  306 - 380 - C  BOND CASH PLA	Fare 1	9n 9+3	POGS-029	PERMIT N SUPP TO	28	5
PLU	IMBING FEE	35.		34	CITY OF PE	ERRIS •	PH	ONE 657	-5115 (	NE	)
	TOTAL FEES  ASH CHECK  EIVED BY  T	\$ 60.	N.C.	BEC DON STA UPO	THIS PERMIT SHALL BECC S. CESSATION OF WORK OME VOID. HEREBY AGREE THAT ALI E IN ACCORDANCE WITH TE OF CALIFORNIA. I ALS N MY EMPLOYEES. COMP ERING CONTRACTORS IS	C FOR 120 L WORK IN C THE ORDINA SO AGREE T LIANCE WIT	DAYS CONNI ANCE: TO CA TH LAY	SHALL ALSO ECTION WITH S OF THE CIT ARRY COMPE WS OF THE S	O CAUSE PE THIS PERMI Y OF PERRIS NSATION IN:	ERMIT T WILL SAND T	TO BE THE
	ALL CODES & OFF GUTTER, SIDEWAI			OWNER	us Escove Do	0	CONT	RACTOR			1
	PROTECTION FEE: sq. ft.)	rain 18 s	nches (	1361	1E.43rd S	t.				1	
	flood flood ply* MCP* Patented Zon		0	TEL NO	3) 635-016	90011	TELN	10.	1		
Speedig	oly * MCP * Patented 300			HEADOL	sus Escalud	Ø	LICEN	SE NO.	7		

DEPARTMENT OF BUILDING & SAFE

CITY OF PERRIS

PERMIT NO

_				PERKI	S, CALIFORNIA					16	200
		UCTION ESTIMA	TE.		ELECTRICAL	EES		PLUM	BING FEES		
Ist	FL	SQ FT. @		NO.			NO.				
SNE	FL	SQ. FT. W									
POF	2	SQ. FT. Ø	1.								
GAF	₹.	SQ FT 0	1,0		POLES						
CAF	P	SQ. FIT. @			SIGNS			DRAINAGE PIP	ING		
WAI	LL	SQ. FIT. (@			TRANS. AND / OR T. CLK.			DRINKING FOL			
ROC	OM ADD.	SQ FT @				H.P.	+	URINAL :	JIV TAILY		
AWI	NING	SQ FT @			U LI MANON MILI	HP	-				
	ESTIMATED VALUATI		00-		The Property and		-	WATER PIPING			
		CHANICAL FEES	1117	-		H.P.	+	FLOOR DRAIN			
		EVAP COOL   HO	on I I			H.P.		WATER SOFTE	NER		
	APPLIANCE	TAN COOK LI HE	XOU .			HP.		WASHER (A)	JTOJ (DISH)		
-	A CONTRACTOR OF THE PARTY OF TH				FIXTURES			GARBAGE DISE	POSAL		
	FURNACE UNIT WALL	FLOOR SUSPE	NDED		OUTLETS			LAUNDRY TRA	K		
7 -	AIR HANDLING UNIT				SUB-PANEL			KITCHEN SINK			
	GAS PIPE NATURAL	LPG OIL						WATER CLOSE	T		
CIAL	APPLIANCE VENT				RANGE AND / OR OVEN			LAVATORY			
E I	INCINERATOR DOMESTIC	☐ INDUS. ☐ COM	M.		WATER HEATER			SHOWER			
M	HEATING SYSTEM   FOI	RCED GRAVITY			SPACE HEATER	-		BATH TUB			
8	SMOKE DETECTOR				CONSTRUCTION POLE			WATER HEATER			
	FIRE PLACE				SERVICE ENTRANCE			Annual Control of the Control			
	PERMIT FEE		- 1		RESID 2½ SQ FT			SEWAGE DISPO			
								HOUSE SEWER		25	Name of Street
	7.7				GARAGE 11/2 SQ. FT			GAS PIPING		5	-30
CTRON	C HOTION PER	ment I man I man			PERMIT FEE			PERMIT FEE		sal!	_
STRUM	G MOTION FEE	REN DEL TOTAL	EES MECHANICAL		N CK FEE CONS	ST FEE E	LEC FEE	273	PLUMB. FEE		
_		(-1)	- Table		101		15	200	25	-	
	SET BACK	LOT SIZE	USE ZONE	JOB AD	DRESS		OWN	ER			
F	5 R		A1-1	217	11111111111	-1		-		_	_
				USE OF	BUILDING	T. L. L. L.		202	SHOUL	DATE	
STRO	ONG MOTION FEE				14 12						- to
Solution			FIRE ZONE	COMMI		DISTRICT F.C.	- 1	INITS VALL	TATELON A.	7-	MAX
PLAN	CHECK ISSUANCE FEE	10-	3		PERRIS	DIGITALET IF-C.	ľ	JIVIS VALC	IATION	OFFIC	C.E.
H	2 00 4010MIC		CHECKED BY	LEGAL	DESCRIPTION				300-	-	
MECH	ANICAL FEE THE	8.4		- N	A)		611	1023	PERMIT N	UMBER	Pon.
06.081			GROUP TYPE	-	DA DR	y les The as	14+	029	.l	60	O
	STRUCTION FEE		-7/100/00/ 1/1/19E		2				SUPP. TO	PERMIT	
	7770077077122		SPEC. INSP.	8	DOK - 3X10.	-015 -	4				
FIFE	TRICAL FEE	1534		BOND	8 BOND CASH	PLAN FILE #		FINAL DATE	INSPECTOR		
ELEC	TRICAL FEE	1	PLAN CHECKER						1500		)
		200	TEAT CHECKER		CITY OF	PERRIS	- DU	ONE CE	7/545		
PLUM	BING FEE	00.			CITTOR	FERRIS	· PH	DIVE 65	-5115	185	1
T	OTAL FEES	\$ 60	50	DAY	HIS PERMIT SHALL B	ECOME VOID	F WOR	K IS NOT CO	MMENCED W	ITHIN	60
CAS		M.O.	NC.	BEC	S. CESSATION OF W DME VOID. HEREBY AGREE THAT						
RECEIVE	DBY	SEWAGE S	YSTEM	DON	E IN ACCORDANCE W	ITH THE ORDII	NANCE	S OF THE CIT	V OF PERRIS	ANDT	THE .
	40 -	LL	P	SIAI	E OF CALIFORNIA. I	ALSO AGREE	TO 64	BRY COMPE	NEATION INC	STEED A AL	ICE .
	INI	FORMATION	F.	covi	N MY EMPLOYEES. CO	S IS ALSO GIL	ARANT	WS OF THE S	TATE OF CAL	IFOR	NIA.
							all all the				
MEET AL	L CODES & OFF	SITE DIPROV	EMENTS REQ:	OWNER			CONT	RACTOR			
CURB, G	UTTER, SIDEWAL	K. & PAVED	STREET	100	- Fewerto	0.00					
				ADDRES	S	000	ADDR	SS			
FIRE PR	OTECTION PEE:				F 219						
(10¢ s	q. ft.)			124	6.9-0	f					
			1								
				T. No.	1 minutes	713071	1				
				TEL NO	1414	,	TELN	0.			
			-		41/44		2.37				
				101	5/635-0	100					
			-		1 20 1	D	LICEN	SE NO.			
			× .	Y	and Carried	0					
speediply *	MCP * Patented				FIELD						

VO.	OPERATION	DATE	INSPECTOR	NO.	OPERATION	DATE	INSPE	CTOR
	BUILDING	SAPPROVALS			MECHAN	NICAL APPROVAL	S	
1	Set Back			33	Ventilation System			
2	FTGS & FRMS			34	Plenums & Ducts			
3	Steel			35	Furnace Compart.			
4	Grout Blocks			36	Inlets & Outlets			
5	Bond Beams			37	Combustion Air			
6	Roof Deck			38	Compressor			
7	Framing			39	Appl. Clearance			
8	Vents			40	Fire Damper			
9	Garage Fire Wall			41	Smake Detention Device			
10	Fireplace P/L 🗆 T/O 🗆			42	Commercial Hood			
ΙΪ	Exterior Lath			43	Final			
12	Internal Lath			OP N NO	PROG	GRESS CHECKS		
13	Exterior Grade			140	0-1-17.1/10	1 41-	10004	A / ne
14	Final				MIH Site Not R	eady 7/5/	83 CX	S UME
7,557	100000						0	
-	Awning							
		IG APPROVALS		_				
		TO ALL THOUSE		_				
15	Ground Plumb			-				
16	Water Piping			_				
17	Rough Plumb							
18	Vents					01	#0157 03	7/21/85
19	Sewage Disposal	II II Col	18/Carl		×	PMI		\$60:50
20	Sewer	4-16-85	11/08/20			FIII	CASH	\$60.5
21	Water Heater						CHOR	\$00.0
22	Water Softener	D. ver end	1017	_				
23	Water Service	4-15-85	B Jastu	_				
24	Gas Test	4-26-85	Al Cache	_				
25	Final	5-30-85	P/Costs					
			10.0	-				
_								
-				_		X PACCE		
	ELECTRIC	AL APPROVALS	10/01-	_	Tank Pit	L. Line		
26	Power Pole	4-15-85	19 Cash	_				
27	Conduit			_	SEWER D	ISPOSAL LOCAT	ON	
28	Service Entrance							
29	Wiring			_				F
30	Fixtures			_	В			R
31	Service			_	A			0
32	Final			_	C			N
				_	К			T
				_				

# EASTERN MUNICIPAL WATER DISTRICT

P.O BOX 858 — HEMET, CALIFORNIA 92343 PHONE 925-7676 X CASH ☐ CHECK JESUS 90011 ADDRESS 1361 ACCOUNT NUMBER <del>1500-</del>00415300-99010 50 MTR. # 46415 BACKUP DESCRIBE: RECEIVED BY:

CASH RECEIPT NO. 50460

OWNERS NAME Sistered Con ADDRESS 3130 Wilson 8+

BLDG PERMIT#\_\_\_\_

Indicate on plot plan:

- 1. location of utilities(gas, wtr, elect, sew
- 2. Materials used and size
- 3. Length & depth of lines
- 4. Location of Mobilehome; footage fr. //0
  property line.

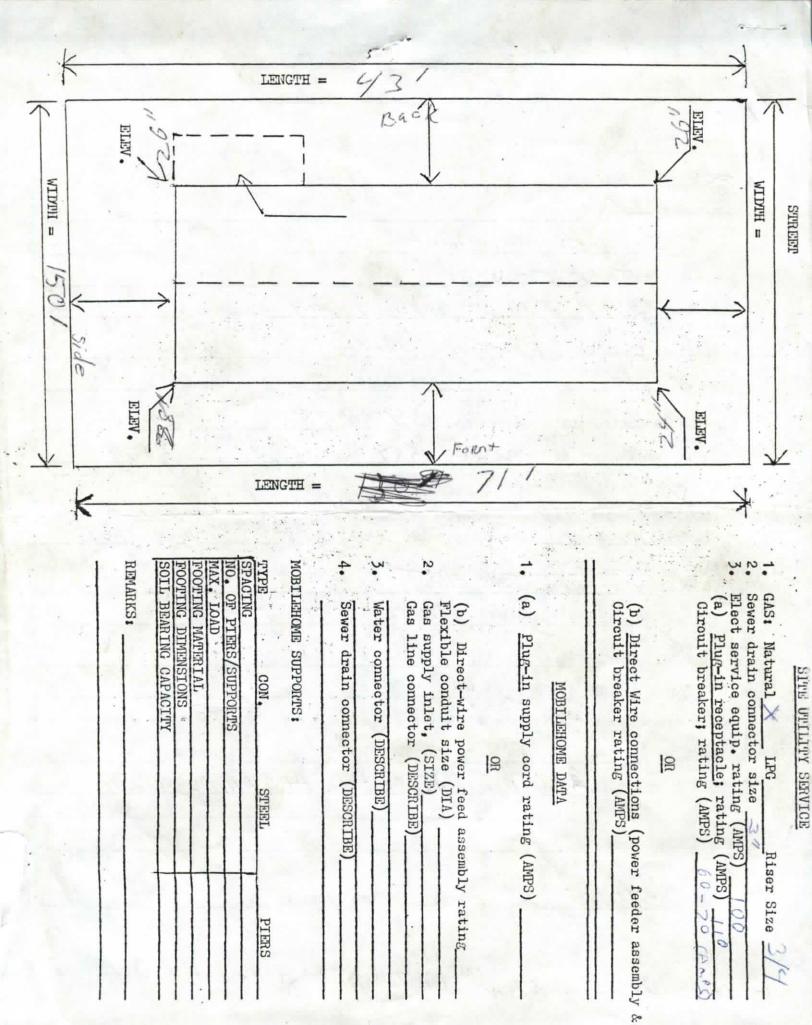
				S, CALIFORNIA		PE	RMIT NO.	16	350
	CONSTRUCTION ESTI	MATE A	25 1 2	ELECTRICAL FEES		100	PLUMBING FEES		
15	STFL SQ. FT. @ X	10,70	NO.			NO.		-	T
2	ND FL. SQ. FT.						THE RESERVE		
P	OR. SQ FI	200				9			
	AR.	2		POLES					
	ARP. GOI FT.			SIGNS			DRAINAGE PIPING		-
W	ALL SQ FT. @			TRANS. AND/ OR T. CLK.		Tank!	DRINKING FOUNTAIN		
R	OOM ADD. SQ. FT. @			MOTOR H.P.		87	URINAL		-
A	WNING SQ. FT. @	0		MOTOR H.P.		9916	WATER PIPING		
	ESTIMATED VALUATION	<b>\</b>		MOTOR HP.			FLOOR DRAIN		- 35
	MECHANICAL FEE			MOTOR H.P.	100		WATER SOFTENER		
	VENT SYSTEM   FAN   EVAP COOL	HOOD		MOTOR H.P.			WASHER (AUTO) (DISH)		
	APPLIANCE			FIXTURES			GARBAGE DISPOSAL		
-	FURNACE UNIT WALL FLOOR SE	SPENDED	-	OUTLETS			LAUNDRY TRAY		
ONLY	AIR HANDLING UNIT			SUB-PANEL		4.9	KITCHEN SINK	1	
- 2	GAS PIPE NATURAL LPG. OIL					87-1	WATER CLOSET		
CIA	APPLIANCE VENT		S AR	RANGE AND / OR OVEN		2 1	LAVATORY		
IER	INCINERATOR DOMESTIC   INDUS.	COMM.	11 75	WATER HEATER	31 4.7		SHOWER	-	
COMMERCIAL	HEATING SYSTEM ☐ FORCED ☐ GRAVIT	Y		SPACE HEATER	T. Brank	7	BATH TUB		
8	SMOKE DETECTOR			CONSTRUCTION POLE		-	WATER HEATER		NIT.
	FIRE PLACE			SERVICE ENTRANCE	990		SEWAGE DISPOSAL		
	PERMIT FEE			RESID: 21/2 SQ. FT.			HOUSE SEWER		34 0
	The state of the season of the		100	GARAGE 11/2 SQ. FT.			GAS PIPING		-
			100	PERMIT FEE	nnon	100	PERMIT FEE		
STR	ONG MOTION FEE REN. DBL TO	AL FEES MECHANIC		LN. CK. FEE SUANCE	E ELE	C. FEE	PLUMB. FEE		
		5,=		15.	00				
	SET BACK LOT SIZE	USE ZONE	JOB A	DDRESS	01	OWNE	R		
F	S R	1 4-1		3/20 W/501	V ST	TE	ESUS ESCOV	ch	Δ.
		111	USE O	F, BUILDING	10		-345 63600	I DAT	0
ST	RONG MOTION FEE		M	4 asstat	Kn -11	born	nord all	9	12/0
		FIRE ZONE	COMM	UNITY COSTEST (	TRICT FC.	/ CO	NITS VALUATION	4/	10
PL	AN CHECK/ISSUANCE FEE	3		PERRIS		7		Gr.	ICE
		CHECKED BY	LEGAL	DESCRIPTION			PERMIT	LUMBE	R
ME	CHANICAL FEE		25	opporte CPS (1) 4	SA AL	2 Pm	0/2-100	6	SO.
0 -	Inspection	GROUP TYPE	900	JUNIO STOLLI	NOP III.	21/01	SUPP. TO	PERMI	T
eq	NSTRUCTION FEE		31	06-380-015.	-4		30.1110		
		SPEC INSP.	BOND	\$ BOND CASH PLAN	N FILE #		FINAL DATE INSPECTOR	-	
ELE	ECTRICAL FEE	A 27 E T - 34							
		PLAN CHECKER							
PLL	IMBING FEE			CITY OF PE	RRIS •	PHC	NE 657-5115		
	TOTAL FEES \$ 15	0		THIS PERMIT SHALL BECO	ME VOID IF	WORK	IS NOT COMMENCED V	/ITHIN	N 60
C	ASH () CHECK   M.O.	I NC I	BEC	S. CESSATION OF WORK OME VOID.	FOR 120	DAYS	SHALL ALSO CAUSE PE	RMIT	ТО
		ESYSTEM	DO	HEREBY AGREE THAT ALL	WORK IN C	ONNE	CTION WITH THIS PERMIT	WILL	LBE
	ilare a		SIA	E IN ACCORDANCE WITH TE OF CALIFORNIA. I ALS	O AGREE T	O CAF	RRY COMPENSATION IN	LIDAR	MCE
-	Vega T	P	UPO	N MY EMPLOYEES. COMPL	LIANCE WIT	H LAW	S OF THE STATE OF CAL	IFOR	NIA
err.	ALL CODES & OFF SITE IMP	OVENENDO DEC	_	ERING CONTRACTORS IS	ALSO GUAF	KANTE	ED.		100
D.D	GUTTER, SIDEWALK, 12 PAV	OVEMENTS REQ	OWNER	10		CONTR	ACTOR /		-
KD,	GULYER, SIDEWALK, 2 PAV	PO SIKEEI	(1)00	un Connon	Λ	101	max		
o F	ALL CODES & OFF SITE IMP GUTTER, SIDEWALK, 12 PAV PROTECTION FEE	1	ADDRE	ss Sulla	U	ADDRES	SS		-
(1	Oc on ft	< A	(2)	1 1/1 · N	LIN	1			
(-	J. 11.67	V	0/0	Jugar 8	CARRET			The	1 3
	190	10	D	1/1					
	900	18/8-	ren	rue ( le 923	5/0				
	Ep		TEL NO			TEL NO		- 79	
	20		1 9						
				-	-	LICENS	E NO.		
			V	8 00 100	100				
eedip	ly * MCP * Patented		1/6	Enrique Por	143				
			HEADQU	JARTERS /					

DEPARTMENT OF BUILDING & SAFET

				PE	RRIS, CALIFORN	IIA:			LIMIT NO.	1.2	JCC
	CONST	RUCTION ESTIMA	TĘ		ELEC	CTRICAL FEE	s		PLUMBING FEES	900 1	
1	ST FL	SQ. FT @	1 20	.18	NO.			NO.			
2	ND FL	SQ. FT. @									
P	OR.	SQ FT W	( ×					_			
G	SAR.	SO FT @			POLES			1			
C	AR P.	SO FT @			SIGNS				DRAINAGE PIPING		
W	VALL	SQ FT @			TRANS, AND	/			DRINKING FOUNTAIN		8
R	OOM ADD.	SQ. FT. @			MOTOR	H.P.					
Α	WNING	SQ FT @			MOTOR	HP			URINAL		
	ESTIMATED VALUAT							-	WATER PIPING		
_		CHANICAL FEES		_	MOTOR	H.P.			FLOOR DRAIN		
		□ EVAP COOL □ H	non I		MOTOR	H.P.			WATER SOFTENER		
	AFFLIANCE	C EANH COOL C H	OOD		MOTOR	H.P.			WASHER (AUTO) (DISH)		
					FIXTURES				GARBAGE DISPOSAL		
3-	FURNACE UNIT WAI	L   FLOOR   SUSPI	ENDED		OUTLETS				LAUNDRY TRAY		
ONLY	AIR HANDLING UNIT				SUB-PANEL				KITCHEN SINK		
	GAS PIPE   NATURAL	LPG OIL							WATER CLOSET		
COMMERCIAL	APPLIANCE VENT				RANGE AND	OR OVEN			LAVATORY		
A.	INCINERATOR DOMESTIC	□ INDUS □ COM	IM.		WATER HEAT	ER			SHOWER		
Σ	HEATING SYSTEM   FO	DRCED GRAVITY			SPACE HEAT	ER			BATH TUB		
8	SMOKE DETECTOR				CONSTRUCT	ION POLE			WATER HEATER		
	FIRE PLACE				SERVICE EN	RANCE			SEWAGE DISPOSAL		
	PERMIT FEE				RESID 21/2 SC				HOUSE SEWER		
					GARAGE 1/2 S						_
	-					/ /			GAS PIPING		
STRO	ONG MOTION FEE	REN. DBL TOTAL	rree Tureur	NUCCE	PERMIT FEE	11-11	A H.C	1 3	PERMIT FEE		
-		ACA DEC TOTAL	FEES MECHA	NICAL	PLN CK FEE ISSUANCE	CONST. FI	EE E	EC FEE	PLUMB, FEE		
						15	E.W				
	SET BACK	LOT SIZE	USE ZONE	JOH	B ADDRESS		100	OWN	IER		_
F	S R		4-1		3/20	10115-	NIT	- 3	ESUS ESCOU	ED	7
				usi	E OF BUILDING		71		- 0 - 0 - 0 - 0 - 0 - 0 - 0	DATE	
ST	RONG MOTION FEE			77	N/4 01	-+=+1	1100			7/	218
			FIRE ZONE	CO	MMUNITY	Dis	STRICT F.C.	3/1/1	UNITS VALUATION	OFFI	JO.
PL	AN CHECK/ISSUANCE FE	E	3		PERRI						The same of the sa
			CHECKED BY	LEC	GAL DESCRIPTION				PERMIT	II IS a round	
ME	CHANICAL FEE			1.00	SAGE.			100	PERMIT A	CE	n
	4		GROUP TO	PE		19 Kale	-	11/4	All the last of th	LOU	IU_
CO	NSTRUCTION FEE		- Bullion			11-15/15	11		SUPP. TO	PERMIT	
			SPEC INSP.	PO			N. C. William St. Co.				
ELE	ECTRICAL FEE			BO	NO \$	ND CASH PLA	N FILE #		FINAL DATE INSPECTOR		
_	- 5-311311-034-11-0-0-		PLAN CHECKE	R				-			
D) (	IMPING CCC				-	ITY OF PE	PRIS	PH	ONE 657-5115		
FLU	IMBING FEE						-11110	1 1 1	CIVE 057-5115		
1	TOTAL FEES	\$ 15 2			THIS PERMIT	SHALL BECC	ME VOID	F WOR	IK IS NOT COMMENCED V	VITHIN	60
0	ASH CHECK	M.O.	I N.C.	BI	ECOME VOID.				SHALL ALSO CAUSE PE		100
RECE	EIVED BY	SEWAGE S		D	ONE IN ACCOR	REE THAT AL	L WORK IN	CONN	ECTION WITH THIS PERMI'S OF THE CITY OF PERRIS	WILL	BE
	. )			S	TATE OF CALI	FORNIA. I AL:	SO AGREE	TO CA	ARRY COMPENSATION IN	AARIIS	ICE
					PON MY EMPL	SVEER COLLE			WS OF THE STATE OF CA	LIFOR	NIA
th street	124a- T	LL	Р	U	OVERING CON	TRACTORS IS	LIANCE W	TH LA	TO OF THE STATE OF CA		
		LL		C	OVERING CON	TRACTORS IS	ALSO GU	ARANTI	EED.		
E1:100:500	ALL CODES & OF	F SITE IMPRO	VEMENTS RI	C	OVERING CON	TRACTORS IS	ALSO GUA	ARANTI	EED.		
ORCH ;		F SITE IMPRO	VEMENTS RI	C	OVERING CON	TRACTORS IS	ALSO GUA	CONT	EED.		
U.B.D.	ALL CODES & OF	F SITE IMPRO	VEMENTS RI	EQ:	OVERING CON	TRACTORS IS	ALSO GUA	CONT	RACTOR		
IRE	ALL CODES & OFF GUTTER, SIDEM PROTECTION FEE	F SITE IMPRO	VEMENTS RI	EQ:	OVERING CON	TRACTORS IS	ALSO GU	CONT	RACTOR		
IRE	ALL CODES & OF	F SITE IMPRO	VEMENTS RI	EQ:	OVERING CON	TRACTORS IS	ALSO GU	CONT	RACTOR		
IRE	ALL CODES & OFF GUTTER, SIDEM PROTECTION FEE	F SITE IMPRO	VEMENTS RI	EQ:	OVERING CON	TRACTORS IS	ALSO GU	CONT	RACTOR		
IRE	ALL CODES & OFF GUTTER, SIDEM PROTECTION FEE	F SITE IMPRO	VEMENTS RI	EQ:	OVERING CON	TRACTORS IS	LIANCE W ALSO GU	CONT	RACTOR		
IRE	ALL CODES & OFF GUTTER, SIDEM PROTECTION FEE	F SITE IMPRO	VEMENTS RI	ADD ADD	OVERING CON	TRACTORS IS	LIANCE W ALSO GU	CONT	EED.		
IRE	ALL CODES & OFF GUTTER, SIDEM PROTECTION FEE	F SITE IMPRO	VEMENTS RI	ADD ADD	OVERING CON	TRACTORS IS	LIANCE W ALSO GU	CONT	EED.		
IRE	ALL CODES & OFF GUTTER, SIDEM PROTECTION FEE	F SITE IMPRO	VEMENTS RI	ADD ADD	OVERING CON	TRACTORS IS	LIANCE W ALSO GU	CONT	EED.		
IRE	ALL CODES & OFF GUTTER, SIDEM PROTECTION FEE	F SITE IMPRO	VEMENTS RI	ADD ADD	OVERING CON	TRACTORS IS	LIANCE W ALSO GU	CONT	RACTOR ESS		
IRE	ALL CODES & OFF GUTTER, SIDEM PROTECTION FEE	F SITE IMPRO	VEMENTS RI	ADD ADD	OVERING CON	TRACTORS IS	LIANCE W ALSO GU	CONT	EED.		
IRE (J	ALL CODES & OFF GUTTER, SIDEM PROTECTION FEE	F SITE IMPRO	VEMENTS RI	ADD ADD	OVERING CON	TRACTORS IS	LIANCE W ALSO GU	CONT	RACTOR ESS		

NO	OPERATION	DATE	INSPECTOR	NO	OPERATION	DATE	INSPECTOR
	BUILDING A	PPROVALS			MECHANIC	AL APPROVAL	5
1 1	Set Back			33	Ventilation System		
	FIGS & FRMS			34	Plenums & Ducts		
3	Steel			35	Careace Compart.		
4	Grout Blocks	i		36	Infets & Outlets		
-5-	Band Beams			37	Combistion Au		
6	Poof Deck			38	Compressor		
	Framing			39	Appl. Clearance		
	√nith.			40	Епе Ватре	[ 	
	Comme Sun Wori			43	Shipke Determine Covice		
10	Fireplace P. L. D. ()			42	Commercial Hood	1	
	Exterior lath			43	Fordi		
12	regal lath			1,1114	PROGR	ESS CHECKS	
13	Exterior Grade			-			
14	Final			1			
				1			
	Awn ng						
	PLUMBING A	APPROVALS		}			
15	Ground Plamb			]	·		
17-	Water Ploins				L		
17	Rough Plumb	•					
i8	Vents				·····		
19	Sewage Disposal				+	<u> </u>	
20	Sewet					<u> </u>	
21	Water Heater						
22	Water Saftener						
23	Water Service						
24	Gas Test	9385	19 Lester	<u> </u>			
25	Final	9-3-85	A Kask	_			
				<u> </u>			
	ELECTRICAL	APPROVALS			Tonk Pir	L. Line	
26	Power Pole						
27	Conduit				SEWER DISP	OSAL LOCATION	NO
28	Service Entrance			_			1
29	Wiring			_			F
30	Fixtures			1	В		R
31	Service	<u></u>		4	A		0
32	Final	ļ		1	С		N
				_	K		T
					[_] INSIDE	E 📙 OUT	SIDE   KEY

1.



# DEPARTMENT OF BUILDING AND SAFETY CITY OF PERRIS



#### MOBILEHOME INSTALLATION APPLICATION

	TRAILER PARK	DISTRICT NO.
	INDIVIDUAL LOT	
	Name of Park	
	Address 3/30 wilson street	Telephone #
	Owner/Agent Jesus ESCOUEDO	
	Address 1361 = 43Rd St 105 Angles Gooll	Space #
	Mobilehome Installer BRATTON Homes	
	Address 17155 VAN BUREN ROBRSIDE CA 9250	9 Telephone # 684-1/64
	Installers Contractor's License No. 344878	
	Date of Manufacture of Mobile Joly 1987 Width 2	Y Length 46
	New X Relocate Manufacturer Fleetwood	(less hitch)
	Model SANDACWOOD   State Insignia: U-unit CAL 288	398 X-unit CAL 288329
	APPLICANT (Print Name): John Elliott	
	APPLICANT (Signature): John Elliott	
	PARK OWNER/MANAGER (Print Name):	
	PARK OWNER/MANAGER (Signature):	
	* * * * * * * * * * * * * * * * * * * *	* * * * * * * * * * * * * * *
	COMMUNITY ZONE A-/	CASE #
	LEGAL DESCRIPTION 3.50 acres GRS ci Pars. At 3	3 Pm063-029
	SETBACKS: Front Side/	Rear
	DATE 5/31/85 SIGNATURE OF LAND USE OFFICIAL	
	O rai	
*	Mobilehome must be placed in westerly 200 ft	of lot

#### CITY OF PERRIS DEPARTMENT OF BUILDING AND SAFETY CERTIFICATE OF OCCUPANCY THIS IS TO CERTIFY that the Structure located on the property as described below has been constructed/installed in accordance with the Uniform Building Code, the Uniform Plumbing Code, the National Electrical Code and Title 24 and 25, State of California, and is ready for occupancy. ADDRESS: LEGAL DESCRIPTION: OWNER'S NAME: ADDRESS MOBILE HOME: Serial No. (a). Insignia No. Model (b). Manufacturer Chief Building Inspector Date

# DEPARTMENT OF BUILDING & SAFETY

		PERRIS	S, CALIFORNIA		P	ERMIT NO.	13	90
	CONSTRUCTION ESTIMATE		ELECTRICAL FEES			PLUMBING FEES		
1s	TFL SQ. FT. @	NO.			NO.			
21	DFL SQ FT. @					MB AND BUT	75-4	
PC	SQ. FT. (A)			A P				also.
G	SP FT & MO		POLES			80 40 5 5		
CA	RP. ASPIT.		SIGNS			DRAINAGE PIPING		
W	ALL (Sp. Ft. @	-	TRANS, AND/ OR T. CLK.			DRINKING FOUNTAIN		
R	DOM ADD. SQ. FT. @		MOTOR H.P	13/8/		URINAL		
A١	VNING SQ. FT. @		MOTOR H.P.			WATER PIPING		
	ESTIMATED VALUATION \$ 1500 -		MOTOR H.P.			FLOOR DRAIN		
	MECHANICAL FEES		MOTOR H.P.			WATER SOFTENER		
	VENT SYSTEM   FAN   EVAP COOL   HOOD	- 1	MOTOR H.P.		0.1	WASHER (AUTO) (DISH)		
	APPLIANCE		FIXTURES			GARBAGE DISPOSAL		
	FURNACE UNIT WALL FLOOR SUSPENDED		OUTLETS		6	LAUNDRY TRAY		UT
7	AIR HANDLING UNIT		SUB-PANEL	1301		KITCHEN SINK	387	
ONLY	GAS PIPE   NATURAL   LPG   OIL	-		10 . (1)		WATER CLOSET		
IAL	APPLIANCE VENT	-8	RANGE AND/OR OVEN			LAVATORY		
COMMERCIAL	INCINERATOR DOMESTIC   INDUS   COMM.	8	WATER HEATER			SHOWER		
MME	HEATING SYSTEM   FORCED   GRAVITY		SPACE HEATER			BATH TUB		
000	SMOKE DETECTOR	100	CONSTRUCTION POLE		400	WATER HEATER	-	31
	FIRE PLACE		SERVICE ENTRANCE	5-10-7	7	SEWAGE DISPOSAL		
	PERMIT FEE		RESID 2½ SQ FT.			HOUSE SEWER		
		100	GARAGE 1½ SQ. FT.			GAS PIPING		
			PERMIT FEE			PERMIT FEE		
STR	ONG MOTION FEE   REN.   DBL   TOTAL FEES   MECHANICAL	P	LN-GK-FEE CONST. FEE	ELE	C FEE	PLUMB. FEE		_
	40-	15	SSUANCE - 35	-				
ме	CHANICAL FEE  NSTRUCTION FEE  SPEC. INSP.  SPEC. INSP.  PLAN CHECKER  PLAN CHECKER	LEGAL 3.6	PERRIS DESCRIPTION DOCHES GROUND DC - 380-015 S BOND CASH PLAN	Gos A	131	PERMIT SUPP. TO	139	0
PLU	IMBING FEE		CITY OF PE	RRIS •	PH	ONE 65%-5115	ME.	)
RECE	TOTAL FEES \$ 40.—  ASH   CHECK   M.O.   N.C.    SEWAGE SYSTEM   LLL   P	DAN BEC DOI STA UPC CON	THIS PERMIT SHALL BECON YS. CESSATION OF WORK COME VOID. I HEREBY AGREE THAT ALL NE IN ACCORDANCE WITH T ITE OF CALIFORNIA. I ALSO ON MY EMPLOYEES. COMPLI VERING CONTRACTORS IS A	FOR 120 WORK IN THE ORDIN O AGREE JANCE WI	DAYS CONN ANCE TO C TH LA	S SHALL ALSO CAUSE P IECTION WITH THIS PERMI IS OF THE CITY OF PERRIS ARRY COMPENSATION IN IWS OF THE STATE OF CA	ERMIT T WILL S AND T SURAN	BE THE NCE
CURI	ALL CODES & OFF SITE IMPROVEMENTS REQ: B, GUTTER, SIDEWALK, ½ PAVED STREET E PROTECTION FEE://O.40	OWNE	Sus Epcoved	lo	B	tratton Hone	s	
LICI	7/0.1	130	1 C. 43rd St.		17	155 Can Bure	11)	
(100	PASID  PUN 3 - 1985	TEL N	la 96011		RITEL	0. 684-1164		
Speedi	oly. MCP* Patenfed CITY OF PERRIS	HEADO	John glirth		LICE	344878		

EPARTMENT OF BUILDING & SAFET CITY OF PERRIS PERRIS, CALIFORNIA

PERMIT NO.

1390

		ELECTRICAL FEES	2		PLUMBING FEES	
CONSTRUCTION ESTIMATE	Texture	ELECTRICAL PEE		NO.	1 201101110 1 220	
IST FL. SQ. FT. @	NO.			140		
2ND FL SQ FT @						
POR. SQ FT. @	_					
GAR SQ FT @	_	POLES			DRAINAGE PIPING	_
CAR P. SO BT. (8)	_	SIGNS			DRINKING FOUNTAIN	
WALL BO FT. @		TRANS, AND / OR T, CLK.				_
ROOM ADD SO FT @		MOTOR H.P.			URINAL	
AWNING SQ FT @ -		MOTOR H.P.			WATER PIPING	_
ESTIMATED VALUATION \$ /500		MOTOR H.P.			FLOOR DRAIN	
MECHANICAL FEES		MOTOR H.P.			WATER SOFTENER	
VENTSYSTEM   FAN   EVAP.COOL   HOOD		MOTOR H.P.			WASHER (AUTO) (DISH)	
APPLIANCE		FIXTURES			GARBAGE DISPOSAL	
FURNACE UNIT WALL FLOOR SUSPENDED		OUTLETS			LAUNDRY TRAY	
		SUB-PANEL			KITCHEN SINK	
AIR HANDLING UNIT  Z O GAS PIPE   NATURAL   LP.G.   OIL					WATER CLOSET	
		RANGE AND/OR OVEN			LAVATORY	
APPLIANCE VENT  INCINERATOR DOMESTIC   INDUS   COMM.  HEATING SYSTEM   FORCED   GRAVITY  SMOKE DETECTOR		WATER HEATER			SHOWER	
HEATING SYSTEM   FORCED   GRAVITY		SPACE HEATER			BATH TUB	
HEATING SYSTEM   FORCED   GRAVITY		CONSTRUCTION POLE			WATER HEATER	
	-	SERVICE ENTRANCE			SEWAGE DISPOSAL	
FIRE PLACE	_	RESID. 2½ SQ. FT.			HOUSE SEWER	
PERMIT FEE	_				GAS PIPING	
	_	GARAGE 1/2 SQ. FT.		-	PERMIT FEE	
		PERMIT FEE				
STRONG MOTION FEE REN. DBL. TOTAL FEES MECHANIC		LN CK FEE CONST	FEE	EC FEI	PLUMB FEE	
7.5		5 35				
SET BACK LOT SIZE USE ZONE	JOB /	ADDRESS	1	OW	NER	
F S R			Thr.	1	12 11 11 4 15 h	1784
F S R	USE	OF BUILDING		17.0	1	DATE
STRONG MOTION FEE	13	11111 11 12 12	1115	1	24 × 410	9/3/11
FIRE ZONE	COM	MUNITY	DISTRICT F.C.		UNITS VALUATION	OFFICE
PLAN CHECK/ISSUANCE FEE 3		DEDDIC			11111	
		PERRIS			1500	
CHECKED BY	LEGA	L DESCRIPTION			PERMIT	NUMBER
VB ФЭХЭНЭ	LEGA		Jan 1	4.2	PERMIT !	L390
VB DENOSHO WE DENOSHO TO THE PROPERTY OF THE P	Ž.		Jan J	4.3	PERMIT SUPP. TO	L390
MECHANICAL FEE GROUP TYPE	Ž.		John 1	4,2	1111279	L390
MECHANICAL FEE THE GROUP TYPE	Ž.	1 DESCRIPTION 4-C	LAN FILE #	42	F/1/12-19 SUPP. TO	L390
CHECKED BY  CHECKED BY  CHECKED BY  CHECKED BY  CHECKED BY  CHECKED BY  TYPE  CHECKED BY  CHECKED BY  SPEC INSP	Ž.	1 DESCRIPTION 4-C	PLAN FILE #	42	7/1/2-19 SUPP. TO	L390
MECHANICAL FEE THE GROUP TYPE	Ž.	DESCRIPTION  BOND CASH P		42	SUPP. TO	L390
CHECKED BY  CHECKE	Ž.	DESCRIPTION  BOND CASH P		4.2 • Ph	F/1/12-19 SUPP. TO	L390
CHECKED BY  CHECKE	Ž.	D \$ BOND CASH P	PERRIS		FINAL DATE INSPECTOR	L390 PERMIT
MECHANICAL FEE  MECHANICAL FEE  GROUP  TYPE  GROUP  TYPE  GROUP  TYPE  GROUP  TYPE  FLAN CHECKED BY  CHECKED BY  CHECKED BY	BONI	D S BOND CASH P	PERRIS	IF W	FINAL DATE INSPECTOR  HONE 657-5115  DRK IS NOT COMMENCED	L390 PERMIT
CHECKED BY  CHECKE	BONE	CITY OF F	PERRIS	IF W	FINAL DATE INSPECTOR	L390 PERMIT
CHECKED BY  TYPE  CHECKED BY  CHECKED BY  CHECKED BY  CHECKED BY  TYPE	BONI	CITY OF F  THIS PERMIT SHALL BEG YS. CESSATION OF WO COME VOID.	PERRIS	IF WO	FINAL DATE INSPECTOR  HONE 657-5115  ORK IS NOT COMMENCED TO SHALL ALSO CAUSE PROPERTION WITH THIS PERM	WITHIN 60 ERMIT TO
CHECKED BY  TYPE  CHECKED BY  CHECKED BY  TYPE	BONI	CITY OF F  THIS PERMIT SHALL BEG  YS. CESSATION OF WO  COME VOID.  I HERBEY AGREE THAT A	PERRIS  COME VOID  RK FOR 12  ALL WORK II	IF WO	FINAL DATE INSPECTOR  HONE 657-5115  ORK IS NOT COMMENCED OR SHALL ALSO CAUSE PORTION WITH THIS PERMITES OF THE CITY OF PERMITES	WITHIN 60 ERMIT TO
MECHANICAL FEE  MECHANICAL FEE  GROUP  TYPE  GROUP  TYPE  GROUP  TYPE  GROUP  TYPE  TOTAL FEE  PLAN CHECKER  PLAN CHECKER  PLAN CHECKER  RECEIVED BY  SEWAGE SYSTEM	DA BE DO ST	CITY OF F  THIS PERMIT SHALL BEGYS. CESSATION OF WO COME VOID.  I HEREBY AGREE THAT A SINE IN ACCORDANCE WITH A CONTROL OF CALIFORNIA. I A CONTROL OF CALIFORNIA.	COME VOID  ORK FOR 12  ALL WORK II  TH THE ORDI  ALSO AGREE  WPLIANCE V	IF WO	FINAL DATE INSPECTOR  HONE 657-5115  ORK IS NOT COMMENCED OF SHALL ALSO CAUSE PORT OF PERMISES OF THE CITY OF PERMISES OF THE CITY OF PERMISES OF THE STATE OF CARRY COMPENSATION IN AWS OF THE CARRY COMPENSATION IN AWS OF THE CARRY COMPENSAT	WITHIN 60 ERMIT TO
MECHANICAL FEE  MECHANICAL FEE  MECHANICAL FEE  GROUP  TYPE  GROUP  TYPE  GROUP  TYPE  SPEC INSP.  ELECTRICAL FEE  PLAN CHECKER  PLAN CHECKER  PLAN CHECKER  TOTAL FEES  SEWAGE SYSTEM  T LL P	DA BE DO ST	CITY OF F  THIS PERMIT SHALL BEC YS. CESSATION OF WO COME VOID.  THEREBY AGREE THAT A THE OF CALLEDONIA TA	COME VOID  ORK FOR 12  ALL WORK II  TH THE ORDI  ALSO AGREE  WPLIANCE V	IF WO	FINAL DATE INSPECTOR  HONE 657-5115  ORK IS NOT COMMENCED OF SHALL ALSO CAUSE PORT OF PERMISES OF THE CITY OF PERMISES OF THE CITY OF PERMISES OF THE STATE OF CARRY COMPENSATION IN AWS OF THE CARRY COMPENSATION IN AWS OF THE CARRY COMPENSAT	WITHIN 60 ERMIT TO
CHECKED BY  CHECKED BY  MECHANICAL FEE  GROUP  TYPE  GROUP  TYPE  SPEC INSP  ELECTRICAL FEE  PLAN CHECKER  PLUMBING FEE  TOTAL FEES  CASH CHECK M.O. N.C. RECEIVED BY  SEWAGE SYSTEM  INFORMATION	DA BE	CITY OF F  CITY OF F  THIS PERMIT SHALL BEG YS, CESSATION OF WO COME VOID. I HEREBY AGREE THAT A INE IN ACCORDANCE WITA ATE OF CALIFORNIA, I A ON MY EMPLOYEES, CON OVERING CONTRACTORS	COME VOID  ORK FOR 12  ALL WORK II  TH THE ORDI  ALSO AGREE  WPLIANCE V	IF WO 0 DAY N CON INANO E TO VITH L VITH L	FINAL DATE INSPECTOR  HONE 657-5115  ORK IS NOT COMMENCED OF SHALL ALSO CAUSE PROPERTY OF PERMISES OF THE CITY OF PERMISES OF THE STATE OF CAUSE OF THE STATE OF	WITHIN 60 ERMIT TO
CHECKED BY  MECHANICAL FEE  GROUP  TYPE  GROUP  TYPE  GROUP  TYPE  GROUP  TYPE  SPEC INSP.  SPEC INSP.  SPEC INSP.  CASH  CHECK  M.O.  SEWAGE SYSTEM  INFORMATION  MERT ALL CODES & OFF SITE IMPROVEMENTS R.	DA BE	CITY OF F  CITY OF F  THIS PERMIT SHALL BEG YS, CESSATION OF WO COME VOID. I HEREBY AGREE THAT A INE IN ACCORDANCE WITA ATE OF CALIFORNIA, I A ON MY EMPLOYEES, CON OVERING CONTRACTORS	COME VOID  ORK FOR 12  ALL WORK II  TH THE ORDI  ALSO AGREE  WPLIANCE V	IF WO 0 DAY N CON INANO E TO VITH L VITH L	FINAL DATE INSPECTOR  HONE 657-5115  ORK IS NOT COMMENCED OF SHALL ALSO CAUSE PORT OF PERMISES OF THE CITY OF PERMISES OF THE CITY OF PERMISES OF THE STATE OF CARRY COMPENSATION IN AWS OF THE CARRY COMPENSATION IN AWS OF THE CARRY COMPENSAT	WITHIN 60 ERMIT TO
CHECKED BY  CHECKED BY  MECHANICAL FEE  MECHANICAL FEE  GROUP  TYPE  GROUP  TYPE  SPEC INSP  ELECTRICAL FEE  PLAN CHECKER  PLUMBING FEE  TOTAL FEES  CASH CHECK M.O. N.C. RECEIVED BY  SEWAGE SYSTEM  INFORMATION	DA BE	CITY OF F  CITY OF F  THIS PERMIT SHALL BEG YS, CESSATION OF WO COME VOID. I HEREBY AGREE THAT A INE IN ACCORDANCE WITA ATE OF CALIFORNIA, I A ON MY EMPLOYEES, CON OVERING CONTRACTORS	COME VOID  ORK FOR 12  ALL WORK II  TH THE ORDI  ALSO AGREE  WPLIANCE V	IF WOODAY	FINAL DATE INSPECTOR.  HONE 657-5115  ORK IS NOT COMMENCED IN SHALL ALSO CAUSE PRICE OF THE CITY OF PERRIS CARRY COMPENSATION IN AWS OF THE STATE OF CARRY C	WITHIN 60 ERMIT TO
MECHANICAL FEE  MICHANICAL FEE	DA BE DO ST UP CO	CITY OF F  CITY OF F  THIS PERMIT SHALL BEG YS, CESSATION OF WO COME VOID. I HEREBY AGREE THAT A INE IN ACCORDANCE WITA ATE OF CALIFORNIA, I A ON MY EMPLOYEES, CON OVERING CONTRACTORS	COME VOID  ORK FOR 12  ALL WORK II  TH THE ORDI  ALSO AGREE  WPLIANCE V	IF WOODAY	FINAL DATE INSPECTOR  HONE 657-5115  ORK IS NOT COMMENCED OF SHALL ALSO CAUSE PROPERTY OF PERMISES OF THE CITY OF PERMISES OF THE STATE OF CAUSE OF THE STATE OF	WITHIN 60 ERMIT TO
MECHANICAL FEE  MIO. N.C.  SEWAGE SYSTEM  MERT ALL CODES & OFF SITE IMPROVEMENTS R.	DA BE DO ST UP CO	CITY OF F  THIS PERMIT SHALL BEOUTH SHALL BO	COME VOID  ORK FOR 12  ALL WORK II  TH THE ORDI  ALSO AGREE  WPLIANCE V	IF WOODAY	FINAL DATE INSPECTOR.  HONE 657-5115  ORK IS NOT COMMENCED IN SHALL ALSO CAUSE PRICE OF THE CITY OF PERRIS CARRY COMPENSATION IN AWS OF THE STATE OF CARRY C	WITHIN 60 ERMIT TO
CHECKED BY  MECHANICAL FEE  MECHANICAL FEE  MECHANICAL FEE  MICHANICAL FEE  PLAN CHECKER  PLAN CHECK	DA BE DO ST UP CO	CITY OF F  THIS PERMIT SHALL BEOUTH SHALL BO	COME VOID  ORK FOR 12  ALL WORK II  TH THE ORDI  ALSO AGREE  WPLIANCE V	IF WOODAY	FINAL DATE INSPECTOR.  HONE 657-5115  ORK IS NOT COMMENCED IN SHALL ALSO CAUSE PRICE OF THE CITY OF PERRIS CARRY COMPENSATION IN AWS OF THE STATE OF CARRY C	WITHIN 60 ERMIT TO
MECHANICAL FEE  MECHANICAL FEE  GROUP  TYPE  OF CONSTRUCTION FEE TM9  SPEC INSP  ELECTRICAL FEE  PLAN CHECKER  PLAN CHECKER  PLAN CHECKER  PLAN CHECKER  PLAN CHECKER  INFORMATION  MEET ALL CODES & OFF SITE IMPROVEMENTS RU  CURB, GUTTER, SIDEWALK, PAVED STREET	DA BE DO ST UP CO	CITY OF F  THIS PERMIT SHALL BEOUTH SHALL BO	COME VOID  ORK FOR 12  ALL WORK II  TH THE ORDI  ALSO AGREE  WPLIANCE V	IF WOODAY	FINAL DATE INSPECTOR.  HONE 657-5115  ORK IS NOT COMMENCED IN SHALL ALSO CAUSE PRICE OF THE CITY OF PERRIS CARRY COMPENSATION IN AWS OF THE STATE OF CARRY C	WITHIN 60 ERMIT TO
CHECKED BY  CHECKED BY  MECHANICAL FEE  OFFICIAL FEE  PLAN CHECKER  PLAN	DA BE DO ST UP CO	CITY OF F  THIS PERMIT SHALL BEG YS. CESSATION OF WO COME VOID. I HEREBY AGREE THAT A ON MY EMPLOYEES. COM OVERING CONTRACTORS	COME VOID  ORK FOR 12  ALL WORK II  TH THE ORDI  ALSO AGREE  WPLIANCE V	IF WOODAY	FINAL DATE INSPECTOR  HONE 657-5115  ORK IS NOT COMMENCED OF SHALL ALSO CAUSE PROPERTY OF PERRIS CARRY COMPENSATION IN AWS OF THE STATE OF CARRY COMPENSATION IN TRACTOR	WITHIN 60 ERMIT TO
CHECKED BY  MECHANICAL FEE  MECHANICAL FEE  MECHANICAL FEE  MICHANICAL FEE  PLAN CHECKER  PLAN CHECK	DA BE DO ST UP CO	CITY OF F  THIS PERMIT SHALL BEG YS. CESSATION OF WO COME VOID. I HEREBY AGREE THAT A ON MY EMPLOYEES. COM OVERING CONTRACTORS	COME VOID  ORK FOR 12  ALL WORK II  TH THE ORDI  ALSO AGREE  WPLIANCE V	IF WOODAY	FINAL DATE INSPECTOR.  HONE 657-5115  ORK IS NOT COMMENCED IN SHALL ALSO CAUSE PRICE OF THE CITY OF PERRIS CARRY COMPENSATION IN AWS OF THE STATE OF CARRY C	WITHIN 60 ERMIT TO
CHECKED BY  MECHANICAL FEE  MECHANICAL FEE  MECHANICAL FEE  MICHANICAL FEE  PLAN CHECKER  PLAN CHECK	DA BE DO ST UP CO	CITY OF F  THIS PERMIT SHALL BEG YS. CESSATION OF WO COME VOID. I HEREBY AGREE THAT A ON MY EMPLOYEES. COM OVERING CONTRACTORS	COME VOID  ORK FOR 12  ALL WORK II  TH THE ORDI  ALSO AGREE  WPLIANCE V	IF WOODAY	FINAL DATE INSPECTOR  HONE 657-5115  ORK IS NOT COMMENCED IN SHALL ALSO CAUSE PROPERTY OF PERRIS CARRY COMPENSATION IN AWS OF THE STATE OF CARRY COMPENSATION IN TRACTOR	WITHIN 60 ERMIT TO
CHECKED BY  MECHANICAL FEE  MECHANICAL FEE  MECHANICAL FEE  MICHANICAL FEE  PLAN CHECKER  PLAN CHECK	DA BE DO ST UP CO	CITY OF F  THIS PERMIT SHALL BEG YS. CESSATION OF WO COME VOID. I HEREBY AGREE THAT A ON MY EMPLOYEES. COM OVERING CONTRACTORS  THEREBY AGREE THAT A ON MY EMPLOYEES. COM OVERING CONTRACTORS  THEREBY AGREE THAT A ON MY EMPLOYEES. COM OVERING CONTRACTORS	COME VOID  ORK FOR 12  ALL WORK II  TH THE ORDI  ALSO AGREE  WPLIANCE V	IF WOODAY	FINAL DATE INSPECTOR  HONE 657-5115  ORK IS NOT COMMENCED IN SHALL ALSO CAUSE PROPERTY OF PERRIS CARRY COMPENSATION IN AWS OF THE STATE OF CARRY COMPENSATION IN TRACTOR	WITHIN 60 ERMIT TO
MECHANICAL FEE  MIO N.C.  SEWAGE SYSTEM  MEET ALL CODES & OFF SITE IMPROVEMENTS RU  CURB, GUTTER, SIDEWALK, & PAVEO STREET  FIRE PROTECTION FEE:  MECHANICAL FEE  MIO N.C.  SEWAGE SYSTEM  THE PROTECTION FEE:  MECHANICAL FEE  MIO N.C.  MIO N.C.  MECHANICAL FEE  MIO N.C.  MIO N.C.  MIO N.C.  MECHANICAL FEE  MIO N.C.  MIO N.C.  MECHANICAL FEE  MIO N.C.  MIO N.C.  MIO N.C.  MECHANICAL FEE  MIO N.C.  MIO N.C.  MECHANICAL FEE  MIO N.C.  MIO N.	DA BE DO ST UP CO	CITY OF F  THIS PERMIT SHALL BEG YS. CESSATION OF WO COME VOID. I HEREBY AGREE THAT A ON MY EMPLOYEES. COM OVERING CONTRACTORS  THEREBY AGREE THAT A ON MY EMPLOYEES. COM OVERING CONTRACTORS  THEREBY AGREE THAT A ON MY EMPLOYEES. COM OVERING CONTRACTORS	COME VOID  ORK FOR 12  ALL WORK II  TH THE ORDI  ALSO AGREE  WPLIANCE V	IF WOODAY	FINAL DATE INSPECTOR  HONE 657-5115  ORK IS NOT COMMENCED OF SHALL ALSO CAUSE PROPERTY OF PERRIS CARRY COMPENSATION IN AWS OF THE STATE OF CARRY COMPENSATION IN AWS OF THE CARRY COMPENSATION IN AWS	WITHIN 60 ERMIT TO
CHECKED BY  MECHANICAL FEE  MECHANICAL FEE  MECHANICAL FEE  MICHANICAL FEE  PLAN CHECKER  PLAN CHECK	DA BE DO ST UP CO	CITY OF F  THIS PERMIT SHALL BEG YS. CESSATION OF WO COME VOID. I HEREBY AGREE THAT A ON MY EMPLOYEES. COM OVERING CONTRACTORS	COME VOID  ORK FOR 12  ALL WORK II  TH THE ORDI  ALSO AGREE  WPLIANCE V	IF WOODAY	FINAL DATE INSPECTOR  HONE 657-5115  ORK IS NOT COMMENCED OF SHALL ALSO CAUSE PROPERTY OF PERRIS CARRY COMPENSATION IN AWS OF THE STATE OF CARRY COMPENSATION IN AWS OF THE CARRY COMPENSATION IN AWS	WITHIN 60 ERMIT TO

FIELD

NO	OPERATION	DATE	INSPECTOR	NO.	OPERATION	DATE	INSPECTOR
	BUILDIN	G APPROVALS			MECHAN	IICAL APPROVALS	>
1	Set Back			33	Ventilation System		
2	FIGS & FRMS			34	Plenums & Ducts		
3	Steel			35	Furnace Compart.		
-1	Grout Blacks			36	inlets & Octlets		
5	Bond Beams			37	Combastion Ar	+	
5	Poot Deck			38	Compresser		
7	Framing			39	Appl Clearance		•
В	Vents	-	· · · · · · · · · · · · · · · · · · ·	40	Fire Damper		· · · · · · · · · · · · · · · · · · ·
9	Garage Fire Wall			41	Sinoke Detention Devices	1	
1()	Freplace P. C.S. T.O.C.	· · · · · · · · · · · · · · · · · · ·	•	42	Commercial Hood		
	Externor (g)	-		43	Front	+	
12	Informat (apr			1.01 ( %)		11. 61.5 63.15 65.15	
1.3	Exterior Grade			- Pyr .		RESSIGNECKS	
14	Final		† · · · · · · · · · · · · · · · · · · ·	1	M/M INSTALLATOR	N Final	6-5-85
						0/	7
					- ·	"(/ Cag	The Contract of the Contract o
	Awneig						
	PLUMBIN	G APPROVALS		<del>-</del>			
} 5	Ground Plansh		<del></del>	4			
16	Water Piping	1.505	DIC L	,	— - ··		<del></del>
17	Roagh Plant		R/Castro	-			
18	Vents			-			
19	Sewage Disposal			1			
20	Sewer		· · · · · · · · · · · · · · · · · · ·				423 06/03/85 B
21	Water Heater		<del></del>	┪			
22	Water Softener				<del></del>	PMT	<b>\$40.</b> 00
23	Water Service			1		PMT	\$110.40
24	Gas Test	_	<del></del>	1 1			<del>ASH - \$150.</del> 40
25	Final			<del>  </del>			
				1			
				1			
	ELECTRICA	L APPROVALS	I	1			
26	Power Pole			<del>                                     </del>	Tank Pri	L. Line	
27	Conduit	<del></del>	10	1	<b>AF</b>		
28	Service Entrance	6-5-85	R Gods	-	SEWER DISP	OSAL LOCATION	
29	Wiring	( <del>- 2 - 2 - 2 - 2 - 2 - 2 - 2 - 2 - 2 - 2</del>	1 mone	1			]
30	Fixtures	<del>                                     </del>		ĺ			  F
	Service			В			  R
32	Final	<del></del>		A C	1		0
			-	K			7
			7.4.5.4.4	· ``			Т
				1			
		<u></u>	<u>L</u>	ı		F" .	
					☐ INSIDE	аетио 🗀 💎	E   KEY

# DEPARTMENT OF BUILDING & SAFETY

PERMIT NO.

2407

CONSTRUCTION ESTIMATE				
CONSTRUCTION ESTIMATE	ELECTRICAL FE	ES	PLUMBING FEES	
IST FL SQ FT. @	NO.	NO.		
2ND FL SQ. FT. @			BUILDING STATE	
POR. SQ. FT. @			A STATE OF THE STA	
SAR. SQ. FT. @	POLES			
SQ. FT. @	SIGNS		DRAINAGE PIPING	
WALL SQ FT. @	TRANS, AND / OR T. CLK.		DRINKING FOUNTAIN	
ROOM ADD. SQ. FT. @	MOTOR H.F		URINAL	
AWNING 2408 SQ. FT. @ 9.31 22.4	MOTOR H.F		WATER PIPING	
ESTIMATED VALUATION \$ 22 4/8.	MOTOR H.F		FLOOR DRAIN	
MECHANICAL FEES	MOTOR H.F		WATER SOFTENER	
VENT SYSTEM ☐ FAN ☐ EVAP COOL ☐ HOOD	MOTOR H.F		WASHER (AUTO) (DISH)	
APPLIANCE	FIXTURES		GARBAGE DISPOSAL	
The Control of the Co			LAUNDRY TRAY	
FURNACE UNIT WALL FLOOR SUSPENDED	OUTLETS			
AIR HANDLING UNIT	SUB-PANEL		KITCHEN SINK	
			WATER CLOSET	
APPLIANCE VENT	RANGE AND OR OVEN		LAVATORY	
INCINERATOR DOMESTIC   INDUS.   COMM.	WATER HEATER	100	SHOWER	
APPLIANCE VENT  INCINERATOR DOMESTIC   INDUS.   COMM.  HEATING SYSTEM   FORCED   GRAVITY  SMOKE DETECTOR	SPACE HEATER		BATH TUB	
SMOKE DETECTOR	CONSTRUCTION POLE		WATER HEATER	122
FIRE PLACE	SERVICE ENTRANCE		SEWAGE DISPOSAL	
PERMIT FEE	RESID. 2½ SQ. FT.		HOUSE SEWER	1
	GARAGE 1½ SQ. FT.		GAS PIPING	
	PERMIT FEE		PERMIT FEE	
STRONG MOTION FEE	2-14×60 +1	1-14X52	WOOD PATIOS	1/4/8
FIRE ZONE	COMMUNITY	DISTRICT F.C.	UNITS VALUATION	OFFICE
PLAN CHECKLISSLIANCE FEE 73 7 3	PERRIS		22,418.	
CHECKED B		20	PERMITN	UMBER
MECHANICAL FEE GROUP	TYPE PARCEL LO	= 7.M.	2/70 SUPP TO	PERMIT
CONSTRUCTION FEE 146.	306-380	-014	11	
SPEC	INSP. BOND \$ BOND CASH	PLAN FILE #	FINAL DATE INSPE	
ELECTRICAL FEE				7
	FCVED		1	3
PLAN CH			4	2
		PERRIS . PH	HONE 657-5115	2
PLUMBING FEE	CITY OF	SHEET SHEET,		2
	THIS PERMIT SHALL BE DAYS. CESSATION OF W	COME VOID IF WO	HONE 657-5115  ORK IS NOT COMMENCED VINES SHALL ALSO CAUSE PE	WITHIN (
TOTAL FEES \$ 2/9.	THIS PERMIT SHALL BE DAYS. CESSATION OF WE BECOME VOID.  I HEREBY AGREE THAT	ECOME VOID IF WO	DRK IS NOT COMMENCED V S SHALL ALSO CAUSE PE NECTION WITH THIS PERMI	ERMIT T T WILL E
TOTAL FEES \$ 2/9.	THIS PERMIT SHALL BE DAYS. CESSATION OF WE BECOME VOID.  I HEREBY AGREE THAT DONE IN ACCORDANCE W	ECOME VOID IF WO ORK FOR 120 DAY ALL WORK IN CON ITH THE ORDINANC	DRK IS NOT COMMENCED V S SHALL ALSO CAUSE PE NECTION WITH THIS PERMI SES OF THE CITY OF PERRIS	ERMIT T T WILL E AND TH
TOTAL FEES \$ 2/9.  CASH CHECK M.O. N ECEIVED BY SEWAGE SYSTEM	THIS PERMIT SHALL BE DAYS. CESSATION OF WE BECOME VOID.  I HEREBY AGREE THAT DONE IN ACCORDANCE WE STATE OF CALIFORNIA.	ECOME VOID IF WO ORK FOR 120 DAY ALL WORK IN CON ITH THE ORDINANC ALSO AGREE TO (	ORK IS NOT COMMENCED V S SHALL ALSO CAUSE PE NECTION WITH THIS PERMI SES OF THE CITY OF PERRIS CARRY COMPENSATION IN	ERMIT T T WILL E S AND TH SURANC
TOTAL FEES \$ 2/9.  CASH CHECK M.O. N. SEEVED BY SEWAGE SYSTEM  T LL P	THIS PERMIT SHALL BE DAYS. CESSATION OF WE BECOME VOID.  I HEREBY AGREE THAT DONE IN ACCORDANCE WE STATE OF CALIFORNIA.	ECOME VOID IF WO ORK FOR 120 DAY ALL WORK IN CON ITH THE ORDINANC ALSO AGREE TO ( OMPLIANCE WITH L	ORK IS NOT COMMENCED V S SHALL ALSO CAUSE PE NECTION WITH THIS PERMI SES OF THE CITY OF PERRIS CARRY COMPENSATION INS AWS OF THE STATE OF CAI	ERMIT T T WILL E S AND TH SURANC
TOTAL FEES \$ 2/9.  CASH CHECK M.O. N CCEIVED BY SEWAGE SYSTEM	THIS PERMIT SHALL BE DAYS. CESSATION OF WE BECOME VOID.  I HEREBY AGREE THAT DONE IN ACCORDANCE WE STATE OF CALIFORNIA. I UPON MY EMPLOYEES. CO COVERING CONTRACTORS	ECOME VOID IF WO ORK FOR 120 DAY ALL WORK IN CON ITH THE ORDINANC ALSO AGREE TO ( MPLIANCE WITH L S IS ALSO GUARAN	ORK IS NOT COMMENCED V /S SHALL ALSO CAUSE PE INECTION WITH THIS PERMI SES OF THE CITY OF PERRIS CARRY COMPENSATION INS AWS OF THE STATE OF CAU	ERMIT T T WILL I S AND TH SURANC
TOTAL FEES \$ 2/9.  CASH CHECK M.O. N. CEIVED BY SEWAGE SYSTEM  T LL P	THIS PERMIT SHALL BE DAYS. CESSATION OF WE BECOME VOID.  I HEREBY AGREE THAT DONE IN ACCORDANCE WE STATE OF CALIFORNIA. I UPON MY EMPLOYEES. CO	ECOME VOID IF WO ORK FOR 120 DAY ALL WORK IN CON ITH THE ORDINANC ALSO AGREE TO ( MPLIANCE WITH L S IS ALSO GUARAN	ORK IS NOT COMMENCED VESSION OF THE CITY OF PERMIS CARRY COMPENSATION INSTAUS OF THE STATE OF CALLED.	ERMIT T T WILL E S AND TH SURANC
TOTAL FEES \$ 2/9.  CASH CHECK M.O. N. CEIVED BY SEWAGE SYSTEM  T LL P	THIS PERMIT SHALL BE DAYS. CESSATION OF WE BECOME VOID.  I HEREBY AGREE THAT DONE IN ACCORDANCE WE STATE OF CALIFORNIA. I UPON MY EMPLOYEES. CO COVERING CONTRACTORS	ECOME VOID IF WOORK FOR 120 DAY ALL WORK IN CON ITH THE ORDINANC ALSO AGREE TO ( DMPLIANCE WITH L S IS ALSO GUARAN	ORK IS NOT COMMENCED VESSION OF THE CITY OF PERMIS CARRY COMPENSATION INSTAUS OF THE STATE OF CALLED.	ERMIT T T WILL E S AND TH SURANC
TOTAL FEES \$ 2/9.  CASH CHECK M.O. N. CEIVED BY SEWAGE SYSTEM  T LL P	THIS PERMIT SHALL BE DAYS. CESSATION OF WE BECOME VOID.  I HEREBY AGREE THAT DONE IN ACCORDANCE WE STATE OF CALIFORNIA. I UPON MY EMPLOYEES. CO COVERING CONTRACTORS	ECOME VOID IF WOORK FOR 120 DAY ALL WORK IN CON ITH THE ORDINANC ALSO AGREE TO ( DMPLIANCE WITH L S IS ALSO GUARAN	ORK IS NOT COMMENCED V /S SHALL ALSO CAUSE PE INECTION WITH THIS PERMI SES OF THE CITY OF PERRIS CARRY COMPENSATION INS AWS OF THE STATE OF CAU	ERMIT T T WILL E S AND TH SURANC
TOTAL FEES \$ 2/9.  CASH CHECK M.O. N. CEIVED BY SEWAGE SYSTEM  T LL P	THIS PERMIT SHALL BE DAYS. CESSATION OF W. BECOME VOID.  I HEREBY AGREE THAT DONE IN ACCORDANCE W. STATE OF CALIFORNIA. I UPON MY EMPLOYEES. CO COVERING CONTRACTORS  OWNER  ADDRESS	ALL WORK IN CON ALL WORK IN CON ITH THE ORDINANC ALSO AGREE TO COMPLIANCE WITH L S IS ALSO GUARAN	ORK IS NOT COMMENCED VESSION OF THE CITY OF PERMIS CARRY COMPENSATION INSTAUS OF THE STATE OF CALLED.	ERMIT T T WILL E S AND TH SURANC
TOTAL FEES \$ 2/9.  CASH CHECK M.O. N. SEEVED BY SEWAGE SYSTEM  T LL P	THIS PERMIT SHALL BE DAYS. CESSATION OF W. BECOME VOID.  I HEREBY AGREE THAT DONE IN ACCORDANCE W. STATE OF CALIFORNIA. I UPON MY EMPLOYEES. CO COVERING CONTRACTORS  OWNER  ADDRESS	ECOME VOID IF WOORK FOR 120 DAY ALL WORK IN CON ITH THE ORDINANC ALSO AGREE TO ( DMPLIANCE WITH L S IS ALSO GUARAN	ORK IS NOT COMMENCED VESSION OF THE CITY OF PERMIS CARRY COMPENSATION INSTAUS OF THE STATE OF CALLED.	ERMIT T T WILL E S AND TH SURANC
TOTAL FEES \$ 2/9.  CASH CHECK M.O. N. SEEVED BY SEWAGE SYSTEM  T LL P	THIS PERMIT SHALL BE DAYS. CESSATION OF W. BECOME VOID.  I HEREBY AGREE THAT DONE IN ACCORDANCE W. STATE OF CALIFORNIA. I UPON MY EMPLOYEES. CO COVERING CONTRACTORS  OWNER  ADDRESS	ALL WORK IN CON ALL WORK IN CON ITH THE ORDINANC ALSO AGREE TO COMPLIANCE WITH L S IS ALSO GUARAN	ORK IS NOT COMMENCED VESSION OF THE CITY OF PERMIS CARRY COMPENSATION INSTAUS OF THE STATE OF CALLED.	ERMIT T T WILL E S AND TH SURANC
TOTAL FEES \$ 2/9.  CASH CHECK M.O. N. SEWAGE SYSTEM  T LL P	THIS PERMIT SHALL BE DAYS. CESSATION OF W. BECOME VOID.  I HEREBY AGREE THAT DONE IN ACCORDANCE W. STATE OF CALIFORNIA. I UPON MY EMPLOYEES. CO COVERING CONTRACTORS  OWNER  ADDRESS	ALL WORK IN CON ALL WORK IN CON ITH THE ORDINANC ALSO AGREE TO COMPLIANCE WITH L S IS ALSO GUARAN	ORK IS NOT COMMENCED VESSION OF THE CITY OF PERMIS CARRY COMPENSATION INSTAUS OF THE STATE OF CALLED.	ERMIT T T WILL E S AND TH SURANC
TOTAL FEES \$ 2/9.  CASH CHECK M.O. N. SEWAGE SYSTEM INFORMATION  INFORMATION	THIS PERMIT SHALL BE DAYS. CESSATION OF W. BECOME VOID.  I HEREBY AGREE THAT DONE IN ACCORDANCE W. STATE OF CALIFORNIA. I UPON MY EMPLOYEES. CO COVERING CONTRACTORS  OWNER  ADDRESS	ALL WORK IN CON ITH THE ORDINANC ALSO AGREE TO OMPLIANCE WITH L S IS ALSO GUARAN	ORK IS NOT COMMENCED VESSION OF THE CITY OF PERMIS CARRY COMPENSATION INSTAUS OF THE STATE OF CALLED.	ERMIT T T WILL B S AND TH SURANC
TOTAL FEES \$ 2/9.  CASH CHECK M.O. N. SEWAGE SYSTEM T LL P INFORMATION	THIS PERMIT SHALL BE DAYS. CESSATION OF W. BECOME VOID.  I HEREBY AGREE THAT DONE IN ACCORDANCE W. STATE OF CALIFORNIA. I UPON MY EMPLOYEES. CO COVERING CONTRACTORS  OWNER  ADDRESS	ALL WORK IN CON ITH THE ORDINANC ALSO AGREE TO OMPLIANCE WITH L S IS ALSO GUARAN	DRK IS NOT COMMENCED VES SHALL ALSO CAUSE PER NECTION WITH THIS PERMITES OF THE CITY OF PERRIS CARRY COMPENSATION INSTAUS OF THE STATE OF CAUSTIEED.	ERMIT TO T WILL B S AND TH SURANC
TOTAL FEES \$ 2/9.  CASH CHECK M.O. N. SEWAGE SYSTEM  T LL P	THIS PERMIT SHALL BE DAYS. CESSATION OF W. BECOME VOID.  I HEREBY AGREE THAT DONE IN ACCORDANCE W. STATE OF CALIFORNIA. I UPON MY EMPLOYEES. CO COVERING CONTRACTORS  OWNER.  ADDRESS  3/40 UNLSO TEL. NO.  943-65/3	ALL WORK IN CON ALL WORK IN CON ALSO AGREE TO COMPLIANCE WITH L S IS ALSO GUARAN  CON ADI	DRK IS NOT COMMENCED VES SHALL ALSO CAUSE PER NECTION WITH THIS PERMITES OF THE CITY OF PERMIS CARRY COMPENSATION INSTAUS OF THE STATE OF CAUTED.	ERMIT TO T WILL B S AND TH SURANC
TOTAL FEES \$ 2/9.  CASH CHECK M.O. N. SEWAGE SYSTEM INFORMATION  INFORMATION	THIS PERMIT SHALL BE DAYS. CESSATION OF W. BECOME VOID.  I HEREBY AGREE THAT DONE IN ACCORDANCE W. STATE OF CALIFORNIA. I UPON MY EMPLOYEES. CO COVERING CONTRACTORS  OWNER.  ADDRESS  3/40 UNLSO TEL. NO.  943-65/3	ALL WORK IN CON ALL WORK IN CON ALSO AGREE TO COMPLIANCE WITH L S IS ALSO GUARAN  CON ADI	DRK IS NOT COMMENCED VES SHALL ALSO CAUSE PER NECTION WITH THIS PERMITES OF THE CITY OF PERRIS CARRY COMPENSATION INSTAUS OF THE STATE OF CAUSTIEED.	ERMIT TO T WILL B S AND TH SURANC
TOTAL FEES \$ 2/9.  CASH CHECK M.O. N ECEIVED BY SEWAGE SYSTEM  INFORMATION  INFORMATION	THIS PERMIT SHALL BE DAYS. CESSATION OF W. BECOME VOID.  I HEREBY AGREE THAT DONE IN ACCORDANCE W. STATE OF CALIFORNIA. I UPON MY EMPLOYEES. CO COVERING CONTRACTORS  OWNER  ADDRESS	ALL WORK IN CON ALL WORK IN CON ALSO AGREE TO COMPLIANCE WITH L S IS ALSO GUARAN  CON ADI	DRK IS NOT COMMENCED VES SHALL ALSO CAUSE PER NECTION WITH THIS PERMITES OF THE CITY OF PERMIS CARRY COMPENSATION INSTAUS OF THE STATE OF CAUTED.	T WILL B AND TH SURANC

# DEPARTMENT OF BUILDING & SAFETY CITY OF \*\* RRIS PERRIS, CALIFORNIA

PERMIT NO.

	CONCERN	I COMPANY TO THE REAL PROPERTY AND ADDRESS OF THE PARTY AND ADDRESS OF			, ensiste	of seattle									6	40
- 10	The second secon	ICTION ESTIMA	ATE			E	LECTR	CAL FE	ES			F	PLUM	BING FE	ES	
	- 1 - 1 - 1 - 1 - 1 - 1 - 1 - 1 - 1 - 1	SQ FT @			NO.						NO.					
		SO FT @														
		SQ FT @														
		SQ FT @				POLES										
C	AR P.	SQ. FT. @				SIGNS						DRAINAC	GE PIPIN	VG		
W	ALL	SQ. FT. @				OR T. CL	AND/					DRINKIN				_
R	OOM ADD.	SQ FT @				MOTOR	D).	Hil	,			URINAL	1000	a tomina		+
A	WNING	5Q. FT. @	1 10	370		MOTOR		н	_				PROPERTY LINE 1		_	-
	ESTIMATED VALUATIO		1770	-		MOTOR			_			WATER				-
		HANICAL FEES						HJ	_			FLOOR D	RAIN.		_	
		EVAP COOL   H	ioon.			MOTOR		н	_			WATERS	SOFTEN	ER		
	APPLIANCE	EVAL COOPE IN H	COD			MOTOR		HF				WASHER	(AL)	TO) (DISH	41)	
		programme to the second				FIXTURE	S					GARBAG	E DISPO	DSAL		
>-	FURNACE UNIT WALL	I FLOOR I SUSP	ENDED			OUTLETS	5					LAUNDR	YTRAY			
ONLY	AIR HANDLING UNIT					SUB-PAN	VEL					KITCHEN	SINK			
	GAS PIPE NATURAL	LPG DOL						*				WATER	CLOSET			
MMERCIAL	APPLIANCE VENT					RANGE A	ND/OR	OVEN				LAVATOR	RY.			
ER	INCINERATOR DOMESTIC	INDUS: COM	им.			WATER H	HEATER					SHOWER	?			
M	HEATING SYSTEM   FORC	ED GRAVITY				SPACE H	EATER					BATH TU	8			-
8	SMOKE DETECTOR					CONSTR	UCTION P	OLE				WATERH				-
	FIRE PLACE					SERVICE						SEWAGE		7.61		-
	PERMIT FEE					RESID. 21		Who were				HOUSE S		SAL	-	-
						GARAGE			-		-					-
									+		-	GAS PIPIN			_	-
CTD	ONG MOTION FEE	EN [DBL   TOTAL				PERMIT F		_				PERMIT	EE			
21110	NAS MOTION FEE	EN DBL TOTAL	PEES N	MECHANICAL		N. CK. FEE SUANCE		CONST	FEE	ELEC	FEE			PLUMB. FEE		
_			75													
	SET BACK LC	OT SIZE	USE ZONE		JOB AD	DRESS					OWN	ER				
					-											
F	SR															
F	S R					BUILDING	5/2/2		10 8			76			DA	TE
F					USE OF	BUILDING				1 1				Jen.	DA	ΤĒ
STE	S R		FIRE ZONE		USE OF	BUILDING			DISTRICT			INITS	TVAL III	ATION		
	RONG MOTION FEE	-08.5			USE OF	BUILDING	22		DISTRICT			INITS	VALUA	ATION	OF	FICE
		78.		3	USE OF	JNITY PER	RIS					INITS	VALU	7/12	OF	FICE
PLA	RONG MOTION FEE	73.7	3	3	USE OF	BUILDING	RIS							7/12	OF	FICE
PLA	RONG MOTION FEE	75.	3	BY	USE OF	JNITY PER	RIS					UNITS		PERM	0FI	FICE R 07
PLA	RONG MOTION FEE  AN CHECK / ISSUANCE FEE  CHANICAL FEE 97 MFM  FIRE THO	78.	CHECKED	3	USE OF	JNITY PER	RIS							PERM	OF	FICE R 07
PLA	RONG MOTION FEE	126.	GHECKED I	BY TYPE	COMML	PER DESCRIPT	RIS		DISTRICT	FC A.		ryrs.		PERM	OFFI  IIT NUMBE  241  TO PERM	FICE R 07
MEG COI	CHANICAL FEE OF MANY NETRUCTION FEE	1065	CHECKED	BY TYPE	USE OF	PER DESCRIPT	RIS		DISTRICT	FC A.				PERM	OFFI  IIT NUMBE  241  TO PERM	FICE R 07
MEG COI	RONG MOTION FEE  AN CHECK / ISSUANCE FEE  CHANICAL FEE 97 MFM  FIRE THO	138.5	GROUP SPEC	BY TYPE	COMML	PER DESCRIPT	RIS		DISTRICT	FC A.		ryrs.		PERM	OFFI  IIT NUMBE  241  TO PERM	FICE R 07
MEC	CHANICAL FEE OF ACTION FEE	78:	GHECKED I	BY TYPE	COMML	PER DESCRIPT	RIS	CASH F	DISTRICT	FC A.	U	FINAL DA	NTE .	PERM SUPP INSPECTOR	OFFI  IIT NUMBE  241  TO PERM	FICE R 07
MEC	CHANICAL FEE OF MANY NETRUCTION FEE	78:	GROUP SPEC	BY TYPE	COMML	PER DESCRIPT	RIS	CASH F	DISTRICT	FC A.	U	ryrs.	NTE .	PERM SUPP INSPECTOR	OFFI  IIT NUMBE  241  TO PERM	FICE R 07
COL	RONG MOTION FEE  AN CHECK / ISSUANCE FEE  CHANICAL FEE  NSTRUCTION FEE  CCTRICAL FEE  MBING FEE		GROUP SPEC	BY TYPE	COMML LEGAL BOND	UNITY PER DESCRIPT	RIS	CASH F	PLAN FILE	FC	PHO	FINAL DA	657	SUPPINSPECTOR	OFI	R 07
COL	CHANICAL FEE OF ACTION FEE	1465 \$ 217.	GROUP SPEC	BY TYPE	USE OF COMML	PER DESCRIPT  **  **  **  **  **  **  **  **  **	RIS BOND CITY	CASH F	PLAN FILE	FC PC	PHO	FINAL DA	657	SUPPINSPECTOR	OFI	R O 7
PLA MEG	RONG MOTION FEE  AN CHECK / ISSUANCE FEE  CHANICAL FEE  NSTRUCTION FEE  CCTRICAL FEE  MBING FEE		GROUP  SPEC  PLAN CH	BY TYPE	LEGAL BOND	UNITY PER DESCRIPT  \$ THIS PER S. CESS OME VO	RIS BOND CITY MIT SHATION	CASH F	PLAN FILE COME V	FC POID IF R 120 D	PHO	FINAL DA  ONE (  K IS NO SHALL	657	SUPPINSPECTOR  -5115  MMENCE CAUSE	OFI  IT NUMBE  24  TO PERM  R	R O 7
PLA MEG	CHANICAL FEE  CATAL FEE  TOTAL FEES	\$ 247.	CHECKED I GROUP SPEC PLAN CH	BY TYPE INSP	LEGAL BOND TO AY! BECC	JNITY PER DESCRIPT  S. CESS OME VOI HEREBY E IN ACC	RIS ON  CIT  MIT SH ATION ID. AGREE CORDAN	CASH F	PERR COME V RK FOI	PIS •  FOID IF R 120 D  RK IN C	PHO	ONE ( K IS NO SHALL ECTION S OF THE	of con	SUPPLINSPECTOR  -5115  MMENCE O CAUSE  THIS PER	OFI  TO PERM  TO PERM  TO WITHI  PERMIT  MIT WILL  BIS AND	N 60 TO
PLA MEG	CHANICAL FEE  COTAL FEE  TOTAL FEES  ASH  CHECK / ISSUANCE FEE  COTAL FEES  ASH  CHECK  IVED BY	\$ M.O. SEWAGE S	CHECKED I GROUP SPEC PLAN CH	BY TYPE INSP	COMML LEGAL BOND	HIS PERS. CESSOME VOIHERBY EIN ACCITE OF CESTONE	BOND CITY MIT SH ATION ID. AGREE AGREE ALIFOR	CASH F	PLAN FILE COME V RK FOR	FC OID IF 120 ERK IN CORDINA GREE T	PHO WOR DAYS ONNE NCES	FINAL DA  NE (  K IS NO SHALL  ECTION S OF THE	657 of COI ALSO	SUPPOSITION SUPPOS	D WITHIT PERMIT	N 60 TO L BE
PLA MEG	CHANICAL FEE  CHANICAL FEE  CHANICAL FEE  CTRICAL FEE  CTRICAL FEE  MBING FEE  TOTAL FEES  ASH CHECK IVED BY	\$ M.O. SEWAGE S	CHECKED I GROUP SPEC PLAN CH	BY TYPE INSP	LEGAL  TO DAY: BECCO I DON! STAT! UPO!	UNITY PER  S. CESS OME VOI HEREBY E IN ACCION TE OF CO	RIS  ON  MIT SH  ATION D.  AGREE CORDAN  ALIFORE PLOYE	CASH F	PLAN FILE COME V RK FOI ALL WO TH THE ILLSO AV	OID IF A 120 DE ORDINA GREE TO CE WITH	PHO WOR NO ESO ONNE ESO ON LAY	FINAL DA  K IS NO SHALL  ECTION S OF THE MRY CO	657 of COI ALSO	SUPPLINSPECTOR  -5115  MMENCE O CAUSE  THIS PER	D WITHIT PERMIT	N 60 TO L BE
PLA MEG	CHANICAL FEE  CHANICAL FEE  CHANICAL FEE  CTRICAL FEE  CTRICAL FEE  MBING FEE  TOTAL FEES  ASH CHECK IVED BY	\$ M.O. SEWAGE S	CHECKED I GROUP SPEC PLAN CH	BY TYPE INSP	LEGAL  TO DAY: BECCO I DON! STAT! UPO!	HIS PERS. CESSOME VOIHERBY EIN ACCITE OF CESTONE	RIS  ON  MIT SH  ATION D.  AGREE CORDAN  ALIFORE PLOYE	CASH F	PLAN FILE COME V RK FOI ALL WO TH THE ILLSO AV	OID IF A 120 DE ORDINA GREE TO CE WITH	PHO WOR NO ESO ONNE ESO ON LAY	FINAL DA  K IS NO SHALL  ECTION S OF THE MRY CO	657 of COI ALSO	SUPPOSITION SUPPOS	D WITHIT PERMIT	N 60 TO L BE
PLA MEG	CHANICAL FEE  CHANICAL FEE  CHANICAL FEE  CTRICAL FEE  CTRICAL FEE  MBING FEE  TOTAL FEES  ASH CHECK IVED BY	\$ M.O. SEWAGE S	CHECKED I GROUP SPEC PLAN CH	BY TYPE INSP	BOND TO DAY: BECCO DON: STAT	JNITY PER  SECRIPT  S	RIS  ON  MIT SH  ATION D.  AGREE CORDAN  ALIFORE PLOYE	CASH F	PLAN FILE COME V RK FOI ALL WO TH THE ILLSO AV	COID IF A 120 DE CORDINA GREE TO CE WITH DO GUAR	PHO WOR DAYS ONNE NO CES ON CES ON THE LAY	FINAL DA  K IS NO SHALL  ECTION S OF THE MRY CO	657 of COI ALSO	SUPPOSITION SUPPOS	D WITHIT PERMIT	N 60 TO L BE
PLA MEG	CHANICAL FEE  CHANICAL FEE  CHANICAL FEE  CTRICAL FEE  CTRICAL FEE  MBING FEE  TOTAL FEES  ASH CHECK IVED BY	\$ M.O. SEWAGE S	CHECKED I GROUP SPEC PLAN CH	BY TYPE INSP	LEGAL  TO DAY: BECCI DON: STAT UPOI COV	JNITY PER  SECRIPT  S	RIS  ON  MIT SH  ATION D.  AGREE CORDAN  ALIFORE PLOYE	CASH F	PLAN FILE COME V RK FOI ALL WO TH THE ILLSO AV	COID IF A 120 DE CORDINA GREE TO CE WITH DO GUAR	PHO WOR DAYS ONNE NO CES ON CES ON THE LAY	K IS NO SHALL ECTION IS OF THE CRYS OF THEED.	of COI ALSO WITH E CITY OMPER THE ST	PERM SUPP INSPECTOR -5115 MMENCEL CAUSE THIS PERM OF PERM NSATION FATE OF	D WITHI PERMIT WILL RIS AND INSURACALIFOR	N 60 TO L BE THE NCE RNIA
PLA MEG	CHANICAL FEE  CHANICAL FEE  CHANICAL FEE  CTRICAL FEE  CTRICAL FEE  MBING FEE  TOTAL FEES  ASH CHECK IVED BY	\$ M.O. SEWAGE S	CHECKED I GROUP SPEC PLAN CH	BY TYPE INSP	BOND TO DAY: BECCO DON: STAT	JNITY PER  JNITY DESCRIPT  S. CESS OME VOI HEREBY E IN ACC TE OF C N MY EM ERING C	RIS  ON  MIT SH  ATION D.  AGREE CORDAN  ALIFORE PLOYE	CASH F	PLAN FILE COME V RK FOI ALL WO TH THE ILLSO AV	FC  OID IF R 120 D  RK IN C  ORDINA  GREE T  CE WITH  O GUAR	PHO WOR DAYS ONNE NGES O CA H LAV	FINAL DA  ONE ( K IS NO SHALL  ECTION S OF THI IRRY CC WYS OF T  EED.  RACTOR	657 of COI ALSO	PERM SUPP INSPECTOR -5115 MMENCEL CAUSE THIS PERM OF PERM NSATION FATE OF	D WITHIT PERMIT	N 60 TO L BE THE NCE RNIA
PLA MEG	CHANICAL FEE  CHANICAL FEE  CHANICAL FEE  CTRICAL FEE  CTRICAL FEE  MBING FEE  TOTAL FEES  ASH CHECK IVED BY	\$ M.O. SEWAGE S	CHECKED I GROUP SPEC PLAN CH	BY TYPE INSP	LEGAL  BOND  TO AY'S BECCO STAT UPON COVI	JNITY PER  JNITY DESCRIPT  HIS PER S. CESS OME VOICE EIN ACC TE OF C N MY EM ERING C	RIS  ON  MIT SH  ATION D.  AGREE CORDAN  ALIFORE PLOYE	CASH F	PLAN FILE COME V RK FOI ALL WO TH THE ILLSO AV	FC  OID IF R 120 D  RK IN C  ORDINA  GREE T  CE WITH  O GUAR	PHO WOR DAYS ONNE NO CES ON CES ON THE LAY	FINAL DA  ONE ( K IS NO SHALL  ECTION S OF THI IRRY CC WYS OF T  EED.  RACTOR	of COI ALSO WITH E CITY OMPER THE ST	PERM SUPP INSPECTOR -5115 MMENCEL CAUSE THIS PERM OF PERM NSATION FATE OF	D WITHI PERMIT WILL RIS AND INSURACALIFOR	N 60 TO L BE THE NCE RNIA
PLA MEG	CHANICAL FEE  CHANICAL FEE  CHANICAL FEE  CTRICAL FEE  CTRICAL FEE  MBING FEE  TOTAL FEES  ASH CHECK IVED BY	\$ M.O. SEWAGE S	CHECKED I GROUP SPEC PLAN CH	BY TYPE INSP	EOND TO DAY! BECO ON STATUPO! COVICE	JNITY PER  JNITY DESCRIPT  HIS PER S. CESS OME VOICE EIN ACC TE OF C N MY EM ERING C	RIS  ON  MIT SH  ATION D.  AGREE CORDAN  ALIFORE PLOYE	CASH F	PLAN FILE COME V RK FOI ALL WO TH THE ILLSO AV	FC  OID IF R 120 D  RK IN C  ORDINA  GREE T  CE WITH  O GUAR	PHO WOR DAYS ONNE NGES O CA H LAV	FINAL DA  ONE ( K IS NO SHALL  ECTION S OF THI IRRY CC WYS OF T  EED.  RACTOR	of COI ALSO WITH E CITY OMPER THE ST	PERM SUPP INSPECTOR -5115 MMENCEL CAUSE THIS PERM OF PERM NSATION FATE OF	D WITHI PERMIT WILL RIS AND INSURACALIFOR	N 60 TO L BE THE NCE RNIA
PLA MEG	CHANICAL FEE  CHANICAL FEE  CHANICAL FEE  CTRICAL FEE  CTRICAL FEE  MBING FEE  TOTAL FEES  ASH CHECK IVED BY	\$ M.O. SEWAGE S	CHECKED I GROUP SPEC PLAN CH	BY TYPE INSP	LEGAL  BOND  TO AY'S BECCO STAT UPON COVI	JNITY PER  JNITY DESCRIPT  HIS PER S. CESS OME VOICE EIN ACC TE OF C N MY EM ERING C	RIS  ON  MIT SH  ATION D.  AGREE CORDAN  ALIFORE PLOYE	CASH F	PLAN FILE COME V RK FOI ALL WO TH THE ILLSO AV	FC  OID IF R 120 D  RK IN C  ORDINA  GREE T  CE WITH  O GUAR	PHO WOR DAYS ONNE NGES O CA H LAV	FINAL DA  ONE ( K IS NO SHALL  ECTION S OF THI IRRY CC WYS OF T  EED.  RACTOR	of COI ALSO WITH E CITY OMPER THE ST	PERM SUPP INSPECTOR -5115 MMENCEL CAUSE THIS PERM OF PERM NSATION FATE OF	D WITHI PERMIT WILL RIS AND INSURACALIFOR	N 60 TO L BE THE NCE RNIA
PLA MEG	CHANICAL FEE  CHANICAL FEE  CHANICAL FEE  CTRICAL FEE  CTRICAL FEE  MBING FEE  TOTAL FEES  ASH CHECK IVED BY	\$ M.O. SEWAGE S	CHECKED I GROUP SPEC PLAN CH	BY TYPE INSP	LEGAL  BOND  TO AY'S BECCO STAT UPON COVI	JNITY PER  JNITY DESCRIPT  HIS PER S. CESS OME VOICE EIN ACC TE OF C N MY EM ERING C	RIS  ON  MIT SH  ATION D.  AGREE CORDAN  ALIFORE PLOYE	CASH F	PLAN FILE COME V RK FOI ALL WO TH THE ILLSO AV	FC  OID IF R 120 D  RK IN C  ORDINA  GREE T  CE WITH  O GUAR	PHO WOR DAYS ONNE NGES O CA H LAV	FINAL DA  ONE ( K IS NO SHALL  ECTION S OF THI IRRY CC WYS OF T  EED.  RACTOR	of COI ALSO WITH E CITY OMPER THE ST	PERM SUPP INSPECTOR -5115 MMENCEL CAUSE THIS PERM OF PERM NSATION FATE OF	D WITHI PERMIT WILL RIS AND INSURACALIFOR	N 60 TO L BE THE NCE RNIA
PLA MEG	CHANICAL FEE  CHANICAL FEE  CHANICAL FEE  CTRICAL FEE  CTRICAL FEE  MBING FEE  TOTAL FEES  ASH CHECK IVED BY	\$ M.O. SEWAGE S	CHECKED I GROUP SPEC PLAN CH	BY TYPE INSP	LEGAL  BOND  TO AY'S BECCO STAT UPON COVI	JNITY PER  DESCRIPT  S. CESS OME VOI HEREBY E IN ACC TE OF C N MY EN ERING C	RIS  ON  MIT SH  ATION D.  AGREE CORDAN  ALIFORE PLOYE	CASH F	PLAN FILE COME V RK FOI ALL WO TH THE ILLSO AV	COID IF R 120 D RK IN C DRDINA GREE T DE WITI O GUAR	PHO WOR DAYS ONNE NCES OCAL ANTE	FINAL DA  ONE (  K IS NO SHALL  ECTION S OF THE IRRY CO WS OF T  EED.  RACTOR	of COI ALSO WITH E CITY OMPER THE ST	PERM SUPP INSPECTOR -5115 MMENCEL CAUSE THIS PERM OF PERM NSATION FATE OF	D WITHI PERMIT WILL RIS AND INSURACALIFOR	N 60 TO L BE THE NCE RNIA
PLA MEG	CHANICAL FEE  CHANICAL FEE  CHANICAL FEE  CTRICAL FEE  CTRICAL FEE  MBING FEE  TOTAL FEES  ASH CHECK IVED BY	\$ M.O. SEWAGE S	CHECKED I GROUP SPEC PLAN CH	BY TYPE INSP	LEGAL  TO AY: BECCO  OWNER  ADDRESS	UNITY PER DESCRIPT  \$ THIS PER S. CESS OME VO HEREBY E IN ACC TE OF C N MY EM ERING C	RIS  ON  MIT SH  ATION D.  AGREE CORDAN  ALIFORE PLOYE	CASH F	PLAN FILE COME V RK FOI ALL WO TH THE ILLSO AV	COID IF R 120 D RK IN C DRDINA GREE T DE WITI O GUAR	PHO WOR DAYS ONNE NGES O CA H LAV	FINAL DA  ONE (  K IS NO SHALL  ECTION S OF THE IRRY CO WS OF T  EED.  RACTOR	of COI ALSO WITH E CITY OMPER THE ST	PERM SUPP INSPECTOR -5115 MMENCEL CAUSE THIS PERM OF PERM NSATION FATE OF	D WITHI PERMIT WILL RIS AND INSURACALIFOR	N 60 TO L BE THE NCE RNIA
PLA MEG	CHANICAL FEE  CHANICAL FEE  CHANICAL FEE  CTRICAL FEE  CTRICAL FEE  MBING FEE  TOTAL FEES  ASH CHECK IVED BY	\$ M.O. SEWAGE S	CHECKED I GROUP SPEC PLAN CH	BY TYPE INSP	LEGAL  TO AY: BECCO  OWNER  ADDRESS	JNITY PER  DESCRIPT  S. CESS OME VOI HEREBY E IN ACC TE OF C N MY EN ERING C	RIS  ON  MIT SH  ATION D.  AGREE CORDAN  ALIFORE PLOYE	CASH F	PLAN FILE COME V RK FOI ALL WO TH THE ILLSO AV	COID IF R 120 D RK IN C DRDINA GREE T DE WITI O GUAR	PHO WOR DAYS ONNE NCES OCAL ANTE	FINAL DA  ONE (  K IS NO SHALL  ECTION S OF THE IRRY CO WS OF T  EED.  RACTOR	of COI ALSO WITH E CITY OMPER THE ST	PERM SUPP INSPECTOR -5115 MMENCEL CAUSE THIS PERM OF PERM NSATION FATE OF	D WITHI PERMIT WILL RIS AND INSURACALIFOR	N 60 TO L BE THE NCE RNIA
PLA MEG	CHANICAL FEE  CHANICAL FEE  CHANICAL FEE  CTRICAL FEE  CTRICAL FEE  MBING FEE  TOTAL FEES  ASH CHECK IVED BY	\$ M.O. SEWAGE S	CHECKED I GROUP SPEC PLAN CH	BY TYPE INSP	LEGAL  TO AY: BECCO  OWNER  ADDRESS	UNITY PER DESCRIPT  \$ THIS PER S. CESS OME VO HEREBY E IN ACC TE OF C N MY EM ERING C	RIS  ON  MIT SH  ATION D.  AGREE CORDAN  ALIFORE PLOYE	CASH F	PLAN FILE COME V RK FOI ALL WO TH THE ILLSO AV	OID IF R 120 D RK IN C ORDINA GREE T CE WITH O GUAR	PHO WOR DAYS ONNE NCES O CA H LAV ANTE	FINAL DA  ONE (  K IS NO SHALL  ECTION S OF THE IRRY CO WS OF T  EED.  RACTOR	of COI ALSO WITH E CITY OMPER THE ST	PERM SUPP INSPECTOR -5115 MMENCEL CAUSE THIS PERM OF PERM NSATION FATE OF	D WITHI PERMIT WILL RIS AND INSURACALIFOR	N 60 TO L BE THE NCE RNIA

FIELD

INSPECTOR DATE **OPERATION** NO. INSPECTOR OPERATION DATE NO MECHANICAL APPROVALS BUILDING APPROVALS 33 Ventilation System Set Back 1 Plenums & Ducts 34 2 FTGS & FRMS 35 Furnace Compart. 3 Steel Inlets & Outlets 36 Grout Blocks 37 Combustion Air 5 **Bond Beams** 38 Compressor Roof Deck 6 39 Appl. Clearance 7 Framing 40 Fire Damper Vents 8 Smoke Detention Device 41 Garage Fire Wall 9 42 Commercial Hood Fireplace P/L 🗆 T/O 🗆 10 43 Final Exterior Lath 11 OP N NO. PROGRESS CHECKS Internal Lath 12 Exterior Grade 13 14 Final Awning PLUMBING APPROVALS Ground Plumb 15 16 Water Piping Rough Plumb 17 Vents 18 19 Sewage Disposal 20 Sewer 00#3916 06×19×96 8 21 Water Heater 22 Water Softener \$219,170 CASH 23 Water Service 24 Gas Test 25 Final ELECTRICAL APPROVALS Tank Pit L. Line 26 Power Pole SEWER DISPOSAL LOCATION 27 Conduit 28 Service Entrance 29 Wiring 30 Fixtures B R 31 Service A 0 C Final 32 Ν

KEY

OUTSIDE

INSIDE



# CITY OF PERRIS

DEPARTMENT OF Building and Safety

101 NORTH "D" STREET PERRIS, CALIFORNIA 92370 TEL: (714) 657-5115

#### LIABILITY RELEASE

I, the undersigned, do hereby make application for a Building Permit as an Owner-Builder and in doing so release the City of Perris from any and all liability should there be an injury to any person or persons as a result of working on this job.

DATED: 6/19/86	Agent Morio Mo	Yor S.o. er-Builder -
Job Address:		
Permit Number:		
Type of Construction:		

# DEPARTMENT OF BUILDING & SAFETY CITY OF PERRIS

PERMIT NO.

2042

	RUCTION ESTIMAT	F	ELECTRICAL FI	FFS	PLUMBING FEES	c
CONST	AUCTION ESTIMAT		ELLO IMORET		I LOMBING I EL	3
1ST FL.	SQ. FT. @		NO.	N	NO.	
2ND FL	SQ. FT. @					
POR.	SQ. FT. @	THE PARTY OF		The late of		
GAR.	SQ FT. @	RELIGIOUS TO	POLES			
CAR P.	SQ. FT. @		SIGNS		DRAINAGE PIPING	
	SQ. FT. @	100	TRANS. AND/ OR T. CLK.	1	DRINKING FOUNTAIN	
WALL				14		
ROOM ADD:	SQ. FT. @	TENOSTICA.	MOTOR / 01	IP.	URINAL	
AWNING	SQ FT @		MOTOR / H	I.P.	WATER PIPING	
ESTIMATED VALUA	TION S/OC	00.	MOTOR V/V	I.P.	FLOOR DRAIN	
ME	ECHANICAL FEES		MOTOR H	IP.	WATER SOFTENER	
VENT SYSTEM   FAN	☐ EVAP COOL ☐ HO	OD A	11 MOTOR H	4.P.	WASHER (AUTO) (DISH)	
APPLIANCE		// .	10 FIXTURES		GARBAGE DISPOSAL	
FURNACE UNIT WA	L. Driene Dallen	//.10	10		LAUNDRY TRAY	
	LL LI FLOOR LI SUSPE	NUED / JA	LINE			_
AIR HANDLING UNIT		10	100		KITCHEN SINK	
O GAS PIPE   NATURAL	☐ LP.G. ☐ OIL		10/0		WATER CLOSET	
APPLIANCE VENT		/	RINGE AND OR OVEN		LAVATORY	
APPLIANCE VENT  INCINERATOR DOMESTIC  HEATING SYSTEM   F  SMOKE DETECTOR	☐ INDUS ☐ COM	м.	WATER HEATER	20 F 1-30 F 1-30 S	SHOWER	
HEATING SYSTEM   F	FORCED GRAVITY	010	SPACE HEATER		BATH TUB	
SMOKE DETECTOR	A TOTAL PROPERTY.	1	CONSTRUCTION POLE		WATER HEATER	
9			SERVICE ENTRANCE		SEWAGE DISPOSAL	
FIRE PLACE						10
PERMIT FEE			RESID 21/2 SQ FT	1000	HOUSE SEWER	10-
	- 1 - 1 - 1 - 1 - 1 - 1 - 1 - 1 - 1 - 1		GARAGE 11/2 SQ. FT.		GAS PIPING	
			PERMIT FEE		PERMIT FEE	3 -
SET BACK	LOT SIZE	USE ZONE A-/	JOB ADDRESS  3/40 Luleso  USE OF BUILDING	N 57.	FREDERO ESC	3/4/
		USE ZONE  A -/  FIRE ZONE  3	3140 Wass	-	OWNER  FROMERO ESC  UNITS VALUATION	3 DATE 3 DEFICE
S R		A-/	JOB ADDRESS  3/40 USE OF BUILDING  COMMUNITY  PERRIS  LEGAL SESCRIPTION	SEPTIC DISTURCT F.C.	UNITS VALUATION PERM	3 DATE SEFFICE
STRONG MOTION FEE		A-/	JOB ADDRESS  3/40 USE OF BUILDING  COMMUNITY  PERRIS  LEGAL SESCRIPTION	SEPTIC	TO SEWELL UNITS VALUATION PERM 2170	3 DATE 3 DATE 4 TO PERMIT
S R  STRONG MOTION FEE  FLAN CHECK-/ISSUANCE F  MECHANICAL FEE		A -/ FIRE ZONE  3 CHECKED BY	JOB ADDRESS  3/40 USE OF BUILDING  COMMUNITY  PERRIS  LEGAL SESCRIPTION	SEPTIC DISTURT FC.	TO SEWELL UNITS VALUATION PERM 2170	2042
S R  STRONG MOTION FEE  FLAN CHECK/ISSUANCE F  MECHANICAL FEE  CONSTRUCTION FEE		A -/ FIRE ZONE  3 CHECKED BY  GROUP TYPE	JOB ADDRESS  3/40 USE OF BUILDING  COMMUNITY  PERRIS  LEGAL DESCRIPTION  306 - 380	SEPTIC DISTURT FC.	UNITS VALUATION PERM 2170 SUPP	2042
S R  STRONG MOTION FEE  FLAN CHECK/ISSUANCE F  MECHANICAL FEE  CONSTRUCTION FEE		A -/ FIRE ZONE  3 CHECKED BY  GROUP TYPE	JOB ADDRESS  3/40 USE OF BUILDING  COMMUNITY  PERRIS  LEGAL DESCRIPTION  BOND \$ BOND CASH	SEPTIC DISTURCT F.C.	UNITS VALUATION PERM 2/70 SUPP	2042
S R STRONG MOTION FEE  FLAN CHECK/ISSUANCE F  MECHANICAL FEE  CONSTRUCTION FEE  ELECTRICAL FEE		FIRE ZONE  3 CHECKED BY  GROUP TYPE  SPEC INSP.	JOB ADDRESS  3/40 USE OF BUILDING  COMMUNITY  PERRIS  LEGAL DESCRIPTION  BOND \$ BOND CASH	SEPTIC DISTURCT F.C.	UNITS VALUATION PERM 2/70 SUPP	2042
S R  STRONG MOTION FEE  FLAN CHECK/ISSUANCE F  MECHANICAL FEE  CONSTRUCTION FEE  ELECTRICAL FEE		FIRE ZONE  3 CHECKED BY  GROUP TYPE  SPEC INSP.	JOB ADDRESS  3/40 USE OF BUILDING  COMMUNITY  PERRIS  LEGAL DESCRIPTION  BOND \$ BOND CASH	SEPTIC DISTURCT F.C.	UNITS VALUATION PERM 2170 SUPP	2042
S R  STRONG MOTION FEE  PLAN CHECK, ISSUANCE F  MECHANICAL FEE  CONSTRUCTION FEE  ELECTRICAL FEE  PLUMBING FEE  TOTAL FEES	/3 5 \$ 23	FIRE ZONE  3 CHECKED BY  GROUP TYPE  SPEC INSP.  PLAN CHECKER	JOB ADDRESS  JOB ADDRESS  USE OF BUILDING  OMMUNITY  PERRIS  LEGAL DESCRIPTION  BOND \$ BOND CASH  CITY OF  THIS PERMIT SHALL E DAYS. CESSATION OF W	DISTRICT F.C.  PLAN FILE #  PERRIS • I	UNITS VALUATION PERM 2/70 SUPP	2042 TO PERMIT
S R  STRONG MOTION FEE  FLAN CHECK- ISSUANCE F  MECHANICAL FEE  CONSTRUCTION FEE  ELECTRICAL FEE  PLUMBING FEE  TOTAL FEES  CASH CHECK	3. S \$ 23. S	FIRE ZONE  3 CHECKED BY  GROUP TYPE  SPEC INSP.  PLAN CHECKER	JOB ADDRESS  JOB ADDRESS  JOB ADDRESS  USE OF BUILDING  PERRIS  LEGAL DESCRIPTION  BOND \$ BOND CASH  CITY OF  THIS PERMIT SHALL E DAYS. CESSATION OF W BECOME VOID. I HEREBY AGREE THA	DISTRICT F.C.  DISTRICT F.C.  PLAN FILE #  PERRIS • I  BECOME VOID IF WORK FOR 120 D  T ALL WORK IN CO	PHONE 657-5115  WORK IS NOT COMMENCE DAYS SHALL ALSO CAUSE ONNECTION WITH THIS PER	D WITHIN 6 PERMIT TO
S R  STRONG MOTION FEE  PLAN CHECK, ISSUANCE F  MECHANICAL FEE  CONSTRUCTION FEE  ELECTRICAL FEE  PLUMBING FEE  TOTAL FEES	/3 5 \$ 23	FIRE ZONE  3 CHECKED BY  GROUP TYPE  SPEC INSP.  PLAN CHECKER	JOB ADDRESS  JOB ADDRESS  JOB ADDRESS  USE OF BUILDING  OMMUNITY  PERRIS  LEGAL BESCRIPTION  BOND \$ BOND CASH  CITY OF  THIS PERMIT SHALL E DAYS. CESSATION OF V BECOME VOID. I HEREBY AGREE THA DONE IN ACCORDANCE V	DISTRICT F.C.  DISTRICT F.C.  PLAN FILE #  PERRIS • II  BECOME VOID IF IN ORK FOR 120 D  T ALL WORK IN COMITH THE ORDINA	PHONE 65 -5115  WORK IS NOT COMMENCE DAYS SHALL ALSO CAUSE  ONNECTION WITH THIS PER NCES OF THE CITY OF PERINCES	D WITHIN 60 PERMIT TO
S R  STRONG MOTION FEE  FLAN CHECK- ISSUANCE F  MECHANICAL FEE  CONSTRUCTION FEE  ELECTRICAL FEE  PLUMBING FEE  TOTAL FEES  CASH CHECK	\$ 23 SEWAGE S	FIRE ZONE  3 CHECKED BY  GROUP TYPE  SPEC INSP.  PLAN CHECKER	USE OF BUILDING  OMMUNITY  PERRIS  LEGAL DESCRIPTION  BOND \$ BOND CASH  CITY OF  THIS PERMIT SHALL E DAYS. CESSATION OF W BECOME VOID. I HERBY AGREE THA DONE IN ACCORDANCE W STATE OF CALIFORNIA.	PLAN FILE #  PERRIS • I  BECOME VOID IF WORK FOR 120 D  T ALL WORK IN COMITH THE ORDINA I ALSO AGREE TO	PHONE 657-5115  WORK IS NOT COMMENCE DAYS SHALL ALSO CAUSE ONNECTION WITH THIS PER	D WITHIN 6 PERMIT TO RAIL WILL BIR RIS AND THE INSURANCE
S R  STRONG MOTION FEE  FLAN CHECK-/ISSUANCE F  MECHANICAL FEE  CONSTRUCTION FEE  ELECTRICAL FEE  PLUMBING FEE  TOTAL FEES  CASH CHECK ECEIVED BY	\$ 23 SEWAGE S	FIRE ZONE  3 CHECKED BY  GROUP TYPE  SPEC INSP.  PLAN CHECKER  N.C.  SYSTEM  P	JOB ADDRESS  JOB ADDRESS  JOB ADDRESS  USE OF BUILDING  PERRIS  LEGAL BESCRIPTION  BOND \$ BOND CASH  CITY OF  THIS PERMIT SHALL E DAYS, CESSATION OF V BECOME VOID. I HEREBY AGREE THA DONE IN ACCORDANCE V STATE OF CALIFORNIA. UPON MY EMPLOYEES, OF	PLAN FILE #  PERRIS • I  BECOME VOID IF I  WORK FOR 120 D  T ALL WORK IN CO  WITH THE ORDINA  I ALSO AGREE TO  COMPLIANCE WITH	PHONE 65 -5115  WORK IS NOT COMMENCE DAYS SHALL ALSO CAUSE OF THE CITY OF PERIOD CARRY COMPENSATION H LAWS OF THE STATE OF	D WITHIN 6 PERMIT TO RAIL WILL BE RIS AND THE INSURANCE
S R  STRONG MOTION FEE  FLAN CHECK-/ISSUANCE F  MECHANICAL FEE  CONSTRUCTION FEE  ELECTRICAL FEE  PLUMBING FEE  TOTAL FEES  CASH CHECK ECEIVED BY	\$ 23 SEWAGE S	FIRE ZONE  3 CHECKED BY  GROUP TYPE  SPEC INSP.  PLAN CHECKER  N.C.  SYSTEM  P	JOB ADDRESS  JHO USE OF BUILDING  PERRIS  LEGAL DESCRIPTION  BOND \$ BOND CASH  CITY OF  THIS PERMIT SHALL E DAYS. CESSATION OF V BECOME VOID. I HEREBY AGREE THA DONE IN ACCORDANCE V STATE OF CALIFORNIA. UPON MY EMPLOYEES. C COVERING CONTRACTOR	PLAN FILE #  PERRIS •	PHONE 657-5115  WORK IS NOT COMMENCE DAYS SHALL ALSO CAUSE ONNECTION WITH THIS PER NCES OF THE CITY OF PERIOCE ARRY COMPENSATION HAWS OF THE STATE OF ANTEED.	D WITHIN 6 PERMIT TO RAIL WILL BE RIS AND THE INSURANCE
S R  STRONG MOTION FEE  FLAN CHECK/ISSUANCE F  MECHANICAL FEE  CONSTRUCTION FEE  ELECTRICAL FEE  PLUMBING FEE  TOTAL FEES  CASH CHECK ECCIVED BY	\$ 23. SEWAGES	FIRE ZONE  3 CHECKED BY  GROUP TYPE  SPEC INSP  PLAN CHECKER  N.C.  SYSTEM  P  OVEMENTS REQ:	JOB ADDRESS  JOB ADDRESS  JOB ADDRESS  USE OF BUILDING  PERRIS  LEGAL BESCRIPTION  BOND \$ BOND CASH  CITY OF  THIS PERMIT SHALL E DAYS, CESSATION OF V BECOME VOID. I HEREBY AGREE THA DONE IN ACCORDANCE V STATE OF CALIFORNIA. UPON MY EMPLOYEES, OF	PLAN FILE #  PERRIS •	PHONE 65 -5115  WORK IS NOT COMMENCE DAYS SHALL ALSO CAUSE ONNECTION WITH THIS PER NCES OF THE CITY OF PERIO CARRY COMPENSATION H LAWS OF THE STATE OF JANTEED.  CONTRACTOR	D WITHIN 60 PERMIT TO RINIS AND THE INSURANCE CALIFORNIA
S R  STRONG MOTION FEE  FLAN CHECK/ISSUANCE F  MECHANICAL FEE  CONSTRUCTION FEE  ELECTRICAL FEE  PLUMBING FEE  TOTAL FEES  CASH CHECK ECCIVED BY	\$ 23. SEWAGES	FIRE ZONE  3 CHECKED BY  GROUP TYPE  SPEC INSP  PLAN CHECKER  N.C.  SYSTEM  P  OVEMENTS REQ:	USE OF BUILDING  OMMUNITY  PERRIS  LEGAL DESCRIPTION  BOND \$ BOND CASH  CITY OF  THIS PERMIT SHALL E DAYS. CESSATION OF W BECOME VOID. I HEREBY AGREE THA DONE IN ACCORDANCE W STATE OF CALIFORNIA. UPON MY EMPLOYEES. C COVERING CONTRACTOR  OWNER	PLAN FILE #  PERRIS  PERRIS  BECOME VOID IF WORK FOR 120 D  T ALL WORK IN COMMITTHE ORDINAL  I ALSO AGREE TO COMPLIANCE WITH THE ORDINAL  COMPLIANCE WITH THE ORDINAL  TOMPLIANCE WITH THE ORDINAL TOM	PHONE 65 -5115  WORK IS NOT COMMENCE DAYS SHALL ALSO CAUSE ONNECTION WITH THIS PER NCES OF THE CITY OF PERIO CARRY COMPENSATION H LAWS OF THE STATE OF JANTEED.  CONTRACTOR	D WITHIN 60 PERMIT TO RINIS AND THE INSURANCE CALIFORNIA
STRONG MOTION FEE  FLAN CHECK-ISSUANCE F  MECHANICAL FEE  CONSTRUCTION FEE  ELECTRICAL FEE  PLUMBING FEE  TOTAL FEES  CASH CHECK ECCIVED BY  TOTAL CODES SOIL  ERB, GUTTER, SIDEN	\$ 23. \$ \$ 23. MO. SEWAGE S LL INFORMATION PRO WALK, ½ PAVED	FIRE ZONE  3 CHECKED BY  GROUP TYPE  SPEC INSP  PLAN CHECKER  N.C.  SYSTEM  P  OVEMENTS REQ:	JOB ADDRESS  JHO USE OF BUILDING  PERRIS  LEGAL DESCRIPTION  BOND \$ BOND CASH  CITY OF  THIS PERMIT SHALL E DAYS. CESSATION OF V BECOME VOID. I HEREBY AGREE THA DONE IN ACCORDANCE V STATE OF CALIFORNIA. UPON MY EMPLOYEES. C COVERING CONTRACTOR	PLAN FILE #  PERRIS  PERRIS  FPERRIS  TALL WORK IN COMMITH THE ORDINAL I ALSO AGREE TO COMPLIANCE WITH RS IS ALSO GUAR	PHONE 65 -5115  WORK IS NOT COMMENCE DAYS SHALL ALSO CAUSE ONNECTION WITH THIS PER NCES OF THE CITY OF PERIO CARRY COMPENSATION H LAWS OF THE STATE OF JANTEED.  CONTRACTOR	D WITHIN 6 PERMIT TO RAIL WILL BE RIS AND THE INSURANCE
S R  STRONG MOTION FEE  FLAN CHECK ISSUANCE F  MECHANICAL FEE  CONSTRUCTION FEE  ELECTRICAL FEE  PLUMBING FEE  CASH CHECK ECCIVED BY  TOTAL FEES  CASH CHECK	\$ 23. SEWAGES  INFORMATION FF SITE IMPRO WALK, ½ PAVED	FIRE ZONE  3 CHECKED BY  GROUP TYPE  SPEC INSP.  PLAN CHECKER  P  OVEMENTS REQ:	JOB ADDRESS  JOB ADDRESS  JOB ADDRESS  JOB ADDRESS  USE OF BUILDING  PERRIS  LEGAL DESCRIPTION  BOND \$ BOND CASH  CITY OF  THIS PERMIT SHALL E DAYS. CESSATION OF W BECOME VOID. I HEREBY AGREE THA DONE IN ACCORDANCE W STATE OF CALIFORNIA. UPON MY EMPLOYEES. C COVERING CONTRACTOR  OWNER  ADDRESS	PLAN FILE #  PERRIS  PERRIS  FPERRIS  TALL WORK IN COMMITH THE ORDINAL I ALSO AGREE TO COMPLIANCE WITH RS IS ALSO GUAR	PHONE 65 -5115  WORK IS NOT COMMENCE DAYS SHALL ALSO CAUSE ONNECTION WITH THIS PER INCES OF THE CITY OF PERIO CARRY COMPENSATION H LAWS OF THE STATE OF ANTEED.	D WITHIN 60 PERMIT TO RINIS AND THE INSURANCE CALIFORNIA
S R  STRONG MOTION FEE  FLAN CHECK ISSUANCE F  MECHANICAL FEE  CONSTRUCTION FEE  ELECTRICAL FEE  PLUMBING FEE  CASH CHECK ECCIVED BY  TOTAL FEES  CASH CHECK	\$ 23. SEWAGES  INFORMATION FF SITE IMPRO WALK, ½ PAVED	FIRE ZONE  3 CHECKED BY  GROUP TYPE  SPEC INSP.  PLAN CHECKER  P  OVEMENTS REQ:	JOB ADDRESS  JOB ADDRESS  JOB ADDRESS  JOB ADDRESS  USE OF BUILDING  PERRIS  LEGAL DESCRIPTION  BOND \$ BOND CASH  CITY OF  THIS PERMIT SHALL E DAYS. CESSATION OF W BECOME VOID. I HEREBY AGREE THA DONE IN ACCORDANCE W STATE OF CALIFORNIA. UPON MY EMPLOYEES. C COVERING CONTRACTOR  OWNER  ADDRESS	PLAN FILE #  PERRIS  PERRIS  FPERRIS  TALL WORK IN COMMITH THE ORDINAL I ALSO AGREE TO COMPLIANCE WITH RS IS ALSO GUAR	PHONE 65 -5115  WORK IS NOT COMMENCE DAYS SHALL ALSO CAUSE ONNECTION WITH THIS PER INCES OF THE CITY OF PERIO CARRY COMPENSATION H LAWS OF THE STATE OF ANTEED.	D WITHIN 60 PERMIT TO RINIS AND THE INSURANCE CALIFORNIA
S R  STRONG MOTION FEE  FLAN CHECK ISSUANCE F  MECHANICAL FEE  CONSTRUCTION FEE  ELECTRICAL FEE  PLUMBING FEE  CASH CHECK ECCIVED BY  TOTAL FEES  CASH CHECK	\$ 23. SEWAGES  INFORMATION FF SITE IMPRO WALK, ½ PAVED	FIRE ZONE  3 CHECKED BY  GROUP TYPE  SPEC INSP.  PLAN CHECKER  P  OVEMENTS REQ:	JOB ADDRESS  JOB ADDRESS  JOB ADDRESS  JOB ADDRESS  USE OF BUILDING  PERRIS  LEGAL DESCRIPTION  BOND \$ BOND CASH  CITY OF  THIS PERMIT SHALL E DAYS. CESSATION OF W BECOME VOID. I HEREBY AGREE THA DONE IN ACCORDANCE W STATE OF CALIFORNIA. UPON MY EMPLOYEES. C COVERING CONTRACTOR  OWNER  ADDRESS	PLAN FILE #  PERRIS  PERRIS  FPERRIS  TALL WORK IN COMMITH THE ORDINAL I ALSO AGREE TO COMPLIANCE WITH RS IS ALSO GUAR	PHONE 65 -5115  WORK IS NOT COMMENCE DAYS SHALL ALSO CAUSE ONNECTION WITH THIS PER INCES OF THE CITY OF PERIO CARRY COMPENSATION H LAWS OF THE STATE OF ANTEED.	D WITHIN 60 PERMIT TO RINIS AND THE INSURANCE CALIFORNIA
S R  STRONG MOTION FEE  FLAN CHECK ISSUANCE F  MECHANICAL FEE  CONSTRUCTION FEE  ELECTRICAL FEE  PLUMBING FEE  CASH CHECK ECCIVED BY  TOTAL FEES  CASH CHECK	\$ 23. SEWAGES  INFORMATION FF SITE IMPRO WALK, ½ PAVED	FIRE ZONE  3 CHECKED BY  GROUP TYPE  SPEC INSP.  PLAN CHECKER  P  OVEMENTS REQ:	JOB ADDRESS  JOB ADDRESS  JOB ADDRESS  JOB ADDRESS  USE OF BUILDING  PERRIS  LEGAL DESCRIPTION  BOND \$ BOND CASH  CITY OF  THIS PERMIT SHALL E DAYS. CESSATION OF W BECOME VOID. I HEREBY AGREE THA DONE IN ACCORDANCE W STATE OF CALIFORNIA. UPON MY EMPLOYEES. C COVERING CONTRACTOR  OWNER  ADDRESS	PLAN FILE #  PERRIS  PERRIS  FPERRIS  TALL WORK IN COMMITH THE ORDINAL I ALSO AGREE TO COMPLIANCE WITH RS IS ALSO GUAR	PHONE 65 -5115  WORK IS NOT COMMENCE DAYS SHALL ALSO CAUSE ONNECTION WITH THIS PER INCES OF THE CITY OF PERIO CARRY COMPENSATION H LAWS OF THE STATE OF ANTEED.	D WITHIN 60 PERMIT TO RINIS AND THE INSURANCE CALIFORNIA
S R  STRONG MOTION FEE  FLAN CHECK ISSUANCE F  MECHANICAL FEE  CONSTRUCTION FEE  ELECTRICAL FEE  PLUMBING FEE  CASH CHECK ECCIVED BY  TOTAL FEES  CASH CHECK	\$ 23. SEWAGES  INFORMATION FF SITE IMPRO WALK, ½ PAVED	FIRE ZONE  3 CHECKED BY  GROUP TYPE  SPEC INSP.  PLAN CHECKER  P  OVEMENTS REQ:	JOB ADDRESS  JOB ADDRESS  JOB ADDRESS  JOB ADDRESS  USE OF BUILDING  PERRIS  LEGAL DESCRIPTION  BOND \$ BOND CASH  CITY OF  THIS PERMIT SHALL E DAYS. CESSATION OF W BECOME VOID. I HEREBY AGREE THA DONE IN ACCORDANCE W STATE OF CALIFORNIA. UPON MY EMPLOYEES. C COVERING CONTRACTOR  OWNER  ADDRESS	PLAN FILE #  PERRIS  PERRIS  FPERRIS  FOR 120 D  T ALL WORK IN COMMITTHE ORDINAL  I ALSO AGREE TO  COMPLIANCE WITH  TRS IS ALSO GUAR	PHONE 65 -5115  WORK IS NOT COMMENCE DAYS SHALL ALSO CAUSE ONNECTION WITH THIS PER NCES OF THE CITY OF PERIO CARRY COMPENSATION H LAWS OF THE STATE OF JANTEED.  CONTRACTOR	D WITHIN 60 PERMIT TO RINIS AND THE INSURANCE CALIFORNIA
S R  STRONG MOTION FEE  FLAN CHECK ISSUANCE F  MECHANICAL FEE  CONSTRUCTION FEE  ELECTRICAL FEE  PLUMBING FEE  CASH CHECK ECCIVED BY  TOTAL FEES  CASH CHECK	\$ 23. SEWAGES  INFORMATION FF SITE IMPRO WALK, ½ PAVED	FIRE ZONE  3 CHECKED BY  GROUP TYPE  SPEC INSP.  PLAN CHECKER  P  OVEMENTS REQ:	JOB ADDRESS  JHO USE OF BUILDING  PERRIS  LEGAL DESCRIPTION  BOND \$ BOND CASH  CITY OF  THIS PERMIT SHALL E DAYS. CESSATION OF W BECOME VOID. I HEREBY AGREE THA DONE IN ACCORDANCE W STATE OF CALIFORNIA. UPON MY EMPLOYEES. C COVERING CONTRACTOR  OWNER  ADDRESS  JHO LIES  TEL NO.	PLAN FILE #  PERRIS  PERRIS  BECOME VOID IF WORK FOR 120 D  T ALL WORK IN COMPILANCE WITH THE ORDINAL IT ALSO AGREE TO COMPILANCE WITH RS IS ALSO GUAR	PHONE 65 -5115  WORK IS NOT COMMENCE DAYS SHALL ALSO CAUSE ONNECTION WITH THIS PER INCES OF THE CITY OF PERIO CARRY COMPENSATION H LAWS OF THE STATE OF ANTEED.	D WITHIN 60 PERMIT TO RINIS AND THE INSURANCE CALIFORNIA
STRONG MOTION FEE  FLAN CHECK-ISSUANCE F  MECHANICAL FEE  CONSTRUCTION FEE  ELECTRICAL FEE  PLUMBING FEE  TOTAL FEES  CASH CHECK ECCEIVED BY  TET ALL CODES OF THE CODES OF TH	\$ 23. SEWAGES  INFORMATION FF SITE IMPRO WALK, ½ PAVED	FIRE ZONE  3 CHECKED BY  GROUP TYPE  SPEC INSP.  PLAN CHECKER  P  OVEMENTS REQ:	JOB ADDRESS  JHO USE OF BUILDING  PERRIS  LEGAL DESCRIPTION  BOND \$ BOND CASH  CITY OF  THIS PERMIT SHALL E DAYS. CESSATION OF W BECOME VOID. I HEREBY AGREE THA DONE IN ACCORDANCE W STATE OF CALIFORNIA. UPON MY EMPLOYEES. C COVERING CONTRACTOR  OWNER  ADDRESS  JHO LIES  TEL NO.	PLAN FILE #  PERRIS  PERRIS  BECOME VOID IF WORK FOR 120 D  T ALL WORK IN COMPILANCE WITH THE ORDINAL IT ALSO AGREE TO COMPILANCE WITH RS IS ALSO GUAR	PHONE 65 -5115  WORK IS NOT COMMENCE DAYS SHALL ALSO CAUSE ONNECTION WITH THIS PER NCES OF THE CITY OF PERIO CARRY COMPENSATION H LAWS OF THE STATE OF JANTEED.  CONTRACTOR	D WITHIN 60 PERMIT TO RINIS AND THE INSURANCE CALIFORNIA
S R  STRONG MOTION FEE  FLAN CHECK ISSUANCE F  MECHANICAL FEE  CONSTRUCTION FEE  ELECTRICAL FEE  PLUMBING FEE  CASH CHECK ECCIVED BY  TOTAL FEES  CASH CHECK	\$ 23. SEWAGES  INFORMATION FF SITE IMPRO WALK, ½ PAVED	FIRE ZONE  3 CHECKED BY  GROUP TYPE  SPEC INSP.  PLAN CHECKER  P  OVEMENTS REQ:	JOB ADDRESS  JOB ADDRESS  JOB ADDRESS  JOB ADDRESS  USE OF BUILDING  PERRIS  LEGAL DESCRIPTION  BOND \$ BOND CASH  CITY OF  THIS PERMIT SHALL E DAYS. CESSATION OF W BECOME VOID. I HEREBY AGREE THA DONE IN ACCORDANCE W STATE OF CALIFORNIA. UPON MY EMPLOYEES. C COVERING CONTRACTOR  OWNER  ADDRESS	PLAN FILE #  PERRIS •	PHONE 65 -5115  WORK IS NOT COMMENCE DAYS SHALL ALSO CAUSE ONNECTION WITH THIS PER NCES OF THE CITY OF PERIO CARRY COMPENSATION H LAWS OF THE STATE OF JANTEED.  CONTRACTOR	D WITHIN 60 PERMIT TO RINIS AND THE INSURANCE CALIFORNIA
S R  STRONG MOTION FEE  FLAN CHECK ISSUANCE F  MECHANICAL FEE  CONSTRUCTION FEE  ELECTRICAL FEE  PLUMBING FEE  CASH CHECK ECCIVED BY  TOTAL FEES  CASH CHECK	\$ 23. SEWAGES  INFORMATION FF SITE IMPRO WALK, ½ PAVED	FIRE ZONE  3 CHECKED BY  GROUP TYPE  SPEC INSP.  PLAN CHECKER  P  OVEMENTS REQ:	JOB ADDRESS  3/40  USE OF BUILDING  PERRIS  LEGAL DESCRIPTION  BOND \$ BOND CASH  CITY OF  THIS PERMIT SHALL E DAYS. CESSATION OF V BECOME VOID. I HEREBY AGREE THA DONE IN ACCORDANCE V STATE OF CALIFORNIA. UPON MY EMPLOYEES. C COVERING CONTRACTOR  OWNER  ADDRESS  TEL NO.  9/3-65	PLAN FILE #  PERRIS •	PHONE 65 -5115  WORK IS NOT COMMENCE DAYS SHALL ALSO CAUSE ONNECTION WITH THIS PER NCES OF THE CITY OF PERIO CARRY COMPENSATION H LAWS OF THE STATE OF JANTEED.  CONTRACTOR	D WITHIN 60 PERMIT TO RINIS AND THE INSURANCE CALIFORNIA

Sito infason Gr. FRENCES Escenses MANES SERVER SERVER PERSON Marie Zas FM. 12178 2012 E. ESCLEGO Philips / Balloit Swill SHOW ENTER TANK SIND COURSEN JUMPANT + CHA FOR THOP FERRIS . 843-6513 1 . Jacob 15 1X

# 9 1 5 DEPARTMENT OF BUILDING & SAFETY CITY OF PERRIS

										PERRI	S, CALIFO	DRNIA					CHIMIT	NO.		25	342
		(	CONSTR	RUCT	ION E	STIMA	TE				E	LECTRI	CAL FEE	S			p	LUME	ING FEES		
15	TFL			SQ.	FT @	0				NO.						NO.					
2	ND FL			SQ.	FT @	02															
P	OR.			SQ.	FT. @	0															
G	AR			SQ.	FT @	)					POLES										
C	AR P			50	FT @						SIGNS						DRAINAG	E PIPIN	IG		
W	ALL			SQ.	FT. @	7					OR T. CL	AND/		/			DRINKIN	G FOUN	ITAIN		
R	DOM ADD.			SQ.	FT @						MOTOR		HE	4			URINAL				
A	WNING			SQ	FT @						MOTOR	1 6	не				WATER	PIPING			
	ESTIMA	TED	VALUAT	ION	s	10	00.				MOTOR	110	HP				FLOOR D	RAIN			
			ME	CHAN	IICAL	FEES					MOTOR	1	H.P.				WATERS	OFTEN	ER		
	VENT SYS	TEM	FAN	□ EVA	AP COOL	_ 🗆 но	000		П	- /	MOTOR		HP.				WASHER				
	APPLIANC	E						1		1111	FIXTURE	s	. /				GARBAGI				
	FURNACE	DUN	T WAL	L D F	LOOR	SUSPE	NDED	1	177	7	OUTLET		-	-			LAUNDRY	and the same of th	JOAL		
>	AIR HAND							· E	1		SUB-PAN	2 7 7 7 8 9		-			KITCHEN				
ONLY	GAS PIPE	FIN	ATURAL	DIP	g []	OIL					11	/		_	-		WATER				
	APPLIANC										PANGE	AND/OR O	VENI								-
S	INCINERA		MECTIC	□ IN	Ture	Сом	1.4						VC.14	-			LAVATOR				
COMMERCIAL	HEATING !		1 224				IVI.	-	7.7	)	WATER						SHOWER				
O				DRCED	□ GF	KAVITY			10		SPACE H		-11 F-20	-			BATH TUI				
0	SMOKE DE	N 100 - 1110 F	н					-				NUCTION PO					WATERH	EATER			
	FIRE PLAC											ENTRANC	E				SEWAGE	DISPOS	SAL		
	PERMIT FE	EE									RESID. 2	½ SQ. FT.					HOUSE S	EWER		10	_
											GARAGE	11/2 SQ. FT.					GAS PIPIN	NG.			
											PERMIT	FEE					PERMIT	EE		3	-
STRO	ING MOTION	FEE		REN	DBL	TOTAL	FEES	MECHAI	VICAL		N GK FEE	-	CONST	FEE	ELI	EC FEE			PLUMB FEE		
						23				-	DOMINEL	20							15		
	SET	BACK		LOTS	IZE		USE ZON	E		JOB AI	DDRESS			-		Town	NER.				_
E	S	F					73	-/		-21	40	1.1				1			-6		
-	0								-		FBUILDING		CEN		4 4	7	cerso	40	2 36	DAT	TE .
ST	RONG MO	TION F	FF							11					-					3/	1
							FIRE ZON	IE.		COMM	UNITY	15016	- 1	DISTRIC	T IF.C.		UNITS	VALUA		OFF	ICE
PL	AN CHECK	/ISSU	ANCE FE	E	10.	_		3			PER	RRIS						300			
							CHECKE	DBY		LEGAL	DESCRIPT				_			1	PERMIT	NUMBER	R
ME	CHANICAL	FEE								50	-			-	347		1-20		-	20/	10
							GROUP	TY	PE	1	elec	Marie	-	10		12	110		SUPP. TO	PERMI	7 Em
co	NSTRUCT	ION FE	E							=7	0/ -	-5			111						
	8 80 0						SPE	C INSP.		BOND	\$	BOND	CASH IP	AN FILE		_	FINAL DA	TE	INSPECTOR	-	
DELE	CTRICAL	FEE	PMT								*	Borne					The Con	-	III SCHOOL	1	
00.		HSA					PLAN	CHECKER	R										K Y	24	-
	IMBING FE		~		10							CITY	OF F	PERI	RIS .	PH	ONE	657	-5115		
7 100	AMEDITAC FE																				
	TOTA	LF	EES		5 2	3 -			- 1		THIS PER	RMIT SH	ALL BEC	OME	VOID II	F WO	RK IS NO	T CO	MMENCED	WITHI	N 60
-	A POT I	1	u neers					411-2	$\overline{}$		S. CESS		OF WO	нк нс	IR 120	DAY	SHALL	ALSO	CAUSE P	ERMIT	то
	ASH IVED BY	-	HECK		M. SE		SYSTEM	N.C.	Н		HEREBY	AGREE							THIS PERMI		
			4																OF PERRIS		
		-8	T		ì	L	р			UPO	N MY EN	MPLOYE	ES. CON	IPLIAN	ICE WI	TH LA	WS OF T		TATE OF CA		
0.0000	ATT OF	NEW STATE	0.00	VEOR	MATION	V	N 1900 (1293)	Maria - 201.00		COV	ERING (	CONTRA	CTORS	IS ALS	O GUA	RANT	EED.				
	ALL CO								Aga I	OWNER	2					CON	TRACTOR				
UKB,	GUTTI	May 1	PLUM	W.Lalley	72 1	28.4 25.0	SIRE	54.		/	- /					10	7)		100		
W 100 W	Telegraphic delications and delications are	THE R. P. LEW. LOW. D.	on measure						ŀ	ADDRE	· /	200	1800	10		ADDE	1000	×,	1000	01	6
	PROTEC									ADURE	-					AUDI	16.00				
(10	c sq.	EE.	)				-			3/	40	de	50	1							
1	19 34. 19 2 0	12	1800	E	10	56	70	ALK.		-	7										
1300	022	2						- 4	300	1	For										
	4200	100	- 144		12/1	6 1	con.	-14	7 -	TEL NO	0.					TEL	NO:				
- 21	1 0									- 4	بسناد نر			,		1					
										7	10	-6	3/-	>							
																LICE	NSE NO.				
									~												

NO.	OPERATION	DATE	INSPECTOR	NO	OPERATION	DATE	INSPECTOR
	BUILDING AI	PPROVALS			MECH	IANICAL APPROVAL	5
1	Set Back			33	Ventilation System		
2	FTGS & FRMS	100	1	34	Plenums & Ducts		
3	Steel	2		35	Furnace Compart.		
4	Grout Blocks	4		36	Inlets & Outlets		
5	Bond Beams	7	( )	37	Combustion Air		
6	THE RESERVE OF THE PERSON OF T	-	VIC A	38	Compressor		
7	Framing	w Shirt	0,	39	Appl. Clearance		
8	Vents	-110	111	40	Fire Damper		
9	Garage Fire Wall	N. C.	1:3	41	Smoke Detention Device		
10	Fireplace P/L 🗆 T/O 🗆 🐧	100	0 000	42	Commercial Hood		
11	Exterior Lath	037	27/10	43	Final		
12	Internal Lath	8031	( PC	OP N	PR	OGRESS CHECKS	1.
13	Exterior Grade	V	1	NO.	1 0	1	110
14	Final				Nor READY	3/26/80	2 Dan
	A 10 C 4 C 11						
	Awning			_			
	PLUMBING A	PPROVALS		_			
15	Ground Plumb			_			
16	Water Piping						
17	Rough Plumb						
18	Vents						
19	Sewage Disposal						
20	Sewer						
21	Water Heater						
22	Water Softener			_			
23	Water Service					00#7	211 03/06/86
24	Gas Test					PM	T \$23.
25	Final		e e				CASH \$23.0
	ELECTRICAL A	APPROVALS			Tank F	Pit L. Line	
26	Power Pole				IMIN	Me Lille	
27	Conduit				SEWER	DISPOSAL LOCATIO	N
28	Service Entrance				OLITEIN.		
29	Wiring						
30	Fixtures			<b>-</b>	3		F
31	Service				A		R
32	Final			_			0
				_	<		N <sub>T</sub>
				-			1.4

£ 1

r . . . . .



# CITY OF PERRIS

DEPARTMENT OF Building and Safety

101 NORTH "D" STREET PERRIS, CALIFORNIA 92370 TEL: (714) 657-5115

#### LIABILITY RELEASE

I, the undersigned, do hereby make application for a Building Permit as an Owner-Builder and in doing so release the City of Perris from any and all liability should there be an injury to any person or persons as a result of working on this job.

DATED: 3-6-86	Owner-Builder
Job Address:	3140 Wilson AV.
Permit Number:	
Type of Construction:	å.

EASTERN MUNICIPAL WATER DISTRICT
P.O. BOX 858 — HEMET, CALIFORNIA 92343
PHONE 925-7676 (XCASH) FREDERICO ADDRESS 3140 WUSON AUE - YERRUS CA ACCOUNT NUMBER ITEM 4)097144300-00010 097045700-00010 097144100-00010 100424636\_34032 100045150-00010 1001 SEWER FRONTAGE AUNEXATION upit BYC CHRI. Signer HATTERIAL - = 34032 INSPEC. AUE GOZJIA OPIE Pm

CASH RECEIPT NO.

RECEIVED BY:

56129


2580 a

5.F. %-₺ Revised/5-85

#### EASTERN MUNICIPAL MATER DISTRICT APPLICATION FOR SERVICE

( ) MATER ( ) SEMER
Coord. No
Z1p
Zip
* * * * * * * * * *
er Co.:
Date:
mpling Manhole/Vye ( ) Date:
piping, and appurtenances to deliver the connection shall be by the Dis-
such water as may be available for tions as may exist under the current
estall, own, operate, and maintain,
nstall, own, operate, and maintain,
S ARISING FROM HIGH PRESSURE OR LOW
trial waste regulations, all Federal given for on-site inspection at any
ifred to install, own, operate, and icipal Water District harmless from
fifteen (15) days thereafter.

MME: Last First (middle initia) SERVICE ADDRESS: Number and Street City BILLING ADDRESS: Number and Street . City LEGAL DESCRIPTION: . . . WATER SEVER (Meter Location) (Sewer Connection Location) Pipe Size & Location: Pipe Size & Location:\_ ( ) Domestic Rate:\_\_\_\_ Number of Units: ( ) Irrigation Rate:\_\_\_\_ I.D. No.: Ma 1 J. 18 7-18 5. ALL COMMERCIAL, INDUSTRIAL, AND AGRICULTURAL SERVICE CONNECTIONS: Type of Business or Industry:\_\_ An Approved Backflow Prevention Device Is Required ( ) Inspected by: \_ Sewer Service Connection Will Require A : Grease Trap ( ), Pretreatment Program ( ), Sand Interceptor ( ), Sa Inspected by: SERVICE COMMECTION AGREEMENT: THE UNDERSIGNED AGREES THAT: (1) Money paid hereto shall defray the cost of meter, water through the meter; (2) Installation of the service connection shall be by the District; (3) Ownership of trict. District shall be responsible for maintaining said connection. ( ) MATER SERVICE AGREEMENT: THE UNDERSIGNED IS ENTITLED TO purchase from the Eastern Municipal Water District distribution in accordance with the District's Rules and Regulations and agrees to accept such pressure condioperating practices of the District. ( ) HIGH PRESSURE Water service to this property is in excess of normal. Customer hereby agrees to in at customer's expense, a pressure regulator and relief valve. ( ) LOW PRESSURE Water service to this property is subject to low pressure. Customer hereby agrees to t at customer's expense, a booster pump. CUSTOMER HEREBY AGREES TO HOLD THE EASTERN MUNICIPAL WATER DISTRICT HARMLESS FROM OR ON ACCOUNT OF ANY DAMAGE. PRESSURE. ( ) <u>SEMER SERVICE AGREEMENT</u>: Sewer Service, as it is available, is subject to the District's sewer use and indust EPA and pretreatment regulations, all state and local regulations, and payment of the sewer charges. ON SITE REGENERATING MATER SOFTENERS DISCHARGING INTO DISTRICT SEMER ARE PROHIBITED. Permission is hereby g time, in compliance with the Federal pretreatment regulations. Due to the relative elevation of this property compared to street elevations, customer is requ BACKEL ON maintain, at customer's expense, an approved overflow device and agrees to hold the Eastern Hun REQUIREMENTS or on account of any damages arising from the failure of customer's overflow device. CUSTOMER AGREES TO NOTIFY E.M.W.D. SHOULD THE DEVICE OVERFLOW. Payments for both water and/or sewer services are due and payable upon presentation of billing and become delinquent CUSTOMER'S SIGNATURE: \* \* \* CHARGE NUMBER Water Meter Size Receipt No. Frontage Water Date Paid Frontage Sewer Miscellaneous WBU Charge S80 Charge STC Charge Sewer Lateral Connection Other TOTAL



Wilson 1251 SENER LINE TO BE Hyper TESTED PEIDE 60' CLEAN OUT 24'x 60' 60' CITY OF PERRIS DEPARTMENT OF 125' roval of these plans shall not be construed to be permit for, or an approval of, any violation of any of the provisions of the state or county laws. This set Cleanout of plans must be kept on the job until completion. EXISTING SEPTIC TANK TO BE Exposeo - pumpeo out 1 BACK-FILLED WITH SAND OR GRAJEC INSPECTION TO BE MADE PRIOR TO BALFFICUNG

HEREFFERENCES CONTROL OF THE PROPERTY OF THE P

# CITY OF PERRIS DEPARTMENT OF BUILDING AND SAFETY

### CERTIFICATE OF OCCUPANCY

THIS IS TO CERTIFY that the Structure located on the property as described below has been constructed/installed in accordance with the Uniform Building Code, the Uniform Plumbing Code, the National Electrical Code and Title 24 and 25, State of California, and is ready for occupancy.

PERMITNO. //6	36	TYPE OF	CONSTRUCTIO	N_/	Z.N.	1	
ADDRESS:	Welson				P.	erri	
LEGAL DESCRIPTION:				-			
OWNER'S NAME:	a lavier		ADDRESS:	Same			
MOBILE HOME:	207235		14 00 0	11.0			1001
(a). Insignia No.	207236	_Serial No	111	4-0		Year_	11010
(b). Manufacturer					-	Model _	
FO.			1	- 2	-0	-	81
Chief Bui	ilding Inspector				Date		

DEPARTMENT OF BUILDING & SAFETY

CITY OF PERRIS

PERRIS, CALIFORNIA

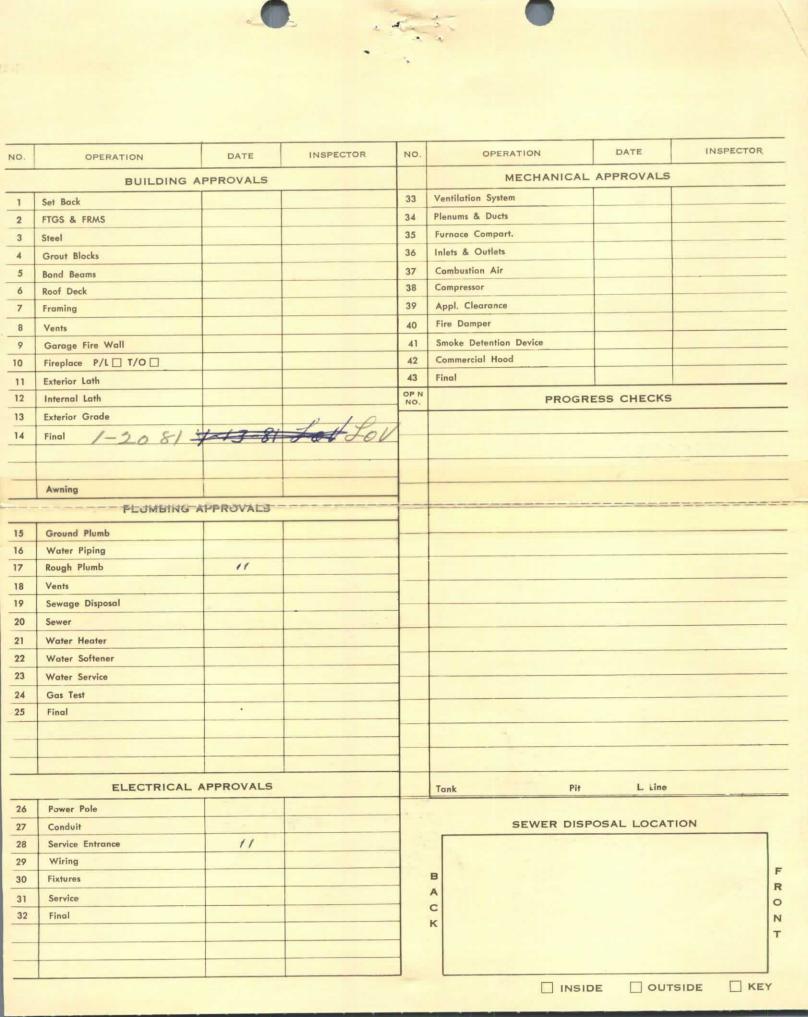
#### **HEADQUARTERS**

			Zitili o					
CONSTRUCTI	ON ESTIMAT	E		ELECTRICA	L FEES		PLUMBING FEE	3
1st FL. SQ.	. FT. @		NO.			NO.		
2ND FL. SQ	. FT. @							
POR. SQ	. FT. @							
GAR. SQ	. FT. @		P	OLES	20			
CAR P. SQ	. FT. @			IGNS			DRAINAGE PIPING	
WALL SQ	, FT. @			RANS. AND/ R T. CLK.			DRINKING FOUNTAIN	
m/11/1 sq	PFT. @ p	4 -	M	OTOR	H.P.		URINAL	
101/H Inst	alla	con	М	OTOR	H.P.		WATER PIPING	
ESTIMATED VALUATIO	N 5 /	500.00	M	OTOR	H.P.		FLOOR DRAIN	
MECHAI	NICAL FEES		M	OTOR	H.P.		WATER SOFTENER	
VENT SYSTEM   FAN   EV	AP. COOL   HOC	OD D	N	OTOR	H.P.		WASHER (AUTO) (DISH)	
APPLIANCE			F	IXTURES			GARBAGE DISPOSAL	
FURNACE UNIT WALL	FLOOR SUSPEN	IDED	C	OUTLETS	16.0		LAUNDRY TRAY	
AIR HANDLING UNIT			s	UB-PANEL			KITCHEN SINK	
GAS PIPE   NATURAL   L.	P.G. DOIL						WATER CLOSET	
APPLIANCE VENT			B	ANGE AND/OR O	VEN		LAVATORY	
INCINERATOR DOMESTIC	INDUS. COMM		1	VATER HEATER	ar (Eag)		SHOWER	
HEATING SYSTEM   FORCE	117-54		-	PACE HEATER			BATH TUB	
) I I I I I I I I I I I I I I I I I I I			1	ONSTRUCTION PO	DLE		WATER HEATER	
			-	SERVICE ENTRANC			SEWAGE DISPOSAL	
PERMIT FEE				ESID. 1¢ SQ. FT.			HOUSE SEWER	
PERMIT NO.			1	SARAGE V2¢ SQ.			GAS PIPING	
11036				ERMIT FEE			PERMIT FEE	
RONG MOTION FEE REN	. DBL TOTAL	FEES # MECHANICA	-	ANCE POO	CONST. FEE	e ELEC. FE	E PLUMB. FEE	1
MECHANICAL FEE  CONSTRUCTION FEE	5.00	GROUP TYPE  SPEC. INSP.	LEGAL S	806-	380	m 13	2170 111	NUMBER 036 PERMIT
ELECTRICAL FEE		PLAN CHECKER					Tolur	Dufe
TOTAL FEES  CASH CHECK CEIVED BY	\$	40 00, N.C.	- 0	AUSE PERMIT	YS, CESSA TO BECOME SREE THAT	VOID.	D IF WORK IS NOT CORK FOR 120 DAYS SHEET TO THE CONNECTION WITH THE THE ORDINANCES OF CORNIA. I ALSO AGREE OF EMPLOYEES, COMPLIA COVERING CONTRACTOR	IS PERMI
	LL RMATION L Cod	les	OWNER	Santi	Jar Jar	res CON	Jack Ged	lneg
			3/	349 4	late	V ADDI	Junes mea	mon
			TEL. NO	57-70	37	TEL.	No. 653-23,	14
						LICE	28790	2



FIELD

_								PER	RIS, CA	LIFORNIA							
		CONSTR	UCTIO	ON E	STIMA	TE				ELECTRIC	CAL FE	ES		PL	UMBING FE	ES	
18	T FL.		SQ.	FT. @	0			1	10.				N	0.			
21	D FL.		SQ.	FT. @	0												
PC	OR.		SQ.	FT. @	0												
G/	AR.		SQ.	FT. @	0				POL	ES							
CA	R P.		sq.	FT. @	0				516					DRAINAG	E PIPING		
w	ALL _		sq.	FT. @	9					NS. AND/ T. CLK.				DRINKIN	G FOUNTAIN		
	milie	1	so.	FT. @	10	+ .			мо	ror	H.P.			URINAL			
1	01/11	0470	210	il	th	110	~		мот	OR	H.P.			WATER F	PIPING		
	ESTIMATI	ED VALU	ATION	1 5	5 /	500	2. 5	0	мот	ror	H.P.			FLOOR D	RAIN		
		ME	CHAN	ICAL	FEES				мот	OR	H.P.			WATER S	SOFTENER		
	VENT SYST	TEM   FAN	□ EVA	P. COO	L I HO	OD			мо	ror	H.P.	-		WASHER	(AUTO) (DISH		
	APPLIANCE								FIX	TURES			-	GARBAGE	DISPOSAL		
>	FURNACE [	UNIT WA	ALL D F	LOOR [	SUSPE	NDED			OUT	LETS				LAUNDRY	TRAY		
ONLY	AIR HANDL	ING UNIT							sue	-PANEL				KITCHEN	SINK		
	GAS PIPE	NATURAL	□L.P.	G, 🗆	OIL									WATER C	LOSET		
CIA	APPLIANCE	VENT							RAN	GE AND/OR	OVEN			LAVATOR			+
E.	INCINERATE	OR DOMESTIC	E IN	DUS.	□ сомя	4				ER HEATER				SHOWER			-
COMMERCIAL	HEATING S	YSTEM   F	FORCED	☐ GR	AVITY					CE HEATER				BATH TU	В	-	-
00									-	STRUCTION	POLE			WATER H	Del California del Ca	+	-
										VICE ENTRAN					DISPOSAL		-
	PERMIT FEI		-	-	_				_	ID. 1¢ SQ. F			_	HOUSE S			+
	PERMIT NO.			_					_	AGE 1/2¢ SQ.				GAS PIPI			-
		110	036							MIT FEE			-			-	-
STRO	NG MOTION		REN.		TOTAL	FEES ()	MECHAN	UCA1		RT FEE	CONST. I	FEE	ELEC.	PERMIT I	PLUMB. FE		1
			1		4/1	2			ISSUAN	CE	25	00	LLEG.	-	PLOMB. PE		
=											100						
_	SET BA	CK	LOT S	HZE		USE ZOI	7 /	10	B ADDRE	ss / /	. 1		0	WNER		En 50	
F	s	R				1	7-1	0	5/5	no occu	cerep	4	×	Mark	1900	erri	
								US	E OF BU	ILDING	11	-		agent *		DAT	TE
511	RONG MOT	ION FEE				FIRE ZO	NE		7711	IH	21 4	da	era	tions	1	15 -	2 4 -
PRETE	ENT PILIPPINE	ICCULANCE		50	20		7	co	MMUNIT		DI	STRICT	F.C.	UNITS	VALUATION 0	OFF	FICE
PL	AN CHECK	ISSUANCE	FEE	40		CHECKE	D BY		LR	dies					1,500.		
ME	CHANICAL	FFF						LE	GAL DES	CRIPTION	-00	21	3.0		PERMIT	NUMBE	R
IVIE	CHANICAL	FEE			00	GROUP	TY	PE	100	cel	od =	FIF	11 1	2170	1.	.03	b
	NOTOLIOTIC		~=	5			1			06 -	75 Er		111		SUPP. 1	O PERM	IT
	NSTRUCTIO	IN FEE	1	V		SPE	C. INSP.		T.	76 -	301		11		- 10	-	
-	FOTDICAL I							во	ND \$	BOND	CASH PLA	AN FILE	#	FINAL DA	TE INSPECTOR		21
EL	ECTRICAL F	EE				PLAN	CHECKE	R							2010	34 40	Jane !
-						2 2000		"								7	
PL	UMBING FE	E				11.	0.0										
	TOTA	L FEE	S	\$		40	Managana	-	WI	THIN 60 I	DAYS, CI	ESSATIC	ON OF	WORK FO	ORK IS NOT	COMMI	ALSO
						-		_	CA	USE PERMI	T TO BEC	OME VO	OID.		ECTION WITH ORDINANCES		
_	VED BY	CHECK	Sec.	M.C SEV	VAGE S		V.C.		OF	FERRIS A	NO THE	STATE	OF CA	LIFORNIA.	I ALSO AGR	E TO	GARRY
	100	27							LA	MPENSATIONS OF THE	E STATE	RANCE	UPON	MY EMPL	NG CONTRACT	JANCE	WITH
	V	T		L	L	P			/ G	UARANTEEL	D.	W.					
		11	NFORM	ATION	li .				X	1. 7		1/2-					
	77	ta	08	0		100	1	6v	NER		1		co	NTRACTOR	. 1		
	1	Series Series		-	-			1	1 :	7.	21 90	110	- 1 (	tarb	Med	2000	
								AD	DRESS	may.	200	ar to the same	66	DRESS		1	Z
										un 1	1 1	tion .	P	11/2-	5-1	0	1
								-	1/3	49 0	Jak	end	/	4/7/	Olar.	none	nt
									P	1 1				0		2	
								0	× 6-3	EE U	cen	)	7	ann	ymead		
								TE	NO.				TE	L. NO. (		,	
									65	7-70	334			653	3-231	4	
											-	7	LIC	ENSE NO.			
													111111111111111111111111111111111111111		1908		



# WIDTH= / ELEV. ELEV. LENGTH= LENGTH= Locate all utility co in this area (Rear 1, side of M/H, within . left wall). connections 1/3 of road n 4 ft. of ELEV. ELEV. WIDTH= STREET


#### SITE UTILITY SERVICE

<ol> <li>Sewer d</li> <li>Elect s</li> </ol>	atural rain connector ervice equipt. ug-in receptacl breaker; ratin	size <u> </u>	(AMPS)	<u> </u>	· · · · · · · · · · · · · · · · · · ·
	<u>0</u>	<u>R</u>			, ,
(b) <u>Di</u> & Circu	rect wire conne it breaker rati	ctions ng (AMPS	(power	feeder	assembly
1	MOBILEHO	ME DATA			
1. (a) <u>Pl</u>	u <u>q-in</u> supply co	rd ratio	ng (AMP	s)	
	<u>OR</u>				
Flexibl 2. Gas su Gas line	rect-wired powe e conduit size pply inlet, (SI e connector (DE	(DIA) ZE)_ SCRIBE)_		<u> </u>	
3. Water c	onnector (DESCR	IBE)			
4. Sewer d	rain connector	(DESCRI	BE)		
MOBILEHOME :	SUPPORTS:		, ,		······
TYPE	CON. STEEL			PIER	S
SPACING	·				
NO. OF PIER	S/SUPPORTS				
MAX, LOAD					
FOOTING MAT	ERIAL			e	
FOOTING DIM	ENSIONS		<u> </u>		
SOIL BEARIN	G CAPACITY			<u>.</u>	1
REMARKS:			<del></del>	<u></u>	<del> </del>

# DEPARTMENT OF BUILDING AND SAFETY COUNTY OF RIVERSIDE

#### MOBILEHOME INSTALLATION APPLICATION

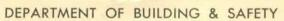
NDIVIDUAL LOT  AME OF PARK  DDRESS  WNER/**  DDRESS  DDRESS  MNER/**  DDRESS  MNER/**  DDRESS  MNER/**  DDRESS  MNER/**  DDRESS  MNER/**  MNER/**  DDRESS  MNER/*  DDR	TELEPHONE NO.  TELEPHONE NO.  Sentrago + Debi
DDRESS TOO  DDRESS 3140 Wilson Peri	res Santrago + Debi
DDRESS TOP  DDRESS 3140 Wilson Peri	res Santrago + Debi
DDRESS TOP  DDRESS 3140 Wilson Peri	res Santrago + Debi
WNER/ S Tor DDRESS 3/40 Wilson Per	res Santrago + Debi
DDRESS 3/40 Wilson Pers	res Sentrago + Deb
	SPACE NO.
OBILEHOME INSTALLER Tack Gidne	y
DDRESS 14771 Stermont St Sun	
NSTALLERS CONTRACTOR'S LICENSE NO 28	
ATE OF MANUFACTURE OF MOBILE Jan 81	
EW C RELOCATE MANUFA	ACTURER
ODEL WSC AS NO 920 OR HUD LABEL:	U-UNIT 207235 X-UNIT 2072
ERIAL NUMBER 115240	ROOF LIVE LOAD WIND LOAD
PPLICANT APP	LICANT
(PRINT NAME)	(SIGNATURE)
ARK OWNER/MANAGER PARK	
(PRINT NAME)  SHE# 11036 + 11035  ***********************************	(SIGNATURE)
*****	* * * * * * * * * * * * * * * * * * *
OMMUNITY Pures	ZONE CASE NO
EGAL DESCRIPTION	
ETBACKS: FRONT SIDE	REAR



CITY OF PERRIS

#### HEADQUARTERS

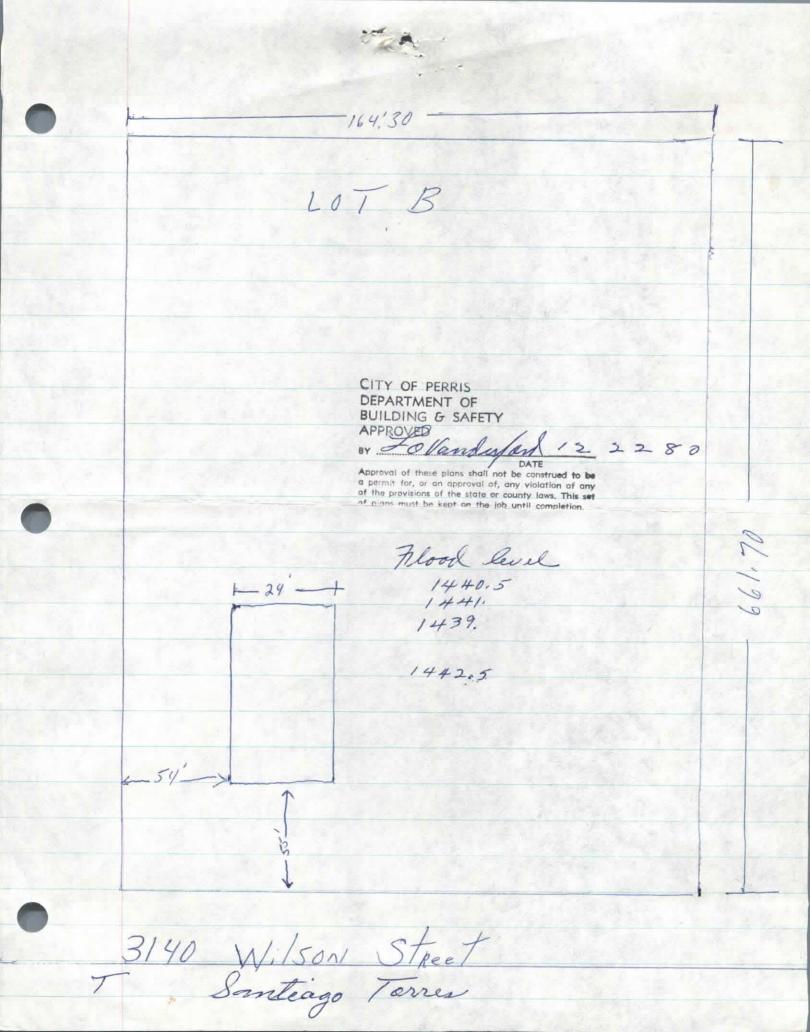
7.5	CONSTRUCTION ESTIMATE	FERRIS	ELECTRICAL FEES		PLUMBING FEES	5
1410		NO.		NO.		
	FL. SQ. FT. @				TO THE RESERVE OF THE PARTY OF	
	D FL SQ. FT. @					
PO			POLES			
GA	- 0		SIGNS		DRAINAGE PIPING	
			TRANS. AND/ OR T. CLK.		DRINKING FOUNTAIN	
VVA	SQ. FT. @		MOTOR H.P.		URINAL	
L	1/H Site		MOTOR H.P.		WATER PIPING	
-	STIMATED VALUATION \$ 1500 .	00	MOTOR H.P.		FLOOR DRAIN	
	MECHANICAL FEES		MOTOR H.P.		WATER SOFTENER	
	VENT SYSTEM   FAN   EVAP. COOL   HOOD		MOTOR H.P.		WASHER (AUTO) (DISH)	
	APPLIANCE		FIXTURES		GARBAGE DISPOSAL	
۲۸	FURNACE UNIT WALL FLOOR SUSPENDED		OUTLETS		LAUNDRY TRAY	
ONL	AIR HANDLING UNIT		SUB-PANEL		KITCHEN SINK	
1	GAS PIPE NATURAL L.P.G. OIL				WATER CLOSET	
N A	APPLIANCE VENT		RANGE AND/OR OVEN		LAVATORY	
ER	INCINERATOR DOMESTIC   INDUS.   COMM.		WATER HEATER		SHOWER	
COMMERCIA	HEATING SYSTEM   FORCED   GRAVITY		SPACE HEATER		BATH TUB	
8			CONSTRUCTION POLE		WATER HEATER	
			SERVICE ENTRANCE		SEWAGE DISPOSAL	
	PERMIT FEE		RESID. 1¢ SQ. FT.		HOUSE SEWER	
	PERMIT NO.		GARAGE 1/2¢ SQ. FT.		GAS PIPING	
	11035		PERMIT FEE		PERMIT FEE	
PL	AN CHECK/ISSUANCE FEE 10. STOCKECHANICAL FEE  ONSTRUCTION FEE  150  GROUP  SPEC.	ВУ	Derry Lot & Parce 366-380-14	2/2	FINAL DATE INSPECTOR	NUMBER 035
EL	ECTRICAL FEE  HI. 50 PLAN C	HECKER			Vande	ford
RECE	TOTAL FEES \$ 67.  ASH CHECK M.O. N SEWAGE SYSTEM  INFORMATION  Meet all Cades  W/Septic Sank		THIS PERMIT SHALL BEC WITHIN 60 DAYS, CESSATIO CAUSE PERMIT TO BECOME VO I HEREBY AGREE THAT ALL WILL BE DONE IN ACCORDA OF PERRIS AND THE STATE COMPENSATION INSURANCE LAWS OF THE STATE OF CAL GUARANTEED.  NER  ANTICATOR NER  3/349 Water CAL	N OF WID. L WORK   NCE WIT OF GALIII UPON M IFORNIA	ORK FOR 120 DAYS SH IN CONNECTION WITH THE THE ORDINANCES OF FORNIA, I ALSO AGREE Y EMPLOYEES, COMPLIA	IS PERMIT THE CITY TO CARRY NCE WITH
		TEL	son- 1039	TEL	NO.	



CITY OF PERRIS ERRIS, CALIFORNIA FIELD

			PERRIS	CALIFORNIA				
	CONSTRUCTION ESTIMA	TE		ELECTRICAL FEI	ES		PLUMBING FEE	3
15	r FL SQ. FT. @		NO.			NO.		
	D FL SQ. FT. @							
	RSQ. FT. @							
				POLES				
	SQ. FT. @			SIGNS			DRAINAGE PIPING	
	R P SQ. FT. @		1	TRANS. AND/			DRINKING FOUNTAIN	
W	SQ. FT. @		-	OR T. CLK.		-	URINAL	
J.	SQ. FT. @		+	MOTOR H.P.		-		
-	ESTIMATED VALUATION IS A	500 00	-	2101341	-		WATER PIPING	
_		a we we	+	MOTOR H.P.			FLOOR DRAIN	
	MECHANICAL FEES		+	MOTOR H.P.		-	WATER SOFTENER	
	VENT SYSTEM   FAN   EVAP. COOL   H	doo	-	MOTOR H.P.			WASHER (AUTO) (DISH)	
	APPLIANCE		-	FIXTURES			GARBAGE DISPOSAL	
7	FURNACE UNIT WALL FLOOR SUSP	ENDED		OUTLETS			LAUNDRY TRAY	
ONLY	AIR HANDLING UNIT			SUB-PANEL			KITCHEN SINK	
AL	GAS PIPE   NATURAL   L.P.G.   OIL						WATER CLOSET	
Ü	APPLIANCE VENT			RANGE AND/OR OVEN			LAVATORY	
1ER	INCINERATOR DOMESTIC   INDUS.   COM	м.		WATER HEATER			SHOWER	
COMMERCI	HEATING SYSTEM   FORCED   GRAVITY			SPACE HEATER			BATH TUB	
0				CONSTRUCTION POLE			WATER HEATER	
				SERVICE ENTRANCE			SEWAGE DISPOSAL	
	PERMIT FEE			RESID. 1¢ SQ. FT.			HOUSE SEWER	
	PERMIT NO.			GARAGE 1/2¢ SQ. FT.			GAS PIPING	
	11035			PERMIT FEE			PERMIT FEE	
STRO	NG MOTION FEE REN. DBL. TOTAL	FEES MECHANICA	L P	N. CK. FEE CONST.	FEE CO FL	EC. FEE	CONTRACTOR	
	150 6	120	15	SUANCE CONST.	200		41.	20
-								
_	SET BACK LOT SIZE	USE ZONE	JOB A	DDRESS	al	OWNE	ER / /	
F	S R	1-1	0	140 Wilson	UST.	of Sal	ntengo Joh	resi
	RONG MOTION FEE 150		USE C	OF BUILDING			Day of the same of	DATE
STI	RONG MOTION FEE	DINE SALIE	- 1	MH. Site	2		10	2-22-8
	00	FIRE ZONE	сомм	UNITY DIS	STRICT F.C.	U	NITS VALUATION	OFFICE
Plu	N CHECK/ISSUANCE FEE	9	1	Ellen			1,000.	
		CHECKED BY	LEGAL	DESCRIPTION	1		PERMIT N	UMBER
ME	CHANICAL FEE		,	1 16 M	roel	2.	14 1211011	035
	1- 50	GROUP TYPE	360		and a	606	SUPP. TO	PERMIT
co	NSTRUCTION FEE 15.		-	306-380-	14			
		SPEC. INSP.	BOND	\$ BOND CASH PLA	AN EILE#		FINAL DATE INSPECTOR	7.6
ELI	CTRICAL FEE			The state of the s	NI LINE	- 1	20	6
	11. 50	PLAN CHECKER					Janky	ren
PL	JMBING FEE 4/1, 50						-	
		1 50		THIS PERMIT SHA	LL BECOM	E VOI	D IF WORK IS NOT C	OMMENCED
	TOTAL FEES \$	1.		CAUSE PERMIT TO BEC	OME VOID.		ORK FOR 120 DAYS SI	
CA	SH CHECK M.O.	N.C.	-	WILL BE DONE IN A	HAT ALL V	VORK I	H THE ORDINANCES OF	THE CITY
_	VED BY SEWAGE			OF PERRIS AND THE COMPENSATION INSUI	STATE OF RANCE UP	ON M	FORNIA, I ALSO AGREE Y EMPLOYEES, COMPLIA COVERING CONTRACTOR	TO CARRY
				LAWS OF THE STATE GUARANTEED.	OF CALIF	DRNIA	COVERING CONTRACTOR	RS IS ALSO
	T	P	- 1	2 -4	the.			
	INFORMATION		1	No bus	10	2		
-	met nee cod	(4)	OWNE	R	/	CONT	RACTOR	
1	Meet all Col	1 0	10	estiner 1	3100	1	roner	
	Ul Tester Sank		ADDRE	iss	- ULEO	ADDR		
	4		- 61	1.349/11/1	and the			
			Trace I	- reval	er 1	0		
			1	1.				
			16	herew				
			TEL.	10.		TEL.	NO.	
			1	to the Park and Ad	,			
			6	91-1031				

NO.	OPERATION	DATE	INSPECTOR	NO.	OPERATION	DATE	INSPECTOR
NO.			11131 2010.1	11.0.	MECHANICAL	APPROVALS	
_	BUILDING A	PPROVALS		33	Ventilation System		
1	Set Back FTGS & FRMS			34	Plenums & Ducts		
3				35	Furnace Compart.		
4	Steel Grout Blocks			36	Inlets & Outlets		
5				37	Combustion Air		
6	Roof Deck			38	Compressor		
7	Framing			39	Appl. Clearance		
8	Vents			40	Fire Damper		
9	Garage Fire Wall			41	Smoke Detention Device		0 1
10	Fireplace P/L T/O			42	Commercial Hood	1 1281	fol
11	Exterior Lath			43	Final		
12	Internal Lath			OP N		ESS CHECKS	
13	Exterior Grade			NO.	PROGRE	ESS CHECKS	
14	Final	1-12-81	La1				
1.4	rinai	17201	001				
	Awning			1-			
	PEUMBING	A DED WATER					
	PLOMBING /	APPROVALS		-			
15	Ground Plumb			-			
16	Water Piping						
17	Rough Plumb						
18	Vents						
19	Sewage Disposal		. 0				
20	Sewer	1-6 81	201	-			
21	Water Heater						
22	Water Softener						
23	Water Service			-			
24	Gas Test			-			
25	Final			-			
				-			
	ELECTRICAL	APPROVALS			Tank Pit	L. Line	
26	Power Pole						
27	Conduit				SEWER DISP	OSAL LOCAT	ION
28	Service Entrance						
29	Wiring						
30	Fixtures				В		F
31	Service				A		R
32	Final				C		N
					K		Т
					☐ INSID	E OUT	SIDE KEY



When properly validated, this is your permit.

Permit No. 1244

S.O. 34032 I.D. 13 & 99

Coordinates: 14-H

Wilson Avenue 3140

Street No. & Name

City of Perris, State of California Public Works Department

APPLICATION FOR ENCROACHMENT PERMIT

February 3, 1986 Today's Date

The undersigned hereby applies for a permit to excavate, construct and otherwise encroach on City of Perris street or other right-of-way, as (Description of work and installation to be maintained; attach follows: and refer to maps or other documents.)

Install, operate and maintain one 4" sewer lateral service connection on 12" truss

Approximately 30' ± od dirt right of way will be trenched to at 3140 Wilson Avenue.

facilitate this installation.

All excavations to be restored to original condition using material similar to that removed.

Name(s) of street(s) or other right-of-way and location: W/S Wilson approxi-

#### mately 470' south c/l Rider

(Applicant will state here accurately the location of work which he desires to do, giving city street or other right-of-way, route, section & engineer's stations, if possible.)

In consideration of the granting of this application the applicant: hereby agrees:

Indemnify, defend and save the City, its authorized agents, officers, representatives and employees harmless from and against any and all penalties, liabilities or loss resulting from claims or court action and arising out of any accident, loss or damage to persons or property happenings or occuring as a proximate result of any work undertaken under the permit granted pursuant to this application;
Remove or relocate any encroachment installed or maintained under this

permit, excluding utilities who have prior rights, upon written notice

from the Director of Public Works;

Notify the Director of Public Works in writing at least 48 hours in advance of the time when work will be started and upon completion of the work immediately notify the Director of Public Works in writing of such completion;

Comply with Ordinance No. 308, any amendments thereto, terms and conditions of the permit, and all applicable rules and regulations of the

City of Perris and other public agency having jurisdiction; This permit shall be void unless work herein described is completed 5.

FOR OFFICE USE ONLY

Permit Fee Inspection Fee

TOTAL FEES

Receipt No. Director Public EASTERN MUNICIPAL WATER DISTRICT

Name of Applicant print; or

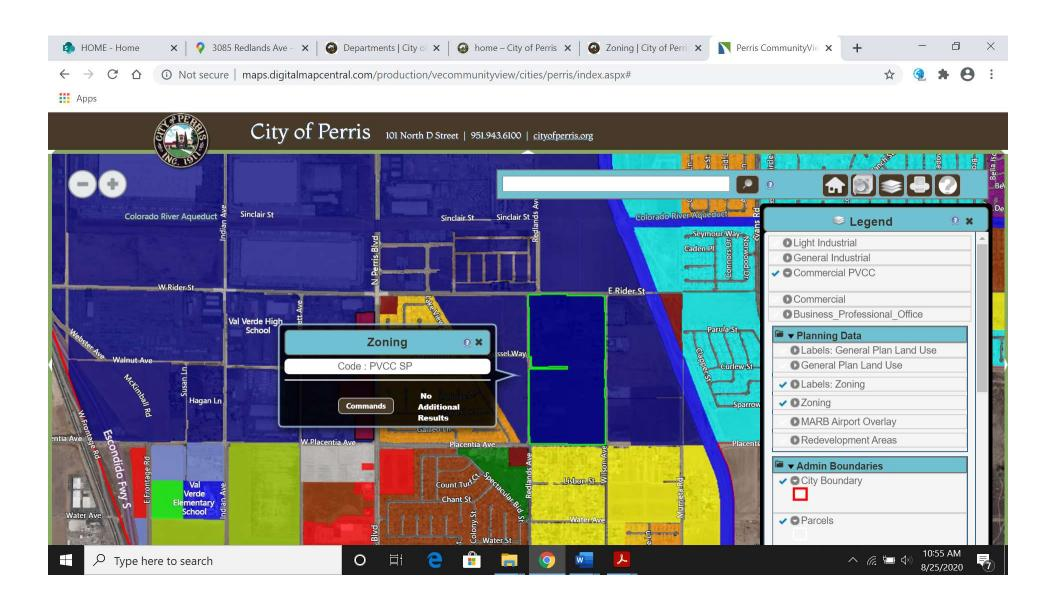
(Lynn Stalians) Street Address

P. O. Box 858

City State Zip Code

Hemet, CA 92343

Authorized Signature



## **APPENDIX C: REGULATORY DATABASE REPORT**



**Rider North Assemblage** 

SWC E. Rider Street & Wilson Ave. PERRIS, CA 92571

Inquiry Number: 6157334.2s

August 14, 2020

# The EDR Radius Map™ Report with GeoCheck®



6 Armstrong Road, 4th floor Shelton, CT 06484 Toll Free: 800.352.0050 www.edrnet.com

#### **TABLE OF CONTENTS**

SECTION	PAGE
Executive Summary	ES1
Overview Map.	<b>2</b>
Detail Map.	<b></b>
Map Findings Summary.	<b>4</b>
Map Findings.	9
Orphan Summary.	19
Government Records Searched/Data Currency Tracking.	GR-1
GEOCHECK ADDENDUM	
Physical Setting Source Addendum	<b>A-1</b>
Physical Setting Source Summary	A-2
Physical Setting SSURGO Soil Map.	A-5
Physical Setting Source Map	<b>A-11</b>
Physical Setting Source Map Findings.	A-13
Physical Setting Source Records Searched	PSGR-1

**Thank you for your business.**Please contact EDR at 1-800-352-0050 with any questions or comments.

#### **Disclaimer - Copyright and Trademark Notice**

This Report contains certain information obtained from a variety of public and other sources reasonably available to Environmental Data Resources, Inc. It cannot be concluded from this Report that coverage information for the target and surrounding properties does not exist from other sources. NO WARRANTY EXPRESSED OR IMPLIED, IS MADE WHATSOEVER IN CONNECTION WITH THIS REPORT. ENVIRONMENTAL DATA RESOURCES, INC. SPECIFICALLY DISCLAIMS THE MAKING OF ANY SUCH WARRANTIES, INCLUDING WITHOUT LIMITATION, MERCHANTABILITY OR FITNESS FOR A PARTICULAR USE OR PURPOSE. ALL RISK IS ASSUMED BY THE USER. IN NO EVENT SHALL ENVIRONMENTAL DATA RESOURCES, INC. BE LIABLE TO ANYONE, WHETHER ARISING OUT OF ERRORS OR OMISSIONS, NEGLIGENCE, ACCIDENT OR ANY OTHER CAUSE, FOR ANY LOSS OF DAMAGE, INCLUDING, WITHOUT LIMITATION, SPECIAL, INCIDENTAL, CONSEQUENTIAL, OR EXEMPLARY DAMAGES. ANY LIABILITY ON THE PART OF ENVIRONMENTAL DATA RESOURCES, INC. IS STRICTLY LIMITED TO A REFUND OF THE AMOUNT PAID FOR THIS REPORT. Purchaser accepts this Report "AS IS". Any analyses, estimates, ratings, environmental risk levels or risk codes provided in this Report are provided for illustrative purposes only, and are not intended to provide, nor should they be interpreted as providing any facts regarding, or prediction or forecast of, any environmental risk for any property. Only a Phase I Environmental Site Assessment performed by an environmental professional can provide information regarding the environmental risk for any property. Additionally, the information provided in this Report is not to be construed as legal advice.

Copyright 2020 by Environmental Data Resources, Inc. All rights reserved. Reproduction in any media or format, in whole or in part, of any report or map of Environmental Data Resources, Inc., or its affiliates, is prohibited without prior written permission.

EDR and its logos (including Sanborn and Sanborn Map) are trademarks of Environmental Data Resources, Inc. or its affiliates. All other trademarks used herein are the property of their respective owners.

A search of available environmental records was conducted by Environmental Data Resources, Inc (EDR). The report was designed to assist parties seeking to meet the search requirements of EPA's Standards and Practices for All Appropriate Inquiries (40 CFR Part 312), the ASTM Standard Practice for Environmental Site Assessments (E 1527-13), the ASTM Standard Practice for Environmental Site Assessments for Forestland or Rural Property (E 2247-16), the ASTM Standard Practice for Limited Environmental Due Diligence: Transaction Screen Process (E 1528-14) or custom requirements developed for the evaluation of environmental risk associated with a parcel of real estate.

#### TARGET PROPERTY INFORMATION

#### **ADDRESS**

SWC E. RIDER STREET & WILSON AVE. PERRIS, CA 92571

#### **COORDINATES**

Latitude (North): 33.8289900 - 33° 49' 44.36" Longitude (West): 117.2141400 - 117° 12' 50.90"

Universal Tranverse Mercator: Zone 11 UTM X (Meters): 480184.6 UTM Y (Meters): 3743021.8

Elevation: 1441 ft. above sea level

#### USGS TOPOGRAPHIC MAP ASSOCIATED WITH TARGET PROPERTY

Target Property Map: 5641330 PERRIS, CA

Version Date: 2012

#### **AERIAL PHOTOGRAPHY IN THIS REPORT**

Portions of Photo from: 20140603 Source: USDA

#### MAPPED SITES SUMMARY

Target Property Address: SWC E. RIDER STREET & WILSON AVE. PERRIS, CA 92571

Click on Map ID to see full detail.

MAP				RELATIVE	DIST (ft. & mi.)
ID	SITE NAME	ADDRESS	DATABASE ACRONYMS	ELEVATION	DIRECTION
1	PERRIS WEST END MIDD	PLACENTIA AVENUE & W	ENVIROSTOR, SCH	Lower	1798, 0.341, South
2	PROPOSED MORGAN STRE	NW CORNER OF EVANS R	ENVIROSTOR, SCH	Higher	3815, 0.723, NE
3	PROPOSED TRIPLE CROW	ORANGE AVE. / VALENC	ENVIROSTOR, SCH	Lower	4361, 0.826, South

#### TARGET PROPERTY SEARCH RESULTS

The target property was not listed in any of the databases searched by EDR.

#### **DATABASES WITH NO MAPPED SITES**

No mapped sites were found in EDR's search of available ("reasonably ascertainable ") government records either on the target property or within the search radius around the target property for the following databases:

#### STANDARD ENVIRONMENTAL RECORDS

Federal NPL site list	
NPLProposed NPLNPL LIENS	Proposed National Priority List Sites
Federal Delisted NPL site	list

Delisted NPL	National Priority	List Deletions
--------------	-------------------	----------------

### Federal CERCLIS list

FEDERAL FACILITY	Federal Facility Site Information listing
SEMS	Superfund Enterprise Management System

#### Federal CERCLIS NFRAP site list

SEMS-ARCHIVE	Superfund Enter	prise Management	System Archive

#### Federal RCRA CORRACTS facilities list

CORRACTSCorr	rective A	Action	Report
--------------	-----------	--------	--------

#### Federal RCRA non-CORRACTS TSD facilities list

RCRA-TSDF RC	CRA - Treatment,	Storage and Disposal
--------------	------------------	----------------------

#### Federal RCRA generators list

RCRA-LQG	RCRA - Large Quantity Generators
RCRA-SQG	RCRA - Small Quantity Generators
RCRA-VSQG	RCRA - Very Small Quantity Generators (Formerly Conditionally Exempt Small Quantity
	Generators)

#### Federal institutional controls / engineering controls registries

1 1 1010	1 111 0 1 11 1 1 1 1 1 1
LUCIS	Land Use Control Information System

US ENG CONTROLS...... Engineering Controls Sites List US INST CONTROLS...... Institutional Controls Sites List

Federal ERNS list

ERNS..... Emergency Response Notification System

State- and tribal - equivalent NPL

RESPONSE...... State Response Sites

State and tribal landfill and/or solid waste disposal site lists

SWF/LF..... Solid Waste Information System

State and tribal leaking storage tank lists

LUST\_\_\_\_\_\_ Geotracker's Leaking Underground Fuel Tank Report INDIAN LUST\_\_\_\_\_ Leaking Underground Storage Tanks on Indian Land

CPS-SLIC Statewide SLIC Cases

State and tribal registered storage tank lists

FEMA UST..... Underground Storage Tank Listing

UST..... Active UST Facilities

AST...... Aboveground Petroleum Storage Tank Facilities INDIAN UST...... Underground Storage Tanks on Indian Land

State and tribal voluntary cleanup sites

INDIAN VCP......Voluntary Cleanup Priority Listing VCP.....Voluntary Cleanup Program Properties

State and tribal Brownfields sites

BROWNFIELDS..... Considered Brownfieds Sites Listing

ADDITIONAL ENVIRONMENTAL RECORDS

Local Brownfield lists

US BROWNFIELDS..... A Listing of Brownfields Sites

Local Lists of Landfill / Solid Waste Disposal Sites

WMUDS/SWAT...... Waste Management Unit Database

SWRCY...... Recycler Database

HAULERS...... Registered Waste Tire Haulers Listing

ODI...... Open Dump Inventory
IHS OPEN DUMPS...... Open Dumps on Indian Land

Local Lists of Hazardous waste / Contaminated Sites

US HIST CDL..... Delisted National Clandestine Laboratory Register

HIST Cal-Sites Database SCH..... School Property Evaluation Program

CDL..... Clandestine Drug Labs CERS HAZ WASTE..... CERS HAZ WASTE

Toxic Pits...... Toxic Pits Cleanup Act Sites

US CDL...... National Clandestine Laboratory Register PFAS Contamination Site Location Listing

#### Local Lists of Registered Storage Tanks

SWEEPS UST..... SWEEPS UST Listing

HIST UST..... Hazardous Substance Storage Container Database CERS TANKS...... California Environmental Reporting System (CERS) Tanks

CA FID UST..... Facility Inventory Database

#### Local Land Records

LIENS..... Environmental Liens Listing LIENS 2..... CERCLA Lien Information DEED...... Deed Restriction Listing

#### Records of Emergency Release Reports

HMIRS\_\_\_\_\_ Hazardous Materials Information Reporting System CHMIRS..... California Hazardous Material Incident Report System

LDS..... Land Disposal Sites Listing 

#### Other Ascertainable Records

RCRA NonGen / NLR......... RCRA - Non Generators / No Longer Regulated

FUDS..... Formerly Used Defense Sites DOD...... Department of Defense Sites

SCRD DRYCLEANERS...... State Coalition for Remediation of Drycleaners Listing

US FIN ASSUR..... Financial Assurance Information

EPA WATCH LIST..... EPA WATCH LIST

2020 COR ACTION...... 2020 Corrective Action Program List

TSCA..... Toxic Substances Control Act

TRIS...... Toxic Chemical Release Inventory System

SSTS..... Section 7 Tracking Systems ROD...... Records Of Decision RMP..... Risk Management Plans

RAATS...... RCRA Administrative Action Tracking System

PRP..... Potentially Responsible Parties PADS...... PCB Activity Database System

Act)/TSCA (Toxic Substances Control Act)

..... Material Licensing Tracking System COAL ASH DOE ..... Steam-Electric Plant Operation Data

COAL ASH EPA..... Coal Combustion Residues Surface Impoundments List

PCB TRANSFORMER...... PCB Transformer Registration Database

RADINFO...... Radiation Information Database

HIST FTTS..... FIFRA/TSCA Tracking System Administrative Case Listing

DOT OPS..... Incident and Accident Data

CONSENT..... Superfund (CERCLA) Consent Decrees

INDIAN RESERV.....Indian Reservations

FUSRAP..... Formerly Utilized Sites Remedial Action Program

UMTRA..... Uranium Mill Tailings Sites

LEAD SMELTERS..... Lead Smelter Sites

US AIRS...... Aerometric Information Retrieval System Facility Subsystem

US MINES..... Mines Master Index File ABANDONED MINES..... Abandoned Mines

FINDS......Facility Index System/Facility Registry System ECHO..... Enforcement & Compliance History Information

UXO...... Unexploded Ordnance Sites

DOCKET HWC..... Hazardous Waste Compliance Docket Listing

FUELS PROGRAM..... EPA Fuels Program Registered Listing CA BOND EXP. PLAN...... Bond Expenditure Plan

CUPA Listings..... CUPA Resources List DRYCLEANERS..... Cleaner Facilities EMI..... Emissions Inventory Data ENF..... Enforcement Action Listing

Financial Assurance Information Listing

HAZNET..... Facility and Manifest Data

ICE.....ICE

HIST CORTESE..... Hazardous Waste & Substance Site List HWP..... EnviroStor Permitted Facilities Listing

HWT...... Registered Hazardous Waste Transporter Database

MINES..... Mines Site Location Listing

MWMP..... Medical Waste Management Program Listing

NPDES...... NPDES Permits Listing

PEST LIC..... Pesticide Regulation Licenses Listing

PROC..... Certified Processors Database

Notify 65..... Proposition 65 Records

UIC Listing

UIC GEO...... UIC GEO (GEOTRACKER) WASTEWATER PITS..... Oil Wastewater Pits Listing WDS...... Waste Discharge System

WIP..... Well Investigation Program Case List MILITARY PRIV SITES..... MILITARY PRIV SITES (GEOTRACKER)

PROJECT (GEOTRACKER)

WDR...... Waste Discharge Requirements Listing CIWQS..... California Integrated Water Quality System

CERS..... CERS

NON-CASE INFO...... NON-CASE INFO (GEOTRACKER) OTHER OIL GAS..... OTHER OIL & GAS (GEOTRACKER) PROD WATER PONDS...... PROD WATER PONDS (GEOTRACKER) SAMPLING POINT..... SAMPLING POINT (GEOTRACKER) WELL STIM PROJ...... Well Stimulation Project (GEOTRACKER)

MINES MRDS..... Mineral Resources Data System HWTS..... Hazardous Waste Tracking System

#### **EDR HIGH RISK HISTORICAL RECORDS**

#### **EDR Exclusive Records**

EDR MGP..... EDR Proprietary Manufactured Gas Plants

EDR Hist Auto\_\_\_\_\_\_ EDR Exclusive Historical Auto Stations EDR Hist Cleaner.\_\_\_\_ EDR Exclusive Historical Cleaners

#### **EDR RECOVERED GOVERNMENT ARCHIVES**

#### Exclusive Recovered Govt. Archives

RGA LF	Recovered Government Archive Solid Waste Facilities List
RGA LUST	Recovered Government Archive Leaking Underground Storage Tank

#### SURROUNDING SITES: SEARCH RESULTS

Surrounding sites were identified in the following databases.

Elevations have been determined from the USGS Digital Elevation Model and should be evaluated on a relative (not an absolute) basis. Relative elevation information between sites of close proximity should be field verified. Sites with an elevation equal to or higher than the target property have been differentiated below from sites with an elevation lower than the target property.

Page numbers and map identification numbers refer to the EDR Radius Map report where detailed data on individual sites can be reviewed.

Sites listed in **bold italics** are in multiple databases.

Unmappable (orphan) sites are not considered in the foregoing analysis.

#### STANDARD ENVIRONMENTAL RECORDS

#### State- and tribal - equivalent CERCLIS

ENVIROSTOR: The Department of Toxic Substances Control's (DTSC's) Site Mitigation and Brownfields Reuse Program's (SMBRP's) EnviroStor database identifies sites that have known contamination or sites for which there may be reasons to investigate further. The database includes the following site types: Federal Superfund sites (National Priorities List (NPL)); State Response, including Military Facilities and State Superfund; Voluntary Cleanup; and School sites. EnviroStor provides similar information to the information that was available in CalSites, and provides additional site information, including, but not limited to, identification of formerly-contaminated properties that have been released for reuse, properties where environmental deed restrictions have been recorded to prevent inappropriate land uses, and risk characterization information that is used to assess potential impacts to public health and the environment at contaminated sites.

A review of the ENVIROSTOR list, as provided by EDR, and dated 04/27/2020 has revealed that there are 3 ENVIROSTOR sites within approximately 1 mile of the target property.

Equal/Higher Elevation	Address	Direction / Distance	Map ID	Page	
PROPOSED MORGAN STRE Facility Id: 60000175 Status: No Further Action	NW CORNER OF EVANS R	NE 1/2 - 1 (0.723 mi.)	2	11	
Lower Elevation	Address	Direction / Distance	Map ID	Page	
PERRIS WEST END MIDD Facility Id: 60000647 Status: Inactive - Withdrawn	PLACENTIA AVENUE & W	S 1/4 - 1/2 (0.341 mi.)	1	9	
PROPOSED TRIPLE CROW	ORANGE AVE. / VALENC	S 1/2 - 1 (0.826 mi.)	3	14	

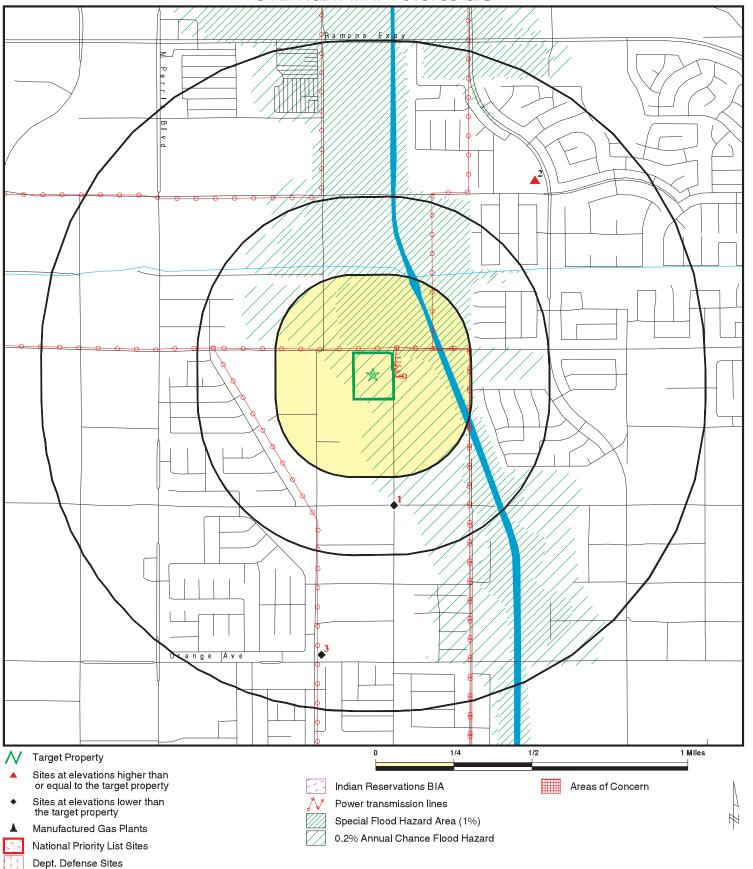
Facility Id: 33000043 Status: No Further Action

Due to poor or inadequate address information, the following sites were not mapped. Count: 2 records.

Site Name Database(s)

LEO'S AUTO REPAIR CERS HAZ WASTE CDL

#### **OVERVIEW MAP - 6157334.2S**



This report includes Interactive Map Layers to display and/or hide map information. The legend includes only those icons for the default map view.

SITE NAME: Rider North Assemblage ADDRESS: SWC E. Rider Street & Wilson Ave.

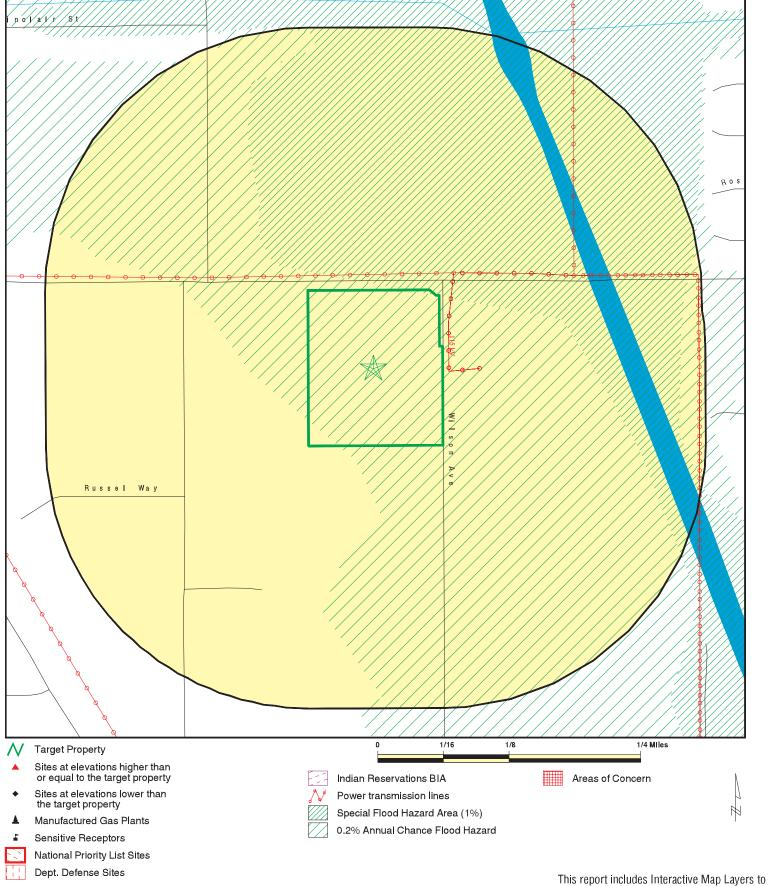
PERRIS CA 92571 LAT/LONG: 33.82899 / 117.21414 CLIENT: Partner Enginee CONTACT: Karli Mcmurray Partner Engineering and Science, Inc.

INQUIRY#: 6157334.2s

August 14, 2020 4:37 pm DATE:

Copyright © 2020 EDR, Inc. © 2015 TomTom Rel. 2015.

#### **DETAIL MAP - 6157334.2S**



display and/or hide map information. The legend includes only those icons for the default map view.

SITE NAME: Rider North Assemblage

ADDRESS: SWC E. Rider Street & Wilson Ave.

PERRIS CA 92571 LAT/LONG: 33.82899 / 117.21414

Partner Engineering and Science, Inc. CLIENT:

CONTACT: Karli Mcmurray

INQUIRY#: 6157334.2s August 14, 2020 4:38 pm DATE:

#### **MAP FINDINGS SUMMARY**

Database	Search Distance (Miles)	Target Property	< 1/8	1/8 - 1/4	1/4 - 1/2	1/2 - 1	> 1	Total Plotted
STANDARD ENVIRONMENTAL RECORDS								
Federal NPL site list								
NPL Proposed NPL NPL LIENS	1.000 1.000 1.000		0 0 0	0 0 0	0 0 0	0 0 0	NR NR NR	0 0 0
Federal Delisted NPL site list								
Delisted NPL	1.000		0	0	0	0	NR	0
Federal CERCLIS list								
FEDERAL FACILITY SEMS	0.500 0.500		0 0	0 0	0 0	NR NR	NR NR	0 0
Federal CERCLIS NFRA	P site list							
SEMS-ARCHIVE	0.500		0	0	0	NR	NR	0
Federal RCRA CORRACTS facilities list								
CORRACTS	1.000		0	0	0	0	NR	0
Federal RCRA non-CORRACTS TSD facilities list								
RCRA-TSDF	0.500		0	0	0	NR	NR	0
Federal RCRA generators list								
RCRA-LQG RCRA-SQG RCRA-VSQG	0.250 0.250 0.250		0 0 0	0 0 0	NR NR NR	NR NR NR	NR NR NR	0 0 0
Federal institutional controls / engineering controls registries								
LUCIS US ENG CONTROLS US INST CONTROLS	0.500 0.500 0.500		0 0 0	0 0 0	0 0 0	NR NR NR	NR NR NR	0 0 0
Federal ERNS list								
ERNS	TP		NR	NR	NR	NR	NR	0
State- and tribal - equiva	lent NPL							
RESPONSE	1.000		0	0	0	0	NR	0
State- and tribal - equiva	lent CERCLIS	3						
ENVIROSTOR	1.000		0	0	1	2	NR	3
State and tribal landfill and/or solid waste disposal site lists								
SWF/LF	0.500		0	0	0	NR	NR	0
State and tribal leaking	storage tank l	ists						
LUST	0.500		0	0	0	NR	NR	0

#### **MAP FINDINGS SUMMARY**

Database	Search Distance (Miles)	Target Property	< 1/8	1/8 - 1/4	1/4 - 1/2	1/2 - 1	> 1	Total Plotted
INDIAN LUST CPS-SLIC	0.500 0.500		0	0 0	0 0	NR NR	NR NR	0 0
State and tribal registere	d storage tar	ık lists						
FEMA UST UST AST INDIAN UST	0.250 0.250 0.250 0.250		0 0 0 0	0 0 0 0	NR NR NR NR	NR NR NR NR	NR NR NR NR	0 0 0 0
State and tribal voluntary	/ cleanup site	es						
INDIAN VCP VCP	0.500 0.500		0	0 0	0 0	NR NR	NR NR	0 0
State and tribal Brownfie	lds sites							
BROWNFIELDS	0.500		0	0	0	NR	NR	0
ADDITIONAL ENVIRONMENTAL RECORDS								
Local Brownfield lists								
US BROWNFIELDS	0.500		0	0	0	NR	NR	0
Local Lists of Landfill / S Waste Disposal Sites	olid							
WMUDS/SWAT SWRCY HAULERS INDIAN ODI DEBRIS REGION 9 ODI IHS OPEN DUMPS	0.500 0.500 TP 0.500 0.500 0.500 0.500		0 0 NR 0 0 0	0 0 NR 0 0 0	0 0 NR 0 0 0	NR NR NR NR NR NR	NR NR NR NR NR NR	0 0 0 0 0 0
Local Lists of Hazardous waste / Contaminated Sites								
US HIST CDL HIST Cal-Sites SCH CDL CERS HAZ WASTE Toxic Pits US CDL PFAS	TP 1.000 0.250 TP 0.250 1.000 TP 0.500		NR 0 0 NR 0 0 NR 0	NR 0 0 NR 0 0 NR 0	NR 0 NR NR NR 0 NR 0	NR 0 NR NR 0 NR	NR NR NR NR NR NR NR	0 0 0 0 0 0
Local Lists of Registered Storage Tanks								
SWEEPS UST HIST UST CERS TANKS CA FID UST	0.250 0.250 0.250 0.250		0 0 0	0 0 0 0	NR NR NR NR	NR NR NR NR	NR NR NR NR	0 0 0 0
Local Land Records								
LIENS	TP		NR	NR	NR	NR	NR	0

# **MAP FINDINGS SUMMARY**

Database	Search Distance (Miles)	Target Property	< 1/8	1/8 - 1/4	1/4 - 1/2	1/2 - 1	> 1	Total Plotted
LIENS 2 DEED	TP 0.500		NR 0	NR 0	NR 0	NR NR	NR NR	0 0
Records of Emergency I	Release Repo	rts						
HMIRS CHMIRS LDS MCS SPILLS 90	TP TP TP TP TP		NR NR NR NR NR	NR NR NR NR NR	NR NR NR NR NR	NR NR NR NR NR	NR NR NR NR NR	0 0 0 0
Other Ascertainable Rec	cords							
RCRA NonGen / NLR FUDS DOD SCRD DRYCLEANERS US FIN ASSUR EPA WATCH LIST 2020 COR ACTION TSCA TRIS SSTS ROD RMP RAATS PRP PADS ICIS FTTS MLTS COAL ASH DOE COAL ASH EPA PCB TRANSFORMER RADINFO HIST FTTS DOT OPS CONSENT INDIAN RESERV FUSRAP UMTRA LEAD SMELTERS US AIRS US MINES	0.250 1.000 1.000 0.500 TP TP 0.250 TP TP 1.000 TP		0 0 0 0 RR 0 RR NR 0 RR NR	0 0 0 0 RR 0 RR 0 RR NR	NR O O O R R R R O R R R R R R R R R O R R R R O O O O O R R R R R S N N N N N N N N N N N N N N	NR O O NR NR NR NR O NR	NR N	
ABANDONED MINES FINDS ECHO UXO DOCKET HWC FUELS PROGRAM CA BOND EXP. PLAN Cortese CUPA Listings	0.250 TP TP 1.000 TP 0.250 1.000 0.500 0.250		0 NR NR 0 NR 0 0	0 NR NR 0 NR 0 0 0	NR NR NR O NR NR O O NR	NR NR NR 0 NR NR NR	NR NR NR NR NR NR NR	0 0 0 0 0 0

# **MAP FINDINGS SUMMARY**

Database	Search Distance (Miles)	Target Property	< 1/8	1/8 - 1/4	1/4 - 1/2	1/2 - 1	> 1	Total Plotted
DRYCLEANERS	0.250		0	0	NR	NR	NR	0
EMI	TP		NR	NR	NR	NR	NR	0
ENF	TP		NR	NR	NR	NR	NR	0
Financial Assurance	TP		NR	NR	NR	NR	NR	0
HAZNET	TP		NR	NR	NR	NR	NR	0
ICE	TP		NR	NR	NR	NR NR	NR NR	0
HIST CORTESE HWP	0.500 1.000		0 0	0 0	0 0	0	NR NR	0 0
HWT	0.250		0	0	NR	NR	NR	0
MINES	0.250		0	0	NR	NR	NR	0
MWMP	0.250		Ö	Ö	NR	NR	NR	Ő
NPDES	TP		NR	NR	NR	NR	NR	Ō
PEST LIC	TP		NR	NR	NR	NR	NR	0
PROC	0.500		0	0	0	NR	NR	0
Notify 65	1.000		0	0	0	0	NR	0
UIC	TP		NR	NR	NR	NR	NR	0
UIC GEO	TP		NR	NR	NR	NR	NR	0
WASTEWATER PITS	0.500		0	0	0	NR	NR	0
WDS WIP	TP		NR	NR	NR	NR	NR	0
MILITARY PRIV SITES	0.250 TP		0 NR	0 NR	NR NR	NR NR	NR NR	0 0
PROJECT	TP		NR	NR	NR	NR	NR	0
WDR	TP		NR	NR	NR	NR	NR	0
CIWQS	TP		NR	NR	NR	NR	NR	Ö
CERS	TP		NR	NR	NR	NR	NR	0
NON-CASE INFO	TP		NR	NR	NR	NR	NR	0
OTHER OIL GAS	TP		NR	NR	NR	NR	NR	0
PROD WATER PONDS	TP		NR	NR	NR	NR	NR	0
SAMPLING POINT	TP		NR	NR	NR	NR	NR	0
WELL STIM PROJ	TP		NR	NR	NR	NR	NR	0
MINES MRDS	TP TD		NR	NR	NR	NR	NR	0
HWTS	TP		NR	NR	NR	NR	NR	0
EDR HIGH RISK HISTORICA	AL RECORDS							
EDR Exclusive Records								
EDR MGP	1.000		0	0	0	0	NR	0
EDR Hist Auto	0.125		0	NR	NR	NR	NR	0
EDR Hist Cleaner	0.125		0	NR	NR	NR	NR	0
EDR RECOVERED GOVERN	IMENT ARCHIV	<u>'ES</u>						
Exclusive Recovered Go	vt. Archives							
RGA LF	TP		NR	NR	NR	NR	NR	0
RGA LUST	TP		NR	NR	NR	NR	NR	0
- Totals		0	0	0	1	2	0	3

# **MAP FINDINGS SUMMARY**

Search

Distance (Miles)

Target Property

< 1/8 1/8 - 1/4

1/4 - 1/2

1/2 - 1 > 1

Total Plotted

NOTES:

Database

TP = Target Property

NR = Not Requested at this Search Distance

Sites may be listed in more than one database

Direction Distance

Distance Elevation Site EDR ID Number Database(s) EPA ID Number

1 PERRIS WEST END MIDDLE SCHOOL ENVIROSTOR S108649772
South PLACENTIA AVENUE & WILSON AVENUE SCH N/A

1/4-1/2 PERRIS, CA 92571

0.341 mi. 1798 ft.

Relative: ENVIROSTOR:

Lower Name: PERRIS WEST END MIDDLE SCHOOL
Actual: Address: PLACENTIA AVENUE & WILSON AVENUE

1438 ft. City, State, Zip: PERRIS, CA 92571

Facility ID: 60000647

Status: Inactive - Withdrawn

Status Date: 11/05/2007 Site Code: 404750

Site Type: School Investigation

Site Type Detailed: School
Acres: 25
NPL: NO
Regulatory Agencies: SMBRP
Lead Agency: SMBRP
Program Manager: Not reported
Supervisor: \* Tawfiq Deek

Division Branch: Southern California Schools & Brownfields Outreach

Assembly: 61 Senate: 31

Special Program: Not reported

Restricted Use: NO

Site Mgmt Req: NONE SPECIFIED Funding: School District Latitude: 33.8204 Longitude: -117.2108

APN: NONE SPECIFIED

Past Use: AGRICULTURAL - LIVESTOCK, AGRICULTURAL - ROW CROPS, RESIDENTIAL AREA

Potential COC: Under Investigation Arsenic Chlordane DDD DDE DDT Endrin Lead

Methane Silver Toxaphene Aldrin Antimony and compounds Barium and compounds Beryllium and compounds Cadmium and compounds Chromium III

Chromium VI Cobalt Copper and compounds Dieldrin Endosulfan Heptachlor Heptachlor epoxide Mercury and compounds Methoxychlor Molybdenum Nickel Selenium Thallium and compounds Vanadium and

compounds Zinc

Confirmed COC: 30001-NO 30004-NO 30006-NO 30007-NO 30008-NO 30010-NO 30013-NO

30015-NO 30207-NO 30309-NO 30357-NO 30515-NO 30542-NO 30058-NO 30067-NO 30108-NO 30152-NO 30153-NO 30156-NO 30367-NO 30402-NO 30407-NO 30587-NO 30594-NO 30021-NO 30023-NO 30261-NO Under

Investigation 30043-NO 30080-NO 30154-NO 30308-NO

Potential Description: SOIL

Alias Name: 404750

Alias Type: Project Code (Site Code)

Alias Name: 60000647

Alias Type: Envirostor ID Number

Completed Info:

Completed Area Name: PROJECT WIDE Completed Sub Area Name: Not reported

Completed Document Type: Environmental Oversight Agreement

Completed Date: 06/21/2007

Comments: Signed Agreement sent (FedEx) to District.

Completed Area Name: PROJECT WIDE Completed Sub Area Name: Not reported

Direction Distance

Elevation Site Database(s) EPA ID Number

## PERRIS WEST END MIDDLE SCHOOL (Continued)

S108649772

**EDR ID Number** 

Completed Document Type: Cost Recovery Closeout Memo

Completed Date: 11/05/2007

Comments: CRU memo prepared and submitted on 11/05/2007.

Completed Area Name: PROJECT WIDE
Completed Sub Area Name: Not reported
Completed Document Type: Other Report
Completed Date: 06/14/2007

Comments: Received Phase I report as background information for upcoming PEA.

Not reported Future Area Name: Not reported Future Sub Area Name: Future Document Type: Not reported Future Due Date: Not reported Schedule Area Name: Not reported Schedule Sub Area Name: Not reported Not reported Schedule Document Type: Schedule Due Date: Not reported Schedule Revised Date: Not reported

#### SCH:

Name: PERRIS WEST END MIDDLE SCHOOL
Address: PLACENTIA AVENUE & WILSON AVENUE

City, State, Zip: PERRIS, CA 92571

Facility ID: 60000647

Site Type: School Investigation

Site Type Detail: School

Site Mgmt. Req.: NONE SPECIFIED

Acres: 25
National Priorities List: NO
Cleanup Oversight Agencies: SMBRP
Lead Agency: SMBRP

Lead Agency Description: DTSC - Site Cleanup Program

Project Manager: Not reported Supervisor: \* Tawfig Deek

Division Branch: Southern California Schools & Brownfields Outreach

 Site Code:
 404750

 Assembly:
 61

 Senate:
 31

Special Program Status: Not reported
Status: Inactive - Withdrawn

Status Date: 11/05/2007

Restricted Use: NO

Funding: School District
Latitude: 33.8204
Longitude: -117.2108

APN: NONE SPECIFIED

Past Use: AGRICULTURAL - LIVESTOCK, AGRICULTURAL - ROW CROPS, RESIDENTIAL AREA

Potential COC: Under Investigation, Arsenic, Chlordane, DDD, DDE, DDT, Endrin,

Lead, Methane, Silver, Toxaphene, Aldrin, Antimony and compounds,

Barium and compounds, Beryllium and compounds, Cadmium and compounds,

Chromium III, Chromium VI, Cobalt, Copper and compounds, Dieldrin, Endosulfan, Heptachlor, Heptachlor epoxide, Mercury and compounds, Methoxychlor, Molybdenum, Nickel, Selenium, Thallium and compounds,

Vanadium and compounds, Zinc

Confirmed COC: 30001-NO, 30004-NO, 30006-NO, 30007-NO, 30008-NO, 30010-NO,

Direction Distance

Elevation Site Database(s) EPA ID Number

### PERRIS WEST END MIDDLE SCHOOL (Continued)

S108649772

**EDR ID Number** 

30013-NO, 30015-NO, 30207-NO, 30309-NO, 30357-NO, 30515-NO, 30542-NO, 30058-NO, 30067-NO, 30108-NO, 30152-NO, 30153-NO, 30156-NO, 30367-NO, 30402-NO, 30407-NO, 30587-NO, 30594-NO, 30021-NO, 30023-NO, 30261-NO,

Under Investigation, 30043-NO, 30080-NO, 30154-NO, 30308-NO

Potential Description: SOIL Alias Name: 404750

Alias Type: Project Code (Site Code)

Alias Name: 60000647

Alias Type: Envirostor ID Number

Completed Info:

Completed Area Name: PROJECT WIDE Completed Sub Area Name: Not reported

Completed Document Type: Environmental Oversight Agreement

Completed Date: 06/21/2007

Comments: Signed Agreement sent (FedEx) to District.

Completed Area Name: PROJECT WIDE Completed Sub Area Name: Not reported

Completed Document Type: Cost Recovery Closeout Memo

Completed Date: 11/05/2007

Comments: CRU memo prepared and submitted on 11/05/2007.

Completed Area Name: PROJECT WIDE
Completed Sub Area Name: Not reported
Completed Document Type: Other Report
Completed Date: 06/14/2007

Comments: Received Phase I report as background information for upcoming PEA.

Future Area Name: Not reported Not reported Future Sub Area Name: Future Document Type: Not reported Future Due Date: Not reported Schedule Area Name: Not reported Schedule Sub Area Name: Not reported Not reported Schedule Document Type: Schedule Due Date: Not reported Schedule Revised Date: Not reported

2 PROPOSED MORGAN STREET ELEMENTARY SCHOOL ENVIROSTOR
NE NW CORNER OF EVANS ROAD & MORGAN STREET SCH

1/2-1 PERRIS, CA 92571

0.723 mi. 3815 ft.

Relative: ENVIROSTOR:

 Higher
 Name:
 PROPOSED MORGAN STREET ELEMENTARY SCHOOL

 Actual:
 Address:
 NW CORNER OF EVANS ROAD & MORGAN STREET

**1451 ft.** City, State, Zip: PERRIS, CA 92571

Facility ID: 60000175
Status: No Further Action
Status Date: 06/26/2006
Site Code: 404682

Site Type: School Investigation

Site Type Detailed: School Acres: 13 NPL: NO Regulatory Agencies: SMBRP S107737089

N/A

Direction Distance

Elevation Site Database(s) EPA ID Number

## PROPOSED MORGAN STREET ELEMENTARY SCHOOL (Continued)

S107737089

**EDR ID Number** 

Lead Agency: SMBRP
Program Manager: Not reported
Supervisor: Yolanda Garza

Division Branch: Southern California Schools & Brownfields Outreach

Assembly: 61 Senate: 31

Special Program: Not reported

Restricted Use: NO

Site Mgmt Req: NONE SPECIFIED Funding: School District Latitude: 33.8381 Longitude: -117.2051

APN: NONE SPECIFIED

Past Use: AGRICULTURAL - ROW CROPS

Potential COC: NONE SPECIFIED No Contaminants found

Confirmed COC: No Contaminants found

Potential Description: NMA

Alias Name: 404682

Alias Type: Project Code (Site Code)

Alias Name: 60000175

Alias Type: Envirostor ID Number

Completed Info:

Completed Area Name: PROJECT WIDE
Completed Sub Area Name: Not reported
Completed Document Type: Phase 1
Completed Date: 02/24/2006

Comments: Reviewed Phase I and it was determined that PEA is required.

Completed Area Name: PROJECT WIDE Completed Sub Area Name: Not reported

Completed Document Type: Preliminary Endangerment Assessment Report

Completed Date: 04/04/2006

Comments: DTSC issued an approval letter for the Tech Memo. District informed

DTSC that contractor will start moving imported fill material into the site. DTSC was on the fast track to make sure the soil in place

is free of contaminants.

Completed Area Name: PROJECT WIDE Completed Sub Area Name: Not reported

Completed Document Type: Preliminary Endangerment Assessment Report

Completed Date: 06/26/2006

Comments: PEA Approval letter sent 06/26/06.

Completed Area Name: PROJECT WIDE Completed Sub Area Name: Not reported

Completed Document Type: Environmental Oversight Agreement

Completed Date: 03/22/2006 Comments: Not reported

Completed Area Name: PROJECT WIDE Completed Sub Area Name: Not reported

Completed Document Type: Cost Recovery Closeout Memo

Completed Date: 06/26/2006 Comments: 06/26/2006

Future Area Name: Not reported Future Sub Area Name: Not reported

Direction Distance

Elevation Site Database(s) EPA ID Number

### PROPOSED MORGAN STREET ELEMENTARY SCHOOL (Continued)

S107737089

**EDR ID Number** 

Future Document Type: Not reported
Future Due Date: Not reported
Schedule Area Name: Not reported
Schedule Sub Area Name: Not reported
Schedule Document Type: Not reported
Schedule Due Date: Not reported
Schedule Revised Date: Not reported

SCH:

Name: PROPOSED MORGAN STREET ELEMENTARY SCHOOL Address: NW CORNER OF EVANS ROAD & MORGAN STREET

City,State,Zip: PERRIS, CA 92571

Facility ID: 60000175

Site Type: School Investigation

Site Type Detail: School

Site Mgmt. Req.: NONE SPECIFIED

Acres: 13
National Priorities List: NO
Cleanup Oversight Agencies: SMBRP
Lead Agency: SMBRP

Lead Agency Description: DTSC - Site Cleanup Program

Project Manager: Not reported Supervisor: Yolanda Garza

Division Branch: Southern California Schools & Brownfields Outreach

 Site Code:
 404682

 Assembly:
 61

 Senate:
 31

Special Program Status: Not reported
Status: No Further Action
Status Date: 06/26/2006

Restricted Use: NO

Funding: School District
Latitude: 33.8381
Longitude: -117.2051

APN: NONE SPECIFIED

Past Use: AGRICULTURAL - ROW CROPS

Potential COC: NONE SPECIFIED, No Contaminants found

Confirmed COC: No Contaminants found

Potential Description: NMA Alias Name: 404682

Alias Type: Project Code (Site Code)

Alias Name: 60000175

Alias Type: Envirostor ID Number

Completed Info:

Completed Area Name: PROJECT WIDE
Completed Sub Area Name: Not reported
Completed Document Type: Phase 1
Completed Date: 02/24/2006

Comments: Reviewed Phase I and it was determined that PEA is required.

Completed Area Name: PROJECT WIDE Completed Sub Area Name: Not reported

Completed Document Type: Preliminary Endangerment Assessment Report

Completed Date: 04/04/2006

Comments: DTSC issued an approval letter for the Tech Memo. District informed

MAP FINDINGS Map ID

Direction Distance

**EDR ID Number** Elevation Site Database(s) **EPA ID Number** 

### PROPOSED MORGAN STREET ELEMENTARY SCHOOL (Continued)

S107737089

DTSC that contractor will start moving imported fill material into the site. DTSC was on the fast track to make sure the soil in place

is free of contaminants.

Completed Area Name: PROJECT WIDE Completed Sub Area Name: Not reported

Completed Document Type: Preliminary Endangerment Assessment Report

Completed Date: 06/26/2006

Comments: PEA Approval letter sent 06/26/06.

PROJECT WIDE Completed Area Name: Completed Sub Area Name: Not reported

Completed Document Type: **Environmental Oversight Agreement** 

Completed Date: 03/22/2006 Comments: Not reported

PROJECT WIDE Completed Area Name: Completed Sub Area Name: Not reported

Completed Document Type: Cost Recovery Closeout Memo 06/26/2006

Completed Date: Comments: Not reported Future Area Name: Not reported

Future Sub Area Name: Not reported Future Document Type: Not reported Future Due Date: Not reported Schedule Area Name: Not reported Schedule Sub Area Name: Not reported Schedule Document Type: Not reported Schedule Due Date: Not reported Schedule Revised Date: Not reported

PROPOSED TRIPLE CROWN ELEMENTARY SCHOOL

ENVIROSTOR S107027258

N/A SCH

**PERRIS, CA 92571** 1/2-1

0.826 mi. 4361 ft.

South

3

**ENVIROSTOR:** Relative:

Lower PROPOSED TRIPLE CROWN ELEMENTARY SCHOOL Name:

404590

Address: ORANGE AVE. / VALENCIA ST. Actual:

City,State,Zip: **PERRIS, CA 92571** 1436 ft. 33000043 Facility ID: Status: No Further Action Status Date: 04/13/2005

Site Code:

**ORANGE AVE. / VALENCIA ST.** 

School Investigation Site Type:

Site Type Detailed: School Acres: 10 NPL: NO Regulatory Agencies: **SMBRP SMBRP** Lead Agency: Program Manager: Not reported Supervisor: Shahir Haddad

Division Branch: Southern California Schools & Brownfields Outreach

Assembly: 61 Senate: 31

Special Program: Not reported

MAP FINDINGS Map ID

Direction Distance

**EDR ID Number** Elevation Site Database(s) **EPA ID Number** 

### PROPOSED TRIPLE CROWN ELEMENTARY SCHOOL (Continued)

S107027258

Restricted Use: NO

NONE SPECIFIED Site Mgmt Req: Funding: School District Latitude: 33.816 Longitude: -117.217

APN: NONE SPECIFIED Past Use: \* UNKNOWN Potential COC: Lead Methane Confirmed COC: NONE SPECIFIED

Potential Description: SOIL, SV

TRIPLE CROWN ELEMENTARY SCHOOL Alias Name:

Alias Type: Alternate Name

VAL VERDE USD-PROPOSED TRIPLE CROWN ES Alias Name:

Alias Type: Alternate Name

VAL VERDE USD-TRIPLE CROWN ELEM SCHOOL Alias Name:

Alias Type: Alternate Name

404557 Alias Name:

Alias Type: Project Code (Site Code)

Alias Name: 404590

Project Code (Site Code) Alias Type:

Alias Name: 33000043

Alias Type: **Envirostor ID Number** 

Completed Info:

PROJECT WIDE Completed Area Name: Completed Sub Area Name: Not reported Completed Document Type: Phase 1 11/05/2004 Completed Date: Comments: Not reported

PROJECT WIDE Completed Area Name: Completed Sub Area Name: Not reported Completed Document Type: **Technical Report** Completed Date: 02/10/2005 Comments: Not reported

PROJECT WIDE Completed Area Name: Completed Sub Area Name: Not reported

Completed Document Type: Preliminary Endangerment Assessment Report

Completed Date: 04/13/2005

Comments: DTSC issued no further action determination based on a PEA report

Completed Area Name: PROJECT WIDE Completed Sub Area Name: Not reported

Completed Document Type: Site Inspections/Visit (Non LUR)

Completed Date: 08/26/2004 Comments: Not reported

PROJECT WIDE Completed Area Name: Completed Sub Area Name: Not reported

Completed Document Type: Cost Recovery Closeout Memo

Completed Date:

Comments: DTSC prepared project close out Cost Recovery Unit Memorandum.

PROJECT WIDE Completed Area Name: Completed Sub Area Name: Not reported

Completed Document Type: **Environmental Oversight Agreement** 

Completed Date: 01/19/2005

Direction Distance

Elevation Site Database(s) EPA ID Number

## PROPOSED TRIPLE CROWN ELEMENTARY SCHOOL (Continued)

S107027258

**EDR ID Number** 

Comments: Not reported

Completed Area Name: PROJECT WIDE Completed Sub Area Name: Not reported

Completed Document Type: Cost Recovery Closeout Memo

Completed Date: 11/10/2011

Comments: The project had two site codes. The closeout memo for Site Code

404590 was completed.

Future Area Name: Not reported Future Sub Area Name: Not reported Not reported Future Document Type: Not reported Future Due Date: Schedule Area Name: Not reported Not reported Schedule Sub Area Name: Schedule Document Type: Not reported Schedule Due Date: Not reported Schedule Revised Date: Not reported

### SCH:

Name: PROPOSED TRIPLE CROWN ELEMENTARY SCHOOL

Address: ORANGE AVE. / VALENCIA ST.

City, State, Zip: PERRIS, CA 92571

Facility ID: 33000043

Site Type: School Investigation

Site Type Detail: School

Site Mgmt. Req.: NONE SPECIFIED

Acres: 10
National Priorities List: NO
Cleanup Oversight Agencies: SMBRP
Lead Agency: SMBRP

Lead Agency Description: DTSC - Site Cleanup Program

Project Manager: Not reported Supervisor: Shahir Haddad

Division Branch: Southern California Schools & Brownfields Outreach

 Site Code:
 404590

 Assembly:
 61

 Senate:
 31

Special Program Status: Not reported
Status: No Further Action
Status Date: 04/13/2005

Restricted Use: NO

Funding: School District
Latitude: 33.816
Longitude: -117.217

APN: NONE SPECIFIED
Past Use: \* UNKNOWN
Potential COC: Lead, Methane
Confirmed COC: NONE SPECIFIED

Potential Description: SOIL, SV

Alias Name: TRIPLE CROWN ELEMENTARY SCHOOL

Alias Type: Alternate Name

Alias Name: VAL VERDE USD-PROPOSED TRIPLE CROWN ES

Alias Type: Alternate Name

Alias Name: VAL VERDE USD-TRIPLE CROWN ELEM SCHOOL

Alias Type: Alternate Name

Direction Distance

Elevation Site Database(s) EPA ID Number

### PROPOSED TRIPLE CROWN ELEMENTARY SCHOOL (Continued)

S107027258

**EDR ID Number** 

Alias Name: 404557

Alias Type: Project Code (Site Code)

Alias Name: 404590

Alias Type: Project Code (Site Code)

Alias Name: 33000043

Alias Type: Envirostor ID Number

Completed Info:

Completed Area Name: PROJECT WIDE
Completed Sub Area Name: Not reported
Completed Document Type: Phase 1
Completed Date: 11/05/2004
Comments: Not reported

Completed Area Name: PROJECT WIDE
Completed Sub Area Name: Not reported
Completed Document Type: Technical Report
Completed Date: 02/10/2005
Comments: Not reported

Completed Area Name: PROJECT WIDE Completed Sub Area Name: Not reported

Completed Document Type: Preliminary Endangerment Assessment Report

Completed Date: 04/13/2005

Comments: DTSC issued no further action determination based on a PEA report

Completed Area Name: PROJECT WIDE Completed Sub Area Name: Not reported

Completed Document Type: Site Inspections/Visit (Non LUR)

Completed Date: 08/26/2004 Comments: Not reported

Completed Area Name: PROJECT WIDE Completed Sub Area Name: Not reported

Completed Document Type: Cost Recovery Closeout Memo

Completed Date: 06/22/2007

Comments: DTSC prepared project close out Cost Recovery Unit Memorandum.

Completed Area Name: PROJECT WIDE Completed Sub Area Name: Not reported

Completed Document Type: Environmental Oversight Agreement

Completed Date: 01/19/2005 Comments: Not reported

Completed Area Name: PROJECT WIDE Completed Sub Area Name: Not reported

Completed Document Type: Cost Recovery Closeout Memo

Completed Date: 11/10/2011

Comments: The project had two site codes. The closeout memo for Site Code

404590 was completed.

Future Area Name:

Future Sub Area Name:

Not reported

мар ір		MAP FINDINGS		
Direction				
Distance				EDR ID Number
Elevation	Site		Database(s)	EPA ID Number

# PROPOSED TRIPLE CROWN ELEMENTARY SCHOOL (Continued)

S107027258

Schedule Due Date: Not reported Schedule Revised Date: Not reported

Count: 2 records. ORPHAN SUMMARY

City	EDR ID Site Name	Site Address	Zip Database(s)
PERRIS RIVERSIDE COUNTY	S123537965 LEO'S AUTO REPAIR Y S107537442	140 W WALNUT ST #B9  @ RAMONA EXPRESSWAY & RIDER ST	92571 CERS HAZ WASTE

To maintain currency of the following federal and state databases, EDR contacts the appropriate governmental agency on a monthly or quarterly basis, as required.

**Number of Days to Update:** Provides confirmation that EDR is reporting records that have been updated within 90 days from the date the government agency made the information available to the public.

### STANDARD ENVIRONMENTAL RECORDS

#### Federal NPL site list

NPL: National Priority List

National Priorities List (Superfund). The NPL is a subset of CERCLIS and identifies over 1,200 sites for priority cleanup under the Superfund Program. NPL sites may encompass relatively large areas. As such, EDR provides polygon coverage for over 1,000 NPL site boundaries produced by EPA's Environmental Photographic Interpretation Center (EPIC) and regional EPA offices.

Date of Government Version: 04/27/2020 Source: EPA
Date Data Arrived at EDR: 05/06/2020 Telephone: N/A

Date Made Active in Reports: 05/28/2020 Last EDR Contact: 08/03/2020

Number of Days to Update: 22 Next Scheduled EDR Contact: 10/12/2020
Data Release Frequency: Quarterly

**NPL Site Boundaries** 

Sources

EPA's Environmental Photographic Interpretation Center (EPIC)

Telephone: 202-564-7333

EPA Region 1 EPA Region 6

Telephone 617-918-1143 Telephone: 214-655-6659

EPA Region 3 EPA Region 7

Telephone 215-814-5418 Telephone: 913-551-7247

EPA Region 4 EPA Region 8

Telephone 404-562-8033 Telephone: 303-312-6774

EPA Region 5 EPA Region 9

Telephone 312-886-6686 Telephone: 415-947-4246

EPA Region 10

Telephone 206-553-8665

Proposed NPL: Proposed National Priority List Sites

A site that has been proposed for listing on the National Priorities List through the issuance of a proposed rule in the Federal Register. EPA then accepts public comments on the site, responds to the comments, and places on the NPL those sites that continue to meet the requirements for listing.

Date of Government Version: 04/27/2020 Source: EPA
Date Data Arrived at EDR: 05/06/2020 Telephone: N/A

Date Made Active in Reports: 05/28/2020 Last EDR Contact: 08/03/2020 Number of Days to Update: 22 Next Scheduled EDR Contact:

Next Scheduled EDR Contact: 10/12/2020 Data Release Frequency: Quarterly

NPL LIENS: Federal Superfund Liens

Federal Superfund Liens. Under the authority granted the USEPA by CERCLA of 1980, the USEPA has the authority to file liens against real property in order to recover remedial action expenditures or when the property owner received notification of potential liability. USEPA compiles a listing of filed notices of Superfund Liens.

Date of Government Version: 10/15/1991 Date Data Arrived at EDR: 02/02/1994 Date Made Active in Reports: 03/30/1994

Number of Days to Update: 56

Source: EPA

Telephone: 202-564-4267 Last EDR Contact: 08/15/2011

Next Scheduled EDR Contact: 11/28/2011 Data Release Frequency: No Update Planned

### Federal Delisted NPL site list

Delisted NPL: National Priority List Deletions

The National Oil and Hazardous Substances Pollution Contingency Plan (NCP) establishes the criteria that the EPA uses to delete sites from the NPL. In accordance with 40 CFR 300.425.(e), sites may be deleted from the NPL where no further response is appropriate.

Date of Government Version: 04/27/2020 Date Data Arrived at EDR: 05/06/2020 Date Made Active in Reports: 05/28/2020

Number of Days to Update: 22

Source: EPA Telephone: N/A

Last EDR Contact: 08/03/2020

Next Scheduled EDR Contact: 10/12/2020 Data Release Frequency: Quarterly

### Federal CERCLIS list

FEDERAL FACILITY: Federal Facility Site Information listing

A listing of National Priority List (NPL) and Base Realignment and Closure (BRAC) sites found in the Comprehensive Environmental Response, Compensation and Liability Information System (CERCLIS) Database where EPA Federal Facilities Restoration and Reuse Office is involved in cleanup activities.

Date of Government Version: 04/03/2019 Date Data Arrived at EDR: 04/05/2019 Date Made Active in Reports: 05/14/2019

Number of Days to Update: 39

Source: Environmental Protection Agency Telephone: 703-603-8704

Last EDR Contact: 07/02/2020

Next Scheduled EDR Contact: 10/12/2020 Data Release Frequency: Varies

### SEMS: Superfund Enterprise Management System

SEMS (Superfund Enterprise Management System) tracks hazardous waste sites, potentially hazardous waste sites, and remedial activities performed in support of EPA's Superfund Program across the United States. The list was formerly know as CERCLIS, renamed to SEMS by the EPA in 2015. The list contains data on potentially hazardous waste sites that have been reported to the USEPA by states, municipalities, private companies and private persons, pursuant to Section 103 of the Comprehensive Environmental Response, Compensation, and Liability Act (CERCLA). This dataset also contains sites which are either proposed to or on the National Priorities List (NPL) and the sites which are in the screening and assessment phase for possible inclusion on the NPL.

Date of Government Version: 04/27/2020 Date Data Arrived at EDR: 05/06/2020 Date Made Active in Reports: 05/28/2020

Number of Days to Update: 22

Source: EPA Telephone: 800-424-9346 Last EDR Contact: 08/03/2020

Next Scheduled EDR Contact: 10/26/2020 Data Release Frequency: Quarterly

#### Federal CERCLIS NFRAP site list

SEMS-ARCHIVE: Superfund Enterprise Management System Archive

SEMS-ARCHIVE (Superfund Enterprise Management System Archive) tracks sites that have no further interest under the Federal Superfund Program based on available information. The list was formerly known as the CERCLIS-NFRAP, renamed to SEMS ARCHIVE by the EPA in 2015. EPA may perform a minimal level of assessment work at a site while it is archived if site conditions change and/or new information becomes available. Archived sites have been removed and archived from the inventory of SEMS sites. Archived status indicates that, to the best of EPA's knowledge, assessment at a site has been completed and that EPA has determined no further steps will be taken to list the site on the National Priorities List (NPL), unless information indicates this decision was not appropriate or other considerations require a recommendation for listing at a later time. The decision does not necessarily mean that there is no hazard associated with a given site; it only means that based upon available information, the location is not judged to be potential NPL site.

Date of Government Version: 04/27/2020 Date Data Arrived at EDR: 05/06/2020 Date Made Active in Reports: 05/28/2020

Number of Days to Update: 22

Source: EPA

Telephone: 800-424-9346 Last EDR Contact: 08/03/2020

Next Scheduled EDR Contact: 10/26/2020 Data Release Frequency: Quarterly

### Federal RCRA CORRACTS facilities list

CORRACTS: Corrective Action Report

CORRACTS identifies hazardous waste handlers with RCRA corrective action activity.

Date of Government Version: 03/23/2020 Date Data Arrived at EDR: 03/25/2020 Date Made Active in Reports: 05/21/2020

Number of Days to Update: 57

Source: EPA

Telephone: 800-424-9346 Last EDR Contact: 06/22/2020

Next Scheduled EDR Contact: 10/05/2020 Data Release Frequency: Quarterly

#### Federal RCRA non-CORRACTS TSD facilities list

RCRA-TSDF: RCRA - Treatment, Storage and Disposal

RCRAInfo is EPA's comprehensive information system, providing access to data supporting the Resource Conservation and Recovery Act (RCRA) of 1976 and the Hazardous and Solid Waste Amendments (HSWA) of 1984. The database includes selective information on sites which generate, transport, store, treat and/or dispose of hazardous waste as defined by the Resource Conservation and Recovery Act (RCRA). Transporters are individuals or entities that move hazardous waste from the generator offsite to a facility that can recycle, treat, store, or dispose of the waste. TSDFs treat, store, or dispose of the waste.

Date of Government Version: 03/23/2020 Date Data Arrived at EDR: 03/25/2020 Date Made Active in Reports: 05/21/2020

Number of Days to Update: 57

Source: Environmental Protection Agency

Telephone: (415) 495-8895 Last EDR Contact: 06/22/2020

Next Scheduled EDR Contact: 10/05/2020 Data Release Frequency: Quarterly

### Federal RCRA generators list

RCRA-LQG: RCRA - Large Quantity Generators

RCRAInfo is EPA's comprehensive information system, providing access to data supporting the Resource Conservation and Recovery Act (RCRA) of 1976 and the Hazardous and Solid Waste Amendments (HSWA) of 1984. The database includes selective information on sites which generate, transport, store, treat and/or dispose of hazardous waste as defined by the Resource Conservation and Recovery Act (RCRA). Large quantity generators (LQGs) generate over 1,000 kilograms (kg) of hazardous waste, or over 1 kg of acutely hazardous waste per month.

Date of Government Version: 03/23/2020 Date Data Arrived at EDR: 03/25/2020 Date Made Active in Reports: 05/21/2020

Number of Days to Update: 57

Source: Environmental Protection Agency Telephone: (415) 495-8895

Last EDR Contact: 06/22/2020

Next Scheduled EDR Contact: 10/05/2020 Data Release Frequency: Quarterly

#### RCRA-SQG: RCRA - Small Quantity Generators

RCRAInfo is EPA's comprehensive information system, providing access to data supporting the Resource Conservation and Recovery Act (RCRA) of 1976 and the Hazardous and Solid Waste Amendments (HSWA) of 1984. The database includes selective information on sites which generate, transport, store, treat and/or dispose of hazardous waste as defined by the Resource Conservation and Recovery Act (RCRA). Small quantity generators (SQGs) generate between 100 kg and 1,000 kg of hazardous waste per month.

Date of Government Version: 03/23/2020 Date Data Arrived at EDR: 03/25/2020 Date Made Active in Reports: 05/21/2020

Number of Days to Update: 57

Source: Environmental Protection Agency

Telephone: (415) 495-8895 Last EDR Contact: 06/22/2020

Next Scheduled EDR Contact: 10/05/2020 Data Release Frequency: Quarterly

RCRA-VSQG: RCRA - Very Small Quantity Generators (Formerly Conditionally Exempt Small Quantity Generators)
RCRAInfo is EPA's comprehensive information system, providing access to data supporting the Resource Conservation
and Recovery Act (RCRA) of 1976 and the Hazardous and Solid Waste Amendments (HSWA) of 1984. The database
includes selective information on sites which generate, transport, store, treat and/or dispose of hazardous waste
as defined by the Resource Conservation and Recovery Act (RCRA). Very small quantity generators (VSQGs) generate
less than 100 kg of hazardous waste, or less than 1 kg of acutely hazardous waste per month.

Date of Government Version: 03/23/2020 Date Data Arrived at EDR: 03/25/2020 Date Made Active in Reports: 05/21/2020

Number of Days to Update: 57

Source: Environmental Protection Agency

Telephone: (415) 495-8895 Last EDR Contact: 06/22/2020

Next Scheduled EDR Contact: 10/05/2020 Data Release Frequency: Quarterly

### Federal institutional controls / engineering controls registries

#### LUCIS: Land Use Control Information System

LUCIS contains records of land use control information pertaining to the former Navy Base Realignment and Closure properties.

Date of Government Version: 05/15/2020 Date Data Arrived at EDR: 05/19/2020 Date Made Active in Reports: 06/18/2020

Number of Days to Update: 30

Source: Department of the Navy Telephone: 843-820-7326 Last EDR Contact: 08/04/2020

Next Scheduled EDR Contact: 11/23/2020 Data Release Frequency: Varies

#### US ENG CONTROLS: Engineering Controls Sites List

A listing of sites with engineering controls in place. Engineering controls include various forms of caps, building foundations, liners, and treatment methods to create pathway elimination for regulated substances to enter environmental media or effect human health.

Date of Government Version: 02/13/2020 Date Data Arrived at EDR: 02/20/2020 Date Made Active in Reports: 05/15/2020

Number of Days to Update: 85

Source: Environmental Protection Agency

Telephone: 703-603-0695 Last EDR Contact: 05/15/2020

Next Scheduled EDR Contact: 09/07/2020 Data Release Frequency: Varies

### US INST CONTROLS: Institutional Controls Sites List

A listing of sites with institutional controls in place. Institutional controls include administrative measures, such as groundwater use restrictions, construction restrictions, property use restrictions, and post remediation care requirements intended to prevent exposure to contaminants remaining on site. Deed restrictions are generally required as part of the institutional controls.

Date of Government Version: 02/13/2020 Date Data Arrived at EDR: 02/20/2020 Date Made Active in Reports: 05/15/2020

Number of Days to Update: 85

Source: Environmental Protection Agency

Telephone: 703-603-0695 Last EDR Contact: 05/15/2020

Next Scheduled EDR Contact: 09/07/2020

Data Release Frequency: Varies

#### Federal ERNS list

ERNS: Emergency Response Notification System

Emergency Response Notification System. ERNS records and stores information on reported releases of oil and hazardous substances.

Date of Government Version: 03/22/2020 Date Data Arrived at EDR: 03/24/2020 Date Made Active in Reports: 06/18/2020

Number of Days to Update: 86

Source: National Response Center, United States Coast Guard

Telephone: 202-267-2180 Last EDR Contact: 06/22/2020

Next Scheduled EDR Contact: 10/05/2020 Data Release Frequency: Quarterly

### State- and tribal - equivalent NPL

RESPONSE: State Response Sites

Identifies confirmed release sites where DTSC is involved in remediation, either in a lead or oversight capacity.

These confirmed release sites are generally high-priority and high potential risk.

Date of Government Version: 04/27/2020 Date Data Arrived at EDR: 04/28/2020 Date Made Active in Reports: 07/13/2020

Number of Days to Update: 76

Source: Department of Toxic Substances Control

Telephone: 916-323-3400 Last EDR Contact: 07/27/2020

Next Scheduled EDR Contact: 11/09/2020 Data Release Frequency: Quarterly

### State- and tribal - equivalent CERCLIS

**ENVIROSTOR:** EnviroStor Database

The Department of Toxic Substances Control's (DTSC's) Site Mitigation and Brownfields Reuse Program's (SMBRP's) EnviroStor database identifies sites that have known contamination or sites for which there may be reasons to investigate further. The database includes the following site types: Federal Superfund sites (National Priorities List (NPL)); State Response, including Military Facilities and State Superfund; Voluntary Cleanup; and School sites. EnviroStor provides similar information to the information that was available in CalSites, and provides additional site information, including, but not limited to, identification of formerly-contaminated properties that have been released for reuse, properties where environmental deed restrictions have been recorded to prevent inappropriate land uses, and risk characterization information that is used to assess potential impacts to public health and the environment at contaminated sites.

Date of Government Version: 04/27/2020 Date Data Arrived at EDR: 04/28/2020 Date Made Active in Reports: 07/13/2020

Number of Days to Update: 76

Source: Department of Toxic Substances Control

Telephone: 916-323-3400 Last EDR Contact: 07/27/2020

Next Scheduled EDR Contact: 11/09/2020 Data Release Frequency: Quarterly

### State and tribal landfill and/or solid waste disposal site lists

SWF/LF (SWIS): Solid Waste Information System

Active, Closed and Inactive Landfills. SWF/LF records typically contain an inventory of solid waste disposal facilities or landfills. These may be active or inactive facilities or open dumps that failed to meet RCRA Section 4004 criteria for solid waste landfills or disposal sites.

Date of Government Version: 05/11/2020 Date Data Arrived at EDR: 05/12/2020 Date Made Active in Reports: 07/27/2020

Number of Days to Update: 76

Source: Department of Resources Recycling and Recovery

Telephone: 916-341-6320 Last EDR Contact: 08/10/2020

Next Scheduled EDR Contact: 11/23/2020 Data Release Frequency: Quarterly

### State and tribal leaking storage tank lists

#### LUST REG 3: Leaking Underground Storage Tank Database

Leaking Underground Storage Tank locations. Monterey, San Benito, San Luis Obispo, Santa Barbara, Santa Cruz counties.

Date of Government Version: 05/19/2003 Date Data Arrived at EDR: 05/19/2003 Date Made Active in Reports: 06/02/2003

Number of Days to Update: 14

Source: California Regional Water Quality Control Board Central Coast Region (3)

Telephone: 805-542-4786 Last EDR Contact: 07/18/2011

Next Scheduled EDR Contact: 10/31/2011 Data Release Frequency: No Update Planned

#### LUST REG 4: Underground Storage Tank Leak List

Los Angeles, Ventura counties. For more current information, please refer to the State Water Resources Control Board's LUST database.

Date of Government Version: 09/07/2004 Date Data Arrived at EDR: 09/07/2004 Date Made Active in Reports: 10/12/2004

Number of Days to Update: 35

Source: California Regional Water Quality Control Board Los Angeles Region (4)

Telephone: 213-576-6710 Last EDR Contact: 09/06/2011

Next Scheduled EDR Contact: 12/19/2011
Data Release Frequency: No Update Planned

### LUST REG 5: Leaking Underground Storage Tank Database

Leaking Underground Storage Tank locations. Alameda, Alpine, Amador, Butte, Colusa, Contra Costa, Calveras, El Dorado, Fresno, Glenn, Kern, Kings, Lake, Lassen, Madera, Mariposa, Merced, Modoc, Napa, Nevada, Placer, Plumas, Sacramento, San Joaquin, Shasta, Solano, Stanislaus, Sutter, Tehama, Tulare, Tuolumne, Yolo, Yuba counties.

Date of Government Version: 07/01/2008 Date Data Arrived at EDR: 07/22/2008 Date Made Active in Reports: 07/31/2008

Number of Days to Update: 9

Source: California Regional Water Quality Control Board Central Valley Region (5)

Telephone: 916-464-4834 Last EDR Contact: 07/01/2011

Next Scheduled EDR Contact: 10/17/2011 Data Release Frequency: No Update Planned

### LUST REG 9: Leaking Underground Storage Tank Report

Orange, Riverside, San Diego counties. For more current information, please refer to the State Water Resources Control Board's LUST database.

Date of Government Version: 03/01/2001 Date Data Arrived at EDR: 04/23/2001 Date Made Active in Reports: 05/21/2001

Number of Days to Update: 28

Source: California Regional Water Quality Control Board San Diego Region (9)

Telephone: 858-637-5595 Last EDR Contact: 09/26/2011

Next Scheduled EDR Contact: 01/09/2012 Data Release Frequency: No Update Planned

#### LUST REG 8: Leaking Underground Storage Tanks

California Regional Water Quality Control Board Santa Ana Region (8). For more current information, please refer to the State Water Resources Control Board's LUST database.

Date of Government Version: 02/14/2005 Date Data Arrived at EDR: 02/15/2005 Date Made Active in Reports: 03/28/2005

Number of Days to Update: 41

Source: California Regional Water Quality Control Board Santa Ana Region (8)

Telephone: 909-782-4496 Last EDR Contact: 08/15/2011

Next Scheduled EDR Contact: 11/28/2011 Data Release Frequency: No Update Planned

### LUST REG 7: Leaking Underground Storage Tank Case Listing

Leaking Underground Storage Tank locations. Imperial, Riverside, San Diego, Santa Barbara counties.

Date of Government Version: 02/26/2004 Date Data Arrived at EDR: 02/26/2004 Date Made Active in Reports: 03/24/2004

Number of Days to Update: 27

Source: California Regional Water Quality Control Board Colorado River Basin Region (7)

Telephone: 760-776-8943 Last EDR Contact: 08/01/2011

Next Scheduled EDR Contact: 11/14/2011 Data Release Frequency: No Update Planned

LUST REG 6V: Leaking Underground Storage Tank Case Listing

Leaking Underground Storage Tank locations. Inyo, Kern, Los Angeles, Mono, San Bernardino counties.

Date of Government Version: 06/07/2005 Date Data Arrived at EDR: 06/07/2005 Date Made Active in Reports: 06/29/2005

Number of Days to Update: 22

Source: California Regional Water Quality Control Board Victorville Branch Office (6)

Source: California Regional Water Quality Control Board North Coast (1)

Telephone: 760-241-7365 Last EDR Contact: 09/12/2011

Next Scheduled EDR Contact: 12/26/2011 Data Release Frequency: No Update Planned

LUST REG 1: Active Toxic Site Investigation

Del Norte, Humboldt, Lake, Mendocino, Modoc, Siskiyou, Sonoma, Trinity counties. For more current information, please refer to the State Water Resources Control Board's LUST database.

Date of Government Version: 02/01/2001 Date Data Arrived at EDR: 02/28/2001 Date Made Active in Reports: 03/29/2001

Number of Days to Update: 29

Telephone: 707-570-3769 Last EDR Contact: 08/01/2011

Next Scheduled EDR Contact: 11/14/2011 Data Release Frequency: No Update Planned

LUST REG 2: Fuel Leak List

Leaking Underground Storage Tank locations. Alameda, Contra Costa, Marin, Napa, San Francisco, San Mateo, Santa Clara, Solano, Sonoma counties.

Date of Government Version: 09/30/2004 Date Data Arrived at EDR: 10/20/2004 Date Made Active in Reports: 11/19/2004

Number of Days to Update: 30

Source: California Regional Water Quality Control Board San Francisco Bay Region (2)

Telephone: 510-622-2433 Last EDR Contact: 09/19/2011

Next Scheduled EDR Contact: 01/02/2012 Data Release Frequency: No Update Planned

LUST: Leaking Underground Fuel Tank Report (GEOTRACKER)

Leaking Underground Storage Tank (LUST) Sites included in GeoTracker. GeoTracker is the Water Boards data management system for sites that impact, or have the potential to impact, water quality in California, with emphasis on groundwater.

Date of Government Version: 05/13/2020 Date Data Arrived at EDR: 05/13/2020 Date Made Active in Reports: 05/15/2020

Number of Days to Update: 2

Source: State Water Resources Control Board

Telephone: see region list Last EDR Contact: 06/09/2020

Next Scheduled EDR Contact: 09/21/2020 Data Release Frequency: Quarterly

LUST REG 6L: Leaking Underground Storage Tank Case Listing

For more current information, please refer to the State Water Resources Control Board's LUST database.

Date of Government Version: 09/09/2003 Date Data Arrived at EDR: 09/10/2003 Date Made Active in Reports: 10/07/2003

Number of Days to Update: 27

Source: California Regional Water Quality Control Board Lahontan Region (6)

Telephone: 530-542-5572 Last EDR Contact: 09/12/2011

Next Scheduled EDR Contact: 12/26/2011 Data Release Frequency: No Update Planned

INDIAN LUST R10: Leaking Underground Storage Tanks on Indian Land LUSTs on Indian land in Alaska, Idaho, Oregon and Washington.

Date of Government Version: 04/14/2020 Date Data Arrived at EDR: 05/20/2020 Date Made Active in Reports: 08/12/2020

Number of Days to Update: 84

Source: EPA Region 10 Telephone: 206-553-2857 Last EDR Contact: 07/24/2020

Next Scheduled EDR Contact: 11/02/2020 Data Release Frequency: Varies

INDIAN LUST R4: Leaking Underground Storage Tanks on Indian Land LUSTs on Indian land in Florida, Mississippi and North Carolina.

Date of Government Version: 04/14/2020 Date Data Arrived at EDR: 05/26/2020 Date Made Active in Reports: 08/12/2020

Number of Days to Update: 78

Source: EPA Region 4 Telephone: 404-562-8677 Last EDR Contact: 07/24/2020

Next Scheduled EDR Contact: 11/02/2020 Data Release Frequency: Varies

INDIAN LUST R5: Leaking Underground Storage Tanks on Indian Land

Leaking underground storage tanks located on Indian Land in Michigan, Minnesota and Wisconsin.

Date of Government Version: 04/14/2020 Date Data Arrived at EDR: 05/20/2020 Date Made Active in Reports: 08/12/2020

Number of Days to Update: 84

Source: EPA, Region 5 Telephone: 312-886-7439 Last EDR Contact: 07/24/2020

Next Scheduled EDR Contact: 11/02/2020 Data Release Frequency: Varies

INDIAN LUST R1: Leaking Underground Storage Tanks on Indian Land
A listing of leaking underground storage tank locations on Indian Land.

Date of Government Version: 04/29/2020 Date Data Arrived at EDR: 05/20/2020 Date Made Active in Reports: 08/12/2020

Number of Days to Update: 84

Source: EPA Region 1 Telephone: 617-918-1313 Last EDR Contact: 07/24/2020

Next Scheduled EDR Contact: 11/02/2020 Data Release Frequency: Varies

INDIAN LUST R6: Leaking Underground Storage Tanks on Indian Land LUSTs on Indian land in New Mexico and Oklahoma.

Date of Government Version: 04/08/2020 Date Data Arrived at EDR: 05/20/2020 Date Made Active in Reports: 08/12/2020

Number of Days to Update: 84

Source: EPA Region 6 Telephone: 214-665-6597 Last EDR Contact: 07/24/2020

Next Scheduled EDR Contact: 11/02/2020 Data Release Frequency: Varies

INDIAN LUST R7: Leaking Underground Storage Tanks on Indian Land LUSTs on Indian land in Iowa, Kansas, and Nebraska

Date of Government Version: 04/15/2020 Date Data Arrived at EDR: 05/20/2020 Date Made Active in Reports: 08/12/2020

Number of Days to Update: 84

Source: EPA Region 7 Telephone: 913-551-7003 Last EDR Contact: 07/24/2020

Next Scheduled EDR Contact: 11/02/2020 Data Release Frequency: Varies

INDIAN LUST R8: Leaking Underground Storage Tanks on Indian Land

LUSTs on Indian land in Colorado, Montana, North Dakota, South Dakota, Utah and Wyoming.

Date of Government Version: 04/14/2020 Date Data Arrived at EDR: 05/20/2020 Date Made Active in Reports: 08/12/2020

Number of Days to Update: 84

Source: EPA Region 8 Telephone: 303-312-6271 Last EDR Contact: 07/24/2020

Next Scheduled EDR Contact: 11/02/2020 Data Release Frequency: Varies

INDIAN LUST R9: Leaking Underground Storage Tanks on Indian Land LUSTs on Indian land in Arizona, California, New Mexico and Nevada

Date of Government Version: 04/08/2020 Date Data Arrived at EDR: 05/20/2020 Date Made Active in Reports: 08/12/2020

Number of Days to Update: 84

Source: Environmental Protection Agency Telephone: 415-972-3372 Last EDR Contact: 07/24/2020

Next Scheduled EDR Contact: 11/02/2020

Data Release Frequency: Varies

CPS-SLIC: Statewide SLIC Cases (GEOTRACKER)

Cleanup Program Sites (CPS; also known as Site Cleanups [SC] and formerly known as Spills, Leaks, Investigations, and Cleanups [SLIC] sites) included in GeoTracker. GeoTracker is the Water Boards data management system for sites that impact, or have the potential to impact, water quality in California, with emphasis on groundwater.

Date of Government Version: 05/13/2020 Date Data Arrived at EDR: 05/13/2020 Date Made Active in Reports: 05/14/2020

Number of Days to Update: 1

Source: State Water Resources Control Board

Telephone: 866-480-1028 Last EDR Contact: 06/09/2020

Next Scheduled EDR Contact: 09/21/2020 Data Release Frequency: Varies

SLIC REG 1: Active Toxic Site Investigations

The SLIC (Spills, Leaks, Investigations and Cleanup) program is designed to protect and restore water quality

from spills, leaks, and similar discharges.

Date of Government Version: 04/03/2003 Date Data Arrived at EDR: 04/07/2003 Date Made Active in Reports: 04/25/2003

Number of Days to Update: 18

Source: California Regional Water Quality Control Board, North Coast Region (1)

Telephone: 707-576-2220 Last EDR Contact: 08/01/2011

Next Scheduled EDR Contact: 11/14/2011 Data Release Frequency: No Update Planned

SLIC REG 2: Spills, Leaks, Investigation & Cleanup Cost Recovery Listing

The SLIC (Spills, Leaks, Investigations and Cleanup) program is designed to protect and restore water quality

from spills, leaks, and similar discharges.

Date of Government Version: 09/30/2004 Date Data Arrived at EDR: 10/20/2004 Date Made Active in Reports: 11/19/2004

Number of Days to Update: 30

Source: Regional Water Quality Control Board San Francisco Bay Region (2)

Telephone: 510-286-0457 Last EDR Contact: 09/19/2011

Next Scheduled EDR Contact: 01/02/2012 Data Release Frequency: No Update Planned

SLIC REG 3: Spills, Leaks, Investigation & Cleanup Cost Recovery Listing

The SLIC (Spills, Leaks, Investigations and Cleanup) program is designed to protect and restore water quality

from spills, leaks, and similar discharges.

Date of Government Version: 05/18/2006 Date Data Arrived at EDR: 05/18/2006 Date Made Active in Reports: 06/15/2006

Number of Days to Update: 28

Source: California Regional Water Quality Control Board Central Coast Region (3)

Telephone: 805-549-3147 Last EDR Contact: 07/18/2011

Next Scheduled EDR Contact: 10/31/2011 Data Release Frequency: No Update Planned

SLIC REG 4: Spills, Leaks, Investigation & Cleanup Cost Recovery Listing

The SLIC (Spills, Leaks, Investigations and Cleanup) program is designed to protect and restore water quality

from spills, leaks, and similar discharges.

Date of Government Version: 11/17/2004 Date Data Arrived at EDR: 11/18/2004 Date Made Active in Reports: 01/04/2005

Number of Days to Update: 47

Source: Region Water Quality Control Board Los Angeles Region (4)

Telephone: 213-576-6600 Last EDR Contact: 07/01/2011

Next Scheduled EDR Contact: 10/17/2011
Data Release Frequency: No Update Planned

SLIC REG 5: Spills, Leaks, Investigation & Cleanup Cost Recovery Listing

The SLIC (Spills, Leaks, Investigations and Cleanup) program is designed to protect and restore water quality

from spills, leaks, and similar discharges.

Date of Government Version: 04/01/2005 Date Data Arrived at EDR: 04/05/2005 Date Made Active in Reports: 04/21/2005

Number of Days to Update: 16

Source: Regional Water Quality Control Board Central Valley Region (5)

Telephone: 916-464-3291 Last EDR Contact: 09/12/2011

Next Scheduled EDR Contact: 12/26/2011 Data Release Frequency: No Update Planned

SLIC REG 6V: Spills, Leaks, Investigation & Cleanup Cost Recovery Listing

The SLIC (Spills, Leaks, Investigations and Cleanup) program is designed to protect and restore water quality

from spills, leaks, and similar discharges.

Date of Government Version: 05/24/2005 Date Data Arrived at EDR: 05/25/2005 Date Made Active in Reports: 06/16/2005

Number of Days to Update: 22

Source: Regional Water Quality Control Board, Victorville Branch

Telephone: 619-241-6583 Last EDR Contact: 08/15/2011

Next Scheduled EDR Contact: 11/28/2011 Data Release Frequency: No Update Planned

SLIC REG 6L: SLIC Sites

The SLIC (Spills, Leaks, Investigations and Cleanup) program is designed to protect and restore water quality

from spills, leaks, and similar discharges.

Date of Government Version: 09/07/2004 Date Data Arrived at EDR: 09/07/2004 Date Made Active in Reports: 10/12/2004

Number of Days to Update: 35

Source: California Regional Water Quality Control Board, Lahontan Region

Telephone: 530-542-5574 Last EDR Contact: 08/15/2011

Next Scheduled EDR Contact: 11/28/2011 Data Release Frequency: No Update Planned

SLIC REG 7: SLIC List

The SLIC (Spills, Leaks, Investigations and Cleanup) program is designed to protect and restore water quality

from spills, leaks, and similar discharges.

Date of Government Version: 11/24/2004 Date Data Arrived at EDR: 11/29/2004 Date Made Active in Reports: 01/04/2005

Number of Days to Update: 36

Source: California Regional Quality Control Board, Colorado River Basin Region

Telephone: 760-346-7491 Last EDR Contact: 08/01/2011

Next Scheduled EDR Contact: 11/14/2011 Data Release Frequency: No Update Planned

SLIC REG 8: Spills, Leaks, Investigation & Cleanup Cost Recovery Listing

The SLIC (Spills, Leaks, Investigations and Cleanup) program is designed to protect and restore water quality

from spills, leaks, and similar discharges.

Date of Government Version: 04/03/2008 Date Data Arrived at EDR: 04/03/2008 Date Made Active in Reports: 04/14/2008

Number of Days to Update: 11

Source: California Region Water Quality Control Board Santa Ana Region (8)

Telephone: 951-782-3298 Last EDR Contact: 09/12/2011

Next Scheduled EDR Contact: 12/26/2011
Data Release Frequency: No Update Planned

SLIC REG 9: Spills, Leaks, Investigation & Cleanup Cost Recovery Listing

The SLIC (Spills, Leaks, Investigations and Cleanup) program is designed to protect and restore water quality

from spills, leaks, and similar discharges.

Date of Government Version: 09/10/2007 Date Data Arrived at EDR: 09/11/2007 Date Made Active in Reports: 09/28/2007

Number of Days to Update: 17

Source: California Regional Water Quality Control Board San Diego Region (9)

Telephone: 858-467-2980 Last EDR Contact: 08/08/2011

Next Scheduled EDR Contact: 11/21/2011 Data Release Frequency: No Update Planned

### State and tribal registered storage tank lists

FEMA UST: Underground Storage Tank Listing

A listing of all FEMA owned underground storage tanks.

Date of Government Version: 02/01/2020 Date Data Arrived at EDR: 03/19/2020 Date Made Active in Reports: 06/09/2020

Number of Days to Update: 82

Source: FEMA

Telephone: 202-646-5797 Last EDR Contact: 07/06/2020

Next Scheduled EDR Contact: 10/19/2020

Data Release Frequency: Varies

UST: Active UST Facilities

Active UST facilities gathered from the local regulatory agencies

Date of Government Version: 03/09/2020 Date Data Arrived at EDR: 03/10/2020 Date Made Active in Reports: 05/20/2020

Number of Days to Update: 71

Source: SWRCB Telephone: 916-341-5851 Last EDR Contact: 06/09/2020

Next Scheduled EDR Contact: 09/21/2020 Data Release Frequency: Semi-Annually

MILITARY UST SITES: Military UST Sites (GEOTRACKER)

Military ust sites

Date of Government Version: 05/13/2020 Date Data Arrived at EDR: 05/13/2020 Date Made Active in Reports: 05/15/2020

Number of Days to Update: 2

Source: State Water Resources Control Board

Telephone: 866-480-1028 Last EDR Contact: 06/09/2020

Next Scheduled EDR Contact: 09/21/2020 Data Release Frequency: Varies

UST CLOSURE: Proposed Closure of Underground Storage Tank (UST) Cases

UST cases that are being considered for closure by either the State Water Resources Control Board or the Executive Director have been posted for a 60-day public comment period. UST Case Closures being proposed for consideration by the State Water Resources Control Board. These are primarily UST cases that meet closure criteria under the decisional framework in State Water Board Resolution No. 92-49 and other Board orders. UST Case Closures proposed for consideration by the Executive Director pursuant to State Water Board Resolution No. 2012-0061. These are cases that meet the criteria of the Low-Threat UST Case Closure Policy. UST Case Closure Review Denials and Approved Orders.

Date of Government Version: 03/09/2020 Date Data Arrived at EDR: 03/11/2020 Date Made Active in Reports: 05/26/2020

Number of Days to Update: 76

Source: State Water Resources Control Board

Telephone: 916-327-7844 Last EDR Contact: 06/09/2020

Next Scheduled EDR Contact: 09/21/2020

Data Release Frequency: Varies

AST: Aboveground Petroleum Storage Tank Facilities

A listing of aboveground storage tank petroleum storage tank locations.

Date of Government Version: 07/06/2016 Date Data Arrived at EDR: 07/12/2016 Date Made Active in Reports: 09/19/2016

Number of Days to Update: 69

Source: California Environmental Protection Agency

Telephone: 916-327-5092 Last EDR Contact: 06/10/2020

Next Scheduled EDR Contact: 09/28/2020

Data Release Frequency: Varies

INDIAN UST R7: Underground Storage Tanks on Indian Land

The Indian Underground Storage Tank (UST) database provides information about underground storage tanks on Indian land in EPA Region 7 (Iowa, Kansas, Missouri, Nebraska, and 9 Tribal Nations).

Date of Government Version: 04/03/2020 Date Data Arrived at EDR: 05/20/2020 Date Made Active in Reports: 08/12/2020

Number of Days to Update: 84

Source: EPA Region 7 Telephone: 913-551-7003 Last EDR Contact: 07/24/2020

Next Scheduled EDR Contact: 11/02/2020

Data Release Frequency: Varies

INDIAN UST R1: Underground Storage Tanks on Indian Land

The Indian Underground Storage Tank (UST) database provides information about underground storage tanks on Indian land in EPA Region 1 (Connecticut, Maine, Massachusetts, New Hampshire, Rhode Island, Vermont and ten Tribal Nations).

Date of Government Version: 04/29/2020 Date Data Arrived at EDR: 05/20/2020 Date Made Active in Reports: 08/12/2020

Number of Days to Update: 84

Source: EPA, Region 1 Telephone: 617-918-1313 Last EDR Contact: 07/24/2020

Next Scheduled EDR Contact: 11/02/2020 Data Release Frequency: Varies

INDIAN UST R5: Underground Storage Tanks on Indian Land

The Indian Underground Storage Tank (UST) database provides information about underground storage tanks on Indian land in EPA Region 5 (Michigan, Minnesota and Wisconsin and Tribal Nations).

Date of Government Version: 04/14/2020 Date Data Arrived at EDR: 05/20/2020 Date Made Active in Reports: 08/12/2020

Number of Days to Update: 84

Source: EPA Region 5 Telephone: 312-886-6136 Last EDR Contact: 07/24/2020

Next Scheduled EDR Contact: 11/02/2020 Data Release Frequency: Varies

INDIAN UST R4: Underground Storage Tanks on Indian Land

The Indian Underground Storage Tank (UST) database provides information about underground storage tanks on Indian land in EPA Region 4 (Alabama, Florida, Georgia, Kentucky, Mississippi, North Carolina, South Carolina, Tennessee and Tribal Nations)

Date of Government Version: 04/14/2020 Date Data Arrived at EDR: 05/26/2020 Date Made Active in Reports: 08/12/2020

Number of Days to Update: 78

Source: EPA Region 4 Telephone: 404-562-9424 Last EDR Contact: 07/24/2020

Next Scheduled EDR Contact: 11/02/2020 Data Release Frequency: Varies

INDIAN UST R9: Underground Storage Tanks on Indian Land

The Indian Underground Storage Tank (UST) database provides information about underground storage tanks on Indian land in EPA Region 9 (Arizona, California, Hawaii, Nevada, the Pacific Islands, and Tribal Nations).

Date of Government Version: 04/08/2020 Date Data Arrived at EDR: 05/20/2020 Date Made Active in Reports: 08/12/2020

Number of Days to Update: 84

Source: EPA Region 9 Telephone: 415-972-3368 Last EDR Contact: 07/23/2020

Next Scheduled EDR Contact: 11/01/2020 Data Release Frequency: Varies

INDIAN UST R10: Underground Storage Tanks on Indian Land

The Indian Underground Storage Tank (UST) database provides information about underground storage tanks on Indian land in EPA Region 10 (Alaska, Idaho, Oregon, Washington, and Tribal Nations).

Date of Government Version: 04/14/2020 Date Data Arrived at EDR: 05/20/2020 Date Made Active in Reports: 08/12/2020

Number of Days to Update: 84

Source: EPA Region 10 Telephone: 206-553-2857 Last EDR Contact: 07/24/2020

Next Scheduled EDR Contact: 11/02/2020

Data Release Frequency: Varies

INDIAN UST R6: Underground Storage Tanks on Indian Land

The Indian Underground Storage Tank (UST) database provides information about underground storage tanks on Indian land in EPA Region 6 (Louisiana, Arkansas, Oklahoma, New Mexico, Texas and 65 Tribes).

Date of Government Version: 04/08/2020 Date Data Arrived at EDR: 05/20/2020 Date Made Active in Reports: 08/12/2020

Number of Days to Update: 84

Source: EPA Region 6 Telephone: 214-665-7591 Last EDR Contact: 07/24/2020

Next Scheduled EDR Contact: 11/02/2020 Data Release Frequency: Varies

INDIAN UST R8: Underground Storage Tanks on Indian Land

The Indian Underground Storage Tank (UST) database provides information about underground storage tanks on Indian land in EPA Region 8 (Colorado, Montana, North Dakota, South Dakota, Utah, Wyoming and 27 Tribal Nations).

Date of Government Version: 04/14/2020 Date Data Arrived at EDR: 05/20/2020 Date Made Active in Reports: 08/13/2020

Number of Days to Update: 85

Source: EPA Region 8 Telephone: 303-312-6137 Last EDR Contact: 07/24/2020

Next Scheduled EDR Contact: 11/02/2020

Data Release Frequency: Varies

#### State and tribal voluntary cleanup sites

INDIAN VCP R7: Voluntary Cleanup Priority Lisitng

A listing of voluntary cleanup priority sites located on Indian Land located in Region 7.

Date of Government Version: 03/20/2008 Date Data Arrived at EDR: 04/22/2008 Date Made Active in Reports: 05/19/2008

Number of Days to Update: 27

Source: EPA, Region 7 Telephone: 913-551-7365 Last EDR Contact: 04/20/2009

Next Scheduled EDR Contact: 07/20/2009 Data Release Frequency: Varies

INDIAN VCP R1: Voluntary Cleanup Priority Listing

A listing of voluntary cleanup priority sites located on Indian Land located in Region 1.

Date of Government Version: 07/27/2015 Date Data Arrived at EDR: 09/29/2015 Date Made Active in Reports: 02/18/2016

Number of Days to Update: 142

Source: EPA, Region 1 Telephone: 617-918-1102 Last EDR Contact: 06/17/2020

Next Scheduled EDR Contact: 10/05/2020

Data Release Frequency: Varies

VCP: Voluntary Cleanup Program Properties

Contains low threat level properties with either confirmed or unconfirmed releases and the project proponents have request that DTSC oversee investigation and/or cleanup activities and have agreed to provide coverage for DTSC's costs.

Date of Government Version: 04/27/2020 Date Data Arrived at EDR: 04/28/2020 Date Made Active in Reports: 07/13/2020

Number of Days to Update: 76

Source: Department of Toxic Substances Control

Telephone: 916-323-3400 Last EDR Contact: 07/27/2020

Next Scheduled EDR Contact: 11/09/2020 Data Release Frequency: Quarterly

### State and tribal Brownfields sites

BROWNFIELDS: Considered Brownfieds Sites Listing

A listing of sites the SWRCB considers to be Brownfields since these are sites have come to them through the MOA Process.

Date of Government Version: 03/23/2020 Date Data Arrived at EDR: 03/24/2020 Date Made Active in Reports: 06/05/2020

Number of Days to Update: 73

Source: State Water Resources Control Board

Telephone: 916-323-7905 Last EDR Contact: 06/22/2020

Next Scheduled EDR Contact: 10/05/2020 Data Release Frequency: Quarterly

### ADDITIONAL ENVIRONMENTAL RECORDS

### Local Brownfield lists

US BROWNFIELDS: A Listing of Brownfields Sites

Brownfields are real property, the expansion, redevelopment, or reuse of which may be complicated by the presence or potential presence of a hazardous substance, pollutant, or contaminant. Cleaning up and reinvesting in these properties takes development pressures off of undeveloped, open land, and both improves and protects the environment. Assessment, Cleanup and Redevelopment Exchange System (ACRES) stores information reported by EPA Brownfields grant recipients on brownfields properties assessed or cleaned up with grant funding as well as information on Targeted Brownfields Assessments performed by EPA Regions. A listing of ACRES Brownfield sites is obtained from Cleanups in My Community. Cleanups in My Community provides information on Brownfields properties for which information is reported back to EPA, as well as areas served by Brownfields grant programs.

Date of Government Version: 06/01/2020 Date Data Arrived at EDR: 06/02/2020 Date Made Active in Reports: 06/09/2020

Number of Days to Update: 7

Source: Environmental Protection Agency

Telephone: 202-566-2777 Last EDR Contact: 06/02/2020

Next Scheduled EDR Contact: 09/28/2020 Data Release Frequency: Semi-Annually

### Local Lists of Landfill / Solid Waste Disposal Sites

WMUDS/SWAT: Waste Management Unit Database

Waste Management Unit Database System. WMUDS is used by the State Water Resources Control Board staff and the Regional Water Quality Control Boards for program tracking and inventory of waste management units. WMUDS is composed of the following databases: Facility Information, Scheduled Inspections Information, Waste Management Unit Information, SWAT Program Information, SWAT Report Summary Information, SWAT Report Summary Data, Chapter 15 (formerly Subchapter 15) Information, Chapter 15 Monitoring Parameters, TPCA Program Information, RCRA Program Information, Closure Information, and Interested Parties Information.

Date of Government Version: 04/01/2000 Date Data Arrived at EDR: 04/10/2000 Date Made Active in Reports: 05/10/2000

Number of Days to Update: 30

Source: State Water Resources Control Board

Telephone: 916-227-4448 Last EDR Contact: 07/21/2020

Next Scheduled EDR Contact: 11/09/2020 Data Release Frequency: No Update Planned

SWRCY: Recycler Database

A listing of recycling facilities in California.

Date of Government Version: 03/09/2020 Date Data Arrived at EDR: 03/10/2020 Date Made Active in Reports: 05/19/2020

Number of Days to Update: 70

Source: Department of Conservation

Telephone: 916-323-3836 Last EDR Contact: 06/09/2020

Next Scheduled EDR Contact: 09/21/2020 Data Release Frequency: Quarterly

HAULERS: Registered Waste Tire Haulers Listing A listing of registered waste tire haulers.

Date of Government Version: 05/28/2020 Date Data Arrived at EDR: 05/29/2020 Date Made Active in Reports: 08/12/2020

Number of Days to Update: 75

Source: Integrated Waste Management Board

Telephone: 916-341-6422 Last EDR Contact: 08/04/2020

Next Scheduled EDR Contact: 11/23/2020 Data Release Frequency: Varies

INDIAN ODI: Report on the Status of Open Dumps on Indian Lands

Location of open dumps on Indian land.

Date of Government Version: 12/31/1998 Date Data Arrived at EDR: 12/03/2007 Date Made Active in Reports: 01/24/2008

Number of Days to Update: 52

Source: Environmental Protection Agency

Telephone: 703-308-8245 Last EDR Contact: 07/21/2020

Next Scheduled EDR Contact: 11/09/2020

Data Release Frequency: Varies

ODI: Open Dump Inventory

An open dump is defined as a disposal facility that does not comply with one or more of the Part 257 or Part 258 Subtitle D Criteria.

Date of Government Version: 06/30/1985 Date Data Arrived at EDR: 08/09/2004 Date Made Active in Reports: 09/17/2004

Number of Days to Update: 39

Source: Environmental Protection Agency

Telephone: 800-424-9346 Last EDR Contact: 06/09/2004 Next Scheduled EDR Contact: N/A

Data Release Frequency: No Update Planned

DEBRIS REGION 9: Torres Martinez Reservation Illegal Dump Site Locations

A listing of illegal dump sites location on the Torres Martinez Indian Reservation located in eastern Riverside County and northern Imperial County, California.

Date of Government Version: 01/12/2009 Date Data Arrived at EDR: 05/07/2009 Date Made Active in Reports: 09/21/2009

Number of Days to Update: 137

Source: EPA, Region 9 Telephone: 415-947-4219 Last EDR Contact: 07/14/2020

Next Scheduled EDR Contact: 11/02/2020 Data Release Frequency: No Update Planned

IHS OPEN DUMPS: Open Dumps on Indian Land

A listing of all open dumps located on Indian Land in the United States

Date of Government Version: 04/01/2014 Date Data Arrived at EDR: 08/06/2014 Date Made Active in Reports: 01/29/2015

Telephone: 301-443-1452 Last EDR Contact: 07/31/2020

Next Scheduled EDR Contact: 11/09/2020 Number of Days to Update: 176 Data Release Frequency: Varies

#### Local Lists of Hazardous waste / Contaminated Sites

US HIST CDL: National Clandestine Laboratory Register

A listing of clandestine drug lab locations that have been removed from the DEAs National Clandestine Laboratory Register.

Date of Government Version: 03/18/2020 Date Data Arrived at EDR: 03/19/2020 Date Made Active in Reports: 06/09/2020

Source: Drug Enforcement Administration Telephone: 202-307-1000

Number of Days to Update: 82

Last EDR Contact: 05/18/2020

Next Scheduled EDR Contact: 09/07/2020 Data Release Frequency: No Update Planned

Source: Department of Health & Human Serivces, Indian Health Service

HIST CAL-SITES: Calsites Database

The Calsites database contains potential or confirmed hazardous substance release properties. In 1996, California EPA reevaluated and significantly reduced the number of sites in the Calsites database. No longer updated by the state agency. It has been replaced by ENVIROSTOR.

Date of Government Version: 08/08/2005 Date Data Arrived at EDR: 08/03/2006 Date Made Active in Reports: 08/24/2006 Source: Department of Toxic Substance Control

Telephone: 916-323-3400 Last EDR Contact: 02/23/2009

Number of Days to Update: 21

Next Scheduled EDR Contact: 05/25/2009 Data Release Frequency: No Update Planned

SCH: School Property Evaluation Program

This category contains proposed and existing school sites that are being evaluated by DTSC for possible hazardous materials contamination. In some cases, these properties may be listed in the CalSites category depending on the level of threat to public health and safety or the environment they pose.

Date of Government Version: 04/27/2020 Date Data Arrived at EDR: 04/28/2020

Source: Department of Toxic Substances Control

Date Made Active in Reports: 07/13/2020

Telephone: 916-323-3400 Last EDR Contact: 07/27/2020

Number of Days to Update: 76

Next Scheduled EDR Contact: 11/09/2020 Data Release Frequency: Quarterly

CDL: Clandestine Drug Labs

A listing of drug lab locations. Listing of a location in this database does not indicate that any illegal drug lab materials were or were not present there, and does not constitute a determination that the location either requires or does not require additional cleanup work.

Date of Government Version: 06/30/2019 Date Data Arrived at EDR: 05/28/2020

Source: Department of Toxic Substances Control

Date Made Active in Reports: 08/12/2020

Telephone: 916-255-6504 Last EDR Contact: 07/09/2020

Number of Days to Update: 76

Next Scheduled EDR Contact: 10/19/2020

Data Release Frequency: Varies

TOXIC PITS: Toxic Pits Cleanup Act Sites

Toxic PITS Cleanup Act Sites. TOXIC PITS identifies sites suspected of containing hazardous substances where cleanup has not yet been completed.

Last EDR Contact: 01/26/2009

Date of Government Version: 07/01/1995 Date Data Arrived at EDR: 08/30/1995

Source: State Water Resources Control Board Telephone: 916-227-4364

Date Made Active in Reports: 09/26/1995 Number of Days to Update: 27

Next Scheduled EDR Contact: 04/27/2009 Data Release Frequency: No Update Planned

#### CERS HAZ WASTE: CERS HAZ WASTE

List of sites in the California Environmental Protection Agency (CalEPA) Regulated Site Portal which fall under the Hazardous Chemical Management, Hazardous Waste Onsite Treatment, Household Hazardous Waste Collection, Hazardous Waste Generator, and RCRA LQ HW Generator programs.

Date of Government Version: 04/20/2020
Date Data Arrived at EDR: 04/21/2020
Date Made Active in Reports: 07/13/2020

Number of Days to Update: 83

Source: CalEPA Telephone: 916-323-2514 Last EDR Contact: 07/21/2020

Next Scheduled EDR Contact: 11/02/2020 Data Release Frequency: Quarterly

#### US CDL: Clandestine Drug Labs

A listing of clandestine drug lab locations. The U.S. Department of Justice ("the Department") provides this web site as a public service. It contains addresses of some locations where law enforcement agencies reported they found chemicals or other items that indicated the presence of either clandestine drug laboratories or dumpsites. In most cases, the source of the entries is not the Department, and the Department has not verified the entry and does not guarantee its accuracy. Members of the public must verify the accuracy of all entries by, for example, contacting local law enforcement and local health departments.

Date of Government Version: 03/18/2020 Date Data Arrived at EDR: 03/19/2020 Date Made Active in Reports: 06/09/2020

Number of Days to Update: 82

Source: Drug Enforcement Administration

Telephone: 202-307-1000 Last EDR Contact: 05/18/2020

Next Scheduled EDR Contact: 09/07/2020 Data Release Frequency: Quarterly

### PFAS: PFAS Contamination Site Location Listing

A listing of PFAS contaminated sites included in the GeoTracker database.

Date of Government Version: 03/09/2020 Date Data Arrived at EDR: 03/10/2020 Date Made Active in Reports: 05/19/2020

Number of Days to Update: 70

Source: State Water Resources Control Board

Telephone: 866-480-1028 Last EDR Contact: 06/09/2020

Next Scheduled EDR Contact: 09/21/2020 Data Release Frequency: Varies

### Local Lists of Registered Storage Tanks

# SWEEPS UST: SWEEPS UST Listing

Statewide Environmental Evaluation and Planning System. This underground storage tank listing was updated and maintained by a company contacted by the SWRCB in the early 1990's. The listing is no longer updated or maintained. The local agency is the contact for more information on a site on the SWEEPS list.

Date of Government Version: 06/01/1994 Date Data Arrived at EDR: 07/07/2005 Date Made Active in Reports: 08/11/2005

Number of Days to Update: 35

Source: State Water Resources Control Board

Telephone: N/A

Last EDR Contact: 06/03/2005 Next Scheduled EDR Contact: N/A

Data Release Frequency: No Update Planned

# UST MENDOCINO: Mendocino County UST Database

A listing of underground storage tank locations in Mendocino County.

Date of Government Version: 05/20/2020 Date Data Arrived at EDR: 05/20/2020 Date Made Active in Reports: 08/06/2020

Number of Days to Update: 78

Source: Department of Public Health

Telephone: 707-463-4466 Last EDR Contact: 05/15/2020

Next Scheduled EDR Contact: 09/07/2020 Data Release Frequency: Annually

#### HIST UST: Hazardous Substance Storage Container Database

The Hazardous Substance Storage Container Database is a historical listing of UST sites. Refer to local/county source for current data.

Date of Government Version: 10/15/1990 Date Data Arrived at EDR: 01/25/1991 Date Made Active in Reports: 02/12/1991

Number of Days to Update: 18

Source: State Water Resources Control Board

Telephone: 916-341-5851 Last EDR Contact: 07/26/2001 Next Scheduled EDR Contact: N/A

Data Release Frequency: No Update Planned

SAN FRANCISCO AST: Aboveground Storage Tank Site Listing

Aboveground storage tank sites

Date of Government Version: 05/04/2020 Date Data Arrived at EDR: 05/06/2020 Date Made Active in Reports: 07/17/2020

Number of Days to Update: 72

Source: San Francisco County Department of Public Health

Telephone: 415-252-3896 Last EDR Contact: 07/28/2020

Next Scheduled EDR Contact: 11/16/2020 Data Release Frequency: Varies

CERS TANKS: California Environmental Reporting System (CERS) Tanks

List of sites in the California Environmental Protection Agency (CalEPA) Regulated Site Portal which fall under the Aboveground Petroleum Storage and Underground Storage Tank regulatory programs.

Date of Government Version: 04/20/2020 Date Data Arrived at EDR: 04/21/2020 Date Made Active in Reports: 07/09/2020

Number of Days to Update: 79

Source: California Environmental Protection Agency

Telephone: 916-323-2514 Last EDR Contact: 07/21/2020

Next Scheduled EDR Contact: 11/02/2020 Data Release Frequency: Quarterly

CA FID UST: Facility Inventory Database

The Facility Inventory Database (FID) contains a historical listing of active and inactive underground storage tank locations from the State Water Resource Control Board. Refer to local/county source for current data.

Date of Government Version: 10/31/1994 Date Data Arrived at EDR: 09/05/1995 Date Made Active in Reports: 09/29/1995

Number of Days to Update: 24

Source: California Environmental Protection Agency

Telephone: 916-341-5851 Last EDR Contact: 12/28/1998 Next Scheduled EDR Contact: N/A

Data Release Frequency: No Update Planned

### Local Land Records

LIENS: Environmental Liens Listing

A listing of property locations with environmental liens for California where DTSC is a lien holder.

Date of Government Version: 05/28/2020 Date Data Arrived at EDR: 05/29/2020 Date Made Active in Reports: 08/12/2020

Number of Days to Update: 75

Source: Department of Toxic Substances Control

Telephone: 916-323-3400 Last EDR Contact: 05/27/2020

Next Scheduled EDR Contact: 09/14/2020

Data Release Frequency: Varies

LIENS 2: CERCLA Lien Information

A Federal CERCLA ('Superfund') lien can exist by operation of law at any site or property at which EPA has spent Superfund monies. These monies are spent to investigate and address releases and threatened releases of contamination. CERCLIS provides information as to the identity of these sites and properties.

Date of Government Version: 04/27/2020 Date Data Arrived at EDR: 05/06/2020 Date Made Active in Reports: 05/28/2020

Number of Days to Update: 22

Source: Environmental Protection Agency

Telephone: 202-564-6023 Last EDR Contact: 08/03/2020

Next Scheduled EDR Contact: 10/12/2020 Data Release Frequency: Semi-Annually

**DEED:** Deed Restriction Listing

Site Mitigation and Brownfields Reuse Program Facility Sites with Deed Restrictions & Hazardous Waste Management Program Facility Sites with Deed / Land Use Restriction. The DTSC Site Mitigation and Brownfields Reuse Program (SMBRP) list includes sites cleaned up under the program's oversight and generally does not include current or former hazardous waste facilities that required a hazardous waste facility permit. The list represents deed restrictions that are active. Some sites have multiple deed restrictions. The DTSC Hazardous Waste Management Program (HWMP) has developed a list of current or former hazardous waste facilities that have a recorded land use restriction at the local county recorder's office. The land use restrictions on this list were required by the DTSC HWMP as a result of the presence of hazardous substances that remain on site after the facility (or part of the facility) has been closed or cleaned up. The types of land use restriction include deed notice, deed restriction, or a land use restriction that binds current and future owners.

Date of Government Version: 03/02/2020 Date Data Arrived at EDR: 03/03/2020 Date Made Active in Reports: 05/13/2020

Number of Days to Update: 71

Source: DTSC and SWRCB Telephone: 916-323-3400 Last EDR Contact: 06/02/2020

Next Scheduled EDR Contact: 09/14/2020 Data Release Frequency: Semi-Annually

### Records of Emergency Release Reports

HMIRS: Hazardous Materials Information Reporting System

Hazardous Materials Incident Report System. HMIRS contains hazardous material spill incidents reported to DOT.

Date of Government Version: 02/27/2020 Date Data Arrived at EDR: 03/24/2020 Date Made Active in Reports: 06/18/2020

Number of Days to Update: 86

Source: U.S. Department of Transportation

Telephone: 202-366-4555 Last EDR Contact: 06/23/2020

Next Scheduled EDR Contact: 10/05/2020 Data Release Frequency: Quarterly

CHMIRS: California Hazardous Material Incident Report System

California Hazardous Material Incident Reporting System. CHMIRS contains information on reported hazardous material incidents (accidental releases or spills).

Date of Government Version: 03/31/2020 Date Data Arrived at EDR: 04/21/2020 Date Made Active in Reports: 07/09/2020

Number of Days to Update: 79

Source: Office of Emergency Services

Telephone: 916-845-8400 Last EDR Contact: 07/21/2020

Next Scheduled EDR Contact: 11/02/2020 Data Release Frequency: Semi-Annually

LDS: Land Disposal Sites Listing (GEOTRACKER)

Land Disposal sites (Landfills) included in GeoTracker. GeoTracker is the Water Boards data management system for sites that impact, or have the potential to impact, water quality in California, with emphasis on groundwater.

Date of Government Version: 05/13/2020 Date Data Arrived at EDR: 05/13/2020 Date Made Active in Reports: 05/14/2020

Number of Days to Update: 1

Source: State Water Qualilty Control Board

Telephone: 866-480-1028 Last EDR Contact: 06/09/2020

Next Scheduled EDR Contact: 09/21/2020 Data Release Frequency: Quarterly

MCS: Military Cleanup Sites Listing (GEOTRACKER)

Military sites (consisting of: Military UST sites; Military Privatized sites; and Military Cleanup sites [formerly known as DoD non UST]) included in GeoTracker. GeoTracker is the Water Boards data management system for sites that impact, or have the potential to impact, water quality in California, with emphasis on groundwater.

Date of Government Version: 05/13/2020 Date Data Arrived at EDR: 05/13/2020 Date Made Active in Reports: 05/15/2020

Number of Days to Update: 2

Source: State Water Resources Control Board

Telephone: 866-480-1028 Last EDR Contact: 06/09/2020

Next Scheduled EDR Contact: 09/21/2020 Data Release Frequency: Quarterly

#### SPILLS 90: SPILLS90 data from FirstSearch

Spills 90 includes those spill and release records available exclusively from FirstSearch databases. Typically, they may include chemical, oil and/or hazardous substance spills recorded after 1990. Duplicate records that are already included in EDR incident and release records are not included in Spills 90.

Date of Government Version: 06/06/2012 Date Data Arrived at EDR: 01/03/2013 Date Made Active in Reports: 02/22/2013

Number of Days to Update: 50

Source: FirstSearch Telephone: N/A

Last EDR Contact: 01/03/2013 Next Scheduled EDR Contact: N/A

Data Release Frequency: No Update Planned

#### Other Ascertainable Records

### RCRA NonGen / NLR: RCRA - Non Generators / No Longer Regulated

RCRAInfo is EPA's comprehensive information system, providing access to data supporting the Resource Conservation and Recovery Act (RCRA) of 1976 and the Hazardous and Solid Waste Amendments (HSWA) of 1984. The database includes selective information on sites which generate, transport, store, treat and/or dispose of hazardous waste as defined by the Resource Conservation and Recovery Act (RCRA). Non-Generators do not presently generate hazardous waste.

Date of Government Version: 03/23/2020 Date Data Arrived at EDR: 03/25/2020 Date Made Active in Reports: 05/21/2020

Number of Days to Update: 57

Source: Environmental Protection Agency

Telephone: (415) 495-8895 Last EDR Contact: 06/22/2020

Next Scheduled EDR Contact: 10/05/2020 Data Release Frequency: Quarterly

### FUDS: Formerly Used Defense Sites

The listing includes locations of Formerly Used Defense Sites properties where the US Army Corps of Engineers is actively working or will take necessary cleanup actions.

Date of Government Version: 05/13/2020 Date Data Arrived at EDR: 05/18/2020 Date Made Active in Reports: 08/12/2020

Number of Days to Update: 86

Source: U.S. Army Corps of Engineers

Telephone: 202-528-4285 Last EDR Contact: 08/13/2020

Next Scheduled EDR Contact: 11/30/2020 Data Release Frequency: Varies

# DOD: Department of Defense Sites

This data set consists of federally owned or administered lands, administered by the Department of Defense, that have any area equal to or greater than 640 acres of the United States, Puerto Rico, and the U.S. Virgin Islands.

Date of Government Version: 12/31/2005 Date Data Arrived at EDR: 11/10/2006 Date Made Active in Reports: 01/11/2007

Number of Days to Update: 62

Source: USGS

Telephone: 888-275-8747 Last EDR Contact: 07/09/2020

Next Scheduled EDR Contact: 10/19/2020 Data Release Frequency: Semi-Annually

### FEDLAND: Federal and Indian Lands

Federally and Indian administrated lands of the United States. Lands included are administrated by: Army Corps of Engineers, Bureau of Reclamation, National Wild and Scenic River, National Wildlife Refuge, Public Domain Land, Wilderness, Wilderness Study Area, Wildlife Management Area, Bureau of Indian Affairs, Bureau of Land Management, Department of Justice, Forest Service, Fish and Wildlife Service, National Park Service.

Date of Government Version: 04/02/2018 Date Data Arrived at EDR: 04/11/2018 Date Made Active in Reports: 11/06/2019

Number of Days to Update: 574

Source: U.S. Geological Survey Telephone: 888-275-8747 Last EDR Contact: 07/06/2020

Next Scheduled EDR Contact: 10/19/2020

Data Release Frequency: N/A

### SCRD DRYCLEANERS: State Coalition for Remediation of Drycleaners Listing

The State Coalition for Remediation of Drycleaners was established in 1998, with support from the U.S. EPA Office of Superfund Remediation and Technology Innovation. It is comprised of representatives of states with established drycleaner remediation programs. Currently the member states are Alabama, Connecticut, Florida, Illinois, Kansas, Minnesota, Missouri, North Carolina, Oregon, South Carolina, Tennessee, Texas, and Wisconsin.

Date of Government Version: 01/01/2017 Date Data Arrived at EDR: 02/03/2017 Date Made Active in Reports: 04/07/2017

Number of Days to Update: 63

Source: Environmental Protection Agency

Telephone: 615-532-8599 Last EDR Contact: 08/05/2020

Next Scheduled EDR Contact: 11/23/2020 Data Release Frequency: Varies

### US FIN ASSUR: Financial Assurance Information

All owners and operators of facilities that treat, store, or dispose of hazardous waste are required to provide proof that they will have sufficient funds to pay for the clean up, closure, and post-closure care of their facilities.

Date of Government Version: 03/23/2020 Date Data Arrived at EDR: 03/24/2020 Date Made Active in Reports: 06/18/2020

Number of Days to Update: 86

Source: Environmental Protection Agency

Telephone: 202-566-1917 Last EDR Contact: 06/22/2020

Next Scheduled EDR Contact: 10/05/2020 Data Release Frequency: Quarterly

#### EPA WATCH LIST: EPA WATCH LIST

EPA maintains a "Watch List" to facilitate dialogue between EPA, state and local environmental agencies on enforcement matters relating to facilities with alleged violations identified as either significant or high priority. Being on the Watch List does not mean that the facility has actually violated the law only that an investigation by EPA or a state or local environmental agency has led those organizations to allege that an unproven violation has in fact occurred. Being on the Watch List does not represent a higher level of concern regarding the alleged violations that were detected, but instead indicates cases requiring additional dialogue between EPA, state and local agencies - primarily because of the length of time the alleged violation has gone unaddressed or unresolved.

Date of Government Version: 08/30/2013 Date Data Arrived at EDR: 03/21/2014 Date Made Active in Reports: 06/17/2014

Number of Days to Update: 88

Source: Environmental Protection Agency

Telephone: 617-520-3000 Last EDR Contact: 07/31/2020

Next Scheduled EDR Contact: 11/16/2020 Data Release Frequency: Quarterly

# 2020 COR ACTION: 2020 Corrective Action Program List

The EPA has set ambitious goals for the RCRA Corrective Action program by creating the 2020 Corrective Action Universe. This RCRA cleanup baseline includes facilities expected to need corrective action. The 2020 universe contains a wide variety of sites. Some properties are heavily contaminated while others were contaminated but have since been cleaned up. Still others have not been fully investigated yet, and may require little or no remediation. Inclusion in the 2020 Universe does not necessarily imply failure on the part of a facility to meet its RCRA obligations.

Date of Government Version: 09/30/2017 Date Data Arrived at EDR: 05/08/2018 Date Made Active in Reports: 07/20/2018

Number of Days to Update: 73

Source: Environmental Protection Agency

Telephone: 703-308-4044 Last EDR Contact: 08/06/2020

Next Scheduled EDR Contact: 11/16/2020

Data Release Frequency: Varies

### TSCA: Toxic Substances Control Act

Toxic Substances Control Act. TSCA identifies manufacturers and importers of chemical substances included on the TSCA Chemical Substance Inventory list. It includes data on the production volume of these substances by plant site.

Date of Government Version: 12/31/2016 Date Data Arrived at EDR: 06/21/2017 Date Made Active in Reports: 01/05/2018

Number of Days to Update: 198

Source: EPA

Telephone: 202-260-5521 Last EDR Contact: 06/17/2020

Next Scheduled EDR Contact: 09/28/2020 Data Release Frequency: Every 4 Years

## TRIS: Toxic Chemical Release Inventory System

Toxic Release Inventory System. TRIS identifies facilities which release toxic chemicals to the air, water and land in reportable quantities under SARA Title III Section 313.

Date of Government Version: 12/31/2018 Date Data Arrived at EDR: 02/05/2020 Date Made Active in Reports: 04/24/2020

Number of Days to Update: 79

Source: EPA

Telephone: 202-566-0250 Last EDR Contact: 05/21/2020

Next Scheduled EDR Contact: 08/31/2020 Data Release Frequency: Annually

SSTS: Section 7 Tracking Systems

Section 7 of the Federal Insecticide, Fungicide and Rodenticide Act, as amended (92 Stat. 829) requires all registered pesticide-producing establishments to submit a report to the Environmental Protection Agency by March 1st each year. Each establishment must report the types and amounts of pesticides, active ingredients and devices being produced, and those having been produced and sold or distributed in the past year.

Date of Government Version: 03/01/2020 Date Data Arrived at EDR: 04/21/2020 Date Made Active in Reports: 07/15/2020

Number of Days to Update: 85

Source: EPA

Telephone: 202-564-4203 Last EDR Contact: 07/21/2020

Next Scheduled EDR Contact: 11/02/2020 Data Release Frequency: Annually

ROD: Records Of Decision

Record of Decision. ROD documents mandate a permanent remedy at an NPL (Superfund) site containing technical and health information to aid in the cleanup.

Date of Government Version: 04/27/2020 Date Data Arrived at EDR: 05/06/2020 Date Made Active in Reports: 05/28/2020

Number of Days to Update: 22

Source: EPA

Telephone: 703-416-0223 Last EDR Contact: 08/03/2020

Next Scheduled EDR Contact: 09/14/2020 Data Release Frequency: Annually

RMP: Risk Management Plans

When Congress passed the Clean Air Act Amendments of 1990, it required EPA to publish regulations and guidance for chemical accident prevention at facilities using extremely hazardous substances. The Risk Management Program Rule (RMP Rule) was written to implement Section 112(r) of these amendments. The rule, which built upon existing industry codes and standards, requires companies of all sizes that use certain flammable and toxic substances to develop a Risk Management Program, which includes a(n): Hazard assessment that details the potential effects of an accidental release, an accident history of the last five years, and an evaluation of worst-case and alternative accidental releases; Prevention program that includes safety precautions and maintenance, monitoring, and employee training measures; and Emergency response program that spells out emergency health care, employee training measures and procedures for informing the public and response agencies (e.g the fire department) should an accident occur.

Date of Government Version: 01/31/2020 Date Data Arrived at EDR: 05/13/2020 Date Made Active in Reports: 08/03/2020

Number of Days to Update: 82

Source: Environmental Protection Agency

Telephone: 202-564-8600 Last EDR Contact: 07/15/2020

Next Scheduled EDR Contact: 11/02/2020 Data Release Frequency: Varies

RAATS: RCRA Administrative Action Tracking System

RCRA Administration Action Tracking System. RAATS contains records based on enforcement actions issued under RCRA pertaining to major violators and includes administrative and civil actions brought by the EPA. For administration actions after September 30, 1995, data entry in the RAATS database was discontinued. EPA will retain a copy of the database for historical records. It was necessary to terminate RAATS because a decrease in agency resources made it impossible to continue to update the information contained in the database.

Date of Government Version: 04/17/1995 Date Data Arrived at EDR: 07/03/1995 Date Made Active in Reports: 08/07/1995

Number of Days to Update: 35

Source: EPA

Telephone: 202-564-4104 Last EDR Contact: 06/02/2008

Next Scheduled EDR Contact: 09/01/2008 Data Release Frequency: No Update Planned

PRP: Potentially Responsible Parties

A listing of verified Potentially Responsible Parties

Date of Government Version: 04/27/2020 Date Data Arrived at EDR: 05/06/2020 Date Made Active in Reports: 06/09/2020

Number of Days to Update: 34

Source: EPA

Telephone: 202-564-6023 Last EDR Contact: 08/03/2020

Next Scheduled EDR Contact: 11/16/2020 Data Release Frequency: Quarterly

PADS: PCB Activity Database System

PCB Activity Database. PADS Identifies generators, transporters, commercial storers and/or brokers and disposers of PCB's who are required to notify the EPA of such activities.

Date of Government Version: 10/09/2019 Date Data Arrived at EDR: 10/11/2019 Date Made Active in Reports: 12/20/2019

Number of Days to Update: 70

Source: EPA

Telephone: 202-566-0500 Last EDR Contact: 07/13/2020

Next Scheduled EDR Contact: 10/19/2020 Data Release Frequency: Annually

ICIS: Integrated Compliance Information System

The Integrated Compliance Information System (ICIS) supports the information needs of the national enforcement and compliance program as well as the unique needs of the National Pollutant Discharge Elimination System (NPDES) program.

Date of Government Version: 11/18/2016 Date Data Arrived at EDR: 11/23/2016 Date Made Active in Reports: 02/10/2017

Number of Days to Update: 79

Source: Environmental Protection Agency

Telephone: 202-564-2501 Last EDR Contact: 06/30/2020

Next Scheduled EDR Contact: 10/19/2020 Data Release Frequency: Quarterly

FTTS: FIFRA/ TSCA Tracking System - FIFRA (Federal Insecticide, Fungicide, & Rodenticide Act)/TSCA (Toxic Substances Control Act)

FTTS tracks administrative cases and pesticide enforcement actions and compliance activities related to FIFRA, TSCA and EPCRA (Emergency Planning and Community Right-to-Know Act). To maintain currency, EDR contacts the Agency on a quarterly basis.

Date of Government Version: 04/09/2009 Date Data Arrived at EDR: 04/16/2009 Date Made Active in Reports: 05/11/2009

Number of Days to Update: 25

Source: EPA/Office of Prevention, Pesticides and Toxic Substances

Telephone: 202-566-1667 Last EDR Contact: 08/18/2017

Next Scheduled EDR Contact: 12/04/2017 Data Release Frequency: No Update Planned

FTTS INSP: FIFRA/ TSCA Tracking System - FIFRA (Federal Insecticide, Fungicide, & Rodenticide Act)/TSCA (Toxic Substances Control Act) A listing of FIFRA/TSCA Tracking System (FTTS) inspections and enforcements.

Date of Government Version: 04/09/2009 Date Data Arrived at EDR: 04/16/2009 Date Made Active in Reports: 05/11/2009

Number of Days to Update: 25

Source: EPA

Telephone: 202-566-1667 Last EDR Contact: 08/18/2017

Next Scheduled EDR Contact: 12/04/2017 Data Release Frequency: No Update Planned

MLTS: Material Licensing Tracking System

MLTS is maintained by the Nuclear Regulatory Commission and contains a list of approximately 8,100 sites which possess or use radioactive materials and which are subject to NRC licensing requirements. To maintain currency, EDR contacts the Agency on a quarterly basis.

Date of Government Version: 10/25/2019 Date Data Arrived at EDR: 10/25/2019 Date Made Active in Reports: 01/15/2020

Number of Days to Update: 82

Source: Nuclear Regulatory Commission Telephone: 301-415-7169

Last EDR Contact: 07/20/2020 Next Scheduled EDR Contact: 11/02/2020

Data Release Frequency: Quarterly

COAL ASH DOE: Steam-Electric Plant Operation Data
A listing of power plants that store ash in surface ponds.

Date of Government Version: 12/31/2018 Date Data Arrived at EDR: 12/04/2019 Date Made Active in Reports: 01/15/2020

Number of Days to Update: 42

Source: Department of Energy Telephone: 202-586-8719 Last EDR Contact: 06/05/2020

Next Scheduled EDR Contact: 09/14/2020 Data Release Frequency: Varies

COAL ASH EPA: Coal Combustion Residues Surface Impoundments List

A listing of coal combustion residues surface impoundments with high hazard potential ratings.

Date of Government Version: 01/12/2017 Date Data Arrived at EDR: 03/05/2019 Date Made Active in Reports: 11/11/2019

Number of Days to Update: 251

Source: Environmental Protection Agency

Telephone: N/A

Last EDR Contact: 06/01/2020

Next Scheduled EDR Contact: 09/14/2020 Data Release Frequency: Varies

PCB TRANSFORMER: PCB Transformer Registration Database

The database of PCB transformer registrations that includes all PCB registration submittals.

Date of Government Version: 09/13/2019 Date Data Arrived at EDR: 11/06/2019 Date Made Active in Reports: 02/10/2020

Number of Days to Update: 96

Source: Environmental Protection Agency

Telephone: 202-566-0517 Last EDR Contact: 08/06/2020

Next Scheduled EDR Contact: 11/16/2020

Data Release Frequency: Varies

RADINFO: Radiation Information Database

The Radiation Information Database (RADINFO) contains information about facilities that are regulated by U.S. Environmental Protection Agency (EPA) regulations for radiation and radioactivity.

Date of Government Version: 07/01/2019 Date Data Arrived at EDR: 07/01/2019 Date Made Active in Reports: 09/23/2019

Number of Days to Update: 84

Source: Environmental Protection Agency

Telephone: 202-343-9775 Last EDR Contact: 06/24/2020

Next Scheduled EDR Contact: 10/12/2020 Data Release Frequency: Quarterly

HIST FTTS: FIFRA/TSCA Tracking System Administrative Case Listing

A complete administrative case listing from the FIFRA/TSCA Tracking System (FTTS) for all ten EPA regions. The information was obtained from the National Compliance Database (NCDB). NCDB supports the implementation of FIFRA (Federal Insecticide, Fungicide, and Rodenticide Act) and TSCA (Toxic Substances Control Act). Some EPA regions are now closing out records. Because of that, and the fact that some EPA regions are not providing EPA Headquarters with updated records, it was decided to create a HIST FTTS database. It included records that may not be included in the newer FTTS database updates. This database is no longer updated.

Date of Government Version: 10/19/2006 Date Data Arrived at EDR: 03/01/2007 Date Made Active in Reports: 04/10/2007

Number of Days to Update: 40

Source: Environmental Protection Agency

Telephone: 202-564-2501 Last EDR Contact: 12/17/2007

Next Scheduled EDR Contact: 03/17/2008

Data Release Frequency: No Update Planned

HIST FTTS INSP: FIFRA/TSCA Tracking System Inspection & Enforcement Case Listing

A complete inspection and enforcement case listing from the FIFRA/TSCA Tracking System (FTTS) for all ten EPA regions. The information was obtained from the National Compliance Database (NCDB). NCDB supports the implementation of FIFRA (Federal Insecticide, Fungicide, and Rodenticide Act) and TSCA (Toxic Substances Control Act). Some EPA regions are now closing out records. Because of that, and the fact that some EPA regions are not providing EPA Headquarters with updated records, it was decided to create a HIST FTTS database. It included records that may not be included in the newer FTTS database updates. This database is no longer updated.

Date of Government Version: 10/19/2006 Date Data Arrived at EDR: 03/01/2007 Date Made Active in Reports: 04/10/2007

Number of Days to Update: 40

Source: Environmental Protection Agency

Telephone: 202-564-2501 Last EDR Contact: 12/17/2008

Next Scheduled EDR Contact: 03/17/2008 Data Release Frequency: No Update Planned

DOT OPS: Incident and Accident Data

Department of Transporation, Office of Pipeline Safety Incident and Accident data.

Date of Government Version: 01/02/2020 Date Data Arrived at EDR: 01/28/2020 Date Made Active in Reports: 04/17/2020

Number of Days to Update: 80

Source: Department of Transporation, Office of Pipeline Safety

Telephone: 202-366-4595 Last EDR Contact: 07/27/2020

Next Scheduled EDR Contact: 11/09/2020 Data Release Frequency: Quarterly

CONSENT: Superfund (CERCLA) Consent Decrees

Major legal settlements that establish responsibility and standards for cleanup at NPL (Superfund) sites. Released periodically by United States District Courts after settlement by parties to litigation matters.

Date of Government Version: 06/30/2020 Date Data Arrived at EDR: 07/15/2020 Date Made Active in Reports: 07/21/2020

Number of Days to Update: 6

Source: Department of Justice, Consent Decree Library

Telephone: Varies

Last EDR Contact: 07/06/2020

Next Scheduled EDR Contact: 10/19/2020

Data Release Frequency: Varies

BRS: Biennial Reporting System

The Biennial Reporting System is a national system administered by the EPA that collects data on the generation and management of hazardous waste. BRS captures detailed data from two groups: Large Quantity Generators (LQG) and Treatment, Storage, and Disposal Facilities.

Date of Government Version: 12/31/2015 Date Data Arrived at EDR: 02/22/2017 Date Made Active in Reports: 09/28/2017

Number of Days to Update: 218

Source: EPA/NTIS Telephone: 800-424-9346 Last EDR Contact: 06/22/2020

Next Scheduled EDR Contact: 10/05/2020 Data Release Frequency: Biennially

INDIAN RESERV: Indian Reservations

This map layer portrays Indian administered lands of the United States that have any area equal to or greater than 640 acres.

Date of Government Version: 12/31/2014 Date Data Arrived at EDR: 07/14/2015 Date Made Active in Reports: 01/10/2017

Number of Days to Update: 546

Source: USGS

Telephone: 202-208-3710 Last EDR Contact: 07/07/2020

Next Scheduled EDR Contact: 10/19/2020 Data Release Frequency: Semi-Annually

FUSRAP: Formerly Utilized Sites Remedial Action Program

DOE established the Formerly Utilized Sites Remedial Action Program (FUSRAP) in 1974 to remediate sites where radioactive contamination remained from Manhattan Project and early U.S. Atomic Energy Commission (AEC) operations.

Date of Government Version: 08/08/2017 Date Data Arrived at EDR: 09/11/2018 Date Made Active in Reports: 09/14/2018

Number of Days to Update: 3

Source: Department of Energy Telephone: 202-586-3559 Last EDR Contact: 07/28/2020

Next Scheduled EDR Contact: 11/16/2020 Data Release Frequency: Varies

UMTRA: Uranium Mill Tailings Sites

Uranium ore was mined by private companies for federal government use in national defense programs. When the mills shut down, large piles of the sand-like material (mill tailings) remain after uranium has been extracted from the ore. Levels of human exposure to radioactive materials from the piles are low; however, in some cases tailings were used as construction materials before the potential health hazards of the tailings were recognized.

Date of Government Version: 08/30/2019 Date Data Arrived at EDR: 11/15/2019 Date Made Active in Reports: 01/28/2020

Number of Days to Update: 74

Source: Department of Energy Telephone: 505-845-0011 Last EDR Contact: 05/18/2020

Next Scheduled EDR Contact: 08/31/2020 Data Release Frequency: Varies

LEAD SMELTER 1: Lead Smelter Sites

A listing of former lead smelter site locations.

Date of Government Version: 04/27/2020 Date Data Arrived at EDR: 05/06/2020 Date Made Active in Reports: 05/28/2020

Number of Days to Update: 22

Source: Environmental Protection Agency

Telephone: 703-603-8787 Last EDR Contact: 08/03/2020

Next Scheduled EDR Contact: 10/12/2020 Data Release Frequency: Varies

LEAD SMELTER 2: Lead Smelter Sites

A list of several hundred sites in the U.S. where secondary lead smelting was done from 1931and 1964. These sites

may pose a threat to public health through ingestion or inhalation of contaminated soil or dust

Date of Government Version: 04/05/2001 Date Data Arrived at EDR: 10/27/2010 Date Made Active in Reports: 12/02/2010

Number of Days to Update: 36

Source: American Journal of Public Health

Telephone: 703-305-6451 Last EDR Contact: 12/02/2009 Next Scheduled EDR Contact: N/A

Data Release Frequency: No Update Planned

US AIRS (AFS): Aerometric Information Retrieval System Facility Subsystem (AFS)

The database is a sub-system of Aerometric Information Retrieval System (AIRS). AFS contains compliance data on air pollution point sources regulated by the U.S. EPA and/or state and local air regulatory agencies. This information comes from source reports by various stationary sources of air pollution, such as electric power plants, steel mills, factories, and universities, and provides information about the air pollutants they produce. Action, air program, air program pollutant, and general level plant data. It is used to track emissions and compliance data from industrial plants.

Date of Government Version: 10/12/2016 Date Data Arrived at EDR: 10/26/2016 Date Made Active in Reports: 02/03/2017

Number of Days to Update: 100

Source: EPA

Telephone: 202-564-2496 Last EDR Contact: 09/26/2017

Next Scheduled EDR Contact: 01/08/2018 Data Release Frequency: Annually

US AIRS MINOR: Air Facility System Data A listing of minor source facilities.

Date of Government Version: 10/12/2016 Date Data Arrived at EDR: 10/26/2016 Date Made Active in Reports: 02/03/2017

Number of Days to Update: 100

Source: EPA

Telephone: 202-564-2496 Last EDR Contact: 09/26/2017

Next Scheduled EDR Contact: 01/08/2018 Data Release Frequency: Annually

MINES VIOLATIONS: MSHA Violation Assessment Data

Mines violation and assessment information. Department of Labor, Mine Safety & Health Administration.

Date of Government Version: 05/28/2020 Date Data Arrived at EDR: 05/28/2020 Date Made Active in Reports: 08/13/2020

Number of Days to Update: 77

Source: DOL, Mine Safety & Health Admi

Telephone: 202-693-9424 Last EDR Contact: 05/27/2020

Next Scheduled EDR Contact: 09/14/2020 Data Release Frequency: Quarterly

US MINES: Mines Master Index File

Contains all mine identification numbers issued for mines active or opened since 1971. The data also includes violation information.

Date of Government Version: 05/01/2020 Date Data Arrived at EDR: 05/21/2020 Date Made Active in Reports: 08/13/2020

Number of Days to Update: 84

Source: Department of Labor, Mine Safety and Health Administration

Telephone: 303-231-5959 Last EDR Contact: 05/21/2020

Next Scheduled EDR Contact: 09/07/2020 Data Release Frequency: Semi-Annually

### US MINES 2: Ferrous and Nonferrous Metal Mines Database Listing

This map layer includes ferrous (ferrous metal mines are facilities that extract ferrous metals, such as iron ore or molybdenum) and nonferrous (Nonferrous metal mines are facilities that extract nonferrous metals, such as gold, silver, copper, zinc, and lead) metal mines in the United States.

Date of Government Version: 05/06/2020 Date Data Arrived at EDR: 05/27/2020 Date Made Active in Reports: 08/13/2020

Number of Days to Update: 78

Source: USGS

Telephone: 703-648-7709 Last EDR Contact: 05/27/2020

Next Scheduled EDR Contact: 09/07/2020 Data Release Frequency: Varies

#### US MINES 3: Active Mines & Mineral Plants Database Listing

Active Mines and Mineral Processing Plant operations for commodities monitored by the Minerals Information Team of the USGS.

Date of Government Version: 04/14/2011 Date Data Arrived at EDR: 06/08/2011 Date Made Active in Reports: 09/13/2011

Number of Days to Update: 97

Source: USGS

Telephone: 703-648-7709 Last EDR Contact: 05/21/2020

Next Scheduled EDR Contact: 09/07/2020

Data Release Frequency: Varies

#### ABANDONED MINES: Abandoned Mines

An inventory of land and water impacted by past mining (primarily coal mining) is maintained by OSMRE to provide information needed to implement the Surface Mining Control and Reclamation Act of 1977 (SMCRA). The inventory contains information on the location, type, and extent of AML impacts, as well as, information on the cost associated with the reclamation of those problems. The inventory is based upon field surveys by State, Tribal, and OSMRE program officials. It is dynamic to the extent that it is modified as new problems are identified and existing problems are reclaimed.

Date of Government Version: 03/05/2020 Date Data Arrived at EDR: 03/06/2020 Date Made Active in Reports: 05/29/2020

Number of Days to Update: 84

Source: Department of Interior Telephone: 202-208-2609 Last EDR Contact: 06/19/2020

Next Scheduled EDR Contact: 09/21/2020 Data Release Frequency: Quarterly

# FINDS: Facility Index System/Facility Registry System

Facility Index System. FINDS contains both facility information and 'pointers' to other sources that contain more detail. EDR includes the following FINDS databases in this report: PCS (Permit Compliance System), AIRS (Aerometric Information Retrieval System), DOCKET (Enforcement Docket used to manage and track information on civil judicial enforcement cases for all environmental statutes), FURS (Federal Underground Injection Control), C-DOCKET (Criminal Docket System used to track criminal enforcement actions for all environmental statutes), FFIS (Federal Facilities Information System), STATE (State Environmental Laws and Statutes), and PADS (PCB Activity Data System).

Date of Government Version: 02/03/2020 Date Data Arrived at EDR: 03/03/2020 Date Made Active in Reports: 05/28/2020

Number of Days to Update: 86

Source: EPA

Telephone: (415) 947-8000 Last EDR Contact: 06/02/2020

Next Scheduled EDR Contact: 09/14/2020 Data Release Frequency: Quarterly

## DOCKET HWC: Hazardous Waste Compliance Docket Listing

A complete list of the Federal Agency Hazardous Waste Compliance Docket Facilities.

Date of Government Version: 05/31/2018 Date Data Arrived at EDR: 07/26/2018 Date Made Active in Reports: 10/05/2018

Number of Days to Update: 71

Source: Environmental Protection Agency

Telephone: 202-564-0527 Last EDR Contact: 05/18/2020

Next Scheduled EDR Contact: 09/07/2020 Data Release Frequency: Varies

UXO: Unexploded Ordnance Sites

A listing of unexploded ordnance site locations

Date of Government Version: 12/31/2017 Date Data Arrived at EDR: 01/17/2019 Date Made Active in Reports: 04/01/2019

Number of Days to Update: 74

Source: Department of Defense Telephone: 703-704-1564 Last EDR Contact: 07/09/2020

Next Scheduled EDR Contact: 10/26/2020 Data Release Frequency: Varies

ECHO: Enforcement & Compliance History Information

ECHO provides integrated compliance and enforcement information for about 800,000 regulated facilities nationwide.

Date of Government Version: 04/04/2020 Date Data Arrived at EDR: 04/07/2020 Date Made Active in Reports: 06/26/2020

Number of Days to Update: 80

Source: Environmental Protection Agency

Telephone: 202-564-2280 Last EDR Contact: 07/02/2020

Next Scheduled EDR Contact: 10/19/2020 Data Release Frequency: Quarterly

FUELS PROGRAM: EPA Fuels Program Registered Listing

This listing includes facilities that are registered under the Part 80 (Code of Federal Regulations) EPA Fuels

Programs. All companies now are required to submit new and updated registrations.

Date of Government Version: 05/18/2020 Date Data Arrived at EDR: 05/19/2020 Date Made Active in Reports: 08/03/2020

Number of Days to Update: 76

Source: EPA Telephone: 800-385-6164 Last EDR Contact: 05/19/2020

Next Scheduled EDR Contact: 08/31/2020 Data Release Frequency: Quarterly

CA BOND EXP. PLAN: Bond Expenditure Plan

Department of Health Services developed a site-specific expenditure plan as the basis for an appropriation of

Hazardous Substance Cleanup Bond Act funds. It is not updated.

Date of Government Version: 01/01/1989 Date Data Arrived at EDR: 07/27/1994 Date Made Active in Reports: 08/02/1994

Number of Days to Update: 6

Source: Department of Health Services

Telephone: 916-255-2118 Last EDR Contact: 05/31/1994 Next Scheduled EDR Contact: N/A

Data Release Frequency: No Update Planned

CORTESE: "Cortese" Hazardous Waste & Substances Sites List

The sites for the list are designated by the State Water Resource Control Board (LUST), the Integrated Waste

Board (SWF/LS), and the Department of Toxic Substances Control (Cal-Sites).

Date of Government Version: 03/23/2020 Date Data Arrived at EDR: 03/24/2020 Date Made Active in Reports: 06/05/2020

Number of Days to Update: 73

Source: CAL EPA/Office of Emergency Information

Telephone: 916-323-3400 Last EDR Contact: 06/22/2020

Next Scheduled EDR Contact: 10/05/2020 Data Release Frequency: Quarterly

CUPA LIVERMORE-PLEASANTON: CUPA Facility Listing

list of facilities associated with the various CUPA programs in Livermore-Pleasanton

Date of Government Version: 05/01/2019 Date Data Arrived at EDR: 05/14/2019 Date Made Active in Reports: 07/17/2019

Number of Days to Update: 64

Source: Livermore-Pleasanton Fire Department

Telephone: 925-454-2361 Last EDR Contact: 05/15/2020

Next Scheduled EDR Contact: 08/24/2020 Data Release Frequency: Varies

CUPA SAN FRANCISCO CO: CUPA Facility Listing

Cupa facilities

Date of Government Version: 05/04/2020 Date Data Arrived at EDR: 05/06/2020 Date Made Active in Reports: 07/17/2020

Number of Days to Update: 72

Source: San Francisco County Department of Environmental Health

Telephone: 415-252-3896 Last EDR Contact: 07/28/2020

Next Scheduled EDR Contact: 11/16/2020 Data Release Frequency: Varies

DRYCLEAN SOUTH COAST: South Coast Air Quality Management District Drycleaner Listing

A listing of dry cleaners in the South Coast Air Quality Management District

Date of Government Version: 03/25/2020 Date Data Arrived at EDR: 03/26/2020 Date Made Active in Reports: 06/15/2020

Number of Days to Update: 81

Source: South Coast Air Quality Management District

Telephone: 909-396-3211 Last EDR Contact: 05/15/2020

Next Scheduled EDR Contact: 09/07/2020

Data Release Frequency: Varies

**DRYCLEANERS: Cleaner Facilities** 

A list of drycleaner related facilities that have EPA ID numbers. These are facilities with certain SIC codes: power laundries, family and commercial; garment pressing and cleaner's agents; linen supply; coin-operated laundries and cleaning; drycleaning plants, except rugs; carpet and upholster cleaning; industrial launderers; laundry and garment services.

Date of Government Version: 12/04/2019 Date Data Arrived at EDR: 01/29/2020 Date Made Active in Reports: 04/09/2020

Number of Days to Update: 71

Source: Department of Toxic Substance Control

Telephone: 916-327-4498 Last EDR Contact: 05/27/2020

Next Scheduled EDR Contact: 09/14/2020 Data Release Frequency: Annually

DRYCLEAN AVAQMD: Antelope Valley Air Quality Management District Drycleaner Listing

A listing of dry cleaners in the Antelope Valley Air Quality Management District.

Date of Government Version: 05/28/2020 Date Data Arrived at EDR: 05/29/2020 Date Made Active in Reports: 08/12/2020

Number of Days to Update: 75

Source: Antelope Valley Air Quality Management District

Telephone: 661-723-8070 Last EDR Contact: 05/27/2020

Next Scheduled EDR Contact: 09/14/2020 Data Release Frequency: Varies

EMI: Emissions Inventory Data

Toxics and criteria pollutant emissions data collected by the ARB and local air pollution agencies.

Date of Government Version: 12/31/2017 Date Data Arrived at EDR: 06/24/2019 Date Made Active in Reports: 08/22/2019

Number of Days to Update: 59

Source: California Air Resources Board

Telephone: 916-322-2990 Last EDR Contact: 06/16/2020

Next Scheduled EDR Contact: 09/28/2020

Data Release Frequency: Varies

**ENF: Enforcement Action Listing** 

A listing of Water Board Enforcement Actions. Formal is everything except Oral/Verbal Communication, Notice of Violation, Expedited Payment Letter, and Staff Enforcement Letter.

Date of Government Version: 04/03/2020 Date Data Arrived at EDR: 04/07/2020 Date Made Active in Reports: 04/15/2020

Number of Days to Update: 8

Source: State Water Resoruces Control Board

Telephone: 916-445-9379 Last EDR Contact: 07/21/2020

Next Scheduled EDR Contact: 11/02/2020

Data Release Frequency: Varies

Financial Assurance 1: Financial Assurance Information Listing

Financial Assurance information

Date of Government Version: 04/09/2020 Date Data Arrived at EDR: 04/10/2020 Date Made Active in Reports: 07/01/2020

Number of Days to Update: 82

Source: Department of Toxic Substances Control

Telephone: 916-255-3628 Last EDR Contact: 07/14/2020

Next Scheduled EDR Contact: 11/02/2020 Data Release Frequency: Varies

Financial Assurance 2: Financial Assurance Information Listing

A listing of financial assurance information for solid waste facilities. Financial assurance is intended to ensure that resources are available to pay for the cost of closure, post-closure care, and corrective measures if the owner or operator of a regulated facility is unable or unwilling to pay.

Date of Government Version: 05/14/2020 Date Data Arrived at EDR: 05/15/2020 Date Made Active in Reports: 07/27/2020

Number of Days to Update: 73

Source: California Integrated Waste Management Board

Telephone: 916-341-6066 Last EDR Contact: 08/04/2020

Next Scheduled EDR Contact: 11/23/2020 Data Release Frequency: Varies

HAZNET: Facility and Manifest Data

Facility and Manifest Data. The data is extracted from the copies of hazardous waste manifests received each year by the DTSC. The annual volume of manifests is typically 700,000 - 1,000,000 annually, representing approximately 350,000 - 500,000 shipments. Data are from the manifests submitted without correction, and therefore many contain some invalid values for data elements such as generator ID, TSD ID, waste category, and disposal method. This database begins with calendar year 1993.

Date of Government Version: 12/31/2019 Date Data Arrived at EDR: 04/15/2020 Date Made Active in Reports: 07/02/2020

Number of Days to Update: 78

Source: California Environmental Protection Agency

Telephone: 916-255-1136 Last EDR Contact: 07/06/2020

Next Scheduled EDR Contact: 10/19/2020 Data Release Frequency: Annually

ICE: ICE

Contains data pertaining to the Permitted Facilities with Inspections / Enforcements sites tracked in Envirostor.

Date of Government Version: 05/18/2020 Date Data Arrived at EDR: 05/19/2020 Date Made Active in Reports: 07/31/2020

Number of Days to Update: 73

Source: Department of Toxic Subsances Control

Telephone: 877-786-9427 Last EDR Contact: 05/18/2020

Next Scheduled EDR Contact: 08/31/2020 Data Release Frequency: Quarterly

HIST CORTESE: Hazardous Waste & Substance Site List

The sites for the list are designated by the State Water Resource Control Board [LUST], the Integrated Waste Board [SWF/LS], and the Department of Toxic Substances Control [CALSITES]. This listing is no longer updated by the state agency.

Date of Government Version: 04/01/2001 Date Data Arrived at EDR: 01/22/2009 Date Made Active in Reports: 04/08/2009

Number of Days to Update: 76

Source: Department of Toxic Substances Control

Telephone: 916-323-3400 Last EDR Contact: 01/22/2009 Next Scheduled EDR Contact: N/A

Data Release Frequency: No Update Planned

HWP: EnviroStor Permitted Facilities Listing

Detailed information on permitted hazardous waste facilities and corrective action ("cleanups") tracked in EnviroStor.

Date of Government Version: 05/18/2020 Date Data Arrived at EDR: 05/18/2020 Date Made Active in Reports: 07/31/2020

Number of Days to Update: 74

Source: Department of Toxic Substances Control

Telephone: 916-323-3400 Last EDR Contact: 05/18/2020

Next Scheduled EDR Contact: 08/31/2020 Data Release Frequency: Quarterly

HWT: Registered Hazardous Waste Transporter Database

A listing of hazardous waste transporters. In California, unless specifically exempted, it is unlawful for any person to transport hazardous wastes unless the person holds a valid registration issued by DTSC. A hazardous waste transporter registration is valid for one year and is assigned a unique registration number.

Date of Government Version: 04/06/2020 Date Data Arrived at EDR: 04/08/2020 Date Made Active in Reports: 06/26/2020

Number of Days to Update: 79

Source: Department of Toxic Substances Control

Telephone: 916-440-7145 Last EDR Contact: 07/07/2020

Next Scheduled EDR Contact: 10/19/2020 Data Release Frequency: Quarterly

MINES: Mines Site Location Listing

A listing of mine site locations from the Office of Mine Reclamation.

Date of Government Version: 03/09/2020 Date Data Arrived at EDR: 03/10/2020 Date Made Active in Reports: 05/19/2020

Number of Days to Update: 70

Source: Department of Conservation Telephone: 916-322-1080

Last EDR Contact: 06/09/2020

Next Scheduled EDR Contact: 09/21/2020 Data Release Frequency: Quarterly

MWMP: Medical Waste Management Program Listing

The Medical Waste Management Program (MWMP) ensures the proper handling and disposal of medical waste by permitting and inspecting medical waste Offsite Treatment Facilities (PDF) and Transfer Stations (PDF) throughout the

state. MWMP also oversees all Medical Waste Transporters.

Date of Government Version: 02/12/2020 Date Data Arrived at EDR: 03/03/2020 Date Made Active in Reports: 05/14/2020

Number of Days to Update: 72

Source: Department of Public Health

Telephone: 916-558-1784 Last EDR Contact: 06/02/2020

Next Scheduled EDR Contact: 09/14/2020

Data Release Frequency: Varies

NPDES: NPDES Permits Listing

A listing of NPDES permits, including stormwater.

Date of Government Version: 05/12/2020 Date Data Arrived at EDR: 05/12/2020 Date Made Active in Reports: 07/28/2020

Number of Days to Update: 77

Source: State Water Resources Control Board

Telephone: 916-445-9379 Last EDR Contact: 08/10/2020

Next Scheduled EDR Contact: 11/23/2020 Data Release Frequency: Quarterly

PEST LIC: Pesticide Regulation Licenses Listing

A listing of licenses and certificates issued by the Department of Pesticide Regulation. The DPR issues licenses and/or certificates to: Persons and businesses that apply or sell pesticides; Pest control dealers and brokers; Persons who advise on agricultural pesticide applications.

Date of Government Version: 03/02/2020 Date Data Arrived at EDR: 03/03/2020 Date Made Active in Reports: 05/14/2020

Number of Days to Update: 72

Source: Department of Pesticide Regulation

Telephone: 916-445-4038 Last EDR Contact: 06/02/2020

Next Scheduled EDR Contact: 09/14/2020 Data Release Frequency: Quarterly

PROC: Certified Processors Database A listing of certified processors.

> Date of Government Version: 03/09/2020 Date Data Arrived at EDR: 03/10/2020 Date Made Active in Reports: 05/19/2020

Number of Days to Update: 70

Source: Department of Conservation

Telephone: 916-323-3836 Last EDR Contact: 06/09/2020

Next Scheduled EDR Contact: 09/21/2020 Data Release Frequency: Quarterly

NOTIFY 65: Proposition 65 Records

Listings of all Proposition 65 incidents reported to counties by the State Water Resources Control Board and the Regional Water Quality Control Board. This database is no longer updated by the reporting agency.

Date of Government Version: 03/12/2020 Date Data Arrived at EDR: 03/13/2020 Date Made Active in Reports: 05/21/2020

Number of Days to Update: 69

Source: State Water Resources Control Board

Telephone: 916-445-3846 Last EDR Contact: 06/10/2020

Next Scheduled EDR Contact: 09/28/2020 Data Release Frequency: No Update Planned

UIC: UIC Listing

A listing of wells identified as underground injection wells, in the California Oil and Gas Wells database.

Date of Government Version: 03/09/2020 Date Data Arrived at EDR: 03/10/2020 Date Made Active in Reports: 05/19/2020

Number of Days to Update: 70

Source: Deaprtment of Conservation

Telephone: 916-445-2408 Last EDR Contact: 06/09/2020

Next Scheduled EDR Contact: 09/21/2020 Data Release Frequency: Varies

UIC GEO: Underground Injection Control Sites (GEOTRACKER)

Underground control injection sites

Date of Government Version: 05/13/2020 Date Data Arrived at EDR: 05/13/2020 Date Made Active in Reports: 05/15/2020

Number of Days to Update: 2

Source: State Water Resource Control Board

Telephone: 866-480-1028 Last EDR Contact: 06/09/2020

Next Scheduled EDR Contact: 09/21/2020

Data Release Frequency: Varies

WASTEWATER PITS: Oil Wastewater Pits Listing

Water officials discovered that oil producers have been dumping chemical-laden wastewater into hundreds of unlined pits that are operating without proper permits. Inspections completed by the Central Valley Regional Water Quality Control Board revealed the existence of previously unidentified waste sites. The water boards review found that more than one-third of the region's active disposal pits are operating without permission.

Date of Government Version: 11/19/2019 Date Data Arrived at EDR: 01/07/2020 Date Made Active in Reports: 03/09/2020

Number of Days to Update: 62

Source: RWQCB, Central Valley Region

Telephone: 559-445-5577 Last EDR Contact: 07/09/2020

Next Scheduled EDR Contact: 10/19/2020

Data Release Frequency: Varies

WDS: Waste Discharge System

Sites which have been issued waste discharge requirements.

Date of Government Version: 06/19/2007 Date Data Arrived at EDR: 06/20/2007 Date Made Active in Reports: 06/29/2007

Number of Days to Update: 9

Source: State Water Resources Control Board

Telephone: 916-341-5227 Last EDR Contact: 08/11/2020

Next Scheduled EDR Contact: 11/30/2020 Data Release Frequency: No Update Planned

WIP: Well Investigation Program Case List

Well Investigation Program case in the San Gabriel and San Fernando Valley area.

Date of Government Version: 07/03/2009 Date Data Arrived at EDR: 07/21/2009 Date Made Active in Reports: 08/03/2009

Number of Days to Update: 13

Source: Los Angeles Water Quality Control Board

Telephone: 213-576-6726 Last EDR Contact: 06/17/2020

Next Scheduled EDR Contact: 10/05/2020 Data Release Frequency: No Update Planned

MILITARY PRIV SITES: Military Privatized Sites (GEOTRACKER)

Military privatized sites

Date of Government Version: 05/13/2020 Date Data Arrived at EDR: 05/13/2020 Date Made Active in Reports: 05/15/2020

Number of Days to Update: 2

Source: State Water Resources Control Board

Telephone: 866-480-1028 Last EDR Contact: 06/09/2020

Next Scheduled EDR Contact: 09/21/2020

Data Release Frequency: Varies

PROJECT: Project Sites (GEOTRACKER)

Projects sites

Date of Government Version: 05/13/2020 Date Data Arrived at EDR: 05/13/2020 Date Made Active in Reports: 05/15/2020

Number of Days to Update: 2

Source: State Water Resources Control Board

Telephone: 866-480-1028 Last EDR Contact: 06/09/2020

Next Scheduled EDR Contact: 09/21/2020 Data Release Frequency: Varies

### WDR: Waste Discharge Requirements Listing

In general, the Waste Discharge Requirements (WDRs) Program (sometimes also referred to as the "Non Chapter 15 (Non 15) Program") regulates point discharges that are exempt pursuant to Subsection 20090 of Title 27 and not subject to the Federal Water Pollution Control Act. Exemptions from Title 27 may be granted for nine categories of discharges (e.g., sewage, wastewater, etc.) that meet, and continue to meet, the preconditions listed for each specific exemption. The scope of the WDRs Program also includes the discharge of wastes classified as inert, pursuant to section 20230 of Title 27.

Date of Government Version: 03/09/2020 Date Data Arrived at EDR: 03/10/2020 Date Made Active in Reports: 05/19/2020

Number of Days to Update: 70

Source: State Water Resources Control Board

Telephone: 916-341-5810 Last EDR Contact: 06/09/2020

Next Scheduled EDR Contact: 09/21/2020 Data Release Frequency: Quarterly

### CIWQS: California Integrated Water Quality System

The California Integrated Water Quality System (CIWQS) is a computer system used by the State and Regional Water Quality Control Boards to track information about places of environmental interest, manage permits and other orders, track inspections, and manage violations and enforcement activities.

Date of Government Version: 03/02/2020 Date Data Arrived at EDR: 03/03/2020 Date Made Active in Reports: 05/13/2020

Number of Days to Update: 71

Source: State Water Resources Control Board

Telephone: 866-794-4977 Last EDR Contact: 06/02/2020

Next Scheduled EDR Contact: 09/14/2020

Data Release Frequency: Varies

### CERS: CalEPA Regulated Site Portal Data

The CalEPA Regulated Site Portal database combines data about environmentally regulated sites and facilities in California into a single database. It combines data from a variety of state and federal databases, and provides an overview of regulated activities across the spectrum of environmental programs for any given location in California. These activities include hazardous materials and waste, state and federal cleanups, impacted ground and surface waters, and toxic materials

Date of Government Version: 04/20/2020 Date Data Arrived at EDR: 04/21/2020 Date Made Active in Reports: 07/13/2020

Number of Days to Update: 83

Source: California Environmental Protection Agency

Telephone: 916-323-2514 Last EDR Contact: 07/21/2020

Next Scheduled EDR Contact: 11/02/2020 Data Release Frequency: Varies

## NON-CASE INFO: Non-Case Information Sites (GEOTRACKER)

Non-Case Information sites

Date of Government Version: 05/13/2020 Date Data Arrived at EDR: 05/13/2020 Date Made Active in Reports: 05/15/2020

Number of Days to Update: 2

Source: State Water Resources Control Board

Telephone: 866-480-1028 Last EDR Contact: 06/09/2020

Next Scheduled EDR Contact: 09/21/2020 Data Release Frequency: Varies

## OTHER OIL GAS: Other Oil & Gas Projects Sites (GEOTRACKER)

Other Oil & Gas Projects sites

Date of Government Version: 05/13/2020 Date Data Arrived at EDR: 05/13/2020 Date Made Active in Reports: 05/15/2020

Number of Days to Update: 2

Source: State Water Resources Control Board

Telephone: 866-480-1028 Last EDR Contact: 06/09/2020

Next Scheduled EDR Contact: 09/21/2020

Data Release Frequency: Varies

PROD WATER PONDS: Produced Water Ponds Sites (GEOTRACKER)

Produced water ponds sites

Date of Government Version: 05/13/2020 Date Data Arrived at EDR: 05/13/2020 Date Made Active in Reports: 05/15/2020

Number of Days to Update: 2

Source: State Water Resources Control Board

Telephone: 866-480-1028 Last EDR Contact: 06/09/2020

Next Scheduled EDR Contact: 09/21/2020 Data Release Frequency: Varies

SAMPLING POINT: Sampling Point? Public Sites (GEOTRACKER)

Sampling point - public sites

Date of Government Version: 05/13/2020 Date Data Arrived at EDR: 05/13/2020 Date Made Active in Reports: 05/15/2020

Number of Days to Update: 2

Source: State Water Resources Control Board

Telephone: 866-480-1028 Last EDR Contact: 06/09/2020

Next Scheduled EDR Contact: 09/21/2020

Data Release Frequency: Varies

WELL STIM PROJ: Well Stimulation Project (GEOTRACKER)

Includes areas of groundwater monitoring plans, a depiction of the monitoring network, and the facilities, boundaries, and subsurface characteristics of the oilfield and the features (oil and gas wells, produced water ponds, UIC

wells, water supply wells, etc?) being monitored

Date of Government Version: 05/13/2020 Date Data Arrived at EDR: 05/13/2020 Date Made Active in Reports: 05/15/2020

Number of Days to Update: 2

Source: State Water Resources Control Board

Telephone: 866-480-1028 Last EDR Contact: 06/09/2020

Next Scheduled EDR Contact: 09/21/2020

Data Release Frequency: Varies

PCS: Permit Compliance System

PCS is a computerized management information system that contains data on National Pollutant Discharge Elimination System (NPDES) permit holding facilities. PCS tracks the permit, compliance, and enforcement status of NPDES facilities

Date of Government Version: 07/14/2011 Date Data Arrived at EDR: 08/05/2011 Date Made Active in Reports: 09/29/2011

Number of Days to Update: 55

Source: EPA, Office of Water Telephone: 202-564-2496 Last EDR Contact: 06/08/2020

Next Scheduled EDR Contact: 09/21/2020 Data Release Frequency: Semi-Annually

PCS INACTIVE: Listing of Inactive PCS Permits

An inactive permit is a facility that has shut down or is no longer discharging.

Date of Government Version: 11/05/2014 Date Data Arrived at EDR: 01/06/2015 Date Made Active in Reports: 05/06/2015

Number of Days to Update: 120

Source: EPA

Telephone: 202-564-2496 Last EDR Contact: 07/09/2020

Next Scheduled EDR Contact: 10/19/2020 Data Release Frequency: Semi-Annually

PCS ENF: Enforcement data

No description is available for this data

Date of Government Version: 12/31/2014 Date Data Arrived at EDR: 02/05/2015 Date Made Active in Reports: 03/06/2015

Number of Days to Update: 29

Source: EPA

Telephone: 202-564-2497 Last EDR Contact: 07/01/2020

Next Scheduled EDR Contact: 10/19/2020 Data Release Frequency: Varies

MINES MRDS: Mineral Resources Data System Mineral Resources Data System

Date of Government Version: 04/06/2018 Date Data Arrived at EDR: 10/21/2019 Date Made Active in Reports: 10/24/2019

Number of Days to Update: 3

Source: USGS

Telephone: 703-648-6533 Last EDR Contact: 05/21/2020

Next Scheduled EDR Contact: 09/07/2020 Data Release Frequency: Varies

HWTS: Hazardous Waste Tracking System

DTSC maintains the Hazardous Waste Tracking System that stores ID number information since the early 1980s and manifest data since 1993. The system collects both manifest copies from the generator and destination facility.

Date of Government Version: 04/08/2020
Date Data Arrived at EDR: 04/09/2020
Date Made Active in Reports: 07/01/2020

Number of Days to Update: 83

Source: Department of Toxic Substances Control

Telephone: 916-324-2444 Last EDR Contact: 08/02/2020

Next Scheduled EDR Contact: 10/18/2020

Data Release Frequency: Varies

## **EDR HIGH RISK HISTORICAL RECORDS**

### **EDR Exclusive Records**

EDR MGP: EDR Proprietary Manufactured Gas Plants

The EDR Proprietary Manufactured Gas Plant Database includes records of coal gas plants (manufactured gas plants) compiled by EDR's researchers. Manufactured gas sites were used in the United States from the 1800's to 1950's to produce a gas that could be distributed and used as fuel. These plants used whale oil, rosin, coal, or a mixture of coal, oil, and water that also produced a significant amount of waste. Many of the byproducts of the gas production, such as coal tar (oily waste containing volatile and non-volatile chemicals), sludges, oils and other compounds are potentially hazardous to human health and the environment. The byproduct from this process was frequently disposed of directly at the plant site and can remain or spread slowly, serving as a continuous source of soil and groundwater contamination.

Date of Government Version: N/A Date Data Arrived at EDR: N/A Date Made Active in Reports: N/A Number of Days to Update: N/A Source: EDR, Inc. Telephone: N/A Last EDR Contact: N/A

Next Scheduled EDR Contact: N/A

Data Release Frequency: No Update Planned

EDR Hist Auto: EDR Exclusive Historical Auto Stations

EDR has searched selected national collections of business directories and has collected listings of potential gas station/filling station/service station sites that were available to EDR researchers. EDR's review was limited to those categories of sources that might, in EDR's opinion, include gas station/filling station/service station establishments. The categories reviewed included, but were not limited to gas, gas station, gasoline station, filling station, auto, automobile repair, auto service station, service station, etc. This database falls within a category of information EDR classifies as "High Risk Historical Records", or HRHR. EDR's HRHR effort presents unique and sometimes proprietary data about past sites and operations that typically create environmental concerns, but may not show up in current government records searches.

Date of Government Version: N/A Date Data Arrived at EDR: N/A Date Made Active in Reports: N/A

Number of Days to Update: N/A

Source: EDR, Inc. Telephone: N/A Last EDR Contact: N/A

Next Scheduled EDR Contact: N/A Data Release Frequency: Varies

EDR Hist Cleaner: EDR Exclusive Historical Cleaners

EDR has searched selected national collections of business directories and has collected listings of potential dry cleaner sites that were available to EDR researchers. EDR's review was limited to those categories of sources that might, in EDR's opinion, include dry cleaning establishments. The categories reviewed included, but were not limited to dry cleaners, cleaners, laundry, laundromat, cleaning/laundry, wash & dry etc. This database falls within a category of information EDR classifies as "High Risk Historical Records", or HRHR. EDR's HRHR effort presents unique and sometimes proprietary data about past sites and operations that typically create environmental concerns, but may not show up in current government records searches.

Date of Government Version: N/A
Date Data Arrived at EDR: N/A
Date Made Active in Reports: N/A
Number of Days to Update: N/A

Source: EDR, Inc. Telephone: N/A Last EDR Contact: N/A

Next Scheduled EDR Contact: N/A Data Release Frequency: Varies

### **EDR RECOVERED GOVERNMENT ARCHIVES**

### **Exclusive Recovered Govt. Archives**

RGA LF: Recovered Government Archive Solid Waste Facilities List

The EDR Recovered Government Archive Landfill database provides a list of landfills derived from historical databases and includes many records that no longer appear in current government lists. Compiled from Records formerly available from the Department of Resources Recycling and Recovery in California.

Date of Government Version: N/A
Date Data Arrived at EDR: 07/01/2013
Date Made Active in Reports: 01/13/2014
Number of Days to Update: 196

Source: Department of Resources Recycling and Recovery Telephone: N/A

Last EDR Contact: 06/01/2012 Next Scheduled EDR Contact: N/A Data Release Frequency: Varies

RGA LUST: Recovered Government Archive Leaking Underground Storage Tank

The EDR Recovered Government Archive Leaking Underground Storage Tank database provides a list of LUST incidents derived from historical databases and includes many records that no longer appear in current government lists. Compiled from Records formerly available from the State Water Resources Control Board in California.

Date of Government Version: N/A
Date Data Arrived at EDR: 07/01/2013
Date Made Active in Reports: 12/30/2013
Number of Days to Update: 182

Source: State Water Resources Control Board

Telephone: N/A

Last EDR Contact: 06/01/2012 Next Scheduled EDR Contact: N/A Data Release Frequency: Varies

## **COUNTY RECORDS**

## ALAMEDA COUNTY:

CS ALAMEDA: Contaminated Sites

A listing of contaminated sites overseen by the Toxic Release Program (oil and groundwater contamination from chemical releases and spills) and the Leaking Underground Storage Tank Program (soil and ground water contamination from leaking petroleum USTs).

Date of Government Version: 01/09/2019 Date Data Arrived at EDR: 01/11/2019 Date Made Active in Reports: 03/05/2019

Source: Alameda County Environmental Health Services

Telephone: 510-567-6700 Last EDR Contact: 06/30/2020

Number of Days to Update: 53

Next Scheduled EDR Contact: 10/19/2020

Data Release Frequency: Semi-Annually

UST ALAMEDA: Underground Tanks

Underground storage tank sites located in Alameda county.

Date of Government Version: 06/30/2020 Date Data Arrived at EDR: 07/01/2020 Date Made Active in Reports: 07/17/2020

Source: Alameda County Environmental Health Services Telephone: 510-567-6700

Last EDR Contact: 06/30/2020

Number of Days to Update: 16 Next Scheduled EDR Contact: 10/19/2020
Data Release Frequency: Semi-Annually

## AMADOR COUNTY:

CUPA AMADOR: CUPA Facility List

Cupa Facility List

Date of Government Version: 05/18/2020 Date Data Arrived at EDR: 05/19/2020 Date Made Active in Reports: 06/01/2020

Number of Days to Update: 13

Source: Amador County Environmental Health

Telephone: 209-223-6439 Last EDR Contact: 07/28/2020

Next Scheduled EDR Contact: 11/16/2020

Data Release Frequency: Varies

#### **BUTTE COUNTY:**

CUPA BUTTE: CUPA Facility Listing

Cupa facility list.

Date of Government Version: 04/21/2017 Date Data Arrived at EDR: 04/25/2017 Date Made Active in Reports: 08/09/2017

Number of Days to Update: 106

Source: Public Health Department Telephone: 530-538-7149 Last EDR Contact: 06/30/2020

Next Scheduled EDR Contact: 10/19/2020 Data Release Frequency: No Update Planned

#### CALVERAS COUNTY:

CUPA CALVERAS: CUPA Facility Listing

Cupa Facility Listing

Date of Government Version: 03/27/2020 Date Data Arrived at EDR: 03/31/2020 Date Made Active in Reports: 06/15/2020

Number of Days to Update: 76

Source: Calveras County Environmental Health

Telephone: 209-754-6399 Last EDR Contact: 06/17/2020

Next Scheduled EDR Contact: 10/05/2020 Data Release Frequency: Quarterly

#### COLUSA COUNTY:

CUPA COLUSA: CUPA Facility List

Cupa facility list.

Date of Government Version: 04/06/2020 Date Data Arrived at EDR: 04/23/2020 Date Made Active in Reports: 07/10/2020

Number of Days to Update: 78

Source: Health & Human Services Telephone: 530-458-0396 Last EDR Contact: 07/28/2020

Next Scheduled EDR Contact: 11/16/2020 Data Release Frequency: Semi-Annually

### CONTRA COSTA COUNTY:

SL CONTRA COSTA: Site List

List includes sites from the underground tank, hazardous waste generator and business plan/2185 programs.

Date of Government Version: 04/01/2020 Date Data Arrived at EDR: 04/20/2020 Date Made Active in Reports: 07/06/2020

Number of Days to Update: 77

Source: Contra Costa Health Services Department

Telephone: 925-646-2286 Last EDR Contact: 07/21/2020

Next Scheduled EDR Contact: 11/09/2020 Data Release Frequency: Semi-Annually

## DEL NORTE COUNTY:

CUPA DEL NORTE: CUPA Facility List

Cupa Facility list

Date of Government Version: 04/16/2020 Date Data Arrived at EDR: 04/20/2020 Date Made Active in Reports: 07/08/2020

Number of Days to Update: 79

Source: Del Norte County Environmental Health Division

Telephone: 707-465-0426 Last EDR Contact: 08/13/2020

Next Scheduled EDR Contact: 11/09/2020

Data Release Frequency: Varies

#### EL DORADO COUNTY:

CUPA EL DORADO: CUPA Facility List

CUPA facility list.

Date of Government Version: 05/07/2020 Date Data Arrived at EDR: 05/07/2020 Date Made Active in Reports: 07/23/2020

Number of Days to Update: 77

Source: El Dorado County Environmental Management Department

Telephone: 530-621-6623 Last EDR Contact: 08/13/2020

Next Scheduled EDR Contact: 11/09/2020

Data Release Frequency: Varies

#### FRESNO COUNTY:

CUPA FRESNO: CUPA Resources List

Certified Unified Program Agency. CUPA's are responsible for implementing a unified hazardous materials and hazardous waste management regulatory program. The agency provides oversight of businesses that deal with hazardous materials, operate underground storage tanks or aboveground storage tanks.

Date of Government Version: 01/10/2020 Date Data Arrived at EDR: 03/31/2020 Date Made Active in Reports: 06/15/2020

Number of Days to Update: 76

Source: Dept. of Community Health Telephone: 559-445-3271 Last EDR Contact: 06/30/2020

Next Scheduled EDR Contact: 10/12/2020 Data Release Frequency: Semi-Annually

## **GLENN COUNTY:**

CUPA GLENN: CUPA Facility List

Cupa facility list

Date of Government Version: 01/22/2018 Date Data Arrived at EDR: 01/24/2018 Date Made Active in Reports: 03/14/2018

Number of Days to Update: 49

Source: Glenn County Air Pollution Control District

Telephone: 830-934-6500 Last EDR Contact: 07/14/2020

Next Scheduled EDR Contact: 11/02/2020 Data Release Frequency: No Update Planned

## **HUMBOLDT COUNTY:**

CUPA HUMBOLDT: CUPA Facility List

CUPA facility list.

Date of Government Version: 05/19/2020 Date Data Arrived at EDR: 05/20/2020 Date Made Active in Reports: 06/15/2020

Number of Days to Update: 26

Source: Humboldt County Environmental Health

Telephone: N/A

Last EDR Contact: 08/11/2020

Next Scheduled EDR Contact: 11/30/2020 Data Release Frequency: Semi-Annually

### IMPERIAL COUNTY:

CUPA IMPERIAL: CUPA Facility List

Cupa facility list.

Date of Government Version: 04/09/2020 Date Data Arrived at EDR: 04/10/2020 Date Made Active in Reports: 07/01/2020

Number of Days to Update: 82

Source: San Diego Border Field Office

Telephone: 760-339-2777 Last EDR Contact: 07/14/2020

Next Scheduled EDR Contact: 11/02/2020

Data Release Frequency: Varies

#### INYO COUNTY:

CUPA INYO: CUPA Facility List

Cupa facility list.

Date of Government Version: 04/02/2018 Date Data Arrived at EDR: 04/03/2018 Date Made Active in Reports: 06/14/2018

Number of Days to Update: 72

Source: Inyo County Environmental Health Services

Telephone: 760-878-0238 Last EDR Contact: 08/11/2020

Next Scheduled EDR Contact: 11/30/2020

Data Release Frequency: Varies

#### KERN COUNTY:

UST KERN: Underground Storage Tank Sites & Tank Listing

Kern County Sites and Tanks Listing.

Date of Government Version: 04/29/2020 Date Data Arrived at EDR: 05/05/2020 Date Made Active in Reports: 07/17/2020

Number of Days to Update: 73

Source: Kern County Environment Health Services Department

Telephone: 661-862-8700 Last EDR Contact: 07/28/2020

Next Scheduled EDR Contact: 11/16/2020 Data Release Frequency: Quarterly

#### KINGS COUNTY:

CUPA KINGS: CUPA Facility List

A listing of sites included in the county's Certified Unified Program Agency database. California's Secretary for Environmental Protection established the unified hazardous materials and hazardous waste regulatory program as required by chapter 6.11 of the California Health and Safety Code. The Unified Program consolidates the administration, permits, inspections, and enforcement activities.

Date of Government Version: 05/11/2020 Date Data Arrived at EDR: 05/12/2020 Date Made Active in Reports: 07/27/2020

Number of Days to Update: 76

Source: Kings County Department of Public Health

Telephone: 559-584-1411 Last EDR Contact: 08/11/2020

Next Scheduled EDR Contact: 11/30/2020

Data Release Frequency: Varies

### LAKE COUNTY:

CUPA LAKE: CUPA Facility List

Cupa facility list

Date of Government Version: 04/20/2020 Date Data Arrived at EDR: 04/28/2020 Date Made Active in Reports: 07/14/2020

Number of Days to Update: 77

Source: Lake County Environmental Health

Telephone: 707-263-1164 Last EDR Contact: 07/08/2020

Next Scheduled EDR Contact: 10/26/2020

Data Release Frequency: Varies

### LASSEN COUNTY:

CUPA LASSEN: CUPA Facility List

Cupa facility list

Date of Government Version: 01/30/2020 Date Data Arrived at EDR: 01/31/2020 Date Made Active in Reports: 04/09/2020

Number of Days to Update: 69

Source: Lassen County Environmental Health

Telephone: 530-251-8528 Last EDR Contact: 08/11/2020

Next Scheduled EDR Contact: 11/02/2020

Data Release Frequency: Varies

#### LOS ANGELES COUNTY:

AOCONCERN: Key Areas of Concerns in Los Angeles County

San Gabriel Valley areas where VOC contamination is at or above the MCL as designated by region 9 EPA office. Date of Government Version: 3/30/2009 Exide Site area is a cleanup plan of lead-impacted soil surrounding the former

Exide Facility as designated by the DTSC. Date of Government Version: 7/17/2017

Date of Government Version: 03/30/2009 Date Data Arrived at EDR: 03/31/2009 Date Made Active in Reports: 10/23/2009

Number of Days to Update: 206

Source: N/A Telephone: N/A

Last EDR Contact: 06/10/2020

Next Scheduled EDR Contact: 09/28/2020 Data Release Frequency: No Update Planned

HMS LOS ANGELES: HMS: Street Number List

Industrial Waste and Underground Storage Tank Sites.

Date of Government Version: 03/26/2020 Date Data Arrived at EDR: 03/26/2020 Date Made Active in Reports: 06/15/2020

Number of Days to Update: 81

Source: Department of Public Works

Telephone: 626-458-3517 Last EDR Contact: 06/30/2020

Next Scheduled EDR Contact: 10/19/2020 Data Release Frequency: Semi-Annually

LF LOS ANGELES: List of Solid Waste Facilities Solid Waste Facilities in Los Angeles County.

> Date of Government Version: 04/13/2020 Date Data Arrived at EDR: 04/14/2020 Date Made Active in Reports: 07/01/2020

Number of Days to Update: 78

Source: La County Department of Public Works

Telephone: 818-458-5185 Last EDR Contact: 07/13/2020

Next Scheduled EDR Contact: 10/26/2020

Data Release Frequency: Varies

LF LOS ANGELES CITY: City of Los Angeles Landfills

Landfills owned and maintained by the City of Los Angeles.

Date of Government Version: 01/01/2019 Date Data Arrived at EDR: 01/15/2019 Date Made Active in Reports: 03/07/2019

Number of Days to Update: 51

Source: Engineering & Construction Division

Telephone: 213-473-7869 Last EDR Contact: 07/08/2020

Next Scheduled EDR Contact: 10/26/2020 Data Release Frequency: Varies

LOS ANGELES AST: Active & Inactive AST Inventory

A listing of active & inactive above ground petroleum storage tank site locations, located in the City of Los Angeles.

Date of Government Version: 06/01/2019 Date Data Arrived at EDR: 06/25/2019 Date Made Active in Reports: 08/22/2019

Number of Days to Update: 58

Source: Los Angeles Fire Department

Telephone: 213-978-3800 Last EDR Contact: 06/25/2020

Next Scheduled EDR Contact: 10/05/2020

Data Release Frequency: Varies

### LOS ANGELES CO LF METHANE: Methane Producing Landfills

This data was created on April 30, 2012 to represent known disposal sites in Los Angeles County that may produce and emanate methane gas. The shapefile contains disposal sites within Los Angeles County that once accepted degradable refuse material. Information used to create this data was extracted from a landfill survey performed by County Engineers (Major Waste System Map, 1973) as well as historical records from CalRecycle, Regional Water Quality Control Board, and Los Angeles County Department of Public Health

Date of Government Version: 04/30/2012 Date Data Arrived at EDR: 04/17/2019 Date Made Active in Reports: 05/29/2019 Number of Days to Update: 42

Telephone: 626-458-6973 Last EDR Contact: 08/11/2020

Next Scheduled EDR Contact: 10/26/2020 Data Release Frequency: No Update Planned

Source: Los Angeles County Department of Public Works

### LOS ANGELES HM: Active & Inactive Hazardous Materials Inventory

A listing of active & inactive hazardous materials facility locations, located in the City of Los Angeles.

Date of Government Version: 06/01/2019 Date Data Arrived at EDR: 06/25/2019 Date Made Active in Reports: 08/22/2019

Source: Los Angeles Fire Department Telephone: 213-978-3800

Last EDR Contact: 06/25/2020 Next Scheduled EDR Contact: 10/05/2020

Number of Days to Update: 58

Data Release Frequency: Varies

#### LOS ANGELES UST: Active & Inactive UST Inventory

A listing of active & inactive underground storage tank site locations and underground storage tank historical sites, located in the City of Los Angeles.

Date of Government Version: 06/01/2019

Source: Los Angeles Fire Department

Date Data Arrived at EDR: 06/25/2019 Date Made Active in Reports: 08/22/2019 Telephone: 213-978-3800 Last EDR Contact: 06/25/2020

Number of Days to Update: 58

Next Scheduled EDR Contact: 10/05/2020 Data Release Frequency: Varies

# SITE MIT LOS ANGELES: Site Mitigation List

Industrial sites that have had some sort of spill or complaint.

Date of Government Version: 03/25/2020 Date Data Arrived at EDR: 04/14/2020 Date Made Active in Reports: 07/01/2020

Source: Community Health Services

Telephone: 323-890-7806 Last EDR Contact: 07/17/2020

Number of Days to Update: 78

Next Scheduled EDR Contact: 10/26/2020 Data Release Frequency: Annually

## UST EL SEGUNDO: City of El Segundo Underground Storage Tank Underground storage tank sites located in El Segundo city.

Date of Government Version: 01/21/2017 Date Data Arrived at EDR: 04/19/2017 Date Made Active in Reports: 05/10/2017 Source: City of El Segundo Fire Department

Telephone: 310-524-2236 Last EDR Contact: 07/08/2020

Number of Days to Update: 21

Next Scheduled EDR Contact: 10/26/2020 Data Release Frequency: No Update Planned

### UST LONG BEACH: City of Long Beach Underground Storage Tank Underground storage tank sites located in the city of Long Beach.

Date of Government Version: 04/22/2019 Date Data Arrived at EDR: 04/23/2019 Date Made Active in Reports: 06/27/2019

Source: City of Long Beach Fire Department

Telephone: 562-570-2563 Last EDR Contact: 07/14/2020

Number of Days to Update: 65

Next Scheduled EDR Contact: 11/02/2020 Data Release Frequency: Varies

UST TORRANCE: City of Torrance Underground Storage Tank
Underground storage tank sites located in the city of Torrance.

Date of Government Version: 06/27/2019 Date Data Arrived at EDR: 07/30/2019 Date Made Active in Reports: 10/02/2019

Number of Days to Update: 64

Source: City of Torrance Fire Department

Telephone: 310-618-2973 Last EDR Contact: 07/14/2020

Next Scheduled EDR Contact: 11/02/2020 Data Release Frequency: Semi-Annually

#### MADERA COUNTY:

CUPA MADERA: CUPA Facility List

A listing of sites included in the county's Certified Unified Program Agency database. California's Secretary for Environmental Protection established the unified hazardous materials and hazardous waste regulatory program as required by chapter 6.11 of the California Health and Safety Code. The Unified Program consolidates the administration, permits, inspections, and enforcement activities.

Date of Government Version: 02/24/2020 Date Data Arrived at EDR: 02/25/2020 Date Made Active in Reports: 05/07/2020

Number of Days to Update: 72

Source: Madera County Environmental Health

Telephone: 559-675-7823 Last EDR Contact: 08/04/2020

Next Scheduled EDR Contact: 11/30/2020 Data Release Frequency: Varies

## MARIN COUNTY:

UST MARIN: Underground Storage Tank Sites Currently permitted USTs in Marin County.

> Date of Government Version: 09/26/2018 Date Data Arrived at EDR: 10/04/2018 Date Made Active in Reports: 11/02/2018

Number of Days to Update: 29

Source: Public Works Department Waste Management

Telephone: 415-473-6647 Last EDR Contact: 06/24/2020

Next Scheduled EDR Contact: 10/12/2020 Data Release Frequency: Semi-Annually

## MERCED COUNTY:

CUPA MERCED: CUPA Facility List CUPA facility list.

Date of Government Version: 07/28/2020 Date Data Arrived at EDR: 07/30/2020 Date Made Active in Reports: 07/31/2020

Number of Days to Update: 1

Source: Merced County Environmental Health

Telephone: 209-381-1094 Last EDR Contact: 07/24/2020

Next Scheduled EDR Contact: 11/30/2020 Data Release Frequency: Varies

### MONO COUNTY:

CUPA MONO: CUPA Facility List CUPA Facility List

> Date of Government Version: 02/21/2020 Date Data Arrived at EDR: 03/05/2020 Date Made Active in Reports: 05/13/2020

Number of Days to Update: 69

Source: Mono County Health Department

Telephone: 760-932-5580 Last EDR Contact: 05/15/2020

Next Scheduled EDR Contact: 09/07/2020

Data Release Frequency: Varies

### MONTEREY COUNTY:

CUPA MONTEREY: CUPA Facility Listing

CUPA Program listing from the Environmental Health Division.

Date of Government Version: 07/13/2020 Date Data Arrived at EDR: 07/15/2020 Date Made Active in Reports: 07/31/2020

Number of Days to Update: 16

Source: Monterey County Health Department

Telephone: 831-796-1297 Last EDR Contact: 07/08/2020

Next Scheduled EDR Contact: 10/12/2020 Data Release Frequency: Varies

#### NAPA COUNTY:

LUST NAPA: Sites With Reported Contamination

A listing of leaking underground storage tank sites located in Napa county.

Date of Government Version: 01/09/2017 Date Data Arrived at EDR: 01/11/2017 Date Made Active in Reports: 03/02/2017

Number of Days to Update: 50

Source: Napa County Department of Environmental Management

Telephone: 707-253-4269 Last EDR Contact: 05/15/2020

Next Scheduled EDR Contact: 09/07/2020 Data Release Frequency: No Update Planned

UST NAPA: Closed and Operating Underground Storage Tank Sites

Underground storage tank sites located in Napa county.

Date of Government Version: 09/05/2019 Date Data Arrived at EDR: 09/09/2019 Date Made Active in Reports: 10/31/2019

Number of Days to Update: 52

Source: Napa County Department of Environmental Management

Telephone: 707-253-4269 Last EDR Contact: 05/15/2020

Next Scheduled EDR Contact: 09/07/2020 Data Release Frequency: No Update Planned

### **NEVADA COUNTY:**

CUPA NEVADA: CUPA Facility List

CUPA facility list.

Date of Government Version: 05/06/2020 Date Data Arrived at EDR: 05/07/2020 Date Made Active in Reports: 07/24/2020

Number of Days to Update: 78

Source: Community Development Agency

Telephone: 530-265-1467 Last EDR Contact: 07/21/2020

Next Scheduled EDR Contact: 11/09/2020 Data Release Frequency: Varies

## ORANGE COUNTY:

IND\_SITE ORANGE: List of Industrial Site Cleanups

Petroleum and non-petroleum spills.

Date of Government Version: 05/01/2020 Date Data Arrived at EDR: 05/08/2020 Date Made Active in Reports: 07/24/2020

Number of Days to Update: 77

Source: Health Care Agency Telephone: 714-834-3446 Last EDR Contact: 07/31/2020

Next Scheduled EDR Contact: 11/16/2020 Data Release Frequency: Annually

LUST ORANGE: List of Underground Storage Tank Cleanups Orange County Underground Storage Tank Cleanups (LUST).

Date of Government Version: 05/01/2020 Date Data Arrived at EDR: 05/08/2020 Date Made Active in Reports: 07/24/2020

Number of Days to Update: 77

Source: Health Care Agency Telephone: 714-834-3446 Last EDR Contact: 07/31/2020

Next Scheduled EDR Contact: 11/16/2020 Data Release Frequency: Quarterly

UST ORANGE: List of Underground Storage Tank Facilities
Orange County Underground Storage Tank Facilities (UST).

Date of Government Version: 05/01/2020 Date Data Arrived at EDR: 05/05/2020 Date Made Active in Reports: 07/17/2020

Number of Days to Update: 73

Source: Health Care Agency Telephone: 714-834-3446 Last EDR Contact: 08/03/2020

Next Scheduled EDR Contact: 11/16/2020 Data Release Frequency: Quarterly

#### PLACER COUNTY:

MS PLACER: Master List of Facilities

List includes aboveground tanks, underground tanks and cleanup sites.

Date of Government Version: 03/02/2020 Date Data Arrived at EDR: 03/03/2020 Date Made Active in Reports: 05/13/2020

Number of Days to Update: 71

Source: Placer County Health and Human Services

Telephone: 530-745-2363 Last EDR Contact: 05/27/2020

Next Scheduled EDR Contact: 09/14/2020 Data Release Frequency: Semi-Annually

#### PLUMAS COUNTY:

CUPA PLUMAS: CUPA Facility List

Plumas County CUPA Program facilities.

Date of Government Version: 03/31/2019 Date Data Arrived at EDR: 04/23/2019 Date Made Active in Reports: 06/26/2019

Number of Days to Update: 64

Source: Plumas County Environmental Health

Telephone: 530-283-6355 Last EDR Contact: 07/14/2020

Next Scheduled EDR Contact: 11/02/2020

Data Release Frequency: Varies

#### RIVERSIDE COUNTY:

LUST RIVERSIDE: Listing of Underground Tank Cleanup Sites

Riverside County Underground Storage Tank Cleanup Sites (LUST).

Date of Government Version: 03/10/2020 Date Data Arrived at EDR: 03/11/2020 Date Made Active in Reports: 05/20/2020

Number of Days to Update: 70

Source: Department of Environmental Health

Telephone: 951-358-5055 Last EDR Contact: 06/10/2020

Next Scheduled EDR Contact: 09/28/2020 Data Release Frequency: Quarterly

UST RIVERSIDE: Underground Storage Tank Tank List

Underground storage tank sites located in Riverside county.

Date of Government Version: 03/10/2020 Date Data Arrived at EDR: 03/11/2020 Date Made Active in Reports: 05/20/2020

Number of Days to Update: 70

Source: Department of Environmental Health

Telephone: 951-358-5055 Last EDR Contact: 06/10/2020

Next Scheduled EDR Contact: 09/28/2020 Data Release Frequency: Quarterly

## SACRAMENTO COUNTY:

CS SACRAMENTO: Toxic Site Clean-Up List

List of sites where unauthorized releases of potentially hazardous materials have occurred.

Date of Government Version: 02/18/2020 Date Data Arrived at EDR: 03/31/2020 Date Made Active in Reports: 06/15/2020

Number of Days to Update: 76

Source: Sacramento County Environmental Management

Telephone: 916-875-8406 Last EDR Contact: 07/02/2020

Next Scheduled EDR Contact: 10/12/2020 Data Release Frequency: Quarterly

### ML SACRAMENTO: Master Hazardous Materials Facility List

Any business that has hazardous materials on site - hazardous material storage sites, underground storage tanks, waste generators.

Date of Government Version: 02/24/2020 Date Data Arrived at EDR: 03/31/2020 Date Made Active in Reports: 06/17/2020

Number of Days to Update: 78

Source: Sacramento County Environmental Management

Telephone: 916-875-8406 Last EDR Contact: 07/02/2020

Next Scheduled EDR Contact: 10/12/2020 Data Release Frequency: Quarterly

### SAN BENITO COUNTY:

CUPA SAN BENITO: CUPA Facility List

Cupa facility list

Date of Government Version: 04/24/2020 Date Data Arrived at EDR: 04/28/2020 Date Made Active in Reports: 07/13/2020

Number of Days to Update: 76

Source: San Benito County Environmental Health

Telephone: N/A

Last EDR Contact: 07/28/2020

Next Scheduled EDR Contact: 11/16/2020

Data Release Frequency: Varies

### SAN BERNARDINO COUNTY:

## PERMITS SAN BERNARDINO: Hazardous Material Permits

This listing includes underground storage tanks, medical waste handlers/generators, hazardous materials handlers, hazardous waste generators, and waste oil generators/handlers.

Date of Government Version: 02/25/2020 Date Data Arrived at EDR: 02/26/2020 Date Made Active in Reports: 05/07/2020

Number of Days to Update: 71

Source: San Bernardino County Fire Department Hazardous Materials Division

Telephone: 909-387-3041 Last EDR Contact: 07/28/2020

Next Scheduled EDR Contact: 11/16/2020 Data Release Frequency: Quarterly

### SAN DIEGO COUNTY:

## HMMD SAN DIEGO: Hazardous Materials Management Division Database

The database includes: HE58 - This report contains the business name, site address, business phone number, establishment 'H' permit number, type of permit, and the business status. HE17 - In addition to providing the same information provided in the HE58 listing, HE17 provides inspection dates, violations received by the establishment, hazardous waste generated, the quantity, method of storage, treatment/disposal of waste and the hauler, and information on underground storage tanks. Unauthorized Release List - Includes a summary of environmental contamination cases in San Diego County (underground tank cases, non-tank cases, groundwater contamination, and soil contamination are included.)

Date of Government Version: 03/02/2020 Date Data Arrived at EDR: 03/03/2020 Date Made Active in Reports: 05/13/2020

Number of Days to Update: 71

Source: Hazardous Materials Management Division

Telephone: 619-338-2268 Last EDR Contact: 06/02/2020

Next Scheduled EDR Contact: 09/14/2020 Data Release Frequency: Quarterly

LF SAN DIEGO: Solid Waste Facilities

San Diego County Solid Waste Facilities.

Date of Government Version: 04/18/2018 Date Data Arrived at EDR: 04/24/2018 Date Made Active in Reports: 06/19/2018

Number of Days to Update: 56

Source: Department of Health Services

Telephone: 619-338-2209 Last EDR Contact: 07/14/2020

Next Scheduled EDR Contact: 11/02/2020 Data Release Frequency: Varies

SAN DIEGO CO LOP: Local Oversight Program Listing

A listing of all LOP release sites that are or were under the County of San Diego's jurisdiction. Included are closed or transferred cases, open cases, and cases that did not have a case type indicated. The cases without a case type are mostly complaints; however, some of them could be LOP cases.

Date of Government Version: 04/09/2020 Date Data Arrived at EDR: 04/10/2020 Date Made Active in Reports: 06/26/2020

Number of Days to Update: 77

Source: Department of Environmental Health

Telephone: 858-505-6874 Last EDR Contact: 07/14/2020

Next Scheduled EDR Contact: 11/02/2020

Data Release Frequency: Varies

SAN DIEGO CO SAM: Environmental Case Listing

The listing contains all underground tank release cases and projects pertaining to properties contaminated with hazardous substances that are actively under review by the Site Assessment and Mitigation Program.

Date of Government Version: 03/23/2010 Date Data Arrived at EDR: 06/15/2010 Date Made Active in Reports: 07/09/2010

Number of Days to Update: 24

Source: San Diego County Department of Environmental Health

Telephone: 619-338-2371 Last EDR Contact: 05/27/2020

Next Scheduled EDR Contact: 09/14/2020 Data Release Frequency: No Update Planned

### SAN FRANCISCO COUNTY:

LUST SAN FRANCISCO: Local Oversite Facilities

A listing of leaking underground storage tank sites located in San Francisco county.

Date of Government Version: 09/19/2008 Date Data Arrived at EDR: 09/19/2008 Date Made Active in Reports: 09/29/2008

Number of Days to Update: 10

Source: Department Of Public Health San Francisco County

Telephone: 415-252-3920 Last EDR Contact: 07/28/2020

Next Scheduled EDR Contact: 11/16/2020 Data Release Frequency: No Update Planned

UST SAN FRANCISCO: Underground Storage Tank Information

Underground storage tank sites located in San Francisco county.

Date of Government Version: 05/04/2020 Date Data Arrived at EDR: 05/06/2020 Date Made Active in Reports: 07/17/2020

Number of Days to Update: 72

Source: Department of Public Health

Telephone: 415-252-3920 Last EDR Contact: 07/28/2020

Next Scheduled EDR Contact: 11/16/2020 Data Release Frequency: Quarterly

### SAN JOAQUIN COUNTY:

UST SAN JOAQUIN: San Joaquin Co. UST

A listing of underground storage tank locations in San Joaquin county.

Date of Government Version: 06/22/2018 Date Data Arrived at EDR: 06/26/2018 Date Made Active in Reports: 07/11/2018

Number of Days to Update: 15

Source: Environmental Health Department

Telephone: N/A

Last EDR Contact: 06/10/2020

Next Scheduled EDR Contact: 09/28/2020 Data Release Frequency: Semi-Annually

## SAN LUIS OBISPO COUNTY:

CUPA SAN LUIS OBISPO: CUPA Facility List

Cupa Facility List.

Date of Government Version: 05/08/2020 Date Data Arrived at EDR: 05/08/2020 Date Made Active in Reports: 08/03/2020

Number of Days to Update: 87

Source: San Luis Obispo County Public Health Department

Telephone: 805-781-5596 Last EDR Contact: 08/11/2020

Next Scheduled EDR Contact: 11/30/2020

Data Release Frequency: Varies

#### SAN MATEO COUNTY:

BI SAN MATEO: Business Inventory

List includes Hazardous Materials Business Plan, hazardous waste generators, and underground storage tanks.

Date of Government Version: 02/20/2020 Date Data Arrived at EDR: 02/20/2020 Date Made Active in Reports: 04/24/2020

Number of Days to Update: 64

Source: San Mateo County Environmental Health Services Division

Telephone: 650-363-1921 Last EDR Contact: 06/12/2020

Next Scheduled EDR Contact: 09/21/2020 Data Release Frequency: Annually

LUST SAN MATEO: Fuel Leak List

A listing of leaking underground storage tank sites located in San Mateo county.

Date of Government Version: 03/29/2019 Date Data Arrived at EDR: 03/29/2019 Date Made Active in Reports: 05/29/2019

Number of Days to Update: 61

Source: San Mateo County Environmental Health Services Division

Telephone: 650-363-1921 Last EDR Contact: 06/03/2020

Next Scheduled EDR Contact: 09/21/2020 Data Release Frequency: Semi-Annually

### SANTA BARBARA COUNTY:

CUPA SANTA BARBARA: CUPA Facility Listing

CUPA Program Listing from the Environmental Health Services division.

Date of Government Version: 09/08/2011 Date Data Arrived at EDR: 09/09/2011 Date Made Active in Reports: 10/07/2011

Number of Days to Update: 28

Source: Santa Barbara County Public Health Department

Telephone: 805-686-8167 Last EDR Contact: 08/11/2020

Next Scheduled EDR Contact: 11/30/2020 Data Release Frequency: No Update Planned

## SANTA CLARA COUNTY:

CUPA SANTA CLARA: Cupa Facility List

Cupa facility list

Date of Government Version: 05/08/2020 Date Data Arrived at EDR: 05/12/2020 Date Made Active in Reports: 07/27/2020

Number of Days to Update: 76

Source: Department of Environmental Health

Telephone: 408-918-1973 Last EDR Contact: 08/11/2020

Next Scheduled EDR Contact: 11/30/2020 Data Release Frequency: Varies

HIST LUST SANTA CLARA: HIST LUST - Fuel Leak Site Activity Report

A listing of open and closed leaking underground storage tanks. This listing is no longer updated by the county.

Leaking underground storage tanks are now handled by the Department of Environmental Health.

Date of Government Version: 03/29/2005 Date Data Arrived at EDR: 03/30/2005 Date Made Active in Reports: 04/21/2005

Number of Days to Update: 22

Source: Santa Clara Valley Water District

Telephone: 408-265-2600 Last EDR Contact: 03/23/2009

Next Scheduled EDR Contact: 06/22/2009 Data Release Frequency: No Update Planned

LUST SANTA CLARA: LOP Listing

A listing of leaking underground storage tanks located in Santa Clara county.

Date of Government Version: 03/03/2014 Date Data Arrived at EDR: 03/05/2014 Date Made Active in Reports: 03/18/2014

Number of Days to Update: 13

Source: Department of Environmental Health

Telephone: 408-918-3417 Last EDR Contact: 05/15/2020

Next Scheduled EDR Contact: 09/07/2020 Data Release Frequency: No Update Planned

SAN JOSE HAZMAT: Hazardous Material Facilities

Hazardous material facilities, including underground storage tank sites.

Date of Government Version: 04/22/2020 Date Data Arrived at EDR: 04/24/2020 Date Made Active in Reports: 05/07/2020

Number of Days to Update: 13

Source: City of San Jose Fire Department

Telephone: 408-535-7694 Last EDR Contact: 07/28/2020

Next Scheduled EDR Contact: 11/16/2020 Data Release Frequency: Annually

SANTA CRUZ COUNTY:

CUPA SANTA CRUZ: CUPA Facility List

CUPA facility listing.

Date of Government Version: 01/21/2017 Date Data Arrived at EDR: 02/22/2017 Date Made Active in Reports: 05/23/2017

Number of Days to Update: 90

Source: Santa Cruz County Environmental Health

Telephone: 831-464-2761 Last EDR Contact: 08/11/2020

Next Scheduled EDR Contact: 11/30/2020

Data Release Frequency: Varies

SHASTA COUNTY:

CUPA SHASTA: CUPA Facility List

Cupa Facility List.

Date of Government Version: 06/15/2017 Date Data Arrived at EDR: 06/19/2017 Date Made Active in Reports: 08/09/2017

Number of Days to Update: 51

Source: Shasta County Department of Resource Management

Telephone: 530-225-5789 Last EDR Contact: 08/11/2020

Next Scheduled EDR Contact: 11/30/2020 Data Release Frequency: Varies

SOLANO COUNTY:

LUST SOLANO: Leaking Underground Storage Tanks

A listing of leaking underground storage tank sites located in Solano county.

Date of Government Version: 06/04/2019 Date Data Arrived at EDR: 06/06/2019 Date Made Active in Reports: 08/13/2019

Number of Days to Update: 68

Source: Solano County Department of Environmental Management

Telephone: 707-784-6770 Last EDR Contact: 05/26/2020

Next Scheduled EDR Contact: 09/13/2020 Data Release Frequency: Quarterly

UST SOLANO: Underground Storage Tanks

Underground storage tank sites located in Solano county.

Date of Government Version: 03/02/2020 Date Data Arrived at EDR: 03/04/2020 Date Made Active in Reports: 05/14/2020

Number of Days to Update: 71

Source: Solano County Department of Environmental Management

Telephone: 707-784-6770 Last EDR Contact: 06/23/2020

Next Scheduled EDR Contact: 09/14/2020 Data Release Frequency: Quarterly

SONOMA COUNTY:

CUPA SONOMA: Cupa Facility List

Cupa Facility list

Date of Government Version: 02/25/2020 Date Data Arrived at EDR: 02/26/2020 Date Made Active in Reports: 03/11/2020

Number of Days to Update: 14

Source: County of Sonoma Fire & Emergency Services Department

Telephone: 707-565-1174 Last EDR Contact: 06/30/2020

Next Scheduled EDR Contact: 10/05/2020 Data Release Frequency: Varies

LUST SONOMA: Leaking Underground Storage Tank Sites

A listing of leaking underground storage tank sites located in Sonoma county.

Date of Government Version: 04/03/2020 Date Data Arrived at EDR: 04/08/2020 Date Made Active in Reports: 06/26/2020

Number of Days to Update: 79

Source: Department of Health Services

Telephone: 707-565-6565 Last EDR Contact: 06/17/2020

Next Scheduled EDR Contact: 10/05/2020 Data Release Frequency: Quarterly

STANISLAUS COUNTY:

CUPA STANISLAUS: CUPA Facility List

Cupa facility list

Date of Government Version: 02/04/2020 Date Data Arrived at EDR: 02/05/2020 Date Made Active in Reports: 04/15/2020

Number of Days to Update: 70

Source: Stanislaus County Department of Ennvironmental Protection

Telephone: 209-525-6751 Last EDR Contact: 07/06/2020

Next Scheduled EDR Contact: 10/26/2020

Data Release Frequency: Varies

SUTTER COUNTY:

UST SUTTER: Underground Storage Tanks

Underground storage tank sites located in Sutter county.

Date of Government Version: 05/26/2020 Date Data Arrived at EDR: 05/28/2020 Date Made Active in Reports: 08/13/2020

Number of Days to Update: 77

Source: Sutter County Environmental Health Services

Telephone: 530-822-7500 Last EDR Contact: 05/27/2020

Next Scheduled EDR Contact: 09/14/2020 Data Release Frequency: Semi-Annually

TEHAMA COUNTY:

CUPA TEHAMA: CUPA Facility List

Cupa facilities

Date of Government Version: 05/18/2020 Date Data Arrived at EDR: 05/19/2020 Date Made Active in Reports: 07/31/2020

Number of Days to Update: 73

Source: Tehama County Department of Environmental Health

Telephone: 530-527-8020 Last EDR Contact: 08/11/2020

Next Scheduled EDR Contact: 11/16/2020 Data Release Frequency: Varies

TRINITY COUNTY:

CUPA TRINITY: CUPA Facility List

Cupa facility list

Date of Government Version: 04/09/2020 Date Data Arrived at EDR: 04/10/2020 Date Made Active in Reports: 07/01/2020

Number of Days to Update: 82

Source: Department of Toxic Substances Control

Telephone: 760-352-0381 Last EDR Contact: 07/14/2020

Next Scheduled EDR Contact: 11/02/2020

Data Release Frequency: Varies

### TULARE COUNTY:

CUPA TULARE: CUPA Facility List Cupa program facilities

Date of Government Version: 05/14/2020 Date Data Arrived at EDR: 05/15/2020 Date Made Active in Reports: 07/27/2020

Number of Days to Update: 73

Source: Tulare County Environmental Health Services Division

Telephone: 559-624-7400

Last EDR Contact: 08/06/2020

Next Scheduled EDR Contact: 11/16/2020

Data Release Frequency: Varies

### TUOLUMNE COUNTY:

CUPA TUOLUMNE: CUPA Facility List

Cupa facility list

Date of Government Version: 04/23/2018 Date Data Arrived at EDR: 04/25/2018 Date Made Active in Reports: 06/25/2018

Number of Days to Update: 61

Source: Divison of Environmental Health

Telephone: 209-533-5633 Last EDR Contact: 07/14/2020

Next Scheduled EDR Contact: 11/02/2020

Data Release Frequency: Varies

### **VENTURA COUNTY:**

BWT VENTURA: Business Plan, Hazardous Waste Producers, and Operating Underground Tanks

The BWT list indicates by site address whether the Environmental Health Division has Business Plan (B), Waste

Producer (W), and/or Underground Tank (T) information.

Date of Government Version: 03/26/2020 Date Data Arrived at EDR: 04/23/2020 Date Made Active in Reports: 07/09/2020

Number of Days to Update: 77

Source: Ventura County Environmental Health Division

Telephone: 805-654-2813 Last EDR Contact: 07/20/2020

Next Scheduled EDR Contact: 11/02/2020 Data Release Frequency: Quarterly

#### LF VENTURA: Inventory of Illegal Abandoned and Inactive Sites

Ventura County Inventory of Closed, Illegal Abandoned, and Inactive Sites.

Date of Government Version: 12/01/2011 Date Data Arrived at EDR: 12/01/2011 Date Made Active in Reports: 01/19/2012

Number of Days to Update: 49

Source: Environmental Health Division

Telephone: 805-654-2813 Last EDR Contact: 06/24/2020

Next Scheduled EDR Contact: 10/12/2020 Data Release Frequency: No Update Planned

## LUST VENTURA: Listing of Underground Tank Cleanup Sites

Ventura County Underground Storage Tank Cleanup Sites (LUST).

Date of Government Version: 05/29/2008 Date Data Arrived at EDR: 06/24/2008 Date Made Active in Reports: 07/31/2008

Number of Days to Update: 37

Source: Environmental Health Division

Telephone: 805-654-2813 Last EDR Contact: 08/04/2020

Next Scheduled EDR Contact: 11/23/2020 Data Release Frequency: No Update Planned

MED WASTE VENTURA: Medical Waste Program List

To protect public health and safety and the environment from potential exposure to disease causing agents, the Environmental Health Division Medical Waste Program regulates the generation, handling, storage, treatment and disposal of medical waste throughout the County.

Date of Government Version: 03/26/2020 Date Data Arrived at EDR: 04/23/2020 Date Made Active in Reports: 07/09/2020

Number of Days to Update: 77

Source: Ventura County Resource Management Agency

Telephone: 805-654-2813 Last EDR Contact: 07/20/2020

Next Scheduled EDR Contact: 11/02/2020 Data Release Frequency: Quarterly

UST VENTURA: Underground Tank Closed Sites List

Ventura County Operating Underground Storage Tank Sites (UST)/Underground Tank Closed Sites List.

Date of Government Version: 01/27/2020 Date Data Arrived at EDR: 03/10/2020 Date Made Active in Reports: 05/20/2020

Number of Days to Update: 71

Source: Environmental Health Division

Telephone: 805-654-2813 Last EDR Contact: 06/09/2020

Next Scheduled EDR Contact: 09/21/2020 Data Release Frequency: Quarterly

### YOLO COUNTY:

UST YOLO: Underground Storage Tank Comprehensive Facility Report Underground storage tank sites located in Yolo county.

Date of Government Version: 03/23/2020 Date Data Arrived at EDR: 04/01/2020 Date Made Active in Reports: 06/17/2020

Number of Days to Update: 77

Source: Yolo County Department of Health

Telephone: 530-666-8646 Last EDR Contact: 06/24/2020

Next Scheduled EDR Contact: 10/12/2020 Data Release Frequency: Annually

## YUBA COUNTY:

CUPA YUBA: CUPA Facility List

CUPA facility listing for Yuba County.

Date of Government Version: 04/27/2020 Date Data Arrived at EDR: 04/29/2020 Date Made Active in Reports: 07/17/2020

Number of Days to Update: 79

Source: Yuba County Environmental Health Department

Telephone: 530-749-7523 Last EDR Contact: 08/04/2020

Next Scheduled EDR Contact: 11/09/2020

Data Release Frequency: Varies

## OTHER DATABASE(S)

Depending on the geographic area covered by this report, the data provided in these specialty databases may or may not be complete. For example, the existence of wetlands information data in a specific report does not mean that all wetlands in the area covered by the report are included. Moreover, the absence of any reported wetlands information does not necessarily mean that wetlands do not exist in the area covered by the report.

CT MANIFEST: Hazardous Waste Manifest Data

Facility and manifest data. Manifest is a document that lists and tracks hazardous waste from the generator through transporters to a tsd facility.

Date of Government Version: 05/12/2020 Date Data Arrived at EDR: 05/12/2020 Date Made Active in Reports: 07/27/2020

Number of Days to Update: 76

Source: Department of Energy & Environmental Protection

Telephone: 860-424-3375 Last EDR Contact: 08/10/2020

Next Scheduled EDR Contact: 11/23/2020 Data Release Frequency: No Update Planned

NJ MANIFEST: Manifest Information

Hazardous waste manifest information.

Date of Government Version: 12/31/2018 Date Data Arrived at EDR: 04/10/2019 Date Made Active in Reports: 05/16/2019

Number of Days to Update: 36

Source: Department of Environmental Protection

Telephone: N/A

Last EDR Contact: 07/09/2020

Next Scheduled EDR Contact: 10/19/2020 Data Release Frequency: Annually

NY MANIFEST: Facility and Manifest Data

Manifest is a document that lists and tracks hazardous waste from the generator through transporters to a TSD

facility.

Date of Government Version: 01/01/2019 Date Data Arrived at EDR: 04/29/2020 Date Made Active in Reports: 07/10/2020

Number of Days to Update: 72

Source: Department of Environmental Conservation

Telephone: 518-402-8651 Last EDR Contact: 07/31/2020

Next Scheduled EDR Contact: 11/09/2020 Data Release Frequency: Quarterly

PA MANIFEST: Manifest Information

Hazardous waste manifest information.

Date of Government Version: 06/30/2018 Date Data Arrived at EDR: 07/19/2019 Date Made Active in Reports: 09/10/2019

Number of Days to Update: 53

Source: Department of Environmental Protection

Telephone: 717-783-8990 Last EDR Contact: 07/09/2020

Next Scheduled EDR Contact: 10/26/2020 Data Release Frequency: Annually

RI MANIFEST: Manifest information
Hazardous waste manifest information

Date of Government Version: 12/31/2018
Date Data Arrived at EDR: 10/02/2019
Date Made Active in Reports: 12/10/2019

Number of Days to Update: 69

Source: Department of Environmental Management

Telephone: 401-222-2797 Last EDR Contact: 08/11/2020

Next Scheduled EDR Contact: 11/30/2020 Data Release Frequency: Annually

WI MANIFEST: Manifest Information
Hazardous waste manifest information.

Date of Government Version: 05/31/2018 Date Data Arrived at EDR: 06/19/2019 Date Made Active in Reports: 09/03/2019

Number of Days to Update: 76

Source: Department of Natural Resources

Telephone: N/A

Last EDR Contact: 06/04/2020

Next Scheduled EDR Contact: 09/21/2020 Data Release Frequency: Annually

## Oil/Gas Pipelines

Source: Endeavor Business Media

Petroleum Bundle (Crude Oil, Refined Products, Petrochemicals, Gas Liquids (LPG/NGL), and Specialty Gases (Miscellaneous)) N = Natural Gas Bundle (Natural Gas, Gas Liquids (LPG/NGL), and Specialty Gases (Miscellaneous)). This map includes information copyrighted by Endeavor Business Media. This information is provided on a best effort basis and Endeavor Business Media does not guarantee its accuracy nor warrant its fitness for any particular purpose. Such information has been reprinted with the permission of Endeavor Business Media.

Electric Power Transmission Line Data

Source: Endeavor Business Media

This map includes information copyrighted by Endeavor Business Media. This information is provided on a best effort basis and Endeavor Business Media does not guarantee its accuracy nor warrant its fitness for any particular purpose. Such information has been reprinted with the permission of Endeavor Business Media.

Sensitive Receptors: There are individuals deemed sensitive receptors due to their fragile immune systems and special sensitivity to environmental discharges. These sensitive receptors typically include the elderly, the sick, and children. While the location of all sensitive receptors cannot be determined, EDR indicates those buildings and facilities - schools, daycares, hospitals, medical centers, and nursing homes - where individuals who are sensitive receptors are likely to be located.

### AHA Hospitals:

Source: American Hospital Association, Inc.

Telephone: 312-280-5991

The database includes a listing of hospitals based on the American Hospital Association's annual survey of hospitals.

Medical Centers: Provider of Services Listing

Source: Centers for Medicare & Medicaid Services

Telephone: 410-786-3000

A listing of hospitals with Medicare provider number, produced by Centers of Medicare & Medicaid Services,

a federal agency within the U.S. Department of Health and Human Services.

#### **Nursing Homes**

Source: National Institutes of Health

Telephone: 301-594-6248

Information on Medicare and Medicaid certified nursing homes in the United States.

#### **Public Schools**

Source: National Center for Education Statistics

Telephone: 202-502-7300

The National Center for Education Statistics' primary database on elementary

and secondary public education in the United States. It is a comprehensive, annual, national statistical database of all public elementary and secondary schools and school districts, which contains data that are comparable across all states.

#### **Private Schools**

Source: National Center for Education Statistics

Telephone: 202-502-7300

The National Center for Education Statistics' primary database on private school locations in the United States.

Daycare Centers: Licensed Facilities Source: Department of Social Services

Telephone: 916-657-4041

Flood Zone Data: This data was obtained from the Federal Emergency Management Agency (FEMA). It depicts 100-year and 500-year flood zones as defined by FEMA. It includes the National Flood Hazard Layer (NFHL) which incorporates Flood Insurance Rate Map (FIRM) data and Q3 data from FEMA in areas not covered by NFHL.

Source: FEMA

Telephone: 877-336-2627

Date of Government Version: 2003, 2015

NWI: National Wetlands Inventory. This data, available in select counties across the country, was obtained by EDR in 2002, 2005 and 2010 from the U.S. Fish and Wildlife Service.

State Wetlands Data: Wetland Inventory

Source: Department of Fish and Wildlife

Telephone: 916-445-0411

Current USGS 7.5 Minute Topographic Map Source: U.S. Geological Survey

### STREET AND ADDRESS INFORMATION

© 2015 TomTom North America, Inc. All rights reserved. This material is proprietary and the subject of copyright protection and other intellectual property rights owned by or licensed to Tele Atlas North America, Inc. The use of this material is subject to the terms of a license agreement. You will be held liable for any unauthorized copying or disclosure of this material.

# **GEOCHECK®-PHYSICAL SETTING SOURCE ADDENDUM**

### **TARGET PROPERTY ADDRESS**

RIDER NORTH ASSEMBLAGE SWC E. RIDER STREET & WILSON AVE. PERRIS, CA 92571

## **TARGET PROPERTY COORDINATES**

Latitude (North): 33.82899 - 33° 49' 44.36" Longitude (West): 117.21414 - 117° 12' 50.90"

Universal Tranverse Mercator: Zone 11 UTM X (Meters): 480184.6 UTM Y (Meters): 3743021.8

Elevation: 1441 ft. above sea level

## **USGS TOPOGRAPHIC MAP**

Target Property Map: 5641330 PERRIS, CA

Version Date: 2012

EDR's GeoCheck Physical Setting Source Addendum is provided to assist the environmental professional in forming an opinion about the impact of potential contaminant migration.

Assessment of the impact of contaminant migration generally has two principle investigative components:

- 1. Groundwater flow direction, and
- 2. Groundwater flow velocity.

Groundwater flow direction may be impacted by surface topography, hydrology, hydrogeology, characteristics of the soil, and nearby wells. Groundwater flow velocity is generally impacted by the nature of the geologic strata.

## **GROUNDWATER FLOW DIRECTION INFORMATION**

Groundwater flow direction for a particular site is best determined by a qualified environmental professional using site-specific well data. If such data is not reasonably ascertainable, it may be necessary to rely on other sources of information, such as surface topographic information, hydrologic information, hydrogeologic data collected on nearby properties, and regional groundwater flow information (from deep aquifers).

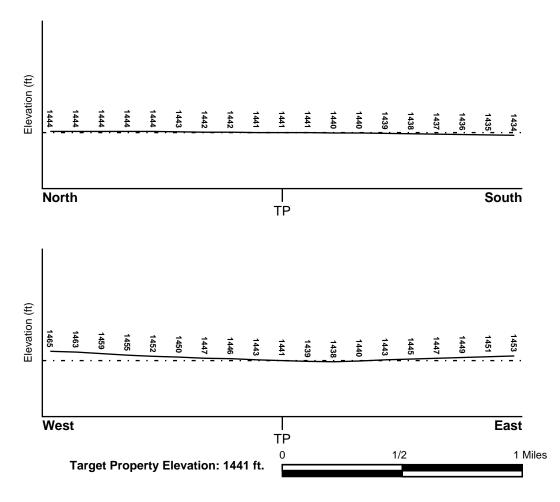
## **TOPOGRAPHIC INFORMATION**

Surface topography may be indicative of the direction of surficial groundwater flow. This information can be used to assist the environmental professional in forming an opinion about the impact of nearby contaminated properties or, should contamination exist on the target property, what downgradient sites might be impacted.

### TARGET PROPERTY TOPOGRAPHY

General Topographic Gradient: General ESE

#### SURROUNDING TOPOGRAPHY: ELEVATION PROFILES



Source: Topography has been determined from the USGS 7.5' Digital Elevation Model and should be evaluated on a relative (not an absolute) basis. Relative elevation information between sites of close proximity should be field verified.

## HYDROLOGIC INFORMATION

Surface water can act as a hydrologic barrier to groundwater flow. Such hydrologic information can be used to assist the environmental professional in forming an opinion about the impact of nearby contaminated properties or, should contamination exist on the target property, what downgradient sites might be impacted.

Refer to the Physical Setting Source Map following this summary for hydrologic information (major waterways and bodies of water).

### **FEMA FLOOD ZONE**

Flood Plain Panel at Target Property FEMA Source Type

06065C1430H FEMA FIRM Flood data

Additional Panels in search area: FEMA Source Type

Not Reported

**NATIONAL WETLAND INVENTORY** 

NWI Quad at Target Property Data Coverage

NOT AVAILABLE YES - refer to the Overview Map and Detail Map

## HYDROGEOLOGIC INFORMATION

Hydrogeologic information obtained by installation of wells on a specific site can often be an indicator of groundwater flow direction in the immediate area. Such hydrogeologic information can be used to assist the environmental professional in forming an opinion about the impact of nearby contaminated properties or, should contamination exist on the target property, what downgradient sites might be impacted.

## Site-Specific Hydrogeological Data\*:

Search Radius: 1.25 miles Status: Not found

## **AQUIFLOW®**

Search Radius: 1.000 Mile.

EDR has developed the AQUIFLOW Information System to provide data on the general direction of groundwater flow at specific points. EDR has reviewed reports submitted by environmental professionals to regulatory authorities at select sites and has extracted the date of the report, groundwater flow direction as determined hydrogeologically, and the depth to water table.

LOCATION GENERAL DIRECTION

MAP ID FROM TP GROUNDWATER FLOW

Not Reported

## **GROUNDWATER FLOW VELOCITY INFORMATION**

Groundwater flow velocity information for a particular site is best determined by a qualified environmental professional using site specific geologic and soil strata data. If such data are not reasonably ascertainable, it may be necessary to rely on other sources of information, including geologic age identification, rock stratigraphic unit and soil characteristics data collected on nearby properties and regional soil information. In general, contaminant plumes move more quickly through sandy-gravelly types of soils than silty-clayey types of soils.

## GEOLOGIC INFORMATION IN GENERAL AREA OF TARGET PROPERTY

Geologic information can be used by the environmental professional in forming an opinion about the relative speed at which contaminant migration may be occurring.

### **ROCK STRATIGRAPHIC UNIT**

### **GEOLOGIC AGE IDENTIFICATION**

Era: Mesozoic Category: Plutonic and Intrusive Rocks

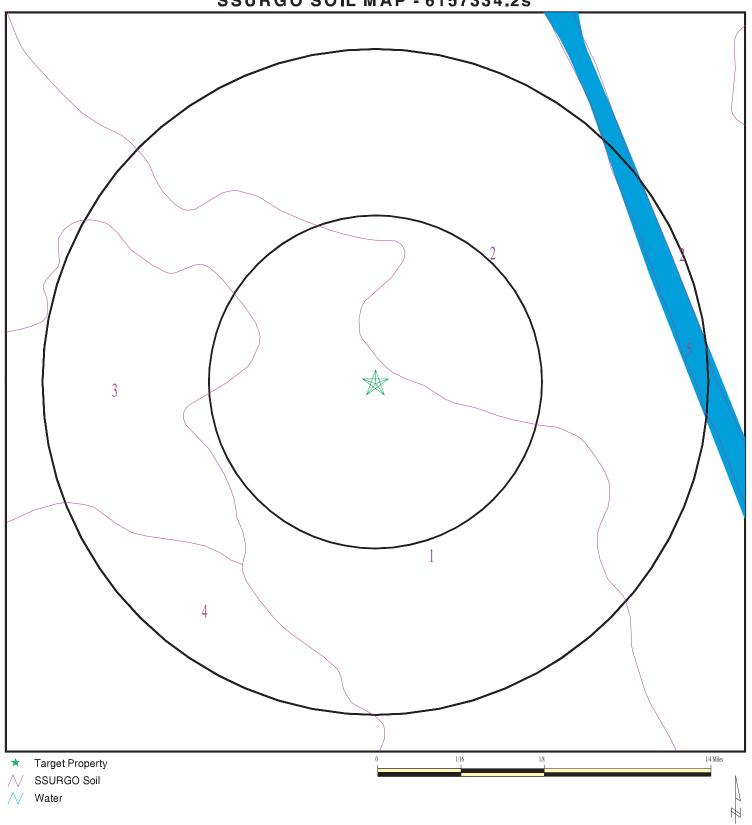
System: Cretaceous

Series: Cretaceous granitic rocks

Code: Kg (decoded above as Era, System & Series)

Geologic Age and Rock Stratigraphic Unit Source: P.G. Schruben, R.E. Arndt and W.J. Bawiec, Geology of the Conterminous U.S. at 1:2,500,000 Scale - a digital representation of the 1974 P.B. King and H.M. Beikman Map, USGS Digital Data Series DDS - 11 (1994).

# SSURGO SOIL MAP - 6157334.2s



SITE NAME: Rider North Assemblage
ADDRESS: SWC E. Rider Street & Wilson Ave.
PERRIS CA 92571
LAT/LONG: 33.82899 / 117.21414

CLIENT: Partner Engineering and Science, Inc.
CONTACT: Karli Mcmurray
INQUIRY#: 6157334.2s
DATE: August 14, 2020 4:38 pm

## DOMINANT SOIL COMPOSITION IN GENERAL AREA OF TARGET PROPERTY

The U.S. Department of Agriculture's (USDA) Soil Conservation Service (SCS) leads the National Cooperative Soil Survey (NCSS) and is responsible for collecting, storing, maintaining and distributing soil survey information for privately owned lands in the United States. A soil map in a soil survey is a representation of soil patterns in a landscape. The following information is based on Soil Conservation Service SSURGO data.

Soil Map ID: 1

Soil Component Name: DOMINO

Soil Surface Texture: silt loam

Hydrologic Group: Class C - Slow infiltration rates. Soils with layers impeding downward

movement of water, or soils with moderately fine or fine textures.

Soil Drainage Class: Moderately well drained

Hydric Status: Not hydric

Corrosion Potential - Uncoated Steel: High

Depth to Bedrock Min: > 0 inches

Depth to Watertable Min: > 0 inches

Soil Layer Information							
Boundary				Classification		Saturated hydraulic	
Layer	Upper	Lower	Soil Texture Class	AASHTO Group	Unified Soil	conductivity micro m/sec	Soil Reaction (pH)
1	0 inches	14 inches	silt loam	Silt-Clay Materials (more than 35 pct. passing No. 200), Silty Soils.	FINE-GRAINED SOILS, Silts and Clays (liquid limit less than 50%), silt.	Max: 4 Min: 1.4	Max: 8.4 Min: 7.9
2	14 inches	27 inches	silt loam	Silt-Clay Materials (more than 35 pct. passing No. 200), Silty Soils.	FINE-GRAINED SOILS, Silts and Clays (liquid limit less than 50%), silt.	Max: 4 Min: 1.4	Max: 8.4 Min: 7.9
3	27 inches	35 inches	cemented	Silt-Clay Materials (more than 35 pct. passing No. 200), Silty Soils.	FINE-GRAINED SOILS, Silts and Clays (liquid limit less than 50%), silt.	Max: 4 Min: 1.4	Max: 8.4 Min: 7.9
4	35 inches	62 inches	loam	Silt-Clay Materials (more than 35 pct. passing No. 200), Silty Soils.	FINE-GRAINED SOILS, Silts and Clays (liquid limit less than 50%), silt.	Max: 4 Min: 1.4	Max: 8.4 Min: 7.9

Soil Map ID: 2

Soil Component Name: **DOMINO** 

Soil Surface Texture: silt loam

Class C - Slow infiltration rates. Soils with layers impeding downward movement of water, or soils with moderately fine or fine textures. Hydrologic Group:

Soil Drainage Class: Moderately well drained

Hydric Status: Partially hydric

Corrosion Potential - Uncoated Steel: High

Depth to Bedrock Min: > 0 inches Depth to Watertable Min: > 0 inches

	Boundary			Classification		Saturated	
Layer	Upper	Lower	Soil Texture Class	AASHTO Group	Unified Soil	hydraulic conductivity micro m/sec	Soil Reaction (pH)
1	0 inches	14 inches	silt loam	Silt-Clay Materials (more than 35 pct. passing No. 200), Silty Soils.	COARSE-GRAINED SOILS, Sands, Sands with fines, Silty Sand.	Max: 4 Min: 1.4	Max: 9 Min: 7.9
2	14 inches	27 inches	silt loam	Silt-Clay Materials (more than 35 pct. passing No. 200), Silty Soils.	COARSE-GRAINED SOILS, Sands, Sands with fines, Silty Sand.	Max: 4 Min: 1.4	Max: 9 Min: 7.9
3	27 inches	35 inches	cemented	Silt-Clay Materials (more than 35 pct. passing No. 200), Silty Soils.	COARSE-GRAINED SOILS, Sands, Sands with fines, Silty Sand.	Max: 4 Min: 1.4	Max: 9 Min: 7.9
4	35 inches	62 inches	loam	Silt-Clay Materials (more than 35 pct. passing No. 200), Silty Soils.	COARSE-GRAINED SOILS, Sands, Sands with fines, Silty Sand.	Max: 4 Min: 1.4	Max: 9 Min: 7.9

Soil Map ID: 3

Soil Component Name: **EXETER** 

Soil Surface Texture: sandy loam

Class B - Moderate infiltration rates. Deep and moderately deep, moderately well and well drained soils with moderately coarse Hydrologic Group:

textures.

Soil Drainage Class: Well drained

Hydric Status: Not hydric

Corrosion Potential - Uncoated Steel: High

Depth to Bedrock Min: > 0 inches Depth to Watertable Min: > 0 inches

	Soil Layer Information						
	Boundary			Classification		Saturated hydraulic	
Layer	Upper	Lower	Soil Texture Class	AASHTO Group	Unified Soil	conductivity micro m/sec	Soil Reaction (pH)
1	0 inches	16 inches	sandy loam	Silt-Clay Materials (more than 35 pct. passing No. 200), Silty Soils.	FINE-GRAINED SOILS, Silts and Clays (liquid limit less than 50%), silt.	Max: 4 Min: 1.4	Max: 8.4 Min: 7.4
2	16 inches	37 inches	sandy clay loam	Silt-Clay Materials (more than 35 pct. passing No. 200), Silty Soils.	FINE-GRAINED SOILS, Silts and Clays (liquid limit less than 50%), silt.	Max: 4 Min: 1.4	Max: 8.4 Min: 7.4
3	37 inches	50 inches	indurated	Silt-Clay Materials (more than 35 pct. passing No. 200), Silty Soils.	FINE-GRAINED SOILS, Silts and Clays (liquid limit less than 50%), silt.	Max: 4 Min: 1.4	Max: 8.4 Min: 7.4
4	50 inches	59 inches	stratified sandy loam to silt loam	Silt-Clay Materials (more than 35 pct. passing No. 200), Silty Soils.	FINE-GRAINED SOILS, Silts and Clays (liquid limit less than 50%), silt.	Max: 4 Min: 1.4	Max: 8.4 Min: 7.4

Soil Map ID: 4

Soil Component Name: RAMONA

Soil Surface Texture: sandy loam

Hydrologic Group: Class B - Moderate infiltration rates. Deep and moderately deep,

moderately well and well drained soils with moderately coarse

textures.

Soil Drainage Class: Well drained

Hydric Status: Not hydric

Corrosion Potential - Uncoated Steel: Moderate

Depth to Bedrock Min: > 0 inches

Depth to Watertable Min: > 0 inches

#### **Soil Layer Information** Saturated **Boundary** Classification hydraulic conductivity Layer Upper Lower Soil Texture Class **AASHTO Group Unified Soil Soil Reaction** micro m/sec (pH) 1 0 inches 14 inches Granular **COARSE-GRAINED** Max: 4 Max: 8.4 sandy loam SOILS, Sands, materials (35 Min: 1.4 Min: 6.6 pct. or less Sands with fines, Clayey sand. passing No. 200), Silty, or COARSE-GRAINED Clayey Gravel SOILS, Sands, and Sand. Sands with fines, Silty Sand. COARSE-GRAINED 2 14 inches 22 inches fine sandy loam Granular Max: 4 Max: 8.4 materials (35 SOILS, Sands, Min: 1.4 Min: 6.6 pct. or less Sands with fines, passing No. Clayey sand. COARSE-GRAINED 200), Silty, or Clayey Gravel SOILS, Sands, and Sand. Sands with fines, Silty Sand. Granular 3 22 inches COARSE-GRAINED Max: 8.4 68 inches sandy clay loam Max: 4 materials (35 SOILS, Sands, Min: 1.4 Min: 6.6 Sands with fines, pct. or less passing No. Clayey sand. COARSE-GRAINED 200), Silty, or Clayey Gravel SOILS, Sands, Sands with fines, and Sand. Silty Sand. COARSE-GRAINED 4 68 inches 74 inches gravelly sandy Granular Max: 4 Max: 8.4 materials (35 SOILS, Sands, Min: 1.4 Min: 6.6 loam pct. or less Sands with fines, passing No. Clayey sand. COARSE-GRAINED 200), Silty, or Clayey Gravel SOILS, Sands, and Sand. Sands with fines, Silty Sand.

Soil Map ID: 5

Soil Component Name: Water

Soil Surface Texture: sandy loam

Hydrologic Group: Class B - Moderate infiltration rates. Deep and moderately deep,

moderately well and well drained soils with moderately coarse

textures.

Soil Drainage Class: Hydric Status: Not hydric

Corrosion Potential - Uncoated Steel: Not Reported

Depth to Bedrock Min: > 0 inches

Depth to Watertable Min: > 0 inches

No Layer Information available.

#### **LOCAL / REGIONAL WATER AGENCY RECORDS**

EDR Local/Regional Water Agency records provide water well information to assist the environmental professional in assessing sources that may impact ground water flow direction, and in forming an opinion about the impact of contaminant migration on nearby drinking water wells.

## WELL SEARCH DISTANCE INFORMATION

DATABASE SEARCH DISTANCE (miles)

Federal USGS 1.000

Federal FRDS PWS Nearest PWS within 1 mile

State Database 1.000

#### FEDERAL USGS WELL INFORMATION

 MAP ID
 WELL ID
 FROM TP

 B6
 USGS40000138438
 1/2 - 1 Mile SW

 C8
 USGS40000138517
 1/2 - 1 Mile NW

 D11
 USGS40000138509
 1/2 - 1 Mile WNW

#### FEDERAL FRDS PUBLIC WATER SUPPLY SYSTEM INFORMATION

LOCATION FROM TP

MAP ID WELL ID

## FEDERAL FRDS PUBLIC WATER SUPPLY SYSTEM INFORMATION

MAP ID WELL ID LOCATION FROM TP

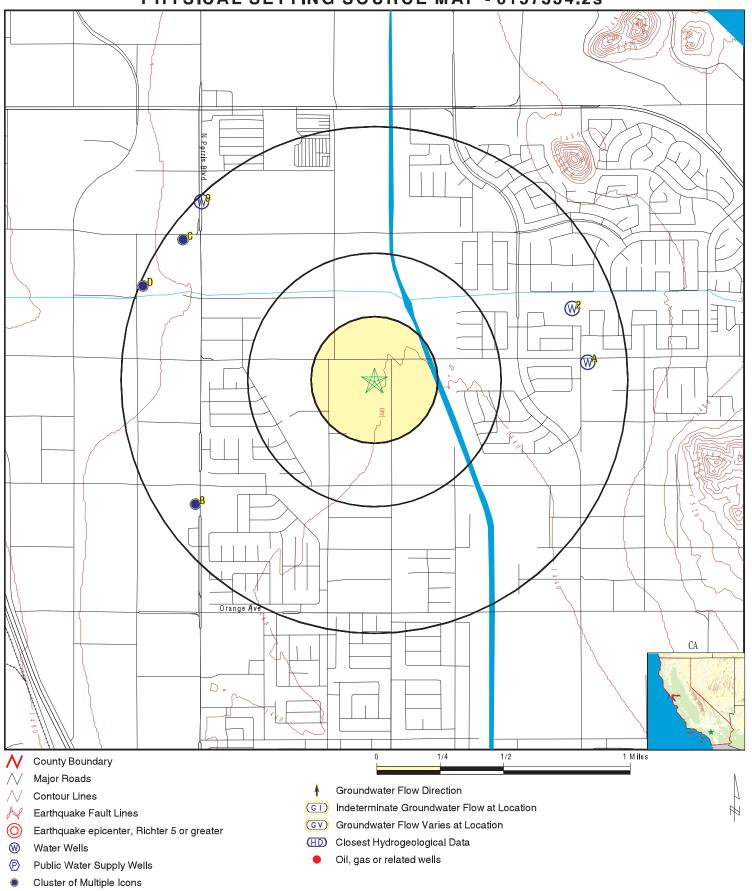
No PWS System Found

Note: PWS System location is not always the same as well location.

## STATE DATABASE WELL INFORMATION

MAP ID	WELL ID	LOCATION FROM TP
	CADWR8000005752	1/2 - 1 Mile East
2	4817	1/2 - 1 Mile ENE
B3	CADWR8000005704	1/2 - 1 Mile SW
B4	4818	1/2 - 1 Mile SW
A5	CADWR8000005753	1/2 - 1 Mile East
C7	CADWR8000005790	1/2 - 1 Mile NW
9	CADWR8000005806	1/2 - 1 Mile NW
D10	CADWR8000005777	1/2 - 1 Mile WNW

## PHYSICAL SETTING SOURCE MAP - 6157334.2s



SITE NAME: Rider North Assemblage ADDRESS: SWC E. Rider Street & Wilson Ave.

PERRIS CA 92571 LAT/LONG: 33.82899 / 117.21414 CLIENT: Partner Enginee CONTACT: Karli Mcmurray Partner Engineering and Science, Inc.

INQUIRY#: 6157334.2s

August 14, 2020 4:38 pm DATE:

Map ID Direction Distance

Elevation Database EDR ID Number

A1 East 1/2 - 1 Mile

CA WELLS CADWR8000005752

Higher

 State Well #:
 04S03W16B002S
 Station ID:
 48234

 Well Name:
 EMWD12414
 Well Use:
 Observation

 Well Type:
 Single Well
 Mell Dooth:
 117

Well Type: Single Well Well Depth: 117
Basin Name: San Jacinto Well Completion Rpt #: Not Reported

2 ENE CA WELLS 4817 1/2 - 1 Mile

Higher

 Seq:
 4817
 Prim sta c:
 04S/03W-09P01 S

 Frds no:
 3310009044
 County:
 33

District: 14 User id: WAT
System no: 3310009 Water type: G

Source nam: PERRIS II PUMPING PLANT #2 WELL Station ty: WELL/AMBNT/MUN/INTAKE

 Latitude:
 334959.0
 Longitude:
 1171159.0

 Precision:
 2
 Status:
 AR

Comment 1: Not Reported Comment 2: Not Reported Comment 3: Not Reported Comment 4: Not Reported Comment 5: Not Reported Comment 6: Not Reported

Comment 7: Not Reported

System no: 3310009 System nam: Eastern Municipal Wd

Hqname: EASTERN MUNICIPAL WATER DIST Address: P.O. Box 8300

 City:
 San Jacinto
 State:
 CA

 Zip:
 92381
 Zip ext:
 1300

 Pop serv:
 253705
 Connection:
 84839

Area serve: HEMET-SAN JACINTO-SUN CITY

Sample date: 01-AUG-17 Finding: 70. Chemical: CALCIUM Report units: MG/L

DIr: 0.

Sample date: 01-AUG-17 Finding: 0.384

Chemical: RADIUM 228 MDA95 Report units: PCI/L

Dlr: 0.

Sample date: 01-AUG-17 Finding: 0.363

Chemical: RADIUM 226 MDA95 Report units: PCI/L

Dlr: 0.

Sample date: 01-AUG-17 Finding: 0.47 Chemical: URANIUM MDA95 Report units: PCI/L

DIr: 0.

Sample date: 01-AUG-17 Finding: 0.972

Chemical: GROSS ALPHA MDA95 Report units: PCI/L

Dlr: 0.

Sample date: 01-AUG-17 Finding: 0.941

Chemical: URANIUM COUNTING ERROR Report units: PCI/L

DIr: 0.

Sample date: Chemical: Dlr:	01-AUG-17 URANIUM (PCI/L) 1.	Finding: Report units:	1.29 PCI/L
Sample date: Chemical: Dlr:	01-AUG-17 RADIUM 228 COUNTING ERROR 0.	Finding: Report units:	0.571 PCI/L
Sample date: Chemical: Dlr:	01-AUG-17 RADIUM 228 1.	Finding: Report units:	6.1e-002 PCI/L
Sample date: Chemical: Dlr:	01-AUG-17 RADIUM 226 COUNTING ERROR 0.	Finding: Report units:	0.119 PCI/L
Sample date: Chemical: Dlr:	01-AUG-17 GROSS BETA COUNTING ERROR 0.	Finding: Report units:	1.04 PCI/L
Sample date: Chemical: Dlr:	01-AUG-17 GROSS ALPHA COUNTING ERROR 0.	Finding: Report units:	1.69 PCI/L
Sample date: Chemical: Dlr:	01-AUG-17 GROSS ALPHA 3.	Finding: Report units:	5.58 PCI/L
Sample date: Chemical: Dlr:	01-AUG-17 AGGRSSIVE INDEX (CORROSIVITY) 0.	Finding: Report units:	11.7 Not Reported
Sample date: Chemical: Dlr:	01-AUG-17 TURBIDITY, LABORATORY 0.1	Finding: Report units:	3.9 NTU
Sample date: Chemical: Dlr:	01-AUG-17 TOTAL DISSOLVED SOLIDS 0.	Finding: Report units:	530. MG/L
Sample date: Chemical: Dlr:	01-AUG-17 SPECIFIC CONDUCTANCE 0.	Finding: Report units:	810. US
Sample date: Chemical: Dlr:	01-AUG-17 PH, LABORATORY 0.	Finding: Report units:	7.3 Not Reported
Sample date: Chemical: Dlr:	01-AUG-17 ALKALINITY (TOTAL) AS CACO3 0.	Finding: Report units:	150. MG/L
Sample date: Chemical: Dlr:	01-AUG-17 BICARBONATE ALKALINITY 0.	Finding: Report units:	180. MG/L
Sample date: Chemical: Dlr:	01-AUG-17 NITRATE (AS N) 0.4	Finding: Report units:	4.1 MG/L
Sample date: Chemical:	01-AUG-17 TOTAL ORGANIC CARBON (TOC)	Finding: Report units:	0.35 MG/L

Dlr: 0.3 01-AUG-17 Sample date: Finding: 260. HARDNESS (TOTAL) AS CACO3 Chemical: Report units: MG/L DIr: 0. Sample date: 01-AUG-17 Finding: 0.895 Chemical: **GROSS BETA MDA95** Report units: PCI/L DIr: 01-AUG-17 Sample date: Finding: 21. Chemical: **MAGNESIUM** Report units: MG/L DIr: 01-AUG-17 Sample date: Finding: 81. SODIUM Chemical: Report units: MG/L DIr: 01-AUG-17 140. Sample date: Finding: **CHLORIDE** Chemical: Report units: MG/L DIr: 01-AUG-17 Sample date: Finding: 61. Report units: Chemical: **SULFATE** MG/L DIr: 0.5 01-AUG-17 Sample date: Finding: 0.56 FLUORIDE (F) (NATURAL-SOURCE) Chemical: Report units: MG/L DIr: Sample date: 01-AUG-17 Finding: 53. Chemical: **SILICA** Report units: MG/L DIr: 0. Sample date: 01-AUG-17 Finding: 150. Chemical: **BARIUM** Report units: UG/L DIr: 100. 01-AUG-17 260. Sample date: Finding: Chemical: **BORON** Report units: UG/L DIr: 100. Sample date: 02-AUG-16 3.9 Finding: NITRATE + NITRITE (AS N) Report units: MG/L Chemical: DIr: 0.4 Sample date: 02-AUG-16 Finding: 480. TOTAL DISSOLVED SOLIDS Chemical: Report units: MG/L DIr: Sample date: 02-AUG-16 260. Finding: Chemical: **BORON** Report units: UG/L DIr: 100. Sample date: 02-AUG-16 Finding: 150. Chemical: **BARIUM** Report units: UG/L 100. DIr: Sample date: 02-AUG-16 Finding: 47. Report units: Chemical: SILICA MG/L DIr: 0.

Sample date: Chemical: Dlr:	02-AUG-16 FLUORIDE (F) (NATURAL-SOURCE) 0.1	Finding: Report units:	0.57 MG/L
Sample date: Chemical: Dlr:	02-AUG-16 SULFATE 0.5	Finding: Report units:	60. MG/L
Sample date: Chemical: Dlr:	02-AUG-16 CHLORIDE 0.	Finding: Report units:	130. MG/L
Sample date: Chemical: Dlr:	02-AUG-16 SODIUM 0.	Finding: Report units:	74. MG/L
Sample date: Chemical: Dlr:	02-AUG-16 MAGNESIUM 0.	Finding: Report units:	20. MG/L
Sample date: Chemical: Dlr:	02-AUG-16 CALCIUM 0.	Finding: Report units:	63. MG/L
Sample date: Chemical: Dlr:	02-AUG-16 HARDNESS (TOTAL) AS CACO3 0.	Finding: Report units:	240. MG/L
Sample date: Chemical: Dlr:	02-AUG-16 TOTAL ORGANIC CARBON (TOC) 0.3	Finding: Report units:	0.55 MG/L
Sample date: Chemical: Dlr:	02-AUG-16 NITRATE (AS N) 0.4	Finding: Report units:	3.9 MG/L
Sample date: Chemical: Dlr:	02-AUG-16 BICARBONATE ALKALINITY 0.	Finding: Report units:	180. MG/L
Sample date: Chemical: Dlr:	02-AUG-16 ALKALINITY (TOTAL) AS CACO3 0.	Finding: Report units:	140. MG/L
Sample date: Chemical: Dlr:	02-AUG-16 PH, LABORATORY 0.	Finding: Report units:	7.2 Not Reported
Sample date: Chemical: Dlr:	02-AUG-16 SPECIFIC CONDUCTANCE 0.	Finding: Report units:	930. US
Sample date: Chemical: Dlr:	02-AUG-16 AGGRSSIVE INDEX (CORROSIVITY) 0.	Finding: Report units:	11.6 Not Reported
Sample date: Chemical: Dlr:	04-AUG-15 SPECIFIC CONDUCTANCE 0.	Finding: Report units:	810. US
Sample date: Chemical:	04-AUG-15 PH, LABORATORY	Finding: Report units:	7.3 Not Reported

Dlr: 0.

Sample date: 04-AUG-15 Finding: 150. ALKALINITY (TOTAL) AS CACO3 Chemical: Report units: MG/L

DIr: 0.

Sample date: 04-AUG-15 Finding: 190. MG/L

Chemical: **BICARBONATE ALKALINITY** Report units:

DIr:

DIr:

04-AUG-15 0.54 Sample date: Finding: Chemical: TOTAL ORGANIC CARBON (TOC) Report units: MG/L

DIr: 0.3

Sample date: 04-AUG-15 Finding:

250. HARDNESS (TOTAL) AS CACO3 Chemical: Report units: MG/L

DIr:

04-AUG-15 Sample date: Finding: 67. **CALCIUM** Chemical: Report units: MG/L

DIr:

04-AUG-15 Sample date: Finding: 20.

**MAGNESIUM** Report units: Chemical: MG/L DIr:

04-AUG-15 76. Sample date: Finding:

Chemical: **SODIUM** Report units: MG/L

DIr:

Sample date: 04-AUG-15 Finding: 130. Chemical: CHLORIDE Report units: MG/L

DIr: 0.

Sample date: 04-AUG-15 Finding: 56.

Chemical: **SULFATE** Report units: MG/L DIr: 0.5

04-AUG-15 Finding: Sample date: 0.6

Chemical: FLUORIDE (F) (NATURAL-SOURCE) Report units: MG/L DIr: 0.1

04-AUG-15 Sample date: Finding: 53. Report units: MG/L Chemical: **SILICA** 

Sample date: 04-AUG-15 Finding: 150.

0.

Chemical: **BARIUM** Report units: UG/L DIr: 100.

Sample date: 04-AUG-15 250. Finding:

Chemical: **BORON** Report units: UG/L DIr: 100.

Sample date: 04-AUG-15 Finding: 510.

TOTAL DISSOLVED SOLIDS Chemical: Report units: MG/L DIr: 0.

Sample date: 04-AUG-15 Finding: 11.7

AGGRSSIVE INDEX (CORROSIVITY) Chemical: Report units: Not Reported

DIr: 0.

Sample date: Chemical: Dlr:	04-AUG-15 NITRATE (AS N) 0.4	Finding: Report units:	3.5 MG/L
Sample date: Chemical: Dlr:	04-AUG-15 NITRATE + NITRITE (AS N) 0.4	Finding: Report units:	3500. MG/L
Sample date: Chemical: Dlr:	03-NOV-14 GROSS BETA MDA95 0.	Finding: Report units:	1.21 PCI/L
Sample date: Chemical: Dlr:	03-NOV-14 RA-226 OR TOTAL RA BY 903.0 C.E. 0.	Finding: Report units:	0.241 PCI/L
Sample date: Chemical: Dlr:	03-NOV-14 URANIUM MDA95 0.	Finding: Report units:	0.3 PCI/L
Sample date: Chemical: Dlr:	03-NOV-14 GROSS ALPHA MDA95 0.	Finding: Report units:	1.25 PCI/L
Sample date: Chemical: Dlr:	03-NOV-14 URANIUM COUNTING ERROR 0.	Finding: Report units:	0.588 PCI/L
Sample date: Chemical: Dlr:	03-NOV-14 RADIUM 228 COUNTING ERROR 0.	Finding: Report units:	0.679 PCI/L
Sample date: Chemical: Dlr:	03-NOV-14 RADIUM 228 1.	Finding: Report units:	2.e-003 PCI/L
Sample date: Chemical: Dlr:	03-NOV-14 GROSS BETA COUNTING ERROR 0.	Finding: Report units:	1.2 PCI/L
Sample date: Chemical: Dlr:	03-NOV-14 GROSS ALPHA COUNTING ERROR 0.	Finding: Report units:	1.47 PCI/L
Sample date: Chemical: Dlr:	03-NOV-14 CHROMIUM, HEXAVALENT 1.	Finding: Report units:	6.7 UG/L
Sample date: Chemical: Report units:	03-NOV-14 RADIUM, TOTAL, MDA95-NTNC ONLY, BY PCI/L	Finding: ' 903.0 Dlr:	0.418 0.
Sample date: Chemical: Report units:	03-NOV-14 RA-226 FOR CWS OR TOTAL RA FOR NT PCI/L	Finding: NC BY 903.0 Dlr:	0.1 0.
Sample date: Chemical: Dlr:	03-NOV-14 RADIUM 228 MDA95 0.	Finding: Report units:	0.253 PCI/L
Sample date: Chemical:	12-AUG-13 TOTAL DISSOLVED SOLIDS	Finding: Report units:	530. MG/L

Dlr: 0. Sample date: 12-AUG-13 Finding: 150. **BARIUM** Chemical: Report units: UG/L DIr: 100. Sample date: 12-AUG-13 Finding: 48. Chemical: **SILICA** Report units: MG/L DIr: 0.53 Sample date: 12-AUG-13 Finding: Chemical: FLUORIDE (F) (NATURAL-SOURCE) Report units: MG/L DIr: 0.1 Sample date: 12-AUG-13 60. Finding: Chemical: SULFATE Report units: MG/L DIr: 0.5 12-AUG-13 Sample date: Finding: 130. Chemical: **CHLORIDE** Report units: MG/L DIr: 12-AUG-13 Sample date: Finding: 4.2 **POTASSIUM** Report units: Chemical: MG/L DIr: 0. 12-AUG-13 73. Sample date: Finding: Chemical: **SODIUM** Report units: MG/L DIr: Sample date: 12-AUG-13 Finding: 19. MAGNESIUM Chemical: Report units: MG/L DIr: 0. Sample date: 12-AUG-13 Finding: 65. Chemical: **CALCIUM** Report units: MG/L DIr: 0. Finding: 240. Sample date: 12-AUG-13 HARDNESS (TOTAL) AS CACO3 Chemical: Report units: MG/L DIr: Sample date: 12-AUG-13 200. Finding: **BICARBONATE ALKALINITY** Report units: MG/L Chemical: DIr: 12-AUG-13 Sample date: Finding: 160. Chemical: ALKALINITY (TOTAL) AS CACO3 Report units: MG/L DIr: Sample date: 12-AUG-13 Finding: 7.3 Chemical: PH, LABORATORY Report units: Not Reported DIr: 0.

Sample date:

Sample date:

Chemical:

Chemical:

DIr:

DIr:

12-AUG-13

12-AUG-13

0.

0.4

SPECIFIC CONDUCTANCE

NITRATE + NITRITE (AS N)

870.

US

4000.

MG/L

Finding:

Finding:

Report units:

Report units:

Sample date: 12-AUG-13 Finding: 250. Chemical: BORON Report units: UG/L

Dlr: 100.

Sample date: 06-AUG-12 Finding: 3900.
Chemical: NITRATE + NITRITE (AS N) Report units: MG/L

Dlr: 0.4

SW CA WELLS CADWR800005704
1/2 - 1 Mile

1/2 - 1 Mile Higher

> State Well #: 04S03W18J002S Station ID: 48235 Well Name: EMWD11067 Well Use: Observation Well Type: Single Well Well Depth: 697 Basin Name: San Jacinto Well Completion Rpt #: 395319

SW CA WELLS 4818

1/2 - 1 Mile Higher

Higher

Seq: 4818 Prim sta c: 04S/03W-18J02 S

 Frds no:
 3310009035
 County:
 33

 District:
 14
 User id:
 WAT

 System no:
 3310009
 Water type:
 G

Source nam:WELL FOLLICO - ABANDONEDStation ty:WELL/AMBNTLatitude:334919.0Longitude:1171332.0Precision:2Status:AB

Comment 1: Not Reported Comment 2: Not Reported Comment 4: Not Reported

Comment 5: Not Reported Comment 7: Not Reported

System no: 3310009 System nam: Eastern Municipal Wd

Comment 6:

Hqname: EASTERN MUNICIPAL WATER DIST Address: P.O. Box 8300

 City:
 San Jacinto
 State:
 CA

 Zip:
 92381
 Zip ext:
 1300

 Pop serv:
 253705
 Connection:
 84839

Area serve: HEMET-SAN JACINTO-SUN CITY

A.F.

A5 East 1/2 - 1 Mile

 State Well #:
 04S03W16B001S
 Station ID:
 48233

 Well Name:
 EMWD11060
 Well Use:
 Observation

Well Type: Single Well Well Depth: 92

Basin Name: San Jacinto Well Completion Rpt #: Not Reported

Not Reported

**CA WELLS** 

CADWR8000005753

Map ID Direction Distance

Elevation Database EDR ID Number

SW 1/2 - 1 Mile

**B6** 

FED USGS USGS40000138438

1/2 - 1 Mile Higher

Organization ID: USGS-CA

Organization Name: USGS California Water Science Center

Monitor Location: 004S003W18J003S Type: Well

Description: Not Reported HUC: Not Reported Drainage Area: Not Reported Drainage Area: Not Reported Drainage Area Units: Not Reported Contrib Drainage Area: Not Reported Contrib Drainage Area Units: Not Reported Not Reported

Aquifer: California Coastal Basin aquifers

Formation Type: Cenozoic Erathem Aquifer Type: Unconfined single aquifer

Construction Date: 19940203 Well Depth: 620
Well Depth Units: ft Well Hole Depth: 795

Well Hole Depth Units: ft

Ground water levels, Number of Measurements: 1 Level reading date: 2001-03-12 Feet below surface: 107.4 Feet to sea level: Not Reported

Note: Not Reported

**C**7

NW 1/2 - 1 Mile Higher

State Well #: Not Reported Station ID: 48227

Well Name: EMWD11049 Well Use: Irrigation Well Type: Single Well Well Depth: 432

Basin Name: San Jacinto Well Completion Rpt #: Not Reported

C8
NW
FED USGS
1/2 - 1 Mile
Higher

Organization ID: USGS-CA

Organization Name: USGS California Water Science Center

Monitor Location: 004S003W07J002S Well Type: Description: Not Reported HUC: 18070202 Drainage Area: Not Reported **Drainage Area Units:** Not Reported Contrib Drainage Area: Not Reported Contrib Drainage Area Unts: Not Reported

Aquifer: California Coastal Basin aquifers

Formation Type: Not Reported Aquifer Type: Not Reported Construction Date: Not Reported Well Depth: Not Reported Well Depth Units: Not Reported Well Hole Depth: Not Reported

Well Hole Depth Units: Not Reported

**CA WELLS** 

CADWR8000005790

USGS40000138517

Map ID Direction Distance

Elevation Database EDR ID Number

9 NW 1/2 - 1 Mile

CA WELLS CADWR8000005806

Higher

State Well #:Not ReportedStation ID:48226Well Name:EMWD11048Well Use:IrrigationWell Type:Single WellWell Depth:465

Basin Name: San Jacinto Well Completion Rpt #: Not Reported

D10 WNW

WNW CA WELLS CADWR8000005777

1/2 - 1 Mile Higher

State Well #:Not ReportedStation ID:48228Well Name:EMWD12404Well Use:IrrigationWell Type:Single WellWell Depth:0

Basin Name: San Jacinto Well Completion Rpt #: Not Reported

D11 WNW 1/2 - 1 Mile

NW FED USGS USGS40000138509

1/2 - 1 Mile Higher

Organization ID: USGS-CA

Organization Name: USGS California Water Science Center

Monitor Location: 004S003W07J001S Well Type: Description: Not Reported HUC: 18070202 Drainage Area: Not Reported Drainage Area Units: Not Reported Contrib Drainage Area: Not Reported Contrib Drainage Area Unts: Not Reported

Aquifer: California Coastal Basin aquifers

Formation Type: Not Reported Aquifer Type: Not Reported

Construction Date: Not Reported Well Depth: 420 Well Depth Units: ft Well Hole Depth: 420

Well Hole Depth Units: ft

## AREA RADON INFORMATION

State Database: CA Radon

Radon Test Results

Zipcode	Num Tests	> 4 pCi/L
92571	1	0

#### Federal EPA Radon Zone for RIVERSIDE County: 2

Note: Zone 1 indoor average level > 4 pCi/L.

: Zone 2 indoor average level >= 2 pCi/L and <= 4 pCi/L.

: Zone 3 indoor average level < 2 pCi/L.

Federal Area Radon Information for RIVERSIDE COUNTY, CA

Number of sites tested: 12

Area	Average Activity	% <4 pCi/L	% 4-20 pCi/L	% >20 pCi/L
Living Area - 1st Floor	0.117 pCi/L	100%	0%	0%
Living Area - 2nd Floor	0.450 pCi/L	100%	0%	0%
Basement	1.700 pCi/L	100%	0%	0%

## PHYSICAL SETTING SOURCE RECORDS SEARCHED

#### **TOPOGRAPHIC INFORMATION**

USGS 7.5' Digital Elevation Model (DEM)

Source: United States Geologic Survey

EDR acquired the USGS 7.5' Digital Elevation Model in 2002 and updated it in 2006. The 7.5 minute DEM corresponds to the USGS 1:24,000- and 1:25,000-scale topographic quadrangle maps. The DEM provides elevation data with consistent elevation units and projection.

Current USGS 7.5 Minute Topographic Map Source: U.S. Geological Survey

#### HYDROLOGIC INFORMATION

Flood Zone Data: This data was obtained from the Federal Emergency Management Agency (FEMA). It depicts 100-year and 500-year flood zones as defined by FEMA. It includes the National Flood Hazard Layer (NFHL) which incorporates Flood Insurance Rate Map (FIRM) data and Q3 data from FEMA in areas not covered by NFHL.

Source: FEMA

Telephone: 877-336-2627

Date of Government Version: 2003, 2015

NWI: National Wetlands Inventory. This data, available in select counties across the country, was obtained by EDR in 2002, 2005 and 2010 from the U.S. Fish and Wildlife Service.

State Wetlands Data: Wetland Inventory Source: Department of Fish and Wildlife

Telephone: 916-445-0411

#### HYDROGEOLOGIC INFORMATION

AQUIFLOW<sup>R</sup> Information System

Source: EDR proprietary database of groundwater flow information

EDR has developed the AQUIFLOW Information System (AIS) to provide data on the general direction of groundwater flow at specific points. EDR has reviewed reports submitted to regulatory authorities at select sites and has extracted the date of the report, hydrogeologically determined groundwater flow direction and depth to water table information.

#### **GEOLOGIC INFORMATION**

Geologic Age and Rock Stratigraphic Unit

Source: P.G. Schruben, R.E. Arndt and W.J. Bawiec, Geology of the Conterminous U.S. at 1:2,500,000 Scale - A digital representation of the 1974 P.B. King and H.M. Beikman Map, USGS Digital Data Series DDS - 11 (1994).

STATSGO: State Soil Geographic Database

Source: Department of Agriculture, Natural Resources Conservation Service (NRCS)

The U.S. Department of Agriculture's (USDA) Natural Resources Conservation Service (NRCS) leads the national Conservation Soil Survey (NCSS) and is responsible for collecting, storing, maintaining and distributing soil survey information for privately owned lands in the United States. A soil map in a soil survey is a representation of soil patterns in a landscape. Soil maps for STATSGO are compiled by generalizing more detailed (SSURGO) soil survey maps.

SSURGO: Soil Survey Geographic Database

Source: Department of Agriculture, Natural Resources Conservation Service (NRCS)

Telephone: 800-672-5559

SSURGO is the most detailed level of mapping done by the Natural Resources Conservation Service, mapping scales generally range from 1:12,000 to 1:63,360. Field mapping methods using national standards are used to construct the soil maps in the Soil Survey Geographic (SSURGO) database. SSURGO digitizing duplicates the original soil survey maps. This level of mapping is designed for use by landowners, townships and county natural resource planning and management.

## PHYSICAL SETTING SOURCE RECORDS SEARCHED

#### LOCAL / REGIONAL WATER AGENCY RECORDS

#### FEDERAL WATER WELLS

PWS: Public Water Systems

Source: EPA/Office of Drinking Water

Telephone: 202-564-3750

Public Water System data from the Federal Reporting Data System. A PWS is any water system which provides water to at least 25 people for at least 60 days annually. PWSs provide water from wells, rivers and other sources.

PWS ENF: Public Water Systems Violation and Enforcement Data

Source: EPA/Office of Drinking Water

Telephone: 202-564-3750

Violation and Enforcement data for Public Water Systems from the Safe Drinking Water Information System (SDWIS) after August 1995. Prior to August 1995, the data came from the Federal Reporting Data System (FRDS).

USGS Water Wells: USGS National Water Inventory System (NWIS)

This database contains descriptive information on sites where the USGS collects or has collected data on surface water and/or groundwater. The groundwater data includes information on wells, springs, and other sources of groundwater.

#### STATE RECORDS

Water Well Database

Source: Department of Water Resources

Telephone: 916-651-9648

California Drinking Water Quality Database Source: Department of Public Health

Telephone: 916-324-2319

The database includes all drinking water compliance and special studies monitoring for the state of California since 1984. It consists of over 3,200,000 individual analyses along with well and water system information.

#### OTHER STATE DATABASE INFORMATION

California Oil and Gas Well Locations

Source: Dept of Conservation, Geologic Energy Management Division

Telephone: 916-323-1779

Oil and Gas well locations in the state.

#### California Earthquake Fault Lines

Source: California Division of Mines and Geology

The fault lines displayed on EDR's Topographic map are digitized quaternary fault lines prepared in 1975 by the United State Geological Survey. Additional information (also from 1975) regarding activity at specific fault lines comes from California's Preliminary Fault Activity Map prepared by the California Division of Mines and Geology.

#### **RADON**

State Database: CA Radon

Source: Department of Public Health

Telephone: 916-210-8558 Radon Database for California

#### Area Radon Information

Source: USGS

Telephone: 703-356-4020

The National Radon Database has been developed by the U.S. Environmental Protection Agency

(USEPA) and is a compilation of the EPA/State Residential Radon Survey and the National Residential Radon Survey. The study covers the years 1986 - 1992. Where necessary data has been supplemented by information collected at

private sources such as universities and research institutions.

## PHYSICAL SETTING SOURCE RECORDS SEARCHED

EPA Radon Zones Source: EPA

Telephone: 703-356-4020

Sections 307 & 309 of IRAA directed EPA to list and identify areas of U.S. with the potential for elevated indoor

radon levels.

#### OTHER

Airport Landing Facilities: Private and public use landing facilities

Source: Federal Aviation Administration, 800-457-6656

Epicenters: World earthquake epicenters, Richter 5 or greater

Source: Department of Commerce, National Oceanic and Atmospheric Administration

California Earthquake Fault Lines: The fault lines displayed on EDR's Topographic map are digitized quaternary fault lines, prepared in 1975 by the United State Geological Survey. Additional information (also from 1975) regarding activity at specific fault lines comes from California's Preliminary Fault Activity Map prepared by the California Division of Mines and Geology.

## STREET AND ADDRESS INFORMATION

© 2015 TomTom North America, Inc. All rights reserved. This material is proprietary and the subject of copyright protection and other intellectual property rights owned by or licensed to Tele Atlas North America, Inc. The use of this material is subject to the terms of a license agreement. You will be held liable for any unauthorized copying or disclosure of this material.

# **APPENDIX D: QUALIFICATIONS**





#### **Education**

Bachelor of Arts, Political Science, University of California, Irvine, CA Diploma, Executive Assistant Business Program, Heald Business College, Hayward, CA

## **Registrations**

California EPA Registered Environmental Assessor I – 07364 California OSHA Certified Site Surveillance Technician No. 97-2116

## **Training**

40-Hour OSHA HAZWOPER Training EPA-Certified AHERA Asbestos Building Inspector EPA-Certified AHERA Contractor/Supervisor/Competent Person

## **Highlights**

15 + years of experience in the environmental due diligence industry:

Phase I Environmental Site Assessments

Phase II Environmental Site Assessments

**Property Condition Assessments** 

**Asbestos Surveys** 

**Transaction Screen Assessments** 

**Environmental Desktop Reviews and Reports** 

**UST Removal** 

Regulatory Work Plan Preparation for remediation of hazardous materials

Business Development / Client Relations

## **Experience Summary**

Ms. Thomas is a Project Assessor at Partner Engineering and Science, Inc. (Partner) and is located out of the Torrance, California office. She is responsible for conducting Phase I Environmental Site Assessments (ESA) including site reconnaissance, regulatory file review, historical research, interpretation of data and maps, and technical writing. Ms. Thomas has broad project experience from small privately owned properties to large portfolios of industrial sites in both the private and public sectors. This experience includes properties with impact to soil and groundwater from petroleum and solvent releases and required extensive regulatory file review. Ms. Thomas has received training in risk management and liability as it pertains to environmentally impacted properties.

#### **Project Experience**

Initial Site Assessment for Freeway Expansion, Los Angeles County, California. Performed an Initial Site Assessment for California Department of Transportation (Caltrans) for the Interstate 5 Freeway expansion project in Burbank, Glendale and Los Angeles, which included 10 miles of assessment area and many properties with hazardous materials, USTs and groundwater contamination issues.

*Initial Study and Biological Survey, Madera, California.* City of Madera, California: Performed an *Initial Study* for the City of Madera Wastewater Treatment Plant expansion project, which included a Biological Survey and assessment for hazardous materials.

800-419-4923 www.PARTNEResi.com

Phase I Environmental Site Assessment and Underground Storage Tank Removal, Beverly Hills, California. Project Manager for the removal of an old waste oil underground storage tank that was identified through due diligence research, which was subsequently removed and received case closure from the Los Angeles County Environmental Programs Division.

Phase II Environmental Site Assessment and Work Plan for Remedial Action, Garden Grove, California. Project Manager for site characterization of a former dry cleaner that included a soil gas survey, soil sampling and the installation of five groundwater monitoring wells. Ms. Thomas conducted the initial Phase II ESA, which identified soil and groundwater impact. Preparation of a Work Plan for site characterization was approved by the Santa Ana Regional Water Quality Control Board and implemented.

Phase II Environmental Site Assessment, Inglewood, California. Project Manager of a Phase II ESA on a former gas station property that was redeveloped in the early 1980s into a coin operated laundry mat. The client was a prospective buyer of the property. Limited information pertaining to the former gas station was identified at the local regulatory agencies; therefore, a Phase II scope of work was designed and implemented to best identify the former UST and piping locations. Significantly contaminated soil was identified.

Phase I Environmental Site Assessment, Downtown Los Angeles, California. Performed a Phase I ESA for the Los Angeles County Metropolitan Transportation Authority (MTA) for its Division One Bus Depot Expansion project on a site in downtown Los Angeles that was a former Texaco Super Truck Service Depot with former fueling, carwash and automotive services. Ms. Thomas has performed several Phase I ESA projects for the Los Angeles County MTA.

#### Contact

mathomas@partneresi.com





#### **Education**

M.S. Civil-Environmental Engineering, California State University, Fullerton B.S. Environmental Engineering, University of California, Riverside Coursework in Legal and Regulatory Framework for Environmental Management, University of California Irvine Coursework in Mold Inspection

## Registrations

Professional Engineer, Colorado
Engineer-In Training (EIT), California
State of California Registered Environmental Assessor (program canceled in July 2012)
LEED Green Associate (GA) Accredited Professional, United States Green Building Council
AHERA Certified Building Inspector for Asbestos

OSHA 40-hour HAZWOPER, Operations Level Health and Safety Training

## **Training**

OSHA 10-hour Construction Safety Training
Trained/Certified – Hazardous Waste in California, US Department of Transportation Hazardous Materials
Transportation, and USEPA Hazardous/Toxic Waste management (LION)

## **Highlights**

Over 16 years in the environmental and engineering consulting industry with institutional and private clients Environmental Engineer Extensive knowledge of real estate due diligence Phase I and Phase II Environmental Site Assessments Site Mitigation and Remediation

#### **Experience Summary**

Ms. Ponce is an environmental engineer with more than 16 years of experience in the environmental and engineering services industries. As a Principal and National Client Manager working within Partner's Investment Advisory Group, Ms. Ponce strives to provide the expected high level of client service for the Equity Asset Management industry.

Ms. Ponce has significant experience in the field of environmental due diligence, site assessment, remediation, and regulatory compliance. Ms. Ponce provides environmental support to clients nationwide during the acquisition, disposition, development, and on-going management and operation of commercial, industrial, and multifamily residential properties.

Ms. Ponce has considerable experience in Phase I and Phase II Environmental Site Assessments (ESAs) of commercial, agricultural, and industrial properties and projects involving water quality, soil quality, and regulatory compliance including hazardous and solid waste site characterization and remediation; remediation system design installation, and operation; tank removals; asbestos surveys; lead-based paint surveys; radon studies; mold assessments; lead-in water sampling and analysis; and technical reporting.

800-419-4923 www.PARTNEResi.com

Ms. Ponce has been involved with feasibility and treatability studies associated with several remediation projects including soil and groundwater treatment systems, UST/LUST closures, and management of construction soils generated during redevelopment of agricultural and industrial properties. Other equity and finance level services managed and directed by Ms. Ponce include management of Property Condition Assessments, ALTA Land Surveys, zoning reports, Seismic Risk Assessments (PML), Construction Risk Management, construction monitoring services, and construction document cost review analysis.

Real estate investors, financial institutions, insurance lenders, property managers, developers, and brokers have come to rely on her advice and judgment to help them with their real estate business decisions. Ms. Ponce is a dedicated professional who takes pride and pleasure in meeting her client's needs and spearheading and assembling the team with the expertise to handle any issue that may come up during the real estate transaction.

## **Project Experience**

Ms. Ponce has conducted, managed, and directed thousands of ESAs, industrial hygiene, and engineering assessments throughout her career, nationally and globally. The following select projects and client base provide a glimpse of her consulting experience and due diligence background:

Ford Leasing Development Company / Sunset Ford, Westminster, California. Conducted a Phase I and II ESA and remedial activities at a closing automobile dealership with 41 service bays containing active, decommissioned, or removed in-ground hydraulic vehicle lifts. The Phase II ESA identified petroleum hydrocarbon and VOC impacts in soil and groundwater in the immediate vicinity of the lifts. Based on the identified impacts, managed the removal of all lifts and contaminated soil under regulatory oversight and conducted a comprehensive site investigation, including well installation and soil, groundwater, and soil vapor sampling. Prepared and submitted final reports to the client and regulatory agencies and obtained regulatory site closure.

*UBS Realty Investors, LLC, Riverside, California.* Conducted a Phase I ESA of an approximately 36-acre commercial shopping center containing retail stores; restaurants; banks; grocery stores; a movie theater; hair, nail, and beauty salons; and a dry cleaner in a total of 16 buildings. Work included site reconnaissance, tenant inspections, site history review, database search, and final report preparation with recommendations for additional assessment.

USDA Forest Service, Mountain Center, California. Prepared a Soil Excavation and Groundwater Well Installation Workplan to assess a release that was discovered during the removal of two 1,000-gallon USTs. Elevated contaminant concentrations were detected in confirmation soil samples collected at that time. Installed one groundwater monitoring well into fractured bedrock and later abandoned the well due to planned excavation activities in the area. A groundwater sample collected prior to well abandonment contained elevated contaminant concentrations. Prepared a Site Investigation Summary Report summarizing site activities and investigations to date. Prepared a Groundwater Assessment Workplan to assess the extent of contaminant concentrations in groundwater. Site assessment work is pending.

American Golf Corporation, Eighteen Sites in Southern California. Managed underground storage tank removal and closure activities. Work included performing initial confirmation soil sampling and analysis and subsequent monitoring and soil and/or groundwater testing in association with the removal of the



underground storage tanks, associated dispensers, and piping at sixteen sites located throughout Southern California. Prepared soil and/or groundwater investigation workplans as needed to address contamination issues at several of the sites and closure reports for the various State and local authorities. To date, regulatory closure has been obtained at most of the facilities. Currently managing ongoing monitoring and/or remediation is occurring at several of the facilities.

G.E. Capital, Tijuana, Mexico. Managed and conducted more than 30 Phase I and Phase II ESAs for active and proposed industrial developments within various areas of Tijuana, Mexico. Work included site reconnaissance, site history review, and final report preparation.

#### **Affiliations**

Member, Commercial Real Estate Development Association (NAIOP)

Member, Urban Land Institute (ULI)

Member, National Ground Water Association (NGWA)

Associate Member, American Society of Civil Engineers (ASCE)

Member, Commercial Real Estate Women (CREW)

Member, Groundwater Resources Association (GRA) of California

Intern Environmental Engineer, American Academy of Environmental Engineers (AAEE)

Member, International Council of Shopping Centers (ICSC)

#### Contact

mponce@partneresi.com

