PERRIS VALLEY COMMERCE CENTER

CITY OF PERRIS, RIVERSIDE COUNTY, CALIFORNIA

Habitat Assessment and Western Riverside County Multiple Species Habitat Conservation Plan Consistency Analysis

Prepared For:

Pacific Development Partners, LLC

30220 Rancho Viejo Road, Suite B San Juan Capistrano, California 92675 Contact: *Lars Andersen*

Prepared By:

ELMT Consulting, Inc.

2201 N. Grand Avenue #10098 Santa Ana, California 92711 Contact: *Travis J. McGill* 714.716.5050

PERRIS VALLEY COMMERCE CENTER

CITY OF PERRIS, RIVERSIDE COUNTY, CALIFORNIA

PERRIS USGS 7.5-MINUTE TOPOGRAPHIC QUADRANGLE SECTION 7, TOWNSHIP 4 SOUTH, RANGE 3 WEST APN: 303-060-020

Habitat Assessment and Western Riverside County Multiple Species Habitat Conservation Plan Consistency Analysis

The undersigned certify that the statements furnished in this report and exhibits present data and information required for this biological evaluation, and the facts, statements, and information presented is a complete and accurate account of the findings and conclusions to the best of our knowledge and beliefs.

Travis J. McGill Director/Biologist

Thomas J. McGill, Ph.D. Managing Director

Table of Contents

Section 1	Introduction	1
1.1	Project Location	2
1.2	Project Description	2
Section 2	Methodology	6
2.1	Western Riverside County MSHCP Consistency Analysis	6
2.1.1	Riparian/Riverine Areas and Vernal Pools	6
2.1.2	Narrow Endemic Plant Species	7
2.1.3	Urban/Wildlands Interface Guidelines	7
2.1.4	Additional Survey Needs and Procedures	7
2.2	Literature Review	7
2.3	Field Investigation	8
2.4	Soil Series Assessment.	9
2.5	Plant Communities	9
2.6	Plants	9
2.7	Wildlife	9
2.8	Riparian/Riverine Habitat and Jurisdictional Drainages and Wetlands	10
2.9	Stephens' Kangaroo Rat Habitat Conservation Plan	10
Section 3	Existing Conditions	11
3.1	Local Climate	11
3.2	Topography and Soils	11
3.3	Surrounding Land Uses	11
Section 4	Discussion	13
4.1	Site Conditions	13
4.2	Vegetation	14
4.3	Wildlife	16
4.3.1	Fish	16
4.3.2	Amphibians	16
4.3.3	Reptiles	16
4.3.4	Birds	16
4.3.5	Mammals	17
4.4	Nesting Birds	17
4.5	Wildlife Corridors and Linkages	17

Section 7	References	32
Section 6	Conclusion and Recommendtions	28
5.4.2	Nesting Birds	27
5.4.1	Burrowing Owl	26
5.4	Additional MSHCP Considerations	26
5.3	Urban/Wildlands Interface Guidelines	26
5.2	Narrow Endemic Plant Species	25
5.1.2	Vemal Pools	23
5.1.1	Riparian/Riverine Areas	23
5.1	Riparian/Riverine Areas and Vernal Pools	23
Section 5	MSHCP Consistency Analysis	23
4.9	Critical Habitat	21
4.8	Critical Habitat	21
4.7.3	Special-Status Plant Communities	21
4.7.2	Special-Status Wildlife	20
4.7.1	Special-Status Plants	20
4.7	Special-Status Biological Resources	19
4.6	State and Federal Jurisdictional Areas	18

EXHIBITS

Exhibit 1:	Regional Vicinity	3
	Site Vicinity	
Exhibit 3:	Project Site.	5
	Soils	
Exhibit 5:	Vegetation	15
Exhibit 6:	Critical Habitat	22
Exhibit 7:	MSHCP Conservation Areas	24

APPENDIX

Appendix A Project Site Plans

Appendix B Site Photographs

Appendix C National Wetlands Inventory Map

Appendix D Potentially Occurring Special-Status Biological Resources

Appendix E Regulations

Section 1 Introduction

This report contains the findings of ELMT Consulting's (ELMT) Habitat Assessment and Western Riverside County Multiple Species Habitat Conservation Plan (MSHCP) consistency analysis for the proposed Perris Valley Commerce Center project located within Assessor Parcel Number (APN) 303-060-020 on the southwest corner of the intersection of Ramona Expressway and North Perris Boulevard (project or project site) in the City of Perris, Riverside County, California. The habitat assessment was conducted by ELMT biologists Travis J. McGill and Jacob H. Lloyd Davies on February 26, 2020 to document baseline conditions and assess the potential for special-status plant and wildlife species to occur on the project site that could pose a constraint to development of the proposed project. The site was also evaluated for its potential to support natural drainage features, ponded areas, and/or water bodies that have the potential to fall under the regulatory authority of the of the United States Army Corps of Engineers (Corps), Regional Water Quality Control Board (Regional Board), California Department of Fish and Wildlife (CDFW), or qualify as riparian/riverine habitat under the MSHCP. Additionally, this report provides an indepth assessment of the suitability of the on-site habitat to support burrowing owl (Athene cunicularia), as well as several other special-status plant and wildlife species identified by the California Department of Fish and Wildlife's (CDFW) California Natural Diversity Database (CNDDB), MSHCP and other electronic databases as potentially occurring in the vicinity of the project site.

The Western Riverside County Regional Conservation Authority (RCA) MSHCP Information Map was queried to determine if the MSHCP identifies any potential survey requirements for the project. Further, the project site was reviewed against the MSHCP to determine if the site is located within any MSHCP areas including Criteria Cells (core habitat and wildlife movement corridors) or areas proposed for conservation. Based on the RCA MSHCP Information Map query and review of the MSHCP, it was determined that the project site is located within the Mead Valley Area Plan of the MSHCP, but is not located within any Criteria Cells or MSHCP Conservation Areas. Further, it was determined that the project site is only located within the designated survey area for burrowing owl (*Athene cuincularia*).

Additionally, the proposed project is located within the boundaries of the Perris Valley Commerce Center Specific Plan (PVCCSP). The Final Environmental Impact Report (EIR) for the PVCC was adopted in 2012. The PVCCSP includes both developed and undeveloped land encompassing a patchwork of residential, commercial, and industrial development interspersed with agricultural fields and vacant land. Section 4.3, Biological Resources, of the PVCCSP EIR (January 2012) includes an assessment of potential impacts to biological resources resulting from development of land uses allowed under the PVCCSP, including the proposed project. Section 4.3 of the PVCCSP EIR includes a discussion of the setting (existing biological resources) and related regulations that remain applicable to this project and are discussed in detail in this report.

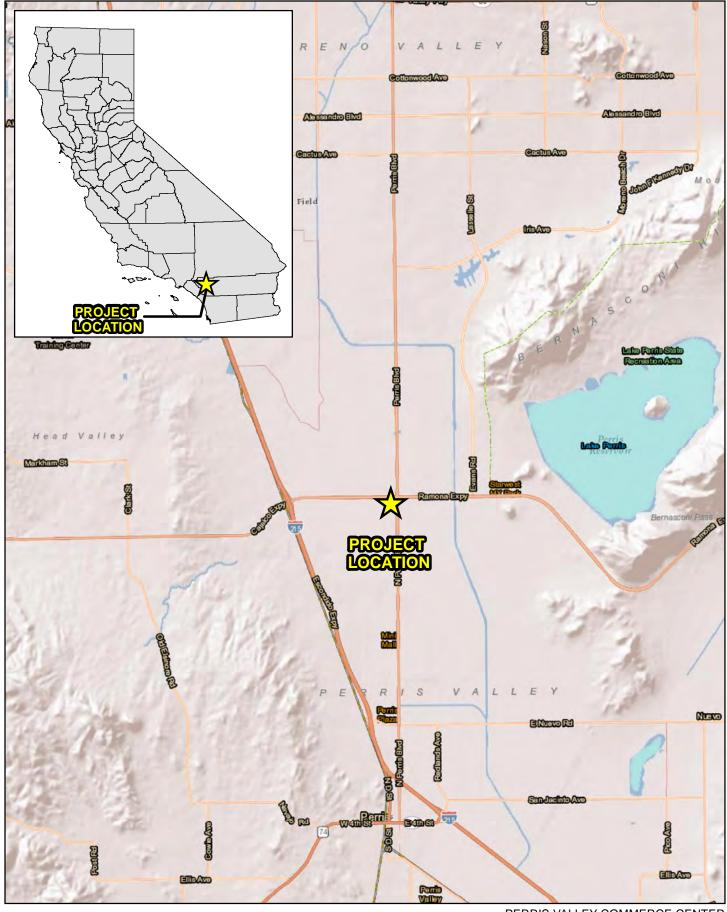
¹ As used in this report, "special-status" refers to plant and wildlife species that are federally, State, and MSHCP listed, proposed, or candidates; plant species that have been designated with a California Native Plant Society Rare Plant Rank; wildlife species that are designated by the CDFW as fully protected, species of special concern, or watch list species; and specially protected natural vegetation communities as designated by the CDFW.

1.1 PROJECT LOCATION

The project site is generally located east of Interstate 215, west of Lake Perris, south of State Route 60, and north or State Route 74 in the City of Perris, Riverside County, California (Exhibit 1, Regional Vicinity). The project site is depicted on the Perris quadrangle of the United States Geological Survey's (USGS) 7.5-minute topographic map series in Section 7 of Township 4 South, Range 3 West (Exhibit 2, Site Vicinity). Specifically, the project site is located on the southwest corner of the intersection of Ramona Expressway and North Perris Boulevard within APN 303-060-020 (Exhibit 3, Project Site).

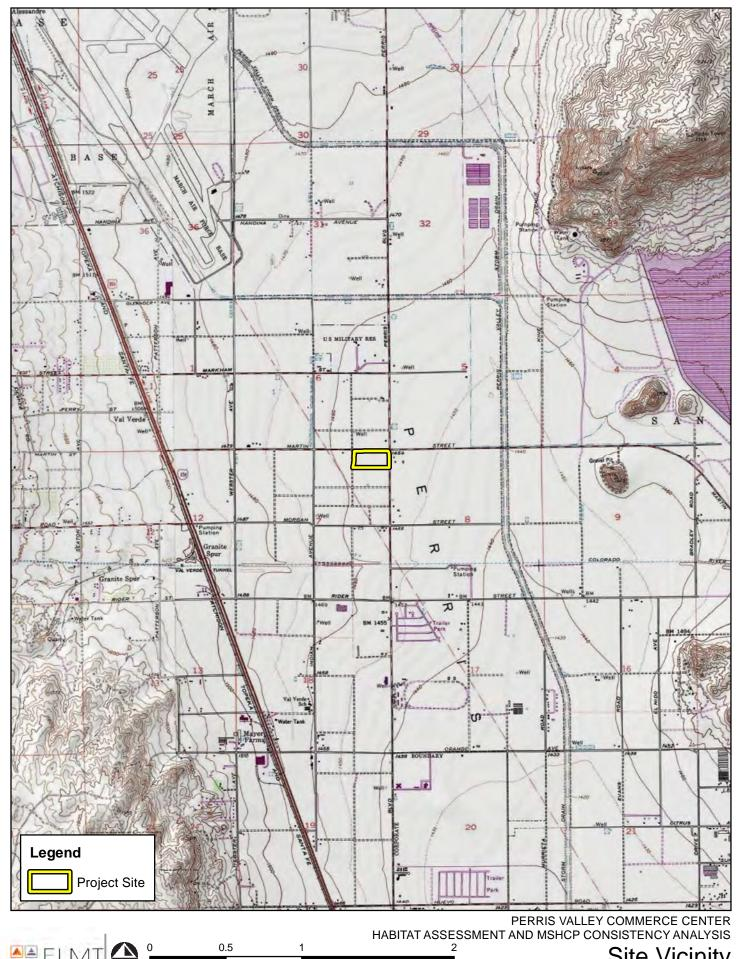
1.2 PROJECT DESCRIPTION

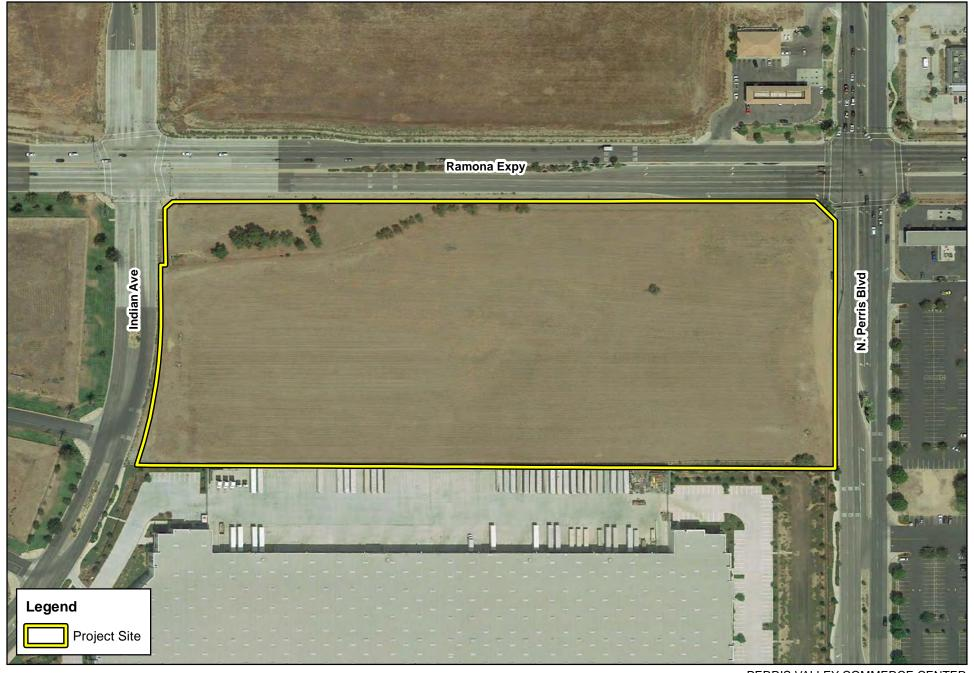
The project proposes to prepare entitlement packages required to allow for a change in land use from Commercial to Industrial and for the construction of an industrial building with a projected use of high-cube warehouse, Specific Plan Amendment, and Environmental Impact Report (EIR). The project consists of the grading for, and construction of a single high-cube warehouse and adjoining office space, trailer and auto parking, and associated landscaping. Refer to Appendix A, *Project Site Plans*. The proposed building area will consist of approximately 347,919 square feet of depot and office space. Associated parking will include 82 trailer spaces and 145 standard automobile spaces. Total landscaping will encompass 126,622 square feet. Access will be provided by four proposed driveways, two each on North Perris Boulevard and Indian Avenue.



PERRIS VALLEY COMMERCE CENTER HABITAT ASSESSMENT AND MSHCP CONSISTENCY ANALYSIS







AA ELMT



PERRIS VALLEY COMMERCE CENTER HABITAT ASSESSMENT AND MSHCP CONSISTENCY ANALYSIS

Section 2 Methodology

A literature review and records search were conducted to determine which special-status biological resources have the potential to occur on or within the general vicinity of the project site. In addition to the literature review, a general habitat assessment or field investigation of the project site was conducted. The field investigation was conducted to document existing conditions within the project site and assess the potential for special-status biological resources to occur.

2.1 WESTERN RIVERSIDE COUNTY MSHCP CONSISTENCY ANALYSIS

The project site is located in the Mead Valley Area Plan of the MSHCP. While the project is not specifically identified as a Covered Activity in the MSHCP, under Section 7.1, *Covered Activities Outside Criteria Area and PQP Lands*, public and private development that are outside of Criteria Areas and Public/Quasi-Public (PQP)² Lands are permitted under the MSHCP, subject to consistency with MSHCP policies that apply to area outside of Criteria Areas. As such, to achieve coverage, the project must be consistent with the following policies of the MSHCP:

- The policies for the protection of species associated with Riparian/Riverine areas and vernal pools as set forth in Section 6.1.2 of the MSHCP;
- The policies for the protection of Narrow Endemic Plant Species as set forth in Section 6.1.3;
- The Urban/Wildlands Interface Guidelines as set forth in Section 6.1.4;
- The requirements for conducting additional surveys as set forth in Section 6.3.2; and
- Fuels management guidelines as set forth in Section 6.4.

The project site was reviewed to determine consistency with the MSHCP. Geographic Information System (GIS) software was utilized to map the project site in relation to MSHCP areas including Criteria Cells (core habitat and wildlife movement corridors) and areas proposed for conservation.

2.1.1 Riparian/Riverine Areas and Vernal Pools

The MSHCP requires that an assessment be completed if impacts to riparian/riverine areas and vernal pools will occur as a result of implementation of the proposed project. According to the MSHCP, the documentation for the assessment shall include mapping and a description of the functions and values of the mapped areas with respect to the species listed in Section 6.1.2 of the MSHCP, *Protection of Species Associated with Riparian/Riverine Areas and Vernal Pools*.

Perris Valley Commerce Center Habitat Assessment and MSHCP Consistency Analysis

² PQP Lands are a subset of MSHCP Conservation Area lands totaling approximately 347,000 acres of lands known to be in public/private ownership and expected to be managed for open space value and/or in a manner that contributes to the Conservation of Covered Species (including lands contained in existing reserves). The acreage of PQP Lands has been accounted for in the MSHCP tracking process for assembling the Conservation Area.

Riparian/riverine areas are areas dominated by trees, shrubs, persistent emergent plants, or emergent mosses and lichens which occur close to or are dependent upon nearby freshwater, or areas with freshwater flowing during all or a portion of the year. Conservation of these areas is intended to protect habitat that is essential to a number of listed or special-status water-dependent fish, amphibian, avian, and plant species. In general, surface drainage features indicated as blue-line streams on USGS maps that are observed or expected to exhibit evidence of flow are considered potential riparian/riverine habitat.

2.1.2 Narrow Endemic Plant Species

Section 6.1.3 of the MSHCP, *Protection of Narrow Endemic Plant Species*, states that the MSHCP database does not provide sufficient detail to determine the extent of the presence/distribution of Narrow Endemic Plant Species within the MSHCP Plan Area. Additional surveys may be needed to gather information to determine the presence/absence of these species to ensure that appropriate conservation of these species occurs. Based on the RCA MSHCP Information Map query and review of the MSHCP, it was determined that the project site is not located within the designated survey area for Narrow Endemic Plant Species as depicted in Figure 6-1 within Section 6.1.3 of the MSHCP.

2.1.3 Urban/Wildlands Interface Guidelines

Section 6.1.4 of the MSHCP, *Guidelines Pertaining to Urban/Wildlands Interface*, is intended to address indirect effects associated with development in proximity to MSHCP Conservation Areas. The Urban/Wildlife Interface Guidelines are intended to ensure that indirect project-related impacts to the MSHCP Conservation Area, including drainage, toxics, lighting, noise, invasive plant species, barriers, and grading/land development, are avoided or minimized. The project site is not located within or in close proximity of any Criteria Cells or designated conservation areas. Therefore, the proposed project will not need to comply with the Urban/Wildlands Interface Guidelines.

2.1.4 Additional Survey Needs and Procedures

Section 6.3.2 of the MSHCP, *Additional Survey Needs and Procedures*, states that additional surveys may be needed for certain species in order to achieve coverage for these species. Based on the RCA MSHCP Information Map query and review of the MSHCP, it was determined that the project site is located within the designated survey area for burrowing owl as depicted in Figure 6-4 within Section 6.3.2 of the MSHCP. However, the project site is not located within any other species survey area.

2.2 LITERATURE REVIEW

The first step in determining if a project is consistent with the above listed sections of the MSHCP is to conduct a literature review and records search for special-status biological resources potentially occurring on or within the vicinity of the project site. Previously recorded occurrences of special-status plant and wildlife species and their proximity to the project site were determined through a query of the CDFW's QuickView Tool in the Biogeographic Information and Observation System (BIOS), CNDDB Rarefind 5, the California Native Plant Society's (CNPS) Electronic Inventory of Rare and Endangered Vascular Plants of California, Calflora Database, compendia of special-status species published by CDFW, the United

States Fish and Wildlife Service (USFWS) species listings, and species covered within the MSHCP and associated technical documents.

Literature detailing biological resources previously observed in the vicinity of the project site and historical land uses were reviewed to understand the extent of disturbances to the habitats on-site. Standard field guides and texts on special-status and non-special-status biological resources were reviewed for habitat requirements, as well as the following resources:

- Google Earth Pro historic aerial imagery (2002-2018);
- Historic Aerials (1966-2016);
- 2006 Burrowing Owl Survey Instructions for the Western Riverside Multiple Species Habitat Conservation Plan Area;
- United States Department of Agriculture (USDA) Natural Resource Conservation Service (NRCS), Soil Survey³;
- USFWS Critical Habitat designations for Threatened and Endangered Species;
- Stephens' Kangaroo Rat Habitat Conservation Plan; and
- RCA MSHCP Information Map.

The literature review provided a baseline from which to inventory the biological resources potentially occurring on the project site. The CNDDB database was used, in conjunction with ArcGIS software, to locate the nearest recorded occurrences of special-status species and determine the distance from the project site.

2.3 FIELD INVESTIGATION

ELMT biologists Travis J. McGill and Jacob H. Lloyd Davies evaluated the extent and conditions of the plant communities found within the boundaries of the project site on February 26, 2020. Plant communities identified on aerial photographs during the literature review were verified in the field by walking meandering transects through the on-site plant communities and along boundaries between plant communities. The plant communities were evaluated for their potential to support special-status plant and wildlife species. In addition, field staff identified any natural corridors and linkages that may support the movement of wildlife through the area.

Special attention was given to special-status habitats and/or undeveloped areas, which have higher potentials to support special-status plant and wildlife species. Areas providing suitable habitat for burrowing owl were closely surveyed for signs of presence during the field survey. Methods to detect the

Perris Valley Commerce Center Habitat Assessment and MSHCP Consistency Analysis

³ A soil series is defined as a group of soils with similar profiles developed from similar parent materials under comparable climatic and vegetation conditions. These profiles include major horizons with similar thickness, arrangement, and other important characteristics, which may promote favorable conditions for certain biological resources.

presence of burrowing owls included direct observation, aural detection, and signs of presence including pellets, white wash, feathers, or prey remains.

All plant and wildlife species observed, as well as dominant plant species within each plant community, were recorded. Wildlife detections were made through observation of scat, trails, tracks, burrows, nests, and/or visual and aural observation. In addition, site characteristics such as soil condition, topography, hydrology, anthropogenic disturbances, indicator species, condition of on-site plant communities, and presence of potential jurisdictional drainage and/or wetland features were noted.

2.4 SOIL SERIES ASSESSMENT

On-site and adjoining soils were researched prior to the field survey using the USDA NRCS Soil Survey for Western Riverside Area, California. In addition, a review of the local geological conditions and historical aerial photographs was conducted to assess the ecological changes that the project site has undergone.

2.5 PLANT COMMUNITIES

Plant communities were mapped using 7.5-minute USGS topographic base maps and aerial photography. The plant communities were delineated on an aerial photograph, classified in accordance with those described in the MSHCP, and then digitized into GIS Arcview. The Arcview application was used to compute the area of each plant community in acres.

2.6 PLANTS

Common plant species observed during the field survey were identified by visual characteristics and morphology in the field and recorded in a field notebook. Unusual and less familiar plants were photographed in the field and identified in the office using taxonomic guides. Taxonomic nomenclature used in this study follows the 2012 Jepson Manual (Hickman 2012). In this report, scientific names are provided immediately following common names of plant species (first reference only).

2.7 WILDLIFE

Wildlife species detected during field surveys by sight, calls, tracks, scat, or other sign were recorded during surveys in a field notebook. Field guides were used to assist with identification of wildlife species during the survey included The Sibley Field Guide to the Birds of Western North America (Sibley 2003), A Field Guide to Western Reptiles and Amphibians (Stebbins 2003), and A Field Guide to Mammals of North America (Reid 2006). Although common names of wildlife species are fairly well standardized, scientific names are provided immediately following common names in this report (first reference only).

2.8 RIPARIAN/RIVERINE HABITAT AND JURISDICTIONAL DRAINAGES AND WETLANDS

Aerial photography was reviewed prior to conducting the field investigation. The aerials were used to locate and inspect potential natural drainage features, ponded areas, or water bodies that may be considered riparian/riverine habitat and/or fall under the jurisdiction of the Corps, Regional Board, or CDFW. In general, surface drainage features indicated as blue-line streams on USGS maps that are observed or expected to exhibit evidence of flow are considered potential riparian/riverine habitat and are also subject to State and federal regulatory authorities.

2.9 STEPHENS' KANGAROO RAT HABITAT CONSERVATION PLAN

Separate from the consistency review against the policies of the MSHCP, Riverside County established a boundary in 1996 for protecting the Stephens' kangaroo rat (*Dipodomys stephensi*), a federally endangered and state threatened species. The Stephens' kangaroo rat is protected under the Stephens' Kangaroo Rat Habitat Conservation Plan (County Ordinance No. 663.10; SKR HCP). As described in the MSHCP Implementation Agreement, a Section 10(a) Permit, and California Fish and Game Code Section 2081 Management Authorization were issued to the Riverside County Habitat Conservation Agency (RCHCA) for the Long-Term SKR HCP and was approved by the USFWS and CDFW in August 1990 (RCHCA 1996). Relevant terms of the SKR HCP have been incorporated into the MSHCP and its Implementation Agreement. The SKR HCP will continue to be implemented as a separate HCP; however, to provide the greatest conservation for the largest number of Covered Species, the Core Reserves established by the SKR HCP are managed as part of the MSHCP Conservation Area consistent with the SKR HCP. Actions shall not be taken as part of the implementation of the SKR HCP that will significantly affect other Covered Species. Take of Stephens' kangaroorat outside of the boundaries but within the MSHCP area is authorized under the MSHCP and the associated permits.

The project site is located within the Mitigation Fee Area of the SKR HCP. Therefore, the applicant will be required to pay the SKR HCP Mitigation Fee prior to development of the project site.

Section 3 Existing Conditions

3.1 LOCAL CLIMATE

The City of Perris features a somewhat cooler version of a Mediterranean climate, or semi-arid climate, with warm, sunny, dry summers and cool, rainy, mild winters. Relative to other areas in Southern California, winters are colder with frost and with chilly to cold morning temperatures common. Climatological data obtained for the City of Riverside indicates the annual precipitation averages 10.4 inches per year. Almost all of the precipitation in the form of rain occurs in the months between November and April, with hardly any occurring between the months of May and October. The wettest months are February and November, with monthly average totals precipitation of 1.93 and 1.97 inches, respectively, and the driest months are June and August, both with monthly average total precipitation of 0.06 inches. The average maximum and minimum temperatures are 78.7 and 45.3 degrees Fahrenheit (° F), respectively, with August (monthly average high 96.9° F) being the hottest month and January (monthly average low 34.7° F) being the coldest. The temperature during the site visit was in the low-70s ° F with clear skies and calm winds.

3.2 TOPOGRAPHY AND SOILS

The project site is relatively flat with no areas of significant topographic relief. On-site elevations range from approximately 1,452 to 1,465 feet above sea level and generally slopes from southwest to northeast. According to the Custom Soil Resource Report, the project site is underlain by the following soil units: Exeter sandy loam, deep (0 to 2 percent slopes), Greenfield sandy loam (0 to 2 percent slopes), and Pachappa fine sandy loam (0 to 2 percent slopes) (Exhibit 4, *Soils*). Soils on-site have been mechanically disturbed from historic land uses (i.e., grading/disking activities).

3.3 SURROUNDINGLAND USES

Land uses in the vicinity of the project site primarily consists of industrial, commercial and residential developments, and undeveloped/vacant parcels. The project site is bordered by commercial development and undeveloped, vacant land to the north, commercial development to the east, and industrial developments to the south and west. Indian Avenue borders the western boundary, Ramona Expressway borders the northern boundary, and North Perris Boulevard borders the eastern boundary of the project site.



O 125 250 500

Source: Google Earth Aerial Imagery, Soil Survey Geodatabase, Riverside County

PERRIS VALLEY COMMERCE CENTER HABITAT ASSESSMENT AND MSHCP CONSISTENCY ANALYSIS

Soils

Section 4 Discussion

4.1 SITE CONDITIONS

The project site primarily consists of vacant, undeveloped land that has been subject to a variety of anthropogenic disturbances associated with historic agricultural activities, surrounding development, and routine weed abatement/disking activities. Historic aerials show these activities have been ongoing since at least 1966. Prior to conducting the field investigation, aerial photography was reviewed to document existing site conditions and document the changes to the project site and surrounding area.

1966:

The project site and surrounding areas support agricultural fields. A rural farmhouse is present at the northwest comer of the site with associated ornamental trees. An agricultural water storage basin can be seen in the middle of the eastern boundary of the project site that has two agricultural water conveyance channels/ditches that extend to the north and along the northern boundary of the project site that provide water to the surrounding agricultural fields.

1966 - 1978: No site changes

1978 - 1997:

The water detention basin on the in the middle of eastern boundary is no longer visible. Ramona Expressway and Perris Boulevard have been installed and border the northern and eastern boundaries of the project site, respectively. Commercial development and residential homes have been developed east of the project site. The areas to the north, south, and east remain as agricultural fields.

1997 - 2002:

The house at the northeast corner of the site is no longer present. A new water detention basin has been installed at the northeast corner of the site and an agricultural water conveyance channel/ditch can still be observed on the northern boundary of the project site. Indian Avenue has been installed and borders the western boundary of the project site, and an industrial development and water detention basin have been installed west of the project site. The culverts on the northwest corner of the project site are first observed, which coincide with the development of Indian Avenue. The culverts convey water into the offsite water detention basin to the west. The area north and south of the project site remain agricultural fields, and a commercial development occurs north of the northeast corner of the project site.

2003 - 2006: No site changes

2006 - 2009:

Grading for the industrial development south of the project site is first observed. The water detention basin in the northeast corner of the site is no longer visible. During the initial grading activities for the industrial development to the south, a water quality basin was installed on the eastern boundary of the industrial development to the south, and along the southeast boundary of the project site to collect storm flows from surrounding development.

2009 - 2011: A riser is first observed on the northeast corner of the site that conveys flows into the adjacent underground stormwater system under Perris Boulevard. The graded lot south of the project site remains undeveloped. Stormwater flows from the water quality basin on the southeast corner of the site basin are seen overflowing onto the project site, since development has ceased on the industrial development to the south.

2012 - 2013: Construction is first observed on the industrial development south of the project site.

2014 - 2016: Construction on the industrial development south of the project site is finished.

2016 - 2018: No site changes

2018 - present: Ornamental trees in the northwest corner of the site that previously were associated with the residential house were removed.

The disturbances outlined above eliminated the natural plant communities that historically occurred on the project site and surrounding area. As a result, no native plant communities occur on-site, nor will any native plant communities be impacted from implementation of the proposed project. Refer to Appendix B, *Site Photographs*, for representative site photographs of the project site.

4.2 **VEGETATION**

Due to historic land uses, no native plant communities or natural communities of special concern were observed on or adjacent to the project site. The project site primarily consists of vacant, undeveloped land that has been subject to a variety of anthropogenic disturbances that was historically used for agricultural land uses. The project site no longer is used for agricultural activities but has been subject to on-going weed abatement activities and disturbance associated with surrounding development. These disturbances have eliminated the natural plant communities that once occurred on and surrounding the project site. No native plant communities will be impacted from implementation of the proposed project.

The vegetation within the project site can be characterized as a heavily disturbed land cover type that is vegetated with a variety of non-native and early successional/ruderal plant species (Exhibit 5, Vegetation). Dominant plant species observed on-site include stinknet (Oncosiphon piluliferum) and fiddleneck (Amsinckia menziesii). Other common plant species observed during the field investigation include tumbling pigweed (Amaranthus albus), Mexican fan palm (Washingtonia robusta), telegraph weed (Heterotheca grandiflora), cheeseweed (Malva parviflora), common chickweed (Stellaria media), common groundsel (Senecio vulgaris), curly dock (Rumex crispus), henbit (Lamium amplexicaule), London rocket (Sisymbrium irio), mouse barley (Hordeum murinum), pepper grass (Lepidium virginicum), red brome (Bromus madritensis), red maids (Calandrinia menziesii), ripgut (Bromus diandrus), Russian thistle (Salsola tragus), salt sandspurry (Spergularia marina), slender goldfields (Lasthenia gracilis), shepherd's purse (Capsella bursa-pastoris), short podded mustard (Hirschfeldia incana), slender dobie-pod (Tropidocarpum gracile), sunflower (Helianthus annuum), tamarisk (Tamarix sp.), non-native umbrella sedge (Cyperus sp.), and wild reddish (Raphanus sativus).



ELMT



PERRIS VALLEY COMMERCE CENTER HABITAT ASSESSMENT AND MSHCP CONSISTENCY ANALYSIS

Vegetation

Several small developed areas were observed on-site which encompass paved/impervious surfaces. The developed areas on the site include the culverts in the northwest corner of the site and storm drain in the northeast corner of the site. These structures are made of concrete and do not support any vegetation.

4.3 WILDLIFE

Plant communities provide foraging habitat, nesting and denning sites, and shelter from adverse weather or predation. This section provides a discussion of those wildlife species that were observed during the field survey or that are expected to occur within the project site. The discussion is to be used as a general reference and is limited by the season, time of day, and weather condition in which the field survey was conducted. Wildlife detections were based on calls, songs, scat, tracks, burrows, and direct observation.

4.3.1 Fish

The MSHCP does not identify any covered or special-status fish species as potentially occurring on the project site. Further, no fish or hydrogeomorphic features (e.g., perennial creeks, ponds, lakes, reservoirs) that would provide suitable habitat for fish were observed on the project site. Therefore, no fish are expected to occur and are presumed absent from the project site.

4.3.2 Amphibians

The MSHCP does not identify any covered or special-status amphibian species as potentially occurring within the project site. Further, no amphibians or hydrogeomorphic features (e.g., perennial creeks, ponds, lakes, reservoirs) that would provide suitable habitat for amphibian species were observed on or within the vicinity of the project site. Therefore, no amphibians are expected to occur and are presumed absent from the project site.

4.3.3 Reptiles

The MSHCP does not identify any covered or special-status reptilian species as potentially occurring on the project site. The project site provides a limited amount of habitat for a few reptile species adapted to a high degree of human disturbance associated with the on-site grading/disking activities and surrounding development. The only reptilian species observed during the field investigation was Great Basin fence lizard (*Sceloporus occidentalis longipes*). Other common reptilian species expected to occur on-site include common side-blotched lizard (*Uta stansburiana elegans*) and southern alligator lizard (*Elgaria multicarinata*). Due to the high level of anthropogenic disturbances on-site, and surrounding development, no special-status reptilian species are expected to occur on-site.

4.3.4 Birds

The project site provides minimal foraging habitat for bird species adapted to a high degree of human disturbance. Bird species detected during the field survey include house finch (*Haemorhous mexicanus*), common raven (*Corvus corax*), California horned lark (*Eremophila alpestris actia*), killdeer (*Charadrius vociferus*), and Wilson's snipe (*Gallinago delicata*).

The MSHCP identifies the project site as being located within the designated survey area for burrowing owl, requiring a burrowing owl suitability assessment to be conducted. No burrowing owls or recent signs (i.e., pellets, feathers, castings, or whitewash) were observed during the field investigation. Based on the results of the field investigation, it was determined that the project site is vegetated with a variety of low-growing plant species that allow for the line-of-sight observation opportunities favored by burrowing owl. However, no small mammal burrows that have the potential to provide suitable burrowing owl nesting habitat (>4 inches in diameter) were observed within the boundaries of the site. In addition, the site is surrounded by an assortment of tall poles, signs, walls, and structures that provide perching opportunities for large raptors (i.e. red-tailed hawk [*Buteo jamaicensis*]) that can prey on burrowing owl. Based on this information, it was determined that the potential for burrowing owl to occur on-site is negligible, and no focused survey for burrowing owl is recommended.

4.3.5 Mammals

The MSHCP does not identify any covered or special-status mammalian species as potentially occurring on the project site. The project site and surrounding areas have the potential to support mammalian species adapted to human presence and disturbance. The only mammalian species observed during the field survey was Audubon's cottontail (*Sylvilagus audubonii*). Other common mammalian species expected to occur include coyote (*Canis latrans*), opossum (*Didelphis virginiana*), and raccoon (*Procyon lotor*). No bat species are expected to occur due to a lack of suitable roosting habitat (i.e., suitable trees, crevices, abandoned structures) within and surrounding the project site.

4.4 **NESTING BIRDS**

No active nests or birds displaying nesting behavior were observed during the field survey, which was conducted at the begingng of the nesting season. The project site and surrounding area provides minimal foraging and nesting habitat for year-round and seasonal avian residents, as well as migrating songbirds that could occur in the area that area adapted to urban environments. Additionally, the project site has the potential to provide suitable nesting opportunities for birds that nest on the open ground such as killdeer. A pre-construction nesting bird clearance survey is recommended to be conducted prior to ground disturbance to ensure nesting birds will be impacted from project implementation.

4.5 WILDLIFE CORRIDORS AND LINKAGES

Habitat linkages provide links between larger undeveloped habitat areas that are separated by development. Wildlife corridors are similar to linkages but provide specific opportunities for animals to disperse or migrate between areas. A corridor can be defined as a linear landscape feature of sufficient width to allow animal movement between two comparatively undisturbed habitat fragments. Adequate cover is essential for a corridor to function as a wildlife movement area. It is possible for a habitat corridor to be adequate for one species yet inadequate for others. Wildlife corridors are significant features for dispersal, seasonal migration, breeding, and foraging. Additionally, open space can provide a buffer against both human disturbance and natural fluctuations in resources.

The project site has not been identified as occurring in a wildlife corridor or linkage. The proposed project will be confined to existing areas that have been heavily disturbed, are isolated from regional wildlife

corridors and linkages, and there are no riparian corridors, creeks, or useful patches of stepping stone habitat (natural areas) within or connecting the improvement areas to a recognized wildlife corridor or linkage. As a result, implementation of the proposed project is not expected to impact wildlife movement opportunities. Therefore, impacts to wildlife corridors or linkages are not expected to occur.

4.6 STATE AND FEDERAL JURISDICTIONAL AREAS

There are three key agencies that regulate activities within inland streams, wetlands, and riparian areas in California. The Corps Regulatory Branch regulates discharge of dredge and/or fill materials into "waters of the United States" pursuant to Section 404 of the Federal Clean Water Act (CWA) and Section 10 of the Rivers and Harbors Act. Of the State agencies, the Regional Board regulates discharges into surface waters pursuant to Section 401 of the CWA and the California Porter-Cologne Water Quality Control Act and the CDFW regulates alterations to streambed and associated plant communities pursuant to Section 1602 of the California Fish and Game Code.

Prior to conducting the jurisdictional assessment, aerial photography was reviewed to document any water resources on the project site. The following lists water resources found on the project site from 1966 to present.

- 1966:
- An agricultural water storage basin (agricultural stock pond) was observed in the middle of the eastern boundary of the project site that has two agricultural water conveyance channels/ditches that extend to the north and along the northern boundary of the project site that provide water to the surrounding agricultural fields.
- 1978 1997: The water detention basin on the in the middle of eastern boundary is no longer visible.
- 1997 2002: A new water detention basin is observed on the northeast corner of the site. The agricultural water conveyance channel/ditch can still be observed on the northern boundary of the project site. A water detention basin was been installed west of the project site, west of Indian Avenue. The culverts on the northwest corner of the project site are first observed, which coincide with the development of Indian Avenue.
- 2006 2009: The water detention basin in the northeast corner of the site is no longer visible. During the initial grading activities for the industrial development to the south, a water quality basin was installed on the eastern boundary of the industrial development to the south, and along the southeast boundary of the project site to collect stormflows from surrounding development.
- 2009 2011: A riser is observed on the northeast corner of the site that conveys flows into the adjacent underground stormwater system under Perris Boulevard. Stormwater flows from the water quality basin on the southeast corner of the site basin are seen overflowing onto the project site, since development has ceased on the industrial development to the south.
- 2012 present: From the initial installation of the water quality basin south of the project site (between 2006 and 2009), stormflows are seen collecting in the basin and overflowing onto the

project site. These stormwater overflows vary over the years as they are not seen every year.

The NWI maps do not depict any wetland resources on or immediately adjacent to the project site. Refer to Appendix C, *National Wetlands Inventory Map*. Additionally, no blueline streams, ponded areas, pits, or water features have been documented on the topographic maps for the project site.

During the field investigation, an ephemeral swale was observed along the northern boundary of the project site, that extends for approximately 1,000 feet before terminating at four 24-inch culverts under Indian Avenue that connect into a water detention basin off-site. In addition, a riser was observed on the northeast corner of the site that conveys flows into the adjacent underground stormwater system under Perris Boulevard. The swale and riser only receive water, although infrequent, from the project site, from direct precipitation and as a result of overflows from the water quality basin south of the project site.

Ponding of water on the northeast corner of the project site, observed through historic aerials (2009 to present), coincides with the location of the agricultural water detention basin that was observed on-site between 1997 and 2006 which has created a topographic low spot. The swale found along the northem boundary of the project site corresponds with the agricultural water conveyance channel/ditch that is first observed in the 1966 aerials, and is constantly observed on-site over the years. Additionally, ponding observed on the eastern boundary of the project site, through historic aerials, coincides with stormwater overflows from the water quality basin associated with the industrial development to the south. The stormwater overflows are not expected to flow during most storm events.

A review of historic aerials and survey results determined that swale on-site was artificially constructed wholly within the uplands for agricultural land uses. The historic aerial photographs suggest that the project site was flat, undeveloped and lacked any evidence of a natural drainage feature or pattern. The swale did not replace an existing blueline stream, as it was originally constructed to convey agricultural water to the surrounding corps. Further, the swale does not support any riparian vegetation or suitable habitat for riparian wildlife species, as vegetation with the swale is consistent with the surrounding disturbed area. Further, the swale is isolated, as it begins on the northeast corner of the project site and terminates at the water detention basin west of the project site, with no connectivity to downstream waters.

Based on the information above, normal stormflows within the swale are expected to dissipate/infiltrate quickly on-site with stormwater only reaching the off-site water detention basin during large storm events. Further, the swale does not exhibit a surface hydrologic connection to any downstream waters since it is confined to the project site. Therefore, the on-site feature would not qualify as jurisdictional by the Corps, Regional Board, or CDFW and regulatory approvals will not be required.

4.7 SPECIAL-STATUS BIOLOGICAL RESOURCES

CDFW's QuickView Tool in BIOS, the CNDDB Rarefind 5 and the CNPS Electronic Inventory of Rare and Endangered Vascular Plants of California were queried for reported locations of special-status plant and wildlife species as well as special-status natural plant communities in the Steele Peak and Perris USGS 7.5-minute quadrangles. The habitat assessment evaluated the conditions of the habitat(s) within the

boundaries of the project site to determine if the existing plant communities, at the time of the survey, have the potential to provide suitable habitat(s) for special-status plant and wildlife species.

The literature search identified twenty-four (24) special-status plant species, seventy-three (73) special-status wildlife species, and three (3) special-status plant communities as having potential to occur within the Steele Peak and Perris quadrangles. Special-status plant and wildlife species were evaluated for their potential to occur within the project boundaries based on habitat requirements, availability and quality of suitable habitat, and known distributions. Species determined to have the potential to occur within the general vicinity are presented in *Table D-1: Potentially Occurring Special-Status Biological Resources*, provided in Appendix D. Refer to Table D-1 for a determination regarding the potential occurrence of special-status plant and wildlife species within the project site.

4.7.1 Special-Status Plants

According to the CNDDB and CNPS, twenty-four (24) special-status plant species have been recorded in the Steele Peak and Perris quadrangles (refer to Appendix D). The project site consists of vacant, undeveloped land that has been subjected to a variety of anthropogenic disturbances from grading/disking activities, historic agricultural uses, and surrounding development. These disturbances have resulted in a majority of the project site being dominated by early successional and non-native vegetation, which has reduced, if not eliminated, the ability of the project site to provide suitable habitat for special-status plant species.

No special-status plant species were observed within the project site during the field investigation, which was conducted outside of blooming season for most of the special-status plant species know to occur in the area. Based on habitat requirements for specific species and the availability and quality of on-site habitat, it was determined that the project site has a low potential to provide suitable habitat for smooth tarplant (*Centromadiapungensssp. laevis*). Further, it was determined that the project site does not provide suitable habitat for any of the other special-status plant species known to occur in the area and are presumed absent from the project site.

4.7.2 Special-Status Wildlife

According to the CNDDB, seventy-three (73) special-status wildlife species have been reported in the Steele Peak and Perris quadrangles (refer to Appendix D). The only special-status wildlife species observed on-site during the habitat assessment was California horned lark. Based on habitat requirements for specific species and the availability and quality of on-site habitats, it was determined that the proposed project site has a moderate potential to provide suitable habitat for Cooper's hawk (*Accipiter cooperii*); and a low potential to provide suitable habitat for sharp-shinned hawk (*Accipiter striatus*), great egret (*Ardea alba*), and burrowing owl. Further, it was determined that the project site does not provide suitable habitat for any of the other special-status wildlife species known to occur in the area since the project site has been heavily disturbed from on-site disturbances and surrounding development.

In order to ensure impacts to the aforementioned species do not occur from implementation of the project, a pre-construction nesting bird clearance survey shall be conducted prior to ground disturbance. With

implementation of a pre-construction nesting bird clearance survey, impacts to these special-status species will be less than significant and no mitigation will be required.

4.7.3 Special-Status Plant Communities

The CNDDB lists three (3) special-status plant communities as being identified within the Steele Peak and Perris USGS 7.5-minute quadrangles: Southern Coast Live Oak Riparian Forest, Southern Cottonwood Willow Riparian Forest, and Southern Sycamore Alder Riparian Woodland. None of these special-status plant communities were observed within the boundaries of the project site.

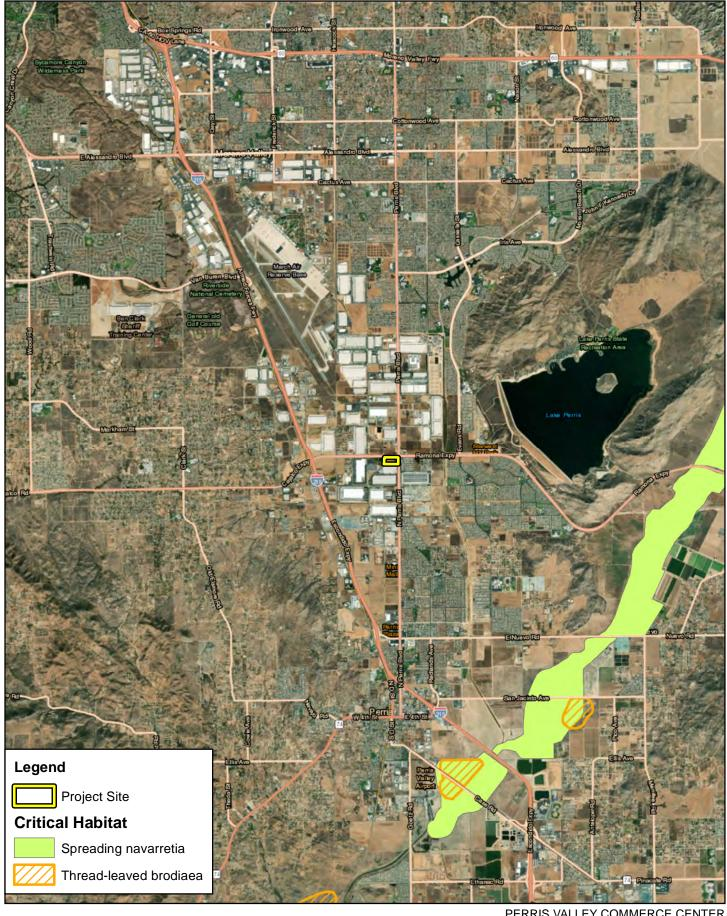
4.8 CRITICAL HABITAT

Under the federal Endangered Species Act, "Critical Habitat" is designated at the time of listing of a species or within one year of listing. Critical Habitat refers to specific areas within the geographical range of a species at the time it is listed that include the physical or biological features that are essential to the survival and eventual recovery of that species. Maintenance of these physical and biological features requires special management considerations or protection, regardless of whether individuals or the species are present or not. All federal agencies are required to consult with the USFWS regarding activities they authorize, fund, or permit which may affect a federally listed species or its designated Critical Habitat. The purpose of the consultation is to ensure that projects will not jeopardize the continued existence of the listed species or adversely modify or destroy its designated Critical Habitat. The designation of Critical Habitat does not affect private landowners, unless a project they are proposing is on federal lands, uses federal funds, or requires federal authorization or permits (e.g., funding from the Federal Highways Administration or a CWA Permit from the Corps). If a there is a federal nexus, then the federal agency that is responsible for providing the funding or permit would consult with the USFWS.

The project site is not located with federally designated Critical Habitat (Exhibit 6, *Critical Habitat*). The closest designated Critical Habitat is located approximately 4.1 miles southeast of the site for spreading navarretia (*Navarretia fossallis*) and approximately 5.4 miles east of the site for thread-leaved brodiaea (*Brodiaea filifolia*) along the San Jacinto River. Therefore, the loss or adverse modification of Critical Habitat will not occur as a result of the proposed project and consultation with the USFWS will not be required for impacts to Critical Habitat.

4.9 CRITICAL HABITAT

Under the federal Endangered Species Act, "Critical Habitat" is designated at the time of listing of a species or within one year of listing. Critical Habitat refers to specific areas within the geographical range of a species



PERRIS VALLEY COMMERCE CENTER
HABITAT ASSESSMENT AND MSHCP CONSISTENCY ANALYSIS

Critical Habitat

1.25

Section 5 MSHCP Consistency Analysis

The project site is located in the Mead Valley Area Plan of the MSHCP, but is not located within any Criteria Cells or designated conservation areas (Exhibit 7, MSHCP Conservation Areas). The project site is located within the designated survey area for burrowing owl as depicted in Figure 6-4 within Section 6.3.2 of the MSHCP. Refer to the following sections for an analysis of the suitability of the on-site habitat and potential for burrowing owl to occur on the project site. No other special-status wildlife species surveys were identified.

5.1 RIPARIAN/RIVERINE AREAS AND VERNAL POOLS

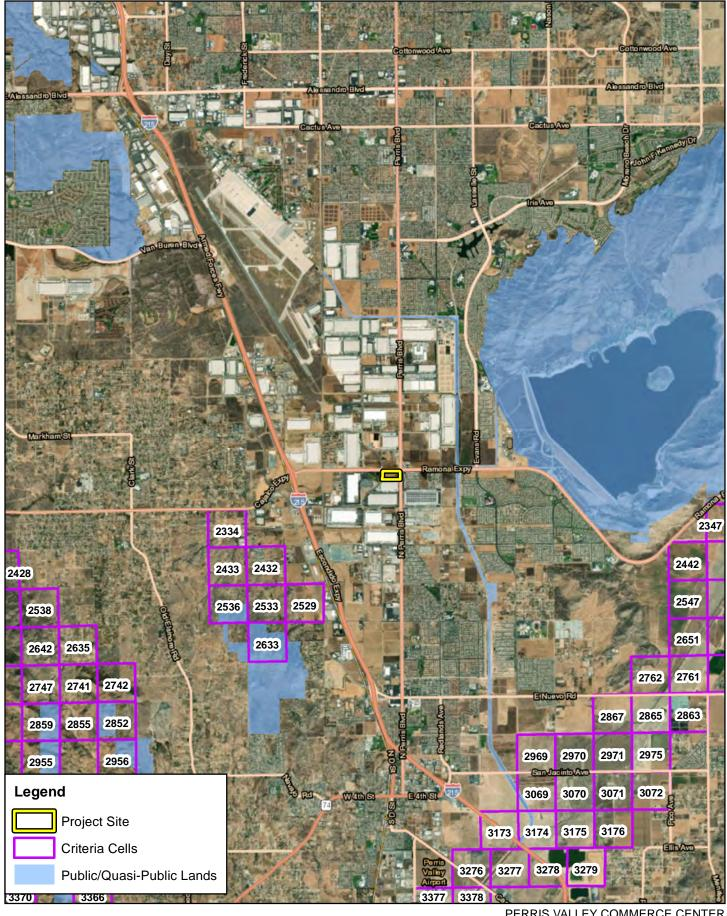
5.1.1 Riparian/Riverine Areas

As defined under Section 6.1.2 of the MSHCP, *Protection of Species Associated with Riparian/Riverine Areas and Vernal Pools*, riparian/riverine areas are areas dominated by trees, shrubs, persistent emergent plants, or emergent mosses and lichens which occur close to or are dependent upon nearby freshwater, or areas with freshwater flowing during all or a portion of the year. Conservation of these areas is intended to protect habitat that is essential to a number of listed or special-status water-dependent fish, amphibian, avian, and plant species. Any alteration or loss of riparian/riverine habitat from development of a Project will require the preparation of a Determination of Biologically Equivalent or Superior Preservation (DBESP) analysis to ensure the replacement of any lost functions and values of habitats in regards to the listed species. This assessment is independent from considerations given to waters of the United States and waters of the State under the CWA, the California Porter-Cologne Water Quality Control Act, and CDFW jurisdictional streambed under the California Fish and Game Code.

Based on the analysis presented in Section 4.6 above, the project site does support any drainage features that would qualify as riparian/riverine habitat under the MSHCP. Therefore, development of the proposed project will not result in impacts to riparian/riverine habitats and a DBESP will not be required for the loss of riparian/riverine habitat.

5.1.2 Vernal Pools

Vernal pools are seasonally inundated, ponded areas that only form in regions where specialized soil and climatic conditions exist. During fall and winter rains typical of Mediterranean climates, water collects in shallow depressions where downward percolation of water is prevented by the presence of a hard pan or clay pan layer (duripan) below the soil surface. Later in the spring when rains decrease and the weather warms, the water evaporates and the pools generally disappear by May. The shallow depressions remain relatively dry until late fall and early winter with the advent of greater precipitation and cooler temperatures. Vernal pools provide unusual "flood and drought" habitat conditions to which certain plant and wildlife species have specifically adapted as well as invertebrate species such as fairy shrimp.



PERRIS VALLEY COMMERCE CENTER HABITAT ASSESSMENT AND MSHCP CONSISTENCY ANALYSIS



One of the factors for determining the suitability of the habitat for fairy shrimp would be demonstrable evidence of seasonal ponding in an area of topographic depression that is not subject to flowing waters. These astatic pools are typically characterized as vernal pools. More specifically, vemal pools are seasonal wetlands that occur in depression areas without a continual source of water. They have wetland indicators of all 3 parameters (soils, vegetation, and hydrology) during the wetter portion of the growing season but normally lack wetland indicators of hydrology and/or vegetation during the drier portion of the growing season. Obligate hydrophytes and facultative wetlands plant species are normally dominant during the wetter portion of the growing season. The determination that an area exhibits vernal pool characteristics and the definition of the watershed supporting vernal pool hydrology is made on a case-by-case basis. Such determinations should consider the length of time the area exhibits upland and wetland characteristics and the manner in which the area fits into the overall ecological system as a wetland. The seasonal hydrology of vernal pools provides for a unique environment, which supports plants and invertebrates specifically adapted to a regime of winter inundation, followed by an extended period when the pool soils are dry.

The MSHCP lists two general classes of soils known to be associated with special-status plant species; clay soils and Traver-Domino Willow association soils. The specific clay soils known to be associated with special-status species within the MSHCP plan area include Bosanko, Auld, Altamont, and Porterville series soils, whereas Traver-Domino Willows association includes saline-alkali soils largely located along floodplain areas of the San Jacinto River and Salt Creek. Without the appropriate soils to create the impermeable restrictive layer, none of the special-status species associated with vernal pools can occur on the project site. None of these soils occur on the project site.

A review of recent and historic aerial photographs (1966-2018) of the project site and its immediate vicinity did not provide visual evidence of an astatic or vernal pool conditions on or in the vicinity of the project site. Ponding of water was first observed on the eastern boundary of the project site in 2011, after the grading of the pad and installation of the water quality basin for the industrial development south of the project site. After the initial installation of the water quality basin south of the project site stormflows are seen collecting in the basin and overflowing onto the project site. These stormwater overflows vary from year to year, and are not expected to flow during most storm events. The historic aerial photographs suggest that the project site was flat, undeveloped and lacked any evidence of a natural drainage feature or pattern. As a result of historic land uses and surrounding development, the project site does not support hydrologic regimes needed for vernal pools. From this review of historic aerial photographs and observations during the field investigations, it can be concluded that there is no indication of vernal pools or suitable fairy shrimp habitat occurring on the project site. Further, no special-status plant and wildlife species associated with vernal pools were observed.

5.2 NARROW ENDEMIC PLANT SPECIES

Based on the RCA MSHCP Information Map query and review of the MSHCP, it was determined that the project site is not located within the designated survey area for Narrow Endemic Plant Species. Further, based on the results of the field investigation, the project site does not provide suitable habitat for MSHCP listed Narrow Endemic Plant Species.

5.3 URBAN/WILDLANDS INTERFACE GUIDELINES

According to Section 6.1.4 the MSHCP, *Guidelines Pertaining to Urban/Wildlands Interface*, the guidelines are intended to address indirect effects associated with locating development in proximity to the MSHCP Conservation Area (MSHCP, p 6-42). The proposed project site is not located within or in close proximity to any Criteria Cells or designated conservation areas. As a result, the Urban/Wildlife Interface Guidelines do not apply to the proposed project.

5.4 ADDITIONAL MSHCP CONSIDERATIONS

5.4.1 Burrowing Owl

Burrowing owl is currently designated as a California Species of Special Concern. The burrowing owl is a grassland specialist distributed throughout western North America where it occupies open areas with short vegetation and bare ground within shrub, desert, and grassland environments. Burrowing owls use a wide variety of arid and semi-arid environments with level to gently-sloping areas characterized by open vegetation and bare ground. The western burrowing owl (*A.c. hypugaea*), which occurs throughout the western United States including California, rarely digs its own burrows and is instead dependent upon the presence of burrowing mammals (i.e., California ground squirrels [*Otospermophilus beecheyi*], coyotes, and badgers [*Taxidea taxus*]) whose burrows are often used for roosting and nesting. The presence or absence of colonial mammal burrows is often a major factor that limits the presence or absence of burrowing owls. Where mammal burrows are scarce, burrowing owls have been found occupying man-made cavities, such as buried and non-functioning drain pipes, stand-pipes, and dry culverts. They also require low growth or open vegetation allowing line-of-sight observation of the surrounding habitat to forage and watch for predators. In California, the burrowing owl breeding season extends from the beginning of February through the end of August.

Under the MSHCP burrowing owl is considered an adequately conserved covered species that may still require focused surveys in certain areas as designated in Figure 6-4 of the MSHCP. The survey for burrowing owl requires a systematic survey of all areas that provide suitable habitat plus a 150-meter (approximately 500 feet) zone of influence on all sides of suitable habitat, where applicable. Survey transects were orientated north to south and were conducted at a maximum of 30-meter (approximately 100 feet) intervals to ensure 100% visual coverage of all areas in suitable habitat, as applicable based on topography of the site. Areas providing potential habitat for burrowing owls were surveyed for suitable burrows, consisting of natural and non-natural substrates in areas with low, open vegetation. All burrows encountered were examined for shape, scat, pellets, white-wash, feathers, tracks, and prey remains. The location of all suitable burrowing owl habitat, potential owl burrows, burrowing owl sign, and any owls observed were recorded and mapped, with a hand-held GPS unit, if observed. Methods to detect presence of burrowing owls included direct observation, aural detection, and signs of presence; including pellets, white wash, feathers, or prey remains. Suitable burrows/sites, including rock piles and non-natural substrates, were thoroughly examined for signs of presence. The survey included identifying avian species in the area and observing behaviors that suggested nesting activity. Binoculars were used to observe distant birds and their activity around potential nesting habitat.

The project site is vegetated with a variety of low-growing plant species that allow for the line-of-sight observation opportunities favored by burrowing owl. However, no burrowing owls or recent signs (i.e., pellets, feathers, castings, or whitewash) were observed during the field investigation. Further, no small mammal burrows that have the potential to provide suitable burrowing owl nesting habitat (>4 inches in diameter) were observed within the boundaries of the site. In addition, the site is surrounded by an assortment of tall poles, signs, walls, and structures that provide perching opportunities for large raptors (i.e. red-tailed hawk [*Buteo jamaicensis*]) that can prey on burrowing owl. Based on this information, it was determined that the project site has a low potential to provide suitable habitat for burrowing owl, and no focused surveys are recommended for burrowing owl.

5.4.2 Nesting Birds

Vegetation within and surrounding the project site has the potential to provide refuge cover from predators, perching sites and favorable conditions for avian nesting that could be impacted by construction activities associated with the project. Nesting birds are protected pursuant to the Migratory Bird Treaty Act (MBTA) and California Fish and Game Code (Sections 3503, 3503.3, 3511, and 3513 of the California Fish and Game Code prohibit the take, possession, or destruction of birds, their nests or eggs). In order to protect migratory bird species, a nesting bird clearance survey should be conducted prior to any ground disturbance or vegetation removal activities that may disrupt the birds during the nesting season. Consequently, if avian nesting behaviors are disrupted, such as nest abandonment and/or loss of reproductive effort, it is considered "take" and is potentially punishable by fines and/or imprisonment.

If construction occurs between February 1st and August 31st, a pre-construction clearance survey for nesting birds should be conducted within three (3) days of the start of any vegetation removal or ground disturbing activities to ensure that no nesting birds will be disturbed during construction. The biologist conducting the clearance survey should document a negative survey with a brief letter report indicating that no impacts to active avian nests will occur. If an active avian nest is discovered during the pre-construction clearance survey, construction activities should stay outside of a 300-foot buffer around the active nest. For listed and raptor species, this buffer is expanded to 500 feet. A biological monitor should be present to delineate the boundaries of the buffer area and to monitor the active nest to ensure that nesting behavior is not adversely affected by the construction activity. Once the young have fledged and left the nest, or the nest otherwise becomes inactive under natural conditions, construction activities within the buffer area can occur.

Section 6 Conclusion and Recommendations

With completion of the recommendations in this document and payment of the MSHCP and SKR mitigation fees, development of the project site is fully consistent with the Western Riverside County MSHCP.

The project site consists of vacant, undeveloped land that has been subject to a variety of anthropogenic disturbances associated with agricultural activities and surrounding development. These disturbances have eliminated the natural plant communities that once occurred on the project site and resulted in a majority of the project site being dominated by non-native and early successional/ruderal plant species and compacted soils.

No special-status plant species were observed on-site during the field survey. On-site disturbances have reduced, if not eliminated, the ability of the project site to provide suitable habitat for special-status plant species. Based on habitat requirements for specific special-status plant species and the availability and quality of habitat needed by each species, it was determined that the project site does has a moderate potential to provide suitable habitat for Cooper's hawk; and a low potential to provide suitable habitat for sharp-shinned hawk, great egret, and burrowing owl. Further it was determined that the project site does not provide suitable habitat for any of the other special-status wildlife species known to occur in the area since the project site has been heavily disturbed from on-site disturbances and surrounding development. In order to ensure impacts to the aforementioned species do not occur from site development, a preconstruction nesting bird clearance survey shall be conducted prior to ground disturbance. With implementation of a pre-construction nesting bird clearance survey, impacts to the aforementioned species will be less than significant and no mitigation will be required.

No jurisdictional drainage features, riparian/riverine areas, or vernal pools were observed within the project site during the field survey. Therefore, regulatory approvals from the Corps, Regional Board, and/or CDFW will not be required for implementation of the project. Further, site development will not result in impacts to riparian/riverine habitats and a DBESP will not be required for the loss of riparian/riverine habitat.

Based on the proposed project footprint, and with the implementation of a pre-construction nesting bird clearance survey, none of the special-status species known to occur in the general vicinity of the project site will be directly or indirectly impacted from implementation of the proposed project. Therefore, it was determined that this project will have "no effect" on federally, State, or MSHCP listed species known to occur in the general vicinity of the project site. Additionally, the project will have "no effect" on designated Critical Habitats.

The project is not listed as a planned "Covered Activity" under the MSHCP, but is still considered to be a current Covered Activity under 7.1, Covered Activities Outside Criteria Area and PQP Lands, of the MSHCP. Pursuant to this section, public and private development, including the construction of buildings, structures, infrastructure and all alterations of the land, that are carried out by Permittees that are outside of Criteria Areas are permitted under the MSHCP, subject to consistency with MSHCP policies. With completion of recommendations provided in this report and payment of the MSHCP Local Development Mitigation Fee, and Stephen's kangaroo rat mitigation fee, development of the project site is fully consistent with the MSHCP.

Additionally, since the proposed project site is located within the PVCCSP, deevelopment of the proposed project will need to comply with BIO Mitigation Measures 1-5 detailed in the PVCC EIR as summarized below:

MM Bio 1: In order to avoid violation of the MBTA and the California Fish and Game Code, site preparation activities (removal of trees and vegetation) for all PVCC implementing development and infrastructure projects shall be avoided, to the greatest extent possible, during the nesting season (generally February 1 to August 31) of potentially occurring native and migratory bird species.

If site preparation activities for an implementing project are proposed during the nesting/breeding season (February 1 to August 31), a pre-activity field survey shall be conducted by a qualified biologist prior to the issuance of grading permits for such project, to determine if active nests or species protected by the MBTA or the California Fish and Game Code are present in the construction zone. If active nests are not located within the implementing project site and an appropriate buffer of 500 feet of an active listed species or raptor nest, 300 feet of other sensitive or protected bird nests (non-listed), or 100 feet of sensitive or protected songbird nests, construction may be conducted during the nesting season/breeding season. However, if active nests are located during the pre-activity field survey, no grading or heavy equipment activity shall take place within at least 500 feet of a active listed species or raptor nests, 300 feet of other sensitive or protected (under MBTA or California Fish and Game Code) bird nests (non-listed), or within 100 feet of sensitive or protected songbird nets until the nest is no longer active.

The project site has the potential to provide avian nesting opportunities. Prior to ground disturbing activities, a pre-activity field survey shall be conducted.

MM Bio 2: Project specific habitat assessments and focused surveys for burrowing owls will be conducted for implementing development or infrastructure projects within burrowing owl survey areas. A pre-construction survey for resident burrowing owls will also be conducted by qualified biologist within 30 days prior to commencement of grading and construction activities within those portions of implementing project sites containing suitable burrowing owl habitat and for those properties within an implementing project site where the biologist could not gain access. If ground disturbing activities in these areas are delayed or suspended from more than 30 days after the preconstruction survey, the area shall be resurveyed for owls. The pre-construction survey and relocation activity will be conducted in accordance with eh current Burrowing Owl Instruction for the Western Riverside MSHCP.

If active nests are identified on an implementing project site during the pre-construction survey, the nests shall be avoided, or the owls actively or passively relocated. To adequately avoid active nests, no grading or heavy equipment activity shall take place within at least 250 feet of an active nest during the breeding season (February 1 through August 31), and 160 feet during the non-breeding season.

Based on the results of the habitat assessment and burrowing owl suitability assessment, the project site was determeind to be vegetated with a variety of low-growing plant species that allow for the line-of-sight observation opportunities favored by burrowing owl. However, no burrowing owls or recent signs (i.e., pellets, feathers, castings, or whitewash) were observed during the field investigation. Further, no small mammal burrows that have the potential to provide suitable burrowing owl nesting habitat (>4 inches in diameter) were observed within the boundaries of the site. In addition, the site is surrounded by an assortment of tall poles, signs, walls, and structures that provide perching opportunities for large raptors (i.e. red-tailed hawk [*Buteojamaicensis*]) that can prey on burrowing owl. Based on this information, it was determined that the project site has a low potential to provide suitable habitat for burrowing owl, and no focused surveys are recommended for burrowing owl. A 30-day burrowing owl pre-construction clearance survey be conducted prior to any ground disturbing activities to ensure burrowing owl remain absent from the project site.

MM Bio 3: Project specific delineations will be required to determine the limits of Corps, Regional Board, and CDFW jurisdiction for implementing projects that may contain jurisdictional features. Impacts to jurisdictional waters will require authorization by the corresponding regulatory agency. If impacts are indicated in an implementing project specific delineation, prior to the issuance of a grading permit, such implementing projects will obtain the necessary authorizations from the regulatory agencies for proposed impacts to jurisdictional waters. Authorizations may include, but are not limited to, a Section 404 permit from the Corps, a Section 401 Water Quality Certification from the Regional Board, and a Section 1602 Streambed Alteration Agreement from CDFW.

As previously noted, the project site does not support any discernible drainage courses, inundated areas, wetland features, or hydric soils that would be considered jurisdictional by the Corps, Regional Board, or CDFW. Therefore, project activities will not result in impacts to Corps, Regional Board, or CDFW jurisdictional areas and regulatory approvals will not be required.

MM Bio 4: Project specific mapping of riparian and unvegetated riverine features will be required for implementing projects pursuant to Section 6.1.2 of the MSHCP. For areas not excluded as artificially created, the MSHCP requires 100 percent avoidance of riparian/riverine areas. If for any implementing project avoidance is not feasible, then such implementing projects will require the approval of a DBESP including appropriate mitigation to offset the loss of functions and values as they pertain to the MSHCP covered species. Riparian vegetation will also need to be evaluated for the least Bell's vireo, southwestern willow flycatcher, and western yellow-billed cuckoo.

As previously noted, no jurisdictional drainage features, riparian/riverine areas, or vernal pools were observed within the project site during the field survey. Therefore, development of the proposed project will not result in impacts to riparian/riverine habitats and a DBESP will not be required for the loss of riparian/riverine habitat from development of the proposed project. Additionally, the project site and immediately surrounding area does not support riparian vegetation with the potential to support least Bell's vireo, southwestern willow flycatcher, and western yellow-billed cuckoo.

MM Bio 5: Project specific mapping of vernal pools for implementing projects will be required pursuant to Section 6.1.2 of the MSHCP. For areas not excluded as artificially created, the MSHCP requires 100 percent avoidance of vernal pools. If for any implementing project avoidance is not feasible, then such implementing projects will require the approval of a DBESP including appropriate mitigation to offset the loss of functions and values as they pertain to the MSHCP and covered species. Vernal pools and other seasonal ponding depressions will also need to be evaluated for listed fairy shrimp.

None of the clay soils known to support vernal pools or be associated with listed and special-status species within the MSHCP have been documented within the project site. Further, a review of aerial photographs of the project site and its immediate vicinity did not provide visual evidence of an astatic or vernal pool conditions within the project site. Therefore, it was concluded that there is no indication of vernal pools or suitable fairy shrimp habitat occurring within the proposed project site.

MM Bio 6: Within areas of suitable habitat associated with Narrow Endemic Plant Species Survey Areas (NEPSSA) and Criteria Area Plant Species Survey Area (CAPSSA), focused plant surveys will be required for implementing projects. The MSHCP requires at least 90 percent avoidance of areas providing long-term conservation value for the NEPSSA and CAPSSA target species. If avoidance is not feasible, then such implementing projects will require approval of a DBESP including appropriate mitigation.

The project site is not located within a NEPSSA or CAPSSA designated survey area. Further, on-site disturbances have resulted in a majority of the project site being dominated by early successional and non-native vegetation, which has reduced, if not eliminated, the ability of the project site to provide suitable habitat for special-status plant species. Based on habitat requirements for specific species and the availability and quality of on-site habitat, it was determined that the project site does not provide suitable habitat for NEPSSA or CAPSSA plant species.

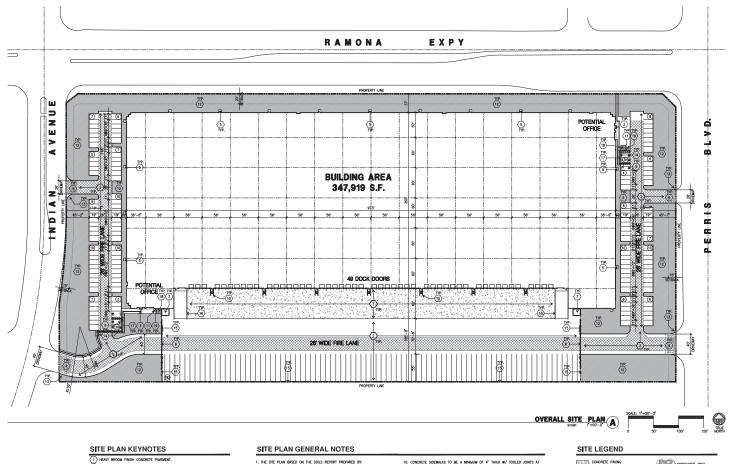
Compliance with the above mitigation measures from the PVCCSP EIR will also ensure compliance with the MSHCP and no further surveys are recommended.

Section 7 References

- California Department of Fish and Wildlife. 2010. List of Vegetation Alliances and Associations (Natural Communities List). Available online at http://www.dfg.ca.gov/biogeodata/vegcamp/natural_comm_list.asp.
- California Department of Fish and Wildlife. 2019. RareFind 5, California Natural Diversity Data Base, California. Data Base report on threatened, endangered, rare or otherwise sensitive species and communities for the Steele Peak and Perris 7.5-minute USGS quadrangles.
- California Native Plant Society. 2019. Inventory of Rare and Endangered Plants of California. Rare Plant Scientific Advisory Committee, David P. Tibor, Convening Editor. California Native Plant Society. Sacramento, California. Available at: http://www.cnps.org/inventory.
- Google, Inc. 2019. Google Earth Pro version 7.3.2.5776, build date 03/15/2019. Historical aerial imagery from 1994 to 2018.
- Hickman, J.C., ed. 2012. The Jepson Manual: Higher Plants of California. University of California Press.
- Holland, R. F. 1986. Preliminary descriptions of the Terrestrial Natural Communities of California. Calif. Dept. of Fish and Game, Sacramento, CA.
- Munz, P.A. 1974. A Flora of Southern California. University of California Press, Berkeley, California.
- Nationwide Environmental Title Research, LLC, 1999. Historic Aerials Viewers. Available online at https://www.historicaerials.com/viewer.
- Riverside County. 2003 (June). Final Western Riverside County Multiple Species Habitat Conservation Plan. http://rctlma.org/
- Riverside County. 2006. Burrowing Owl Survey Instructions for the Western Riverside Mulitple Species Habitat Conservation Plan Area. Available online at http://rctlma.org/Portals/1/EPD/consultant/burrowing_owl_survey_instructions.pdf.
- Sibley, D.A. 2014. The Sibley Guide to Birds, Second Edition. Alfred A. Knopf, Inc., New York, New York.
- Stebbins, R.C. 2003. A Field Guide to Western Reptiles and Amphibians, Third Edition. Houghton Mifflin Company, New York, New York.
- U.S. Department of Agriculture, Natural Resources Conservation Service. 2018. *Web Soil Survey*. Online at http://websoilsurvey.nrcs.usda.gov/app/.
- U.S. Department of the Interior, Geological Survey (USGS). 1967. Photorevised 1979. 7.5-minute topographic map for the Perris quadrangle.

U.S. Department of the Interior, Geological Survey (USGS). 1967. Photorevised 1978. 7.5-minute topographic map for the Steele Peak quadrangle.

Appendix A Project Site Plans



1. THE SITE PLAN BASED ON THE SOILS REPORT PREPARED BY: 2. IF SOILS ARE EXPANSIVE IN NATURE, USE STEEL REINFORCING FOR ALL SITE CONCRETE. 3. ALL DIMENSIONS ARE TO THE FACE OF CONCRETE WALL, FACE OF CONCRETE CURB OR GRID LINE U.N.O. $\,$ 5 5'-6"X5'-6"X5' THICK CONCRETE EXTERIOR LANDING PAO TYP, AT ALL EXPERIOR MAN DOORS TO LANDSCAPED AREAS. FINISH TO BE NEDIMIN BROOM FINISH.

6 PROVIDE 8' HIGH METAL, CATES W/ KNOX-BOX PER FIRE DEPARTMENT STRAWARDS PER DIFF

2 ASPHALT CONCRETE (AC) PAVING. 3 CONCRETE WALKWAY, MEDIUM BROOM FINISH.

DRIVEWAY APRONS TO BE CONSTRUCTED.

7 TRASH ENCLOSURE PER CITY STANDARD.

8 APPROXIMATE LOCATION OF TRANSFORMER

ONCRETE FILLED GUARD POST *6 DM. U.N.O. 42* H.

12 LANDSCAPE. ALL LANDSCAPE AREAS INDICATED BY SHADING.

9 PRE-CAST CONCRETE WHEEL STOP.

11) DESIGNATED SMOKING AREA.

(13) ACCESSIBLE ENTRY SIGN. 4 ACCESSIBLE PARKING STALL SIGN. (15) 8" HIGH METAL FENCE. (16) 42" HIGH CONCRETE GUARDWALL 17 TRUNCATED DOME. (18) EMPLOYEE BREAK AREA. 19 EXTERIOR BIKE RACK.

4. SEE $^{*}\mathcal{C}^{*}$ PLANS FOR ALL CONCRETE CURBS, GUTTERS AND SWALES. 5. THE ENTIRE PROJECT SHALL BE PERMANENTLY MAINTAINED WITH AN AUTOMATIC IRRIGATION SYSTEM.

 SEE "C" DRAWINGS FOR POINT OF CONNECTIONS TO OFF-SITE UTILITIES. CONTRACTOR SHALL VERIEY ACTUAL UTILITY LOCATIONS. 7. PROVIDE POSITIVE DRAINAGE AWAY FROM BLDG. SEE "C" DRAWINGS. 8. CONTRACTOR TO REFER TO "C" DRAWINGS FOR ALL HORIZONTAL CONTROL DIMENSIONS. SITE PLANS ARE FOR GUIDANCE AND STARTING LAYOUT POINTS.

9. SEE "C"DRAWINGS FOR FINISH GRADE ELEVATIONS.

10. CONCRETE SIDEMALKS TO BE A MINIMUM OF 4" THICK W/ TOOLED JOINTS AT 6" O.C. EXPANSION/CONSTRUCTION JOINTS SHALL BE A MAXIMUM 12" EA. WAY, EXPANSION JOINTS TO HAVE COMPRESSIVE EXPANSION FILLER MATERIAL OF $1/4^{\circ}$. FINISH TO BE A MEDIUM BROOM FINISH UJALO.

11. PAINT CURBS AND PROVIDE SIGNS TO INFORM OF FIRE LANES AS REQUIRED BY FIRE DEPARTMENT.

12. CONSTRUCTION DOCUMENTS PERTAINING TO THE LIMISCAPE AND IRRIGATION OF THE ENTIRE PROJECT SITE SHALL BE SUBMITTED TO THE BULDING DEPARTMENT AND APPROVED BY PUBLIC FACILITIES DEVELOPMENT PROR TO ISSUANCE OF BUILDING PERMITS.

13. PRIOR TO FINAL CITY INSPECTION, THE LANDSCAPE ARCHITECT SHALL SUBMIT A CERTIFICATE OF COMPLETION TO PUBLIC FACILITIES DEVELOPMENT. 14. ALL LANDSCAPE AND IRRIGATION DESIGNS SHALL MEET CURRENT CITY
STANDARDS AS LISTED IN GUIDELINES OR AS OBTAINED FROM PUBLIC FACILITIES
DEVELOPMENT.

15. LANDSCAPED AREAS SHALL BE DELINEATED WITH A MINIMUM SIX INCHES (6")

CONCRETE PAVING
SEE "C" DRWGS, FOR THICKNESS LANDSCAPED AREA PATH OF TRAVEL ASPHALT CONCRETE PAVING
SEE "C" DRWGS, FOR THICKNESS 26" FIRE WIDE FIRELANE DBI EXISTING PUBLIC FIRE HYDRANT

DISABLED PARKING (VAN)
STALL (12' X 19')
+ 5' W/ ACCESSIBLE AISLE

PROJECT INFORMATION

Owner/Annlinant Owner/Applicant
PACFIC DEVELOPMENT PARTNERS LLC
30220 RANCH VEJO RO, STE B
SAN JUAN CAPISTRANO, CA 92675
TEL: (949) 481-0463
CONTACT: LARS ANDERSON

Applicant's Representative
HPA, INC.
HPA, INC.
HRVINE, CA 92612
PHONE: (949) 862–2138
FAX: (949) 863–0851
CONTACT: NANCY PARK

SW CORNER OF PERRIS BLVD AND RAMONA EXPY PERRIS, CA PROPOSED ZONING : (LI) INDUSTRIAL

CODE CALIFORNIA BUILDING CODE
2016 CALIFORNIA PLUMBING CODE
2016 CALIFORNIA MECHANICAL CODE
2016 CALIFORNIA MECHANICAL CODE
2016 CALIFORNIA FIRE CODE
2016 CALIFORNIA FIRE CODE
2016 CALIFORNIA FIRE CODE
2016 CALIFORNIA FIRE MULDING STANDARDS

sors Parcel Number 303-060-020 CONCRETE TILT-UP BUILDING BUILDING OCCUPANCY: S-1 / B CONSTRUCTION TYPE: III-B

ESFR SYSTEM

Applicant's Representative

Legal Description

PRELIMINARY TITLE REPORT #910090999-K26

BLOCKS 9 TO 12, INCLUSIVE OF FIGADOTA FARMS NO. 17 IN THE CITY OF PERRIS, COUNTY OF RIVERSIDE, STATE OF CALIFORNIA AS SHOWN BY MAP ON FILE IN BOOK 17 PAGE 32 OF MAPS, RECORDS OF SAID COUNTY;

EXCEPTING THEREFROM THAT PORTION CONVEYED TO THE COUNTY OF RIVERSIDE BY DEED RECORDED OCTOBER 7, 1958 AS INSTRUMENT NO. 58-71763 OF OFFICIAL RECORDS OF RIVERSIDE COUNTY, CALIFORNIA.

VICINITY MAP



PROJECT DATA

SITE AREA	
In sq. ft.	696,522 s.f.
in acres	16.0 ac
BUILDING AREA	
Office	10,000 s.f.
Warehouse	337,919 s.f.
TOTAL	347,919 s.f.
COVERAGE	50.0%
AUTO PARKING REQUIRED	
1st 20K @ 1/1,000 sf	20 stalk
2nd 20K @ 1/2,000 sf	10 stalk
Over 40K @ 1/5,000 sf	62 stalk
TOTAL	92 stalk
AUTO PARKING PROVIDED	
Standard (9'x 19')*	139 stalk
Standard Accessible (9'x 19')	3 stalk
Van Accessible (12'x19')	3 stalk
TOTAL	145 stalk
*End stalls 11'x19'	
TRAILER PARKING PROVIDED	
Trailer (10'x55')	82 stalk
Zoning Ordinance for City	
Zoning Ordinance for City Current Zoning Designation - Per	ris Valley
Current Zoning Designation - Per	P) - Commercial
Current Zoning Designation - Per Commercial Center SP (PVCC-SF	P) - Commercial
Current Zoning Designation - Per Commercial Center SP (PVCC-SP Proposed Zoning Designation - (I	P) - Commercial
Current Zoning Designation - Per Commercial Center SP (PVCC-SF Proposed Zoning Designation - (I MAXIMUM FLOOR AREA RATIO F.A.R75 MAXIMUM LOT COVERAGE	P) - Commercial
Current Zoning Designation - Per Commercial Center SP (PVCC-SF Proposed Zoning Designation - (I MAXIMUM FLOOR AREA RATIO F.A.R75 MAXIMUM LOT COVERAGE Coverage - 50%	P) - Commercial
Current Zoning Designation - Per Commercial Center SP (PVCC-SF Proposed Zoning Designation - Of MAXIMUM FLOOR AREA RATIO F.A.R 75 MAXIMUM LOT COVERAGE Coverage - 50% SETBACKS	P) - Commercial
Current Zoning Designation - Per Commercial Center SP (PVCC-SP Proposed Zoning Designation - (I MAXIMUM FLOOR AREA RATIO F.A.R75 MAXIMUM LOT COVERAGE Coverage - 50% SETBACKS Indian Ave 15'*	P) - Commercial
Current Zoning Designation - Per Commercial Center SP (PVCC-SF Proposed Zoning Designation - (I) MAXIMUM FLOOR AREA RATIO F.A.R 75 MAXIMUM LOT COVERAGE Coverage - 50% SETBACKS Indian Ave 15* Ramona Expy 20*	P) - Commercial
Current Zoning Designation - Pair Commercial Center SP (PVCCS R Proposed Zoning Designation () MAXIMUM FLOOR AREA RATIO F.A.R 75 MAXIMUM LOT COVERAGE Coverage - 50% SETBACKS Indian Ave 15* Ramon Expy 20* Side I rear - 0'	P) - Commercial L.I) Industrial
Current Zoning Designation - Per Commercial Center SP (PVCC-SF Proposed Zoning Designation - (IMAXIMUM FL.OOR AREA RATIO F-A.R 7 S MAXIMUM LOT COVERAGE Coverage - 50% SETBACKS Indian Ave 15* Ramona Expy 20* Side I rear - 0* - Front yards for structures shall	2) - Commercial L.I) Industrial
Current Zoning Designation - Par Commercial Center SP (PVCCSF Proposed Zoning Designation - (III) MAXIMUM FLOOR AREA RATIO F.A.R 75 MAXIMUM LOT COVERAGE Coverage - 50% SETBACKS Indian Ave 15" * Ramona Expy 20" * Side / rear - 0" " Front yards for structures shall for each 10" of structure height for each 10" of structure height	2) - Commercial L.I) Industrial
Current Zoning Designation - Per Commercial Center SP (PVCCSF Proposed Zoning Designation - (IMAXIMUM FLOGA RISEA RATIO F-A.R 75 MAXIMUM LOT COVERAGE Coverage - 50% SETBACKS Indian Ave 15* Ramona Expy 20* Side / rear - 0' * Front years for structures shall for each 10' of structure height setback fromproperty line	2) - Commercial L.I) Industrial
Current Zoning Designation – Bra Commercial Center SP (PVCCSF Proposed Zoning Designation – UMAZIMUM FL COR AREA RATIO F.A.R 73 MAZIMUM LOT COVERAGE Coverage – 50% SET BACKS Indian Ave 15° Side / rear - 0' Side / rear - 0' Front yards for structure shall for each 10' of structure height selback from property line LAMOSCAPE REQUIRED	P) - Commercial L.I) industrial Il be increased 5° greater than
Current Zoning Designation - Per Commercial Center SP (PVCCSF Proposed Zoning Designation - (IMAXIMUM FLOGA RISEA RATIO F-A.R 75 MAXIMUM LOT COVERAGE Coverage - 50% SETBACKS Indian Ave 15* Ramona Expy 20* Side / rear - 0' * Front years for structures shall for each 10' of structure height setback fromproperty line	2) - Commercial L.I) Industrial
Current Zoning Designation – Bra Commercial Center SP (PVCCSF Proposed Zoning Designation – UMAZIMUM FL COR AREA RATIO F.A.R 73 MAZIMUM LOT COVERAGE Coverage – 50% SET BACKS Indian Ave 15° Side / rear - 0' Side / rear - 0' Front yards for structure shall for each 10' of structure height selback from property line LAMOSCAPE REQUIRED	P) - Commercial L.I) industrial Il be increased 5' greater than
Current Zoning Designation - Per Commercial Center SP (PX/CC-SF Proposed Zoning Designation - (IMAXIMUM FLOOR AREA RATIO F-A.R 7.5 MAXIMUM LOT COVERAGE Coverage - 50% SETBACKS hodian Ave 15" * Ramona Expy 20" * Side / rear - 7" * Firont yards for structure height setiback from property line LANDS/GAPE REQUIRED	P) - Commercial L.I) industrial Il be increased 5° greater than

CAUTION: IF THIS SHEET IS NOT A 30" X 42" IT IS A REDUCED PRINT



hoa. inc. 18631 bardeen avenue - ste. #100 invine, ca 92612 fav: 949e863e0851



PACIFIC DEVELOPMENT PARTNERS, LLC



30220 BANCHO VIEJO BD SAN JUAN CAPISTRANO, CA 92675 TEL: 949-481-0452



RAMONA EXPY. INDIAN AVE.

PERRIS, CA



Consultants: andscape

ire Protection



19281 08/19/19

Revision

DAB-A1



RAMONA EXPY ELEVATION - NORTH ELEVATION



INDIAN AVENUE ELEVATION - WEST ELEVATION



SOUTH ELEVATION



PERRIS BLVD. - EAST ELEVATION





Appendix B Site Photographs



Photograph 1: From the northeast corner of the project site looking south along the eastern boundary.



Photograph 2: From the northeast corner of the project site looking west along the northern boundary.





Photograph 3: From the northwest corner of the project site looking east along the northern boundary.



Photograph 4: From the northwest corner of the project site looking south along the western boundary.





Photograph 5: From the southwest corner of the project site looking north along the western boundary.



Photograph 6: From the southwest corner of the project site looking east along the southern boundary.



Photograph 7: From the southeast corner of the project site looking west along the southern boundary.



Photograph 8: From the southeast corner of the project site looking north along the eastern boundary.





Photograph 9: Looking east across the project site from the western portion of the project site.



Photograph 10: Looking northeast at the northeastern portion of the project site.





Photograph 11: Riser on the northeast corner of the project site that connects into the adjacent underground stormwater system along Perris Boulevard.



Photograph 12: Looking at the area on the northeast corner of the project site that drains into the riser.





Photograph 13: Looking west along the northern boundary at the raised area just west of the area that drains into the riser.



Photograph 14: Looking west along the swale that extends east to west along the northern boundary of the site. No discernable OHWM is observed.





Photograph 15: Looking east along the swale that extends east to west along the northern boundary of the project site.



Photograph 16: Looking northeast at the swale where it begins to extend southwest on the northwest portion of the site. At this point, the swale becomes more defined.





Photograph 17: Looking southwest along the swale on the northwest portion of the site.



Photograph 18: Looking west at the swale where it begins to extend back east to west on the northwest portion of the site.





Photograph 19: From the northwest boundary of the site looking west at the swale.



Photograph 20: Looking at the western terminus of the swale where it extends under Indian Avenue, via four 24-inch culverts, and connects with a water detention basin on the southwest corner of the intersection of Ramona Expressway and Indian Avenue.




Appendix C National Wetlands Inventory Map

PESTA WILLIAMS MANUAL

U.S. Fish and Wildlife Service

National Wetlands Inventory

Perris Valley Commerce Center



March 25, 2020

Wetlands

Estuarine and Marine Deepwater

Estuarine and Marine Wetland

Freshwater Emergent Wetland

Freshwater Pond

vater Emergent vvetland

Freshwater Forested/Shrub Wetland

Riverine

Other

Lake

This map is for general reference only. The US Fish and Wildlife Service is not responsible for the accuracy or currentness of the base data shown on this map. All wetlands related data should be used in accordance with the layer metadata found on the Wetlands Mapper web site.

Appendix D Potentially Occurring Special-Status Biological Resources

Table D-1: Potentially Occurring Special-Status Biological Resources

Scientific Name Common Name	Status	Habitat	Covered by MSHCP	Observed On-site	Potential to Occur
		WILDLIFE SPECIES			
Accipiter cooperii Cooper's hawk	Fed: None CA: WL	Generally found in forested areas up to 3,000 feet in elevation, especially near edges and rivers. Prefers hardwood stands and mature forests, but can be found in urban and suburban areas where there are tall trees for nesting. Common in open areas during nesting season.	Yes	No	Moderate. Marginal foraging habitat is present on-site. This species is adapted to urban environments and occurs commonly. The project site does not provide suitable nesting opportunities.
Accipiter striatus sharp-shinned hawk	Fed: None CA: WL	Found in pine, fir and aspen forests. They can be found hunting in forest interior and edges from sea level to near alpine areas. Can also be found in rural, suburban and agricultural areas, where they often hunt at bird feeders. Typically found in southern California in the winter months.	Yes	No	Low. Marginal foraging habitat is present on-site. This species does not nest in southern California. This species is adapted to urban environments and occurs commonly.
Agelaius tricolor tricolored blackbird	Fed: None CA: THR	Range is limited to the coastal areas of the Pacific coast of North America, from Northern California to upper Baja California. Can be found in a wide variety of habitat including annual grasslands, wet and dry vernal pools and other seasonal wetlands, agricultural fields, cattle feedlots, and dairies. Occasionally forage in riparian scrub habitats along marsh borders. Basic habitat requirements for breeding include open accessible water, protected nesting substrate (freshwater marsh dominated by cattails, willows, and bulrushes [Schoenoplectus sp.]), and either flooded or thorny or spiny vegetation and suitable foraging space providing adequate insect prey.	Yes	No	Presumed absent. No suitable habitat is present onsite.
Aimophila ruficeps canescens southern California rufous-crowned sparrow	Fed: None CA: WL	Typically found between 3,000 and 6,000 feet in elevation. Breed in sparsely vegetated scrubland on hillsides and canyons. Prefers coastal sage scrub dominated by California sagebrush (<i>Artemisia californica</i>), but they can also be found breeding in coastal bluff scrub, low-growing serpentine chaparral, and along the edges of tall chaparral habitats.	Yes	No	Presumed absent. No suitable habitat is present onsite.

Scientific Name Common Name	St	atus	Habitat	Covered by MSHCP	Observed On-site	Potential to Occur
Ammodramus savannarum grasshopper sparrow	Fed: CA:	None SSC	Occurs in grassland, upland meadow, pasture, hayfield, and old field habitats. Optimal habitat contains short- to medium-height bunch grasses interspersed with patches of bare ground, a shallow litter layer, scattered forbs, and few shrubs. May inhabit thickets, weedy lawns, vegetated landfills, fence rows, open fields, or grasslands.	Yes (e)	No	Presumed absent. No suitable habitat is present onsite.
Anniella pulchra northern California legless lizard	Fed: CA:	None SSC	Occurs primarily in areas with sandy or loose loamy soils under sparse vegetation of beaches, chaparral, or pine-oak woodland; or near sycamores, oaks, or cottonwoods that grow on stream terraces. Often found under or in the close vicinity of logs, rocks, old boards, and the compacted debris of woodrat nests.	No	No	Presumed absent. No suitable habitat is present.
Anniella stebbinsi southern California legless lizard	Fed: CA:	None SSC	Occurs in sparsely vegetated habitat types including coastal sand dunes, chaparral, pine-oak woodland, desert scrub, open grassland, and riparian areas. Requires sandy or loose loamy substrates conducive to burrowing.	No	No	Presumed absent. No suitable habitat is present onsite.
Aquila chrysaetos golden eagle	Fed: CA:	None FP; WL	Occupies nearly all terrestrial habitats of the western states except densely forested areas. Favors secluded cliffs with overhanging ledges and large trees for nesting and cover. Hilly or mountainous country where takeoff and soaring are supported by updrafts is generally preferred to flat habitats. Deeply cut canyons rising to open mountain slopes and crags are ideal habitat.	Yes	No	Presumed absent. No suitable habitat is present onsite.
Ardea alba great egret	Fed: CA:	None None	Yearlong resident throughout California, except for the high mountains and deserts. Feeds and rests in fresh, and saline emergent wetlands, along the margins of estuaries, lakes, and slow-moving streams, on mudflats and salt ponds, and in irrigated croplands and pastures.	No	No	Low. Marginal foraging habitat on-site. No suitable nesting opportunities.
Ardea herodias great blue heron	Fed: CA:	None None	Forages along streams, marshes, lakes, and meadows. Nests colonially in tall trees (typically Eucalyptus sp.), on cliffsides, or in isolated spots in marshes.	Yes	No	Presumed absent. No suitable habitat is present onsite.
Arizona elegans occidentalis California glossy snake	Fed: CA:	None SSC	Inhabits arid scrub, rocky washes, grasslands, and chaparral habitats.	No	No	Presumed absent. No suitable habitat is present onsite.
Artemisiospiza belli belli Bell's sparrow	Fed: CA:	None WL	Generally prefers semi-open habitats with evenly spaced shrubs 1 – 2 meters in height. Dry chaparral and coastal sage scrub. Less common in tall dense, old chaparral.	Yes	No	Presumed absent. No suitable habitat is present onsite.



Scientific Name Common Name	Sta	atus	Habitat	Covered by MSHCP	Observed On-site	Potential to Occur
Asio otus long-eared owl	Fed: CA:	None SSC	Hunts mostly at night over grasslands and other open habitats. Nesting occurs in dense trees such as oaks and willows where it occupies stick nests of other species, particularly raptors or corvids.	No	No	Presumed absent. No suitable habitat is present onsite.
Aspidoscelis hyperythra orangethroat whiptail	Fed: CA:	None WL	Semi-arid brushy areas typically with loose soil and rocks, including washes, streamsides, rocky hillsides, and coastal chaparral.	Yes	No	Presumed absent. No suitable habitat is present onsite.
Aspidoscelis tigris stejnegeri coastal whiptail	Fed: CA:	None SCC	Found in a variety of ecosystems, primarily hot and dry open areas with sparse foliage - chaparral, woodland, and riparian areas.	Yes	No	Presumed absent. No suitable habitat is present onsite.
Athene cunicularia burrowing owl	Fed: CA:	None SSC	Occurs in open, annual or perennial grasslands, deserts, and scrublands characterized by low-growing vegetation. Dependent upon fossorial mammals for burrows, most notable ground squirrels.	Yes (c)	No	Low. Marginal foraging habitat on-site. No suitable burrows (>4 inches in diameter) were observed.
Aythya americana redhead	Fed: CA:	None SSC	Typically found in shallow freshwater lakes, ponds, and marshes.	No	No	Presumed absent. No suitable habitat is present onsite.
Bombus crotchii Crotch bumblebee	Fed: CA:	None CE	Exclusive to coastal California east towards the Sierra-Cascade Crest; less common in western Nevada.	No	No	Presumed absent. No suitable habitat is present onsite.
Buteo regalis ferruginous hawk	Fed: CA:	None WL	Occurs primarily in open grasslands and fields, but may be found in sagebrush flats, desert scrub, low foothills, or along the edges of pinyon-juniper woodland. Feeds primarily on small mammals and typically found in agricultural or open fields.	Yes	No	Presumed absent. No suitable habitat is present onsite.
Buteo swainsoni Swainson's hawk	Fed: CA:	None THR	Typical habitat is open desert, grassland, or cropland containing scattered, large trees or small groves. Breeds in stands with few trees in juniper-sage flats, riparian areas, and in oak savannah in the Central Valley. Forages in adjacent grassland or suitable grain or alfalfa fields or livestock pastures.	Yes	No	Presumed absent. No suitable habitat is present onsite.
Calypte costae Costa's hummingbird	Fed: CA:	None None	Desert and semi-desert, arid brushy foothills and chaparral. A desert hummingbird that breeds in the Sonoran and Mojave Deserts. Departs desert heat moving into chaparral, scrub, and woodland habitats.	No	No	Presumed absent. No suitable habitat is present onsite.



Scientific Name Common Name	Status	Habitat	Covered by MSHCP	Observed On-site	Potential to Occur
Chaetodipus californicus femoralis Dulzura pocket mouse	Fed: None CA: SSC	Occurs in desert and coastal habitats in southern California, Mexico, and northern Baja California, from sea level to at least 1,400 meters. Found in a variety of temperate habitats ranging from chaparral and grasslands to scrub forests and deserts. Requires low growing vegetation or rocky outcroppings, as well as sandy soils for burrowing.	No	No	Presumed absent. No suitable habitat is present onsite.
Chaetodipus fallax fallax northwestern San Diego pocket mouse	Fed: None CA: SSC	Occurs in desert and coastal habitats in southern California, Mexico, and northern Baja California, from sea level to at least 1,400 meters. Found in a variety of temperate habitats ranging from chaparral and grasslands to scrub forests and deserts. Requires low growing vegetation or rocky outcroppings, as well as sandy soils for burrowing.	Yes	No	Presumed absent. No suitable habitat is present onsite.
Chaetura vauxi Vaux's swift	Fed: None CA: SSC	Prefers redwood and Douglas-fir habitats with nest-sites in large hollow trees and snags, especially tall, burned-out snags. Fairly common migrant throughout most of the state in April and May, and August and September.	No	No	Presumed absent. No suitable habitat is present onsite.
Charadrius montanus mountain plover	Fed: None CA: SSC	Found in short grasslands, freshly-plowed fields, newly-sprouting grain fields, and sometimes in sod farms. Prefers short vegetation or bare ground with flat topography, particularly grazed areas or areas with fossorial rodents.	Yes	No	Presumed absent. No suitable habitat is present onsite.
Circus hudsonius northern harrier	Fed: None CA: SSC	Frequents meadows, grasslands, open rangelands, desert sinks, fresh and saltwater emergent wetlands; seldom found in wooded areas. Mostly found in flat, or hummocky, open areas of tall, dense grasses moist or dry shrubs, and edges for nesting, cover, and feeding.	Yes	No	Presumed absent. No suitable habitat is present onsite.
Coleonyx variegatus abbotti San Diego banded gecko	Fed: None CA: SCC	Occurs in coastal and cismontane southern California from interior Ventura County south, although it is absent from the extreme outer coast. It is uncommon in coastal scrub and chaparral, most often occurring in granite or rocky outcrops in these habitats.	Yes	No	Presumed absent. No suitable habitat is present onsite.

Scientific Name Common Name	Sta	tus	Habitat	Covered by MSHCP	Observed On-site	Potential to Occur
Crotalus ruber red-diamond rattlesnake	Fed: CA:	None SSC	It can be found from the desert, through dense chaparral in the foothills (it avoids the mountains above around 4,000 feet), to warm inland mesas and valleys, all the way to the cool ocean shore. It is most commonly associated with heavy brush with large rocks or boulders. Dense chaparral in the foothills, cactus or boulder associated coastal sage scrub, oak and pine woodlands, and desert slope scrub associations are known to carry populations of the northern red-diamond rattlesnake; however, chamise and red shank associations may offer better structural habitat for refuges and food resources for this species than other habitats.	Yes	No	Presumed absent. No suitable habitat is present onsite.
Diadophis punctatus modestus San Bernardino ringneck snake	Fed: CA:	None None	Common in open, relatively rocky areas within valley-foothill, mixed chaparral, and annual grass habitats.	No	No	Presumed absent. No suitable habitat is present onsite.
Diadophis punctatus similis San Diego ringneck snake	Fed: CA:	None None	Prefers moist habitats, including wet meadows, rocky hillsides, gardens, farmland, grassland, chaparral, mixed coniferous forests, and woodlands.	No	No	Presumed absent. No suitable habitat is present onsite.
Dipodomys merriami parvus San Bernardino kangaroo rat	Fed: CA:	END CE	Primarily found in Riversidian alluvial fan sage scrub and sandy loam soils, alluvial fans and flood plains, and along washes with nearby sage scrub. May occur at lower densities in Riversidian upland sage scrub, chaparral and grassland in uplands and tributaries in proximity to Riversidian alluvial fan sage scrub habitats. Tend to avoid rocky substrates and prefer sandy loam substrates for digging of shallow burrows.	Yes (c)	No	Presumed absent. No suitable habitat is present onsite.
<i>Dipodomys simulans</i> Dulzura kangaroo rat	Fed: CA:	None None	Typical habitat is open desert, grassland, or cropland containing scattered, large trees or small groves. Breeds in stands with few trees in juniper-sage flats, riparian areas, and in oak savannah in the Central Valley. Forages in adjacent grassland or suitable grain or alfalfa fields or livestock pastures.	Yes	No	Presumed absent. No suitable habitat is present onsite.
Dipodomys stephensi Stephens' kangaroo rat	Fed: CA:	END THR	Occur in arid and semi-arid habitats with some grass or brush. Prefer open habitats with less than 50% protective cover. Require soft, well-drained substrate for building burrows and are typically found in areas with sandy soil.	Yes	No	Presumed absent. No suitable habitat is present onsite.



Scientific Name Common Name	Stat	us	Habitat	Covered by MSHCP	Observed On-site	Potential to Occur
Egretta thula snowy egret	Fed: CA:	None None	Widespread in California along shores of coastal estuaries, fresh and saline emergent wetlands, ponds, slow-moving rivers, irrigation ditches, and wet fields. In southern California, common yearlong in the Imperial Valley and along the Colorado River.	No	No	Presumed absent. No suitable habitat is present onsite.
Elanus leucurus white-tailed kite	Fed: CA:	None FP	Occurs in low elevation, open grasslands, savannah-like habitats, agricultural areas, wetlands, and oak woodlands. Uses trees with dense canopies for cover.	Yes	No	Presumed absent. No suitable habitat is present onsite.
Empidonax traillii extimus southwestern willow flycatcher	Fed: CA:	END END	Occurs in riparian woodlands in southern California. Typically requires large areas of willow thickets in broad valleys, canyon bottoms, or around ponds and lakes. These areas typically have standing or running water, or are at least moist.	Yes (a)	No	Presumed absent. No suitable habitat is present onsite.
Emys marmorata western pond turtle	Fed: CA:	None SSC	Found in ponds, lakes, rivers, streams, creeks, marshes, and irrigation ditches, with abundant vegetation, either rocky or muddy bottoms, in woodland, forest, and grassland. In streams, prefers pools to shallower areas. Logs, rocks, cattail mats, and exposed banks are required for basking. May enter brackish water and even seawater. Found at elevations from sea level to over 5,900 feet (1,800 m).	Yes	No	Presumed absent. No suitable habitat is present onsite.
Eremophila alpestris actia California horned lark	Fed: CA:	None WL	Generally found in shortgrass prairies, grasslands, disturbed fields, or similar habitat types along the coast or in deserts. Trees are shrubs are usually scarce or absent. Generally rare in montane, coniferous, or chaparral habitats. Forms large flocks outside of the breeding season.	Yes	Yes	Present. Several individuals were observed flocking together while foraging around the site, but are expected to vacate the site in favor of more suitable habitat for breeding season as the vegetation onsite provides marginal nesting opportunities.
Eumops perotis californicus western mastiff bat	Fed: CA:	None SSC	Primarily a cliff-dwelling species, roost generally under exfoliating rock slabs. Roosts are generally high above the ground, usually allowing a clear vertical drop of at least 3 meters below the entrance for flight. In California, it is most frequently encountered in broad open areas. Its foraging habitat includes dry desert washes, flood plains, chaparral, oak woodland, open ponderosa pine forest, grassland, and agricultural areas.	No	No	Presumed absent. No suitable habitat is present onsite.



Scientific Name Common Name	Si	tatus	Habitat	Covered by MSHCP	Observed On-site	Potential to Occur
Euphydryas editha quino Quino checkerspot butterfly	Fed: CA:	END None	Range is now limited to a few populations in Riverside and San Diego counties. Common in meadows and upland sage scrub/chapparal habitat.	Yes	No	Presumed absent. No suitable habitat is present onsite.
Falco columbarius merlin	Fed: CA:	None WL	Nest in forested openings, edges, and along rivers across northern North America. Found in open forests, grasslands, and especially coastal areas with flocks of small songbirds or shorebirds.	Yes	No	Presumed absent. No suitable habitat is present onsite.
Falco mexicanus prairie falcon	Fed: CA:	None WL	Commonly occur in arid and semiarid shrubland and grassland community types. Also occasionally found in open parklands within coniferous forests. During the breeding season, they are found commonly in foothills and mountains which provide cliffs and escarpments suitable for nest sites.	Yes	No	Presumed absent. No suitable habitat is present onsite.
Falco peregrinus anatum American peregrine falcon	Fed: CA:	DL DL; FP	Uncommon winter resident of the inland region of southern California. Active nesting sites are known along the coast north of Santa Barbara, in the Sierra Nevada, and in other mountains of northern California. Breeds mostly in woodland, forest, and coastal habitats. Riparian areas and coastal and inland wetlands are important habitats yearlong, especially in nonbreeding seasons.	Yes	No	Presumed absent. No suitable habitat is present onsite.
Haliaeetus leucocephalus bald eagle	Fed: CA:	DL END ; FP	Occur primarily at or near seacoasts, rivers, swamps, and large lakes. Need ample foraging opportunities, typically near a large water source.	Yes	No	Presumed absent. No suitable habitat is present onsite.
Hydroprogne caspia Caspian tern	Fed: CA:	None None	Occurs near large lakes, coastal waters, beaches, and bays. Found on both fresh and salt water, favoring protected waters such as bays and lagoons, rivers, not usually foraging over open sea. Nests on open ground on islands, coasts.	No	No	Presumed absent. No suitable habitat is present onsite.
Icteria virens yellow-breasted chat	Fed: CA:	None SSC	Primarily found in tall, dense, relatively wide riparian woodlands and thickets of willows, vine tangles, and dense brush with well-developed understories. Nesting areas are associated with streams, swampy ground, and the borders of small ponds. Breeding habitat must be dense to provide shade and concealment. It winters south the Central America.	Yes	No	Presumed absent. No suitable habitat is present onsite.
Lanius ludovicianus loggerhead shrike	Fed: CA:	None SSC	Often found in broken woodlands, shrublands, and other habitats. Prefers open country with scattered perches for hunting and fairly dense brush for nesting.	Yes	No	Presumed absent. No suitable habitat is present onsite.



Scientific Name Common Name	Sta	atus	Habitat	Covered by MSHCP	Observed On-site	Potential to Occur
Larus californicus California gull	Fed: CA:	None WL	Require isolated islands in rivers, reservoirs and natural lakes for nesting, where predations pressures from terrestrial mammals are diminished. Uses both fresh and saline aquatic habitats at variable elevations and degrees of aridity for nesting and for opportunistic foraging.	No	No	Presumed absent. No suitable habitat is present onsite.
Lasiurus xanthinus western yellow bat	Fed: CA:	None SSC	Roosts in palm trees in foothill riparian, desert wash, and palm oasis habitats with access to water for foraging.	No	No	Presumed absent. No suitable habitat is present onsite.
Lepus californicus bennettii San Diego black- tailed jackrabbit	Fed: CA:	None SSC	Occurs in diverse habitats, but primarily is found in arid regions supporting shortgrass habitats. Openness of open scrub habitat is preferred over dense chaparral.	Yes	No	Presumed absent. No suitable habitat is present onsite.
Lynx rufus pallescens pallid bobcat	Fed: CA:	None None	Found on the western edge of the great basin habitat in extreme northeast California. Live in a variety of habitats including forests, deserts, mountains, swamps and farmland.	Yes	No	Presumed absent. No suitable habitat is present onsite.
Myotis yumanensis Yuma myotis	Fed: CA:	None None	Found in forests and woodlands near water. Roosts in caves, buildings, mines, and crevices.	No	No	Presumed absent. No suitable habitat is present onsite.
Neotoma lepida intermedia San Diego desert woodrat	Fed: CA:	None SSC	Occurs in coastal scrub communities between San Luis Obispo and San Diego Counties. Prefers moderate to dense canopies, and especially rocky outcrops.	Yes	No	Presumed absent. No suitable habitat is present onsite.
Numenius americanus long-billed curlew	Fed: CA:	None WL	Preferred winter habitats include large coastal estuaries, upland herbaceous areas, and croplands. On estuaries, feeding occurs mostly on intertidal mudflats.	No	No	Presumed absent. No suitable habitat is present onsite.
Nycticorax nycticorax black-crowned night heron	Fed: CA:	None None	Fairly common, yearlong resident in lowlands and foothills throughout most of California, including the Salton Sea and Colorado River areas, and very common locally in large nesting colonies. Feeds along the margins of lacustrine, large riverine, and fresh and saline emergent habitats and rarely, on kelp beds in marine sub tidal habitats. Nests and roosts in dense-foliaged trees and dense emergent wetlands.	Yes	No	Presumed absent. No suitable habitat is present onsite.
Nyctinomops femorosaccus pocketed free-tailed bat	Fed: CA:	None SSC	Often found in pinyon-juniper woodlands, desert scrub, desert succulent shrub, desert riparian, desert wash, alkali desert scrub, Joshua tree, and palm oasis.	No	No	Presumed absent. No suitable habitat is present.



Scientific Name Common Name	St	atus	Habitat	Covered by MSHCP	Observed On-site	Potential to Occur
Onychomys torridus ramona southern grasshopper mouse	Fed: CA:	None SSC	Inhabits alkali desert scrub and other desert scrub habitats, and to a lesser extent succulent shrubs, desert washes, desert riparian, coastal scrub, mixed chaparral, and sagebrush habitats. Generally rare in valley foothill and montane riparian habitats. Prefers low to moderate shrub cover and requires friable soils.	No	No	Presumed absent. No suitable habitat is present onsite.
Pandion haliaetus osprey	Fed: CA:	None WL	Remain close to still or slow-moving bodies of water including oceans, rivers, lakes, mangroves, coastal wetlands, lagoons, reefs, estuaries and marshes. Generally nest in high places, such as trees, power poles, or cliffs.	Yes	No	Presumed absent. No suitable habitat is present onsite.
Pelecanus erythrorhynchos American white pelican	Fed: CA:	None SSC	Locally common winter resident of southern California. Typically forage in shallow inland waters, such as open areas in marshes and along lake or river edges. Also occur in shallow coastal marine habitats.	No	No	Presumed absent. No suitable habitat is present onsite.
Pelecanus occidentalis californicus California brown pelican	Fed: CA:	DL DL; FP	Coastal areas, with nesting occurring on islands. Species found occasionally along Arizona's lakes and rivers. This species inhabits shallow inshore waters, estuaries and bays, avoiding the open sea. Its diet is comprised mostly of fish, causing great congregations in areas with abundant prey. Prey species include sardines and anchovies, but has been seen to take shrimps and carrion, and even nestling egrets. It regularly feeds by plunge-diving and is often the victim of kleptoparasites.	No	No	Presumed absent. No suitable habitat is present onsite.
Perognathus longimembris brevinasus Los Angeles pocket mouse	Fed: CA:	None SSC	Occurs in lower elevation grasslands and coastal sage scrub communities in and around the Los Angeles Basin. Prefers open ground with fine sandy soils. May not dig extensive burrows, but instead will seek refuge under weeds and dead leaves instead.	Yes (c)	No	Presumed absent. No suitable habitat is present onsite.
Phalacrocorax auritus double-crested cormorant	Fed: CA:	None WL	Common yearlong resident in southern California. Occurs widely in freshwater and marine habitats along coastlines. Require open water where they can forage for schooling fish.	Yes	No	Presumed absent. No suitable habitat is present onsite.

Scientific Name Common Name	Status		Habitat	Covered by MSHCP	Observed On-site	Potential to Occur
Phrynosoma blainvillii coast horned lizard	Fed: CA:	None SSC	Occurs in a wide variety of vegetation types including coastal sage scrub, annual grassland, chaparral, oak woodland, riparian woodland and coniferous forest. In inland areas, this species is restricted to areas with pockets of open microhabitat, created by disturbance (i.e. fire, floods, roads, grazing, fire breaks). The key elements of such habitats are loose, fine soils with a high sand fraction; an abundance of native ants or other insects; and open areas with limited overstory for basking and low, but relatively dense shrubs for refuge.	Yes	No	Presumed absent. No suitable habitat is present onsite.
Plegadis chihi white-faced ibis	Fed: CA:	None WL	Prefers to feed in fresh emergent wetland, shallow lacustrine waters, muddy ground of wet meadows, and irrigated or flooded partures and croplands. Nests in dense, fresh emergent wetland.	Yes	No	Presumed absent. No suitable habitat is present onsite.
Polioptila californica californica coastal California gnatcatcher	Fed: CA:	THR SSC	Obligate resident of sage scrub habitats that are dominated by California sagebrush (<i>Artemisia californica</i>). This species generally occurs below 750 feet elevation in coastal regions and below 1,500 feet inland. Ranges from the Ventura County, south to San Diego County and northern Baja California and it is less common in sage scrub with a high percentage of tall shrubs. Prefers habitat with more low-growing vegetation.	Yes	No	Presumed absent. No suitable habitat is present onsite.
Polioptila melanura black-tailed gnatcatcher	Fed: CA:	None WL	In Mojave, Great Basin, Colorado and Sonoran Desert communities, prefers nesting and foraging in densely lined arroyos and washes dominated by creosote bush and salt bush with scattered bursage, burrowed, ocotillo, saguaro, barrel cactus, nipple cactus, and prickly pear and cholla.	No	No	Presumed absent. No suitable habitat is present onsite.
Salvadora hexalepis virgultea coast patch-nosed snake	Fed: CA:	None SSC	Found in brushy or shrubby vegetation along the coast and requires small mammal burrows for refuge and overwintering.	No	No	Presumed absent. No suitable habitat is present onsite.
Setophaga petechia yellow warbler	Fed: CA:	None SSC	Nests over all of California except the Central Valley, the Mojave Desert region, and high altitudes and the eastern side of the Sierra Nevada. Winters along the Colorado River and in parts of Imperial and Riverside Counties. Nests in riparian areas dominated by willows, cottonwoods, sycamores, or alders or in mature chaparral. May also use oaks, conifers, and urban areas near stream courses.	No	No	Presumed absent. No suitable habitat is present onsite.



Scientific Name Common Name	Sta	itus	Habitat	Covered by MSHCP	Observed On-site	Potential to Occur
Spea hammondü western spadefoot	Fed: CA:	None SSC	Prefers open areas with sandy or gravelly soils, in a variety of habitats including mixed woodlands, grasslands, coastal sage scrub, chaparral, sandy washed, lowlands, river floodplains, alluvial fans, playas, alkali flats, foothills, and mountains. Rainpools which do not contain bullfrogs, fish, or crayfish are necessary for breeding.	Yes	No	Presumed absent. No suitable habitat is present onsite.
Spinus lawrencei Lawrence's goldfinch	Fed: CA:	None None	Open woodlands, chaparral, and weedy fields. Closely associated with oaks. Nests in open oak or other arid woodland and chaparral near water.	No	No	Presumed absent. No suitable habitat is present onsite.
Streptocephalus woottoni Riverside fairy shrimp	Fed: CA:	END None	Freshwater crustacean that is found in vernal pools in the coastal California area.	Yes (a)	No	Presumed absent. No suitable habitat is present onsite.
Taxidea taxus American badger	Fed: CA:	None SSC	Primarily occupy grasslands, parklands, farms, tallgrass and shortgrass prairies, meadows, shrub-steppe communities and other treeless areas with sandy loam soils where it can dig more easily for its prey. Occasionally found in open chaparral (with less than 50% plant cover) and riparian zones.	No	No	Presumed absent. No suitable habitat is present onsite.
Vireo bellii pusillus least Bell's vireo	Fed: CA:	END END	Primarily occupy Riverine riparian habitat that typically feature dense cover within 1 -2 meters of the ground and a dense, stratified canopy. Typically it is associated with southern willow scrub, cottonwood-willow forest, mule fat scrub, sycamore alluvial woodlands, coast live oak riparian forest, arroyo willow riparian forest, or mesquite in desert localities. It uses habitat which is limited to the immediate vicinity of water courses, 2,000 feet elevation in the interior.	Yes (a)	No	Presumed absent. No suitable habitat is present onsite.
			PLANT SPECIES			
Abronia villosa var. aurita chaparral sand- verbena	Fed: CA: CNPS:	None None 1B.1	Grows in sandy soils in coastal sage scrub and in chaparral habitats. Grows in elevation from 262 to 5,249 feet. Blooming period ranges from January to September.	No	No	Presumed absent. No suitable habitat is present.
Allium munzii Munz's onion	Fed: CA: CNPS:	END THR 1B.1	Found in chaparral, cismontane woodland, coastal scrub, pinyon and juniper woodland, valley and foothill grassland. Found at elevations ranging from 974 to 3,510 feet. Blooming period is from March to May.	Yes (b)	No	Presumed absent. No suitable habitat is present.



Scientific Name Common Name	Status		Habitat	Covered by MSHCP	Observed On-site	Potential to Occur
Atriplex coronata var. notatior San Jacinto Valley crownscale	Fed: CA: CNPS:	None None 1B.1	Grows in alkaline conditions within playas, mesic valley and foothill grasslands, and vernal pools. Found at elevations ranging from 456 to 1,640 feet. Blooming period is from April to August.	Yes (d)	No	Presumed absent. No suitable habitat is present onsite.
Atriplex pacifica South Coast saltscale	Fed: CA: CNPS:	None None 1B.2	Found in coastal bluff scrub, coastal dunes, coastal scrub, and in playas. Found at elevations ranging from 0 to 459 feet. Blooming period is from March to October.	No	No	Presumed absent. No suitable habitat is present onsite. The project site occurs outside of known elevations.
Atriplex parishii Parish's brittlescale	Fed: CA: CNPS:	None None 1B.1	Habitat types include chenopod scrub, playas, and vernal pools. Found at elevations ranging from 82 to 6,234 feet. Blooming period is from June to October.	Yes (d)	No	Presumed absent. No suitable habitat is present onsite.
Atriplex serenana var. davidsonii Davidson's saltscale	Fed: CA: CNPS:	None None 1B.2	Grows in alkaline soils within coastal bluff scrub and coastal scrub. Found at elevations ranging from 33 to 656 feet. Blooming period is from April to October.	Yes (d)	No	Presumed absent. No suitable habitat is present onsite. The project site occurs outside of known elevations.
Brodiaea filifolia thread-leaved brodiaea	Fed: CA: CNPS:	THR END 1B.1	Grows in chaparral openings, cismontane woodland, coastal scrub, playas, valley and foothill grassland, and vernal pools, often in clay soils. Found at elevations ranging from 82 to 3,675 feet. Blooming period is from March to June.	Yes (d)	No	Presumed absent. No suitable habitat is present onsite.
Caulanthus simulans Payson's jewelflower	Fed: CA: CNPS:	None None 4.2	Occurs on granitic sandy soils in chaparral and coastal scrub habitats. Found at elevations ranging from 295 to 7,218 feet. Blooming period is from February to June.	Yes	No	Presumed absent. No suitable habitat is present onsite.
Centromadia pungens ssp. laevis smooth tarplant	Fed: CA: CNPS:	None None 1B.1	Found in alkaline soils within chenopod scrub, meadows and seeps, playas, riparian woodland, valley and foothill grassland habitats. Found at elevations ranging from 0 to 2,100 feet. Blooming period is from April to September.	Yes (d)	No	Low. Even though the project site does not support alkaline soils, this species is known to occur in disturbed areas.
Chorizanthe leptotheca Peninsular spineflower	Fed: CA: CNPS:	None None 4.2	Found in granitic soils within chaparral, coast scrub, and lower montane coniferous forest habitats. Found at elevations ranging from 984 to 6,234 feet. Blooming period is from May to August.	Yes (e)	No	Presumed absent. No suitable habitat is present onsite.
Chorizanthe parryi var. parryi Parry's spineflower	Fed: CA: CNPS:	None None 1B.1	Occurs on sandy and/or rocky soils in chaparral, coastal sage scrub, and sandy openings within alluvial washes and margins. Found at elevations ranging from 951 to 3,773 feet. Blooming period is from April to June.	Yes (e)	No	Presumed absent. No suitable habitat is present onsite.



Scientific Name Common Name	Status		Habitat	Covered by MSHCP	Observed On-site	Potential to Occur
Chorizanthe polygonoides var. longispina long-spined spineflower	Fed: CA: CNPS:	None None 1B.2	Typically found on clay lenses which are largely devoid of shrubs. Can be found on the periphery of vernal pool habitat and even on the periphery of montane meadows near vernal seeps. Found at elevations ranging from 98 to 5,020 feet. Blooming period is from April to July.	Yes	No	Presumed absent. No suitable habitat is present onsite.
Convolvulus simulans small-flowered morning-glory	Fed: CA: CNPS:	None None 4.2	Grows in clay soils within serpentinite seeps, chaparral, coastal scrub, valley and foothill grassland habitats. Found at elevations ranging from 98 to 2,297 feet. Blooming period is from March to July.	Yes	No	Presumed absent. No suitable habitat is present onsite.
Deinandra paniculata paniculate tarplant	Fed: CA: CNPS:	None None 4.2	Typically found in vernally mesic, sometimes sandy soils in coastal scrub, valley and foothill grasslands, and vernal pools. Found at elevations ranging from 82 to 3,084 feet. Blooming period is from April to November.	No	No	Presumed absent. No suitable habitat is present onsite.
Harpagonella palmeri Palmer's grapplinghook	Fed: CA: CNPS:	None None 4.2	Occurs on clay soils in chaparral, coastal scrub, and valley and foothill grasslands. Found at elevations ranging from 66 to 3,133 feet. Blooming period is from March to May.	Yes	No	Presumed absent. No suitable habitat is present onsite.
Hordeum intercedens vernal barley	Fed: CA: CNPS:	None None 3.2	Found in coastal dunes, coastal scrub, vernal pools, and valley and foothill grassland habitats. Found at elevations ranging from 16 to 3,281 feet. Blooming period is from March to June.	Yes	No	Presumed absent. No suitable habitat is present onsite.
Lasthenia glabrata ssp. coulteri Coulter's goldfields	Fed: CA: CNPS:	None None 1B.1	Prefers playas, vernal pools, and coastal salt marshes and swamps. Found at elevations ranging from 3 to 4,003 feet. Blooming period is from February to June.	Yes (d)	No	Presumed absent. No suitable habitat is present onsite.
Lepidium virginicum var. robinsonii Robinson's pepper- grass	Fed: CA: CNPS:	None None 4.3	Dry soils on chaparral and coastal sage scrub. Found at elevations ranging from 3 to 2,904 feet. Blooming period is from January to July.	No	No	Presumed absent. No suitable habitat is present onsite.
Myosurus minimus ssp. apus little mousetail	Fed: CA: CNPS:	None None 3.1	Occurs in alkaline soils in valley and foothill grassland and vernal pools. Found at elevations ranging from 66 to 2,100 feet. Blooming period is from March to June.	Yes (d)	No	Presumed absent. No suitable habitat is present onsite.
Navarretia fossalis spreading navarretia	Fed: CA: CNPS:	THR None 1B.1	Grows in chenopod scrub, assorted shallow freshwater marshes and swamps, playas, and vernal pools. Found at elevations ranging from 98 to 2,149 feet. Blooming period is from April to June.	Yes (b)	No	Presumed absent. No suitable habitat is present onsite.



Scientific Name Common Name	Status		Habitat	Covered by MSHCP	Observed On-site	Potential to Occur
Romneya coulteri Coulter's matilija poppy	Fed: CA: CNPS:	None None 4.2	Found in recently burned areas within chaparral and coastal scrub habitats. Found at elevations ranging from 66 to 3,937 feet. Blooming period is from March to July.	Yes (e)	No	Presumed absent. No suitable habitat is present onsite.
Texosporium sancti- jacobi woven-spored lichen	Fed: CA: CNPS:	None None 3	Found on soil, small mammal pellets, dead twigs, and on <i>Selaginella</i> sp. within openings in chaparral habitat. Found at elevations ranging from 951 to 2,165 feet.	No	No	Presumed absent. No suitable habitat is present onsite.
Tortula californica California screw moss	Fed: CA: CNPS:	None None 1B.1	Found in chenopod scrub and valley and foothill grassland. Grows on sandy soil. Found at elevations ranging from 33 to 4,790 feet.	No	No	Presumed absent. No suitable habitat is present onsite.
Trichocoronis wrightii var. wrightii Wright's trichocoronis	Fed: CA: CNPS:	None None 2B.1	Grows in alkaline soils in meadows and seeps, marshes and swamps, riparian forest, and vernal pools. Found at elevations ranging from 16 to 1,427 feet. Blooming period is from May to September.	Yes (b)	No	Presumed absent. No suitable habitat is present onsite.
			CDFW SENSITIVE HABITATS			
Southern Coast Live Oak Riparian Forest	CDFW Sensitive Habitat		Open to locally dense evergreen riparian woodlands dominated by <i>Quercus agrifolia</i> . This type appears to be richer in herbs and poorer in understory shrubs than other riparian communities. Bottomlands and outer floodplains along larger streams, on finegrained, rich alluvium. Canyons and valleys of coastal southern California.	NA	No	Absent
Southern Cottonwood Willow Riparian Forest	CDFW Sensitive Habitat		Dominated by cottonwood (<i>Populus</i> sp.) and willow (<i>Salix</i> sp.) trees and shrubs. Considered to be an early successional stage as both species are known to germinate almost exclusively on recently deposited or exposed alluvial soils.	NA	No	Absent
Southern Sycamore Alder Riparian Woodland	CDFW Sensitive Habitat		Occurs below 2,000 meters in elevation, sycamore and alder often occur along seasonally-flooded banks; cottonwoods and willows are also often present. Poison oak, mugwort, elderberry and wild raspberry may be present in understory.	NA	No	Absent

U.S. Fish and Wildlife Service (Fed) - Federal

END- Federal Endangered THR- Federal Threatened California Department of Fish and Wildlife (CA) - California

END- California Endangered
THR- California Threatened
Candidate- Candidate for listing
under the California
Endangered Species Act
FP- California Fully Protected

California Native Plant Society (CNPS) California Rare Plant Rank

- 1B Plants Rare, Threatened, or Endangered in California and Elsewhere2B Plants Rare, Threatened, or Endangered
 - in California, But More Common Elsewhere
- 3 Plants About Which More Information is 0.3- Not very

CNPS Threat Ranks 0.1- Seriously

threatened in California 0.2- Moderately threatened in California

Western Riverside County MSHCP

Yes- Fully covered
No- Not covered
Yes (a)- May require surveys under
MSHCP Section 6.1.2
Yes (b)- May require surveys under
MSHCP Section 6.1.3
Yes (c)- May require surveys under



SSC-Species of Special Concern WL- Watch List

Needed – A Review List
4 Plants of Limited Distribution – A
Watch List

threatened in California MSHCP Section 6.3.2 Yes (d)- May require surveys under MSHCP Section 6.3.2 Yes (e)- Conditionally covered pending the achievement of speciesspecific conservation measures

Appendix E Regulations

Special status species are native species that have been afforded special legal or management protection because of concern for their continued existence. There are several categories of protection at both federal and state levels, depending on the magnitude of threat to continued existence and existing knowledge of population levels.

Federal Regulations

Endangered Species Act of 1973

Federally listed threatened and endangered species and their habitats are protected under provisions of the Federal Endangered Species Act (ESA). Section 9 of the ESA prohibits "take" of threatened or endangered species. "Take" under the ESA is defined as to "harass, harm, pursue, hunt, shoot, wound, kill, trap, capture, or collect, or to attempt to engage in any of the specifically enumerated conduct." The presence of any federally threatened or endangered species that are in a project area generally imposes severe constraints on development, particularly if development would result in "take" of the species or its habitat. Under the regulations of the ESA, the United States Fish and Wildlife Service (USFWS) may authorize "take" when it is incidental to, but not the purpose of, an otherwise lawful act.

Critical Habitat is designated for the survival and recovery of species listed as threatened or endangered under the ESA. Critical Habitat includes those areas occupied by the species, in which are found physical and biological features that are essential to the conservation of an ESA listed species and which may require special management considerations or protection. Critical Habitat may also include unoccupied habitat if it is determined that the unoccupied habitat is essential for the conservation of the species.

Whenever federal agencies authorize, fund, or carry out actions that may adversely modify or destroy Critical Habitat, they must consult with USFWS under Section 7 of the ESA. The designation of Critical Habitat does not affect private landowners, unless a project they are proposing uses federal funds, or requires federal authorization or permits (e.g., funding from the Federal Highway Administration or a permit from the U.S. Army Corps of Engineers (Corps)).

If USFWS determines that Critical Habitat will be adversely modified or destroyed from a proposed action, the USFWS will develop reasonable and prudent alternatives in cooperation with the federal institution to ensure the purpose of the proposed action can be achieved without loss of Critical Habitat. If the action is not likely to adversely modify or destroy Critical Habitat, USFWS will include a statement in its biological opinion concerning any incidental take that may be authorized and specify terms and conditions to ensure the agency is in compliance with the opinion.

Migratory Bird Treaty Act

The Migratory Bird Treaty Act (MBTA) (16 U.S. Government Code [USC] 703) makes it unlawful to pursue, capture, kill, possess, or attempt to do the same to any migratory bird or part, nest, or egg of any such bird listed in wildlife protection treaties between the United States, Great Britain, Mexico, Japan, and the countries of the former Soviet Union, and authorizes the U.S. Secretary of the Interior to protect and regulate the taking of migratory birds. It establishes seasons and bag limits for hunted species and protects migratory birds, their occupied nests, and their eggs (16 USC 703; 50 CFR 10, 21).



The MBTA covers the taking of any nests or eggs of migratory birds, except as allowed by permit pursuant to 50 CFR, Part 21. Disturbances causing nest abandonment and/or loss of reproductive effort (i.e., killing or abandonment of eggs or young) may also be considered "take." This regulation seeks to protect migratory birds and active nests.

In 1972, the MBTA was amended to include protection for migratory birds of prey (e.g., raptors). Six families of raptors occurring in North America were included in the amendment: Accipitridae (kites, hawks, and eagles); Cathartidae (New World vultures); Falconidae (falcons and caracaras); Pandionidae (ospreys); Strigidae (typical owls); and Tytonidae (barn owls). The provisions of the 1972 amendment to the MBTA protects all species and subspecies of the families listed above. The MBTA protects over 800 species including geese, ducks, shorebirds, raptors, songbirds and many relatively common species.

State Regulations

California Environmental Quality Act (CEQA)

The California Environmental Quality Act (CEQA) provides for the protection of the environment within the State of California by establishing State policy to prevent significant, avoidable damage to the environment through the use of alternatives or mitigation measures for projects. It applies to actions directly undertaken, financed, or permitted by State lead agencies. If a project is determined to be subject to CEQA, the lead agency will be required to conduct an Initial Study (IS); if the IS determines that the project may have significant impacts on the environment, the lead agency will subsequently be required to write an Environmental Impact Report (EIR). A finding of non-significant effects will require either a Negative Declaration or a Mitigated Negative Declaration instead of an EIR. Section 15380 of the CEQA Guidelines independently defines "endangered" and "rare" species separately from the definitions of the California Endangered Species Act (CESA). Under CEQA, "endangered" species of plants or animals are defined as those whose survival and reproduction in the wild are in immediate jeopardy, while "rare" species are defined as those who are in such low numbers that they could become endangered if their environment worsens.

California Endangered Species Act (CESA)

In addition to federal laws, the state of California implements the CESA which is enforced by CDFW. The CESA program maintains a separate listing of species beyond the FESA, although the provisions of each act are similar.

State-listed threatened and endangered species are protected under provisions of the CESA. Activities that may result in "take" of individuals (defined in CESA as; "hunt, pursue, catch, capture, or kill, or attempt to hunt, pursue, catch, capture, or kill") are regulated by CDFW. Habitat degradation or modification is not included in the definition of "take" under CESA. Nonetheless, CDFW has interpreted "take" to include the destruction of nesting, denning, or foraging habitat necessary to maintain a viable breeding population of protected species.

The State of California considers an endangered species as one whose prospects of survival and reproduction are in immediate jeopardy. A threatened species is considered as one present in such small numbers throughout its range that it is likely to become an endangered species in the near future in the



absence of special protection or management. A rare species is one that is considered present in such small numbers throughout its range that it may become endangered if its present environment worsens. State threatened and endangered species are fully protected against take, as defined above.

The CDFW has also produced a species of special concern list to serve as a species watch list. Species on this list are either of limited distribution or their habitats have been reduced substantially, such that a threat to their populations may be imminent. Species of special concern may receive special attention during environmental review, but they do not have formal statutory protection. At the federal level, USFWS also uses the label species of concern, as an informal term that refers to species which might be in need of concentrated conservation actions. As the Species of Concern designated by USFWS do not receive formal legal protection, the use of the term does not necessarily ensure that the species will be proposed for listing as a threatened or endangered species.

Fish and Game Code

Fish and Game Code Sections 3503,3503.5,3511, and 3513 are applicable to natural resource management. For example, Section 3503 of the Code makes it unlawful to destroy any birds' nest or any birds' eggs that are protected under the MBTA. Further, any birds in the orders Falconiformes or Strigiformes (Birds of Prey, such as hawks, eagles, and owls) are protected under Section 3503.5 of the Fish and Game Code which makes it unlawful to take, possess, or destroy their nest or eggs. A consultation with CDFW may be required prior to the removal of any bird of prey nest that may occur on a project site. Section 3511 of the Fish and Game Code lists fully protected bird species, where the CDFW is unable to authorize the issuance of permits or licenses to take these species. Pertinent species that are State fully protected by the State include golden eagle (*Aquila chrysaetos*) and white-tailed kite (*Elanus leucurus*). Section 3513 of the Fish and Game Code makes it unlawful to take or possess any migratory nongame bird as designated in the MBTA or any part of such migratory nongame bird except as provided by rules and regulations adopted by the Secretary of the Interior under provisions of the MBTA.

Native Plant Protection Act

Sections 1900–1913 of the Fish and Game Code were developed to preserve, protect, and enhance Rare and Endangered plants in the state of California. The act requires all state agencies to use their authority to carry out programs to conserve Endangered and Rare native plants. Provisions of the Native Plant Protection Act prohibit the taking of listed plants from the wild and require notification of the CDFW at least ten days in advance of any change in land use which would adversely impact listed plants. This allows the CDFW to salvage listed plant species that would otherwise be destroyed.

California Native Plant Society Rare and Endangered Plant Species

Vascular plants listed as rare or endangered by the CNPS, but which have no designated status under FESA or CESA are defined as follows:

California Rare Plant Rank

- 1A- Plants Presumed Extirpated in California and either Rare or Extinct Elsewhere
- 1B- Plants Rare, Threatened, or Endangered in California and Elsewhere



- 2A- Plants Presumed Extirpated in California, But More Common Elsewhere
- 2B- Plants Rare, Threatened, or Endangered in California, But More Common Elsewhere
- 3- Plants about Which More Information is Needed A Review List
- 4- Plants of Limited Distribution A Watch List

Threat Ranks

- .1- Seriously threatened in California (over 80% of occurrences threatened/high degree and immediacy of threat)
- .2- Moderately threatened in California (20-80% occurrences threatened / moderate degree and immediacy of threat)
- .3- Not very threatened in California (<20% of occurrences threatened / low degree and immediacy of threat or no current threats known).

Local Policies

Western Riverside County MSHCP

The MSHCP is a comprehensive, multi-jurisdictional HCP focusing on conservation of species and their associated habitats in western Riverside County. The goal of the MSHCP is to maintain biological and ecological diversity within a rapidly urbanizing region.

The approval of the MSHCP and execution of the Implementing Agreement (IA) by the wildlife agencies allows signatories of the IA to issue "take" authorizations for all species covered by the MSHCP, including state- and federal-listed species as well as other identified sensitive species and/or their habitats. Each city or local jurisdiction will impose a Development Mitigation Fee for projects within their jurisdiction. With payment of the mitigation fee to the County and compliance with the survey requirements of the MSHCP where required, full mitigation in compliance with the California Environmental Quality Act (CEQA), National Environmental Policy Act (NEPA), CESA, and FESA will be granted. The Development Mitigation Fee varies according to project size and project description. The fee for residential development ranges from approximately \$800 per unit to \$1,600 per unit depending on development density (County Ordinance 810.2). Payment of the mitigation fee and compliance with the requirements of Section 6.0 of the MSHCP are intended to provide full mitigation under CEQA, NEPA, CESA, and FESA for impacts to the species and habitats covered by the MSHCP pursuant to agreements with the USFWS, the CDFW, and/or any other appropriate participating regulatory agencies and as set forth in the IA for the MSHCP.

Perris Valley Commerce Center Specific Plan

The Final Environmental Impact Report (EIR) for the Perris Valley Commerce Center Specific Plan (PVCCSP) was adopted in 2012. The PVCCSP includes both developed and undeveloped land encompassing a patchwork of residential, commercial, and industrial development interspersed with agricultural fields and vacant land. Section 4.3, Biological Resources, of the PVCCSP EIR (January 2012) includes an assessment of potential impacts to biological resources resulting from development of land uses



allowed under the PVCCSP, including the proposed project. Section 4.3 of the PVCCSP EIR includes a discussion of the setting (existing biological resources) and related regulations that remain applicable to this project and are discussed in detail in this report.

The intent of the Perris Valley Commerce Center Specific Plan (PVCCSP) is to provide high quality industrial, commercial, and office land uses to serve the existing and future residents and businesses of the City of Perris. The plan will promote recognition throughout the region for its aesthetic cohesiveness, superior land planning, and architectural design. Smart Growth Principles were applied through the design guidelines to include the following:

- Promote compatible land uses for the area;
- Promote future professional office conversions;
- Promote sustainable development;
- Streamline the development process;
- Create a strong sense of place, and
- Identify infrastructure.



There are three key agencies that regulate activities within inland streams, wetlands, and riparian areas in California. The Corps Regulatory Branch regulates activities pursuant to Section 404 of the Federal Clean Water Act (CWA) and Section 10 of the Rivers and Harbors Act. Of the State agencies, the CDFG regulates activities under the Fish and Game Code Section 1600-1616, and the Regional Board regulates activities pursuant to Section 401 of the CWA and the California Porter-Cologne Water Quality Control Act.

Federal Regulations

Section 404 of the Clean Water Act

Since 1972, the Corps and U.S. Environmental Protection Agency (EPA) have jointly regulated the filling of "waters of the U.S.," including wetlands, pursuant to Section 404 of the Clean Water Act (CWA). The Corps has regulatory authority over the discharge of dredged or fill material into the waters of the United States under Section 404 of the CWA. The Corps and EPA define "fill material" to include any "material placed in waters of the United States where the material has the effect of: (i) replacing any portion of a water of the United States with dry land; or (ii) changing the bottom elevation of any portion of the waters of the United States." Examples include, but are not limited to, sand, rock, clay, construction debris, wood chips, and "materials used to create any structure or infrastructure in the waters of the United States." In order to further define the scope of waters protected under the CWA, the Corps and EPA published the Clean Water Rule on June 29, 2015. Pursuant to the Clean Water Rule, the term "waters of the United States" is defined as follows:

- (i) All waters which are currently used, or were used in the past, or may be susceptible to use in interstate or foreign commerce, including all waters which are subject to the ebb and flow of the tide.
- (ii) All interstate waters, including interstate wetlands¹.
- (iii) The territorial seas.
- (iv) All impoundments of waters otherwise defined as waters of the United States under the definition.
- (v) All tributaries² of waters identified in paragraphs (i) through (iii) mentioned above.
- (vi) All waters adjacent³ to a water identified in paragraphs (i) through (v) mentioned above, including wetlands, ponds, lakes, oxbows, impoundments, and similar waters.

The term *adjacent* means bordering, contiguous, or neighboring a water identified in paragraphs (i) through (v) mentioned above, including waters separated by constructed dikes or barriers, natural river berms, beach dunes, and the like.



The term *wetlands* means those areas that are inundated or saturated by surface or groundwater at a frequency and duration sufficient to support, and that under normal circumstances do support, a prevalence of vegetation typically adapted for life in saturated soil conditions.

The terms *tributary* and *tributaries* each mean a water that contributes flow, either directly or through another water (including an impoundment identified in paragraph (iv) mentioned above), to a water identified in paragraphs (i) through (iii) mentioned above, that is characterized by the presence of the physical indicators of a bed and banks and an ordinary high water mark.

- (vii) All prairie potholes, Carolina bays and Delmarva bays, Pocosins, western vernals pools, Texas coastal prairie wetlands, where they are determined, on a case-specific basis, to have a significant nexus to a water identified in paragraphs (i) through (iii) meantioned above.
- (viii) All waters located within the 100-year floodplain of a water identified in paragraphs (i) through (iii) mentioned above and all waters located within 4,000 feet of the high tide line or ordinary high water mark of a water identified in paragraphs (i) through (v) mentioned above, where they are determined on a case-specific basis to have a significant nexus to a waters identified in paragraphs (i) through (iii) mentioned above.

The following features are not defined as "waters of the United States" even when they meet the terms of paragraphs (iv) through (viii) mentioned above:

- (i) Waste treatment systems, including treatment ponds or lagoons designed to meet the requirements of the Clean Water Act.
- (ii) Prior converted cropland.
- (iii) The following ditches:
 - (A) Ditches with ephemeral flow that are not a relocated tributary or excavated in a tributary.
 - (B) Ditches with intermittent flow that are not a relocated tributary, excavated in a tributary, or drain wetlands.
 - (C) Ditches that do not flow, either directly or through another water, into a water of the United States as identified in paragraphs (i) through (iii) of the previous section.
- (iv) The following features:
 - (A) Artificially irrigated areas that would revert to dry land should application of water to that area cease;
 - (B) Artificial, constructed lakes and ponds created in dry land such as farm and stock watering ponds, irrigation ponds, settling basins, fields flooded for rice growing, log cleaning ponds, or cooling ponds;
 - (C) Artificial reflecting pools or swimming pools created in dry land;
 - (D) Small ornamental waters created in dry land;
 - (E) Water-filled depressions created in dry land incidental to mining or construction activity, including pits excavated for obtaining fill, sand, or gravel that fill with water;
 - (F) Erosional features, including gullies, rills, and other ephemeral features that do not meet the definition of a tributary, non-wetland swales, and lawfully constructed grassed waterways; and
 - (G) Puddles.
- (v) Groundwater, including groundwater drained through subsurface drainage systems.
- (vi) Stormwater control features constructed to convey, treat, or store stormwater that are created in dry land.



(vii) Wastewater recycling structures constructed in dry land; detention and retention basins built for wastewater recycling; groundwater recharge basins; percolation ponds built for wastewater recycling; and water distributary structures built for wastewater recycling.

Section 401 of the Clean Water Act

Pursuant to Section 401 of the CWA, any applicant for a federal license or permit to conduct any activity which may result in any discharge to waters of the United States must provide certification from the State or Indian tribe in which the discharge originates. This certification provides for the protection of the physical, chemical, and biological integrity of waters, addresses impacts to water quality that may result from issuance of federal permits, and helps insure that federal actions will not violate water quality standards of the State or Indian tribe. In California, there are nine Regional Water Quality Control Boards (Regional Board) that issue or deny certification for discharges to waters of the United States and waters of the State, including wetlands, within their geographical jurisdiction. The State Water Resources Control Board assumed this responsibility when a project has the potential to result in the discharge to waters within multiple Regional Boards.

State Regulations

Fish and Game Code

Fish and Game Code Sections 1600 et. seq. establishes a fee-based process to ensure that projects conducted in and around lakes, rivers, or streams do not adversely impact fish and wildlife resources, or, when adverse impacts cannot be avoided, ensures that adequate mitigation and/or compensation is provided.

Fish and Game Code Section 1602 requires any person, state, or local governmental agency or public utility to notify the CDFW before beginning any activity that will do one or more of the following:

- (1) substantially obstruct or divert the natural flow of a river, stream, or lake;
- (2) substantially change or use any material from the bed, channel, or bank of a river, stream, or lake; or
- (3) deposit or dispose of debris, waste, or other material containing crumbled, flaked, or ground pavement where it can pass into a river, stream, or lake.

Fish and Game Code Section 1602 applies to all perennial, intermittent, and ephemeral rivers, streams, and lakes in the State. CDFW's regulatory authority extends to include riparian habitat (including wetlands) supported by a river, stream, or lake regardless of the presence or absence of hydric soils and saturated soil conditions. Generally, the CDFW takes jurisdiction to the top of bank of the stream or to the outer limit of the adjacent riparian vegetation (outer drip line), whichever is greater. Notification is generally required for any project that will take place in or in the vicinity of a river, stream, lake, or their tributaries. This includes rivers or streams that flow at least periodically or permanently through a bed or channel with banks that support fish or other aquatic life and watercourses having a surface or subsurface flow that support or have supported riparian vegetation. A Section 1602 Streambed Alteration Agreement would be required if impacts to identified CDFW jurisdictional areas occur.



Porter Cologne Act

The California *Porter-Cologne Water Quality Control Act* gives the State very broad authority to regulate waters of the State, which are defined as any surface water or groundwater, including saline waters. The Porter-Cologne Act has become an important tool in the post SWANCC and Rapanos regulatory environment, with respect to the state's authority over isolated and insignificant waters. Generally, any person proposing to discharge waste into a water body that could affect its water quality must file a Report of Waste Discharge in the event that there is no Section 404/401 nexus. Although "waste" is partially defined as any waste substance associated with human habitation, the Regional Board also interprets this to include fill discharged into water bodies.

