Hallmark-Barham Specific Plan EIR Technical Appendices

Appendix F.1
Cultural Resources Report



November 3, 2020

Sophia Habl Mitchell Sophia Mitchell & Associates PO Box 1700 Gualala, CA 95445

Re: Cultural Resources Inventory for the East Barham Residential Project, San Marcos, California

Dear Ms. Habl Mitchell,

This report presents the results of an archaeological inventory conducted by ASM Affiliates, Inc. (ASM) for the proposed East Barham Residential Project (Project). The purpose of the archaeological investigation was to determine the presence or absence of cultural resources within the Project's area of potential effects (APE), as described below. This study was completed in compliance with the cultural resource management requirements of the California Environmental Quality Act (CEQA) and the City of San Marcos Municipal Code.

PROJECT DESCRIPTION AND LOCATION

ASM Affiliates, Inc. (ASM) conducted a cultural resource inventory of an approximately 11.5-acre parcel located on the south side of East Barham Drive between Campus View Drive and La Moree Road in San Marcos, San Diego County, California (Figures 1 and 2). The project applicant is requesting approval of a General Plan Amendment, Specific Plan, Rezone, Tentative Map, and a Conditional Use Permit. If approved, these entitlements would allow for the development of 151 multi-family residential units on the currently undeveloped property.

NAHC SACRED LANDS FILE SEARCH AND TRIBAL NOTIFICATION RESULTS

On September 25, 2020 a letter was sent to the California Native American Heritage Commission (NAHC) to inquire about known areas of cultural concern, such as traditional cultural places, sacred sites, archaeological sites, or cultural landscapes that may exist within or within one mile of the proposed Project APE. ASM received a response from the NAHC dated October 5, 2020 stating that a records search of the Sacred Lands File was negative. A consultation list of 31 Native American tribal contacts that are traditionally and culturally affiliated with the geographic area of the proposed Project was also provided by the NAHC. A Project notification letter was sent to each of the 31 Native American contacts provided by the NAHC on October 7, 2020. At the time of the submittal of this report, three responses to the Project notification letter were received, including responses from the Rincon Band of Luiseño Indians, the Viejas Band of Kumeyaay Indians, and the Jamul Indian Village of California. The NAHC response letter and list of Native American contacts provided is included in Appendix A of this report. An example of the Project notification letter sent to each of the Native American contacts on the list provided by the NAHC and the three responses received to date are included in Appendix B of this report.

SCIC RECORDS SEARCH RESULTS

A records search request of the archives at the South Coastal Information Center (SCIC), San Diego State University, of the California Historical Resources Information System (CHRIS) for San Diego County, was submitted by ASM on September 16, 2020. The records search area encompassed the Project area and a search radius of one mile around it. The California Register of Historic Resources (CRHR) and the National Register of Historic Places (NRHP) were also examined to identify any additional resources within one mile of the Project area. Documentation of the SCIC records search is included in Appendix C of this report.

The results of the SCIC records search are summarized below (Table 1). CHRIS records at the SCIC identified 55 previous reports that addressed areas within a one-mile radius of the Project area. Six of these reports address areas that intersect or overlap with the Project area, but there is no indication that the Project APE was previously examined by pedestrian cultural resources survey (Table 2). CHRIS records also indicate the presence of 24 previously recorded cultural resources within a one-mile radius of the Project area. No cultural resources have been previously recorded within the Project APE (Table 3).

Table 1. Summary of Records Search Results

SCIC Record Type	Mapped within 1mi. of APE	Intersects with APE
Previous Reports	55	6
Cultural Resources	24	0

Table 2. Summary of Previous Reports within 1 mile of the Project APE

SCIC File No.	NADB No.	Authors	Year	Title	Affiliation	Proximity to APE
SD-00225	1120225	Carrico, Richard	1976	Archaeological Sensitivity and Potentiality Survey for Richland Neighborhood Study, San Marcos, California.	WESTEC Services, Inc.	Outside
SD-00355	1120355	Carrico, Richard	1976	Suggested Mitigation for Archaeological Site SDi-749: Gateway San Marcos Project (SMTM 75-5)	WESTEC Services, Inc.	Outside
SD-00562	1120562	Chace, Paul G.	1986	Supplemental Archaeological Survey for the Louetto Business Park Project, City of Escondido	Paul G. Chace & Associates	Outside
SD-00684	1120684	Hector, Susan And Stephan Van Wormer	1985	Archaeology Survey of the Prohoroff Property, San Marcos, California.	RECON	Outside

SCIC File No.	NADB No.	Authors	Year	Title	Affiliation	Proximity to APE
SD-00691	1120691	Fink, Gary R.	1974	Archaeological Survey for the Proposed Realignment of Valley Center Road, Valley Center, California	San Diego County Engineer Department	Outside
SD-01031	1121031	Gallegos, Dennis	1983	Archaeological Report for Business/Industrial, Richmar, Lake San Marcos and Barham/Discovery Community Plan, San Marcos, California	WESTEC Services, Inc.	Intersecting
SD-01732	1121732	Padon, Beth and Steve Van Wormer	1987	Cultural/Scientific Resources for the San Diego State University North County Center Master Plan, San Diego County, California	LSA Associates, Inc.	Outside
SD-01766	1121766	Moriarty, James Robert III and Larry J. Pierson	1980	Archaeological Survey and Test of the Shelly Group/San Marcos Project, San Marcos, California	Archaeological/Historical Research Services	Outside
SD-01889	1121889	Moriarty, James Robert III And Larry J. Pierson	1980	An Archaeological Survey of the North County Christian Center Subdivision, San Marcos, California	Archaeological/Historical Research Services	Outside
SD-02033	1122033	American Pacific Environmental Consultants Inc.	1979	Assessment District 76-2 of the San Marco County Water District Draft Environmental Impact Report	American Pacific Environmental Consultants Inc.	Outside
SD-02043	1122043	Michael Brandman Associates, Inc.	1989	Draft Environmental Impact Report San Marco Flood Control Channel, San Marcos Creek/Las Posas Reach, SCH #88061505	Michael Brandman Associates, Inc.	Intersecting
SD-02246	1122246	Roth, Linda	1991	Cultural Resources Survey, San Marcos Town Center, 59.2 Acres, San Marcos, California	Roth and Associates	Outside

SCIC File No.	NADB No.	Authors	Year	Title	Affiliation	Proximity to APE
SD-02285	1122285	SRS, Inc.	1990	Archaeological Reconnaissance Report for Eden Valley Project, Rancho Los Vallecitos De San Marcos, San Diego County	Scientific Resources Inc.	Outside
SD-02764	1122764	Gallegos, Dennis et al.	1993	Cultural Resource Literature Review for the San Dieguito River Valley Regional Open Space Park Focused Planning Area, San Diego County, California	Gallegos & Associates	Outside
SD-03534	1123534	Kyle, Carolyn E. and Dennis R. Gallegos	1996	Cultural Resource Survey for the San Marcos General Plan, Woodland Park Middle School Project, San Marcos, California	San Marcos Unified School District	Outside
SD-03821	1123821	Ni Ghabhlain, Sinead, Tracy Stropes, and Dennis R. Gallegos	1999	Cultural Resource Evaluation Report for the Oceanside- Escondido Bikeway Project, San Marcos, California	Gallegos & Associates	Outside
SD-04114	1124114	RECON	1977	Draft Environmental Impact Report for Bright Skies Mobile Estates	RECON	Intersecting
SD-04441	1124441	American Pacific Environmental Consultants	1979	Archaeological Reconnaissance of San Marcos County Water District, Proposed Assessment District 76-2, San Diego County, California	APEC	Outside
SD-04652	1124652	Gallegos and Associates	2001	Cultural Resource Test Report for Oceanside - Escondido Rail Project, Oceanside, California	Gallegos & Associates	Outside
SD-04744	1124744	Bissell, Ronald M.	1986	Archaeological Reconnaissance of the San Marcos Creek Flood Channel Projects, San Marcos, San Diego County, California	RMW Paleo Associates	Outside

SCIC File No.	NADB No.	Authors	Year	Title	Affiliation	Proximity to APE
SD-04783	1124783	Roth, Linda	1991	Cultural Resources Survey San Marcos Town Center	Roth and Associates	Outside
SD-06249	1126249	ERCE	1990	Cultural Resource Survey of the Oceanside to Escondido Rail Project, San Marcos Loop Segment, San Marcos, California	ERCE	Outside
SD-06622	1126622	Harris, Nina M., Larry Tift, and Dennis Gallegos	1999	Cultural Resource Survey Report for the Mission Cove Property, San Marcos, California	Gallegos & Associates	Outside
SD-07359	1127359	Pigniolo, Andrew	2001	Negative Archaeological Survey Report, .64 Kilometer Segment of Citracado Parkway (Vineyard Avenue) Widening	Andrew Pigniolo	Outside
SD-07537	1127537	Tierra Environmental	2002	Citracado Parkway Widening Project, Negative Historic Property Survey Report	Tierra Environmental Services	Outside
SD-08588	1128588	City Of Escondido	1980	Draft Environmental Impact Report for Expansion of Wastewater Treatment Facility	City of Escondido	Outside
SD-08729	1128729	Mitchell, Patricia	1989	The Oceanside to Escondido Rail Project	ERCE	Outside
SD-08758	1128758	HCH & Associates	1980	Palos Vista General Plan Amendment Draft Environmental Impact Report	HCH & ASSOCIATES	Intersecting
SD-09451	1129451	Moslak, Ken and John Cook	2005	Cultural Resources Study for the Barham Drive Widening Project, San Marcos and Escondido, San Diego County, California	ASM Affiliates	Intersecting

SCIC File No.	NADB No.	Authors	Year	Title	Affiliation	Proximity to APE
SD-09546	1129546	Guerrero, Monica, Dennis Gallegos, Tracy Stropes, Steve Bouscaren, Susan Bugbee, and Richard Cerreto	2001	Cultural Resource Test Report for Oceanside- Escondido Rail Project Oceanside, California	Gallegos & Associates	Outside
SD-09585	1129585	Guerrero, Monica C. and Dennis R. Gallegos	2003	Cultural Resource Survey for the Barham Road Property, San Marcos, California	Gallegos & Associates	Outside
SD-09674	1129674	Buysse, Johnna and Scott Mattingly	2005	An Archaeological / Historical Survey and Resource Evaluation of the Eden Hills Project, San Diego County, California, APN's 232-013-01 through -03, 232-020-55	Brian F. Smith & Associates	Outside
SD-09905	1139905	Bonner, Wayne H. and Marnie Aislin- Kay	2005	Cultural Resource Records Search Results for Cingular Telecommunications Facility Candidate NS-332-02 (Nordahl Marketplace), Center Drive, San Marcos, San Diego County, California	Michael Brandman and Associates	Outside
SD-10034	1130034	Bonner, Wayne and Marnie Aislin- Kay	2005	Cultural Resource Records Search Results for Cingular Telecommunications Facility Candidate NS-331-02 (DeJong Residence), 598 Felicia Lane, San Marcos, San Diego County, California.	Michael Brandman and Associates	Outside
SD-10243	1130243	Bonner, Wayne and Sarah A. Williams	2006	Cultural Resource Records Search and Site Visit Results for Cricket Telecommunications Facility Candidate San-206 (Bolts 4 U), 201 Trade Street, San Marcos, San Diego County, California	Michael Brandman and Associates	Outside

SCIC File No.	NADB No.	Authors	Year	Title	Affiliation	Proximity to APE
SD-10260	1130260	Bonner, Wayne and Marnie Aislin Kay	2006	Cultural Resource Records Search and Site Visit Results for Cricket Telecommunications Facility Candidate SAN-210 (Padilla Properties) 1039 East Mission Road, San Marcos, San Diego, California	Michael Brandman and Associates	Outside
SD-10398	1130398	Rosen, Martin	2006	Historic Property Survey Report (HPSR), State Route 78, Woodland Parkway Interchange Project	EDAW, Inc.	Outside
SD-10551	1130551	Arrington, Cindy	2006	Cultural Resources Final Report of Monitoring and Findings for the Qwest Network Construction Project, State Of California	SWCA Environmental Consultants	Outside
SD-11087	1131087	Rosen, Martin	2007	Completion of Section 106 and Filing of Historic Property Survey Report (HPSR) / Cultural Resources Survey of The Nordahl Road Interchange Project County Of San Diego, California	Caltrans	Outside
SD-11201	1131201	McGinnis, Patrick	2007	Cultural Resources Survey of the Nordahl Road Interchange Project, County of San Diego, California	Tierra Environmental Services	Outside
SD-12015	1132015	Guerrero, Monica and Dennis R. Gallegos	2004	Cultural Resource Survey for the Pattison Property, San Marcos, California	Gallegos & Associates	Outside
SD-12039	1132039	Guerrero, Monica and Dennis R. Gallegos	2007	Cultural Resources Monitoring Report for the North County Transit District (NCTD) Sprinter Rail Project, Oceanside to Escondido, California	Gallegos & Associates	Outside

SCIC File No.	NADB No.	Authors	Year	Title	Affiliation	Proximity to APE
SD-14098	1134098	Laylander, Don and Sinead Ni Ghabhlain	2009	A Cultural Resources Survey for the University District Project, City Of San Marcos, California	ASM Affiliates, Inc.	Outside
SD-14140	1134140	Robbins- Wade, Mary	2003	Archaeological Records Search and Literature Review, Vallecitos Water District Master Plan Update, San Diego County, California	Affinis	Intersecting
SD-14146	1134146	Smith, Brian F.	2011	An Archaeological / Historical Survey and Resource Evaluation of the Eden Hills Project, San Diego County, California	Brian F. Smith and Associates, Inc.	Outside
SD-14597	1134597	McGinnis, Patrick	2009	Cultural Resources Survey of the Nordahl Road Interchange Project, County of San Diego, California	Tierra Environmental Associates	Outside
SD-14796	1134796	McLean, Roderic	2012	Cultural Resources Assessment Class III Inventory, Verizon Wireless Services, Woodland Glen Facility, City Of San Marcos, San Diego County, California	LSA Associates, Ind.	Outside
SD-15138	1135138	Fulton, Phil	2014	Cultural Resource Assessment Class I Inventory Verizon Wireless Services Citracado NCD Facility City of Escondido, San Diego County, California	LSA Associates, Inc.	Outside
SD-15669	1135669	Fulton, Phil	2015	Cultural Resource Assessment Class III Inventory, Verizon Wireless Services, La Moree Facility, City Of San Marcos, County of San Diego, California	LSA Associates, Inc.	Outside

SCIC File No.	NADB No.	Authors	Year	Title	Affiliation	Proximity to APE
SD-16428	1136428	Robbins- Wade, Mary and Andrew Giletti	2014	Cultural Resources Inventory and Assessment: Valiano, San Diego County, California, Case Number Pds2013-Sp-13- 001, Pds2013-Gpa- 13-001, Pds2013- Stp-13-003, Pds2013-Tm-5575, Pds2013-Rez-13- 001, Pds2013-Er- 13-08-002	Affinis, HELIX Environmental	Outside
SD-16429	1136429	Robbins- Wade, Mary	2015	Cultural Resources Survey and Assessment: Valiano, San Diego County, California	HELIX Environmental	Outside
SD-16442	1136442	Robbins- Wade, Mary and Andrew Giletti	2014	Research Design and Data Recovery Plan: Valiano, San Diego County, California, Case Number Pds2013- Sp-13-001, Pds2013-Gpa-13- 001, Pds2013-Stp- 13-003, Pds2013- Tm-5575, Pds2013- Rez-13-001, Pds2013-Er-13-08- 002	Affinis	Outside
SD-16748	1136748	Gunderman Castells, Shelby, Tony Quach, and Mark S. Becker	2017	Archaeological Monitoring and Significance Evaluation of an Archaeological Discovery for the Mission 316 Project, San Marcos, San Diego County, California	ASM Affiliates, Incl	Outside
SD-16758	1136758	Stropes, Tracy, Brian F. Smith, and Elena C. Goralogia	2016	Phase I Cultural Resource Survey for the Cocos Drive Project, City Of San Marcos, California APN 222-330-01	Brian F. Smith and Associates, Inc.	Outside
SD-18178	1138178	Pigniolo, Andrew and Carol Serr	2019	Cultural Resources Monitoring Report for the Rock Springs Sewer Replacement Project, Vallecitos Water District, City of San Marcos, California	Laguna Mountain Environmental, Inc.	Outside

Table 3. Summary of Cultural Resources within 1 mile of the Project APE

Primary No. P-37-	Trinomial No. CA-SDI-	Recorder and Updates	Description	Proximity to APE
P-37-000560	CA-SDI-00560	True (No Date)	AP15. Habitation debris	Outside
P-37-000598	CA-SDI-00598	True (1960)	AP02. Lithic scatter	Outside
P-37-000749	CA-SDI-00749	True (1959)	AP02. Lithic scatter AP03. Ceramic scatter	Outside
P-37-004667	CA-SDI-04667	Hatley and Wiedauer (1976)	AP02. Lithic scatter	Outside
P-37-004668	CA-SDI-04668	Weidauer (1976)	AP02. Lithic scatter	Outside
P-37-008328	CA-SDI-08328	Pierson (1980)	AP02. Lithic scatter	Outside
P-37-008329	CA-SDI-08329	Pierson (1980)	AP04. Bedrock milling feature	Outside
P-37-008386	CA-SDI-008386	Moriarty and Pierson (1980), James (1996), Gallegos and Guerrero (2007)	AP04. Bedrock milling feature	Outside
P-37-010896	CA-SDI-10896	Shackley, Norwood, and Apple (1998)	AP02. Lithic scatter AP04. Bedrock milling feature	Outside
P-37-012045	CA-SDI-12045	Joyner and Maier (1990)	HP02. Single family property	Outside
P-37-012046	CA-SDI-12046	Joyner and Maier (1990)	HP02. Single family property	Outside
P-37-012096	CA-SDI-12096	Briggs and Pigniolo (1991), James (1996), Gallegos and Guerrero (1997)	AH04. Privies, dumps, trash scatter AH11. Walls, fences (rock wall) AP02. Lithic scatter	Outside
P-37-012097	CA-SDI-12097	Briggs and Pigniolo (1991), James, Briggs, and Cooley (1996), Garnsey (2006), Gallegos and Guerrero (2007)	AP04. Bedrock milling feature	Outside
P-37-013742	Prehistoric Isolate	Roth (1994)	AP02. Lithic scatter, hand stone	Outside
P-37-013743	Historic Building	Roth (1994)	HP02. Single family property HP43. Farm, ranch HP39. Other - Dairy	Outside
P-37-013744	Historic Building	Roth (1994)	HP02. Single family property	Outside
P-37-013745	Mapped Homestead Location	Roth (1994)	HP02. Single family property AH04. Privies, dumps, trash scatter	Outside
P-37-013746	Historic Building	Roth (1994)	HP02. Single family property	Outside
P-37-015576	CA-SDI-14325	James, Bark, Glenn, Sabio, and Cooley (1996), Gallegos and Guerrero (1997)	AP04. Bedrock milling feature	Outside
P-37-015595	CA-SDI-14340	James, Bark, Glenn, Sabio, and Cooley (1996), Gallegos and Guerrero (1997)	AP02. Lithic scatter AP04. Bedrock milling feature AP15. Habitation debris	Outside

Primary No. P-37-	Trinomial No. CA-SDI-	Recorder and Updates	Description	Proximity to APE
P-37-026714	CA-SDI-17510	Smith (2005)	AP02. Lithic scatter AP04. Bedrock milling feature	Outside
P-37-033557	Historic Feature	Tift (2013), Manchen and DeCarlo (2015), Chasteene (2017), Foglia and Keckeisen (2017), Stringer-Bowsher (2018)	AH07. Road HP37. Highway (Highway 395)	Outside
P-37-033844	CA-SDI-021254	Quach and Stringer- Bowsher (2014), Castells, Piek,and DeCarlo (2015)	HP02. Single family property AP09. Burials AP02. Lithic scatter	Outside
P-37-035439	Prehistoric Isolate	Blake and Tsunoda (2015)	AP16. Other - Flake	Outside

Summary of Sites Occurring within One Mile of the Project APE

In general, the sites that were previously recorded within a one-mile radius of the Project APE consist predominantly of prehistoric resources. Most of these prehistoric sites are lithic scatters and bedrock milling features. Two prehistoric sites were noted to contain habitation debris, and one site was noted to contain burials, indicating a more intensive use of those locations during the prehistoric period. Several remnants of historic period features associated with single family properties, including foundations, privies, trash scatters, walls, fences, and associated historic debris scatters have been recorded within one mile of the Project APE. Many of these sites were previously disturbed or destroyed by modern construction and development activities and are now characterized by sparse surficial, as well as sparse or relatively shallow subsurface deposits.

ARCHAEOLOGICAL SURVEY RESULTS

The Project APE was surveyed for cultural resources by ASM Associate Archaeologist Holly Drake and Mario Herrera, a qualified Native American monitor from Saving Sacred Sites on October 6, 2020. The Project APE is bounded to the west and east by residential development, and to the north by East Barham Drive. The southern boundary of the Project APE is adjacent to heavily vegetated open space. The entire Project APE was visually examined by pedestrian transects of <5 meters by the ASM archaeologist and Native American monitor. The majority of the Project APE is free of native vegetation, but is heavily vegetated with invasive non-native grasses. Due to the density of the vegetation, ground surface visibility within the Project APE was estimated to be approximately 10-20 percent overall, with the northeastern portion of the parcel being somewhat less vegetated than the northern portion.

Soils in the Project APE are sandy silt and appear to have been previously disturbed. Small, angular gravels and concrete fragments are distributed throughout the Project APE. The presence of these materials and the disturbed nature of the ground surface suggest that the majority of the Project APE has been mechanically graded at some point in the past.

No prehistoric cultural material was identified on the ground surface of the Project APE. All rodent burrows and backdirt, and other portions of exposed ground were carefully examined but provided no evidence for the presence of prehistoric cultural resources in those areas. As previously noted, the majority of the Project APE is covered with vegetation, and the vegetation density effectively limited ground surface visibility in the majority of the Project APE during the pedestrian survey. Therefore, it is possible that prehistoric cultural materials are present on the ground surface within the Project APE that were not visible during the survey.

Several historic features were identified on a slightly elevated knoll in the northeastern portion of the Project APE, including several concrete and rock foundation remains, concrete rubble, historic debris

Sophia Habl Mitchell November 3, 2020 Page 12 of 21

scatters, and metal t-post and wire fencing remnants. ASM Associate Archaeologist Holly Drake and Archaeological Technician Joakim Lamoy returned to the Project APE on October 13 to record and document these features as a historic site on the appropriate Department of Parks and Recreation (DPR) forms (Figure 3 and 4) (Appendix D). A total of six historic features were identified at the site, including the remains of what appear to be a formed concrete retaining wall (Feature 1), a cinder block house foundation and associated septic tank and concrete stairs (Feature 2), a cinder block garage foundation (Feature 3), a concrete and cinder block water storage cistern (Feature 4), a concrete shed foundation (Feature 5), and a small concrete pad (Feature 6).

One of the features (Feature 1) (Figure 5) is comprised of formed concrete with a large amount angular cobbles mixed in as aggregate. Two of the features, the house foundation and associated septic enclosure (Feature 2) (Figure 6) and the garage foundation (Feature 3) (Figure 7) are constructed of concrete mortared cinderblock and iron rebar. A four-step concrete staircase located directly adjacent to Feature 2 is also comprised of poured concrete mixed with angular cobble aggregate. Feature 4, the possible water storage or cistern remains is comprised of both poured concrete with angular cobble aggregate and concrete mortared cinder block (Figure 8). Fragmented concrete and historic debris comprised of potentially diagnostic glass and ceramic fragments is distributed on the ground surface between the site features (Figure 9). The remains of what appear to be chicken or rabbit cages were also identified (Figure 10). Two segments of steel T-post and wire fencing are located to the north and west of the site features and concrete debris scatters (Figure 11). A DPR Primary Record (DPR 523A) and Archaeological Site Record (DPR 523C) were prepared for the historic site and are included in Appendix D of this report.

CONCLUSIONS AND RECOMMENDATIONS

The cultural material identified in association with the historic site appears to represent the remains of an early twentieth-century agricultural homestead. Although limited, the historic debris includes material that appears to be associated with domestic kitchen use, including fragments of plates, bottle fragments, and ceramic fragments. In addition to typical residential housing foundation remains, including what appears to be a septic system, the surrounding property appears to have been graded and tiered for the purposes of agricultural cultivation. The remains of what appear to be animal cages also suggest that animals were raised either for personal use or for sale during the time that the site was occupied. The intentional demolition and grading of the historic site location and surrounding area have severely damaged the features and redeposited much of the historic material, but additional historic cultural material may be present below the ground surface of the site.

A review of historic aerial photos indicates that the homestead and what appears to be an orchard surrounding it were in existence as early as 1947 (Figure 12). Based on this information, the features comprising the historic site are well over 50 years old, and are therefore potentially eligible for listing in the California Register of Historical Resources (CRHR). In accordance with CEQA and the cultural resource management requirements of the City of San Marcos, the historic site requires evaluation for eligibility for listing in the CRHR prior to any further demolition that may be associated with the implementation of the East Barham Residential Project. This evaluation should consist of an inspection and evaluation of the extant features at the site and appropriate archival research conducted by a qualified Historian, as well as archaeological test excavation in the vicinity of the extant site features by a qualified archaeologist in an effort to locate and collect historic cultural material that would provide information regarding the chronological and functional aspects of the site.

Although the likelihood of subsurface prehistoric deposits within the proposed Project APE is low, construction monitoring by a qualified archaeologist and Native American monitor is recommended for ground disturbing activities during the Project construction phase. This recommendation is based on the poor ground surface visibility in the majority of the Project APE and the potential for surficial or buried

Sophia Habl Mitchell November 3, 2020 Page 13 of 21

cultural material within the proposed Project APE that may not have been identified during the archaeological survey. Once construction excavation has exposed soil to a sufficient depth that precludes the potential for cultural resources, typically >1 meter or depths at which paleontological resources may be present, ASM recommends cessation of the recommended cultural monitoring. If you have any questions regarding the information provided in this report, please do not hesitate to contact me.

Sincerely,

Stephen Harvey, M.A., RPA Senior Archaeologist

ATTACHMENTS

- Figure 1. East Barham Residential Project regional location map.
- Figure 2. East Barham Residential Project location on the USGS San Marcos 7.5 Quad map.
- Figure 3. East Barham Residential Project historic site map Confidential site map removed.
- Figure 4. Overview of the historic site, view to west.
- Figure 5. Feature 1, view to north.
- Figure 6. Feature 2, view to northeast.
- Figure 7. Feature 3, view to northeast.
- Figure 8. Feature 4, view to northwest.
- Figure 9. Example of historic porcelain plate fragments.
- Figure 10. Remains of animal cages, view to north.
- Figure 11. Remains of wire fencing, view to northeast.
- Figure 12. 1947 aerial photo showing the historic site within the Project APE.

APPENDICES

- Appendix A: Native American Heritage Commission Response Letter and List of Contacts
- Appendix B: Example Native American Project Notification Letter and Responses
- Appendix C: SCIC Records Search Documentation
- Appendix D: DPR Forms for Historic Site Confidential site forms removed

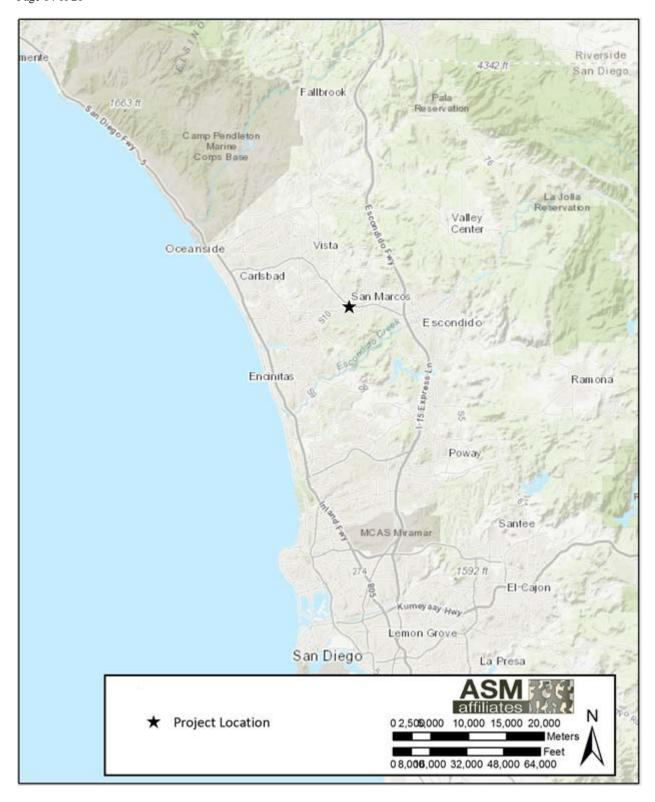


Figure 1. East Barham Residential Project regional location map.

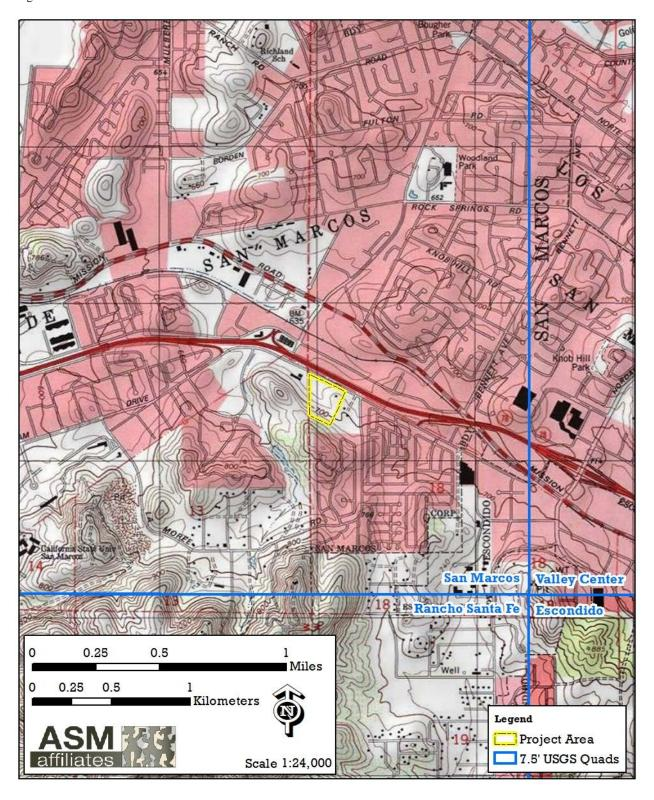


Figure 2. East Barham Residential Project location on the USGS San Marcos 7.5 Quad map.

Sophia Habl Mitchell November 3, 2020 Page 16 of 21

Figure 3. East Barham Residential Project historic site map – Confidential map removed.



Figure 4. Overview of the historic site, view to west.



Figure 5. Feature 1, view to north.



Figure 6. Feature 2, view to northeast.



Figure 7. Feature 3, view to northeast.



Figure 8. Feature 4, view to northwest.



Figure 9. Example of historic porcelain plate fragments.



Figure 10. Remains of animal cages, view to north.


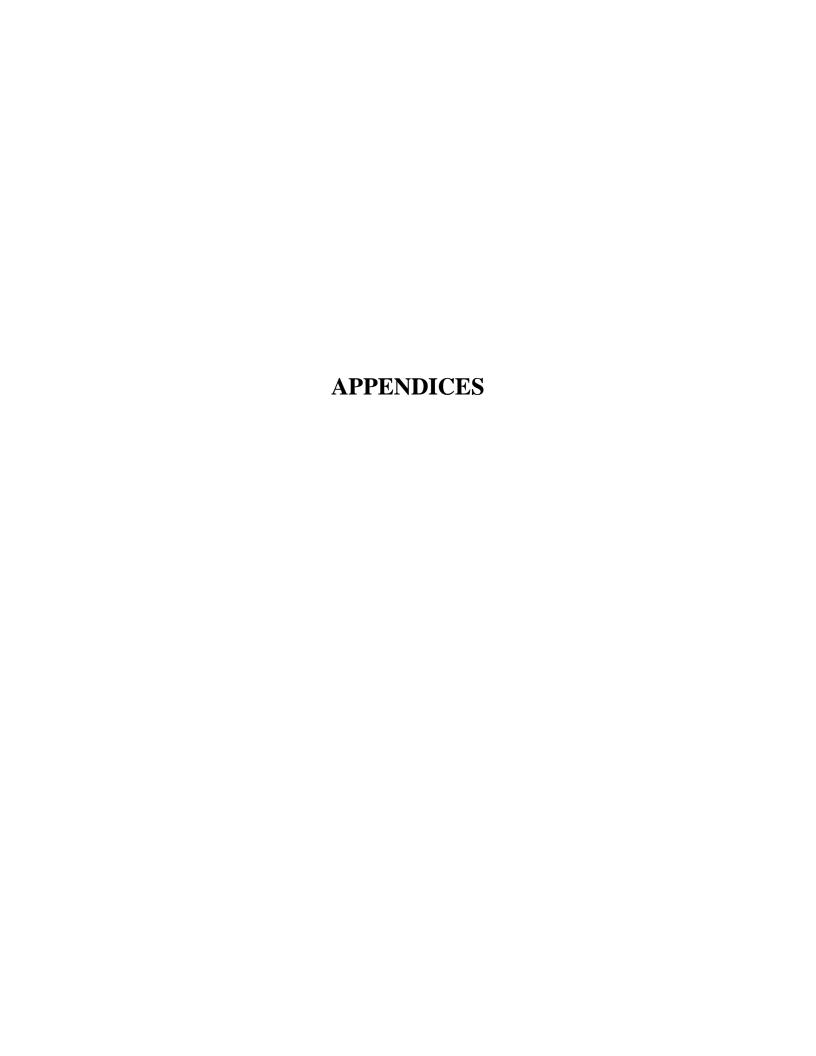


Figure 11. Remains of wire fencing, view to northeast.



Figure 12. 1947 aerial photo showing the historic site within the Project APE.



APPENDIX A Native American Heritage Commission Response Letter and List of Contacts



CHAIRPERSON Laura Miranda Luiseño

VICE CHAIRPERSON Reginald Pagaling Chumash

SECRETARY

Merri Lopez-Keifer

Luiseño

Parliamentarian Russell Attebery Karuk

COMMISSIONER

Marshall McKay

Wintun

COMMISSIONER
William Mungary
Paiute/White Mountain
Apache

COMMISSIONER [Vacant]

COMMISSIONER
Julie TumamaitStenslie
Chumash

COMMISSIONER [Vacant]

EXECUTIVE SECRETARY

Christina Snider

Pomo

NAHC HEADQUARTERS
1550 Harbor Boulevard
Suite 100
West Sacramento,
California 95691
(916) 373-3710
nahc@nahc.ca.gov
NAHC.ca.gov

NATIVE AMERICAN HERITAGE COMMISSION

October 5, 2020

Steve Harvey ASM Affiliates

Via Email to: sharvey@asmaffiliates.com

Re: Native American Tribal Consultation, Pursuant to the Assembly Bill 52 (AB 52), Amendments to the California Environmental Quality Act (CEQA) (Chapter 532, Statutes of 2014), Public Resources Code Sections 5097.94 (m), 21073, 21074, 21080.3.1, 21080.3.2, 21082.3, 21083.09, 21084.2 and 21084.3, Barham Residential Project, San Diego County

Dear Mr. Harvey:

Pursuant to Public Resources Code section 21080.3.1 (c), attached is a consultation list of tribes that are traditionally and culturally affiliated with the geographic area of the above-listed project. Please note that the intent of the AB 52 amendments to CEQA is to avoid and/or mitigate impacts to tribal cultural resources, (Pub. Resources Code §21084.3 (a)) ("Public agencies shall, when feasible, avoid damaging effects to any tribal cultural resource.")

Public Resources Code sections 21080.3.1 and 21084.3(c) require CEQA lead agencies to consult with California Native American tribes that have requested notice from such agencies of proposed projects in the geographic area that are traditionally and culturally affiliated with the tribes on projects for which a Notice of Preparation or Notice of Negative Declaration or Mitigated Negative Declaration has been filed on or after July 1, 2015. Specifically, Public Resources Code section 21080.3.1 (d) provides:

Within 14 days of determining that an application for a project is complete or a decision by a public agency to undertake a project, the lead agency shall provide formal notification to the designated contact of, or a tribal representative of, traditionally and culturally affiliated California Native American tribes that have requested notice, which shall be accomplished by means of at least one written notification that includes a brief description of the proposed project and its location, the lead agency contact information, and a notification that the California Native American tribe has 30 days to request consultation pursuant to this section.

The AB 52 amendments to CEQA law does not preclude initiating consultation with the tribes that are culturally and traditionally affiliated within your jurisdiction prior to receiving requests for notification of projects in the tribe's areas of traditional and cultural affiliation. The Native American Heritage Commission (NAHC) recommends, but does not require, early consultation as a best practice to ensure that lead agencies receive sufficient information about cultural resources in a project area to avoid damaging effects to tribal cultural resources.

The NAHC also recommends, but does not require that agencies should also include with their notification letters, information regarding any cultural resources assessment that has been completed on the area of potential effect (APE), such as:

- 1. The results of any record search that may have been conducted at an Information Center of the California Historical Resources Information System (CHRIS), including, but not limited to:
 - A listing of any and all known cultural resources that have already been recorded on or adjacent to the APE, such as known archaeological sites;

- Information Center as part of the records search response Copies of any and all cultural resource records and study reports that may have been provided by the
- resources are located in the APE; and Whether the records search indicates a low, moderate, or high probability that unrecorded cultural
- If a survey is recommended by the Information Center to determine whether previously unrecorded cultural resources are present.
- 5 The results of any archaeological inventory survey that was conducted, including
- Any report that may contain site forms, site significance, and suggested mitigation measures

objects should be in a separate confidential addendum, and not be made available for public disclosure in accordance with Government Code section 6254.10. All information regarding site locations, Native American human remains, and associated funerary

- 3. The result of any Sacred Lands File (SLF) check conducted through the Native American Heritage Commission was <u>negative</u>
- 4. Any ethnographic studies conducted for any area including all or part of the APE; and
- 5. Any geotechnical reports regarding all or part of the APE.

response to these searches does not preclude the existence of a tribal cultural resource. A tribe may be the only source of information regarding the existence of a tribal cultural resource. Lead agencies should be aware that records maintained by the NAHC and CHRIS are not exhaustive and a negative

the information beforehand will help to facilitate the consultation process This information will aid tribes in determining whether to request formal consultation. In the event that they do, having

If you receive notification of change of addresses and phone numbers from tribes, please notify the NAHC. With your assistance, we can assure that our consultation list remains current.

If you have any questions, please contact me at my email address: steven.quinn@nahc.ca.gov

Sincerely,

Steven Quinn

Attachment

Cultural Resources Analyst

Native American Heritage Commission Native American Contact List San Diego County 10/5/2020

Barona Group of the Capitan Grande

Edwin Romero, Chairperson 1095 Barona Road

Lakeside, CA, 92040 Phone: (619) 443 - 6612 Fax: (619) 443-0681 cloyd@barona-nsn.gov

Diegueno

Diegueno

Diegueno

Diegueno

Rebecca Osuna, Chairperson 2005 S. Escondido Blvd. Escondido, CA, 92025 Phone: (760) 737 - 7628 Fax: (760) 747-8568

Inaja-Cosmit Band of Indians

Diegueno

Diegueno

Campo Band of Diegueno Mission Indians

Ralph Goff, Chairperson 36190 Church Road, Suite 1 Campo, CA, 91906

Fax: (619) 478-5818 rgoff@campo-nsn.gov Jamul Indian Village

Erica Pinto, Chairperson P.O. Box 612

Jamul, CA, 91935 Phone: (619) 669 - 4785 Fax: (619) 669-4817 epinto@jiv-nsn.gov

Phone: (619) 478 - 9046

Ewiiaapaayp Band of Kumeyaay Indians

Michael Garcia, Vice Chairperson 4054 Willows Road Diegueno

Alpine, CA, 91901 Phone: (619) 445 - 6315 Fax: (619) 445-9126 michaelg@leaningrock.net Jamul Indian Village

Lisa Cumper, Tribal Historic Preservation Officer P.O. Box 612 Diegueno Jamul, CA, 91935

Phone: (619) 669 - 4855 lcumper@jiv-nsn.gov

Ewiiaapaayp Band of Kumeyaay Indians

Robert Pinto, Chairperson 4054 Willows Road Diegueno Alpine, CA, 91901 Phone: (619) 445 - 6315

Fax: (619) 445-9126 wmicklin@leaningrock.net Kwaaymii Laguna Band of Mission Indians

Carmen Lucas. P.O. Box 775 Kwaaymii Pine Valley, CA, 91962 Diegueno Phone: (619) 709 - 4207

lipay Nation of Santa Ysabel

Virgil Perez, Chairperson P.O. Box 130

Santa Ysabel, CA, 92070 Phone: (760) 765 - 0845 Fax: (760) 765-0320

La Jolla Band of Luiseno Indians

Phone: (760) 742 - 3771

Fred Nelson, Chairperson 22000 Highway 76 Luiseno Pauma Valley, CA, 92061

lipay Nation of Santa Ysabel

Clint Linton, Director of Cultural Resources

P.O. Box 507

Santa Ysabel, CA, 92070

Phone: (760) 803 - 5694 cjlinton73@aol.com

La Posta Band of Diegueno Mission Indians

Javaughn Miller, Tribal Administrator 8 Crestwood Road Boulevard, CA, 91905

Phone: (619) 478 - 2113 Fax: (619) 478-2125 imiller@LPtribe.net

Diegueno

This list is current only as of the date of this document. Distribution of this list does not relieve any person of statutory responsibility as defined in Section 7050.5 of the Health and Safety Code, Section 5097.94 of the Public Resource Section 5097.98 of the Public Resources Code.

This list is only applicable for contacting local Native Americans with regard to cultural resources assessment for the proposed Barham Residential Project, San Diego County.

Native American Heritage Commission Native American Contact List San Diego County 10/5/2020

La Posta Band of Diegueno Mission Indians

Gwendolyn Parada, Chairperson

8 Crestwood Road

Diegueno

Diegueno

Luiseno

Boulevard, CA, 91905 Phone: (619) 478 - 2113 Fax: (619) 478-2125 LP13boots@aol.com

Manzanita Band of Kumeyaay Nation

Angela Elliott Santos, Chairperson

P.O. Box 1302 Diegueno

Boulevard, CA, 91905 Phone: (619) 766 - 4930 Fax: (619) 766-4957

Mesa Grande Band of Diegueno Mission Indians

Michael Linton, Chairperson

P.O Box 270

Santa Ysabel, CA, 92070 Phone: (760) 782 - 3818 Fax: (760) 782-9092

mesagrandeband@msn.com

Pala Band of Mission Indians

Shasta Gaughen, Tribal Historic

Preservation Officer

PMB 50, 35008 Pala Temecula Cupeno Luiseno

Rd.

Pala, CA, 92059

Phone: (760) 891 - 3515 Fax: (760) 742-3189 sgaughen@palatribe.com

Pauma Band of Luiseno Indians

Temet Aguilar, Chairperson

P.O. Box 369

Pauma Valley, CA, 92061

Phone: (760) 742 - 1289 Fax: (760) 742-3422 bennaecalac@aol.com

Pechanga Band of Luiseno Indians

Paul Macarro, Cultural Resources

Coordinator

P.O. Box 1477 Luiseno

Temecula, CA, 92593 Phone: (951) 770 - 6306 Fax: (951) 506-9491

pmacarro@pechanga-nsn.gov

Pechanga Band of Luiseno Indians

Mark Macarro, Chairperson

P.O. Box 1477 Luiseno

Temecula, CA, 92593 Phone: (951) 770 - 6000 Fax: (951) 695-1778

epreston@pechanga-nsn.gov

Rincon Band of Luiseno Indians

Bo Mazzetti, Chairperson

One Government Center Lane Luiseno

Valley Center, CA, 92082 Phone: (760) 749 - 1051 Fax: (760) 749-5144 bomazzetti@aol.com

Rincon Band of Luiseno Indians

Cheryl Madrigal, Tribal Historic

Preservation Officer

One Government Center Lane Luiseno

Valley Center, CA, 92082 Phone: (760) 297 - 2635 crd@rincon-nsn.gov

San Luis Rey Band of Mission Indians

1889 Sunset Drive

Vista, CA, 92081

Phone: (760) 724 - 8505

Fax: (760) 724-2172

cimojado@slrmissionindians.org

San Luis Rey Band of Mission Indians

San Luis Rey, Tribal Council

1889 Sunset Drive

Vista, CA, 92081

Phone: (760) 724 - 8505

Fax: (760) 724-2172

cjmojado@slrmissionindians.org

This list is current only as of the date of this document. Distribution of this list does not relieve any person of statutory responsibility as defined in Section 7050.5 of the Health and Safety Code, Section 5097.94 of the Public Resource Section 5097.98 of the Public Resources Code.

This list is only applicable for contacting local Native Americans with regard to cultural resources assessment for the proposed Barham Residential Project, San Diego County.

Luiseno

Luiseno

Native American Heritage Commission Native American Contact List San Diego County 10/5/2020

San Pasqual Band of Diegueno Mission Indians

John Flores, Environmental Coordinator

P. O. Box 365

Diegueno

Cahuilla

Luiseno

Cahuilla

Luiseno

Kumeyaay

Valley Center, CA, 92082 Phone: (760) 749 - 3200 Fax: (760) 749-3876 johnf@sanpasqualtribe.org

San Pasqual Band of Diegueno Mission Indians

Allen Lawson, Chairperson

P.O. Box 365

Diegueno Valley Center, CA, 92082

Phone: (760) 749 - 3200 Fax: (760) 749-3876 allenl@sanpasqualtribe.org

Soboba Band of Luiseno Indians

Scott Cozart, Chairperson P. O. Box 487

San Jacinto, CA, 92583

Phone: (951) 654 - 2765 Fax: (951) 654-4198

jontiveros@soboba-nsn.gov

Soboba Band of Luiseno Indians

Joseph Ontiveros, Cultural Resource Department

P.O. BOX 487 San Jacinto, CA, 92581 Phone: (951) 663 - 5279

Fax: (951) 654-4198 jontiveros@soboba-nsn.gov

Sycuan Band of the Kumeyaay Nation

Kristie Orosco, Kumeyaay Resource Specialist 1 Kwaaypaay Court

El Cajon, CA, 92019 Phone: (619) 445 - 6917 Sycuan Band of the Kumeyaay Nation

Cody Martinez, Chairperson

1 Kwaaypaay Court El Cajon, CA, 92019

Phone: (619) 445 - 2613 Fax: (619) 445-1927

ssilva@sycuan-nsn.gov

Viejas Band of Kumeyaay Indians

Ernest Pingleton, Tribal Historic Officer, Resource Management

1 Viejas Grade Road

Alpine, CA, 91901 Phone: (619) 659 - 2314 epingleton@viejas-nsn.gov

Viejas Band of Kumeyaay Indians

John Christman, Chairperson

1 Vieias Grade Road Alpine, CA, 91901

Phone: (619) 445 - 3810 Fax: (619) 445-5337

Kumeyaay

Diegueno

Diegueno

This list is current only as of the date of this document. Distribution of this list does not relieve any person of statutory responsibility as defined in Section 7050.5 of the Health and Safety Code, Section 5097.94 of the Public Resource Section 5097.98 of the Public Resources Code.

This list is only applicable for contacting local Native Americans with regard to cultural resources assessment for the proposed Barham Residential Project, San Diego County.

APPENDIX B

Example Native American Project Notification Letter and Responses



October 7, 2020

La Posta Band of Mission Indians Gwendolyn Parada, Chairperson 8 Crestwood Road Boulevard, CA 91905

Re: Cultural Resources Inventory for the East Barham Residential Project, San Marcos, San Diego

County, California

Dear Ms. Parada,

ASM Affiliates, Inc. (ASM) is conducting a cultural resources inventory for the East Barham Residential Project, 11.5-acre parcel located directly adjacent to the south side of East Barham Drive between Campus View Drive and La Moree Road in San Marcos, San Diego County, California (Figure 1). The Project proponent has applied for a Conditional Use Permit to construct residential dwellings on the currently undeveloped parcel. The cultural resources inventory will be conducted in compliance with the City of San Marcos (City) and California Environmental Quality Act (CEQA) requirements.

ASM has conducted a records search of the California Historic Resources Information System records at the South Coastal Information Center for the Project area. No cultural resources have been previously recorded within the proposed Project area. A records search of the Native American Heritage Commission's Sacred Lands File was conducted, and the results were negative.

We are contacting you to find out if you are aware of any issues of cultural concern regarding the Project area shown on the enclosed map. In particular, we would like to know if you have knowledge of any Tribal Cultural Resources, Traditional Cultural Properties, Sacred Sites, resource collecting areas, or any other areas of concern of which you wish us to be aware. We understand the need for confidentiality in these matters.

If you have any questions or concerns regarding the proposed Project, AB-52 consultation will be conducted by the City of San Marcos. We appreciate any input you may have on the Project and understand that consultation is a private and ongoing process. Again, any information you provide will remain confidential.

Sincerely.

Stephen Harvey, M.A., RPA sharvey@asmaffiliates.com

Senior Archaeologist

ATTACHMENT:

Figure 1. East Barham Residential Project location shown on the USGS San Marcos 7.5' Quad map.

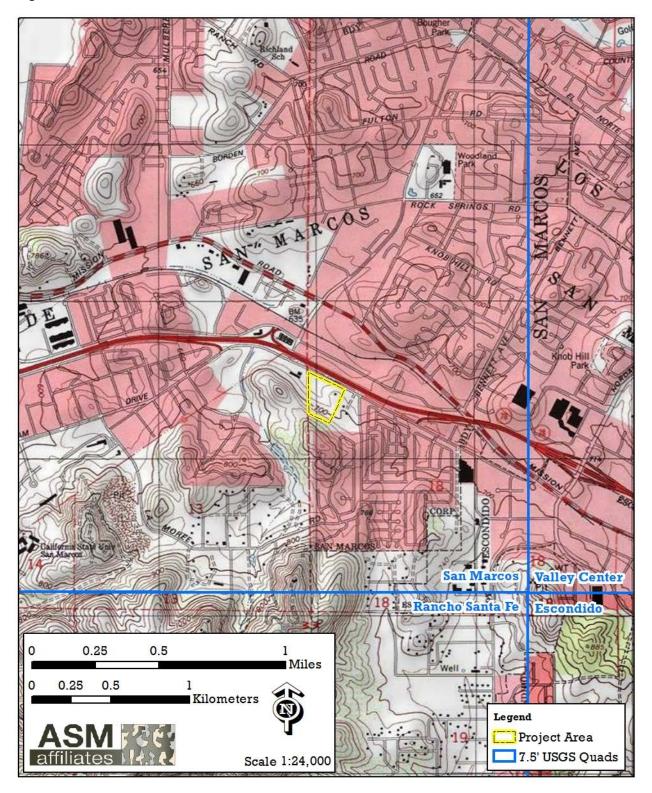


Figure 1. East Barham Residential Project location shown on the USGS San Marcos 7.5' Quad map.

Steve Harvey

From: Lisa Cumper <lcumper@jiv-nsn.gov>
Sent: Monday, October 19, 2020 3:59 PM

To: Steve Harvey

Subject: Cultural Resources Inventory for the East Barham Residential Project, San Marcos

Hi Steve,

How are you? I hope that this email finds you well. The Jamul Indian Village defers to the wishes of a closer tribe for this project.

We defer to the Iipay Nation of Santa Ysabel or the Mesa Grande Band of Mission Indians.

Thanks, Lisa

Kindest Regards,



Lisa K. Cumper - THPO Tribal Historic Preservation Officer Cultural Resources Manager The Jamul Indian Village of California

P.O. Box 612, Jamul CA 91935

desk: 619.669.4855 cell: 619.928.8689 fax: 619.669.4817

email: lcumper@jiv-nsn.gov
web: www.jamulindianvillage.com

The ground on which we stand is sacred ground, it is the blood of our ancestors. Chief Plenty Coups, Crow.

Rincon Band of Luiseño Indians

CULTURAL RESOURCES DEPARTMENT

One Government Center Lane | Valley Center | CA 92082 (760) 749-1051 | Fax: (760) 749-8901 | rincon-nsn.gov

October 13, 2020



Sent via email to: sharvey@asmaffiliates.com

ASM Affiliates Stephen Harvey 2034 Corte Del Nogal Carlsbad, CA 92011

Re: East Barham Residential Project, San Marcos, San Diego County, California

Dear Mr. Harvey,

This letter is written on behalf of the Rincon Band of Luiseño Indians ("Rincon Band" or "Band"), a federally recognized Indian Tribe and sovereign government. We have received your notification regarding the above referenced project and we thank you for the opportunity to provide information pertaining to cultural resources. The identified location is within the Territory of the Luiseño people, and is also within Rincon's specific area of Historic interest.

Embedded in the Luiseño territory are Rincon's history, culture and identity. We do not have knowledge of cultural resources within the proposed project area. However, this does not mean that none exist. We recommend that an archaeological record search be conducted and ask that a copy of the results be provided to the Rincon Band.

If you have additional questions or concerns, please do not hesitate to contact our office at your convenience at (760) 297-2635 or via electronic mail at cmadrigal@rincon-nsn.gov. We look forward to working together to protect and preserve our cultural assets.

Sincerely,

Cheryl Madrigal

Tribal Historic Preservation Officer

Cultural Resources Manager

Steve Harvey

From: Ray Teran <rteran@viejas-nsn.gov>
Sent: Friday, October 9, 2020 4:34 PM

To: Steve Harvey

Subject: East Barham Residential Project

The Viejas Band of Kumeyaay Indians ("Viejas") has reviewed the proposed project and at this time we have determined that the project site has cultural significance or ties to the Kumeyaay Nation. We recommend that you notify the:

San Pasqual Band of Mission Indians

P.O. Box 365

Valley Center, Ca 92082


Additionally, we request, as appropriate, the following:

- All NEPA/CEQA/NAGPRA laws be followed
- Immediately contact San Pasqual on any changes or inadvertent discoveries.

If you wish to utilize Viejas cultural monitors, please call Ernest Pingleton at 619-659-2314 or email, epingleton@viejasnsn.gov, for contracting and scheduling. Thank you.

Ray Teran Viejas Tribal Government Resource Management Director 619-659-2312

rteran@viejas-nsn.gov



APPENDIX C

SCIC Records Search Documentation



South Coastal Information Center San Diego State University 5500 Campanile Drive San Diego, CA 92182-5320 Office: (619) 594-5682 www.scic.org scic@mail.sdsu.edu

CALIFORNIA HISTORICAL RESOURCES INFORMATION SYSTEM CLIENT IN-HOUSE RECORDS SEARCH

Company: ASM Affiliates

Company Representative: Nick Doose

Date: 9/16/2020

Project Identification: Barham Residential Project

Search Radius: 1 mile

Historical Resources: SELF

Trinomial and Primary site maps have been reviewed. All sites within the project boundaries and the specified radius of the project area have been plotted. Copies of the site record forms have been included for all recorded sites.

Previous Survey Report Boundaries:

SELF

Project boundary maps have been reviewed. National Archaeological Database (NADB) citations for reports within the project boundaries and within the specified radius of the project area have been included.

Historic Addresses: SELF

A map and database of historic properties (formerly Geofinder) has been included.

Historic Maps: SELF

The historic maps on file at the South Coastal Information Center have been reviewed, and copies have been included.

Copies: 24

Hours: 1

APPENDIX D

DPR Forms for Historic Site – Confidential site forms removed