# PHASE I CULTURAL RESOURCES SURVEY FOR THE RUBIDOUX COMMERCE CENTER PROJECT

## CITY OF JURUPA VALLEY, COUNTY OF RIVERSIDE

APNs 178-030-001 to -003, -006, and -008 to -010, 178-070-001 to -003, 178-080-009 and -011, and a portion of 178-090-010

## **Prepared on Behalf of:**

Proficiency Rubidoux, LLC 11777 San Vicente Boulevard, Suite 780 Los Angeles, California 90049

#### Prepared for:

City of Jurupa Valley 8930 Limonite Avenue Jurupa Valley, California 92509

#### Prepared by:

Brian F. Smith and Associates, Inc. 14010 Poway Road, Suite A Poway, California 92064



February 13, 2020; Revised July 21, 2021

## **Archaeological Database Information**

*Author(s):* Jennifer R.K. Stropes and Brian F. Smith

**Prepared by:** Brian F. Smith and Associates, Inc.

14010 Poway Road, Suite A Poway, California 92064

(858) 484-0915

Report Date: February 13, 2020; Revised July 21, 2021

**Report Title**: Phase I Cultural Resources Survey for the Rubidoux

Commerce Center Project, City of Jurupa Valley, County of

Riverside

**Prepared for:** Proficiency Rubidoux, LLC

11777 San Vicente Boulevard, Suite 780

Los Angeles, California 90049

**Submitted to:** City of Jurupa Valley

8930 Limonite Avenue

Jurupa Valley, California 92509

**Assessor's Parcel Numbers**: 178-030-001 to -003, -006, and -008 to -010, 178-070-001 to

-003, 178-080-009 and -011, and a portion of 178-090-010

**USGS Quadrangle**: Fontana, California (7.5 minute)

Study Area: Approximately 81 acres

Key Words: Cultural resources survey; City of Jurupa Valley; negative

survey; monitoring of grading not recommended.

## **Table of Contents**

		<u>Page</u>
1.0	MANAGEMENT SUMMARY / ABSTRACT	1.0–1
2.0	INTRODUCTION	2.0-1
3.0	PROJECT SETTING	3.0-1
	3.1 Environmental Setting	
	3.2 Cultural Setting	3.0-1
	3.2.1 Prehistoric Period	3.0-1
	3.2.2 Historic Period	3.0–13
	3.3 Applicable Regulations	3.0–17
	3.3.1 California Environmental Quality Act (CEQA)	3.0–18
	3.4 Research Design	
4.0	METHODOLOGY	4.0–1
	4.1 Field Methodology	4.0–1
	4.2 Records Search	4.0–1
	4.3 Report Preparation and Recordation	4.0–1
	4.4 Native American Consultation	
5.0	REPORT OF FINDINGS	5.0-1
	5.1 Results of the Institutional Records Searches	5.0-1
	5.2 Results of the Field Survey	5.0–4
6.0	RECOMMENDATIONS	6.0-1
7.0	CERTIFICATION	7.0-1
8.0	REFERENCES CITED.	8.0–1

## **Appendices**

Appendix A – Qualifications of Key Personnel

Appendix B – Archaeological Records Search Results\*

Appendix C - NAHC Sacred Lands File Search Results\*

 $<sup>*</sup>Deleted for public \ review \ and \ bound \ separately \ in \ the \ Confidential \ Appendix$ 

## **List of Figures**

<u>Figure</u>	<u>Description</u>	<u>Page</u>
Figure 2.0–1	General Location Map	2.0–2
Figure 2.0–2	Project Location Map	2.0–3
Figure 2.0–3	Project Development Map	2.0–4
	<b>List of Plates</b>	
<u>Plate</u>	<b>Description</b>	<u>Page</u>
Plate 3.2–1	Jurupa grant (Riverside and San Bernardino counties, California); Juan Bandini, claimant; Case No. 213, Southern District, 1838-1879	3.0–15
Plate 5.2–1	Overview of the northwest portion of the project, facing north	5.0–5
Plate 5.2–2	Overview of the southwest portion of the project, facing north	5.0–5
Plate 5.2–3	Overview of the project showing the alignments of RIV-5044H and	
	RIV-7325 between the project parcels, facing south	5.0–6
Plate 5.2–4	Overview of the three modern buildings located at the southwest corner	
	of Avalon Street and 26 <sup>th</sup> Street, facing east	5.0–6
	<u>List of Tables</u>	
<u>Table</u>	<b>Description</b>	<u>Page</u>
Table 5.1–1	Cultural Resources Located within a One-Mile Radius of the Rubidoux Commerce Center Project	5.0–1

## 1.0 MANAGEMENT SUMMARY/ABSTRACT

The following report describes the results of a Phase I cultural resources assessment conducted by Brian F. Smith and Associates, Inc. (BFSA) for the Rubidoux Commerce Center Project. The survey covered approximately 81 acres located within the city of Jurupa Valley in Riverside County, California (Figure 2.0–1) and included Assessor's Parcel Numbers (APNs) 178-030-001 through -003, -006, and -008 through -010, 178-070-001 through -003, 178-080-009 and -011, and a portion of 178-090-010. The development will include two light industrial buildings and associated parking.

Specifically, this project is located in a portion of the former Rancho Jurupa (Rubidoux), Township 2 South, Range 5 West of the *Fontana* USGS Quadrangle topographic map. The property is bounded by Montana Avenue on the west, 28<sup>th</sup> Street on the south, 25<sup>th</sup> Street on the north, and Avalon Street on the east. BFSA, in compliance with the California Environmental Quality Act (CEQA) and City of Jurupa Valley cultural resource guidelines, conducted the assessment to locate and record any cultural resources present within the project area.

The cultural resources investigation of the subject property also included a review of a records search performed by the Eastern Information Center (EIC) at the University of California at Riverside (UCR) in order to assess previous archaeological studies and identify any previously recorded cultural resources within the project boundaries or in the immediate vicinity. The majority of the property has been previously studied in 1982, 1988, 2003, 2005, and 2016. No previously recorded cultural resources were identified within the project area as a result of the previous studies. According to the data obtained from the EIC, an adequate survey sample of the surrounding area has determined that it is unlikely that cultural resources are present within the project boundaries.

BFSA requested a review of the Sacred Lands File by the Native American Heritage Commission (NAHC). The results of the search were positive, but no additional details were provided by the NAHC regarding the positive results. BFSA specifically contacted the Gabrieleno Band of Mission Indians – Kizh Nation as directed by the NAHC. In addition, the positive results were provided in letters distributed to additional identified interested Native American tribes in the vicinity of the project. As of the date of this report, three responses have been received and can be found along with a copy of all Native American correspondence in Appendix C.

The cultural resources survey of the property was conducted on January 28, 2020. Survey conditions were generally good and ground visibility ranged from good to fair in most areas. The entire northeast quarter and the western slope of the property have been significantly impacted by quarrying activities which resulted in the movement and/or damage of all bedrock. A level floodplain runs from the northwest corner of the project to the south and appears to have been disked in the recent past. A vacant modern church complex, built in 1990, is located on the southwest corner of Avalon Street and Primavera Avenue, which consists of three buildings and a parking lot. Sites RIV-7325 (a spur of the historic Union Pacific Railroad) and RIV-5044H (a

segment of the historic West Riverside Canal) are located on APNs 178-030-011 and -012 and 178-070-004 and -005 and sites RIV-3499H (a historic water conveyance system with an associated trash scatter) and P-33-024777 (a historic isolated artifact) are mapped adjacent to, but outside of, the western boundary of the project. Although the project is located within parcels on either side of RIV-7325 and RIV-5044H, the parcels that contain the resources are not part of the current project. Both of these previously recorded resources were relocated during the survey and confirmed to be outside of the impact area and will not be disturbed by the currently proposed project. Regardless, both were previously evaluated as ineligible for inclusion in the National Register of Historic Places (NRHP) and California Register of Historical Resources (CRHR) based upon a lack of integrity (Adams 2018; Auck 2009). Further, RIV-3499H and P-33-024777 were confirmed to be outside of the subject property. Regardless, RIV-3499H was previously evaluated "as not significant in 1988" and "did not qualify as a historical resource pursuant to CEQA" in 2005 (Sanka 2016). The identified isolate, P-33-024777, and isolates in general, are not considered significant resources.

No prehistoric or historic cultural resources were identified within the project during the survey. As a consequence of the research and field investigations conducted, no significant cultural resources have been identified within the Rubidoux Commerce Center Project. Although historic resources are located adjacent to the subject property, all resources have been confirmed to be located outside of the impact area and will not be disturbed by the proposed project. As the entire property has been extensively impacted by mining, disking, and development activities and both previously recorded resources immediately adjacent to the project have been evaluated as not significant, no further archaeological assessment is required to complete the archaeological study of the Rubidoux Commerce Center Project.

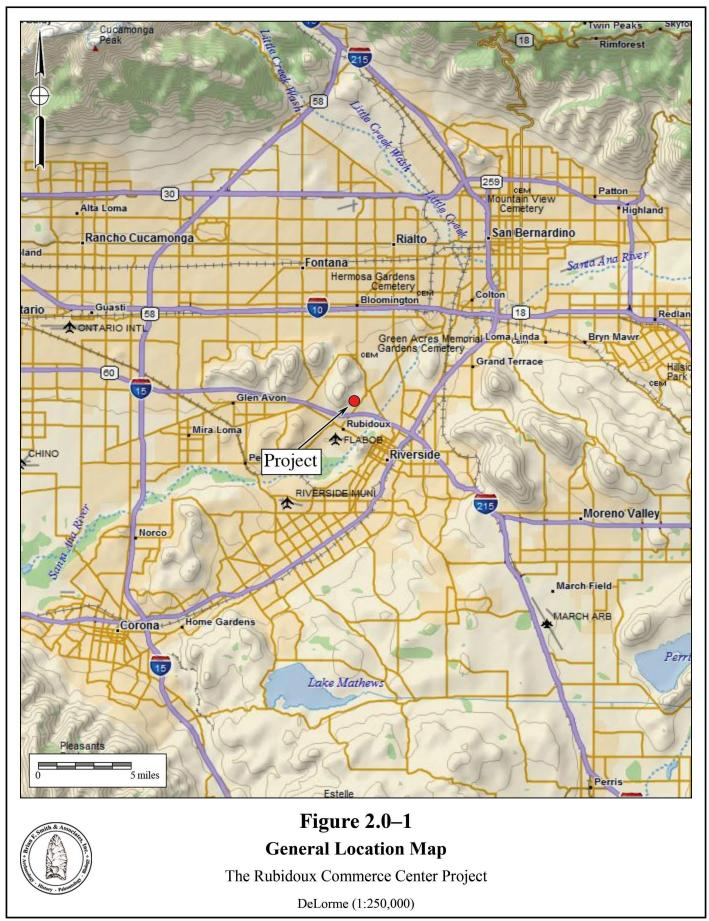
A copy of this report will be permanently filed with the EIC at UCR. All notes, photographs, and other materials related to this project will be curated at the archaeological laboratory of BFSA in Poway, California.

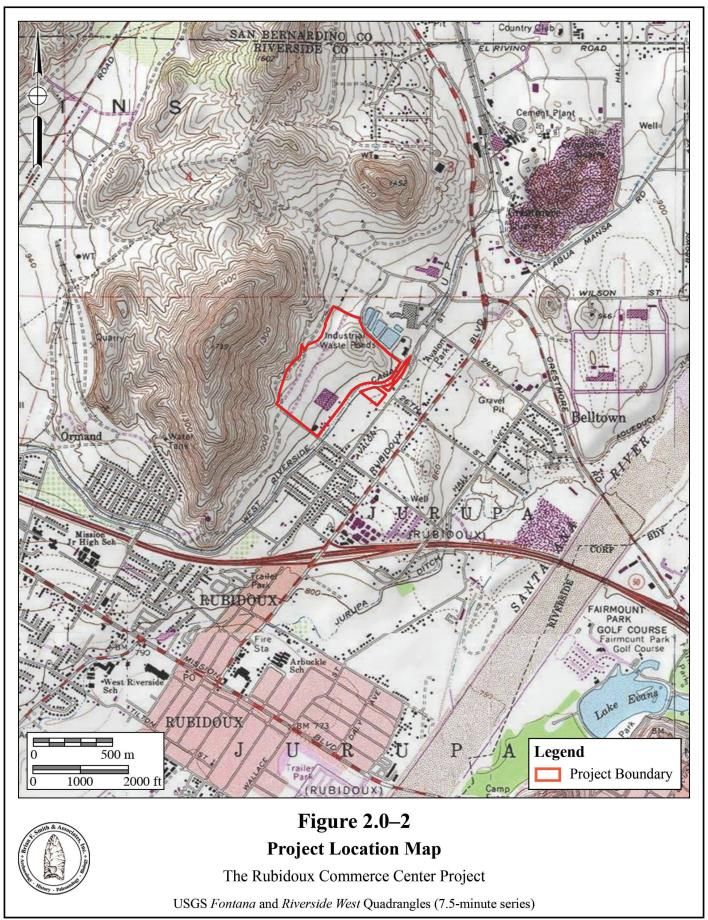
## 2.0 INTRODUCTION

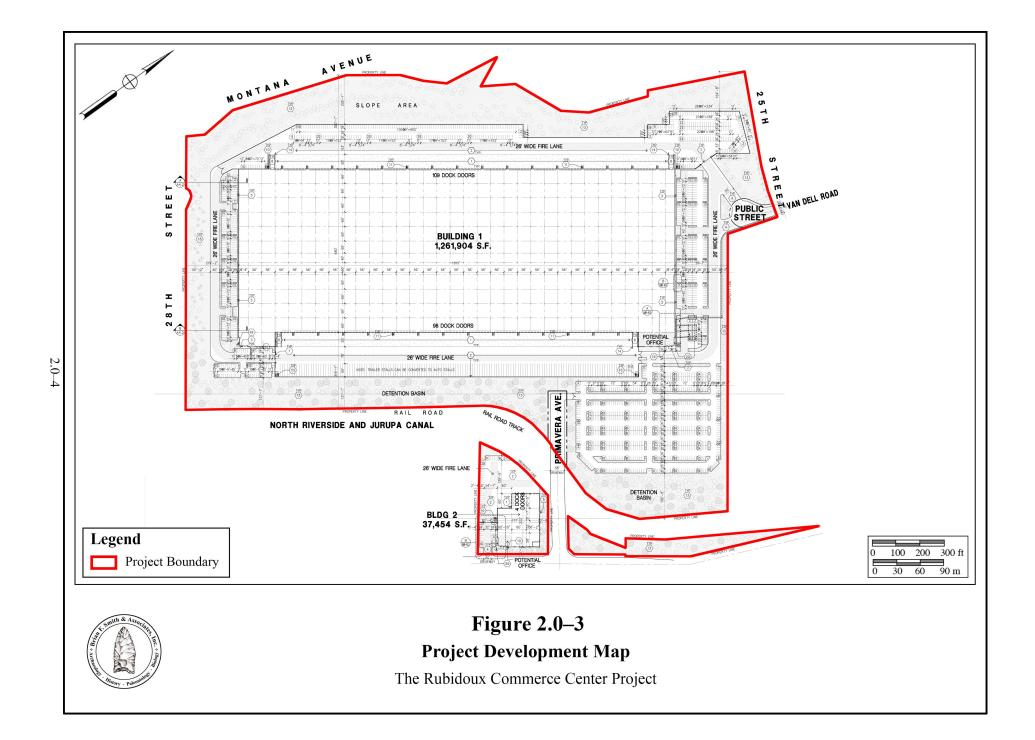
In response to a request by Proficiency Rubidoux, LLC, BFSA conducted a cultural resources assessment of the proposed Rubidoux Commerce Center property situated within the northeastern area of the city of Jurupa Valley. The cultural resources survey and evaluation program for the project was conducted in order to comply with the CEQA and the County of Riverside's Cultural Resource Guidelines and the requirements of the City of Jurupa Valley. The project is located in an area of low archaeological sensitivity, as suggested by known site density and predictive modeling. However, the area surrounding the property contains several historic structures and ranches reflecting the historic development of the land along the Santa Ana River floodplain.

The project is an approximately 81-acre property located in the city of Jurupa Valley, County of Riverside, California. The project is identified as APNs 178-030-001 through -003, -006, and -008 through -010, 178-070-001 through -003, 178-080-009 and -011, and a portion of 178-090-010. The project is situated just southwest of the intersection of Avalon Street and 25<sup>th</sup> Street. Specifically, this project is located in a portion of the former Rancho Jurupa (Rubidoux), Township 2 South, Range 5 West of the *Fontana* USGS Quadrangle topographic map. The property is bounded by Montana Avenue on the west, 28<sup>th</sup> Street on the south, 25<sup>th</sup> Street on the north, and Avalon Street on the east (Figure 2.0–3). The current project proposes the development of the approximately 81-acre property to include two light industrial buildings and associated parking.

Brian F. Smith, Principal Investigator, conducted the Phase I archaeological assessment for the project, with assistance from field archaeologist Andrew Garrison and Clarence Hoff. The report was prepared by Jennifer R.K. Stropes and Brian F. Smith. Courtney Accardy conducted technical editing as well as the copying and distribution of the report, and Leah Moradi created the report graphics. Qualifications of key personnel are provided in Appendix A.







## 3.0 PROJECT SETTING

The project setting includes the natural physical, geological, and biological context of the proposed project, as well as the cultural setting of prehistoric and historic human activities in the general area. The following sections discuss both the environmental and cultural settings at the subject property, the relationship between the two, and the relevance of that relationship to the project.

#### 3.1 Environmental Setting

Riverside County lies in the Peninsular Range Geologic Province of Southern California. The range, which lies in a northwest to southeast trend through the county, extends some 1,000 miles from the Raymond-Malibu Fault Zone in western Los Angeles County to the southern tip of Baja California. The subject property is located between the eastern side of the Jurupa Mountains and the Santa Ana River. Elevations within the project range from approximately 952 feet in the northwestern corner to 872 feet above mean sea level (AMSL) in the eastern portion of the property. The flat areas of the project were previously disked for agricultural purposes and used as storage, while the granitic outcrops on the eastern part of the project were prospected as minor quarries (Freeman and Van Horn 1988, Irish et al. 2003).

### 3.2 Cultural Setting

#### 3.2.1 Prehistoric Period

Paleo Indian, Archaic Period Milling Stone Horizon, and the Late Prehistoric Takic groups are the three general cultural periods represented in Riverside County. The following discussion of the cultural history of Riverside County references the San Dieguito Complex, Encinitas Tradition, Milling Stone Horizon, La Jolla Complex, Pauma Complex, and San Luis Rey Complex, since these culture sequences have been used to describe archaeological manifestations in the region. The Late Prehistoric component present in the Riverside County area was represented by the Cahuilla, Gabrielino, and Luiseño Indians.

Absolute chronological information, where possible, will be incorporated into this discussion to examine the effectiveness of continuing to interchangeably use these terms. Reference will be made to the geological framework that divides the culture chronology of the area into four segments: the late Pleistocene (20,000 to 10,000 YBP [years before the present]), the early Holocene (10,000 to 6,650 YBP), the middle Holocene (6,650 to 3,350 YBP), and the late Holocene (3,350 to 200 YBP).

#### Early Man Period (Prior to 8500 B.C.)

At the present time, there has been no concrete archaeological evidence to support the occupation of Riverside County prior to 10,500 years ago. Some archaeologists, such as Carter (1957, 1980) and Minshall (1976), have been proponents of Native American occupation of the

region as early as 100,000 years ago. However, their evidence for such claims is sparse at best and they have lost much support over the years as more precise dating techniques have become available for skeletal remains thought to represent early man in southern California. In addition, many of the "artifacts" initially identified as products of early man in the region have since been rejected as natural products of geologic activity. Some of the local proposed Early Man Period sites include Texas Street, Buchanan Canyon, Brown, Mission Valley (San Diego River Valley), Del Mar, and La Jolla (Bada et al. 1974; Carter 1957, 1980; Minshall 1976, 1989; Moriarty and Minshall 1972; Reeves 1985; Reeves et al. 1986).

## Paleo Indian Period (8500 to 6000 B.C.)

The Paleo Indian Period is associated with the terminus of the late Pleistocene (12,000 to 10,000 YBP). The environment during the late Pleistocene was cool and moist, which allowed for glaciation in the mountains and the formation of deep, pluvial lakes in the deserts and basin lands (Moratto 1984). However, by the terminus of the late Pleistocene, the climate became warmer, which caused the glaciers to melt, sea levels to rise, greater coastal erosion, large lakes to recede and evaporate, extinction of Pleistocene megafauna, and major vegetation changes (Moratto 1984; Martin 1967, 1973; Fagan 1991). The coastal shoreline at 10,000 YBP, depending upon the particular area of the coast, was near the 30-meter isobath, or two to six kilometers further west than its present location (Masters 1983).

Paleo Indians were likely attracted to multiple habitat types, including mountains, marshlands, estuaries, and lakeshores. These people likely subsisted using a more generalized hunting, gathering, and collecting adaptation utilizing a variety of resources including birds, mollusks, and both large and small mammals (Erlandson and Colten 1991; Moratto 1984; Moss and Erlandson 1995).

#### Archaic Period (Early and Middle Holocene: circa 9,000 to 1,300 YBP)

Between 9,000 and 8,000 YBP, a widespread complex was established in the southern California region, primarily along the coast (Warren and True 1961). This complex is locally known as the La Jolla Complex (Rogers 1939; Moriarty 1966), which is regionally associated with the Encinitas Tradition (Warren 1968) and shares cultural components with the widespread Milling Stone Horizon (Wallace 1955). The coastal expression of this complex appeared in the southern California coastal areas and focused upon coastal resources and the development of deeply stratified shell middens that were primarily located around bays and lagoons. The older sites associated with this expression are located at Topanga Canyon, Newport Bay, Agua Hedionda Lagoon, and some of the Channel Islands. Radiocarbon dates from sites attributed to this complex span a period of over 7,000 years in this region, beginning over 9,000 YBP.

The Encinitas Tradition is best recognized for its pattern of large coastal sites characterized by shell middens, grinding tools that are closely associated with the marine resources of the area, cobble-based tools, and flexed human burials (Shumway et al. 1961; Smith and Moriarty 1985).

While ground stone tools and scrapers are the most recognized tool types, coastal Encinitas Tradition sites also contain numerous utilized flakes, which may have been used to pry open shellfish. Artifact assemblages at coastal sites indicate a subsistence pattern focused upon shellfish collection and nearshore fishing. This suggests an incipient maritime adaptation with regional similarities to more northern sites of the same period (Koerper et al. 1986). Other artifacts associated with Encinitas Tradition sites include stone bowls, doughnut stones, discoidals, stone balls, and stone, bone, and shell beads.

The coastal lagoons in southern California supported large Milling Stone Horizon populations circa 6,000 YBP, as is shown by numerous radiocarbon dates from the many sites adjacent to the lagoons. The ensuing millennia were not stable environmentally, and by 3,000 YBP, many of the coastal sites in central San Diego County had been abandoned (Gallegos 1987, 1992). The abandonment of the area is usually attributed to the sedimentation of coastal lagoons and the resulting deterioration of fish and mollusk habitat, which is a well-documented situation at Batiquitos Lagoon (Miller 1966; Gallegos 1987). Over a two-thousand-year period at Batiquitos Lagoon, dominant mollusk species occurring in archaeological middens shift from deep-water mollusks (*Argopecten* sp.) to species tolerant of tidal flat conditions (*Chione* sp.), indicating water depth and temperature changes (Miller 1966; Gallegos 1987).

This situation likely occurred for other small drainages (Buena Vista, Agua Hedionda, San Marcos, and Escondido creeks) along the central San Diego coast where low flow rates did not produce sufficient discharge to flush the lagoons they fed (Buena Vista, Agua Hedionda, Batiquitos, and San Elijo lagoons) (Byrd 1998). Drainages along the northern and southern San Diego coastline were larger and flushed the coastal hydrological features they fed, keeping them open to the ocean and allowing for continued human exploitation (Byrd 1998). Peñasquitos Lagoon exhibits dates as late as 2,355 YBP (Smith and Moriarty 1985) and San Diego Bay showed continuous occupation until the close of the Milling Stone Horizon (Gallegos and Kyle 1988). Additionally, data from several drainages in Camp Pendleton indicate a continued occupation of shell midden sites until the close of the period, indicating that coastal sites were not entirely abandoned during this time (Byrd 1998).

By 5,000 YBP, an inland expression of the La Jolla Complex is evident in the archaeological record, exhibiting influences from the Campbell Tradition from the north. These inland Milling Stone Horizon sites have been termed "Pauma Complex" (True 1958; Warren et al. 1961; Meighan 1954). By definition, Pauma Complex sites share a predominance of grinding implements (manos and metates), lack mollusk remains, have greater tool variety (including atlatl dart points, quarry-based tools, and crescentics), and seem to express a more sedentary lifestyle with a subsistence economy based upon the use of a broad variety of terrestrial resources. Although originally viewed as a separate culture from the coastal La Jolla Complex (True 1980), it appears that these inland sites may be part of a subsistence and settlement system utilized by the coastal peoples. Evidence from the 4S Project in inland San Diego County suggests that these inland sites may represent seasonal components within an annual subsistence round by La Jolla

Complex populations (Raven-Jennings et al. 1996). Including both coastal and inland sites of this time period in discussions of the Encinitas Tradition, therefore, provides a more complete appraisal of the settlement and subsistence system exhibited by this cultural complex.

More recent work by Sutton has identified a more localized complex known as the Greven Knoll Complex. The Greven Knoll Complex is a redefined northern inland expression of the Encinitas Tradition first put forth by Mark Sutton and Jill Gardener (2010). Sutton and Gardner (2010:25) state that "[t]he early millingstone archaeological record in the northern portion of the interior southern California was not formally named but was often referred to as 'Inland Millingstone,' 'Encinitas,' or even 'Topanga.'" Therefore, they proposed that all expressions of the inland Milling Stone in southern California north of San Diego County be grouped together in the Greven Knoll Complex.

The Greven Knoll Complex, as postulated by Sutton and Gardener (2010), is broken into three phases and obtained its name from the type-site Greven Knoll located in Yucaipa, California. Presently, the Greven Knoll Site is part of the Yukaipa't Site (SBR-1000) and was combined with the adjacent Simpson Site. Excavations at Greven Knoll recovered manos, metates, projectile points, discoidal cogged stones, and a flexed inhumation with a possible cremation (Kowta 1969:39). It is believed that the Greven Knoll Site was occupied between 5,000 and 3,500 YBP. The Simpson Site contained mortars, pestles, side-notched points, and stone and shell beads. Based upon the data recovered at these sites, Kowta (1969:39) suggested that "coastal Milling Stone Complexes extended to and interdigitated with the desert Pinto Basin Complex in the vicinity of the Cajon Pass."

Phase I of the Greven Knoll Complex is generally dominated by the presence of manos and metates, core tools, hammerstones, large dart points, flexed inhumations, and occasional cremations. Mortars and pestles are absent from this early phase, and the subsistence economy emphasized hunting. Sutton and Gardener (2010:26) propose that the similarity of the material culture of Greven Knoll Phase I and that found in the Mojave Desert at Pinto Period sites indicates that the Greven Knoll Complex was influenced by neighbors to the north at that time. Accordingly, Sutton and Gardener (2010) believe that Greven Knoll Phase I may have appeared as early as 9,400 YBP and lasted until about 4,000 YBP.

Greven Knoll Phase II is associated with a period between 4,000 and 3,000 YBP. Artifacts common to Greven Knoll Phase II include manos and metates, Elko points, core tools, and discoidals. Pestles and mortars are present; however, they are only represented in small numbers. Finally, there is an emphasis upon hunting and gathering for subsistence (Sutton and Gardner 2010:8).

Greven Knoll Phase III includes manos, metates, Elko points, scraper planes, choppers, hammerstones, and discoidals. Again, small numbers of mortars and pestles are present. Greven Knoll Phase III spans from approximately 3,000 to 1,000 YBP and shows a reliance upon seeds and yucca. Hunting is still important, but bones seem to have been processed to obtain bone grease more often in this later phase (Sutton and Gardner 2010:8).

The shifts in food processing technologies during each of these phases indicate a change in subsistence strategies; although people were still hunting for large game, plant-based foods eventually became the primary dietary resource (Sutton 2011a). Sutton's (2011b) argument posits that the development of mortars and pestles during the middle Holocene can be attributed to the year-round exploitation of acorns as a main dietary provision. Additionally, the warmer and drier climate may have been responsible for groups from the east moving toward coastal populations, which is archaeologically represented by the interchange of coastal and eastern cultural traits (Sutton 2011a).

### Late Prehistoric Period (Late Holocene: 1,300 YBP to 1790)

Many Luiseño hold the world view that as a population they were created in southern California; however, archaeological and anthropological data proposes a scientific perspective. Archaeological and anthropological evidence suggests that at approximately 1,350 YBP, Takic-speaking groups from the Great Basin region moved into Riverside County, marking the transition to the Late Prehistoric Period. An analysis of the Takic expansion by Sutton (2009) indicates that inland southern California was occupied by "proto-Yuman" populations before 1,000 YBP. The comprehensive, multi-phase model offered by Sutton (2009) employs linguistic, ethnographic, archaeological, and biological data to solidify a reasonable argument for population replacement of Takic groups to the north by Penutians (Laylander 1985). As a result, it is believed that Takic expansion occurred starting around 3,500 YBP moving toward southern California, with the Gabrielino language diffusing south into neighboring Yuman (Hokan) groups around 1,500 to 1,000 YBP, possibly resulting in the Luiseño dialect.

Based upon Sutton's model, the final Takic expansion would not have occurred until about 1,000 YBP, resulting in Vanyume, Serrano, Cahuilla, and Cupeño dialects. The model suggests that the Luiseño did not simply replace Hokan speakers, but were rather a northern San Diego County/southern Riverside County Yuman population who adopted the Takic language. This period is characterized by higher population densities and elaborations in social, political, and technological systems. Economic systems diversified and intensified during this period with the continued elaboration of trade networks, the use of shell-bead currency, and the appearance of more labor-intensive, yet effective, technological innovations. Technological developments during this period included the introduction of the bow and arrow between A.D. 400 and 600 and the introduction of ceramics. Atlatl darts were replaced by smaller arrow darts, including Cottonwood series points. Other hallmarks of the Late Prehistoric Period include extensive trade networks as far-reaching as the Colorado River Basin and cremation of the dead.

#### Protohistoric Period (Late Holocene: 1790 to Present)

Ethnohistoric and ethnographic evidence indicates that three Takic-speaking groups occupied portions of Riverside County: the Cahuilla, the Gabrielino, and the Luiseño. The geographic boundaries between these groups in pre- and proto-historic times are difficult to place,

but the project is located well within the borders of ethnographic Luiseño territory. This group was a seasonal hunting and gathering people with cultural elements that were very distinct from Archaic Period peoples. These distinctions include cremation of the dead, the use of the bow and arrow, and exploitation of the acorn as a main food staple (Moratto 1984). Along the coast, the Luiseño made use of available marine resources by fishing and collecting mollusks for food. Seasonally available terrestrial resources, including acorns and game, were also sources of nourishment for Luiseño groups. Elaborate kinship and clan systems between the Luiseño and other groups facilitated a wide-reaching trade network that included trade of Obsidian Butte obsidian and other resources from the eastern deserts, as well as steatite from the Channel Islands.

According to Charles Handley (1967), the primary settlements of Late Prehistoric Luiseño Indians in the San Jacinto Plain were represented by Ivah and Soboba near Soboba Springs, Jusipah near the town of San Jacinto, Ararah in Webster's Canyon en route to Idyllwild, Pahsitha near Big Springs Ranch southeast of Hemet, and Corova in Castillo Canyon. These locations share features such as the availability of food and water resources. Features of this land use include petroglyphs and pictographs, as well as widespread milling, which is evident in bedrock and portable implements. Groups in the vicinity of the project, neighboring the Luiseño, include the Cahuilla and the Gabrielino. Ethnographic data for the three groups is presented below.

#### Cahuilla

At the time of Spanish contact in the sixteenth century, the Cahuilla occupied territory that included the San Bernardino Mountains, Orocopia Mountain, and the Chocolate Mountains to the west, Salton Sea and Borrego Springs to the south, Palomar Mountain and Lake Mathews to the west, and the Santa Ana River to the north. The Cahuilla are a Takic-speaking people closely related to their Gabrielino and Luiseño neighbors, although relations with the Gabrielino were more intense than with the Luiseño. They differ from the Luiseño and Gabrielino in that their religion is more similar to the Mohave tribes of the eastern deserts than the *Chingichngish* cult of the Luiseño and Gabrielino. The following is a summary of ethnographic data regarding this group (Bean 1978; Kroeber 1976).

#### Subsistence and Settlement

Cahuilla villages were typically permanent and located on low terraces within canyons in proximity to water sources. These locations proved to be rich in food resources and also afforded protection from prevailing winds. Villages had areas that were publicly owned and areas that were privately owned by clans, families, or individuals. Each village was associated with a particular lineage and series of sacred sites that included unique petroglyphs and pictographs. Villages were occupied throughout the year; however, during a several-week period in the fall, most of the village members relocated to mountain oak groves to take part in acorn harvesting (Bean 1978; Kroeber 1976).

The use of plant resources by the Cahuilla is well documented. Plant foods harvested by

the Cahuilla included Valley oak acorns and single-leaf pinyon pine nuts. Other important plant species included bean and screw mesquite, agave, Mohave yucca, cacti, palm, chia, quail brush, yellowray goldfield, goosefoot, manzanita, catsclaw, desert lily, mariposa lily, and a number of other species such as grass seed. A number of agricultural domesticates were acquired from the Colorado River tribes including corn, bean, squash, and melon grown in limited amounts. Animal species taken included deer, bighorn sheep, pronghorn antelope, rabbit, hare, rat, quail, dove, duck, roadrunner, and a variety of rodents, reptiles, fish, and insects (Bean 1978; Kroeber 1976).

## Social Organization

The Cahuilla was not a political nation, but rather a cultural nationality with a common language. Two non-political, non-territorial patrimoieties were recognized, the Wildcats (túktem) and the Coyotes (?ístam). Lineage and kinship were memorized at a young age among the Cahuilla, providing a backdrop for political relationships. Clans were composed of three to 10 lineages; each lineage owned a village site and specific resource areas. Lineages within a clan cooperated in subsistence activities, defense, and rituals (Bean 1978; Kroeber 1976).

A system of ceremonial hierarchy operated within each lineage. The hierarchy included the lineage leader, who was responsible for leading subsistence activities, guarding the sacred bundle, and negotiating with other lineage leaders in matters concerning land use, boundary disputes, marriage arrangements, trade, warfare, and ceremonies. The ceremonial assistant to the lineage leader was responsible for organizing ceremonies. A ceremonial singer possessed and performed songs at rituals and trained assistant singers. The shaman cured illnesses through supernatural powers, controlled natural phenomena, and was the guardian of ceremonies, keeping evil spirits away. The diviner was responsible for finding lost objects, telling future events, and locating game and other food resources. Doctors were usually older women who cured various ailments and illnesses with their knowledge of medicinal herbs. Finally, certain Cahuilla specialized as traders, who ranged as far west as Santa Catalina and as far east as the Gila River (Bean 1978; Kroeber 1976).

Marriages were arranged by parents from opposite moieties. When a child was born, an alliance formed between the families, which included frequent reciprocal exchanges. The Cahuilla kinship system extended to relatives within five generations. Important economic decisions, primarily the distribution of goods, operated within this kinship system (Bean 1978; Kroeber 1976).

#### **Material Culture**

Cahuilla houses were dome-shaped or rectangular thatched structures. The home of the lineage leader was the largest, located near the ceremonial house, and situated near the best access to water. Other structures within the village included the men's sweathouse and granaries (Bean 1978; Kroeber 1976).

Cahuilla clothing, like other groups in the area, was minimal. Men typically wore a

loincloth and sandals; women wore skirts made from mesquite bark, animal skin, or tules. Babies wore mesquite bark diapers. Rabbit skin cloaks were worn in cold weather (Bean 1978; Kroeber 1976).

Hunting implements included the bow and arrow, throwing sticks, and clubs. Grinding tools used in food processing included manos, metates, and wooden mortars. The Cahuilla were known to use long, wooden grinding implements to process mesquite beans; the mortar was typically a hollowed wooden log buried in the ground. Other tools included steatite arrow shaft straighteners (Bean 1978; Kroeber 1976).

Baskets were made from rush, deer grass, and skunkbrush. Different species and leaves were chosen for different colors in the basket design. Coiled-ware baskets were either flat (for plates, trays, or winnowing), bowl-shaped (for food serving), deep, inverted, and cone-shaped (for transporting), or rounded and flat-bottomed for storing utensils and personal items (Bean 1978; Kroeber 1976).

Cahuilla pottery was made from a thin, red-colored ceramic ware that was often painted and incised. Four basic vessel types are known for the Cahuilla: small-mouthed jars, cooking pots, bowls, and dishes. Additionally, smoking pipes and flutes were fashioned from ceramic (Bean 1978; Kroeber 1976).

#### Gabrielino

The territory of the Gabrielino at the time of Spanish contact covers much of present-day Los Angeles and Orange counties. The southern extent of this culture area is bounded by Aliso Creek, the eastern extent is located east of present-day San Bernardino along the Santa Ana River, the northern extent includes the San Fernando Valley, and the western extent includes portions of the Santa Monica Mountains. The Gabrielino also occupied several Channel Islands including Santa Barbara Island, Santa Catalina Island, San Nicholas Island, and San Clemente Island. Because of their access to certain resources, including a steatite source from Santa Catalina Island, this group was among the wealthiest and most populous aboriginal groups in all of southern California. Trade of materials and resources controlled by the Gabrielino extended as far north as the San Joaquin Valley, as far east as the Colorado River, and as far south as Baja California (Bean and Smith 1978; Kroeber 1976).

#### Subsistence and Settlement

The Gabrielino lived in permanent villages and smaller resource-gathering camps occupied at various times of the year depending upon the seasonality of the resource. Larger villages were comprised of several families or clans, while smaller, seasonal camps typically housed smaller family units. The coastal area between San Pedro and Topanga Canyon was the location of primary subsistence villages, while secondary sites were located near inland sage stands, oak groves, and pine forests. Permanent villages were located along rivers and streams and in sheltered areas along the coast. As previously mentioned, the Channel Islands were also the locations of

relatively large settlements (Bean and Smith 1978; Kroeber 1976).

Resources procured along the coast and on the islands were primarily marine in nature and included tuna, swordfish, ray and shark, California sea lion, Stellar sea lion, harbor seal, northern elephant seal, sea otter, dolphin and porpoise, various waterfowl species, numerous fish species, purple sea urchin, and mollusks, such as rock scallop, California mussel, and limpet. Inland resources included oak acorn, pine nut, Mohave yucca, cacti, sage, grass nut, deer, rabbit, hare, rodent, quail, duck, and a variety of reptiles such as western pond turtle and numerous snake species (Bean and Smith 1978; Kroeber 1976).

## Social Organization

The social structure of the Gabrielino is little known; however, there appears to have been at least three social classes: 1) the elite, which included the rich, chiefs, and their immediate family; 2) a middle class, which included people of relatively high economic status or long-established lineages; and 3) a class of people that included most other individuals in the society. Villages were politically autonomous units comprised of several lineages. During times of the year when certain seasonal resources were available, the village would divide into lineage groups and move out to exploit them, returning to the village between forays (Bean and Smith 1978; Kroeber 1976).

Each lineage had its own leader, with the village chief coming from the dominant lineage. Several villages might be allied under a paramount chief. Chiefly positions were of an ascribed status, most often passed to the eldest son. Chiefly duties included providing village cohesion, leading warfare and peace negotiations with other groups, collecting tribute from the village(s) under his jurisdiction, and arbitrating disputes within the village(s). The status of the chief was legitimized by his safekeeping of the sacred bundle, a representation of the link between the material and spiritual realms and the embodiment of power (Bean and Smith 1978; Kroeber 1976).

Shamans were leaders in the spirit realm. The duties of the shaman included conducting healing and curing ceremonies, guarding the sacred bundle, locating lost items, identifying and collecting poisons for arrows, and making rain (Bean and Smith 1978; Kroeber 1976).

Marriages were made between individuals of equal social status and, in the case of powerful lineages, marriages were arranged to establish political ties between the lineages (Bean and Smith 1978; Kroeber 1976).

Men conducted the majority of the heavy labor, hunting, fishing, and trading with other groups. Women's duties included gathering and preparing plant and animal resources, and making baskets, pots, and clothing (Bean and Smith 1978; Kroeber 1976).

#### Material Culture

Gabrielino houses were domed, circular structures made of thatched vegetation. Houses varied in size and could house from one to several families. Sweathouses (semicircular, earth-covered buildings) were public structures used in male social ceremonies. Other structures included menstrual huts and a ceremonial structure called a *yuvar*, an open-air structure built near

the chief's house (Bean and Smith 1978; Kroeber 1976).

Clothing was minimal; men and children most often went naked, while women wore deerskin or bark aprons. In cold weather, deerskin, rabbit fur, or bird skin (with feathers intact) cloaks were worn. Island and coastal groups used sea otter fur for cloaks. In areas of rough terrain, yucca fiber sandals were worn. Women often used red ochre on their faces and skin for adornment or protection from the sun. Adornment items included feathers, fur, shells, and beads (Bean and Smith 1978; Kroeber 1976).

Hunting implements included wooden clubs, sinew-backed bows, slings, and throwing clubs. Maritime implements included rafts, harpoons, spears, hook and line, and nets. A variety of other tools included deer scapulae saws, bone and shell needles, bone awls, scrapers, bone or shell flakers, wedges, stone knives and drills, metates, mullers, manos, shell spoons, bark platters, and wooden paddles and bowls. Baskets were made from rush, deer grass, and skunkbush. Baskets were fashioned for hoppers, plates, trays, and winnowers for leaching, straining, and gathering. Baskets were also used for storing, preparing, and serving food, and for keeping personal and ceremonial items (Bean and Smith 1978; Kroeber 1976).

The Gabrielino had exclusive access to soapstone, or steatite, procured from Santa Catalina Island quarries. This highly prized material was used for making pipes, animal carvings, ritual objects, ornaments, and cooking utensils. The Gabrielino profited well from trading steatite since it was valued so much by groups throughout southern California (Bean and Smith 1978; Kroeber 1976).

#### Luiseño

When contacted by the Spanish in the sixteenth century, the Luiseño occupied a territory bounded on the west by the Pacific Ocean, on the east by the Peninsular Ranges mountains at San Jacinto (including Palomar Mountain to the south and Santiago Peak to the north), on the south by Agua Hedionda Lagoon, and on the north by Aliso Creek in present-day San Juan Capistrano. The Luiseño were a Takic-speaking people more closely related linguistically and ethnographically to the Cahuilla, Gabrielino, and Cupeño to the north and east rather than the Kumeyaay who occupied territory to the south. The Luiseño differed from their neighboring Takic speakers in having an extensive proliferation of social statuses, a system of ruling families that provided ethnic cohesion within the territory, a distinct worldview that stemmed from the use of datura (a hallucinogen), and an elaborate religion that included the creation of sacred sand paintings depicting the deity *Chingichngish* (Bean and Shipek 1978; Kroeber 1976).

#### Subsistence and Settlement

The Luiseño occupied sedentary villages most often located in sheltered areas in valley bottoms, along streams, or along coastal strands near mountain ranges. Villages were located near water sources to facilitate acorn leaching and in areas that offered thermal and defensive protection. Villages were composed of areas that were publicly and privately (by family) owned.

Publicly owned areas included trails, temporary campsites, hunting areas, and quarry sites. Inland groups had fishing and gathering sites along the coast that were used intensively from January to March when inland food resources were scarce. During October and November, most of the village would relocate to mountain oak groves to harvest acorns. The Luiseño remained at village sites for the remainder of the year, where food resources were within a day's travel (Bean and Shipek 1978; Kroeber 1976).

The most important food source for the Luiseño was the acorn, six different species of which were used (*Quercus californica, Quercus agrifolia, Quercus chrysolepis, Quercus dumosa, Quercus engelmannii*, and *Quercus wislizenii*). Seeds, particularly of grasses, composites, and mints, were also heavily exploited. Seed-bearing species were encouraged through controlled burns, which were conducted at least every third year. A variety of other stems, leaves, shoots, bulbs, roots, and fruits were also collected. Hunting augmented this vegetal diet. Animal species taken included deer, rabbit, hare, woodrat, ground squirrel, antelope, quail, duck, freshwater fish from mountain streams, marine mammals, and other sea creatures such as fish, crustaceans, and mollusks (particularly abalone, or *Haliotis* sp.). In addition, a variety of snakes, small birds, and rodents were eaten (Bean and Shipek 1978; Kroeber 1976).

#### Social Organization

Social groups within the Luiseño nation consisted of patrilinear families or clans, which were politically and economically autonomous. Several clans comprised a religious party, or nota, which was headed by a chief who organized ceremonies and controlled economics and warfare. The chief had assistants who specialized in particular aspects of ceremonial or environmental knowledge and who, with the chief, were part of a religion-based social group with special access to supernatural power, particularly that of *Chingichngish*. The positions of chief and assistants were hereditary, and the complexity and multiplicity of these specialists' roles likely increased in coastal and larger inland villages (Bean and Shipek 1978; Kroeber 1976; Strong 1929).

Marriages were arranged by the parents, often made to forge alliances between lineages. Useful alliances included those between groups of differing ecological niches and those that resulted in territorial expansion. Residence was patrilocal (Bean and Shipek 1978; Kroeber 1976). Women were primarily responsible for plant gathering, and men principally hunted, although at times, particularly during acorn and marine mollusk harvests, there was no division of labor. Elderly women cared for children and elderly men participated in rituals, ceremonies, and political affairs. They were also responsible for manufacturing hunting and ritual implements. Children were taught subsistence skills at the earliest age possible (Bean and Shipek 1978; Kroeber 1976).

#### Material Culture

House structures were conical, partially subterranean, and thatched with reeds, brush, or bark. Ramadas were rectangular, protected workplaces for domestic chores such as cooking. Ceremonial sweathouses were important in purification rituals; these were round and partially

subterranean thatched structures covered with a layer of mud. Another ceremonial structure was the wámkis (located in the center of the village, serving as the place of rituals), where sand paintings and other rituals associated with the *Chingichngish* religious group were performed (Bean and Shipek 1978; Kroeber 1976).

Clothing was minimal; women wore a cedar-bark and netted twine double apron and men wore a waist cord. In cold weather, cloaks or robes of rabbit fur, deerskin, or sea otter fur were worn by both sexes. Footwear included deerskin moccasins and sandals fashioned from yucca fibers. Adornments included bead necklaces and pendants made of bone, clay, stone, shell, bear claw, mica, deer hooves, and abalone shell. Men wore ear and nose piercings made from cane or bone, which were sometimes decorated with beads. Other adornments were commonly decorated with semiprecious stones including quartz, topaz, garnet, opal, opalite, agate, and jasper (Bean and Shipek 1978; Kroeber 1976).

Hunting implements included the bow and arrow. Arrows were tipped with either a carved, fire-hardened wood tip or a lithic point, usually fashioned from locally available metavolcanic material or quartz. Throwing sticks fashioned from wood were used in hunting small game, while deer head decoys were used during deer hunts. Coastal groups fashioned dugout canoes for nearshore fishing and harvested fish with seines, nets, traps, and hooks made of bone or abalone shell (Bean and Shipek 1978; Kroeber 1976).

The Luiseño had a well-developed basket industry. Baskets were used in resource gathering, food preparation, storage, and food serving. Ceramic containers were shaped by paddle and anvil and fired in shallow, open pits to be used for food storage, cooking, and serving. Other utensils included wood implements, steatite bowls, and ground stone manos, metates, mortars, and pestles (Bean and Shipek 1978; Kroeber 1976). Additional tools such as knives, scrapers, choppers, awls, and drills were also used. Shamanistic items include soapstone or clay smoking pipes and crystals made of quartz or tourmaline (Bean and Shipek 1978; Kroeber 1976).

#### Ethnohistoric Period (1769 to Present)

European exploration along the California coast began in 1542 with the landing of Juan Rodriguez Cabrillo and his men at San Diego Bay. Sixty years after the Cabrillo expeditions, an expedition under Sebastian Viscaíno made an extensive and thorough exploration of the Pacific coast. Although the voyage did not extend beyond the northern limits of the Cabrillo track, Viscaíno had the most lasting effect on the nomenclature of the coast. Many of the names he gave to various locations have survived, whereas practically every one of the names given by Cabrillo has faded from use. For instance, Cabrillo gave the name "San Miguel" to the first port he stopped at in what is now the United States; 60 years later, Viscaíno changed it to "San Diego" (Rolle 1969). The early European voyages observed Native Americans living in villages along the coast but did not make any substantial, long-lasting impact. At the time of contact, the Luiseño population was estimated to have ranged from 4,000 to as many as 10,000 individuals (Bean and Shipek 1978; Kroeber 1976).

#### 3.2.2 Historic Period

The historic background of the project began with the Spanish colonization of Alta California. The first Spanish colonizing expedition reached Southern California in 1769 with the intention of converting and civilizing the indigenous populations, as well as expanding the knowledge of and access to new resources in the region (Brigandi 1998). In the late eighteenth century, the San Gabriel (Los Angeles County), San Juan Capistrano (Orange County), and San Luis Rey (San Diego County) missions began colonizing Southern California and gradually expanded their use of the interior valley (into what is now western Riverside County) for raising grain and cattle to support the missions (Riverside County n.d.). The San Gabriel Mission claimed lands in what is now Jurupa, Riverside, San Jacinto, and the San Gorgonio Pass, while the San Luis Rey Mission claimed land in what is now Lake Elsinore, Temecula, and Murrieta (American Local History Network: Riverside County 1998). The indigenous groups who occupied these lands were recruited by missionaries, converted, and put to work in the missions (Pourade 1964). Throughout this period, the Native American populations were decimated by introduced diseases, a drastic shift in diet resulting in poor nutrition, and social conflicts due to the introduction of an entirely new social order (Cook 1937).

In the mid to late 1770s, Juan Bautista de Anza passed through much of Riverside County while searching for an overland route from Sonora, Mexico to San Gabriel and Los Angeles, and described fertile valleys, lakes, and sub-desert areas (American Local History Network: Riverside County 1998; Riverside County n.d.). In 1797, Father Presidente Lausen, Father Norberto de Santiago, and Corporal Pedro Lisalde led an expedition from Mission San Juan Capistrano through southwestern Riverside County in search of a new mission site before constructing Mission San Luis Rey in northern San Diego County (Brigandi 1998).

While no missions were ever built in what would become Riverside County (American Local History Network: Riverside County 1998), many mission outposts, or *asistencias*, were established in the early years of the nineteenth century to extend the missions' influence to the backcountry (Brigandi 1998). Two outposts that were located in Riverside County include San Jacinto and Temecula.

Mexico gained independence in 1822 and desecularized the missions in 1832, signifying the end of the Mission Period (Brigandi 1998; Riverside County n.d.). By this time, the missions owned some of the best and most fertile land in Southern California. In order for California to develop, the land would have to be made productive enough to turn a profit (Brigandi 1998). The new government began distributing the vast mission holdings to wealthy and politically connected Mexican citizens. The "grants" were called "ranchos," of which Jurupa, El Rincon, La Sierra, El Sobrante de San Jacinto, La Laguna (Lake Elsinore), Santa Rosa, Temecula, Pauba, San Jacinto Nuevo y Potrero, and San Jacinto Viejo were located in present-day Riverside County. Many of these ranchos have lent their names to modern-day locales (American Local History Network: Riverside County 1998). The first grant in present-day Riverside County was Rancho Jurupa, given to Juan Bandini in 1838. The project is located within this grant. The ranchos included in

the grant were all located in the valley environments typical of western Riverside County.

The treatment of Native Americans grew worse during the Rancho Period. Most of the Native Americans were forced off of the now privately-owned ranchos or put to work on the rancho, most often as slave labor. In light of the brutal ranchos, the degree to which Native Americans had become dependent on the mission system is evident when, in 1838, a group of Native Americans from the San Luis Rey Mission petitioned government officials in San Diego to relieve suffering at the hands of the rancheros:

We have suffered incalculable losses, for some of which we are in part to be blamed for because many of us have abandoned the Mission ... We plead and beseech you ... to grant us a Rev. Father for this place. We have been accustomed to the Rev. Fathers and to their manner of managing the duties. We labored under their intelligent directions, and we were obedient to the Fathers according to the regulations, because we considered it as good for us. (Brigandi 1998:21)

Native American culture had been disrupted to the point where they could no longer rely upon prehistoric subsistence and social patterns. Not only does this illustrate how dependent the Native Americans had become upon the missionaries, but it also indicates a marked contrast in the way the Spanish treated the Native Americans compared to the Mexican and United States ranchers. Spanish colonialism (as shown by the missions) is based upon utilizing human resources while integrating them into their society. The ranchers, both Mexican and American, did not accept Native Americans into their social order and used them specifically for the extraction of labor, resources, and profit. Rather than being incorporated, they were either subjugated or exterminated (Cook 1976).

In 1846, war erupted between Mexico and the United States. In 1848, with the signing of the Treaty of Guadalupe Hidalgo, the region was annexed as a territory of the United States, and in 1850, California became a state. These events generated a steady flow of settlers into the area, including gold miners, entrepreneurs, health-seekers, speculators, politicians, adventurers, seekers of religious freedom, and individuals desiring to create utopian colonies.

In early 1852, the Native Americans of southern Riverside County, including the Luiseño and the Cahuilla, thought they had signed a treaty resulting in their ownership of all lands from Temecula to Aguanga east to the desert, including the San Jacinto Valley and the San Gorgonio Pass. The Temecula Treaty also included food and clothing provisions for the Native Americans. However, Congress never ratified the treaties, and the promise of one large reservation was rescinded (Brigandi 1998).

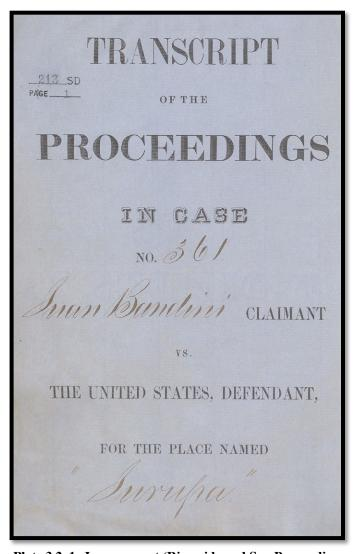


Plate 3.2–1: Jurupa grant (Riverside and San Bernardino counties, California); Juan Bandini, claimant; Case No. 213, Southern District, 1838 to 1879. (Photo courtesy of the University of California at Berkeley)

In 1852, following the law set forth in the Land Act of 1851, Juan Bandini filed a claim for a major portion of his original grant. This claim was confirmed in 1855 by the United States Within a few years, District Court. Bandini divided his claim into two parts and sold them to two prominent Yankeeturned-ranchéros. As a result, after the annexation of Alta California by the United States in 1846, the original land grant was confirmed as two separate entities: the 6,750-acre Rancho Jurupa (Rubidoux) and the 25,519-acre Rancho Jurupa (Stearns). The current project is within Rancho Jurupa (Rubidoux), which was confirmed to the heirs of Louis Rubidoux in 1872.

In 1857, Juan Bandini sold his portion of the Jurupa land grant to his son-in-law, Abel Stearns (Elliott 1965).

With the completion of the transcontinental railroad in 1869, land speculators, developers, and colonists began to invest in Southern California. The first colony in what was to become Riverside County was Riverside itself. Judge John Wesley North, an abolitionist from Tennessee, brought a group of

associates and co-investors out to Southern California and founded Riverside on part of the Jurupa Rancho. A few years after, the navel orange was planted and found to be such a success that it quickly became the agricultural staple of the region. (American Local History Network: Riverside County 1998).

By the late 1880s and early 1890s, there was growing discontent between Riverside and San Bernardino, its neighbor 10 miles to the north, due to differences in opinion concerning religion, morality, the Civil War, politics, and fierce competition to attract settlers. After a series of instances in which charges were claimed about unfair use of tax monies to the benefit of the City of San Bernardino only, several people from Riverside decided to investigate the possibility of a new county. In May 1893, voters living within portions of San Bernardino County (to the

north) and San Diego County (to the south) approved the formation of Riverside County. Early business opportunities were linked to the agriculture industry, but commerce, construction, manufacturing, transportation, and tourism also provided a healthy local economy. By the time of Riverside County's formation, Riverside had grown to become the wealthiest city per capita in the country due to the successful cultivation of the navel orange (American Local History Network: Riverside County 1998; Riverside County n.d.).

## City of Jurupa Valley

Originally part of the Rancho Jurupa land grant in 1838, the City of Jurupa Valley was recently incorporated in 2011 and includes portions of Mira Loma, Pedley, Glen Avon, Sky Country, Indian Hills, Rubidoux, Belltown, Jurupa, Jurupa Hills, and Sunnyslope. Before the incorporation, the project was located within the Rubidoux Community Services District (Gunther 1984).

In 1870, the Southern California Colony Association founded the town of Riverside on land purchased from both of these ranchos (today's downtown "Mile Square" area). Over the next few years, two other colonies were formed in the Arlington-La Sierra area. The three separate enterprises eventually merged in 1875, and the city of Riverside was incorporated in 1883. During the 1870s and 1880s, amid a land boom that swept through southern California, the young community of Riverside grew rapidly. The most important boost to Riverside's early prosperity came with the introduction of the navel orange in the mid-1870s. Its instant success in Riverside led to the spread of citrus cultivation throughout southern California and propelled Riverside to the forefront of the citrus industry. The growing citrus industry necessitated the need for better irrigation and in the 1890s the West Riverside Jurupa Canal, which is located on parcels that run between the current project parcels, was constructed. The canal was the first to deliver water onto the higher Jurupa Plain to the west and was constructed during general development of the area along with multiple other canals and irrigation ditches (Auck 2009).

In the 1880s, attempts were made to establish a town of West Riverside in the Rubidoux area. Speculators F.C. Howes and G.A. Fudicker believed that the Southern Pacific Railroad was going to develop a track down the west side of the Santa Ana River (Gunther 1984). The track was never constructed. Although the West Riverside Post Office did open in 1893, the town site never grew to original expectations and throughout the late nineteenth and twentieth centuries, West Riverside's development was tied to neighboring Riverside.

The Rubidoux Community Services District was "established in 1952 on part of what had been Louis Robidoux's Jurupa Rancho but had been called West Riverside since 1887 ... the name of the district is the locally accepted spelling of Louis Robidoux's last name" (Gunther 1984).

Landmark No. 102, which consists of the previous location of Rubidoux's house (demolished in 1920) at what is now the 5500 block of Mission Boulevard in Rubidoux reads:

In 1844, Louis Rubidoux arrives in California with his family and, shortly thereafter, purchased the Jurupa Rancho. He became one of the most prosperous stock raisers in southern California, and also plated orchards and vineyards, raised grain, built the first grist mill in the area, and operated a winery.

Gunther (1984), however, clarifies that:

Louis Robidoux did not, as cited for Landmark No. 102 acquire Rancho Jurupa in its entirety, but only 6,749.99 acres out of the total land grant of 32,259.16 acres. His portion of Rancho Jurupa straddled the Santa Ana River, including the present community of Rubidoux and a good part of downtown Riverside. He acquired his acreage in two parts: half from Benjamin "Benito" Wilson on May 8, 1848, and half from Isaac "Julian" Williams on December 13, 1849. With the latter purchase Williams specified that it included "the house and corrals now existing thereon."

The area previously called Mira Loma to the south of Rubidoux is separated from the town of Riverside by the Santa Ana River, which flows directly south of the project. The area was originally called Cucamonga Valley, or Union, before being given the official name of Stalder with the United States Post Office in 1896. Arnold J. Stalder was the first postmaster for the region and ran the postal office out of his home. Circa 1900, the Los Angeles and Salt Lake Railroad (now Union Pacific) added a line through the valley. A train station was built at the intersection of the railway line and Etiwanda Avenue. The station was also named Stalder (Gunther 1984).

In 1908, Stalder and its train station were renamed to Wineville after a train wreck resulting from a train order, which confused Stalder with Streeter (another train station between Stalder and Riverside). The name of Wineville was chosen due to the hundreds of acres of grapes cultivated on the land and the new construction of the Riverside Vineyard Company winery. Arnold Stalder and his brother Frederick were said to have owned 8,000 acres of land encompassing Wineville, Corona, Arlington, and West Riverside before selling it off in 1920. The land was used for dry farming until the sale (Gunther 1984).

In 1928, Wineville was brought into the national spotlight when Gordon Stewart Northcott and his mother, Louise Northcott, were tried and convicted for the mass "chicken-coop murders" committed on the Northcott farm on Wineville Avenue. To avoid the negative publicity, citizens changed the name of the post office to Mira Loma on November 1, 1930 (Gunther 1984).

#### 3.3 Applicable Regulations

Resource importance is assigned to districts, sites, buildings, structures, and objects that possess exceptional value or quality illustrating or interpreting the heritage of Riverside County in history, architecture, archaeology, engineering, and culture. A number of criteria are used in demonstrating resource importance. Specifically, criteria outlined in CEQA provide the guidance

for making such a determination. The following sections detail CEQA criteria that a resource must meet in order to be determined important.

### 3.3.1 California Environmental Quality Act (CEQA)

According to the CEQA (§15064.5a), the term "historical resource" includes the following:

- 1) A resource listed in or determined to be eligible by the State Historical Resources Commission for listing in the California Register of Historical Resources (Pub. Res. Code SS5024.1, Title 14 CCR. Section 4850 et seq.).
- A resource included in a local register of historical resources, as defined in Section 5020.1(k) of the Public Resources Code, or identified as significant in an historical resource survey meeting the requirements of Section 5024.1(g) of the Public Resources Code, shall be presumed to be historically or culturally significant. Public agencies must treat any such resource as significant unless the preponderance of evidence demonstrates that it is not historically or culturally significant.
- Any object, building, structure, site, area, place, record, or manuscript which a lead agency determines to be historically significant or significant in the architectural, engineering, scientific, economic, agricultural, educational, social, political, military, or cultural annals of California may be considered to be an historical resource, provided the lead agency's determination is supported by substantial evidence in light of the whole record. Generally, a resource shall be considered by the lead agency to be "historically significant" if the resource meets the criteria for listing on the California Register of Historical Resources (Pub. Res. Code SS5024.1, Title 14, Section 4852) including the following:
  - a) Is associated with events that have made a significant contribution to the broad patterns of California's history and cultural heritage;
  - b) Is associated with the lives of persons important in our past;
  - c) Embodies the distinctive characteristics of a type, period, region, or method of construction, or represents the work of an important creative individual, or possesses high artistic values; or
  - d) Has yielded, or may be likely to yield, information important in prehistory or history.
- 4) The fact that a resource is not listed in, or determined eligible for listing in the California Register of Historical Resources, not included in a local register of historical resources (pursuant to Section 5020.1(k) of the Public Resources Code), or identified in an historical resources survey (meeting the criteria in Section 5024.1(g) of the Public Resources Code) does not preclude a lead agency from determining that the resource may be an historical resource as defined in Public

Resources Code Section 5020.1(j) or 5024.1.

According to the CEQA (§15064.5b), a project with an effect that may cause a substantial adverse change in the significance of an historical resource is a project that may have a significant effect on the environment. The CEQA defines a substantial adverse change as:

- 1) Substantial adverse change in the significance of an historical resource means physical demolition, destruction, relocation, or alteration of the resource or its immediate surroundings such that the significance of an historical resource would be materially impaired.
- 2) The significance of an historical resource is materially impaired when a project:
  - a) Demolishes or materially alters in an adverse manner those physical characteristics of an historical resource that convey its historical significance and that justify its inclusion in, or eligibility for, inclusion in the California Register of Historical Resources;
  - b) Demolishes or materially alters in an adverse manner those physical characteristics that account for its inclusion in a local register of historical resources pursuant to Section 5020.1(k) of the Public Resources Code or its identification in an historical resources survey meeting the requirements of Section 5024.1(g) of the Public Resources Code, unless the public agency reviewing the effects of the project establishes by a preponderance of evidence that the resource is not historically or culturally significant;
  - c) Demolishes or materially alters in an adverse manner those physical characteristics of an historical resource that convey its historical significance and that justify its eligibility for inclusion in the California Register of Historical Resources as determined by a lead agency for purposes of the CEQA.

Section 15064.5(c) of the CEQA applies to effects on archaeological sites and contains the following additional provisions regarding archaeological sites:

- 1. When a project will impact an archaeological site, a lead agency shall first determine whether the site is an historical resource, as defined in subsection (a).
- 2. If a lead agency determines that the archaeological site is an historical resource, it shall refer to the provisions of Section 21084.1 of the Public Resources Code, Section 15126.4 of the Guidelines, and the limits contained in Section 21083.2 of the Public Resources Code do not apply.
- 3. If an archaeological site does not meet the criteria defined in subsection (a), but

does meet the definition of a unique archaeological resource in Section 21803.2 of the Public Resources Code, the site shall be treated in accordance with the provisions of Section 21083.2. The time and cost limitations described in Public Resources Code Section 21083.2 (c-f) do not apply to surveys and site evaluation activities intended to determine whether the project location contains unique archaeological resources.

4. If an archaeological resource is neither a unique archaeological nor historical resource, the effects of the project on those resources shall not be considered a significant effect on the environment. It shall be sufficient that both the resource and the effect on it are noted in the Initial Study or EIR, if one is prepared to address impacts on other resources, but they need not be considered further in the CEQA process.

Section 15064.5 (d) & (e) contain additional provisions regarding human remains. Regarding Native American human remains, paragraph (d) provides:

- (d) When an initial study identifies the existence of, or the probable likelihood of Native American human remains within the project, a lead agency shall work with the appropriate Native Americans as identified by the Native American Heritage Commission as provided in Public Resources Code SS5097.98. The applicant may develop an agreement for treating or disposing of, with appropriate dignity, the human remains and any items associated with Native American burials with the appropriate Native Americans as identified by the Native American Heritage Commission. Action implementing such an agreement is exempt from:
  - 1) The general prohibition on disinterring, disturbing, or removing human remains from any location other than a dedicated cemetery (Health and Safety Code Section 7050.5)
  - 2) The requirement of the CEQA and the Coastal Act.

### 3.4 Research Design

The primary goal of the research design is to attempt to understand the way in which humans have used the land and resources within the project through time, as well as to aid in the determination of resource significance. For the current project, the study area under investigation is the western portion of Riverside County and the southwest corner of the City of Jurupa Valley. The scope of work for the archaeological program conducted for the Rubidoux Commerce Center Project included the survey of an approximately 81-acre area. Given the area involved in this Phase I survey, the research design for this project was limited and general in nature. Since the main objective of the investigation was to identify the presence of and potential impacts to cultural resources, the goal here is not necessarily to answer wide-reaching theories regarding the

development of early Southern California, but to investigate the role and importance of the identified resources. Nevertheless, the assessment of the significance of a resource must take into consideration a variety of characteristics, as well as the ability of the resource to address regional research topics and issues.

Although survey level investigations are limited in terms of the amount of information available, several specific research questions were developed that could be used to guide the initial investigations of any observed cultural resources. The following research questions take into account the small size and location of the project discussed above.

## Research Questions

- Can located cultural resources be situated with a specific time period, population, or individual?
- Do the types of located cultural resources allow a site activity/function to be determined from a preliminary investigation? What are the site activities? What is the site function? What resources were exploited?
- How do the located sites compare to others reported from different surveys conducted in the area?
- How do the located sites fit existing models of settlement and subsistence for valley environments of the region?

#### Data Needs

At the survey level, the principle research objective is a generalized investigation of changing settlement patterns in both the prehistoric and historic periods within the study area. The overall goal is to understand settlement and resource procurement patterns of the project occupants. Therefore, adequate information on site function, context, and chronology from an archaeological perspective is essential for the investigation. The fieldwork and archival research was undertaken with these primary research goals in mind:

- 1) To identify cultural resources occurring within the project;
- 2) To determine, if possible, site type and function, context of the deposit, and chronological placement of each cultural resource identified;
- 3) To place each cultural resource identified within a regional perspective; and
- 4) To provide recommendations for the treatment of each of the cultural resources identified.

## 4.0 METHODOLOGY

The cultural resources assessment conducted for the Rubidoux Commerce Center Project consisted of a reconnaissance of the property by qualified archaeologists and an institutional records search. This archaeological study conformed to the City of Jurupa Valley Guidelines, and the statutory requirements of CEQA were followed in evaluating potential impacts.

#### 4.1 Field Methodology

The cultural resources survey of the project was conducted on January 28, 2020. The survey of the approximately 81-acre property was an intensive pedestrian reconnaissance consisting of a series of parallel transects, spaced at approximately 10-meter intervals, which covered all areas of the project. Project constraints included limited visibility in some areas associated with dense ground cover of inland sage scrub and non-native grasses. However, sufficient areas of clear ground or minimal ground cover were present throughout the property to provide a satisfactory level of coverage for the survey. No additional constraints were encountered. Digital photographs were taken to document project conditions during the survey (see Section 5.2).

#### 4.2 Records Search

The records search conducted by the EIC at UCR was reviewed for an area of one mile surrounding the project in order to determine the presence of any previously recorded cultural resources. Results of the records search are provided in Appendix B and discussed in Section 5.1. The EIC also provided the standard review of the NRHP and the Office of Historic Preservation Historic Property Directory. Land Patent records held by the Bureau of Land Management (BLM) and accessible through the BLM Government Land Office (GLO) website were also reviewed for pertinent project information. In addition, the BFSA research library was also consulted for any relevant historical information.

#### 4.3 Report Preparation and Recordation

This report contains information regarding previous studies, statutory requirements for the project, and a brief description of the setting, research methods employed, and the overall results of the monitoring program and significance evaluation. The report includes all appropriate illustrations and tabular information needed to make a complete and comprehensive presentation of these activities, including the methodologies employed and the personnel involved. A copy of this report will be placed at the EIC at UCR. Any newly recorded sites or sites requiring updated information will be recorded on the appropriate Department of Parks and Recreation (DPR) forms which will be filed with the EIC.

#### 4.4 Native American Consultation

BFSA requested a review of the Sacred Lands File by the NAHC. The results of the search were positive, but no additional details were provided by the NAHC regarding the positive results. Results of the review are provided in Appendix C and discussed in Section 5.1. In accordance with the recommendations of the NAHC, BFSA specifically contacted the Gabrieleno Band of Mission Indians – Kizh Nation as directed by the NAHC, as well as all Native American consultants listed in the NAHC response letter. Three responses have been received and can be found in Appendix C.

## 5.0 REPORT OF FINDINGS

#### 5.1 Results of the Institutional Records Searches

An archaeological records search for the project and the surrounding area within a one-mile radius was conducted by BFSA at the EIC at UCR. The search results identified 76 cultural resources within one mile of the project (Table 5.1–1), none of which are located within the project. However, two resources, RIV-3499H (a historic water conveyance system with an associated trash scatter) and P-33-024777 (a historic isolated artifact), are mapped adjacent to, but outside of, the western boundary of the project (discussed in Section 5.2, below). An additional two resources, RIV-5044H (a segment of the historic West Riverside Jurupa Canal) and RIV-7325 (a spur of the historic Union Pacific Railroad), run between the eastern and western parcels that comprise the project (discussed in Section 5.2, below).

Of the remaining resources, the majority (N=43) are historic, and include three historic reservoir sites; two historic power transmission lines with associated utility poles; 21 single-family residences; one historic commercial building; one residential property consisting of two singlefamily residences and a multi-family residence; one single-family residence with associated structure pads; one historic foundation and stacked rock features; one historic foundation with associated building remains and concrete swimming pool; three historic trash scatters; one historic cave/mine; one historic borrow pit; one isolated water tank; the historic Riverside Cement Company (California Point of Historical Interest [CHPI] No. RIV-047); the historic Jurupa Ditch; the historic Emerald Meadows horse ranch; and three historic isolates. Twenty-seven of the resources are prehistoric, and include 15 prehistoric bedrock milling feature sites; five prehistoric possible rock shelters, two of which have associated ceramic scatters, one of which has an associated lithic scatter, one of which contains a possible prehistoric hearth feature, and one of which has no associated artifacts or features; and seven prehistoric isolated artifacts. The remaining two sites are multicomponent, consisting of both prehistoric and historic artifacts, and include one prehistoric bedrock milling feature site with a historic isolated artifact and one prehistoric rock shelter complex with historic rock art.

<u>Table 5.1–1</u>
Cultural Resources Located Within One Mile of the Project

Site(s)	Description
RIV-3492, RIV-3493, RIV-3496,	
RIV-3497, RIV-3498, RIV-12,201,	
RIV-12,259, RIV-12,260, RIV-12,261,	Prehistoric bedrock milling feature site
RIV-12,262, RIV-12,264, RIV-12,265,	
RIV-12,266, RIV-12,301, and RIV-12,302	
RIV-12,257	Prehistoric (possible) rock shelter(s)

Site(s)	Description		
RIV-12,254 and RIV-12,256	Prehistoric rock shelters with ceramic scatter		
RIV-12,252	Prehistoric possible rock shelter and lithic scatter		
RIV-12,258	Prehistoric possible rock shelter with a possible hearth feature		
P-33-012322*, P-33-024771, P-33-024772, RIV-12,281, P-33-024774, RIV-12,283, and P-33-024815	Prehistoric isolate		
RIV-12,253	Multi-component site with a prehistoric rock shelter complex and historic rock art		
RIV-12,304/H	Multi-component site with prehistoric bedrock milling feature and historic isolate		
RIV-3499H	Historic water conveyance system and trash scatter		
RIV-5042H	Historic reservoir and concrete-lined canal		
RIV-5043H	Historic reservoir and two headgates with		
KIV-3043H	associated artifact scatter		
RIV-12,319	Historic reservoir, outbuildings, and utility poles		
RIV-5044H	Portion of historic West Riverside Jurupa Canal		
RIV-5513H	Segment of the historic Jurupa Ditch		
RIV-7324H and P-33-016681	Historic transmission line and towers		
RIV-7325	Historic Union Pacific Railroad spur		
P-33-007410, P-33-011193, P-33-011747,			
P-33-011748, P-33-011749, P-33-011751,			
P-33-014329, P-33-014330, P-33-014331,			
P-33-014332, P-33-014333, P-33-014334,	Historic single-family residence		
P-33-014335, P-33-014336, P-33-014338,			
P-33-014339, P-33-014340, P-33-014341,			
P-33-014342, P-33-014345, and P-33-014346	77		
P-33-009684	Historic Riverside Cement Company (CHPI No. RIV-047)		
P-33-011750	Historic commercial building		
P-33-014344	Historic Emerald Meadows horse ranch		
P-33-014347	Historic single-family residences and multi- family property		
RIV-9105H	Historic single-family residence and associated structure pads		
RIV-12,187	Historic foundation and stacked rock features		
RIV-12,255	Historic cave/mine		
RIV-12,267, RIV-12,268, and RIV-12,289	Historic refuse scatter		
RIV-12,269	Historic borrow pit		
RIV-12,305H	Historic foundation, building remains, and		

Site(s)	Description
	concrete-lined swimming pool
P-33-024768	Historic isolated water tank
P-33-024770, P-33-024776, P-33-024777, and P-33-028834	Historic isolate

<sup>\*</sup>Recorded in 1988; not relocated in 2015

The results of the EIC records search also indicate that 50 previous cultural resources studies have been conducted within one mile of the subject property, seven of which (Lerch 1982; Parr 1988; Drover 1988; Freeman and Van Horn 1988; Irish et al. 2003; Tang et al. 2005; Sanka and Irish 2016) include portions of the project. No cultural resources were identified within the project as a result of any of these studies.

For the current project, the EIC reviewed the following historic sources:

- The NRHP Index
- The Office of Historic Preservation, Archaeological Determinations of Eligibility
- The Office of Historic Preservation, Built Environment Resources Directory (BERD), formerly Directory of Properties in the Historic Property Data File
- The 30' USGS San Bernardino topographic map (1901)

These sources did not indicate the presence of cultural resources within the project. The nearest recorded resources were identified as historic structures or features associated with the farming community along the north bank of the Santa Ana River. The complete records search results are provided in Appendix B.

A request for a Sacred Lands File search was sent to the NAHC. The search results were positive (Appendix C); however, no additional information was provided regarding the positive results. BFSA specifically contacted the Gabrieleno Band of Mission Indians – Kizh Nation as directed by the NAHC. In addition, the positive results were provided in letters distributed to additional identified interested Native American tribes in the vicinity of the project. As of the date of this report, BFSA has received three responses. The Agua Caliente Band of Cahuilla Indians indicated that the project is outside of their Traditional Use Area and deferred to tribes more local to the area. The Morongo Band of Mission Indians stated that they had no additional comments to provide at this time, but may provide other information to the lead agency during the Assembly Bill 52 consultation process. The San Manuel Band of Mission Indians stated that, while they are generally concerned about the area in which the current project is located, the subject property has been disturbed in the past, although the exact depth of the disturbance is unknown; as such, they requested information to be included within the cultural report concerning the geomorphology and land use history of the subject property. All correspondence may be found within Appendix C.

#### **5.2** Results of the Field Survey

The cultural resources survey took place on January 28, 2020. The survey was directed by Brian F. Smith with assistance from Andrew Garrison and Clarence Hoff. The survey of the property was an intensive reconnaissance consisting of a series of parallel survey transects, spaced at approximately 10-meter intervals, which covered all areas of the project. The entire property was accessible and approximately 60 percent of the ground surface was visible, depending on vegetation growth. The property was characterized primarily by a flat floodplain area bounded on the west and northwest by foothills that have been heavily impacted by mining activities. Although bedrock outcrops were observed during the survey, all boulders appeared to have been pushed from their original locations by mining activities, and no milling surfaces or cupules were observed. Vegetation within the project was minimal consisting primarily of non-native weeds and grasses and areas of inland sage scrub.

The pedestrian survey indicated that the majority of the project had been impacted by mining activities in the western and northwestern portions and disking activities in the flat areas. In addition, the parcel located at the southwest corner of Avalon Street and 26<sup>th</sup> Street (APN 178-080-009) was previously disturbed by the construction of the church complex and parking lot in 1990. This characterization of the property as surficially disturbed is relevant to the consideration of cultural resources on the property.

Previously recorded historic resources RIV-5044H (a segment of the historic West Riverside Canal) and RIV-7325 (a spur of the historic Union Pacific Railroad) are located on separate parcels that run from north to south between the eastern and western portions of the property. Despite their proximity to the project, they are not included as part of the development and will not be impacted. Further, both previously recorded resources were identified during the survey and confirmed to be outside of the impact area. Regardless, both were previously evaluated as ineligible for inclusion in the NRHP and CRHR based upon a lack of integrity (Adams 2018; Auck 2009).

Previously recorded historic resources RIV-3499H (a historic water conveyance system with an associated trash scatter) and P-33-024777 (a historic isolated artifact) are mapped adjacent to, but outside of, the western boundary of the project. Despite their proximity to the project, they are not included as part of the development. Both previously recorded resources were confirmed to be outside of the subject property. Regardless, RIV-3499H was previously evaluated "as not significant in 1988" and "did not qualify as a historical resource pursuant to CEQA" in 2005 (Sanka 2016). The identified isolate, P-33-024777, and isolates in general, are not considered significant resources.

Photographs were taken to document project conditions at the time of the survey (Plates 5.2–1 through 5.2–4). The survey did not result in the identification of any prehistoric cultural resources. The potential for buried deposits may be considered low based on the lack of identified resources and previous impacts to the property.



Plate 5.2–1: Overview of the northwest portion of the project, facing north.



Plate 5.2–2: Overview of the southwest portion of the project, facing north.



Plate 5.2–3: Overview of the project showing the alignments of RIV-5044H and RIV-7325 between the project parcels, facing south.



Plate 5.2–4: Overview of the three modern buildings located at the southwest corner of Avalon Street and  $26^{th}$  Street, facing east.

### 6.0 **RECOMMENDATIONS**

The Phase I cultural resources survey of the Rubidoux Commerce Center Project did not identify any cultural resources within the project area, nor were any archaeological sites recorded within the property on the record search results from the EIC. The records search indicated that there had been seven previous surveys involving the current project area and the results were also negative (Lerch 1982; Parr 1988; Drover 1988; Freeman and Van Horn 1988; Irish et al. 2003; Tang et al. 2005; Sanka and Irish 2016). BFSA surveyors successfully relocated sites RIV-5044H and RIV-7352, both of which are located on parcels adjacent to the project, and confirmed that sites RIV-3499H and P-33-024777 are located outside of the subject property and will not be impacted by project. Further, all four resources were previously evaluated as not significant, and as such, no direct or indirect adverse impacts to significant cultural resources will occur as a result of the project.

The archaeological study was completed in accordance with City of Jurupa Valley report guidelines and CEQA significance evaluation criteria. No potential impacts to cultural resources are associated with the proposed development of the project. Based upon the unobstructed ground surface and areas of exposed excavations associated with the prior mining operations, there does not appear to be any potential to encounter archaeological deposits within the project. Therefore, since no resources have been identified within the property and there does not appear to be any potential to encounter buried deposits, mitigation measures will not be required for the development of the property.

### 7.0 <u>CERTIFICATION</u>

I hereby certify that the statements furnished above and in the attached exhibits present the data and information required for this archaeological report, and that the facts, statements, and information presented are true and correct to the best of my knowledge and belief, and have been compiled in accordance with CEQA criteria as defined in Section 15064.5.

ian F. Smith July 21, 2021

Principal Investigator

#### 8.0 REFERENCES CITED

#### Adams, Jeremy

2018 Site Form Update for CA-RIV-7325. On file at the Eastern Information Center at the University of California at Riverside, Riverside, California.

#### American Local History Network: Riverside County, California

American Local History Network's Page for Riverside County, California. Electronic Document, http://www.usgennet.org/usa/ca/county/riverside/, accessed 3/28/06.

#### Auck, Jessica J.

2009 Site Form Update for CA-RIV-5044H. On file at the Eastern Information Center at the University of California at Riverside, Riverside, California.

#### Bada, Jeffrey L., Roy A. Schroeder, and George F. Carter

1974 New Evidence for the Antiquity of Man in America Deduced from Aspartic Acid Racemization. *Science* 184:791-793.

#### Bean, Lowell John

1978 Cahuilla. In *California*, edited by Robert F. Heizer, pp. 575-587. Handbook of North American Indians, Vol. 8. William C. Sturtevant, general editor, Smithsonian Institution, Washington, D.C.

#### Bean, Lowell John and Charles R. Smith

1978 Gabrielino. In *Handbook of North American Indians*, Vol 8. California, edited by Robert F. Heizer. Smithsonian Institution, Washington, D. C.

#### Bean, Lowell John and Florence C. Shipek

1978 Luiseño. In *California*, edited by Robert F. Heizer, pp. 550-563. Handbook of North American Indians, Vol. 8. William C. Sturtevant, general editor, Smithsonian Institution, Washington, D.C.

#### Brigandi, Phil

1998 Temecula: at the Crossroads of History. Heritage Media Corporation, Encinitas, California.

#### Byrd, Brian F.

1998 Harvesting the Littoral Landscape During the Late Holocene: New Perspectives from Northern San Diego County. *Journal of California and Great Basin Anthropology* 20(2):195-218.

#### Carter, George F.

1957 Pleistocene Man at San Diego. The Johns Hopkins Press, Baltimore, Maryland.

1980 Earlier Than You Think: A Personal View of Man in America. Texas A&M University Press, College Station, Texas.

#### Cook, Sherburne Friend

- 1937 The Extent and Significance of Disease Among the Indians of Baja California, 1697-1773. *Ibero-Americana* (Volume 12). University of California Press, Berkeley, California.
- 1976 The Conflict Between the California Indian and White Civilization. University of California Press, Berkeley and Los Angeles, California.

#### Drover, C.E.

1988 An Archaeological Assessment of Assessor Parcel Number 178-120-001; 178-070-006; 007, Jurupa, California. Unpublished report on file at the Eastern Information Center at the University of California at Riverside, Riverside, California.

#### Elliott, Wallace W.

1965 History of San Bernardino and San Diego Counties with Illustrations. Riverside Museum Press, Riverside, California. Originally published 1883, W.W. Elliott, San Francisco, California.

### Erlandson, Jon M. and Roger H. Colten (editors)

1991 An Archaeological Context for Archaeological Sites on the California Coast. In *Hunter-Gatherers of Early Holocene Coastal California*, edited by Jon M. Erlandson and Roger H. Colten. Perspectives in California Archaeology, Volume 1, Institute of Archaeology, University of California, Los Angeles.

#### Fagan, Brian M.

1991 Ancient North America: The Archaeology of a Continent. Thames and Hudson, London.

#### Freeman, T.A. and D.M. Van Horn

1988 Archaeological Survey Report: Cultural Resource Assessment of 34.6 Acres of La Rancheria Esplendida in Jurupa, Riverside County, California. Archaeological Associates, LTD. Unpublished report on file at the Eastern Information Center at the University of California at Riverside, Riverside, California.

#### Gallegos, Dennis R.

- 1987 A Review and Synthesis of Environmental and Cultural Material for the Batiquitos Lagoon Region. In *San Dieguito-La Jolla: Chronology and Controversy*. Editor. San Diego County Archaeological Society Research Paper No. 1.
- 1992 Patterns and Implications of Coastal Settlement in San Diego County: 9000 to 1300 Years Ago. In *Essays on the Prehistory of Maritime California*, edited by Terry Jones.

Center for Archaeological Research, Davis, California.

#### Gallegos, Dennis R. and Carolyn E. Kyle

1988 Five Thousand Years of Maritime Subsistence at Ballast Point Prehistoric Site SDI-48 (W-164) San Diego, California. Report on file at the South Coastal Information Center, San Diego State University.

#### Gunther, Jane Davies

1984 Riverside County, California, Place Names. Rubidoux Printing, Riverside, California.

#### Handley, Charles

1967 The Sun City Story. Sun City News 2 February: 6, 15-19. Sun City, California.

#### Irish, Leslie Nay, Kristie R. Blevins, and Anna M. Hoover

A Phase I Archaeological Survey Report on Avalon Mine, APNs 178-030-001, -003, and -006, Rubidoux, County of Riverside, California. L&L Environmental, Inc. Unpublished report on file at the Eastern Information Center at the University of California at Riverside, Riverside, California.

#### Koerper, Henry C., Paul E. Langenwalter II, and Adella B. Schroth

1986 The Agua Hedionda Project Archaeological Investigations at CA-SDI-5353 and CA-SDI-9649. On file, South Coastal Information Center, San Diego State University, San Diego, California.

#### Kowta, Makoto

1969 The Sayles Complex: A Late Millingstone Assemblage from Cajon Pass, and the Econological Implications of its Scraper Planes. *University of California Prehistory* (6), Salinas, California.

#### Kroeber, Alfred L.

1976 *Handbook of the Indians of California*. Bureau of American Ethnology Bulletin 78. Washington, D.C.

#### Laylander, Don (editor)

1985 Some Linguistic Approaches to Southern California's Prehistory. San Diego State University Cultural Resource Management Casual Papers 2(1):14-58.

#### Lerch, Michael K.

1982 Cultural Resources Assessment of the Santa Ana Regional Interceptor, Reaches IV-D and IV-E, San Bernardino and Riverside Counties, California. San Bernardino County Museum Association. Unpublished report on file at the Eastern Information Center at the University of California at Riverside, Riverside, California.

#### Martin, Paul S.

- 1967 Prehistoric Overkill. In *Pleistocene Extinctions: The Search for a Cause*, edited by Paul S. Martin and H. E. Wright. Yale University Press, New Haven.
- 1973 The Discovery of America. *Science* 179(4077):969-974.

#### Masters, Patricia M.

1983 Detection and Assessment of Prehistoric Artifact Sites off the Coast of Southern California. In *Quaternary Coastlines and Marine Archaeology*, edited by Patricia M. Masters and N. C. Fleming, pp. 1-49, Academic Press, New York.

#### Meighan, Clement W.

1954 A Late Complex in Southern California Prehistory. Southwestern Journal of Anthropology 10(2).

#### Miller, Jaquelin Neva

1966 The Present and Past Molluscan Faunas and Environments of Four Southern California Coastal Lagoons. Master's Thesis, University of California at San Diego.

#### Minshall, Herbert L.

- 1976 The Broken Stones: The Case for Early Man in California. Copely Books, San Diego.
- 1989 Buchanan Canyon: Ancient Human Presence in the Americas. Slawson Communications, San Marcos, California.

#### Moratto, Michael J.

1984 California Archaeology. Academic Press, New York.

#### Moriarty, James R., III

1966 Culture Phase Divisions Suggested by Topological Change Coordinated with Stratigraphically Controlled Radiocarbon Dating in San Diego. *Anthropological Journal of Canada* 4(4):20-30.

#### Moriarty, James R., III and Herbert L. Minshall

1972 A New Pre-Desert Site Discovered near Texas Street. *Anthropological Journal of Canada* 10(3):10-13.

#### Moss, Madonna L. and Jon M. Erlandson

1995 Reflections on North American Pacific Coast Prehistory. *Journal of World Prehistory* 9(1):1-45.

#### Parr, Robert E.

1988 A Cultural Resources Assessment of Rio Vista Project Located in the Juniper Area of Riverside County, California. Archaeological Research Unit, U.C. Riverside.

Unpublished report on file at the Eastern Information Center at the University of California at Riverside, Riverside, California.

#### Pourade, Richard F.

1964 The Glory Years. Union-Tribune Publishing Company, San Diego, California.

#### Raven-Jennings, Shelly, Brian F. Smith, and Johnna L. Buysse

1996 The Results of a Cultural Resource Study at the 4S Ranch, Rancho Bernardo, County of San Diego. On file, South Coastal Information Center, San Diego State University, San Diego, California.

#### Reeves, Brian O.K.

1985 Early Man in the Americas: Who, When, and Why. In *Woman, Poet, Scientist: Essays in New World Anthropology Honoring Dr. Emma Louise Davis*, edited by Thomas C. Blackburn, pp. 79-104. Ballena Press Anthropological Papers No. 29/Great Basin Foundation Cooperative Publication, Los Altos/San Diego, California.

#### Reeves, Brian O.K., John M.D. Pohl, and Jason W. Smith.

1986 The Mission Ridge Site and the Texas Street Question. In *New Evidence for the Pleistocene Peopling of the Americas*, edited by Alan Lyle Bryan, pp. 65-80. Center for the Study of Early Man, University of Maine at Orono.

#### **Riverside County**

N.d. Welcome to Riverside County, California: Riverside County History. Electronic document, http://www.co.riverside.ca.us/county\_info/history.asp, accessed 3/28/06.

#### Rogers, Malcolm J.

1939 Early Lithic Industries of the Lower Basin of the Colorado River and Adjacent Desert Areas. In *San Diego Museum Papers* (No. 3 – 1989 printing). San Diego Museum of Man, San Diego, California.

#### Rolle, Andrew F.

1969 California: A History. 2<sup>nd</sup> ed. Thomas Y. Crowell Company, New York.

#### Sanka, Jennifer M.

2016 Site Form Update for CA-RIV-3499H. On file at the Eastern Information Center at the University of California at Riverside, Riverside, California.

#### Sanka, Jennifer M. and Leslie Nay Irish

Phase 1 Cultural Resources Assessment Rio Vista, Specific Plan 243A1 Project, City of Jurupa Valley, Riverside County, California. L&L Environmental, Inc. Unpublished report on file at the Eastern Information Center at the University of California at Riverside, Riverside, California.

#### Shumway, George, Carl L. Hubbs, and James R. Moriarty, III

1961 Scripps Estate Site, San Diego, California: A La Jollan Site Dated 5,460-7,370 Years Before the Present. *Annals of the New York Academy of Sciences* 93(3).

#### Smith, Brian F. and James R. Moriarty, III

1985 An Archaeological Reconnaissance of San Diego Motor Racing Park, Otay Mesa, San Diego. Report on file at the City of San Diego, Environmental Analysis Division.

### Strong, William Duncan

1929 *Aboriginal Society in Southern California*. Publications in American Archaeology and Ethnology No. 26, University of California, Berkeley.

#### Sutton, Mark Q.

- 2009 People and Language: Defining the Takic Expansion into Southern California. *Pacific Coast Archaeological Society Quarterly* 41(2&3):33-93.
- 2011a The Palomar Tradition and Its Place in the Prehistory of Southern California. *Pacific Coast Archaeological Society Quarterly* 44(4):1-74.
- 2011b A Prehistory of North America. Routledge, New York.

#### Sutton, Mark Q. and Jill K. Gardener

2010 Reconceptualizing the Encinitas Tradition of Southern California. *Pacific Coast Archaeological Society Quarterly* 42(4):1-64.

#### Tang, Bai "Tom," Michael Hogan, Matthew Wetherbee, and Daniel Ballester

2005 Historical/Archaeological Resources Survey Report, Rio Vista Specific Plan Amendment, Near the Community of Rubidoux, Riverside County, CA. CRM Tech. Unpublished report on file at the Eastern Information Center at the University of California at Riverside, Riverside, California.

#### True, Delbert L.

- 1958 An Early Complex in San Diego County, California. American Antiquity 23(3).
- 1980 The Pauma Complex in Northern San Diego County. *Journal of New World Archaeology* 3(4):1-39

#### Wallace, William J.

1955 A Suggested Chronology for Southern California Coastal Archaeology. *Southwestern Journal of Anthropology* 11:214-230.

#### Warren, Claude N. (editor)

1968 Cultural Tradition and Ecological Adaptation on the Southern Coast, In: Archaic

Prehistory in the Western United States, C. I. Williams ed. *Eastern New Mexico University Contributions in Anthropology* 1(3):1-14.

#### Warren, Claude N. and D. L. True

1961 The San Dieguito Complex and its Place in California Prehistory, In *Archaeological Survey Annual Report 1960-1961*. University of California Press, Los Angeles, California.

### Warren, Claude N., D. L. True, and Ardith A. Eudey

1961 Early Gathering Complexes of Western San Diego County: Results and Interpretations of an Archaeological Survey. *Archaeological Survey Annual Report 1960-1961*. University of California, Los Angeles.

# APPENDIX A

**Qualifications of Key Personnel** 

# Brian F. Smith, MA

# Owner, Principal Investigator

Brian F. Smith and Associates, Inc. 14010 Poway Road • Suite A •

Phone: (858) 679-8218 • Fax: (858) 679-9896 • E-Mail: bsmith@bfsa-ca.com



#### Education

Master of Arts, History, University of San Diego, California

1982

Bachelor of Arts, History, and Anthropology, University of San Diego, California

1975

### Professional Memberships

Society for California Archaeology

Experience

Principal Investigator Brian F. Smith and Associates, Inc. 1977–Present Poway, California

Brian F. Smith is the owner and principal historical and archaeological consultant for Brian F. Smith and Associates. Over the past 32 years, he has conducted over 2,500 cultural resource studies in California, Arizona, Nevada, Montana, and Texas. These studies include every possible aspect of archaeology from literature searches and large-scale surveys to intensive data recovery excavations. Reports prepared by Mr. Smith have been submitted to all facets of local, state, and federal review agencies, including the US Army Corps of Engineers, the Bureau of Land Management, the Bureau of Reclamation, the Department of Defense, and the Department of Homeland Security. In addition, Mr. Smith has conducted studies for utility companies (Sempra Energy) and state highway departments (CalTrans).

### Professional Accomplishments

These selected major professional accomplishments represent research efforts that have added significantly to the body of knowledge concerning the prehistoric life ways of cultures once present in the Southern California area and historic settlement since the late 18th century. Mr. Smith has been principal investigator on the following select projects, except where noted.

Downtown San Diego Mitigation and Monitoring Reporting Programs: Large numbers of downtown San Diego mitigation and monitoring projects, some of which included Broadway Block (2019), 915 Grape Street (2019), 1919 Pacific Highway (2018), Moxy Hotel (2018), Makers Quarter Block D (2017), Ballpark Village (2017), 460 16th Street (2017), Kettner and Ash (2017), Bayside Fire Station (2017), Pinnacle on the Park (2017), IDEA1 (2016), Blue Sky San Diego (2016), Pacific Gate (2016), Pendry Hotel (2015), Cisterra Sempra Office Tower (2014), 15th and Island (2014), Park and G (2014), Comm 22 (2014), 7th and F Street Parking (2013), Ariel Suites (2013), 13th and Marker (2012), Strata (2008), Hotel Indigo (2008), Lofts at 707 10th Avenue Project (2007), Breeza (2007), Bayside at the Embarcadero (2007), Aria (2007), Icon (2007), Vantage Pointe (2007), Aperture (2007), Sapphire Tower (2007), Lofts at 655 Sixth Avenue (2007), Metrowork (2007), The Legend (2006), The Mark (2006), Smart Corner (2006), Lofts at 677 7th Avenue (2005), Aloft on Cortez Hill (2005), Front and Beech Apartments (2003), Bella Via Condominiums (2003), Acqua Vista Residential Tower (2003), Northblock Lofts (2003), Westin Park Place Hotel (2001), Parkloft

Apartment Complex (2001), Renaissance Park (2001), and Laurel Bay Apartments (2001).

1900 and 1912 Spindrift Drive: An extensive data recovery and mitigation monitoring program at the Spindrift Site, an important prehistoric archaeological habitation site stretching across the La Jolla area. The project resulted in the discovery of over 20,000 artifacts and nearly 100,000 grams of bulk faunal remains and marine shell, indicating a substantial occupation area (2013-2014).

<u>Emerald Acres</u>: Archaeological survey and testing program of 14 archaeological sites across 333 acres in the Winchester area of Riverside County (2000-2018).

<u>San Diego Airport Development Project</u>: An extensive historic assessment of multiple buildings at the San Diego International Airport and included the preparation of Historic American Buildings Survey documentation to preserve significant elements of the airport prior to demolition (2017-2018).

<u>Citracado Parkway Extension</u>: A still-ongoing project in the city of Escondido to mitigate impacts to an important archaeological occupation site. Various archaeological studies have been conducted by BFSA resulting in the identification of a significant cultural deposit within the project area.

<u>Westin Hotel and Timeshare (Grand Pacific Resorts)</u>: Data recovery and mitigation monitoring program in the city of Carlsbad consisted of the excavation of 176 one-square-meter archaeological data recovery units which produced thousands of prehistoric artifacts and ecofacts, and resulted in the preservation of a significant prehistoric habitation site. The artifacts recovered from the site presented important new data about the prehistory of the region and Native American occupation in the area (2017).

<u>Citracado Business Park West</u>: An archaeological survey and testing program at a significant prehistoric archaeological site and historic building assessment for a 17-acre project in the city of Escondido. The project resulted in the identification of 82 bedrock milling features, two previously recorded loci and two additional and distinct loci, and approximately 2,000 artifacts (2018).

<u>The Everly Subdivision Project</u>: Data recovery and mitigation monitoring program in the city of El Cajon resulted in the identification of a significant prehistoric occupation site from both the Late Prehistoric and Archaic Periods, as well as producing historic artifacts that correspond to the use of the property since 1886. The project produced an unprecedented quantity of artifacts in comparison to the area encompassed by the site, but lacked characteristics that typically reflect intense occupation, indicating that the site was used intensively for food processing (2014-2015).

<u>Ballpark Village</u>: A mitigation and monitoring program within three city blocks in the East Village area of San Diego resulting in the discovery of a significant historic deposit. Nearly 5,000 historic artifacts and over 500,000 grams of bulk historic building fragments, food waste, and other materials representing an occupation period between 1880 and 1917 were recovered (2015-2017).

Archaeology at the Padres Ballpark: Involved the analysis of historic resources within a seven-block area of the "East Village" area of San Diego, where occupation spanned a period from the 1870s to the 1940s. Over a period of two years, BFSA recovered over 200,000 artifacts and hundreds of pounds of metal, construction debris, unidentified broken glass, and wood. Collectively, the Ballpark Project and the other downtown mitigation and monitoring projects represent the largest historical archaeological program anywhere in the country in the past decade (2000-2007).

<u>4S Ranch Archaeological and Historical Cultural Resources Study</u>: Data recovery program consisted of the excavation of over 2,000 square meters of archaeological deposits that produced over one million artifacts, containing primarily prehistoric materials. The archaeological program at 4S Ranch is the largest archaeological study ever undertaken in the San Diego County area and has produced data that has exceeded expectations regarding the resolution of long-standing research questions and regional prehistoric settlement patterns.

<u>Charles H. Brown Site</u>: Attracted international attention to the discovery of evidence of the antiquity of man in North America. Site located in Mission Valley, in the city of San Diego.

<u>Del Mar Man Site</u>: Study of the now famous Early Man Site in Del Mar, California, for the San Diego Science Foundation and the San Diego Museum of Man, under the direction of Dr. Spencer Rogers and Dr. James R. Moriarty.

Old Town State Park Projects: Consulting Historical Archaeologist. Projects completed in the Old Town State Park involved development of individual lots for commercial enterprises. The projects completed in Old Town include Archaeological and Historical Site Assessment for the Great Wall Cafe (1992), Archaeological Study for the Old Town Commercial Project (1991), and Cultural Resources Site Survey at the Old San Diego Inn (1988).

<u>Site W-20, Del Mar, California</u>: A two-year-long investigation of a major prehistoric site in the Del Mar area of the city of San Diego. This research effort documented the earliest practice of religious/ceremonial activities in San Diego County (circa 6,000 years ago), facilitated the projection of major non-material aspects of the La Jolla Complex, and revealed the pattern of civilization at this site over a continuous period of 5,000 years. The report for the investigation included over 600 pages, with nearly 500,000 words of text, illustrations, maps, and photographs documenting this major study.

<u>City of San Diego Reclaimed Water Distribution System</u>: A cultural resource study of nearly 400 miles of pipeline in the city and county of San Diego.

<u>Master Environmental Assessment Project, City of Poway</u>: Conducted for the City of Poway to produce a complete inventory of all recorded historic and prehistoric properties within the city. The information was used in conjunction with the City's General Plan Update to produce a map matrix of the city showing areas of high, moderate, and low potential for the presence of cultural resources. The effort also included the development of the City's Cultural Resource Guidelines, which were adopted as City policy.

<u>Draft of the City of Carlsbad Historical and Archaeological Guidelines</u>: Contracted by the City of Carlsbad to produce the draft of the City's historical and archaeological guidelines for use by the Planning Department of the City.

<u>The Mid-Bayfront Project for the City of Chula Vista</u>: Involved a large expanse of undeveloped agricultural land situated between the railroad and San Diego Bay in the northwestern portion of the city. The study included the analysis of some potentially historic features and numerous prehistoric

<u>Cultural Resources Survey and Test of Sites Within the Proposed Development of the Audie Murphy Ranch, Riverside County, California</u>: Project manager/director of the investigation of 1,113.4 acres and 43 sites, both prehistoric and historic—included project coordination; direction of field crews; evaluation of sites for significance based on County of Riverside and CEQA guidelines; assessment of cupule, pictograph, and rock shelter sites, co-authoring of cultural resources project report. February- September 2002.

Cultural Resources Evaluation of Sites Within the Proposed Development of the Otay Ranch Village 13 Project, San Diego County, California: Project manager/director of the investigation of 1,947 acres and 76 sites, both prehistoric and historic—included project coordination and budgeting; direction of field crews; assessment of sites for significance based on County of San Diego and CEQA guidelines; co-authoring of cultural resources project report. May-November 2002.

<u>Cultural Resources Survey for the Remote Video Surveillance Project, El Centro Sector, Imperial County:</u> Project manager/director for a survey of 29 individual sites near the U.S./Mexico Border for proposed video surveillance camera locations associated with the San Diego Border barrier Project—project coordination and budgeting; direction of field crews; site identification and recordation; assessment of

potential impacts to cultural resources; meeting and coordinating with U.S. Army Corps of Engineers, U.S. Border Patrol, and other government agencies involved; co-authoring of cultural resources project report. January, February, and July 2002.

Cultural Resources Survey and Test of Sites Within the Proposed Development of the Menifee West GPA, Riverside County, California: Project manager/director of the investigation of nine sites, both prehistoric and historic—included project coordination and budgeting; direction of field crews; assessment of sites for significance based on County of Riverside and CEQA guidelines; historic research; co-authoring of cultural resources project report. January-March 2002.

Mitigation of An Archaic Cultural Resource for the Eastlake III Woods Project for the City of Chula Vista, California: Project archaeologist/ director—included direction of field crews; development and completion of data recovery program including collection of material for specialized faunal and botanical analyses; assessment of sites for significance based on CEQA guidelines; management of artifact collections cataloging and curation; data synthesis; co-authoring of cultural resources project report, in prep. September 2001-March 2002.

<u>Cultural Resources Survey and Test of Sites Within the Proposed French Valley Specific Plan/EIR, Riverside County, California</u>: Project manager/director of the investigation of two prehistoric and three historic sites—included project coordination and budgeting; survey of project area; Native American consultation; direction of field crews; assessment of sites for significance based on CEQA guidelines; cultural resources project report in prep. July-August 2000.

<u>Cultural Resources Survey and Test of Sites Within the Proposed Lawson Valley Project, San Diego County, California</u>: Project manager/director of the investigation of 28 prehistoric and two historic sites—included project coordination; direction of field crews; assessment of sites for significance based on CEQA guidelines; cultural resources project report in prep. July-August 2000.

<u>Cultural Resource Survey and Geotechnical Monitoring for the Mohyi Residence Project, La Jolla, California</u>: Project manager/director of the investigation of a single-dwelling parcel—included project coordination; field survey; assessment of parcel for potentially buried cultural deposits; monitoring of geotechnichal borings; authoring of cultural resources project report. Brian F. Smith and Associates, San Diego, California. June 2000.

Enhanced Cultural Resource Survey and Evaluation for the Prewitt/Schmucker/Cavadias Project, La <u>Jolla, California</u>: Project manager/director of the investigation of a single-dwelling parcel—included project coordination; direction of field crews; assessment of parcel for potentially buried cultural deposits; authoring of cultural resources project report. June 2000.

<u>Cultural Resources Survey and Test of Sites Within the Proposed Development of the Menifee Ranch, Riverside County, California</u>: Project manager/director of the investigation of one prehistoric and five historic sites—included project coordination and budgeting; direction of field crews; feature recordation; historic structure assessments; assessment of sites for significance based on CEQA guidelines; historic research; co-authoring of cultural resources project report. February-June 2000.

Salvage Mitigation of a Portion of the San Diego Presidio Identified During Water Pipe Construction for the City of San Diego, California: Project archaeologist/director—included direction of field crews; development and completion of data recovery program; management of artifact collections cataloging and curation; data synthesis and authoring of cultural resources project report in prep. April 2000.

<u>Enhanced Cultural Resource Survey and Evaluation for the Tyrian 3 Project, La Jolla, California</u>: Project manager/director of the investigation of a single-dwelling parcel—included project coordination; assessment of parcel for potentially buried cultural deposits; authoring of cultural resources project report. April 2000.

Enhanced Cultural Resource Survey and Evaluation for the Lamont 5 Project, Pacific Beach, California: Project manager/director of the investigation of a single-dwelling parcel—included project coordination; assessment of parcel for potentially buried cultural deposits; authoring of cultural resources project report. April 2000.

Enhanced Cultural Resource Survey and Evaluation for the Reiss Residence Project, La Jolla, California: Project manager/director of the investigation of a single-dwelling parcel—included project coordination; assessment of parcel for potentially buried cultural deposits; authoring of cultural resources project report. March-April 2000.

Salvage Mitigation of a Portion of Site SDM-W-95 (CA-SDI-211) for the Poinsettia Shores Santalina Development Project and Caltrans, Carlsbad, California: Project achaeologist/ director—included direction of field crews; development and completion of data recovery program; management of artifact collections cataloging and curation; data synthesis and authoring of cultural resources project report in prep. December 1999-January 2000.

<u>Survey</u> and <u>Testing</u> of <u>Two Prehistoric Cultural Resources for the Airway Truck Parking Project, Otay Mesa, California</u>: Project archaeologist/director—included direction of field crews; development and completion of testing recovery program; assessment of site for significance based on CEQA guidelines; authoring of cultural resources project report, in prep. December 1999-January 2000.

Cultural Resources Phase I and II Investigations for the Tin Can Hill Segment of the Immigration and Naturalization Services Triple Fence Project Along the International Border, San Diego County, California: Project manager/director for a survey and testing of a prehistoric quarry site along the border—NRHP eligibility assessment; project coordination and budgeting; direction of field crews; feature recordation; meeting and coordinating with U.S. Army Corps of Engineers; co-authoring of cultural resources project report. December 1999-January 2000.

Mitigation of a Prehistoric Cultural Resource for the Westview High School Project for the City of San Diego, California: Project archaeologist/ director—included direction of field crews; development and completion of data recovery program including collection of material for specialized faunal and botanical analyses; assessment of sites for significance based on CEQA guidelines; management of artifact collections cataloging and curation; data synthesis; co-authoring of cultural resources project report, in prep. October 1999-January 2000.

Mitigation of a Prehistoric Cultural Resource for the Otay Ranch SPA-One West Project for the City of Chula Vista, California: Project archaeologist/director—included direction of field crews; development of data recovery program; management of artifact collections cataloging and curation; assessment of site for significance based on CEQA guidelines; data synthesis; authoring of cultural resources project report, in prep. September 1999-January 2000.

<u>Monitoring of Grading for the Herschel Place Project, La Jolla, California</u>: Project archaeologist/ monitor—included monitoring of grading activities associated with the development of a single- dwelling parcel. September 1999.

<u>Survey and Testing of a Historic Resource for the Osterkamp Development Project, Valley Center, California</u>: Project archaeologist/ director—included direction of field crews; development and completion of data recovery program; budget development; assessment of site for significance based on CEQA guidelines; management of artifact collections cataloging and curation; data synthesis; authoring of cultural resources project report. July-August 1999.

Survey and Testing of a Prehistoric Cultural Resource for the Proposed College Boulevard Alignment Project, Carlsbad, California: Project manager/director—included direction of field crews; development and completion of testing recovery program; assessment of site for significance based on CEQA guidelines; management of artifact collections cataloging and curation; data synthesis;

authoring of cultural resources project report, in prep. July-August 1999.

<u>Survey</u> and <u>Evaluation</u> of <u>Cultural Resources</u> for the <u>Palomar Christian Conference Center Project</u>, <u>Palomar Mountain</u>, <u>California</u>: Project archaeologist—included direction of field crews; assessment of sites for significance based on CEQA guidelines; management of artifact collections cataloging and curation; data synthesis; authoring of cultural resources project report. July-August 1999.

Survey and Evaluation of Cultural Resources at the Village 2 High School Site, Otay Ranch, City of Chula Vista, California: Project manager/director —management of artifact collections cataloging and curation; assessment of site for significance based on CEQA guidelines; data synthesis; authoring of cultural resources project report. July 1999.

Cultural Resources Phase I, II, and III Investigations for the Immigration and Naturalization Services Triple Fence Project Along the International Border, San Diego County, California: Project manager/director for the survey, testing, and mitigation of sites along border—supervision of multiple field crews, NRHP eligibility assessments, Native American consultation, contribution to Environmental Assessment document, lithic and marine shell analysis, authoring of cultural resources project report. August 1997- January 2000.

Phase I, II, and II Investigations for the Scripps Poway Parkway East Project, Poway California: Project archaeologist/project director—included recordation and assessment of multicomponent prehistoric and historic sites; direction of Phase II and III investigations; direction of laboratory analyses including prehistoric and historic collections; curation of collections; data synthesis; coauthorship of final cultural resources report. February 1994; March-September 1994; September-December 1995.

Archaeological Evaluation of Cultural Resources Within the Proposed Corridor for the San Elijo Water Reclamation System Project, San Elijo, California: Project manager/director —test excavations; direction of artifact identification and analysis; graphics production; coauthorship of final cultural resources report. December 1994-July 1995.

Evaluation of Cultural Resources for the Environmental Impact Report for the Rose Canyon Trunk Sewer Project, San Diego, California: Project manager/Director —direction of test excavations; identification and analysis of prehistoric and historic artifact collections; data synthesis; co-authorship of final cultural resources report, San Diego, California. June 1991-March 1992.

### Reports/Papers

Author, coauthor, or contributor to over 2,500 cultural resources management publications, a selection of which are presented below.

- 2019 Final Archaeological Data Recovery and Mitigation Monitoring Program for the Westin Hotel and Timeshare Project, City of Carlsbad, California.
- 2019 A Phase I and II Cultural Resources Assessment for the Jack Rabbit Trail Logistics Center Project, City of Beaumont, Riverside County, California.
- 2019 A Section 106 (NHPA) Historic Resources Study for the Altair Project, City of Temecula, California.
- 2019 Phase II Cultural Resource Study for the McElwain Project, City of Murrieta, California.
- 2019 Cultural Resources Mitigation Monitoring Report for the Family Dollar Mecca Project, Riverside County, California.

- 2019 A Cultural Resources Assessment for TR 37177, City of Riverside, Riverside County, California.
- 2019 Cultural Resources Monitoring Report for the Westlake Project (TM 33267), City of Lake Elsinore, Riverside County, California.
- 2019 A Phase I Cultural Resources Survey for the Go Fresh Gas Project, Perris, California.
- 2019 Cultural Resources Monitoring Report for the South Milliken Distribution Center Project, City of Eastvale, Riverside County, California.
- 2019 A Class III Section 106 (NHPA) Study for the Perris Valley Storm Drain Channel Widening Project, Perris, Riverside County, California.
- 2019 A Section 106 (NHPA) Historic Resources Study for the Twin Channel Project, City of San Bernardino, San Bernardino County, California.
- 2019 A Class III Archaeological Study for the Tuscany Valley (TM 33725) Project National Historic Preservation Act Section 106 Compliance, Lake Elsinore, Riverside County, California.
- 2019 A Phase I Cultural Resources Survey for the IPT Perris DC III Western/Nandina Project, Perris, California.
- 2019 A Phase I Cultural Resources Assessment for the Menifee Gateway Project, City of Menifee, Riverside County, California.
- 2019 Results of Archaeological Monitoring at the Atwell Phase 1A Project (formerly Butterfield Specific Plan), City of Banning, Riverside County, California.
- 2019 A Phase I Cultural Resource Study for the Eastvale Self Storage Project, Eastvale, California.
- 2019 A Phase I Cultural Resources Survey Report for the Commercial/Retail NWC Mountain and Lake Streets Project, City of Lake Elsinore, Riverside County, California.
- 2019 A Phase I Cultural Resources Assessment for the Anza Baptist Church Project, Riverside County, California.
- 2019 A Phase I Cultural Resources Assessment for the Inland Propane Project, Riverside County, California.
- 2019 A Phase I and II Cultural Resources Assessment for the Seaton Commerce Center Project, Riverside County, California.
- 2019 A Phase I Cultural Resources Assessment for the Val Verde Logistics Center Project, Riverside County, California.
- 2019 A Phase I Cultural Resources Assessment for the Santa Gertrudis Creek Pedestrian/Bicycle Trail Extension and Interconnect Project, City of Temecula, Riverside County, California.
- 2019 Cultural Resource Report for the U.S. Allied Carriers Project, City of Riverside, Riverside County, California.
- 2018 A Section 106 (NHPA) Historical Resources Study for the Otay Ranch Village 13 Project, County of San Diego.
- 2018 An Archaeological/Historical Study for the Citracado Business Park West Project, City of Escondido.

- 2018 Cultural Resources Monitoring Report for the Uptown Bressi Ranch Project, Carlsbad.
- 2018 A Phase I Cultural Resources Assessment for the South Pointe Banning Project, CUP 180010, Riverside County, California.
- 2018 Mitigation Monitoring Report for the Stedman Residence Project, 9030 La Jolla Shores Lane, La Jolla, California 92037.
- 2018 Historic Resources Interim Monitoring Reports No. 1 through 4 for the LADOT Bus Maintenance and CNG Fueling Facility, Los Angeles.
- 2018 A Phase I and II Cultural Resources Assessment for the Emerald Acres Project, Winchester, Riverside County.
- 2018 Mitigation Monitoring Report for the Green Dragon Project, City of San Diego.
- 2017 Cultural Resource Monitoring Report for the Moxy Hotel Project, San Diego, California.
- 2017 Mitigation Monitoring Report for the Bayside Fire Station, City of San Diego.
- 2017 Mitigation Monitoring Program for the Ballpark Village Project, City of San Diego.
- 2017 Historical Resource Research Report for the Herbert and Alexina Childs/Thomas L. Shepherd House, 210 Westbourne Street, La Jolla, California 92037.
- 2017 A Phase I and II Cultural Resources Assessment for the Alberhill Ranch Specific Plan Amendment No. 3.1 Project, City of Lake Elsinore, Riverside County, California.
- 2017 A Cultural Resources Mitigation Monitoring Report for the Golden City Project, Tracts 28532-1, -2, -3, -4, and -5, and Tract 34445, City of Murrieta, California.
- 2016 Mitigation Monitoring Report for the Blue Sky San Diego Project, City of San Diego.
- 2016 Historic Resource Research Report for the Midway Postal Service and Distribution Center, 2535 Midway Drive, San Diego, California 92138.
- 2016 Results of the Mitigation Monitoring Program for the Amitai Residence Project, 2514 Ellentown Road, La Jolla, California 92037.
- 2016 Historic American Buildings Survey, Los Angeles Memorial Sports Arena.
- 2015 An Archaeological/Historical Study for the Safari Highlands Ranch Project, City of Escondido, County of San Diego.
- 2015 A Phase I and II Cultural Resources Assessment for the Decker Parcels II Project, Planning Case No. 36962, Riverside County, California.
- 2015 A Phase I and II Cultural Resources Assessment for the Decker Parcels I Project, Planning Case No. 36950, Riverside County, California.
- 2015 Cultural Resource Data Recovery and Mitigation Monitoring Program for Site SDI-10,237 Locus F, Everly Subdivision Project, El Cajon, California.
- 2015 Phase I Cultural Resource Survey for the Woodward Street Senior Housing Project, City of San Marcos, California (APN 218-120-31).

- 2015 An Updated Cultural Resource Survey for the Box Springs Project (TR 33410), APNs 255-230-010, 255-240-005, 255-240-006, and Portions of 257-180-004, 257-180-005, and 257-180-006.
- 2015 A Phase I and II Cultural Resource Report for the Lake Ranch Project, TR 36730, Riverside County, California.
- 2015 A Phase II Cultural Resource Assessment for the Munro Valley Solar Project, Inyo County, California.
- 2014 Cultural Resources Monitoring Report for the Diamond Valley Solar Project, Community of Winchester, County of Riverside.
- 2014 National Historic Preservation Act Section 106 Compliance for the Proposed Saddleback Estates Project, Riverside County, California.
- 2014 A Phase II Cultural Resource Evaluation Report for RIV-8137 at the Toscana Project, TR 36593, Riverside County, California.
- 2014 Cultural Resources Study for the Estates at Del Mar Project, City of Del Mar, San Diego, California (TTM 14-001).
- 2014 Cultural Resources Study for the Aliso Canyon Major Subdivision Project, Rancho Santa Fe, San Diego County, California.
- 2014 Cultural Resources Due Diligence Assessment of the Ocean Colony Project, City of Encinitas.
- 2014 A Phase I and Phase II Cultural Resource Assessment for the Citrus Heights II Project, TTM 36475, Riverside County, California.
- 2013 A Phase I Cultural Resource Assessment for the Modular Logistics Center, Moreno Valley, Riverside County, California.
- 2013 A Phase I Cultural Resources Survey of the Ivey Ranch Project, Thousand Palms, Riverside County, California.
- 2013 Cultural Resources Report for the Emerald Acres Project, Riverside County, California.
- 2013 A Cultural Resources Records Search and Review for the Pala Del Norte Conservation Bank Project, San Diego County, California.
- 2013 An Updated Phase I Cultural Resources Assessment for Tentative Tract Maps 36484 and 36485, Audie Murphy Ranch, City of Menifee, County of Riverside.
- 2013 El Centro Town Center Industrial Development Project (EDA Grant No. 07-01-06386); Result of Cultural Resource Monitoring.
- 2013 Cultural Resources Survey Report for the Renda Residence Project, 9521 La Jolla Farms Road, La Jolla, California.
- 2013 A Phase I Cultural Resource Study for the Ballpark Village Project, San Diego, California.
- 2013 Archaeological Monitoring and Mitigation Program, San Clemente Senior Housing Project, 2350 South El Camino Real, City of San Clemente, Orange County, California (CUP No. 06-065; APN-060-032-04).
- 2012 Mitigation Monitoring Report for the Los Peñasquitos Recycled Water Pipeline.

- 2012 Cultural Resources Report for Menifee Heights (Tract 32277).
- 2012 A Phase I Cultural Resource Study for the Altman Residence at 9696 La Jolla Farms Road, La Jolla, California 92037.
- 2012 Mission Ranch Project (TM 5290-1/MUP P87-036W3): Results of Cultural Resources Monitoring During Mass Grading.
- 2012 A Phase I Cultural Resource Study for the Payan Property Project, San Diego, California.
- 2012 Phase I Archaeological Survey of the Rieger Residence, 13707 Durango Drive, Del Mar, California 92014, APN 300-369-49.
- 2011 Mission Ranch Project (TM 5290-1/MUP P87-036W3): Results of Cultural Resources Monitoring During Mass Grading.
- 2011 Mitigation Monitoring Report for the 1887 Viking Way Project, La Jolla, California.
- 2011 Cultural Resource Monitoring Report for the Sewer Group 714 Project.
- 2011 Results of Archaeological Monitoring at the 10th Avenue Parking Lot Project, City of San Diego, California (APNs 534-194-02 and 03).
- 2011 Archaeological Survey of the Pelberg Residence for a Bulletin 560 Permit Application; 8335 Camino Del Oro; La Jolla, California 92037 APN 346-162-01-00.
- 2011 A Cultural Resources Survey Update and Evaluation for the Robertson Ranch West Project and an Evaluation of National Register Eligibility of Archaeological sites for Sites for Section 106 Review (NHPA).
- 2011 Mitigation Monitoring Report for the 43rd and Logan Project.
- 2011 Mitigation Monitoring Report for the Sewer Group 682 M Project, City of San Diego Project #174116.
- 2011 A Phase I Cultural Resource Study for the Nooren Residence Project, 8001 Calle de la Plata, La Jolla, California, Project No. 226965.
- 2011 A Phase I Cultural Resource Study for the Keating Residence Project, 9633 La Jolla Farms Road, La Jolla, California 92037.
- 2010 Mitigation Monitoring Report for the 15th & Island Project, City of San Diego; APNs 535-365-01, 535-365-02 and 535-392-05 through 535-392-07.
- 2010 Archaeological Resource Report Form: Mitigation Monitoring of the Sewer and Water Group 772 Project, San Diego, California, W.O. Nos. 187861 and 178351.
- 2010 Pottery Canyon Site Archaeological Evaluation Project, City of San Diego, California, Contract No. H105126.
- 2010 Archaeological Resource Report Form: Mitigation Monitoring of the Racetrack View Drive Project, San Diego, California; Project No. 163216.
- 2010 A Historical Evaluation of Structures on the Butterfield Trails Property.
- 2010 Historic Archaeological Significance Evaluation of 1761 Haydn Drive, Encinitas, California (APN

- 260-276-07-00).
- 2010 Results of Archaeological Monitoring of the Heller/Nguyen Project, TPM 06-01, Poway, California.
- 2010 Cultural Resource Survey and Evaluation Program for the Sunday Drive Parcel Project, San Diego County, California, APN 189-281-14.
- 2010 Archaeological Resource Report Form: Mitigation Monitoring of the Emergency Garnet Avenue Storm Drain Replacement Project, San Diego, California, Project No. B10062
- 2010 An Archaeological Study for the 1912 Spindrift Drive Project
- 2009 Cultural Resource Assessment of the North Ocean Beach Gateway Project City of San Diego #64A-003A; Project #154116.
- 2009 Archaeological Constraints Study of the Morgan Valley Wind Assessment Project, Lake County, California.
- 2008 Results of an Archaeological Review of the Helen Park Lane 3.1-acre Property (APN 314-561-31), Poway, California.
- 2008 Archaeological Letter Report for a Phase I Archaeological Assessment of the Valley Park Condominium Project, Ramona, California; APN 282-262-75-00.
- 2007 Archaeology at the Ballpark. Brian F. Smith and Associates, San Diego, California. Submitted to the Centre City Development Corporation.
- Result of an Archaeological Survey for the Villages at Promenade Project (APNs 115-180-007-3,115-180-049-1, 115-180-042-4, 115-180-047-9) in the City of Corona, Riverside County.
- 2007 Monitoring Results for the Capping of Site CA-SDI-6038/SDM-W-5517 within the Katzer Jamul Center Project; P00-017.
- 2006 Archaeological Assessment for The Johnson Project (APN 322-011-10), Poway, California.
- 2005 Results of Archaeological Monitoring at the El Camino Del Teatro Accelerated Sewer Replacement Project (Bid No. K041364; WO # 177741; CIP # 46-610.6.
- 2005 Results of Archaeological Monitoring at the Baltazar Draper Avenue Project (Project No. 15857; APN: 351-040-09).
- 2004 TM 5325 ER #03-14-043 Cultural Resources.
- 2004 An Archaeological Survey and an Evaluation of Cultural Resources at the Salt Creek Project. Report on file at Brian F. Smith and Associates.
- 2003 An Archaeological Assessment for the Hidden Meadows Project, San Diego County, TM 5174, Log No. 99-08-033. Report on file at Brian F. Smith and Associates.
- An Archaeological Survey for the Manchester Estates Project, Coastal Development Permit #02-009, Encinitas, California. Report on file at Brian F. Smith and Associates.
- Archaeological Investigations at the Manchester Estates Project, Coastal Development Permit #02-009, Encinitas, California. Report on file at Brian F. Smith and Associates.
- 2003 Archaeological Monitoring of Geological Testing Cores at the Pacific Beach Christian Church Project. Report on file at Brian F. Smith and Associates.

- 2003 San Juan Creek Drilling Archaeological Monitoring. Report on file at Brian F. Smith and Associates.
- 2003 Evaluation of Archaeological Resources Within the Spring Canyon Biological Mitigation Area, Otay Mesa, San Diego County, California. Brian F. Smith and Associates, San Diego, California.
- 2002 An Archaeological/Historical Study for the Otay Ranch Village 13 Project (et al.). Brian F. Smith and Associates, San Diego, California.
- 2002 An Archaeological/Historical Study for the Audie Murphy Ranch Project (et al.). Brian F. Smith and Associates, San Diego, California.
- 2002 Results of an Archaeological Survey for the Remote Video Surveillance Project, El Centro Sector, Imperial County, California. Brian F. Smith and Associates, San Diego, California.
- 2002 A Cultural Resources Survey and Evaluation for the Proposed Robertson Ranch Project, City of Carlsbad. Brian F. Smith and Associates, San Diego, California.
- 2002 Archaeological Mitigation of Impacts to Prehistoric Site SDI-7976 for the Eastlake III Woods Project, Chula Vista, California. Brian F. Smith and Associates, San Diego, California.
- 2002 An Archaeological/Historical Study for Tract No. 29777, Menifee West GPA Project, Perris Valley, Riverside County. Brian F. Smith and Associates, San Diego, California.
- 2002 An Archaeological/Historical Study for Tract No. 29835, Menifee West GPA Project, Perris Valley, Riverside County. Brian F. Smith and Associates, San Diego, California.
- 2001 An Archaeological Survey and Evaluation of a Cultural Resource for the Moore Property, Poway. Brian F. Smith and Associates, San Diego, California.
- 2001 An Archaeological Report for the Mitigation, Monitoring, and Reporting Program at the Water and Sewer Group Job 530A, Old Town San Diego. Brian F. Smith and Associates, San Diego, California.
- 2001 A Cultural Resources Impact Survey for the High Desert Water District Recharge Site 6 Project, Yucca Valley. Brian F. Smith and Associates, San Diego, California.
- 2001 Archaeological Mitigation of Impacts to Prehistoric Site SDI-13,864 at the Otay Ranch SPA-One West Project. Brian F. Smith and Associates, San Diego, California.
- 2001 A Cultural Resources Survey and Site Evaluations at the Stewart Subdivision Project, Moreno Valley, County of San Diego. Brian F. Smith and Associates, San Diego, California.
- 2000 An Archaeological/Historical Study for the French Valley Specific Plan/EIR, French Valley, County of Riverside. Brian F. Smith and Associates, San Diego, California.
- 2000 Results of an Archaeological Survey and the Evaluation of Cultural Resources at The TPM#24003– Lawson Valley Project. Brian F. Smith and Associates, San Diego, California.
- 2000 Archaeological Mitigation of Impacts to Prehistoric Site SDI-5326 at the Westview High School Project for the Poway Unified School District. Brian F. Smith and Associates, San Diego, California.
- 2000 An Archaeological/Historical Study for the Menifee Ranch Project. Brian F. Smith and Associates, San Diego, California.
- 2000 An Archaeological Survey and Evaluation of Cultural Resources for the Bernardo Mountain Project, Escondido, California. Brian F. Smith and Associates, San Diego, California.

- 2000 A Cultural Resources Impact Survey for the Nextel Black Mountain Road Project, San Diego, California. Brian F. Smith and Associates, San Diego, California.
- 2000 A Cultural Resources Impact Survey for the Rancho Vista Project, 740 Hilltop Drive, Chula Vista, California. Brian F. Smith and Associates, San Diego, California.
- 2000 A Cultural Resources Impact Survey for the Poway Creek Project, Poway, California. Brian F. Smith and Associates, San Diego, California.
- 2000 Cultural Resource Survey and Geotechnical Monitoring for the Mohyi Residence Project. Brian F. Smith and Associates, San Diego, California.
- 2000 Enhanced Cultural Resource Survey and Evaluation for the Prewitt/Schmucker/Cavadias Project. Brian F. Smith and Associates, San Diego, California.
- 2000 Enhanced Cultural Resource Survey and Evaluation for the Lamont 5 Project. Brian F. Smith and Associates, San Diego, California.
- 2000 Salvage Excavations at Site SDM-W-95 (CA-SDI-211) for the Poinsettia Shores Santalina Development Project, Carlsbad, California. Brian F. Smith and Associates, San Diego, California.
- 2000 Enhanced Cultural Resource Survey and Evaluation for the Reiss Residence Project, La Jolla, California. Brian F. Smith and Associates, San Diego, California.
- 2000 Enhanced Cultural Resource Survey and Evaluation for the Tyrian 3 Project, La Jolla, California. Brian F. Smith and Associates, San Diego, California.
- 2000 A Report for an Archaeological Evaluation of Cultural Resources at the Otay Ranch Village Two SPA, Chula Vista, California. Brian F. Smith and Associates, San Diego, California.
- 2000 An Archaeological Evaluation of Cultural Resources for the Airway Truck Parking Project, Otay Mesa, County of San Diego. Brian F. Smith and Associates, San Diego, California.
- 2000 Results of an Archaeological Survey and Evaluation of a Resource for the Tin Can Hill Segment of the Immigration and Naturalization and Immigration Service Border Road, Fence, and Lighting Project, San Diego County, California. Brian F. Smith and Associates, San Diego, California.
- 1999 An Archaeological Survey of the Home Creek Village Project, 4600 Block of Home Avenue, San Diego, California. Brian F. Smith and Associates, San Diego, California.
- 1999 An Archaeological Survey for the Sgobassi Lot Split, San Diego County, California. Brian F. Smith and Associates, San Diego, California.
- 1999 An Evaluation of Cultural Resources at the Otay Ranch Village 11 Project. Brian F. Smith and Associates, San Diego, California.
- 1999 An Archaeological/Historical Survey and Evaluation of a Cultural Resource for The Osterkamp Development Project, Valley Center, California. Brian F. Smith and Associates, San Diego, California.
- 1999 An Archaeological Survey and Evaluation of Cultural Resources for the Palomar Christian Conference Center Project, Palomar Mountain, California. Brian F. Smith and Associates, San Diego, California.
- 1999 An Archaeological Survey and Evaluation of a Cultural Resource for the Proposed College Boulevard Alignment Project. Brian F. Smith and Associates, San Diego, California.

- 1999 Results of an Archaeological Evaluation for the Anthony's Pizza Acquisition Project in Ocean Beach, City of San Diego (with L. Pierson and B. Smith). Brian F. Smith and Associates, San Diego, California.
- 1996 An Archaeological Testing Program for the Scripps Poway Parkway East Project. Brian F. Smith and Associates, San Diego, California.
- 1995 Results of a Cultural Resources Study for the 4S Ranch. Brian F. Smith and Associates, San Diego, California.
- Results of an Archaeological Evaluation of Cultural Resources Within the Proposed Corridor for the San Elijo Water Reclamation System. Brian F. Smith and Associates, San Diego, California.
- Results of the Cultural Resources Mitigation Programs at Sites SDI-11,044/H and SDI-12,038 at the Salt Creek Ranch Project. Brian F. Smith and Associates, San Diego, California.
- Results of an Archaeological Survey and Evaluation of Cultural Resources at the Stallion Oaks Ranch Project. Brian F. Smith and Associates, San Diego, California.
- 1992 Results of an Archaeological Survey and the Evaluation of Cultural Resources at the Ely Lot Split Project. Brian F. Smith and Associates, San Diego, California.
- 1991 The Results of an Archaeological Study for the Walton Development Group Project. Brian F. Smith and Associates, San Diego, California.

## Jennifer R.K. Stropes, MS, RPA

Project Archaeologist/Historian Brian F. Smith and Associates, Inc. 14010 Poway Road • Suite A •

Phone: (858) 484-0915 • Fax: (858) 679-9896 • E-Mail: jenni@bfsa-ca.com



#### **Education**

Master of Science, Cultural Resource Management Archaeology 2016

St. Cloud State University, St. Cloud, Minnesota

Bachelor of Arts, Anthropology 2004

University of California, Santa Cruz

### **Specialized Education/Training**

Archaeological Field School 2014

Pimu Catalina Island Archaeology Project

#### **Research Interests**

California Coastal / Inland Archaeology Zooarchaeology

Historic Structure Significance Eligibility Historical Archaeology

Human Behavioral Ecology Taphonomic Studies

### Experience

# Project Archaeologist / Historian Brian F. Smith and Associates, Inc.

**November 2006-Present** 

Duties include report writing, editing and production; recordation and evaluation of historic resources; construction monitoring management; coordination of field survey and excavation crews; laboratory and office management. Currently conducts faunal, prehistoric, and historic laboratory analysis and has conducted such analysis for over 500 projects over the past 10 years. Knowledgeable in the most recent archaeological and paleontological monitoring requirements for all Southern California lead agencies, as well as Native American monitoring requirements.

#### UC Santa Cruz Monterey Bay Archaeology Archives Supervisor Santa Cruz, California

December 2003-March 2004

Supervising intern for archaeological collections housed at UC Santa Cruz. Supervised undergraduate interns and maintained curated archaeological materials recovered from the greater Monterey Bay region.

#### Faunal Analyst, Research Assistant University of California, Santa Cruz

June 2003-December 2003

Intern assisting in laboratory analysis and cataloging for faunal remains collected from CA-MNT-234. Analysis included detailed zoological identification and taphonomic analysis of prehistoric marine and terrestrial mammals, birds, and fish inhabiting the greater Monterey Bay region.

#### Archaeological Technician, Office Manager Archaeological Resource Management

January 2000-December 2001

Conducted construction monitoring, field survey, excavation, report editing, report production, monitoring coordination and office management.

#### Certifications

City of San Diego Certified Archaeological and Paleontological Monitor

40-Hour Hazardous Waste/Emergency Response OSHA 29 CFR 1910.120 (e)

### **Scholarly Works**

Big Game, Small Game: A Comprehensive Analysis of Faunal Remains Recovered from CA-SDI-11,521, 2016, Master's thesis on file at St. Cloud University, St. Cloud, Minnesota.

### **Technical Reports**

Buday, Tracy M., Jennifer R. Kraft, and Brian F. Smith

2014 *Mitigation Monitoring Report for the Park and G Project, City of San Diego.* Prepared for Oliver McMillan. Report on file at the California South Coastal Information Center.

Garrison, Andrew J., Jennifer R.K. Stropes, and Brian F. Smith

- 2019 Cultural Resources Study for the County Road and East End Avenue Project, City of Chino, San Bernardino County, California. Prepared for T&B Planning, Inc. Report on file at the California South Central Coastal Information Center.
- 2019 Cultural Resources Study for the 10407 Elm Avenue Project, City of Fontana, San Bernardino County, California. Prepared for Advantage Environmental Consultants, LLC. Report on file at the City of Fontana.

Phase I Cultural Resources Survey for the Forestar Countryside Project, City of Ontario, California. Prepared for Forestar Countryside, LLC. Report on file at the California South Central Coastal Information Center.

#### Goralogia, Elena C., Jennifer R.K. Stropes, and Brian F. Smith

2019 Cultural Resources Study for the Merrill Commerce Center Specific Plan Project, City of Ontario, San Bernardino County, California. Prepared for Merrill Commerce Center East, LLC, Merrill Commerce Center West, LLC, and Liberty Property, L.P. Report on file at the California South Central Coastal Information Center.

#### Kennedy, George L., Todd A. Wirths and Jennifer R. Kraft

- 2014 Negative Paleontological, Archaeological, and Native American Monitoring and Mitigation Report, 2303 Ocean Street Residences Project, City of Carlsbad, San Diego County, California (CT 05-12; CP 05-11; CDP 05-28). Prepared for Zephyr Partners. Report on file at the California South Coastal Information Center.
- 2013 Negative Paleontological, Archaeological, and Native American Monitoring and Mitigation Report, Tri-City Christian High School, 302 North Emerald Drive, Vista, San Diego County, California (APN 166-411-75). Prepared for Tri-City Christian School. Report on file at the California South Coastal Information Center.

#### Kraft, Jennifer R.

2012 Cultural Resources Monitoring Report for the Pottery Court Project (TPM 36193) City of Lake Elsinore. Prepared for BRIDGE Housing Corporation. Report on file at the California Eastern Information Center.

#### Kraft, Jennifer R., David K. Grabski, and Brian F. Smith

2014 *Phase I Cultural Resource Survey for the Amineh Project, City of San Diego.* Prepared for Nakhshab Development and Design. Report on file at the California South Coastal Information Center.

#### Kraft, Jennifer R. and Brian F. Smith

- 2016 *Cultural Resources Survey and Archaeological Test Plan for the 1492 K Street Project City of San Diego.* Prepared for Trestle Development, LLC. Report on file at the California South Coastal Information Center.
- 2016 Focused Historic Structure Assessment for the Fredericka Manor Retirement Community City of Chula Vista, San Diego County, California APN 566-240-27. Prepared for Front Porch Communities and Services Fredericka Manor, LLC. Report on file at the City of Chula Vista Planning Department.
- 2016 Historic Structure Assessment for 8585 La Mesa Boulevard City of La Mesa, San Diego County, California. APN 494-300-11. Prepared for Siilvergate Development. Report on file at the City of La Mesa Planning Department.
- 2016 Phase I Cultural Resource Survey for the 9036 La Jolla Shores Lane Project City of San Diego Project No. 471873 APN 344-030-20. Prepared for Eliza and Stuart Stedman. Report on file at the California South Coastal Information Center.
- 2016 Phase I Cultural Resources Survey for the Beacon Apartments Project City of San Diego Civic San Diego Development Permit #2016-19 APN 534-210-12. Prepared for Wakeland Housing & Development Corporation. Report on file at the California South Coastal Information Center.

- 2016 A Phase I Cultural Resources Study for the State/Columbia/Ash/A Block Project San Diego, California. Prepared for Bomel San Diego Equities, LLC. Report on file at the California South Coastal Information Center.
- 2015 Cultural Resource Monitoring Report for the Sewer and Water Group 687B Project, City of San Diego. Prepared for Ortiz Corporation. Report on file at the California South Coastal Information Center.
- 2015 Cultural Resource Testing Results for the Broadway and Pacific Project, City of San Diego.
  Prepared for BOSA Development California, Inc. Report on file at the California South Coastal
  Information Center.
- 2015 *Cultural Resource Study for the Hatfield Plaza Project, Valley Center, San Diego County, California.*Prepared for JG Consulting & Engineering. Report on file at the California South Coastal Information Center.
- 2015 *Cultural Resources Study for the Hedrick Residence Project, Encinitas, San Diego County, California.*Prepared for WNC General Contractors, Inc. Report on file at the California South Coastal Information Center.
- 2015 *Historic Structure Assessment for the StorQuest Project, City of La Mesa, (APN 494-101-14-00).*Prepared for Real Estate Development and Entitlement. Report on file at the City of La Mesa.
- 2015 Mitigation Monitoring Report for the 1905 Spindrift Remodel Project, La Jolla, California. Prepared for Brian Malk and Nancy Heitel. Report on file at the California South Coastal Information Center.
- 2015 Mitigation Monitoring Report for the Cisterra Sempra Office Tower Project, City of San Diego. Prepared for SDG-Left Field, LLC. Report on file at the California South Coastal Information Center.
- 2015 *A Phase I Cultural Resource Study for the Marlow Project, Poway, California.* Prepared for Peter Marlow. Report on file at the California South Coastal Information Center.
- 2015 *Phase I Cultural Resource Survey for the Paseo Grande Project, City of San Diego.* Prepared for Joe Gatto. Report on file at the California South Coastal Information Center.
- 2015 Results of a Cultural Resources Testing Program for the 15th and Island Project City of San Diego.
  Prepared for Lennar Multifamily Communities. Report on file at the City of San Diego
  Development Services Department.
- 2014 Cultural Resource Monitoring Report for the ActivCare at Mission Bay Project, San Diego, California. Prepared for ActivCare Living, Inc. Report on file at the California South Coastal Information Center.
- 2014 *Cultural Resource Monitoring Report for the Cesar Chavez Community College Project.* Prepared for San Diego Community College District. Report on file at the California South Coastal Information Center.
- 2014 *Cultural Resource Monitoring Report for the Grantville Trunk Sewer Project, City of San Diego.*Prepared for Cass Construction, Inc. Report on file at the California South Coastal Information

Center.

- 2014 Cultural Resource Monitoring Report for the Pacific Beach Row Homes Project, San Diego, California. Prepared for Armstrong Builders, Inc. Report on file at the California South Coastal Information Center.
- 2014 *Cultural Resource Monitoring Report for the Poway Lowe's Project, City of Poway.* Prepared for CSI Construction Company. Report on file at the California South Coastal Information Center.
- 2014 *Cultural Resource Monitoring Report for the Sewer and Water Group 761 Project, City of San Diego.*Prepared for Burtech Pipeline. Report on file at the California South Coastal Information Center.
- 2014 *Cultural Resource Monitoring Report for the Sewer and Water Group 770 Project (Part of Group 3014), City of San Diego.* Prepared for Ortiz Corporation. Report on file at the California South Coastal Information Center.
- 2014 *Cultural Resource Monitoring Report for the Sewer and Water Group 788 Project, City of San Diego.*Prepared for Ortiz Corporation. Report on file at the California South Coastal Information Center.
- 2014 *Historic Structure Assessment, 11950 El Hermano Road, Riverside County.* Prepared for Forestar Toscana, LLC. Report on file at the California Eastern Information Center.
- 2014 Historic Structure Assessment, 161 West San Ysidro Boulevard, San Diego, California (Project No. 342196; APN 666-030-09). Prepared for Blue Key Realty. Report on file at the California South Coastal Information Center.
- 2014 *Historic Structure Assessment for 8055 La Mesa Boulevard, City of La Mesa (APN 470-582-11-00).* Prepared for Lee Machado. Report on file at the City of La Mesa.
- 2014 Historic Structure Inventory and Assessment Program for the Watson Corporate Center, San Bernardino County, California. Prepared for Watson Land Company. Report on file at the San Bernardino Archaeological Information Center.
- 2014 *Mitigation Monitoring Report for the Celadon (9th and Broadway) Project.* Prepared for BRIDGE Housing Corporation. Report on file at the California South Coastal Information Center.
- 2014 *Mitigation Monitoring Report for the Comm 22 Project, City of San Diego.* Prepared for BRIDGE Housing Corporation. Report on file at the California South Coastal Information Center.
- 2014 Mitigation Monitoring Report for the Pinnacle 15<sup>th</sup> & Island Project, City of San Diego. Prepared for Pinnacle International Development, Inc. Report on file at the California South Coastal Information Center.
- 2014 A Phase I and II Cultural Resource Study for the Perris Residential Project, Perris, California. Prepared for Groundwurk, Inc. Report on file at the California Eastern Information Center.
- 2014 Phase I Cultural Resource Survey for the Siempre Viva Warehouse Project, City of San Diego.
  Prepared for Terrazas Construction. Report on file at the California South Coastal Information Center.

- 2014 Phase I Cultural Resource Survey for the Silver Street Village Homes Project, City of San Diego. Prepared for EHOF La Jolla, LLC. Report on file at the California South Coastal Information Center.
- 2014 *Phase I Cultural Resources Study for the 915 Grape Street Project.* Prepared for Bay View SD, LLC. Report on file at the California South Coastal Information Center.
- 2014 Phase I Cultural Resource Study for the Altman Residence Project, 9696 La Jolla Farms Road, La Jolla, California 92037. Prepared for Steve Altman. Report on file at the California South Coastal Information Center.
- 2014 Phase I Cultural Resources Survey for the Clay Street Parcel Project, City of Jurupa Valley, County of Riverside. Prepared for CV Communities, LLC. Report on file at the California Eastern Information Center.
- 2014 Phase I Cultural Resources Survey for the Ecos Diamond Valley Project, Community of Winchester, County of Riverside. Prepared for Ecos Energy, LLC. Report on file at the California Eastern Information Center.
- 2014 *Phase I Cultural Resources Survey for the Highland 44 Project.* Prepared for 29300 Baseline Partners, LLC. Report on file at the San Bernardino Archaeological Information Center.
- 2014 A Phase I Cultural Resources Survey of the Palm Creek Ranch Project, Thousand Palms, Riverside County, California (APNs 650-230-002, 650-310-001, and 650-310-002). Prepared for Palm Creek Ranch, LLC. Report on file at the California Eastern Information Center.
- 2013 Archaeological Monitoring Report for the Webster Residence, La Jolla, California. Prepared for KW Building and Development. Report on file at the California South Coastal Information Center.
- 2013 *Cultural Resource Monitoring Report for the Alvarado Trunk Sewer Phase III Project, City of San Diego.* Prepared for Ortiz Corporation General Engineering Contractors. Report on file at the California South Coastal Information Center.
- 2013 *Cultural Resource Monitoring Report for the Alvarado Trunk Sewer Phase IIIA Project, City of San Diego.* Prepared for TC Construction, Inc. Report on file at the California South Coastal Information Center.
- 2013 *Cultural Resource Monitoring Report for the Coral Mountain Apartments Project, City of La Quinta, California*. Prepared for Coral Mountain Apartments, LP. Report on file at the California Eastern Information Center.
- 2013 Cultural Resource Monitoring Report for the F Street Emergency Water Main Replacement Project, City of San Diego. Prepared for Orion Construction. Report on file at the California South Coastal Information Center.
- 2013 *Cultural Resource Monitoring Report for the Harbor Drive Trunk Sewer Project, City of San Diego.*Prepared for Burtech Pipeline. Report on file at the California South Coastal Information Center.
- 2013 *Cultural Resource Monitoring Report for the Hyde Residence.* Prepared for Dr. Paul Hyde. Report on file at the California South Coastal Information Center.

- 2013 Cultural Resource Monitoring Report for the Juniper Street Sidewalk Project, City of San Diego. Prepared for Palm Engineering Construction Company, Inc. Report on file at the California South Coastal Information Center.
- 2013 *Cultural Resource Monitoring Report for the Kates Residence Project.* Prepared for Brad and Shannon Kates. Report on file at the California South Coastal Information Center.
- 2013 Cultural Resource Monitoring Report for the Pump Station 84 Upgrade and Pump Station 62 Abandonment Project. Prepared for TC Construction, Inc. Report on file at the California South Coastal Information Center.
- 2013 *Cultural Resource Monitoring Report for the Sewer and Water Group 781 Project.* Prepared for TC Construction, Inc. Report on file at the California South Coastal Information Center.
- 2013 *Cultural Resource Monitoring Report for the Woolf Residence Project.* Prepared for A.J. Woolf Family Trust. Report on file at the California South Coastal Information Center.
- 2013 *Cultural Resources Study of the Fairway Drive Project.* Prepared for CV Communities, LLC. Report on file at the California Eastern Information Center.
- 2013 *Cultural Resource Monitoring Report for the Old Town Community Church Project, 2444 Congress Street, San Diego, California 92110.* Prepared for Soltek Pacific, Inc. Report on file at the California South Coastal Information Center.
- 2013 *Historic Structure Assessment, 2603 Dove Street, San Diego, California (APN) 452-674-32).*Prepared for Barzal and Scotti Real Estate Corporation. Report on file at the California South Coastal Information Center.
- 2013 Historic Structure Assessment at the Western Christian School, 3105 Padua Avenue, Claremont, California 91711 (APN 8671-005-053). Prepared for Western Christian School. Report on file at the City of Claremont.
- 2013 *Mitigation Monitoring Report for the 7th and F Street Parking Project, City of San Diego*. Prepared for DZI Construction. Report on file at the California South Coastal Information Center.
- 2013 *Mitigation Monitoring Report for the 1919 Spindrift Drive Project.* Prepared for V.J. and Uma Joshi. Report on file at the California South Coastal Information Center.
- 2013 Mitigation Monitoring Report for the Knight Residence Project, 7970 Roseland Avenue, La Jolla, California. Prepared for Mr. Dennis Knight. Report on file at the California South Coastal Information Center.
- 2013 *Mitigation Monitoring Report for the Sewer Group 799-750 Project.* Prepared for Burtech Pipeline. Report on file at the California South Coastal Information Center.
- 2013 Negative Cultural Resource Monitoring Report for the Citywide Pump Station Upgrades Group II Project. Prepared for Ortiz Corporation General Engineering Contractors. Report on file at the California South Coastal Information Center.
- 2013 Negative Cultural Resource Monitoring Report for the Citywide Pump Station Upgrades Group III Project, City of San Diego. Prepared for TC Construction, Inc. Report on file at the California

- South Coastal Information Center.
- 2013 *Phase I Cultural Resource Study for the 3364 Randy Lane Project, Chula Vista, California*. Prepared for H&M Construction. Report on file at the California South Coastal Information Center.
- 2013 Phase I Cultural Resources Survey for the Ecos Nuevo Project, Community of Nuevo, County of Riverside. Prepared for Ecos Energy, LLC. Report on file at the California Eastern Information Center.
- 2012 Cultural Resource Monitoring Report for the Sewer and Water Group 754 Project, City of San Diego (Project No. 177711/187301). Prepared for S.C. Valley Engineering, Inc. Report on file at the California South Coastal Information Center
- 2012 *Cultural Resource Monitoring Report for the Sewer Group 714 Project.* Prepared for Burtech Pipeline. Report on file at the California South Coastal Information Center.
- 2012 *Cultural Resource Monitoring Report for the Sewer and Water Group 780 Project.* Prepared for Burtech Pipeline. Report on file at the California South Coastal Information Center.
- 2012 *Mitigation Monitoring of the 47th Street Warehouse Project, San Diego, California.* Prepared for Aardema Development. Report on file at the California South Coastal Information Center.
- 2012 Mitigation Monitoring Report for the Florida Street Apartments Project (The Kalos Project).

  Prepared for Florida Street Housing Associates. Report on file at the California South Coastal Information Center.
- 2012 *Mitigation Monitoring Report for the Pacific Highway Trunk Sewer Project.* Prepared for HPS Mechanical. Report on file at the California South Coastal Information Center.
- 2011 Phase I Cultural Resource Study for the Wesley Palms Retirement Community Project, San Diego, California. Prepared for Front Porch Development Company. Report on file at the California South Coastal Information Center.

#### Kraft, Jennifer R. and Tracy A. Stropes

- 2013 *Phase I Cultural Resources Survey for the Orange Street Project.* Prepared for Mike Lesle. Report on file at the California Eastern Information Center.
- 2012 *Mitigation Monitoring Report for the 13th & Market Project*. Prepared for The Hanover Company. Report on file at the California South Coastal Information Center.
- 2012 Mitigation Monitoring Report for the T-Mobile West, LLC Telecommunications Candidate SD02867C (Presidio Park). Prepared for Michael Brandmann Associates. Report on file at the California South Coastal Information Center.

#### Kraft, Jennifer R., Tracy A. Stropes, and Brian F. Smith

2013 *Mitigation Monitoring Report for the Ariel Suites Project.* Prepared for Ariel Suites, LP. Report on file at the California South Coastal Information Center.

#### Smith, Brian F., Claire M. Allen, and Jennifer R. Kraft

2015 A Phase I and II Cultural Resource Report for the Lake Ranch Project, TR 36730, Riverside County, California. Prepared for Christopher Development Group. Report on file at the California

Eastern Information Center.

#### Smith, Brian F., Claire M. Allen, Mary M. Lenich, and Jennifer R. Kraft

2014 Phase I and Phase II Cultural Resource Assessment for the Citrus Heights II Project, TTM 36475, Riverside County, California. Prepared for CV Communities, LLC. Report on file at the California Eastern Information Center.

#### Smith, Brian F. and Jennifer R. Kraft

- 2016 Archaeological Test Plan for the Broadway Block Project City of San Diego Project No. 492554.
  Prepared for BOSA Development California, Inc. Report on file at the City of San Diego Development Services Department.
- 2016 Cultural Resource Survey and Archaeological Test Plan for the Maker's Quarter Block D Project, City of San Diego. Prepared for L2HP, LLC. Report on file at the City of San Diego Development Services Department.
- 2016 Cultural Resource Testing Program for the 1919 Pacific Highway Project City of San Diego City Preliminary Review PTS #451689 Grading and Shoring PTS #465292. Prepared for Wood Partners. Report on file at the City of San Diego Development Services Department.
- 2016 Historical Resource Research Report for the 2314 Rue Adriane Building, San Diego, California Project No. 460562. Prepared for the Brown Studio. Report on file at the City of San Diego Development Services Department.
- 2016 Historical Resource Research Report for the 4921 Voltaire Street Building, San Diego, California Project No. 471161. Prepared for Sean Gogarty. Report on file at the City of San Diego Development Services Department.
- 2016 Historical Resource Research Report for the 5147 Hilltop Drive Building, San Diego, California Project No. 451707. Prepared for JORGA Home Design. Report on file at the City of San Diego Development Services Department.
- 2016 Historical Resource Research Report for the Midway Drive Postal Service Processing and Distribution Center 2535 Midway Drive San Diego, California 92138 Project No. 507152. Prepared for Steelwave, LLC. Report on file at the City of San Diego Development Services Department.
- 2016 Historic Resource Technical Report for 9036 La Jolla Shores Lane La Jolla, California Project No. 471873. Prepared for Eliza and Stuart Stedman. Report on file at the City of San Diego Development Services Department.
- 2015 Cultural Resource Mitigation Monitoring Program for the Urban Discovery Academy Project.
  Prepared for Davis Reed Construction, Inc. Report on file at the City of San Diego Development Services Department.
- 2015 Cultural Resource Survey and Archaeological Test Plan for the 520 West Ash Street Project, City of San Diego. Prepared for Lennar Multifamily Communities. Report on file at the City of San Diego Development Services Department.
- 2015 Cultural Resource Survey and Archaeological Test Plan for the 1919 Pacific Highway Project City of San Diego City Preliminary Review PTS #451689 Grading and Shoring PTS #465292. Prepared for Wood Partners. Report on file at the City of San Diego Development Services Department.

- 2015 Cultural Resource Survey and Archaeological Test Plan for the Bayside Fire Station Project, City of San Diego. Prepared for Civic San Diego. Report on file at the City of San Diego Development Services Department.
- 2015 Cultural Resource Survey and Archaeological Test Plan for the Kettner and Ash Project, City of San Diego. Prepared for BOSA Development California, Inc. Report on file at the City of San Diego Development Services Department.
- 2015 *Cultural Resource Survey and Archaeological Test Plan for the PRIME Project.* Prepared for InDev, Inc. Report on file at the City of San Diego Development Services Department.
- 2015 *Cultural Resource Testing Program for the BOSA Lot 1 Project, City of San Diego.* Prepared for BOSA Development California, Inc. Report on file at the City of San Diego Development Services Department.
- 2015 Historical Resource Research Report for the 921 Muirlands Drive Building, San Diego, California 92037. Prepared for Stephen Karas. Report on file at the California South Coastal Information Center.
- 2015 Historical Resource Research Report for the 1311 Sutter Street Building, San Diego, California 92103. Prepared for A.K. Smith. Report on file at the California South Coastal Information Center.
- 2015 Historical Resource Research Report for 16929 West Bernardo Drive, San Diego, California. Prepared for Rancho Bernardo LHP, LLC. Report on file at the City of San Diego Development Services Department.
- 2015 Historical Resource Research Report for the 2002-2004 El Cajon Boulevard Building, San Diego, California 92014. Prepared for T.R. Hale, LLC. Report on file at the California South Coastal Information Center.
- 2015 *Historical Resource Research Report for the 4319-4321 Florida Street Building, San Diego, California 92104.* Prepared for T.R. Hale, LLC. Report on file at the California South Coastal Information Center.
- 2015 *Historic Resource Technical Report for 726 Jersey Court San Diego, California Project No. 455127.* Prepared for Chad Irwin. Report on file at the California South Coastal Information Center.
- 2015 *Historic Resource Technical Report for 1111 Golden Gate Drive San Diego, California.* Prepared for Alexis and Shawna Volen. Report on file at the California South Coastal Information Center.
- 2015 *Islenair Historic Sidewalk Stamp Program for Sewer and Water Group 3014, City of San Diego.* Prepared for Ortiz Corporation. Report on file at the California South Coastal Information Center.
- 2015 A Negative Cultural Resources Survey Report for the Bonita 14 Project, San Diego County, California. Prepared for Southwest Management Company. Report on file at the California South Coastal Information Center.
- 2015 A Phase I and II Cultural Resources Assessment for the Decker Parcels II Project, Planning Case No. 36962, Riverside County, California. Prepared for Trammell Crow Southern California Development, Inc. Report on file at the California Eastern Information Center.

- 2015 A Phase I Cultural Resources Assessment for the Idyllwild Community Center Project, Conditional Use Permit No. 3673-RI, Riverside County, California. Prepared for San Jacinto Mountain Community Center. Report on file at the California Eastern Information Center.
- 2014 Archaeological Test Plan for the Atmosphere Project, City of San Diego. Prepared for Wakeland Housing and Development Corporation. Report on file at the City of San Diego Development Services Department.
- 2014 Archaeological Test Plan for the Ballpark Village Project, San Diego, California. Prepared for Ballpark Village, LLC. Report on file at the City of San Diego Development Services Department.
- 2014 *Cultural Resource Survey and Archaeological Test Plan for the Idea1 Project, City of San Diego.*Prepared for Lowe Enterprises Real Estate Group. Report on file at the City of San Diego Development Services Department.
- 2014 Cultural Resource Survey and Archaeological Test Plan for the Lennar 15<sup>th</sup> and Island Project, City of San Diego. Prepared for Lennar Multifamily Communities. Report on file at the City of San Diego Development Services Department.
- 2014 Historical Resource Research Report for 2850 Sixth Avenue, San Diego, California (Project No. 392445). Prepared for Zephyr Partners RE, LLC. Report on file at the City of San Diego Development Services Department.
- 2014 *Phase I Cultural Resource Survey for the Hotel Felicita Project, City of Escondido, California (APNs 238-102-41 and -45).* Prepared for Blue Light Capital Corporation. Report on file at the California South Coastal Information Center.
- 2013 *Cultural Resources Study for the Los Peñasquitos Adobe Drainage Project.* Prepared for HELIX Environmental Planning, Inc. Report on file at the California South Coastal Information Center.
- 2013 Cultural Resources Study for the Rancho Peñasquitos Adobe Drainage MND Project, San Diego County, California (CSD-04.03). Prepared for HELIX Environmental Planning, Inc. Report on file at the California South Coastal Information Center.

#### Smith, Brian F., Jennifer R. **Kraft**, and Mary M. Lenich

2015 A Phase I and II Cultural Resources Assessment for the Decker Parcels I Project, Planning Case No. 36950, Riverside County, California. Prepared for Trammell Crow Southern California Development, Inc. Report on file at the California Eastern Information Center.

#### Smith, Brian F. and Jennifer R.K. **Stropes**

- 2018 Historic Structure Assessment for 1615 Summit Avenue, Cardiff, California. Prepared for Pomegranate Studio, LLC. Report on file at the California South Coastal Information Center.
- 2016 *Historical Resource Research Report for the 1852-1866 Bacon Street Buildings San Diego, California 92107.* Prepared for Cartega International. Report on file at the City of San Diego Development Services Department.
- 2016 Historical Resource Research Report for 2001 Fourth Avenue, San Diego, California Project No. 523694. Prepared for H.G. Fenton Company. Report on file at the City of San Diego Development Services Department.

- Smith, Brian F., Jennifer R.K. Stropes, and Elena C. Goralogia
  - 2018 Building Documentation, Nathaniel Hinckley Residence, 26300 Mission Road, Loma Linda, San Bernardino County, California. Prepared for Lennar Homes of California. Report on file at the California South Central Coastal Information Center.

#### Smith, Brian F., Tracy A. Stropes, Tracy M. Buday, and Jennifer R. Kraft

- 2015 *Mitigation Monitoring and Reporting Program for the 1900 Spindrift Drive Cabana and Landscape Improvements Project, La Jolla, California*. Prepared for Darwin Deason. Report on file at the California South Coastal Information Center.
- 2015 Mitigation Monitoring and Reporting Program for the 1912 Spindrift Drive Landscape Improvements Project, La Jolla, California. Prepared for Darwin Deason. Report on file at the California South Coastal Information Center.

#### Stropes, J.R.K. and Brian F. Smith

- 2020 Historic Structure Assessment for the Palomar Health Downtown Campus and Medical Offices, Escondido, California. Prepared for Integral Communities. Report on file at City of Escondido.
- Historical Resource Research Report for the 4143 Park Boulevard Building, San Diego, California 92103. Prepared for Bernardini Investments, LLC. Report on file at the City of San Diego.
- Historical Resource Research Report for the 6375 Avenida Cresta Building, San Diego, California 92037. Prepared for Jeffrey and Anne Blackburn. Report on file at the City of San Diego.
- 2019 Mitigation Monitoring Report for the 915 Grape Street Project, City of San Diego. Prepared for Bayview SD, LLC. Report on file at the City of San Diego Development Services Department.
- 2019 Cultural Resources Survey Report for the Grove Residences Project, Rancho Santa Fe, San Diego County, California. Prepared for Beach City Builders, Inc. Report on file at the County of San Diego.
- 2019 Historical Resource Research Report for the Otto and Marcia Koehler/Robert Mosher and Roy Drew Residence, 1874 Spindrift Drive, La Jolla, California 92037. Prepared for Mark Ives. Report on file at the City of San Diego.
- 2019 Historical Resource Analysis Report for the 169 and 171 Fifth Avenue Buildings, City of Chula Vista, San Diego County, California. Prepared for Turner Impact Capital. Report on file at the City of Chula Vista.
- 2019 Historic Structure Assessment for the 1409 South El Camino Real Building, San Clemente, California. Prepared for Shoreline Dental Studio. Report on file at the City of San Clemente.
- 2019 Historical Resource Research Report for the 212 West Hawthorn Street Building, San Diego, California 92101. Prepared for Jacob Schwartz. Report on file at the City of San Diego.
- 2019 A Phase I Cultural Resource Report for the Meritage Homes Project, TTM 37715, Riverside County, California. Prepared for MLC Holdings, Inc. Report on file at the California Eastern Information Center.
- 2019 Historical Resource Research Report for the 1142-1142 ½ Prospect Street Building, San Diego, California 92037. Prepared for LLJ Ventures. Report on file at the City of San Diego.

- Historical Resource Research Report for the 3000-3016 University Avenue/3901-3915 30<sup>th</sup> Street Building, San Diego, California 92037. Prepared for Cirque Hospitality. Report on file at the City of San Diego.
- 2019 Historic Structure Assessment for the 125 Mozart Avenue Building, Cardiff, California. Prepared for Brett Farrow. Report on file at the City of Encinitas.
- 2019 Historical Resource Research Report for the 3435 Morena Boulevard Building, San Diego, California 92117. Prepared for Carlos Sarno. Report on file at the City of San Diego.
- 2019 Cultural Resources Study for the Fontana Santa Ana Industrial Center Project, City of Fontana, San Bernardino County, California. Prepared for T&B Planning, Inc. Report on file at the California South Central Coastal Information Center.
- 2019 Historical Resource Technical Report for 817-821 Coast Boulevard South, La Jolla, California. Prepared for Design Line Interiors. Report on file at the City of San Diego.
- 2019 Historical Resource Research Report for the 3093-3095 El Cajon Boulevard Addition, San Diego, California 92014. Prepared for Mayfair Communities. Report on file at the City of San Diego.
- 2019 Historical Resource Research Report for the 3829 Texas Street Building, San Diego, California 92014. Prepared for Blue Centurion Homes. Report on file at the California South Coastal Information Center.
- 2019 Section 106 Assessment for the Proposed Airport Development Plan (Proposed Action) at the San Diego International Airport, City of San Diego, California. Prepared for San Diego County Regional Airport Authority. Report on file at Brian F. Smith and Associates, Inc.
- 2018 Historical Resource Research Report for the 3925-3927 Illinois Street Building, San Diego, California 92104. Prepared for Park Pacifica, LLC. Report on file at the City of San Diego.
- 2018 Phase I Cultural Resource Survey for the Bancroft Street Residences Project, San Diego, California. Prepared for John Ryan. Report on file at the California South Coastal Information Center.
- Historical Resource Research Report for the 5734-5750 Montezuma Road Buildings, San Diego, California 92115. Prepared for Lou Haberkern. Report on file at the City of San Diego.
- 2018 Historic Structure Assessment for the 1534 Magnolia Avenue, Carlsbad, California. Prepared for Ladwig Design Group, Inc. Report on file at the California South Coastal Information Center.
- 2017 Phase I Cultural Resource Survey for the Lookout Residences Project, City of San Diego. Prepared for Justin Mandelbaum. Report on file at the California South Coastal Information Center.
- 2016 Cultural Resource Monitoring Report for the Sewer and Water Group 758 Project City of San Diego Project No. 230024 Sewer WBS No. B-00365; Water WBS No. B-00074. Prepare for Burtech Pipeline, Inc. Report on file at the California South Coastal Information Center.
- 2016 Phase I Cultural Resource Survey for the 2499 Pacific Highway Project City of San Diego CCDP/CCPDP/CDP/CUP No. 2016-30 APN 533-021-01. Prepared for Gary Mansour. Report on file at the California South Coastal Information Center.

2016 Results of a Cultural Resource Testing Program for the Maker's Quarter – Block D Project, City of San Diego. Prepared for L2HP, LLC. Report on file at the California South Coastal Information Center.

#### Stropes, J.R.K., Elena C. Goralogia, and Brian F. Smith

2018 Historical Resource Research Report for the 7404 Hillside Drive Building, San Diego, California 92037. Prepared for Museum of Contemporary Art of San Diego. Report on file at the California South Coastal Information Center.

#### Stropes, J.R.K. and Jillian L. Hahnlen

2019 Historic Structure Assessment for the 207 13th Street Building, Del Mar, California. Prepared for Donald A. Countryman Design Associates, Inc. Report on file at the California South Coastal Information Center.

#### Stropes, J.R.K., Tracy A. Stropes, and Brian F. Smith

- 2019 Cultural Resources Study for the 3868-3900 Sepulveda Boulevard Project, City of Culver City, Los Angeles County, California. Prepared for Sepulveda Suites, Inc. Report on file at the City of Culver City.
- 2019 Cultural Resources Study for the Commerce Logistics Center Project, 5200 Sheila Street, Commerce, California 90040. Prepared for T&B Planning, Inc. Report on file at the City of Commerce.
- 2019 A Section 106 (NHPA) Historic Resource Study for the Marja Acres Project, Carlsbad, San Diego County, California. Prepared for NUWI Carlsbad, LLC. Report on file at the United States Army Corps of Engineers Regulatory Division.
- 2016 Results of the Mitigation Monitoring Program for the Amitai Residence Project 2514 Ellentown Road La Jolla, California 92037 Project No. 388734. Prepared for David Amitai. Report on file at the California South Coastal Information Center.

#### Stropes, Tracy A., Jennifer R. Kraft, and Brian F. Smith

2016 Cultural Resources Study for the Ocean Breeze Ranch Project, Bonsall, San Diego County, California (PDS2015-MPA-15-011). Prepared for Ocean Breeze Ranch, LLC. Report on file at the California South Coastal Information Center.

#### Stropes, Tracy A., J.R.K. Stropes, and Brian F. Smith

- 2019 A Cultural Resources Assessment for the 8801 East Marginal Way Project, City of Tukwila, King County, Washington. Prepared for CenterPoint Properties Trust. Report on file with the City of Tukwila, Washington.
- 2019 A Cultural Resources Study for the Majestic Chino Heritage Project, City of Chino, San Bernardino County, California. Prepared for T&B Planning, Inc. Report on file with the City of Chino.
- 2019 Cultural Resources Study for the Ocean Breeze Ranch Project, Bonsall, San Diego County, California. Prepared for Ocean Breeze Ranch, LLC. Report on file at the County of San Diego.

#### Stropes, Tracy A., Brian F. Smith, and Jennifer R. **Kraft**

2015 Results of the Mitigation Monitoring Program for the Keating Residence Project, La Jolla, California. Prepared for Brian Keating. Report on file at the California South Coastal Information Center.

#### **Contributing Author /Analyst**

- 2015 Faunal Analysis and Report Section for *Cultural Resource Data Recovery and Mitigation Monitoring Program for Site SDI-10,237 Locus F, Everly Subdivision Project, El Cajon, California* by Tracy A. Stropes and Brian F. Smith. Prepared for Shea Homes. Report on file at the California South Coastal Information Center.
- 2011 Faunal Analysis and Report Section for *A Cultural Resource Data Recovery Program for SDI-4606 Locus B for St. Gabriel's Catholic Church, Poway, California* by Brian F. Smith and Tracy A. Stropes.
  Prepared for St. Gabriel's Catholic Church. Report on file at the California South Coastal
  Information Center.
- 2010 Faunal Analysis and Report Section for *An Archaeological Study for the 1912 Spindrift Drive Project, La Jolla, California* by Brian F. Smith and Tracy A. Stropes. Prepared for Island Architects. Report on file at the California South Coastal Information Center.
- 2010 Faunal Analysis and Report Section for Results of a Cultural Mitigation and Monitoring Program for Robertson Ranch: Archaic and Late Prehistoric Camps near the Agua Hedionda Lagoon by Brian F. Smith. Prepared for McMillan Land Development. Report on file at the California South Coastal Information Center.
- 2009 Faunal Identification for "An Earlier Extirpation of Fur Seals in the Monterey Bay Region: Recent Findings and Social Implications" by Diane Gifford-Gonzalez and Charlotte K. Sunseri. *Proceedings of the Society for California Archaeology, Vol. 21, 2009*

# APPENDIX B

**Archaeological Records Search Results** 

(Deleted for Public Review; Bound Separately)

# APPENDIX C

**NAHC Sacred Lands File Search Results** 

(Deleted for Public Review; Bound Separately)