ATTACHMENT 6 Phase 1 Environmental Site Assessment 3584 Bullock Lane



PHASE I ENVIRONMENTAL SITE ASSESSMENT

3584 Bullock Lane San Luis Obispo, California 93401

September 21, 2018 Haro Environmental Project 2704-2018

Prepared for:

Bullock Ranch, LLC C/O Mr. Barry Ephraim 125 South Bowling Green Way Los Angeles, California 90049

Prepared by:

Ellot R. Haw

Elliot R. Haro Principal Scientist

Section	Pag	<u>e</u>
EXECUTIV	E SUMMARY	i
1.0 INTROI	DUCTION	1
1.1	PURPOSE	
1.2	SCOPE OF SERVICES	
2.0 SITE SF	TTING	4
2.1	SITE DESCRIPTION	
2.2	REGIONAL GEOLOGY AND HYDROGEOLOGY	4
2.3	ADJOINING AREA LAND USE	
2.4	LOCATION AND LEGAL DESCRIPTIONS	6
2.5	USER PROVIDED INFORMATION	
	2.5.1 Title Records	6
	2.5.2 Environmental Liens or Activity and Use Limitations	6
	2.5.3 Specialized Knowledge	
	2.5.4 Commonly Known or Reasonably Ascertainable Information	6
	2.5.5 Valuation Reduction for Environmental Issues	
	2.5.6 Owner, Property Manager, and Occupant Information	7
	2.5.7 Reason for Performing Phase I ESA	
	2.5.8 Other	7
2.6	ENVIRONMENTAL LIENS	7
3.0 RECOR	DS REVIEW	8
3.1	RESULTS OF DATABASE SEARCH	8
	3.1.1 Subject Property	8
	3.1.2 Adjacent and/or Nearby Properties	
	3.1.3 Orphan List	
	3.1.4 Non-ASTM Issues	9
3.2	OTHER RECORDS REVIEWED	9
	3.2.1 Public Agency Records	9
	3.2.2 Previous Environmental Reports10	0
4.0 SITE HI	STORY	1
4.1	AERIAL PHOTOGRAPHS	
4.2	HISTORICAL TOPOGRAPHIC MAPS	
4.3	SANBORN® FIRE INSURANCE MAPS14	-
4.4	CITY DIRECTORIES	
4.5	OIL AND GAS MAPS14	
4.6	CRUDE OIL PIPELINES1	
4.7	CHAIN OF TITLE RECORDS1	
5.0 SITE RI	CONNAISSANCE AND INTERVIEWS10	6
5.0 STTE KI 5.1	SITE RECONNAISSANCE	
J.I		

	5.1.1	Methodology and Limiting Conditions	16
	5.1.2	Current Use of the Property and Adjoining Properties	16
	5.1.3	General Description of Structures	
	5.1.4	Interior and Exterior Observations	17
	5.1.5	Hazardous Substances and Petroleum Products	17
	5.1.6	Unidentified Substance Containers	17
	5.1.7	Storage Tanks	18
	5.1.8	Odors	18
	5.1.9	Pools of Liquid	18
	5.1.10	Drums	18
	5.1.11	Indications of Polychlorinated Biphenyls (PCBs)	18
	5.1.12	Other Conditions of Concern	18
5.2	INTE	RVIEWS	19
6.0 FINDING	GS, COI	NCLUSTIONS AND RECOMMENDATIONS	20
7.0 STANDA	RD OF	CARE	21
8.0 REFERE	NCES.		23

TABLES

<u>Table</u>

TABLE 2-1 SITE LOCATION AND LAND USE4TABLE 2-2 PHYSICAL AND ENVIRONMENTAL CHARACTERISTICS5TABLE 4-1 HISTORICAL AERIAL PHOTOGRAPHS REVIEWED11TABLE 4-2 HISTORICAL TOPOGRAPHIC MAPS REVIEWED13

PLATES

Plate1	Site Vicinity Map
Plate 2	Site and Adjacent Land Use Map

APPENDICES

- Appendix A Regulatory Records and Historical Documentation Reports <u>Environmental Data Resources:</u> Radius Map with Geocheck®, Aerial Photo Decade Package, Historical Topographic Map Report, Sanborn® Certified Map Report, City Directory Image Report
- Appendix B –Interview and Research Documentation
- Appendix C Photolog
- Appendix D Qualifications

Page

EXECUTIVE SUMMARY

This Phase I Environmental Site Assessment (Phase I ESA) of the property located at 3584 Bullock Lane in the City of San Luis Obispo, California (the Site) was performed by Haro Environmental for Bullock Ranch, LLC. Haro Environmental performed this Phase I ESA consistent with the American Society for Testing and Materials (ASTM) Practice E-1527-13, *Standard Practice for Environmental Site Assessments: Phase I Environmental Site Assessment Process* (ASTM Standard). Exceptions to, or deletions from, this practice are described in this report.

The purpose of this assessment was to identify known, potential or historic recognized environmental conditions (RECs) resulting from historic and/or current uses of hazardous substances or petroleum products at the Site. We understand Bullock Ranch, LLC is considering purchasing the Site and is interested in qualifying for the liability protections granted under the Comprehensive Environmental Response, Compensation, and Liability Act (CERCLA). The findings of this environmental assessment are based on Haro Environmental's knowledge of the Site from observations and information gathered during this Phase I ESA.

The Site is an approximately 5.6-acre property. The northern portion of the Site is currently vacant, undeveloped land. The central portion of the Site is used for storage and welding. Development at the Site occurs at the southwest portion and includes one residence, one barn, and a storage shed. Multiple temporary structures (e.g., travel trailers and C-trains) and several outbuildings are present. The Site has been designated San Luis Obispo County Assessor's Parcel Number 053-061-053. Undeveloped land and rural residential land uses are present to the north, northeast, east, and southeast, and Bullock Lane followed by railroad tracks are present to the southwest.

Results of a regulatory agency database search indicate the Site is not listed in any of the databases searched by EDR. Several nearby properties were listed in the databases searched, however, based on either the distance from the Site, the location of these properties relative to the Site (i.e., at a lower elevation), or on the type of listing (non-release facility with no violations), these nearby listed properties are not expected to pose an environmental concern to the Site.

A review of historic aerial photographs, topographic maps and city directories listings indicate the Site vacant, undeveloped land from at least 1897 through at least 1939, developed with the residence and barn by at least 1949, used for storage by at least 1989, and in its present day configuration by at least 2005.

A reconnaissance of the Site was conducted by a Haro Environmental representative on August 29, 2018 accompanied by Mr. Mike Fontes, Site tenant for the last 34 years. During the reconnaissance, Haro Environmental observed quantities of used motor oil (5-gallon buckets and 55-gallon drums) and multiple automotive batteries near the welding area. Minor staining of the soil surface beneath the motor oil storage was observed. Multiple non-functioning automobiles and equipment were observed near the center of the Site with minor soil staining present. Two groundwater wells were observed at the Site with one adjacent to the north of the residence and the other west of the welding area. Two above-ground storage tanks (ASTs) were observed west of the welding area and are reportedly used to store well water.

Based on the data gathered and reviewed during this Phase I ESA, Haro Environmental identified the following recognized environmental condition:

• The presence of 5-gallon buckets and 55-gallon drums of used motor oil without secondary containment.

The 5-gallon buckets and 55-gallon drums of waste oil should be removed from the Site and disposed of in accordance with applicable state and local rules and regulations. Because no significant stating of the soil beneath the waste oil storage was noted during the site reconnaissance, the presence of 5-gallon buckets and 55-gallon drums of waste oil is not expected to pose a significant environmental concern to soil, soil vapor, and groundwater beneath the Site.

During preparation of this Phase I ESA, Haro Environmental identified the following conditions to note:

- The presence of automotive batteries.
- The presence of used auto tires.
- The presence of stained soil and asphalt.
- The presence of non-functioning automobiles and equipment

The presence of automotive batteries, used auto tires, stained soil and asphalt, and non-functioning automobiles and equipment should be removed from the Site and disposed of in accordance with applicable state and local rules and regulations, and are not expected to pose a significant environmental concern to soil, soil vapor, and groundwater beneath the Site.

1.0 INTRODUCTION

This Phase I Environmental Site Assessment (Phase I ESA) of the property located at 3584 Bullock Lane in the City of San Luis Obispo, California (the Site) was performed by Haro Environmental for Bullock Ranch, LLC. A site vicinity map is provided on Plate 1. Haro Environmental performed this Phase I ESA consistent with the American Society for Testing and Materials (ASTM) Practice E-1527-13, *Standard Practice for Environmental Site Assessments: Phase I Environmental Site Assessment Process* (ASTM Standard). Exceptions to, or deletions from, this practice are described in Section 7.0 this report.

1.1 PURPOSE

This Phase I ESA was conducted in an effort to identify known, potential or historic recognized environmental conditions (RECs) resulting from historic and/or current uses of the Site. We understand this information will be used to qualify for the liability protections granted under the Comprehensive Environmental Response, Compensation, and Liability Act (CERCLA). The ASTM Standard defines a REC as:

"The presence or likely presence of any hazardous substances or petroleum products in, on, or at a property: (1) due to any release to the environment; (2) under conditions indicative of a release to the environment; or (3) under conditions that pose a material threat of a future release to the environment." The term includes hazardous substances or petroleum products even under conditions in compliance with laws. The term is not intended to include *de minimis* conditions that generally do not present a threat to human health or the environment and that generally would not be the subject of an enforcement action if brought to the attention of appropriate governmental agencies. Conditions determined to be *de minimis* are not recognized environmental conditions"

The ASTM Standard defines a historical REC as:

"An environmental condition which in the past would have been considered a recognized environmental condition, but which may or may not be considered a recognized environmental condition currently." For example, a historical REC could be identified if a past release of any hazardous substances or petroleum products has occurred in connection with the property and has

been remediated to the satisfaction of the lead regulatory agency as evidenced by a no further action letter or a case closure determination.

At the request of Bullock Ranch, LLC, whom we understand is considering purchasing the Site, Haro Environmental has completed this Phase I ESA. This report is subject to the limitations presented in this Phase I ESA report.

This report describes Haro Environmental's assessment methodology, presents our findings, and provides our opinion as to the potential presence of RECs in connection with the Site.

1.2 SCOPE OF SERVICES

The scope of services conducted for this study included the following tasks:

- Perform an on-site reconnaissance to identify indicators of the existence of hazardous materials or petroleum products.
- Observe adjacent or nearby properties from the Site and public thoroughfares in an attempt to see if such properties are likely to use, store, generate, or dispose of hazardous materials or petroleum products.
- Obtain and review an environmental records database search from Environmental Data Resources, Inc. (EDR) to acquire information about the potential for hazardous materials to exist at on-site or at nearby properties.
- Review the current U.S. Geological Survey (USGS) topographic map to obtain information about topography and uses of the Site and nearby properties.
- Review historic aerial photographs, topographic maps, and city directories listings to obtain information about historic uses of the Site and adjacent properties.
- Review California Division of Oil and Gas records to obtain information about historic oil and gas activity in the vicinity of the Site.

- Conduct interviews with persons familiar with the Site development and local and/or State government agencies to obtain information about current and historic uses of the property.
- Prepare this report documenting the findings of the Phase I study.

Our scope of services did not include any inquiries with respect to non-scope ASTM considerations including but not limited to asbestos containing materials, radon gas, lead-based paint, lead in drinking water, mold, wetlands, regulatory compliance, cultural and historic resources, industrial hygiene, health and safety, ecological resources, endangered species, indoor air quality, electromagnetic fields or geologic hazards.

2.0 SITE SETTING

The Site setting presented in this section describes the condition of the Site at the time of the Phase I ESA. Tables 2-1 and 2-2 summarize the physical characteristics of the Site and adjoining properties. A Site and Adjacent Land Use Map is provided on Plate 2.

2.1 SITE DESCRIPTION

Table 2-1 provides a summary of the physical location and size of the Site, as well as the current uses. This information was obtained from review of various maps (such as topographic maps and tax assessor maps), aerial photographs, and a site visit. Additional site description information was obtained during the site visit; please refer to the Section 5.0 of the report that covers site reconnaissance information.

TABLE 2-1	
SITE LOCATION AND LAND	USE

Parameter	Information/Comments
Location	The Site is located at the north side of Bullock Lane in an area of rural
	residential land uses.
Assessor's Parcel No. (APN)	053-061-053
Section, Township, and Range	Section 1, Township 31 South, Range 12 East of the Mount Diablo
	Base and Meridian.
Current Use	The Site is currently in residential land use and is developed with
	one residence, a barn, and multiple storage sheds.

2.2 REGIONAL GEOLOGY AND HYDROGEOLOGY

Information on regional geology and hydrogeology is presented in Table 2-2. This information was obtained from published data and maps of the Site vicinity.

Geologic/Hydrogeologic	
Parameter	Information/Comments
Site Topography	Based on a review of the USGS San Luis Obispo, California 7.5 minute Topographic Quadrangle Map dated 2012, elevation at the Site ranges from approximately 215 feet above Mean Sea Level (MSL) at the southwest corner to approximately 240 feet above MSL at the northwest corner, with relief across the Site generally sloping to the southwest. Surface/stormwater water runoff flows towards Bullock Lane.
Site Geology and Soil Types	The Site is located within the Coast Ranges of the California Geomorphic Provinces (CGS, 2002). The Coast Ranges are characterized by a series of northwest trending ranges and valleys, sub-parallel to faults branching from the San Andres Fault. These ranges extend into southern California and are bound on the east by the Great Valley, on the south by the Transverse Ranges, to the west by the Pacific Ocean, and to the north by the Klamath Mountains.
	According to the Geologic Map of the San Luis Obispo 7.5-Minute Quadrangle (CGS, 2010), the Site is underlain by Holocene- to late- Pleistocene-aged alluvial flood plain deposits. Beneath the alluvium is bedrock of the Jurassic-Cretaceous age Franciscan Formation. The Franciscan Formation is dominated by serpentinite, metavolcanic rocks, chert, and greywacke sandstone (DWR, 1975).
	According to the Geocheck® section of the EDR report (Appendix A), soils at the Site are dominated by the Cropley soils. Cropley soils have a clay surface texture with a high shrink-swell potential, and are classified by very slow infiltration rates and are moderately well drained.
Site Hydrogeologic Setting	The Site is not located within a groundwater basin as defined in California's Groundwater Bulletin 118 (DWR, 2017).
	According to the GeoCheck® section of the EDR report (Appendix A), there are no groundwater wells located within a one-quarter mile radius of the Site. Two groundwater wells were observed at the Site and the locations are indicated on Plate 2.

 TABLE 2-2

 PHYSICAL AND ENVIRONMENTAL CHARACTERISTICS

2.3 ADJOINING AREA LAND USE

A drive-by survey of the area adjoining to the Site was performed by Haro Environmental personnel on August 29, 2018. The results of this survey indicate rural residential land uses are present to the west, undeveloped land to the north and east, and Bullock Lane followed by railroad tracks to the southwest. Site and adjoining land uses are depicted on Plate 2.

2.4 LOCATION AND LEGAL DESCRIPTIONS

The Site is located on the north side of Bullock Lane, southeast of Orcutt Road, and is identified by the County of San Luis Obispo Assessors office as APN 053-061-053.

2.5 USER PROVIDED INFORMATION

Mr. Barry Ephraim, Partner with Bullock Ranch, LLC, was interviewed for actual knowledge pertaining to the Site to help identify the possibility of RECs in connection with the Site. A copy of a user questionnaire completed by Mr. Ephraim is provided in Appendix B. The results of the interview are provided below.

2.5.1 Title Records

Haro Environmental was provided and reviewed the Preliminary Title Report dated August 3, 2018 prepared by First American Title Company. No information regarding deed restrictions or environmental liens were noted during our review of the August 3, 2018 Preliminary Title Report. A copy of the Title Report is provided in Appendix B.

2.5.2 Environmental Liens or Activity and Use Limitations

Mr. Ephraim is unaware of any information pertaining to environmental liens or activity and use limitations for the Site. Haro Environmental was not provided with a copy of an environmental lien records search for the Site.

2.5.3 Specialized Knowledge

Mr. Ephraim did not provide Haro Environmental with any information pertaining to specialized knowledge or experience regarding the Site.

2.5.4 Commonly Known or Reasonably Ascertainable Information

Mr. Ephraim did not provide Haro Environmental with and was not aware of any information pertaining to commonly known or reasonably ascertainable information about the Site with the exception of the present use of the Site for welding and vehicle storage.

2.5.5 Valuation Reduction for Environmental Issues

Mr. Ephraim was not aware of and did not provide Haro Environmental with any information pertaining to a valuation reduction for the Site relative to any known environmental issues.

2.5.6 Owner, Property Manager, and Occupant Information

Mr. Ephraim indicated that based on his knowledge and experience related to the property, there are no obvious indicators that point to the presence or likely presence of contamination at the Site.

2.5.7 Reason for Performing Phase I ESA

The purpose of this Phase I ESA was to assess the environmental conditions of the Site, taking into account commonly and reasonably ascertainable information.

2.5.8 Other

No other information pertinent to the condition of the Site was provided to Haro Environmental by Mr. Ephraim.

2.6 ENVIRONMENTAL LIENS

No environmental lien search was conducted by the preparer or the user of this Phase I report.

3.0 RECORDS REVIEW

Government agency database records are sources of information that may be helpful in evaluating activities that may have contributed to a release of hazardous substances or petroleum products to soil and/or groundwater. Haro Environmental contracted a government agency database search from EDR. A copy of the EDR report, which specifies the approximate minimum search distance for each public list as defined in the ASTM Standard, is included as Appendix A.

The subject Site was not listed in any of the databases searched by EDR.

Results of the regulatory agency database search performed by EDR indicate multiple properties are listed within the approximate minimum search distance, however, based on either distance from the Site, the topographic position relative to the Site (i.e., at a lower elevation), or on the nature of the listing (non-release site or site with no violations), these nearby listed properties would not be expected to pose an environmental concern to the Site (see Appendix A for a complete listing of properties reported and acronyms used by EDR).

3.1 RESULTS OF DATABASE SEARCH

The following sections contain information on the results of the government records search conducted by EDR. Opinions presented below are based on information provided in EDR's report (unless otherwise noted) and on criteria such as distance from the Site, anticipated groundwater movement direction in the vicinity of the Site, and the nature of any reported unauthorized releases. In assessing the potential impact to buildings materials, soil, soil vapor, and/or groundwater beneath the Site, the shallowest groundwater was considered with an anticipated groundwater movement direction assumed to follow the local topographic gradient to the southwest.

3.1.1 Subject Property

The Site was not listed in any of the databases searched by EDR.

3.1.2 Adjacent and/or Nearby Properties

Multiple properties near the Site were listed in the databases searched by EDR, however, based on either distance from the Site or on the nature of the listing (non-release site), none of these nearby listed properties would be expected to pose an environmental concern to the Site (see Appendix A for a complete listing of properties reported and acronyms used by EDR).

3.1.3 Orphan List

Sites not plotted by EDR due to poor or inadequate address information are referred to as orphan sites. There were two unmapped orphan sites listed in the EDR Report. The orphan summary/unmapped sites report was reviewed by Haro Environmental to assess the potential for off-site properties to affect the subject Site. Because they have incomplete addresses, these orphan sites are not practically reviewable as defined by the ASTM standard. However, based upon the street names, locations reported, and Haro Environmental's knowledge of the area, the orphan/unmapped sites identified by EDR would not be expected to pose a significant environmental concern to subsurface soils, soil vapor, or groundwater at the Site.

3.1.4 Non-ASTM Issues

Assessment of non-ASTM issues including but not limited to asbestos containing materials, lead-based paint, lead in drinking water, mold, regulatory compliance, cultural and historic resources, industrial hygiene, health and safety, ecological resources, endangered species, indoor air quality, electromagnetic fields or geologic hazards were not included as part of this Phase I ESA.

3.2 OTHER RECORDS REVIEWED

The following additional sources of information were reviewed as part of this Phase I ESA.

3.2.1 Public Agency Records

Building permit information was requested from the City of San Luis Obispo Planning and Building Department and no information was obtained. Building permit information was also requested from the County of San Luis Obispo Planning and Building Department and as of the writing of this report the County has not responded to our request for information. If the County provides information after the Phase I ESA report is published that changes the findings of this Phase I ESA, an addendum letter will be forwarded to Bullock Ranch, LLC detailing the findings and providing an opinion regarding the potential to impact soil, soil vapor, and/or groundwater beneath the Site.

The following additional public agencies were contacted regarding files for the Site and indicated they do not maintain files for the Site.

- County of San Luis Obispo Environmental Health Services (CSLOEHS)
- California Department of Toxic Substances Control (Envirostor Website)
- County of San Luis Obispo Air Pollution Control District
- City of San Luis Obispo Fire Department
- Central Coast Regional Water Quality Control Board
- State Water Resources Control Board (Geotracker website)

3.2.2 Previous Environmental Reports

No previous environmental reports were provided to Haro Environmental for review.

4.0 SITE HISTORY

The history of the site was researched to identify obvious uses of the site back to the first developed use, or at least 40 years ago, whichever is earlier or readily available.

Several data gaps since 1940 of greater than 5 years were identified in the historical records reviewed and included the years from 1942 to 1948 and from 1979 to 1987. These data gaps are considered insignificant because the site use appears to be similar during the data gaps or the site use is well documented via other historical research documents.

4.1 AERIAL PHOTOGRAPHS

A review of historical aerial photography may indicate past activities at a property that may not be documented by other means, or observed during a site visit. The effectiveness of this technique depends on the scale and quality of the photographs and the available coverage. Aerial photographs were obtained from several historical photograph collections through EDR. A tabulation of the aerial photographs reviewed is presented in Table 4-1.

Date	Approximate Scale	Source
1939	1'' = 500'	US Army
1949	1'' = 500'	Park
1956	1'' = 500'	Hycon
1965	1'' = 500'	Mark Hurd
1972	1'' = 500'	Mark Hurd
1989	1'' = 500'	USGS
1994	1'' = 500'	USGS/DOQQ
2005	1'' = 500'	USDA/NAIP
2006	1'' = 500'	USDA/NAIP
2009	1'' = 500'	USDA/NAIP
2010	1'' = 500'	USDA/NAIP
2012	1'' = 500'	USDA/NAIP

TABLE 4-1
HISTORICAL AERIAL PHOTOGRAPHS REVIEWED

Note: Aerial photographs only provide information on indications of land use and no conclusions regarding the release of hazardous substances or petroleum products can be drawn from the review of photographs alone. Copies of the reviewed aerial photographs are included in Appendix A. The following is a summary of our review of these photographs.

- *1939* The Site appears as vacant, undeveloped land. Adjacent properties are vacant, undeveloped land. The rail road tracks are present to the southwest and Bullock Lane appears as a dirt road.
- **1949** The Site appears developed with the present day barn. Surrounding properties appear similar to the 1939 photograph.
- **1956** The Site and surrounding properties appear similar to the 1949 aerial photograph with the exception of residential development to the west.
- **1965** The Site and surrounding properties appear similar to the 1956 aerial photograph.
- 1972 The Site and surrounding properties appear similar to the 1965 aerial photograph.
- **1989** The quality of the photograph is low such that specific uses are unable to be discerned. The Site and surrounding area appears similar to the 1972 aerial photograph with the exception of increased use of the Site.
- **1994** The Site and surrounding properties appear similar to the 1989 aerial photograph with the exception of the addition of several out-buildings on the Site near the northwestern property boundary.
- 2005 The Site appears in its present day configuration. Surrounding properties appear similar to the 1994 aerial photograph.
- 2006 The Site and surrounding properties appear similar to the 2005 aerial photograph.
- 2009 The Site and surrounding properties appear similar to the 2006 aerial photograph.
- 2010 The Site and surrounding properties appear similar to the 2009 aerial photograph.
- 2012 The Site and surrounding properties appear similar to the 2010 aerial photograph.

4.2 HISTORICAL TOPOGRAPHIC MAPS

Haro Environmental contacted EDR for information regarding historical topographic maps of the Site vicinity. The topographic maps reviewed for this assessment are listed below in Table 4-2. Copies of the maps are included in Appendix A.

Year	Quadrangle	Series	Scale
1897	San Luis	30 minute	1:125,000
1903	San Luis	30 minute	1:125,000
1916	San Luis Obispo	15 minute	1:62,500
1931	San Luis Obispo	15 minute	1:62,500
1942	San Luis Obispo	15 minute	1:62,500
1948	San Luis Obispo	15 minute	1:50,000
1954	San Luis Obispo	15 minute	1:62,500
1960	San Luis Obispo	7.5 minute	1:24,000
1967	San Luis Obispo	7.5 minute	1:24,000
1979 Photorevised from 1965	San Luis Obispo	7.5 minute	1:24,000
1988 Photorevised from 1965	San Luis Obispo	7.5 minute	1:24,000
1994 Photorevised from 1965	San Luis Obispo	7.5 minute	1:24,000
2000	San Luis Obispo	7.5 minute	1:24,000

 TABLE 4-2

 HISTORICAL TOPOGRAPHIC MAPS REVIEWED

The Site is located on the east side of Bullock Lane at an elevation of approximately 230 feet above MSL. Orcutt Road is present approximately 1,000 feet north of the Site. Copies of the reviewed historic topographic maps are included in Appendix A. The following is a summary of our review of the maps.

- *1897* The Site and surrounding properties are depicted as undeveloped. A railroad is depicted southwest of the Site.
- **1900** The Site and surrounding properties are depicted similar to the 1897 map.
- **1916** The Site and surrounding properties are depicted similar to the 1900 map.
- **1942** The Site and surrounding properties are depicted similar to the 1916 map with the exception of Bullock Lane depicted as a dirt road in its present day location.
- 1948 The Site and surrounding properties are depicted as similar to the 1942 map.

- *1952* The Site and surrounding properties are depicted similar to the 1948 map with the exception of Bullock Lane depicted as paved and additional structures depicted in the area.
- 1965 The Site and surrounding properties are depicted similar to the 1952 map.
- **1979** The Site and surrounding properties are similar to the 1965 map.
- **1994** The Site and surrounding properties are similar to the 1965 map with the exception of increased development in the commercial area southwest of the railroad tracks.
- **1995** The Site and surrounding properties are similar to the 1993 map with the exception of shading replacing the individual building depictions.
- 2012 Developed zoning and individual structure depictions have been removed. The Site and surrounding properties are depicted similar to the 1995 map.

4.3 SANBORN® FIRE INSURANCE MAPS

Sanborn® Fire Insurance Maps provide historical land use information in some metropolitan areas and small, established towns. No Sanborn Fire Insurance Map coverage was available for the Site.

4.4 CITY DIRECTORIES

Haro Environmental contacted EDR to obtain a historical City Directory Abstract, which lists the names and/or businesses that historically occupied an address. The City Directory Abstract, which covers the period from 1967 to 2014, provides tenant information for an address and/or adjoining streets. The City Directories reviewed did not provide information which would pose an environmental concern to the Site. The complete EDR City Directory Abstract listing results is provided in Appendix A.

4.5 OIL AND GAS MAPS

Maps provided online by the California Department of Conservation, Division of Oil, Gas, and Geothermal Resources were reviewed to determine the current or historic presence of oil or gas wells in the vicinity of

the Site (DOGGR, 2014). The maps reviewed indicate there are no oil or gas wells located within a onemile radius of the Site.

4.6 CRUDE OIL PIPELINES

The National Pipeline Mapping System maintained by the Pipeline and Hazardous Materials Safety Administration was reviewed for the presence of gas and hazardous liquid transmission pipelines, and the results indicate there is one gas transmission pipeline located approximately 700 feet southwest of the Site. (PHMSA, 2017). This pipeline is reportedly owned by Southern California Gas Company and carries natural gas. Based on the contents of this pipeline and distance from the Site, impacts to soil, soil vapor, and/or groundwater beneath the Site are not expected.

4.7 CHAIN OF TITLE RECORDS

Haro Environmental was provided and reviewed the Preliminary Title Report dated August 3, 2018 prepared by First American Title Company. No information regarding deed restrictions or environmental liens were noted during our review of the August 3, 2018 Preliminary Title Report. A copy of the Title Report is provided in Appendix B.

Haro Environmental's assessment activities included a site reconnaissance. This section summarizes the findings from the site reconnaissance.

5.1 SITE RECONNAISSANCE

5.1.1 Methodology and Limiting Conditions

Mr. Elliot Haro of Haro Environmental performed a reconnaissance of the Site on August 29, 2018 accompanied by Mr. Mike Fontes, Site tenant for the last 34 years. The site reconnaissance was conducted by: 1) observing the Site from public thoroughfares, 2) observing the adjoining properties from public thoroughfares, 3) observing the interior of the onsite structures, 4) observing the exterior of the onsite structures, 5) backtracking to correlate exterior features with interior features, as necessary, and 6) observing the Site from walking paths. The purpose of the site reconnaissance was to identify the presence or likely presence of hazardous substances or petroleum products under conditions that indicate an existing release, a past release, or threat of release into soil, groundwater, or surface water at the Site (recognized environmental conditions). Observations from the site reconnaissance are summarized in the following sections. A photolog of photographs taken during the site reconnaissance is included as Appendix C.

5.1.2 Current Use of the Property and Adjoining Properties

The Site is currently used for residential purposes. The current tenant uses the center of the property for welding and auto/equipment storage.

Properties to the northeast and southeast are undeveloped land and are in the process of being developed. Residential land use is present to the northwest and Bullock Lane followed by railroad tracks is present to the southwest. Nearby land uses are depicted on Plate 2.

5.1.3 General Description of Structures

There are three permanent and multiple temporary structures present at the Site. The permeant structures include one residence (Photo #17), a barn (Photo #18), and a storage shed. The residence is approximately 2,000-square feet, wood-frame construction with stucco siding constructed on a raised foundation. The barn and storage shed are wood-frame construction and wood siding constructed slab-on-grade.

5.1.4 Interior and Exterior Observations

The interior of the residence was not observed. The interior of the barn is used for equipment, tools, and household items storage, and the storage shed is used for material and household items.

The exterior center portion of the Site is used for a welding area and auto/equipment storage. Multiple non-functioning automobiles and equipment are present at the Site (Photos #7 and #9). Minor staining of the soil beneath the auto/equipment storage was noted. A pile of used auto tires was noted in this area (Photo #8).

The welding area is paved with asphalt and contains automotive batteries, compressed gas, and a lathe (Photos #12 and #15). No evidence of spills or leaks from the batteries was noted, and minor staining of the asphalt beneath the lathe was observed.

5.1.5 Hazardous Substances and Petroleum Products

Hazardous substances or petroleum products were observed during the site reconnaissance in the welding area and included used motor oil in 5-gallon buckets (Photo #10) and 55-gallon drums (Photo #11). The buckets and drums were unlabeled. As noted in Section 5.1.4, automotive batteries were observed at the welding area.

5.1.6 Unidentified Substance Containers

Unidentified hazardous substance containers or unidentified containers that might contain hazardous substances were observed during the site reconnaissance. These containers are discussed in Section 5.1.5.

5.1.7 Storage Tanks

During the site reconnaissance, Haro Environmental did not observe evidence of underground storage tanks (USTs) at the Site. Two above-ground storage tanks (ASTs) are present near the welding area and according to Mr. Fontes, are used to well water.

5.1.8 Odors

During the site reconnaissance, Haro Environmental did not identify any strong, pungent, or noxious odors.

5.1.9 Pools of Liquid

During the site reconnaissance, Haro Environmental did not identify any pools of liquid including standing surface water. In addition, sumps containing liquids likely to be hazardous substances or petroleum products were not observed.

5.1.10 Drums

During the site reconnaissance, Haro Environmental did not observe evidence of drums onsite and the details regarding these drums are discussed in Section 5.1.5.

5.1.11 Indications of Polychlorinated Biphenyls (PCBs)

During the site reconnaissance, Haro Environmental did not observe evidence of PCBs onsite.

5.1.12 Other Conditions of Concern

During the site reconnaissance Haro Environmental did not note or observe evidence of any of the following:

- Corrosion
- Clarifiers, and/or sumps
- Pits, ponds, and/or lagoons
- Stressed vegetation

- Waste water
- Fill soil

Solid waste was observed at several locations at the Site including within the storage shed (Photo #15), behind the residence, and southeast of the residence (Photo #18).

Two groundwater wells were observed at the Site and the locations are shown on Plate 2.

5.2 INTERVIEWS

Mr. Fontes, property tenant for the last 34 years, was interviewed as part of this Phase I ESA to inquire about the current and historic uses of the Site.

Mr. Fontes indicated that he is unaware of the on-site current or historic presence of:

- Pesticides,
- Fill dirt,
- Pits, ponds, or lagoons,
- Underground-ground storage tanks,
- Vent pipes, fill pipes, or access ways,
- PCBs.

Mr. Fontes indicated septic tanks are located at the Site west of the residence. Mr. Fontes indicated stained soil and asphalt are present as well as two water wells. Mr. Fontes also indicated that he is unaware of any environmental liens, environmental deed restrictions, land use regulations, engineering controls, environmental violations, environmental assessments, or past, threatened, or pending lawsuits concerning releases of hazardous materials relating to the Site.

6.0 FINDINGS, CONCLUSTIONS AND RECOMMENDATIONS

This Phase I ESA of the property located at 3584 Bullock Lane in the City of San Luis Obispo, California was performed by Haro Environmental for Bullock Ranch, LLC. Haro Environmental performed this Phase I ESA consistent with ASTM Practice E-1527-13, *Standard Practice for Environmental Site Assessments: Phase I Environmental Site Assessment Process* (ASTM Standard). Exceptions to, or deletions from, this practice are described in this report.

Based on the data gathered and reviewed during this Phase I ESA, Haro Environmental identified the following recognized environmental condition:

• The presence of 5-gallon buckets and 55-gallon drums of used motor oil without secondary containment.

The 5-gallon buckets and 55-gallon drums of waste oil should be removed from the Site and disposed of in accordance with applicable state and local rules and regulations. Because no significant stating of the soil beneath the waste oil storage was noted during the site reconnaissance, the presence of 5-gallon buckets and 55-gallon drums of waste oil is not expected to pose a significant environmental concern to soil, soil vapor, and groundwater beneath the Site.

During preparation of this Phase I ESA, Haro Environmental identified the following conditions to note:

- The presence of automotive batteries.
- The presence of used auto tires.
- The presence of stained soil and asphalt.
- The presence of non-functioning automobiles and equipment

The presence of automotive batteries, used auto tires, stained soil and asphalt, and non-functioning automobiles and equipment should be removed from the Site and disposed of in accordance with applicable state and local rules and regulations, and are not expected to pose a significant environmental concern to soil, soil vapor, and groundwater beneath the Site.

7.0 STANDARD OF CARE

The findings and conclusions contained in this Phase I ESA are based upon professional opinions with regard to the subject matter. These opinions have been arrived at in accordance with currently accepted industry standards and practices applicable to this location and are subject to the following inherent limitations:

Accuracy of Information. Certain information utilized by Haro Environmental in this assessment has been obtained, reviewed, and evaluated from various sources believed to be reliable. Although Haro Environmental's conclusions, opinions, and recommendations are based, in part, on such information, Haro Environmental's services did not include the verification of the information's accuracy or authenticity. Should such information prove to be inaccurate or unreliable, Haro Environmental reserves the right to amend or revise its conclusions, opinions and/or recommendations.

Reconnaissance. Haro Environmental performed a reconnaissance of the Site that is the subject of this assessment to document current conditions. Haro Environmental focused on areas deemed more likely to exhibit hazardous materials conditions while other areas received limited attention. No known areas were inaccessible at the time of our reconnaissance.

Limitations. Haro Environmental does not guarantee that the Site is free of hazardous or potentially hazardous materials or conditions, or that latent or undiscovered conditions will not become evident in the future. This assessment has been prepared in accordance with currently accepted industry standards, and no other warranties, representations, or certifications are made. Unless stated otherwise herein, this report is intended for and restricted to the sole use of Bullock Ranch, LLC. Any other use, interpretation, or reliance upon this assessment is at the sole risk of the user and Haro Environmental shall have no liability for such unauthorized use, interpretation or reliance.

Qualifications of Environmental Professionals. Mr. Elliot Haro representing Haro Environmental performed this ESA. Mr. Haro is an environmental consultant who has performed over 100 ESAs for a variety of clients. Mr Haro's resume is provided in Appendix D.

Reliance. This ESA report has been prepared for the exclusive use and reliance of Bullock Ranch, LLC. Use or reliance by any other party is prohibited without the written authorization of Bullock Ranch, LLC and Haro Environmental.

Scope Limitations and ASTM Exceptions. This ESA did not include any inquiries with respect to nonscope ASTM considerations (including but not limited to asbestos containing materials, radon gas, leadbased paint, lead in drinking water, mold, wetlands, regulatory compliance, cultural and historic resources, industrial hygiene, health and safety, ecological resources, endangered species, indoor air quality or electromagnetic fields), subsurface or other invasive assessments, business environmental risk evaluations or other services not particularly identified and discussed herein.

Reasonable attempts were made to obtain information within the scope and time constraints set forth by the client; however, in some instances, information requested may not be received by the issuance date of the report. In the event information obtained from sources mentioned previously alters the findings stated in this report, an addendum letter will be forwarded to Bullock Ranch, LLC under separate cover providing Haro Environmental's findings and conclusions. Additional Phase I ESA limitations include:

- Several data gaps since 1940 of greater than 5 years were identified in the historical records reviewed and included the years from 1942 to 1948 and from 1979 to 1987. These data gaps are considered insignificant because the site use appears to be similar during the data gaps or the site use is well documented via other historical research documents.
- The current property owner was not interviewed as part of this Phase I ESA. This data gap is considered insignificant because the tenant for the last 34 years was interviewed and because the history of the Site is well documented through other sources of information.

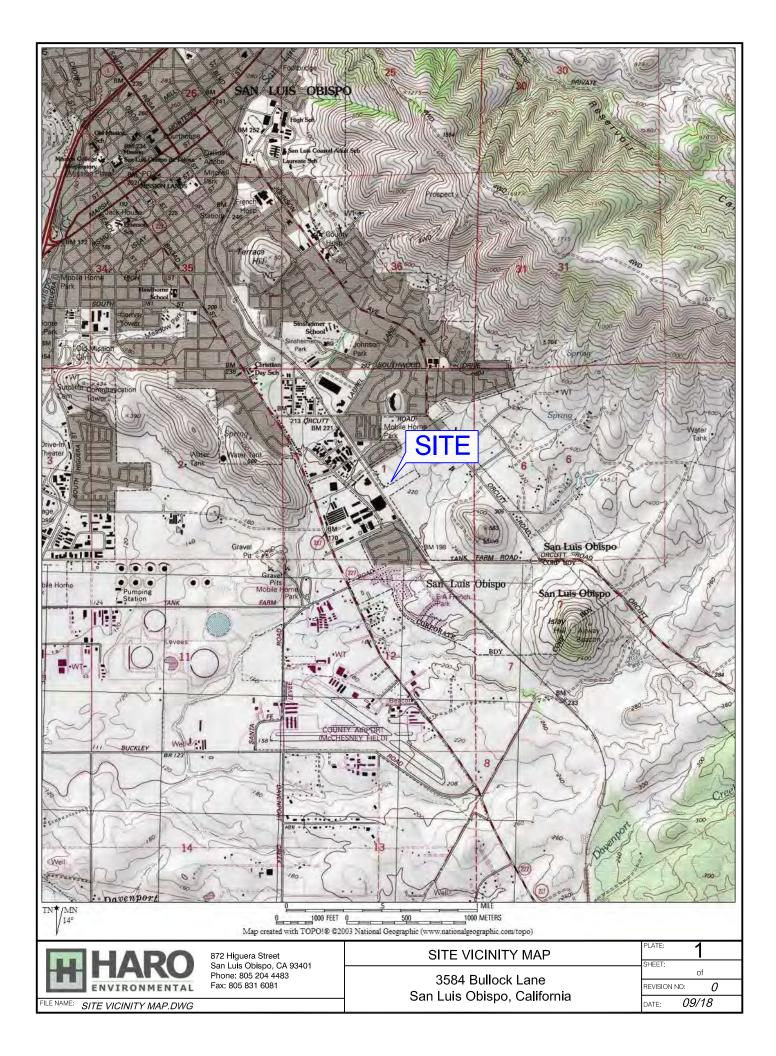
This report represents our service to you as of the report date and constitutes our final document; its text may not be altered after final issuance. Findings in this report are based upon the Site's current utilization, information derived from the most recent reconnaissance and from other activities described herein; such information is subject to change. Certain indicators of the presence of hazardous substances or petroleum products may have been latent, inaccessible, unobservable or not present during the reconnaissance and may subsequently become observable (such as after site renovation or development). Further, these services are not to be construed as legal interpretation or advice.

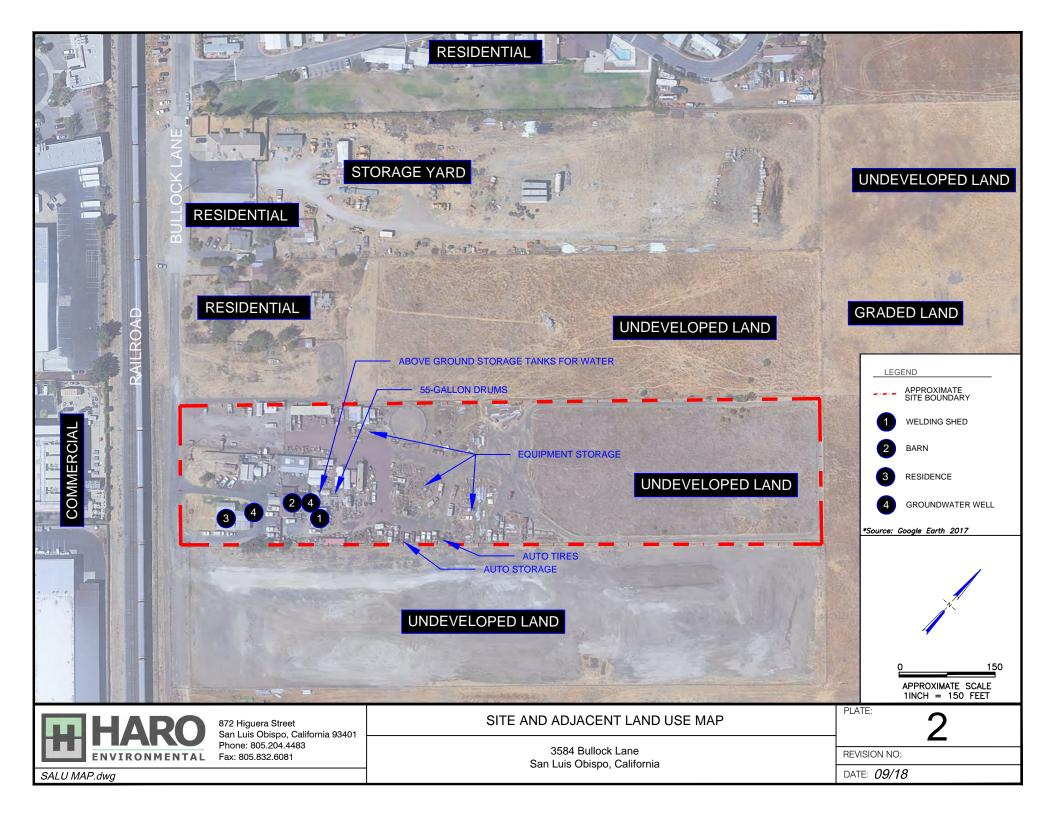
Certification. I declare that, to the best of my professional knowledge and belief, I meet the definition of Environmental Professional as defined in §312.10 of 40 CFR Part 312. I have the specific qualifications based on education, training, and experience to assess a property of the nature, history, and setting of the subject property. I have developed and performed the all appropriate inquiries in conformance with the standards and practices set forth in 40 CFR Part 312.

8.0 REFERENCES

- California Department of Conservation, California Geological Survey (CGS). 2002. California Geomorphic Provinces Note 36.
- CGS. 2010. Geologic Map of the San Luis Obispo 7.5-Minute Quadrangle.
- California Department of Conservation, Division of Oil, Gas, and Geothermal Resources (DOGGR). 2017.
- California Department of Water Resources (DWR). 2017. California's Groundwater Bulletin No. 118.
- Environmental Data Resources (EDR). EDR Historical Topographic Map Report, 3584 Bullock, San Luis Obispo, California.
- EDR. The EDR-City Directory Abstract, 3584 Bullock, San Luis Obispo, California.
- EDR. September 12, 2018. The EDR Radius Map with GeoCheck®, 3584 Bullock, San Luis Obispo, California.
- EDR. The EDR Aerial Photo Decade Package, 3584 Bullock, San Luis Obispo, California.
- Pipeline and Hazardous Materials Safety Administration (PHMSA). 2017. National Pipeline Mapping System website: <u>https://www.npms.phmsa.dot.gov/PublicViewer/</u>

PLATES





APPENDIX A

REGULATORY RECORDS DOCUMENTATION

3584 Bullock Lane San Luis Obispo, CA 93401

The EDR Aerial Photo Decade Package



6 Armstrong Road, 4th Floor Shelton, Connecticut 06484 Toll Free: 800.352.0050 www.edrnet.com

EDR Aerial Photo Decade Package

Environmental Data Resources, Inc. (EDR) Aerial Photo Decade Package is a screening tool designed to assist environmental professionals in evaluating potential liability on a target property resulting from past activities. EDR's professional researchers provide digitally reproduced historical aerial photographs, and when available, provide one photo per decade.

When delivered electronically by EDR, the aerial photo images included with this report are for ONE TIME USE ONLY. Further reproduction of these aerial photo images is prohibited without permission from EDR. For more information contact your EDR Account Executive.

Thank you for your business. Please contact EDR at 1-800-352-0050 with any questions or comments.

Disclaimer - Copyright and Trademark Notice

This Report contains certain information obtained from a variety of public and other sources reasonably available to Environmental Data Resources, Inc. It cannot be concluded from this Report that coverage information for the target and surrounding properties does not exist from other sources. NO WARRANTY EXPRESSED OR IMPLIED, IS MADE WHATSOEVER IN CONNECTION WITH THIS REPORT. ENVIRONMENTAL DATA RESOURCES, INC. SPECIFICALLY DISCLAIMS THE MAKING OF ANY SUCH WARRANTIES, INCLUDING WITHOUT LIMITATION, MERCHANTABILITY OR FITNESS FOR A PARTICULAR USE OR PURPOSE. ALL RISK IS ASSUMED BY THE USER. IN NO EVENT SHALL ENVIRONMENTAL DATA RESOURCES, INC. BE LIABLE TO ANYONE, WHETHER ARISING OUT OF ERRORS OR OMISSIONS, NEGLIGENCE, ACCIDENT OR ANY OTHER CAUSE, FOR ANY LOSS OF DAMAGE, INCLUDING, WITHOUT LIMITATION, SPECIAL, INCIDENTAL, CONSEQUENTIAL, OR EXEMPLARY DAMAGES. ANY LIABILITY ON THE PART OF ENVIRONMENTAL DATA RESOURCES, INC. IS STRICTLY LIMITED TO A REFUND OF THE AMOUNT PAID FOR THIS REPORT. Purchaser accepts this Report AS IS. Any analyses, estimates, ratings, environmental risk levels or risk codes provided in this Report are provided for illustrative purposes only, and are not intended to provide, nor should they be interpreted as providing any facts regarding, or prediction or forecast of, any environmental risk for any property. Only a Phase I Environmental Site Assessment performed by an environmental professional can provide information regarding the environmental risk for any property. Additionally, the information provided in this Report is not to be construed as legal advice.

Copyright 2014 by Environmental Data Resources, Inc. All rights reserved. Reproduction in any media or format, in whole or in part, of any report or map of Environmental Data Resources, Inc., or its affiliates, is prohibited without prior written permission.

EDR and its logos (including Sanborn and Sanborn Map) are trademarks of Environmental Data Resources, Inc. or its affiliates. All other trademarks used herein are the property of their respective owners.


Date EDR Searched Historical Sources:

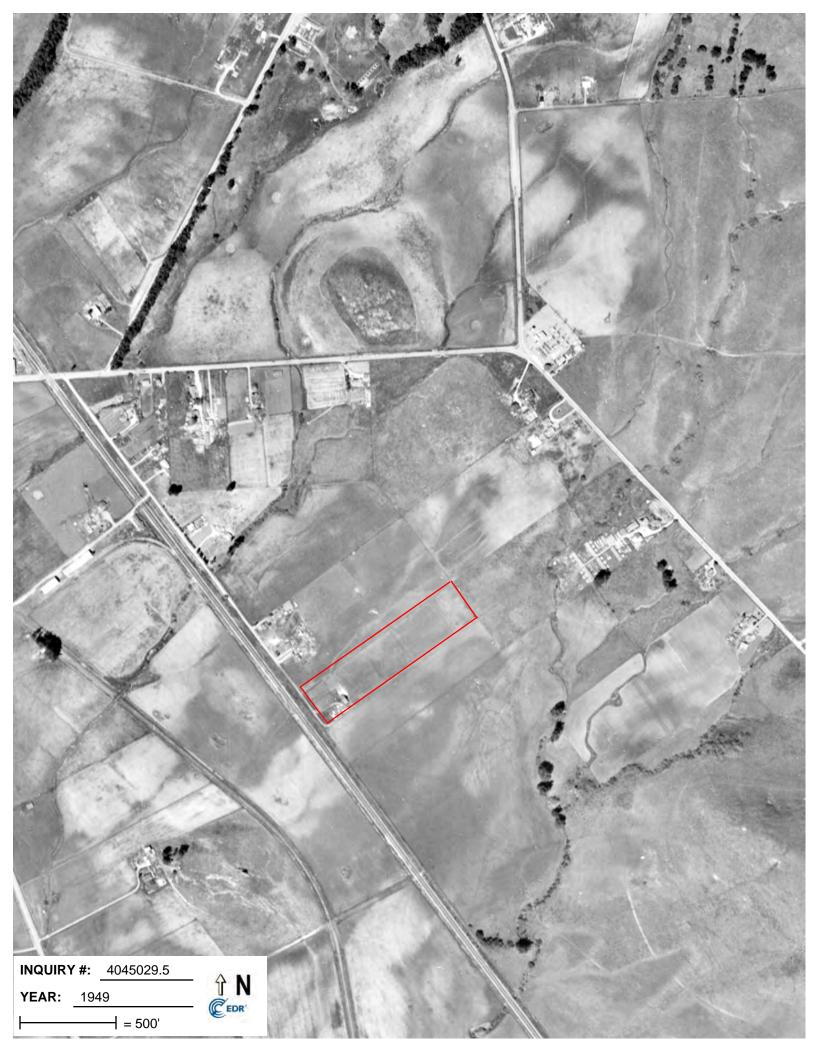
Aerial Photography


Target Property:

3580 Bullock Lane San Luis Obispo, CA 93401

<u>Year</u>	Scale	<u>Details</u>	<u>Source</u>
1939	Aerial Photograph. Scale: 1"=500'	Flight Year: 1939	US Army
1949	Aerial Photograph. Scale: 1"=500'	Flight Year: 1949	Park
1956	Aerial Photograph. Scale: 1"=500'	Flight Year: 1956	Hycon
1965	Aerial Photograph. Scale: 1"=500'	Flight Year: 1965	Mark Hurd
1972	Aerial Photograph. Scale: 1"=500'	Flight Year: 1972	Mark Hurd
1989	Aerial Photograph. Scale: 1"=500'	Flight Year: 1989	USGS
1994	Aerial Photograph. Scale: 1"=500'	/DOQQ - acquisition dates: 1994	USGS/DOQQ
2005	Aerial Photograph. Scale: 1"=500'	Flight Year: 2005	USDA/NAIP
2006	Aerial Photograph. Scale: 1"=500'	Flight Year: 2006	USDA/NAIP
2009	Aerial Photograph. Scale: 1"=500'	Flight Year: 2009	USDA/NAIP
2010	Aerial Photograph. Scale: 1"=500'	Flight Year: 2010	USDA/NAIP
2012	Aerial Photograph. Scale: 1"=500'	Flight Year: 2012	USDA/NAIP


























3584 Bullock Lane San Luis Obispo, CA 93401

EDR Historical Topographic Map Report



6 Armstrong Road, 4th Floor Shelton, Connecticut 06484 Toll Free: 800.352.0050 www.edrnet.com

EDR Historical Topographic Map Report

Environmental Data Resources, Inc.s (EDR) Historical Topographic Map Report is designed to assist professionals in evaluating potential liability on a target property resulting from past activities. EDRs Historical Topographic Map Report includes a search of a collection of public and private color historical topographic maps, dating back to the early 1900s.

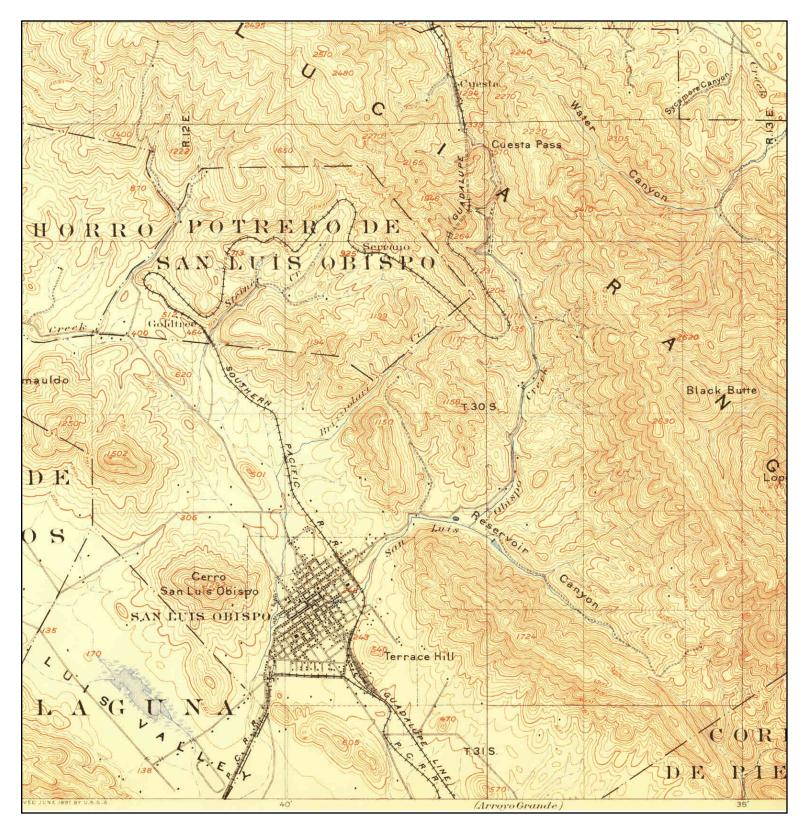
Thank you for your business. Please contact EDR at 1-800-352-0050 with any questions or comments.

Disclaimer - Copyright and Trademark Notice

This Report contains certain information obtained from a variety of public and other sources reasonably available to Environmental Data Resources, Inc. It cannot be concluded from this Report that coverage information for the target and surrounding properties does not exist from other sources. **NO WARRANTY EXPRESSED OR IMPLIED, IS MADE WHATSOEVER IN CONNECTION WITH THIS REPORT. ENVIRONMENTAL DATA RESOURCES, INC. SPECIFICALLY DISCLAIMS THE MAKING OF ANY SUCH WARRANTIES, INCLUDING WITHOUT LIMITATION, MERCHANTABILITY OR FITNESS FOR A PARTICULAR USE OR PURPOSE. ALL RISK IS ASSUMED BY THE USER. IN NO EVENT SHALL ENVIRONMENTAL DATA RESOURCES, INC. BE LIABLE TO ANYONE, WHETHER ARISING OUT OF ERRORS OR OMISSIONS, NEGLIGENCE, ACCIDENT OR ANY OTHER CAUSE, FOR ANY LOSS OF DAMAGE, INCLUDING, WITHOUT LIMITATION, SPECIAL, INCIDENTAL, CONSEQUENTIAL, OR EXEMPLARY DAMAGES. ANY LIABILITY ON THE PART OF ENVIRONMENTAL DATA RESOURCES, INC. IS STRICTLY LIMITED TO A REFUND OF THE AMOUNT PAID FOR THIS REPORT.** Purchaser accepts this Report AS IS. Any analyses, estimates, ratings, environmental risk levels or risk codes provided in this Report are provided for illustrative purposes only, and are not intended to provide, nor should they be interpreted as providing any facts regarding, or prediction or forecast of, any environmental risk for any property. Only a Phase I Environmental Site Assessment performed by an environmental professional can provide information regarding the environmental risk for any property. Additionally, the information provided in this Report is not to be construed as legal advice.

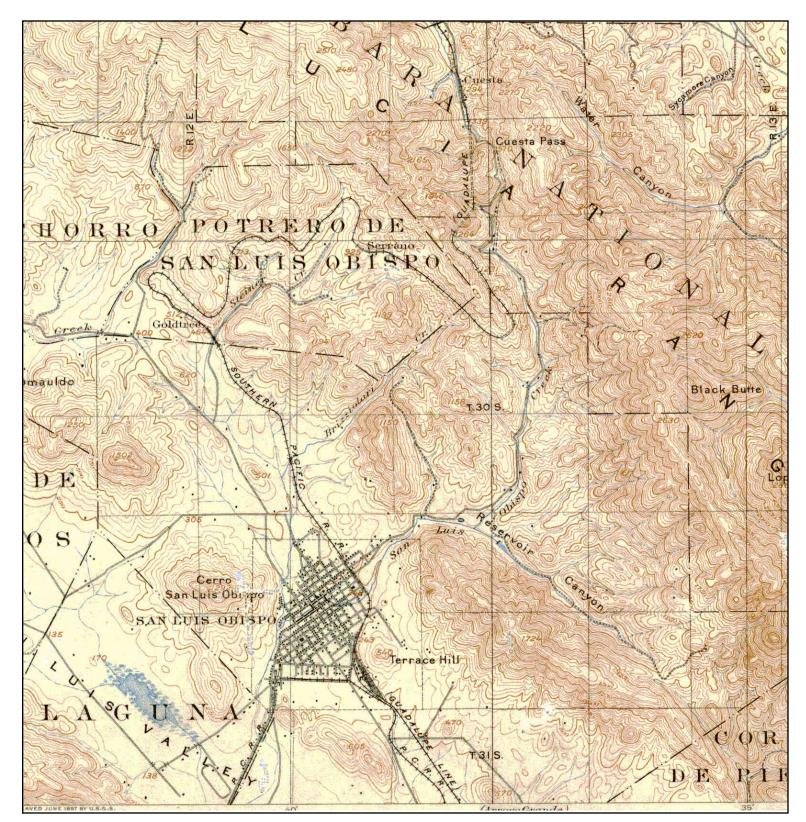
Copyright 2015 by Environmental Data Resources, Inc. All rights reserved. Reproduction in any media or format, in whole or in part, of any report or map of Environmental Data Resources, Inc., or its affiliates, is prohibited without prior written permission.

EDR and its logos (including Sanborn and Sanborn Map) are trademarks of Environmental Data Resources, Inc. or its affiliates. All other trademarks used herein are the property of their respective owners.

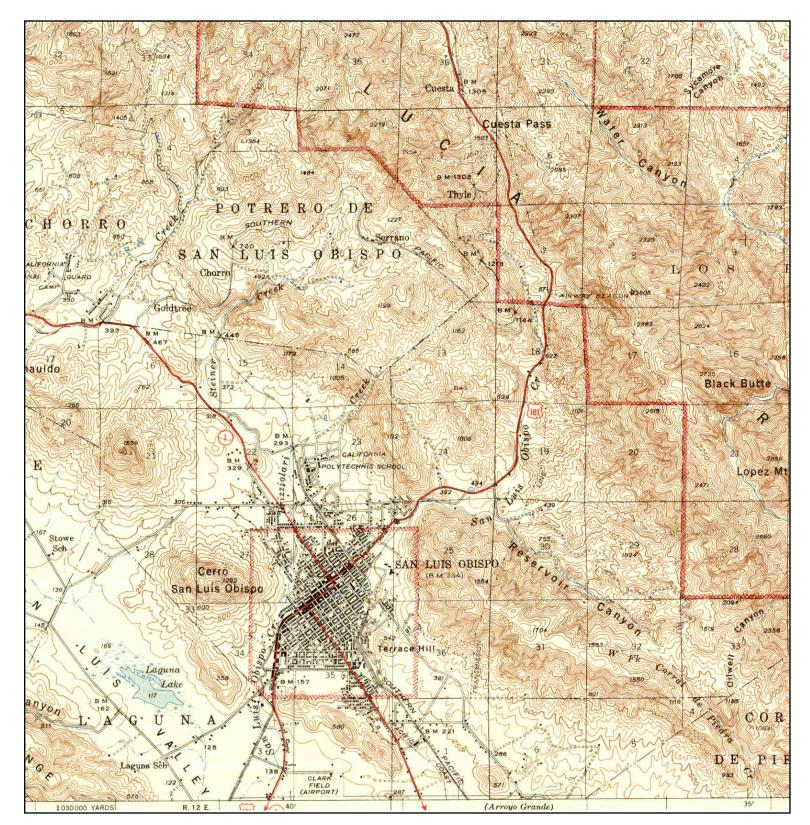


N A	TARGET QU NAME: MAP YEAR:	SAN LUIS OBISPO
	SERIES: SCALE:	15 1:62500

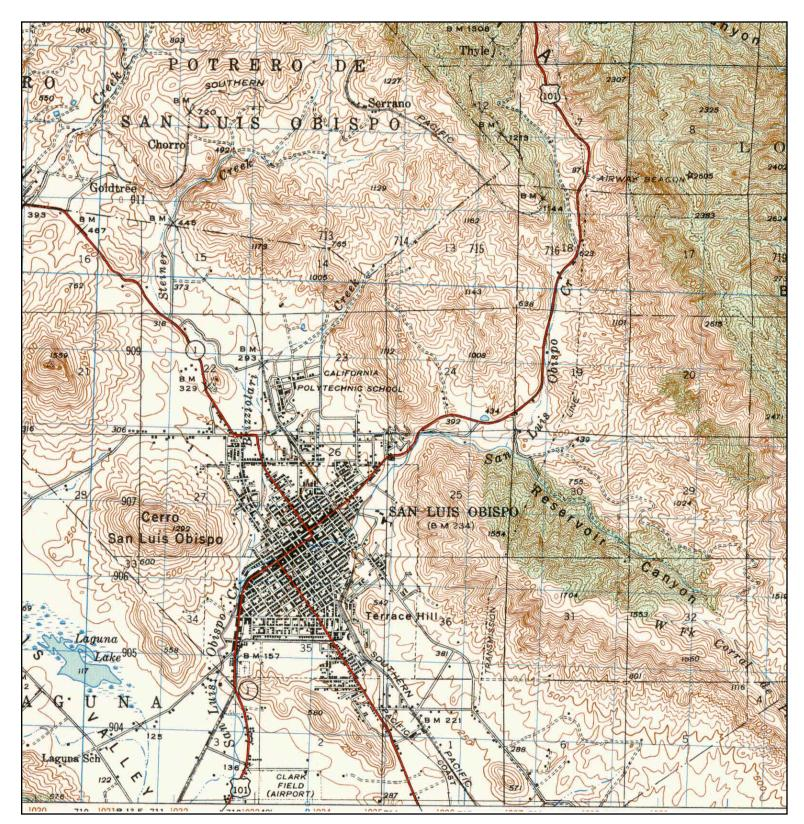




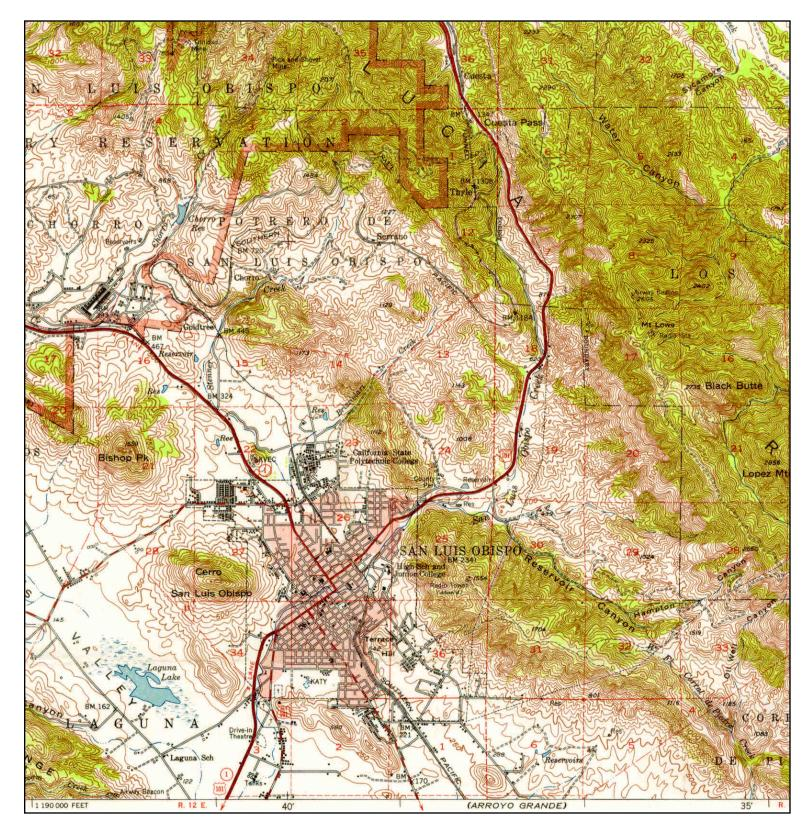
N A	TARGET QU NAME: MAP YEAR:	SAN LUIS OBISPO	
	SERIES: SCALE:	15 1:62500	



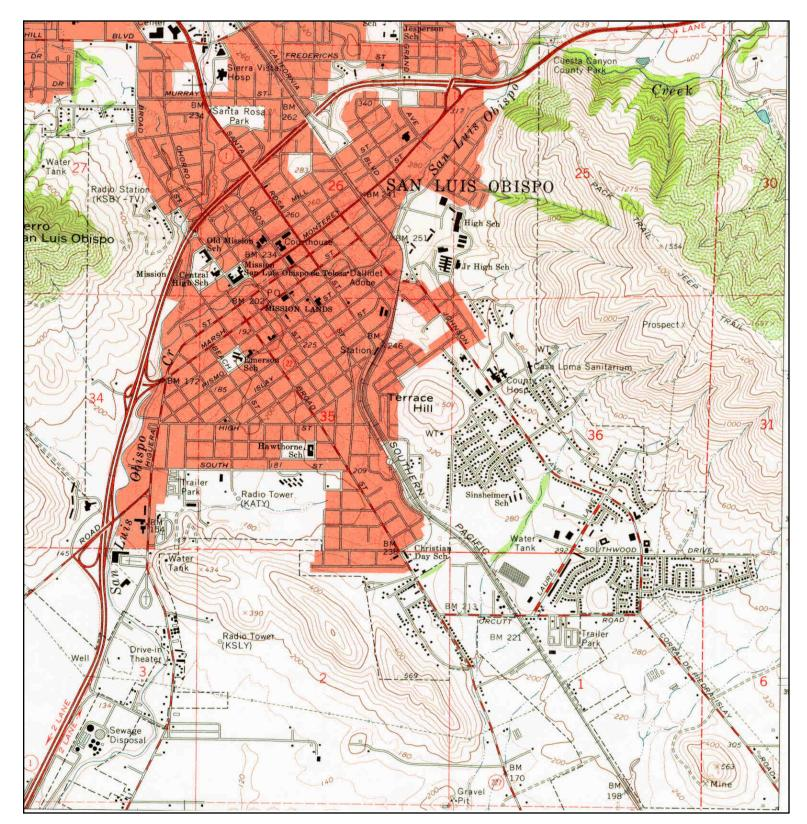
× ★	TARGET QU NAME: MAP YEAR:	SAN LUIS OBISPO	
	SERIES: SCALE:	15 1:62500	



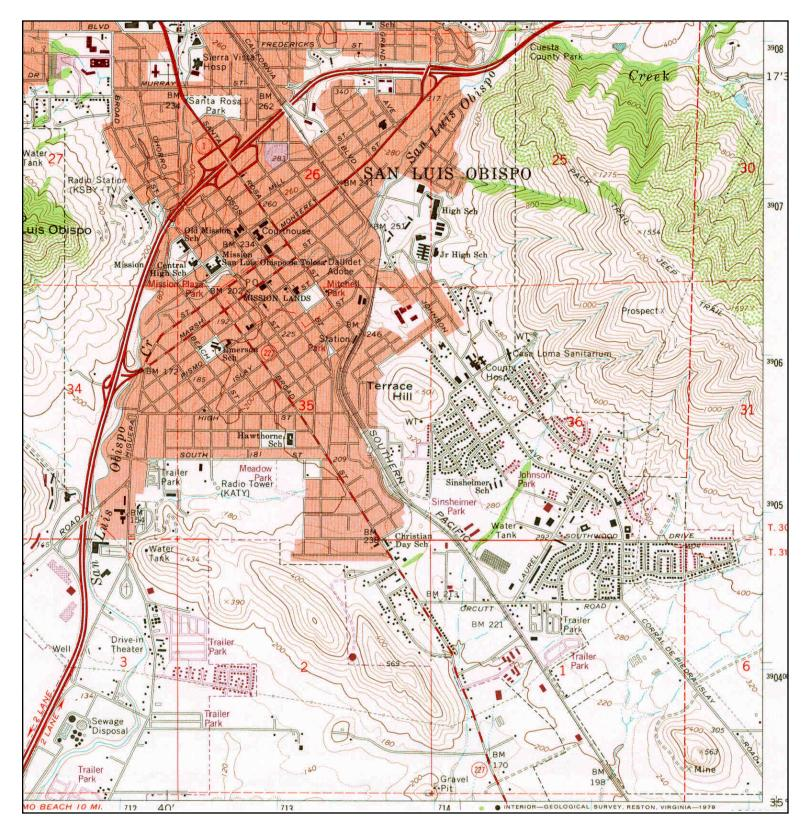
N ▲	TARGET QU NAME: MAP YEAR:	SAN LUIS OBISPO	
	SERIES: SCALE:	15 1:50000	



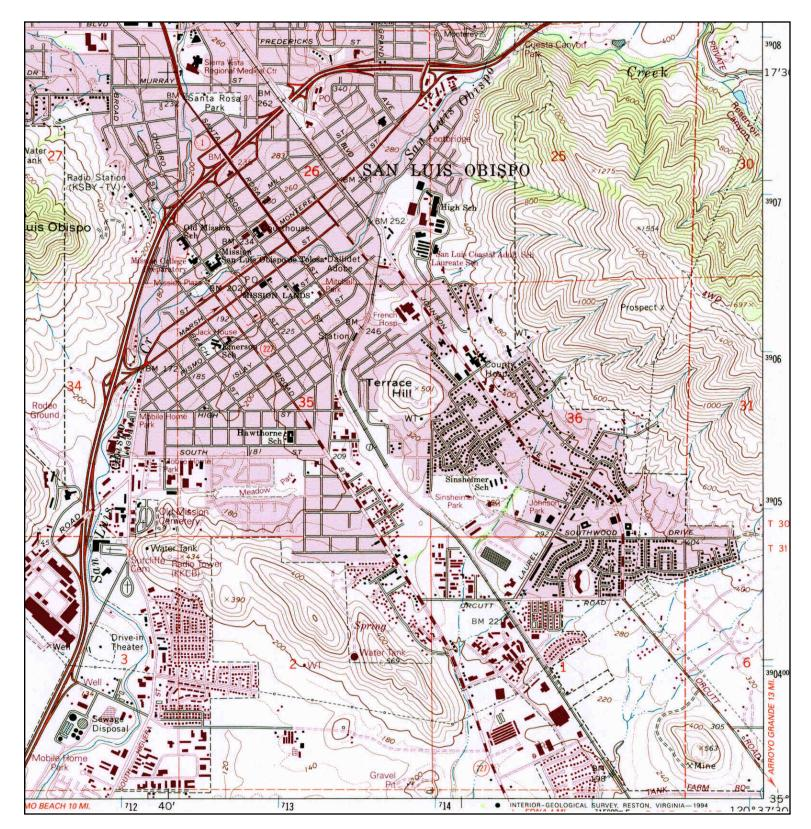
N ▲	TARGET QU NAME: MAP YEAR:	SAN LUIS OBISPO	
	SERIES: SCALE:	15 1:62500	



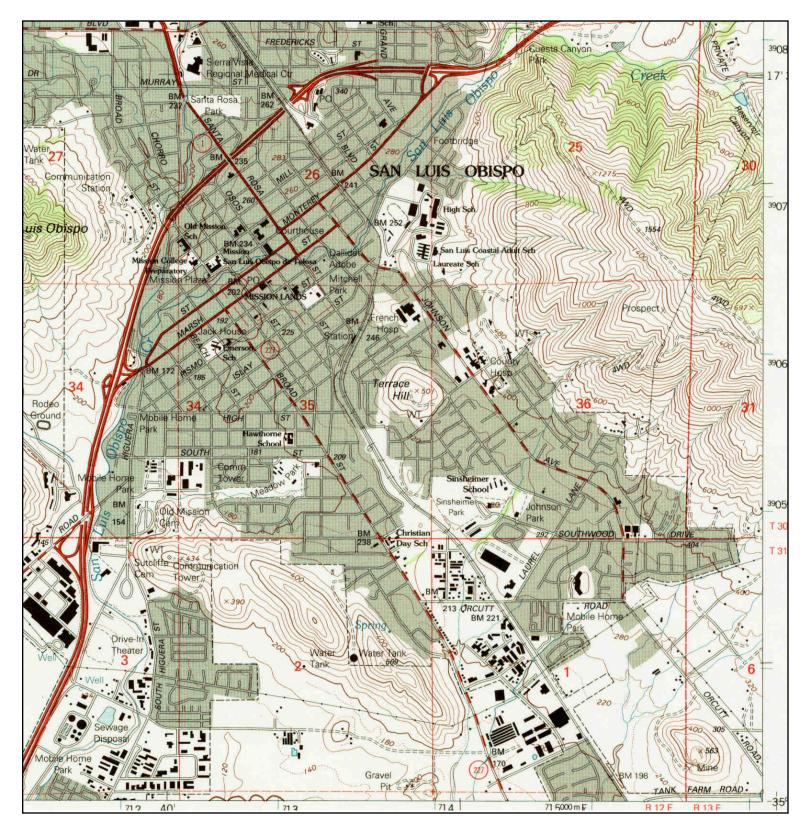
× ★	TARGET QU NAME: MAP YEAR:	SAN LUIS OBISPO	
	SERIES: SCALE:	7.5 1:24000	



	: SAN LUIS OBISPO /EAR: 1979 OREVISED FROM :1965 :S: 7.5	
--	---	--



|--|



N A	TARGET QU NAME: MAP YEAR:	SAN LUIS OBISPO	
	SERIES: SCALE:	7.5 1:24000	

3584 Bullock Lane

3584 Bullock Lane San Luis Obispo, CA 93401

Inquiry Number: 5421864.2s September 12, 2018

The EDR Radius Map[™] Report with GeoCheck®



6 Armstrong Road, 4th floor Shelton, CT 06484 Toll Free: 800.352.0050 www.edrnet.com

FORM-LBE-LMI

TABLE OF CONTENTS

SECTION

PAGE

Executive Summary	ES1
Overview Map	2
Detail Map	3
Map Findings Summary	4
Map Findings	8
Orphan Summary	191
Government Records Searched/Data Currency Tracking	GR-1

GEOCHECK ADDENDUM

Physical Setting Source Addendum	A-1
Physical Setting Source Summary	A-2
Physical Setting SSURGO Soil Map	A-6
Physical Setting Source Map	A-11
Physical Setting Source Map Findings	A-13
Physical Setting Source Records Searched	PSGR-1

Thank you for your business. Please contact EDR at 1-800-352-0050 with any questions or comments.

Disclaimer - Copyright and Trademark Notice

This Report contains certain information obtained from a variety of public and other sources reasonably available to Environmental Data Resources, Inc. It cannot be concluded from this Report that coverage information for the target and surrounding properties does not exist from other sources. NO WARRANTY EXPRESSED OR IMPLIED, IS MADE WHATSOEVER IN CONNECTION WITH THIS REPORT. ENVIRONMENTAL DATA RESOURCES, INC. SPECIFICALLY DISCLAIMS THE MAKING OF ANY SUCH WARRANTIES, INCLUDING WITHOUT LIMITATION, MERCHANTABILITY OR FITNESS FOR A PARTICULAR USE OR PURPOSE. ALL RISK IS ASSUMED BY THE USER. IN NO EVENT SHALL ENVIRONMENTAL DATA RESOURCES, INC. BE LIABLE TO ANYONE, WHETHER ARISING OUT OF ERRORS OR OMISSIONS, NEGLIGENCE, ACCIDENT OR ANY OTHER CAUSE, FOR ANY LOSS OF DAMAGE, INCLUDING, WITHOUT LIMITATION, SPECIAL, INCIDENTAL, CONSEQUENTIAL, OR EXEMPLARY DAMAGES. ANY LIABILITY ON THE PART OF ENVIRONMENTAL DATA RESOURCES, INC. IS STRICTLY LIMITED TO A REFUND OF THE AMOUNT PAID FOR THIS REPORT. Purchaser accepts this Report "AS IS". Any analyses, estimates, ratings, environmental risk levels or risk codes provided in this Report are provided for illustrative purposes only, and are not intended to provide, nor should they be interpreted as providing any facts regarding, or prediction or forecast of, any environmental risk for any property. Only a Phase I Environmental St Assessment performed by an environmental professional can provide information regarding the environmental risk for any property. Additionally, the information provided in this Report is not to be construed as legal advice.

Copyright 2018 by Environmental Data Resources, Inc. All rights reserved. Reproduction in any media or format, in whole or in part, of any report or map of Environmental Data Resources, Inc., or its affiliates, is prohibited without prior written permission.

EDR and its logos (including Sanborn and Sanborn Map) are trademarks of Environmental Data Resources, Inc. or its affiliates. All other trademarks used herein are the property of their respective owners.

A search of available environmental records was conducted by Environmental Data Resources, Inc (EDR). The report was designed to assist parties seeking to meet the search requirements of EPA's Standards and Practices for All Appropriate Inquiries (40 CFR Part 312), the ASTM Standard Practice for Environmental Site Assessments (E 1527-13), the ASTM Standard Practice for Environmental Site Assessments for Forestland or Rural Property (E 2247-16), the ASTM Standard Practice for Limited Environmental Due Diligence: Transaction Screen Process (E 1528-14) or custom requirements developed for the evaluation of environmental risk associated with a parcel of real estate.

TARGET PROPERTY INFORMATION

ADDRESS

3584 BULLOCK LANE SAN LUIS OBISPO, CA 93401

COORDINATES

Latitude (North):	35.2568550 - 35° 15' 24.67"
Longitude (West):	120.6384970 - 120° 38' 18.58''
Universal Tranverse Mercator:	Zone 10
UTM X (Meters):	714841.0
UTM Y (Meters):	3903886.2
Elevation:	224 ft. above sea level

USGS TOPOGRAPHIC MAP ASSOCIATED WITH TARGET PROPERTY

Target Property Map:	5629228 SAN LUIS OBISPO, CA
Version Date:	2012
Northeast Map:	5629210 LOPEZ MOUNTAIN, CA
Version Date:	2012
Southeast Map:	5629194 ARROYO GRANDE NE, CA
Version Date:	2012
Southwest Map:	5620046 PISMO BEACH, CA
Version Date:	2012

AERIAL PHOTOGRAPHY IN THIS REPORT

Portions of Photo from:	20140604
Source:	USDA

Target Property Address: 3584 BULLOCK LANE SAN LUIS OBISPO, CA 93401

Click on Map ID to see full detail.

MAP ID	SITE NAME	ADDRESS	DATABASE ACRONYMS	RELATIVE ELEVATION	DIST (ft. & mi.) DIRECTION
A1		3610 SACRAMENTO	AST	Lower	285, 0.054, WSW
A2	QWEST COMMUNICATIONS	3610 SACRAMENTO DR	CUPA Listings, CERS	Lower	285, 0.054, WSW
A3	ROBISON ELECTRONICS	3580 SACRAMENTO DR	RCRA NonGen / NLR, FTTS, HIST FTTS, FINDS, ECHO	Lower	376, 0.071, West
A4	EARTHGRAINS BAKING C	3580 SACRAMENTO DR	CUPA Listings, HAZNET, CERS HAZ WASTE, CERS	Lower	376, 0.071, West
5	POKRJAC AUTOMOTIVE	887 RICARDO CT #A	CUPA Listings	Lower	491, 0.093, West
B6	WALLACE COMPUTER SER	3650 SACRAMENTO DR	UST, HIST UST, CUPA Listings, EMI, CERS	Lower	548, 0.104, SW
B7	DIGITAL WEST NETWORK	3620 SACRAMENTO DR #	CUPA Listings, CERS	Lower	603, 0.114, WSW
C 8	DAVE'S AUTOMOTIVE	847 RICARDO CT	CERS HAZ WASTE, CERS	Lower	662, 0.125, West
C 9	DAVE'S AUTOMOTIVE	847 RICARDO CT	CUPA Listings	Lower	662, 0.125, West
C10	HAASE AUTOMOTIVE	856 RICARDO CT	CUPA Listings	Lower	739, 0.140, West
B11	EXTREME AUTO WORKS	3621 SACRAMENTO UNIT	CUPA Listings, CERS HAZ WASTE, CERS	Lower	747, 0.141, SW
C12	BROWDER PAINTING COM	811 RICARDO CT	CUPA Listings, CERS HAZ WASTE, CERS	Lower	830, 0.157, West
D13	BURKE CONSTRUCTION	865 CAPITOLIO WAY	HIST UST	Lower	832, 0.158, WNW
D14	BURKE CONSTRUCTION	865 CAPITOLIO WAY	LUST, AST, SWEEPS UST, CA FID UST, CUPA Listings,.	Lower	832, 0.158, WNW
D15	BURKE CONSTRUCTION	865 CAPITOLIO WY	LUST, HIST CORTESE, CERS	Lower	832, 0.158, WNW
16	FORMER ELECTRONIC RE	990 INDUSTRIAL WAY	ENVIROSTOR	Lower	898, 0.170, South
E17	SAN LUIS OBISPO CENT	3601 SACRAMENTO DR	HIST UST	Lower	937, 0.177, SW
E18	UPS - SAN LUIS OBISP	3601 SACRAMENTO DR	UST	Lower	937, 0.177, SW
E19	UPS	3601 SACRAMENTO DR	CA FID UST	Lower	937, 0.177, SW
E20	UNITED PARCEL SERVIC	3601 SACRAMENTO DR	LUST, SWEEPS UST, CHMIRS, CUPA Listings, NPDES,	. Lower	937, 0.177, SW
F21	RIDE-ON TRANSPORTATI	3661 SACRAMENTO DR 6	CERS, CERS HAZ WASTE, CERS TANKS	Lower	962, 0.182, SW
F22	POWER PERFORMANCE	3661 SACRAMENTO DR 6	CUPA Listings, CERS HAZ WASTE, CERS	Lower	962, 0.182, SW
F23	RIDE-ON TRANSPORTATI	3661 SACRAMENTO DR S	AST, CUPA Listings, HAZNET	Lower	962, 0.182, SW
D24	2002 HAUS	855 CAPITOLIO WAY 5	CUPA Listings	Lower	1010, 0.191, WNW
D25	PRYNTERS	845 CAPITOLIO WAY UN	CUPA Listings, HAZNET	Lower	1045, 0.198, WNW
D26	NUNES PRESTINE AUTO	845 CAPITOLIO WY UNI	RCRA-SQG, FINDS, ECHO	Lower	1045, 0.198, WNW
G27	INTERNATIONAL AUTO S	835 CAPITOLIO WAY #1	CUPA Listings, CERS HAZ WASTE, CERS	Lower	1084, 0.205, West
G28	INTERNATIONAL AUTO S	835 CAPITOLIO WAY	CUPA Listings, HAZNET, CERS HAZ WASTE, CERS	Lower	1084, 0.205, West
G29	RC'S AUTOMOTIVE	835 CAPITOLIO WAY UN	CUPA Listings	Lower	1084, 0.205, West
30	CALIFORNIA COOPERAGE	880 INDUSTRIAL WAY	RCRA-SQG, FINDS, ECHO	Lower	1121, 0.212, SSW
G31	JBL CHEMICAL CO INC	825 CAPITOLIO WAY	RCRA NonGen / NLR, FINDS, ECHO	Lower	1138, 0.216, West
G32	GUY'S INDEPENDENT PO	850 CAPITOLIO WAY	CUPA Listings, HAZNET	Lower	1138, 0.216, WNW
33	SAN LUIS BRICK INC		US MINES	Higher	1162, 0.220, ENE
G34	ALFA KLEEN	840 CAPITOLIO WAY B	CUPA Listings	Lower	1189, 0.225, WNW
35	COLE CHRYSLER DODGE	3550 BROAD ST	CUPA Listings, CERS HAZ WASTE	Lower	1213, 0.230, West
G36	ABSOLUTE AUTO TECH	805 CAPITOLIO WAY	CUPA Listings, CERS HAZ WASTE	Lower	1219, 0.231, West
37	VERIZON WIRELESS TAN	3740 ORCUTT RD	CUPA Listings, CERS	Higher	1221, 0.231, NE
H38	BULLOCK WAREHOUSE	3428 BULLOCK LN	LUST, HIST CORTESE, CERS	Lower	1236, 0.234, NW
G39	AMK FOOD SERVICES, I	820/830 CAPITOLIO WA	CUPA Listings, CERS HAZ WASTE, CERS	Lower	1277, 0.242, West

Target Property Address: 3584 BULLOCK LANE SAN LUIS OBISPO, CA 93401

Click on Map ID to see full detail.

MAP				RELATIVE	DIST (ft. & mi.)
ID	SITE NAME	ADDRESS	DATABASE ACRONYMS	ELEVATION	DIRECTION
H40	NATIONAL RESO-PHONIC	871 VIA ESTEBAN #B	CUPA Listings, CERS HAZ WASTE, CERS	Lower	1285, 0.243, WNW
41	POLY PERFORMANCE	870 INDUSTRIAL WY	ENVIROSTOR, AST, CUPA Listings, CERS, CERS TANK	S, Lower	1377, 0.261, SSW
42	DEWAR PROPERTY (SANT	656 SANTA ROSA ST	LUST, HIST UST, HIST CORTESE	Lower	1443, 0.273, West
43	JENSEN SALES	3424 ROBERTO CT	LUST, HIST CORTESE, CERS	Lower	1743, 0.330, WNW
144	HENDERSON PETROLEUM	950 ORCUTT RD	LUST, SWEEPS UST, HIST UST, CA FID UST, CHMIRS,	Higher	2476, 0.469, NW
I 45	SILVAS OIL COMPANY	950 ORCUTT RD	LUST, UST, CERS	Higher	2476, 0.469, NW
I46	SAME AS ABOVE	950 ORCUTT RD	LUST, HIST UST, CERS	Higher	2476, 0.469, NW
47	REPLANET LLC	3900 BROAD ST	SWRCY, HAZNET	Lower	2526, 0.478, SSW
48	BEDLO, INC	3045 DUNCAN	ENVIROSTOR, CUPA Listings	Higher	3110, 0.589, NW
49	S.L.O COUNTY FARM SU	675 TANK FARM RD	ENVIROSTOR, LUST, HIST CORTESE, CERS	Lower	3426, 0.649, SSW
50	END OF FAIRVIEW STRE	RAILROAD TRACKS	Notify 65	Higher	4195, 0.795, NW
51	B&B COLLISION REPAIR	845 FIERO LANE	ENVIROSTOR, HAZNET	Lower	4205, 0.796, South
52	SAES PUREGAS	4173 SANTA FE ROAD	ENVIROSTOR	Lower	5257, 0.996, SSW

TARGET PROPERTY SEARCH RESULTS

The target property was not listed in any of the databases searched by EDR.

DATABASES WITH NO MAPPED SITES

No mapped sites were found in EDR's search of available ("reasonably ascertainable ") government records either on the target property or within the search radius around the target property for the following databases:

STANDARD ENVIRONMENTAL RECORDS

Federal NPL site list

NPL	National Priority List
Proposed NPL	Proposed National Priority List Sites
NPL LIENS	Federal Superfund Liens

Federal Delisted NPL site list

Delisted NPL_____ National Priority List Deletions

Federal CERCLIS list

FEDERAL FACILITY______ Federal Facility Site Information listing SEMS______ Superfund Enterprise Management System

Federal CERCLIS NFRAP site list

SEMS-ARCHIVE...... Superfund Enterprise Management System Archive

Federal RCRA CORRACTS facilities list

CORRACTS..... Corrective Action Report

Federal RCRA non-CORRACTS TSD facilities list

RCRA-TSDF..... RCRA - Treatment, Storage and Disposal

Federal RCRA generators list

RCRA-LQG______RCRA - Large Quantity Generators RCRA-CESQG______RCRA - Conditionally Exempt Small Quantity Generator

Federal institutional controls / engineering controls registries

LUCIS	Land Use Control Information System
US ENG CONTROLS	Engineering Controls Sites List
	Sites with Institutional Controls

Federal ERNS list

ERNS..... Emergency Response Notification System

State- and tribal - equivalent NPL

RESPONSE..... State Response Sites

State and tribal landfill and/or solid waste disposal site lists

SWF/LF_____ Solid Waste Information System

State and tribal leaking storage tank lists

INDIAN LUST...... Leaking Underground Storage Tanks on Indian Land CPS-SLIC...... Statewide SLIC Cases

State and tribal registered storage tank lists

FEMA UST...... Underground Storage Tank Listing INDIAN UST...... Underground Storage Tanks on Indian Land

State and tribal voluntary cleanup sites

VCP	Voluntary Cleanup Program Properties	
	Voluntary Cleanup Priority Listing	

State and tribal Brownfields sites

BROWNFIELDS..... Considered Brownfieds Sites Listing

ADDITIONAL ENVIRONMENTAL RECORDS

Local Brownfield lists

US BROWNFIELDS..... A Listing of Brownfields Sites

Local Lists of Landfill / Solid Waste Disposal Sites

WMUDS/SWAT	Waste Management Unit Database
HAULERS	Registered Waste Tire Haulers Listing
INDIAN ODI	Report on the Status of Open Dumps on Indian Lands
ODI	Open Dump Inventory
DEBRIS REGION 9	Torres Martinez Reservation Illegal Dump Site Locations
IHS OPEN DUMPS	Open Dumps on Indian Land

Local Lists of Hazardous waste / Contaminated Sites

US HIST CDL	Delisted National Clandestine Laboratory Register
HIST Cal-Sites	Historical Calsites Database
SCH	School Property Evaluation Program
CDL	Clandestine Drug Labs
Toxic Pits	. Toxic Pits Cleanup Act Sites

US CDL..... National Clandestine Laboratory Register

Local Land Records

LIENS	- Environmental Liens Listing
LIENS 2	_ CERCLA Lien Information
DEED	Deed Restriction Listing

Records of Emergency Release Reports

HMIRS	- Hazardous Materials Information Reporting System
	California Hazardous Material Incident Report System
LDS	Land Disposal Sites Listing
MCS	Military Cleanup Sites Listing
	. SPILLS 90 data from FirstSearch

Other Ascertainable Records

EDR HIGH RISK HISTORICAL RECORDS

EDR Exclusive Records

EDR MGP	EDR Proprietary Manufactured Gas Plants
	EDR Exclusive Historical Auto Stations
EDR Hist Cleaner	EDR Exclusive Historical Cleaners

EDR RECOVERED GOVERNMENT ARCHIVES

Exclusive Recovered Govt. Archives

RGA LF...... Recovered Government Archive Solid Waste Facilities List RGA LUST...... Recovered Government Archive Leaking Underground Storage Tank

SURROUNDING SITES: SEARCH RESULTS

Surrounding sites were identified in the following databases.

Elevations have been determined from the USGS Digital Elevation Model and should be evaluated on a relative (not an absolute) basis. Relative elevation information between sites of close proximity should be field verified. Sites with an elevation equal to or higher than the target property have been differentiated below from sites with an elevation lower than the target property. Page numbers and map identification numbers refer to the EDR Radius Map report where detailed

Page numbers and map identification numbers refer to the EDR Radius Map report where detailed data on individual sites can be reviewed.

Sites listed in **bold italics** are in multiple databases.

Unmappable (orphan) sites are not considered in the foregoing analysis.

STANDARD ENVIRONMENTAL RECORDS

Federal RCRA generators list

RCRA-SQG: RCRAInfo is EPA's comprehensive information system, providing access to data supporting the Resource Conservation and Recovery Act (RCRA) of 1976 and the Hazardous and Solid Waste Amendments (HSWA) of 1984. The database includes selective information on sites which generate, transport, store, treat and/or dispose of hazardous waste as defined by the Resource Conservation and Recovery Act (RCRA). Small quantity generators (SQGs) generate between 100 kg and 1,000 kg of hazardous waste per month.

A review of the RCRA-SQG list, as provided by EDR, and dated 03/01/2018 has revealed that there are 2 RCRA-SQG sites within approximately 0.25 miles of the target property.

Lower Elevation	Address	Direction / Distance	Map ID	Page
NUNES PRESTINE AUTO EPA ID:: CAD983672072	845 CAPITOLIO WY UNI	WNW 1/8 - 1/4 (0.198 mi.)	D26	108
CALIFORNIA COOPERAGE EPA ID:: CAD112737796	880 INDUSTRIAL WAY	SSW 1/8 - 1/4 (0.212 mi.)	30	119

State- and tribal - equivalent CERCLIS

ENVIROSTOR: The Department of Toxic Substances Control's (DTSC's) Site Mitigation and Brownfields Reuse Program's (SMBRP's) EnviroStor database identifes sites that have known contamination or sites for which there may be reasons to investigate further. The database includes the following site types: Federal Superfund sites (National Priorities List (NPL)); State Response, including Military Facilities and State Superfund; Voluntary Cleanup; and School sites. EnviroStor provides similar information to the information that was available in CalSites, and provides additional site information, including, but not limited to, identification of formerly-contaminated properties that have been released for reuse, properties where environmental deed restrictions have been recorded to prevent inappropriate land uses, and risk characterization information that is used to assess potential impacts to public health and the environment at contaminated sites.

A review of the ENVIROSTOR list, as provided by EDR, and dated 07/30/2018 has revealed that there are 6 ENVIROSTOR sites within approximately 1 mile of the target property.

Equal/Higher Elevation	Address	Direction / Distance	Map ID	Page
BEDLO, INC Facility Id: 40500002 Status: No Further Action	3045 DUNCAN	NW 1/2 - 1 (0.589 mi.)	48	182
Lower Elevation	Address	Direction / Distance	Map ID	Page
FORMER ELECTRONIC RE Facility Id: 60002456 Status: No Action Required	990 INDUSTRIAL WAY	S 1/8 - 1/4 (0.170 mi.)	16	54
POLY PERFORMANCE Facility Id: 40250001 Status: Refer: RWQCB	870 INDUSTRIAL WY	SSW 1/4 - 1/2 (0.261 mi.)	41	145
S.L.O COUNTY FARM SU	675 TANK FARM RD	SSW 1/2 - 1 (0.649 mi.)	49	183

Facility Id: 40070003 Status: Refer: RWQCB				
B&B COLLISION REPAIR Facility Id: 60002344 Status: No Action Required	845 FIERO LANE	S 1/2 - 1 (0.796 mi.)	51	187
SAES PUREGAS Facility Id: 60002343 Status: No Action Required	4173 SANTA FE ROAD	SSW 1/2 - 1 (0.996 mi.)	52	190

State and tribal leaking storage tank lists

LUST: Leaking Underground Storage Tank (LUST) Sites included in GeoTracker. GeoTracker is the Water Boards data management system for sites that impact, or have the potential to impact, water quality in California, with emphasis on groundwater.

A review of the LUST list, as provided by EDR, has revealed that there are 9 LUST sites within approximately 0.5 miles of the target property.

Equal/Higher Elevation	Address	Direction / Distance	Map ID	Page
HENDERSON PETROLEUM Database: LUST REG 3, Date of Gover Status: Case Closed Global ID: T0607900015	950 ORCUTT RD nment Version: 05/19/2003	NW 1/4 - 1/2 (0.469 mi.)	144	163
SILVAS OIL COMPANY Database: LUST REG 3, Date of Gover Status: Preliminary site assessment und Global ID: T0607999979		NW 1/4 - 1/2 (0.469 mi.)	145	168
SAME AS ABOVE Database: LUST, Date of Government V Status: Completed - Case Closed Global Id: T0607999979 Global Id: T0607900015 Global Id: T10000003568	950 ORCUTT RD Version: 06/11/2018	NW 1/4 - 1/2 (0.469 mi.)	146	169
Lower Elevation	Address	Direction / Distance	Map ID	Page
Lower Elevation BURKE CONSTRUCTION Database: LUST, Date of Government V Status: Completed - Case Closed Global Id: T0607900025	865 CAPITOLIO WAY	Direction / Distance WNW 1/8 - 1/4 (0.158 mi.)	.	<u>Page</u> 40
BURKE CONSTRUCTION Database: LUST, Date of Government Status: Completed - Case Closed	865 CAPITOLIO WAY Version: 06/11/2018 865 CAPITOLIO WY		 D14	

Global ID: T0607900066

BULLOCK WAREHOUSE Database: LUST REG 3, Date of Governm Database: LUST, Date of Government Ve Status: Completed - Case Closed Status: Case Closed Global Id: T0607900022 Global ID: T0607900022	NW 1/8 - 1/4 (0.234 mi.)	H38	137
DEWAR PROPERTY (SANT Database: LUST REG 3, Date of Governm Database: LUST, Date of Government Ve Status: Completed - Case Closed Status: Case Closed Global Id: T0607900156 Global ID: T0607900133	W 1/4 - 1/2 (0.273 mi.)	42	156
JENSEN SALES Database: LUST REG 3, Date of Governm Database: LUST, Date of Government Ve Status: Completed - Case Closed Status: Case Closed Global Id: T0607900035	WNW 1/4 - 1/2 (0.330 mi.)	43	160

State and tribal registered storage tank lists

Global ID: T0607900035

UST: The Underground Storage Tank database contains registered USTs. USTs are regulated under Subtitle I of the Resource Conservation and Recovery Act (RCRA). The data come from the State Water Resources Control Board's Hazardous Substance Storage Container Database.

A review of the UST list, as provided by EDR, has revealed that there are 2 UST sites within approximately 0.25 miles of the target property.

Lower Elevation	Address	Direction / Distance	Map ID	Page
WALLACE COMPUTER SER Database: UST, Date of Governmer Facility Id: 600128	3650 SACRAMENTO DR at Version: 06/11/2018	SW 0 - 1/8 (0.104 mi.)	B6	19
UPS - SAN LUIS OBISP Database: UST, Date of Governmer Facility Id: 600118 Facility Id: FA0004810	3601 SACRAMENTO DR It Version: 06/11/2018	SW 1/8 - 1/4 (0.177 mi.)	E18	56

AST: A listing of aboveground storage tank petroleum storage tank locations.

A review of the AST list, as provided by EDR, has revealed that there are 3 AST sites within approximately 0.25 miles of the target property.

Lower Elevation	Address	Direction / Distance	Map ID	Page
Not reported	3610 SACRAMENTO	WSW 0 - 1/8 (0.054 mi.)	A1	8
Database: AST, Date of Governm	ent Version: 07/06/2016			
BURKE CONSTRUCTION	865 CAPITOLIO WAY	WNW 1/8 - 1/4 (0.158 mi.)	D14	40
Database: AST, Date of Governm	ent Version: 07/06/2016			

Lower Elevation	Address	Direction / Distance	Map ID	Page
RIDE-ON TRANSPORTATI	3661 SACRAMENTO DR S	SW 1/8 - 1/4 (0.182 mi.)	F23	103
Database: AST, Date of Government Ver	sion: 07/06/2016			

ADDITIONAL ENVIRONMENTAL RECORDS

Local Lists of Landfill / Solid Waste Disposal Sites

SWRCY: A listing of recycling facilities in California.

A review of the SWRCY list, as provided by EDR, and dated 06/11/2018 has revealed that there is 1 SWRCY site within approximately 0.5 miles of the target property.

Lower Elevation	Address	Direction / Distance	Map ID	Page
REPLANET LLC Cert Id: RC234267.001	3900 BROAD ST	SSW 1/4 - 1/2 (0.478 mi.)	47	179

Local Lists of Hazardous waste / Contaminated Sites

CERS HAZ WASTE: List of sites in the California Environmental Protection Agency (CalEPA) Regulated Site Portal which fall under the Hazardous Chemical Management, Hazardous Waste Onsite Treatment, Household Hazardous Waste Collection, Hazardous Waste Generator, and RCRA LQ HW Generator programs.

A review of the CERS HAZ WASTE list, as provided by EDR, and dated 07/23/2018 has revealed that there are 14 CERS HAZ WASTE sites within approximately 0.25 miles of the target property.

Lower Elevation	Address	Direction / Distance	Map ID	Page
EARTHGRAINS BAKING C	3580 SACRAMENTO DR	W 0 - 1/8 (0.071 mi.)	A4	14
DAVE'S AUTOMOTIVE	847 RICARDO CT	W 1/8 - 1/4 (0.125 mi.)	C8	24
EXTREME AUTO WORKS	3621 SACRAMENTO UNIT	SW 1/8 - 1/4 (0.141 mi.)	B11	30
BROWDER PAINTING COM	811 RICARDO CT	W 1/8 - 1/4 (0.157 mi.)	C12	35
BURKE CONSTRUCTION	865 CAPITOLIO WAY	WNW 1/8 - 1/4 (0.158 mi.)	D14	40
UNITED PARCEL SERVIC	3601 SACRAMENTO DR	SW 1/8 - 1/4 (0.177 mi.)	E20	56
RIDE-ON TRANSPORTATI	3661 SACRAMENTO DR 6	SW 1/8 - 1/4 (0.182 mi.)	F21	9 0
POWER PERFORMANCE	3661 SACRAMENTO DR 6	SW 1/8 - 1/4 (0.182 mi.)	F22	99
INTERNATIONAL AUTO S	835 CAPITOLIO WAY #1	W 1/8 - 1/4 (0.205 mi.)	G27	109
INTERNATIONAL AUTO S	835 CAPITOLIO WAY	W 1/8 - 1/4 (0.205 mi.)	G28	112
COLE CHRYSLER DODGE	3550 BROAD ST	W 1/8 - 1/4 (0.230 mi.)	35	126
ABSOLUTE AUTO TECH	805 CAPITOLIO WAY	W 1/8 - 1/4 (0.231 mi.)	G36	130
AMK FOOD SERVICES, I	820/830 CAPITOLIO WA	W 1/8 - 1/4 (0.242 mi.)	G39	139
NATIONAL RESO-PHONIC	871 VIA ESTEBAN #B	WNW 1/8 - 1/4 (0.243 mi.)	H40	142

Local Lists of Registered Storage Tanks

SWEEPS UST: Statewide Environmental Evaluation and Planning System. This underground storage tank listing was updated and maintained by a company contacted by the SWRCB in the early 1990's. The listing is no longer updated or maintained. The local agency is the contact for more information on a site on the SWEEPS list.

A review of the SWEEPS UST list, as provided by EDR, and dated 06/01/1994 has revealed that there are 2 SWEEPS UST sites within approximately 0.25 miles of the target property.

Lower Elevation	Address	Direction / Distance	Map ID	Page
BURKE CONSTRUCTION Status: A Tank Status: A Comp Number: 64220	865 CAPITOLIO WAY	WNW 1/8 - 1/4 (0.158 mi.)	D14	40
UNITED PARCEL SERVIC Status: A Tank Status: A Comp Number: 598	3601 SACRAMENTO DR	SW 1/8 - 1/4 (0.177 mi.)	E20	56

HIST UST: Historical UST Registered Database.

A review of the HIST UST list, as provided by EDR, and dated 10/15/1990 has revealed that there are 3 HIST UST sites within approximately 0.25 miles of the target property.

Lower Elevation	Address	Direction / Distance	Map ID	Page
WALLACE COMPUTER SER Facility Id: 00000001689	3650 SACRAMENTO DR	SW 0 - 1/8 (0.104 mi.)	B 6	19
BURKE CONSTRUCTION Facility Id: 00000064220	865 CAPITOLIO WAY	WNW 1/8 - 1/4 (0.158 mi.)	D13	40
SAN LUIS OBISPO CENT Facility Id: 00000036978	3601 SACRAMENTO DR	SW 1/8 - 1/4 (0.177 mi.)	E17	55

CA FID UST: The Facility Inventory Database contains active and inactive underground storage tank locations. The source is the State Water Resource Control Board.

A review of the CA FID UST list, as provided by EDR, and dated 10/31/1994 has revealed that there are 2 CA FID UST sites within approximately 0.25 miles of the target property.

Lower Elevation	Address	Direction / Distance	Map ID	Page
BURKE CONSTRUCTION Facility Id: 40000405 Status: A	865 CAPITOLIO WAY	WNW 1/8 - 1/4 (0.158 mi.)	D14	40
U P S Facility Id: 40000535 Status: A	3601 SACRAMENTO DR	SW 1/8 - 1/4 (0.177 mi.)	E19	56

CERS TANKS: List of sites in the California Environmental Protection Agency (CalEPA) Regulated Site Portal which fall under the Aboveground Petroleum Storage and Underground Storage Tank regulatory programs.

A review of the CERS TANKS list, as provided by EDR, and dated 07/23/2018 has revealed that there are 3 CERS TANKS sites within approximately 0.25 miles of the target property.

Lower Elevation	Address	Direction / Distance	Map ID	Page
BURKE CONSTRUCTION	865 CAPITOLIO WAY	WNW 1/8 - 1/4 (0.158 mi.)	D14	40
UNITED PARCEL SERVIC	3601 SACRAMENTO DR	SW 1/8 - 1/4 (0.177 mi.)	E20	56
RIDE-ON TRANSPORTATI	3661 SACRAMENTO DR 6	SW 1/8 - 1/4 (0.182 mi.)	F21	9 0

Other Ascertainable Records

RCRA NonGen / NLR: RCRAInfo is EPA's comprehensive information system, providing access to data supporting the Resource Conservation and Recovery Act (RCRA) of 1976 and the Hazardous and Solid Waste Amendments (HSWA) of 1984. The database includes selective information on sites which generate, transport, store, treat and/or dispose of hazardous waste as defined by the Resource Conservation and Recovery Act (RCRA). Non-Generators do not presently generate hazardous waste.

A review of the RCRA NonGen / NLR list, as provided by EDR, and dated 03/01/2018 has revealed that there are 2 RCRA NonGen / NLR sites within approximately 0.25 miles of the target property.

Lower Elevation	Address	Direction / Distance	Map ID	Page
ROBISON ELECTRONICS EPA ID:: CAD983589771	3580 SACRAMENTO DR	W 0 - 1/8 (0.071 mi.)	A3	11
JBL CHEMICAL CO INC EPA ID:: CAD072256019	825 CAPITOLIO WAY	W 1/8 - 1/4 (0.216 mi.)	G31	121

US MINES: Mines Master Index File. The source of this database is the Dept. of Labor, Mine Safety and Health Administration.

A review of the US MINES list, as provided by EDR, has revealed that there is 1 US MINES site within approximately 0.25 miles of the target property.

Equal/Higher Elevation	Address	Direction / Distance	Map ID	Page
SAN LUIS BRICK INC Database: US MINES, Date of Governme	nt Version: 05/03/2018	ENE 1/8 - 1/4 (0.220 mi.)	33	125

Mine ID:: 0400603

CUPA Listings: A listing of sites included in the county's Certified Unified Program Agency database. California's Secretary for Environmental Protection established the unified hazardous materials and hazardous waste regulatory program as required by chapter 6.11 of the California Health and Safety Code. The Unified Program consolidates the administration, permits, inspections, and enforcement activities.

A review of the CUPA Listings list, as provided by EDR, has revealed that there are 25 CUPA Listings sites within approximately 0.25 miles of the target property.

Equal/Higher Elevation	Address	Direction / Distance	Map ID	Page
VERIZON WIRELESS TAN	3740 ORCUTT RD	NE 1/8 - 1/4 (0.231 mi.)	37	134
Database: CUPA SAN LUIS OBISPO,	Date of Government Version: 0	8/20/2018		

Facility Id: FA0007444 Facility Id: FA0008335 Facility Id: FA0008699 Status: Active, billable Status: Inactive, non-billable

Lower Elevation	Address	Direction / Distance	Map ID	Page
QWEST COMMUNICATIONS Database: CUPA SAN LUIS OBISPO, I Facility Id: FA0005342 Status: Inactive, non-billable Status: Active, billable	3610 SACRAMENTO DR Date of Government Version: 08/20	WSW 0 - 1/8 (0.054 mi.) 0/2018	A2	8
EARTHGRAINS BAKING C Database: CUPA SAN LUIS OBISPO, I Facility Id: FA0005167 Status: Inactive, non-billable	3580 SACRAMENTO DR Date of Government Version: 08/20	W 0 - 1/8 (0.071 mi.) 0/2018	Α4	14
POKRJAC AUTOMOTIVE Database: CUPA SAN LUIS OBISPO, I Facility Id: FA0009286 Facility Id: FA0013001 Status: Inactive, non-billable Status: Active, billable	887 RICARDO CT #A Date of Government Version: 08/20	W 0 - 1/8 (0.093 mi.))/2018	5	18
WALLACE COMPUTER SER Database: CUPA SAN LUIS OBISPO, I Facility Id: FA0005169 Facility Id: FA0007452 Status: Inactive, non-billable	3650 SACRAMENTO DR Date of Government Version: 08/20	SW 0 - 1/8 (0.104 mi.) 0/2018	B6	19
DIGITAL WEST NETWORK Database: CUPA SAN LUIS OBISPO, I Facility Id: FA0012700 Status: Active, billable	3620 SACRAMENTO DR # Date of Government Version: 08/20	WSW 0 - 1/8 (0.114 mi.) 0/2018	B7	23
DAVE'S AUTOMOTIVE Database: CUPA SAN LUIS OBISPO, I Facility Id: FA0006996 Status: Inactive, non-billable Status: Active, billable	847 RICARDO CT Date of Government Version: 08/20	W 1/8 - 1/4 (0.125 mi.))/2018	C9	29
HAASE AUTOMOTIVE Database: CUPA SAN LUIS OBISPO, I Facility Id: FA0012741 Status: Inactive, non-billable	856 RICARDO CT Date of Government Version: 08/20	W 1/8 - 1/4 (0.140 mi.))/2018	C10	30
EXTREME AUTO WORKS Database: CUPA SAN LUIS OBISPO, I Facility Id: FA0005139 Facility Id: FA0005168 Status: Inactive, non-billable	3621 SACRAMENTO UNIT Date of Government Version: 08/20	SW 1/8 - 1/4 (0.141 mi.))/2018	B11	30
BROWDER PAINTING COM Database: CUPA SAN LUIS OBISPO, I Facility Id: FA0007242 Status: Inactive, non-billable Status: Active, billable	811 RICARDO CT Date of Government Version: 08/20	W 1/8 - 1/4 (0.157 mi.) 0/2018	C12	35
BURKE CONSTRUCTION Database: CUPA SAN LUIS OBISPO, I	865 CAPITOLIO WAY Date of Government Version: 08/20	WNW 1/8 - 1/4 (0.158 mi.) 0/2018	D14	40

Facility Id: FA0004695 Status: Inactive, non-billable Status: Active, billable				
UNITED PARCEL SERVIC Database: CUPA SAN LUIS OBISPO, Dat Facility Id: FA0004810 Status: Active, billable Status: Inactive, non-billable	3601 SACRAMENTO DR e of Government Version: 08/20/2	SW 1/8 - 1/4 (0.177 mi.) 2018	E20	56
POWER PERFORMANCE Database: CUPA SAN LUIS OBISPO, Dat Facility Id: FA0005143 Status: Inactive, non-billable Status: Active, billable	3661 SACRAMENTO DR 6 e of Government Version: 08/20/2	SW 1/8 - 1/4 (0.182 mi.) 2018	F22	99
RIDE-ON TRANSPORTATI Database: CUPA SAN LUIS OBISPO, Dat Facility Id: FA0005170 Status: Inactive, non-billable Status: Active, billable	3661 SACRAMENTO DR S e of Government Version: 08/20/2	SW 1/8 - 1/4 (0.182 mi.) 2018	F23	103
2002 HAUS Database: CUPA SAN LUIS OBISPO, Dat Facility Id: FA0005157 Status: Inactive, non-billable		WNW 1/8 - 1/4 (0.191 mi.) 2018	D24	105
PRYNTERS Database: CUPA SAN LUIS OBISPO, Dat Facility Id: FA0005155 Status: Inactive, non-billable	845 CAPITOLIO WAY UN e of Government Version: 08/20/2	WNW 1/8 - 1/4 (0.198 mi.) 2018	D25	105
INTERNATIONAL AUTO S Database: CUPA SAN LUIS OBISPO, Dat Facility Id: FA0009282 Status: Inactive, non-billable	835 CAPITOLIO WAY #1 e of Government Version: 08/20/2	W 1/8 - 1/4 (0.205 mi.) 2018	G27	109
INTERNATIONAL AUTO S Database: CUPA SAN LUIS OBISPO, Dat Facility Id: FA0005153 Status: Inactive, non-billable Status: Active, billable	835 CAPITOLIO WAY e of Government Version: 08/20/2	W 1/8 - 1/4 (0.205 mi.) 2018	G28	112
RC'S AUTOMOTIVE Database: CUPA SAN LUIS OBISPO, Dat Facility Id: FA0005154 Status: Inactive, non-billable		W 1/8 - 1/4 (0.205 mi.) 2018	G29	119
GUY'S INDEPENDENT PO Database: CUPA SAN LUIS OBISPO, Dat Facility Id: FA0005156 Status: Inactive, non-billable	850 CAPITOLIO WAY e of Government Version: 08/20/2	WNW 1/8 - 1/4 (0.216 mi.) 2018	G32	123
ALFA KLEEN Database: CUPA SAN LUIS OBISPO, Dat Facility Id: FA0005312 Facility Id: FA0011855 Status: Inactive, non-billable Status: Active, billable	840 CAPITOLIO WAY B e of Government Version: 08/20/2	WNW 1/8 - 1/4 (0.225 mi.) 2018	G34	126
COLE CHRYSLER DODGE Database: CUPA SAN LUIS OBISPO, Dat	3550 BROAD ST e of Government Version: 08/20/2	W 1/8 - 1/4 (0.230 mi.) 2018	35	126

Database: CUPA SAN LUIS OBISPO, Date of Government Version: 08/20/2018

Facility Id: FA0006945 Status: Inactive, non-billable Status: Active, billable				
ABSOLUTE AUTO TECH Database: CUPA SAN LUIS OBISPO, Da Facility Id: FA0008233 Status: Active, exempt from billing Status: Inactive, non-billable Status: Active, billable	805 CAPITOLIO WAY te of Government Version: 08/20/	()	G36	130
AMK FOOD SERVICES, I Database: CUPA SAN LUIS OBISPO, Da Facility Id: FA0005152 Status: Inactive, non-billable	820/830 CAPITOLIO WA te of Government Version: 08/20/	, ,	G39	139
NATIONAL RESO-PHONIC Database: CUPA SAN LUIS OBISPO, Da Facility Id: FA0008991 Status: Inactive, non-billable Status: Active, billable	871 VIA ESTEBAN #B te of Government Version: 08/20/	WNW 1/8 - 1/4 (0.243 mi.) /2018	H40	142

HIST CORTESE: The sites for the list are designated by the State Water Resource Control Board [LUST], the Integrated Waste Board [SWF/LS], and the Department of Toxic Substances Control [CALSITES]. This listing is no longer updated by the state agency.

A review of the HIST CORTESE list, as provided by EDR, and dated 04/01/2001 has revealed that there are 4 HIST CORTESE sites within approximately 0.5 miles of the target property.

Lower Elevation	Address	Direction / Distance	Map ID	Page
BURKE CONSTRUCTION Reg ld: 120	865 CAPITOLIO WY	WNW 1/8 - 1/4 (0.158 mi.)	D15	52
BULLOCK WAREHOUSE Reg ld: 117	3428 BULLOCK LN	NW 1/8 - 1/4 (0.234 mi.)	H38	137
DEWAR PROPERTY (SANT Reg ld: 538	656 SANTA ROSA ST	W 1/4 - 1/2 (0.273 mi.)	42	156
JENSEN SALES Reg ld: 2015	3424 ROBERTO CT	WNW 1/4 - 1/2 (0.330 mi.)	43	160

Notify 65: Listings of all Proposition 65 incidents reported to counties by the State Water Resources Control Board and the Regional Water Quality Control Board. This database is no longer updated by the reporting agency.

A review of the Notify 65 list, as provided by EDR, and dated 06/18/2018 has revealed that there is 1 Notify 65 site within approximately 1 mile of the target property.

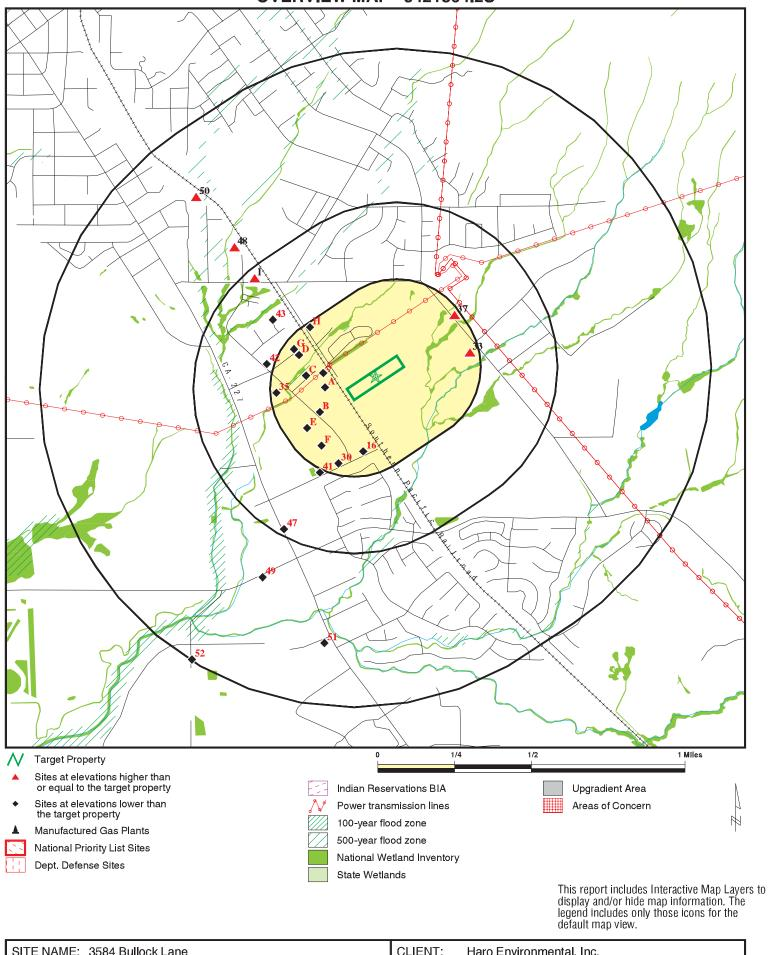
Equal/Higher Elevation	Address	Direction / Distance	Map ID	Page
END OF FAIRVIEW STRE	RAILROAD TRACKS	NW 1/2 - 1 (0.795 mi.)	50	187

Due to poor or inadequate address information, the following sites were not mapped. Count: 2 records.

Site Name

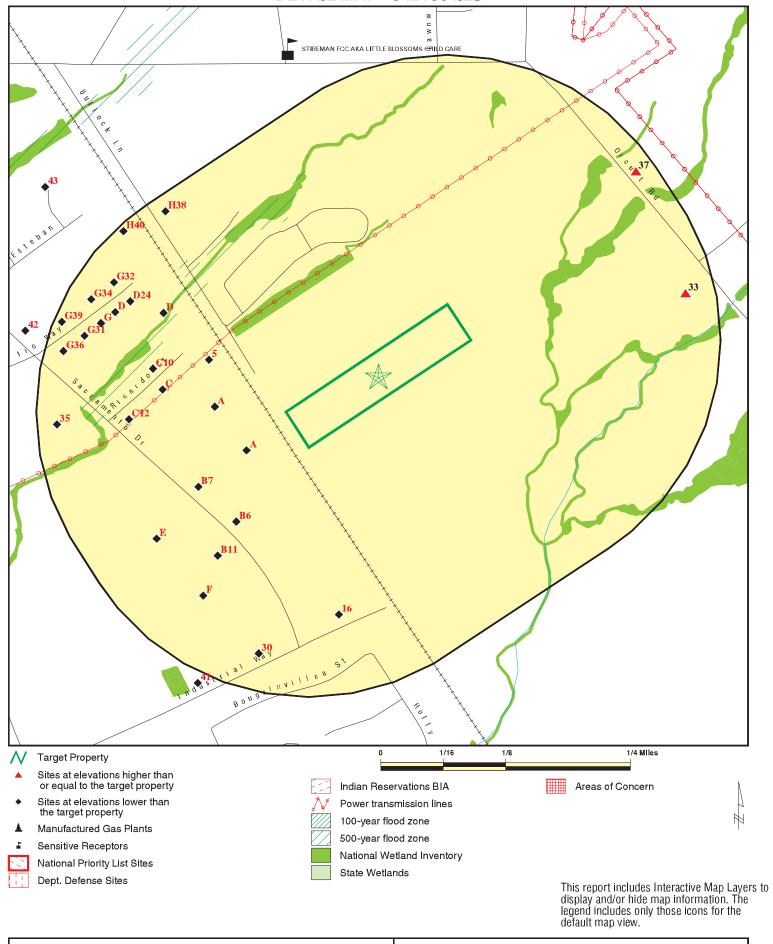
TREATMENT PLANT HENDERSON PETROLEUM Database(s)

ENVIROSTOR ENVIROSTOR **OVERVIEW MAP - 5421864.2S**



		CLIENT: CONTACT:	Haro Environmental, Inc. Elliot Haro
LAT/LONG:	San Luis Obispo CA 93401	INQUIRY #:	

DETAIL MAP - 5421864.2S



SITE NAME:	3584 Bullock Lane	CLIENT:	Haro Environmental, Inc.
ADDRESS:	3584 Bullock Lane	CONTACT:	Elliot Haro
	San Luis Obispo CA 93401	INQUIRY #:	5421864.2s
LAT/LONG:	35.256855 / 120.638497	DATE:	September 12, 2018 12:47 pm

Database	Search Distance (Miles)	Target Property	< 1/8	1/8 - 1/4	1/4 - 1/2	1/2 - 1	>1	Total Plotted
STANDARD ENVIRONMEN	TAL RECORDS							
Federal NPL site list								
NPL Proposed NPL NPL LIENS	1.000 1.000 0.001		0 0 0	0 0 NR	0 0 NR	0 0 NR	NR NR NR	0 0 0
Federal Delisted NPL sit	te list							
Delisted NPL	1.000		0	0	0	0	NR	0
Federal CERCLIS list								
FEDERAL FACILITY SEMS	0.500 0.500		0 0	0 0	0 0	NR NR	NR NR	0 0
Federal CERCLIS NFRA	P site list							
SEMS-ARCHIVE	0.500		0	0	0	NR	NR	0
Federal RCRA CORRAC	TS facilities li	st						
CORRACTS	1.000		0	0	0	0	NR	0
Federal RCRA non-COR	RACTS TSD f	acilities list						
RCRA-TSDF	0.500		0	0	0	NR	NR	0
Federal RCRA generato	rs list							
RCRA-LQG RCRA-SQG RCRA-CESQG	0.250 0.250 0.250		0 0 0	0 2 0	NR NR NR	NR NR NR	NR NR NR	0 2 0
Federal institutional cor engineering controls reg								
LUCIS US ENG CONTROLS US INST CONTROL	0.500 0.500 0.500		0 0 0	0 0 0	0 0 0	NR NR NR	NR NR NR	0 0 0
Federal ERNS list	0.000		Ū	Ū	Ū			Ū
ERNS	0.001		0	NR	NR	NR	NR	0
State- and tribal - equiva			Ū					Ū
RESPONSE	1.000		0	0	0	0	NR	0
State- and tribal - equiva		5	Ū	Ũ	Ũ	Ū		C C
ENVIROSTOR	1.000	-	0	1	1	4	NR	6
State and tribal landfill a solid waste disposal site	and/or		-	-	·	-		-
SWF/LF	0.500		0	0	0	NR	NR	0
State and tribal leaking		ists						
LUST	0.500		0	4	5	NR	NR	9

Database	Search Distance (Miles)	Target Property	< 1/8	1/8 - 1/4	1/4 - 1/2	1/2 - 1	> 1	Total Plotted
INDIAN LUST CPS-SLIC	0.500 0.500		0 0	0 0	0 0	NR NR	NR NR	0 0
State and tribal register	red storage ta	nk lists						
FEMA UST UST AST INDIAN UST	0.250 0.250 0.250 0.250		0 1 1 0	0 1 2 0	NR NR NR NR	NR NR NR NR	NR NR NR NR	0 2 3 0
State and tribal volunta	ry cleanup sit	es						
VCP INDIAN VCP	0.500 0.500		0 0	0 0	0 0	NR NR	NR NR	0 0
State and tribal Brownfi	ields sites							
BROWNFIELDS	0.500		0	0	0	NR	NR	0
ADDITIONAL ENVIRONME	NTAL RECORD	<u>s</u>						
Local Brownfield lists								
US BROWNFIELDS	0.500		0	0	0	NR	NR	0
Local Lists of Landfill / Waste Disposal Sites	Solid							
WMUDS/SWAT SWRCY HAULERS INDIAN ODI ODI DEBRIS REGION 9 IHS OPEN DUMPS	0.500 0.500 0.001 0.500 0.500 0.500 0.500		0 0 0 0 0 0	0 0 NR 0 0 0 0	0 1 NR 0 0 0 0	NR NR NR NR NR NR	NR NR NR NR NR NR	0 1 0 0 0 0 0
Local Lists of Hazardou Contaminated Sites	is waste /							
US HIST CDL HIST Cal-Sites SCH CDL Toxic Pits US CDL CERS HAZ WASTE	0.001 1.000 0.250 0.001 1.000 0.001 0.250		0 0 0 0 0 1	NR 0 NR 0 NR 13	NR 0 NR 0 NR NR	NR 0 NR NR 0 NR NR	NR NR NR NR NR NR	0 0 0 0 0 14
Local Lists of Registere	ed Storage Tai	nks						
SWEEPS UST HIST UST CA FID UST CERS TANKS	0.250 0.250 0.250 0.250		0 1 0 0	2 2 2 3	NR NR NR NR	NR NR NR NR	NR NR NR NR	2 3 2 3
Local Land Records								
LIENS LIENS 2	0.001 0.001		0 0	NR NR	NR NR	NR NR	NR NR	0 0

Database	Search Distance (Miles)	Target Property	< 1/8	1/8 - 1/4	1/4 - 1/2	1/2 - 1	> 1	Total Plotted
DEED	0.500		0	0	0	NR	NR	0
Records of Emergency F	Release Repo	orts						
HMIRS CHMIRS LDS MCS SPILLS 90	0.001 0.001 0.001 0.001 0.001		0 0 0 0	NR NR NR NR NR	NR NR NR NR NR	NR NR NR NR NR	NR NR NR NR NR	0 0 0 0
Other Ascertainable Rec	ords							
RCRA NonGen / NLR FUDS DOD SCRD DRYCLEANERS US FIN ASSUR EPA WATCH LIST 2020 COR ACTION TSCA TRIS SSTS ROD RMP RAATS PRP PADS ICIS FTTS MLTS COAL ASH DOE COAL ASH DOE COAL ASH DOE COAL ASH EPA PCB TRANSFORMER RADINFO HIST FTTS DOT OPS CONSENT INDIAN RESERV FUSRAP UMTRA LEAD SMELTERS US AIRS US MINES ABANDONED MINES FINDS ECHO DOCKET HWC UXO FUELS PROGRAM	0.250 1.000 1.000 0.500 0.001 0.250 0.001 0		$\begin{array}{c}1\\0\\0\\0\\0\\0\\0\\0\\0\\0\\0\\0\\0\\0\\0\\0\\0\\0\\0\\0$	1 0 0 0 RR 0 RRR 0 RR RRR RRR RR 0 RRR R 0 RR 0 RR 1 RRRR 0 0 NR 1 RRR NR 0 0 NR 1 RRR NR 0 0	NR 0 0 0 R R R R R R R R R R R R R R R R	N 0 0 N N N N N N N N N N N N N N N N N	NR R R R R R R R R R R R R R R R R R R	$\begin{array}{c} 2\\ 0\\ 0\\ 0\\ 0\\ 0\\ 0\\ 0\\ 0\\ 0\\ 0\\ 0\\ 0\\ 0\\$
CA BOND EXP. PLAN Cortese CUPA Listings DRYCLEANERS	1.000 0.500 0.250 0.250		0 0 5 0	0 0 20 0	0 0 NR NR	0 NR NR NR	NR NR NR NR	0 0 25 0

Database	Search Distance (Miles)	Target Property	< 1/8	1/8 - 1/4	1/4 - 1/2	1/2 - 1	> 1	Total Plotted
	<u> </u>							
EMI	0.001		0	NR	NR	NR	NR	0
ENF	0.001		0	NR	NR	NR	NR	0
Financial Assurance	0.001		0	NR	NR	NR	NR	0
HAZNET	0.001		0	NR	NR	NR	NR	0
ICE	0.001		0	NR	NR	NR	NR	0
HIST CORTESE	0.500		0	2	2	NR	NR	4
HWP	1.000		0	0	0	0	NR	0
HWT	0.250		0	0	NR	NR	NR	0
MINES	0.001		0	NR	NR	NR	NR	0
MWMP	0.250		0	0	NR	NR	NR	0
NPDES	0.001		0	NR	NR	NR	NR	0
PESTLIC	0.001		0	NR	NR	NR	NR	0
PROC	0.500		0	0	0	NR	NR	0
Notify 65	1.000		0	0	0	1	NR	1
UIC	0.001		0	NR	NR	NR	NR	0
WASTEWATER PITS	0.500		0	0	0	NR	NR	0
WDS	0.001		0	NR	NR	NR	NR	0
WIP	0.250		0	0	NR	NR	NR	0
UIC GEO	0.001		0	NR	NR	NR	NR	0
NON-CASE INFO	0.001		0	NR	NR	NR	NR	0
OTHER OIL GAS	0.001		0	NR	NR	NR	NR	0
CIWQS	0.001		0	NR	NR	NR	NR	0
PROJECT	0.001		0	NR	NR	NR	NR	0
MILITARY PRIV SITES	0.001		0	NR	NR	NR	NR	0
CERS	0.001		0	NR	NR	NR	NR	0
SAMPLING POINT	0.001		0	NR	NR	NR	NR	0
WELL STIM PROJ	0.001		0	NR	NR	NR	NR	0
PROD WATER PONDS	0.001		0	NR	NR	NR	NR	0
EDR HIGH RISK HISTORICA	L RECORDS							
EDR Exclusive Records								
	4 9 9 9							
EDR MGP	1.000		0	0	0	0	NR	0
EDR Hist Auto	0.125		0	NR	NR	NR	NR	0
EDR Hist Cleaner	0.125		0	NR	NR	NR	NR	0
EDR RECOVERED GOVERN		/ES						
Exclusive Recovered Go	vt. Archives							
RGA LF	0.001		0	NR	NR	NR	NR	0
RGA LUST	0.001		0	NR	NR	NR	NR	0
NGA LUOT	0.001		U	INF	INFX	INF	INF	U
- Totals		0	10	56	9	5	0	80

NOTES:

TP = Target Property

NR = Not Requested at this Search Distance

Sites may be listed in more than one database

Database(s)

EDR ID Number EPA ID Number

A1 WSW < 1/8 0.054 mi. 285 ft.	3610 SACRAMENTO SAN LUIS OBISPO, CA Site 1 of 4 in cluster A		AST	A100345023 N/A
Relative: Lower Actual: 208 ft.	AST: Certified Unified Program Agen Owner: Total Gallons: CERSID: Facility ID: Business Name: Phone: Fax: Mailing Address: Mailing Address City: Mailing Address State: Mailing Address State: Mailing Address State: Mailing Address State: Mailing Address State: Mailing Address State: Operator Name: Operator Phone: Owner Phone: Owner All Address: Owner State: Owner State: Owner Zip Code: Owner Country: Property Owner Name: Property Owner Mailing Address Property Owner Mailing Address Property Owner Stat : Property Owner Zip Code: Property Owner Country: EPAID:	QWEST COMMUNICATIONS CORP 12000 Not reported Not reported		
A2 WSW < 1/8 0.054 mi. 285 ft.	QWEST COMMUNICATIONS CORF 3610 SACRAMENTO DR SAN LUIS OBISPO, CA 93401 Site 2 of 4 in cluster A		CUPA Listings CERS	S110743833 N/A
Relative: Lower Actual: 208 ft.	Program Element Code: Program Element: Record Id: Cross Street: Status Code: Status: Latitude: Longitude: Facility Id: Program Element Code: Program Element: Record Id: Cross Street: Status Code: Status:	FA0005342 0755 SLO CITY- STATE SITE SURCHARGE PR0008017 Not reported 02 Inactive, non-billable 35.25577 -120.64083 FA0005342 0762 SLO CITY-HAZARDOUS MATERIALS HANDLER 1-4 PR0008016 Not reported 01 Active, billable 35.25577		

Database(s)

EDR ID Number **EPA ID Number**

S110743833

Longitude: -120.64083 Facility Id: FA0005342 Program Element Code: 1251 SLO CITY - AGT ANNUAL PERMIT Program Element: Record Id: PR0008018 Cross Street: Not reported Status Code: 02 Inactive, non-billable Status: Latitude: 35.25577 -120.64083 Longitude: CERS TANKS: Site ID: 438928 CERS ID: 10438174 **CERS** Description: **Chemical Storage Facilities** Evaluation: Eval General Type: **Compliance Evaluation Inspection** 07-20-2015 Eval Date: Violations Found: No Eval Type: Routine done by local agency Eval Notes: Annual inspection, good employee training program and record keeping. No changes to chemical inventory. Hazardous Materials Business Plan has been updated and submitted electronically via E Z Submit Portal. No violations noted during facility inspection. Eval Division: San Luis Obispo County Environmental Health Eval Program: HMRRP CERS Eval Source: Eval General Type: **Compliance Evaluation Inspection** Eval Date: 10-07-2016 Violations Found: No Eval Type: Routine done by local agency Hazardous Materials Business Plan will be updated and submitted **Eval Notes:** electronically via "E Z Submit Portal". Facility well managed, and good employee training program. One diesel generator on site with less than 1,320 gallon capacity so no need to submit Spill Prevention Control and Countermeasure. Eval Division: San Luis Obispo County Environmental Health Eval Program: HMRRP Eval Source: CERS Eval General Type: **Compliance Evaluation Inspection** 11-22-2013 Eval Date: Violations Found: No Eval Type: Routine done by local agency **Eval Notes:** Not reported Eval Division: San Luis Obispo County Environmental Health HMRRP Eval Program: **Eval Source:** CERS Eval General Type: **Compliance Evaluation Inspection** Eval Date: 11-22-2013 Violations Found: No Eval Type: Routine done by local agency Eval Notes: WILL CONFIRM THAT HAZMAT BUSINESS PLAN HAS BEEN SUBMITTED VIA CERS.

QWEST COMMUNICATIONS CORP (Continued)

TC5421864.2s Page 9

EDR ID Number Database(s) EPA ID Number

QWEST COMMUNICATIONS CORP (Continued)

ALL ELSE OK. San Luis Obispo County Environmental Health HMRRP CERS

438928

Coordinates: Site ID: Facility Name: Env Int Type Code: Program ID: Coord Name: Ref Point Type Desc: Latitude: Longitude:

Eval Division:

Eval Program:

Eval Source:

Affiliation:

Affiliation Type Desc: Entity Name: Entity Title: Affiliation Address: Affiliation City: Affiliation State: Affiliation Country: Affiliation Zip: Affiliation Phone:

Affiliation Type Desc: Entity Name: Entity Title: Affiliation Address: Affiliation City: Affiliation State: Affiliation Country: Affiliation Zip: Affiliation Phone:

Affiliation Type Desc: Entity Name: Entity Title: Affiliation Address: Affiliation City: Affiliation State: Affiliation Country: Affiliation Zip: Affiliation Phone:

Affiliation Type Desc: Entity Name: Entity Title: Affiliation Address: Affiliation City: Affiliation State: Affiliation Country: Affiliation Zip: Affiliation Phone: HMBP 10438174 Not reported Center of a facility or station. 35.255770 -120.640830

QWEST COMMUNICATIONS CORP

CUPA District SLO County Env Health Not reported 2156 Sierra Way San Luis Obispo CA Not reported 93406 (805) 781-5544

Document Preparer Robin Seguin Not reported Not reported Not reported Not reported Not reported Not reported Not reported

Environmental Contact Robin Seguin Not reported 1855 S Flatiron Ct Boulder CO Not reported 80301 (720) 578-2006

Facility Mailing Address Mailing Address Not reported 3610 SACRAMENTO DR SAN LUIS OBISPO CA Not reported 93401 Not reported

Database(s)

EDR ID Number EPA ID Number

QWEST COMMUNICATIONS CORP (Continued)

EST COMMUNICATIONS CORP	(Continued)
Affiliation Type Desc:	Identification Signer
Entity Name:	Robin Seguin
Entity Title:	Environmental
Affiliation Address:	Not reported
Affiliation City:	Not reported
Affiliation State:	Not reported
Affiliation Country:	Not reported
Affiliation Zip:	Not reported
Affiliation Phone:	Not reported
Affiliation Type Desc:	Legal Owner
Entity Name:	QWEST COMMUNICATIONS CO.,LLC
Entity Title:	Not reported
Affiliation Address:	1855 S FLATIRON CT
Affiliation City:	BOULDER
Affiliation State:	CO
Affiliation Country:	United States
Affiliation Zip:	80301
Affiliation Phone:	(720) 578-2006
Affiliation Type Desc:	Operator
Entity Name:	Qwest Communication Corp
Entity Title:	Not reported
Affiliation Address:	Not reported
Affiliation City:	Not reported
Affiliation State:	Not reported
Affiliation Country:	Not reported
Affiliation Zip:	Not reported
Affiliation Phone:	(720) 578-2006
Affiliation Type Desc:	Parent Corporation
Entity Name:	Level 3 Communications
Entity Title:	Not reported
Affiliation Address:	Not reported
Affiliation City:	Not reported
Affiliation State:	Not reported
Affiliation Country:	Not reported
Affiliation Zip:	Not reported
Affiliation Phone:	Not reported

A3 West < 1/8 0.071 mi. 376 ft.	ROBISON ELECTRONICS INC 3580 SACRAMENTO DR SAN LUIS OBISPO, CA 93401 Site 3 of 4 in cluster A		RCRA NonGen / NLR FTTS HIST FTTS FINDS ECHO	1000595085 CAD983589771
Relative: Lower Actual: 208 ft.	RCRA NonGen / NLR: Date form received by agence Facility name: Facility address: EPA ID: Mailing address: Contact: Contact: Contact address:	y: 08/17/1992 ROBISON ELECTRONICS INC 3580 SACRAMENTO DR SAN LUIS OBISPO, CA 93401 CAD983589771 P O BOX 8121 SAN LUIS OBISPO, CA 93403 PETERSON TIMOTHY 3580 SACRAMENTO DR SAN LUIS OBISPO, CA 93401		

Database(s)

EDR ID Number EPA ID Number

1000595085

ROBISON ELECTRONICS INC (Continued) Contact country: US 805-544-8000 Contact telephone: Not reported Contact email: EPA Region: 09 Classification: Non-Generator Description: Handler: Non-Generators do not presently generate hazardous waste Owner/Operator Summary: Owner/operator name: JOHN F ROBISON Owner/operator address: NOT REQUIRED NOT REQUIRED, ME 99999 Owner/operator country: Not reported 415-555-1212 Owner/operator telephone: Owner/operator email: Not reported Owner/operator fax: Not reported Owner/operator extension: Not reported Legal status: Private Owner/Operator Type: Owner Owner/Op start date: Not reported Owner/Op end date: Not reported NOT REQUIRED Owner/operator name: Owner/operator address: NOT REQUIRED NOT REQUIRED, ME 99999 Owner/operator country: Not reported Owner/operator telephone: 415-555-1212 Owner/operator email: Not reported Owner/operator fax: Not reported Owner/operator extension: Not reported Legal status: Private Owner/Operator Type: Operator Owner/Op start date: Not reported Owner/Op end date: Not reported Handler Activities Summary: U.S. importer of hazardous waste: No Mixed waste (haz. and radioactive): No Recycler of hazardous waste: No Transporter of hazardous waste: No

Treater, storer or disposer of HW: No Underground injection activity: No On-site burner exemption: No Furnace exemption: No Used oil fuel burner: No Used oil processor: No User oil refiner: No Used oil fuel marketer to burner: No Used oil Specification marketer: No Used oil transfer facility: No Used oil transporter: No

Violation Status:

No violations found

FTTS INSP:

Inspection Number:	199308269004 5
Region:	09
Inspection Date:	08/26/93

Database(s)

EDR ID Number EPA ID Number

ROBISON ELECTRONICS INC (Continued)

Inspector:	RD
Violation occurred:	No
Investigation Type:	EPCRA, Enforcement, SEE Conducted
Investigation Reason:	Neutral Scheme, Region
Legislation Code:	EPCRA
Facility Function:	User

HIST FTTS INSP:

Inspection Number:	199308269004 5
Region:	09
Inspection Date:	Not reported
Inspector:	RD
Violation occurred:	No
Investigation Type:	EPCRA, Enforcement, SEE Conducted
Investigation Reason:	Neutral Scheme, Region
Legislation Code:	EPCRA
Facility Function:	User

FINDS:

Registry ID:

110002849703

Environmental Interest/Information System

NCDB (National Compliance Data Base) supports implementation of the Federal Insecticide, Fungicide, and Rodenticide Act (FIFRA) and the Toxic Substances Control Act (TSCA). The system tracks inspections in regions and states with cooperative agreements, enforcement actions, and settlements.

RCRAInfo is a national information system that supports the Resource Conservation and Recovery Act (RCRA) program through the tracking of events and activities related to facilities that generate, transport, and treat, store, or dispose of hazardous waste. RCRAInfo allows RCRA program staff to track the notification, permit, compliance, and corrective action activities required under RCRA.

Click this hyperlink while viewing on your computer to access additional FINDS: detail in the EDR Site Report.

ECHO: Envid: Registry

Envid: Registry ID: DFR URL: 1000595085 110002849703 http://echo.epa.gov/detailed-facility-report?fid=110002849703

1000595085

Database(s) E

EDR ID Number EPA ID Number

A4 West < 1/8 0.071 mi. 376 ft.	EARTHGRAINS BAKING CO 3580 SACRAMENTO DR SAN LUIS OBISPO, CA 9340 ⁻ Site 4 of 4 in cluster A	CUPA Listings S113141610 HAZNET N/A 1 CERS HAZ WASTE CERS
376 ft. Relative: Lower Actual: 208 ft.	Site 4 of 4 in cluster A CUPA SAN LUIS OBISPO: Facility Id: Program Element Code: Program Element: Record Id: Cross Street: Status Code: Status: Latitude: Longitude: Facility Id: Program Element Code: Program Element: Record Id: Cross Street: Status Code: Status: Latitude: Longitude: Facility Id: Program Element Code: Status: Latitude: Longitude: Facility Id: Program Element Code: Program Element: Record Id: Cross Street: Status Code: Status: Latitude: Longisteet: Status Code: Status: Latitude: Status: Latitude: Status: Latitude: Status: Latitude: Status: Latitude: Status: Latitude: Status: Statu	FA0005167 0760 SLO CITY - HAZMAT DISCLOSURE/HWG ONLY < TQ PR0007644 Not reported 02 Inactive, non-billable Not reported Not reported FA0005167 0762 SLO CITY-HAZARDOUS MATERIALS HANDLER 1-4 PR0007642 Not reported 02 Inactive, non-billable Not reported Not reported Not reported SLO CITY- WASTE GENERATOR (1-5 waste streams) PR0007643 Not reported 02 Inactive, non-billable Not reported 02 Inactive, non-billable Not reported 02 Inactive, non-billable Not reported
	Year:2013GEPAID:CALContact:THETelephone:559Mailing Name:NotMailing Address:160Mailing City,St,Zip:FREGen County:SanTSD EPA ID:CALTSD County:AlarWaste Category:NotDisposal Method:StorCat Decode:NotMethod Decode:NotFacility County:Not	000304614 ELMA SASS 4953510 reported L ST ESNO, CA 937213110 Luis Obispo 0980887418 neda reported age, Bulking, And/Or Transfer Off SiteNo Treatment/Reovery 10-H129) Or (H131-H135) reported reported reported reported reported reported

Database(s)

EDR ID Number EPA ID Number

S113141610

EARTHGRAINS BAKING CO (Continued)

GEPAID: CAL000304614 THELMA SASS ENVIRO COMPL MGR Contact: Telephone: 5594953510 Mailing Name: Not reported Mailing Address: 160 L ST FRESNO, CA 937210000 Mailing City, St, Zip: Gen County: San Luis Obispo TSD EPA ID: CAD982446858 TSD County: Santa Barbara Waste Category: Not reported **Disposal Method:** Storage, Bulking, And/Or Transfer Off Site--No Treatment/Reovery (H010-H129) Or (H131-H135) Tons: 0.2085 Cat Decode: Not reported Method Decode: Not reported Facility County: San Luis Obispo envid: S113141610 Year: 2011 GEPAID: CAL000304614 Contact: THELMA SASS ENVIRO COMPL MGR Telephone: 5594953510 Mailing Name: Not reported Mailing Address: 160 L ST FRESNO, CA 937210000 Mailing City, St, Zip: Gen County: Not reported TSD EPA ID: CAD980887418 TSD County: Not reported Waste Category: Other organic solids Storage, Bulking, And/Or Transfer Off Site--No Treatment/Reovery **Disposal Method:** (H010-H129) Or (H131-H135) Tons: 0.075 Cat Decode: Not reported Method Decode: Not reported Facility County: San Luis Obispo S113141610 envid: Year: 2008 CAL000304614 GEPAID: S.M. SAGHATELIAN, ENVT'L COORD Contact: Telephone: 5594953510 Mailing Name: Not reported Mailing Address: 160 L STREET Mailing City, St, Zip: FRESNO, CA 937210000 Not reported Gen County: TSD EPA ID: CAD982446858 TSD County: Not reported Waste Category: Unspecified oil-containing waste **Disposal Method:** Storage, Bulking, And/Or Transfer Off Site--No Treatment/Reovery (H010-H129) Or (H131-H135) Tons: 0.2085 Cat Decode: Not reported Method Decode: Not reported San Luis Obispo Facility County:

CERS HAZ WASTE: Site ID:

27123

Database(s)

EDR ID Number EPA ID Number

EARTHGRAINS BAKING CO (Continued) CERS ID: 10437700 **CERS** Description: Hazardous Waste Generator Coordinates: Site ID: 27123 Facility Name: EARTHGRAINS BAKING CO Env Int Type Code: HWG Program ID: 10437700 Coord Name: Not reported Ref Point Type Desc: Center of a facility or station. Latitude: 35.256400 Longitude: -120.641400 Affiliation: Affiliation Type Desc: **CUPA** District Entity Name: SLO County Env Health Entity Title: Not reported Affiliation Address: 2156 Sierra Way Affiliation City: San Luis Obispo CA Affiliation State: Affiliation Country: Not reported Affiliation Zip: 93406 Affiliation Phone: (805) 781-5544 **Environmental Contact** Affiliation Type Desc: Entity Name: SAGHATELIAN, SUSANN M. Entity Title: Not reported Affiliation Address: 160 L STREEET Affiliation City: FRESNO Affiliation State: CA Affiliation Country: Not reported Affiliation Zip: 93721 Affiliation Phone: (559) 495-3510 Affiliation Type Desc: Facility Mailing Address Entity Name: Mailing Address Entity Title: Not reported 3580 SACRAMENTO DR Affiliation Address: SAN LUIS OBISPO Affiliation City: Affiliation State: CA Not reported Affiliation Country: Affiliation Zip: 93406 Affiliation Phone: Not reported Affiliation Type Desc: Legal Owner Entity Name: Sara Lee Bakery Group Entity Title: Not reported Affiliation Address: 160 L ST Affiliation City: FRESNO Affiliation State: CA Affiliation Country: United States Affiliation Zip: 93721 Affiliation Phone: (805) 542-0635 Affiliation Type Desc: Parent Corporation Entity Name: EARTHGRAINS BAKING CO Entity Title: Not reported

Not reported Not reported

Not reported

Not reported

Not reported

Not reported

Database(s)

EDR ID Number EPA ID Number

EARTHGRAINS BAKING CO (Continued)

Affiliation Address: Affiliation City: Affiliation State: Affiliation Country: Affiliation Zip: Affiliation Phone:

CERS TANKS: Site ID: CERS ID: CERS Description:

Coordinates: Site ID: Facility Name: Env Int Type Code: Program ID: Coord Name: Ref Point Type Desc: Latitude: Longitude:

Affiliation: Affiliation Type Desc: Entity Name: Entity Title: Affiliation Address: Affiliation City: Affiliation Country: Affiliation Country: Affiliation Zip: Affiliation Phone:

> Affiliation Type Desc: Entity Name: Entity Title: Affiliation Address: Affiliation City: Affiliation State: Affiliation Country: Affiliation Zip: Affiliation Phone:

> Affiliation Type Desc: Entity Name: Entity Title: Affiliation Address: Affiliation City: Affiliation State: Affiliation Country: Affiliation Zip: Affiliation Phone:

> Affiliation Type Desc: Entity Name: Entity Title:

27123 10437700 Chemical Storage Facilities

27123 EARTHGRAINS BAKING CO HWG 10437700 Not reported Center of a facility or station. 35.256400 -120.641400

CUPA District SLO County Env Health Not reported 2156 Sierra Way San Luis Obispo CA Not reported 93406 (805) 781-5544

Environmental Contact SAGHATELIAN, SUSANN M. Not reported 160 L STREEET FRESNO CA Not reported 93721 (559) 495-3510

Facility Mailing Address Mailing Address Not reported 3580 SACRAMENTO DR SAN LUIS OBISPO CA Not reported 93406 Not reported

Legal Owner Sara Lee Bakery Group Not reported

Map ID	
Direction	
Distance	
Elevation	Site

Database(s)

EDR ID Number **EPA ID Number**

S113141610

Affiliation Address: Affiliation City: Affiliation State: Affiliation Country: Affiliation Zip: Affiliation Phone:

Affiliation Type Desc: Entity Name: Entity Title: Affiliation Address: Affiliation City: Affiliation State: Affiliation Country: Affiliation Zip: Affiliation Phone:

FRESNO CA United States 93721 (805) 542-0635

160 L ST

Parent Corporation EARTHGRAINS BAKING CO Not reported Not reported Not reported Not reported Not reported Not reported Not reported

5 POKRJAC AUTOMOTIVE West 887 RICARDO CT #A < 1/8 SAN LUIS OBISPO, CA 93401 0.093 mi. 491 ft. **Relative:**

Facility Id:

Record Id:

Status:

Latitude: Longitude:

Facility Id:

Record Id:

Status:

Latitude:

Longitude:

Facility Id:

Record Id:

Status:

Latitude: Longitude:

Cross Street:

Status Code:

Cross Street:

Status Code:

Cross Street:

Status Code:

Lower

Actual:

208 ft.

CUPA SAN LUIS OBISPO: FA0009286 Program Element Code: 0760 SLO CITY - HAZMAT DISCLOSURE/HWG ONLY < TQ Program Element: PR0015842 Not reported 02 Inactive, non-billable Not reported Not reported FA0009286 Program Element Code: 0762 Program Element: SLO CITY-HAZARDOUS MATERIALS HANDLER 1-4 PR0015584 Not reported 02 Inactive, non-billable Not reported Not reported FA0009286 Program Element Code: 1176 Program Element: SLO CITY- WASTE GENERATOR (1-5 waste streams) PR0015841 Not reported 01 Active, billable Not reported Not reported

Facility Id: FA0013001 Program Element Code: 1176 Program Element: SLO CITY- WASTE GENERATOR (1-5 waste streams)

CUPA Listings S112833448

N/A

Database(s)

EDR ID Number EPA ID Number

	POKRJAC AUTOMOTIVE (Contir	ed)		S112833448
	Record Id: Cross Street: Status Code: Status: Latitude: Longitude:	R0018534 lot reported 1 sctive, billable lot reported lot reported		
B6 SW < 1/8 0.104 mi. 548 ft.	WALLACE COMPUTER SERVICE 3650 SACRAMENTO DR SAN LUIS OBISPO, CA 93401 Site 1 of 3 in cluster B	IC	UST HIST UST CUPA Listings EMI CERS	U001585071 N/A
Relative:	UST:			
Lower Actual: 201 ft.	Facility ID: Permitting Agency: Latitude: Longitude:	00128 AN LUIS OBISPO, CITY OF 5.255959 120.638772		
	HIST UST:	00000000		
	File Number: URL:	0002BB3F http://geotracker.waterboards.ca.gov/ustpdfs	e/pdf/0002BB3E pdf	
	Region:	STATE	s/pui/00020051 .pui	
	Facility ID:	0000001689		
	Facility Type:	Other		
	Other Type:	BUSINESS FORMS MFR.		
	Contact Name: Telephone:	JERRY LYNCH 8055410160		
	Owner Name:	WALLACE COMPUTER SERVICES		
	Owner Address:	3650 SACRAMENTO DRIVE		
	Owner City,St,Zip:	SAN LUIS OBISPO, CA 93401		
	Total Tanks:	0002		
	Tank Num:	001		
	Container Num:	1N		
	Year Installed:	1979		
	Tank Capacity:	00001200		
	Tank Used for: Type of Fuel:	PRODUCT DIESEL		
	Container Construction Thick			
	Leak Detection:	Stock Inventor		
		000		
	Tank Num: Container Num:	002 2S		
	Year Installed:	1979		
	Tank Capacity:	00001200		
	Tank Used for:	PRODUCT		
	Type of Fuel: Container Construction Thick	DIESEL ss: Not reported		
	Leak Detection:	Stock Inventor		
	Click here for Geo Tracker PE			
	CUPA SAN LUIS OBISPO:			
	Facility Id:	A0005169		
	Program Element Code: Program Element:	755 SLO CITY- STATE SITE SURCHARGE		

Database(s)

EDR ID Number EPA ID Number

WALLACE COMPUTER SERVICE INC (Continued)

Record Id: PR0007650 Not reported Cross Street: Status Code: 02 Status: Inactive, non-billable Latitude: Not reported Not reported Longitude: Facility Id: FA0005169 Program Element Code: 0763 Program Element: SLO CITY-HAZARDOUS MATERIALS HANDLER 5-10 Record Id: PR0007648 Cross Street: Not reported Status Code: 02 Status: Inactive, non-billable Latitude: Not reported Longitude: Not reported FA0005169 Facility Id: Program Element Code: 1176 Program Element: SLO CITY- WASTE GENERATOR (1-5 waste streams) Record Id: PR0007649 Cross Street: Not reported Status Code: 02 Status: Inactive, non-billable Latitude: Not reported Not reported Longitude: Facility Id: FA0007452 Program Element Code: 0762 SLO CITY-HAZARDOUS MATERIALS HANDLER 1-4 Program Element: Record Id: PR0011473 Cross Street: Not reported Status Code: 02 Status: Inactive, non-billable 35.25401 Latitude: -120.64021 Longitude: EMI: 1995 Year: County Code: 40 Air Basin: SCC Facility ID: 120 Air District Name: SLO SIC Code: 2752 SAN LUIS OBISPO COUNTY APCD Air District Name: Community Health Air Pollution Info System: Not reported Consolidated Emission Reporting Rule: Not reported Total Organic Hydrocarbon Gases Tons/Yr: 3 Reactive Organic Gases Tons/Yr: 3 Carbon Monoxide Emissions Tons/Yr: 0 NOX - Oxides of Nitrogen Tons/Yr: 0 SOX - Oxides of Sulphur Tons/Yr: 0 Particulate Matter Tons/Yr: 0 Part. Matter 10 Micrometers and Smllr Tons/Yr:0 Year: 1996 County Code: 40

U001585071

Database(s)

EDR ID Number EPA ID Number

WALLACE COMPUTER SERVICE INC	(Continue	d)
Air Basin:		SCC
Facility ID:		120
Air District Name:		SLO
SIC Code:		2752
Air District Name:		SAN LUIS OBISPO COUNTY APCD
Community Health Air Pollution Info	Sustam	
		Not reported
Consolidated Emission Reporting R		Not reported
Total Organic Hydrocarbon Gases T	0115/11.	3
Reactive Organic Gases Tons/Yr:	/	3
Carbon Monoxide Emissions Tons/Y	r I.	0
NOX - Oxides of Nitrogen Tons/Yr:		0
SOX - Oxides of Sulphur Tons/Yr:		0
Particulate Matter Tons/Yr:	Ш. Т Л/	0
Part. Matter 10 Micrometers and Sm	niir Ions/Y	r:0
Year:		1997
County Code:		40
Air Basin:		SCC
Facility ID:		120
Air District Name:		SLO
SIC Code:		2752
Air District Name:		SAN LUIS OBISPO COUNTY APCD
Community Health Air Pollution Info	System:	Not reported
Consolidated Emission Reporting R	ule:	Not reported
Total Organic Hydrocarbon Gases T	ons/Yr:	4
Reactive Organic Gases Tons/Yr:		4
Carbon Monoxide Emissions Tons/Y	r:	0
NOX - Oxides of Nitrogen Tons/Yr:		0
SOX - Oxides of Sulphur Tons/Yr:		0
Particulate Matter Tons/Yr:		0
Part. Matter 10 Micrometers and Sm	nllr Tons/Y	r:0
Year:		1998
County Code:		40
Air Basin:		SCC
Facility ID:		120
Air District Name:		SLO
SIC Code:		2752
Air District Name:		SAN LUIS OBISPO COUNTY APCD
Community Health Air Pollution Info	System:	Not reported
Consolidated Emission Reporting Rule:		Not reported
Total Organic Hydrocarbon Gases Tons/Yr:		4
Reactive Organic Gases Tons/Yr:		4
Carbon Monoxide Emissions Tons/Yr:		0
NOX - Oxides of Nitrogen Tons/Yr:		0
SOX - Oxides of Sulphur Tons/Yr:		0
Particulate Matter Tons/Yr:		0
Part. Matter 10 Micrometers and Sm	nllr Tons/Y	r:0
CERS TANKS:		
Site ID:	172900	
CERS ID:	1043919	7
CERS Description:		/ I Storage Facilities
·	Unernica	l otorage i adillies
Coordinates:	470000	
Site ID:	172900	
Facility Name:	ZOO ME	D LABORATORIES, INC

U001585071

Database(s)

EDR ID Number EPA ID Number

WALLACE COMPUTER SERVICE INC (Continued)

Env Int Type Code: Program ID: Coord Name: Ref Point Type Desc: Latitude: Longitude: HMBP 10439197 Not reported Center of a facility or station. 35.254610 -120.640120

Affiliation:

Affiliation Type Desc: Entity Name: Entity Title: Affiliation Address: Affiliation City: Affiliation State: Affiliation Country: Affiliation Zip: Affiliation Phone:

Affiliation Type Desc: Entity Name: Entity Title: Affiliation Address: Affiliation City: Affiliation State: Affiliation Country: Affiliation Zip: Affiliation Phone:

Affiliation Type Desc: Entity Name: Entity Title: Affiliation Address: Affiliation City: Affiliation State: Affiliation Country: Affiliation Zip: Affiliation Phone:

Affiliation Type Desc: Entity Name: Entity Title: Affiliation Address: Affiliation City: Affiliation State: Affiliation Country: Affiliation Zip: Affiliation Phone: CUPA District SLO County Env Health Not reported 2156 Sierra Way San Luis Obispo CA Not reported 93406 (805) 781-5544

Environmental Contact FONTES, KEN Not reported 3650 SACRAMENTO SAN LUIS OBISPO CA Not reported 93401 (805) 542-9988

Facility Mailing Address Mailing Address Not reported 3650 SACRAMENTO DR SAN LUIS OBISPO CA Not reported 93401 Not reported

Parent Corporation ZOO MED LABORATORIES, INC Not reported Not reported

U001585071

Database(s) E

EDR ID Number EPA ID Number

B7 WSW < 1/8 0.114 mi. 603 ft.	DIGITAL WEST NETWORKS 3620 SACRAMENTO DR # 102 SAN LUIS OBISPO, CA 93401 Site 2 of 3 in cluster B	CUPA Listings S120049926 CERS N/A
Relative: Lower	CUPA SAN LUIS OBISPO: Facility Id:	FA0012700
Actual:	Program Element Code:	0762
202 ft.	Program Element:	SLO CITY-HAZARDOUS MATERIALS HANDLER 1-4
	Record Id:	PR0018182
	Cross Street:	Not reported
	Status Code: Status:	01 Active, billable
	Latitude:	35.25533
	Longitude:	-120.64139
	CERS TANKS:	
	Site ID:	420032
	CERS ID:	10730650
	CERS Description:	Chemical Storage Facilities
	Evaluation:	
	Eval General Type: Eval Date:	Compliance Evaluation Inspection 03-03-2017
	Violations Found:	No
	Eval Type:	Routine done by local agency
	Eval Notes:	Hazardous Materials Business Plan has been completed and submitted
		on-line. Facility has an emergency back up generator behind the
	Eval Division:	facility/business. No violations noted during facility inspection. San Luis Obispo County Environmental Health
	Eval Program:	HMRRP
	Eval Source:	CERS
	Affiliation:	
	Affiliation Type Desc:	CUPA District
	Entity Name:	SLO County Env Health
	Entity Title:	Not reported
	Affiliation Address: Affiliation City:	2156 Sierra Way San Luis Obispo
	Affiliation State:	CA
	Affiliation Country:	Not reported
	Affiliation Zip:	93406
	Affiliation Phone:	(805) 781-5544
	Affiliation Type Desc:	Parent Corporation
	Entity Name:	DIGITAL WEST NETWORKS
	Entity Title:	Not reported
	Affiliation Address: Affiliation City:	Not reported Not reported
	Affiliation State:	Not reported
	Affiliation Country:	Not reported
	Affiliation Zip:	Not reported
	Affiliation Phone:	Not reported

EDR ID Number Database(s) EPA ID Number

C8 West 1/8-1/4 0.125 mi.	DAVE'S AUTOMOTIVE 847 RICARDO CT SAN LUIS OBISPO, CA 93401	CERS HAZ WASTE S121753969 CERS N/A
662 ft.	Site 1 of 4 in cluster C	
Relative:	CERS HAZ WASTE:	
Lower	Site ID:	23973
Actual:	CERS ID:	10438513
205 ft.	CERS Description:	Hazardous Waste Generator
	Violations:	00070
	Site ID: Site Name:	
	Violation Date:	DAVE'S AUTOMOTIVE 07-31-2013
	Citation:	22 CCR 12 66262.34(f) - California Code of Regulations, Title 22,
	onation.	Chapter 12, Section(s) 66262.34(f)
	Violation Description:	Failure to properly label hazardous waste accumulation containers with
		the following requirements: "Hazardous Waste", name and address of the
		generator, physical and chemical characteristics of the Hazardous
		Waste, and starting accumulation date.
	Violation Notes:	Returned to compliance on 07/31/2013. Waste drums labeled but not all
	Violation Division	fields filled in - violation corrected at time of inspection.
	Violation Division: Violation Program:	San Luis Obispo County Environmental Health HW
	Violation Source:	CERS
	Violation Course.	SERG
	Site ID:	23973
	Site Name:	DAVE'S AUTOMOTIVE
	Violation Date:	07-31-2013
	Citation:	40 CFR 1 265.171 - U.S. Code of Federal Regulations, Title 40, Chapter 1, Section(s) 265.171
	Violation Description:	Failure to accumulate hazardous waste in a container that is in good condition.
	Violation Notes:	Returned to compliance on 07/31/2013.
	Violation Division:	San Luis Obispo County Environmental Health
	Violation Program: Violation Source:	HW CERS
	violation Source.	GERG
	Evaluation:	
	Eval General Type:	Compliance Evaluation Inspection
	Eval Date:	06-11-2014
	Violations Found:	No
	Eval Type:	Routine done by local agency
	Eval Notes:	Not reported
	Eval Division:	San Luis Obispo County Environmental Health
	Eval Program:	HW
	Eval Source:	CERS
	Eval General Type:	Compliance Evaluation Inspection
	Eval Date:	07-31-2013
	Violations Found:	No
	Eval Type:	Routine done by local agency
	Eval Notes:	Not reported
	Eval Division:	San Luis Obispo County Environmental Health
	Eval Program:	HW
	Eval Source:	CERS
	Eval General Type:	Compliance Evaluation Inspection

EDR ID Number Database(s) EPA ID Number

DAVE'S AUTOMOTIVE (Continued)

DAVE'S AUTOMOTIVE (Continued)	51217
Eval Date:	07-31-2013
Violations Found:	Yes
Eval Type:	Routine done by local agency
Eval Notes:	HazWaste labels are on drums, but not all fields are completely filled
	in. Violation corrected at time of inspection.
Eval Division:	San Luis Obispo County Environmental Health
Eval Program:	HW
Eval Source:	CERS
Eval Source.	GERS
Eval General Type:	Compliance Evaluation Inspection
Eval Date:	07-31-2013
Violations Found:	Yes
Eval Type:	Routine done by local agency
Eval Notes:	HazWaste labels on drums but not all fields on label filled in.
Eval Notes.	Violation corrected at time of inspection.
Eval Division:	San Luis Obispo County Environmental Health
	HW
Eval Program:	
Eval Source:	CERS
Eval General Type:	Compliance Evaluation Inspection
Eval Date:	09-30-2015
Violations Found:	No
Eval Type:	Routine done by local agency
Eval Notes:	Drums of hazardous waste are securely closed and properly labeled.
Eval Notes.	Good record keeping for hazardous waste disposal. No violations noted
	during facility inspection.
Eval Division:	San Luis Obispo County Environmental Health
Eval Program:	HW
Eval Source:	CERS
Eval General Type:	Compliance Evaluation Inspection
Eval Date:	09-30-2015
Violations Found:	No
Eval Type:	Routine done by local agency
Eval Notes:	Hazardous Materials Business Plan to be updated by Owner/Operator. If
Eval Notes.	no other changes have occurred during the past year you would only
	need to update the Business Owner/Operator form and change the
	Calendar Year to 2015. There are date field in the Employee Training
	section as well as the Emergency Response sections where you would enter the current date you submitted the Business Plan. All else ok.
Evel Division	•
Eval Division:	San Luis Obispo County Environmental Health
Eval Program:	HMRRP
Eval Source:	CERS
Eval General Type:	Compliance Evaluation Inspection
Eval Date:	11-02-2016
Violations Found:	No
Eval Type:	Routine done by local agency
Eval Notes:	Good record keeping for safety training. Hazardous waste containers
	properly managed, securely closed and properly labeled. No violations
	noted during facility inspection.
Eval Division:	San Luis Obispo County Environmental Health
Eval Program:	HW
Eval Source:	CERS
Coordinates:	00070
Site ID:	23973

Database(s)

EDR ID Number EPA ID Number

DAVE'S AUTOMOTIVE (Continued)

Facility Name: Env Int Type Code: Program ID: Coord Name: Ref Point Type Desc: Latitude: Longitude:

Affiliation: Affiliation Type Desc: Entity Name: Entity Title: Affiliation Address: Affiliation City: Affiliation Country: Affiliation Country: Affiliation Zip: Affiliation Phone:

> Affiliation Type Desc: Entity Name: Entity Title: Affiliation Address: Affiliation City: Affiliation State: Affiliation Country: Affiliation Zip: Affiliation Phone:

> Affiliation Type Desc: Entity Name: Entity Title: Affiliation Address: Affiliation City: Affiliation State: Affiliation Country: Affiliation Zip: Affiliation Phone:

> Affiliation Type Desc: Entity Name: Entity Title: Affiliation Address: Affiliation City: Affiliation State: Affiliation Country: Affiliation Zip: Affiliation Phone:

CERS TANKS: Site ID: CERS ID: CERS Description: Violations: Site ID: DAVE'S AUTOMOTIVE HWG 10438513 Not reported Center of a facility or station. 35.256720 -120.642010

CUPA District SLO County Env Health Not reported 2156 Sierra Way San Luis Obispo CA Not reported 93406 (805) 781-5544

Environmental Contact BREWER, DERON Not reported 1438 NIPOMO STREET SAN LUIS OBISPO CA Not reported 93401 (804) 459-9143

Facility Mailing Address Mailing Address Not reported 847 RICARDO CT SAN LUIS OBISPO CA Not reported 93401 Not reported

Parent Corporation DAVE'S AUTOMOTIVE Not reported Not reported Not reported Not reported Not reported Not reported Not reported

23973 10438513 Chemical Storage Facilities

23973

EDR ID Number Database(s) EPA ID Number

... DAV

_ 753969

DAVE'S AUTOMOTIVE (Continued)	S	S1217
Site Name:	DAVE'S AUTOMOTIVE	
Violation Date:	07-31-2013	
Citation:	22 CCR 12 66262.34(f) - California Code of Regulations, Title 22,	
	Chapter 12, Section(s) 66262.34(f)	
Violation Description:	Failure to properly label hazardous waste accumulation containers with	
	the following requirements: "Hazardous Waste", name and address of	t the
	generator, physical and chemical characteristics of the Hazardous Waste, and starting accumulation date.	
Violation Notes:	Returned to compliance on 07/31/2013. Waste drums labeled but not	الد
violation notes.	fields filled in - violation corrected at time of inspection.	all
Violation Division:	San Luis Obispo County Environmental Health	
Violation Program:	HW	
Violation Source:	CERS	
	22072	
Site ID: Site Name:	23973 DAVE'S AUTOMOTIVE	
Violation Date:	07-31-2013	
Citation:	40 CFR 1 265.171 - U.S. Code of Federal Regulations, Title 40, Chap	ter
Challon.	1, Section(s) 265.171	
Violation Description:	Failure to accumulate hazardous waste in a container that is in good	
	condition.	
Violation Notes:	Returned to compliance on 07/31/2013.	
Violation Division:	San Luis Obispo County Environmental Health	
Violation Program:	HW	
Violation Source:	CERS	
Evolution		
Evaluation: Eval General Type:	Compliance Evaluation Inspection	
Eval Date:	06-11-2014	
Violations Found:	No	
Eval Type:	Routine done by local agency	
Eval Notes:	Not reported	
Eval Division:	San Luis Obispo County Environmental Health	
Eval Program:	HW	
Eval Source:	CERS	
Eval General Type:	Compliance Evaluation Inspection	
Eval Date:	07-31-2013	
Violations Found:	No	
Eval Type:	Routine done by local agency	
Eval Notes:	Not reported	
Eval Division:	San Luis Obispo County Environmental Health	
Eval Program:	HW	
Eval Source:	CERS	
Eval General Type:	Compliance Evaluation Inspection	
Eval Date:	07-31-2013	
Violations Found:	Yes	
Eval Type:	Routine done by local agency	
Eval Notes:	HazWaste labels are on drums, but not all fields are completely filled	
	in. Violation corrected at time of inspection.	
Eval Division:	San Luis Obispo County Environmental Health	
Eval Program:	HW	
Eval Source:	CERS	
Eval General Type:	Compliance Evaluation Inspection	
Eval Date:	07-31-2013	

EDR ID Number Database(s) EPA ID Number

DAVE'S AUTOMOTIVE (Continued)

DAVE'S AUTOMOTIVE (Continued)	S1217
Violations Found:	Yes
Eval Type:	Routine done by local agency
Eval Notes:	HazWaste labels on drums but not all fields on label filled in.
	Violation corrected at time of inspection.
Eval Division:	San Luis Obispo County Environmental Health
Eval Program:	HW
Eval Source:	CERS
Eval General Type:	Compliance Evaluation Inspection
Eval Date:	09-30-2015
Violations Found:	No
Eval Type:	Routine done by local agency
Eval Notes:	Drums of hazardous waste are securely closed and properly labeled. Good record keeping for hazardous waste disposal. No violations noted
	during facility inspection.
Eval Division:	San Luis Obispo County Environmental Health
Eval Program:	HW
Eval Source:	CERS
Eval General Type:	Compliance Evaluation Inspection
Eval Date:	09-30-2015
Violations Found:	No
Eval Type:	Routine done by local agency
Eval Notes:	Hazardous Materials Business Plan to be updated by Owner/Operator. If
	no other changes have occurred during the past year you would only
	need to update the Business Owner/Operator form and change the
	Calendar Year to 2015. There are date field in the Employee Training
	section as well as the Emergency Response sections where you would
Eval Division:	enter the current date you submitted the Business Plan. All else ok.
Eval Program:	San Luis Obispo County Environmental Health HMRRP
Eval Source:	CERS
	00
Eval General Type:	Compliance Evaluation Inspection
Eval Date:	11-02-2016
Violations Found:	No
Eval Type:	Routine done by local agency
Eval Notes:	Good record keeping for safety training. Hazardous waste containers
	properly managed, securely closed and properly labeled. No violations
Eval Division:	noted during facility inspection.
Eval Program:	San Luis Obispo County Environmental Health HW
Eval Source:	CERS
Coordinates:	
Site ID:	23973
Facility Name:	DAVE'S AUTOMOTIVE
Env Int Type Code:	HWG
Program ID:	10438513
Coord Name:	Not reported
Ref Point Type Desc:	Center of a facility or station.
Latitude:	35.256720
Longitude:	-120.642010
Affiliation:	
Affiliation Type Desc:	CUPA District
, annualori Type Dese.	

Database(s)

EDR ID Number EPA ID Number

DAVE'S AUTOMOTIVE (Continued)

S121753969

Entity Name:	SLO County Env Health
Entity Title:	Not reported
Affiliation Address:	2156 Sierra Way
Affiliation City:	San Luis Obispo
Affiliation State:	CA
Affiliation Country:	Not reported
Affiliation Zip:	93406
Affiliation Phone:	(805) 781-5544
Affiliation Type Desc:	Environmental Contact
Entity Name:	BREWER, DERON
Entity Title:	Not reported
Affiliation Address:	1438 NIPOMO STREET
Affiliation City:	SAN LUIS OBISPO
Affiliation City:	CA
Affiliation Country:	Not reported
Affiliation Cip:	93401
Affiliation Phone:	(804) 459-9143
Affiliation Type Desc:	Facility Mailing Address
Entity Name:	Mailing Address
Entity Title:	Not reported
Affiliation Address:	847 RICARDO CT
Affiliation City:	SAN LUIS OBISPO
Affiliation City:	CA
Affiliation Country:	Not reported
Affiliation Zip:	93401
Affiliation Phone:	Not reported
Affiliation Type Desc: Entity Name: Entity Title: Affiliation Address: Affiliation City: Affiliation State: Affiliation Country: Affiliation Zip: Affiliation Phone:	Parent Corporation DAVE'S AUTOMOTIVE Not reported Not reported Not reported Not reported Not reported Not reported Not reported Not reported

C9 DAVE'S AUTOMOTIVE

C9 West 1/8-1/4 0.125 mi. 662 ft.	DAVE'S AUTOMOTIVE 847 RICARDO CT SAN LUIS OBISPO, CA 93401 Site 2 of 4 in cluster C	
Relative: Lower Actual: 205 ft.	CUPA SAN LUIS OBISPO: Facility Id: Program Element Code: Program Element: Record Id: Cross Street: Status Code: Status: Latitude: Longitude:	FA0006996 0760 SLO CITY - HAZMAT DIS PR0013960 Not reported 02 Inactive, non-billable 0.00000 0.00000

Facility Id:

FA0006996 0760 SLO CITY - HAZMAT DISCLOSURE/HWG ONLY < TQ PR0013960 Not reported 02 Inactive, non-billable 0.00000 0.00000

CUPA Listings S110744076 N/A

FA0006996

DAVE'S AUTOMOTIVE (Contine Program Element Code: Program Element: Record Id: Cross Street: Status Code: Status: Latitude: Longitude:	ued) 1176 SLO CITY- WASTE GENERATOR (1-5 waste streams) PR0010853 Not reported 01 Active, billable 0.00000 0.00000	Database(s)	EDR ID Number EPA ID Number S110744076
Program Element Code: Program Element: Record Id: Cross Street: Status Code: Status: Latitude:	1176 SLO CITY- WASTE GENERATOR (1-5 waste streams) PR0010853 Not reported 01 Active, billable 0.00000		S110744076
Program Element Code: Program Element: Record Id: Cross Street: Status Code: Status: Latitude:	1176 SLO CITY- WASTE GENERATOR (1-5 waste streams) PR0010853 Not reported 01 Active, billable 0.00000		S110744076
Program Element: Record Id: Cross Street: Status Code: Status: Latitude:	SLO CITY- WASTE GENERATOR (1-5 waste streams) PR0010853 Not reported 01 Active, billable 0.00000		
IAASE AUTOMOTIVE 56 RICARDO CT SAN LUIS OBISPO, CA 93401 Site 3 of 4 in cluster C		CUPA Listings	S120703348 N/A
CUPA SAN LUIS OBISPO: Facility Id: Program Element Code: Program Element: Record Id: Cross Street: Status Code: Status: Latitude: Longitude:	FA0012741 1176 SLO CITY- WASTE GENERATOR (1-5 waste streams) PR0018236 Not reported 02 Inactive, non-billable Not reported Not reported		
EXTREME AUTO WORKS 621 SACRAMENTO UNIT 6 6AN LUIS OBISPO, CA 93401 6ite 3 of 3 in cluster B	CEF	CUPA Listings RS HAZ WASTE CERS	S112185977 N/A
CUPA SAN LUIS OBISPO: Facility Id: Program Element Code: Program Element: Record Id: Cross Street: Status Code: Status: Latitude: Longitude: Facility Id: Program Element Code: Program Element: Record Id: Cross Street: Status Code: Status: Latitude: Longitude: Facility Id: Program Element Code:	FA0005139 0755 SLO CITY- STATE SITE SURCHARGE PR0007567 Not reported 02 Inactive, non-billable 35.25422 -120.64115 FA0005139 0761 SLO CITY - HAZMAT DISCLOSURE/HWG ONLY > TQ PR0007566 Not reported 02 Inactive, non-billable 35.25422 -120.64115 FA0005139 1176 SLO CITY - WASTE GENERATOR (1-5 waste streams)		
	AN LUIS OBISPO, CA 93401 te 3 of 4 in cluster C CUPA SAN LUIS OBISPO: Facility Id: Program Element Code: Program Element: Record Id: Cross Street: Status Code: Status: Latitude: Longitude: CUPA SAN LUIS OBISPO, CA 93401 te 3 of 3 in cluster B CUPA SAN LUIS OBISPO, CA 93401 te 3 of 3 in cluster B CUPA SAN LUIS OBISPO: Facility Id: Program Element Code: Program Element: Record Id: Cross Street: Status: Latitude: Longitude: Facility Id: Program Element Code: Program Element: Record Id: Cross Street: Status Code: Status: Latitude: Longitude: Facility Id: Program Element: Record Id: Cross Street: Status Code: Status: Latitude: Longitude: Facility Id: Program Element: Record Id: Cross Street: Status Code: Status: Latitude: Longitude: Facility Id: Program Element: Record Id: Cross Street: Status Code: Status: Latitude: Longitude: Facility Id: Facility Id: Facil	66 RICARDO CT NN LUIS OBISPO, CA 93401 te 3 of 4 in cluster C CUPA SAN LUIS OBISPO: Facility Id: FA0012741 Program Element Code: 1176 Program Element: SLO CITY- WASTE GENERATOR (1-5 waste streams) Record Id: PR0018236 Cross Street: Not reported Status Code: 02 Status: Inactive, non-billable Latitude: Not reported Longitude: Not reported CTREME AUTO WORKS CEF 21 SACRAMENTO UNIT 6 FA0005139 Program Element: SLO CITY- STATE SITE SURCHARGE Record Id: PR0007567 Cross Street: Not reported Status: Inactive, non-billable Latitude: 35.25422 Longitude: -120.64115 Facility Id: FA0005139 Program Element: SLO CITY - HAZMAT DISCLOSURE/HWG ONLY > TQ Record Id: PR0007566 Cross Street: Not reported Status: Inactive, non-billable Latitude: 35.25422 Longitude: -120.64115 Facility	6 RICARDO CT NN LUIS OBISPO, CA 93401 te 3 of 4 in cluster C CUPA SAN LUIS OBISPO: Facility Id: FA0012741 Program Element: SLO CITY- WASTE GENERATOR (1-5 waste streams) Record Id: PR0018236 Cross Street: Not reported Status Code: 02 Status: Inactive, non-billable Latitude: Not reported CUPA Listings CUPA Listings CUPA Listings CUPA Listings CERS HAZ WASTE KUIS OBISPO, CA 93401 CERS te 3 of 3 in cluster B CUPA SAN LUIS OBISPO: Facility Id: FA0005139 Program Element: Code: 02 Status: Inactive, non-billable Latitude: Not reported SCUPA SAN LUIS OBISPO: Facility Id: FA0005139 Program Element: Code: 02 Status: Inactive, non-billable Latitude: Not reported Status Code: 02 Status: Inactive, non-billable Latitude: 35,25422 Longitude: -120,64115 Facility Id: FA0005139 Program Element: SLO CITY - HAZMAT DISCLOSURE/HWG ONLY > TQ Record Id: PR0007566 Cross Street: Not reported Status Code: 02 Status: Inactive, non-billable Latitude: 35,25422 Longitude: -120,64115 Facility Id: PR0007566 Cross Street: Not reported Status: Inactive, non-billable Latitude: 35,25422 Longitude: -120,64115 Facility Id: PR0007566 Cross Street: Not reported Status: Inactive, non-billable Latitude: 35,25422 Longitude: -120,64115 Facility Id: PR0007566 Cross Street: Not reported Status: Inactive, non-billable Latitude: 35,25422 Longitude: -120,64115 Facility Id: FA0005139 Program Element: Code: 02 Status: Inactive, non-billable Latitude: 35,25422 Longitude: -120,64115 Facility Id: FA0005139 Program Element: Code: 02 Status: Inactive, non-billable Latitude: 35,25422 Longitude: -120,64115 Facility Id: FA0005139 Program Element Code: 02 Status: Inactive, non-billable Latitude: 35,25422 Longitude: -120,64115 Facility Id: FA0005139 Program Element Code: 1176

Database(s)

EDR ID Number EPA ID Number

S112185977

EXTREME AUTO WORKS (Continued)Record Id:PR0007568Cross Street:Not reportedStatus Code:02Status:Inactive, non-billableLatitude:35.25422Longitude:-120.64115

FA0005168

PR0007646

Not reported

Not reported

Inactive, non-billable Not reported

CERS

1176

02

Facility Id: FA0005168 Program Element Code: 0755 Program Element: SLO CITY- STATE SITE SURCHARGE Record Id: PR0007647 Cross Street: Not reported Status Code: 02 Status: Inactive, non-billable Latitude: Not reported Longitude: Not reported

FA0005168 0762 SLO CITY-HAZARDOUS MATERIALS HANDLER 1-4 PR0007645 Not reported 02 Inactive, non-billable Not reported Not reported

SLO CITY- WASTE GENERATOR (1-5 waste streams)

Facility Id: Program Element Code: Program Element: Record Id: Cross Street: Status Code: Status: Latitude: Longitude:

CERS HAZ WASTE:

Facility Id:

Record Id:

Status:

Latitude:

Longitude:

Cross Street:

Status Code:

Program Element Code:

Program Element:

Site ID: CERS ID: CERS Description: Violations: Site ID:

Site ID: Site Name: Violation Date: Citation:

Violation Description: Violation Notes:

Violation Division: Violation Program: Violation Source: 29207 10437430 Hazardous Waste Generator

29207 EXTREME AUTO WORKS 03-04-2015 HSC 6.5 Multiple Sections - California Health and Safety Code, Chapter 6.5, Section(s) Multiple Sections Haz Waste Generator Program - Operations/Maintenance - General Returned to compliance on 04/01/2015. Hazwaste has been stored on site since last April. Make arrangements to ship oil by the end of March 2015. San Luis Obispo County Environmental Health HW

TC5421864.2s Page 31

Database(s) E

EDR ID Number EPA ID Number

EXTREME AUTO WORKS (Continued)

S112185977

Evaluation: Eval General Type: **Compliance Evaluation Inspection** 02-02-2016 Eval Date: Violations Found: No Eval Type: Routine done by local agency Good record keeping for hazwaste disposal. Shop in good order, no Eval Notes: violations noted. Eval Division: San Luis Obispo County Environmental Health Eval Program: HW Eval Source: CERS Eval General Type: **Compliance Evaluation Inspection** 02-02-2016 Eval Date: Violations Found: No Eval Type: Routine done by local agency Eval Notes: I will assist owner in obtaining a User Name and Password prior to completing on line hazardous materials business plan. Eval Division: San Luis Obispo County Environmental Health Eval Program: HMRRP CERS Eval Source: **Compliance Evaluation Inspection** Eval General Type: Eval Date: 02-11-2014 Violations Found: No Eval Type: Routine done by local agency **Eval Notes:** Not reported San Luis Obispo County Environmental Health Eval Division: Eval Program: HMRRP Eval Source: CERS Eval General Type: **Compliance Evaluation Inspection** Eval Date: 02-11-2014 Violations Found: No Eval Type: Routine done by local agency Eval Notes: Not reported Eval Division: San Luis Obispo County Environmental Health Eval Program: HW Eval Source: CERS Eval General Type: **Compliance Evaluation Inspection** Eval Date: 03-04-2015 Violations Found: Yes Eval Type: Routine done by local agency **Eval Notes:** Hazardous waste must be shipped at least every 270 days. Three 55 gallon drums of waste oil need to be recycled. All else ok. Eval Division: San Luis Obispo County Environmental Health Eval Program: HW Eval Source: CERS Affiliation: Affiliation Type Desc: **CUPA** District SLO County Env Health Entity Name: Entity Title: Not reported Affiliation Address: 2156 Sierra Way Affiliation Citv: San Luis Obispo Affiliation State: CA

Database(s)

EDR ID Number EPA ID Number

EXTREME AUTO WORKS (Continued)

Affiliation Country: Affiliation Zip: Affiliation Phone:

Affiliation Type Desc: Entity Name: Entity Title: Affiliation Address: Affiliation City: Affiliation State: Affiliation Country: Affiliation Zip: Affiliation Phone:

Affiliation Type Desc: Entity Name: Entity Title: Affiliation Address: Affiliation City: Affiliation State: Affiliation Country: Affiliation Zip: Affiliation Phone:

Affiliation Type Desc: Entity Name: Entity Title: Affiliation Address: Affiliation City: Affiliation State: Affiliation Country: Affiliation Zip: Affiliation Phone:

CERS TANKS:

Site ID: CERS ID: CERS Description:

Violations: Site ID: Site Name: Violation Date: Citation:

> Violation Description: Violation Notes:

Violation Division: Violation Program: Violation Source:

Evaluation: Eval General Type: Eval Date: Not reported 93406 (805) 781-5544

Environmental Contact FRED BENNETT Not reported 2978 S. HIGUERA STREET SAN LUIS OBISPO CA Not reported 93401 (805) 549-9679

Facility Mailing Address Mailing Address Not reported 3621 SACRAMENTO UNIT 6 SAN LUIS OBISPO CA Not reported 93401 Not reported

Parent Corporation EXTREME AUTO WORKS Not reported Not reported Not reported Not reported Not reported Not reported Not reported

29207 10437430 Chemical Storage Facilities

29207 EXTREME AUTO WORKS 03-04-2015 HSC 6.5 Multiple Sections - California Health and Safety Code, Chapter 6.5, Section(s) Multiple Sections Haz Waste Generator Program - Operations/Maintenance - General Returned to compliance on 04/01/2015. Hazwaste has been stored on site since last April. Make arrangements to ship oil by the end of March 2015. San Luis Obispo County Environmental Health HW CERS

Compliance Evaluation Inspection 02-02-2016

EDR ID Number Database(s) EPA ID Number

EXTREME AUTO WORKS (Continued)

ХТ	REME AUTO WORKS (Continued)		S112
	Violations Found:	No	
	Eval Type:	Routine done by local agency	
	Eval Notes:	Good record keeping for hazwaste disposal. Shop in good order, no violations noted.	
	Eval Division:	San Luis Obispo County Environmental Health	
	Eval Program:	HW	
	Eval Source:	CERS	
	Eval General Type:	Compliance Evaluation Inspection	
	Eval Date:	02-02-2016	
	Violations Found:	No	
	Eval Type:	Routine done by local agency	
	Eval Notes:	I will assist owner in obtaining a User Name and Password prior to completing on line hazardous materials business plan.	
	Eval Division:	San Luis Obispo County Environmental Health	
	Eval Program:	HMRRP	
	Eval Source:	CERS	
	Eval General Type:	Compliance Evaluation Inspection	
	Eval Date:	02-11-2014	
	Violations Found:	No	
	Eval Type:	Routine done by local agency	
	Eval Notes:	Not reported	
	Eval Division:	San Luis Obispo County Environmental Health	
	Eval Program:	HMRRP	
	Eval Source:	CERS	
	Eval General Type:	Compliance Evaluation Inspection	
	Eval Date:	02-11-2014	
	Violations Found:	No	
	Eval Type:	Routine done by local agency	
	Eval Notes:	Not reported	
	Eval Division:	San Luis Obispo County Environmental Health	
	Eval Program:	HW	
	Eval Source:	CERS	
	Eval General Type:	Compliance Evaluation Inspection	
	Eval Date:	03-04-2015	
	Violations Found:	Yes	
	Eval Type:	Routine done by local agency	
	Eval Notes:	Hazardous waste must be shipped at least every 270 days. Three 5	5
		gallon drums of waste oil need to be recycled. All else ok.	
	Eval Division:	San Luis Obispo County Environmental Health	
	Eval Program:	HW	
	Eval Source:	CERS	
A	ffiliation:		
	Affiliation Type Desc:	CUPA District	
	Entity Name:	SLO County Env Health	
	Entity Title:	Not reported	
	Affiliation Address:	2156 Sierra Way	
	Affiliation City:	San Luis Obispo	
	Affiliation State:	CA	
	Affiliation Country:	Not reported	
	Affiliation Zip:	93406	
	Affiliation Phone:		
		(805) 781-5544	

Database(s)

EDR ID Number EPA ID Number

EXTREME AUTO WORKS (Continued)

Affiliation Type Desc: Entity Name: Entity Title: Affiliation Address: Affiliation City: Affiliation State: Affiliation Country: Affiliation Zip: Affiliation Phone:

Affiliation Type Desc: Entity Name: Entity Title: Affiliation Address: Affiliation City: Affiliation State: Affiliation Country: Affiliation Zip: Affiliation Phone:

Affiliation Type Desc: Entity Name: Entity Title: Affiliation Address: Affiliation City: Affiliation State: Affiliation Country: Affiliation Zip: Affiliation Phone:

Environmental Contact FRED BENNETT Not reported 2978 S. HIGUERA STREET SAN LUIS OBISPO CA Not reported 93401 (805) 549-9679

Facility Mailing Address Mailing Address Not reported 3621 SACRAMENTO UNIT 6 SAN LUIS OBISPO CA Not reported 93401 Not reported

Parent Corporation EXTREME AUTO WORKS Not reported Not reported Not reported Not reported Not reported Not reported Not reported

C12 BROWDER PAINTING COMPANY

 West
 811 RICARDO CT

 1/8-1/4
 SAN LUIS OBISPO, CA 93401

 0.157 mi.

830 ft. Site 4 of 4 in cluster C

Relative: Lower Actual: 201 ft.	CUPA SAN LUIS OBISPO: Facility Id: Program Element Code: Program Element: Record Id: Cross Street: Status Code: Status: Latitude: Longitude:	FA0007242 0760 SLO CITY - HAZMAT DISCLOSURE/HWG ONLY < TQ PR0013975 Not reported 02 Inactive, non-billable 35.25618 -120.64294
	Facility Id: Program Element Code: Program Element: Record Id: Cross Street: Status Code: Status: Latitude: Longitude:	FA0007242 1176 SLO CITY- WASTE GENERATOR (1-5 waste streams) PR0011207 Not reported 01 Active, billable 35.25618 -120.64294

CUPA Listings S110373829 CERS HAZ WASTE N/A CERS

Database(s)

EDR ID Number EPA ID Number

BROWDER PAINTING COMPANY (Continued)

CERS HAZ WASTE: Site ID: CERS ID: CERS Description:	100250 10439059 Hazardous Waste Generator
Evaluation: Eval General Type: Eval Date: Violations Found: Eval Type: Eval Notes:	Compliance Evaluation Inspection 05-05-2016 No Routine done by local agency Continue efforts to ship hazardous waste at least every six months - current drum of waste paint/solvents is full and has an accumulation start date of July 2015. All else ok.
Eval Division:	San Luis Obispo County Environmental Health
Eval Program:	HW
Eval Source:	CERS
Eval General Type:	Compliance Evaluation Inspection
Eval Date:	05-07-2015
Violations Found:	No
Eval Type:	Routine done by local agency
Eval Notes:	Please FAX copies of hazardous waste disposal records (Safety Kleen??) to 543-8019 for 2014 & 2015. Shop in good order. Waste oil base paint and thinners are placed in drum for hazardous waste disposal. Latex paint is recycled through paint take-back program. No violations noted.
Eval Division:	San Luis Obispo County Environmental Health
Eval Program:	HW
Eval Source:	CERS
Eval General Type: Eval Date: Violations Found: Eval Type: Eval Notes:	Compliance Evaluation Inspection 11-07-2017 No Routine done by local agency Hazardous waste securely stored, properly labeled, and good record keeping for hazardous waste disposal. Employee training program to re-visit Lead Paint awareness, field collection of waste Lead Paint chips, and proper disposal of Lead Paint chips as Lead waste (not trash or solid waste).
Eval Division:	San Luis Obispo County Environmental Health
Eval Program:	HW
Eval Source:	CERS
Eval General Type:	Compliance Evaluation Inspection
Eval Date:	11-22-2013
Violations Found:	No
Eval Type:	Routine done by local agency
Eval Notes:	Not reported
Eval Division:	San Luis Obispo County Environmental Health
Eval Program:	HMRRP
Eval Source:	CERS
Eval General Type:	Compliance Evaluation Inspection
Eval Date:	11-22-2013
Violations Found:	No
Eval Type:	Routine done by local agency
Eval Notes:	GOOD HOUSEKEEPING. GOOD EMPLOYEE TRAINING PROGRAM AND RECORDS. GOOD

EDR ID Number Database(s) EPA ID Number

BROWDER PAINTING COMPANY (Continued)

HAZ WASTE DISPOSAL RECORDS - BE SURE TO SEND COPIES OF MANIFESTS TO DTSC IN SACRAMENTO. NO VIOLATIONS NOTED. San Luis Obispo County Environmental Health HW CERS

Coordinates:

Eval Division:

Eval Program:

Eval Source:

Site ID: Facility Name: Env Int Type Code: Program ID: Coord Name: Ref Point Type Desc: Latitude: Longitude: 100250 BROWDER PAINTING COMPANY HWG 10439059 Not reported Center of a facility or station. 35.256130 -120.642810

Affiliation:

Affiliation Type Desc: Entity Name: Entity Title: Affiliation Address: Affiliation City: Affiliation State: Affiliation Country: Affiliation Zip: Affiliation Phone:

Affiliation Type Desc: Entity Name: Entity Title: Affiliation Address: Affiliation City: Affiliation State: Affiliation Country: Affiliation Zip: Affiliation Phone:

Affiliation Type Desc: Entity Name: Entity Title: Affiliation Address: Affiliation City: Affiliation State: Affiliation Country: Affiliation Zip: Affiliation Phone:

Affiliation Type Desc: Entity Name: Entity Title: Affiliation Address: Affiliation City: Affiliation State: Affiliation Country: Affiliation Zip: Affiliation Phone: CUPA District SLO County Env Health Not reported 2156 Sierra Way San Luis Obispo CA Not reported 93406 (805) 781-5544 Facility Mailing Address

Mailing Address Not reported 811 RICARDO CT SAN LUIS OBISPO CA Not reported 93401 Not reported

Legal Owner BROWDER, RYAN Not reported 811 RICARDO CT SAN LUIS OBISPO CA United States 93401 (805) 440-6328

Parent Corporation BROWDER PAINTING COMPANY Not reported Not reported

Database(s)

EDR ID Number EPA ID Number

BROWDER PAINTING COMPANY (Continued)

CERS TANKS: Site ID: CERS ID:	100250 10439059
CERS Description:	Chemical Storage Facilities
Evaluation:	
Eval General Type:	Compliance Evaluation Inspection
Eval Date:	05-05-2016
Violations Found: Eval Type:	No Routine done by local agency
Eval Notes:	Continue efforts to ship hazardous waste at least every six months -
	current drum of waste paint/solvents is full and has an accumulation
	start date of July 2015. All else ok.
Eval Division:	San Luis Obispo County Environmental Health
Eval Program:	HW CERS
Eval Source:	CERS .
Eval General Type:	Compliance Evaluation Inspection
Eval Date:	05-07-2015
Violations Found:	No Resting the least a second
Eval Type: Eval Notes:	Routine done by local agency Please FAX copies of hazardous waste disposal records (Safety Kleen??)
	to 543-8019 for 2014 & 2015. Shop in good order. Waste oil base paint
	and thinners are placed in drum for hazardous waste disposal. Latex
	paint is recycled through paint take-back program. No violations
	noted.
Eval Division: Eval Program:	San Luis Obispo County Environmental Health HW
Eval Source:	CERS
Eval General Type:	Compliance Evaluation Inspection
Eval Date:	11-07-2017
Violations Found: Eval Type:	No Routine done by local agency
Eval Notes:	Hazardous waste securely stored, properly labeled, and good record
	keeping for hazardous waste disposal. Employee training program to
	re-visit Lead Paint awareness, field collection of waste Lead Paint
	chips, and proper disposal of Lead Paint chips as Lead waste (not
Eval Division:	trash or solid waste). San Luis Obispo County Environmental Health
Eval Program:	HW
Eval Source:	CERS
Eval General Type: Eval Date:	Compliance Evaluation Inspection
Violations Found:	11-22-2013 No
Eval Type:	Routine done by local agency
Eval Notes:	Not reported
Eval Division:	San Luis Obispo County Environmental Health
Eval Program:	HMRRP
Eval Source:	CERS
Eval General Type:	Compliance Evaluation Inspection
Eval Date:	11-22-2013
Violations Found:	No
Eval Type:	
Eval Notes:	GOOD HOUSEKEEPING. GOOD EMPLOYEE TRAINING PROGRAM AND RECORDS. GOOD

EDR ID Number Database(s) EPA ID Number

BROWDER PAINTING COMPANY (Continued)

HAZ WASTE DISPOSAL RECORDS - BE SURE TO SEND COPIES OF MANIFESTS TO DTSC IN SACRAMENTO. NO VIOLATIONS NOTED. San Luis Obispo County Environmental Health HW CERS

Coordinates:

Eval Division:

Eval Program:

Eval Source:

Site ID: Facility Name: Env Int Type Code: Program ID: Coord Name: Ref Point Type Desc: Latitude: Longitude: 100250 BROWDER PAINTING COMPANY HWG 10439059 Not reported Center of a facility or station. 35.256130 -120.642810

Affiliation:

Affiliation Type Desc: Entity Name: Entity Title: Affiliation Address: Affiliation City: Affiliation State: Affiliation Country: Affiliation Zip: Affiliation Phone:

Affiliation Type Desc: Entity Name: Entity Title: Affiliation Address: Affiliation City: Affiliation State: Affiliation Country: Affiliation Zip: Affiliation Phone:

Affiliation Type Desc: Entity Name: Entity Title: Affiliation Address: Affiliation City: Affiliation State: Affiliation Country: Affiliation Zip: Affiliation Phone:

Affiliation Type Desc: Entity Name: Entity Title: Affiliation Address: Affiliation City: Affiliation State: Affiliation Country: Affiliation Zip: Affiliation Phone: CUPA District SLO County Env Health Not reported 2156 Sierra Way San Luis Obispo CA Not reported 93406 (805) 781-5544 Facility Mailing Address

Mailing Address Not reported 811 RICARDO CT SAN LUIS OBISPO CA Not reported 93401 Not reported

Legal Owner BROWDER, RYAN Not reported 811 RICARDO CT SAN LUIS OBISPO CA United States 93401 (805) 440-6328

Parent Corporation BROWDER PAINTING COMPANY Not reported Not reported

Database(s)

EDR ID Number EPA ID Number

D13 WNW 1/8-1/4 0.158 mi.	BURKE CONSTRUCTION 865 CAPITOLIO WAY SAN LUIS OBISPO, CA 93401	HIST UST	U001584965 N/A
832 ft.	Site 1 of 6 in cluster D		
Relative: Lower Actual: 203 ft.	HIST UST: File Number: URL: Region: Facility ID: Facility Type: Other Type: Contact Name: Telephone: Owner Name: Owner Address: Owner City,St,Zip: Total Tanks:	0002B9DB http://geotracker.waterboards.ca.gov/ustpdfs/pdf/0002B9DB.pdf STATE 00000064220 Other CONSTRUCTION COMPANY RICHARD E. BURKE 8055438568 R. BURKE CORPORATION 865 CAPITOLIO WAY SAN LUIS OBISPO, CA 93401 0002	
	Tank Num: Container Num: Year Installed: Tank Capacity: Tank Used for: Type of Fuel: Container Construction Thickness: Leak Detection: Tank Num: Container Num: Year Installed: Tank Capacity: Tank Used for: Type of Fuel: Container Construction Thickness: Leak Detection: Click here for Geo Tracker PDF:	001 1 1973 00001000 PRODUCT UNLEADED Not reported Stock Inventor, None 002 2 1973 00001000 PRODUCT UNLEADED Not reported Stock Inventor, None	
D14 WNW 1/8-1/4 0.158 mi. 832 ft. Relative: Lower Actual: 203 ft.	BURKE CONSTRUCTION 865 CAPITOLIO WAY SAN LUIS OBISPO, CA 93401 Site 2 of 6 in cluster D LUST: Lead Agency: Case Type: Geo Track: Global Id: Latitude:	LUST AST SWEEPS UST CA FID UST CUPA Listings CERS CERS HAZ WASTE CERS TANKS CENTRAL COAST RWQCB (REGION 3) LUST Cleanup Site http://geotracker.waterboards.ca.gov/profile_report.asp?global_id= T0607900025 35.257701	S101620649 N/A
	Longitude: Status: Status Date: Case Worker: RB Case Number:	-120.64229 Completed - Case Closed 11/08/2000 Not reported 120	

Database(s)

EDR ID Number **EPA ID Number**

S101620649

BURKE CONSTRUCTION (Continued)

LUST:

LUST:

Facility ID:

Phone:

Fax:

Business Name:

Mailing Address:

AST:

LUST:

	a)
Local Agency:	SAN LUIS OBISPO, CITY OF
File Location:	State Records Center
Local Case Number:	Not reported
Potential Media Affect:	Under Investigation
	rn: Waste Oil / Motor / Hydraulic / Lubricating
Site History:	Not reported
UST:	T0007000005
Global Id:	T0607900025
Contact Type:	Local Agency Caseworker
Contact Name:	UST CASE WORKER
Organization Name: Address:	SAN LUIS OBISPO, CITY OF
	Not reported SAN LUIS OBISPO
City: Email:	Not reported
Phone Number:	8057817560
Flidile Nullibel.	8037817380
UST:	T000700000
Global Id:	T0607900025
Action Type:	Other
Date:	04/11/1988
Action:	Leak Reported
Global Id:	T0607900025
Action Type:	Other
Date:	04/11/1988
Action:	Leak Discovery
UST:	
Global Id:	T0607900025
Status:	Open - Case Begin Date
Status Date:	04/11/1988
Global Id:	T0607900025
Status:	Open - Site Assessment
Status Date:	04/14/1988
	T000700000
Global Id:	T0607900025
Status:	Open - Verification Monitoring
Status Date:	12/14/1999
Global Id:	T0607900025
Status:	Completed - Case Closed
Status Date:	11/08/2000
ST:	
Certified Unified Program Agencie	es: Not reported
Owner:	R. BURKE CORPORATION
Total Gallons:	Not reported
CERSID:	10436737
	Net way and all

Not reported

8055438568

8055432521

PO BOX 957

R. BURKE CORPORATION

Database(s)

EDR ID Number EPA ID Number

BURKE CONSTRUCTION (Continued)

,		
Mailing Address City: Mailing Address State: Mailing Address State: Operator Name: Operator Phone: Owner Phone: Owner Mail Address: Owner State: Owner Zip Code: Owner Country: Property Owner Name: Property Owner Name: Property Owner Mailing Property Owner City: Property Owner Stat : Property Owner Stat : Property Owner Zip Coo Property Owner Country EPAID:	Address: de:	SAN LUIS OBISPO CA 93406 Joanne A. Burke 8055438568 8055438568 PO BOX 957 CA 93406 United States Not reported Not reported CAL000087937
SWEEPS UST:		
Status:	Active	
Comp Number:	64220	
Number:	9	
Board Of Equalization:	9 44-025315	
Referral Date:	07-01-85	
Action Date:	Not reporte	d
Created Date:	02-29-88	u
Owner Tank Id:	02-29-00	
SWRCB Tank Id:	-	220-000001
Tank Status:	40-023-004 A	
Capacity:	A 1000	
Active Date:	07-01-85	
Tank Use:	M.V. FUEL	
STG:	P	
Content:	REG UNLE	ADED
Number Of Tanks:	2	
Status:	Active	
Comp Number:	64220	
Number:	9	
Board Of Equalization:	44-025315	
Referral Date:	07-01-85	
Action Date:	Not reporte	d
Created Date:	02-29-88	
Owner Tank Id:	2	
SWRCB Tank Id:		220-000002
Tank Status:	А	
Capacity:	1000	
Active Date:	07-01-85	
Tank Use:	M.V. FUEL	
STG:	Р	
Content:	REG UNLE	
Number Of Tanks:	Not reporte	d

CA FID UST: Facility ID:

40000405

Database(s)

EDR ID Number EPA ID Number

BURKE CONSTRUCTION (Continued)

	(containada)	
Regulated By: Regulated ID: Cortese Code: SIC Code: Facility Phone: Mail To: Mailing Address: Mailing Address 2: Mailing City,St,Zip: Contact: Contact Phone: DUNs Number: NPDES Number: EPA ID: Comments: Status:	UTNKA 00064220 Not reported 8055438568 Not reported P O BOX Not reported SAN LUIS OB Not reported Not reported Not reported Not reported Not reported Not reported Not reported Not reported Active	ISPO 93401
CUPA SAN LUIS OBIS Facility Id: Program Element Co Program Element: Record Id: Cross Street: Status Code: Status: Latitude: Longitude:	FA00 ode: 0755 SLO PR0 Not 1 02 Inact 35.2	004695 GITY- STATE SITE SURCHARGE 007621 reported tive, non-billable 5818 .64263
Facility Id: Program Element Co Program Element: Record Id: Cross Street: Status Code: Status: Latitude: Longitude:	ode: 0763 SLO PR0 Not i 01 Activ 35.2	004695 CITY-HAZARDOUS MATERIALS HANDLER 5-10 007619 reported re, billable 5818 .64263
Facility Id: Program Element Co Program Element: Record Id: Cross Street: Status Code: Status: Latitude: Longitude:	ode: 1176 SLO PR0 Not i 01 Activ 35.2	004695 CITY- WASTE GENERATOR (1-5 waste streams) 007620 reported re, billable 5818 .64263
CERS TANKS: Site ID: CERS ID: CERS Description: Violations:		146002 10436737 Chemical Storage Facilities
Site ID: Site Name: Violation Date:		146002 R. BURKE CORPORATION 01-21-2014

EDR ID Number Database(s) EPA ID Number

BURKE CONSTRUCTION (Continued)	S101620649
Citation:	22 CCR 12 66262.34(f) - California Code of Regulations, Title 22, Chapter 12, Section(s) 66262.34(f)
Violation Description:	Failure to properly label hazardous waste accumulation containers with the following requirements: "Hazardous Waste", name and address of the generator, physical and chemical characteristics of the Hazardous Waste, and starting accumulation date.
Violation Notes:	Returned to compliance on 01/21/2014.
Violation Division:	San Luis Obispo County Environmental Health
Violation Program:	HW
Violation Source:	CERS
Evaluation:	
Eval General Type:	Compliance Evaluation Inspection
Eval Date:	01-21-2014
Violations Found:	No
Eval Type:	Routine done by local agency
Eval Notes:	Not reported
Eval Division:	San Luis Obispo County Environmental Health
Eval Program:	HMRRP
Eval Source:	CERS
Eval General Type:	Compliance Evaluation Inspection
Eval Date:	01-21-2014
Violations Found:	Yes
Eval Type:	Routine done by local agency
Eval Notes:	Waste oil tank hazwaste label was faded and not completely legible - label was refreshed and violation corrected.
Eval Division:	San Luis Obispo County Environmental Health
Eval Program:	HW
Eval Source:	CERS
Eval General Type:	Compliance Evaluation Inspection
Eval Date:	02-04-2016
Violations Found:	No
Eval Type:	Routine done by local agency
Eval Notes:	Hazardous waste properly managed, stored securely and with good record keeping for disposal.
Eval Division:	San Luis Obispo County Environmental Health
Eval Program:	HW
Eval Source:	CERS
Eval General Type:	Compliance Evaluation Inspection
Eval Date:	02-04-2016
Violations Found:	No
Eval Type:	Routine done by local agency
Eval Notes:	No changes to chemical inventory or storage of hazardous materials.
	Please update and submit electronically the Hazardous Materials
	Business Plan no later than March 31, 2016. No violations noted during
	facility inspection.
Eval Division:	San Luis Obispo County Environmental Health
Eval Program:	HMRRP
Eval Source:	CERS
Eval General Type:	Compliance Evaluation Inspection
Eval Date:	04-29-2015
Violations Found:	No
Eval Type:	Routine done by local agency

BURKE CONSTRUCTION (Continued)

BURKE CONSTRUCTION (Continued)	S10	162
Eval Notes:	Hazardous Materials Business Plan to be completed on line and	
	submitted within two weeks of todays date (5/13/2015). No violations	
Eval Division:	noted. San Luis Obispo County Environmental Health	
Eval Program:	HMRRP	
Eval Source:	CERS	
Eval General Type:	Compliance Evaluation Inspection	
Eval Date: Violations Found:	04-29-2015	
Eval Type:	No Routine done by local agency	
Eval Notes:	Shop in good order, hazardous waste drums/tank all properly labeled.	
	No violations noted.	
Eval Division:	San Luis Obispo County Environmental Health	
Eval Program:	HW	
Eval Source:	CERS	
Eval General Type:	Compliance Evaluation Inspection	
Eval Date:	09-29-2017	
Violations Found:	No	
Eval Type:	Routine done by local agency	
Eval Notes:	Hazardous Materials Business Plan has been updated and submitted via	
	the E Z Submit Portal. Good employee training program in place with records maintained.	
Eval Division:	San Luis Obispo County Environmental Health	
Eval Program:	HMRRP	
Eval Source:	CERS	
Eval General Type:	Compliance Evaluation Inspection	
Eval Date:	09-29-2017	
Violations Found:	No	
Eval Type:	Routine done by local agency	
Eval Notes:	Hazardous wastes are all properly managed, and disposal records on	
	hand. No violations noted during inspection.	
Eval Division: Eval Program:	San Luis Obispo County Environmental Health HW	
Eval Source:	CERS	
Affiliation:		
Affiliation Type Desc:	CUPA District	
Entity Name:	SLO County Env Health	
Entity Title:	Not reported	
Affiliation Address: Affiliation City:	2156 Sierra Way San Luis Obispo	
Affiliation State:	CA	
Affiliation Country:	Not reported	
Affiliation Zip:	93406	
Affiliation Phone:	(805) 781-5544	
Affiliation Type Desc:	Environmental Contact	
Entity Name:	BRIAN THOMPSON	
Entity Title:	Not reported	
Affiliation Address:	PO BOX 957	
Affiliation City:	SAN LUIS OBISPO	
Affiliation State: Affiliation Country:	CA Not reported	
Affiliation Zip:	93406	

Database(s)

EDR ID Number **EPA ID Number**

BURKE CONSTRUCTION (Continued)

Affiliation Phone: Affiliation Type Desc: Entity Name: Entity Title: Affiliation Address: Affiliation City: Affiliation State: Affiliation Country: Affiliation Zip: Affiliation Phone:

Affiliation Type Desc: Entity Name: Entity Title: Affiliation Address: Affiliation City: Affiliation State: Affiliation Country: Affiliation Zip: Affiliation Phone:

Affiliation Type Desc: Entity Name: Entity Title: Affiliation Address: Affiliation City: Affiliation State: Affiliation Country: Affiliation Zip: Affiliation Phone:

Affiliation Type Desc: Entity Name: Entity Title: Affiliation Address: Affiliation City: Affiliation State: Affiliation Country: Affiliation Zip: Affiliation Phone:

CERS HAZ WASTE: Site ID: CERS ID: **CERS** Description:

Violations: Site ID: Site Name: Violation Date: Citation:

Violation Description:

(805) 541-4447 Facility Mailing Address

Mailing Address Not reported PO BOX 957 SAN LUIS OBISPO CA Not reported 93406 Not reported Legal Owner

R. BURKE CORPORATION Not reported PO BOX 957 SAN LUIS OBISPO CA United States 93406 (805) 543-8568

Operator Joanne A. Burke Not reported Not reported Not reported Not reported Not reported Not reported (805) 543-8568

Parent Corporation **R. BURKE CORPORATION** Not reported Not reported Not reported Not reported Not reported Not reported Not reported

146002 10436737 Hazardous Waste Generator

146002

R. BURKE CORPORATION 01-21-2014 22 CCR 12 66262.34(f) - California Code of Regulations, Title 22, Chapter 12, Section(s) 66262.34(f) Failure to properly label hazardous waste accumulation containers with the following requirements: "Hazardous Waste", name and address of the generator, physical and chemical characteristics of the Hazardous

TC5421864.2s Page 46

Database(s)

EDR ID Number EPA ID Number

BURKE CONSTRUCTION (Continued)

Violation Notes: Violation Division: Violation Program: Violation Source:	Waste, and starting accumulation date. Returned to compliance on 01/21/2014. San Luis Obispo County Environmental Health HW CERS
Evaluation:	
Eval General Type:	Compliance Evaluation Inspection
Eval Date:	01-21-2014
Violations Found:	No
Eval Type:	Routine done by local agency
Eval Notes:	Not reported
Eval Division:	San Luis Obispo County Environmental Health
Eval Program:	HMRRP
Eval Source:	CERS
Eval General Type:	Compliance Evaluation Inspection
Eval Date:	01-21-2014
Violations Found:	Yes
Eval Type:	Routine done by local agency
Eval Notes:	Waste oil tank hazwaste label was faded and not completely legible -
	label was refreshed and violation corrected.
Eval Division:	San Luis Obispo County Environmental Health
Eval Program:	HW
Eval Source:	CERS
Eval General Type:	Compliance Evaluation Inspection
Eval Date:	02-04-2016
Violations Found:	No
Eval Type:	Routine done by local agency
Eval Notes:	Hazardous waste properly managed, stored securely and with good record
Evel Division	keeping for disposal.
Eval Division: Eval Program:	San Luis Obispo County Environmental Health HW
Eval Program. Eval Source:	CERS
Eval Source.	CENO
Eval General Type:	Compliance Evaluation Inspection
Eval Date:	02-04-2016
Violations Found:	No
Eval Type:	Routine done by local agency
Eval Notes:	No changes to chemical inventory or storage of hazardous materials.
	Please update and submit electronically the Hazardous Materials
	Business Plan no later than March 31, 2016. No violations noted during
	facility inspection.
Eval Division:	San Luis Obispo County Environmental Health HMRRP
Eval Program: Eval Source:	CERS
Eval Source.	CENS
Eval General Type:	Compliance Evaluation Inspection
Eval Date:	04-29-2015
Violations Found:	No
Eval Type:	Routine done by local agency
Eval Notes:	Hazardous Materials Business Plan to be completed on line and
	submitted within two weeks of todays date (5/13/2015). No violations
Eval Division:	noted. San Luis Ohispa County Environmental Health
Eval Division: Eval Program:	San Luis Obispo County Environmental Health HMRRP
∟vai riogiaiii.	

Database(s)

EDR ID Number EPA ID Number

BURKE CONSTRUCTION (Continued)

BURKE CONSTRUCTION (Continued)	S10162
Eval Source:	CERS
Eval General Type:	Compliance Evaluation Inspection
Eval Date:	04-29-2015
Violations Found:	No
Eval Type:	Routine done by local agency
Eval Notes:	Shop in good order, hazardous waste drums/tank all properly labeled.
Eval Notes.	No violations noted.
Eval Division:	San Luis Obispo County Environmental Health
Eval Program:	HW
Eval Source:	CERS
Eval General Type:	Compliance Evaluation Inspection
Eval Date:	09-29-2017
Violations Found:	No Destination to be a standard and a second
Eval Type:	Routine done by local agency
Eval Notes:	Hazardous Materials Business Plan has been updated and submitted via
	the E Z Submit Portal. Good employee training program in place with
	records maintained.
Eval Division:	San Luis Obispo County Environmental Health
Eval Program:	HMRRP
Eval Source:	CERS
Eval General Type:	Compliance Evaluation Inspection
Eval Date:	09-29-2017
Violations Found:	No
Eval Type:	Routine done by local agency
Eval Notes:	Hazardous wastes are all properly managed, and disposal records on
	hand. No violations noted during inspection.
Eval Division:	San Luis Obispo County Environmental Health
Eval Program:	HW
Eval Source:	CERS
Affiliation:	
Affiliation Type Desc:	CUPA District
Entity Name:	SLO County Env Health
Entity Title:	Not reported
Affiliation Address:	2156 Sierra Way
Affiliation City:	San Luis Obispo
Affiliation State:	CA
Affiliation Country:	Not reported
Affiliation Zip:	93406
Affiliation Phone:	(805) 781-5544
Affiliation Type Desc:	Environmental Contact
Entity Name:	BRIAN THOMPSON
Entity Title:	Not reported
Affiliation Address:	PO BOX 957
Affiliation City:	SAN LUIS OBISPO
Affiliation State:	CA
Affiliation Country:	Not reported
Affiliation Zip:	93406
Affiliation Phone:	(805) 541-4447
Affiliation Trac Dese	Facility Mailing Address
Affiliation Type Desc:	Facility Mailing Address
Entity Name:	Mailing Address
Entity Title:	Not reported

Database(s)

EDR ID Number **EPA ID Number**

BURKE CONSTRUCTION (Continued)

S101620649

su	RRE CONSTRUCTION (Continued)	510
	Affiliation Address:	PO BOX 957
	Affiliation City:	SAN LUIS OBISPO
	Affiliation State:	CA
	Affiliation Country:	Not reported
	Affiliation Zip:	93406
	Affiliation Phone:	Not reported
	Affiliation Type Desc:	Legal Owner
	Entity Name:	R. BURKE CORPORATION
	Entity Title:	Not reported
	Affiliation Address:	PO BOX 957
	Affiliation City:	SAN LUIS OBISPO
	Affiliation State:	CA
	Affiliation Country:	United States
	Affiliation Zip:	93406
	Affiliation Phone:	(805) 543-8568
	Affiliation Type Desc:	Operator
	Entity Name:	Joanne A. Burke
	Entity Title:	Not reported
	Affiliation Address:	Not reported
	Affiliation City: Affiliation State:	Not reported
	Affiliation Country:	Not reported Not reported
	Affiliation Zip:	Not reported
	Affiliation Phone:	(805) 543-8568
	Affiliation Type Desc:	Parent Corporation
	Entity Name:	R. BURKE CORPORATION
	Entity Title:	Not reported
	Affiliation Address:	Not reported
	Affiliation City:	Not reported
	Affiliation State:	Not reported
	Affiliation Country:	Not reported
	Affiliation Zip:	Not reported
	Affiliation Phone:	Not reported
1	CERS TANKS:	
	Site ID:	146002
	CERS ID:	10436737
	CERS Description:	Aboveground Petroleum Storage
,	Violations:	
	Site ID:	146002
	Site Name:	R. BURKE CORPORATION
	Violation Date:	01-21-2014
	Citation:	22 CCR 12 66262.34(f) - California Code of Regulations, Title 22,
		Chapter 12, Section(s) 66262.34(f)
	Violation Description:	Failure to properly label hazardous waste accumulation containers with the following requirements: "Hazardous Waste", name and address of the generator, physical and chemical characteristics of the Hazardous Waste, and starting accumulation date.
	Violation Notes:	Returned to compliance on 01/21/2014.
	Violation Division:	San Luis Obispo County Environmental Health
	Violation Program:	HW
	Violation Source:	CERS

Database(s)

EDR ID Number EPA ID Number

BURKE CONSTRUCTION (Continued)

S101620649

Evaluation: Eval General Type: **Compliance Evaluation Inspection** 01-21-2014 Eval Date: Violations Found: No Eval Type: Routine done by local agency Eval Notes: Not reported San Luis Obispo County Environmental Health Eval Division: Eval Program: HMRRP Eval Source: CERS Eval General Type: **Compliance Evaluation Inspection** Eval Date: 01-21-2014 Violations Found: Yes Eval Type: Routine done by local agency Eval Notes: Waste oil tank hazwaste label was faded and not completely legible label was refreshed and violation corrected. Eval Division: San Luis Obispo County Environmental Health Eval Program: HW Eval Source: CERS Eval General Type: **Compliance Evaluation Inspection** Eval Date: 02-04-2016 Violations Found: No Eval Type: Routine done by local agency Eval Notes: Hazardous waste properly managed, stored securely and with good record keeping for disposal. Eval Division: San Luis Obispo County Environmental Health Eval Program: HW Eval Source: CERS Eval General Type: **Compliance Evaluation Inspection** Eval Date: 02-04-2016 Violations Found: No Routine done by local agency Eval Type: No changes to chemical inventory or storage of hazardous materials. Eval Notes: Please update and submit electronically the Hazardous Materials Business Plan no later than March 31, 2016. No violations noted during facility inspection. San Luis Obispo County Environmental Health Eval Division: Eval Program: HMRRP Eval Source: CERS Eval General Type: **Compliance Evaluation Inspection** Eval Date: 04-29-2015 Violations Found: No Eval Type: Routine done by local agency **Eval Notes:** Hazardous Materials Business Plan to be completed on line and submitted within two weeks of todays date (5/13/2015). No violations noted. Eval Division: San Luis Obispo County Environmental Health Eval Program: HMRRP Eval Source: CERS Eval General Type: **Compliance Evaluation Inspection** Eval Date: 04-29-2015 Violations Found: No Eval Type: Routine done by local agency

EDR ID Number Database(s) EPA ID Number

BURKE

BURKE CONSTRUCTION (Continued)	S101620
Eval Notes:	Shop in good order, hazardous waste drums/tank all properly labeled. No violations noted.
Eval Division:	San Luis Obispo County Environmental Health
Eval Program:	HW
Eval Source:	CERS
Eval General Type:	Compliance Evaluation Inspection
Eval Date:	09-29-2017
Violations Found:	No Benting the sector s
Eval Type: Eval Notes:	Routine done by local agency Hazardous Materials Business Plan has been updated and submitted via
	the E Z Submit Portal. Good employee training program in place with records maintained.
Eval Division:	San Luis Obispo County Environmental Health
Eval Program:	HMRRP
Eval Source:	CERS
Eval General Type:	Compliance Evaluation Inspection
Eval Date:	09-29-2017
Violations Found:	No
Eval Type:	Routine done by local agency
Eval Notes:	Hazardous wastes are all properly managed, and disposal records on hand. No violations noted during inspection.
Eval Division:	San Luis Obispo County Environmental Health
Eval Program:	HW
Eval Source:	CERS
Affiliation:	
Affiliation Type Desc:	CUPA District
Entity Name:	SLO County Env Health
Entity Title:	Not reported
Affiliation Address:	2156 Sierra Way
Affiliation City:	San Luis Obispo
Affiliation State:	CA
Affiliation Country:	Not reported
Affiliation Zip:	93406
Affiliation Phone:	(805) 781-5544
Affiliation Type Desc:	Environmental Contact
Entity Name:	BRIAN THOMPSON
Entity Title:	Not reported
Affiliation Address:	PO BOX 957
Affiliation City:	SAN LUIS OBISPO
Affiliation State:	CA Not reported
Affiliation Country: Affiliation Zip:	Not reported 93406
Affiliation Phone:	(805) 541-4447
Affiliation Type Desc:	Facility Mailing Address
Entity Name:	Mailing Address
Entity Title:	Not reported
Affiliation Address:	PO BOX 957
Affiliation City:	SAN LUIS OBISPO
Affiliation State:	CA
Affiliation Country:	Not reported
Affiliation Zip:	93406
Affiliation Phone:	Not reported

Database(s)

EDR ID Number EPA ID Number

BURKE CONSTRUCTION (Continued)

Affiliation Type Desc: Entity Name: Entity Title: Affiliation Address: Affiliation City: Affiliation State: Affiliation Country: Affiliation Zip: Affiliation Phone:

Affiliation Type Desc: Entity Name: Entity Title: Affiliation Address: Affiliation City: Affiliation State: Affiliation Country: Affiliation Zip: Affiliation Phone:

Affiliation Type Desc: Entity Name: Entity Title: Affiliation Address: Affiliation City: Affiliation State: Affiliation Country: Affiliation Zip: Affiliation Phone:

Legal Owner R. BURKE CORPORATION Not reported PO BOX 957 SAN LUIS OBISPO CA United States 93406 (805) 543-8568

Operator

Joanne A. Burke Not reported Not reported Not reported Not reported Not reported (805) 543-8568 Parent Corporation R. BURKE CORPORATION Not reported Not reported Not reported Not reported Not reported Not reported Not reported

Not reported

Not reported

D15 BURKE CONSTRUCTION WNW 865 CAPITOLIO WY 1/8-1/4 SAN LUIS OBISPO, CA 93401 0.158 mi.

832 ft. Site 3 of 6 in cluster D

Relative: Lower Actual: 203 ft.	LUST REG 3: Region: Regional Board: Facility County: Global ID: Status: Case Number: Local Case Num: Case Type: Substance: Quantity: Abatement Method: Leak Source: Leak Cause: How Stopped: How Discovered: Release Date: Discovered Date: Enter Date:	3 Central Coast Region San Luis Obispo T0607900025 Case Closed 120 Not reported U Waste Oil Not reported U Other Source Overfill Not reported Tank Closure 04/11/1988 4/11/88 04/22/1988

S101620649

LUST S105026342 HIST CORTESE N/A CERS

Database(s)

EDR ID Number EPA ID Number

BURKE CONSTRUCTION (Continued)

BURKE CONSTRUCTION	(Continued)
Enforce Date:	Not reported
Close Date:	11/8/00
Enforcement Type:	Not reported
Responsible Party:	ROB BURKE
RP Address:	P.O. BOX 957
Contact:	Not reported
Cross Street:	SACRAMENTO
Local Agency:	San Luis Obispo, San Luis Obispo County
Lead Agency:	Regional Board
Staff Initials:	SMS
Confirm Leak:	Not reported
Workplan:	Not reported
Prelim Assess:	Not reported
Pollution Char:	04/14/1988
Remedial Plan:	Not reported
Remedial Action:	Not reported
Monitoring:	12/14/1999 UST
Pilot Program: Interim Action:	0
Funding:	R
MTBE Class:	*
Max MTBE Grnd Wtr:	Not reported
Max MTBE Soil:	Not reported
Max MTBE Data:	//
MTBE Tested:	YES
Lat/Long:	35.2552989 / -120.642117
Soil Qualifier:	Not reported
Grnd Wtr Qualifier:	Not reported
Mtbe Concentratn:	2
Mtbe Fuel:	0 National and a
Org Name:	Not reported
Basin Plan: Beneficial:	10.24 MUN
Priority:	0
UST Cleanup Fund ID:	
Suspended:	Not reported
Operator:	Not reported
Water System:	PLUMBERS & STEAMFITTERS - INACTIVE
Well Name:	LPA REPORTED PRIMARY SOURCE
Distance From Well:	0
Assigned Name:	4000723-001GEN
Summary: ANA	LYSIS ORDERED FOR SOIL AND WATER.
HIST CORTESE:	
Region:	CORTESE
Facility County Code:	40
Reg By:	LTNKA
Reg Id:	120
CERS TANKS:	
Site ID:	254425
CERS ID:	T0607900025
CERS Description:	Leaking Underground Storage Tank Cleanup Site
Affiliation:	
Affiliation Type Desc:	Local Agency Caseworker
Entity Name:	UST CASE WORKER - SAN LUIS OBISPO, CITY OF

Database(s)

EDR ID Number EPA ID Number

	BURKE CONSTRUCTION (C	continued)		S105026342
	Entity Title:	Not reported		
	Affiliation Address:	Not reported		
	Affiliation City:	SAN LUIS OBISPO		
	Affiliation State:	CA		
	Affiliation Country:	Not reported		
	Affiliation Zip:	Not reported		
	Affiliation Phone:	8057817560		
16 0th	FORMER ELECTRONIC REC		ENVIROSTOR	S120052858
South 1/8-1/4	990 INDUSTRIAL WAY	11		N/A
0.170 mi.	SAN LUIS OBISPO, CA 93401			
898 ft.				
Relative:	ENVIROSTOR:			
Lower	Facility ID:	60002456		
Actual:	Status:	No Action Required		
203 ft.	Status Date:	07/11/2018		
	Site Code:	102325		
	Site Type:	Evaluation		
	Site Type Detailed:	Evaluation		
	Acres: NPL:	2		
	Regulatory Agencies:	NO SMBRP		
	Lead Agency:	SMBRP		
	Program Manager:	William Martinez		
	Supervisor:	Steven Becker		
	Division Branch:	Cleanup San Joaquin		
	Assembly:	35		
	Senate:	17		
	Special Program: Restricted Use:	EPA - PASI NO		
	Site Mgmt Req:	NONE SPECIFIED		
	Funding:	EPA Grant		
	Latitude:	35.25349		
	Longitude:	-120.6392		
	APN:	NONE SPECIFIED		
	Past Use:	RECYCLING - OTHER		
	Potential COC: Confirmed COC:	NONE SPECIFIED No Contaminants found 31000-NO		
	Potential Description:	SOIL, SURFW		
	Alias Name:	102325		
	Alias Type:	Project Code (Site Code)		
	Alias Name:	60002456		
	Alias Type:	Envirostor ID Number		
	Completed Info:			
	Completed Area Name:	PROJECT WIDE		
	Completed Sub Area Na	•		
	Completed Document Ty			
	Completed Date:	06/08/2017		
	Comments:	Approved by U.S. EPA.		
	Future Area Name:	Not reported		
	Future Sub Area Name:	Not reported		
	Future Document Type:	Not reported		
	Future Due Date:	Not reported		

Future Document Type: Future Due Date:

Not reported

Map ID		MAP FINDINGS		
Direction Distance Elevation	Site		Database(s)	EDR ID Number EPA ID Number
	FORMER ELECTRONIC RECYCLER FA	CILITY (Continued)		S120052858
	Schedule Area Name: Not r			
	Schedule Sub Area Name: Not r Schedule Document Type: Not r			
		reported		
	Schedule Revised Date. Not i	eported		
E17 SW 1/8-1/4 0.177 mi.	SAN LUIS OBISPO CENTER 3601 SACRAMENTO DR SAN LUIS OBISPO, CA 93401		HIST UST	U001585033 N/A
937 ft.	Site 1 of 4 in cluster E			
Relative: Lower	HIST UST: File Number:	00028220		
Actual:	URL:	0002BB2D http://geotracker.waterboards.ca.gov/ustpdfs/pdf/00	02BB2D.pdf	
198 ft.	Region:	STATE	·	
	Facility ID:	0000036978 Other		
	Facility Type: Other Type:	PARCEL SERVICE		
	Contact Name:	PAUL VAN ACKER		
	Telephone:	8055447184		
	Owner Name:			
	Owner Address: Owner City,St,Zip:	1331 SO. VERNON ST ANAHEIM, CA 92805		
	Total Tanks:	0003		
	Tank Num:	001		
	Container Num:	2		
	Year Installed:	1981		
	Tank Capacity: Tank Used for:	00010000 PRODUCT		
	Type of Fuel:	REGULAR		
	Container Construction Thickness:	Not reported		
	Leak Detection:	Stock Inventor		
	Tank Num:	002		
	Container Num: Year Installed:	1 1981		
	Tank Capacity:	00000550		
	Tank Used for:	WASTE		
	Type of Fuel:	WASTE OIL		
	Container Construction Thickness: Leak Detection:	12 Visual, Stock Inventor		
	Tank Num:	003		
	Container Num: Year Installed:	3 Not reported		
	Tank Capacity:	0000000		
	Tank Used for:	WASTE		
	Type of Fuel:	Not reported		
	Container Construction Thickness: Leak Detection:	Not reported None		
		Nono		

Click here for Geo Tracker PDF:

Database(s)

EDR ID Number EPA ID Number

E18 SW 1/8-1/4 0.177 mi.	UPS - SAN LUIS OBISP 3601 SACRAMENTO DR SAN LUIS OBISPO, CA		UST	U003432265 N/A
937 ft.	Site 2 of 4 in cluster E			
Relative: Lower Actual: 198 ft.	UST: Facility ID: Permitting Agency: Latitude: Longitude: Facility ID: Permitting Agency: Latitude: Longitude:	FA0004810 San Luis Obispo County Environmental Health 35.25449 -120.64243 600118 SAN LUIS OBISPO, CITY OF 35.256106 -120.640732		
E19 SW 1/8-1/4 0.177 mi.	U P S 3601 SACRAMENTO DR SAN LUIS OBISPO, CA		CA FID UST	S101593584 N/A
937 ft.	Site 3 of 4 in cluster E			
Relative: Lower	CA FID UST: Facility ID:	40000535		
Actual: 198 ft.	Regulated By: Regulated By: Regulated ID: Cortese Code: SIC Code: Facility Phone: Mail To: Mailing Address: Mailing Address 2: Mailing Address 2: Mailing City,St,Zip: Contact: Contact Phone: DUNs Number: NPDES Number: EPA ID: Comments: Status:	UTNKA 00036978 Not reported Not reported 8055447184 Not reported 3601 SACRAMENTO DR Not reported SAN LUIS OBISPO 93401 Not reported Not reported Not reported Not reported Not reported Not reported Not reported Not reported Active		
E20 SW 1/8-1/4 0.177 mi. 937 ft.	UNITED PARCEL SERV 3601 SACRAMENTO DR SAN LUIS OBISPO, CA Site 4 of 4 in cluster E		LUST SWEEPS UST CHMIRS CUPA Listings NPDES	1000399430 N/A
937 ft. Relative:	Site 4 of 4 in cluster E		WDS	
Actual: 198 ft.			CERS HAZ WASTE CIWQS CERS TANKS CERS	
	LUST: Lead Agency: Case Type: Geo Track: Global Id:	CENTRAL COAST RWQCB (REGION 3) LUST Cleanup Site http://geotracker.waterboards.ca.gov/profile T0607900066	_report.asp?global_id=	F0607900066

Database(s)

EDR ID Number **EPA ID Number**

UNITED PARCEL SERVICE (Continued)

Regional Board:

Central Coast Region

Latitude: 35.2561 Longitude: -120.6433 Status: Completed - Case Closed Status Date: 03/28/1997 Case Worker: Not reported **RB** Case Number: 2432 Local Agency: SAN LUIS OBISPO COUNTY File Location: Not reported Local Case Number: Not reported Potential Media Affect: Other Groundwater (uses other than drinking water) Potential Contaminants of Concern: Gasoline Site History: Not reported LUST: T0607900066 Global Id: Contact Type: Local Agency Caseworker Contact Name: Linnea Grossman Organization Name: SAN LUIS OBISPO COUNTY Address: PO BOX 1489 City: SAN LUIS OBISPO Email: lgrossman@co.slo.ca.us Phone Number: 8057815544 LUST: T0607900066 Global Id: Action Type: Other Date: 10/13/1993 Action: Leak Reported T0607900066 Global Id: Action Type: Other Date: 10/13/1993 Action: Leak Discovery T0607900066 Global Id: Other Action Type: Date: 10/13/1993 Action: Leak Stopped LUST: Global Id: T0607900066 Status: Open - Case Begin Date Status Date: 01/12/1993 T0607900066 Global Id: **Open - Site Assessment** Status: Status Date: 01/12/1993 T0607900066 Global Id: Completed - Case Closed Status: Status Date: 03/28/1997 LUST REG 3: Region: 3

Database(s)

EDR ID Number EPA ID Number

UNITED PARCEL SERVICE (Continued)

Facility County: San Luis Obispo Global ID: T0607900066 Status: Case Closed Case Number: 2432 Local Case Num: Not reported Case Type: 0 Gasoline Substance: Quantity: Not reported Abatement Method: U Leak Source: Tank UNK Leak Cause: How Stopped: Not reported Tank Closure How Discovered: Release Date: 10/13/1993 Discovered Date: 10/13/93 Enter Date: 04/08/1994 10/13/93 Stop Date: 03/28/1997 **Review Date:** Enforce Date: Not reported 3/28/97 Close Date: Enforcement Type: Not reported MR. RAY SHAW Responsible Party: **RP Address:** 25201 PASEO DE ALICIA Contact: Not reported Cross Street: Not reported Local Agency: 40000 Lead Agency: **Regional Board** Staff Initials: FJD Not reported Confirm Leak: Workplan: 1/12/93 Not reported Prelim Assess: Pollution Char: 11 Remedial Plan: Not reported **Remedial Action:** Not reported Monitoring: 11 Pilot Program: UST Interim Action: 0 Funding: Not reported MTBE Class: Max MTBE Grnd Wtr: Not reported Max MTBE Soil: Not reported Max MTBE Data: 11 MTBE Tested: NT 35.2542789 / -120.640773 Lat/Long: Soil Qualifier: Not reported Grnd Wtr Qualifier: Not reported Mtbe Concentratn: 0 Mtbe Fuel: 1 Org Name: Not reported Basin Plan: 10.24 Beneficial: Not reported Priority: LOP/MODERATE - POTENTIAL WATER IMPACT UST Cleanup Fund ID: Not reported Suspended: Not reported Operator: Not reported Water System: PLUMBERS & STEAMFITTERS - INACTIVE Well Name: LPA REPORTED PRIMARY SOURCE

EDR ID Number Database(s) EPA ID Number

UNITED PARCEL SERVICE (Continued)

Distance From Well: 0 Assigned Name: 4000723-001GEN Summary: BOB WILSON, SAID THEY NEED NOTHER WEEK TO FINISH TECHNICAL REPORT REGARDING PETROLEUM CONTAMINATIONS IN GROUND WATER AT (UPS) SITE (1/12/93)THIS CASE IS CLOSED

SWEEPS UST:

Status:	Active
Comp Number:	598
Number:	1
Board Of Equalization:	44-025171
Referral Date:	08-26-93
Action Date:	02-15-94
Created Date:	02-15-94
Owner Tank Id:	1
SWRCB Tank Id:	40-023-000598-000001
Tank Status:	A
Capacity:	12000
Active Date:	08-26-93
Tank Use:	M.V. FUEL
STG:	Р
Content:	REG UNLEADED
Number Of Tanks:	1

CHMIRS:

1	IIVIITO.	
	OES Incident Number:	1-7246
	OES notification:	12/07/2011
	OES Date:	Not reported
	OES Time:	Not reported
	Date Completed:	Not reported
	Property Use:	Not reported
	Agency Id Number:	Not reported
	Agency Incident Number:	Not reported
	Time Notified:	Not reported
	Time Completed:	Not reported
	Surrounding Area:	Not reported
	Estimated Temperature:	Not reported
	Property Management:	Not reported
	More Than Two Substances Involved?:	Not reported
	Resp Agncy Personel # Of Decontaminated:	Not reported
	Responding Agency Personel # Of Injuries:	Not reported
	Responding Agency Personel # Of Fatalities:	Not reported
	Others Number Of Decontaminated:	Not reported
	Others Number Of Injuries:	Not reported
	Others Number Of Fatalities:	Not reported
	Vehicle Make/year:	Not reported
	Vehicle License Number:	Not reported
	Vehicle State:	Not reported
	Vehicle Id Number:	Not reported
	CA DOT PUC/ICC Number:	Not reported
	Company Name:	Not reported
	Reporting Officer Name/ID:	Not reported
	Report Date:	Not reported
	Facility Telephone:	Not reported
	Waterway Involved:	No
	Waterway:	Not reported

Database(s)

EDR ID Number EPA ID Number

1000399430

UNITED PARCEL SERVICE (Continued)

Spill Site: Cleanup By: Containment: What Happened: Type: Measure: Other: Date/Time: Year: Agency: Incident Date: Admin Agency: Amount: Contained: Site Type: E Date: Substance: Quantity Released: Unknown: Substance #2: Substance #3: Evacuations: Number of Injuries: Number of Fatalities: #1 Pipeline: #2 Pipeline: #3 Pipeline: #1 Vessel >= 300 Tons: #2 Vessel >= 300 Tons: #3 Vessel >= 300 Tons: Evacs: Injuries: Fatals: Comments: Description:

Industrial Plant Contractor Not reported Not reported Not reported Liters(s) Not reported 830 2011 UPS 12/7/2011 San Luis Obispo City Fire Department Not reported Yes Not reported Not reported Hydrochloric Acid 0.1 Not reported Not reported Not reported 90 Not reported Caller states a package was releasing fumes. The Fire Dept responded and advised substance released due to the cap was unsecure. Caller states approximately 90 people were evacuated as a precaution. Caller states evacuees returned to work approximately two hours later.

CUPA SAN LUIS OBISPO: Facility Id: Program Element Code: Program Element: Record Id: Cross Street: Status Code: Status: Latitude: Longitude:	FA0004810 0351 SLO CITY - RENEWAL - UST ANNUAL PERMIT FEE PR0007715 Not reported 01 Active, billable 35.25498 -120.64205
Facility Id:	FA0004810
Program Element Code:	0755
Program Element:	SLO CITY- STATE SITE SURCHARGE
Record Id:	PR0007714
Cross Street:	Not reported

Database(s)

EDR ID Number EPA ID Number

UNITED PARCEL SERVICE (Continued)

		inueuj	
Status Code:		02	
Status:		Inactive, no	n-billable
Latitude:		35.25498	
Longitude:		-120.64205	
Longitude.		-120.04203	
Facility Id:		FA0004810	
Program Elem	ent Code	0762	
•			
Program Elem	ient.		HAZARDOUS MATERIALS HANDLER 1-4
Record Id:		PR0007712	
Cross Street:		Not reported	1
Status Code:		01	
Status:		Active, billa	DIE
Latitude:		35.25498	
Longitude:		-120.64205	
Facility Id:		FA0004810	
Program Elem	ont Codo:	1176	
Program Elem		-	WASTE GENERATOR (1-5 waste streams)
Record Id:	ent.	PR0007713	· · · · · · · · · · · · · · · · · · ·
Cross Street:			
Status Code:		Not reported	J
Status Code.		01	
		Active, billa	DIE
Latitude:		35.25498	
Longitude:		-120.64205	
NPDES:	_		Net were extend
Facility Status			Not reported
NPDES Numb	er:		Not reported
Region:			Not reported
Agency Numb			Not reported
Regulatory Me	easure ID:		Not reported
Place ID:			Not reported
Order Number			Not reported
WDID:			3 40C368870
Regulatory Me	easure Type:		Construction
Program Type			Not reported
	Of Regulatory I		Not reported
Effective Date	Of Regulatory N	leasure:	Not reported
Termination D	ate Of Regulato	ry Measure:	
Expiration Dat	e Of Regulatory	Measure:	Not reported
Discharge Add	dress:		Not reported
Discharge Nar	me:		Not reported
Discharge City	/:		Not reported
Discharge Sta	te:		Not reported
Discharge Zip	:		Not reported
Status:			Terminated
Status Date:			02/10/2015
Operator Nam	e:		United Parcel Service
Operator Addr			3601 Sacramento Dr
Operator City:			San Luis Obispo
Operator State	.		California
Operator Zip:			93401
			00101
	0040.		
NPDES as of 03/			Not reported
NPDES Numb			Not reported
	er:		Not reported Not reported Not reported

Database(s)

EDR ID Number EPA ID Number

UNITED PARCEL SERVICE (Continued)

Region: 3 441304 **Regulatory Measure ID:** Not reported Order Number: Regulatory Measure Type: Construction Place ID: Not reported WDID: 3 40C368870 Not reported Program Type: Adoption Date Of Regulatory Measure: Not reported Effective Date Of Regulatory Measure: Not reported Expiration Date Of Regulatory Measure: Not reported Termination Date Of Regulatory Measure: 02/10/2015 Discharge Name: Not reported **Discharge Address:** Not reported **Discharge City:** Not reported **Discharge State:** Not reported Discharge Zip: Not reported Received Date: 01/21/2014 Processed Date: 02/05/2014 Status: Terminated Status Date: 02/10/2015 Place Size: 3 Place Size Unit: Acres Contact: Contact Title: Contact Phone: 510-636-2545 Contact Phone Ext: Not reported Contact Email: **Operator Name: Operator Address:** Operator City: Operator State: California Operator Zip: 93401 **Operator Contact: Operator Contact Title: Operator Contact Phone:** 510-636-2545 **Operator Contact Phone Ext:** Not reported Operator Contact Email: Operator Type: Developer: **Developer Address:** Developer City: Developer State: California 93401 Developer Zip: **Developer Contact:** Developer Contact Title: Constype Linear Utility Ind: Ν **Emergency Phone:** Not reported **Emergency Phone Ext:** Not reported Constype Above Ground Ind: N Constype Below Ground Ind: Ν Constype Cable Line Ind: Ν Constype Comm Line Ind: Ν Constype Commertial Ind: Υ Constype Electrical Line Ind: Ν Constype Gas Line Ind: Ν Constype Industrial Ind: Ν Constype Other Description: Not reported

Crvstal Lassiter **District Plant Engineering Manager** classiter@ups.com United Parcel Service 3601 Sacramento Dr San Luis Obispo **Crystal Lassiter** District Plant Engineering Manager classiter@ups.com **Private Business** United Parcel Service 3601 Sacramento Dr San Luis Obispo Crystal Lassiter **District Plant Engineering Manager**

Database(s)

EDR ID Number EPA ID Number

UNITED PARCEL SERVICE (Continued)

Constype Other Ind: Ν Constype Recons Ind: Ν Constype Residential Ind: Ν Constype Transport Ind: Ν Constype Utility Description: Not reported Constype Utility Ind: Ν Constype Water Sewer Ind: Ν Dir Discharge Uswater Ind: Ν Receiving Water Name: Not reported Certifier: Crystal Lassiter Plant Engineering Manager Certifier Title: Certification Date: 21-MAY-14 Primary Sic: Not reported Secondary Sic: Not reported Tertiary Sic: Not reported Facility Status: Active NPDES Number: CAS000001 Region: 3 Agency Number: 0 185704 **Regulatory Measure ID:** Place ID: Not reported Order Number: 97-03-DWQ 3 401009379 WDID: Regulatory Measure Type: Enrollee Program Type: Industrial Adoption Date Of Regulatory Measure: Not reported Effective Date Of Regulatory Measure: 11/15/1992 Termination Date Of Regulatory Measure: Not reported Not reported Expiration Date Of Regulatory Measure: **Discharge Address:** 8400 Pardee Drive **Discharge Name:** United Parcel Service Oakland Hub **Discharge City:** Oakland Discharge State: California Discharge Zip: 94621 Status: Not reported Status Date: Not reported **Operator Name:** Not reported **Operator Address:** Not reported Operator City: Not reported **Operator State:** Not reported Operator Zip: Not reported NPDES as of 03/2018: NPDES Number: CAS000001 Status: Active Agency Number: 0 Region: 3 **Regulatory Measure ID:** 185704 97-03-DWQ Order Number: Regulatory Measure Type: Enrollee Place ID: Not reported WDID: 3 401009379 Program Type: Industrial Adoption Date Of Regulatory Measure: Not reported Effective Date Of Regulatory Measure: 11/15/1992 Expiration Date Of Regulatory Measure: Not reported

EDR ID Number EPA ID Number

Database(s)

UNITED PARCEL SERVICE (Continued)

Termination Date Of Regulatory Measure: Not reported United Parcel Service Oakland Hub Discharge Name: Discharge Address: 8400 Pardee Drive Discharge City: Oakland **Discharge State:** California Discharge Zip: 94621 Received Date: Not reported Processed Date: Not reported Not reported Status: Status Date: Not reported Place Size: Not reported Place Size Unit: Not reported Contact: Not reported Contact Title: Not reported Contact Phone: Not reported Contact Phone Ext: Not reported Not reported Contact Email: **Operator Name:** Not reported **Operator Address:** Not reported **Operator City:** Not reported **Operator State:** Not reported Operator Zip: Not reported **Operator Contact:** Not reported **Operator Contact Title:** Not reported **Operator Contact Phone:** Not reported Operator Contact Phone Ext: Not reported **Operator Contact Email:** Not reported Operator Type: Not reported Developer: Not reported Developer Address: Not reported Developer City: Not reported **Developer State:** Not reported Developer Zip: Not reported **Developer Contact:** Not reported Not reported **Developer Contact Title:** Constype Linear Utility Ind: Not reported Emergency Phone: Not reported **Emergency Phone Ext:** Not reported Constype Above Ground Ind: Not reported Constype Below Ground Ind: Not reported Constype Cable Line Ind: Not reported Constype Comm Line Ind: Not reported Constype Commertial Ind: Not reported Constype Electrical Line Ind: Not reported Constype Gas Line Ind: Not reported Constype Industrial Ind: Not reported Constype Other Description: Not reported Constype Other Ind: Not reported Constype Recons Ind: Not reported Constype Residential Ind: Not reported Constype Transport Ind: Not reported Constype Utility Description: Not reported Not reported Constype Utility Ind: Constype Water Sewer Ind: Not reported Dir Discharge Uswater Ind: Not reported Receiving Water Name: Not reported Certifier: Not reported

Database(s)

EDR ID Number EPA ID Number

UNITED PARCEL SERVICE (Continued)

Certifier Title: Not reported Certification Date: Primary Sic: Secondary Sic: **Tertiary Sic:** NPDES Number: Status: Agency Number: Region: 3 **Regulatory Measure ID:** Order Number: Regulatory Measure Type: Place ID: WDID: Program Type: Adoption Date Of Regulatory Measure: Effective Date Of Regulatory Measure: Expiration Date Of Regulatory Measure: Termination Date Of Regulatory Measure: Not reported Discharge Name: **Discharge Address: Discharge City: Discharge State:** Discharge Zip: Received Date: Processed Date: Status: Status Date: Place Size: Place Size Unit: Contact: Contact Title: Contact Phone: Contact Phone Ext: Contact Email: **Operator Name: Operator Address: Operator City: Operator State:** Operator Zip: **Operator Contact: Operator Contact Title: Operator Contact Phone: Operator Contact Phone Ext:** Operator Contact Email: Operator Type: Developer: **Developer Address:** Developer City: **Developer State:** Developer Zip: **Developer Contact: Developer Contact Title:** Constype Linear Utility Ind: Emergency Phone: **Emergency Phone Ext:**

Not reported 185704 Not reported Industrial Not reported 3 401009379 Not reported 05/09/2008 11/15/1992 Active 11/15/1992 140020 SqFt Ramona Powell **District Environmental Coordinator** 916-373-6874 Not reported repowell@ups.com United Parcel Service Oakland Hub 8400 Pardee Drive Oakland California 94621 Carlos Medina **District Plant Engineering Manager** 510-373-6874 Not reported repowell@ups.com **Private Business** Not reported Not reported Not reported California Not reported Not reported Not reported Not reported 510-453-2090 Not reported

Database(s)

EDR ID Number **EPA ID Number**

1000399430

UNITED PARCEL SERVICE (Continued)

Constype Above Ground Ind: Not reported Constype Below Ground Ind: Constype Cable Line Ind: Constype Comm Line Ind: Constype Commertial Ind: Constype Electrical Line Ind: Constype Gas Line Ind: Constype Industrial Ind: Constype Other Description: Constype Other Ind: Constype Recons Ind: Constype Residential Ind: Constype Transport Ind: Constype Utility Description: Constype Utility Ind: Constype Water Sewer Ind: Dir Discharge Uswater Ind: Ν **Receiving Water Name:** Certifier: Certifier Title: Certification Date: Primary Sic: Secondary Sic: Tertiary Sic: Facility Status: NPDES Number: Region: Agency Number: Regulatory Measure ID: Place ID: Order Number: WDID: Regulatory Measure Type: Program Type: Adoption Date Of Regulatory Measure: Effective Date Of Regulatory Measure: Termination Date Of Regulatory Measure: Expiration Date Of Regulatory Measure: Discharge Address: Discharge Name: **Discharge City:** Discharge State: Discharge Zip: Status: Status Date: **Operator Name: Operator Address:** Operator City: **Operator State:** Operator Zip: NPDES as of 03/2018: NPDES Number: Status: Agency Number: 0 Region: 3

Not reported San Louis Obispo Creek CARLOS MEDINA President, North California District 09-DEC-16 4215-Courier Services Except by Air Not reported Not reported

Not reported Not reported Not reported Not reported Not reported Not reported Not reported 3 401009379 Industrial Not reported Active 11/15/1992 United Parcel Service Oakland Hub 8400 Pardee Drive Oakland California 94621 CAS000001 Active

Database(s)

EDR ID Number EPA ID Number

UNITED PARCEL SERVICE (Continued)

Regulatory Measure ID: 185704 97-03-DWQ Order Number: Regulatory Measure Type: Enrollee Place ID: Not reported WDID: 3 401009379 Program Type: Industrial Adoption Date Of Regulatory Measure: Not reported Effective Date Of Regulatory Measure: 11/15/1992 Expiration Date Of Regulatory Measure: Not reported Termination Date Of Regulatory Measure: Not reported Discharge Name: United Parcel Service Oakland Hub **Discharge Address:** 8400 Pardee Drive **Discharge City:** Oakland **Discharge State:** California Discharge Zip: 94621 Received Date: Not reported Processed Date: Not reported Status: Not reported Status Date: Not reported Place Size: Not reported Place Size Unit: Not reported Contact: Not reported Contact Title: Not reported Contact Phone: Not reported Contact Phone Ext: Not reported Contact Email: Not reported **Operator Name:** Not reported **Operator Address:** Not reported **Operator City:** Not reported Operator State: Not reported Operator Zip: Not reported **Operator Contact:** Not reported **Operator Contact Title:** Not reported **Operator Contact Phone:** Not reported Not reported **Operator Contact Phone Ext:** Not reported Operator Contact Email: Not reported Operator Type: Developer: Not reported **Developer Address:** Not reported **Developer City:** Not reported Developer State: Not reported Developer Zip: Not reported **Developer Contact:** Not reported **Developer Contact Title:** Not reported Constype Linear Utility Ind: Not reported **Emergency Phone:** Not reported **Emergency Phone Ext:** Not reported Constype Above Ground Ind: Not reported Constype Below Ground Ind: Not reported Constype Cable Line Ind: Not reported Constype Comm Line Ind: Not reported Constype Commertial Ind: Not reported Not reported Constype Electrical Line Ind: Constype Gas Line Ind: Not reported Constype Industrial Ind: Not reported Constype Other Description: Not reported Constype Other Ind: Not reported

Database(s)

EDR ID Number EPA ID Number

UNITED PARCEL SERVICE (Continued)

Constype Recons Ind: Not reported Constype Residential Ind: Not reported Constype Transport Ind: Not reported Constype Utility Description: Not reported Constype Utility Ind: Not reported Constype Water Sewer Ind: Not reported Not reported Dir Discharge Uswater Ind: Receiving Water Name: Not reported Certifier: Not reported Certifier Title: Not reported Certification Date: Not reported Not reported Primary Sic: Secondary Sic: Not reported Tertiary Sic: Not reported NPDES Number: Not reported Not reported Status: Agency Number: Not reported Region: 3 Regulatory Measure ID: 185704 Order Number: Not reported Regulatory Measure Type: Industrial Place ID: Not reported WDID: 3 401009379 Program Type: Not reported Adoption Date Of Regulatory Measure: Not reported Effective Date Of Regulatory Measure: Not reported Expiration Date Of Regulatory Measure: Not reported Termination Date Of Regulatory Measure: Not reported Discharge Name: Not reported Discharge Address: Not reported **Discharge City:** Not reported **Discharge State:** Not reported Discharge Zip: Not reported 05/09/2008 Received Date: Processed Date: 11/15/1992 Status: Active Status Date: 11/15/1992 Place Size: 140020 Place Size Unit: SqFt Contact: Ramona Powell Contact Title: District Environmental Coordinator Contact Phone: 916-373-6874 Contact Phone Ext: Not reported Contact Email: repowell@ups.com United Parcel Service Oakland Hub **Operator Name:** Operator Address: 8400 Pardee Drive **Operator City:** Oakland **Operator State:** California Operator Zip: 94621 **Operator Contact:** Carlos Medina **Operator Contact Title: District Plant Engineering Manager Operator Contact Phone:** 510-373-6874 **Operator Contact Phone Ext:** Not reported repowell@ups.com **Operator Contact Email:** Operator Type: Private Business Developer: Not reported

Database(s)

EDR ID Number EPA ID Number

UNITED PARCEL SERVICE (Continued)

Developer Address: Not reported **Developer City:** Not reported Developer State: California Developer Zip: Not reported **Developer Contact:** Not reported **Developer Contact Title:** Not reported Constype Linear Utility Ind: Not reported **Emergency Phone:** 510-453-2090 Emergency Phone Ext: Not reported Constype Above Ground Ind: Not reported Constype Below Ground Ind: Not reported Constype Cable Line Ind: Not reported Constype Comm Line Ind: Not reported Constype Commertial Ind: Not reported Constype Electrical Line Ind: Not reported Constype Gas Line Ind: Not reported Constype Industrial Ind: Not reported Constype Other Description: Not reported Constype Other Ind: Not reported Constype Recons Ind: Not reported Constype Residential Ind: Not reported Constype Transport Ind: Not reported Constype Utility Description: Not reported Constype Utility Ind: Not reported Constype Water Sewer Ind: Not reported Dir Discharge Uswater Ind: Ν **Receiving Water Name:** San Louis Obispo Creek Certifier: CARLOS MEDINA Certifier Title: President, North California District Certification Date: 09-DEC-16 Primary Sic: 4215-Courier Services Except by Air Secondary Sic: Not reported Tertiary Sic: Not reported WDS: Central Coastal 401009379 Facility ID: Facility Type: Industrial - Facility that treats and/or disposes of liquid or semisolid wastes from any servicing, producing, manufacturing or processing operation of whatever nature, including mining, gravel washing, geothermal operations, air conditioning, ship building and repairing, oil production, storage and disposal operations, water pumping. Facility Status: Active - Any facility with a continuous or seasonal discharge that is under Waste Discharge Requirements. NPDES Number: CAS000001 The 1st 2 characters designate the state. The remaining 7 are assigned by the Regional Board Subregion: 3 Facility Telephone: 8055447184 Facility Contact: MANAGER CENTER UNITED PARCEL SER Agency Name: Agency Address: 1201 W Olympic Blvd Agency City, St, Zip: Los Angeles 900153905 Agency Contact: MANAGER DISTRICT Agency Telephone: 2136121890 Agency Type: Private SIC Code: 0

Database(s)

EDR ID Number EPA ID Number

UNITED PARCEL SERVICE	(Continued)	100
SIC Code 2:	Not reported	
Primary Waste Type:	Not reported	
Primary Waste:	Not reported	
Waste Type2:	Not reported	
Waste Typez: Waste2:	Not reported	
Primary Waste Type:	Not reported	
Secondary Waste:	Not reported	
Secondary Waste Type	•	
Design Flow:	0	
Baseline Flow:	0	
Reclamation:	Not reported	
POTW:	Not reported	
Treat To Water:	Minor Threat to Water Quality. A violation of a regional board order	
Treat TO Water.	should cause a relatively minor impairment of beneficial uses compared	
	to a major or minor threat. Not: All nurds without a TTWQ will be	
	considered a minor threat to water quality unless coded at a higher	
	Level. A Zero (0) may be used to code those NURDS that are found to	
	represent no threat to water quality.	
Complexity:	Category C - Facilities having no waste treatment systems, such as	
Complexity.	cooling water dischargers or thosewho must comply through best	
	management practices, facilities with passive waste treatment and	
	disposal systems, such as septic systems with subsurface disposal, or	
	dischargers having waste storage systems with land disposal such as	
	dairy waste ponds.	
CERS HAZ WASTE:		
Site ID:	79285	
CERS ID:	10416094	
CERS Description:	Hazardous Waste Generator	
Violations:		
Site ID:	79285	
Site Name:	UPS - San Luis Obispo	
Violation Date:	03-10-2017	
Citation:	HSC 6.7 25290.1(c), 25290.2(c), 25291(a)(2), 25292(e) - California	
	Health and Safety Code, Chapter 6.7, Section(s) 25290.1(c),	
	25290.2(c), 25291(a)(2), 25292(e)	
Violation Description:	Failure to maintain secondary containment (e.g. failure of secondary	/
•	containment testing).	
Violation Notes:	Returned to compliance on 04/18/2017.	
Violation Division:	San Luis Obispo County Environmental Health	
Violation Program:	UST	
Violation Source:	CERS	
Evaluation:		
Evaluation. Eval General Type:	Other/Unknown	
Eval Date:	03-10-2017	
Violations Found:	Yes	
Eval Type: Eval Notes:	Other, not routine, done by local agency Diesel product line secondary containment penetration boot failed in	
Eval Notes.		
	turbine sump. Equipment to be removed, replaced, and re-tested with	unin
Eval Division:	30 days of today's date (4/10/2017). All else ok. San Luis Obispo County Environmental Health	
Eval Program:	UST	
Eval Program. Eval Source:	CERS	
Lvai Source.		
Eval General Type:	Other/Unknown	

EDR ID Number Database(s) EPA ID Number

UNITED PARCEL SERVICE (Continued)

TED PARCEL SERVICE (Co	ntinued) 1000399
Eval Date: Violations Found: Eval Type: Eval Notes:	03-10-2017 Yes Other, not routine, done by local agency SB 989 Testing of secondary testing systems - only problem was failed penetration boot in turbine sump which will be repaired and re-tested within 30 days of today's date. All else ok.
Eval Division:	San Luis Obispo County Environmental Health
Eval Program:	UST
Eval Source:	CERS
Eval General Type: Eval Date: Violations Found: Eval Type: Eval Notes:	Other/Unknown 03-21-2014 No Other, not routine, done by local agency Tri-ennial SB 989 Testing of UST secondary containment systems - all systems tested passed. Facility in full compliance and next scheduled testing will be completeed on or before 3/21/2017.
Eval Division:	San Luis Obispo County Environmental Health
Eval Program:	UST
Eval Source:	CERS
Eval General Type: Eval Date: Violations Found: Eval Type: Eval Notes: Eval Division:	Other/Unknown 04-18-2017 No Other, not routine, done by local agency Penetration boot for diesel product piping was removed and replaced. Subsequent test passed and facility now back in full compliance. San Luis Obispo County Environmental Health
Eval Program:	UST
Eval Source:	CERS
Eval General Type:	Compliance Evaluation Inspection
Eval Date:	09-15-2017
Violations Found:	No
Eval Type:	Routine done by local agency
Eval Notes:	Not reported
Eval Division:	San Luis Obispo County Environmental Health
Eval Program:	HW
Eval Source:	CERS
Eval General Type:	Compliance Evaluation Inspection
Eval Date:	09-15-2017
Violations Found:	No
Eval Type:	Routine done by local agency
Eval Notes:	Not reported
Eval Division:	San Luis Obispo County Environmental Health
Eval Program:	UST
Eval Source:	CERS
Eval General Type: Eval Date: Violations Found: Eval Type: Eval Notes:	Compliance Evaluation Inspection 09-15-2017 No Routine done by local agency On site for annual Monitoring system certification - all tests passed, no problems. HMBP has been updated and submitted on line. Good employee training program with proper documentation. Hazardous waste properly managed and good waste disposal records. No violations noted.

Database(s)

EDR ID Number EPA ID Number

UNITED PARCEL SERVICE (Continued)

TED PARCEL SERVICE (Continued) 1000399430			
Eval Division: Eval Program:	San Luis Obispo County Environmental Health HMRRP		
Eval Source:	CERS		
Eval General Type:	Compliance Evaluation Inspection		
Eval Date: Violations Found:	09-16-2016 No		
Eval Type:	Routine done by local agency		
Eval Notes:	Hazardous Materials Business Plan has been updated and submitted electronically via CERS database. Facility in full compliance with requirements to report hazardous materials chemical inventory, provide employee training, and implement an emergency response plan. No violations noted during facility inspection.		
Eval Division:	San Luis Obispo County Environmental Health		
Eval Program: Eval Source:	HMRRP CERS		
Eval General Type: Eval Date:	Compliance Evaluation Inspection 09-16-2016		
Violations Found:	No		
Eval Type: Eval Notes:	Routine done by local agency Hazardous Waste properly managed - drums securely closed, labels properly completed, waste disposal records in good order. No violations notoed.		
Eval Division:	San Luis Obispo County Environmental Health		
Eval Program: Eval Source:	HW CERS		
Eval General Type:	Compliance Evaluation Inspection		
Eval Date: Violations Found:	09-16-2016 No		
Eval Type:	Routine done by local agency		
Eval Notes:	On site to witness annual Underground Storage Tank (Diesel) Monitoring System Certification. All tests of leak detection equipment performed properly, along with Emergency Shut Off switch. Designated Operator paperwork in good order. No violations noted during inspection/testing.		
Eval Division:	San Luis Obispo County Environmental Health		
Eval Program: Eval Source:	UST CERS		
Eval General Type: Eval Date:	Compliance Evaluation Inspection 10-01-2014		
Violations Found:	No		
Eval Type: Eval Notes:	Routine done by local agency Not reported		
Eval Division:	San Luis Obispo County Environmental Health		
Eval Program: Eval Source:	UST CERS		
Eval General Type: Eval Date:	Compliance Evaluation Inspection 10-01-2014		
Violations Found:	No		
Eval Type:	Routine done by local agency		
Eval Notes:	Annual inspection, hazwaste properly stored, labeled, and managed. No violations noted.		
Eval Division:	San Luis Obispo County Environmental Health		

Database(s)

EDR ID Number EPA ID Number

UNITED PARCEL SERVICE (Continued)

TED TARGEL SERVICE (Continue	su) 10
Eval Program:	HW
Eval Source:	CERS
Eval General Type:	Compliance Evaluation Inspection
Eval Date:	10-01-2014
Violations Found:	No
Eval Type:	Routine done by local agency
Eval Notes:	HMBP has been updatged and submitted to CERS web page. Annual
	monitoring certification successful.
Eval Division:	San Luis Obispo County Environmental Health
Eval Program:	HMRRP
Eval Source:	CERS
Eval General Type:	Compliance Evaluation Inspection
Eval Date:	10-01-2015
Violations Found:	No
Eval Type:	Routine done by local agency
Eval Notes:	Hazardous Materials Business Plan has been updated and submitted
	electronically via CERS for 2015. No violations noted.
Eval Division:	San Luis Obispo County Environmental Health
Eval Program:	HMRRP
Eval Source:	CERS
Eval General Type:	Compliance Evaluation Inspection
Eval Date:	10-01-2015
Violations Found:	No
Eval Type:	Routine done by local agency
Eval Notes:	Hazardous waste drums are all securely closed and properly labeled.
	Good record keeping for hazwaste disposal.
Eval Division:	San Luis Obispo County Environmental Health
Eval Program:	HW
Eval Source:	CERS
Eval General Type:	Compliance Evaluation Inspection
Eval Date:	10-01-2015
Violations Found:	No
Eval Type:	Routine done by local agency
Eval Notes:	On site to witness annual monitoring system certification for one
	diesel fuel tank. All tests successful, no problems noted. Designated
	Operator inspections properly logged and documented. No violations
	noted.
Eval Division:	San Luis Obispo County Environmental Health
Eval Program:	UST
Eval Source:	CERS
Eval General Type:	Compliance Evaluation Inspection
Eval Date:	10-11-2013
Violations Found:	No
Eval Type:	Routine done by local agency
Eval Notes:	Annual inspection, all ok.
Eval Division:	San Luis Obispo County Environmental Health
Eval Program:	HW
Eval Source:	CERS
Eval General Type:	Compliance Evaluation Inspection
Eval Date:	10-11-2013
Violations Found:	No

Database(s)

EDR ID Number EPA ID Number

UNITED PARCEL SERVICE (Continued)

1000399430

Eval Type: Routine done by local agency Eval Notes: Annual Monitor Certification, all ok. Eval Division: San Luis Obispo County Environmental Health Eval Program: UST **Eval Source:** CERS Eval General Type: **Compliance Evaluation Inspection** Eval Date: 10-11-2013 Violations Found: No Eval Type: Routine done by local agency Eval Notes: Business Plan needs to be updated to reflect changes in Management. All else ok. Eval Division: San Luis Obispo County Environmental Health Eval Program: HMRRP Eval Source: CERS Coordinates: Site ID: 79285 Facility Name: UPS - San Luis Obispo Env Int Type Code: HWG Program ID: 10416094 Coord Name: Not reported Ref Point Type Desc: Center of a facility or station. Latitude: 35.254490 Longitude: -120.642430 Affiliation: Affiliation Type Desc: **CUPA** District Entity Name: SLO County Env Health Entity Title: Not reported Affiliation Address: 2156 Sierra Way San Luis Obispo Affiliation City: Affiliation State: CA Affiliation Country: Not reported Affiliation Zip: 93406 Affiliation Phone: (805) 781-5544 Affiliation Type Desc: **Document Preparer** Entity Name: Alvin Solis Entity Title: Not reported Affiliation Address: Not reported Affiliation City: Not reported Not reported Affiliation State: Affiliation Country: Not reported Affiliation Zip: Not reported Affiliation Phone: Not reported Affiliation Type Desc: **Environmental Contact** Entity Name: Ramona E. Powell Entity Title: Not reported Affiliation Address: 8400 Pardee Drive Affiliation City: Oakland Affiliation State: CA Affiliation Country: Not reported Affiliation Zip: 94621 Affiliation Phone: (510) 453-2090

Database(s)

EDR ID Number EPA ID Number

UNITED PARCEL SERVICE (Continued)

Affiliation Type Desc: Facility Mailing Address Mailing Address Entity Name: Entity Title: Not reported Affiliation Address: 8400 Pardee Drive Affiliation City: Oakland Affiliation State: CA Affiliation Country: Not reported Affiliation Zip: 94621 Affiliation Phone: Not reported Affiliation Type Desc: **Identification Signer** Entity Name: Carlos Medina Entity Title: District Plant Engineering Manager Affiliation Address: Not reported Affiliation City: Not reported Not reported Affiliation State: Affiliation Country: Not reported Affiliation Zip: Not reported Affiliation Phone: Not reported Affiliation Type Desc: Legal Owner United Parcel Service, Inc. Entity Name: Entity Title: Not reported Affiliation Address: 55 Glenlake Parkway, NE Affiliation City: Atlanta Affiliation State: GA Affiliation Country: United States Affiliation Zip: 30328 (510) 453-2090 Affiliation Phone: Affiliation Type Desc: Operator Entity Name: United Parcel Service, Inc. Entity Title: Not reported Affiliation Address: Not reported Not reported Affiliation City: Affiliation State: Not reported Affiliation Country: Not reported Affiliation Zip: Not reported (510) 453-2090 Affiliation Phone: Parent Corporation Affiliation Type Desc: Entity Name: United Parcel Service, Inc. Entity Title: Not reported Affiliation Address: Not reported Affiliation City: Not reported Affiliation State: Not reported Affiliation Country: Not reported Affiliation Zip: Not reported Affiliation Phone: Not reported Affiliation Type Desc: Property Owner Entity Name: United Parcel Service, Inc. Entity Title: Not reported Affiliation Address: 55 Glenlake Parkway, NE Affiliation City: Atlanta Affiliation State: GA Affiliation Country: **United States**

30328

(510) 453-2090

Database(s)

EDR ID Number **EPA ID Number**

UNITED PARCEL SERVICE (Continued)

Affiliation Zip: Affiliation Phone: Affiliation Type Desc: Entity Name: Entity Title: Affiliation Address: Affiliation City: Affiliation State: Affiliation Country: Affiliation Zip: Affiliation Phone:

Affiliation Type Desc: Entity Name: Entity Title: Affiliation Address: Affiliation City: Affiliation State: Affiliation Country: Affiliation Zip: Affiliation Phone:

Affiliation Type Desc: Entity Name: Entity Title: Affiliation Address: Affiliation City: Affiliation State: Affiliation Country: Affiliation Zip: Affiliation Phone:

Affiliation Type Desc: Entity Name: Entity Title: Affiliation Address: Affiliation City: Affiliation State: Affiliation Country: Affiliation Zip: Affiliation Phone:

CIWQS:

Agency: Agency Address: Place/Project Type: SIC/NAICS: Region: Program: Regulatory Measure Status: Regulatory Measure Type: Order Number: WDID: NPDES Number: Adoption Date:

UST Permit Applicant Carlos Medina District Plant Engineering Area Manager Not reported Not reported Not reported Not reported Not reported (510) 453-2090 UST Property Owner Name United Parcel Service, Inc. Not reported 55 Glenlake Parkway, NE Atlanta GA United States 30328 (510) 453-2090

UST Tank Operator United Parcel Service, Inc. Not reported 8400 Pardee Drive Oakland CA United States 94621 (510) 453-2090

UST Tank Owner United Parcel Service, Inc. Not reported 8400 Pardee Drive Oakland CA United States 94621 (510) 453-2090

> **United Parcel Service** 3601 Sacramento Dr, San Luis Obispo, CA 93401 **Construction - Commercial** Not reported 3 CONSTW Terminated Storm water construction 2009-0009-DWQ 3 40C368870 CAS000002 Not reported

Database(s)

EDR ID Number EPA ID Number

UNITED PARCEL SERVICE (Continued)

Effective Date: 02/05/2014 02/10/2015 Termination Date: Expiration/Review Date: Not reported Design Flow: Not reported Major/Minor: Not reported Complexity: Not reported TTWQ: Not reported Enforcement Actions within 5 years: 0 Violations within 5 years: 0 Latitude: 35.25476 -120.64208 Longitude: United Parcel Service Oakland Hub Agency: Agency Address: 8400 Pardee Drive, Oakland, CA 94621 Place/Project Type: Industrial - Courier Services Except by Air SIC/NAICS: 4215 Region: 3 INDSTW Program: **Regulatory Measure Status:** Active Regulatory Measure Type: Storm water industrial 2014-0057-DWQ Order Number: WDID: 3 401009379 NPDES Number: CAS000001 Adoption Date: Not reported 11/15/1992 Effective Date: Termination Date: Not reported Expiration/Review Date: Not reported Design Flow: Not reported Major/Minor: Not reported Complexity: Not reported TTWQ: Not reported Enforcement Actions within 5 years: 0 Violations within 5 years: 0 Latitude: 35.254757 Longitude: -120.642081 CERS TANKS: Site ID: 79285 CERS ID: 10416094 Underground Storage Tank **CERS** Description: Violations: Site ID: 79285 UPS - San Luis Obispo Site Name: 03-10-2017 Violation Date: HSC 6.7 25290.1(c), 25290.2(c), 25291(a)(2), 25292(e) - California Citation: Health and Safety Code, Chapter 6.7, Section(s) 25290.1(c), 25290.2(c), 25291(a)(2), 25292(e) Violation Description: Failure to maintain secondary containment (e.g. failure of secondary containment testing). Violation Notes: Returned to compliance on 04/18/2017. Violation Division: San Luis Obispo County Environmental Health UST Violation Program: Violation Source: CERS Evaluation: Other/Unknown Eval General Type:

MAP FINDINGS

EDR ID Number Database(s) EPA ID Number

UNITED PARCEL SERVICE (Continued)

TED PARCEL SERVICE (Continue	d) 10003	99
Eval Date:	03-10-2017	
Violations Found:	Yes	
Eval Type:	Other, not routine, done by local agency	
Eval Notes:	Diesel product line secondary containment penetration boot failed in	
	turbine sump. Equipment to be removed, replaced, and re-tested within	
	30 days of today's date (4/10/2017). All else ok.	
Eval Division:	San Luis Obispo County Environmental Health	
Eval Program:	UST	
Eval Source:	CERS	
Eval General Type:	Other/Unknown	
Eval Date:	03-10-2017	
Violations Found:	Yes	
Eval Type:	Other, not routine, done by local agency	
Eval Notes:	SB 989 Testing of secondary testing systems - only problem was failed	
	penetration boot in turbine sump which will be repaired and re-tested	
	within 30 days of today's date. All else ok.	
Eval Division:	San Luis Obispo County Environmental Health	
Eval Program:	UST	
Eval Source:	CERS	
Eval General Type:	Other/Unknown	
Eval Date:	03-21-2014	
Violations Found:	No Other net reutine, done by least agonay	
Eval Type: Eval Notes:	Other, not routine, done by local agency Tri-ennial SB 989 Testing of UST secondary containment systems - all	
Eval notes.	systems tested passed. Facility in full compliance and next scheduled	
	testing will be completeed on or before 3/21/2017.	
Eval Division:	San Luis Obispo County Environmental Health	
Eval Program:	UST	
Eval Source:	CERS	
Eval General Type:	Other/Unknown	
Eval Date:	04-18-2017	
Violations Found:	No	
Eval Type:	Other, not routine, done by local agency	
Eval Notes:	Penetration boot for diesel product piping was removed and replaced. Subsequent test passed and facility now back in full compliance.	
Eval Division:	San Luis Obispo County Environmental Health	
Eval Program:	UST	
Eval Source:	CERS	
Eval General Type:	Compliance Evaluation Inspection	
Eval Date:	09-15-2017	
Violations Found:	No	
Eval Type:	Routine done by local agency	
Eval Notes:	Not reported	
Eval Division:	San Luis Obispo County Environmental Health	
Eval Program:	HW	
Eval Source:	CERS	
Eval General Type:	Compliance Evaluation Inspection	
Eval Date:	09-15-2017	
Violations Found:	No	
Eval Type:	Routine done by local agency	
Eval Notes:	Not reported	
Eval Division:	San Luis Obispo County Environmental Health	

Database(s)

EDR ID Number EPA ID Number

UNITED PARCEL SERVICE	(Continued) 100039
Eval Program:	UST
Eval Source:	CERS
Eval General Type:	Compliance Evaluation Inspection
Eval Date:	09-15-2017
Violations Found:	No
Eval Type:	Routine done by local agency
Eval Notes:	On site for annual Monitoring system certification - all tests passed,
	no problems. HMBP has been updated and submitted on line. Good employee training program with proper documentation. Hazardous waste properly managed and good waste disposal records. No violations noted.
Eval Division:	San Luis Obispo County Environmental Health
Eval Program:	HMRRP
Eval Fogram. Eval Source:	CERS
Eval General Type:	Compliance Evaluation Inspection
Eval Date:	09-16-2016
Violations Found:	No
Eval Type:	Routine done by local agency
Eval Notes:	Hazardous Materials Business Plan has been updated and submitted electronically via CERS database. Facillity in full compliance with requirements to report hazardous materials chemical inventory, provide employee training, and implement an emergency response plan. No violations noted during facility inspection.
Eval Division:	San Luis Obispo County Environmental Health
Eval Program:	HMRRP
Eval Source:	CERS
	01.0
Eval General Type:	Compliance Evaluation Inspection
Eval Date:	09-16-2016
Violations Found:	No
Eval Type:	Routine done by local agency
Eval Notes:	Hazardous Waste properly managed - drums securely closed, labels
	properly completed, waste disposal records in good order. No violations notoed.
Eval Division:	San Luis Obispo County Environmental Health
Eval Program:	HW
Eval Source:	CERS
	OEKO
Eval General Type:	Compliance Evaluation Inspection
Eval Date:	09-16-2016
Violations Found:	No
Eval Type:	Routine done by local agency
Eval Notes:	On site to witness annual Underground Storage Tank (Diesel) Monitoring
	System Certification. All tests of leak detection equipment performed
	properly, along with Emergency Shut Off switch. Designated Operator
	paperwork in good order. No violations noted during
	inspection/testing.
Eval Division:	San Luis Obispo County Environmental Health
Eval Program:	UST
Eval Source:	CERS
Eval General Type:	Compliance Evaluation Inspection
Eval General Type:	
Eval Date: Violations Found:	10-01-2014 No
Eval Type:	Routine done by local agency
Eval Notes:	Not reported

Database(s)

EDR ID Number EPA ID Number

UNITED PARCEL SERVICE (Continued)

TED PARCEL SERVICE (Continue	d)	1000
Eval Division:	San Luis Obispo County Environmental Health	
Eval Program:	UST	
Eval Source:	CERS	
Eval Source.	CERG	
Eval General Type:	Compliance Evaluation Inspection	
Eval Date:	10-01-2014	
Violations Found:	No	
Eval Type:	Routine done by local agency	
Eval Notes:	Annual inspection, hazwaste properly stored, labeled, and managed	
Eval Notes.	violations noted.	1. 110
Eval Division:	San Luis Obispo County Environmental Health	
Eval Program:	HW	
Eval Source:	CERS	
Eval General Type:	Compliance Evaluation Inspection	
Eval Date:	10-01-2014	
Violations Found:	No	
Eval Type:	Routine done by local agency	
Eval Notes:	HMBP has been updatged and submitted to CERS web page. Annu	ıal
	monitoring certification successful.	
Eval Division:	San Luis Obispo County Environmental Health	
Eval Program:	HMRRP	
Eval Source:	CERS	
Eval General Type:	Compliance Evaluation Inspection	
Eval Date:	10-01-2015	
Violations Found:	No	
Eval Type:	Routine done by local agency	
Eval Notes:	Hazardous Materials Business Plan has been updated and submitte	ЭQ
	electronically via CERS for 2015. No violations noted.	
Eval Division:	San Luis Obispo County Environmental Health	
Eval Program:	HMRRP	
Eval Source:	CERS	
Eval General Type:	Compliance Evaluation Inspection	
Eval Date:	10-01-2015	
Violations Found:	No	
Eval Type:	Routine done by local agency	
Eval Notes:	Hazardous waste drums are all securely closed and properly labele	Ч
Eval holes.	Good record keeping for hazwaste disposal.	u.
Eval Division:	San Luis Obispo County Environmental Health	
Eval Program:	HW	
Eval Source:	CERS	
Eval General Type:	Compliance Evaluation Inspection	
Eval Date:	10-01-2015	
Violations Found:	No	
Eval Type:	Routine done by local agency	
Eval Notes:	On site to witness annual monitoring system certification for one	
	diesel fuel tank. All tests successful, no problems noted. Designated	t
	Operator inspections properly logged and documented. No violation	
	noted.	- -
Eval Division:	San Luis Obispo County Environmental Health	
Eval Program:	UST	
Eval Source:	CERS	
Eval General Type:	Compliance Evaluation Inspection	

Database(s)

EDR ID Number EPA ID Number

UNITED PARCEL SERVICE (Continued)

INITED PARCEL SERVICE (Co	ntinued) 10
Eval Date:	10-11-2013
Violations Found:	No
Eval Type:	Routine done by local agency
Eval Notes:	Annual inspection, all ok.
Eval Division:	San Luis Obispo County Environmental Health
Eval Program:	HW
Eval Source:	CERS
Eval General Type:	Compliance Evaluation Inspection
Eval Date:	10-11-2013
Violations Found:	No
Eval Type:	Routine done by local agency
Eval Notes:	Annual Monitor Certification, all ok.
Eval Division:	San Luis Obispo County Environmental Health
Eval Program:	UST
Eval Source:	CERS
Eval General Type:	Compliance Evaluation Inspection
Eval Date:	10-11-2013
Violations Found:	No
Eval Type:	Routine done by local agency
Eval Notes:	Business Plan needs to be updated to reflect changes in Management.
	All else ok.
Eval Division:	San Luis Obispo County Environmental Health
Eval Program:	HMRRP
Eval Source:	CERS
Coordinates:	
Site ID:	79285
Facility Name:	UPS - San Luis Obispo
Env Int Type Code:	HWG
Program ID:	10416094
Coord Name:	Not reported
Ref Point Type Desc:	Center of a facility or station.
Latitude:	35.254490
Longitude:	-120.642430
Affiliation:	
Affiliation Type Desc:	CUPA District
Entity Name:	SLO County Env Health
Entity Title:	Not reported
Affiliation Address:	2156 Sierra Way
Affiliation City:	San Luis Obispo
Affiliation State:	CA
Affiliation Country:	Not reported
Affiliation Zip:	93406
Affiliation Phone:	(805) 781-5544
Affiliation Type Desc:	Document Preparer
Entity Name:	Alvin Solis
Entity Title:	Not reported
Affiliation Address:	Not reported
Affiliation City:	Not reported
Affiliation State:	Not reported
Affiliation Country:	Not reported
Affiliation Zip:	Not reported

Database(s)

EDR ID Number EPA ID Number

UNITED PARCEL SERVICE (Continued)

Affiliation Phone: Affiliation Type Desc: Entity Name: Entity Title: Affiliation Address: Affiliation City: Affiliation State: Affiliation Country: Affiliation Zip: Affiliation Phone:

Affiliation Type Desc: Entity Name: Entity Title: Affiliation Address: Affiliation City: Affiliation State: Affiliation Country: Affiliation Zip: Affiliation Phone:

Affiliation Type Desc: Entity Name: Entity Title: Affiliation Address: Affiliation City: Affiliation State: Affiliation Country: Affiliation Zip: Affiliation Phone:

Affiliation Type Desc: Entity Name: Entity Title: Affiliation Address: Affiliation City: Affiliation State: Affiliation Country: Affiliation Zip: Affiliation Phone:

Affiliation Type Desc: Entity Name: Entity Title: Affiliation Address: Affiliation City: Affiliation State: Affiliation Country: Affiliation Zip: Affiliation Phone:

Affiliation Type Desc: Entity Name: Entity Title: Affiliation Address: Affiliation City: Environmental Contact Ramona E. Powell Not reported 8400 Pardee Drive Oakland CA Not reported 94621 (510) 453-2090

Not reported

Facility Mailing Address Mailing Address Not reported 8400 Pardee Drive Oakland CA Not reported 94621 Not reported

Identification Signer Carlos Medina District Plant Engineering Manager Not reported Not reported Not reported Not reported Not reported Not reported Not reported

Legal Owner United Parcel Service, Inc. Not reported 55 Glenlake Parkway, NE Atlanta GA United States 30328 (510) 453-2090

Operator United Parcel Service, Inc. Not reported Not reported Not reported Not reported Not reported Not reported (510) 453-2090

Parent Corporation United Parcel Service, Inc. Not reported Not reported Not reported

Database(s)

EDR ID Number EPA ID Number

UNITED PARCEL SERVICE (Continued)

Affiliation State: Not reported Affiliation Country: Not reported Affiliation Zip: Not reported Affiliation Phone: Not reported Affiliation Type Desc: Property Owner United Parcel Service, Inc. Entity Name: Entity Title: Not reported Affiliation Address: 55 Glenlake Parkway, NE Affiliation City: Atlanta Affiliation State: GA Affiliation Country: United States Affiliation Zip: 30328 Affiliation Phone: (510) 453-2090 Affiliation Type Desc: **UST Permit Applicant** Entity Name: Carlos Medina Entity Title: District Plant Engineering Area Manager Affiliation Address: Not reported Affiliation City: Not reported Affiliation State: Not reported Affiliation Country: Not reported Affiliation Zip: Not reported Affiliation Phone: (510) 453-2090 Affiliation Type Desc: UST Property Owner Name United Parcel Service, Inc. Entity Name: Entity Title: Not reported Affiliation Address: 55 Glenlake Parkway, NE Affiliation City: Atlanta Affiliation State: GA Affiliation Country: United States Affiliation Zip: 30328 Affiliation Phone: (510) 453-2090 UST Tank Operator Affiliation Type Desc: Entity Name: United Parcel Service, Inc. Entity Title: Not reported Affiliation Address: 8400 Pardee Drive Affiliation City: Oakland Affiliation State: CA Affiliation Country: United States Affiliation Zip: 94621 (510) 453-2090 Affiliation Phone: UST Tank Owner Affiliation Type Desc: Entity Name: United Parcel Service, Inc. Entity Title: Not reported Affiliation Address: 8400 Pardee Drive Affiliation City: Oakland Affiliation State: CA United States Affiliation Country: Affiliation Zip: 94621 Affiliation Phone: (510) 453-2090

Database(s)

EDR ID Number EPA ID Number

UNITED PARCEL SERVICE (Continued)

1000399430

CERS TANKS: Site ID: 79285 CERS ID: 10416094 **CERS** Description: **Chemical Storage Facilities** Violations: Site ID: 79285 Site Name: UPS - San Luis Obispo 03-10-2017 Violation Date: Citation: HSC 6.7 25290.1(c), 25290.2(c), 25291(a)(2), 25292(e) - California Health and Safety Code, Chapter 6.7, Section(s) 25290.1(c), 25290.2(c), 25291(a)(2), 25292(e) Violation Description: Failure to maintain secondary containment (e.g. failure of secondary containment testing). Violation Notes: Returned to compliance on 04/18/2017. Violation Division: San Luis Obispo County Environmental Health Violation Program: UST Violation Source: CERS Evaluation: Other/Unknown Eval General Type: Eval Date: 03-10-2017 Violations Found: Yes Eval Type: Other, not routine, done by local agency Eval Notes: Diesel product line secondary containment penetration boot failed in turbine sump. Equipment to be removed, replaced, and re-tested within 30 days of today's date (4/10/2017). All else ok. Eval Division: San Luis Obispo County Environmental Health Eval Program: UST Eval Source: CERS Eval General Type: Other/Unknown Eval Date: 03-10-2017 Violations Found: Yes Other, not routine, done by local agency Eval Type: Eval Notes: SB 989 Testing of secondary testing systems - only problem was failed penetration boot in turbine sump which will be repaired and re-tested within 30 days of today's date. All else ok. San Luis Obispo County Environmental Health Eval Division: Eval Program: UST CERS Eval Source: Eval General Type: Other/Unknown Eval Date: 03-21-2014 Violations Found: No Eval Type: Other, not routine, done by local agency **Eval Notes:** Tri-ennial SB 989 Testing of UST secondary containment systems - all systems tested passed. Facility in full compliance and next scheduled testing will be completeed on or before 3/21/2017. Eval Division: San Luis Obispo County Environmental Health Eval Program: UST Eval Source: CERS Other/Unknown Eval General Type: Eval Date: 04-18-2017 Violations Found: No Eval Type: Other, not routine, done by local agency

EDR ID Number Database(s) EPA ID Number

UNITED PARCEL SERVICE (Continued)

TED PARCEL SERVICE (Continue	a) 10003
Eval Notes:	Penetration boot for diesel product piping was removed and replaced.
	Subsequent test passed and facility now back in full compliance.
Eval Division:	San Luis Obispo County Environmental Health
Eval Program:	UST
Eval Source:	CERS
Eval General Type:	Compliance Evaluation Inspection
Eval Date:	09-15-2017
Violations Found:	No
Eval Type:	Routine done by local agency
Eval Notes:	Not reported
Eval Division:	San Luis Obispo County Environmental Health
Eval Program:	HW
Eval Source:	CERS
Eval General Type:	Compliance Evaluation Inspection
Eval Date:	09-15-2017
Violations Found:	No Deuties des la standard de
Eval Type:	Routine done by local agency
Eval Notes:	Not reported
Eval Division:	San Luis Obispo County Environmental Health
Eval Program:	UST
Eval Source:	CERS
Eval General Type:	Compliance Evaluation Inspection
Eval Date:	09-15-2017
Violations Found:	No
Eval Type:	Routine done by local agency
Eval Notes:	On site for annual Monitoring system certification - all tests passed, no problems. HMBP has been updated and submitted on line. Good employee training program with proper documentation. Hazardous waste properly managed and good waste disposal records. No violations noted.
Eval Division:	San Luis Obispo County Environmental Health
Eval Program:	HMRRP
Eval Source:	CERS
Eval General Type:	Compliance Evaluation Inspection
Eval Date:	09-16-2016
Violations Found:	No
Eval Type:	Routine done by local agency
Eval Notes:	Hazardous Materials Business Plan has been updated and submitted electronically via CERS database. Facillity in full compliance with requirements to report hazardous materials chemical inventory, provide employee training, and implement an emergency response plan. No
Eval Division:	violations noted during facility inspection. San Luis Obispo County Environmental Health
Eval Program:	HMRRP
Eval Source:	CERS
Eval Source.	
Eval General Type:	Compliance Evaluation Inspection
Eval Date:	09-16-2016
Violations Found:	No
Eval Type:	Routine done by local agency
Eval Notes:	Hazardous Waste properly managed - drums securely closed, labels properly completed, waste disposal records in good order. No
	violations notoed.
Eval Division:	San Luis Obispo County Environmental Health

Database(s)

EDR ID Number EPA ID Number

UNITED PARCEL SERVICE (C	ontinued) 10003
Eval Program:	HW
Eval Source:	CERS
Eval General Type:	Compliance Evaluation Inspection
Eval Date:	09-16-2016
Violations Found:	No
Eval Type: Eval Notes:	Routine done by local agency
Eval Noles.	On site to witness annual Underground Storage Tank (Diesel) Monitoring System Certification. All tests of leak detection equipment performed properly, along with Emergency Shut Off switch. Designated Operator paperwork in good order. No violations noted during inspection/testing.
Eval Division:	San Luis Obispo County Environmental Health
	UST
Eval Program: Eval Source:	CERS
Eval Source.	CERS
Eval General Type:	Compliance Evaluation Inspection
Eval Date:	10-01-2014
Violations Found:	No
Eval Type:	Routine done by local agency
Eval Notes:	Not reported
Eval Division:	San Luis Obispo County Environmental Health
Eval Program:	UST
Eval Source:	CERS
Eval General Type:	Compliance Evaluation Inspection
Eval Date:	10-01-2014
Violations Found:	No
Eval Type:	Routine done by local agency
Eval Notes:	Annual inspection, hazwaste properly stored, labeled, and managed. No violations noted.
Eval Division:	San Luis Obispo County Environmental Health
Eval Program:	HW
Eval Source:	CERS
Eval General Type:	Compliance Evaluation Inspection
Eval Date:	10-01-2014
Violations Found:	No
Eval Type:	Routine done by local agency
Eval Notes:	HMBP has been updatged and submitted to CERS web page. Annual monitoring certification successful.
Eval Division:	San Luis Obispo County Environmental Health
Eval Program:	HMRRP
Eval Source:	CERS
Eval General Type:	Compliance Evaluation Inspection
Eval Date:	10-01-2015
Violations Found:	No
Eval Type:	Routine done by local agency
Eval Notes:	Hazardous Materials Business Plan has been updated and submitted electronically via CERS for 2015. No violations noted.
Eval Division:	San Luis Obispo County Environmental Health
Eval Program:	HMRRP
Eval Source:	CERS
Eval General Type:	Compliance Evaluation Inspection
Eval Date:	10-01-2015

EDR ID Number Database(s) EPA ID Number

UNITED PARCEL SERVICE (Continued)

JN	ITED PARCEL SERVICE (Cont	inued) 1000
	Violations Found:	No
	Eval Type:	Routine done by local agency
	Eval Notes:	Hazardous waste drums are all securely closed and properly labeled. Good record keeping for hazwaste disposal.
	Eval Division:	San Luis Obispo County Environmental Health
	Eval Program:	HW
	Eval Source:	CERS
	Eval General Type:	Compliance Evaluation Inspection
	Eval Date:	10-01-2015
	Violations Found:	No
	Eval Type: Eval Notes:	Routine done by local agency On site to witness annual monitoring system certification for one diesel fuel tank. All tests successful, no problems noted. Designated Operator inspections properly logged and documented. No violations
		noted.
	Eval Division:	San Luis Obispo County Environmental Health
	Eval Program:	UST
	Eval Source:	CERS
	Eval General Type:	Compliance Evaluation Inspection
	Eval Date:	10-11-2013
	Violations Found:	No
	Eval Type:	Routine done by local agency
	Eval Notes:	Annual inspection, all ok.
	Eval Division:	San Luis Obispo County Environmental Health
	Eval Program:	HW
	Eval Source:	CERS
	Eval General Type:	Compliance Evaluation Inspection
	Eval Date:	10-11-2013
	Violations Found:	No
	Eval Type:	Routine done by local agency
	Eval Notes:	Annual Monitor Certification, all ok.
	Eval Division:	San Luis Obispo County Environmental Health
	Eval Program:	UST
	Eval Source:	CERS
	Eval General Type: Eval Date:	Compliance Evaluation Inspection 10-11-2013
	Violations Found:	No
	Eval Type:	Routine done by local agency
	Eval Notes:	Business Plan needs to be updated to reflect changes in Management.
	Eval Division:	All else ok. San Luis Obispo County Environmental Health
	Eval Program:	HMRRP
	Eval Source:	CERS
(Coordinates: Site ID:	70285
		79285 LIPS San Luis Obiena
	Facility Name:	UPS - San Luis Obispo HWG
	Env Int Type Code: Program ID:	10416094
	Coord Name:	
		Not reported
	Ref Point Type Desc: Latitude:	Center of a facility or station. 35.254490
	Longitude:	-120.642430
	Longitude.	

Database(s)

EDR ID Number EPA ID Number

UNITED PARCEL SERVICE (Continued)

Affiliation: Affiliation Type Desc: **CUPA** District Entity Name: SLO County Env Health Entity Title: Not reported Affiliation Address: 2156 Sierra Way Affiliation City: San Luis Obispo Affiliation State: CA Affiliation Country: Not reported Affiliation Zip: 93406 Affiliation Phone: (805) 781-5544 Affiliation Type Desc: **Document Preparer** Entity Name: Alvin Solis Entity Title: Not reported Not reported Affiliation Address: Affiliation City: Not reported Affiliation State: Not reported Affiliation Country: Not reported Affiliation Zip: Not reported Affiliation Phone: Not reported Affiliation Type Desc: **Environmental Contact** Entity Name: Ramona E. Powell Entity Title: Not reported Affiliation Address: 8400 Pardee Drive Affiliation City: Oakland Affiliation State: CA Affiliation Country: Not reported Affiliation Zip: 94621 (510) 453-2090 Affiliation Phone: Affiliation Type Desc: Facility Mailing Address Entity Name: Mailing Address Entity Title: Not reported Affiliation Address: 8400 Pardee Drive Affiliation City: Oakland Affiliation State: CA Affiliation Country: Not reported Affiliation Zip: 94621 Affiliation Phone: Not reported Affiliation Type Desc: Identification Signer Entity Name: Carlos Medina Entity Title: **District Plant Engineering Manager** Affiliation Address: Not reported Affiliation City: Not reported Affiliation State: Not reported Affiliation Country: Not reported Not reported Affiliation Zip: Affiliation Phone: Not reported Affiliation Type Desc: Legal Owner United Parcel Service, Inc. Entity Name: Entity Title: Not reported Affiliation Address: 55 Glenlake Parkway, NE Affiliation City: Atlanta Affiliation State: GA

Database(s)

EDR ID Number EPA ID Number

UNITED PARCEL SERVICE (Continued)

Affiliation Country: United States Affiliation Zip: 30328 Affiliation Phone: (510) 453-2090 Affiliation Type Desc: Operator United Parcel Service, Inc. Entity Name: Entity Title: Not reported Affiliation Address: Not reported Affiliation City: Not reported Affiliation State: Not reported Not reported Affiliation Country: Not reported Affiliation Zip: Affiliation Phone: (510) 453-2090 Parent Corporation Affiliation Type Desc: Entity Name: United Parcel Service, Inc. Entity Title: Not reported Affiliation Address: Not reported Affiliation City: Not reported Affiliation State: Not reported Affiliation Country: Not reported Affiliation Zip: Not reported Affiliation Phone: Not reported Property Owner Affiliation Type Desc: United Parcel Service, Inc. Entity Name: Entity Title: Not reported Affiliation Address: 55 Glenlake Parkway, NE Affiliation City: Atlanta Affiliation State: GA Affiliation Country: United States Affiliation Zip: 30328 Affiliation Phone: (510) 453-2090 Affiliation Type Desc: **UST Permit Applicant** Entity Name: Carlos Medina Entity Title: District Plant Engineering Area Manager Affiliation Address: Not reported Affiliation City: Not reported Affiliation State: Not reported Affiliation Country: Not reported Affiliation Zip: Not reported Affiliation Phone: (510) 453-2090 UST Property Owner Name Affiliation Type Desc: Entity Name: United Parcel Service, Inc. Entity Title: Not reported Affiliation Address: 55 Glenlake Parkway, NE Affiliation City: Atlanta Affiliation State: GA United States Affiliation Country: Affiliation Zip: 30328 Affiliation Phone: (510) 453-2090 Affiliation Type Desc: **UST Tank Operator** United Parcel Service, Inc. Entity Name:

Not reported

Entity Title:

Database(s)

EDR ID Number EPA ID Number

UNITED PARCEL SERVICE (Continued)

1000399430

Affiliation Address: Affiliation City:	8400 Pardee Drive Oakland
Affiliation State:	CA
Affiliation Country:	United States
Affiliation Zip:	94621
Affiliation Phone:	(510) 453-2090
Affiliation Type Desc:	UST Tank Owner
Entity Name:	United Parcel Service, Inc.
Entity Title:	Not reported
Affiliation Address:	8400 Pardee Drive
Affiliation City:	Oakland
Affiliation State:	CA
Affiliation Country:	United States
Affiliation Zip:	94621
Affiliation Phone:	(510) 453-2090
Site ID:	209774
CERS ID:	T0607900066
CERS Description:	Leaking Underground Storage Tank Cleanup Site
Affiliation:	
Affiliation Type Desc:	Local Agency Caseworker
Entity Name:	LINNEA GROSSMAN - SAN LUIS OBISPO COUN
Entity Title:	Not reported
· · · · · · · · · · · · · · · · · · ·	

Local Agency Caseworker LINNEA GROSSMAN - SAN LUIS OBISPO COUNTY Not reported PO BOX 1489 SAN LUIS OBISPO CA Not reported Not reported 8057815544

F21RIDE-ON TRANSPORTATIONSW3661 SACRAMENTO DR 6A

Affiliation Address:

Affiliation Country:

Violation Division:

Violation Program:

Violation Source:

Affiliation Citv:

Affiliation Zip: Affiliation Phone:

Affiliation State:

1/8-1/4 SAN LUIS OBISPO, CA 93401 0.182 mi. 962 ft. Site 1 of 3 in cluster F **Relative:** CERS TANKS: Lower Site ID: 147835 CERS ID: 10437703 Actual: **CERS** Description: **Chemical Storage Facilities** 204 ft. Violations: Site ID: 147835 Site Name: **RIDE-ON TRANSPORTATION** Violation Date: 02-05-2014 Citation: HSC 6.95 25504(c) - California Health and Safety Code, Chapter 6.95, Section(s) 25504(c) Failure to include provisions in the business plan to ensure that Violation Description: appropriate personnel receive initial and annual training. Violation Notes: Returned to compliance on 09/19/2014. Training is being conducted, but record keeping needs to be improved to document all training. A re-inspection will occur on or before Feb. 28, 2014.

CERS

San Luis Obispo County Environmental Health HMRRP

CERS S121745884 CERS HAZ WASTE N/A CERS TANKS

EDR ID Number Database(s) EPA ID Number

RIDE-ON TRANSPORTATION (Continued) Site ID: 147835 **RIDE-ON TRANSPORTATION** Site Name: 02-05-2014 Violation Date: HSC 6.67 Multiple Sections - California Health and Safety Code, Citation: Chapter 6.67, Section(s) Multiple Sections Violation Description: Haz Waste Generator Program - Training - General Returned to compliance on 02/28/2014. Violation Notes: Violation Division: San Luis Obispo County Environmental Health Violation Program: НW Violation Source: CERS Evaluation: Eval General Type: **Compliance Evaluation Inspection** 02-02-2016 Eval Date: Violations Found: No Eval Type: Routine done by local agency Eval Notes: No violations noted during facility inspection. Eval Division: San Luis Obispo County Environmental Health Eval Program: HW CERS Eval Source: Eval General Type: **Compliance Evaluation Inspection** Eval Date: 02-02-2016 Violations Found: No Eval Type: Routine done by local agency **Eval Notes:** Updated Hazardous Materials Business Plan will be submitted on or before 3/31/2016. Eval Division: San Luis Obispo County Environmental Health Eval Program: HMRRP Eval Source: CERS Eval General Type: **Compliance Evaluation Inspection** 02-05-2014 Eval Date: Violations Found: Yes Eval Type: Routine done by local agency Eval Notes: Not reported Eval Division: San Luis Obispo County Environmental Health Eval Program: HMRRP CERS Eval Source: Eval General Type: **Compliance Evaluation Inspection** Eval Date: 02-05-2014 Violations Found: Yes Eval Type: Routine done by local agency Eval Notes: Safety training is provided to employees but it is not being documented. Implement a procedure to ensure that records are kept of safety meetings at least once per year. Eval Division: San Luis Obispo County Environmental Health нw Eval Program: Eval Source: CERS Eval General Type: **Compliance Evaluation Inspection** 03-04-2015 Eval Date: Violations Found: No Eval Type: Routine done by local agency Eval Notes: Annual inspection - all ok. San Luis Obispo County Environmental Health Eval Division:

MAP FINDINGS

Database(s)

EDR ID Number EPA ID Number

RIDE-ON TRANSPORTATION (Continued)

	lou,
Eval Program:	HW
Eval Source:	CERS
Eval General Type:	Compliance Evaluation Inspection
Eval Date:	03-04-2015
Violations Found:	No
Eval Type:	Routine done by local agency
Eval Notes:	HMBP submitted electronically, facility in good order.
Eval Division:	San Luis Obispo County Environmental Health
Eval Program:	HMRRP
Eval Source:	CERS
Affiliation:	
Affiliation Type Desc:	CUPA District
Entity Name:	SLO County Env Health
Entity Title:	Not reported
Affiliation Address:	2156 Sierra Way
	•
Affiliation City:	San Luis Obispo
Affiliation State:	CA
Affiliation Country:	Not reported
	93406
Affiliation Zip:	
Affiliation Phone:	(805) 781-5544
Affiliation Type Desc:	Document Preparer
	•
Entity Name:	Stephen Ogden
Entity Title:	Not reported
Affiliation Address:	Not reported
Affiliation City:	Not reported
	•
Affiliation State:	Not reported
Affiliation Country:	Not reported
Affiliation Zip:	Not reported
Affiliation Phone:	•
Anniauon Fhone.	Not reported
Affiliation Type Desc:	Environmental Contact
Entity Name:	FORISTER, PAMELA
	-
Entity Title:	Not reported
Affiliation Address:	3620 SACRAMENTO DRIVE, SUITE 201-B
Affiliation City:	SAN LUIS OBISPO
Affiliation State:	CA
	-
Affiliation Country:	Not reported
Affiliation Zip:	93401
Affiliation Phone:	(805) 541-8747
Affiliation Turne Deser	Facility Mailing Address
Affiliation Type Desc:	Facility Mailing Address
Entity Name:	Mailing Address
Entity Title:	Not reported
Affiliation Address:	3661 SACRAMENTO DR STE 1
Affiliation City:	SAN LUIS OBISPO
Affiliation State:	CA
Affiliation Country:	Not reported
	93401
Affiliation Zip:	
Affiliation Phone:	Not reported
Affiliation Type Desc:	Identification Signer
Entity Name:	Stephen Ogden
Entity Title:	Stephen Ogden
Affiliation Address:	Not reported

Not reported

Database(s)

EDR ID Number EPA ID Number

RIDE-ON TRANSPORTATION (Continued)

Affiliation City:

Affiliation State:	Not reported
Affiliation Country:	Not reported
Affiliation Zip:	Not reported
Affiliation Phone:	Not reported
Anniation Fhone.	Not reported
Affiliation Type Desc:	Legal Owner
Entity Name:	RIDE-ON TRANSPORTATION
Entity Title:	Not reported
Affiliation Address:	3620 SACRAMENTO DR STE # 201-B
	SAN LUIS OBISPO
Affiliation City:	CA
Affiliation State:	-
Affiliation Country:	United States
Affiliation Zip:	93401
Affiliation Phone:	(805) 541-8747
Affiliation Type Desc:	Operator
Entity Name:	RIDE-ON TRANSPORTATION
Entity Title:	Not reported
Affiliation Address:	
	Not reported
Affiliation City:	Not reported
Affiliation State:	Not reported
Affiliation Country:	Not reported
Affiliation Zip:	Not reported
Affiliation Phone:	(805) 781-3330
Affiliation Type Desc:	Parent Corporation
Entity Name:	RIDE-ON TRANSPORTATION
Entity Title:	Not reported
Affiliation Address:	Not reported
Affiliation City:	Not reported
Affiliation State:	Not reported
Affiliation Country:	Not reported
Affiliation Zip:	Not reported
Affiliation Phone:	Not reported
Aumation Phone.	Notropolica
CERS HAZ WASTE:	4 17005
Site ID:	147835
CERS ID:	10437703
CERS Description:	Hazardous Waste Generator
Violations:	
Site ID:	147835
Site Name:	RIDE-ON TRANSPORTATION
Violation Date:	02-05-2014
Citation:	HSC 6.95 25504(c) - California Health and Safety Code, Chapter 6.95,
	Section(s) 25504(c)
Violation Description:	Failure to include provisions in the business plan to ensure that
	appropriate personnel receive initial and annual training.
Violation Notes:	Returned to compliance on 09/19/2014. Training is being conducted, but
	record keeping needs to be improved to document all training. A
	re-inspection will occur on or before Feb. 28, 2014.
Violation Division:	San Luis Obispo County Environmental Health
Violation Program:	HMRRP
Violation Source:	CERS

EDR ID Number Database(s) EPA ID Number

RIDE-ON TRANSPORTATION (Continued) Site ID: 147835 **RIDE-ON TRANSPORTATION** Site Name: 02-05-2014 Violation Date: HSC 6.67 Multiple Sections - California Health and Safety Code, Citation: Chapter 6.67, Section(s) Multiple Sections Violation Description: Haz Waste Generator Program - Training - General Returned to compliance on 02/28/2014. Violation Notes: Violation Division: San Luis Obispo County Environmental Health Violation Program: НW Violation Source: CERS Evaluation: Eval General Type: **Compliance Evaluation Inspection** 02-02-2016 Eval Date: Violations Found: No Eval Type: Routine done by local agency Eval Notes: No violations noted during facility inspection. Eval Division: San Luis Obispo County Environmental Health Eval Program: HW CERS Eval Source: Eval General Type: **Compliance Evaluation Inspection** Eval Date: 02-02-2016 Violations Found: No Eval Type: Routine done by local agency **Eval Notes:** Updated Hazardous Materials Business Plan will be submitted on or before 3/31/2016. Eval Division: San Luis Obispo County Environmental Health Eval Program: HMRRP Eval Source: CERS Eval General Type: **Compliance Evaluation Inspection** 02-05-2014 Eval Date: Violations Found: Yes Eval Type: Routine done by local agency Eval Notes: Not reported Eval Division: San Luis Obispo County Environmental Health Eval Program: HMRRP CERS Eval Source: Eval General Type: **Compliance Evaluation Inspection** Eval Date: 02-05-2014 Violations Found: Yes Eval Type: Routine done by local agency Eval Notes: Safety training is provided to employees but it is not being documented. Implement a procedure to ensure that records are kept of safety meetings at least once per year. Eval Division: San Luis Obispo County Environmental Health нw Eval Program: Eval Source: CERS Eval General Type: **Compliance Evaluation Inspection** 03-04-2015 Eval Date: Violations Found: No Eval Type: Routine done by local agency Eval Notes: Annual inspection - all ok. San Luis Obispo County Environmental Health Eval Division:

MAP FINDINGS

Database(s)

EDR ID Number EPA ID Number

RIDE-ON TRANSPORTATION (Continued)

Eval Program:	HW
Eval Source:	CERS
	02110
Fuel Conservation	Compliance Evolution Increation
Eval General Type:	Compliance Evaluation Inspection
Eval Date:	03-04-2015
Violations Found:	No
Eval Type:	Routine done by local agency
Eval Notes:	HMBP submitted electronically, facility in good order.
Eval Division:	San Luis Obispo County Environmental Health
Eval Program:	HMRRP
Eval Source:	CERS
Affiliation:	
Affiliation Type Desc:	CUPA District
Entity Name:	SLO County Env Health
Entity Title:	Not reported
Affiliation Address:	2156 Sierra Way
Affiliation City:	San Luis Obispo
Affiliation State:	CA
Affiliation Country:	Not reported
Affiliation Zip:	93406
Affiliation Phone:	(805) 781-5544
Affiliation Type Desc:	Document Preparer
Entity Name:	Stephen Ogden
	Not reported
Entity Title:	•
Affiliation Address:	Not reported
Affiliation City:	Not reported
Affiliation State:	Not reported
Affiliation Country:	Not reported
	•
Affiliation Zip:	Not reported
Affiliation Phone:	Not reported
Affiliation Type Desc:	Environmental Contact
Entity Name:	FORISTER, PAMELA
Entity Title:	Not reported
	•
Affiliation Address:	3620 SACRAMENTO DRIVE, SUITE 201-B
Affiliation City:	SAN LUIS OBISPO
Affiliation State:	CA
Affiliation Country:	Not reported
Affiliation Zip:	93401
Affiliation Phone:	
Amilation Phone.	(805) 541-8747
Affiliation Type Desc:	Facility Mailing Address
Entity Name:	Mailing Address
Entity Title:	Not reported
Affiliation Address:	3661 SACRAMENTO DR STE 1
Affiliation City:	SAN LUIS OBISPO
Affiliation State:	CA
Affiliation Country:	Not reported
Affiliation Zip:	93401
Affiliation Phone:	Not reported
Annadon Phone.	Not reported
	I de stiffe stiere Oinsean
Affiliation Type Desc:	Identification Signer
Entity Name:	Stephen Ogden
Entity Title:	Stephen Ogden
Affiliation Address:	Not reported

Database(s)

EDR ID Number EPA ID Number

RIDE-ON TRANSPORTATION (Continued)

Affiliation City:	Not reported
Affiliation State:	Not reported
Affiliation Country:	Not reported
Affiliation Zip:	Not reported
Affiliation Phone:	Not reported
Affiliation Type Desc:	Legal Owner
Entity Name:	RIDE-ON TRANSPORTATION
Entity Title:	Not reported
Affiliation Address:	3620 SACRAMENTO DR STE # 201-B
Affiliation City:	SAN LUIS OBISPO
Affiliation State:	CA
Affiliation Country:	United States
Affiliation Zip:	93401
Affiliation Phone:	(805) 541-8747
Affiliation Type Desc:	Operator
Entity Name:	RIDE-ON TRANSPORTATION
Entity Title:	Not reported
Affiliation Address:	Not reported
Affiliation City:	Not reported
Affiliation State:	Not reported
Affiliation Country:	Not reported
Affiliation Zip:	Not reported
Affiliation Phone:	(805) 781-3330
Amilator Phone.	
Affiliation Type Desc:	Parent Corporation
Entity Name:	RIDE-ON TRANSPORTATION
Entity Title:	Not reported
Affiliation Address:	Not reported
Affiliation City:	Not reported
Affiliation State:	Not reported
Affiliation Country:	Not reported
Affiliation Zip:	Not reported
Affiliation Phone:	Not reported
CERS TANKS:	
Site ID:	147835
CERS ID:	10437703
CERS Description:	Aboveground Petroleum Storage
Violations:	
Site ID:	147835
Site Name:	RIDE-ON TRANSPORTATION
Violation Date:	02-05-2014
Citation:	HSC 6.95 25504(c) - California Health and Safety Code, Chapter 6.95,
	Section(s) 25504(c)
Violation Description:	Failure to include provisions in the business plan to ensure that
· · · · · · · · · · · · · · · · · · ·	appropriate personnel receive initial and annual training.
Violation Notes:	Returned to compliance on 09/19/2014. Training is being conducted, but
	record keeping needs to be improved to document all training. A
	re-inspection will occur on or before Feb. 28, 2014.
Violation Division:	San Luis Obispo County Environmental Health
Violation Program:	HMRRP
Violation Source:	CERS
-	

EDR ID Number Database(s) EPA ID Number

RIDE-ON TRANSPORTATION (Continued) Site ID: 147835 **RIDE-ON TRANSPORTATION** Site Name: 02-05-2014 Violation Date: HSC 6.67 Multiple Sections - California Health and Safety Code, Citation: Chapter 6.67, Section(s) Multiple Sections Violation Description: Haz Waste Generator Program - Training - General Returned to compliance on 02/28/2014. Violation Notes: Violation Division: San Luis Obispo County Environmental Health Violation Program: НW Violation Source: CERS Evaluation: Eval General Type: **Compliance Evaluation Inspection** 02-02-2016 Eval Date: Violations Found: No Eval Type: Routine done by local agency Eval Notes: No violations noted during facility inspection. Eval Division: San Luis Obispo County Environmental Health Eval Program: HW CERS Eval Source: Eval General Type: **Compliance Evaluation Inspection** Eval Date: 02-02-2016 Violations Found: No Eval Type: Routine done by local agency **Eval Notes:** Updated Hazardous Materials Business Plan will be submitted on or before 3/31/2016. Eval Division: San Luis Obispo County Environmental Health Eval Program: HMRRP Eval Source: CERS Eval General Type: **Compliance Evaluation Inspection** 02-05-2014 Eval Date: Violations Found: Yes Eval Type: Routine done by local agency Eval Notes: Not reported Eval Division: San Luis Obispo County Environmental Health Eval Program: HMRRP CERS Eval Source: Eval General Type: **Compliance Evaluation Inspection** Eval Date: 02-05-2014 Violations Found: Yes Eval Type: Routine done by local agency Eval Notes: Safety training is provided to employees but it is not being documented. Implement a procedure to ensure that records are kept of safety meetings at least once per year. Eval Division: San Luis Obispo County Environmental Health нw Eval Program: Eval Source: CERS Eval General Type: **Compliance Evaluation Inspection** 03-04-2015 Eval Date: Violations Found: No Eval Type: Routine done by local agency Eval Notes: Annual inspection - all ok. San Luis Obispo County Environmental Health Eval Division:

MAP FINDINGS

Database(s)

EDR ID Number EPA ID Number

RIDE-ON TRANSPORTATION (Continued)

Eval Program:	HW
Eval Source:	CERS
Eval General Type:	Compliance Evaluation Inspection
Eval Date:	03-04-2015
Violations Found:	No
Eval Type:	Routine done by local agency
Eval Notes:	HMBP submitted electronically, facility in good order.
Eval Division:	San Luis Obispo County Environmental Health
Eval Program:	HMRRP
Eval Source:	CERS
Lvai Source.	CERS
Affiliation:	
Affiliation Type Desc:	CUPA District
Entity Name:	SLO County Env Health
Entity Title:	Not reported
Affiliation Address:	2156 Sierra Way
Affiliation City:	San Luis Obispo
Affiliation State:	ĊA
	-
Affiliation Country:	Not reported
Affiliation Zip:	93406
Affiliation Phone:	(805) 781-5544
Affiliation True Deser	Desument Dressen
Affiliation Type Desc:	Document Preparer
Entity Name:	Stephen Ogden
Entity Title:	Not reported
Affiliation Address:	Not reported
	•
Affiliation City:	Not reported
Affiliation State:	Not reported
Affiliation Country:	Not reported
	•
Affiliation Zip:	Not reported
Affiliation Phone:	Not reported
Affiliation Type Desc:	Environmental Contact
Entity Name:	FORISTER, PAMELA
Entity Title:	Not reported
Affiliation Address:	3620 SACRAMENTO DRIVE, SUITE 201-B
Affiliation City:	SAN LUIS OBISPO
5	
Affiliation State:	CA
Affiliation Country:	Not reported
Affiliation Zip:	93401
Affiliation Phone:	(805) 541-8747
Affiliation True Deser	Facility Mailing Address
Affiliation Type Desc:	Facility Mailing Address
Entity Name:	Mailing Address
Entity Title:	Not reported
Affiliation Address:	3661 SACRAMENTO DR STE 1
Affiliation City:	SAN LUIS OBISPO
Affiliation State:	CA
Affiliation Country:	Not reported
Affiliation Zip:	93401
Affiliation Phone:	Not reported
Affiliation Type Desc:	Identification Signer
Entity Name:	Stephen Ogden
Entity Title:	Stephen Ogden
Affiliation Address:	Not reported

Database(s)

EDR ID Number EPA ID Number

RIDE-ON TRANSPORTATION (Continued)

Affiliation City:	Not reported
Affiliation State:	Not reported
Affiliation Country:	Not reported
Affiliation Zip:	Not reported
Affiliation Phone:	Not reported
Affiliation Type Desc:	Legal Owner
Entity Name:	RIDE-ON TRANSPORTATION
Entity Title:	Not reported
Affiliation Address:	3620 SACRAMENTO DR STE # 201-B
Affiliation City:	SAN LUIS OBISPO
Affiliation State:	CA
Affiliation Country:	United States
Affiliation Zip:	93401
Affiliation Phone:	(805) 541-8747
Affiliation Type Desc:	Operator
Entity Name:	RIDE-ON TRANSPORTATION
Entity Title:	Not reported
Affiliation Address:	Not reported
Affiliation City:	Not reported
Affiliation State:	Not reported
Affiliation Country:	Not reported
Affiliation Zip:	Not reported
Affiliation Phone:	(805) 781-3330
Affiliation Type Desc: Entity Name: Entity Title: Affiliation Address: Affiliation City: Affiliation State: Affiliation Country: Affiliation Zip: Affiliation Phone:	Parent Corporation RIDE-ON TRANSPORTATION Not reported Not reported Not reported Not reported Not reported Not reported Not reported Not reported

F22 SW 1/8-1/4 0.182 mi. 962 ft.	POWER PERFORMANCE 3661 SACRAMENTO DR 6 SAN LUIS OBISPO, CA 93401 Site 2 of 3 in cluster F	CUPA Listings S106092867 CERS HAZ WASTE N/A CERS
Relative: Lower Actual: 204 ft.	CUPA SAN LUIS OBISPO: Facility Id: Program Element Code: Program Element: Record Id: Cross Street: Status Code: Status: Latitude: Longitude: Facility Id: Program Element Code: Program Element: Record Id:	FA0005143 0760 SLO CITY - HAZMAT DISCLOSURE/HWG ONLY < TQ PR0007579 Not reported 02 Inactive, non-billable 35.25384 -120.64079 FA0005143 0762 SLO CITY-HAZARDOUS MATERIALS HANDLER 1-4 PR0007577

Database(s)

EDR ID Number EPA ID Number

POWER PERFORMANCE (Continued)

Cross Street:	Not reported
Status Code:	02
Status:	Inactive, non-billable
Latitude:	35.25384
Longitude:	-120.64079
Facility Id:	FA0005143
Program Element Code:	
Program Element: Record Id:	SLO CITY- WASTE GENERATOR (1-5 waste streams) PR0007578
Cross Street:	Not reported
Status Code:	01
Status:	Active, billable
Latitude:	35.25384
Longitude:	-120.64079
CERS HAZ WASTE:	
Site ID:	144549
CERS ID:	10437574
CERS Description:	Hazardous Waste Generator
Evaluation:	
Eval General Type:	Compliance Evaluation Inspection
Eval Date:	02-02-2016
Violations Found:	No Douting dang hu logal agangu
Eval Type: Eval Notes:	Routine done by local agency Shop in good order, good waste disposal records, drums securely
	closed. No violations noted during facility inspection.
Eval Division: Eval Program:	San Luis Obispo County Environmental Health HW
Eval Source:	CERS
Eval General Type:	Compliance Evaluation Inspection
Eval Date:	02-10-2014
Violations Found:	No
Eval Type:	Routine done by local agency
Eval Notes:	Annual facillity inspection, all ok.
Eval Division:	San Luis Obispo County Environmental Health
Eval Program: Eval Source:	HW CERS
Firel Canadal Transi	Compliance Evolution Interaction
Eval General Type: Eval Date:	Compliance Evaluation Inspection 03-04-2015
Violations Found:	No
Eval Type:	Routine done by local agency
Eval Notes:	Not reported
Eval Division:	San Luis Obispo County Environmental Health
Eval Program:	HW
Eval Source:	CERS
Eval General Type:	Compliance Evaluation Inspection
Eval Date:	09-25-2017 No
Violations Found:	No Routine done by local agency
Eval Type: Eval Notes:	Business generates small quantities of hot tank waste. All records in
_10,1000.	good order. Continue efforts to provide annual employee safety
	training/record keeping. All else ok.

Database(s)

EDR ID Number EPA ID Number

S106092867

POWER PERFORMANCE (Continued)

Eval Division:San Luis Obispo County Environmental HealthEval Program:HWEval Source:CERS

Affiliation:

Affiliation Type Desc: Entity Name: Entity Title: Affiliation Address: Affiliation City: Affiliation State: Affiliation Country: Affiliation Zip: Affiliation Phone: Affiliation Type Desc: Entity Name: Entity Title: Affiliation Address: Affiliation City: Affiliation State: Affiliation Country: Affiliation Zip: Affiliation Phone:

Affiliation Type Desc: Entity Name: Entity Title: Affiliation Address: Affiliation City: Affiliation State: Affiliation Country: Affiliation Zip: Affiliation Phone:

Affiliation Type Desc: Entity Name: Entity Title: Affiliation Address: Affiliation City: Affiliation State: Affiliation Country: Affiliation Zip: Affiliation Phone:

CERS TANKS: Site ID: CERS ID: CERS Description:

Evaluation: Eval General Type: Eval Date: Violations Found: Eval Type: Eval Notes: CUPA District SLO County Env Health Not reported 2156 Sierra Way San Luis Obispo CA Not reported 93406 (805) 781-5544 Environmental Contact

WOUTERS, HARRY Not reported 424 ROSE LANE PASO ROBLES CA Not reported 93446 (805) 238-3420

Facility Mailing Address Mailing Address Not reported 3661 SACRAMENTO DR 6 SAN LUIS OBISPO CA Not reported 93401 Not reported

Parent Corporation POWER PERFORMANCE Not reported Not reported

144549 10437574 Chemical Storage Facilities

Compliance Evaluation Inspection 02-02-2016 No Routine done by local agency Shop in good order, good waste disposal records, drums securely

Database(s)

EDR ID Number EPA ID Number

POWER PERFORMANCE (Continued)

OWER PERFORMANCE (Continued)	;
	closed. No violations noted during facility inspection.
Eval Division:	San Luis Obispo County Environmental Health
Eval Program:	HW
Eval Source:	CERS
Eval General Type:	Compliance Evaluation Inspection
Eval Date:	02-10-2014
Violations Found:	No
Eval Type:	Routine done by local agency
Eval Notes:	Annual facillity inspection, all ok.
Eval Division:	San Luis Obispo County Environmental Health
Eval Program:	HW
Eval Source:	CERS
Eval General Type:	Compliance Evaluation Inspection
Eval Date:	03-04-2015
Violations Found:	No
Eval Type:	Routine done by local agency
Eval Notes:	Not reported
Eval Division:	San Luis Obispo County Environmental Health
Eval Program:	HW
Eval Source:	CERS
Eval General Type:	Compliance Evaluation Inspection
Eval Date:	09-25-2017
Violations Found:	No
Eval Type:	Routine done by local agency
Eval Notes:	Business generates small quantities of hot tank waste. All records in
Eval Notes.	good order. Continue efforts to provide annual employee safety
	training/record keeping. All else ok.
Eval Division:	San Luis Obispo County Environmental Health
	HW
Eval Program: Eval Source:	CERS
Eval Source.	CERS
Affiliation:	
Affiliation Type Desc:	CUPA District
Entity Name:	SLO County Env Health
Entity Title:	Not reported
Affiliation Address:	2156 Sierra Way
Affiliation City:	San Luis Obispo
Affiliation State:	CA
Affiliation Country:	Not reported
Affiliation Zip:	93406
Affiliation Phone:	(805) 781-5544
Affiliation Type Desc:	Environmental Contact
Entity Name:	WOUTERS, HARRY
Entity Title:	Not reported
Affiliation Address:	424 ROSE LANE
Affiliation City:	PASO ROBLES
Affiliation State:	CA
Affiliation Country:	Not reported
Affiliation Zip:	93446
Affiliation Phone:	(805) 238-3420
Affiliation Type Desc:	Facility Mailing Address
Entity Name:	Mailing Address
Entry Name.	maining / addross

Database(s)

EDR ID Number EPA ID Number

S106092867

POWER PERFORMANCE (Continued)

Entity Title: Affiliation Address: Affiliation City: Affiliation State: Affiliation Country: Affiliation Zip: Affiliation Phone:

Affiliation Type Desc: Entity Name: Entity Title: Affiliation Address: Affiliation City: Affiliation State: Affiliation Country: Affiliation Zip: Affiliation Phone: Not reported 3661 SACRAMENTO DR 6 SAN LUIS OBISPO CA Not reported 93401 Not reported Parent Corporation POWER PERFORMANCE Not reported Not reported

POWER PERFORMANCE Not reported Not reported Not reported Not reported Not reported Not reported Not reported

F23 RIDE-ON TRANSPORTATION

SW 3661 SACRAMENTO DR STE 1

 1/8-1/4
 SAN LUIS OBISPO, CA 93401

 0.182 mi.
 962 ft.

 Site 3 of 3 in cluster F

Facility Id:

Program Element Code:

962 ft.

Lower

Actual: 204 ft.

AST:	
Certified Unified Program Agencies:	Not reported
Owner:	RIDE-ON TRANSPORTATION
Total Gallons:	Not reported
CERSID:	10437703
Facility ID:	Not reported
Business Name:	RIDE-ON TRANSPORTATION
Phone:	8057813330
Fax:	Not reported
Mailing Address:	3661 SACRAMENTO DR STE 1
Mailing Address City:	SAN LUIS OBISPO
Mailing Address State:	CA
Mailing Address Zip Code:	93401
Operator Name:	Ride-On Transportation
Operator Phone:	8057813330
Owner Phone:	8055418747
Owner Mail Address:	3620 SACRAMENTO DR STE # 201-B
Owner State:	CA
Owner Zip Code:	93401
Owner Country:	United States
Property Owner Name:	Not reported
Property Owner Phone:	Not reported
Property Owner Mailing Address:	Not reported
Property Owner City:	Not reported
Property Owner Stat :	Not reported
Property Owner Zip Code:	Not reported
Property Owner Country:	Not reported
EPAID:	CAL000377078
CUPA SAN LUIS OBISPO:	

FA0005170

0755

AST S113802448 CUPA Listings N/A HAZNET

TC5421864.2s Page 103

Database(s)

EDR ID Number EPA ID Number

RIDE-ON TRANSPORTATION (Continued)

SLO CITY- STATE SITE SURCHARGE Program Element: PR0007653 Record Id: Cross Street: Not reported Status Code: 02 Status: Inactive, non-billable 35.25384 Latitude: -120.64079 Longitude: Facility Id: FA0005170 Program Element Code: 0762 Program Element: SLO CITY-HAZARDOUS MATERIALS HANDLER 1-4 Record Id: PR0007651 Cross Street: Not reported Status Code: 01 Active, billable Status: Latitude: 35.25384 Longitude: -120.64079 Facility Id: FA0005170 Program Element Code: 1176 SLO CITY- WASTE GENERATOR (1-5 waste streams) Program Element: Record Id: PR0007652 Cross Street: Not reported Status Code: 01 Active, billable Status: Latitude: 35.25384 Longitude: -120.64079 HAZNET: envid: S113802448 Year: 2012 GEPAID: CAL000377078 Contact: STEPHEN OGDEN Telephone: 8057813330 Mailing Name: Not reported Mailing Address: 3620 SACRAMENTO DR STE 201B Mailing City, St, Zip: SAN LUIS OBISPO, CA 93401 Gen County: San Luis Obispo CAD980887418 TSD EPA ID: TSD County: Alameda Not reported Waste Category: **Disposal Method:** Storage, Bulking, And/Or Transfer Off Site--No Treatment/Reovery (H010-H129) Or (H131-H135) 0.0504 Tons: Not reported Cat Decode: Not reported Method Decode: Facility County: San Luis Obispo

Database(s)

EDR ID Number EPA ID Number

D24 WNW 1/8-1/4 0.191 mi. 1010 ft.	2002 HAUS 855 CAPITOLIO WAY 5 SAN LUIS OBISPO, CA 93401 Site 4 of 6 in cluster D		CUPA Listings	S117845171 N/A
Relative: Lower Actual: 204 ft.	CUPA SAN LUIS OBISPO: Facility Id: Program Element Code: Program Element: Record Id: Cross Street: Status Code: Status: Latitude: Longitude: Facility Id: Program Element Code: Program Element: Record Id: Cross Street: Status: Latitude: Longitude: Facility Id: Program Element Code: Program Element Code: Program Element Code: Program Element: Record Id: Cross Street: Status Code: Status: Latitude: Latitude: Katus: Latitude: Cross Street: Status Code: Status: Latitude:	FA0005157 0755 SLO CITY- STATE SITE SURCHARGE PR0007618 Not reported 02 Inactive, non-billable Not reported FA0005157 0762 SLO CITY-HAZARDOUS MATERIALS HANDLER 1-4 PR0007616 Not reported 02 Inactive, non-billable Not reported Not reported Not reported SLO CITY- WASTE GENERATOR (1-5 waste streams) PR0007617 Not reported 02 Inactive, non-billable Not reported 02 Inactive, non-billable Not reported 02		
	Longitude:	Not reported		
D25 WNW 1/8-1/4 0.198 mi. 1045 ft. Relative: Lower Actual: 202 ft.	PRYNTERS 845 CAPITOLIO WAY UNIT B SAN LUIS OBISPO, CA 93401 Site 5 of 6 in cluster D CUPA SAN LUIS OBISPO: Facility Id: Program Element Code: Program Element: Record Id: Cross Street: Status: Latitude: Longitude: Facility Id: Program Element Code: Program Element: Record Id: Cross Street: Status Code:	FA0005155 0755 SLO CITY- STATE SITE SURCHARGE PR0007612 Not reported 02 Inactive, non-billable Not reported Not reported FA0005155 0762 SLO CITY-HAZARDOUS MATERIALS HANDLER 1-4 PR0007610 Not reported 02	CUPA Listings HAZNET	S113095131 N/A

Database(s)

EDR ID Number EPA ID Number

PRYNTERS (Continued))	
Status:		Inactive, non-billable
Latitude:		Not reported
Longitude:		Not reported
Facility Id:		FA0005155
Program Element C	ode:	1176
Program Element: Record Id:		SLO CITY- WASTE GENERATOR (1-5 waste streams) PR0007611
Cross Street:		Not reported
Status Code:		02
Status:		Inactive, non-billable
Latitude:		Not reported
Longitude:		Not reported
HAZNET:		
envid:	S113095	5131
Year: GEPAID:	2001 CAL000 ⁷	170655
Contact:	BILL PYI	
Telephone:	8055435	
Mailing Name:	Not repo	rted
Mailing Address:	PO BOX	
Mailing City,St,Zip:		S OBISPO, CA 934060000
Gen County: TSD EPA ID:	Not repo CAD093	
TSD County:	Not repo	
Waste Category:		emicals/photoprocessing waste
Disposal Method:	Recycler	
Tons: Cat Decode:	0.06 Not repo	rted
Method Decode:	Not repo	
Facility County:	San Luis	
envid:	S113095	5131
Year:	2000	170655
GEPAID: Contact:	CAL000 ⁷ BILL PYI	
Telephone:	8055435	
Mailing Name:	Not repo	rted
Mailing Address:	PO BOX	
Mailing City,St,Zip: Gen County:		S OBISPO, CA 934060000
TSD EPA ID:	Not repo CAD093	
TSD County:	Not repo	
Waste Category:		emicals/photoprocessing waste
Disposal Method:	Recycler	
Tons: Cat Decode:	0.06 Not repo	rtod
Method Decode:	Not repo	
Facility County:	San Luis	
envid:	S113095	5131
Year:	1999	170055
GEPAID: Contact:	CAL000 ⁷ BILL PYI	
Telephone:	0000000	
Mailing Name:	Not repo	

Database(s)

EDR ID Number EPA ID Number

PRYNTERS (Continued)

Mailing Address: 845 CAPITOLIO WAY UNIT B SAN LUIS OBISPO, CA 934010000 Mailing City, St, Zip: Gen County: Not reported TSD EPA ID: CAT000613976 TSD County: Not reported Waste Category: Photochemicals/photoprocessing waste Disposal Method: **Transfer Station** Tons: .0625 Cat Decode: Not reported Method Decode: Not reported Facility County: San Luis Obispo S113095131 envid: Year: 1998 GEPAID: CAL000179655 Contact: **BILL PYPER** Telephone: 000000000 Mailing Name: Not reported Mailing Address: 845 CAPITOLIO WAY UNIT B SAN LUIS OBISPO, CA 934010000 Mailing City, St, Zip: Gen County: Not reported TSD EPA ID: CAT000613976 TSD County: Not reported Waste Category: Photochemicals/photoprocessing waste **Disposal Method: Transfer Station** Tons: .0625 Cat Decode: Not reported Method Decode: Not reported Facility County: San Luis Obispo S113095131 envid: Year: 1997 GEPAID: CAL000179655 Contact: **BILL PYPER** 000000000 Telephone: Mailing Name: Not reported Mailing Address: 845 CAPITOLIO WAY UNIT B Mailing City, St, Zip: SAN LUIS OBISPO, CA 934010000 Gen County: Not reported TSD EPA ID: CAT000613976 TSD County: Not reported Waste Category: Photochemicals/photoprocessing waste **Disposal Method: Transfer Station** Tons: .0625 Cat Decode: Not reported Method Decode: Not reported Facility County: San Luis Obispo

<u>Click this hyperlink</u> while viewing on your computer to access additional CA HAZNET: detail in the EDR Site Report.

Database(s)

EDR ID Number EPA ID Number

D26 WNW 1/8-1/4 0.198 mi.	NUNES PRESTINE AUTO BODY 845 CAPITOLIO WY UNIT A SAN LUIS OBISPO, CA 93401	RCRA-SQG FINDS ECHO	1000857761 CAD983672072
1045 ft.	Site 6 of 6 in cluster D		
Relative: Lower Actual: 202 ft.	RCRA-SQG: Date form received by agency Facility name: Facility address: EPA ID: Contact: Contact address: Contact country: Contact telephone: Contact telephone: Contact email: EPA Region: Classification: Description:	r: 07/26/1993 NUNES PRESTINE AUTO BODY 845 CAPITOLIO WY UNIT A SAN LUIS OBISPO, CA 93401 CAD983672072 BOB NUNES 845 CAPITOLIO WY UNIT A SAN LUIS OBISPO, CA 93401 US 805-541-2130 Not reported 09 Small Small Quantity Generator Handler: generates more than 100 and less than 1000 kg of hazardous waste during any calendar month and accumulates less than 6000 kg of hazardous waste at any time; or generates 100 kg or less of hazardous waste during any calendar month, and accumulates more than 1000 kg of hazardous waste at any time	ſ
	Owner/Operator Summary: Owner/operator name: Owner/operator address: Owner/operator country: Owner/operator telephone: Owner/operator email: Owner/operator fax: Owner/operator fax: Owner/operator tax: Owner/Operator Type: Owner/Op start date: Owner/Op end date:	BOB NUNES 845 CAPITOLIO WY UNIT A SAN LUIS OBISPO, CA 93401 Not reported 805-541-2130 Not reported Not reported Not reported Private Owner Not reported Not reported Not reported	
	Handler Activities Summary: U.S. importer of hazardous wa Mixed waste (haz. and radioa Recycler of hazardous waste: Transporter of hazardous wass Treater, storer or disposer of H Underground injection activity On-site burner exemption: Furnace exemption: Used oil fuel burner: Used oil fuel burner: Used oil fuel burner: Used oil processor: User oil refiner: Used oil fuel marketer to burn Used oil fuel marketer to burn Used oil Specification markete Used oil transfer facility: Used oil transporter: Violation Status:	ctive): No No ste: No HW: No : No No No No No No No No	

Database(s)

EDR ID Number EPA ID Number

	NUNES PRESTINE AUTO BOD	DY (Continued)	1000857761
	FINDS:		
	Registry ID:	110002902002	
	RCRAIr Conserv events a and trea progran correctiv	Interest/Information System RCRAInfo is a national information system that supports the Resource Conservation and Recovery Act (RCRA) program through the tracking of events and activities related to facilities that generate, transport, and treat, store, or dispose of hazardous waste. RCRAInfo allows RCRA program staff to track the notification, permit, compliance, and corrective action activities required under RCRA. <u>Click this hyperlink</u> while viewing on your computer to access	
	ECHO: Envid: Registry ID: DFR URL:	al FINDS: detail in the EDR Site Report. 1000857761 110002902002 http://echo.epa.gov/detailed-facility-report?fid=110002902002	
G27 West 1/8-1/4 0.205 mi. 1084 ft.	INTERNATIONAL AUTO SERV 835 CAPITOLIO WAY #1 SAN LUIS OBISPO, CA 93401 Site 1 of 8 in cluster G	CERS HAZ WASTE	S112833444 N/A
Relative: Lower Actual: 201 ft.	CUPA SAN LUIS OBISPO: Facility Id: Program Element Code: Program Element: Record Id: Cross Street: Status Code: Status: Latitude: Longitude: Facility Id: Program Element Code: Program Element: Record Id: Cross Street: Status Code: Status: Latitude: Longitude: CERS HAZ WASTE: Site ID: CERS ID: CERS ID: CERS Description: Evaluation: Evaluations Eval Date: Violations Found:	FA0009282 0760 SLO CITY - HAZMAT DISCLOSURE/HWG ONLY < TQ PR0015578 Not reported 02 Inactive, non-billable Not reported Not reported FA0009282 1174 SLO CITY-WASTE STREAM (DE MINIMUS) PR0015577 Not reported 02 Inactive, non-billable Not reported Not rep	

EDR ID Number Database(s) EPA ID Number

INTERNATIONAL AUTO SERVICE (Continued)

NIERNATIONAL AUTO SERVIC	E (Continued) S112	28
Eval Type:	Routine done by local agency	
Eval Notes:	Drums of waste motor oil and antifreeze need to be shipped at least	
	every 270 days.	
Eval Division:	San Luis Obispo County Environmental Health	
Eval Program:	HW	
Eval Source:	CERS	
Eval Source.	CENS	
Eval General Type:	Compliance Evaluation Inspection	
Eval Date:	07-08-2016	
Violations Found:	No	
Eval Type:	Routine done by local agency	
Eval Notes:	Annual hazardous waste inspection, good container labeling and record	
Eval Notes.	keeping for waste disposal. No violations noted.	
Eval Division:		
	San Luis Obispo County Environmental Health	
Eval Program: Eval Source:	HW CERS	
Eval Source:	CER5	
Eval General Type:	Compliance Evaluation Inspection	
Eval Date:	09-22-2017	
Violations Found:	No	
Eval Type: Eval Notes:	Routine done by local agency	
Eval notes:	Facility to close down. Hazardous will be shipped for proper disposal.	
	Shop is neat and clean, waste disposal records on hand.	
Eval Division:	San Luis Obispo County Environmental Health	
Eval Program:	HW	
Eval Source:	CERS	
Affiliation:		
Affiliation Type Desc:	CUPA District	
Entity Name:	SLO County Env Health	
Entity Title:	Not reported	
Affiliation Address:	2156 Sierra Way	
Affiliation City:	San Luis Obispo	
Affiliation State:	CA	
Affiliation Country:	Not reported	
Affiliation Zip:	93406	
Affiliation Phone:	(805) 781-5544	
Affiliation Type Desc:	Facility Mailing Address	
Entity Name:	Mailing Address	
Entity Title:	Not reported	
Affiliation Address:	835 CAPITOLIO WAY #1	
Affiliation City:	SAN LUIS OBISPO	
Affiliation State:	CA	
Affiliation Country:	Not reported	
Affiliation Zip:	93401	
Affiliation Phone:	Not reported	
Affiliation Type Desc:	Parent Corporation	
Entity Name:	INTERNATIONAL AUTO SERVICE	
Entity Title:	Not reported	
Affiliation Address:	Not reported	
Affiliation City:	Not reported	
Affiliation State:	Not reported	
Affiliation Country:	Not reported	
Affiliation Zip:	Not reported	
Affiliation Phone:	Not reported	
	······	

Database(s)

EDR ID Number EPA ID Number

INTERNATIONAL AUTO SERVICE (Continued)

S112833444

CERS TANKS: Site ID: 124547 CERS ID: 10439257 CERS Description: **Chemical Storage Facilities** Evaluation: Eval General Type: **Compliance Evaluation Inspection** 02-09-2015 Eval Date: Violations Found: No Eval Type: Routine done by local agency Eval Notes: Drums of waste motor oil and antifreeze need to be shipped at least every 270 days. Eval Division: San Luis Obispo County Environmental Health Eval Program: HW Eval Source: CERS Eval General Type: **Compliance Evaluation Inspection** 07-08-2016 Eval Date: Violations Found: No Eval Type: Routine done by local agency Annual hazardous waste inspection, good container labeling and record **Eval Notes:** keeping for waste disposal. No violations noted. Eval Division: San Luis Obispo County Environmental Health Eval Program: HW Eval Source: CERS Eval General Type: **Compliance Evaluation Inspection** Eval Date: 09-22-2017 Violations Found: No Eval Type: Routine done by local agency Eval Notes: Facility to close down. Hazardous will be shipped for proper disposal. Shop is neat and clean, waste disposal records on hand. Eval Division: San Luis Obispo County Environmental Health Eval Program: HW Eval Source: CERS Affiliation: Affiliation Type Desc: **CUPA** District Entity Name: SLO County Env Health Entity Title: Not reported Affiliation Address: 2156 Sierra Way Affiliation City: San Luis Obispo Affiliation State: CA Affiliation Country: Not reported Affiliation Zip: 93406 Affiliation Phone: (805) 781-5544 Affiliation Type Desc: Facility Mailing Address Entity Name: Mailing Address Entity Title: Not reported Affiliation Address: 835 CAPITOLIO WAY #1 SAN LUIS OBISPO Affiliation City: Affiliation State: CA Affiliation Country: Not reported Affiliation Zip: 93401 Affiliation Phone: Not reported

MAP FINDINGS

Database(s)

EDR ID Number EPA ID Number

INTERNATIONAL AUTO SERVICE (Continued)

Affiliation Type Desc: Entity Name: Entity Title: Affiliation Address: Affiliation City: Affiliation State: Affiliation Country: Affiliation Zip: Affiliation Phone:

Parent Corporation INTERNATIONAL AUTO SERVICE Not reported Not reported Not reported Not reported Not reported Not reported

Not reported

G28 West 1/8-1/4 0.205 mi. 1084 ft.	INTERNATIONAL AUTO SERVICE 835 CAPITOLIO WAY SAN LUIS OBISPO, CA 93401 Site 2 of 8 in cluster G	Ξ	CUPA Listings HAZNET CERS HAZ WASTE CERS	S110743810 N/A
Relative: Lower Actual: 201 ft.	CUPA SAN LUIS OBISPO: Facility Id: Program Element Code: Program Element: Record Id: Cross Street: Status Code: Status: Latitude: Longitude:	FA0005153 0761 SLO CITY - HAZMAT DISCLOSURE/HWG ONLY > PR0007606 Not reported 02 Inactive, non-billable 35.25741 -120.64339	τQ	
	Facility Id: Program Element Code: Program Element: Record Id: Cross Street: Status Code: Status: Latitude: Longitude:	FA0005153 0762 SLO CITY-HAZARDOUS MATERIALS HANDLER PR0007604 Not reported 01 Active, billable 35.25741 -120.64339	1-4	
	Facility Id: Program Element Code: Program Element: Record Id: Cross Street: Status Code: Status: Latitude: Longitude:	FA0005153 1174 SLO CITY-WASTE STREAM (DE MINIMUS) PR0007605 Not reported 01 Active, billable 35.25741 -120.64339		
	Telephone: 8057829 Mailing Name: Not repo Mailing Address: 835 CAF	181206 EASLEY/OWNER 9558		

Database(s)

EDR ID Number EPA ID Number

INTERNATIONAL AUTO SERVICE (Continued)

San Luis Obispo Gen County: NVD980895338 TSD EPA ID: TSD County: 99 Unspecified oil-containing waste Waste Category: **Disposal Method:** Storage, Bulking, And/Or Transfer Off Site--No Treatment/Reovery (H010-H129) Or (H131-H135) Tons: 0.25 Cat Decode: Unspecified oil-containing waste Storage, Bulking, And/Or Transfer Off Site--No Treatment/Reovery Method Decode: (H010-H129) Or (H131-H135) Facility County: San Luis Obispo envid: S110743810 2013 Year: GEPAID: CAL000343811 DAVID GRUNDFOR Contact: Telephone: 8055930447 Mailing Name: Not reported Mailing Address: 835 CAPITOLIO WAY BAY #1 Mailing City, St, Zip: SAN LUIS OBISPO, CA 934010000 Gen County: San Luis Obispo TSD EPA ID: CAT000613893 Los Angeles TSD County: Waste Category: Not reported **Disposal Method:** Storage, Bulking, And/Or Transfer Off Site--No Treatment/Reovery (H010-H129) Or (H131-H135) Tons: 0.13344 Cat Decode: Not reported Method Decode: Not reported Facility County: Not reported envid: S110743810 Year: 2006 GEPAID: CAL000181206 MATT BEASLEY-OWNER Contact: 8057829558 Telephone: Mailing Name: Not reported Mailing Address: 835 CAPITOLIO LN #8 Mailing City, St, Zip: SAN LUIS OBISPO, CA 934010000 Gen County: Not reported TSD EPA ID: CAD982446858 TSD County: Not reported Waste Category: Unspecified oil-containing waste Storage, Bulking, And/Or Transfer Off Site--No Treatment/Reovery **Disposal Method:** (H010-H129) Or (H131-H135) Tons: 0.16 Cat Decode: Not reported Method Decode: Not reported Facility County: San Luis Obispo envid: S110743810 Year: 2004 GEPAID: CAL000181206 Contact: MATT BEASLEY-OWNER Telephone: 8057829558 Mailing Name: Not reported Mailing Address: 835 CAPITOLIO LN #8

Database(s)

EDR ID Number EPA ID Number

INTERNATIONAL AUTO SERVICE (Continued)

Mailing City, St, Zip:	SAN LUIS OBISPO, CA 934010000
Gen County:	Not reported
TSD EPA ID:	NVD980895338
TSD County:	Not reported
Waste Category:	Unspecified oil-containing waste
Disposal Method:	Disposal, Land Fill
Tons:	0.22
Cat Decode:	Not reported
Method Decode:	Not reported
Facility County:	San Luis Obispo
envid:	S110743810

er Year: 1999 CAL000181206 GEPAID: Contact: MATT BEASLEY Telephone: 000000000 Mailing Name: Not reported Mailing Address: 835 CAPITOLIO LN #8 Mailing City, St, Zip: SAN LUIS OBISPO, CA 934010000 Gen County: Not reported CAD028409019 TSD EPA ID: TSD County: Not reported Waste Category: Unspecified oil-containing waste **Disposal Method:** Treatment, Tank .2502 Tons: Cat Decode: Not reported Method Decode: Not reported Facility County: San Luis Obispo

<u>Click this hyperlink</u> while viewing on your computer to access 2 additional CA_HAZNET: record(s) in the EDR Site Report.

CERS HAZ WASTE:	
Site ID:	5113
CERS ID:	10437682
CERS Description:	Hazardous Waste Generator
Evaluation:	
Eval General Type:	Compliance Evaluation Inspection
Eval Date:	01-21-2014
Violations Found:	No
Eval Type:	Routine done by local agency
Eval Notes:	Not reported
Eval Division:	San Luis Obispo County Environmental Health
Eval Program:	HW
Eval Source:	CERS
Eval General Type:	Compliance Evaluation Inspection
Eval Date:	02-23-2016
Violations Found:	No
Eval Type:	Routine done by local agency
Eval Notes:	Hazardous waste properly stored, disposed of and managed.
	violations noted.
Eval Division:	San Luis Obispo County Environmental Health
Eval Program:	HW
Eval Source:	CERS

S110743810

No

EDR ID Number Database(s) EPA ID Number

INTERNATIONAL AUTO SERVICE (Continued)

S110743810

Eval General Type: **Compliance Evaluation Inspection** 02-23-2016 Eval Date: Violations Found: No Routine done by local agency Eval Type: **Eval Notes:** Please complete a Hazardous Materials Business Plan by the end of March 2016. Eval Division: San Luis Obispo County Environmental Health Eval Program: HMRRP Eval Source: CERS Eval General Type: **Compliance Evaluation Inspection** Eval Date: 03-27-2015 Violations Found: No Eval Type: Routine done by local agency **Eval Notes:** Not reported Eval Division: San Luis Obispo County Environmental Health Eval Program: HMRRP Eval Source: CERS Eval General Type: **Compliance Evaluation Inspection** Eval Date: 03-27-2015 Violations Found: No Eval Type: Routine done by local agency Eval Notes: Facility well maintained, no problems or violations noted. San Luis Obispo County Environmental Health Eval Division: Eval Program: HW Eval Source: CERS Eval General Type: **Compliance Evaluation Inspection** Eval Date: 11-30-2017 Violations Found: No Eval Type: Routine done by local agency **Eval Notes:** Not reported Eval Division: San Luis Obispo County Environmental Health HMRRP Eval Program: Eval Source: CERS Eval General Type: **Compliance Evaluation Inspection** Eval Date: 11-30-2017 Violations Found: No Eval Type: Routine done by local agency Small quantities of hazardous waste in the form of Automatic **Eval Notes:** Transmission Fluid and grease is generated. Hazwaste is properly managed through labeling drums, securely closing drums, and being stored in secondary containment. Good record keeping to document proper disposal is on-going, facility in good order. Business will be placed in Hazardous Materials Handler 1-5 program and submit a Hazardous Materials Business Plan once the request for a User Name & Password are approved by SLO County EHS. No violations noted. Eval Division: San Luis Obispo County Environmental Health Eval Program: HW Eval Source: CERS Affiliation: Affiliation Type Desc: **CUPA** District Entity Name: SLO County Env Health Entity Title: Not reported

2156 Sierra Way

San Luis Obispo

CA

Database(s)

EDR ID Number EPA ID Number

INTERNATIONAL AUTO SERVICE (Continued)

Affiliation Address: Affiliation City: Affiliation State: Affiliation Country: Affiliation Zip: Affiliation Phone:

Affiliation Type Desc: Entity Name: Entity Title: Affiliation Address: Affiliation City: Affiliation State: Affiliation Country: Affiliation Zip: Affiliation Phone:

Affiliation Type Desc: Entity Name: Entity Title: Affiliation Address: Affiliation City: Affiliation State: Affiliation Country: Affiliation Zip: Affiliation Phone:

Affiliation Type Desc: Entity Name: Entity Title: Affiliation Address: Affiliation City: Affiliation State: Affiliation Country: Affiliation Zip: Affiliation Phone:

Affiliation Type Desc: Entity Name: Entity Title: Affiliation Address: Affiliation City: Affiliation State: Affiliation Country: Affiliation Zip: Affiliation Phone:

CERS TANKS: Site ID: CERS ID: CERS Description:

Evaluation: Eval General Type: Eval Date: Violations Found: Not reported 93406 (805) 781-5544 **Environmental Contact** BEASLEY, MATT Not reported 835 CAPITOLIO WAY, UNIT 8 SAN LUIS OBISPO CA Not reported 93401 (805) 782-9558 Facility Mailing Address Mailing Address Not reported 835 CAPITOLIO WAY SAN LUIS OBISPO CA Not reported 93401 Not reported

Legal Owner BEASLEY, MATT Not reported 835 CAPITOLIO WAY SAN LUIS OBISPO CA United States 93401 (805) 782-9558

Parent Corporation AMERICAN GEAR Not reported Not reported Not reported Not reported Not reported Not reported Not reported

5113 10437682 Chemical Storage Facilities

Compliance Evaluation Inspection 01-21-2014 No

Database(s) EPA

EDR ID Number EPA ID Number

INTERNATIONAL AUTO SERVICE (Continued)

ERNATIONAL AUTO SERVICE (Cor	ntinued)	S 1
Eval Type: Eval Notes: Eval Division: Eval Program: Eval Source:	Routine done by local agency Not reported San Luis Obispo County Environmental Health HW CERS	
Eval General Type: Eval Date: Violations Found: Eval Type: Eval Notes: Eval Division: Eval Program: Eval Source:	Compliance Evaluation Inspection 02-23-2016 No Routine done by local agency Hazardous waste properly stored, disposed of and managed. No violations noted. San Luis Obispo County Environmental Health HW CERS	
Eval General Type: Eval Date: Violations Found: Eval Type: Eval Notes: Eval Division: Eval Program: Eval Source:	Compliance Evaluation Inspection 02-23-2016 No Routine done by local agency Please complete a Hazardous Materials Business Plan by the end of March 2016. San Luis Obispo County Environmental Health HMRRP CERS	of
Eval General Type: Eval Date: Violations Found: Eval Type: Eval Notes: Eval Division: Eval Program: Eval Source:	Compliance Evaluation Inspection 03-27-2015 No Routine done by local agency Not reported San Luis Obispo County Environmental Health HMRRP CERS	
Eval General Type: Eval Date: Violations Found: Eval Type: Eval Notes: Eval Division: Eval Program: Eval Source:	Compliance Evaluation Inspection 03-27-2015 No Routine done by local agency Facility well maintained, no problems or violations noted. San Luis Obispo County Environmental Health HW CERS	
Eval General Type: Eval Date: Violations Found: Eval Type: Eval Notes: Eval Division: Eval Program: Eval Source:	Compliance Evaluation Inspection 11-30-2017 No Routine done by local agency Not reported San Luis Obispo County Environmental Health HMRRP CERS	
Eval General Type: Eval Date: Violations Found: Eval Type:	Compliance Evaluation Inspection 11-30-2017 No Routine done by local agency	

EDR ID Number Database(s) **EPA ID Number**

INTERNATIONAL AUTO SERVICE (Continued)

S110743810 **Eval Notes:** Small quantities of hazardous waste in the form of Automatic Transmission Fluid and grease is generated. Hazwaste is properly managed through labeling drums, securely closing drums, and being stored in secondary containment. Good record keeping to document proper disposal is on-going, facility in good order. Business will be placed in Hazardous Materials Handler 1-5 program and submit a Hazardous Materials Business Plan once the request for a User Name & Password are approved by SLO County EHS. No violations noted. Eval Division: San Luis Obispo County Environmental Health Eval Program: HW Eval Source: CERS Affiliation: Affiliation Type Desc: **CUPA** District Entity Name: SLO County Env Health Entity Title: Not reported Affiliation Address: 2156 Sierra Way Affiliation City: San Luis Obispo Affiliation State: CA Not reported Affiliation Country: Affiliation Zip: 93406 Affiliation Phone: (805) 781-5544 Affiliation Type Desc: **Environmental Contact** Entity Name: BEASLEY, MATT Entity Title: Not reported Affiliation Address: 835 CAPITOLIO WAY, UNIT 8 Affiliation City: SAN LUIS OBISPO Affiliation State: CA Affiliation Country: Not reported Affiliation Zip: 93401 Affiliation Phone: (805) 782-9558 Affiliation Type Desc: Facility Mailing Address Entity Name: Mailing Address Entity Title: Not reported Affiliation Address: 835 CAPITOLIO WAY Affiliation City: SAN LUIS OBISPO Affiliation State: CA Affiliation Country: Not reported Affiliation Zip: 93401 Affiliation Phone: Not reported Affiliation Type Desc: Legal Owner Entity Name: BEASLEY, MATT Entity Title: Not reported 835 CAPITOLIO WAY Affiliation Address: Affiliation City: SAN LUIS OBISPO Affiliation State: CA United States Affiliation Country: Affiliation Zip: 93401 (805) 782-9558 Affiliation Phone: Parent Corporation Affiliation Type Desc: AMERICAN GEAR Entity Name: Entity Title: Not reported Affiliation Address: Not reported

TC5421864.2s Page 118

Database(s)

EDR ID Number EPA ID Number

	INTERNATIONAL AUTO SERVIC	E (Continued)		S110743810
	Affiliation City: Affiliation State: Affiliation Country:	Not reported Not reported Not reported		
	Affiliation Zip: Affiliation Phone:	Not reported Not reported		
G29 West 1/8-1/4	RC'S AUTOMOTIVE 835 CAPITOLIO WAY UNIT 6 SAN LUIS OBISPO, CA 93401		CUPA Listings	S117845170 N/A
0.205 mi. 1084 ft.	Site 3 of 8 in cluster G			
Relative:	CUPA SAN LUIS OBISPO:			
Lower Actual: 201 ft.	Facility Id: Program Element Code: Program Element: Record Id: Cross Street: Status Code: Status: Latitude: Longitude: Facility Id: Program Element Code: Program Element: Record Id:	FA0005154 0755 SLO CITY- STATE SITE SURCHARGE PR0007609 Not reported 02 Inactive, non-billable Not reported Not reported FA0005154 0762 SLO CITY-HAZARDOUS MATERIALS HANDLER 1-4 PR0007607		
	Cross Street: Status Code: Status: Latitude: Longitude:	Not reported 02 Inactive, non-billable Not reported Not reported		
	Facility Id: Program Element Code: Program Element: Record Id: Cross Street: Status Code: Status: Latitude: Longitude:	FA0005154 1176 SLO CITY- WASTE GENERATOR (1-5 waste streams) PR0007608 Not reported 02 Inactive, non-billable Not reported Not reported		
30 SSW 1/8-1/4 0.212 mi. 1121 ft.	CALIFORNIA COOPERAGE 880 INDUSTRIAL WAY SAN LUIS OBISPO, CA 93401		RCRA-SQG FINDS ECHO	1000252339 CAD11273779
Polativo	PCPA-SOC.			

Relative: Lower	RCRA-SQG: Date form received by a	agency: 09/01/1996
Actual: 202 ft.	Facility name: Facility address:	CALIFORNIA COOPERAGE 880 INDUSTRIAL WAY SAN LUIS OBISPO, CA 93401
	EPA ID:	CAD112737796

796

TC5421864.2s Page 119

Database(s)

EDR ID Number EPA ID Number

CALIFORNIA COOPERAGE (Continued) Mailing address: INDUSTRIAL WAY SAN LUIS OBISPO, CA 93401 Not reported Contact: Contact address: Not reported Not reported Contact country: US Contact telephone: Not reported Contact email: Not reported EPA Region: 09 Classification: Small Small Quantity Generator Description: Handler: generates more than 100 and less than 1000 kg of hazardous waste during any calendar month and accumulates less than 6000 kg of hazardous waste at any time; or generates 100 kg or less of hazardous waste during any calendar month, and accumulates more than 1000 kg of hazardous waste at any time **Owner/Operator Summary:** Owner/operator name: NOT REQUIRED Owner/operator address: NOT REQUIRED NOT REQUIRED, ME 99999 Owner/operator country: Not reported Owner/operator telephone: 415-555-1212 Owner/operator email: Not reported Owner/operator fax: Not reported Owner/operator extension: Not reported Legal status: Private Owner/Operator Type: Operator Owner/Op start date: Not reported Owner/Op end date: Not reported CALIFORNIA COOPERAGE Owner/operator name: Owner/operator address: NOT REQUIRED NOT REQUIRED, ME 99999 Owner/operator country: Not reported 415-555-1212 Owner/operator telephone: Owner/operator email: Not reported Not reported Owner/operator fax: Owner/operator extension: Not reported Legal status: Private Owner Owner/Operator Type: Owner/Op start date: Not reported Owner/Op end date: Not reported Handler Activities Summary: U.S. importer of hazardous waste: No Mixed waste (haz. and radioactive): No Recycler of hazardous waste: No Transporter of hazardous waste: No Treater, storer or disposer of HW: No Underground injection activity: No On-site burner exemption: No Furnace exemption: No Used oil fuel burner: No Used oil processor: No User oil refiner: No Used oil fuel marketer to burner: No

1000252339

Database(s)

EDR ID Number EPA ID Number

	CALIFORNIA COOPERAGE (Con	tinued)	1000252339
	Used oil Specification markete		
	Used oil transfer facility:	No	
	Used oil transporter:	No	
	Violation Status:	No violations found	
	FINDS:		
	Registry ID:	110002667418	
	Conservation events and and treat, s program sta	ation System s a national information system that supports the Resource on and Recovery Act (RCRA) program through the tracking of activities related to facilities that generate, transport, tore, or dispose of hazardous waste. RCRAInfo allows RCRA aff to track the notification, permit, compliance, and action activities required under RCRA.	
		yperlink while viewing on your computer to access INDS: detail in the EDR Site Report.	
	ECHO:		
	Envid:	1000252339	
	Registry ID:	110002667418	
	DFR URL:	http://echo.epa.gov/detailed-facility-report?fid=110002667418	
		······································	
G31 West 1/8-1/4 0.216 mi. 1138 ft	JBL CHEMICAL CO INC 825 CAPITOLIO WAY SAN LUIS OBISPO, CA 93401 Site 4 of 8 in cluster G	RCRA NonGen / NLR FINDS ECHO	1000106861 CAD072256019
West 1/8-1/4 0.216 mi. 1138 ft.	825 CAPITOLIO WAY SAN LUIS OBISPO, CA 93401 Site 4 of 8 in cluster G	FINDS	
West 1/8-1/4 0.216 mi.	825 CAPITOLIO WAY SAN LUIS OBISPO, CA 93401 Site 4 of 8 in cluster G RCRA NonGen / NLR:	FINDS ECHO	
West 1/8-1/4 0.216 mi. 1138 ft. Relative: Lower	825 CAPITOLIO WAY SAN LUIS OBISPO, CA 93401 Site 4 of 8 in cluster G RCRA NonGen / NLR: Date form received by agency	FINDS ECHO	
West 1/8-1/4 0.216 mi. 1138 ft. Relative:	825 CAPITOLIO WAY SAN LUIS OBISPO, CA 93401 Site 4 of 8 in cluster G RCRA NonGen / NLR:	FINDS ECHO	
West 1/8-1/4 0.216 mi. 1138 ft. Relative: Lower Actual:	825 CAPITOLIO WAY SAN LUIS OBISPO, CA 93401 Site 4 of 8 in cluster G RCRA NonGen / NLR: Date form received by agency Facility name:	r: 12/02/1980 JBL CHEMICAL CO INC	
West 1/8-1/4 0.216 mi. 1138 ft. Relative: Lower Actual:	825 CAPITOLIO WAY SAN LUIS OBISPO, CA 93401 Site 4 of 8 in cluster G RCRA NonGen / NLR: Date form received by agency Facility name: Facility address: EPA ID:	r: 12/02/1980 JBL CHEMICAL CO INC 825 CAPITOLIO WAY SAN LUIS OBISPO, CA 93401 CAD072256019	
West 1/8-1/4 0.216 mi. 1138 ft. Relative: Lower Actual:	825 CAPITOLIO WAY SAN LUIS OBISPO, CA 93401 Site 4 of 8 in cluster G RCRA NonGen / NLR: Date form received by agency Facility name: Facility address:	r: 12/02/1980 JBL CHEMICAL CO INC 825 CAPITOLIO WAY SAN LUIS OBISPO, CA 93401 CAD072256019 CAPITOLIO WAY	
West 1/8-1/4 0.216 mi. 1138 ft. Relative: Lower Actual:	825 CAPITOLIO WAY SAN LUIS OBISPO, CA 93401 Site 4 of 8 in cluster G RCRA NonGen / NLR: Date form received by agency Facility name: Facility address: EPA ID: Mailing address:	r: 12/02/1980 JBL CHEMICAL CO INC 825 CAPITOLIO WAY SAN LUIS OBISPO, CA 93401 CAD072256019 CAPITOLIO WAY SAN LUIS OBISPO, CA 93401	
West 1/8-1/4 0.216 mi. 1138 ft. Relative: Lower Actual:	825 CAPITOLIO WAY SAN LUIS OBISPO, CA 93401 Site 4 of 8 in cluster G RCRA NonGen / NLR: Date form received by agency Facility name: Facility address: EPA ID: Mailing address: Contact:	FINDS ECHO JBL CHEMICAL CO INC 825 CAPITOLIO WAY SAN LUIS OBISPO, CA 93401 CAD072256019 CAPITOLIO WAY SAN LUIS OBISPO, CA 93401 ENVIRONMENTAL MANAGER	
West 1/8-1/4 0.216 mi. 1138 ft. Relative: Lower Actual:	825 CAPITOLIO WAY SAN LUIS OBISPO, CA 93401 Site 4 of 8 in cluster G RCRA NonGen / NLR: Date form received by agency Facility name: Facility address: EPA ID: Mailing address:	FINDS ECHO JBL CHEMICAL CO INC 825 CAPITOLIO WAY SAN LUIS OBISPO, CA 93401 CAD072256019 CAPITOLIO WAY SAN LUIS OBISPO, CA 93401 ENVIRONMENTAL MANAGER 825 CAPITOLIO WAY	
West 1/8-1/4 0.216 mi. 1138 ft. Relative: Lower Actual:	825 CAPITOLIO WAY SAN LUIS OBISPO, CA 93401 Site 4 of 8 in cluster G RCRA NonGen / NLR: Date form received by agency Facility name: Facility address: EPA ID: Mailing address: Contact: Contact: Contact address:	FINDS ECHO JBL CHEMICAL CO INC 825 CAPITOLIO WAY SAN LUIS OBISPO, CA 93401 CAD072256019 CAPITOLIO WAY SAN LUIS OBISPO, CA 93401 ENVIRONMENTAL MANAGER 825 CAPITOLIO WAY SAN LUIS OBISPO, CA 93401	
West 1/8-1/4 0.216 mi. 1138 ft. Relative: Lower Actual:	825 CAPITOLIO WAY SAN LUIS OBISPO, CA 93401 Site 4 of 8 in cluster G RCRA NonGen / NLR: Date form received by agency Facility name: Facility address: EPA ID: Mailing address: Contact:	FINDS ECHO JBL CHEMICAL CO INC 825 CAPITOLIO WAY SAN LUIS OBISPO, CA 93401 CAD072256019 CAPITOLIO WAY SAN LUIS OBISPO, CA 93401 ENVIRONMENTAL MANAGER 825 CAPITOLIO WAY	
West 1/8-1/4 0.216 mi. 1138 ft. Relative: Lower Actual:	825 CAPITOLIO WAY SAN LUIS OBISPO, CA 93401 Site 4 of 8 in cluster G RCRA NonGen / NLR: Date form received by agency Facility name: Facility address: EPA ID: Mailing address: Contact: Contact country:	FINDS ECHO JBL CHEMICAL CO INC 825 CAPITOLIO WAY SAN LUIS OBISPO, CA 93401 CAD072256019 CAPITOLIO WAY SAN LUIS OBISPO, CA 93401 ENVIRONMENTAL MANAGER 825 CAPITOLIO WAY SAN LUIS OBISPO, CA 93401 US	
West 1/8-1/4 0.216 mi. 1138 ft. Relative: Lower Actual:	825 CAPITOLIO WAY SAN LUIS OBISPO, CA 93401 Site 4 of 8 in cluster G RCRA NonGen / NLR: Date form received by agency Facility name: Facility address: EPA ID: Mailing address: Contact: Contact address: Contact country: Contact telephone: Contact telephone: Contact email: EPA Region:	r: 12/02/1980 JBL CHEMICAL CO INC 825 CAPITOLIO WAY SAN LUIS OBISPO, CA 93401 CAD072256019 CAPITOLIO WAY SAN LUIS OBISPO, CA 93401 ENVIRONMENTAL MANAGER 825 CAPITOLIO WAY SAN LUIS OBISPO, CA 93401 US 805-544-8524	
West 1/8-1/4 0.216 mi. 1138 ft. Relative: Lower Actual:	825 CAPITOLIO WAY SAN LUIS OBISPO, CA 93401 Site 4 of 8 in cluster G RCRA NonGen / NLR: Date form received by agency Facility name: Facility address: EPA ID: Mailing address: Contact: Contact: Contact address: Contact country: Contact telephone: Contact telephone: Contact email: EPA Region: Land type:	FINDS ECHO JBL CHEMICAL CO INC 825 CAPITOLIO WAY SAN LUIS OBISPO, CA 93401 CAD072256019 CAPITOLIO WAY SAN LUIS OBISPO, CA 93401 ENVIRONMENTAL MANAGER 825 CAPITOLIO WAY SAN LUIS OBISPO, CA 93401 US 805-544-8524 Not reported 09 Facility is not located on Indian land. Additional information is not known.	
West 1/8-1/4 0.216 mi. 1138 ft. Relative: Lower Actual:	825 CAPITOLIO WAY SAN LUIS OBISPO, CA 93401 Site 4 of 8 in cluster G RCRA NonGen / NLR: Date form received by agency Facility name: Facility address: EPA ID: Mailing address: Contact: Contact address: Contact country: Contact country: Contact telephone: Contact telephone: Contact email: EPA Region: Land type: Classification:	FINDS ECHO JBL CHEMICAL CO INC 825 CAPITOLIO WAY SAN LUIS OBISPO, CA 93401 CAD072256019 CAPITOLIO WAY SAN LUIS OBISPO, CA 93401 ENVIRONMENTAL MANAGER 825 CAPITOLIO WAY SAN LUIS OBISPO, CA 93401 US 805-544-8524 Not reported 09 Facility is not located on Indian land. Additional information is not known. Non-Generator	
West 1/8-1/4 0.216 mi. 1138 ft. Relative: Lower Actual:	825 CAPITOLIO WAY SAN LUIS OBISPO, CA 93401 Site 4 of 8 in cluster G RCRA NonGen / NLR: Date form received by agency Facility name: Facility address: EPA ID: Mailing address: Contact: Contact: Contact address: Contact country: Contact telephone: Contact telephone: Contact email: EPA Region: Land type:	FINDS ECHO JBL CHEMICAL CO INC 825 CAPITOLIO WAY SAN LUIS OBISPO, CA 93401 CAD072256019 CAPITOLIO WAY SAN LUIS OBISPO, CA 93401 ENVIRONMENTAL MANAGER 825 CAPITOLIO WAY SAN LUIS OBISPO, CA 93401 US 805-544-8524 Not reported 09 Facility is not located on Indian land. Additional information is not known.	
West 1/8-1/4 0.216 mi. 1138 ft. Relative: Lower Actual:	825 CAPITOLIO WAY SAN LUIS OBISPO, CA 93401 Site 4 of 8 in cluster G RCRA NonGen / NLR: Date form received by agency Facility name: Facility address: EPA ID: Mailing address: Contact: Contact country: Contact country: Contact telephone: Contact telephone: Contact telephone: Contact email: EPA Region: Land type: Classification: Description:	FINDS ECHO JBL CHEMICAL CO INC 825 CAPITOLIO WAY SAN LUIS OBISPO, CA 93401 CAD072256019 CAPITOLIO WAY SAN LUIS OBISPO, CA 93401 ENVIRONMENTAL MANAGER 825 CAPITOLIO WAY SAN LUIS OBISPO, CA 93401 US 805-544-8524 Not reported 09 Facility is not located on Indian land. Additional information is not known. Non-Generator	
West 1/8-1/4 0.216 mi. 1138 ft. Relative: Lower Actual:	825 CAPITOLIO WAY SAN LUIS OBISPO, CA 93401 Site 4 of 8 in cluster G RCRA NonGen / NLR: Date form received by agency Facility name: Facility address: EPA ID: Mailing address: Contact: Contact country: Contact country: Contact telephone: Contact telephone: Contact telephone: Contact email: EPA Region: Land type: Classification: Description:	FINDS ECHO JBL CHEMICAL CO INC 825 CAPITOLIO WAY SAN LUIS OBISPO, CA 93401 CAD072256019 CAPITOLIO WAY SAN LUIS OBISPO, CA 93401 ENVIRONMENTAL MANAGER 825 CAPITOLIO WAY SAN LUIS OBISPO, CA 93401 US 805-544-8524 Not reported 09 Facility is not located on Indian land. Additional information is not known. Non-Generator Handler: Non-Generators do not presently generate hazardous waste	
West 1/8-1/4 0.216 mi. 1138 ft. Relative: Lower Actual:	825 CAPITOLIO WAY SAN LUIS OBISPO, CA 93401 Site 4 of 8 in cluster G RCRA NonGen / NLR: Date form received by agency Facility name: Facility address: EPA ID: Mailing address: Contact: Contact country: Contact country: Contact telephone: Contact telephone: Contact telephone: Contact email: EPA Region: Land type: Classification: Description:	FINDS ECHO JBL CHEMICAL CO INC 825 CAPITOLIO WAY SAN LUIS OBISPO, CA 93401 CAD072256019 CAPITOLIO WAY SAN LUIS OBISPO, CA 93401 ENVIRONMENTAL MANAGER 825 CAPITOLIO WAY SAN LUIS OBISPO, CA 93401 US 805-544-8524 Not reported 09 Facility is not located on Indian land. Additional information is not known. Non-Generator	
West 1/8-1/4 0.216 mi. 1138 ft. Relative: Lower Actual:	825 CAPITOLIO WAY SAN LUIS OBISPO, CA 93401 Site 4 of 8 in cluster G RCRA NonGen / NLR: Date form received by agency Facility name: Facility address: EPA ID: Mailing address: Contact: Contact country: Contact country: Contact telephone: Contact telephone: Contact telephone: Contact email: EPA Region: Land type: Classification: Description: Owner/Operator Summary: Owner/Operator name:	FINDS ECHO JBL CHEMICAL CO INC 825 CAPITOLIO WAY SAN LUIS OBISPO, CA 93401 CAD072256019 CAPITOLIO WAY SAN LUIS OBISPO, CA 93401 ENVIRONMENTAL MANAGER 825 CAPITOLIO WAY SAN LUIS OBISPO, CA 93401 US 805-544-8524 Not reported 09 Facility is not located on Indian land. Additional information is not known. Non-Generator Handler: Non-Generators do not presently generate hazardous waste	

Database(s)

EDR ID Number EPA ID Number

JBL CHEMICAL CO INC (Continued)

Owner/operator telephone:	415-555-1212
Owner/operator email:	Not reported
Owner/operator fax:	Not reported
Owner/operator extension:	Not reported
Legal status:	Private
Owner/Operator Type:	Operator
Owner/Op start date:	Not reported
Owner/Op end date:	Not reported
Owner/operator name:	JBL CHEMICAL CO INC
Owner/operator address:	NOT REQUIRED
	NOT REQUIRED, ME 99999
Owner/operator country:	Not reported
Owner/operator telephone:	415-555-1212
Owner/operator email:	Not reported
Owner/operator fax:	Not reported
Owner/operator extension:	Not reported
Legal status:	Private
Owner/Operator Type:	Owner
Owner/Op start date:	Not reported
Owner/Op end date:	Not reported
Owner/Op end date.	Notreponed
Handler Activities Summary:	
U.S. importer of hazardous wa	
Mixed waste (haz. and radioad	,
Recycler of hazardous waste:	No
Transporter of hazardous was	
Treater, storer or disposer of I	
Underground injection activity	: No
On-site burner exemption:	No
Furnace exemption:	No
Used oil fuel burner:	No
Used oil processor:	No
User oil refiner:	No
Used oil fuel marketer to burn	er: No
Used oil Specification markete	er: No
Used oil transfer facility:	No
Used oil transporter:	No
Violation Status:	No violations found
Evaluation Action Summary:	
Evaluation date:	04/26/1985
Evaluation:	COMPLIANCE EVALUATION INSPECTION ON-SITE
Area of violation:	Not reported
Date achieved compliance:	Not reported
Evaluation lead agency:	State
FINDS:	
Registry ID:	110002656680
Registry ID.	110002656689
Environmental Interest/Information	ation System
	s a national information system that supports the Resource
	on and Recovery Act (RCRA) program through the tracking of
	activities related to facilities that generate, transport,
	tore, or dispose of bazardous waste, BCRAInfo allows BCRA

and treat, store, or dispose of hazardous waste. RCRAInfo allows RCRA

1000106861

G32

..

MAP FINDINGS

EDR ID Number Database(s)

EPA ID Number

JBL CHEMICAL CO INC (Continued)

GUY'S INDEPENDENT PORSCHE

1000106861

program staff to track the notification, permit, compliance, and corrective action activities required under RCRA.

Click this hyperlink while viewing on your computer to access additional FINDS: detail in the EDR Site Report.

ECHO: Envid: Registry ID: DFR URL:

1000106861 110002656689 http://echo.epa.gov/detailed-facility-report?fid=110002656689

CUPA Listings	S113062328
HAZNET	N/A

WNW 1/8-1/4 0.216 mi	850 CAPITOLIO WAY SAN LUIS OBISPO, CA 9	401	HAZNE	t n/a
1138 ft.	Site 5 of 8 in cluster G			
0.216 mi. 1138 ft. Relative: Lower Actual: 206 ft.	CUPA SAN LUIS OBISF Facility Id: Program Element Cou Program Element: Record Id: Cross Street: Status Code: Status: Latitude: Longitude: Facility Id: Program Element: Record Id: Cross Street: Status Code: Status: Latitude: Longitude: Facility Id: Program Element Cou Program Element: Record Id: Cross Street: Status Code: Status: Latitude: Longitude: Facility Id: Program Element: Record Id: Cross Street: Status Code: Status: Latitude: Longitude: Status: Latitude: Longitude:	FA0005156 SLO CITY- STATE SITE SURCHARGE PR0007615 Not reported 02 Inactive, non-billable Not reported FA0005156 FA0005156 SLO CITY-HAZARDOUS MATERIALS HANN PR0007613 Not reported 02 Inactive, non-billable Not reported Not reported Not reported FA0005156		
	Year: GEPAID: Contact: Telephone: Mailing Name:	113062328 005 AL000108140 UY OBER 055459323 ot reported 50 CAPITOLIO WAY BLDG A		
			TC54	21864 2s Pag

Database(s)

EDR ID Number EPA ID Number

GUY'S INDEPENDENT PORSCHE (Continued)

Mailing City, St, Zip: SAN LUIS OBISPO, CA 934017125 Not reported Gen County: TSD EPA ID: NVD980895338 TSD County: Not reported Waste Category: Oil/water separation sludge Disposal, Land Fill **Disposal Method:** Tons: 0.37 Cat Decode: Not reported Method Decode: Not reported Facility County: San Luis Obispo envid: S113062328 Year: 2000 GEPAID: CAL000108140 Contact: GUY OBER Telephone: 8055459323 Mailing Name: Not reported Mailing Address: 850 CAPITOLIO WAY BLDG A Mailing City, St, Zip: SAN LUIS OBISPO, CA 934017125 Gen County: Not reported TSD EPA ID: CAD982446858 TSD County: Not reported Aqueous solution with total organic residues less than 10 percent Waste Category: **Disposal Method: Transfer Station** Tons: 0.14 Cat Decode: Not reported Method Decode: Not reported Facility County: San Luis Obispo S113062328 envid: Year: 1999 GEPAID: CAL000108140 Contact: GUY OBER Telephone: 000000000 Mailing Name: Not reported Mailing Address: 850 CAPITOLIO WAY BLDG A Mailing City, St, Zip: SAN LUIS OBISPO, CA 934017125 Gen County: Not reported CAD982446858 TSD EPA ID: TSD County: Not reported Waste Category: Aqueous solution with total organic residues less than 10 percent **Disposal Method:** Transfer Station Tons: .2501 Cat Decode: Not reported Method Decode: Not reported Facility County: San Luis Obispo envid: S113062328 Year: 1998 GEPAID: CAL000108140 GUY OBER Contact: Telephone: 000000000 Mailing Name: Not reported Mailing Address: 850 CAPITOLIO WAY BLDG A Mailing City, St, Zip: SAN LUIS OBISPO, CA 934017125 Gen County: Not reported TSD EPA ID: CAD980887418

Database(s)

EDR ID Number EPA ID Number

GUY'S INDEPENDENT PORSCHE (Continued)

TSD County: Waste Category: Disposal Method: Tons: Cat Decode: Method Decode: Facility County:	Not reported Aqueous solution with total organic residues less than 10 percent Transfer Station .2085 Not reported Not reported San Luis Obispo
envid: Year:	S113062328 1997
GEPAID:	CAL000108140
Contact:	GUY OBER
Telephone:	00000000
Mailing Name:	Not reported
Mailing Address:	850 CAPITOLIO WAY BLDG A
Mailing City,St,Zip:	SAN LUIS OBISPO, CA 934017125
Gen County:	Not reported
TSD EPA ID:	CAD982446858
TSD County:	Not reported
Waste Category:	Aqueous solution with total organic residues less than 10 percent Transfer Station
Disposal Method: Tons:	.1876
Cat Decode:	Not reported
Method Decode:	Not reported
Facility County:	San Luis Obispo
·····	

<u>Click this hyperlink</u> while viewing on your computer to access 6 additional CA_HAZNET: record(s) in the EDR Site Report.

33 ENE 1/8-1/4	SAN LUIS BRICK INC SAN LUIS OBISPO (Coun	ty), CA	US MINES	1011126130 N/A
0.220 mi. 1162 ft.				
Relative: Higher Actual: 269 ft.	US MINES: Mine ID: SIC code(s): Entity name: Company: Status: Status date: Operation Class: Number of shops: Number of plants: Latitude: Longitude:	0400603 145904 000000 000000 000000 000000 000000 SAN LUIS BRICK PLANT SAN LUIS BRICK INC 4 19790627 non-Coal Mining 0 0 0 00 00 00 000 00 00		

Database(s)

EDR ID Number EPA ID Number

G34 WNW 1/8-1/4 0.225 mi.	ALFA KLEEN 840 CAPITOLIO WAY B SAN LUIS OBISPO, CA 93401 Site 6 of 8 in cluster C		CUPA Listings	S117845191 N/A
0.225 ml. 1189 ft. Relative: Lower Actual: 203 ft.	Site 6 of 8 in cluster G CUPA SAN LUIS OBISPO: Facility Id: Program Element Code: Program Element: Record Id: Cross Street: Status Code: Status: Latitude: Longitude: Facility Id: Program Element Code: Program Element: Record Id: Cross Street: Status Code: Status: Latitude: Longitude: Facility Id: Program Element: Record Id: Cross Street: Status Code: Status: Latitude: Longitude: Facility Id: Program Element Code: Status: Latitude: Longitude: Status Code: Status Code:	FA0005312 0755 SLO CITY- STATE SITE SURCHARGE PR0007990 Not reported 02 Inactive, non-billable Not reported Not reported FA0005312 0763 SLO CITY-HAZARDOUS MATERIALS HANDLER 5-10 PR0007989 Not reported 02 Inactive, non-billable Not reported Not reported Not reported SLO CITY-WASTE STREAM (DE MINIMUS) PR0017217 Not reported 01 Active, billable Not reported Not reported Not reported		
35 West 1/8-1/4 0.230 mi. 1213 ft.	COLE CHRYSLER DODGE 3550 BROAD ST SAN LUIS OBISPO, CA 93401	CE	CUPA Listings RS HAZ WASTE	S108202806 N/A
Relative: Lower Actual: 194 ft.	CUPA SAN LUIS OBISPO: Facility Id: Program Element Code: Program Element: Record Id: Cross Street: Status Code: Status: Latitude: Longitude: Facility Id: Program Element Code: Program Element: Record Id: Cross Street: Status Code:	FA0006945 0755 SLO CITY- STATE SITE SURCHARGE PR0007342 Not reported 02 Inactive, non-billable 35.25592 -120.64520 FA0006945 0763 SLO CITY-HAZARDOUS MATERIALS HANDLER 5-10 PR0007340 Not reported 01		

MAP FINDINGS

COLE CHRYSLER DODGE (Continued)

MAP FINDINGS

Database(s)

EDR ID Number EPA ID Number

Status:	Active, billable
Latitude:	35.25592
Longitude:	-120.64520
Facility Id:	FA0006945
Program Element Code:	1176
Program Element:	SLO CITY- WASTE GENERATOR (1-5 waste streams)
Record Id:	PR0007341
Cross Street:	Not reported
Status Code:	01
Status:	Active, billable
Latitude:	35.25592
Longitude:	-120.64520
CERS HAZ WASTE: Site ID: CERS ID: CERS Description:	107274 10438453 Hazardous Waste Generator
Evaluation: Eval General Type: Eval Date: Violations Found: Eval Type: Eval Notes: Eval Division: Eval Program: Eval Source:	Compliance Evaluation Inspection 06-19-2014 No Routine done by local agency Not reported San Luis Obispo County Environmental Health HMRRP CERS
Eval General Type:	Compliance Evaluation Inspection
Eval Date:	06-19-2014
Violations Found:	No
Eval Type:	Routine done by local agency
Eval Notes:	Not reported
Eval Division:	San Luis Obispo County Environmental Health
Eval Program:	HW
Eval Source:	CERS
Eval General Type:	Compliance Evaluation Inspection
Eval Date:	08-15-2017
Violations Found:	No
Eval Type:	Routine done by local agency
Eval Notes:	Good compliance with hazwaste regulations. No violations noted.
Eval Division:	San Luis Obispo County Environmental Health
Eval Program:	HW
Eval Source:	CERS
Eval General Type: Eval Date: Violations Found: Eval Type: Eval Notes: Eval Division: Eval Program: Eval Source:	Compliance Evaluation Inspection 08-15-2017 No Routine done by local agency Hazardous Materials Business Plan will be updated and submitted on line via EZ Submit Portal this week. No violations noted. Good employee training program in place and good record keeping. San Luis Obispo County Environmental Health HMRRP CERS

Database(s) E

EDR ID Number EPA ID Number

COLE CHRYSLER DODGE (Continued)

E CHRYSLER DODGE (Continued) S10820
Eval General Type:	Compliance Evaluation Inspection
Eval Date:	10-31-2016
Violations Found:	No
Eval Type:	Routine done by local agency
Eval Notes:	Electronic version of Hazardous Materials Business Plan has been updated and submitted to "EZ Submit Portal" as required. Facility in full compliance with this program, updated changes to management and emergency contact information. No violations noted during facility inspection.
Eval Division:	San Luis Obispo County Environmental Health
Eval Program: Eval Source:	HMRRP CERS
Eval General Type: Eval Date: Violations Found: Eval Type:	Compliance Evaluation Inspection 10-31-2016 No Routine done by local agency
Eval Notes:	Hazardous Materials Business Plan to be updated and submitted no later than November 14, 2016. Good employee training program with written documenation.
Eval Division: Eval Program: Eval Source:	San Luis Obispo County Environmental Health HMRRP CERS
Eval General Type:	Compliance Evaluation Inspection
Eval Date:	10-31-2016
Violations Found:	No
Eval Type: Eval Notes:	Routine done by local agency Improve housekeeping in waste oil storage area, near oil filter crushing machine. Oil spillage can be tracked out of storage area to
Eval Division: Eval Program: Eval Source:	crushing machine. Oil spillage can be tracked out of storage area to outside pavement so clean up spills as they occur and maintain in a clean, dry state. Also, two small lithium batteries were noted in small garbage can near auto tech work area - batteries are recyclable so provide a container for recycling near tech work areas. All else ok. Good record keeping for hazardous waste disposal San Luis Obispo County Environmental Health HW CERS
Eval General Type:	Compliance Evaluation Inspection
Eval Date:	10-31-2016
Violations Found:	No Reutine date by least agapty
Eval Type: Eval Notes:	Routine done by local agency Noted several small spills in oil room - please clean these up as they occur to prevent tracking oil outside of room and onto asphalt. There is a creek directly behind the parking lot where sheen could enter the creek. Also noted two small lithium batteries in the trash which were recovered along with a small aerosol can of throttle Body cleaner. This was also recovered and all will be properly recycled/used/properly disposed of. Alll else ok.
Eval Division:	San Luis Obispo County Environmental Health
Eval Program:	HW
Eval Source:	CERS
Eval General Type:	Compliance Evaluation Inspection
Eval Date:	12-21-2015
Violations Found:	No

EDR ID Number Database(s) EPA ID Number

.... COLE

8202806

OLE CHRYSLER DODGE (Con	tinued)	S108
Eval Type: Eval Notes:	Routine done by local agency Hazardous Materials Business Plan has been updated and subm line via E Z Submit Portal. No violations noted during facility inspection. Please update and re-submit the HMBP during the firs quarter of CY 2016.	
Eval Division: Eval Program: Eval Source:	San Luis Obispo County Environmental Health HMRRP CERS	
Eval Source.	GERG	
Eval General Type:	Compliance Evaluation Inspection	
Eval Date:	12-21-2015	
Violations Found: Eval Type:	No Routine done by local agency	
Eval Notes:	Hazwaste properly labeled and stored. Good record keeping, no	
	violations noted.	
Eval Division:	San Luis Obispo County Environmental Health	
Eval Program:	HW	
Eval Source:	CERS	
Coordinates:		
Site ID:	107274	
Facility Name:	COLE CHRYSLER DODGE	
Env Int Type Code:	HWG	
Program ID:	10438453	
Coord Name:	Not reported	
Ref Point Type Desc:	Center of a facility or station.	
Latitude:	35.256150	
Longitude:	-120.644190	
Affiliation:		
Affiliation Type Desc:	CUPA District	
Entity Name:	SLO County Env Health	
Entity Title:	Not reported	
Affiliation Address:	2156 Sierra Way	
Affiliation City:	San Luis Obispo	
Affiliation State:	CA	
Affiliation Country:	Not reported	
Affiliation Zip:	93406	
Affiliation Phone:	(805) 781-5544	
Affiliation Type Desc:	Environmental Contact	
Entity Name:	Jacob Long	
Entity Title:	Not reported	
Affiliation Address:	3550 Broad St	
Affiliation City:	San Luis Obispo	
Affiliation State:	Ca	
Affiliation Country: Affiliation Zip:	Not reported 93401	
Affiliation Phone:	(805) 549-7311	
Affiliation Type Desc:	Facility Mailing Address	
Entity Name:	Mailing Address	
Entity Title:	Not reported	
Affiliation Address:	3550 BROAD ST	
Affiliation City:	SAN LUIS OBISPO	
Affiliation State:	CA	

Database(s)

EDR ID Number EPA ID Number

COLE CHRYSLER DODGE (Continued)

Affiliation Country: Not reported Affiliation Zip: 93401 Affiliation Phone: Not reported Affiliation Type Desc: Legal Owner COLE, JEFF Entity Name: Entity Title: Not reported Affiliation Address: 3550 BROAD ST Affiliation City: SAN LUIS OBISPO Affiliation State: CA Affiliation Country: **United States** Affiliation Zip: 93401 Affiliation Phone: Affiliation Type Desc: Operator Entity Name: Entity Title: Affiliation Address: Affiliation City: Affiliation State: Affiliation Country: Affiliation Zip: Affiliation Phone:

Affiliation Type Desc: Entity Name: Entity Title: Affiliation Address: Affiliation City: Affiliation State: Affiliation Country: Affiliation Zip: Affiliation Phone:

(805) 543-7321 Cole Chrysler Dodge Jeep Fiat Not reported Not reported Not reported Not reported Not reported Not reported (805) 543-7321 Parent Corporation COLE CHRYSLER DODGE Not reported Not reported Not reported Not reported Not reported

Not reported

Not reported

G36 ABSOLUTE AUTO TECH West 805 CAPITOLIO WAY 1/8-1/4 SAN LUIS OBISPO, CA 93401

0.231 mi. 1219 ft.

Site 7 of 8 in cluster G

Relative: Lower Actual: 198 ft.	CUPA SAN LUIS OBISPO: Facility Id: Program Element Code: Program Element: Record Id: Cross Street: Status Code: Status: Latitude: Longitude:	FA0008233 0761 SLO CITY - HAZMAT DISCLOSURE/HWG ONLY > TQ PR0007488 Not reported 04 Active, exempt from billing 35.25713 -120.64400
	Facility Id: Program Element Code: Program Element: Record Id: Cross Street: Status Code:	FA0008233 0762 SLO CITY-HAZARDOUS MATERIALS HANDLER 1-4 PR0007486 Not reported 02

S108202806

CUPA Listings S110374725 CERS HAZ WASTE N/A

Database(s)

EDR ID Number EPA ID Number

ABSOLUTE AUTO TECH (Continued)

BSOLUTE AUTO TECH (Cont	inued) S1103
Status:	Inactive, non-billable
Latitude:	35.25713
Longitude:	-120.64400
Facility Id:	FA0008233
Program Element Code:	1176
Program Element:	SLO CITY- WASTE GENERATOR (1-5 waste streams)
Record Id:	PR0007487
Cross Street:	Not reported
Status Code:	01
Status:	Active, billable
Latitude:	35.25713
Longitude:	-120.64400
CERS HAZ WASTE:	
Site ID:	2695
CERS ID:	10439611
CERS Description:	Hazardous Waste Generator
Violations:	
Site ID:	2695
Site Name:	ABSOLUTE AUTO TECH
Violation Date:	03-05-2015
Citation:	22 CCR 12 66262.34(f) - California Code of Regulations, Title 22,
Malatian Description	Chapter 12, Section(s) 66262.34(f)
Violation Description:	Failure to properly label hazardous waste accumulation containers with
	the following requirements: "Hazardous Waste", name and address of the
	generator, physical and chemical characteristics of the Hazardous
Violation Notae	Waste, and starting accumulation date.
Violation Notes: Violation Division:	Returned to compliance on 03/05/2015.
Violation Program:	San Luis Obispo County Environmental Health HW
Violation Source:	CERS
Evaluation:	
Eval General Type:	Compliance Evaluation Inspection
Eval Date:	01-21-2014
Violations Found:	No
Eval Type:	Routine done by local agency
Eval Notes:	Not reported
Eval Division:	San Luis Obispo County Environmental Health
Eval Program:	HW
Eval Source:	CERS
Eval General Type:	Compliance Evaluation Inspection
Eval Date:	02-23-2016
Violations Found:	No
Eval Type:	Routine done by local agency
Eval Notes:	Hazardous waster properly stored, handled, labeled and disposed. No violations noted.
Eval Division:	San Luis Obispo County Environmental Health
Eval Program:	HW
Eval Source:	CERS
Eval General Type:	Compliance Evaluation Inspection
Eval Date:	02-23-2016
Violations Found:	No

EDR ID Number Database(s) EPA ID Number

ABSOLUTE AUTO TECH (Continued)

ABSOLUTE AUTO TECH (Continued)		51
Eval Type:	Routine done by local agency	
Eval Notes:	Please complete an updated Hazardous Materials Business Plan for	
	Calendar Year 2016. All else ok.	
Eval Division:	San Luis Obispo County Environmental Health	
Eval Program:	HMRRP	
Eval Source:	CERS	
Eval General Type:	Compliance Evaluation Inspection	
Eval Date:	03-05-2015	
Violations Found:	No	
Eval Type:	Routine done by local agency	
Eval Notes:	Not reported	
Eval Division:	San Luis Obispo County Environmental Health	
Eval Program:	HMRRP	
Eval Source:	CERS	
Eval General Type:	Compliance Evaluation Inspection	
Eval Date:	03-05-2015	
Violations Found:	Yes	
Eval Type:	Routine done by local agency	
Eval Notes:	Small container of mixed fuel was not labeled - violation corrected	
	during site visit.	
Eval Division:	San Luis Obispo County Environmental Health	
Eval Program:	HW	
Eval Source:	CERS	
	02110	
Coordinates:	0005	
Site ID:		
Facility Name:	ABSOLUTE AUTO TECH	
Env Int Type Code:	HWG	
Program ID:	10439611	
Coord Name:	Not reported	
Ref Point Type Desc:	Center of a facility or station.	
Latitude:	35.257130	
Longitude:	-120.644000	
Affiliation:		
Affiliation Type Desc:	CUPA District	
Entity Name:	SLO County Env Health	
Entity Title:	Not reported	
Affiliation Address:	2156 Sierra Way	
Affiliation City:	San Luis Obispo	
Affiliation State:	CA	
Affiliation Country:	Not reported	
Affiliation Zip:	93406	
Affiliation Phone:	(805) 781-5544	
Affiliation Turne Desci	Desumant Dransfor	
Affiliation Type Desc:	Document Preparer	
Entity Name:	Charlotte Ornellas	
Entity Title:	Not reported	
Affiliation Address:	Not reported	
Affiliation City:	Not reported	
Affiliation State:	Not reported	
Affiliation Country:	Not reported	
Affiliation Zip:	Not reported	
Affiliation Phone:	Not reported	

Database(s)

EDR ID Number EPA ID Number

ABSOLUTE AUTO TECH (Continued)

Affiliation Type Desc: Entity Name: Entity Title: Affiliation Address: Affiliation City: Affiliation State: Affiliation Country: Affiliation Zip: Affiliation Phone:

Affiliation Type Desc: Entity Name: Entity Title: Affiliation Address: Affiliation City: Affiliation State: Affiliation Country: Affiliation Zip: Affiliation Phone:

Affiliation Type Desc: Entity Name: Entity Title: Affiliation Address: Affiliation City: Affiliation State: Affiliation Country: Affiliation Zip: Affiliation Phone:

Affiliation Type Desc: Entity Name: Entity Title: Affiliation Address: Affiliation City: Affiliation State: Affiliation Country: Affiliation Zip: Affiliation Phone:

Affiliation Type Desc: Entity Name: Entity Title: Affiliation Address: Affiliation City: Affiliation State: Affiliation Country: Affiliation Zip: Affiliation Phone:

Affiliation Type Desc: Entity Name: Entity Title: Affiliation Address: Affiliation City: Affiliation State: Affiliation Country: Environmental Contact ORNELLAS, JASON Not reported 805 CAPITOLIO WAY SAN LUIS OBISPO CA Not reported 93401 (805) 547-1062

Facility Mailing Address Mailing Address Not reported 805 CAPITOLIO WAY SAN LUIS OBISPO CA Not reported 93401 Not reported

Identification Signer Charlotte Ornellas Office Manager Not reported Not reported Not reported Not reported Not reported Not reported

Legal Owner ORNELLAS, JASON Not reported 805 CAPITOLIO WAY SAN LUIS OBISPO CA United States 93401 (805) 547-1062

Operator Jason Ornellas Not reported Not reported Not reported Not reported Not reported (805) 547-1062

Parent Corporation ABSOLUTE AUTO TECH Not reported Not reported Not reported Not reported Not reported

Map ID Direction		MAP FINDINGS		
Distance Elevation	Site		Database(s)	EDR ID Number EPA ID Number
	ABSOLUTE AUTO TECH (Cont	inued)		S110374725
	Affiliation Zip: Affiliation Phone:	Not reported Not reported		
37 NE 1/8-1/4 0.231 mi. 1221 ft.	VERIZON WIRELESS TANK FAI 3740 ORCUTT RD SAN LUIS OBISPO, CA 93401	RM ROAD	CUPA Listings CERS	S110744136 N/A
1221 ft. Relative: Higher Actual: 286 ft.	CUPA SAN LUIS OBISPO: Facility Id: Program Element Code: Program Element: Record Id: Cross Street: Status Code: Status: Latitude: Longitude: Facility Id: Program Element Code: Program Element: Record Id: Cross Street: Status Code: Status: Latitude: Longitude: Facility Id: Program Element Code: Program Element Code: Program Element Code: Program Element: Record Id: Cross Street: Status Code: Status: Latitude: Longitude: Status: Latitude: Longitude: Status: Latitude: Longitude: Status: Latitude: Longitude: Status: Latitude: Longitude: CERS TANKS: Site ID: CERS ID: CERS Description:	FA0007444 0726 HAZMAT DISCLOSURE - 1-4 HAZARDOUS MATERIA PR0011463 Not reported 01 Active, billable 35.25864 -120.63288 FA0008335 0726 HAZMAT DISCLOSURE - 1-4 HAZARDOUS MATERIA PR0014092 Not reported 02 Inactive, non-billable 35.26100 -120.63432 FA0008699 0726 HAZMAT DISCLOSURE - 1-4 HAZARDOUS MATERIA PR0014622 Not reported 02 Inactive, non-billable Not reported 02 Inactive, non-billable Not reported 02 Inactive, non-billable Not reported 04 Mot reported Not reported N	LS	
	Evaluation: Eval General Type: Eval Date: Violations Found: Eval Type: Eval Notes: Eval Division: Eval Program: Eval Source:	Compliance Evaluation Inspection 02-03-2016 No Routine done by local agency Not reported San Luis Obispo County Environmental Health HMRRP CERS		

Eval General Type: Eval Date: Compliance Evaluation Inspection 02-06-2015

Database(s)

EDR ID Number EPA ID Number

VEF

VERIZON WIRELESS TANK FARM ROAD (Continued)		
Violations Found: Eval Type: Eval Notes: Eval Division: Eval Program: Eval Source:	No Routine done by local agency Not reported San Luis Obispo County Environmental Health HMRRP CERS	
Eval General Type: Eval Date: Violations Found: Eval Type: Eval Notes: Eval Notes: Eval Division: Eval Program: Eval Source:	Compliance Evaluation Inspection 02-07-2014 No Routine done by local agency Not reported San Luis Obispo County Environmental Health HMRRP CERS	
Eval General Type: Eval Date: Violations Found: Eval Type: Eval Notes: Eval Division: Eval Program: Eval Source:	Compliance Evaluation Inspection 03-27-2017 No Routine done by local agency Not reported San Luis Obispo County Environmental Health HMRRP CERS	
Coordinates: Site ID: Facility Name: Env Int Type Code: Program ID: Coord Name: Ref Point Type Desc: Latitude: Longitude:	406554 Verizon Wireless Tank Farm Road HMBP 10145467 Not reported Center of a facility or station. 35.258390 -120.632540	
Affiliation: Affiliation Type Desc: Entity Name: Entity Title: Affiliation Address: Affiliation Address: Affiliation City: Affiliation State: Affiliation Country: Affiliation Zip: Affiliation Phone:	CUPA District SLO County Env Health Not reported 2156 Sierra Way San Luis Obispo CA Not reported 93406 (805) 781-5544	
Affiliation Type Desc: Entity Name: Entity Title: Affiliation Address: Affiliation City: Affiliation State: Affiliation Country: Affiliation Zip: Affiliation Phone:	Document Preparer debra voth Not reported Not reported Not reported Not reported Not reported Not reported Not reported	

Database(s)

EDR ID Number EPA ID Number

VERIZON WIRELESS TANK FARM ROAD (Continued)

Affiliation Type Desc: Entity Name: Entity Title: Affiliation Address: Affiliation City: Affiliation State: Affiliation Country: Affiliation Zip: Affiliation Phone:

Affiliation Type Desc: Entity Name: Entity Title: Affiliation Address: Affiliation City: Affiliation State: Affiliation Country: Affiliation Zip: Affiliation Phone:

Affiliation Type Desc: Entity Name: Entity Title: Affiliation Address: Affiliation City: Affiliation State: Affiliation Country: Affiliation Zip: Affiliation Phone:

Affiliation Type Desc: Entity Name: Entity Title: Affiliation Address: Affiliation City: Affiliation State: Affiliation Country: Affiliation Zip: Affiliation Phone:

Affiliation Type Desc: Entity Name: Entity Title: Affiliation Address: Affiliation City: Affiliation State: Affiliation Country: Affiliation Zip: Affiliation Phone:

Affiliation Type Desc: Entity Name: Entity Title: Affiliation Address: Affiliation City: Affiliation State: Affiliation Country: Environmental Contact Environmental Compliance Not reported 295 Parkshore Drive Folsom CA Not reported 95630 (866) 694-2415

Facility Mailing Address Mailing Address Not reported 295 Parkshore Drive Folsom CA Not reported 95630 Not reported

Identification Signer armand delgado environmental compliance mgr Not reported Not reported Not reported Not reported Not reported Not reported

Legal Owner Verizon Wireless Not reported 295 Parkshore Drive Folsom CA United States 95630 (866) 694-2415

Operator Verizon Wireless Not reported Not reported Not reported Not reported Not reported (866) 694-2415

Parent Corporation Verizon Wireless [Northern California] Not reported Not reported Not reported Not reported Not reported

Database(s)

EDR ID Number EPA ID Number

	VERIZON WIRELESS TANK FARM Affiliation Zip: Affiliation Phone:	Not reported Not reported		
H38 NW 1/8-1/4 0.234 mi. 1236 ft.	BULLOCK WAREHOUSE 3428 BULLOCK LN SAN LUIS OBISPO, CA 93401 Site 1 of 2 in cluster H	Ні	LUST ST CORTESE CERS	S102425900 N/A
Relative:	LUST:			
Lower	Lead Agency:	SAN LUIS OBISPO, CITY OF		
Actual:	Case Type:	LUST Cleanup Site		
217 ft.	Geo Track:	http://geotracker.waterboards.ca.gov/profile_report.a	asp?global_id=1	0607900022
	Global Id:	T0607900022		
	Latitude:	35.2596298		
	Longitude:	-120.642602		
	Status:	Completed - Case Closed		
	Status Date: Case Worker:	04/11/1989 UST		
	RB Case Number:	117		
	Local Agency:	SAN LUIS OBISPO, CITY OF		
	File Location:	Not reported		
	Local Case Number:	Not reported		
	Potential Media Affect:	Soil		
	Potential Contaminants of Con	cern: Gasoline		
	Site History:	Not reported		
	LUST:			
	Global Id:	T0607900022		
	Contact Type:	Local Agency Caseworker		
	Contact Name:	UST CASE WORKER		
	Organization Name:	SAN LUIS OBISPO, CITY OF		
	Address:	Not reported		
	City:	SAN LUIS OBISPO		
	Email:	Not reported		
	Phone Number:	8057817560		
	LUST:	T0007000022		
	Global Id:	T0607900022		
	Action Type: Date:	Other 04/29/1988		
	Action:	Leak Reported		
		Louir roportou		
	Global Id:	T0607900022		
	Action Type:	Other		
	Date:	04/29/1988		
	Action:	Leak Discovery		
	LUST:	T000700000		
	Global Id:	T0607900022		
	Status: Status Date:	Open - Case Begin Date 04/29/1988		
	Status Date.	U4/23/1300		
	Global Id:	T0607900022		
	Status:	Open - Remediation		

Database(s)

EDR ID Number EPA ID Number

BULLOCK WAREHOUSE (Continued)

Global Id:	T0607900022
Status:	Completed - Case Closed
Status Date:	04/11/1989

LUST REG 3:

UST REG 3:	
Region:	3
Regional Board:	Central Coast Region
Facility County:	San Luis Obispo
Global ID:	T0607900022
Status:	Case Closed
Case Number:	117
Local Case Num:	Not reported
Case Type:	S
Substance:	Gasoline
Quantity:	Not reported
Abatement Method:	Excavate and Treat - remove contaminated soil and treat (includes
	spreading or land farming)
Leak Source:	Tank
Leak Cause:	Structure Failure
How Stopped:	Not reported
How Discovered:	Tank Closure
Release Date:	04/29/1988
Discovered Date:	4/29/88
Enter Date:	05/03/1988
Stop Date:	Not reported
Review Date:	05/02/1988
Enforce Date:	Not reported
Close Date:	4/11/89
Enforcement Type:	Not reported
Responsible Party:	Not reported
RP Address:	Not reported
Contact:	Not reported
Cross Street:	SOUTH
Local Agency:	San Luis Obispo, San Luis Obispo County
Lead Agency:	Local Agency
Staff Initials:	FJD
Confirm Leak:	Not reported
Workplan:	Not reported
Prelim Assess:	Not reported
Pollution Char:	
Remedial Plan:	Not reported
Remedial Action:	5/2/88
Monitoring:	11
Pilot Program:	UST
Interim Action:	0
Funding:	Not reported
MTBE Class:	*
Max MTBE Grnd Wtr:	Not reported
Max MTBE Soil:	Not reported
Max MTBE Data:	11
MTBE Tested:	NT
Lat/Long:	35.2596298 / -120.642602
Soil Qualifier:	Not reported
Grnd Wtr Qualifier:	Not reported
Mtbe Concentratn:	0
Mtbe Fuel:	1

Database(s)

EDR ID Number **EPA ID Number**

S102425900

BULLOCK WAREHOUSE (Continued)

Org Name: Not reported Basin Plan: 10.24 Beneficial: Not reported Priority: 0 UST Cleanup Fund ID: Not reported Suspended: Not reported Operator: Not reported Water System: ELKS LODGE #322 Well Name: WELL #1 Distance From Well: 0 4000671-001 Assigned Name: Not reported Summary: HIST CORTESE: Region: CORTESE Facility County Code: 40 LTNKA Reg By: Reg Id: 117 CERS TANKS: 248484 Site ID: CERS ID: T0607900022 **CERS** Description: Leaking Underground Storage Tank Cleanup Site Affiliation: Affiliation Type Desc: Local Agency Caseworker Entity Name: UST CASE WORKER - SAN LUIS OBISPO, CITY OF Entity Title: Not reported Affiliation Address: Not reported SAN LUIS OBISPO Affiliation City: Affiliation State: CA Affiliation Country: Not reported Affiliation Zip: Not reported Affiliation Phone: 8057817560 AMK FOOD SERVICES, INC. 820/830 CAPITOLIO WAY SAN LUIS OBISPO, CA 93401

CUPA Listings S117845169 CERS HAZ WASTE N/A CERS

1277 ft. Site 8 of 8 in cluster G CUPA SAN LUIS OBISPO: **Relative:**

G39

West

1/8-1/4

Lower

Actual:

200 ft.

0.242 mi.

Program Element:

Program Element Code:

Facility Id:

Record Id:

Status:

Latitude:

Longitude:

Facility Id:

Program Element: Record Id:

Cross Street:

Status Code:

SLO CITY - HAZMAT DISCLOSURE/HWG ONLY < TQ PR0007603 Not reported 02 Inactive, non-billable Not reported Not reported FA0005152 Program Element Code: 0767 HAZARDOUS MATERIALS HANDLER CAT 6 - SLO CITY PR0007601

FA0005152

0760

Database(s)

EDR ID Number EPA ID Number

AMK

MK FOOD SERVICES, INC. (Co	ontinued)
Cross Street:	Not reported
Status Code:	02
Status:	Inactive, non-billable
Latitude: Longitude:	Not reported Not reported
Longhade.	Notrepolica
Facility Id:	FA0005152
Program Element Code: Program Element:	1176 SLO CITY- WASTE GENERATOR (1-5 waste streams)
Record Id:	PR0007602
Cross Street:	Not reported
Status Code:	02
Status: Latitude:	Inactive, non-billable Not reported
Longitude:	Not reported
Longhudo.	
CERS HAZ WASTE:	
Site ID:	5625
CERS ID: CERS Description:	10437595 Hazardous Waste Generator
Affiliation:	
Affiliation Type Desc:	CUPA District
Entity Name:	SLO County Env Health
Entity Title:	Not reported
Affiliation Address:	2156 Sierra Way
Affiliation City: Affiliation State:	San Luis Obispo CA
Affiliation Country:	Not reported
Affiliation Zip:	93406
Affiliation Phone:	(805) 781-5544
Affiliation Type Desc:	Facility Mailing Address
Entity Name:	Mailing Address
Entity Title:	Not reported
Affiliation Address: Affiliation City:	820/830 CAPITOLIO WAY SAN LUIS OBISPO
Affiliation State:	CA
Affiliation Country:	Not reported
Affiliation Zip:	93401
Affiliation Phone:	Not reported
Affiliation Type Desc:	Legal Owner
Entity Name:	AMK FOOD SERVICES, INC
Entity Title:	Not reported
Affiliation Address: Affiliation City:	830 CAPITOLIO WAY SAN LUIS OBISPO
Affiliation State:	CA
Affiliation Country:	United States
Affiliation Zip:	93401
Affiliation Phone:	(805) 544-7600
Affiliation Type Desc:	Parent Corporation
Entity Name:	AMK FOOD SERVICES, INC.
Entity Title: Affiliation Address:	Not reported
Affiliation Address: Affiliation City:	Not reported Not reported
e.c.y.	

5625

10437595

Database(s)

EDR ID Number EPA ID Number

AMK FOOD SERVICES, INC. (Continued)

Affiliation State:Not reportedAffiliation Country:Not reportedAffiliation Zip:Not reportedAffiliation Phone:Not reported

CERS TANKS: Site ID: CERS ID: CERS Description:

Affiliation: Affiliation Type Desc: Entity Name: Entity Title: Affiliation Address: Affiliation City: Affiliation Country: Affiliation Country: Affiliation Zip: Affiliation Phone:

> Affiliation Type Desc: Entity Name: Entity Title: Affiliation Address: Affiliation City: Affiliation State: Affiliation Country: Affiliation Zip: Affiliation Phone:

> Affiliation Type Desc: Entity Name: Entity Title: Affiliation Address: Affiliation City: Affiliation State: Affiliation Country: Affiliation Zip: Affiliation Phone:

> Affiliation Type Desc: Entity Name: Entity Title: Affiliation Address: Affiliation City: Affiliation State: Affiliation Country: Affiliation Zip: Affiliation Phone:

CUPA District SLO County Env Health Not reported 2156 Sierra Way San Luis Obispo CA Not reported 93406 (805) 781-5544 Facility Mailing Address Mailing Address Not reported 820/830 CAPITOLIO WAY SAN LUIS OBISPO CA Not reported 93401 Not reported Legal Owner AMK FOOD SERVICES, INC Not reported 830 CAPITOLIO WAY SAN LUIS OBISPO

Chemical Storage Facilities

CA United States 93401 (805) 544-7600 Parent Corporation AMK FOOD SERVIC

AMK FOOD SERVICES, INC. Not reported Not reported

Database(s) EPA ID

EDR ID Number EPA ID Number

H40 WNW 1/8-1/4 0.243 mi.	NATIONAL RESO-PHONIC GUIT 871 VIA ESTEBAN #B SAN LUIS OBISPO, CA 93401	ARS CUPA Listings S112186031 CERS HAZ WASTE N/A CERS
1285 ft.	Site 2 of 2 in cluster H	
Relative: Lower Actual: 212 ft.	CUPA SAN LUIS OBISPO: Facility Id: Program Element Code: Program Element: Record Id: Cross Street: Status Code: Status: Latitude: Longitude:	FA0008991 0760 SLO CITY - HAZMAT DISCLOSURE/HWG ONLY < TQ PR0015132 Not reported 02 Inactive, non-billable Not reported Not reported
	Facility Id: Program Element Code: Program Element: Record Id: Cross Street: Status Code: Status: Latitude: Longitude: Facility Id: Program Element Code: Program Element: Record Id: Cross Street: Status Code: Status: Latitude:	FA0008991 0762 SLO CITY-HAZARDOUS MATERIALS HANDLER 1-4 PR0018776 Not reported 01 Active, billable Not reported Not reported FA0008991 1176 SLO CITY- WASTE GENERATOR (1-5 waste streams) PR0015131 Not reported 01 Active, billable Not reported
	Longitude:	Not reported
	CERS HAZ WASTE: Site ID: CERS ID: CERS Description: Evaluation: Eval General Type:	51180 10438792 Hazardous Waste Generator Compliance Evaluation Inspection
	Eval Date: Violations Found: Eval Type: Eval Notes: Eval Division: Eval Program: Eval Source:	06-23-2015 No Routine done by local agency Not reported San Luis Obispo County Environmental Health HMRRP CERS
	Eval General Type: Eval Date: Violations Found: Eval Type: Eval Notes: Eval Division:	Compliance Evaluation Inspection 06-23-2015 No Routine done by local agency Waste containers properly labeled, good record keeping for hazwaste disposal. San Luis Obispo County Environmental Health

Database(s)

EDR ID Number EPA ID Number

NATIONAL RESO-PHONIC GUITARS (Continued)

F 1 B		
Eval Program:	HW	
Eval Source:	CERS	
Eval General Type:	Compliance Evaluation Inspection	
Eval Date:	06-28-2016	
Violations Found:	No	
Eval Type:	Routine done by local agency	
Eval Notes:	Facility in good order. Only waste stream is solvent & waste paint.	
	Compressed gas cylinders are less than 200 cubic feet capacity. Good	Ч
	employee training program and record keeping, as well as waste	ŭ
	disposal records. No violations noted during facility inspection.	
Eval Division:	San Luis Obispo County Environmental Health	
Eval Program:	HW	
Eval Source:	CERS	
Affiliation:		
Affiliation Type Desc:	CUPA District	
Entity Name:	SLO County Env Health	
Entity Title:	Not reported	
Affiliation Address:	2156 Sierra Way	
Affiliation City:	San Luis Obispo	
Affiliation State:	CA	
Affiliation Country:	Not reported	
Affiliation Zip:	93406	
Affiliation Phone:	(805) 781-5544	
Affiliation Type Desc:	Facility Mailing Address	
Entity Name:	Mailing Address	
Entity Title:	Not reported	
Affiliation Address:	871 VIA ESTEBAN #B	
Affiliation City:	SAN LUIS OBISPO	
Affiliation State:	CA	
Affiliation Country:	Not reported	
Affiliation Zip:	93401	
Affiliation Phone:	Not reported	
Affiliation Type Desc:	Parent Corporation	
Entity Name:	NATIONAL RESO-PHONIC GUITARS	
Entity Title:	Not reported	
Affiliation Address:	Not reported	
Affiliation City:	Not reported	
Affiliation State:	Not reported	
Affiliation Country:	Not reported	
Affiliation Zip:	Not reported	
Affiliation Phone:	Not reported	
CERS TANKS:		
Site ID:	51180	
CERS ID:	10438792	
CERS Description:	Chemical Storage Facilities	
Evaluation:		
Eval General Type:	Compliance Evaluation Inspection	
Eval Date:	06-23-2015	
Violations Found:	No	
Eval Type:	Routine done by local agency	

Database(s) EP

EDR ID Number EPA ID Number

NATIONAL RESO-PHONIC GUITARS (Continued)

San Luis Obispo County Environmental Health HMRRP CERS
HMRRP
CERS
Compliance Evaluation Inspection
06-23-2015
No
Routine done by local agency
Waste containers properly labeled, good record keeping for hazwaste disposal.
San Luis Obispo County Environmental Health
HW
CERS
Compliance Evaluation Inspection
06-28-2016
No
Routine done by local agency
Facility in good order. Only waste stream is solvent & waste paint.
Compressed gas cylinders are less than 200 cubic feet capacity. Good
employee training program and record keeping, as well as waste
disposal records. No violations noted during facility inspection.
San Luis Obispo County Environmental Health
HW
CERS
CUPA District
SLO County Env Health Not reported
2156 Sierra Way
San Luis Obispo
CA Not reported
Not reported
93406
(805) 781-5544
Facility Mailing Address
Mailing Address
Not reported
871 VIA ESTEBAN #B
SAN LUIS OBISPO
CA
Not reported
93401
Not reported
Parent Corporation
NATIONAL RESO-PHONIC GUITARS
Not reported
Not reported Not reported
Not reported
Not reported
Not reported Not reported

MAP FINDINGS

Database(s)

EDR ID Number EPA ID Number

41 CCW			ENVIROSTOR	S103674757
SSW 1/4-1/2	870 INDUSTRIAL WY SAN LUIS OBISPO, CA 93401		AST CUPA Listings	N/A
0.261 mi.			CERS	
1377 ft.			CERS TANKS	
Relative:			CERS HAZ WASTE	
Lower	ENVIROSTOR:			
Actual:	,	l0250001 Refer: RWQCB		
197 ft.		01/15/1992		
		Not reported		
	51	listorical		
		Historical		
		Not reported		
		NONE SPECIFIED		
	5,	NONE SPECIFIED		
		Not reported		
		Referred - Not Assigned Cleanup Sacramento		
		35		
	-	7		
		Not reported		
		NO NONE SPECIFIED		
		Not reported		
	-	85.25282		
	5	120.6419		
		NONE SPECIFIED		
		NONE SPECIFIED		
	Potential Description:	NONE SPECIFIED		
	Alias Name:	40250001		
	Alias Type:	Envirostor ID Number		
	Completed Info:			
	Completed Area Name:	Not reported		
	Completed Sub Area Nam Completed Document Typ	•		
	Completed Date:	Not reported		
	Comments:	Not reported		
		Not reported		
	Future Area Name: Future Sub Area Name:	Not reported Not reported		
	Future Document Type:	Not reported		
	Future Due Date:	Not reported		
	Schedule Area Name:	Not reported		
	Schedule Sub Area Name Schedule Document Type:	•		
	Schedule Due Date:	Not reported		
	Schedule Revised Date:	Not reported		
	AST:	Vacuation: Not reported		
	Certified Unified Program	Agencies: Not reported SCHLOSSBERG, DAVID		
	Total Gallons:	Not reported		
	CERSID:	10436728		

Database(s)

EDR ID Number EPA ID Number

POLY PERFORMANCE (Continued)

Facility ID: Not reported Business Name: POLY PERFORMANCE Phone: 8057832060 Not reported Fax: Mailing Address: 870 INDUSTRIAL WAY SAN LUIS OBISPO Mailing Address City: Mailing Address State: CA 93401 Mailing Address Zip Code: Operator Name: Dave Schlossberg **Operator Phone:** 8057832060 **Owner Phone:** 8057832060 **Owner Mail Address:** 870 INDUSTRIAL WY Owner State: CA Owner Zip Code: 93401 United States **Owner Country:** Property Owner Name: Not reported Property Owner Phone: Not reported Property Owner Mailing Address: Not reported Property Owner City: Not reported Property Owner Stat : Not reported Property Owner Zip Code: Not reported Property Owner Country: Not reported EPAID: CAL000360132 CUPA SAN LUIS OBISPO: Facility Id: FA0004688 Program Element Code: 0762 Program Element: SLO CITY-HAZARDOUS MATERIALS HANDLER 1-4 Record Id: PR0014493 Not reported Cross Street: Status Code: 01 Status: Active, billable Latitude: 35.25274 Longitude: -120.64190 FA0004688 Facility Id: Program Element Code: 1176 Program Element: SLO CITY- WASTE GENERATOR (1-5 waste streams) Record Id: PR0012505 Cross Street: Not reported Status Code: 01 Status: Active, billable Latitude: 35.25274 -120.64190 Longitude: CERS TANKS: Site ID: 144311 CERS ID: 10436728 CERS Description: **Chemical Storage Facilities** Violations: Site ID: 144311 Site Name: POLY PERFORMANCE Violation Date: 12-08-2014 Citation: 40 CFR 1 265.173 - U.S. Code of Federal Regulations, Title 40, Chapter 1, Section(s) 265.173 Violation Description: Failure to properly close hazardous waste containers when not in

EDR ID Number Database(s) EPA ID Number

POLY PERFORMANCE (Continued)

•=•• =••• •••• ••• ••• (•••••••••••••••	
Violation Notes:	active use. Returned to compliance on 12/08/2014. Hazardous waste label on waste oil drum has faded facility contact information. Please refresh label with a permanent marker. Note: violation corrected same day.
Violation Division:	· · ·
Violation Division:	San Luis Obispo County Environmental Health
Violation Program:	HW
Violation Source:	CERS
Site ID:	144311
Site Name:	POLY PERFORMANCE
Violation Date:	12-15-2016
Citation:	22 CCR 12 66262.34(f) - California Code of Regulations, Title 22,
ondaion.	Chapter 12, Section(s) 66262.34(f)
Violation Description:	Failure to properly label hazardous waste accumulation containers and portable tanks with the following requirements: "Hazardous Waste", name and address of the generator, physical and chemical characteristics of the Hazardous Waste, and starting accumulation
	date.
Violation Notes:	Returned to compliance on 12/23/2016.
Violation Division:	San Luis Obispo County Environmental Health
Violation Program:	HW
Violation Source:	CERS
Evaluation:	
Eval General Type:	Compliance Evaluation Inspection
Eval Date:	12-08-2014
Violations Found:	Yes
Eval Type:	Routine done by local agency
Eval Notes:	Not reported
Eval Division:	San Luis Obispo County Environmental Health
Eval Program:	HW
Eval Source:	CERS
Eval General Type:	Compliance Evaluation Inspection
Eval Date:	12-15-2016
Violations Found:	No
Eval Type:	Routine done by local agency
Eval Notes:	Hazardous Materials Business Plan has been updated and submitted electronically via "EZ Submit Portal". No violations noted at time of
	inspection.
Eval Division:	San Luis Obispo County Environmental Health
Eval Program:	HMRRP
Eval Source:	CERS
Eval General Type:	Compliance Evaluation Inspection
Eval Date:	12-15-2016
Violations Found:	Yes
Eval Type:	Routine done by local agency
Eval Notes:	All drums of hazardous waste are securely closed. Small container of waste antifreeze was not labeled but they completed a hazwaste label and placed it on the container - minor violation corrected at time of inspection. No other violations noted during facility inspection.
Eval Division:	San Luis Obispo County Environmental Health
Eval Program:	HW
Eval Source:	CERS
	Compliance Evoluction Increation
Eval General Type:	Compliance Evaluation Inspection

Affiliation Type Desc:

MAP FINDINGS

Database(s)

EDR ID Number EPA ID Number

POLY PERFORMANCE (Continued) S103674757 Eval Date: 12-16-2015 Violations Found: No Eval Type: Routine done by local agency Eval Notes: Continue efforts to provide employees with annual safety training and keep documentation. Hazardous Materials Business Plan has been updated and submitted electronically for CY 2015 - please update and re-submit between Jan. 2016 & March 2016. No violations noted during facility inspection. Eval Division: San Luis Obispo County Environmental Health Eval Program: HMRRP Eval Source: CERS Eval General Type: **Compliance Evaluation Inspection** Eval Date: 12-16-2015 Violations Found: No Eval Type: Routine done by local agency Drums of waste motor oil and oil filters are properly stored and Eval Notes: labeled. Keep drums covered during rain events to prevent water from mixing with contents of hazardous waste drums. Please send copies of Hazardous Waste Manifests for CY 2015 as an attachment to an email to me (kboyle@slocity.org). Eval Division: San Luis Obispo County Environmental Health Eval Program: НW Eval Source: CERS Eval General Type: **Compliance Evaluation Inspection** Eval Date: 12-08-2014 Violations Found: No Eval Type: Routine done by local agency **Eval Notes:** Annual inspection. HMBP is being completed and will be submitted before year's end. Eval Division: San Luis Obispo County Environmental Health Eval Program: HMRRP Eval Source: CERS Affiliation: Affiliation Type Desc: **CUPA** District Entity Name: SLO County Env Health Entity Title: Not reported Affiliation Address: 2156 Sierra Way Affiliation City: San Luis Obispo Affiliation State: CA Affiliation Country: Not reported Affiliation Zip: 93406 Affiliation Phone: (805) 781-5544 Affiliation Type Desc: Document Preparer **Bobbie Cunningham** Entity Name: Entity Title: Not reported Affiliation Address: Not reported Not reported Affiliation City: Affiliation State: Not reported Not reported Affiliation Country: Affiliation Zip: Not reported Affiliation Phone: Not reported

Environmental Contact

TC5421864.2s Page 148

Database(s)

EDR ID Number EPA ID Number

POLY PERFORMANCE (Continued)

Entity Name: Mark Hesser Entity Title: Not reported Affiliation Address: 870 Industrial Way Affiliation City: San Luis Obispo Affiliation State: CA Affiliation Country: Not reported Affiliation Zip: 93401 Affiliation Phone: (805) 706-0364 Affiliation Type Desc: Facility Mailing Address Entity Name: Mailing Address Entity Title: Not reported Affiliation Address: 870 INDUSTRIAL WAY Affiliation City: SAN LUIS OBISPO Affiliation State: CA Not reported Affiliation Country: Affiliation Zip: 93401 Affiliation Phone: Not reported Affiliation Type Desc: Identification Signer Entity Name: **Bobbie Cunningham** Entity Title: Controller Affiliation Address: Not reported Affiliation City: Not reported Not reported Affiliation State: Affiliation Country: Not reported Affiliation Zip: Not reported Affiliation Phone: Not reported Affiliation Type Desc: Legal Owner Entity Name: SCHLOSSBERG, DAVID Entity Title: Not reported 870 INDUSTRIAL WY Affiliation Address: SAN LUIS OBISPO Affiliation City: Affiliation State: CA Affiliation Country: United States Affiliation Zip: 93401 (805) 783-2060 Affiliation Phone: Affiliation Type Desc: Operator Dave Schlossberg Entity Name: Entity Title: Not reported Affiliation Address: Not reported Affiliation City: Not reported Affiliation State: Not reported Affiliation Country: Not reported Affiliation Zip: Not reported (805) 783-2060 Affiliation Phone: Affiliation Type Desc: Parent Corporation Entity Name: POLY PERFORMANCE Entity Title: Not reported Affiliation Address: Not reported Affiliation City: Not reported Affiliation State: Not reported Affiliation Country: Not reported

Not reported

Affiliation Zip:

Database(s)

EDR ID Number EPA ID Number

POLY PERFORMANCE (Continued) S103674757 Affiliation Phone: Not reported CERS TANKS: Site ID: 144311 CERS ID: 10436728 **CERS** Description: Aboveground Petroleum Storage Violations: Site ID: 144311 POLY PERFORMANCE Site Name: Violation Date: 12-08-2014 Citation: 40 CFR 1 265.173 - U.S. Code of Federal Regulations, Title 40, Chapter 1, Section(s) 265.173 Violation Description: Failure to properly close hazardous waste containers when not in active use. Violation Notes: Returned to compliance on 12/08/2014. Hazardous waste label on waste oil drum has faded facility contact information. Please refresh label with a permanent marker. Note: violation corrected same day. Violation Division: San Luis Obispo County Environmental Health Violation Program: HW Violation Source: CERS Site ID: 144311 POLY PERFORMANCE Site Name: Violation Date: 12-15-2016 Citation: 22 CCR 12 66262.34(f) - California Code of Regulations, Title 22, Chapter 12, Section(s) 66262.34(f) Violation Description: Failure to properly label hazardous waste accumulation containers and portable tanks with the following requirements: "Hazardous Waste", name and address of the generator, physical and chemical characteristics of the Hazardous Waste, and starting accumulation date Violation Notes: Returned to compliance on 12/23/2016. Violation Division: San Luis Obispo County Environmental Health нw Violation Program: Violation Source: CERS Evaluation: Eval General Type: **Compliance Evaluation Inspection** 12-08-2014 Eval Date: Violations Found: Yes Eval Type: Routine done by local agency Eval Notes: Not reported Eval Division: San Luis Obispo County Environmental Health Eval Program: HW Eval Source: CERS Eval General Type: **Compliance Evaluation Inspection** 12-15-2016 Eval Date: Violations Found: No Eval Type: Routine done by local agency **Eval Notes:** Hazardous Materials Business Plan has been updated and submitted electronically via "EZ Submit Portal". No violations noted at time of inspection. Eval Division: San Luis Obispo County Environmental Health Eval Program: HMRRP

Database(s)

EDR ID Number EPA ID Number

POLY PERFORMANCE (Continued)

OL	Y PERFORMANCE (Continued)		S103674
	Eval Source:	CERS	
	Eval General Type: Eval Date:	Compliance Evaluation Inspection 12-15-2016	
	Violations Found:	Yes	
	Eval Type:	Routine done by local agency	
	Eval Notes:	All drums of hazardous waste are securely closed. Small container of waste antifreeze was not labeled but they completed a hazwaste labe and placed it on the container - minor violation corrected at time of inspection. No other violations noted during facility inspection.	
	Eval Division:	San Luis Obispo County Environmental Health	
	Eval Program:	HW	
	Eval Source:	CERS	
	Eval General Type:	Compliance Evaluation Inspection	
	Eval Date:	12-16-2015	
	Violations Found:	No Deutine dans hu lessl stansu	
	Eval Type:	Routine done by local agency	1
	Eval Notes:	Continue efforts to provide employees with annual safety training and keep documentation. Hazardous Materials Business Plan has been u and submitted electronically for CY 2015 - please update and re-subm between Jan. 2016 & March 2016. No violations noted during facility inspection.	pdated
	Eval Division:	San Luis Obispo County Environmental Health	
	Eval Program:	HMRRP	
	Eval Source:	CERS	
	Eval General Type:	Compliance Evaluation Inspection	
	Eval Date:	12-16-2015	
	Violations Found:	No	
	Eval Type:	Routine done by local agency	
	Eval Notes:	Drums of waste motor oil and oil filters are properly stored and labeled. Keep drums covered during rain events to prevent water from mixing with contents of hazardous waste drums. Please send copies Hazardous Waste Manifests for CY 2015 as an attachment to an ema me (kboyle@slocity.org).	of
	Eval Division:	San Luis Obispo County Environmental Health	
	Eval Program:	HW	
	Eval Source:	CERS	
	Eval General Type:	Compliance Evaluation Inspection	
	Eval Date:	12-08-2014	
	Violations Found:	No	
	Eval Type:	Routine done by local agency	
	Eval Notes:	Annual inspection. HMBP is being completed and will be submitted before year's end.	
	Eval Division:	San Luis Obispo County Environmental Health	
	Eval Program:	HMRRP	
	Eval Source:	CERS	
	filiation		
A	ffiliation:		
	Affiliation Type Desc:	CUPA District	
	Entity Name:	SLO County Env Health	
	Entity Title:	Not reported	
	Affiliation Address:	2156 Sierra Way	
	Affiliation City:	San Luis Obispo	
	Affiliation State:	CA	

Database(s)

EDR ID Number **EPA ID Number**

POLY PERFORMANCE (Continued)

Affiliation Country: Not reported 93406 Affiliation Zip: Affiliation Phone: Affiliation Type Desc: Entity Name: Entity Title: Not reported Affiliation Address: Not reported Affiliation City: Not reported Affiliation State: Not reported Affiliation Country: Not reported Not reported Affiliation Zip: Affiliation Phone: Not reported Affiliation Type Desc: Entity Name: Mark Hesser Entity Title: Not reported Affiliation Address: Affiliation City: Affiliation State: CA Affiliation Country: Not reported Affiliation Zip: 93401 Affiliation Phone: Affiliation Type Desc: Entity Name: Entity Title: Affiliation Address: Affiliation City: Affiliation State: CA Affiliation Country: Affiliation Zip: 93401 Affiliation Phone: Affiliation Type Desc: Entity Name: Entity Title: Controller Affiliation Address: Affiliation City: Affiliation State: Affiliation Country: Affiliation Zip: Affiliation Phone: Affiliation Type Desc: Legal Owner Entity Name: Entity Title: Not reported Affiliation Address: Affiliation City: Affiliation State: CA Affiliation Country: Affiliation Zip: 93401 Affiliation Phone: Affiliation Type Desc: Operator Entity Name: Entity Title: Not reported

(805) 781-5544 **Document Preparer Bobbie Cunningham Environmental Contact** 870 Industrial Way San Luis Obispo (805) 706-0364 Facility Mailing Address

Mailing Address Not reported 870 INDUSTRIAL WAY SAN LUIS OBISPO Not reported Not reported

Identification Signer Bobbie Cunningham Not reported Not reported Not reported Not reported Not reported Not reported

SCHLOSSBERG, DAVID 870 INDUSTRIAL WY SAN LUIS OBISPO United States (805) 783-2060

Dave Schlossberg

Database(s)

EDR ID Number EPA ID Number

POLY PERFORMANCE (Continued)

Affiliation Address: Not reported Not reported Affiliation City: Affiliation State: Not reported Affiliation Country: Not reported Affiliation Zip: Not reported (805) 783-2060 Affiliation Phone: Affiliation Type Desc: Parent Corporation Entity Name: POLY PERFORMANCE Entity Title: Not reported Affiliation Address: Not reported Affiliation City: Not reported Affiliation State: Not reported Affiliation Country: Not reported Affiliation Zip: Not reported Affiliation Phone: Not reported CERS HAZ WASTE: Site ID: 144311 CERS ID: 10436728 **CERS** Description: Hazardous Waste Generator Violations: Site ID: 144311 Site Name: POLY PERFORMANCE Violation Date: 12-08-2014 Citation: 40 CFR 1 265.173 - U.S. Code of Federal Regulations, Title 40, Chapter 1, Section(s) 265.173 Violation Description: Failure to properly close hazardous waste containers when not in active use. Violation Notes: Returned to compliance on 12/08/2014. Hazardous waste label on waste oil drum has faded facility contact information. Please refresh label with a permanent marker. Note: violation corrected same day. Violation Division: San Luis Obispo County Environmental Health нw Violation Program: Violation Source: CERS Site ID: 144311 POLY PERFORMANCE Site Name: Violation Date: 12-15-2016 22 CCR 12 66262.34(f) - California Code of Regulations, Title 22, Citation: Chapter 12, Section(s) 66262.34(f) Violation Description: Failure to properly label hazardous waste accumulation containers and portable tanks with the following requirements: "Hazardous Waste", name and address of the generator, physical and chemical characteristics of the Hazardous Waste, and starting accumulation date. Violation Notes: Returned to compliance on 12/23/2016. San Luis Obispo County Environmental Health Violation Division: Violation Program: HW Violation Source: CERS Evaluation: Eval General Type: **Compliance Evaluation Inspection** Eval Date: 12-08-2014 Violations Found: Yes

Database(s)

EDR ID Number EPA ID Number

POLY PERFORMANCE (Continued)

Л	PERFORMANCE (Continued)	5103674
	Eval Type:	Routine done by local agency
	Eval Notes:	Not reported
	Eval Division:	San Luis Obispo County Environmental Health
	Eval Program:	HW
	Eval Source:	CERS
	Eval General Type:	Compliance Evaluation Inspection
	Eval Date:	12-15-2016
	Violations Found:	No
	Eval Type:	Routine done by local agency
	Eval Notes:	Hazardous Materials Business Plan has been updated and submitted electronically via "EZ Submit Portal". No violations noted at time of
	E 18: · ·	inspection.
	Eval Division:	San Luis Obispo County Environmental Health
	Eval Program:	HMRRP
	Eval Source:	CERS
	Eval General Type:	Compliance Evaluation Inspection
	Eval Date:	12-15-2016
	Violations Found:	Yes
	Eval Type:	Routine done by local agency
	Eval Notes:	All drums of hazardous waste are securely closed. Small container of waste antifreeze was not labeled but they completed a hazwaste label and placed it on the container - minor violation corrected at time of inspection. No other violations noted during facility inspection.
	Eval Division:	San Luis Obispo County Environmental Health
	Eval Program:	HW
	Eval Source:	CERS
	Eval General Type:	Compliance Evaluation Inspection
	Eval Date:	12-16-2015
	Violations Found:	No
	Eval Type:	Routine done by local agency
	Eval Notes:	Continue efforts to provide employees with annual safety training and keep documentation. Hazardous Materials Business Plan has been updated and submitted electronically for CY 2015 - please update and re-submit between Jan. 2016 & March 2016. No violations noted during facility inspection.
	Eval Division:	San Luis Obispo County Environmental Health
	Eval Program:	HMRRP
	Eval Source:	CERS
	Eval General Type:	Compliance Evaluation Inspection
	Eval Date:	12-16-2015
	Violations Found:	No
	Eval Type:	Routine done by local agency
	Eval Notes:	Drums of waste motor oil and oil filters are properly stored and
		labeled. Keep drums covered during rain events to prevent water from
		mixing with contents of hazardous waste drums. Please send copies of
		Hazardous Waste Manifests for CY 2015 as an attachment to an email to
	E 18: · ·	me (kboyle@slocity.org).
	Eval Division:	San Luis Obispo County Environmental Health
	Eval Program:	HW
	Eval Source:	CERS
	Eval General Type:	Compliance Evaluation Inspection
	Eval Date:	12-08-2014

EDR ID Number Database(s) EPA ID Number

POLY PERFORMANCE (Continued)

OETTERTORMANCE (Continued)		U
Violations Found:	No	
Eval Type:	Routine done by local agency	
Eval Notes:	Annual inspection. HMBP is being completed and will be submitted	
	before year's end.	
Eval Division:	San Luis Obispo County Environmental Health	
Eval Program:	HMRRP	
Eval Source:	CERS	
Affiliation:		
Affiliation Type Desc:	CUPA District	
Entity Name:	SLO County Env Health	
Entity Title:	Not reported	
Affiliation Address:	2156 Sierra Way	
Affiliation City:	San Luis Obispo	
Affiliation State:	CA	
Affiliation Country:	Not reported	
Affiliation Zip:	93406 (ROE) 784 FE 44	
Affiliation Phone:	(805) 781-5544	
Affiliation Type Desc:	Document Preparer	
Entity Name:	Bobbie Cunningham	
Entity Title:	Not reported	
Affiliation Address:	Not reported	
Affiliation City:	Not reported	
Affiliation State:	Not reported	
Affiliation Country:	Not reported	
Affiliation Zip:	Not reported	
Affiliation Phone:	Not reported	
Affiliation Type Desc:	Environmental Contact	
Entity Name:	Mark Hesser	
Entity Title:	Not reported	
Affiliation Address:	870 Industrial Way	
Affiliation City:	San Luis Obispo	
Affiliation State:	CA	
Affiliation Country:	Not reported	
Affiliation Zip:	93401	
Affiliation Phone:	(805) 706-0364	
Affiliation Type Desc:	Facility Mailing Address	
Entity Name:	Mailing Address	
Entity Title:	Not reported	
Affiliation Address:	870 INDUSTRIAL WAY	
Affiliation City:	SAN LUIS OBISPO	
Affiliation State:	CA	
Affiliation Country:	Not reported	
Affiliation Zip:	93401	
Affiliation Phone:	Not reported	
Affiliation Type Desc:	Identification Signer	
Entity Name:	Bobbie Cunningham	
Entity Title:	Controller	
Affiliation Address:	Not reported	
Affiliation City:	Not reported	
Affiliation State:	Not reported	
Affiliation Country:	Not reported	
Affiliation Zip:	Not reported	

Database(s)

EDR ID Number EPA ID Number

S103674757

POLY PERFORMANCE (Continued)

Affiliation Phone: Not reported Affiliation Type Desc: Legal Owner Entity Name: SCHLOSSBERG, DAVID Entity Title: Not reported Affiliation Address: 870 INDUSTRIAL WY Affiliation City: SAN LUIS OBISPO Affiliation State: CA Affiliation Country: United States Affiliation Zip: 93401 Affiliation Phone: (805) 783-2060 Affiliation Type Desc: Operator Entity Name: Dave Schlossberg Entity Title: Not reported Affiliation Address: Not reported Affiliation City: Not reported Affiliation State: Not reported Affiliation Country: Not reported Not reported Affiliation Zip: (805) 783-2060 Affiliation Phone: Affiliation Type Desc: Parent Corporation POLY PERFORMANCE Entity Name: Entity Title: Not reported Affiliation Address: Not reported Affiliation City: Not reported Affiliation State: Not reported Affiliation Country: Not reported Affiliation Zip: Not reported Affiliation Phone: Not reported

42 DEWAR PROPERTY (SANTA ROSA) West 656 SANTA ROSA ST 1/4-1/2 SAN LUIS OBISPO, CA 93401 0.273 mi. 1443 ft.

LUST S104161355 HIST UST N/A HIST CORTESE

Relative:	LUST:	
Lower	Lead Agency:	CENTRAL COAST RWQCB (REGION 3)
Actual:	Case Type:	LUST Cleanup Site
201 ft.	Geo Track:	http://geotracker.waterboards.ca.gov/profile_report.asp?global_id=T0607900156
	Global Id:	T0607900156
	Latitude:	35.257613
	Longitude:	-120.644639
	Status:	Completed - Case Closed
	Status Date:	11/14/1990
	Case Worker:	Not reported
	RB Case Number:	538
	Local Agency:	SAN LUIS OBISPO, CITY OF
	File Location:	Not reported
	Local Case Number:	Not reported
	Potential Media Affect:	Other Groundwater (uses other than drinking water)
	Potential Contaminants of Concern:	Gasoline
	Site History:	Not reported

Database(s)

EDR ID Number EPA ID Number

DEWAR PROPERTY (SANTA ROSA) (Continued) Global Id: T0607900156 Contact Type: Local Agency Caseworker Contact Name: UST CASE WORKER Organization Name: SAN LUIS OBISPO, CITY OF Address: Not reported SAN LUIS OBISPO City: Email: Not reported Phone Number: 8057817560 LUST: T0607900156 Global Id: Action Type: Other Date: 06/02/1986 Action: Leak Reported Global Id: T0607900156 Action Type: Other Date: 03/20/1986 Action: Leak Discovery Global Id: T0607900156 Action Type: ENFORCEMENT Date: 02/09/1987 Action: * Historical Enforcement LUST: Global Id: T0607900156 Status: Open - Case Begin Date 03/20/1986 Status Date: Global Id: T0607900156 Status: **Open - Remediation** Status Date: 04/22/1987 Global Id: T0607900156 Status: Completed - Case Closed Status Date: 11/14/1990 LUST REG 3: Region: 3 Regional Board: **Central Coast Region** San Luis Obispo Facility County: T0607900133 Global ID: Case Closed Status: Case Number: 419 Local Case Num: Not reported Case Type: 0 Substance: Gasoline Quantity: Not reported Abatement Method: Excavate and Dispose - remove contaminated soil and dispose in approved site, Excavate and Treat - remove contaminated soil and treat (includes spreading or land farming), Pump and Treat Ground Water generally employed to remove dissolved contaminants Leak Source: Piping Structure Failure Leak Cause:

Database(s)

EDR ID Number EPA ID Number

S104161355

DEWAR PROPERTY (SANTA ROSA) (Continued)

Status:

Case Closed

How Stopped: Not reported How Discovered: Tank Closure 08/17/1987 Release Date: Discovered Date: 8/17/87 Enter Date: 08/25/1987 Stop Date: Not reported Review Date: 03/11/1989 Enforce Date: Not reported Close Date: 11/9/90 Enforcement Type: Not reported JACK DEWAR Responsible Party: RP Address: 756 PRADO ROAD Contact: Not reported Cross Street: WALNUT Local Agency: San Luis Obispo, San Luis Obispo County Lead Agency: **Regional Board** FJD Staff Initials: Confirm Leak: Not reported Workplan: Not reported Not reported Prelim Assess: Pollution Char: 08/25/1987 Remedial Plan: 3/11/89 Remedial Action: Not reported Monitoring: 11 UST Pilot Program: Interim Action: 0 Funding: Not reported MTBE Class: Max MTBE Grnd Wtr: Not reported Max MTBE Soil: Not reported Max MTBE Data: 11 MTBE Tested: NT Lat/Long: 35.28592503 / -120.6626406 Soil Qualifier: Not reported Grnd Wtr Qualifier: Not reported Mtbe Concentratn: 0 Mtbe Fuel: 1 Org Name: Not reported 10.24 Basin Plan: Beneficial: Not reported Priority: 0 UST Cleanup Fund ID: Not reported Suspended: Not reported Operator: Not reported Water System: Not reported Well Name: Not reported Distance From Well: 0 Assigned Name: Not reported HISTORICAL SITE, PREVIOUS LEAK IN 1982 DUE TO FAILURE. REPORT ON FILE Summary: W/FIRE DEPT & WILL SUPPLY UPON REQUEST. A BTX/TPH ANALYTICAL 200 ORDERED. 2000 OF 6000 GALLONS GAS RECOVERED. Region: 3 Regional Board: **Central Coast Region** Facility County: San Luis Obispo Global ID: T0607900156

Database(s)

EDR ID Number EPA ID Number

DEWAR PROPERTY (SANTA ROSA) (Continued)

Distance From Well:

Assigned Name:

0

31S/12E-12G03 M

Case Number: 538 Not reported Local Case Num: Case Type: 0 Substance: Regular Gasoline Quantity: Not reported Abatement Method: Pump and Treat Ground Water - generally employed to remove dissolved contaminants Leak Source: Tank Leak Cause: Corrosion How Stopped: Not reported How Discovered: Tank Closure Release Date: 06/02/1986 Discovered Date: 3/20/86 Enter Date: 12/31/1986 Stop Date: Not reported **Review Date:** 09/10/1987 2/9/87 Enforce Date: Close Date: 11/14/90 Enforcement Type: EF J.B. DEWAR Responsible Party: **RP Address:** 2947 HIGUERA STREET Contact: Not reported Cross Street: CAPITOLIO Local Agency: San Luis Obispo, San Luis Obispo County Lead Agency: **Regional Board** Staff Initials: FJD Confirm Leak: Not reported Workplan: Not reported Prelim Assess: Not reported Pollution Char: 11 Remedial Plan: Not reported **Remedial Action:** 4/22/87 Monitoring: 11 UST Pilot Program: Interim Action: 0 Funding: Not reported MTBE Class: Max MTBE Grnd Wtr: Not reported Max MTBE Soil: Not reported Max MTBE Data: 11 MTBE Tested: NT Lat/Long: 35.2461439 / -120.6382389 Soil Qualifier: Not reported Grnd Wtr Qualifier: Not reported Mtbe Concentratn: 0 Mtbe Fuel: 1 Org Name: Not reported Basin Plan: 10.24 Beneficial: Not reported Priority: 0 UST Cleanup Fund ID: Not reported Suspended: Not reported Operator: Not reported Water System: RHODES RANCHO Well Name: WELL 01

DEWAR PROPERTY (SANTA ROSA) (Continued)

S104161355

Summary: CAO NO. 86-221, ISSUED ON 6-12-86, WAS RESCINDED. PROPOSAL TO AERATE WATER IS UNDER CONSIDERATION.

0002B7C3
http://geotracker.waterboards.ca.gov/ustpdfs/pdf/0002B7C3.pdf
Not reported
Net reported
Not reported

Click here for Geo Tracker PDF:

HIST CORTESE:	
Region:	CORTESE
Facility County Code:	40
Reg By:	LTNKA
Reg Id:	538

43 JENSEN SALES WNW 3424 ROBERTO CT 1/4-1/2 SAN LUIS OBISPO, CA 93401 0.330 mi.

1743 ft.

Actual: 216 ft.

Relative: Lower

e:	LUST:	
	Lead Agency:	SAN LUIS OBISPO COUNTY
	Case Type:	LUST Cleanup Site
	Geo Track:	http://geotracker.waterboards.ca.gov/profile_report.asp?global_id=T0607900035
	Global Id:	T0607900035
	Latitude:	35.2596117
	Longitude:	-120.6442983
	Status:	Completed - Case Closed
	Status Date:	08/02/1991
	Case Worker:	LG
	RB Case Number:	2015
	Local Agency:	SAN LUIS OBISPO COUNTY
	File Location:	Not reported
	Local Case Number:	Not reported
	Potential Media Affect:	Soil
	Potential Contaminants of Concern:	Gasoline
	Site History:	Not reported

LUST S102431901

N/A

HIST CORTESE

CERS

Database(s)

EDR ID Number EPA ID Number

JENSEN SALES (Continued)

LUST: Global Id: Contact Type: Contact Name: Organization Name: Address: City: Email: Phone Number:	T0607900035 Local Agency Caseworker Linnea Grossman SAN LUIS OBISPO COUNTY PO BOX 1489 SAN LUIS OBISPO Igrossman@co.slo.ca.us 8057815544
LUST: Global Id: Action Type: Date: Action: Global Id: Action Type: Date: Action:	T0607900035 Other 08/05/1991 Leak Discovery T0607900035 Other 08/02/1991 Leak Reported
LUST: Global Id: Status: Status Date: Global Id: Status: Status Date:	T0607900035 Completed - Case Closed 08/02/1991 T0607900035 Open - Case Begin Date 08/02/1991
LUST REG 3: Region: Regional Board: Facility County: Global ID: Status: Case Number: Local Case Num: Case Type: Substance: Quantity: Abatement Method: Leak Source: Leak Cause: How Stopped: How Discovered: Release Date: Discovered Date: Enter Date: Stop Date: Review Date: Enforce Date: Close Date: Enforcement Type:	3 Central Coast Region San Luis Obispo T0607900035 Case Closed 2015 Not reported S Gasoline Not reported U Other Source Overfill Not reported Tank Closure 08/02/1991 8/5/91 01/01/1980 Not reported 01/01/1980 Not reported 8/2/91 Not reported

Database(s)

EDR ID Number EPA ID Number

S102431901

JENSEN SALES (Continued)

	-		
	Responsible Party:	Not reported	
	RP Address:	Not reported	
	Contact:	Not reported	
	Cross Street:	Not reported	
	Local Agency:	40000	
	Lead Agency:	Local Agency	
	Staff Initials:	FJD	
	Confirm Leak:	Not reported	
	Workplan:	Not reported	
	Prelim Assess:	Not reported	
	Pollution Char:	//	
	Remedial Plan:	Not reported	
	Remedial Action:	Not reported	
	Monitoring:	//	
	Pilot Program:	UST	
	Interim Action:	0	
	Funding:	Not reported	
	MTBE Class:	*	
	Max MTBE Grnd Wtr:		
	Max MTBE Soil:	Not reported	
	Max MTBE Data:		
	MTBE Tested:	NT	
	Lat/Long:	35.2552989 / -120.642117	
	Soil Qualifier:	Not reported	
	Grnd Wtr Qualifier:	Not reported	
	Mtbe Concentratn:	0	
	Mtbe Fuel:	1	
	Org Name:	Not reported	
	Basin Plan:	10.24	
	Beneficial:	Not reported	
	Priority:	0	
	UST Cleanup Fund ID		
	Suspended:	Not reported	
	Operator:		
	Water System:	PLUMBERS & STEAMFITTERS - INACTIVE	
	Well Name:	LPA REPORTED PRIMARY SOURCE	
	Distance From Well:	0 4000722 004 CEN	
	Assigned Name:	4000723-001GEN	
		OR AMOUNT OF SOIL CONTAMINATION WAS PRESENT IN BACKFILL AREA. THIS S REMOVED FOR ON SITE TREATMENT. CASE CLOSED	
Ц	IIST CORTESE:		
	Region:	CORTESE	
	Facility County Code:	40	
		LTNKA	
	Reg By: Reg Id:	2015	
	Reg Iu.	2015	
~			
C	ERS TANKS:	4 00077	
	Site ID: CERS ID:	189977	
	CERS Description:	T0607900035 Leaking Underground Storage Tank Cleanup Site	
	CERS Description.	Leaking Underground Storage Tank Cleanup Site	
A	ffiliation:		
	Affiliation Type Desc:	Local Agency Caseworker	
	Entity Name:	LINNEA GROSSMAN - SAN LUIS OBISPO COUNTY	
	Entity Title:	Not reported	
	Affiliation Address:	PO BOX 1489	

Database(s)

EDR ID Number EPA ID Number

	JENSEN SALES (Continu	ed)	S102431901
	Affiliation City:	SAN LUIS OBISPO	
	Affiliation State:	CA	
	Affiliation Country:	Not reported	
	Affiliation Zip:	Not reported	
	Affiliation Phone:	8057815544	
144 NW	HENDERSON PETROLEU	M CORP LUST SWEEPS UST	S101593568 N/A
1/4-1/2	SAN LUIS OBISPO, CA 93		
0.469 mi.	,	CA FID UST	
2476 ft.	Site 1 of 3 in cluster I	CHMIRS	
Relative:		CERS	
Higher	LUST REG 3:		
Actual:	Region:	3	
229 ft.	Regional Board:	Central Coast Region	
	Facility County:	San Luis Obispo	
	Global ID:	T0607900015	
	Status:	Case Closed	
	Case Number:	110	
	Local Case Num:	Not reported	
	Case Type:	0	
	Substance:	Gasoline	
	Quantity:	Not reported	
	Abatement Method:	Pump and Treat Ground Water - generally employed to remove dissolved	
		contaminants	
	Leak Source: Leak Cause:	Tank Structure Failure	
	How Stopped:	Not reported	
	How Discovered:	Inventery Control	
	Release Date:	11/09/1988	
	Discovered Date:	11/30/83	
	Enter Date:	07/16/1987	
	Stop Date:	Not reported	
	Review Date:	02/17/1993	
	Enforce Date:	7/3/85	
	Close Date:	2/17/93	
	Enforcement Type:	EF	
	Responsible Party:	BOB HENDERSON	
	RP Address:	P.O. BOX 837	
	Contact: Cross Street:	Not reported LAUREL LANE	
	Local Agency:		
	Lead Agency:	San Luis Obispo, San Luis Obispo County Regional Board	
	Staff Initials:	FJD	
	Confirm Leak:	Not reported	
	Workplan:	Not reported	
	Prelim Assess:	Not reported	
	Pollution Char:		
	Remedial Plan:	Not reported	
	Remedial Action:	6/29/87	
	Monitoring:	11	
	Pilot Program:	UST	
	Interim Action:	0	
	Funding:	R	
	MTBE Class:	* Allet even sole d	
	Max MTBE Grnd Wtr:	Not reported	

TC5421864.2s Page 163

Database(s)

EDR ID Number EPA ID Number

HENDERSON PETROLEUM CORP (Continued)

Max MTBE Data: MTBE Tested: Lat/Long: Soil Qualifier: Grnd Wtr Qualifier: Mtbe Concentratn: Mtbe Fuel: Org Name: Basin Plan: Beneficial: Priority: UST Cleanup Fund ID: Suspended: Operator: Water System: Well Name: Distance From Well: Assigned Name:	Not reported / / NT 35.26195558 / -120.6459665 Not reported Not reported 10.24 Not reported 10.24 Not reported 3 Not reported Not reported Not reported Not reported Not reported Not reported Not reported SURE LETTER MAILED 02/17/93.
SWEEPS UST:	
Status:	Active
Comp Number:	10927
Number: Board Of Equalization:	1 44-025277
Referral Date:	02-25-93
Action Date:	07-07-93
Created Date:	02-29-88
Owner Tank Id:	Not reported
SWRCB Tank Id:	40-023-010927-000001
Tank Status:	A
Capacity: Active Date:	20000 01-10-91
Tank Use:	M.V. FUEL
STG:	Р
Content:	LEADED
Number Of Tanks:	4
Status:	Active
Comp Number:	10927
Number:	1
Board Of Equalization:	44-025277
Referral Date: Action Date:	02-25-93 07-07-93
Created Date:	02-29-88
Owner Tank Id:	Not reported
SWRCB Tank Id:	40-023-010927-000002
Tank Status:	A
Capacity:	10000
Active Date: Tank Use:	01-10-91 M.V. FUEL
STG:	P
Content:	REG UNLEADED
Number Of Tanks:	Not reported
Status:	Active

Database(s)

EDR ID Number EPA ID Number

HENDERSON PETROLEUM CORP (Continued)

		ininaca)
Comp Number:	10927	
Number:	1	
Board Of Equalization:	44-025277	
Referral Date:	02-25-93	
Action Date:	07-07-93	
Created Date:	02-29-88	
Owner Tank Id:	Not reporte	
SWRCB Tank Id:	40-023-010	927-000003
Tank Status:	A	
Capacity:	20000	
Active Date:	01-10-91	
Tank Use:	M.V. FUEL	
STG:	P	
Content:	DIESEL	
Number Of Tanks:	Not reported	٥
Status:	Active	
Comp Number:	10927	
Number:	1	
Board Of Equalization:	44-025277	
Referral Date:	02-25-93	
Action Date:	07-07-93	
Created Date:	02-29-88	
Owner Tank Id:	Not reporte	
SWRCB Tank Id:		927-000004
Tank Status:	A	
Capacity:	10000	
Active Date:	01-10-91	
Tank Use:	M.V. FUEL P	
STG: Content:	P REG UNLE	
Number Of Tanks:	Not reporte	
Number of Tanks.	Not reported	u
HIST UST:		
File Number:		0002B862
URL:		http://geotracker.waterboards.ca.gov/ustpdfs/pdf/0002B862.pdf
Region:		Not reported
Facility ID:		Not reported
Facility Type:		Not reported
Other Type:		Not reported
Contact Name:		Not reported
Telephone:		Not reported
Owner Name:		Not reported
Owner Address:		Not reported
Owner City,St,Zip:		Not reported
Total Tanks:		Not reported
Tank Num:		Not reported
Container Num:		Not reported
Year Installed:		Not reported
Tank Capacity:		Not reported
Tank Used for:		Not reported
Type of Fuel:		Not reported
Container Construction	Thickness:	Not reported
Leak Detection:		Not reported

Database(s)

EDR ID Number EPA ID Number

HENDERSON PETROLEUM CORP (Continued)

Click here for Geo Tracker PDF:

CA FID UST:

Facility ID: Regulated By: Regulated ID: Cortese Code: SIC Code: Facility Phone: Mail To: Mailing Address 2: Mailing Address 2: Mailing Address 2: Mailing City,St,Zip: Contact: Contact Phone: DUNs Number: NPDES Number: EPA ID: Comments: Status:	40000272 UTNKA 00010927 Not reported 8055437090 Not reported 950 ORCUTT RD Not reported SAN LUIS OBISPO 934 Not reported Not reported Not reported Not reported Not reported Not reported Not reported Not reported Not reported Not reported Active	01
CHMIRS: OES Incident Numb OES notification: OES Date:	er:	12-0523 01/25/2012 Not reported
OES Time:		Not reported
Date Completed:		Not reported
Property Use:		Not reported
Agency Id Number:		Not reported
Agency Incident Nur	Not reported	
Time Notified:	Not reported	
Time Completed:	Not reported	
Surrounding Area:	Not reported	
Estimated Temperat	Not reported	
Property Manageme	Not reported	
More Than Two Sub	Not reported	
Resp Agncy Person	Not reported	
	Personel # Of Injuries:	Not reported
Others Number Of E	Personel # Of Fatalities:	Not reported
Others Number Of L		Not reported Not reported
Others Number Of F		Not reported
Vehicle Make/year:	atantico.	Not reported
Vehicle License Nur	nber:	Not reported
Vehicle State:		Not reported
Vehicle Id Number:		Not reported
CA DOT PUC/ICC N	lumber:	Not reported
Company Name:		Not reported
Reporting Officer Na	ame/ID:	Not reported
Report Date:		Not reported
Facility Telephone:		Not reported
Waterway Involved:		Yes
Waterway:		Ground Water
Spill Site:		Service Station
Cleanup By: Containment:		Contractor Not reported
Containment.		Not reported

Database(s)

EDR ID Number EPA ID Number

HENDERSON PETROLEUM CORP (Continued)

What Happened:

Type: Measure:

Other:

Year:

Agency:

Amount:

Contained:

Site Type:

Substance:

Unknown:

Substance #2:

Substance #3:

Evacuations:

#1 Pipeline:

#2 Pipeline: #3 Pipeline:

Evacs:

Injuries:

Fatals:

Comments: Description:

Quantity Released:

Number of Injuries:

Number of Fatalities:

#1 Vessel >= 300 Tons:

#2 Vessel >= 300 Tons: #3 Vessel >= 300 Tons:

E Date:

Date/Time:

Incident Date: Admin Agency: Not reported Not reported Unknown Not reported 900 2012 San Luis Obispo City Fire 1/19/2012 San Luis Obispo City Fire Department Not reported Yes Ground Water Not reported Diesel Unknown Not reported Caller states the tanks were removed at a cardlock unmanned fuel dispensing facility and the soil tested positive for Hydro Carbons on both diesel and unleaded gasoline. Caller states soil tested for gasoline at 250 MG/KG and diesel tested at 3000 MG/KG. Caller states approximately 120 cubic yards of soil was removed and awaiting on new soil verification results.

CERS TANKS: Site ID: CERS ID: CERS Description:

Affiliation:

Affiliation Type Desc: Entity Name: Entity Title: Affiliation Address: Affiliation City: Affiliation State: Affiliation Country: Affiliation Zip: Affiliation Phone: 216220 T0607900015 Leaking Underground Storage Tank Cleanup Site

Local Agency Caseworker UST CASE WORKER - SAN LUIS OBISPO, CITY OF Not reported SAN LUIS OBISPO CA Not reported Not reported 8057817560

Database(s)

EDR ID Number EPA ID Number

I45 NW 1/4-1/2 0.469 mi. 2476 ft.	SILVAS OIL COMPANY 950 ORCUTT RD SAN LUIS OBISPO, CA 93 Site 2 of 3 in cluster I	401	LUST UST CERS	U003783609 N/A
1/4-1/2 0.469 mi.	SAN LUIS OBISPO, CA 93 Site 2 of 3 in cluster I LUST REG 3: Region: Regional Board: Facility County: Global ID: Status: Case Number: Local Case Num: Case Type: Substance: Quantity: Abatement Method: Leak Source: Leak Cause: How Stopped: How Discovered: Release Date: Discovered Date: Enter Date: Stop Date: Review Date: Enforce Date: Close Date: Enforce Date: Close Date: Enforce Date: Close Date: Enforce ment Type: Responsible Party: RP Address: Contact: Cross Street: Local Agency: Lead Agency: Staff Initials: Confirm Leak: Workplan: Prelim Assess: Pollution Char: Remedial Plan: Remedial Action: Monitoring: Pilot Program: Interim Action: Funding: MTBE Class:	401 3 Central Coast Region San Luis Obispo ToG07999979 Preliminary site assessment underway 3306 3306 A Dissel Not reported Piping UNK Not reported OM 02/12/2001 2/9/01 // Not reported Not reported // Not reported V/ Not reported Siguit CMW Siguit CMW Siguit CMW Siguit CMM Sigui		N/A
	MTBE Tested: Lat/Long: Soil Qualifier: Grnd Wtr Qualifier: Mtbe Concentratn: Mtbe Fuel: Org Name: Basin Plan:	YES 35.26171522 / -120.645904 Not reported 2 0 Not reported Not reported		

Database(s)

EDR ID Number EPA ID Number

U003783609

SILVAS OIL COMPANY (Continued)

Beneficial:	Not reported
Priority:	Not reported
UST Cleanup Fu	nd ID: Not reported
Suspended:	Not reported
Operator:	Not reported
Water System:	Not reported
Well Name:	Not reported
Distance From W	/ell: 0
Assigned Name:	Not reported
Summary:	Haz Mat incident report filed : PIPING/DISPENSER UPGRADE :
	WORKPLAN-OVEREXCAVATE : REQUEST CENTRAL COAST RWQCB INVESTIGATE
	GROUNDWATER CONTAMINATION AND OVERSEE ANY WATER INVESTIGATIONS. 1500
	CUBIC YARDS SOIL EXCAVATED AND DISPOSED.

UST:

Facility ID:
Permitting Agency:
Latitude:
Longitude:

600047 SAN LUIS OBISPO, CITY OF 35.263141 -120.644172

CERS TANKS:

Site ID: CERS ID: CERS Description: 247632 T0607999979 Leaking Underground Storage Tank Cleanup Site

l46 NW 1/4-1/2 0.469 mi. 2476 ft.	SAME AS ABOVE 950 ORCUTT RD SAN LUIS OBISPO, CA 93401 Site 3 of 3 in cluster I	LUST U001585027 HIST UST N/A CERS
Relative: Higher Actual: 229 ft.	Contact Type:FContact Name:COrganization Name:CAddress:8City:5	CENTRAL COAST RWQCB (REGION 3) LUST Cleanup Site http://geotracker.waterboards.ca.gov/profile_report.asp?global_id=T0607999979 T0607999979 35.261715222 -120.645904 Completed - Case Closed 05/14/2007 CMW 3306 Not reported State Records Center 3306 Aquifer used for drinking water supply : Diesel, Gasoline Not reported 70607999979 Regional Board Caseworker COREY WALSH ENTRAL COAST RWQCB (REGION 3) 195 AEROVISTA PLACE, SUITE 101 SAN LUIS OBISPO orey.walsh@waterboards.ca.gov

Database(s)

EDR ID Number EPA ID Number

SAME AS ABOVE (Continued)

Phone Number:

Not reported

LUST: Global Id: Action Type: Date: Action:

> Global Id: Action Type: Date: Action:

Global Id: Action Type: Date: Action: T0607999979 ENFORCEMENT 05/20/2003 13267 Requirement

T0607999979 ENFORCEMENT 01/13/2003 13267 Monitoring Program

T0607999979 RESPONSE 07/20/2005 Monitoring Report - Quarterly

T0607999979 Other 02/12/2001 Leak Reported

T0607999979 ENFORCEMENT 05/07/2001 Unauthorized Release Form

T0607999979 ENFORCEMENT 05/07/2001 13267 Requirement

T0607999979 ENFORCEMENT 12/19/2001 Letter - Notice

T0607999979 ENFORCEMENT 01/13/2003 13267 Requirement

T0607999979 ENFORCEMENT 05/20/2003 File review

T0607999979 ENFORCEMENT 11/27/2001 Warning Letter

T0607999979 ENFORCEMENT 09/21/2001 13267 Requirement

Database(s)

EDR ID Number EPA ID Number

SAME AS ABOVE (Continued)

Global Id: T0607999979 ENFORCEMENT Action Type: Date: 11/27/2001 Action: Warning Letter Global Id: T0607999979 RESPONSE Action Type: Date: 07/20/2003 Action: Monitoring Report - Quarterly T0607999979 Global Id: ENFORCEMENT Action Type: 12/19/2001 Date: Action: Notice of Violation Global Id: T0607999979 Action Type: ENFORCEMENT Date: 04/20/2005 Action: 13267 Requirement Global Id: T0607999979 ENFORCEMENT Action Type: Date: 11/05/2003 Action: 13267 Requirement T0607999979 Global Id: Action Type: RESPONSE Date: 01/20/2002 Action: Soil and Water Investigation Report Global Id: T0607999979 Action Type: RESPONSE Date: 11/16/2002 Action: Other Report / Document Global Id: T0607999979 Action Type: REMEDIATION Date: 02/12/2001 Action: Excavation T0607999979 Global Id: Action Type: REMEDIATION Date: 02/12/2001 Action: Free Product Removal Global Id: T0607999979 Action Type: REMEDIATION Date: 02/12/2001 Action: Other (Use Description Field) T0607999979 Global Id: Action Type: RESPONSE 12/12/2006 Date: Action: **Request for Closure** Global Id: T0607999979 Action Type: ENFORCEMENT

Database(s)

EDR ID Number EPA ID Number

SAME AS ABOVE (Continued)

09/26/2006 Date: Action: Site Visit / Inspection / Sampling Global Id: T0607999979 Action Type: ENFORCEMENT Date: 12/15/2006 Action: Preparation of Agenda Item Global Id: T0607999979 Action Type: RESPONSE Date: 10/20/2006 Monitoring Report - Quarterly Action: Global Id: T0607999979 Action Type: ENFORCEMENT Date: 05/14/2007 Action: Closure/No Further Action Letter Global Id: T0607999979 RESPONSE Action Type: Date: 04/20/2003 Action: Monitoring Report - Quarterly Global Id: T0607999979 Action Type: RESPONSE Date: 10/31/2003 Action: Other Workplan T0607999979 Global Id: Action Type: RESPONSE 05/15/2018 Date: Action: Phase I Assessment Report Global Id: T0607999979 Action Type: REMEDIATION 05/15/2005 Date: Action: In Situ Physical/Chemical Treatment (other than SVE) T0607999979 Global Id: ENFORCEMENT Action Type: Date: 01/31/2003 Action: Staff Letter Global Id: T0607999979 Action Type: ENFORCEMENT Date: 11/05/2003 Action: 13267 Requirement Global Id: T0607999979 Action Type: RESPONSE Date: 04/20/2006 Action: Monitoring Report - Quarterly Global Id: T0607999979 Action Type: RESPONSE Date: 10/20/2004 Action: Monitoring Report - Quarterly

Database(s)

EDR ID Number **EPA ID Number**

SAME AS ABOVE (Continued)

Date: Action:

Date:

Date:

Date: Action:

Date:

Date:

Date:

Date:

Date:

Date:

Date: Action:

Action:

Action:

Action:

Action:

Action:

Action:

Action:

Action:

Global Id: T0607999979 RESPONSE Action Type: 10/20/2005 Monitoring Report - Quarterly Global Id: T0607999979 RESPONSE Action Type: 07/20/2004 Monitoring Report - Quarterly T0607999979 Global Id: RESPONSE Action Type: 04/20/2005 Monitoring Report - Quarterly T0607999979 Global Id: ENFORCEMENT Action Type: 03/20/2003 Staff Letter Global Id: T0607999979 ENFORCEMENT Action Type: 08/07/2003 13267 Requirement T0607999979 Global Id: Action Type: ENFORCEMENT 08/07/2003 13267 Requirement Global Id: T0607999979 Action Type: ENFORCEMENT 06/28/2011 Meeting Global Id: T0607999979 Action Type: RESPONSE 02/28/2007 **Request for Closure** T0607999979 Global Id: Action Type: RESPONSE 04/20/2004 Monitoring Report - Quarterly Global Id: T0607999979 Action Type: RESPONSE 01/20/2003 Monitoring Report - Quarterly T0607999979 Global Id: Action Type: Other 02/09/2001 Leak Discovery Global Id: T0607999979 Action Type: ENFORCEMENT

Database(s)

EDR ID Number EPA ID Number

SAME AS ABOVE (Continued)

AIVIE AS ABOVE (Continued)	
Date: Action:	01/31/2007 Notification - Fee Title Owners Notice
Global Id: Action Type: Date:	T06079999979 ENFORCEMENT 09/21/2001
Action:	13267 Requirement
Global Id: Action Type:	T0607999979 RESPONSE
Date: Action:	07/20/2006 Monitoring Report - Quarterly
Global Id: Action Type:	T0607999979 RESPONSE
Date:	01/20/2006
Action:	Monitoring Report - Quarterly
Global Id: Action Type:	T0607999979 RESPONSE
Date:	10/14/2003
Action:	Monitoring Report - Quarterly
Global Id: Action Type:	T0607999979 RESPONSE
Date:	01/20/2005
Action:	Monitoring Report - Quarterly
Global Id:	T0607999979
Action Type: Date:	RESPONSE 01/20/2004
Action:	Monitoring Report - Quarterly
Global Id:	T0607999979
Action Type: Date:	RESPONSE 01/30/2004
Action:	Other Report / Document
Global Id:	T0607999979
Action Type: Date:	ENFORCEMENT 03/23/2007
Action:	13267 Requirement
Global Id:	T0607999979
Action Type: Date:	RESPONSE 05/25/2007
Action:	Well Destruction Report
LUST:	
Global Id:	T0607999979
Status:	Open - Case Begin Date
Status Date:	02/09/2001
Global Id: Status:	T06079999979 Open - Site Assessment
Status Date:	03/06/2001

Database(s)

EDR ID Number EPA ID Number

SAME AS ABOVE (Continued)

U001585027

	0001303027
Global Id:	T0607999979
Status:	Open - Remediation
Status Date:	04/15/2001
Status Date.	04/15/2001
Clabal Id:	T0607999979
Global Id:	
Status:	Open - Site Assessment
Status Date:	01/11/2002
Global Id:	T0607999979
Status:	Open - Site Assessment
Status Date:	01/29/2004
Global Id:	T0607999979
Status:	Open - Verification Monitoring
Status Date:	
Status Date.	09/06/2005
	T0007000070
Global Id:	T0607999979
Status:	Open - Verification Monitoring
Status Date:	06/06/2006
Global Id:	T0607999979
Status:	Completed - Case Closed
Status Date:	05/14/2007
Lead Agency:	CENTRAL COAST RWQCB (REGION 3)
	LUST Cleanup Site
Case Type:	
Geo Track:	http://geotracker.waterboards.ca.gov/profile_report.asp?global_id=T0607900015
Global Id:	T0607900015
Latitude:	35.261795
Longitude:	-120.645378
Status:	Completed - Case Closed
Status Date:	02/17/1993
Case Worker:	Not reported
RB Case Number:	110
Local Agency:	SAN LUIS OBISPO, CITY OF
File Location:	
	Not reported
Local Case Number:	Not reported
Potential Media Affect:	Other Groundwater (uses other than drinking water)
Potential Contaminants of Conce	
Site History:	Not reported
LUST:	
	T0607900015
Global Id:	
Contact Type:	Local Agency Caseworker
Contact Name:	UST CASE WORKER
Organization Name:	SAN LUIS OBISPO, CITY OF
Address:	Not reported
City:	SAN LUIS OBISPO
Email:	Not reported
Phone Number:	8057817560
LUST:	
Global Id:	T0607900015
Action Type:	Other
Date:	11/09/1988
Action:	Leak Reported

Database(s)

EDR ID Number EPA ID Number

SAME AS ABOVE (Continued) U001585027 Global Id: T0607900015 ENFORCEMENT Action Type: 07/03/1985 Date: Action: * Historical Enforcement Global Id: T0607900015 Action Type: Other 11/30/1983 Date: Action: Leak Discovery LUST: Global Id: T0607900015 Status: Open - Case Begin Date 11/30/1983 Status Date: T0607900015 Global Id: **Open - Remediation** Status: Status Date: 06/29/1987 T0607900015 Global Id: Completed - Case Closed Status: 02/17/1993 Status Date: SAN LUIS OBISPO, CITY OF Lead Agency: Case Type: LUST Cleanup Site Geo Track: http://geotracker.waterboards.ca.gov/profile_report.asp?global_id=T10000003568 Global Id: T1000003568 Latitude: 35.2614188 Longitude: -120.6459167 Status: Completed - Case Closed Status Date: 04/27/2012 Case Worker: Not reported **RB** Case Number: 3699 SAN LUIS OBISPO, CITY OF Local Agency: File Location: Local Agency Local Case Number: Not reported Potential Media Affect: Soil Potential Contaminants of Concern: Diesel, Gasoline Not reported Site History: LUST: Global Id: T1000003568 Contact Type: Local Agency Caseworker Contact Name: KERRY BOYLE Organization Name: SAN LUIS OBISPO, CITY OF Address: 2160 Santa Barbara St. City: San Luis Obispo Email: Not reported Phone Number: 8057817383 LUST: Global Id: T1000003568 Action Type: Other Date: 01/19/2012 Action: Leak Discovery

Database(s)

EDR ID Number **EPA ID Number**

SAME AS ABOVE (Continued)

Global Id: T1000003568 ENFORCEMENT Action Type: Date: 04/27/2012 Action: Closure/No Further Action Letter Global Id: T1000003568 RESPONSE Action Type: Date: 01/30/2012 Action: Unauthorized Release Form T1000003568 Global Id: Action Type: REMEDIATION Date: 01/19/2012 Action: Excavation Global Id: T1000003568 Other Action Type: 01/25/2012 Date: Action: Leak Reported LUST: T1000003568 Global Id: Status: Open - Case Begin Date 01/19/2012 Status Date: Global Id: T1000003568 Status: **Open - Assessment & Interim Remedial Action** Status Date: 01/25/2012 T1000003568 Global Id: Status: Completed - Case Closed Status Date: 04/27/2012 T1000003568 Global Id: Open - Assessment & Interim Remedial Action Status: 04/27/2012 Status Date: HIST UST: Not reported File Number: URL: Not reported Region: STATE Facility ID: 0000010927 Facility Type: Other Other Type: **BULK PLANT** Contact Name: **BOB HENDERSON** Telephone: 8055437090 HENDERSON PETROLEUM CORP. **Owner Name:** Owner Address: 950 ORCUTT RD. SAN LUIS OBISPO, CA 93401 Owner City, St, Zip: Total Tanks: 0009 Tank Num: 001 Container Num: 6 Year Installed: 1976 Tank Capacity: 00010000

U001585027

Database(s)

EDR ID Number EPA ID Number

SAME AS ABOVE (Continued)

Tank Used for:	PRODUCT
Type of Fuel:	REGULAR
Container Construction Thickness:	1/4
Leak Detection:	Stock Inventor, Groundwater Monitoring Well, 10
Tank Num:	002
Container Num:	7
Year Installed:	1976
Tank Capacity:	00010000
Tank Used for:	PRODUCT
Type of Fuel:	UNLEADED
Container Construction Thickness:	1/4
Leak Detection:	Stock Inventor, Groundwater Monitoring Well, 10
Tank Num:	003
Container Num:	8
Year Installed:	1976
Tank Capacity:	00010000
Tank Used for:	PRODUCT
Type of Fuel:	DIESEL
Container Construction Thickness:	1/4
Leak Detection:	Stock Inventor, Groundwater Monitoring Well, 10
Tank Num:	004
Container Num:	9
Year Installed:	Not reported
Tank Capacity:	00010000
Tank Used for:	PRODUCT
Type of Fuel:	DIESEL
Container Construction Thickness:	1/4
Leak Detection:	Stock Inventor, Groundwater Monitoring Well, 10
Tank Num:	005
Container Num:	2
Year Installed:	1968
Tank Capacity:	00012000
Tank Used for:	PRODUCT
Type of Fuel:	UNLEADED
Container Construction Thickness:	1/4
Leak Detection:	Stock Inventor, Groundwater Monitoring Well, 10
Tank Num:	006
Container Num:	3
Year Installed:	Not reported
Tank Capacity:	00005200
Tank Used for:	PRODUCT
Type of Fuel:	PREMIUM
Container Construction Thickness:	1/4
Leak Detection:	Stock Inventor, Groundwater Monitoring Well, 10
Tank Num:	007
Container Num:	4
Year Installed:	1976
Tank Capacity:	00012000
Tank Used for:	PRODUCT
Type of Fuel:	UNLEADED
Container Construction Thickness:	1/4

U001585027

47

ssw

1/4-1/2

0.478 mi.

3900 BROAD ST

SAN LUIS OBISPO, CA 93401

MAP FINDINGS

Database(s)

EDR ID Number EPA ID Number

U001585027

SAME AS ABOVE (Continued)

Leak Detection:	Stock Inventor, Groundwater Monitoring Well, 10
Tank Num:	008
Container Num:	5
Year Installed:	1976
Tank Capacity:	00010000
Tank Used for:	PRODUCT
Type of Fuel:	REGULAR
Container Construction Thickness:	1/4
Leak Detection:	Stock Inventor, Groundwater Monitoring Well, 10
Tank Num:	009
Container Num:	1
Year Installed:	1968
Tank Capacity:	00012000
Tank Used for:	PRODUCT
Type of Fuel:	UNLEADED
Container Construction Thickness:	1/4
Leak Detection:	Stock Inventor, Groundwater Monitoring Well, 10
CERS TANKS:	
Site ID:	201949
CERS ID:	T1000003568
CERS Description:	Leaking Underground Storage Tank Cleanup Sit
Affiliation:	
Affiliation Type Desc:	Local Agency Caseworker
Entity Name:	KERRY BOYLE - SAN LUIS OBISPO, CITY OF
Entity Title:	Not reported
Affiliation Address:	2160 Santa Barbara St.
Affiliation City:	San Luis Obispo
Affiliation State:	CA
Affiliation Country:	Not reported
Affiliation Zip:	Not reported
Affiliation Phone:	8057817383

SWRCY S118237485 HAZNET N/A

2526 ft.		
Relative: Lower Actual: 176 ft.	SWRCY: Reg Id: Cert Id: Mailing Address: Mailing City: Mailing State: Mailing Zip Code: Website: Email: Phone Number: Grand Father: Rural: Operation Begin Date: Aluminium: Glass:	234267 RC234267.001 800 N Haven Ave Suite 120 Ontario CA 91764 http://www.replanet.com Not reported (877) 737-5263 N N N 10/01/2015 Y Y

Database(s)

EDR ID Number EPA ID Number

S118237485

REPLANET LLC (Continued)

		lueu)			
	Plastic:		Y		
	Bimetal:		Υ		
	Agency:		N/A		
	Monday Hours Of O	peration:	CLOSED		
	Tuesday Hours Of C		9:30 am - 4:00 pm; Closed 1:00 pm - 1:30 pm		
	Wednesday Hours C		9:30 am - 4:00 pm; Closed 1:00 pm - 1:30 pm		
	Thursday Hours Of (9:30 am - 4:00 pm; Closed 1:00 pm - 1:30 pm		
	Friday Hours Of Ope	•	9:30 am - 4:00 pm; Closed 1:00 pm - 1:30 pm		
	Saturday Hours Of C	Operation:	9:30 am - 4:00 pm; Closed 1:00 pm - 1:30 pm		
	Sunday Hours Of Op		CLOSED		
	Organization ID:		151891		
	Organization Name:		rePlanet LLC		
	-				
/					
HA	AZNET:	0440007405			
	envid:	S118237485			
	Year:	2016			
	GEPAID:	CAR00024320			
	Contact:	SHARON SAN	IGER		
	Telephone:	2083956150			
	Mailing Name:	Not reported			
	Mailing Address:	250 E PARKC			
	Mailing City,St,Zip:	BOISE, ID 837			
	Gen County:	San Luis Obis			
	TSD EPA ID:	CAD00836443	32		
	TSD County:	Los Angeles	l		
	Waste Category:	Pharmaceutica			
	Disposal Method:	Storage, Bulking, And/Or Transfer Off SiteNo Treatment/Reovery			
	-	(H010-H129) Or (H131-H135)			
	Tons:	0.0215	Pharmaceutical waste		
	Cat Decode:				
	Method Decode:		ng, And/Or Transfer Off SiteNo Treatment/Reovery		
		· · · ·	Dr (H131-H135)		
	Facility County:	San Luis Obis	00		
	envid:	S118237485			
	Year:	2016			
	GEPAID:	CAR00024320)4		
	Contact:	SHARON SAN			
	Telephone:	2083956150			
	Mailing Name:	Not reported			
	Mailing Address:	250 E PARKC	ENTER BLVD		
	Mailing City,St,Zip:	BOISE, ID 837			
	Gen County:	San Luis Obis			
	TSD EPA ID:	CAD00836443			
	TSD County:	Los Angeles	-		
	Waste Category:	Los Angeles Unspecified solvent mixture			
	Disposal Method:		ng, And/Or Transfer Off SiteNo Treatment/Reovery		
		-	Dr (H131-H135)		
	Tons:	0.1115			
	Cat Decode:	Unspecified sc	lvent mixture		
	Method Decode:		ng, And/Or Transfer Off SiteNo Treatment/Reovery		
			Dr (H131-H135)		
	Facility County:	San Luis Obis			
	envid:	S118237485			
	Year:	2016			
	GEPAID:	CAR00024320)4		

Database(s)

EDR ID Number EPA ID Number

REPLANET LLC (Continued)

S118237485

Contact: Telephone: Mailing Name: Mailing Address: Mailing City,St,Zip: Gen County: TSD EPA ID: TSD County: Waste Category: Disposal Method: Tons: Cat Decode: Method Decode: Facility County:	SHARON SANGER 2083956150 Not reported 250 E PARKCENTER BLVD BOISE, ID 837060000 San Luis Obispo CAD008364432 Los Angeles Off-specification, aged or surplus organics Storage, Bulking, And/Or Transfer Off SiteNo Treatment/Reovery (H010-H129) Or (H131-H135) 0.0075 Off-specification, aged or surplus organics Storage, Bulking, And/Or Transfer Off SiteNo Treatment/Reovery (H010-H129) Or (H131-H135) Storage, Bulking, And/Or Transfer Off SiteNo Treatment/Reovery (H010-H129) Or (H131-H135) San Luis Obispo
envid: Year: GEPAID: Contact: Telephone: Mailing Name: Mailing Address: Mailing City,St,Zip: Gen County: TSD EPA ID: TSD County: Waste Category: Disposal Method: Tons: Cat Decode: Method Decode: Facility County:	S118237485 2015 CAR000243204 SHARON PLOUFFE 2083956150 Not reported 5918 STONERIDGE MALL RD PLEASANTON, CA 945883229 San Luis Obispo CAD008364432 Los Angeles Unspecified aqueous solution Storage, Bulking, And/Or Transfer Off SiteNo Treatment/Reovery (H010-H129) Or (H131-H135) 0.002 Not reported Not reported Not reported San Luis Obispo
envid: Year: GEPAID: Contact: Telephone: Mailing Name: Mailing Address: Mailing City,St,Zip: Gen County: TSD EPA ID: TSD County: Waste Category: Disposal Method: Tons: Cat Decode: Method Decode: Facility County:	S118237485 2015 CAR000243204 SHARON PLOUFFE 2083956150 Not reported 5918 STONERIDGE MALL RD PLEASANTON, CA 945883229 San Luis Obispo CAD008364432 Los Angeles Alkaline solution without metals pH >= 12.5 Storage, Bulking, And/Or Transfer Off SiteNo Treatment/Reovery (H010-H129) Or (H131-H135) 0.0975 Not reported Not reported Not reported San Luis Obispo

Database(s)

EDR ID Number EPA ID Number

REPLANET LLC (Continued)

S118237485

<u>Click this hyperlink</u> while viewing on your computer to access 12 additional CA_HAZNET: record(s) in the EDR Site Report.

48 NW 1/2-1 0.589 mi. 3110 ft.	BEDLO, INC 3045 DUNCAN SAN LUIS OBISPO, CA 9340 ⁷	1	ENVIROSTOR CUPA Listings	S100190339 N/A
3110 ft. Relative: Higher Actual: 230 ft.	Status: Status Date: Site Code: Site Type: Site Type Detailed: Acres: NPL: Regulatory Agencies: Lead Agency: Program Manager: Supervisor: Division Branch: Assembly: Senate: Special Program: Restricted Use: Site Mgmt Req: Funding: Latitude: Longitude: APN: Past Use: Potential COC: Confirmed COC:	40500002 No Further Action 03/25/1983 Not reported Historical * Historical Not reported NO NONE SPECIFIED NONE SPECIFIED Not reported Cleanup Sacramento 35 17 Not reported NO NONE SPECIFIED Not specter Not sported S5.26324 -120.6467 NONE SPECIFIED NONE SPECIFIED		
	Alias Name: Alias Type:	40500002 Envirostor ID Number		
	Completed Info: Completed Area Name: Completed Sub Area Nam Completed Document Typ Completed Date: Comments: Future Area Name: Future Sub Area Name: Future Due Date: Schedule Area Name: Schedule Sub Area Name:	be: * Discovery 02/01/1983 FACILITY IDENTIFIED DUN AND BRADSTREET Not reported Not reported Not reported Not reported Not reported Not reported e: Not reported		
	Schedule Document Type Schedule Due Date: Schedule Revised Date:	e: Not reported Not reported Not reported		
	CUPA SAN LUIS OBISPO: Facility Id:	FA0005109		

Database(s)

EDR ID Number EPA ID Number

BEDLO, INC (Continued)

Program Element Code: 0755 SLO CITY- STATE SITE SURCHARGE Program Element: Record Id: PR0007491 Cross Street: Not reported Status Code: 02 Inactive, non-billable Status: Not reported Latitude: Longitude: Not reported Facility Id: FA0005109 Program Element Code: 0762 Program Element: SLO CITY-HAZARDOUS MATERIALS HANDLER 1-4 Record Id: PR0007489 Cross Street: Not reported Status Code: 02 Status: Inactive, non-billable Latitude: Not reported Longitude: Not reported Facility Id: FA0005109 Program Element Code: 1176 Program Element: SLO CITY- WASTE GENERATOR (1-5 waste streams) Record Id: PR0007490 Cross Street: Not reported Status Code: 02 Inactive, non-billable Status: Latitude: Not reported Longitude: Not reported FA0005109 Facility Id: Program Element Code: 1251 Program Element: SLO CITY - AGT ANNUAL PERMIT Record Id: PR0007970 Cross Street: Not reported Status Code: 02 Inactive, non-billable Status: Latitude: Not reported Longitude: Not reported

49 SSW 1/2-1 0.649 mi. 3426 ft.	S.L.O COUNTY FARM SUPPLY 675 TANK FARM RD SAN LUIS OBISPO, CA 93401			ENVIROSTOR LUST HIST CORTESE CERS	S100873201 N/A
Relative: Lower Actual: 164 ft.	ENVIROSTOR: Facility ID: Status: Status Date: Site Code: Site Type:	40070003 Refer: RWQCB 01/15/1992 Not reported Historical			
	Site Type Detailed: Acres: NPL: Regulatory Agencies:	* Historical Not reported NO NONE SPECIFIED			

NONE SPECIFIED

Referred - Not Assigned

Not reported

Lead Agency: Program Manager:

Supervisor:

S100190339

Database(s)

EDR ID Number EPA ID Number

S100873201

S.L.O COUNTY FARM SUPPLY (Continued)

Division Branch: Cleanup Sacramento Assembly: 35 Senate: 17 Special Program: Not reported **Restricted Use:** NO NONE SPECIFIED Site Mgmt Req: Funding: Not reported Latitude: 35.24675 Longitude: -120.6449 APN: NONE SPECIFIED Past Use: NONE SPECIFIED NONE SPECIFIED Potential COC: NONE SPECIFIED Confirmed COC: Potential Description: NONE SPECIFIED SAN LUIS OBISPO FARM SUPPLY CO Alias Name: Alias Type: Alternate Name Alias Name: CAX000222026 Alias Type: HWTS Identification Code Alias Name: 40070003 Envirostor ID Number Alias Type: Completed Info: PROJECT WIDE Completed Area Name: Completed Sub Area Name: Not reported Completed Document Type: * Discovery Completed Date: 02/01/1983 Comments: FACILITY IDENTIFIED PHONE BOOK AND DUN AND BRADSTREET Future Area Name: Not reported Future Sub Area Name: Not reported Not reported Future Document Type: Future Due Date: Not reported Schedule Area Name: Not reported Schedule Sub Area Name: Not reported Schedule Document Type: Not reported Not reported Schedule Due Date: Schedule Revised Date: Not reported LUST: **CENTRAL COAST RWQCB (REGION 3)** Lead Agency: Case Type: LUST Cleanup Site Geo Track: http://geotracker.waterboards.ca.gov/profile_report.asp?global_id=T0607900004 Global Id: T0607900004 35.246542 Latitude: Longitude: -120.644821 Completed - Case Closed Status: Status Date: 06/06/1990 Case Worker: Not reported **RB** Case Number: 103 SAN LUIS OBISPO, CITY OF Local Agency: State Records Center File Location: Local Case Number: Not reported Potential Media Affect: Other Groundwater (uses other than drinking water) Potential Contaminants of Concern: Gasoline Site History: Not reported LUST: T0607900004 Global Id:

Database(s)

EDR ID Number EPA ID Number

S.L.O COUNTY FARM SUPPLY (Continued)

Contact Type:	Local Agency Caseworker
Contact Name:	UST CASE WORKER
Organization Name:	SAN LUIS OBISPO, CITY OF
Address:	Not reported
City:	SAN LUIS OBISPO
Email:	Not reported
Phone Number:	8057817560
LUST: Global ld: Action Type: Date: Action:	T0607900004 Other 05/24/1989 Leak Reported
Global Id:	T0607900004
Action Type:	Other
Date:	05/16/1989
Action:	Leak Discovery
Global Id:	T0607900004
Action Type:	Other
Date:	05/16/1989
Action:	Leak Stopped
LUST: Global Id: Status: Status Date:	T0607900004 Open - Case Begin Date 05/16/1989
Global Id:	T0607900004
Status:	Completed - Case Closed
Status Date:	06/06/1990
LUST REG 3: Region: Regional Board: Facility County: Global ID: Status: Case Number: Local Case Num: Case Type: Substance: Quantity: Abatement Method: Leak Source: Leak Cause: How Stopped: How Discovered: Release Date: Discovered Date: Enter Date: Review Date:	3 Central Coast Region San Luis Obispo T0607900004 Case Closed 103 Not reported O Gasoline Not reported Excavate and Treat - remove contaminated soil and treat (includes spreading or land farming) Piping UNK Not reported Tank Closure 05/24/1989 5/16/89 07/24/1989

Database(s)

EDR ID Number EPA ID Number

S.L.O COUNTY FARM SUPPLY (Continued)

Enforce Date: Close Date: Enforcement Type: Responsible Party: RP Address: Contact: Cross Street: Local Agency: Lead Agency: Staff Initials: Confirm Leak: Workplan: Prelim Assess: Pollution Char: Remedial Plan: Remedial Plan: Remedial Action: Monitoring: Pilot Program: Interim Action: Funding: MTBE Class: Max MTBE Grnd Wtr: Max MTBE Colas: Max MTBE	Not reported BROAD ST San Luis Obi Regional Boa FJD Not reported Not reported Not reported / / UST 0 R * Not reported Not reported / / NT 35.2546089 / Not reported 0 1 Not reported 0 1 0 2 4 Not reported 0 1 0 2 4 0 0 1 0 1 0 1 0 1 0 1 0 1 0 1 0 1 0 1	ispo, San Luis Obispo County ard
HIST CORTESE: Region: Facility County Code: Reg By:		TESE (A
Reg ld: CERS TANKS: Site ID: CERS ID: CERS Description:	103	237375 T0607900004 Leaking Underground Storage Tank Cleanup Site
Affiliation: Affiliation Type Desc: Entity Name:		Local Agency Caseworker UST CASE WORKER - SAN LUIS OBISPO, CITY OF

S100873201

Confirmed COC:

30022-NO

MAP FINDINGS

Database(s)

EDR ID Number EPA ID Number

L.O COUNTY FARM SUPP Entity Title: Affiliation Address: Affiliation City: Affiliation State: Affiliation Country: Affiliation Zip:	LY (Continued) Not reported Not reported SAN LUIS OBISPO CA		S100873201
Affiliation Phone:	Not reported Not reported 8057817560		
AILROAD TRACKS		Notify 65	S100179426 N/A
NOTIFY 65:			
Staff Initials: No Board File Number: No Facility Type: No Discharge Date: No Issue Date: No	ot reported ot reported ot reported ot reported ot reported		
&B COLLISION REPAIR 15 FIERO LANE AN LUIS OBISPO, CA 934	01	ENVIROSTOR HAZNET	S113002249 N/A
ENVIROSTOR:			
Facility ID: Status: Status Date: Site Code: Site Type: Site Type Detailed: Acres: NPL: Regulatory Agencies: Lead Agency: Program Manager: Supervisor: Division Branch: Assembly: Senate: Special Program: Restricted Use: Site Mgmt Req: Funding: Latitude: Longitude: APN:	60002344 No Action Required 08/12/2016 102301 Evaluation Evaluation 1.38 NO SMBRP SMBRP Not reported Kevin Shaddy Cleanup San Joaquin , 35 , 17 EPA - PASI NO NONE SPECIFIED EPA Grant 35.24405 -120.6412 NONE SPECIFIED		
	AILROAD TRACKS AN LUIS OBISPO, CA 913 NOTIFY 65: Date Reported: No Staff Initials: No Board File Number: No Facility Type: No Discharge Date: No Issue Date: No Incident Description: No Board File Number: No Status Date: No Status Obispo, CA 934 ENVIROSTOR: Facility ID: Status: Status Date: Site Type: Site Type: Senate: Special Program: Restricted Use: Site Mgmt Req: Funding: Latitude:	NULUIS OBISPO, CA 91372 NOTIFY 65: Date Reported: Not reported Staff Initials: Not reported Board File Number: Not reported Facility Type: Not reported Discharge Date: Not reported Incident Description: Not reported Incident Description: Not reported Incident Description: Not reported Status: Not reported NLUIS OBISPO, CA 93401 ENVIROSTOR: Facility ID: 60002344 Status: No Action Required Status: No Action Required Status Date: 08/12/2016 Site Type: Evaluation Site Type Detailed: Evaluation Acres: 1.38 NPL: NO Regulatory Agencies: SMBRP Program Manager: Not reported Supervisor: Kevin Shaddy Division Branch: Cleanup San Joaquin Assembly: .35 Senate: .17 Special Program: EPA - PASI Restricted	NULIS OBISPO, CA 91372 NOTIFY 65: Date Reported: Not reported Staff Initials: Not reported Board File Number: Not reported Discharge Date: Not reported Issue Date: Not reported Issue Date: Not reported Incident Description: Not reported RecOLLISION REPAIR ENVIROSTOR: Reading Date: No Action Required Status Date: 08/12/2016 Status Date: 138 NPL: NO Regulatory Agencies: SMBRP Lead Agency: SMBRP Program Manager: Not reported Supervisor: Kevin Shaddy Division Branch: Cleanup San Joaquin Assembly: , 35 Senate: , 17 Special Program: EPA - PASI Restricted Use: NO Ste Mgmt Req: NONE SPECIFIED Funding: EPA Grant Latitude: 35:24405

Database(s)

EDR ID Number EPA ID Number

Potential Descriptior Alias Name: Alias Type: Alias Name: Alias Type:	n: UE	102301 Project Code (Site Code) 60002344 Envirostor ID Number
Completed Info: Completed Area Name: Completed Sub Area Name: Completed Document Type: Completed Date: Comments:		PROJECT WIDE Not reported PA/SI Site Screening 08/12/2016 Not reported
Future Area Name: Future Sub Area Name: Future Document Type: Future Due Date: Schedule Area Name: Schedule Sub Area Name: Schedule Document Type: Schedule Due Date: Schedule Revised Date:		Not reported Not reported Not reported Not reported Not reported Not reported Not reported Not reported Not reported
HAZNET: envid: Year: GEPAID: Contact: Telephone: Mailing Name: Mailing Address: Mailing City,St,Zip: Gen County: TSD EPA ID: TSD County: Waste Category: Disposal Method: Tons: Cat Decode: Method Decode: Facility County:	S113002249 2004 CAD096009261 PAUL BRAGG JR - MANAGER Not reported PO BOX 3197 PASO ROBLES, CA 934470000 Not reported CAT000613893 Not reported Not reported Transfer Station Not reported Not reported Not reported Not reported Not reported San Luis Obispo	
envid: Year: GEPAID: Contact:	S113002 2004 CAD096 PAUL B	

Telephone:

Mailing Name:

Gen County: TSD EPA ID: TSD County:

Cat Decode:

Tons:

Mailing Address: Mailing City,St,Zip:

Waste Category:

Disposal Method:

Not reported PO BOX 3197

Not reported CAT000613893

Transfer Station

Not reported

Not reported

0.96

PASO ROBLES, CA 934470000

Oxygenated solvents (acetone, butanol, ethyl acetate, etc.)

B&B COLLISION REPAIR (Continued)

S113002249

Database(s)

EDR ID Number EPA ID Number

B&B COLLISION REPAIR (Continued)

Method Decode: Not reported Facility County: San Luis Obispo envid: S113002249 Year: 2004 GEPAID: CAD096009261 Contact: PAUL BRAGG JR - MANAGER Telephone: Mailing Name: Not reported Mailing Address: PO BOX 3197 Mailing City, St, Zip: **PASO ROBLES, CA 934470000** Gen County: Not reported TSD EPA ID: CAT000613893 TSD County: Not reported Waste Category: Oxygenated solvents (acetone, butanol, ethyl acetate, etc.) **Disposal Method:** Not reported Tons: 0 Cat Decode: Not reported Method Decode: Not reported Facility County: San Luis Obispo S113002249 envid: Year: 2003 GEPAID: CAD096009261 Contact: PAUL BRAGG JR - MANAGER Telephone: Not reported Mailing Name: Mailing Address: PO BOX 3197 Mailing City, St, Zip: **PASO ROBLES, CA 934470000** Gen County: Not reported TSD EPA ID: CAT000613893 TSD County: Not reported Waste Category: Oxygenated solvents (acetone, butanol, ethyl acetate, etc.) **Disposal Method:** Not reported Tons: 0 Cat Decode: Not reported Method Decode: Not reported Facility County: San Luis Obispo envid: S113002249 Year: 2003 GEPAID: CAD096009261 Contact: PAUL BRAGG JR - MANAGER Telephone: Mailing Name: Not reported Mailing Address: PO BOX 3197 Mailing City, St, Zip: PASO ROBLES, CA 934470000 Gen County: Not reported TSD EPA ID: CAT000613893 Not reported TSD County: Waste Category: Not reported **Disposal Method: Transfer Station** Tons: Not reported Cat Decode: Not reported Method Decode: Not reported San Luis Obispo Facility County:

S113002249

Database(s)

EDR ID Number EPA ID Number

B&B COLLISION REPAIR (Continued)

S113002249

<u>Click this hyperlink</u> while viewing on your computer to access 19 additional CA_HAZNET: record(s) in the EDR Site Report.

52 SSW 1/2-1 0.996 mi. 5257 ft.	SAES PUREGAS 4173 SANTA FE ROAD SAN LUIS OBISPO, CA 93401		ENVIROSTOR	S118584236 N/A
Relative:	ENVIROSTOR:			
Lower		60002343		
Actual:		No Action Required		
149 ft.		08/02/2016		
		102300 Teachard in a		
	// -	Evaluation Evaluation		
		3		
		NO		
		SMBRP		
		SMBRP		
	Program Manager:	Not reported		
		Kevin Shaddy		
		Cleanup San Joaquin		
		35		
		, 17 EPA - PASI		
		NO		
		NONE SPECIFIED		
		EPA Grant		
	Latitude:	35.24362		
	5.00	120.6491		
		NONE SPECIFIED		
		UNKNOWN		
		Tetrachloroethylene (PCE		
		30022-NO UE		
	Alias Name:	102300		
	Alias Type:	Project Code (Site Code)		
	Alias Name:	60002343		
	Alias Type:	Envirostor ID Number		
	Completed Info:			
	Completed Area Name:	PROJECT WIDE		
	Completed Sub Area Nam	e: Not reported		
	Completed Document Typ	e: PA/SI Site Screening		
	Completed Date:	08/02/2016		
	Comments:	Not reported		
Future Area Name:		Not reported		
	Future Sub Area Name:	Not reported		
	Future Document Type:	Not reported		
	Future Due Date:	Not reported		
	Schedule Area Name:	Not reported		
	Schedule Sub Area Name	•		
	Schedule Document Type	•		
	Schedule Due Date: Schedule Revised Date:	Not reported Not reported		
	Schedule Revised Dale.	Not reported		

Count: 2 records.

ORPHAN SUMMARY

City	EDR ID	Site Name	Site Address	Zip	Database(s)
SAN LUIS OBISPO SAN LUIS OBISPO		TREATMENT PLANT HENDERSON PETROLEUM	FOOT OF FIERO STREET ORCUTT ROAD AT RAILROAD (N SID		ENVIROSTOR ENVIROSTOR

To maintain currency of the following federal and state databases, EDR contacts the appropriate governmental agency on a monthly or quarterly basis, as required.

Number of Days to Update: Provides confirmation that EDR is reporting records that have been updated within 90 days from the date the government agency made the information available to the public.

STANDARD ENVIRONMENTAL RECORDS

Federal NPL site list

NPL: National Priority List

National Priorities List (Superfund). The NPL is a subset of CERCLIS and identifies over 1,200 sites for priority cleanup under the Superfund Program. NPL sites may encompass relatively large areas. As such, EDR provides polygon coverage for over 1,000 NPL site boundaries produced by EPA's Environmental Photographic Interpretation Center (EPIC) and regional EPA offices.

Date of Government Version: 07/17/2018 Date Data Arrived at EDR: 08/09/2018 Date Made Active in Reports: 09/07/2018 Number of Days to Update: 29 Source: EPA Telephone: N/A Last EDR Contact: 08/09/2018 Next Scheduled EDR Contact: 10/15/2018 Data Release Frequency: Quarterly

NPL Site Boundaries

Sources:

EPA's Environmental Photographic Interpretation Center (EPIC) Telephone: 202-564-7333

EPA Region 1 Telephone 617-918-1143

EPA Region 3 Telephone 215-814-5418

EPA Region 4 Telephone 404-562-8033

EPA Region 5 Telephone 312-886-6686

EPA Region 10 Telephone 206-553-8665 EPA Region 6 Telephone: 214-655-6659

EPA Region 7 Telephone: 913-551-7247

EPA Region 8 Telephone: 303-312-6774

EPA Region 9 Telephone: 415-947-4246

Proposed NPL: Proposed National Priority List Sites

A site that has been proposed for listing on the National Priorities List through the issuance of a proposed rule in the Federal Register. EPA then accepts public comments on the site, responds to the comments, and places on the NPL those sites that continue to meet the requirements for listing.

Date of Government Version: 07/17/2018 Date Data Arrived at EDR: 08/09/2018 Date Made Active in Reports: 09/07/2018 Number of Days to Update: 29 Source: EPA Telephone: N/A Last EDR Contact: 08/09/2018 Next Scheduled EDR Contact: 10/15/2018 Data Release Frequency: Quarterly

NPL LIENS: Federal Superfund Liens

Federal Superfund Liens. Under the authority granted the USEPA by CERCLA of 1980, the USEPA has the authority to file liens against real property in order to recover remedial action expenditures or when the property owner received notification of potential liability. USEPA compiles a listing of filed notices of Superfund Liens.

Date of Government Version: 10/15/1991 Date Data Arrived at EDR: 02/02/1994 Date Made Active in Reports: 03/30/1994 Number of Days to Update: 56 Source: EPA Telephone: 202-564-4267 Last EDR Contact: 08/15/2011 Next Scheduled EDR Contact: 11/28/2011 Data Release Frequency: No Update Planned

Federal Delisted NPL site list

Delisted NPL: National Priority List Deletions

The National Oil and Hazardous Substances Pollution Contingency Plan (NCP) establishes the criteria that the EPA uses to delete sites from the NPL. In accordance with 40 CFR 300.425.(e), sites may be deleted from the NPL where no further response is appropriate.

Date of Government Version: 07/17/2018 Date Data Arrived at EDR: 08/09/2018 Date Made Active in Reports: 09/07/2018 Number of Days to Update: 29 Source: EPA Telephone: N/A Last EDR Contact: 08/09/2018 Next Scheduled EDR Contact: 10/15/2018 Data Release Frequency: Quarterly

Federal CERCLIS list

FEDERAL FACILITY: Federal Facility Site Information listing

A listing of National Priority List (NPL) and Base Realignment and Closure (BRAC) sites found in the Comprehensive Environmental Response, Compensation and Liability Information System (CERCLIS) Database where EPA Federal Facilities Restoration and Reuse Office is involved in cleanup activities.

Date of Government Version: 11/07/2016 Date Data Arrived at EDR: 01/05/2017 Date Made Active in Reports: 04/07/2017 Number of Days to Update: 92 Source: Environmental Protection Agency Telephone: 703-603-8704 Last EDR Contact: 07/06/2018 Next Scheduled EDR Contact: 10/15/2018 Data Release Frequency: Varies

SEMS: Superfund Enterprise Management System

SEMS (Superfund Enterprise Management System) tracks hazardous waste sites, potentially hazardous waste sites, and remedial activities performed in support of EPA's Superfund Program across the United States. The list was formerly know as CERCLIS, renamed to SEMS by the EPA in 2015. The list contains data on potentially hazardous waste sites that have been reported to the USEPA by states, municipalities, private companies and private persons, pursuant to Section 103 of the Comprehensive Environmental Response, Compensation, and Liability Act (CERCLA). This dataset also contains sites which are either proposed to or on the National Priorities List (NPL) and the sites which are in the screening and assessment phase for possible inclusion on the NPL.

Date of Government Version: 07/17/2018 Date Data Arrived at EDR: 08/09/2018 Date Made Active in Reports: 09/07/2018 Number of Days to Update: 29 Source: EPA Telephone: 800-424-9346 Last EDR Contact: 08/09/2018 Next Scheduled EDR Contact: 10/29/2018 Data Release Frequency: Quarterly

Federal CERCLIS NFRAP site list

SEMS-ARCHIVE: Superfund Enterprise Management System Archive

SEMS-ARCHIVE (Superfund Enterprise Management System Archive) tracks sites that have no further interest under the Federal Superfund Program based on available information. The list was formerly known as the CERCLIS-NFRAP, renamed to SEMS ARCHIVE by the EPA in 2015. EPA may perform a minimal level of assessment work at a site while it is archived if site conditions change and/or new information becomes available. Archived sites have been removed and archived from the inventory of SEMS sites. Archived status indicates that, to the best of EPA's knowledge, assessment at a site has been completed and that EPA has determined no further steps will be taken to list the site on the National Priorities List (NPL), unless information indicates this decision was not appropriate or other considerations require a recommendation for listing at a later time. The decision does not necessarily mean that there is no hazard associated with a given site; it only means that. based upon available information, the location is not judged to be potential NPL site.

Date of Government Version: 07/17/2018 Date Data Arrived at EDR: 08/09/2018 Date Made Active in Reports: 09/07/2018 Number of Days to Update: 29 Source: EPA Telephone: 800-424-9346 Last EDR Contact: 08/09/2018 Next Scheduled EDR Contact: 10/29/2018 Data Release Frequency: Quarterly

Federal RCRA CORRACTS facilities list

CORRACTS: Corrective Action Report

CORRACTS identifies hazardous waste handlers with RCRA corrective action activity.

Date of Government Version: 03/01/2018	Source: EPA
Date Data Arrived at EDR: 03/28/2018	Telephone: 800-424-9346
Date Made Active in Reports: 06/22/2018	Last EDR Contact: 06/28/2018
Number of Days to Update: 86	Next Scheduled EDR Contact: 10/08/2018
	Data Release Frequency: Quarterly

Federal RCRA non-CORRACTS TSD facilities list

RCRA-TSDF: RCRA - Treatment, Storage and Disposal

RCRAInfo is EPA's comprehensive information system, providing access to data supporting the Resource Conservation and Recovery Act (RCRA) of 1976 and the Hazardous and Solid Waste Amendments (HSWA) of 1984. The database includes selective information on sites which generate, transport, store, treat and/or dispose of hazardous waste as defined by the Resource Conservation and Recovery Act (RCRA). Transporters are individuals or entities that move hazardous waste from the generator offsite to a facility that can recycle, treat, store, or dispose of the waste. TSDFs treat, store, or dispose of the waste.

Date of Government Version: 03/01/2018 Date Data Arrived at EDR: 03/28/2018 Date Made Active in Reports: 06/22/2018 Number of Days to Update: 86 Source: Environmental Protection Agency Telephone: (415) 495-8895 Last EDR Contact: 06/28/2018 Next Scheduled EDR Contact: 10/08/2018 Data Release Frequency: Quarterly

Federal RCRA generators list

RCRA-LQG: RCRA - Large Quantity Generators

RCRAInfo is EPA's comprehensive information system, providing access to data supporting the Resource Conservation and Recovery Act (RCRA) of 1976 and the Hazardous and Solid Waste Amendments (HSWA) of 1984. The database includes selective information on sites which generate, transport, store, treat and/or dispose of hazardous waste as defined by the Resource Conservation and Recovery Act (RCRA). Large quantity generators (LQGs) generate over 1,000 kilograms (kg) of hazardous waste, or over 1 kg of acutely hazardous waste per month.

Date of Government Version: 03/01/2018 Date Data Arrived at EDR: 03/28/2018 Date Made Active in Reports: 06/22/2018 Number of Days to Update: 86 Source: Environmental Protection Agency Telephone: (415) 495-8895 Last EDR Contact: 06/28/2018 Next Scheduled EDR Contact: 10/08/2018 Data Release Frequency: Quarterly

RCRA-SQG: RCRA - Small Quantity Generators

RCRAInfo is EPA's comprehensive information system, providing access to data supporting the Resource Conservation and Recovery Act (RCRA) of 1976 and the Hazardous and Solid Waste Amendments (HSWA) of 1984. The database includes selective information on sites which generate, transport, store, treat and/or dispose of hazardous waste as defined by the Resource Conservation and Recovery Act (RCRA). Small quantity generators (SQGs) generate between 100 kg and 1,000 kg of hazardous waste per month.

Date of Government Version: 03/01/2018 Date Data Arrived at EDR: 03/28/2018 Date Made Active in Reports: 06/22/2018 Number of Days to Update: 86 Source: Environmental Protection Agency Telephone: (415) 495-8895 Last EDR Contact: 06/28/2018 Next Scheduled EDR Contact: 10/08/2018 Data Release Frequency: Quarterly

RCRA-CESQG: RCRA - Conditionally Exempt Small Quantity Generators

RCRAInfo is EPA's comprehensive information system, providing access to data supporting the Resource Conservation and Recovery Act (RCRA) of 1976 and the Hazardous and Solid Waste Amendments (HSWA) of 1984. The database includes selective information on sites which generate, transport, store, treat and/or dispose of hazardous waste as defined by the Resource Conservation and Recovery Act (RCRA). Conditionally exempt small quantity generators (CESQGs) generate less than 100 kg of hazardous waste, or less than 1 kg of acutely hazardous waste per month.

Date of Government Version: 03/01/2018Source: Environmental Protection AgencyDate Data Arrived at EDR: 03/28/2018Telephone: (415) 495-8895Date Made Active in Reports: 06/22/2018Last EDR Contact: 06/28/2018Number of Days to Update: 86Next Scheduled EDR Contact: 10/08/2018Data Release Frequency: Quarterly

Federal institutional controls / engineering controls registries

LUCIS: Land Use Control Information System

LUCIS contains records of land use control information pertaining to the former Navy Base Realignment and Closure properties.

Date of Government Version: 05/14/2018	Source: Department of the Navy
Date Data Arrived at EDR: 05/18/2018	Telephone: 843-820-7326
Date Made Active in Reports: 07/20/2018	Last EDR Contact: 07/16/2018
Number of Days to Update: 63	Next Scheduled EDR Contact: 11/26/2018
	Data Release Frequency: Varies

US ENG CONTROLS: Engineering Controls Sites List

A listing of sites with engineering controls in place. Engineering controls include various forms of caps, building foundations, liners, and treatment methods to create pathway elimination for regulated substances to enter environmental media or effect human health.

Date of Government Version: 02/13/2018	Source: Environmental Protection Agency
Date Data Arrived at EDR: 02/27/2018	Telephone: 703-603-0695
Date Made Active in Reports: 05/11/2018	Last EDR Contact: 08/28/2018
Number of Days to Update: 73	Next Scheduled EDR Contact: 12/10/2018
	Data Release Frequency: Varies

US INST CONTROL: Sites with Institutional Controls

A listing of sites with institutional controls in place. Institutional controls include administrative measures, such as groundwater use restrictions, construction restrictions, property use restrictions, and post remediation care requirements intended to prevent exposure to contaminants remaining on site. Deed restrictions are generally required as part of the institutional controls.

Date of Government Version: 02/13/2018
Date Data Arrived at EDR: 02/27/2018
Date Made Active in Reports: 05/11/2018
Number of Days to Update: 73

Source: Environmental Protection Agency Telephone: 703-603-0695 Last EDR Contact: 08/28/2018 Next Scheduled EDR Contact: 12/10/2018 Data Release Frequency: Varies

Federal ERNS list

ERNS: Emergency Response Notification System

Emergency Response Notification System. ERNS records and stores information on reported releases of oil and hazardous substances.

Date of Government Version: 03/19/2018 Date Data Arrived at EDR: 03/27/2018 Date Made Active in Reports: 06/08/2018 Number of Days to Update: 73 Source: National Response Center, United States Coast Guard Telephone: 202-267-2180 Last EDR Contact: 06/27/2018 Next Scheduled EDR Contact: 10/08/2018 Data Release Frequency: Quarterly

State- and tribal - equivalent NPL

RESPONSE: State Response Sites

Identifies confirmed release sites where DTSC is involved in remediation, either in a lead or oversight capacity. These confirmed release sites are generally high-priority and high potential risk.

Date of Government Version: 07/30/2018	Source: Department of Toxic Substances Control
Date Data Arrived at EDR: 07/31/2018	Telephone: 916-323-3400
Date Made Active in Reports: 09/07/2018	Last EDR Contact: 07/31/2018
Number of Days to Update: 38	Next Scheduled EDR Contact: 11/12/2018
	Data Release Frequency: Quarterly

State- and tribal - equivalent CERCLIS

ENVIROSTOR: EnviroStor Database

The Department of Toxic Substances Control's (DTSC's) Site Mitigation and Brownfields Reuse Program's (SMBRP's) EnviroStor database identifes sites that have known contamination or sites for which there may be reasons to investigate further. The database includes the following site types: Federal Superfund sites (National Priorities List (NPL)); State Response, including Military Facilities and State Superfund; Voluntary Cleanup; and School sites. EnviroStor provides similar information to the information that was available in CalSites, and provides additional site information, including, but not limited to, identification of formerly-contaminated properties that have been released for reuse, properties where environmental deed restrictions have been recorded to prevent inappropriate land uses, and risk characterization information that is used to assess potential impacts to public health and the environment at contaminated sites.

Date of Government Version: 07/30/2018 Date Data Arrived at EDR: 07/31/2018 Date Made Active in Reports: 09/07/2018 Number of Days to Update: 38 Source: Department of Toxic Substances Control Telephone: 916-323-3400 Last EDR Contact: 07/31/2018 Next Scheduled EDR Contact: 11/12/2018 Data Release Frequency: Quarterly

State and tribal landfill and/or solid waste disposal site lists

SWF/LF (SWIS): Solid Waste Information System

Active, Closed and Inactive Landfills. SWF/LF records typically contain an inventory of solid waste disposal facilities or landfills. These may be active or i nactive facilities or open dumps that failed to meet RCRA Section 4004 criteria for solid waste landfills or disposal sites.

Date of Government Version: 08/08/2018 Date Data Arrived at EDR: 08/10/2018 Date Made Active in Reports: 08/24/2018 Number of Days to Update: 14 Source: Department of Resources Recycling and Recovery Telephone: 916-341-6320 Last EDR Contact: 08/10/2018 Next Scheduled EDR Contact: 11/26/2018 Data Release Frequency: Quarterly

State and tribal leaking storage tank lists

Leaking Underground Storage Tank locations	. Imperial, Riverside, San Diego, Santa Barbara counties.
Date of Government Version: 02/26/2004 Date Data Arrived at EDR: 02/26/2004 Date Made Active in Reports: 03/24/2004 Number of Days to Update: 27	Source: California Regional Water Quality Control Board Colorado River Basin Region (Telephone: 760-776-8943 Last EDR Contact: 08/01/2011 Next Scheduled EDR Contact: 11/14/2011
	Data Release Frequency: No Update Planned
	EOTRACKER) Sites included in GeoTracker. GeoTracker is the Water Boards data management ntial to impact, water quality in California, with emphasis on groundwater.
Date of Government Version: 06/11/2018 Date Data Arrived at EDR: 06/13/2018 Date Made Active in Reports: 07/17/2018 Number of Days to Update: 34	Source: State Water Resources Control Board Telephone: see region list Last EDR Contact: 06/13/2018 Next Scheduled EDR Contact: 09/24/2018 Data Release Frequency: Quarterly
LUST REG 9: Leaking Underground Storage Tank Orange, Riverside, San Diego counties. For m Control Board's LUST database.	
Date of Government Version: 03/01/2001 Date Data Arrived at EDR: 04/23/2001 Date Made Active in Reports: 05/21/2001 Number of Days to Update: 28	Source: California Regional Water Quality Control Board San Diego Region (9) Telephone: 858-637-5595 Last EDR Contact: 09/26/2011 Next Scheduled EDR Contact: 01/09/2012 Data Release Frequency: No Update Planned
LUST REG 8: Leaking Underground Storage Tank California Regional Water Quality Control Boa to the State Water Resources Control Board's	ard Santa Ana Region (8). For more current information, please refer
Date of Government Version: 02/14/2005 Date Data Arrived at EDR: 02/15/2005 Date Made Active in Reports: 03/28/2005 Number of Days to Update: 41	Source: California Regional Water Quality Control Board Santa Ana Region (8) Telephone: 909-782-4496 Last EDR Contact: 08/15/2011 Next Scheduled EDR Contact: 11/28/2011 Data Release Frequency: Varies
LUST REG 6V: Leaking Underground Storage Tan Leaking Underground Storage Tank locations	k Case Listing . Inyo, Kern, Los Angeles, Mono, San Bernardino counties.
Date of Government Version: 06/07/2005 Date Data Arrived at EDR: 06/07/2005 Date Made Active in Reports: 06/29/2005 Number of Days to Update: 22	Source: California Regional Water Quality Control Board Victorville Branch Office (6) Telephone: 760-241-7365 Last EDR Contact: 09/12/2011 Next Scheduled EDR Contact: 12/26/2011 Data Release Frequency: No Update Planned
LUST REG 6L: Leaking Underground Storage Tan For more current information, please refer to t	k Case Listing he State Water Resources Control Board's LUST database.
Date of Government Version: 09/09/2003 Date Data Arrived at EDR: 09/10/2003 Date Made Active in Reports: 10/07/2003 Number of Days to Update: 27	Source: California Regional Water Quality Control Board Lahontan Region (6) Telephone: 530-542-5572 Last EDR Contact: 09/12/2011 Next Scheduled EDR Contact: 12/26/2011 Data Release Frequency: No Update Planned

Dorado, Fresno, Glenn, Kern, Kings, Lake, Lassen, Madera, Mariposa, Merced, Modoc, Napa, Nevada, Placer, Plur Sacramento, San Joaquin, Shasta, Solano, Stanislaus, Sutter, Tehama, Tulare, Tuolumne, Yolo, Yuba counties.

Date of Government Version: 07/01/2008 Source: California Regional Water Quality Control Board Central Valley Region (5) Date Data Arrived at EDR: 07/22/2008 Telephone: 916-464-4834 Date Made Active in Reports: 07/31/2008 Last EDR Contact: 07/01/2011 Number of Days to Update: 9 Next Scheduled EDR Contact: 10/17/2011 Date Arrived at EDR: 07/2004 Next Scheduled EDR Contact: 10/17/2011 Date of Government Version: 09/07/2004 Source: California Regional Water Quality Control Board Los Angeles Region (4) Date Data Arrived at EDR: 09/07/2004 Source: California Regional Water Quality Control Board Los Angeles Region (4) Date Made Active in Reports: 10/12/2004 Source: California Regional Water Quality Control Board Los Angeles Region (4) Date Made Active in Reports: 10/12/2004 Source: California Regional Water Quality Control Board Los Angeles Region (4) Date Made Active in Reports: 10/12/2004 Last EDR Contact: 09/06/2011 Number of Days to Update: 35 Next Scheduled EDR Contact: 12/19/2011 Data Release Frequency: No Update Planned Next Scheduled EDR Contact: 12/19/2011 Data Release Frequency: No Update Planned Next Scheduled EDR Contact: 12/19/2011 Data Release Frequency: No Update Planned Next Scheduled EDR Contact: 12/19/2011		
Los Angeles, Ventura counties. For more current information, please refer to the State Water Resources ControlBoard's LUST database.Date of Government Version: 09/07/2004Source: California Regional Water Quality Control Board Los Angeles Region (4)Date Data Arrived at EDR: 09/07/2004Source: 213-576-6710Date Made Active in Reports: 10/12/2004Last EDR Contact: 09/06/2011Number of Days to Update: 35Next Scheduled EDR Contact: 12/19/2011Data Release Frequency: No Update Planned	Date Data Arrived at EDR: 07/22/2008 Date Made Active in Reports: 07/31/2008	Telephone: 916-464-4834 Last EDR Contact: 07/01/2011 Next Scheduled EDR Contact: 10/17/2011
Date Data Arrived at EDR: 09/07/2004Telephone: 213-576-6710Date Made Active in Reports: 10/12/2004Last EDR Contact: 09/06/2011Number of Days to Update: 35Next Scheduled EDR Contact: 12/19/2011Data Release Frequency: No Update Planned	Los Angeles, Ventura counties. For more curr	
LUST REG 2: Looking Underground Storage Tank Database	Date Data Arrived at EDR: 09/07/2004 Date Made Active in Reports: 10/12/2004	Telephone: 213-576-6710 Last EDR Contact: 09/06/2011 Next Scheduled EDR Contact: 12/19/2011
Leaking Underground Storage Tank locations. Monterey, San Benito, San Luis Obispo, Santa Barbara, Santa Cruz counties.	LUST REG 3: Leaking Underground Storage Tank Database Leaking Underground Storage Tank locations. Monterey, San Benito, San Luis Obispo, Santa Barbara, Santa Cruz counties.	
Date of Government Version: 05/19/2003Source: California Regional Water Quality Control Board Central Coast Region (3)Date Data Arrived at EDR: 05/19/2003Telephone: 805-542-4786Date Made Active in Reports: 06/02/2003Last EDR Contact: 07/18/2011Number of Days to Update: 14Next Scheduled EDR Contact: 10/31/2011Data Release Frequency: No Update Planned	Date Data Arrived at EDR: 05/19/2003 Date Made Active in Reports: 06/02/2003	Telephone: 805-542-4786 Last EDR Contact: 07/18/2011 Next Scheduled EDR Contact: 10/31/2011
LUST REG 2: Fuel Leak List Leaking Underground Storage Tank locations. Alameda, Contra Costa, Marin, Napa, San Francisco, San Mateo, Santa Clara, Solano, Sonoma counties.	Leaking Underground Storage Tank locations	. Alameda, Contra Costa, Marin, Napa, San Francisco, San Mateo, Santa
Date of Government Version: 09/30/2004 Date Data Arrived at EDR: 10/20/2004Source: California Regional Water Quality Control Board San Francisco Bay Region (2) Telephone: 510-622-2433 Last EDR Contact: 09/19/2011 Next Scheduled EDR Contact: 01/02/2012 Data Release Frequency: Quarterly	Date Data Arrived at EDR: 10/20/2004 Date Made Active in Reports: 11/19/2004	Telephone: 510-622-2433 Last EDR Contact: 09/19/2011 Next Scheduled EDR Contact: 01/02/2012
LUST REG 1: Active Toxic Site Investigation Del Norte, Humboldt, Lake, Mendocino, Modoc, Siskiyou, Sonoma, Trinity counties. For more current information, please refer to the State Water Resources Control Board's LUST database.	Del Norte, Humboldt, Lake, Mendocino, Modo	
Date of Government Version: 02/01/2001Source: California Regional Water Quality Control Board North Coast (1)Date Data Arrived at EDR: 02/28/2001Telephone: 707-570-3769Date Made Active in Reports: 03/29/2001Last EDR Contact: 08/01/2011Number of Days to Update: 29Next Scheduled EDR Contact: 11/14/2011Data Release Frequency: No Update Planned	Date Data Arrived at EDR: 02/28/2001 Date Made Active in Reports: 03/29/2001	Telephone: 707-570-3769 Last EDR Contact: 08/01/2011 Next Scheduled EDR Contact: 11/14/2011
INDIAN LUST R8: Leaking Underground Storage Tanks on Indian Land LUSTs on Indian land in Colorado, Montana, North Dakota, South Dakota, Utah and Wyoming.		
Date of Government Version: 04/25/2018Source: EPA Region 8Date Data Arrived at EDR: 05/18/2018Telephone: 303-312-6271Date Made Active in Reports: 07/20/2018Last EDR Contact: 07/27/2018Number of Days to Update: 63Next Scheduled EDR Contact: 11/05/2018Data Release Frequency: Varies	Date Data Arrived at EDR: 05/18/2018 Date Made Active in Reports: 07/20/2018	Telephone: 303-312-6271 Last EDR Contact: 07/27/2018 Next Scheduled EDR Contact: 11/05/2018
INDIAN LUST R9: Leaking Underground Storage Tanks on Indian Land LUSTs on Indian land in Arizona, California, New Mexico and Nevada		
Date of Government Version: 04/10/2018Source: Environmental Protection AgencyDate Data Arrived at EDR: 05/18/2018Telephone: 415-972-3372Date Made Active in Reports: 07/20/2018Last EDR Contact: 07/27/2018Number of Days to Update: 63Next Scheduled EDR Contact: 11/05/2018Data Release Frequency: Varies	Date Data Arrived at EDR: 05/18/2018 Date Made Active in Reports: 07/20/2018	Telephone: 415-972-3372 Last EDR Contact: 07/27/2018 Next Scheduled EDR Contact: 11/05/2018

INDIAN LUST R7: Leaking Underground Storage T LUSTs on Indian land in Iowa, Kansas, and No	
Date of Government Version: 04/24/2018 Date Data Arrived at EDR: 05/18/2018 Date Made Active in Reports: 07/20/2018 Number of Days to Update: 63	Source: EPA Region 7 Telephone: 913-551-7003 Last EDR Contact: 07/27/2018 Next Scheduled EDR Contact: 11/05/2018 Data Release Frequency: Varies
INDIAN LUST R5: Leaking Underground Storage T Leaking underground storage tanks located or	anks on Indian Land n Indian Land in Michigan, Minnesota and Wisconsin.
Date of Government Version: 04/12/2018 Date Data Arrived at EDR: 05/18/2018 Date Made Active in Reports: 07/20/2018 Number of Days to Update: 63	Source: EPA, Region 5 Telephone: 312-886-7439 Last EDR Contact: 07/27/2018 Next Scheduled EDR Contact: 11/05/2018 Data Release Frequency: Varies
INDIAN LUST R6: Leaking Underground Storage T LUSTs on Indian land in New Mexico and Okla	
Date of Government Version: 04/01/2018 Date Data Arrived at EDR: 05/18/2018 Date Made Active in Reports: 07/20/2018 Number of Days to Update: 63	Source: EPA Region 6 Telephone: 214-665-6597 Last EDR Contact: 07/27/2018 Next Scheduled EDR Contact: 11/05/2018 Data Release Frequency: Varies
INDIAN LUST R4: Leaking Underground Storage T LUSTs on Indian land in Florida, Mississippi a	
Date of Government Version: 05/08/2018 Date Data Arrived at EDR: 05/18/2018 Date Made Active in Reports: 07/20/2018 Number of Days to Update: 63	Source: EPA Region 4 Telephone: 404-562-8677 Last EDR Contact: 07/27/2018 Next Scheduled EDR Contact: 11/05/2018 Data Release Frequency: Varies
INDIAN LUST R1: Leaking Underground Storage T A listing of leaking underground storage tank I	
Date of Government Version: 04/13/2018 Date Data Arrived at EDR: 05/18/2018 Date Made Active in Reports: 07/20/2018 Number of Days to Update: 63	Source: EPA Region 1 Telephone: 617-918-1313 Last EDR Contact: 07/27/2018 Next Scheduled EDR Contact: 11/05/2018 Data Release Frequency: Varies
INDIAN LUST R10: Leaking Underground Storage LUSTs on Indian land in Alaska, Idaho, Orego	
Date of Government Version: 04/12/2018 Date Data Arrived at EDR: 05/18/2018 Date Made Active in Reports: 07/20/2018 Number of Days to Update: 63	Source: EPA Region 10 Telephone: 206-553-2857 Last EDR Contact: 07/27/2018 Next Scheduled EDR Contact: 11/05/2018 Data Release Frequency: Varies
and Cleanups [SLIC] sites) included in GeoTra	R) Site Cleanups [SC] and formerly known as Spills, Leaks, Investigations, acker. GeoTracker is the Water Boards data management system for ct, water quality in California, with emphasis on groundwater.
Date of Government Version: 06/11/2018 Date Data Arrived at EDR: 06/13/2018 Date Made Active in Reports: 07/17/2018 Number of Days to Update: 34	Source: State Water Resources Control Board Telephone: 866-480-1028 Last EDR Contact: 12/12/2018 Next Scheduled EDR Contact: 09/24/2018 Data Release Frequency: Varies

SLIC REG 1: Active Toxic Site Investigations The SLIC (Spills, Leaks, Investigations and C from spills, leaks, and similar discharges.	Cleanup) program is designed to protect and restore water quality
Date of Government Version: 04/03/2003 Date Data Arrived at EDR: 04/07/2003 Date Made Active in Reports: 04/25/2003 Number of Days to Update: 18	Source: California Regional Water Quality Control Board, North Coast Region (1) Telephone: 707-576-2220 Last EDR Contact: 08/01/2011 Next Scheduled EDR Contact: 11/14/2011 Data Release Frequency: No Update Planned
SLIC REG 2: Spills, Leaks, Investigation & Clean The SLIC (Spills, Leaks, Investigations and C from spills, leaks, and similar discharges.	up Cost Recovery Listing Cleanup) program is designed to protect and restore water quality
Date of Government Version: 09/30/2004 Date Data Arrived at EDR: 10/20/2004 Date Made Active in Reports: 11/19/2004 Number of Days to Update: 30	Source: Regional Water Quality Control Board San Francisco Bay Region (2) Telephone: 510-286-0457 Last EDR Contact: 09/19/2011 Next Scheduled EDR Contact: 01/02/2012 Data Release Frequency: Quarterly
SLIC REG 3: Spills, Leaks, Investigation & Clean The SLIC (Spills, Leaks, Investigations and C from spills, leaks, and similar discharges.	up Cost Recovery Listing Cleanup) program is designed to protect and restore water quality
Date of Government Version: 05/18/2006 Date Data Arrived at EDR: 05/18/2006 Date Made Active in Reports: 06/15/2006 Number of Days to Update: 28	Source: California Regional Water Quality Control Board Central Coast Region (3) Telephone: 805-549-3147 Last EDR Contact: 07/18/2011 Next Scheduled EDR Contact: 10/31/2011 Data Release Frequency: Semi-Annually
SLIC REG 4: Spills, Leaks, Investigation & Clean The SLIC (Spills, Leaks, Investigations and C from spills, leaks, and similar discharges.	up Cost Recovery Listing Cleanup) program is designed to protect and restore water quality
Date of Government Version: 11/17/2004 Date Data Arrived at EDR: 11/18/2004 Date Made Active in Reports: 01/04/2005 Number of Days to Update: 47	Source: Region Water Quality Control Board Los Angeles Region (4) Telephone: 213-576-6600 Last EDR Contact: 07/01/2011 Next Scheduled EDR Contact: 10/17/2011 Data Release Frequency: Varies
SLIC REG 5: Spills, Leaks, Investigation & Clean The SLIC (Spills, Leaks, Investigations and C from spills, leaks, and similar discharges.	up Cost Recovery Listing Cleanup) program is designed to protect and restore water quality
Date of Government Version: 04/01/2005 Date Data Arrived at EDR: 04/05/2005 Date Made Active in Reports: 04/21/2005 Number of Days to Update: 16	Source: Regional Water Quality Control Board Central Valley Region (5) Telephone: 916-464-3291 Last EDR Contact: 09/12/2011 Next Scheduled EDR Contact: 12/26/2011 Data Release Frequency: Semi-Annually
SLIC REG 6V: Spills, Leaks, Investigation & Clea The SLIC (Spills, Leaks, Investigations and C from spills, leaks, and similar discharges.	nup Cost Recovery Listing Cleanup) program is designed to protect and restore water quality
Date of Government Version: 05/24/2005 Date Data Arrived at EDR: 05/25/2005 Date Made Active in Reports: 06/16/2005 Number of Days to Update: 22	Source: Regional Water Quality Control Board, Victorville Branch Telephone: 619-241-6583 Last EDR Contact: 08/15/2011 Next Scheduled EDR Contact: 11/28/2011 Data Release Frequency: Semi-Annually

Data Release Frequency: Semi-Annually

SLIC REG 6L: SLIC Sites The SLIC (Spills, Leaks, Investigations and C from spills, leaks, and similar discharges.	Cleanup) program is designed to protect and restore water quality
Date of Government Version: 09/07/2004 Date Data Arrived at EDR: 09/07/2004 Date Made Active in Reports: 10/12/2004 Number of Days to Update: 35	Source: California Regional Water Quality Control Board, Lahontan Region Telephone: 530-542-5574 Last EDR Contact: 08/15/2011 Next Scheduled EDR Contact: 11/28/2011 Data Release Frequency: No Update Planned
SLIC REG 7: SLIC List The SLIC (Spills, Leaks, Investigations and C from spills, leaks, and similar discharges.	Cleanup) program is designed to protect and restore water quality
Date of Government Version: 11/24/2004 Date Data Arrived at EDR: 11/29/2004 Date Made Active in Reports: 01/04/2005 Number of Days to Update: 36	Source: California Regional Quality Control Board, Colorado River Basin Region Telephone: 760-346-7491 Last EDR Contact: 08/01/2011 Next Scheduled EDR Contact: 11/14/2011 Data Release Frequency: No Update Planned
SLIC REG 8: Spills, Leaks, Investigation & Cleanu The SLIC (Spills, Leaks, Investigations and C from spills, leaks, and similar discharges.	up Cost Recovery Listing Cleanup) program is designed to protect and restore water quality
Date of Government Version: 04/03/2008 Date Data Arrived at EDR: 04/03/2008 Date Made Active in Reports: 04/14/2008 Number of Days to Update: 11	Source: California Region Water Quality Control Board Santa Ana Region (8) Telephone: 951-782-3298 Last EDR Contact: 09/12/2011 Next Scheduled EDR Contact: 12/26/2011 Data Release Frequency: Semi-Annually
SLIC REG 9: Spills, Leaks, Investigation & Cleanu The SLIC (Spills, Leaks, Investigations and C from spills, leaks, and similar discharges.	up Cost Recovery Listing Cleanup) program is designed to protect and restore water quality
Date of Government Version: 09/10/2007 Date Data Arrived at EDR: 09/11/2007 Date Made Active in Reports: 09/28/2007 Number of Days to Update: 17	Source: California Regional Water Quality Control Board San Diego Region (9) Telephone: 858-467-2980 Last EDR Contact: 08/08/2011 Next Scheduled EDR Contact: 11/21/2011 Data Release Frequency: Annually
State and tribal registered storage tank lists	
FEMA UST: Underground Storage Tank Listing A listing of all FEMA owned underground sto	rage tanks.
Date of Government Version: 05/15/2017 Date Data Arrived at EDR: 05/30/2017 Date Made Active in Reports: 10/13/2017 Number of Days to Update: 136	Source: FEMA Telephone: 202-646-5797 Last EDR Contact: 07/11/2018 Next Scheduled EDR Contact: 10/22/2018

Data Release Frequency: Varies

MILITARY UST SITES: Military UST Sites (GEOTRACKER) Military ust sites

Date of Government Version: 06/11/2018	Source: State Water Resources Control Board
Date Data Arrived at EDR: 06/13/2018	Telephone: 866-480-1028
Date Made Active in Reports: 07/18/2018	Last EDR Contact: 12/12/2018
Number of Days to Update: 35	Next Scheduled EDR Contact: 09/24/2018
	Data Release Frequency: Varies

ι	JST: Active UST Facilities Active UST facilities gathered from the local re	agulatory agencies	
	Date of Government Version: 06/11/2018 Date Data Arrived at EDR: 06/13/2018 Date Made Active in Reports: 07/09/2018 Number of Days to Update: 26	Source: SWRCB Telephone: 916-341-5851 Last EDR Contact: 06/13/2018 Next Scheduled EDR Contact: 09/24/2018 Data Release Frequency: Semi-Annually	
ι	UST CLOSURE: Proposed Closure of Underground Storage Tank (UST) Cases UST cases that are being considered for closure by either the State Water Resources Control Board or the Executive Director have been posted for a 60-day public comment period. UST Case Closures being proposed for consideration by the State Water Resources Control Board. These are primarily UST cases that meet closure criteria under the decisional framework in State Water Board Resolution No. 92-49 and other Board orders. UST Case Closures proposed for consideration by the Executive Director pursuant to State Water Board Resolution No. 2012-0061. These are cases that meet the criteria of the Low-Threat UST Case Closure Policy. UST Case Closure Review Denials and Approved Orders.		
	Date of Government Version: 06/11/2018 Date Data Arrived at EDR: 06/13/2018 Date Made Active in Reports: 07/10/2018 Number of Days to Update: 27	Source: State Water Resources Control Board Telephone: 916-327-7844 Last EDR Contact: 06/13/2018 Next Scheduled EDR Contact: 09/24/2018 Data Release Frequency: Varies	
ŀ	AST: Aboveground Petroleum Storage Tank Facilit A listing of aboveground storage tank petroleu		
	Date of Government Version: 07/06/2016 Date Data Arrived at EDR: 07/12/2016 Date Made Active in Reports: 09/19/2016 Number of Days to Update: 69	Source: California Environmental Protection Agency Telephone: 916-327-5092 Last EDR Contact: 06/21/2018 Next Scheduled EDR Contact: 10/01/2018 Data Release Frequency: Quarterly	
I	INDIAN UST R9: Underground Storage Tanks on Indian Land The Indian Underground Storage Tank (UST) database provides information about underground storage tanks on Indian land in EPA Region 9 (Arizona, California, Hawaii, Nevada, the Pacific Islands, and Tribal Nations).		
	Date of Government Version: 04/10/2018 Date Data Arrived at EDR: 05/18/2018 Date Made Active in Reports: 07/20/2018 Number of Days to Update: 63	Source: EPA Region 9 Telephone: 415-972-3368 Last EDR Contact: 07/27/2018 Next Scheduled EDR Contact: 11/05/2018 Data Release Frequency: Varies	
I		ndian Land database provides information about underground storage tanks on Indian yrth Dakota, South Dakota, Utah, Wyoming and 27 Tribal Nations).	
	Date of Government Version: 04/25/2018 Date Data Arrived at EDR: 05/18/2018 Date Made Active in Reports: 07/20/2018 Number of Days to Update: 63	Source: EPA Region 8 Telephone: 303-312-6137 Last EDR Contact: 07/27/2018 Next Scheduled EDR Contact: 11/05/2018 Data Release Frequency: Varies	
I	NDIAN UST R7: Underground Storage Tanks on I The Indian Underground Storage Tank (UST) land in EPA Region 7 (Iowa, Kansas, Missouri	database provides information about underground storage tanks on Indian	
	Date of Government Version: 04/24/2018 Date Data Arrived at EDR: 05/18/2018 Date Made Active in Reports: 07/20/2018 Number of Days to Update: 63	Source: EPA Region 7 Telephone: 913-551-7003 Last EDR Contact: 07/27/2018 Next Scheduled EDR Contact: 11/05/2018 Data Release Frequency: Varies	

Data Release Frequency: Varies

INDIAN UST R6: Underground Storage Tanks on Indian Land The Indian Underground Storage Tank (UST) database provides information about underground storage tanks on Indian Iand in EPA Region 6 (Louisiana, Arkansas, Oklahoma, New Mexico, Texas and 65 Tribes).

Date of Government Version: 04/01/2018	Source: EPA Region 6
Date Data Arrived at EDR: 05/18/2018	Telephone: 214-665-7591
Date Made Active in Reports: 07/20/2018	Last EDR Contact: 07/27/2018
Number of Days to Update: 63	Next Scheduled EDR Contact: 11/05/2018
	Data Release Frequency: Varies

INDIAN UST R10: Underground Storage Tanks on Indian Land

The Indian Underground Storage Tank (UST) database provides information about underground storage tanks on Indian land in EPA Region 10 (Alaska, Idaho, Oregon, Washington, and Tribal Nations).

Date of Government Version: 04/12/2018	Source: EPA Region 10
Date Data Arrived at EDR: 05/18/2018	Telephone: 206-553-2857
Date Made Active in Reports: 07/20/2018	Last EDR Contact: 07/27/2018
Number of Days to Update: 63	Next Scheduled EDR Contact: 11/05/2018
• •	Data Release Frequency: Varies

INDIAN UST R1: Underground Storage Tanks on Indian Land

The Indian Underground Storage Tank (UST) database provides information about underground storage tanks on Indian land in EPA Region 1 (Connecticut, Maine, Massachusetts, New Hampshire, Rhode Island, Vermont and ten Tribal Nations).

Date of Government Version: 04/13/2018 Date Data Arrived at EDR: 05/18/2018 Date Made Active in Reports: 07/20/2018 Number of Days to Update: 63 Source: EPA, Region 1 Telephone: 617-918-1313 Last EDR Contact: 07/27/2018 Next Scheduled EDR Contact: 11/05/2018 Data Release Frequency: Varies

INDIAN UST R4: Underground Storage Tanks on Indian Land

The Indian Underground Storage Tank (UST) database provides information about underground storage tanks on Indian land in EPA Region 4 (Alabama, Florida, Georgia, Kentucky, Mississippi, North Carolina, South Carolina, Tennessee and Tribal Nations)

Date of Government Version: 05/08/2018 Date Data Arrived at EDR: 05/18/2018 Date Made Active in Reports: 07/20/2018 Number of Days to Update: 63 Source: EPA Region 4 Telephone: 404-562-9424 Last EDR Contact: 07/27/2018 Next Scheduled EDR Contact: 11/05/2018 Data Release Frequency: Varies

INDIAN UST R5: Underground Storage Tanks on Indian Land

The Indian Underground Storage Tank (UST) database provides information about underground storage tanks on Indian land in EPA Region 5 (Michigan, Minnesota and Wisconsin and Tribal Nations).

Date of Government Version: 04/12/2018 Date Data Arrived at EDR: 05/18/2018 Date Made Active in Reports: 07/20/2018 Number of Days to Update: 63 Source: EPA Region 5 Telephone: 312-886-6136 Last EDR Contact: 07/27/2018 Next Scheduled EDR Contact: 11/05/2018 Data Release Frequency: Varies

State and tribal voluntary cleanup sites

VCP: Voluntary Cleanup Program Properties

Contains low threat level properties with either confirmed or unconfirmed releases and the project proponents have request that DTSC oversee investigation and/or cleanup activities and have agreed to provide coverage for DTSC's costs.

Date of Government Version: 07/30/2018 Date Data Arrived at EDR: 07/31/2018 Date Made Active in Reports: 09/07/2018 Number of Days to Update: 38	Source: Department of Toxic Substances Control Telephone: 916-323-3400 Last EDR Contact: 07/31/2018 Next Scheduled EDR Contact: 11/12/2018 Data Release Frequency: Quarterly	
INDIAN VCP R7: Voluntary Cleanup Priority Lisitng A listing of voluntary cleanup priority sites located on Indian Land located in Region 7.		
Date of Government Version: 03/20/2008 Date Data Arrived at EDR: 04/22/2008 Date Made Active in Reports: 05/19/2008 Number of Days to Update: 27	Source: EPA, Region 7 Telephone: 913-551-7365 Last EDR Contact: 04/20/2009 Next Scheduled EDR Contact: 07/20/2009 Data Release Frequency: Varies	
INDIAN VCP R1: Voluntary Cleanup Priority Listing A listing of voluntary cleanup priority sites located on Indian Land located in Region 1.		
Date of Government Version: 07/27/2015 Date Data Arrived at EDR: 09/29/2015 Date Made Active in Reports: 02/18/2016 Number of Days to Update: 142	Source: EPA, Region 1 Telephone: 617-918-1102 Last EDR Contact: 06/22/2018 Next Scheduled EDR Contact: 10/08/2018 Data Release Frequency: Varies	

State and tribal Brownfields sites

BROWNFIELDS: Considered Brownfieds Sites Listing

A listing of sites the SWRCB considers to be Brownfields since these are sites have come to them through the MOA Process.

Date of Government Version: 06/25/2018 Date Data Arrived at EDR: 06/27/2018 Date Made Active in Reports: 08/06/2018 Number of Days to Update: 40 Source: State Water Resources Control Board Telephone: 916-323-7905 Last EDR Contact: 06/27/2018 Next Scheduled EDR Contact: 10/08/2018 Data Release Frequency: Quarterly

ADDITIONAL ENVIRONMENTAL RECORDS

Local Brownfield lists

US BROWNFIELDS: A Listing of Brownfields Sites

Brownfields are real property, the expansion, redevelopment, or reuse of which may be complicated by the presence or potential presence of a hazardous substance, pollutant, or contaminant. Cleaning up and reinvesting in these properties takes development pressures off of undeveloped, open land, and both improves and protects the environment. Assessment, Cleanup and Redevelopment Exchange System (ACRES) stores information reported by EPA Brownfields grant recipients on brownfields properties assessed or cleaned up with grant funding as well as information on Targeted Brownfields Assessments performed by EPA Regions. A listing of ACRES Brownfield sites is obtained from Cleanups in My Community. Cleanups in My Community provides information on Brownfields properties for which information is reported back to EPA, as well as areas served by Brownfields grant programs.

Date of Government Version: 03/19/2018 Date Data Arrived at EDR: 03/21/2018 Date Made Active in Reports: 06/08/2018 Number of Days to Update: 79 Source: Environmental Protection Agency Telephone: 202-566-2777 Last EDR Contact: 06/20/2018 Next Scheduled EDR Contact: 10/01/2018 Data Release Frequency: Semi-Annually

Local Lists of Landfill / Solid Waste Disposal Sites

WMUDS/SWAT: Waste Management Unit Database

Waste Management Unit Database System. WMUDS is used by the State Water Resources Control Board staff and the Regional Water Quality Control Boards for program tracking and inventory of waste management units. WMUDS is composed of the following databases: Facility Information, Scheduled Inspections Information, Waste Management Unit Information, SWAT Program Information, SWAT Report Summary Information, SWAT Report Summary Data, Chapter 15 (formerly Subchapter 15) Information, Chapter 15 Monitoring Parameters, TPCA Program Information, RCRA Program Information, Closure Information, and Interested Parties Information.

Date of Government Version: 04/01/2000 Date Data Arrived at EDR: 04/10/2000	Source: State Water Resources Control Board Telephone: 916-227-4448	
Date Made Active in Reports: 05/10/2000 Number of Days to Update: 30	Last EDR Contact: 07/24/2018 Next Scheduled EDR Contact: 11/12/2018 Data Release Frequency: No Update Planned	
SWRCY: Recycler Database A listing of recycling facilities in California.		
Date of Government Version: 06/11/2018 Date Data Arrived at EDR: 06/13/2018 Date Made Active in Reports: 08/06/2018 Number of Days to Update: 54	Source: Department of Conservation Telephone: 916-323-3836 Last EDR Contact: 06/13/2018 Next Scheduled EDR Contact: 09/24/2018 Data Release Frequency: Quarterly	
HAULERS: Registered Waste Tire Haulers Listing A listing of registered waste tire haulers.		
Date of Government Version: 05/29/2018 Date Data Arrived at EDR: 05/30/2018 Date Made Active in Reports: 07/17/2018 Number of Days to Update: 48	Source: Integrated Waste Management Board Telephone: 916-341-6422 Last EDR Contact: 08/07/2018 Next Scheduled EDR Contact: 11/26/2018 Data Release Frequency: Varies	
INDIAN ODI: Report on the Status of Open Dumps Location of open dumps on Indian land.	on Indian Lands	
Date of Government Version: 12/31/1998 Date Data Arrived at EDR: 12/03/2007 Date Made Active in Reports: 01/24/2008 Number of Days to Update: 52	Source: Environmental Protection Agency Telephone: 703-308-8245 Last EDR Contact: 07/30/2018 Next Scheduled EDR Contact: 11/12/2018 Data Release Frequency: Varies	
ODI: Open Dump Inventory An open dump is defined as a disposal facility Subtitle D Criteria.	that does not comply with one or more of the Part 257 or Part 258	
Date of Government Version: 06/30/1985 Date Data Arrived at EDR: 08/09/2004 Date Made Active in Reports: 09/17/2004 Number of Days to Update: 39	Source: Environmental Protection Agency Telephone: 800-424-9346 Last EDR Contact: 06/09/2004 Next Scheduled EDR Contact: N/A Data Release Frequency: No Update Planned	
DEBRIS REGION 9: Torres Martinez Reservation Illegal Dump Site Locations A listing of illegal dump sites location on the Torres Martinez Indian Reservation located in eastern Riverside County and northern Imperial County, California.		
Date of Government Version: 01/12/2009 Date Data Arrived at EDR: 05/07/2009 Date Made Active in Reports: 09/21/2009 Number of Days to Update: 137	Source: EPA, Region 9 Telephone: 415-947-4219 Last EDR Contact: 07/17/2018 Next Scheduled EDR Contact: 11/05/2018 Data Release Frequency: No Update Planned	
IHS OPEN DUMPS: Open Dumps on Indian Land A listing of all open dumps located on Indian L	and in the United States.	
Date of Government Version: 04/01/2014 Date Data Arrived at EDR: 08/06/2014 Date Made Active in Reports: 01/29/2015 Number of Days to Update: 176	Source: Department of Health & Human Serivces, Indian Health Service Telephone: 301-443-1452 Last EDR Contact: 08/03/2018 Next Scheduled EDR Contact: 11/12/2018 Data Release Frequency: Varies	

Local Lists of Hazardous waste / Contaminated Sites

US HIST CDL: National Clandestine Laboratory Register

A listing of clandestine drug lab locations that have been removed from the DEAs National Clandestine Laboratory Register.

Date of Government Version: 02/22/2018	Source: Drug Enforcement Administration
Date Data Arrived at EDR: 03/01/2018	Telephone: 202-307-1000
Date Made Active in Reports: 05/11/2018	Last EDR Contact: 05/30/2018
Number of Days to Update: 71	Next Scheduled EDR Contact: 09/10/2018
	Data Release Frequency: No Update Planned

HIST CAL-SITES: Calsites Database

The Calsites database contains potential or confirmed hazardous substance release properties. In 1996, California EPA reevaluated and significantly reduced the number of sites in the Calsites database. No longer updated by the state agency. It has been replaced by ENVIROSTOR.

Date of Government Version: 08/08/2005 Date Data Arrived at EDR: 08/03/2006 Date Made Active in Reports: 08/24/2006 Number of Days to Update: 21 Source: Department of Toxic Substance Control Telephone: 916-323-3400 Last EDR Contact: 02/23/2009 Next Scheduled EDR Contact: 05/25/2009 Data Release Frequency: No Update Planned

SCH: School Property Evaluation Program

This category contains proposed and existing school sites that are being evaluated by DTSC for possible hazardous materials contamination. In some cases, these properties may be listed in the CalSites category depending on the level of threat to public health and safety or the environment they pose.

Date of Government Version: 07/30/2018 Date Data Arrived at EDR: 07/31/2018 Date Made Active in Reports: 09/07/2018 Number of Days to Update: 38 Source: Department of Toxic Substances Control Telephone: 916-323-3400 Last EDR Contact: 07/31/2018 Next Scheduled EDR Contact: 11/12/2018 Data Release Frequency: Quarterly

CDL: Clandestine Drug Labs

A listing of drug lab locations. Listing of a location in this database does not indicate that any illegal drug lab materials were or were not present there, and does not constitute a determination that the location either requires or does not require additional cleanup work.

Date of Government Version: 12/31/2017 Date Data Arrived at EDR: 06/12/2018 Date Made Active in Reports: 08/06/2018 Number of Days to Update: 55 Source: Department of Toxic Substances Control Telephone: 916-255-6504 Last EDR Contact: 08/17/2018 Next Scheduled EDR Contact: 10/22/2018 Data Release Frequency: Varies

TOXIC PITS: Toxic Pits Cleanup Act Sites

Toxic PITS Cleanup Act Sites. TOXIC PITS identifies sites suspected of containing hazardous substances where cleanup has not yet been completed.

Date of Government Version: 07/01/1995 Date Data Arrived at EDR: 08/30/1995 Date Made Active in Reports: 09/26/1995 Number of Days to Update: 27 Source: State Water Resources Control Board Telephone: 916-227-4364 Last EDR Contact: 01/26/2009 Next Scheduled EDR Contact: 04/27/2009 Data Release Frequency: No Update Planned

US CDL: Clandestine Drug Labs

A listing of clandestine drug lab locations. The U.S. Department of Justice ("the Department") provides this web site as a public service. It contains addresses of some locations where law enforcement agencies reported they found chemicals or other items that indicated the presence of either clandestine drug laboratories or dumpsites. In most cases, the source of the entries is not the Department, and the Department has not verified the entry and does not guarantee its accuracy. Members of the public must verify the accuracy of all entries by, for example, contacting local law enforcement and local health departments.

Date of Government Version: 02/22/2018 Date Data Arrived at EDR: 03/01/2018 Date Made Active in Reports: 05/11/2018 Number of Days to Update: 71

Source: Drug Enforcement Administration Telephone: 202-307-1000 Last EDR Contact: 08/28/2018 Next Scheduled EDR Contact: 12/10/2018 Data Release Frequency: Quarterly

CERS HAZ WASTE: CERS HAZ WASTE

List of sites in the California Environmental Protection Agency (CalEPA) Regulated Site Portal which fall under the Hazardous Chemical Management, Hazardous Waste Onsite Treatment, Household Hazardous Waste Collection, Hazardous Waste Generator, and RCRA LQ HW Generator programs.

Date of Government Version: 07/23/2018	Source: CalEPA
Date Data Arrived at EDR: 07/25/2018	Telephone: 916-323-2514
Date Made Active in Reports: 09/05/2018	Last EDR Contact: 07/25/2018
Number of Days to Update: 42	Next Scheduled EDR Contact: 11/05/2018
	Data Release Frequency: Quarterly

Local Lists of Registered Storage Tanks

SWEEPS UST: SWEEPS UST Listing

Statewide Environmental Evaluation and Planning System. This underground storage tank listing was updated and maintained by a company contacted by the SWRCB in the early 1990's. The listing is no longer updated or maintained. The local agency is the contact for more information on a site on the SWEEPS list.

Date of Government Version: 06/01/1994	Source: State Water Resources Control Board
Date Data Arrived at EDR: 07/07/2005	Telephone: N/A
Date Made Active in Reports: 08/11/2005	Last EDR Contact: 06/03/2005
Number of Days to Update: 35	Next Scheduled EDR Contact: N/A
	Data Release Frequency: No Update Planned

UST MENDOCINO: Mendocino County UST Database

A listing of underground storage tank locations in Mendocino County.

Date of Government Version: 03/28/2018	Source: Department of Public Health
Date Data Arrived at EDR: 05/25/2018	Telephone: 707-463-4466
Date Made Active in Reports: 07/10/2018	Last EDR Contact: 08/24/2018
Number of Days to Update: 46	Next Scheduled EDR Contact: 12/10/2018
	Data Release Frequency: Annually

HIST UST: Hazardous Substance Storage Container Database

The Hazardous Substance Storage Container Database is a historical listing of UST sites. Refer to local/county source for current data.

Date of Government Version: 10/15/1990	Source: State Water Resources Control Board
Date Data Arrived at EDR: 01/25/1991	Telephone: 916-341-5851
Date Made Active in Reports: 02/12/1991	Last EDR Contact: 07/26/2001
Number of Days to Update: 18	Next Scheduled EDR Contact: N/A
	Data Release Frequency: No Update Planned

SAN FRANCISCO AST: Aboveground Storage Tank Site Listing Aboveground storage tank sites

Date of Government Version: 04/19/2018	Source: San Francisco County Department of Public Health
Date Data Arrived at EDR: 04/24/2018	Telephone: 415-252-3896
Date Made Active in Reports: 05/04/2018	Last EDR Contact: 08/01/2018
Number of Days to Update: 10	Next Scheduled EDR Contact: 11/19/2018
	Data Release Frequency: Varies

CA FID UST: Facility Inventory Database

The Facility Inventory Database (FID) contains a historical listing of active and inactive underground storage tank locations from the State Water Resource Control Board. Refer to local/county source for current data.

Date of Government Version: 10/31/1994 Date Data Arrived at EDR: 09/05/1995 Date Made Active in Reports: 09/29/1995 Number of Days to Update: 24 Source: California Environmental Protection Agency Telephone: 916-341-5851 Last EDR Contact: 12/28/1998 Next Scheduled EDR Contact: N/A Data Release Frequency: No Update Planned

CERS TANKS: California Environmental Reporting System (CERS) Tanks

List of sites in the California Environmental Protection Agency (CalEPA) Regulated Site Portal which fall under the Aboveground Petroleum Storage and Underground Storage Tank regulatory programs.

Date of Government Version: 07/23/2018	Source: California Environmental Protection Agency
Date Data Arrived at EDR: 07/25/2018	Telephone: 916-323-2514
Date Made Active in Reports: 09/05/2018	Last EDR Contact: 07/25/2018
Number of Days to Update: 42	Next Scheduled EDR Contact: 11/05/2018
	Data Release Frequency: Quarterly

Local Land Records

LIENS: Environmental Liens Listing

A listing of property locations with environmental liens for California where DTSC is a lien holder.

Date of Government Version: 05/31/2018	Source: Department of Toxic Substances Control
Date Data Arrived at EDR: 06/05/2018	Telephone: 916-323-3400
Date Made Active in Reports: 07/18/2018	Last EDR Contact: 08/29/2018
Number of Days to Update: 43	Next Scheduled EDR Contact: 12/17/2018
	Data Release Frequency: Varies

LIENS 2: CERCLA Lien Information

A Federal CERCLA ('Superfund') lien can exist by operation of law at any site or property at which EPA has spent Superfund monies. These monies are spent to investigate and address releases and threatened releases of contamination. CERCLIS provides information as to the identity of these sites and properties.

Date of Government Version: 05/13/2018 Date Data Arrived at EDR: 05/30/2018 Date Made Active in Reports: 06/29/2018 Number of Days to Update: 30 Source: Environmental Protection Agency Telephone: 202-564-6023 Last EDR Contact: 08/09/2018 Next Scheduled EDR Contact: 11/05/2018 Data Release Frequency: Semi-Annually

DEED: Deed Restriction Listing

Site Mitigation and Brownfields Reuse Program Facility Sites with Deed Restrictions & Hazardous Waste Management Program Facility Sites with Deed / Land Use Restriction. The DTSC Site Mitigation and Brownfields Reuse Program (SMBRP) list includes sites cleaned up under the program's oversight and generally does not include current or former hazardous waste facilities that required a hazardous waste facility permit. The list represents deed restrictions that are active. Some sites have multiple deed restrictions. The DTSC Hazardous Waste Management Program (HWMP) has developed a list of current or former hazardous waste facilities that have a recorded land use restriction at the local county recorder's office. The land use restrictions on this list were required by the DTSC HWMP as a result of the presence of hazardous substances that remain on site after the facility (or part of the facility) has been closed or cleaned up. The types of land use restriction include deed notice, deed restriction, or a land use restriction that binds current and future owners.

Date of Government Version: 06/04/2018 Date Data Arrived at EDR: 06/06/2018 Date Made Active in Reports: 07/17/2018 Number of Days to Update: 41 Source: DTSC and SWRCB Telephone: 916-323-3400 Last EDR Contact: 09/05/2018 Next Scheduled EDR Contact: 12/17/2018 Data Release Frequency: Semi-Annually

Records of Emergency Release Reports

HMIRS: Hazardous Materials Information Reportin Hazardous Materials Incident Report System	ng System . HMIRS contains hazardous material spill incidents reported to DOT.
Date of Government Version: 03/26/2018 Date Data Arrived at EDR: 03/27/2018 Date Made Active in Reports: 06/08/2018 Number of Days to Update: 73	Source: U.S. Department of Transportation Telephone: 202-366-4555 Last EDR Contact: 03/27/2018 Next Scheduled EDR Contact: 07/09/2018 Data Release Frequency: Quarterly
CHMIRS: California Hazardous Material Incident California Hazardous Material Incident Repo incidents (accidental releases or spills).	Report System rting System. CHMIRS contains information on reported hazardous material
Date of Government Version: 04/06/2018 Date Data Arrived at EDR: 04/24/2018 Date Made Active in Reports: 06/14/2018 Number of Days to Update: 51	Source: Office of Emergency Services Telephone: 916-845-8400 Last EDR Contact: 07/27/2018 Next Scheduled EDR Contact: 11/05/2018 Data Release Frequency: Semi-Annually
· · · · · · ·	د) coTracker. GeoTracker is the Water Boards data management system impact, water quality in California, with emphasis on groundwater.
Date of Government Version: 06/11/2018 Date Data Arrived at EDR: 06/13/2018 Date Made Active in Reports: 07/17/2018 Number of Days to Update: 34	Source: State Water Qualilty Control Board Telephone: 866-480-1028 Last EDR Contact: 12/12/2018 Next Scheduled EDR Contact: 09/24/2018 Data Release Frequency: Quarterly
known as DoD non UST]) included in GeoTra	ER) s; Military Privatized sites; and Military Cleanup sites [formerly acker. GeoTracker is the Water Boards data management system for sites water quality in California, with emphasis on groundwater.
Date of Government Version: 06/11/2018 Date Data Arrived at EDR: 06/13/2018 Date Made Active in Reports: 07/17/2018 Number of Days to Update: 34	Source: State Water Resources Control Board Telephone: 866-480-1028 Last EDR Contact: 12/12/2018 Next Scheduled EDR Contact: 09/24/2018 Data Release Frequency: Quarterly
	ords available exclusively from FirstSearch databases. Typically, lous substance spills recorded after 1990. Duplicate records that are e records are not included in Spills 90.
Date of Government Version: 06/06/2012 Date Data Arrived at EDR: 01/03/2013	Source: FirstSearch Telephone: N/A

Date Data Arrived at EDR: 01/03/2013	l'elephone: N/A
Date Made Active in Reports: 02/22/2013	Last EDR Contact: 01/03/2013
Number of Days to Update: 50	Next Scheduled EDR Contact: N/A
	Data Release Frequency: No Update Planned

Other Ascertainable Records

RCRA NonGen / NLR: RCRA - Non Generators / No Longer Regulated

RCRAInfo is EPA's comprehensive information system, providing access to data supporting the Resource Conservation and Recovery Act (RCRA) of 1976 and the Hazardous and Solid Waste Amendments (HSWA) of 1984. The database includes selective information on sites which generate, transport, store, treat and/or dispose of hazardous waste as defined by the Resource Conservation and Recovery Act (RCRA). Non-Generators do not presently generate hazardous waste.

Date of Government Version: 03/01/2018 Date Data Arrived at EDR: 03/28/2018 Date Made Active in Reports: 06/22/2018 Number of Days to Update: 86 Source: Environmental Protection Agency Telephone: (415) 495-8895 Last EDR Contact: 06/28/2018 Next Scheduled EDR Contact: 10/08/2018 Data Release Frequency: Quarterly

FUDS: Formerly Used Defense Sites

The listing includes locations of Formerly Used Defense Sites properties where the US Army Corps of Engineers is actively working or will take necessary cleanup actions.

Date of Government Version: 01/31/2015
Date Data Arrived at EDR: 07/08/2015
Date Made Active in Reports: 10/13/2015
Number of Days to Update: 97

Source: U.S. Army Corps of Engineers Telephone: 202-528-4285 Last EDR Contact: 08/24/2018 Next Scheduled EDR Contact: 12/03/2018 Data Release Frequency: Varies

DOD: Department of Defense Sites

This data set consists of federally owned or administered lands, administered by the Department of Defense, that have any area equal to or greater than 640 acres of the United States, Puerto Rico, and the U.S. Virgin Islands.

Date of Government Version: 12/31/2005 Date Data Arrived at EDR: 11/10/2006 Date Made Active in Reports: 01/11/2007 Number of Days to Update: 62 Source: USGS Telephone: 888-275-8747 Last EDR Contact: 07/11/2018 Next Scheduled EDR Contact: 10/22/2018 Data Release Frequency: Semi-Annually

FEDLAND: Federal and Indian Lands

Federally and Indian administrated lands of the United States. Lands included are administrated by: Army Corps of Engineers, Bureau of Reclamation, National Wild and Scenic River, National Wildlife Refuge, Public Domain Land, Wilderness, Wilderness Study Area, Wildlife Management Area, Bureau of Indian Affairs, Bureau of Land Management, Department of Justice, Forest Service, Fish and Wildlife Service, National Park Service.

Date of Government Version: 12/31/2005 Date Data Arrived at EDR: 02/06/2006 Date Made Active in Reports: 01/11/2007 Number of Days to Update: 339 Source: U.S. Geological Survey Telephone: 888-275-8747 Last EDR Contact: 07/13/2018 Next Scheduled EDR Contact: 10/22/2018 Data Release Frequency: N/A

SCRD DRYCLEANERS: State Coalition for Remediation of Drycleaners Listing

The State Coalition for Remediation of Drycleaners was established in 1998, with support from the U.S. EPA Office of Superfund Remediation and Technology Innovation. It is comprised of representatives of states with established drycleaner remediation programs. Currently the member states are Alabama, Connecticut, Florida, Illinois, Kansas, Minnesota, Missouri, North Carolina, Oregon, South Carolina, Tennessee, Texas, and Wisconsin.

Date of Government Version: 01/01/2017 Date Data Arrived at EDR: 02/03/2017 Date Made Active in Reports: 04/07/2017 Number of Days to Update: 63 Source: Environmental Protection Agency Telephone: 615-532-8599 Last EDR Contact: 08/17/2018 Next Scheduled EDR Contact: 11/26/2018 Data Release Frequency: Varies

US FIN ASSUR: Financial Assurance Information

All owners and operators of facilities that treat, store, or dispose of hazardous waste are required to provide proof that they will have sufficient funds to pay for the clean up, closure, and post-closure care of their facilities.

Date of Government Version: 03/01/2018 Date Data Arrived at EDR: 03/27/2018 Date Made Active in Reports: 06/22/2018 Number of Days to Update: 87 Source: Environmental Protection Agency Telephone: 202-566-1917 Last EDR Contact: 06/27/2018 Next Scheduled EDR Contact: 10/08/2018 Data Release Frequency: Quarterly

EPA WATCH LIST: EPA WATCH LIST

EPA maintains a "Watch List" to facilitate dialogue between EPA, state and local environmental agencies on enforcement matters relating to facilities with alleged violations identified as either significant or high priority. Being on the Watch List does not mean that the facility has actually violated the law only that an investigation by EPA or a state or local environmental agency has led those organizations to allege that an unproven violation has in fact occurred. Being on the Watch List does not represent a higher level of concern regarding the alleged violations that were detected, but instead indicates cases requiring additional dialogue between EPA, state and local agencies - primarily because of the length of time the alleged violation has gone unaddressed or unresolved.

Date of Government Version: 08/30/2013	Source: Environmental Protection Agency
Date Data Arrived at EDR: 03/21/2014	Telephone: 617-520-3000
Date Made Active in Reports: 06/17/2014	Last EDR Contact: 08/03/2018
Number of Days to Update: 88	Next Scheduled EDR Contact: 11/19/2018
	Data Release Frequency: Quarterly

2020 COR ACTION: 2020 Corrective Action Program List

The EPA has set ambitious goals for the RCRA Corrective Action program by creating the 2020 Corrective Action Universe. This RCRA cleanup baseline includes facilities expected to need corrective action. The 2020 universe contains a wide variety of sites. Some properties are heavily contaminated while others were contaminated but have since been cleaned up. Still others have not been fully investigated yet, and may require little or no remediation. Inclusion in the 2020 Universe does not necessarily imply failure on the part of a facility to meet its RCRA obligations.

Date of Government Version: 09/30/2017 Date Data Arrived at EDR: 05/08/2018 Date Made Active in Reports: 07/20/2018 Number of Days to Update: 73 Source: Environmental Protection Agency Telephone: 703-308-4044 Last EDR Contact: 08/10/2018 Next Scheduled EDR Contact: 11/19/2018 Data Release Frequency: Varies

TSCA: Toxic Substances Control Act

Toxic Substances Control Act. TSCA identifies manufacturers and importers of chemical substances included on the TSCA Chemical Substance Inventory list. It includes data on the production volume of these substances by plant site.

Date of Government Version: 12/31/2016 Date Data Arrived at EDR: 06/21/2017 Date Made Active in Reports: 01/05/2018 Number of Days to Update: 198 Source: EPA Telephone: 202-260-5521 Last EDR Contact: 06/22/2018 Next Scheduled EDR Contact: 10/01/2018 Data Release Frequency: Every 4 Years

TRIS: Toxic Chemical Release Inventory System

Toxic Release Inventory System. TRIS identifies facilities which release toxic chemicals to the air, water and land in reportable quantities under SARA Title III Section 313.

Date of Government Version: 12/31/2016	Source: EPA
Date Data Arrived at EDR: 01/10/2018	Telephone: 202-566-0250
Date Made Active in Reports: 01/12/2018	Last EDR Contact: 08/24/2018
Number of Days to Update: 2	Next Scheduled EDR Contact: 12/03/2018
	Data Release Frequency: Annually

SSTS: Section 7 Tracking Systems

Section 7 of the Federal Insecticide, Fungicide and Rodenticide Act, as amended (92 Stat. 829) requires all registered pesticide-producing establishments to submit a report to the Environmental Protection Agency by March 1st each year. Each establishment must report the types and amounts of pesticides, active ingredients and devices being produced, and those having been produced and sold or distributed in the past year.

Date of Government Version: 12/31/2009	Source: EPA
Date Data Arrived at EDR: 12/10/2010	Telephone: 202-564-4203
Date Made Active in Reports: 02/25/2011	Last EDR Contact: 07/27/2018
Number of Days to Update: 77	Next Scheduled EDR Contact: 11/05/2018
	Data Release Frequency: Annually

ROD: Records Of Decision

Record of Decision. ROD documents mandate a permanent remedy at an NPL (Superfund) site containing technical and health information to aid in the cleanup.

Date of Government Version: 05/13/2018	Sourc
Date Data Arrived at EDR: 05/30/2018	Telep
Date Made Active in Reports: 06/29/2018	Last E
Number of Days to Update: 30	Next

Source: EPA Telephone: 703-416-0223 Last EDR Contact: 09/07/2018 Next Scheduled EDR Contact: 12/17/2018 Data Release Frequency: Annually

RMP: Risk Management Plans

When Congress passed the Clean Air Act Amendments of 1990, it required EPA to publish regulations and guidance for chemical accident prevention at facilities using extremely hazardous substances. The Risk Management Program Rule (RMP Rule) was written to implement Section 112(r) of these amendments. The rule, which built upon existing industry codes and standards, requires companies of all sizes that use certain flammable and toxic substances to develop a Risk Management Program, which includes a(n): Hazard assessment that details the potential effects of an accidental release, an accident history of the last five years, and an evaluation of worst-case and alternative accidental releases; Prevention program that includes safety precautions and maintenance, monitoring, and employee training measures; and Emergency response program that spells out emergency health care, employee training measures and procedures for informing the public and response agencies (e.g the fire department) should an accident occur.

Date of Government Version: 05/01/2018 Date Data Arrived at EDR: 05/17/2018 Date Made Active in Reports: 09/07/2018 Number of Days to Update: 113 Source: Environmental Protection Agency Telephone: 202-564-8600 Last EDR Contact: 07/20/2018 Next Scheduled EDR Contact: 11/05/2018 Data Release Frequency: Varies

RAATS: RCRA Administrative Action Tracking System

RCRA Administration Action Tracking System. RAATS contains records based on enforcement actions issued under RCRA pertaining to major violators and includes administrative and civil actions brought by the EPA. For administration actions after September 30, 1995, data entry in the RAATS database was discontinued. EPA will retain a copy of the database for historical records. It was necessary to terminate RAATS because a decrease in agency resources made it impossible to continue to update the information contained in the database.

Date of Government Version: 04/17/1995 Date Data Arrived at EDR: 07/03/1995 Date Made Active in Reports: 08/07/1995 Number of Days to Update: 35 Source: EPA Telephone: 202-564-4104 Last EDR Contact: 06/02/2008 Next Scheduled EDR Contact: 09/01/2008 Data Release Frequency: No Update Planned

PRP: Potentially Responsible Parties

A listing of verified Potentially Responsible Parties

Date of Government Version: 10/25/2013	Source: EPA
Date Data Arrived at EDR: 10/17/2014	Telephone: 202-564-6023
Date Made Active in Reports: 10/20/2014	Last EDR Contact: 08/09/2018
Number of Days to Update: 3	Next Scheduled EDR Contact: 11/19/2018
	Data Release Frequency: Quarterly

PADS: PCB Activity Database System

PCB Activity Database. PADS Identifies generators, transporters, commercial storers and/or brokers and disposers of PCB's who are required to notify the EPA of such activities.

Date of Government Version: 06/01/2017	Source: EPA
Date Data Arrived at EDR: 06/09/2017	Telephone: 202-566-0500
Date Made Active in Reports: 10/13/2017	Last EDR Contact: 07/13/2018
Number of Days to Update: 126	Next Scheduled EDR Contact: 10/22/2018
Number of Days to Update: 126	Next Scheduled EDR Contact: 10/22/2018 Data Release Frequency: Annually

ICIS: Integrated Compliance Information System

The Integrated Compliance Information System (ICIS) supports the information needs of the national enforcement and compliance program as well as the unique needs of the National Pollutant Discharge Elimination System (NPDES) program.

Date of Government Version: 11/18/2016	Source: Environmental Protection Agency
Date Data Arrived at EDR: 11/23/2016	Telephone: 202-564-2501
Date Made Active in Reports: 02/10/2017	Last EDR Contact: 07/09/2018
Number of Days to Update: 79	Next Scheduled EDR Contact: 10/22/2018
	Data Release Frequency: Quarterly

FTTS: FIFRA/ TSCA Tracking System - FIFRA (Federal Insecticide, Fungicide, & Rodenticide Act)/TSCA (Toxic Substances Control Act) FTTS tracks administrative cases and pesticide enforcement actions and compliance activities related to FIFRA, TSCA and EPCRA (Emergency Planning and Community Right-to-Know Act). To maintain currency, EDR contacts the Agency on a quarterly basis.

Date of Government Version: 04/09/2009	Source: EPA/Office of Prevention, Pesticides and Toxic Substances
Date Data Arrived at EDR: 04/16/2009	Telephone: 202-566-1667
Date Made Active in Reports: 05/11/2009	Last EDR Contact: 08/18/2017
Number of Days to Update: 25	Next Scheduled EDR Contact: 12/04/2017
	Data Release Frequency: Quarterly

FTTS INSP: FIFRA/ TSCA Tracking System - FIFRA (Federal Insecticide, Fungicide, & Rodenticide Act)/TSCA (Toxic Substances Control Act) A listing of FIFRA/TSCA Tracking System (FTTS) inspections and enforcements.

Date of Government Version: 04/09/2009	Source: EPA
Date Data Arrived at EDR: 04/16/2009	Telephone: 202-566-1667
Date Made Active in Reports: 05/11/2009	Last EDR Contact: 08/18/2017
Number of Days to Update: 25	Next Scheduled EDR Contact: 12/04/2017
	Data Release Frequency: Quarterly

MLTS: Material Licensing Tracking System

MLTS is maintained by the Nuclear Regulatory Commission and contains a list of approximately 8,100 sites which possess or use radioactive materials and which are subject to NRC licensing requirements. To maintain currency, EDR contacts the Agency on a quarterly basis.

Date of Government Version: 08/30/2016
Date Data Arrived at EDR: 09/08/2016
Date Made Active in Reports: 10/21/2016
Number of Days to Update: 43

Source: Nuclear Regulatory Commission Telephone: 301-415-7169 Last EDR Contact: 07/23/2018 Next Scheduled EDR Contact: 11/05/2018 Data Release Frequency: Quarterly

COAL ASH DOE: Steam-Electric Plant Operation Data

A listing of power plants that store ash in surface ponds.

Date of Government Version: 12/31/2005	Source: Department of Energy
Date Data Arrived at EDR: 08/07/2009	Telephone: 202-586-8719
Date Made Active in Reports: 10/22/2009	Last EDR Contact: 09/07/2018
Number of Days to Update: 76	Next Scheduled EDR Contact: 12/17/2018
	Data Release Frequency: Varies

COAL ASH EPA: Coal Combustion Residues Surface Impoundments List A listing of coal combustion residues surface impoundments with high hazard potential ratings.

Date of Government Version: 07/01/2014	Source: Environmental Protection Agency
Date Data Arrived at EDR: 09/10/2014	Telephone: N/A
Date Made Active in Reports: 10/20/2014	Last EDR Contact: 09/04/2018
Number of Days to Update: 40	Next Scheduled EDR Contact: 12/17/2018
	Data Release Frequency: Varies

6	RANSFORMER: PCB Transformer Registration Database The database of PCB transformer registrations that includes all PCB registration submittals.	
Date of Government Version: 05/24/2017 Date Data Arrived at EDR: 11/30/2017 Date Made Active in Reports: 12/15/2017 Number of Days to Update: 15	Source: Environmental Protection Agency Telephone: 202-566-0517 Last EDR Contact: 07/27/2018 Next Scheduled EDR Contact: 11/05/2018 Data Release Frequency: Varies	
RADINFO: Radiation Information Database The Radiation Information Database (RADIN Environmental Protection Agency (EPA) regu	IFO) contains information about facilities that are regulated by U.S. ulations for radiation and radioactivity.	
Date of Government Version: 04/03/2018	Source: Environmental Protection Agency	

Date of Government Version: 04/03/2018SoDate Data Arrived at EDR: 04/05/2018TeDate Made Active in Reports: 06/29/2018LaNumber of Days to Update: 85No

Source: Environmental Protection Agency Telephone: 202-343-9775 Last EDR Contact: 07/05/2018 Next Scheduled EDR Contact: 10/15/2018 Data Release Frequency: Quarterly

HIST FTTS: FIFRA/TSCA Tracking System Administrative Case Listing

A complete administrative case listing from the FIFRA/TSCA Tracking System (FTTS) for all ten EPA regions. The information was obtained from the National Compliance Database (NCDB). NCDB supports the implementation of FIFRA (Federal Insecticide, Fungicide, and Rodenticide Act) and TSCA (Toxic Substances Control Act). Some EPA regions are now closing out records. Because of that, and the fact that some EPA regions are not providing EPA Headquarters with updated records, it was decided to create a HIST FTTS database. It included records that may not be included in the newer FTTS database updates. This database is no longer updated.

Date of Government Version: 10/19/2006 Date Data Arrived at EDR: 03/01/2007 Date Made Active in Reports: 04/10/2007 Number of Days to Update: 40 Source: Environmental Protection Agency Telephone: 202-564-2501 Last EDR Contact: 12/17/2007 Next Scheduled EDR Contact: 03/17/2008 Data Release Frequency: No Update Planned

HIST FTTS INSP: FIFRA/TSCA Tracking System Inspection & Enforcement Case Listing

A complete inspection and enforcement case listing from the FIFRA/TSCA Tracking System (FTTS) for all ten EPA regions. The information was obtained from the National Compliance Database (NCDB). NCDB supports the implementation of FIFRA (Federal Insecticide, Fungicide, and Rodenticide Act) and TSCA (Toxic Substances Control Act). Some EPA regions are now closing out records. Because of that, and the fact that some EPA regions are not providing EPA Headquarters with updated records, it was decided to create a HIST FTTS database. It included records that may not be included in the newer FTTS database updates. This database is no longer updated.

Date of Government Version: 10/19/2006	Source: Environmental Protection Agency
Date Data Arrived at EDR: 03/01/2007	Telephone: 202-564-2501
Date Made Active in Reports: 04/10/2007	Last EDR Contact: 12/17/2008
Number of Days to Update: 40	Next Scheduled EDR Contact: 03/17/2008
	Data Release Frequency: No Update Planned

DOT OPS: Incident and Accident Data

Department of Transporation, Office of Pipeline Safety Incident and Accident data.

Date of Gove	rnment Version: 07/31/2012	Source: Department of Transporation, Office of Pipeline Safety
Date Data Ari	rived at EDR: 08/07/2012	Telephone: 202-366-4595
Date Made A	ctive in Reports: 09/18/2012	Last EDR Contact: 08/09/2018
Number of Da	ays to Update: 42	Next Scheduled EDR Contact: 11/12/2018
		Data Release Frequency: Varies

CONSENT: Superfund (CERCLA) Consent Decrees

Major legal settlements that establish responsibility and standards for cleanup at NPL (Superfund) sites. Released periodically by United States District Courts after settlement by parties to litigation matters.

Date of Government Version: 03/31/2018 Date Data Arrived at EDR: 04/16/2018 Date Made Active in Reports: 06/29/2018 Number of Days to Update: 74 Source: Department of Justice, Consent Decree Library Telephone: Varies Last EDR Contact: 07/09/2018 Next Scheduled EDR Contact: 10/01/2018 Data Release Frequency: Varies

BRS: Biennial Reporting System

The Biennial Reporting System is a national system administered by the EPA that collects data on the generation and management of hazardous waste. BRS captures detailed data from two groups: Large Quantity Generators (LQG) and Treatment, Storage, and Disposal Facilities.

Date of Government Version: 12/31/2015 Date Data Arrived at EDR: 02/22/2017 Date Made Active in Reports: 09/28/2017 Number of Days to Update: 218 Source: EPA/NTIS Telephone: 800-424-9346 Last EDR Contact: 08/24/2018 Next Scheduled EDR Contact: 12/03/2018 Data Release Frequency: Biennially

INDIAN RESERV: Indian Reservations

This map layer portrays Indian administered lands of the United States that have any area equal to or greater than 640 acres.

Date of Government Version: 12/31/2014 Date Data Arrived at EDR: 07/14/2015 Date Made Active in Reports: 01/10/2017 Number of Days to Update: 546 Source: USGS Telephone: 202-208-3710 Last EDR Contact: 07/11/2018 Next Scheduled EDR Contact: 10/22/2018 Data Release Frequency: Semi-Annually

FUSRAP: Formerly Utilized Sites Remedial Action Program

DOE established the Formerly Utilized Sites Remedial Action Program (FUSRAP) in 1974 to remediate sites where radioactive contamination remained from Manhattan Project and early U.S. Atomic Energy Commission (AEC) operations.

Date of Government Version: 12/23/2016 Date Data Arrived at EDR: 12/27/2016 Date Made Active in Reports: 02/17/2017 Number of Days to Update: 52 Source: Department of Energy Telephone: 202-586-3559 Last EDR Contact: 09/11/2018 Next Scheduled EDR Contact: 11/19/2018 Data Release Frequency: Varies

UMTRA: Uranium Mill Tailings Sites

Uranium ore was mined by private companies for federal government use in national defense programs. When the mills shut down, large piles of the sand-like material (mill tailings) remain after uranium has been extracted from the ore. Levels of human exposure to radioactive materials from the piles are low; however, in some cases tailings were used as construction materials before the potential health hazards of the tailings were recognized.

Date of Government Version: 06/23/2017	Source: Department of Energy
Date Data Arrived at EDR: 10/11/2017	Telephone: 505-845-0011
Date Made Active in Reports: 11/03/2017	Last EDR Contact: 08/20/2018
Number of Days to Update: 23	Next Scheduled EDR Contact: 12/03/2018
	Data Release Frequency: Varies

LEAD SMELTER 1: Lead Smelter Sites

A listing of former lead smelter site locations.

Date of Government Version: 05/13/2018	Sou
Date Data Arrived at EDR: 05/30/2018	Tele
Date Made Active in Reports: 06/29/2018	Last
Number of Days to Update: 30	Nex

Source: Environmental Protection Agency Telephone: 703-603-8787 Last EDR Contact: 08/09/2018 Next Scheduled EDR Contact: 10/15/2018 Data Release Frequency: Varies

LEAD SMELTER 2: Lead Smelter Sites

A list of several hundred sites in the U.S. where secondary lead smelting was done from 1931and 1964. These sites may pose a threat to public health through ingestion or inhalation of contaminated soil or dust

Date of Government Version: 04/05/2001 Date Data Arrived at EDR: 10/27/2010 Date Made Active in Reports: 12/02/2010 Number of Days to Update: 36 Source: American Journal of Public Health Telephone: 703-305-6451 Last EDR Contact: 12/02/2009 Next Scheduled EDR Contact: N/A Data Release Frequency: No Update Planned

US AIRS (AFS): Aerometric Information Retrieval System Facility Subsystem (AFS)

The database is a sub-system of Aerometric Information Retrieval System (AIRS). AFS contains compliance data on air pollution point sources regulated by the U.S. EPA and/or state and local air regulatory agencies. This information comes from source reports by various stationary sources of air pollution, such as electric power plants, steel mills, factories, and universities, and provides information about the air pollutants they produce. Action, air program, air program pollutant, and general level plant data. It is used to track emissions and compliance data from industrial plants.

Date of Government Version: 10/12/2016 Date Data Arrived at EDR: 10/26/2016 Date Made Active in Reports: 02/03/2017 Number of Days to Update: 100	Source: EPA Telephone: 202-564-2496 Last EDR Contact: 09/26/2017 Next Scheduled EDR Contact: 01/08/2018 Data Release Frequency: Annually
US AIRS MINOR: Air Facility System Data A listing of minor source facilities.	
Date of Government Version: 10/12/2016	Source: EPA

Date Data Arrived at EDR: 10/26/2016 Date Made Active in Reports: 02/03/2017 Number of Days to Update: 100 Source: EPA Telephone: 202-564-2496 Last EDR Contact: 09/26/2017 Next Scheduled EDR Contact: 01/08/2018 Data Release Frequency: Annually

US MINES: Mines Master Index File

Contains all mine identification numbers issued for mines active or opened since 1971. The data also includes violation information.

Date of Government Version: 05/03/2018Source: Department of Labor, Mine Safety and Health AdministrationDate Data Arrived at EDR: 05/31/2018Telephone: 303-231-5959Date Made Active in Reports: 06/29/2018Last EDR Contact: 08/29/2018Number of Days to Update: 29Next Scheduled EDR Contact: 12/10/2018Data Release Frequency: Semi-Annually

US MINES 2: Ferrous and Nonferrous Metal Mines Database Listing

This map layer includes ferrous (ferrous metal mines are facilities that extract ferrous metals, such as iron ore or molybdenum) and nonferrous (Nonferrous metal mines are facilities that extract nonferrous metals, such as gold, silver, copper, zinc, and lead) metal mines in the United States.

Date of Government Version: 12/05/2005	Source: USGS
Date Data Arrived at EDR: 02/29/2008	Telephone: 703-648-7709
Date Made Active in Reports: 04/18/2008	Last EDR Contact: 08/31/2018
Number of Days to Update: 49	Next Scheduled EDR Contact: 12/10/2018
	Data Release Frequency: Varies

US MINES 3: Active Mines & Mineral Plants Database Listing

Active Mines and Mineral Processing Plant operations for commodities monitored by the Minerals Information Team of the USGS.

Date of Government Version: 04/14/2011	Source: USGS
Date Data Arrived at EDR: 06/08/2011	Telephone: 703-648-7709
Date Made Active in Reports: 09/13/2011	Last EDR Contact: 08/31/2018
Number of Days to Update: 97	Next Scheduled EDR Contact: 12/10/2018
	Data Release Frequency: Varies

ABANDONED MINES: Abandoned Mines

An inventory of land and water impacted by past mining (primarily coal mining) is maintained by OSMRE to provide information needed to implement the Surface Mining Control and Reclamation Act of 1977 (SMCRA). The inventory contains information on the location, type, and extent of AML impacts, as well as, information on the cost associated with the reclamation of those problems. The inventory is based upon field surveys by State, Tribal, and OSMRE program officials. It is dynamic to the extent that it is modified as new problems are identified and existing problems are reclaimed.

Source: Department of Interior Telephone: 202-208-2609 Last EDR Contact: 09/10/2018 Next Scheduled EDR Contact: 12/24/2018 Data Release Frequency: Quarterly

FINDS: Facility Index System/Facility Registry System

Facility Index System. FINDS contains both facility information and 'pointers' to other sources that contain more detail. EDR includes the following FINDS databases in this report: PCS (Permit Compliance System), AIRS (Aerometric Information Retrieval System), DOCKET (Enforcement Docket used to manage and track information on civil judicial enforcement cases for all environmental statutes), FURS (Federal Underground Injection Control), C-DOCKET (Criminal Docket System used to track criminal enforcement actions for all environmental statutes), FFIS (Federal Facilities Information System), STATE (State Environmental Laws and Statutes), and PADS (PCB Activity Data System).

Date of Government Version: 02/21/2018 Date Data Arrived at EDR: 02/23/2018 Date Made Active in Reports: 03/23/2018 Number of Days to Update: 28 Source: EPA Telephone: (415) 947-8000 Last EDR Contact: 09/05/2018 Next Scheduled EDR Contact: 12/17/2018 Data Release Frequency: Quarterly

ECHO: Enforcement & Compliance History Information

ECHO provides integrated compliance and enforcement information for about 800,000 regulated facilities nationwide.

Date of Government Version: 02/25/2018 Date Data Arrived at EDR: 03/17/2018 Date Made Active in Reports: 06/08/2018 Number of Days to Update: 83 Source: Environmental Protection Agency Telephone: 202-564-2280 Last EDR Contact: 09/05/2018 Next Scheduled EDR Contact: 12/17/2018 Data Release Frequency: Quarterly

UXO: Unexploded Ordnance Sites

A listing of unexploded ordnance site locations

Date of Government Version: 09/30/2016 Date Data Arrived at EDR: 10/31/2017 Date Made Active in Reports: 01/12/2018 Number of Days to Update: 73 Source: Department of Defense Telephone: 703-704-1564 Last EDR Contact: 07/13/2018 Next Scheduled EDR Contact: 10/29/2018 Data Release Frequency: Varies

DOCKET HWC: Hazardous Waste Compliance Docket Listing

A complete list of the Federal Agency Hazardous Waste Compliance Docket Facilities.

Date of Government Version: 01/04/2018	Source: Environmental Protection Agency
Date Data Arrived at EDR: 01/19/2018	Telephone: 202-564-0527
Date Made Active in Reports: 04/13/2018	Last EDR Contact: 08/31/2018
Number of Days to Update: 84	Next Scheduled EDR Contact: 12/10/2018
	Data Release Frequency: Varies

FUELS PROGRAM: EPA Fuels Program Registered Listing

This listing includes facilities that are registered under the Part 80 (Code of Federal Regulations) EPA Fuels Programs. All companies now are required to submit new and updated registrations.

	Date of Government Version: 05/21/2018 Date Data Arrived at EDR: 05/23/2018 Date Made Active in Reports: 09/07/2018 Number of Days to Update: 107	Source: EPA Telephone: 800-385-6164 Last EDR Contact: 08/22/2018 Next Scheduled EDR Contact: 12/03/2018 Data Release Frequency: Quarterly
С	A BOND EXP. PLAN: Bond Expenditure Plan Department of Health Services developed a si Hazardous Substance Cleanup Bond Act func	ite-specific expenditure plan as the basis for an appropriation of s. It is not updated.
	Date of Government Version: 01/01/1989 Date Data Arrived at EDR: 07/27/1994 Date Made Active in Reports: 08/02/1994 Number of Days to Update: 6	Source: Department of Health Services Telephone: 916-255-2118 Last EDR Contact: 05/31/1994 Next Scheduled EDR Contact: N/A Data Release Frequency: No Update Planned
С	ORTESE: "Cortese" Hazardous Waste & Substar The sites for the list are designated by the Sta Board (SWF/LS), and the Department of Toxic	te Water Resource Control Board (LUST), the Integrated Waste
	Date of Government Version: 06/25/2018 Date Data Arrived at EDR: 06/27/2018 Date Made Active in Reports: 08/06/2018 Number of Days to Update: 40	Source: CAL EPA/Office of Emergency Information Telephone: 916-323-3400 Last EDR Contact: 06/27/2018 Next Scheduled EDR Contact: 10/08/2018 Data Release Frequency: Quarterly
CUPA LIVERMORE-PLEASANTON: CUPA Facility Listing list of facilities associated with the various CUPA programs in Livermore-Pleasanton		
	Date of Government Version: 04/03/2018 Date Data Arrived at EDR: 05/07/2018 Date Made Active in Reports: 06/15/2018 Number of Days to Update: 39	Source: Livermore-Pleasanton Fire Department Telephone: 925-454-2361 Last EDR Contact: 08/24/2018 Next Scheduled EDR Contact: 11/26/2018 Data Release Frequency: Varies
С	UPA SAN FRANCISCO CO: CUPA SAN FRANC Cupa facilities	ISCO CO
	Date of Government Version: 04/20/2018 Date Data Arrived at EDR: 04/24/2018 Date Made Active in Reports: 05/04/2018 Number of Days to Update: 10	Source: San Francisco County Department of Environmental Health Telephone: 415-252-3896 Last EDR Contact: 08/01/2018 Next Scheduled EDR Contact: 11/19/2018 Data Release Frequency: Varies
D	RYCLEAN AVAQMD: Antelope Valley Air Quality A listing of dry cleaners in the Antelope Valley	
	Date of Government Version: 06/25/2018 Date Data Arrived at EDR: 06/28/2018 Date Made Active in Reports: 08/06/2018 Number of Days to Update: 39	Source: Antelope Valley Air Quality Management District Telephone: 661-723-8070 Last EDR Contact: 08/29/2018 Next Scheduled EDR Contact: 12/17/2018 Data Release Frequency: Varies
D	RYCLEAN SOUTH COAST: DRYCLEAN SOUTH A listing of dry cleaners in the South Coast Air	
	Date of Government Version: 03/16/2018 Date Data Arrived at EDR: 03/20/2018 Date Made Active in Reports: 05/04/2018 Number of Days to Update: 45	Source: South Coast Air Quality Management District Telephone: 909-396-3211 Last EDR Contact: 08/22/2018 Next Scheduled EDR Contact: 12/10/2018 Data Release Frequency: Varies

Data Release Frequency: Varies

DRYCLEANERS: Cleaner Facilities

A list of drycleaner related facilities that have EPA ID numbers. These are facilities with certain SIC codes: power laundries, family and commercial; garment pressing and cleaner's agents; linen supply; coin-operated laundries and cleaning; drycleaning plants, except rugs; carpet and upholster cleaning; industrial launderers; laundry and garment services.

Date of Government Version: 05/31/2018 Date Data Arrived at EDR: 06/20/2018 Date Made Active in Reports: 08/06/2018 Number of Days to Update: 47	Source: Department of Toxic Substance Control Telephone: 916-327-4498 Last EDR Contact: 08/29/2018 Next Scheduled EDR Contact: 12/17/2018 Data Release Frequency: Annually
EMI: Emissions Inventory Data Toxics and criteria pollutant emissions data c	ollected by the ARB and local air pollution agencies.
Date of Government Version: 12/31/2017 Date Data Arrived at EDR: 06/20/2018	Source: California Air Resources Board Telephone: 916-322-2990

Date Data Arrived at EDR: 06/20/2018 Date Made Active in Reports: 08/06/2018 Number of Days to Update: 47 Source: California Air Resources Board Telephone: 916-322-2990 Last EDR Contact: 06/20/2018 Next Scheduled EDR Contact: 10/01/2018 Data Release Frequency: Varies

ENF: Enforcement Action Listing

A listing of Water Board Enforcement Actions. Formal is everything except Oral/Verbal Communication, Notice of Violation, Expedited Payment Letter, and Staff Enforcement Letter.

Date of Government Version: 08/01/2018	Source: State Water Resoruces Control Board
Date Data Arrived at EDR: 08/02/2018	Telephone: 916-445-9379
Date Made Active in Reports: 09/07/2018	Last EDR Contact: 08/01/2018
Number of Days to Update: 36	Next Scheduled EDR Contact: 11/05/2018
	Data Release Frequency: Varies

Financial Assurance 1: Financial Assurance Information Listing Financial Assurance information

Date of Government Version: 07/17/2018	Source: Department of Toxic Substances Control
Date Data Arrived at EDR: 07/24/2018	Telephone: 916-255-3628
Date Made Active in Reports: 09/10/2018	Last EDR Contact: 07/17/2018
Number of Days to Update: 48	Next Scheduled EDR Contact: 11/05/2018
	Data Release Frequency: Varies

Financial Assurance 2: Financial Assurance Information Listing

A listing of financial assurance information for solid waste facilities. Financial assurance is intended to ensure that resources are available to pay for the cost of closure, post-closure care, and corrective measures if the owner or operator of a regulated facility is unable or unwilling to pay.

Date of Government Version: 08/14/2018	Source: California Integrated Waste Management Board
Date Data Arrived at EDR: 08/16/2018	Telephone: 916-341-6066
Date Made Active in Reports: 09/10/2018	Last EDR Contact: 08/07/2018
Number of Days to Update: 25	Next Scheduled EDR Contact: 11/26/2018
	Data Release Frequency: Varies

HAZNET: Facility and Manifest Data

Facility and Manifest Data. The data is extracted from the copies of hazardous waste manifests received each year by the DTSC. The annual volume of manifests is typically 700,000 - 1,000,000 annually, representing approximately 350,000 - 500,000 shipments. Data are from the manifests submitted without correction, and therefore many contain some invalid values for data elements such as generator ID, TSD ID, waste category, and disposal method. This database begins with calendar year 1993.

Date of Government Version: 12/31/2016 Date Data Arrived at EDR: 07/12/2017 Date Made Active in Reports: 10/17/2017 Number of Days to Update: 97 Source: California Environmental Protection Agency Telephone: 916-255-1136 Last EDR Contact: 07/13/2018 Next Scheduled EDR Contact: 10/22/2018 Data Release Frequency: Annually

ICE: ICE Contains data pertaining to the Permitted Fac	silities with Inspections / Enforcements sites tracked in Envirostor.	
Date of Government Version: 08/20/2018 Date Data Arrived at EDR: 08/21/2018 Date Made Active in Reports: 09/10/2018 Number of Days to Update: 20	Source: Department of Toxic Subsances Control Telephone: 877-786-9427 Last EDR Contact: 08/21/2018 Next Scheduled EDR Contact: 12/03/2018 Data Release Frequency: Quarterly	
	Site List ate Water Resource Control Board [LUST], the Integrated Waste Board tances Control [CALSITES]. This listing is no longer updated by the	
Date of Government Version: 04/01/2001 Date Data Arrived at EDR: 01/22/2009 Date Made Active in Reports: 04/08/2009 Number of Days to Update: 76	Source: Department of Toxic Substances Control Telephone: 916-323-3400 Last EDR Contact: 01/22/2009 Next Scheduled EDR Contact: N/A Data Release Frequency: No Update Planned	
HWP: EnviroStor Permitted Facilities Listing Detailed information on permitted hazardous waste facilities and corrective action ("cleanups") tracked in EnviroStor.		
Date of Government Version: 08/20/2018 Date Data Arrived at EDR: 08/21/2018 Date Made Active in Reports: 09/10/2018 Number of Days to Update: 20	Source: Department of Toxic Substances Control Telephone: 916-323-3400 Last EDR Contact: 08/21/2018 Next Scheduled EDR Contact: 12/03/2018 Data Release Frequency: Quarterly	
HWT: Registered Hazardous Waste Transporter Database A listing of hazardous waste transporters. In California, unless specifically exempted, it is unlawful for any person to transport hazardous wastes unless the person holds a valid registration issued by DTSC. A hazardous waste transporter registration is valid for one year and is assigned a unique registration number.		
Date of Government Version: 07/09/2018 Date Data Arrived at EDR: 07/11/2018 Date Made Active in Reports: 08/24/2018 Number of Days to Update: 44	Source: Department of Toxic Substances Control Telephone: 916-440-7145 Last EDR Contact: 07/11/2018 Next Scheduled EDR Contact: 10/22/2018 Data Release Frequency: Quarterly	
MINES: Mines Site Location Listing A listing of mine site locations from the Office	of Mine Reclamation.	
Date of Government Version: 06/11/2018 Date Data Arrived at EDR: 06/13/2018 Date Made Active in Reports: 08/06/2018 Number of Days to Update: 54	Source: Department of Conservation Telephone: 916-322-1080 Last EDR Contact: 06/13/2018 Next Scheduled EDR Contact: 09/24/2018 Data Release Frequency: Quarterly	
	WMP) ensures the proper handling and disposal of medical waste by permitting int Facilities (PDF) and Transfer Stations (PDF) throughout the	
Date of Government Version: 05/23/2018 Date Data Arrived at EDR: 06/06/2018 Date Made Active in Reports: 07/18/2018 Number of Days to Update: 42	Source: Department of Public Health Telephone: 916-558-1784 Last EDR Contact: 09/05/2018 Next Scheduled EDR Contact: 12/17/2018 Data Release Frequency: Varies	

NPDES: NPDES Permits Listing A listing of NPDES permits, including stormw	ater.
Date of Government Version: 08/09/2018 Date Data Arrived at EDR: 08/10/2018 Date Made Active in Reports: 09/10/2018 Number of Days to Update: 31	Source: State Water Resources Control Board Telephone: 916-445-9379 Last EDR Contact: 08/10/2018 Next Scheduled EDR Contact: 11/26/2018 Data Release Frequency: Quarterly
	the Department of Pesticide Regulation. The DPR issues licenses that apply or sell pesticides; Pest control dealers and brokers; applications.
Date of Government Version: 06/04/2018 Date Data Arrived at EDR: 06/06/2018 Date Made Active in Reports: 07/19/2018 Number of Days to Update: 43	Source: Department of Pesticide Regulation Telephone: 916-445-4038 Last EDR Contact: 09/05/2018 Next Scheduled EDR Contact: 12/17/2018 Data Release Frequency: Quarterly
PROC: Certified Processors Database A listing of certified processors.	
Date of Government Version: 06/11/2018 Date Data Arrived at EDR: 06/13/2018 Date Made Active in Reports: 08/06/2018 Number of Days to Update: 54	Source: Department of Conservation Telephone: 916-323-3836 Last EDR Contact: 06/13/2018 Next Scheduled EDR Contact: 09/24/2018 Data Release Frequency: Quarterly
	ed to counties by the State Water Resources Control Board and the latabase is no longer updated by the reporting agency.
Date of Government Version: 06/18/2018 Date Data Arrived at EDR: 06/20/2018 Date Made Active in Reports: 08/06/2018 Number of Days to Update: 47	Source: State Water Resources Control Board Telephone: 916-445-3846 Last EDR Contact: 06/14/2018 Next Scheduled EDR Contact: 10/01/2018 Data Release Frequency: No Update Planned
UIC: UIC Listing A listing of wells identified as underground inj	jection wells, in the California Oil and Gas Wells database.
Date of Government Version: 04/27/2018 Date Data Arrived at EDR: 06/13/2018 Date Made Active in Reports: 07/17/2018 Number of Days to Update: 34	Source: Deaprtment of Conservation Telephone: 916-445-2408 Last EDR Contact: 06/13/2018 Next Scheduled EDR Contact: 09/24/2018 Data Release Frequency: Varies
pits that are operating without proper permits	have been dumping chemical-laden wastewater into hundreds of unlined . Inspections completed by the Central Valley Regional Water Quality iously unidentified waste sites. The water boards review found that
Date of Government Version: 04/10/2018 Date Data Arrived at EDR: 04/13/2018 Date Made Active in Reports: 06/19/2018 Number of Days to Update: 67	Source: RWQCB, Central Valley Region Telephone: 559-445-5577 Last EDR Contact: 07/11/2018 Next Scheduled EDR Contact: 10/22/2018 Data Belease Frequency: Varies

Data Release Frequency: Varies

WDS: Waste Discharge System Sites which have been issued waste discharge requirements. Date of Government Version: 06/19/2007 Source: State Water Resources Control Board Date Data Arrived at EDR: 06/20/2007 Telephone: 916-341-5227 Date Made Active in Reports: 06/29/2007 Last EDR Contact: 08/17/2018 Number of Days to Update: 9 Next Scheduled EDR Contact: 12/03/2018 Data Release Frequency: Quarterly WIP: Well Investigation Program Case List Well Investigation Program case in the San Gabriel and San Fernando Valley area. Date of Government Version: 07/03/2009 Source: Los Angeles Water Quality Control Board Date Data Arrived at EDR: 07/21/2009 Telephone: 213-576-6726 Date Made Active in Reports: 08/03/2009 Last EDR Contact: 06/25/2018 Number of Days to Update: 13 Next Scheduled EDR Contact: 10/08/2018 Data Release Frequency: Varies SAMPLING POINT: Sampling Point ? Public Sites (GEOTRACKER) Sampling point - public sites Date of Government Version: 06/11/2018 Source: State Water Resources Control Board Date Data Arrived at EDR: 06/13/2018 Telephone: 866-480-1028 Date Made Active in Reports: 07/18/2018 Last EDR Contact: 12/12/2018 Number of Days to Update: 35 Next Scheduled EDR Contact: 09/24/2018 Data Release Frequency: Varies UIC GEO: Underground Injection Control Sites (GEOTRACKER) Underground control injection sites Date of Government Version: 06/11/2018 Source: State Water Resource Control Board Date Data Arrived at EDR: 06/13/2018 Telephone: 866-480-1028 Date Made Active in Reports: 07/18/2018 Last EDR Contact: 12/12/2018 Number of Days to Update: 35 Next Scheduled EDR Contact: 09/24/2018 Data Release Frequency: Varies PROD WATER PONDS: Produced Water Ponds Sites (GEOTRACKER) Produced water ponds sites Date of Government Version: 06/11/2018 Source: State Water Resources Control Board Date Data Arrived at EDR: 06/13/2018 Telephone: 866-480-1028 Date Made Active in Reports: 07/18/2018 Last EDR Contact: 12/12/2018 Number of Days to Update: 35 Next Scheduled EDR Contact: 09/24/2018 Data Release Frequency: Varies WELL STIM PROJ: Well Stimulation Project (GEOTRACKER) Includes areas of groundwater monitoring plans, a depiction of the monitoring network, and the facilities, boundaries, and subsurface characteristics of the oilfield and the features (oil and gas wells, produced water ponds, UIC wells, water supply wells, etc?) being monitored Date of Government Version: 06/11/2018 Source: State Water Resources Control Board Date Data Arrived at EDR: 06/13/2018 Telephone: 866-480-1028 Last EDR Contact: 12/12/2018 Date Made Active in Reports: 07/18/2018 Number of Days to Update: 35 Next Scheduled EDR Contact: 09/24/2018 Data Release Frequency: Varies CIWQS: California Integrated Water Quality System

The California Integrated Water Quality System (CIWQS) is a computer system used by the State and Regional Water Quality Control Boards to track information about places of environmental interest, manage permits and other orders, track inspections, and manage violations and enforcement activities.

Date of Government Version: 06/04/2018 Date Data Arrived at EDR: 06/06/2018 Date Made Active in Reports: 07/13/2018 Number of Days to Update: 37	Source: State Water Resources Control Board Telephone: 866-794-4977 Last EDR Contact: 09/05/2018 Next Scheduled EDR Contact: 12/17/2018 Data Release Frequency: Varies	
OTHER OIL GAS: Other Oil & Gas Projects Sites (GEOTRACKER) Other Oil & Gas Projects sites		
Date of Government Version: 06/11/2018 Date Data Arrived at EDR: 06/13/2018 Date Made Active in Reports: 07/18/2018 Number of Days to Update: 35	Source: State Water Resources Control Board Telephone: 866-480-1028 Last EDR Contact: 12/12/2018 Next Scheduled EDR Contact: 09/24/2018 Data Release Frequency: Varies	
NON-CASE INFO: Non-Case Information Sites (GEOTRACKER) Non-Case Information sites		
Date of Government Version: 06/11/2018 Date Data Arrived at EDR: 06/13/2018 Date Made Active in Reports: 07/18/2018 Number of Days to Update: 35	Source: State Water Resources Control Board Telephone: 866-480-1028 Last EDR Contact: 12/12/2018 Next Scheduled EDR Contact: 09/24/2018 Data Release Frequency: Varies	
MILITARY PRIV SITES: Military Privatized Sites (GEOTRACKER) Military privatized sites		
Date of Government Version: 06/11/2018 Date Data Arrived at EDR: 06/13/2018 Date Made Active in Reports: 07/18/2018 Number of Days to Update: 35	Source: State Water Resources Control Board Telephone: 866-480-1028 Last EDR Contact: 12/12/2018 Next Scheduled EDR Contact: 09/24/2018 Data Release Frequency: Varies	
CERS: CalEPA Regulated Site Portal Data The CalEPA Regulated Site Portal database combines data about environmentally regulated sites and facilities in California into a single database. It combines data from a variety of state and federal databases, and provides an overview of regulated activities across the spectrum of environmental programs for any given location in California. These activities include hazardous materials and waste, state and federal cleanups, impacted ground and surface waters, and toxic materials		
Date of Government Version: 07/23/2018 Date Data Arrived at EDR: 07/25/2018 Date Made Active in Reports: 09/05/2018 Number of Days to Update: 42	Source: California Environmental Protection Agency Telephone: 916-323-2514 Last EDR Contact: 07/25/2018 Next Scheduled EDR Contact: 11/05/2018 Data Release Frequency: Varies	
PROJECT: Project Sites (GEOTRACKER) Projects sites		
Date of Government Version: 06/11/2018 Date Data Arrived at EDR: 06/13/2018 Date Made Active in Reports: 07/18/2018 Number of Days to Update: 35	Source: State Water Resources Control Board Telephone: 866-480-1028 Last EDR Contact: 12/12/2018 Next Scheduled EDR Contact: 09/24/2018 Data Release Frequency: Varies	
EDR HIGH RISK HISTORICAL RECORDS		
EDR Exclusive Records		

EDR MGP: EDR Proprietary Manufactured Gas Plants

The EDR Proprietary Manufactured Gas Plant Database includes records of coal gas plants (manufactured gas plants) compiled by EDR's researchers. Manufactured gas sites were used in the United States from the 1800's to 1950's to produce a gas that could be distributed and used as fuel. These plants used whale oil, rosin, coal, or a mixture of coal, oil, and water that also produced a significant amount of waste. Many of the byproducts of the gas production, such as coal tar (oily waste containing volatile and non-volatile chemicals), sludges, oils and other compounds are potentially hazardous to human health and the environment. The byproduct from this process was frequently disposed of directly at the plant site and can remain or spread slowly, serving as a continuous source of soil and groundwater contamination.

Date of Government Version: N/A Date Data Arrived at EDR: N/A Date Made Active in Reports: N/A Number of Days to Update: N/A Source: EDR, Inc. Telephone: N/A Last EDR Contact: N/A Next Scheduled EDR Contact: N/A Data Release Frequency: No Update Planned

EDR Hist Auto: EDR Exclusive Historical Auto Stations

EDR has searched selected national collections of business directories and has collected listings of potential gas station/filling station/service station sites that were available to EDR researchers. EDR's review was limited to those categories of sources that might, in EDR's opinion, include gas station/filling station/service station establishments. The categories reviewed included, but were not limited to gas, gas station, gasoline station, filling station, auto, automobile repair, auto service station, service station, etc. This database falls within a category of information EDR classifies as "High Risk Historical Records", or HRHR. EDR's HRHR effort presents unique and sometimes proprietary data about past sites and operations that typically create environmental concerns, but may not show up in current government records searches.

Date of Government Version: N/A Date Data Arrived at EDR: N/A Date Made Active in Reports: N/A Number of Days to Update: N/A Source: EDR, Inc. Telephone: N/A Last EDR Contact: N/A Next Scheduled EDR Contact: N/A Data Release Frequency: Varies

EDR Hist Cleaner: EDR Exclusive Historical Cleaners

EDR has searched selected national collections of business directories and has collected listings of potential dry cleaner sites that were available to EDR researchers. EDR's review was limited to those categories of sources that might, in EDR's opinion, include dry cleaning establishments. The categories reviewed included, but were not limited to dry cleaners, cleaners, laundry, laundromat, cleaning/laundry, wash & dry etc. This database falls within a category of information EDR classifies as "High Risk Historical Records", or HRHR. EDR's HRHR effort presents unique and sometimes proprietary data about past sites and operations that typically create environmental concerns, but may not show up in current government records searches.

Date of Government Version: N/A Date Data Arrived at EDR: N/A Date Made Active in Reports: N/A Number of Days to Update: N/A Source: EDR, Inc. Telephone: N/A Last EDR Contact: N/A Next Scheduled EDR Contact: N/A Data Release Frequency: Varies

EDR RECOVERED GOVERNMENT ARCHIVES

Exclusive Recovered Govt. Archives

RGA LF: Recovered Government Archive Solid Waste Facilities List

The EDR Recovered Government Archive Landfill database provides a list of landfills derived from historical databases and includes many records that no longer appear in current government lists. Compiled from Records formerly available from the Department of Resources Recycling and Recovery in California.

Date of Government Version: N/A	Source: Department of Resources Recycling and Recovery
Date Data Arrived at EDR: 07/01/2013	Telephone: N/A
Date Made Active in Reports: 01/13/2014	Last EDR Contact: 06/01/2012
Number of Days to Update: 196	Next Scheduled EDR Contact: N/A
	Data Release Frequency: Varies

RGA LUST: Recovered Government Archive Leaking Underground Storage Tank

The EDR Recovered Government Archive Leaking Underground Storage Tank database provides a list of LUST incidents derived from historical databases and includes many records that no longer appear in current government lists. Compiled from Records formerly available from the State Water Resources Control Board in California.

Date of Government Version: N/A	Source: State Water Resources Control Board
Date Data Arrived at EDR: 07/01/2013	Telephone: N/A
Date Made Active in Reports: 12/30/2013	Last EDR Contact: 06/01/2012
Number of Days to Update: 182	Next Scheduled EDR Contact: N/A
	Data Release Frequency: Varies

COUNTY RECORDS

ALAMEDA COUNTY:

CS ALAMEDA: Contaminated Sites

A listing of contaminated sites overseen by the Toxic Release Program (oil and groundwater contamination from chemical releases and spills) and the Leaking Underground Storage Tank Program (soil and ground water contamination from leaking petroleum USTs).

Date of Government Version: 08/03/2018 Date Data Arrived at EDR: 08/06/2018 Date Made Active in Reports: 09/05/2018 Number of Days to Update: 30 Source: Alameda County Environmental Health Services Telephone: 510-567-6700 Last EDR Contact: 08/01/2018 Next Scheduled EDR Contact: 10/22/2018 Data Release Frequency: Semi-Annually

UST ALAMEDA: Underground Tanks

Underground storage tank sites located in Alameda county.

Date of Government Version: 07/06/2018	Source: Alameda County Environmental Health Services
Date Data Arrived at EDR: 07/10/2018	Telephone: 510-567-6700
Date Made Active in Reports: 09/11/2018	Last EDR Contact: 07/05/2018
Number of Days to Update: 63	Next Scheduled EDR Contact: 04/24/2047
	Data Release Frequency: Semi-Annually

AMADOR COUNTY:

CUPA AMADOR: CUPA Facility List Cupa Facility List

> Date of Government Version: 07/01/2018 Date Data Arrived at EDR: 07/24/2018 Date Made Active in Reports: 08/20/2018 Number of Days to Update: 27

Source: Amador County Environmental Health Telephone: 209-223-6439 Last EDR Contact: 08/29/2018 Next Scheduled EDR Contact: 12/17/2018 Data Release Frequency: Varies

BUTTE COUNTY:

CUPA BUTTE: CUPA Facility Listing Cupa facility list.

> Date of Government Version: 04/21/2017 Date Data Arrived at EDR: 04/25/2017 Date Made Active in Reports: 08/09/2017 Number of Days to Update: 106

Source: Public Health Department Telephone: 530-538-7149 Last EDR Contact: 07/05/2018 Next Scheduled EDR Contact: 10/22/2018 Data Release Frequency: No Update Planned

CALVERAS COUNTY:

CUPA CALVERAS: CUPA Facility Listing Cupa Facility Listing

Date of Government Version: 08/02/2018 Date Data Arrived at EDR: 08/06/2018 Date Made Active in Reports: 08/20/2018 Number of Days to Update: 14 Source: Calveras County Environmental Health Telephone: 209-754-6399 Last EDR Contact: 06/25/2018 Next Scheduled EDR Contact: 10/08/2018 Data Release Frequency: Quarterly

COLUSA COUNTY:

CUPA COLUSA: CUPA Facility List Cupa facility list.

Date of Government Version: 05/23/2018 Date Data Arrived at EDR: 05/24/2018 Date Made Active in Reports: 07/13/2018 Number of Days to Update: 50 Source: Health & Human Services Telephone: 530-458-0396 Last EDR Contact: 08/17/2018 Next Scheduled EDR Contact: 11/19/2018 Data Release Frequency: Semi-Annually

CONTRA COSTA COUNTY:

SL CONTRA COSTA: Site List

List includes sites from the underground tank, hazardous waste generator and business plan/2185 programs.

Date of Government Version: 08/20/2018 Date Data Arrived at EDR: 08/21/2018 Date Made Active in Reports: 09/11/2018 Number of Days to Update: 21 Source: Contra Costa Health Services Department Telephone: 925-646-2286 Last EDR Contact: 07/30/2018 Next Scheduled EDR Contact: 11/12/2018 Data Release Frequency: Semi-Annually

DEL NORTE COUNTY:

CUPA DEL NORTE: CUPA Facility List Cupa Facility list

> Date of Government Version: 04/27/2018 Date Data Arrived at EDR: 05/02/2018 Date Made Active in Reports: 06/15/2018 Number of Days to Update: 44

Source: Del Norte County Environmental Health Division Telephone: 707-465-0426 Last EDR Contact: 07/24/2018 Next Scheduled EDR Contact: 11/12/2018 Data Release Frequency: Varies

EL DORADO COUNTY:

CUPA EL DORADO: CUPA Facility List CUPA facility list.

> Date of Government Version: 07/12/2018 Date Data Arrived at EDR: 07/12/2018 Date Made Active in Reports: 08/20/2018 Number of Days to Update: 39

Source: El Dorado County Environmental Management Department Telephone: 530-621-6623 Last EDR Contact: 07/30/2018 Next Scheduled EDR Contact: 11/12/2018 Data Release Frequency: Varies

FRESNO COUNTY:

CUPA FRESNO: CUPA Resources List

Certified Unified Program Agency. CUPA's are responsible for implementing a unified hazardous materials and hazardous waste management regulatory program. The agency provides oversight of businesses that deal with hazardous materials, operate underground storage tanks or aboveground storage tanks.

Date of Government Version: 07/11/2018 Date Data Arrived at EDR: 07/17/2018 Date Made Active in Reports: 08/30/2018 Number of Days to Update: 44 Source: Dept. of Community Health Telephone: 559-445-3271 Last EDR Contact: 07/11/2018 Next Scheduled EDR Contact: 10/15/2018 Data Release Frequency: Semi-Annually

GLENN COUNTY:

CUPA GLENN: CUPA Facility List Cupa facility list

Date of Government Version: 01/22/2018 Date Data Arrived at EDR: 01/24/2018 Date Made Active in Reports: 03/14/2018 Number of Days to Update: 49 Source: Glenn County Air Pollution Control District Telephone: 830-934-6500 Last EDR Contact: 07/17/2018 Next Scheduled EDR Contact: 11/05/2018 Data Release Frequency: Varies

HUMBOLDT COUNTY:

CUPA HUMBOLDT: CUPA Facility List CUPA facility list.

> Date of Government Version: 07/11/2018 Date Data Arrived at EDR: 07/13/2018 Date Made Active in Reports: 08/22/2018 Number of Days to Update: 40

Source: Humboldt County Environmental Health Telephone: N/A Last EDR Contact: 08/20/2018 Next Scheduled EDR Contact: 12/03/2018 Data Release Frequency: Semi-Annually

IMPERIAL COUNTY:

CUPA IMPERIAL: CUPA Facility List Cupa facility list.

> Date of Government Version: 07/17/2018 Date Data Arrived at EDR: 07/24/2018 Date Made Active in Reports: 09/05/2018 Number of Days to Update: 43

Source: San Diego Border Field Office Telephone: 760-339-2777 Last EDR Contact: 07/17/2018 Next Scheduled EDR Contact: 11/05/2018 Data Release Frequency: Varies

INYO COUNTY:

CUPA INYO: CUPA Facility List Cupa facility list.

> Date of Government Version: 04/02/2018 Date Data Arrived at EDR: 04/03/2018 Date Made Active in Reports: 06/14/2018 Number of Days to Update: 72

Source: Inyo County Environmental Health Services Telephone: 760-878-0238 Last EDR Contact: 08/29/2018 Next Scheduled EDR Contact: 12/03/2018 Data Release Frequency: Varies

KERN COUNTY:

UST KERN: Underground Storage Tank Sites & Tank Listing Kern County Sites and Tanks Listing.

Date of Government Version: 05/02/2018 Date Data Arrived at EDR: 05/07/2018 Date Made Active in Reports: 07/18/2018 Number of Days to Update: 72 Source: Kern County Environment Health Services Department Telephone: 661-862-8700 Last EDR Contact: 07/20/2018 Next Scheduled EDR Contact: 11/19/2018 Data Release Frequency: Quarterly

KINGS COUNTY:

CUPA KINGS: CUPA Facility List

A listing of sites included in the county's Certified Unified Program Agency database. California's Secretary for Environmental Protection established the unified hazardous materials and hazardous waste regulatory program as required by chapter 6.11 of the California Health and Safety Code. The Unified Program consolidates the administration, permits, inspections, and enforcement activities.

Date Data Arrived at EDR: 06/15/2018Telephone: 559-58Date Made Active in Reports: 07/13/2018Last EDR Contact:	: 08/17/2018 DR Contact: 12/03/2018
---	--

LAKE COUNTY:

CUPA LAKE: CUPA Facility List

Cupa facility list

Date of Government Version: 08/08/2018 Date Data Arrived at EDR: 08/09/2018 Date Made Active in Reports: 08/22/2018 Number of Days to Update: 13 Source: Lake County Environmental Health Telephone: 707-263-1164 Last EDR Contact: 07/16/2018 Next Scheduled EDR Contact: 10/29/2018 Data Release Frequency: Varies

LASSEN COUNTY:

CUPA LASSEN: CUPA Facility List Cupa facility list

> Date of Government Version: 07/27/2018 Date Data Arrived at EDR: 08/06/2018 Date Made Active in Reports: 09/05/2018 Number of Days to Update: 30

Source: Lassen County Environmental Health Telephone: 530-251-8528 Last EDR Contact: 08/01/2018 Next Scheduled EDR Contact: 11/05/2018 Data Release Frequency: Varies

LOS ANGELES COUNTY:

AOCONCERN: San Gabriel Valley Areas of Concern San Gabriel Valley areas where VOC contamination is at or above the MCL as designated by region 9 EPA office.

Date of Government Version: 03/30/2009	Source: EPA Region 9
Date Data Arrived at EDR: 03/31/2009	Telephone: 415-972-3178
Date Made Active in Reports: 10/23/2009	Last EDR Contact: 06/13/2018
Number of Days to Update: 206	Next Scheduled EDR Contact: 10/01/2018
	Data Release Frequency: No Update Planned

HMS LOS ANGELES: HMS: Street Number List Industrial Waste and Underground Storage Tank Sites.

Date of Government Version: 07/02/2018 Date Data Arrived at EDR: 07/13/2018 Date Made Active in Reports: 09/10/2018 Number of Days to Update: 59 Source: Department of Public Works Telephone: 626-458-3517 Last EDR Contact: 07/05/2018 Next Scheduled EDR Contact: 10/22/2018 Data Release Frequency: Semi-Annually

LF LOS ANGELES: List of Solid Waste Facilities Solid Waste Facilities in Los Angeles County.

	Date of Government Version: 07/16/2018 Date Data Arrived at EDR: 07/18/2018 Date Made Active in Reports: 08/24/2018 Number of Days to Update: 37	Source: La County Department of Public Works Telephone: 818-458-5185 Last EDR Contact: 07/18/2018 Next Scheduled EDR Contact: 10/29/2018 Data Release Frequency: Varies
LF LOS ANGELES CITY: City of Los Angeles Landfills Landfills owned and maintained by the City of Los Angeles.		
	Date of Government Version: 01/01/2018 Date Data Arrived at EDR: 05/01/2018 Date Made Active in Reports: 05/14/2018 Number of Days to Update: 13	Source: Engineering & Construction Division Telephone: 213-473-7869 Last EDR Contact: 07/11/2018 Next Scheduled EDR Contact: 10/29/2018 Data Release Frequency: Varies
SITE MIT LOS ANGELES: Site Mitigation List Industrial sites that have had some sort of spill or complaint.		
	Date of Government Version: 04/01/2018 Date Data Arrived at EDR: 04/17/2018 Date Made Active in Reports: 06/19/2018 Number of Days to Update: 63	Source: Community Health Services Telephone: 323-890-7806 Last EDR Contact: 07/20/2018 Next Scheduled EDR Contact: 10/29/2018 Data Release Frequency: Annually
UST EL SEGUNDO: City of El Segundo Underground Storage Tank Underground storage tank sites located in El Segundo city.		
	Date of Government Version: 01/21/2017 Date Data Arrived at EDR: 04/19/2017 Date Made Active in Reports: 05/10/2017 Number of Days to Update: 21	Source: City of El Segundo Fire Department Telephone: 310-524-2236 Last EDR Contact: 07/11/2018 Next Scheduled EDR Contact: 10/29/2018 Data Release Frequency: Semi-Annually
UST LONG BEACH: City of Long Beach Underground Storage Tank Underground storage tank sites located in the city of Long Beach.		
	Date of Government Version: 03/09/2017 Date Data Arrived at EDR: 03/10/2017 Date Made Active in Reports: 05/03/2017 Number of Days to Update: 54	Source: City of Long Beach Fire Department Telephone: 562-570-2563 Last EDR Contact: 07/17/2018 Next Scheduled EDR Contact: 11/05/2018 Data Release Frequency: Annually
UST TORRANCE: City of Torrance Underground Storage Tank Underground storage tank sites located in the city of Torrance.		
	Date of Government Version: 01/04/2018	Source: City of Torrance Fire Department

Date of Government Version: 01/04/2018SDate Data Arrived at EDR: 01/05/2018TDate Made Active in Reports: 01/18/2018L

Source: City of Torrance Fire Department Telephone: 310-618-2973 Last EDR Contact: 07/23/2018 Next Scheduled EDR Contact: 10/22/2018 Data Release Frequency: Semi-Annually

MADERA COUNTY:

CUPA MADERA: CUPA Facility List

Number of Days to Update: 13

A listing of sites included in the county's Certified Unified Program Agency database. California's Secretary for Environmental Protection established the unified hazardous materials and hazardous waste regulatory program as required by chapter 6.11 of the California Health and Safety Code. The Unified Program consolidates the administration, permits, inspections, and enforcement activities.

Date of Government Version: 05/22/2018 Date Data Arrived at EDR: 05/24/2018 Date Made Active in Reports: 07/31/2018 Number of Days to Update: 68 Source: Madera County Environmental Health Telephone: 559-675-7823 Last EDR Contact: 08/17/2018 Next Scheduled EDR Contact: 12/03/2018 Data Release Frequency: Varies

MARIN COUNTY:

UST MARIN: Underground Storage Tank Sites Currently permitted USTs in Marin County.

> Date of Government Version: 03/30/2018 Date Data Arrived at EDR: 04/06/2018 Date Made Active in Reports: 05/04/2018 Number of Days to Update: 28

Source: Public Works Department Waste Management Telephone: 415-473-6647 Last EDR Contact: 07/11/2018 Next Scheduled EDR Contact: 10/15/2018 Data Release Frequency: Semi-Annually

MERCED COUNTY:

CUPA MERCED: CUPA Facility List CUPA facility list.

> Date of Government Version: 05/30/2018 Date Data Arrived at EDR: 06/01/2018 Date Made Active in Reports: 07/13/2018 Number of Days to Update: 42

Source: Merced County Environmental Health Telephone: 209-381-1094 Last EDR Contact: 08/29/2018 Next Scheduled EDR Contact: 12/03/2018 Data Release Frequency: Varies

MONO COUNTY:

CUPA MONO: CUPA Facility List CUPA Facility List

> Date of Government Version: 05/22/2018 Date Data Arrived at EDR: 05/24/2018 Date Made Active in Reports: 07/13/2018 Number of Days to Update: 50

Source: Mono County Health Department Telephone: 760-932-5580 Last EDR Contact: 08/24/2018 Next Scheduled EDR Contact: 12/10/2018 Data Release Frequency: Varies

MONTEREY COUNTY:

CUPA MONTEREY: CUPA Facility Listing

CUPA Program listing from the Environmental Health Division.

Date of Government Version: 07/30/2018 Date Data Arrived at EDR: 08/02/2018 Date Made Active in Reports: 09/05/2018 Number of Days to Update: 34 Source: Monterey County Health Department Telephone: 831-796-1297 Last EDR Contact: 07/02/2018 Next Scheduled EDR Contact: 10/15/2018 Data Release Frequency: Varies

NAPA COUNTY:

LUST NAPA: Sites With Reported Contamination

A listing of leaking underground storage tank sites located in Napa county.

Date of Government Version: 01/09/2017 Date Data Arrived at EDR: 01/11/2017 Date Made Active in Reports: 03/02/2017 Number of Days to Update: 50	Source: Napa County Department of Environmental Management Telephone: 707-253-4269 Last EDR Contact: 08/24/2018 Next Scheduled EDR Contact: 12/10/2018 Data Release Frequency: No Update Planned	
UST NAPA: Closed and Operating Underground Storage Tank Sites Underground storage tank sites located in Napa county.		
Date of Government Version: 05/23/2018 Date Data Arrived at EDR: 05/31/2018 Date Made Active in Reports: 07/11/2018 Number of Days to Update: 41	Source: Napa County Department of Environmental Management Telephone: 707-253-4269 Last EDR Contact: 08/24/2018 Next Scheduled EDR Contact: 12/10/2018 Data Release Frequency: No Update Planned	
NEVADA COUNTY:		
CUPA NEVADA: CUPA Facility List CUPA facility list.		
Date of Government Version: 07/31/2018 Date Data Arrived at EDR: 08/02/2018 Date Made Active in Reports: 09/05/2018 Number of Days to Update: 34	Source: Community Development Agency Telephone: 530-265-1467 Last EDR Contact: 07/24/2018 Next Scheduled EDR Contact: 11/12/2018 Data Release Frequency: Varies	
ORANGE COUNTY:		
IND_SITE ORANGE: List of Industrial Site Cleanup Petroleum and non-petroleum spills.	os	
Date of Government Version: 07/13/2018 Date Data Arrived at EDR: 08/08/2018 Date Made Active in Reports: 09/10/2018 Number of Days to Update: 33	Source: Health Care Agency Telephone: 714-834-3446 Last EDR Contact: 05/07/2018 Next Scheduled EDR Contact: 11/19/2018 Data Release Frequency: Annually	
LUST ORANGE: List of Underground Storage Tanl Orange County Underground Storage Tank C	•	
Date of Government Version: 07/13/2018 Date Data Arrived at EDR: 08/08/2018 Date Made Active in Reports: 09/10/2018 Number of Days to Update: 33	Source: Health Care Agency Telephone: 714-834-3446 Last EDR Contact: 08/03/2018 Next Scheduled EDR Contact: 11/19/2018 Data Release Frequency: Quarterly	
UST ORANGE: List of Underground Storage Tank	Facilities	

Orange County Underground Storage Tank Facilities (UST).

Date of Government Version: 04/02/2018 Date Data Arrived at EDR: 05/08/2018 Date Made Active in Reports: 07/10/2018 Number of Days to Update: 63 Source: Health Care Agency Telephone: 714-834-3446 Last EDR Contact: 08/06/2018 Next Scheduled EDR Contact: 11/19/2018 Data Release Frequency: Quarterly

PLACER COUNTY:

MS PLACER: Master List of Facilities

List includes aboveground tanks, underground tanks and cleanup sites.

Date of Government Version: 05/31/2018		
Date Data Arrived at EDR: 06/05/2018		
Date Made Active in Reports: 07/18/2018		
Number of Days to Update: 43		

Source: Placer County Health and Human Services Telephone: 530-745-2363 Last EDR Contact: 08/29/2018 Next Scheduled EDR Contact: 12/17/2018 Data Release Frequency: Semi-Annually

PLUMAS COUNTY:

CUPA PLUMAS: CUPA Facility List Plumas County CUPA Program facilities.

> Date of Government Version: 07/19/2018 Date Data Arrived at EDR: 07/25/2018 Date Made Active in Reports: 09/05/2018 Number of Days to Update: 42

Source: Plumas County Environmental Health Telephone: 530-283-6355 Last EDR Contact: 07/17/2018 Next Scheduled EDR Contact: 11/05/2018 Data Release Frequency: Varies

RIVERSIDE COUNTY:

LUST RIVERSIDE: Listing of Underground Tank Cleanup Sites Riverside County Underground Storage Tank Cleanup Sites (LUST).

Date of Government Version: 07/09/2018 Date Data Arrived at EDR: 07/13/2018 Date Made Active in Reports: 08/24/2018 Number of Days to Update: 42 Source: Department of Environmental Health Telephone: 951-358-5055 Last EDR Contact: 06/18/2018 Next Scheduled EDR Contact: 10/01/2018 Data Release Frequency: Quarterly

UST RIVERSIDE: Underground Storage Tank Tank List Underground storage tank sites located in Riverside county.

Date of Government Version: 04/05/2018 Date Data Arrived at EDR: 04/10/2018 Date Made Active in Reports: 05/04/2018 Number of Days to Update: 24

Source: Department of Environmental Health Telephone: 951-358-5055 Last EDR Contact: 06/18/2018 Next Scheduled EDR Contact: 10/01/2018 Data Release Frequency: Quarterly

SACRAMENTO COUNTY:

CS SACRAMENTO: Toxic Site Clean-Up List

List of sites where unauthorized releases of potentially hazardous materials have occurred.

Date of Government Version: 05/07/2018	Source: Sacramento County Environmental Management
Date Data Arrived at EDR: 07/03/2018	Telephone: 916-875-8406
Date Made Active in Reports: 08/13/2018	Last EDR Contact: 07/03/2018
Number of Days to Update: 41	Next Scheduled EDR Contact: 10/15/2018
	Data Release Frequency: Quarterly

ML SACRAMENTO: Master Hazardous Materials Facility List

Any business that has hazardous materials on site - hazardous material storage sites, underground storage tanks, waste generators.

Date of Government Version: 05/14/2018 Date Data Arrived at EDR: 07/03/2018 Date Made Active in Reports: 08/13/2018 Number of Days to Update: 41 Source: Sacramento County Environmental Management Telephone: 916-875-8406 Last EDR Contact: 07/03/2018 Next Scheduled EDR Contact: 10/15/2018 Data Release Frequency: Quarterly

SAN BENITO COUNTY:

CUPA SAN BENITO: CUPA Facility List Cupa facility list

Date of Government Version: 08/07/2018 Date Data Arrived at EDR: 08/09/2018 Date Made Active in Reports: 09/05/2018 Number of Days to Update: 27 Source: San Benito County Environmental Health Telephone: N/A Last EDR Contact: 08/01/2018 Next Scheduled EDR Contact: 11/19/2018 Data Release Frequency: Varies

SAN BERNARDINO COUNTY:

PERMITS SAN BERNARDINO: Hazardous Material Permits

This listing includes underground storage tanks, medical waste handlers/generators, hazardous materials handlers, hazardous waste generators, and waste oil generators/handlers.

Date of Government Version: 07/27/2018 Date Data Arrived at EDR: 07/31/2018 Date Made Active in Reports: 09/10/2018 Number of Days to Update: 41 Source: San Bernardino County Fire Department Hazardous Materials Division Telephone: 909-387-3041 Last EDR Contact: 07/24/2018 Next Scheduled EDR Contact: 11/19/2018 Data Release Frequency: Quarterly

SAN DIEGO COUNTY:

HMMD SAN DIEGO: Hazardous Materials Management Division Database

The database includes: HE58 - This report contains the business name, site address, business phone number, establishment 'H' permit number, type of permit, and the business status. HE17 - In addition to providing the same information provided in the HE58 listing, HE17 provides inspection dates, violations received by the establishment, hazardous waste generated, the quantity, method of storage, treatment/disposal of waste and the hauler, and information on underground storage tanks. Unauthorized Release List - Includes a summary of environmental contamination cases in San Diego County (underground tank cases, non-tank cases, groundwater contamination, and soil contamination are included.)

Date of Government Version: 06/04/2018 Date Data Arrived at EDR: 06/06/2018 Date Made Active in Reports: 07/17/2018 Number of Days to Update: 41 Source: Hazardous Materials Management Division Telephone: 619-338-2268 Last EDR Contact: 09/06/2018 Next Scheduled EDR Contact: 12/17/2018 Data Release Frequency: Quarterly

LF SAN DIEGO: Solid Waste Facilities

San Diego County Solid Waste Facilities.

Date of Government Version: 04/18/2018 Date Data Arrived at EDR: 04/24/2018 Date Made Active in Reports: 06/19/2018 Number of Days to Update: 56 Source: Department of Health Services Telephone: 619-338-2209 Last EDR Contact: 07/17/2018 Next Scheduled EDR Contact: 11/05/2018 Data Release Frequency: Varies

SAN DIEGO CO LOP: Local Oversight Program Listing

A listing of all LOP release sites that are or were under the County of San Diego's jurisdiction. Included are closed or transferred cases, open cases, and cases that did not have a case type indicated. The cases without a case type are mostly complaints; however, some of them could be LOP cases.

Date of Government Version: 07/17/2018 Date Data Arrived at EDR: 07/24/2018 Date Made Active in Reports: 08/24/2018 Number of Days to Update: 31 Source: Department of Environmental Health Telephone: 858-505-6874 Last EDR Contact: 07/17/2018 Next Scheduled EDR Contact: 11/05/2018 Data Release Frequency: Varies

SAN DIEGO CO. SAM: Environmental Case Listing

The listing contains all underground tank release cases and projects pertaining to properties contaminated with hazardous substances that are actively under review by the Site Assessment and Mitigation Program.

Date of Government Version: 03/23/2010 Date Data Arrived at EDR: 06/15/2010 Date Made Active in Reports: 07/09/2010 Number of Days to Update: 24 Source: San Diego County Department of Environmental Health Telephone: 619-338-2371 Last EDR Contact: 08/29/2018 Next Scheduled EDR Contact: 12/17/2018 Data Release Frequency: No Update Planned

SAN FRANCISCO COUNTY:

LUST SAN FRANCISCO: Local Oversite Facilities

A listing of leaking underground storage tank sites located in San Francisco county.

Date of Government Version: 09/19/2008Source: Department Of Public Health San Francisco CountyDate Data Arrived at EDR: 09/19/2008Telephone: 415-252-3920Date Made Active in Reports: 09/29/2008Last EDR Contact: 08/01/2018Number of Days to Update: 10Next Scheduled EDR Contact: 11/19/2018Data Release Frequency: Quarterly

UST SAN FRANCISCO: Underground Storage Tank Information

Underground storage tank sites located in San Francisco county.

Date of Government Version: 06/07/2018	Source: Department of Public Health
Date Data Arrived at EDR: 06/12/2018	Telephone: 415-252-3920
Date Made Active in Reports: 07/10/2018	Last EDR Contact: 08/01/2018
Number of Days to Update: 28	Next Scheduled EDR Contact: 11/19/2018
· ·	Data Release Frequency: Quarterly

SAN JOAQUIN COUNTY:

UST SAN JOAQUIN: San Joaquin Co. UST

A listing of underground storage tank locations in San Joaquin county.

Date of Government Version: 06/22/2018	Source: Environmental Health Department
Date Data Arrived at EDR: 06/26/2018	Telephone: N/A
Date Made Active in Reports: 07/11/2018	Last EDR Contact: 06/14/2018
Number of Days to Update: 15	Next Scheduled EDR Contact: 10/01/2018
	Data Release Frequency: Semi-Annually

SAN LUIS OBISPO COUNTY:

CUPA SAN LUIS OBISPO: CUPA Facility List Cupa Facility List.

> Date of Government Version: 08/20/2018 Date Data Arrived at EDR: 08/21/2018 Date Made Active in Reports: 09/07/2018 Number of Days to Update: 17

Source: San Luis Obispo County Public Health Department Telephone: 805-781-5596 Last EDR Contact: 08/17/2018 Next Scheduled EDR Contact: 12/03/2018 Data Release Frequency: Varies

SAN MATEO COUNTY:

BI SAN MATEO: Business Inventory

List includes Hazardous Materials Business Plan, hazardous waste generators, and underground storage tanks.

Date of Government Version: 06/12/2018 Date Data Arrived at EDR: 06/15/2018 Date Made Active in Reports: 08/06/2018 Number of Days to Update: 52 Source: San Mateo County Environmental Health Services Division Telephone: 650-363-1921 Last EDR Contact: 09/10/2018 Next Scheduled EDR Contact: 12/24/2018 Data Release Frequency: Annually

LUST SAN MATEO: Fuel Leak List

A listing of leaking underground storage tank sites located in San Mateo county.

Date of Government Version: 06/12/2018	Source: San Mateo County Environmental Health Services Division
Date Data Arrived at EDR: 06/15/2018	Telephone: 650-363-1921
Date Made Active in Reports: 08/13/2018	Last EDR Contact: 09/10/2018
Number of Days to Update: 59	Next Scheduled EDR Contact: 12/24/2018
	Data Release Frequency: Semi-Annually

SANTA BARBARA COUNTY:

CUPA SANTA BARBARA: CUPA Facility Listing CUPA Program Listing from the Environmental Health Services division.

Date of Government Version: 09/08/2011 Date Data Arrived at EDR: 09/09/2011	Source: Santa Barbara County Public Health Department Telephone: 805-686-8167
Date Made Active in Reports: 10/07/2011	Last EDR Contact: 08/17/2018
Number of Days to Update: 28	Next Scheduled EDR Contact: 12/03/2018
	Data Release Frequency: Varies

SANTA CLARA COUNTY:

CUPA SANTA CLARA: Cupa Facility List Cupa facility list

> Date of Government Version: 08/17/2018 Date Data Arrived at EDR: 08/22/2018 Date Made Active in Reports: 09/07/2018 Number of Days to Update: 16

Source: Department of Environmental Health Telephone: 408-918-1973 Last EDR Contact: 08/17/2018 Next Scheduled EDR Contact: 12/03/2018 Data Release Frequency: Varies

HIST LUST SANTA CLARA: HIST LUST - Fuel Leak Site Activity Report

A listing of open and closed leaking underground storage tanks. This listing is no longer updated by the county. Leaking underground storage tanks are now handled by the Department of Environmental Health.

Date of Government Version: 03/29/2005	Source: Santa Clara Valley Water District
Date Data Arrived at EDR: 03/30/2005	Telephone: 408-265-2600
Date Made Active in Reports: 04/21/2005	Last EDR Contact: 03/23/2009
Number of Days to Update: 22	Next Scheduled EDR Contact: 06/22/2009
	Data Release Frequency: No Update Planned

LUST SANTA CLARA: LOP Listing

A listing of leaking underground storage tanks located in Santa Clara county.

Date of Government Version: 03/03/2014	Source: Department of Environmental Health
Date Data Arrived at EDR: 03/05/2014	Telephone: 408-918-3417
Date Made Active in Reports: 03/18/2014	Last EDR Contact: 08/24/2018
Number of Days to Update: 13	Next Scheduled EDR Contact: 12/10/2018
	Data Release Frequency: Annually

SAN JOSE HAZMAT: Hazardous Material Facilities

Hazardous material facilities, including underground storage tank sites.

Date of Government Version: 08/01/2018 Date Data Arrived at EDR: 08/06/2018 Date Made Active in Reports: 09/11/2018 Number of Days to Update: 36 Source: City of San Jose Fire Department Telephone: 408-535-7694 Last EDR Contact: 08/01/2018 Next Scheduled EDR Contact: 11/19/2018 Data Release Frequency: Annually

SANTA CRUZ COUNTY:

CUPA SANTA CRUZ: CUPA Facility List CUPA facility listing.

> Date of Government Version: 01/21/2017 Date Data Arrived at EDR: 02/22/2017 Date Made Active in Reports: 05/23/2017 Number of Days to Update: 90

Source: Santa Cruz County Environmental Health Telephone: 831-464-2761 Last EDR Contact: 08/17/2018 Next Scheduled EDR Contact: 12/03/2018 Data Release Frequency: Varies

SHASTA COUNTY:

CUPA SHASTA: CUPA Facility List Cupa Facility List.

> Date of Government Version: 06/15/2017 Date Data Arrived at EDR: 06/19/2017 Date Made Active in Reports: 08/09/2017 Number of Days to Update: 51

Source: Shasta County Department of Resource Management Telephone: 530-225-5789 Last EDR Contact: 08/17/2018 Next Scheduled EDR Contact: 12/03/2018 Data Release Frequency: Varies

SOLANO COUNTY:

LUST SOLANO: Leaking Underground Storage Tanks A listing of leaking underground storage tank sites located in Solano county.

Date of Government Version: 06/04/2018 Date Data Arrived at EDR: 06/08/2018 Date Made Active in Reports: 07/18/2018 Number of Days to Update: 40 Source: Solano County Department of Environmental Management Telephone: 707-784-6770 Last EDR Contact: 08/29/2018 Next Scheduled EDR Contact: 12/17/2018 Data Release Frequency: Quarterly

UST SOLANO: Underground Storage Tanks Underground storage tank sites located in Solano county.

Date of Government Version: 06/04/2018 Date Data Arrived at EDR: 06/12/2018 Date Made Active in Reports: 07/12/2018 Number of Days to Update: 30

Source: Solano County Department of Environmental Management Telephone: 707-784-6770 Last EDR Contact: 08/29/2018 Next Scheduled EDR Contact: 12/17/2018 Data Release Frequency: Quarterly

SONOMA COUNTY:

CUPA SONOMA: Cupa Facility List Cupa Facility list

> Date of Government Version: 06/19/2018 Date Data Arrived at EDR: 06/26/2018 Date Made Active in Reports: 07/17/2018 Number of Days to Update: 21

Source: County of Sonoma Fire & Emergency Services Department Telephone: 707-565-1174 Last EDR Contact: 06/21/2018 Next Scheduled EDR Contact: 10/08/2018 Data Release Frequency: Varies

LUST SONOMA: Leaking Underground Storage Tank Sites A listing of leaking underground storage tank sites located in Sonoma county.

Date of Government Version: 07/03/2018 Date Data Arrived at EDR: 07/10/2018 Date Made Active in Reports: 08/24/2018 Number of Days to Update: 45

Source: Department of Health Services Telephone: 707-565-6565 Last EDR Contact: 06/21/2018 Next Scheduled EDR Contact: 10/08/2018 Data Release Frequency: Quarterly

STANISLAUS COUNTY:

CUPA STANISLAUS: CUPA Facility List Cupa facility list

> Date of Government Version: 08/14/2018 Date Data Arrived at EDR: 08/16/2018 Date Made Active in Reports: 08/24/2018 Number of Days to Update: 8

Source: Stanislaus County Department of Ennvironmental Protection Telephone: 209-525-6751 Last EDR Contact: 07/16/2018 Next Scheduled EDR Contact: 10/29/2018 Data Release Frequency: Varies

SUTTER COUNTY:

UST SUTTER: Underground Storage Tanks Underground storage tank sites located in Sutter county.

Date of Government Version: 06/04/2018 Date Data Arrived at EDR: 06/08/2018 Date Made Active in Reports: 07/11/2018 Number of Days to Update: 33

Source: Sutter County Department of Agriculture Telephone: 530-822-7500 Last EDR Contact: 08/29/2018 Next Scheduled EDR Contact: 12/17/2018 Data Release Frequency: Semi-Annually

TEHAMA COUNTY:

CUPA TEHAMA: CUPA Facility List Cupa facilities

> Date of Government Version: 07/17/2018 Date Data Arrived at EDR: 08/02/2018 Date Made Active in Reports: 09/07/2018 Number of Days to Update: 36

Source: Tehama County Department of Environmental Health Telephone: 530-527-8020 Last EDR Contact: 08/01/2018 Next Scheduled EDR Contact: 11/19/2018 Data Release Frequency: Varies

TRINITY COUNTY:

CUPA TRINITY: CUPA Facility List Cupa facility list

> Date of Government Version: 07/17/2018 Date Data Arrived at EDR: 07/24/2018 Date Made Active in Reports: 09/07/2018 Number of Days to Update: 45

Source: Department of Toxic Substances Control Telephone: 760-352-0381 Last EDR Contact: 07/17/2018 Next Scheduled EDR Contact: 11/05/2018 Data Release Frequency: Varies

TULARE COUNTY:

CUPA TULARE: CUPA Facility List Cupa program facilities

Date of Government Version: 03/19/2018 Date Data Arrived at EDR: 03/22/2018 Date Made Active in Reports: 04/17/2018 Number of Days to Update: 26 Source: Tulare County Environmental Health Services Division Telephone: 559-624-7400 Last EDR Contact: 08/24/2018 Next Scheduled EDR Contact: 11/19/2018 Data Release Frequency: Varies

TUOLUMNE COUNTY:

CUPA TUOLUMNE: CUPA Facility List Cupa facility list

> Date of Government Version: 04/23/2018 Date Data Arrived at EDR: 04/25/2018 Date Made Active in Reports: 06/25/2018 Number of Days to Update: 61

Source: Divison of Environmental Health Telephone: 209-533-5633 Last EDR Contact: 07/17/2018 Next Scheduled EDR Contact: 11/05/2018 Data Release Frequency: Varies

VENTURA COUNTY:

BWT VENTURA: Business Plan, Hazardous Waste Producers, and Operating Underground Tanks The BWT list indicates by site address whether the Environmental Health Division has Business Plan (B), Waste Producer (W), and/or Underground Tank (T) information.

Date of Government Version: 07/02/2018 Date Data Arrived at EDR: 07/26/2018 Date Made Active in Reports: 09/05/2018 Number of Days to Update: 41 Source: Ventura County Environmental Health Division Telephone: 805-654-2813 Last EDR Contact: 07/23/2018 Next Scheduled EDR Contact: 11/05/2018 Data Release Frequency: Quarterly

LF VENTURA: Inventory of Illegal Abandoned and Inactive Sites Ventura County Inventory of Closed, Illegal Abandoned, and Inactive Sites.

Date of Government Version: 12/01/2011 Date Data Arrived at EDR: 12/01/2011	Source: Environmental Health Division Telephone: 805-654-2813
Date Made Active in Reports: 01/19/2012	Last EDR Contact: 06/27/2018
Number of Days to Update: 49	Next Scheduled EDR Contact: 10/15/2018
	Data Release Frequency: Annually

LUST VENTURA: Listing of Underground Tank Cleanup Sites Ventura County Underground Storage Tank Cleanup Sites (LUST).

Date of Government Version: 05/29/2008	Source: Environmental Health Division
Date Data Arrived at EDR: 06/24/2008	Telephone: 805-654-2813
Date Made Active in Reports: 07/31/2008	Last EDR Contact: 08/07/2018
Number of Days to Update: 37	Next Scheduled EDR Contact: 11/26/2018 Data Release Frequency: Quarterly

MED WASTE VENTURA: Medical Waste Program List

To protect public health and safety and the environment from potential exposure to disease causing agents, the Environmental Health Division Medical Waste Program regulates the generation, handling, storage, treatment and disposal of medical waste throughout the County.

Date of Government Version: 07/02/2018	Source: Ventura County Resource Management Agency
Date Data Arrived at EDR: 07/26/2018	Telephone: 805-654-2813
Date Made Active in Reports: 08/24/2018	Last EDR Contact: 07/23/2018
Number of Days to Update: 29	Next Scheduled EDR Contact: 11/05/2018
	Data Release Frequency: Quarterly

UST VENTURA: Underground Tank Closed Sites List

Ventura County Operating Underground Storage Tank Sites (UST)/Underground Tank Closed Sites List.

Date of Government Version: 04/26/2018 Date Data Arrived at EDR: 06/13/2018 Date Made Active in Reports: 07/11/2018 Number of Days to Update: 28 Source: Environmental Health Division Telephone: 805-654-2813 Last EDR Contact: 06/13/2018 Next Scheduled EDR Contact: 09/24/2018 Data Release Frequency: Quarterly

YOLO COUNTY:

UST YOLO: Underground Storage Tank Comprehensive Facility Report Underground storage tank sites located in Yolo county.

Date of Government Version: 06/20/2018 Date Data Arrived at EDR: 07/03/2018 Date Made Active in Reports: 07/12/2018 Number of Days to Update: 9 Source: Yolo County Department of Health Telephone: 530-666-8646 Last EDR Contact: 06/27/2018 Next Scheduled EDR Contact: 10/15/2018 Data Release Frequency: Annually

YUBA COUNTY:

CUPA YUBA: CUPA Facility List CUPA facility listing for Yuba County.

> Date of Government Version: 05/10/2018 Date Data Arrived at EDR: 05/15/2018 Date Made Active in Reports: 06/15/2018 Number of Days to Update: 31

Source: Yuba County Environmental Health Department Telephone: 530-749-7523 Last EDR Contact: 08/07/2018 Next Scheduled EDR Contact: 11/12/2018 Data Release Frequency: Varies

OTHER DATABASE(S)

Depending on the geographic area covered by this report, the data provided in these specialty databases may or may not be complete. For example, the existence of wetlands information data in a specific report does not mean that all wetlands in the area covered by the report are included. Moreover, the absence of any reported wetlands information does not necessarily mean that wetlands do not exist in the area covered by the report.

CT MANIFEST: Hazardous Waste Manifest Data

Facility and manifest data. Manifest is a document that lists and tracks hazardous waste from the generator through transporters to a tsd facility.

Date of Government Version: 08/10/2018	So
Date Data Arrived at EDR: 08/10/2018	Te
Date Made Active in Reports: 09/10/2018	La
Number of Days to Update: 31	N

NJ MANIFEST: Manifest Information

Hazardous waste manifest information.

Date of Government Version: 12/31/2017 Date Data Arrived at EDR: 07/13/2018 Date Made Active in Reports: 08/01/2018 Number of Days to Update: 19 Source: Department of Energy & Environmental Protection Telephone: 860-424-3375 Last EDR Contact: 08/09/2018 Next Scheduled EDR Contact: 11/26/2018 Data Release Frequency: No Update Planned

Source: Department of Environmental Protection Telephone: N/A Last EDR Contact: 07/13/2018 Next Scheduled EDR Contact: 10/22/2018 Data Release Frequency: Annually

NY MANIFEST: Facility and Manifest Data

Manifest is a document that lists and tracks hazardous waste from the generator through transporters to a TSD facility.

Date of Government Version: 07/01/2018 Date Data Arrived at EDR: 08/01/2018 Date Made Active in Reports: 08/31/2018 Number of Days to Update: 30

PA MANIFEST: Manifest Information Hazardous waste manifest information.

> Date of Government Version: 12/31/2016 Date Data Arrived at EDR: 07/25/2017 Date Made Active in Reports: 09/25/2017 Number of Days to Update: 62

RI MANIFEST: Manifest information Hazardous waste manifest information

> Date of Government Version: 12/31/2017 Date Data Arrived at EDR: 02/23/2018 Date Made Active in Reports: 04/09/2018 Number of Days to Update: 45

WI MANIFEST: Manifest Information Hazardous waste manifest information.

> Date of Government Version: 12/31/2017 Date Data Arrived at EDR: 06/15/2018 Date Made Active in Reports: 07/09/2018 Number of Days to Update: 24

Source: Department of Environmental Conservation Telephone: 518-402-8651 Last EDR Contact: 08/01/2018 Next Scheduled EDR Contact: 11/12/2018 Data Release Frequency: Quarterly

Source: Department of Environmental Protection Telephone: 717-783-8990 Last EDR Contact: 07/12/2018 Next Scheduled EDR Contact: 10/29/2018 Data Release Frequency: Annually

Source: Department of Environmental Management Telephone: 401-222-2797 Last EDR Contact: 08/21/2018 Next Scheduled EDR Contact: 12/03/2018 Data Release Frequency: Annually

Source: Department of Natural Resources Telephone: N/A Last EDR Contact: 09/06/2018 Next Scheduled EDR Contact: 12/24/2018 Data Release Frequency: Annually

Oil/Gas Pipelines

Source: PennWell Corporation

Petroleum Bundle (Crude Oil, Refined Products, Petrochemicals, Gas Liquids (LPG/NGL), and Specialty Gases (Miscellaneous)) N = Natural Gas Bundle (Natural Gas, Gas Liquids (LPG/NGL), and Specialty Gases (Miscellaneous)). This map includes information copyrighted by PennWell Corporation. This information is provided on a best effort basis and PennWell Corporation does not guarantee its accuracy nor warrant its fitness for any particular purpose. Such information has been reprinted with the permission of PennWell.

Electric Power Transmission Line Data

Source: PennWell Corporation

This map includes information copyrighted by PennWell Corporation. This information is provided on a best effort basis and PennWell Corporation does not guarantee its accuracy nor warrant its fitness for any particular purpose. Such information has been reprinted with the permission of PennWell.

Sensitive Receptors: There are individuals deemed sensitive receptors due to their fragile immune systems and special sensitivity to environmental discharges. These sensitive receptors typically include the elderly, the sick, and children. While the location of all sensitive receptors cannot be determined, EDR indicates those buildings and facilities - schools, daycares, hospitals, medical centers, and nursing homes - where individuals who are sensitive receptors are likely to be located.

AHA Hospitals:

Source: American Hospital Association, Inc.

Telephone: 312-280-5991

The database includes a listing of hospitals based on the American Hospital Association's annual survey of hospitals.

Medical Centers: Provider of Services Listing

Source: Centers for Medicare & Medicaid Services

Telephone: 410-786-3000

A listing of hospitals with Medicare provider number, produced by Centers of Medicare & Medicaid Services,

a federal agency within the U.S. Department of Health and Human Services.

Nursing Homes Source: National Institutes of Health Telephone: 301-594-6248 Information on Medicare and Medicaid certified nursing homes in the United States. **Public Schools** Source: National Center for Education Statistics Telephone: 202-502-7300 The National Center for Education Statistics' primary database on elementary and secondary public education in the United States. It is a comprehensive, annual, national statistical database of all public elementary and secondary schools and school districts, which contains data that are comparable across all states. **Private Schools** Source: National Center for Education Statistics Telephone: 202-502-7300 The National Center for Education Statistics' primary database on private school locations in the United States. **Daycare Centers: Licensed Facilities** Source: Department of Social Services Telephone: 916-657-4041

Flood Zone Data: This data was obtained from the Federal Emergency Management Agency (FEMA). It depicts 100-year and 500-year flood zones as defined by FEMA. It includes the National Flood Hazard Layer (NFHL) which incorporates Flood Insurance Rate Map (FIRM) data and Q3 data from FEMA in areas not covered by NFHL.

Source: FEMA Telephone: 877-336-2627 Date of Government Version: 2003, 2015

NWI: National Wetlands Inventory. This data, available in select counties across the country, was obtained by EDR in 2002, 2005 and 2010 from the U.S. Fish and Wildlife Service.

State Wetlands Data: Wetland Inventory Source: Department of Fish and Wildlife Telephone: 916-445-0411

Current USGS 7.5 Minute Topographic Map Source: U.S. Geological Survey

STREET AND ADDRESS INFORMATION

© 2015 TomTom North America, Inc. All rights reserved. This material is proprietary and the subject of copyright protection and other intellectual property rights owned by or licensed to Tele Atlas North America, Inc. The use of this material is subject to the terms of a license agreement. You will be held liable for any unauthorized copying or disclosure of this material.

GEOCHECK ®- PHYSICAL SETTING SOURCE ADDENDUM

TARGET PROPERTY ADDRESS

3584 BULLOCK LANE 3584 BULLOCK LANE SAN LUIS OBISPO, CA 93401

TARGET PROPERTY COORDINATES

Latitude (North):	35.256855 - 35° 15' 24.68''
Longitude (West):	120.638497 - 120° 38' 18.59''
Universal Tranverse Mercator:	Zone 10
UTM X (Meters):	714841.0
UTM Y (Meters):	3903886.2
Elevation:	224 ft. above sea level

USGS TOPOGRAPHIC MAP

Target Property Map:	5629228 SAN LUIS OBISPO, CA
Version Date:	2012
Northeast Map:	5629210 LOPEZ MOUNTAIN, CA
Version Date:	2012
Southeast Map:	5629194 ARROYO GRANDE NE, CA
Version Date:	2012
Southwest Map:	5620046 PISMO BEACH, CA
Version Date:	2012

EDR's GeoCheck Physical Setting Source Addendum is provided to assist the environmental professional in forming an opinion about the impact of potential contaminant migration.

Assessment of the impact of contaminant migration generally has two principle investigative components:

- 1. Groundwater flow direction, and
- 2. Groundwater flow velocity.

Groundwater flow direction may be impacted by surface topography, hydrology, hydrogeology, characteristics of the soil, and nearby wells. Groundwater flow velocity is generally impacted by the nature of the geologic strata.

GROUNDWATER FLOW DIRECTION INFORMATION

Groundwater flow direction for a particular site is best determined by a qualified environmental professional using site-specific well data. If such data is not reasonably ascertainable, it may be necessary to rely on other sources of information, such as surface topographic information, hydrologic information, hydrogeologic data collected on nearby properties, and regional groundwater flow information (from deep aquifers).

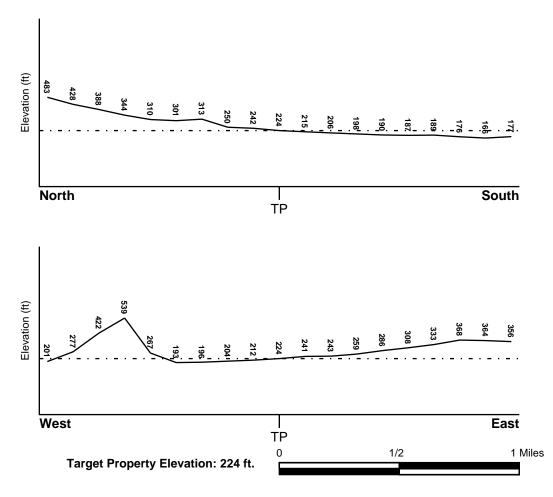
TOPOGRAPHIC INFORMATION

Surface topography may be indicative of the direction of surficial groundwater flow. This information can be used to assist the environmental professional in forming an opinion about the impact of nearby contaminated properties or, should contamination exist on the target property, what downgradient sites might be impacted.

TARGET PROPERTY TOPOGRAPHY

General Topographic Gradient: General SW

SURROUNDING TOPOGRAPHY: ELEVATION PROFILES



Source: Topography has been determined from the USGS 7.5' Digital Elevation Model and should be evaluated on a relative (not an absolute) basis. Relative elevation information between sites of close proximity should be field verified.

HYDROLOGIC INFORMATION

Surface water can act as a hydrologic barrier to groundwater flow. Such hydrologic information can be used to assist the environmental professional in forming an opinion about the impact of nearby contaminated properties or, should contamination exist on the target property, what downgradient sites might be impacted.

Refer to the Physical Setting Source Map following this summary for hydrologic information (major waterways and bodies of water).

FEMA FLOOD ZONE

Flo	ood Plain Panel at Target Property	FEMA Source Type
06	079C1069G	FEMA FIRM Flood data
Ac	ditional Panels in search area:	FEMA Source Type
06	079C1100G 079C1332G 079C1355G	FEMA FIRM Flood data FEMA FIRM Flood data FEMA FIRM Flood data
	<u>NI Quad at Target Property</u> AN LUIS OBISPO	NWI Electronic <u>Data Coverage</u> YES - refer to the Overview Map and Detail Map

HYDROGEOLOGIC INFORMATION

Hydrogeologic information obtained by installation of wells on a specific site can often be an indicator of groundwater flow direction in the immediate area. Such hydrogeologic information can be used to assist the environmental professional in forming an opinion about the impact of nearby contaminated properties or, should contamination exist on the target property, what downgradient sites might be impacted.

Site-Specific Hydrogeological Data*:			
Search Radius:	1.25 miles		
Status:	Not found		

AQUIFLOW®

Search Radius: 1.000 Mile.

EDR has developed the AQUIFLOW Information System to provide data on the general direction of groundwater flow at specific points. EDR has reviewed reports submitted by environmental professionals to regulatory authorities at select sites and has extracted the date of the report, groundwater flow direction as determined hydrogeologically, and the depth to water table.

	LOCATION	GENERAL DIRECTION
MAP ID	FROM TP	GROUNDWATER FLOW
1	1/4 - 1/2 Mile West	SW
3	1/2 - 1 Mile NW	S
7	1/2 - 1 Mile WNW	SE S
8	1/2 - 1 Mile NW	SW
9	1/2 - 1 Mile NW	Ν
1G	1/2 - 1 Mile NW	Ν

	LOCATION	GENERAL DIRECTION
MAP ID	FROM TP	GROUNDWATER FLOW
2G	1/2 - 1 Mile NW	SW
3G	1/2 - 1 Mile WNW	SE S
4G	1/2 - 1 Mile NW	S
5G	1/4 - 1/2 Mile West	SW

For additional site information, refer to Physical Setting Source Map Findings.

GROUNDWATER FLOW VELOCITY INFORMATION

Groundwater flow velocity information for a particular site is best determined by a qualified environmental professional using site specific geologic and soil strata data. If such data are not reasonably ascertainable, it may be necessary to rely on other sources of information, including geologic age identification, rock stratigraphic unit and soil characteristics data collected on nearby properties and regional soil information. In general, contaminant plumes move more quickly through sandy-gravelly types of soils than silty-clayey types of soils.

GEOLOGIC INFORMATION IN GENERAL AREA OF TARGET PROPERTY

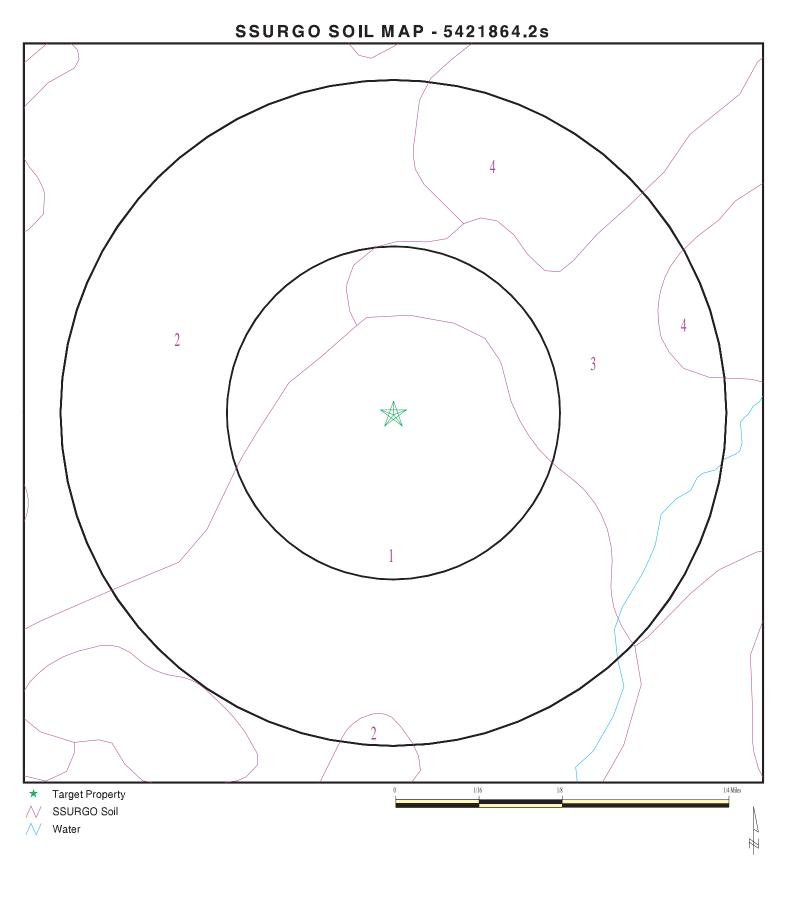
Geologic information can be used by the environmental professional in forming an opinion about the relative speed at which contaminant migration may be occurring.

ROCK STRATIGRAPHIC UNIT

GEOLOGIC AGE IDENTIFICATION

Era:	Mesozoic	Category:	Eugeosynclinal Deposits
System:	Cretaceous		
Series:	Upper Mesozoic		
Code:	uMze(decoded above as Era, System & Se	eries)	

Geologic Age and Rock Stratigraphic Unit Source: P.G. Schruben, R.E. Arndt and W.J. Bawiec, Geology of the Conterminous U.S. at 1:2,500,000 Scale - a digital representation of the 1974 P.B. King and H.M. Beikman Map, USGS Digital Data Series DDS - 11 (1994).



SITE NAME:	3584 Bullock Lane
ADDRESS:	3584 Bullock Lane
	San Luis Obispo CA 93401
LAT/LONG:	35.256855 / 120.638497

DOMINANT SOIL COMPOSITION IN GENERAL AREA OF TARGET PROPERTY

The U.S. Department of Agriculture's (USDA) Soil Conservation Service (SCS) leads the National Cooperative Soil Survey (NCSS) and is responsible for collecting, storing, maintaining and distributing soil survey information for privately owned lands in the United States. A soil map in a soil survey is a representation of soil patterns in a landscape. The following information is based on Soil Conservation Service SSURGO data.

Soil Map ID: 1	
Soil Component Name:	Cropley
Soil Surface Texture:	clay
Hydrologic Group:	Class D - Very slow infiltration rates. Soils are clayey, have a high water table, or are shallow to an impervious layer.
Soil Drainage Class:	Moderately well drained
Hydric Status: Partially hydric	
Corrosion Potential - Uncoated Steel:	High
Depth to Bedrock Min:	> 0 inches
Depth to Watertable Min:	> 0 inches

	Soil Layer Information						
	Boundary			Classi	fication	Saturated hydraulic	
Layer	Upper	Lower	Soil Texture Class	AASHTO Group	Unified Soil	conductivity Soil Reaction micro m/sec (pH)	
1	0 inches	35 inches	clay	Silt-Clay Materials (more than 35 pct. passing No. 200), Clayey Soils.	FINE-GRAINED SOILS, Silts and Clays (liquid limit 50% or more), Fat Clay.	Max: 1.4 Min: 0.42	Max: 8.4 Min: 6.6
2	35 inches	59 inches	silty clay loam	Silt-Clay Materials (more than 35 pct. passing No. 200), Clayey Soils.	FINE-GRAINED SOILS, Silts and Clays (liquid limit 50% or more), Fat Clay.	Max: 1.4 Min: 0.42	Max: 8.4 Min: 6.6

Soil Map ID: 2	
Soil Component Name:	Concepcion
Soil Surface Texture:	loam
Hydrologic Group:	Class D - Very slow infiltration rates. Soils are clayey, have a high water table, or are shallow to an impervious layer.
Soil Drainage Class:	Moderately well drained

Hydric Status: Not hydric

Corrosion Potential - Uncoated Steel: High

Depth to Bedrock Min: > 0 inches

Depth to Watertable Min: > 0 inches

	Soil Layer Information						
	Boundary	Classi	Classification				
Layer	Upper	Lower	Soil Texture Class	AASHTO Group	Unified Soil	hydraulic conductivity micro m/sec	Soil Reaction (pH)
1	0 inches	18 inches	loam	Silt-Clay Materials (more than 35 pct. passing No. 200), Silty Soils.	FINE-GRAINED SOILS, Silts and Clays (liquid limit less than 50%), Lean Clay	Max: 1.4 Min: 0.42	Max: 8.4 Min: 6.6
2	18 inches	46 inches	clay	Silt-Clay Materials (more than 35 pct. passing No. 200), Silty Soils.	FINE-GRAINED SOILS, Silts and Clays (liquid limit less than 50%), Lean Clay	Max: 1.4 Min: 0.42	Max: 8.4 Min: 6.6
3	46 inches	62 inches	sandy clay loam	Silt-Clay Materials (more than 35 pct. passing No. 200), Silty Soils.	FINE-GRAINED SOILS, Silts and Clays (liquid limit less than 50%), Lean Clay	Max: 1.4 Min: 0.42	Max: 8.4 Min: 6.6

Soil Map ID: 3	
Soil Component Name:	Cropley
Soil Surface Texture:	clay
Hydrologic Group:	Class D - Very slow infiltration rates. Soils are clayey, have a high water table, or are shallow to an impervious layer.
Soil Drainage Class:	Moderately well drained
Hydric Status: Not hydric	
Corrosion Potential - Uncoated Steel:	High
Depth to Bedrock Min:	> 0 inches
Depth to Watertable Min:	> 0 inches

	Soil Layer Information						
	Βοι	indary		Classi	fication	Saturated hydraulic	
Layer	Upper	Lower	Soil Texture Class	AASHTO Group	Unified Soil	conductivity micro m/sec	
1	0 inches	35 inches	clay	Silt-Clay Materials (more than 35 pct. passing No. 200), Clayey Soils.	FINE-GRAINED SOILS, Silts and Clays (liquid limit 50% or more), Fat Clay.	Max: 1.4 Min: 0.42	Max: 8.4 Min: 6.6
2	35 inches	59 inches	silty clay loam	Silt-Clay Materials (more than 35 pct. passing No. 200), Clayey Soils.	FINE-GRAINED SOILS, Silts and Clays (liquid limit 50% or more), Fat Clay.	Max: 1.4 Min: 0.42	Max: 8.4 Min: 6.6

Soil Map ID: 4	
Soil Component Name:	Los Osos
Soil Surface Texture:	loam
Hydrologic Group:	Class C - Slow infiltration rates. Soils with layers impeding downward movement of water, or soils with moderately fine or fine textures.
Soil Drainage Class:	Well drained
Hydric Status: Not hydric	
Corrosion Potential - Uncoated Steel:	High
Depth to Bedrock Min:	> 0 inches
Depth to Watertable Min:	> 0 inches

Soil Layer Information							
	Βοι	undary	Soil Texture Class	Classification		Saturated hydraulic	
Layer	Upper	Lower		AASHTO Group	Unified Soil		Soil Reaction (pH)
1	0 inches	14 inches	loam	Silt-Clay Materials (more than 35 pct. passing No. 200), Silty Soils.	Not reported	Max: 0 Min: 0	Max: Min:

	Soil Layer Information						
	Boundary	Classi	Classification				
Layer	Upper	Lower	Soil Texture Class	AASHTO Group	Unified Soil	hydraulic conductivity micro m/sec	Soil Reaction (pH)
2	14 inches	31 inches	clay	Silt-Clay Materials (more than 35 pct. passing No. 200), Silty Soils.	Not reported	Max: 0 Min: 0	Max: Min:
3	31 inches	38 inches	sandy loam	Silt-Clay Materials (more than 35 pct. passing No. 200), Silty Soils.	Not reported	Max: 0 Min: 0	Max: Min:
4	38 inches	42 inches	weathered bedrock	Silt-Clay Materials (more than 35 pct. passing No. 200), Silty Soils.	Not reported	Max: 0 Min: 0	Max: Min:

LOCAL / REGIONAL WATER AGENCY RECORDS

EDR Local/Regional Water Agency records provide water well information to assist the environmental professional in assessing sources that may impact ground water flow direction, and in forming an opinion about the impact of contaminant migration on nearby drinking water wells.

WELL SEARCH DISTANCE INFORMATION

DATABASE	SEARCH DISTANCE (miles)
Federal USGS	1.000
Federal FRDS PWS	Nearest PWS within 0.001 miles
State Database	1.000

FEDERAL USGS WELL INFORMATION

		LOCATION
MAP ID	WELL ID	FROM TP
No Wells Found		

FEDERAL FRDS PUBLIC WATER SUPPLY SYSTEM INFORMATION

MAP	ID
-----	----

WELL ID

LOCATION FROM TP

FEDERAL FRDS PUBLIC WATER SUPPLY SYSTEM INFORMATION

		LOCATION
MAP ID	WELL ID	FROM TP
No PWS System Found		

Note: PWS System location is not always the same as well location.

WELL ID

17800

17807

17825

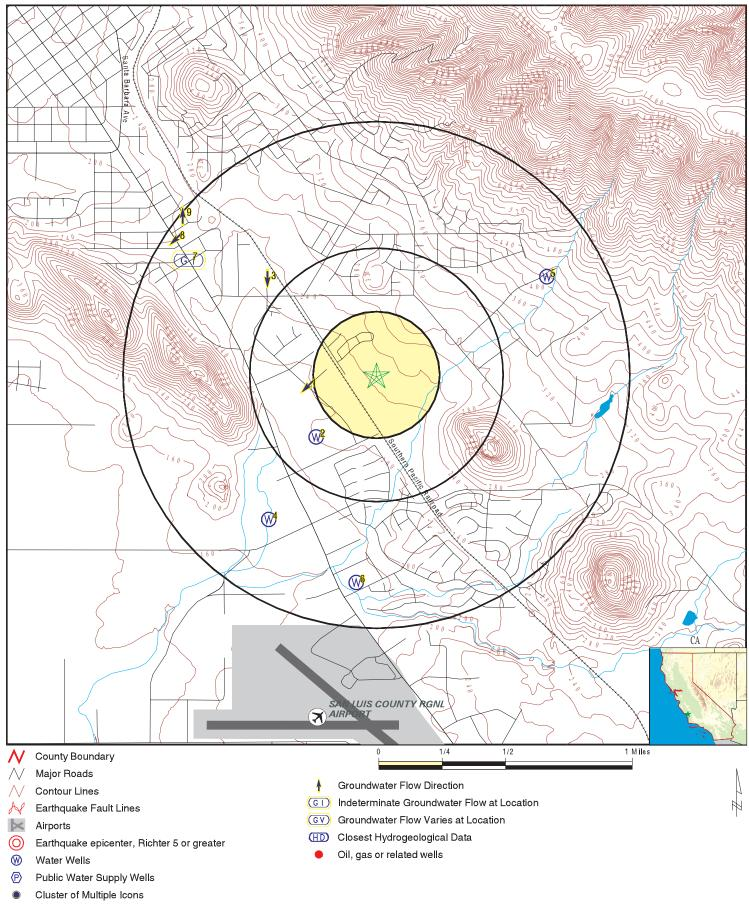
17809

STATE DATABASE WELL INFORMATION

MAP ID	
2	
4	
5	
6	

LOCATION FROM TP 1/4 - 1/2 Mile SW 1/2 - 1 Mile SW 1/2 - 1 Mile ENE 1/2 - 1 Mile South

PHYSICAL SETTING SOURCE MAP - 5421864.2s



ADDRESS:	3584 Bullock Lane 3584 Bullock Lane San Luis Obispo CA 93401 35.256855 / 120.638497	CONTACT: INQUIRY #:	Haro Environmental, Inc. Elliot Haro 5421864.2s September 12, 2018 12:48 pm
		Company	

Map ID Direction Distance					
Elevation				Database	EDR ID Number
1 West 1/4 - 1/2 Mile Lower	Site ID: Groundwater Flow: Shallow Water Depth: Deep Water Depth: Average Water Depth: Date:	Not Reported SW 3.48 12.99 Not Reported 2/14/96		AQUIFLOW	5517
2 SW 1/4 - 1/2 Mile Lower				CA WELLS	17800
Seq: Frds no: District: System no: Source nam: Latitude: Precision: Comment 1: Comment 2: Comment 3: Comment 4: Comment 6:	351512.0 3 FROM TANK FA TO INDUSTRIA CAL. COOPERA	L WAY. TURN RIGHT A	Prim sta c: County: User id: Water type: Station ty: Longitude: Status: NORTHERLY ON HWY ND PROCEED 790' TO CEED 300' TO SOUTH V Comment 5: Comment 7:	1203830.0 AR 227	NT/MUN/INTAKE
System no: Hqname: City: Zip: Pop serv: Area serve:	4000724 Not Reported Not Reported Not Reported 0 Not Reported		System nam: Address: State: Zip ext: Connection:	CALIFORN Not Reporte Not Reporte Not Reporte 0	ed
3 NW 1/2 - 1 Mile Higher	Site ID: Groundwater Flow: Shallow Water Depth: Deep Water Depth: Average Water Depth: Date:	118 S 4.98 6.66 Not Reported 03/16/1989		AQUIFLOW	5409
4 SW 1/2 - 1 Mile Lower				CA WELLS	17807
Seq: Frds no: District: System no: Source nam: Latitude: Precision: Comment 1: Comment 2: Comment 3: Comment 5: Comment 7:	351455.0 3 WESTERLY ON FARM. SAMPLI		Prim sta c: County: User id: Water type: Station ty: Longitude: Status: 5 MILE FROM HWY 227 CAILER PARK LOCATED 5. Comment 4: Comment 6:	1203842.0 AR & TANK	NT/MUN/INTAKE

System no: Hqname: City: Zip: Pop serv: Area serve:	4000632 Not Reported Not Reported Not Reported 0 Not Reported	System nam: Address: State: Zip ext: Connection:	HIDDEN HILLS MHP Not Reported Not Reported Not Reported 0
5 ENE 1/2 - 1 Mile Higher			CA WELLS 17825
Seq:	17825	Prim sta c:	31S/13E-06C02 M
Seq. Frds no:	4000744001	County:	40
District:	70	User id:	40 40C
	-		G
System no:		Water type:	-
Source nam:	WELL 02 (NEXT TO FENCE)	Station ty:	WELL/AMBNT/MUN/INTAKE
Latitude:	351545.0	Longitude:	1203732.0
Precision:		Status:	AR
Comment 1: Comment 2:	WELL LOCATED 1044 FEET FROM INT TIBERON WAY APPROXIMATELY 200 I		
Comment 3:	SAN LUIS OBISPO 35	Comment 4:	
Comment 5:		Comment 6:	Not Reported
Comment 5:	Not Reported Not Reported	Comment 6.	Not Reported
System no:	4000744	System nam:	AFUERA DE CHORRO MWC
Hqname:	Not Reported	Address:	Not Reported
City:	Not Reported	State:	Not Reported
Zip:	Not Reported	Zip ext:	Not Reported
Pop serv:	0	Connection:	0
Area serve:	Not Reported		
Sample date:	06-FEB-17	Finding:	1600.
Chemical:	SPECIFIC CONDUCTANCE	Report units:	US
Dir:	0.		
0			
Sample date:	06-FEB-17	Finding:	1.1
Chemical:	NITRATE (AS N)	Report units:	MG/L
Dir:	0.4		
Sample date:	11-AUG-15	Finding:	8.
Chemical:	NITRATE (AS NO3)	Report units:	MG/L
Dlr:	2.		
Sample date:	07-JUL-15	Finding:	1.7
Chemical:	FLUORIDE (F) (NATURAL-SOURCE)	Report units:	MG/L
Dir:	0.1		
0	07 1111 45	— : .:	
Sample date:	07-JUL-15	Finding:	50.
Chemical:	SULFATE	Report units:	MG/L
DIr:	0.5		
Sample date:	07-JUL-15	Finding:	120.
Chemical:	CHLORIDE	Report units:	MG/L
Dir:	0.	-1	
Comple data	07 111 15	Finding	200
Sample date:	07-JUL-15	Finding:	290.
Chemical:	SODIUM	Report units:	MG/L
Dlr:	0.		
Sampla data:	07-JUL-15	Finding	1.9
Sample date:	07-301-13	Finding:	1.3

Chemical: Dlr:

Sample date: Chemical: DIr:

Sample date: Chemical: Dlr: 07-JUL-15 CALCIUM

0.

0.

0.

MAGNESIUM

07-JUL-15 HARDNESS (TOTAL) AS CACO3 0.

07-JUL-15 CARBONATE ALKALINITY 0. 07-JUL-15

BICARBONATE ALKALINITY 0. 07-JUL-15 ALKALINITY (TOTAL) AS CACO3

07-JUL-15 PH, LABORATORY 0.

07-JUL-15 SPECIFIC CONDUCTANCE 0.

07-JUL-15 TOTAL DISSOLVED SOLIDS 0.

07-JUL-15 LANGELIER INDEX @ 60 C 0.

07-JUL-15 TURBIDITY, LABORATORY 0.1

07-JUL-15 AGGRSSIVE INDEX (CORROSIVITY) 0.

07-JUL-15 POTASSIUM 0.

10-FEB-14 NITRATE (AS NO3) 2.

19-NOV-13 GROSS ALPHA MDA95 0.

19-NOV-13 GROSS ALPHA COUNTING ERROR 0.

Finding: Report units: Finding: Report units:

Report units:

MG/L

8.3

28.

10.

MG/L

490.

MG/L

410.

MG/L

8.4

1200.

US

730.

MG/L

0.14

NTU

12.

2.7

3.3

MG/L

1.16

PCI/L

0.22

PCI/L

MG/L

Not Reported

Not Reported

MG/L

MG/L

Finding: 0.35 Report units: Not Reported

Finding: Report units:

Finding: Report units: Finding:

Report units:

Finding: Report units:

Finding: Report units:

Finding: R Report units:

Sample date: Chemical: Dlr:	08-JAN-13 GROSS ALPHA MDA95 0.	Finding: Report units:	1.16 PCI/L
Sample date: Chemical: Dlr:	08-JAN-13 GROSS ALPHA COUNTING ERROR 0.	Finding: Report units:	0.191 PCI/L
Sample date: Chemical: Dlr:	09-APR-12 FLUORIDE (F) (NATURAL-SOURCE) 0.1	Finding: Report units:	1.4 MG/L
Sample date: Chemical: Dlr:	09-APR-12 SULFATE 0.5	Finding: Report units:	72. MG/L
Sample date: Chemical: Dlr:	09-APR-12 CHLORIDE 0.	Finding: Report units:	110. MG/L
Sample date: Chemical: Dlr:	09-APR-12 SODIUM 0.	Finding: Report units:	270. MG/L
Sample date: Chemical: Dlr:	09-APR-12 MAGNESIUM 0.	Finding: Report units:	4.8 MG/L
Sample date: Chemical: Dlr:	09-APR-12 CALCIUM 0.	Finding: Report units:	16. MG/L
Sample date: Chemical: Dlr:	09-APR-12 HARDNESS (TOTAL) AS CACO3 0.	Finding: Report units:	59. MG/L
Sample date: Chemical: Dlr:	09-APR-12 CARBONATE ALKALINITY 0.	Finding: Report units:	15. MG/L
Sample date: Chemical: DIr:	09-APR-12 BICARBONATE ALKALINITY 0.	Finding: Report units:	470. MG/L
Sample date: Chemical: Dlr:	09-APR-12 ALKALINITY (TOTAL) AS CACO3 0.	Finding: Report units:	410. MG/L
Sample date: Chemical: Dlr:	09-APR-12 PH, LABORATORY 0.	Finding: Report units:	8.5 Not Reported
Sample date: Chemical: Dlr:	09-APR-12 SPECIFIC CONDUCTANCE 0.	Finding: Report units:	1200. US
Sample date: Chemical: Dlr:	09-APR-12 IRON 100.	Finding: Report units:	120. UG/L
Sample date: Chemical:	09-APR-12 TOTAL DISSOLVED SOLIDS	Finding: Report units:	720. MG/L

Dlr:	0.				
Sample date Chemical: Dlr:		NDEX @ 60 C	Finding: Report units:	0.74 Not Reporte	d
Sample date Chemical: DIr:		INDEX (CORROSIVITY)	Finding: Report units:	13. Not Reporte	d
Sample date Chemical: Dlr:	: 09-APR-12 POTASSIUM 0.		Finding: Report units:	3.2 MG/L	
6 South 1/2 - 1 Mile Lower				CA WELLS	17809
Seq: Frds no: District: System no:	17809 4000603002 70 4000603		Prim sta c: County: User id: Water type:	31S/12E-12 40 40C G	G03 M
Source nam: Latitude: Precision: Comment 1:	351442.0 3 OFF HWY 22	7 N OF AIRPORT 180' OFF	Station ty: Longitude: Status: CALLE DEL CAMINO.	1203820.0 AR	NT/MUN/INTAKE
Comment 2: Comment 3: Comment 5: Comment 7:		SOUTH OF THE ROAD. THE SECOND RENTAL UN		NCRETE Not Reporte Not Reporte	
System no: Hqname: City: Zip: Pop serv: Area serve:	4000603 Not Reported Not Reported Not Reported 0 Not Reported		System nam: Address: State: Zip ext: Connection:	RHODES R Not Reporte Not Reporte Not Reporte 0	d d
7 WNW 1/2 - 1 Mile Higher	Site ID: Groundwater Flow: Shallow Water Depth: Deep Water Depth: Average Water Depth: Date:	Not Reported SE S Not Reported Not Reported 0.01 MAY 31, 19		AQUIFLOW	5495
8 NW 1/2 - 1 Mile Higher	Site ID: Groundwater Flow: Shallow Water Depth: Deep Water Depth: Average Water Depth: Date:	519 SW 15 9.83 Not Reported DECEMBER 2		AQUIFLOW	5507

Map ID Direction Distance Elevation			Database	EDR ID Number
9 NW 1/2 - 1 Mile Higher	Site ID: Groundwater Flow: Shallow Water Depth: Deep Water Depth: Average Water Depth: Date:	108 N 7' 10' Not Reported 10/1990	AQUIFLOW	69653
1G NW 1/2 - 1 Mile Lower	Site ID: Groundwater Flow: Shallow Water Depth: Deep Water Depth: Average Water Depth: Date:	108 N 7' 10' Not Reported 10/1990	AQUIFLOW	69653
2G NW 1/2 - 1 Mile Lower	Site ID: Groundwater Flow: Shallow Water Depth: Deep Water Depth: Average Water Depth: Date:	519 SW 15 9.83 Not Reported DECEMBER 2	AQUIFLOW	5507
3G WNW 1/2 - 1 Mile Lower	Site ID: Groundwater Flow: Shallow Water Depth: Deep Water Depth: Average Water Depth: Date:	Not Reported SE S Not Reported Not Reported 0.01 MAY 31, 19	AQUIFLOW	5495
4G NW 1/2 - 1 Mile Lower	Site ID: Groundwater Flow: Shallow Water Depth: Deep Water Depth: Average Water Depth: Date:	118 S 4.98 6.66 Not Reported 03/16/1989	AQUIFLOW	5409
5G West 1/4 - 1/2 Mile Lower	Site ID: Groundwater Flow: Shallow Water Depth: Deep Water Depth: Average Water Depth: Date:	Not Reported SW 3.48 12.99 Not Reported 2/14/96	AQUIFLOW	5517

AREA RADON INFORMATION

State Database: CA Radon

Radon Test Results

Zipcode	Num Tests	> 4 pCi/L
93401	179	4

Federal EPA Radon Zone for SAN LUIS OBISPO County: 2

```
Note: Zone 1 indoor average level > 4 pCi/L.
```

: Zone 2 indoor average level >= 2 pCi/L and <= 4 pCi/L.

: Zone 3 indoor average level < 2 pCi/L.

Federal Area Radon Information for Zip Code: 93401

Number of sites tested: 4

Area	Average Activity	% <4 pCi/L	% 4-20 pCi/L	% >20 pCi/L
Living Area - 1st Floor	6.925 pCi/L	75%	0%	25%
Living Area - 2nd Floor	Not Reported	Not Reported	Not Reported	Not Reported
Basement	Not Reported	Not Reported	Not Reported	Not Reported

TOPOGRAPHIC INFORMATION

USGS 7.5' Digital Elevation Model (DEM)

Source: United States Geologic Survey

EDR acquired the USGS 7.5' Digital Elevation Model in 2002 and updated it in 2006. The 7.5 minute DEM corresponds to the USGS 1:24,000- and 1:25,000-scale topographic quadrangle maps. The DEM provides elevation data with consistent elevation units and projection.

Current USGS 7.5 Minute Topographic Map Source: U.S. Geological Survey

HYDROLOGIC INFORMATION

Flood Zone Data: This data was obtained from the Federal Emergency Management Agency (FEMA). It depicts 100-year and 500-year flood zones as defined by FEMA. It includes the National Flood Hazard Layer (NFHL) which incorporates Flood Insurance Rate Map (FIRM) data and Q3 data from FEMA in areas not covered by NFHL.

Source: FEMA Telephone: 877-336-2627 Date of Government Version: 2003, 2015

NWI: National Wetlands Inventory. This data, available in select counties across the country, was obtained by EDR in 2002, 2005 and 2010 from the U.S. Fish and Wildlife Service.

State Wetlands Data: Wetland Inventory

Source: Department of Fish and Wildlife Telephone: 916-445-0411

HYDROGEOLOGIC INFORMATION

AQUIFLOW^R Information System

Source: EDR proprietary database of groundwater flow information

EDR has developed the AQUIFLOW Information System (AIS) to provide data on the general direction of groundwater flow at specific points. EDR has reviewed reports submitted to regulatory authorities at select sites and has extracted the date of the report, hydrogeologically determined groundwater flow direction and depth to water table information.

GEOLOGIC INFORMATION

Geologic Age and Rock Stratigraphic Unit

Source: P.G. Schruben, R.E. Arndt and W.J. Bawiec, Geology of the Conterminous U.S. at 1:2,500,000 Scale - A digital representation of the 1974 P.B. King and H.M. Beikman Map, USGS Digital Data Series DDS - 11 (1994).

STATSGO: State Soil Geographic Database

Source: Department of Agriculture, Natural Resources Conservation Service (NRCS) The U.S. Department of Agriculture's (USDA) Natural Resources Conservation Service (NRCS) leads the national Conservation Soil Survey (NCSS) and is responsible for collecting, storing, maintaining and distributing soil survey information for privately owned lands in the United States. A soil map in a soil survey is a representation of soil patterns in a landscape. Soil maps for STATSGO are compiled by generalizing more detailed (SSURGO) soil survey maps.

SSURGO: Soil Survey Geographic Database

Source: Department of Agriculture, Natural Resources Conservation Service (NRCS) Telephone: 800-672-5559

SSURGO is the most detailed level of mapping done by the Natural Resources Conservation Service, mapping scales generally range from 1:12,000 to 1:63,360. Field mapping methods using national standards are used to construct the soil maps in the Soil Survey Geographic (SSURGO) database. SSURGO digitizing duplicates the original soil survey maps. This level of mapping is designed for use by landowners, townships and county natural resource planning and management.

PHYSICAL SETTING SOURCE RECORDS SEARCHED

LOCAL / REGIONAL WATER AGENCY RECORDS

FEDERAL WATER WELLS

PWS: Public Water Systems

Source: EPA/Office of Drinking Water

Telephone: 202-564-3750

Public Water System data from the Federal Reporting Data System. A PWS is any water system which provides water to at least 25 people for at least 60 days annually. PWSs provide water from wells, rivers and other sources.

PWS ENF: Public Water Systems Violation and Enforcement Data

Source: EPA/Office of Drinking Water

Telephone: 202-564-3750

Violation and Enforcement data for Public Water Systems from the Safe Drinking Water Information System (SDWIS) after August 1995. Prior to August 1995, the data came from the Federal Reporting Data System (FRDS).

USGS Water Wells: USGS National Water Inventory System (NWIS) This database contains descriptive information on sites where the USGS collects or has collected data on surface water and/or groundwater. The groundwater data includes information on wells, springs, and other sources of groundwater.

STATE RECORDS

Water Well Database Source: Department of Water Resources Telephone: 916-651-9648

California Drinking Water Quality Database Source: Department of Public Health

Telephone: 916-324-2319

The database includes all drinking water compliance and special studies monitoring for the state of California since 1984. It consists of over 3,200,000 individual analyses along with well and water system information.

OTHER STATE DATABASE INFORMATION

California Oil and Gas Well Locations Source: Department of Conservation Telephone: 916-323-1779 Oil and Gas well locations in the state.

RADON

State Database: CA Radon Source: Department of Health Services Telephone: 916-324-2208 Radon Database for California

Area Radon Information

Source: USGS Telephone: 703-356-4020 The National Radon Database has been developed by the U.S. Environmental Protection Agency (USEPA) and is a compilation of the EPA/State Residential Radon Survey and the National Residential Radon Survey. The study covers the years 1986 - 1992. Where necessary data has been supplemented by information collected at private sources such as universities and research institutions.

EPA Radon Zones Source: EPA Telephone: 703-356-4020 Sections 307 & 309 of IRAA directed EPA to list and identify areas of U.S. with the potential for elevated indoor radon levels.

PHYSICAL SETTING SOURCE RECORDS SEARCHED

OTHER

Airport Landing Facilities: Private and public use landing facilities Source: Federal Aviation Administration, 800-457-6656

Epicenters: World earthquake epicenters, Richter 5 or greater Source: Department of Commerce, National Oceanic and Atmospheric Administration

California Earthquake Fault Lines: The fault lines displayed on EDR's Topographic map are digitized quaternary fault lines, prepared in 1975 by the United State Geological Survey. Additional information (also from 1975) regarding activity at specific fault lines comes from California's Preliminary Fault Activity Map prepared by the California Division of Mines and Geology.

STREET AND ADDRESS INFORMATION

© 2015 TomTom North America, Inc. All rights reserved. This material is proprietary and the subject of copyright protection and other intellectual property rights owned by or licensed to Tele Atlas North America, Inc. The use of this material is subject to the terms of a license agreement. You will be held liable for any unauthorized copying or disclosure of this material.

3584 Bullock 3584 Bullock San Luis Obispo, CA 93401

The EDR-City Directory Image Report



6 Armstrong Road Shelton, CT 06484 800.352.0050 www.edrnet.com

TABLE OF CONTENTS

SECTION

Executive Summary

Findings

City Directory Images

Thank you for your business. Please contact EDR at 1-800-352-0050 with any questions or comments.

Disclaimer - Copyright and Trademark Notice

This Report contains certain information obtained from a variety of public and other sources reasonably available to Environmental Data Resources, Inc. It cannot be concluded from this Report that coverage information for the target and surrounding properties does not exist from other sources. NO WARRANTY EXPRESSED OR IMPLIED, IS MADE WHATSOEVER IN CONNECTION WITH THIS REPORT. ENVIRONMENTAL DATA RESOURCES, INC. SPECIFICALLY DISCLAIMS THE MAKING OF ANY SUCH WARRANTIES, INCLUDING WITHOUT LIMITATION, MERCHANTABILITY OR FITNESS FOR A PARTICULAR USE OR PURPOSE. ALL RISK IS ASSUMED BY THE USER. IN NO EVENT SHALL ENVIRONMENTAL DATA RESOURCES, INC. BE LIABLE TO ANYONE, WHETHER ARISING OUT OF ERRORS OR OMISSIONS, NEGLIGENCE, ACCIDENT OR ANY OTHER CAUSE, FOR ANY LOSS OR DAMAGE, INCLUDING. WITHOUT LIMITATION, SPECIAL, INCIDENTAL, CONSEQUENTIAL, OR EXEMPLARY DAMAGES. ANY LIABILITY ON THE PART OF ENVIRONMENTAL DATA RESOURCES, INC. IS STRICTLY LIMITED TO A REFUND OF THE AMOUNT PAID FOR THIS REPORT. Purchaser accepts this Report "AS IS". Any analyses, estimates, ratings, environmental risk levels or risk codes provided in this Report are provided for illustrative purposes only, and are not intended to provide, nor should they be interpreted as providing any facts regarding, or prediction orforecast of, any environmental risk for any property. Only a Phase I Environmental Site Assessment performed by an environmental professional can provide information regarding the environmental risk for any property. Additionally, the information provided in this Report is not to be construed as legal advice.

Copyright 2017 by Environmental Data Resources, Inc. All rights reserved. Reproduction in any media or format, in whole or in part, of any report or map of Environmental Data Resources, Inc. or its affiliates is prohibited without prior written permission.

EDR and its logos (including Sanborn and Sanborn Map) are trademarks of Environmental Data Resources, Inc. or its affiliates. All other trademarks used herein are the property of their respective owners.

EXECUTIVE SUMMARY

DESCRIPTION

Environmental Data Resources, Inc.'s (EDR) City Directory Report is a screening tool designed to assist environmental professionals in evaluating potential liability on a target property resulting from past activities. EDR's City Directory Report includes a search of available city directory data at 5 year intervals.

RECORD SOURCES

EDR's Digital Archive combines historical directory listings from sources such as Cole Information and Dun & Bradstreet. These standard sources of property information complement and enhance each other to provide a more comprehensive report.

EDR is licensed to reproduce certain City Directory works by the copyright holders of those works. The purchaser of this EDR City Directory Report may include it in report(s) delivered to a customer. Reproduction of City Directories without permission of the publisher or licensed vendor may be a violation of copyright.



RESEARCH SUMMARY

The following research sources were consulted in the preparation of this report. A check mark indicates where information was identified in the source and provided in this report.

<u>Year</u>	<u>Target Street</u>	<u>Cross Street</u>	<u>Source</u>
2014	\checkmark		EDR Digital Archive
2010	\checkmark		EDR Digital Archive
2005	\checkmark		EDR Digital Archive
2000	\checkmark		EDR Digital Archive
1995	\checkmark		EDR Digital Archive
1992	\checkmark		EDR Digital Archive
1987	\checkmark		EDR Digital Archive
1982	\checkmark		EDR Digital Archive
1977	\checkmark		Polk's City Directory
1972	\checkmark		Polk's City Directory
1967	\checkmark		Polk's City Directory
1962			Polk's City Directory

FINDINGS

TARGET PROPERTY STREET

3584 Bullock San Luis Obispo, CA 93401

<u>Year</u>	<u>CD Image</u>	<u>Source</u>
BULLOCK LANE		
1987	pg A17	EDR Digital Archive
1982	pg A19	EDR Digital Archive
BULLOCK LN		
2014	pg A2	EDR Digital Archive
2010	pg A5	EDR Digital Archive
2005	pg A8	EDR Digital Archive
2000	pg A11	EDR Digital Archive
1995	pg A13	EDR Digital Archive
1992	pg A15	EDR Digital Archive
1987	pg A18	EDR Digital Archive
1977	pg A20	Polk's City Directory
1977	pg A21	Polk's City Directory
1972	pg A22	Polk's City Directory
1967	pg A23	Polk's City Directory
1962	-	Polk's City Directory


Street not listed in Source

FINDINGS

CROSS STREETS

No Cross Streets Identified

City Directory Images



-

Source EDR Digital Archive

BULLOCK LN 2014

3262	OCCUPANT UNKNOWN,
3350	BOWEN, E
	BUENO, ERICA
	DEENCIO, AUDREY
	DELGADO, JESUS
	ELAM, GLENN A
	FLETCHER, ADAM
	GAW, FORREST
	GEIBEL, JOSHUA
	JASSO, MARIA
	KENLON, MEGAN
	KIM, CHRIS D
	LITTLEJOHN, SARA
	MATHIS, NICHOLAS
	MCELHINNEY, DANETTE A
	MCIVER-NIETO, TEVYE
	MIKE, PEREIRA
	MITCH, PETERSON NUNGARAY, ED L
	ORLANDA, GAETONO
	OSIN, MARIA F
	PARKERSON, FANESSA J
	PEREIRA, MIKE
0000	WONG, DAVID
3380	
	GUTIERREZ, JOSE M
	PIRIR, TOMAS
0.400	ROTH, HEATHER L
3428	ARCHITECTUAL VENEER SYSTEMS
3432	ATKINS, RAMONA A
3440	OCCUPANT UNKNOWN,
3444	DIMBAT, KIMBERLY L
3500	AMICK, COLLEEN A
	AYALA, OLGA
	BAHENA, CHRISTINA O
	BAIN, MICHAEL C
	BALINA, MARTY
	BARRIOS, DANIEL J
	BRADY, SEAN K
	CARDOZA, A
	CARRA, MARK N
	CARROLL, MARJORIE E



3500

Cross Street

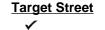
Source **EDR Digital Archive**

BULLOCK LN CHAVOYA, MARTIN CONNOLLY, DANIEL D DAWES, DAWN E DOOLEY, RHONDA DUCLOS, KENNETH P EDMONDS, ANDREW A ELIAS, MARIA ESQUIVEL, LETICIA FARRELL, TAMMY L FELMLEE, BEVERLY

2014

FLORES, PATRICIA A FOGE, DOUGLAS C FRANCO, MAYRA GAGE, BRYAN D GALVAN, FLORINDA G GARCIA, ANDA C HERNANDEZ, JAMIE L JEFFRIES, CAROLYN N JOHNSON, KEITH JOSEPH, MITCH A KRASOWSKI, ZACHARIAH D KUNKLER, JAMES B LANDRETH, JOHN N LEEK, MARLENE V MALHIOT, BRIAN M MARIN, SOCORRO P MCCORMICK, BRADLEY MINOR, SALLY G MOIR, REBECCA E NAVARRO, ROGELIO M OTTENS, DENNIS L PARRISH, DAVID S PAULSON, EDWIN L PERSHALL, MICHAEL R PHILIP, GARCIA PIONA, AMBER E QUINLAN, BRADY A RAMIREZ, GRISELDA G **REYNOLDS, JOHN T** RINCON, ZOILA RODRIGUEZ, LEO G ROSE, SUSAN M RUIZ, FERNANDO T SALCEDO, RAMIRO H SANTILLMAN, MANUEL SLAVIN, BILL J SMITH, CRAIG SOLANO, MIGUEL

STEINICKE, ALEXANDRA STEVE, MCCORMICK



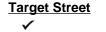
-

Source EDR Digital Archive

(Cont'd)

BULLOCK LN 2014

3500 SUTHERLAND, SAM E TAYLOR, JAMES TERRA, ARLENE TOMAS, RODRIGUEZ VALLA, JOSEPH VIGNEAULT, ELAINE WANDERING WOLF MEDIA ZAMBRANO, JOSE 3540 CHARLES A PRATT CNSTR CO PRATT, CHARLES A SANDPIPER INVESTMENTS INC WGAF INC 3580 CHAPPEL, CHRISTOPHER R 3590 FONTES, MICHAEL G



-

Source EDR Digital Archive

BULLOCK LN 2010

3262	OCCUPANT UNKNOWN,
	·
3288	OCCUPANT UNKNOWN,
3320	ECO GRAFX
	ENVIRONMENTAL COLLABORATIVE
	FARMER, DAVID L
3350	AGUIRRE, DEBBIE
	ALTAMIRANO, MICHAEL
	BLACK, JOE
	BOWEN, WRIGHT R
	BUHL, DOUGLAS
	CAMBRAY, ELOISA
	DASH, JARRY
	DAY, LARRY D
	DECOUX, ERIK C
	DELGADO, JESUS
	DOAN, JACK
	FLORES, MOISES
	FUENTES, JAVIER
	GALINDO, DANIEL
	GALLAGER, JOHN
	GAW, FORREST
	GUARDADO, MARIA
	GUPTON, NADINE R
	HAUSER, DAVID H
	JACKSON, NADINE
	JECKER, S
	JONES, JARRY
	JONES, JULIE
	LEVY, ELLEN
	LISK, DELEVAN S
	MAYBERRY, TOSHA R
	MCELHINEY, D
	NUNGARAY, ED L
	,
	RALSTON, MATTHEW
	SHOOP, BOBBIE
	SMITTS, JARED
	STURGESS, LENNY
	TRUMAN, RAY
	VAZQUEZ, ANTHONY
	WILLIAMS, MARY
	WINDHAM, SHARON
	WINDHAN, LACY
	ZANBRANO, JOEL
3380	ACEVEDO, JANET
	DELREAL, GUADALUPE
	GUTIERREZ, JOSE
	MARTINEZ, ESPERANZA
3428	ARCHITECTUAL VENEER SYSTEMS
-	BOLANDER, SYLVIA T
	DELOZONE



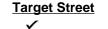
Source EDR Digital Archive

BULLOCK LN 2010

-

(Cont'd)

3432	CHRYSALIS CONTOURING BODY WRAP
	KLIEMANN, JENS
3440	BIRMINGHAM, KILEY T
3444	DIMBAT, KIMBERLY L
3500	ALTER, M
0000	AYALA, OLGA
	BARRIOS, DEBORAH A
	BEDFORD, LAURA T
	BENGS, KAREN M
	BOLING, MONTY A
	BRADY, SEAN K
	BROWN, LINDA
	BURRELL, THOMAS C
	CARDOZA, LUCILLE E
	CARRA, MARK N
	CARROLL, MARJORIE E
	CLOGSTON, DIANE K
	CUISON, KATHLEEN S
	EDMONDS, ANDREW A
	ESQUIVEL, LETICIA
	FOGE, DOUGLAS C
	FRASER, CRAIG D
	GAGE, BRYAN D
	GARNER, RANDALL J
	HANSEN, KENNETH P
	HOFFMAN, CHRISTOPHER
	J H VAN ADELSBRG MD
	JOHNSON, ARTHUR
	KRASOWSKI, ZACHARIAH D
	KUNKLER, JOAN M
	LAUTNER, JUDITH
	LOOSLEY, SCOTT
	LOVERA, CANDACE
	MILLER, BRUCE W
	MINOR, SALLY G
	MOIR, REBECCA E
	NELSON, ERIC S
	ODONNELL, JON
	OSMOND, EVERETT W
	OTTENS, D
	PARRISH, DAVID S
	PATTERSON, MARYKAY K
	PAULSON, DENNIS P
	QUINLAN, CHARMAINE A




-

Source **EDR Digital Archive**

(Cont'd)

BULLOCK LN 2010

- 3500 RAMIREZ, JULIAN **REYNOLDS, JOHN T** SANTILLAN, JOSE M SANTILLMAN, MANUEL SMITH, CRAIG R TAYLOR, FLORINDA G TERRA, BILL L TURNER, JOSEPH VILLAR, CANDIDO WANDERING WOLF MEDIA WARREN, GEORGE T ZAMBRANO, JOSE ZAMORA, JUAN M 3540 BREAULT, MARY C CHARLES A PRATT CNSTR CO MRP LTD A LIMITED PARTNERSHIP SANDPIPER INVESTMENTS INC
- WGAF INC 3560 PRATT, SUSAN D 3580
- CHAPPEL, CHRISTOPHER 3590
- FONTES, MICHAEL G

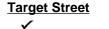


-

Source EDR Digital Archive

BULLOCK LN 2005

3262 3320	OCCUPANT UNKNOWN, ECO GRAFX ENVIRONMENTAL COLLABORATIVE
	ECO GRAFX ENVIRONMENTAL COLLABORATIVE FARMER, DAVID L ACKERSON, LEAH M AGUIRRE, DEBBIE ANDERSON, JESSICA BANKSON, JASEN BERNADETT-WILLIAMS, ELOISE BULLOCK GARDEN APARTMENTS BUTLER, JOSEPH DAY, LARRY D DEROOY, JHANA R DULDULAO, HAMILTON FEIT, JOHN FISHER, HEATHER FRANZ, JENNIFER W GALINDO, LYSSA M GAW, FORREST HAUSER, HALI S HELTON, RICK HEON, M L HERNANDEZ, STEPHANIE HITCHCOCK, DAVID HODGE, LAURA S JACKSON, ILMAR P JESSICA, ANDERSO JOHNSON, ANGELA KINNEY, KENDRA J LISK, TIMOTHY C MARQUESS, LAURA D MCELHIINEY, D MCGRATH, KATY M MILLER, STEVE A MITCHELL, AARON MOORE, RYAN PEREZ, TASHENA PLEVANCIC, STEVE POPOVICH, ABIGAIL RADKE, MASON C RODRIGUEZ, RAMON RUNCIMAN, AMANDA L SCHLUND, JERRY G SEMLING, LYNDSAY SMITH, LAUREN
	TOSHA, R M TSOI, MING M TUNE, GREG
3380	WILLIAMS, MARY ADLER, DANIEL



<u>Source</u> **EDR Digital Archive**

BULLOCK LN

(Cont'd) 2005 HODGE, AMBER 3380 JOSE, GUTIERREZ KIM, GRACE MARTINEZ, ESPERANZA MARTINEZ, GILBERT J MASS, KENDRA MATHEWS, JENNIFER MILES, RACHEL N MURHPY, SCOTT SALAS, JACOB SANTIAGO, ANTHONY SILVA, VERONICA VOEGTOLI, CHRIS WEHRMAN, L 3428 BOLANDER, SYLVIA T **DEL INDUSTRIES** DEL OZONE HOLDING COMPANY INC 3432 MURDOCK, AMY 3440 RIEF, MARK J 3444 OCCUPANT UNKNOWN, 3500 A CLEAN HOUSE AMICK, ROBERT E ANDERSON, ERIN L AYALA, OLGA BAHENA, CHRISTINA BARRIOS, DEBORAH A BEDFORD, LAURA BOLING, MONTY A CARDOZA, LUCILLE E CARROLL, MARJORIE E CLOGSTON, DIANE K CONNOLLY, CHERYL L CUIZON, KATHLEEN DAWES, DAWN DUCLOS, KENNETH P EDMONDS, ANDREW A FOGE, DOUGLAS C FRASER, CRAIG D FREEMAN, ALLISON D GARNER, RANDALL J GILLON, JEAN A GROSS, MARVIN D HANCOCK, JEFFREY K HANSEN, KENNETH P HODSON, TROY A HOLLOWAY, CHESTER G JOHNSON, ARTHUR KUNKLER, JOAN M LANDRETH, JOHN N LAUTNER, JUDITH



Source EDR Digital Archive

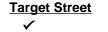
2005

(Cont'd)

BULLOCK LN

3500 LAWSON, BENNIE LEIGH, BECCA L LOY, M MATA, GERALD MOIR, REBECCA E MONTALVO, DAWN F NAVARRO, ROGELIO M NULL, NATHAN ODONNELL, RUTH M OLIVERA, ANDREW PARRISH, DAVID S PATTERSON, MARYKAY K PAULSON, DENNIS P QUINLAN, CHARMAINE M RAMIREZ, JULIAN **REYNOLDS, JOHN T** ROSSKOPF, BILL R SCOTT, CLIFF H SILVA, JIMI R SMITH, JEFFREY S TAYLOR, JUDY A TERRA, BILL L TURNER, KIMBERLEE L VALLA, LEAH M WARREN, GEORGE T WEILACKER, SALLY WINICK, LISA M ZAMORA, JUAN M 3540 CHARLES A PRATT CNSTR CO MRP LTD A LIMITED PARTNERSHIP PRATT, CHARLES A SANDPIPER INVESTMENTS INC WGAF INC 3560 PRATT, SUSAN D 3580 ANDERSON, JA V

3590 FONTES, MICHAEL G



-

Source EDR Digital Archive

BULLOCK LN 2000

3262	OCCUPANT UNKNOWN,
3288	DAVIS, RICK A
3320	ENVIRONMENTAL COLLABORATIVE
	ENVRIONMENTAL COLLABROATIVE
	FARMER, DAVID L
3350	ABUAN, ANNA L
	AKIN, COLLEEN
	BRAGER, SCOTT
	BULLOCK GARDEN APTS
	CANANT, KEVIN
	CARRAZCO, URIEL
	CHAVEZ, P D
	FOSTER, PAMELA
	FOX, LACY
	GREGORY, BARBARA
	HEON, M L
	HOOKER IV, FRED W
	JACOB, DAVID M
	JONES, MICHAEL
	KUHN, MICHAEL
	LANG, TIM R
	LAPLANTE, JEREMY R
	LEVINE, BRIAN M
	LOMELI, LAURA H
	MARA, COLLEEN M
	MARQUEZ, MICHAEL A
	MORTENSEN, ERIC U
	PEDROZA, AARON J
	RIOS, JAMES E
	SCHWANTES, JENNI
	TAKENAKA, BRAD
	VALLEY, KAREN L
	WONG, DAVID R
	YBANEZ, JUAN
	YODER, MARK
	YONASH, SONYA
3380	CRISPIN, VICTOR M
	DELUMEN, TONY
	DOWDY, AUSTIN M
	KROUT, DAVID W
	LEJANO, L M
	SODERBERG, CAROLYN F
	VALADEZ, STEVE
	WILD, COREY
3428	DEL INDUSTRIES
	GANN, JOHN
3432	BRADBURY, CHARLES K
3440	CLINGER, KIRSTEN
3500	ALVIDREZ, SABRINA
	AMICK, ROBERT E




Source EDR Digital Archive

2000

(Cont'd)

BULLOCK LN

3500 BOLING, MONTY BRISTOW, JIM J BUSS, TYLER M CARDOZA, LUCILLE E CARROLL, M E CONNOLLY, CHERYL L DUCLOS, KENNETH P ESPRESS O YOURSELF FOSTER, KERRICK GAGE, VIOLET M GARNER, RANDALL J GILLON, JEAN A HADSELL, NEAL HOLLOWAY, CHESTER G **IBISTER, KEVIN** JACKSON, H KUNKLER, J M LANDRETH, JOHN LAUTNER, J LAWSON, BENNIE MORRIS, PAMELA NULL, NATHAN ODONNELL, R OWEN, K PARRISH, DAVID PAULSON, DANIEL L ROSSKOPF, BILL RUBIO, S SCOTT, LORI H SLAVIN, BILL SLOAN, STEVE SOLANO, DELEON J TERRA, W L TURNER, K VIGNEAULT, ELAINE WALLACE, ROBERT R WOODS, DAVID B ZAMORA, JUAN 3540 PRATT CHARLES CONSTRUCTION CO SANDPIPER INVESTMENTS INC 3580 ANDERSON, J 3584 OCCUPANT UNKNOWN, 3590 FONTES, MICHAEL G



-

Source EDR Digital Archive

BULLOCK LN 1995

3262 3288 3320	OCCUPANT UNKNOWNN OCCUPANT UNKNOWNN FARMER, DAVID L SYNCRON
3350	TEC LANDSCAPE & ARCHITECTURE BREWER, DIANNE GALLON, MARCUS C GIBBS, ROXANNE GILMOUR, JENN GROVES, ALICIA HERNANDEZ, VICTORI R HOLZHAUSER, DAVID KAPLAN, CHRIS MALLARD, DEBRA PARKER, C ROBINSON, JEFFERY SEAMAN, TONYA STENNETT, REX STUART, ROGER TEYMOUR, AZIZ VALLEY, K L VAZQUEZ, MAGDALE
	WATKINS, C WEATHERMAN, K L
3380	ATASSI, RAMZI K
	BURNINGHAM, J CARDONA, SANTOS
	KELLY, AMY
	ROBBINS, DAVID
3428	DEL INDUSTRIES
	GANN, JOHN
3500	AMICK, ROBERT E
	BARKSDALE, JEFF
	BOLING, MONTY BOTTRELL, JULIE
	BURLETT, EDWARD
	CAFFEE, VINCENT
	CARDOZA, LUCILLE E
	CARROLL, M E
	CONNOLLY, ROGER COOK, E M
	DAY, M
	ELLIS, LENORE
	FUGATE, DAVID
	GAGE, ELWYN O
	GARNER, RANDALL J GROSS, MARVIN D
	HADSELL, NEAL
	HOLLOWAY, GARY
	JACKSON, H



Source **EDR Digital Archive**

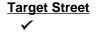
(Cont'd)

BULLOCK LN 1995

_

3500 KUNKLER, J M LANDRETH, JOHN LAWSON, BENNIE LUCAS, MARILYN MAYFIELD, ZACK ODONNELL, R OWEN, K PATTERSON, GARY PLUMMER, WILLIAM D RODRIGUEZ, RENE ROHNER, DAVID ROSSKOPF, BILL SNIDER, CHARLES STAR COMPANIES THE STRASSER, JOAN TAGLE, RAYMOND TERRA, W L TOMLINSON, TIM VIGNEAULT, ELAINE WATKINS, J E 3540 OCCUPANT UNKNOWNN OCCUPANT UNKNOWNN 3560 3580 ANDERSON, J

3590 FONTES, MICHAEL G



-

Source EDR Digital Archive

BULLOCK LN 1992

3262	HOKANSON, RONALD
3288	MOORE, DONALD
3320	FARMER, DAVID L
0020	SYNCRON
3350	DALLMAN, D
	GREEN, ALAN
	GRIMES, DAVID T
	WARNES, ROGER
3380	HONER, P
5500	
	SCHUYLER, TRACI R
	STANFIELD, BRIAN
3428	DEL INDUSTRIES
	GANN, JOHN
3500	AUSTIN, TIM
0000	BARBOSA, J
	JACKSON, H
	LAWSON, BENNIE
	VOGEL, PHIL
3560	HENKEL, DIRK
3580	ANDERSON, JON
3590	FONCO
0000	FONTES, MICHAEL G
22505	SHAW, ALEX
33505	
33507	WEBSTER, JERRY
33806	ESTEBAN, KEN
35001	ODONNELL, RUTH
35003	WORTLEY, KEVIN
35007	WATKINS, JOSEPH E
335016	VALLEY, KAREN L
	SKILL, C L
	PARKER, P
	NOLEN, CAROL
350018	
350023	HOLLOWAY, GARY
350025	TAGLE, RAYMOND
350026	KIRKBY, E A
	CARROLL, M E
	GAGE, ELWYN O
	FRAZIER, E M
	BARKSDALE, JEFF
350041	CONNOLLY, G R
350042	BOLING, MONTY
350046	TERRA, W L
	HUDSON, M B
	STRASSER, F
	AMICK, ROBERT E
	ELLIS, LENORE
	WHITE, J
	LAUTNER, J
350062	JOHNSON, ADA



Source EDR Digital Archive

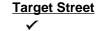
BULLOCK LN

-

(Cont'd)

1992

350062 PLUMMER, KAREN J
350067 TURNER, JAY
350068 CAFFEE, VINCENT
350077 SNIDER, CHARLES
350079 KUNKLER, J M
350081 TOMLINSON, TIM

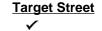


-

Source EDR Digital Archive

BULLOCK LANE 1987

3350 MORI APARTMENTS RENTALS

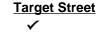


-

Source EDR Digital Archive

BULLOCK LN 1987

3500 SUMRALL PAINTING & DECORATI



-

Source EDR Digital Archive

BULLOCK LANE 1982

3428 IDLERS INC

3540 CONCO ENGINEERING INC



Source

Polk's City Directory

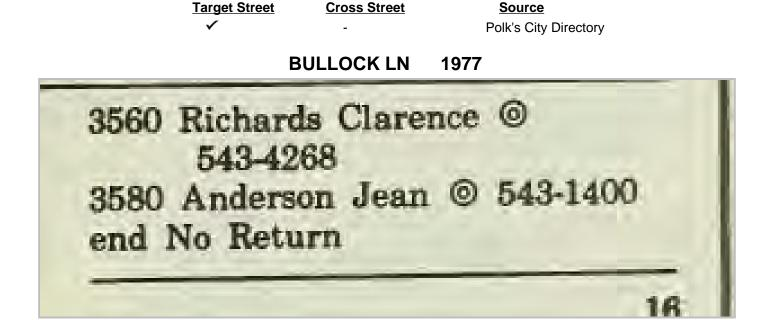
BULLOCK LN

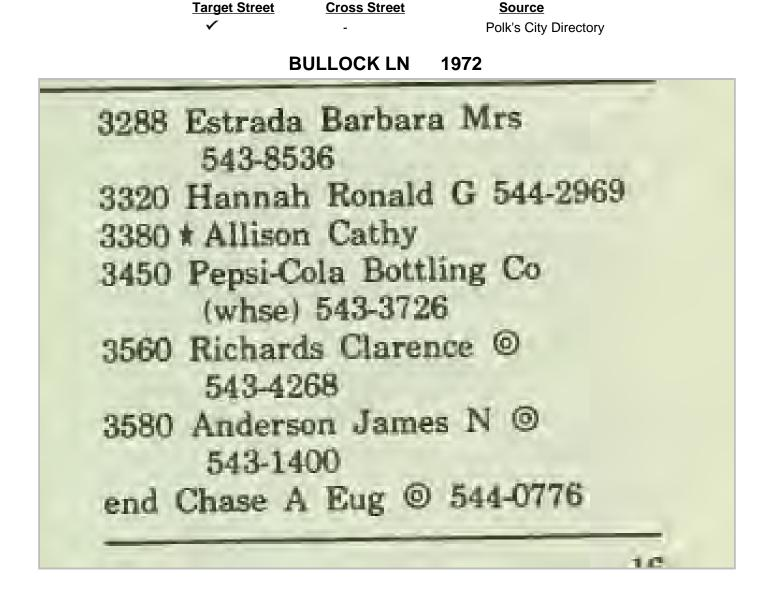
3390 Vacant 3428 Wallace Business Forms 541-0160 3500 Trailer Park Spaces 6 Goode Denver @ 8 No Return 9*Hildenbrand Anthony 544-5137 10 No Return 11 No Return 13 Nolen Carol @ 543-9436 14*Elmore Robt @ 543-6240 15★Murray Carrol ⊚ 543-1965 17 No Return 19*Perden Jim @ 19★Perdew Denise @ 21 No Return 23 Everett James O © 544-1614 24*Cox Galen K @ 541-2766 25 Kueffer David @ 541-1392 27 No Return 29 Cox Arnold @ 31*Garge Elwyn @ 544-4821 35 No Return 36 Lawson Benny 544-2021 38 No Return 40 Fugate Cleo N Mrs O 544-5315 41 No Return 42*Eason Paul @ 543-1599 43 No Return 44 No Return (Spaces 44-47) 48 Jaeggli Nathl D @ 544-2978 49 No Return 50★Moreno John ⊚ 52*Poll Carrol @ 543-5023 53*Blaswich David @ 544-8419 55*Shaffer Curtis @ 543-3697 56 Vacant

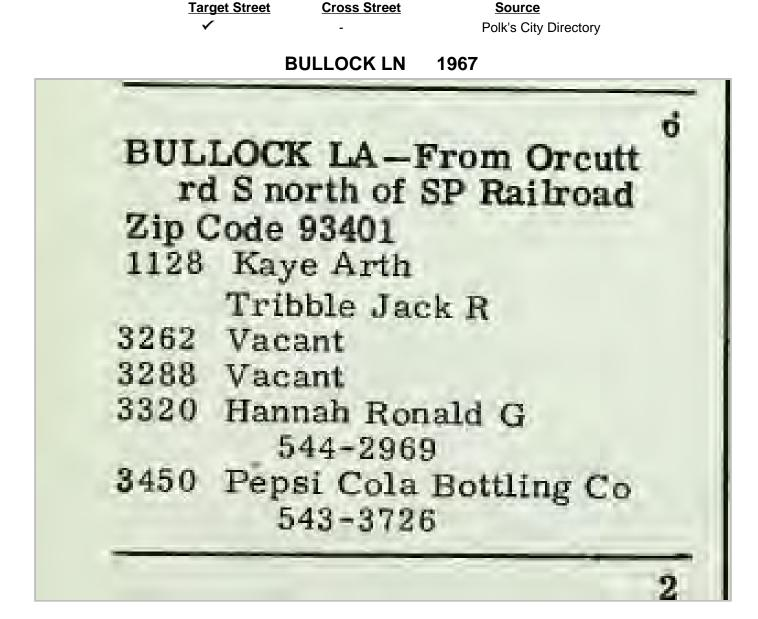
1977 63 No Return 64 Gritzfeld Henry @ 541-1893 65 Hooper Carey @ 544-3914 69 No Return (Spaces 69-72) 75★Vescovi Norma N ⊚ 543-6490 80 No Return 82★Hagerman L E ⊚ Willow Creek Country Estates 544-4172 1 Vacant 2 No Return 3 No Return 4 Eisel Jack 5 No Return 7 Parton Mike 12*Dudley Tim 541-0342 16 No Return (Nos 16-20) 22*Erland Angulo 543-8614 26 No Return 28 No Return 30 Castle Harold 543-6639 32 Martin James 33*Suisse Harold @ 34 No Return 37*Cowart Jeff 543-3619 39 No Return 46*Terra Wm L 543-5134 51 No Return 54 No Return 56 Fugate Lucy 59 No Return (Nos 59-67) 68 Brownlee Colleen @ 544-6023 70 No Return 73 No Return

74 Harris Jim 543-4405 75 No Return (Nos 75-79)

81★Tomlinson Tim 544-2784 3540 Conco General Engineering Contractors 543-7169 Ragatz Marilyn J ⊚ 544-2449







APPENDIX B

INTERVIEW AND RESEARCH DOCUMENTATION

<u>User Questionnaire – 3584 Bullock Lane, San Luis Obispo, CA</u> Haro Environmental, Inc. Project # 2704-2018

To qualify for one of the Landowner Liability Protections (LLPs) offered by the Small Business Liability Relief and Brownfields Revitalization Act of 2001 (the "Brownfields Amendments"), the user must provide the following information to the environmental professional. Failure to provide this information could result in a determination that "all appropriate inquiry" is not complete.

The following was filled out by Scing is considering purchasing the subject site. Enhraim

who we understand

1. Are you aware of any environmental cleanup liens against the property that are filed or recorded under federal, tribal, state, or local law? (40 CFR 312.25)

Please checkmark the most appropriate response:

□ I have not reviewed the records and *do not know* if there are any filed or recorded environmental liens.

I have reviewed the records, and No, there aren't any filed or recorded environmental liens.

- □ I have reviewed the records, and Yes, there are environmental liens. Explain:
- 2. Are you aware of any activity and land use limitations (AULs), such as engineering controls, land use restrictions, or institutional controls, that are in place at the site and/or have been filed or recorded in a registry under federal, tribal, state, or local law? (40 CFR 312.26)

Please checkmark the most appropriate response:

- □ I have not reviewed the records and do not know if there are any filed/recorded AULs or any AULs in place at the site.
- I have reviewed the records, and No, there aren't any filed/recorded AULs or any AULs in place at the site.
- □ 1 *have* reviewed the records, and *Yes, there are* AULs filed, recorded, and/or in place at the site. Explain:

3. Does the Title Report provide any information pertaining to environmental cleanup liens or activity and use limitations (AULs) for the subject property?

Please checkmark the most appropriate response:

- □ 1 *have not* reviewed the Title Report and *do not know* if it provides environmental cleanup liens or AULs information.
- I have reviewed the Title Report, and No, it does not provide environmental cleanup liens or AULs information.
- □ 1 *have* reviewed the Title Report, and *Yes, it does provide* environmental cleanup liens or AULs information. Explain:

4. As the user of this ESA, do you have any specialized knowledge or experience related to the property or nearby properties? For example, are you involved in the same line of business as the current or former occupants of the property or an adjoining property so that you would have specialized knowledge of the chemicals and processes used by this type of business? (40 CFR 312.28)

Please checkmark the most appropriate response:

No, I do not have any specialized knowledge and/or experience related to the property or nearby properties.

□ *Yes*, I *do* have specialized knowledge and/or experience related to the property or nearby properties. Explain:

5. As the user of this ESA, based on your knowledge and experience related to the property, are you aware of any information pertaining to a reduction in value for the subject property relative to any known environmental issues?

Please checkmark the most appropriate response:

- No, 1 do not have any information about a reduction in property value relative to environmental issues.
- Yes, I do have information about a reduction in property value relative to environmental issues. Explain:
- Are you aware of commonly known or reasonably ascertainable information about the property that would help the environmental professional to identify conditions indicative of releases or threatened releases? (40 CFR 312.30)
 - a. What are the past uses of the property?

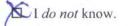
 \Box 1 do not know. XI do know. Explain: Personal residence and welding shed and vehicle starage yord.

b. What (if any) specific chemicals are present, or once were present, at the property?

I do not know.

□ I do know. Explain:

c. What (if any) spills or other chemical releases have taken place at the property?



□ I do know. Explain:

d. What (if any) environmental cleanups have taken place at the property?

I do not know.

□ I do know. Explain:

7. The purpose of this Phase I ESA is . . . (checkmark all that apply)

to assess the environmental conditions of a property, taking into account commonly and reasonably ascertainable information.

- □ to identify the possible presence of recognized environmental conditions associated with possible soil and groundwater contamination at the site.
- □ to understand potential environmental conditions that could materially impact the operation of business associated with the parcel.
- to identify the possible presence of recognized environmental conditions that could materially impact the operation of the business associated with the parcel of commercial real estate.
- 8. As the user of this ESA, based on your knowledge and experience related to the property, are there any obvious indicators that point to the presence or likely presence of contamination or hazardous materials handling at the property or adjoining properties? (40 CFR 312.31)

Please checkmark the most appropriate response:

No, I do not know and/or do not have any experience with any obvious indicators that point to the presence or likely presence of contamination at the property or adjoining properties.

□ Yes, 1 do know of and/or do have experience with obvious indicators that point to the presence or likely presence of contamination at the property or adjoining properties. Explain:

Name	Bang Ephkim
Title	Manderer
Firm	Bullocik banch LLC
Street Address	125 S Donling Creen Way
City, State, Zip Code	12 CA _ 90019
Phone Number	310 927 3675
email	barry ephraim@ Sbcglobal.net
What is the preparer's r (i.e., seller, buyer, occup employee, agent, consult	relationship to the property ant, property manager,

This questionnaire was completed by (please print):

The preparer represents that to the best of the preparer's knowledge the above statements and facts are true and correct, and to the best of the preparer's knowledge, no material facts have been suppressed or misstated.

9/0/18 Signature Date

Please fax this form to **Haro Environmental (fax 805.832.6081)**, email a copy to info@haroenv.com, or mail a copy to the following address.

Haro Environmental, Inc. 872 Higuera Street San Luis Obispo, California 93401 *Attention: Elliot Haro* Phone: (805) 204-4483



First American Title

First American Title Company

899 Pacific Street San Luis Obispo, CA 93401

Escrow Officer: Phone: Fax No.: E-Mail:

Title Officer: Phone: Fax No.: E-Mail:

E-Mail Loan Documents to:

Buyer: Property: Lisa Bertrand (805)786-2038 (866)377-9706 Ibertrand@firstam.com

Marie Christine Allen (805)786-2025 (866)397-7092 mcallen@firstam.com

Lenders please contact the Escrow Officer for email address for sending loan documents. Bullock Ranch, LLC 3584 Bullock Lane San Luis Obispo, CA 93401

PRELIMINARY REPORT

In response to the above referenced application for a policy of title insurance, this company hereby reports that it is prepared to issue, or cause to be issued, as of the date hereof, a Policy or Policies of Title Insurance describing the land and the estate or interest therein hereinafter set forth, insuring against loss which may be sustained by reason of any defect, lien or encumbrance not shown or referred to as an Exception below or not excluded from coverage pursuant to the printed Schedules, Conditions and Stipulations of said Policy forms.

The printed Exceptions and Exclusions from the coverage and Limitations on Covered Risks of said policy or policies are set forth in Exhibit A attached. *The policy to be issued may contain an arbitration clause. When the Amount of Insurance is less than that set forth in the arbitration clause, all arbitrable matters shall be arbitrated at the option of either the Company or the Insured as the exclusive remedy of the parties.* Limitations on Covered Risks applicable to the CLTA and ALTA Homeowner's Policies of Title Insurance which establish a Deductible Amount and a Maximum Dollar Limit of Liability for certain coverages are also set forth in Exhibit A. Copies of the policy forms should be read. They are available from the office which issued this report.

Please read the exceptions shown or referred to below and the exceptions and exclusions set forth in Exhibit A of this report carefully. The exceptions and exclusions are meant to provide you with notice of matters which are not covered under the terms of the title insurance policy and should be carefully considered.

It is important to note that this preliminary report is not a written representation as to the condition of title and may not list all liens, defects, and encumbrances affecting title to the land.

This report (and any supplements or amendments hereto) is issued solely for the purpose of facilitating the issuance of a policy of title insurance and no liability is assumed hereby. If it is desired that liability be assumed prior to the issuance of a policy of title insurance, a Binder or Commitment should be requested.

Dated as of August 03, 2018 at 7:30 A.M.

The form of Policy of title insurance contemplated by this report is:

ALTA/CLTA Homeowner's (EAGLE) Policy of Title Insurance (2013) and ALTA Ext Loan Policy 1056.06 (06-17-06) if the land described is an improved residential lot or condominium unit on which there is located a one-to-four family residence; or ALTA Standard Owner's Policy 2006 (WRE 06-17-06) and the ALTA Loan Policy 2006 (06-17-06) if the land described is an unimproved residential lot or condominium unit

A specific request should be made if another form or additional coverage is desired.

Title to said estate or interest at the date hereof is vested in:

Leo M. Evans, Jr., and Margaret Lelia Evans, Co-Trustees Under The Evans Family Trust Dated August 2, 2002, as to an undivided 1/2 interest and Cherie Lee Evans, a single woman, as an undivided 1/2 interest

The estate or interest in the land hereinafter described or referred to covered by this Report is:

FEE

The Land referred to herein is described as follows:

(See attached Legal Description)

At the date hereof exceptions to coverage in addition to the printed Exceptions and Exclusions in said policy form would be as follows:

- 1. General and special taxes and assessments for the fiscal year 2018-2019, a lien not yet due or payable.
- 2. The lien of supplemental taxes, if any, assessed pursuant to Chapter 3.5 commencing with Section 75 of the California Revenue and Taxation Code.
- 3. Any and all offers of dedications, conditions, restrictions, easements, notes and/or provisions shown or disclosed by the filed or recorded map referred to in the legal description including but not limited to: ROAD and incidental purposes affecting said land.

 An easement for SLOPE MAINTENANCE ALONG RAILROAD RIGHT OF WAY LINE and incidental purposes, recorded FEBRUARY 03, 1897 as <u>BOOK 31, PAGE 409</u> of Official Records. In Favor of: SOUTHERN PACIFIC RAILROAD Affects: SAID LAND

The location of the easement cannot be determined from record information.

- 5. Any facts, rights, interests or claims that may exist or arise by reason of matters, if any, disclosed by that certain Record of Survey filed AUGUST 20, 1986 in book 52, page 48.
- 6. An easement for PUBLIC ROAD, UTILITY and incidental purposes in the document recorded JUNE 07, 1990 as INSTRUMENT NO. <u>90-38260</u> of Official Records.
- 7. Any facts, rights, interests or claims that may exist or arise by reason of matters, if any, disclosed by that certain Record of Survey filed in book IN <u>BOOK 77, PAGE 43</u>, page .
- 8. Any right, title or interest of the spouse (if any) of LEO M. EVANS, JR., AND MARGARET LELIA EVANS.
- 9. Any defects, liens, encumbrances or other matters which name parties with the same or similar names as MARGARET EVANS. The name search necessary to ascertain the existence of such matters has not been completed. In order to complete this preliminary report or commitment, we will require a statement of information.
- 10. Rights of the public in and to that portion of the land lying within any Road, Street, Alley or Highway.
- 11. Water rights, claims or title to water, whether or not shown by the public records.

Prior to the issuance of any policy of title insurance, the Company will require:

12. A deed from the spouse (if any) of LEO M. EVANS, JR., AND MARGARET LELIA EVANS be recorded in the public records, or the joinder of the spouse named herein on any conveyance, encumbrance or lease to be executed by said married person.

The deed should contain the following statement:

"It is the express intent of the grantor, being the spouse of the grantee, to convey all right, title and interest of the grantor, community or otherwise, in and to the herein described property to the grantee as his/her sole and separate property."

13. With respect to the trust referred to in the vesting:

a. A certification pursuant to Section 18100.5 of the California Probate Code in a form satisfactory to the Company.

b. Copies of those excerpts from the original trust documents and amendments thereto which designate the trustee and confer upon the trustee the power to act in the pending transaction.c. Other requirements which the Company may impose following its review of the material required herein and other information which the Company may require.

INFORMATIONAL NOTES

Note: The policy to be issued may contain an arbitration clause. When the Amount of Insurance is less than the certain dollar amount set forth in any applicable arbitration clause, all arbitrable matters shall be arbitrated at the option of either the Company or the Insured as the exclusive remedy of the parties. If you desire to review the terms of the policy, including any arbitration clause that may be included, contact the office that issued this Commitment or Report to obtain a sample of the policy jacket for the policy that is to be issued in connection with your transaction.

1. General and special taxes and assessments for the fiscal year 2017-2018.

First Installment:	\$944.38, PAID
Penalty:	\$0.00
Second Installment:	\$944.38, PAID
Penalty:	\$0.00
Tax Rate Area:	003-012
A. P. No.:	053-061-053

2. This report is preparatory to the issuance of an ALTA Loan Policy. We have no knowledge of any fact which would preclude the issuance of the policy with CLTA endorsement forms 100 and 116 and if applicable, 115 and 116.2 attached.

When issued, the CLTA endorsement form 116 or 116.2, if applicable will reference a(n) Single Family Residence known as 3584 BULLOCK LANE, SAN LUIS OBISPO, CA.

3. According to the public records, there has been no conveyance of the land within a period of twenty four months prior to the date of this report, except as follows:

 A document recorded FEBRUARY 21, 2018 as INSTRUMENT NO. 18-6939 OF OFFICIAL RECORDS
 From: LEO M. EVANS AND MARGARET LELIA EVANS
 To: LEO M. EVANS, JR., AND MARGARET LELIA EVANS, CO-TRUSTEES, OR THEIR SUCCESSORS IN TRUST UNDER THE EVANS FAMILY TRUST DATED AUGUST 2, 2002

4. We find no open deeds of trust. Escrow please confirm before closing.

NOTE to proposed insured lender only: No Private transfer fee covenant, as defined in Federal Housing Finance Agency Final Rule 12 CFR Part 1228, that was created and first appears in the Public Records on or after February 8, 2011, encumbers the Title except as follows: None

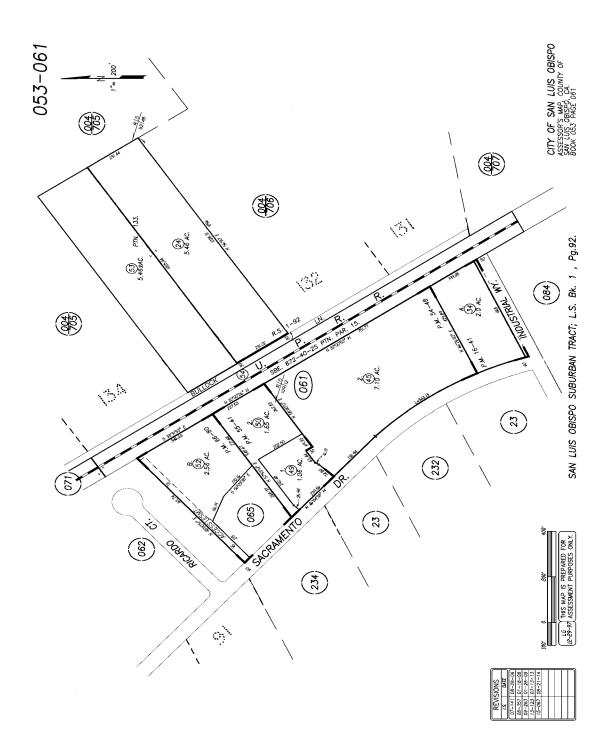
The map attached, if any, may or may not be a survey of the land depicted hereon. First American expressly disclaims any liability for loss or damage which may result from reliance on this map except to the extent coverage for such loss or damage is expressly provided by the terms and provisions of the title insurance policy, if any, to which this map is attached.

LEGAL DESCRIPTION

Real property in the City of San Luis Obispo, County of San Luis Obispo, State of California, described as follows:

THE NORTHWESTERLY ONE-HALF OF LOT 133 OF THE SAN LUIS OBISPO SUBURBAN TRACT, IN THE COUNTY OF SAN LUIS OBISPO, STATE OF CALIFORNIA, ACCORDING TO THE MAP THEREOF FILED FEBRUARY 7, 1906, IN <u>BOOK 1, PAGE 92</u> OF RECORDS OF SURVEY, IN THE OFFICE OF THE COUNTY RECORDER OF SAID COUNTY.

<u>APN</u>: 053-061-053



NOTICE

Section 12413.1 of the California Insurance Code, effective January 1, 1990, requires that any title insurance company, underwritten title company, or controlled escrow company handling funds in an escrow or subescrow capacity, wait a specified number of days after depositing funds, before recording any documents in connection with the transaction or disbursing funds. This statute allows for funds deposited by wire transfer to be disbursed the same day as deposit. In the case of cashier's checks or certified checks, funds may be disbursed the next day after deposit. In order to avoid unnecessary delays of three to seven days, or more, please use wire transfer, cashier's checks, or certified checks whenever possible.

EXHIBIT A LIST OF PRINTED EXCEPTIONS AND EXCLUSIONS (BY POLICY TYPE)

CLTA STANDARD COVERAGE POLICY – 1990

EXCLUSIONS FROM COVERAGE

The following matters are expressly excluded from the coverage of this policy and the Company will not pay loss or damage, costs, attorneys' fees or expenses which arise by reason of:

- (a) Any law, ordinance or governmental regulation (including but not limited to building or zoning laws, ordinances, or regulations) restricting, regulating, prohibiting or relating (i) the occupancy, use, or enjoyment of the land; (ii) the character, dimensions or location of any improvement now or hereafter erected on the land; (iii) a separation in ownership or a change in the dimensions or area of the land or any parcel of which the land is or was a part; or (iv) environmental protection, or the effect of any violation of these laws, ordinances or governmental regulations, except to the extent that a notice of the enforcement thereof or a notice of a defect, lien, or encumbrance resulting from a violation or alleged violation affecting the land has been recorded in the public records at Date of Policy.
 - (b) Any governmental police power not excluded by (a) above, except to the extent that a notice of the exercise thereof or notice of a defect, lien or encumbrance resulting from a violation or alleged violation affecting the land has been recorded in the public records at Date of Policy.
- Rights of eminent domain unless notice of the exercise thereof has been recorded in the public records at Date of Policy, but not excluding from coverage any taking which has occurred prior to Date of Policy which would be binding on the rights of a purchaser for value without knowledge.
- 3. Defects, liens, encumbrances, adverse claims or other matters:
 - (a) whether or not recorded in the public records at Date of Policy, but created, suffered, assumed or agreed to by the insured claimant;
 - (b) not known to the Company, not recorded in the public records at Date of Policy, but known to the insured claimant and not disclosed in writing to the Company by the insured claimant prior to the date the insured claimant became an insured under this policy;
 - (c) resulting in no loss or damage to the insured claimant;
 - (d) attaching or created subsequent to Date of Policy; or
 - (e) resulting in loss or damage which would not have been sustained if the insured claimant had paid value for the insured mortgage or for the estate or interest insured by this policy.
- 4. Unenforceability of the lien of the insured mortgage because of the inability or failure of the insured at Date of Policy, or the inability or failure of any subsequent owner of the indebtedness, to comply with the applicable doing business laws of the state in which the land is situated.
- 5. Invalidity or unenforceability of the lien of the insured mortgage, or claim thereof, which arises out of the transaction evidenced by the insured mortgage and is based upon usury or any consumer credit protection or truth in lending law.
- 6. Any claim, which arises out of the transaction vesting in the insured the estate of interest insured by this policy or the transaction creating the interest of the insured lender, by reason of the operation of federal bankruptcy, state insolvency or similar creditors' rights laws.

EXCEPTIONS FROM COVERAGE - SCHEDULE B, PART I

This policy does not insure against loss or damage (and the Company will not pay costs, attorneys' fees or expenses) which arise by reason of:

1. Taxes or assessments which are not shown as existing liens by the records of any taxing authority that levies taxes or assessments on real property or by the public records.

Proceedings by a public agency which may result in taxes or assessments, or notices of such proceedings, whether or not shown by the records of such agency or by the public, records.

- 2. Any facts, rights, interests, or claims which are not shown by the public records but which could be ascertained by an inspection of the land or which may be asserted by persons in possession thereof.
- 3. Easements, liens or encumbrances, or claims thereof, not shown by the public records.
- 4. Discrepancies, conflicts in boundary lines, shortage in area, encroachments, or any other facts which a correct survey would disclose, and which are not shown by the public records.
- 5. (a) Unpatented mining claims; (b) reservations or exceptions in patents or in Acts authorizing the issuance thereof; (c) water rights, claims or title to water, whether or not the matters excepted under (a), (b) or (c) are shown by the public records.
- 6. Any lien or right to a lien for services, labor or material not shown by the public records.

CLTA/ALTA HOMEOWNER'S POLICY OF TITLE INSURANCE (12-02-13) EXCLUSIONS

In addition to the Exceptions in Schedule B, You are not insured against loss, costs, attorneys' fees, and expenses resulting from:

- 1. Governmental police power, and the existence or violation of those portions of any law or government regulation concerning:
 - a. building;
 - b. zoning;
 - c. land use;

- d. improvements on the Land;
- e. land division; and
- f. environmental protection.
- This Exclusion does not limit the coverage described in Covered Risk 8.a., 14, 15, 16, 18, 19, 20, 23 or 27.
- 2. The failure of Your existing structures, or any part of them, to be constructed in accordance with applicable building codes. This Exclusion does not limit the coverage described in Covered Risk 14 or 15.
 - The right to take the Land by condemning it. This Exclusion does not limit the coverage described in Covered Risk 17.
- 4. Risks:

3.

- a. that are created, allowed, or agreed to by You, whether or not they are recorded in the Public Records;
- b. that are Known to You at the Policy Date, but not to Us, unless they are recorded in the Public Records at the Policy Date; c. that result in no loss to You; or
- d. that first occur after the Policy Date this does not limit the coverage described in Covered Risk 7, 8.e., 25, 26, 27 or 28.
- 5. Failure to pay value for Your Title.
- 6. Lack of a right:
 - a. to any land outside the area specifically described and referred to in paragraph 3 of Schedule A: and b. in streets, alleys, or waterways that touch the Land.
 - This Exclusion does not limit the coverage described in Covered Risk 11 or 21.
- 7. The transfer of the Title to You is invalid as a preferential transfer or as a fraudulent transfer or conveyance under federal bankruptcy, state insolvency, or similar creditors' rights laws.
- 8. Contamination, explosion, fire, flooding, vibration, fracturing, earthquake, or subsidence.
- 9. Negligence by a person or an Entity exercising a right to extract or develop minerals, water, or any other substances.

LIMITATIONS ON COVERED RISKS

Your insurance for the following Covered Risks is limited on the Owner's Coverage Statement as follows: For Covered Risk 16, 18, 19, and 21 Your Deductible Amount and Our Maximum Dollar Limit of Liability shown in Schedule A. The deductible amounts and maximum dollar limits shown on Schedule A are as follows:

	Your Deductible Amount	Our Maximum Dollar Limit of Liability
Covered Risk 16:	1% of Policy Amount Shown in Schedule A or \$2,500 (whichever is less)	\$10,000
Covered Risk 18:	1% of Policy Amount Shown in Schedule A or \$5,000 (whichever is less)	\$25,000
Covered Risk 19:	1% of Policy Amount Shown in Schedule A or \$5,000 (whichever is less)	\$25,000
Covered Risk 21:	1% of Policy Amount Shown in Schedule A or \$2,500 (whichever is less)	\$5,000

2006 ALTA LOAN POLICY (06-17-06)

EXCLUSIONS FROM COVERAGE

The following matters are expressly excluded from the coverage of this policy, and the Company will not pay loss or damage, costs, attorneys' fees, or expenses that arise by reason of:

- 1. (a) Any law, ordinance, permit, or governmental regulation (including those relating to building and zoning) restricting, regulating, prohibiting, or relating to
 - (i) the occupancy, use, or enjoyment of the Land;
 - (ii) the character, dimensions, or location of any improvement erected on the Land;
 - (iii) the subdivision of land; or
 - (iv) environmental protection;

or the effect of any violation of these laws, ordinances, or governmental regulations. This Exclusion 1(a) does not modify or limit the coverage provided under Covered Risk 5.

(b) Any governmental police power. This Exclusion 1(b) does not modify or limit the coverage provided under Covered Risk 6.

- 2. Rights of eminent domain. This Exclusion does not modify or limit the coverage provided under Covered Risk 7 or 8.
- 3. Defects, liens, encumbrances, adverse claims, or other matters
- (a) created, suffered, assumed, or agreed to by the Insured Claimant;

(b) not Known to the Company, not recorded in the Public Records at Date of Policy, but Known to the Insured Claimant and not disclosed in writing to the Company by the Insured Claimant prior to the date the Insured Claimant became an Insured under this policy;

(c) resulting in no loss or damage to the Insured Claimant;

(d) attaching or created subsequent to Date of Policy (however, this does not modify or limit the coverage provided under Covered Risk 11, 13, or 14); or

- (e) resulting in loss or damage that would not have been sustained if the Insured Claimant had paid value for the Insured Mortgage.
- 4. Unenforceability of the lien of the Insured Mortgage because of the inability or failure of an Insured to comply with applicable doing-business laws of the state where the Land is situated.
- 5. Invalidity or unenforceability in whole or in part of the lien of the Insured Mortgage that arises out of the transaction evidenced by the Insured Mortgage and is based upon usury or any consumer credit protection or truth-in-lending law.
- 6. Any claim, by reason of the operation of federal bankruptcy, state insolvency, or similar creditors' rights laws, that the transaction creating the lien of the Insured Mortgage, is
 - (a) a fraudulent conveyance or fraudulent transfer, or
 - (b) a preferential transfer for any reason not stated in Covered Risk 13(b) of this policy.
- Any lien on the Title for real estate taxes or assessments imposed by governmental authority and created or attaching between Date of Policy and the date of recording of the Insured Mortgage in the Public Records. This Exclusion does not modify or limit the coverage provided under Covered Risk 11(b).

The above policy form may be issued to afford either Standard Coverage or Extended Coverage. In addition to the above Exclusions from Coverage, the Exceptions from Coverage in a Standard Coverage policy will also include the following Exceptions from Coverage:

EXCEPTIONS FROM COVERAGE

[Except as provided in Schedule B - Part II,[t[or T]his policy does not insure against loss or damage, and the Company will not pay costs, attorneys' fees or expenses, that arise by reason of:

[PART I

[The above policy form may be issued to afford either Standard Coverage or Extended Coverage. In addition to the above Exclusions from Coverage, the Exceptions from Coverage in a Standard Coverage policy will also include the following Exceptions from Coverage:

- (a) Taxes or assessments that are not shown as existing liens by the records of any taxing authority that levies taxes or assessments on real property or by the Public Records; (b) proceedings by a public agency that may result in taxes or assessments, or notices of such proceedings, whether or not shown by the records of such agency or by the Public Records.
- 2. Any facts, rights, interests, or claims that are not shown by the Public Records but that could be ascertained by an inspection of the Land or that may be asserted by persons in possession of the Land.
- 3. Easements, liens or encumbrances, or claims thereof, not shown by the Public Records.
- 4. Any encroachment, encumbrance, violation, variation, or adverse circumstance affecting the Title that would be disclosed by an accurate and complete land survey of the Land and not shown by the Public Records.
- 5. (a) Unpatented mining claims; (b) reservations or exceptions in patents or in Acts authorizing the issuance thereof; (c) water rights, claims or title to water, whether or not the matters excepted under (a), (b), or (c) are shown by the Public Records.
- 6. Any lien or right to a lien for services, labor or material not shown by the public records.

PART II

In addition to the matters set forth in Part I of this Schedule, the Title is subject to the following matters, and the Company insures against loss or damage sustained in the event that they are not subordinate to the lien of the Insured Mortgage:]

2006 ALTA OWNER'S POLICY (06-17-06)

EXCLUSIONS FROM COVERAGE

The following matters are expressly excluded from the coverage of this policy, and the Company will not pay loss or damage, costs, attorneys' fees, or expenses that arise by reason of:

- 1. (a) Any law, ordinance, permit, or governmental regulation (including those relating to building and zoning) restricting, regulating, prohibiting, or relating to
 - (i) the occupancy, use, or enjoyment of the Land;
 - (ii) the character, dimensions, or location of any improvement erected on the Land;
 - (iii) the subdivision of land; or
 - (iv) environmental protection;

or the effect of any violation of these laws, ordinances, or governmental regulations. This Exclusion 1(a) does not modify or limit the coverage provided under Covered Risk 5.

(b) Any governmental police power. This Exclusion 1(b) does not modify or limit the coverage provided under Covered Risk 6.

- 2. Rights of eminent domain. This Exclusion does not modify or limit the coverage provided under Covered Risk 7 or 8.
- 3. Defects, liens, encumbrances, adverse claims, or other matters
- (a) created, suffered, assumed, or agreed to by the Insured Claimant;

(b) not Known to the Company, not recorded in the Public Records at Date of Policy, but Known to the Insured Claimant and not disclosed in writing to the Company by the Insured Claimant prior to the date the Insured Claimant became an Insured under this policy;

(c) resulting in no loss or damage to the Insured Claimant;

(d) attaching or created subsequent to Date of Policy (however, this does not modify or limit the coverage provided under Covered Risk 9 or 10); or

(e) resulting in loss or damage that would not have been sustained if the Insured Claimant had paid value for the Title.

4. Any claim, by reason of the operation of federal bankruptcy, state insolvency, or similar creditors' rights laws, that the transaction vesting the Title as shown in Schedule A, is

- (a) a fraudulent conveyance or fraudulent transfer, or
- (b) a preferential transfer for any reason not stated in Covered Risk 9 of this policy.
- 5. Any lien on the Title for real estate taxes or assessments imposed by governmental authority and created or attaching between Date of Policy and the date of recording of the deed or other instrument of transfer in the Public Records that vests Title as shown in Schedule A.

The above policy form may be issued to afford either Standard Coverage or Extended Coverage. In addition to the above Exclusions from Coverage, the Exceptions from Coverage in a Standard Coverage policy will also include the following Exceptions from Coverage:

EXCEPTIONS FROM COVERAGE

This policy does not insure against loss or damage, and the Company will not pay costs, attorneys' fees or expenses, that arise by reason of: [The above policy form may be issued to afford either Standard Coverage or Extended Coverage. In addition to the above Exclusions from Coverage, the Exceptions from Coverage in a Standard Coverage policy will also include the following Exceptions from Coverage:

- (a) Taxes or assessments that are not shown as existing liens by the records of any taxing authority that levies taxes or assessments on real property or by the Public Records; (b) proceedings by a public agency that may result in taxes or assessments, or notices of such proceedings, whether or not shown by the records of such agency or by the Public Records.
- 2. Any facts, rights, interests, or claims that are not shown by the Public Records but that could be ascertained by an inspection of the Land or that may be asserted by persons in possession of the Land.
- 3. Easements, liens or encumbrances, or claims thereof, not shown by the Public Records.
- 4. Any encroachment, encumbrance, violation, variation, or adverse circumstance affecting the Title that would be disclosed by an accurate and complete land survey of the Land and not shown by the Public Records.
- 5. (a) Unpatented mining claims; (b) reservations or exceptions in patents or in Acts authorizing the issuance thereof; (c) water rights, claims or title to water, whether or not the matters excepted under (a), (b), or (c) are shown by the Public Records.
- 6. Any lien or right to a lien for services, labor or material not shown by the Public Records.
- 7. [Variable exceptions such as taxes, easements, CC&R's, etc. shown here.]

ALTA EXPANDED COVERAGE RESIDENTIAL LOAN POLICY (07-26-10)

EXCLUSIONS FROM COVERAGE

The following matters are expressly excluded from the coverage of this policy, and the Company will not pay loss or damage, costs, attorneys' fees, or expenses that arise by reason of:

- 1. (a) Any law, ordinance, permit, or governmental regulation (including those relating to building and zoning) restricting, regulating, prohibiting, or relating to
 - (i) the occupancy, use, or enjoyment of the Land;
 - (ii) the character, dimensions, or location of any improvement erected on the Land;
 - (iii) the subdivision of land; or
 - (iv) environmental protection;

or the effect of any violation of these laws, ordinances, or governmental regulations. This Exclusion 1(a) does not modify or limit the coverage provided under Covered Risk 5, 6, 13(c), 13(d), 14 or 16.

(b) Any governmental police power. This Exclusion 1(b) does not modify or limit the coverage provided under Covered Risk 5, 6, 13(c), 13(d), 14 or 16.

- 2. Rights of eminent domain. This Exclusion does not modify or limit the coverage provided under Covered Risk 7 or 8.
- 3. Defects, liens, encumbrances, adverse claims, or other matters
- (a) created, suffered, assumed, or agreed to by the Insured Claimant;

(b) not Known to the Company, not recorded in the Public Records at Date of Policy, but Known to the Insured Claimant and not disclosed in writing to the Company by the Insured Claimant prior to the date the Insured Claimant became an Insured under this policy; (c) resulting in no loss or damage to the Insured Claimant;

(d) attaching or created subsequent to Date of Policy (however, this does not modify or limit the coverage provided under Covered Risk 11, 16, 17, 18, 19, 20, 21, 22, 23, 24, 27 or 28); or

(e) resulting in loss or damage that would not have been sustained if the Insured Claimant had paid value for the Insured Mortgage.

- 4. Unenforceability of the lien of the Insured Mortgage because of the inability or failure of an Insured to comply with applicable doing-business laws of the state where the Land is situated.
- 5. Invalidity or unenforceability in whole or in part of the lien of the Insured Mortgage that arises out of the transaction evidenced by the Insured Mortgage and is based upon usury or any consumer credit protection or truth-in-lending law. This Exclusion does not modify or limit the coverage provided in Covered Risk 26.
- 6. Any claim of invalidity, unenforceability or lack of priority of the lien of the Insured Mortgage as to Advances or modifications made after the

Insured has Knowledge that the vestee shown in Schedule A is no longer the owner of the estate or interest covered by this policy. This Exclusion does not modify or limit the coverage provided in Covered Risk 11.

- 7. Any lien on the Title for real estate taxes or assessments imposed by governmental authority and created or attaching subsequent to Date of Policy. This Exclusion does not modify or limit the coverage provided in Covered Risk 11(b) or 25.
- 8. The failure of the residential structure, or any portion of it, to have been constructed before, on or after Date of Policy in accordance with applicable building codes. This Exclusion does not modify or limit the coverage provided in Covered Risk 5 or 6.
- 9. Any claim, by reason of the operation of federal bankruptcy, state insolvency, or similar creditors' rights laws, that the transaction creating the lien of the Insured Mortgage, is
 - (a) a fraudulent conveyance or fraudulent transfer, or
- (b) a preferential transfer for any reason not stated in Covered Risk 27(b) of this policy.
- 10. Contamination, explosion, fire, flooding, vibration, fracturing, earthquake, or subsidence.
- 11. Negligence by a person or an Entity exercising a right to extract or develop minerals, water, or any other substances.



Privacy Information

We Are Committed to Safeguarding Customer Information

In order to better serve your needs now and in the future, we may ask you to provide us with certain information. We understand that you may be concerned about what we will do with such information - particularly any personal or financial information. We agree that you have a right to know how we will utilize the personal information you provide to us. Therefore, together with our subsidiaries we have adopted this Privacy Policy to govern the use and handling of your personal information.

Applicability

This Privacy Policy governs our use of the information that you provide to us. It does not govern the manner in which we may use information we have obtained from any other source, such as information obtained from a public record or from another person or entity. First American has also adopted broader guidelines that govern our use of personal information regardless of its source. First American calls these guidelines its Fair Information Values.

Types of Information

- epending upon which of our services you are utilizing, the types of nonpublic personal information that we may collect include:

 Information we receive from you on applications, forms and in other communications to us which the service include:
 - Information we receive from you on applications, forms and in other communications to us, whether in writing, in person, by telephone or any other means; Information about your transactions with us, our affiliated companies, or others; and
- Information we receive from a consumer reporting agency.

Use of Information

We request information from you for our own legitimate business purposes and not for the benefit of any nonaffiliated party. Therefore, we will not release your information to nonaffiliated parties except: (1) as necessary for us to provide the product or service you have requested of us; or (2) as permitted by law. We may, however, store such information indefinitely, including the period after which any customer relationship has ceased. Such information may be used for any internal purpose, such as quality control efforts or customer analysis. We may also provide all of the types of nonpublic personal information listed above to one or more of our affiliated companies. Such affiliated companies include financial service providers, such as title insurers, property and casualty insurers, and trust and investment advisory companies, or companies involved in real estate services, such as appraisal companies, home warranty companies and escrow companies. Furthermore, we may also provide all the information we collect, as described above, to companies that perform marketing services on our behalf, on behalf of our affiliated companies or to other financial institutions with whom we or our affiliated companies have joint marketing agreements.

Former Customers

Even if you are no longer our customer, our Privacy Policy will continue to apply to you.

Confidentiality and Security

We will use our best efforts to ensure that no unauthorized parties have access to any of your information. We restrict access to nonpublic personal information about you to those individuals and entities who need to know that information to provide products or services to you. We will use our best efforts to train and oversee our employees and agents to ensure that your information will be handled responsibly and in accordance with this Privacy Policy and First American's Fair Information Values. We currently maintain physical, electronic, and procedural safeguards that comply with federal regulations to guard your nonpublic personal information.

Information Obtained Through Our Web Site

First American Financial Corporation is sensitive to privacy issues on the Internet. We believe it is important you know how we treat the information about you we receive on the Internet. In general, you can visit First American or its affiliates' Web sites on the World Wide Web without telling us who you are or revealing any information about yourself. Our Web servers collect the domain names, not the e-mail addresses, of visitors. This information is aggregated to measure the number of visits, average time spent on the site, pages viewed and similar information. First

American uses this information to reasoure the use of our site and to develop ideas to improve the content of our site. There are times, however, when we may need information from you, such as your name and email address. When information is needed, we will use our best efforts to let you know at the time of collection how we will use the personal information. Usually, the personal information we collect is used only by us to respond to your inquiry, process an order or allow you to access specific account/profile information. If you choose to share any personal information with us, we will only use it in accordance with the policies outlined above

Business Relationships

First American Financial Corporation's site and its affiliates' sites may contain links to other Web sites. While we try to link only to sites that share our high standards and respect for privacy, we are not responsible for the content or the privacy practices employed by other sites.

Cookies

Some of First American's Web sites may make use of "cookie" technology to measure site activity and to customize information to your personal tastes. A cookie is an element of data that a Web site can send to your browser, which may then store the cookie on your hard drive. FirstAm.com uses stored cookies. The goal of this technology is to better serve you when visiting our site, save you time when you are here and to provide you with a more meaningful and

productive Web site experience. Fair Information Values

Fairness We consider consumer expectations about their privacy in all our businesses. We only offer products and services that assure a favorable balance between consumer benefits and consumer

Public Record We believe that an open public record creates significant value for society, enhances consumer choice and creates consumer opportunity. We actively support an open public record and emphasize its importance and contribution to our economy.

Use We believe we should behave responsibly when we use information about a consumer in our business. We will obey the laws governing the collection, use and dissemination of data. **Accuracy** We will take reasonable steps to help assure the accuracy of the data we collect, use and disseminate. Where possible, we will take reasonable steps to correct inaccurate information. When, as with the public record, we cannot correct inaccurate information, we will take all reasonable steps to assist consumers in identifying the source of the erroneous data so that the consumer can secure the required corrections.

Education We endeavor to educate the users of our products and services, our employees and others in our industry about the importance of consumer privacy. We will instruct our employees on our fair information values and on the responsible collection and use of data. We will encourage others in our industry to collect and use information in a responsible manner. Security We will maintain appropriate facilities and systems to protect against unauthorized access to and corruption of the data we maintain.

Form 50-PRIVACY (9/1/10)

Page 1 of 1

Privacy Information (2001-2010 First American Financial Corporation)

APPENDIX C

PHOTOLOG

Phase I Environmental Site Assessment – Haro Environmental, Inc. **3584 Bullock Lane, San Luis Obispo, CA** Date Photos Taken: August 29, 2018



Photo #1 View of the Site from Bullock Lane, facing northeast.



Photo #3 View of the north side of the Site and property to the west, facing northwest.



Photo #5 View of the southern property boundary and railroad tracks to the south, facing west.



Photo #2 View of the north side of the Site and undeveloped land to the east, facing east.



Photo #4 View of the southern property boundary and railroad tracks to the south, facing east.



Photo #6 View of the welding shed, facing southwest.

Phase I Environmental Site Assessment – Haro Environmental, Inc. **3584 Bullock Lane, San Luis Obispo, CA** Date Photos Taken: August 29, 2018



Photo #7 View of auto storage near the center of the Site (typical), facing southeast.



Photo #9 View of the center of the Site, facing south.



Photo #11 View of 55-gallon drums, facing north.



Photo #8 View of used tires near the center of the Site, facing east.



Photo #10 View of oil storage, facing northeast.



Photo #12 View of the a water AST, facing west.

Phase I Environmental Site Assessment – Haro Environmental, Inc. **3584 Bullock Lane, San Luis Obispo, CA** Date Photos Taken: August 29, 2018



Photo #13 View of a water AST, facing southwest.



Photo #14 View of stained asphalt (typical).



Photo #15 View of the welding shed, facing south.



Photo #17 View of the front of the residence, facing northeast.



Photo #16 View of the groundwater well shed, facing southeast.



Photo #18 View of the barn, facing north.

APPENDIX D

QUALIFICATIONS



ELLIOT R. HARO

Principal Scientist

Mr. Haro is the founding principal of Haro Environmental, Inc. With over 14 years of experience in the environmental field, Mr. Haro has directed, managed and performed environmental site assessments and remediation activities. Mr. Haro's project management experience includes proposal and cost estimate preparation for site assessments and remediation projects, design of soil and groundwater remediation systems, in-house staff and subcontractor coordination, technical report preparation, and permit acquisition. Mr. Haro has managed and performed numerous Phase I and Phase II Environmental Site Assessments (ESAs) as well as site investigation and remediation field activities including air, soil, groundwater, and surface water sampling, groundwater monitoring well installations, and remediation system operations and maintenance. He has prepared various environmental reports including site assessment reports, feasibility studies, remedial/corrective action plans, remedial work plans and health-based risk evaluations. Mr. Haro is familiar with the regulatory process and has consulted with both local and regional agencies on Client's behalf for work plan approvals and modifications. Mr. Haro's technical expertise includes evaluation, design and implementation of innovative in-situ groundwater treatment technologies including enhanced bioremediation and in-situ chemical oxidation.

EXPERTISE

- Phase I and II Environmental Site Assessments
- Soil and Groundwater Investigations
- Soil and Groundwater Remediation
- Project Management
- Remediation Technology Evaluation
- Site Characterization
- Remediation System Operations and Maintenance
- Health Risk Evaluations
- Feasibility Studies
- Data Analysis and Management
- Construction Oversight
- Permitting Environmental and Construction

WORK HISTORY

- Haro Environmental, Inc.
- Equipoise Corporation
- Rincon Consultants, Inc.,
- TN & Associates
- Environmental Biotechnology Inst.
- Creek Environmental Laboratory

2013 to Present 2007 to 2013 2004 to 2007 2003 to 2004 2002 to 2004 1999 to 2002

EDUCATION AND CERTIFICATIONS

- Registered Environmental Assessor I (REA I), California, No. 30228 (Former; DTSC discontinued the REA program effective July1, 2012)
- M.S., Agriculture Soil Science Specialization, California Polytechnic State University, San Luis Obispo, CA
- B.S., Soil Science, California Polytechnic State University, San Luis Obispo, CA
- OSHA and EPA 40-hour safety training and 8-hour hazardous materials refresher courses

PROJECT DESCRIPTIONS

Retail Service Station Portfolio, Various Locations, CA

- Groundwater Monitoring and Sampling Management
- In-Situ Bioremediation
- Permitting
- Regulatory Agency
 Negotiations
- Quarterly Reporting
- Target compounds: Hydrocarbons and MTBE
- Interim Remedial Action Plans
- Remedial and Corrective Action Plans
- Health and Safety
- Remediation
- System Design
- Multiphase and Dual Phase Extraction Systems

Managed project activities for monitoring and cleanup of multiple gas station facilities throughout Northern, Central and Southern California. Evaluated in-situ and ex-situ treatment options for source zone reduction and off-site containment of contaminants. Performed and managed operations and maintenance activities on remediation systems and prepared quarterly remediation reports. Prepared quarterly groundwater monitoring reports for agency submittal and approval. Prepared corrective actions plans and remedial action plans for implementation of mobile high vacuum dual phase extraction, multi-phase extraction, and dual-phase extraction systems. Designed and permitted innovative groundwater remediation approaches including enhanced aerobic bioremediation using ORC®. Negotiated with overseeing agencies for acceptance of proposed remedial actions.

Phase I Environmental Site Assessment, Remediation Engineering Evaluation, & Indoor Air Quality Assessment, Former Aircraft Manufacturing Facility, Playa Vista, CA

- Phase I ESA
- Remediation System
 Performance Evaluation
- Historic Chlorinated VOC and Hydrocarbon Use
- 550,000 Square Feet of Building Space

Performed a Phase I ESA for an approximately 38-acre site developed with 8 historic structures totaling approximately 550,000 square feet. Historic aircraft manufacturing resulted in chlorinated VOCs and petroleum hydrocarbon impacts to soil and groundwater. Identified recognized environmental conditions (RECs) at 11 source areas. Consulted client on extent of environmental liabilities and potential

Mr. ELLIOT R. HARO – PRINCIPAL SCIENTIST

environmental costs. Evaluated the performance of the on-site dual-phase extraction system targeting identified source areas. Developed potential life-cycle costs for the existing remediation system, and costs for remediation of metals contaminated soil. Performed an indoor air survey to assess potential impacts from the historic aircraft manufacturing operations on indoor air quality. Indoor air study results were compared to published regulatory thresholds and calculated site-specific health risks.

Soil and Groundwater Remediation of Chlorinated Solvents using Chemical Oxidation, Former Aerospace Manufacturing Facility, Newbury Park, CA

- Groundwater Monitoring and Sampling Management
- In-Situ Chemical Oxidation using Potassium Permanganate
- Injection andPlan PreparateMonitoring WellPlan PreparateInstallationsLead AgencyNegotiationsNegotiations Injection and
- Quarterly WDR Reporting
- Target compounds: Chlorinated VOCs
- Health and Safety Plan Preparation

Managed in-situ chemical oxidation injections for remediation of soil and groundwater impacted with the chlorinated solvents TCE and PCE. Negotiated with the lead agency (LARWQCB) for revised Waste Discharge Requirements (WDR) and amendments to the original work plan. Developed and implemented a site-specific health and safety plan to protect the health and safety of workers and the environment from accidental exposure to the chemical oxidant. Oversaw the installation of 35 injection wells and 14 dual-nested monitoring wells, and the injection of approximately 12,000 pounds of potassium permanganate. Conducted performance evaluation sampling per WDR requirements, and prepared and submitted quarterly WDR monitoring reports to the regulatory agency.

Soil and Groundwater Remediation of Chlorinated Solvents, Soil Source Zone Removal and In-Situ Bioremediation, Former Industrial Facility, Los Angeles, CA.

- Groundwater Monitoring and Sampling Management
- Large Diameter Auger Excavation
- Enhanced Anaerobic Bioremediation
- Soil Vapor Survey
- Injection and Monitoring Well Installations
- Quarterly WDR Reporting
- Target compounds:
- Farget compounds Chlorinated VOCs
 Health and Safety Plan Preparation
 Lead Agency
 - Negotiations

Managed soil and groundwater investigation and remediation activities for a site with soil and perched groundwater water zone with chlorinated hydrocarbons present. A Remedial Action Plan (RAP) was developed and approved by the LARWQCB to remediate soil and groundwater at the site. Because site constraints precluded the use of conventional excavation approaches without extensive shoring requirements, soil remediation activities included the design and implementation of source area soil removal using large diameter augers. Groundwater remediation activities included acquisition of a Waste Discharge Requirement (WDR) permit from the LARWQCB for injection of HRC® into the perched zone, injection design, and implementation of an Enhanced Anaerobic Biodegradation approach to stimulate by injecting HRC®.

RCRA Facility Closure, Former Hazardous Waste Handling Facility, Wilmington, CA

- Lead Agency: DTSC
- RCRA Hazardous Waste Permit Closure
- Port of Los Angeles Permitting
- Health and Safety Plan Preparation
- DTSC Approval of Work Plan Updates and Modifications

Managed work plan modification/updating and permitting for a closure of a RCRA hazardous waste permit under DTSC oversight. This former hazardous waste handling facility was the subject of an enforcement action by the lead regulatory agency and resulted in the conviction of the former operator. The chemicals associated with the facility included VOCs and petroleum hydrocarbons. Negotiated with DTSC for work plan modification resulting in a reduction of \$70,000 in the sampling costs.

Feasibility Study, Former Aerospace Testing Facility, CA

- Chlorinated VOCs
- In-Situ and Ex-Situ
- Emergent Compounds 1,4-dioxane and NDMA
- Treatment Options
- ٠ Conforming to Lead Agency Requirements

Provided technical assistance for preparation of a feasibility study for remediation of a 2,800-acre former test site facility being closed after 50 years of storied operations. The feasibility study in part addressed the emergent chemicals 1,4-dioxane and Nnitrosodimethylamine (NDMA). These chemicals are somewhat recalcitrant in the environment and are the subject of research at many DOD-sponsored projects. Evaluated innovative remedial alternatives including enhanced aerobic bioremediation and in-situ chemical oxidation. Prepared a bench-scale work plan and reported the findings evaluating sodium persulfate and propane to reduce NDMA concentrations in groundwater.

Former Oil Field Sumps Assessment and Remediation, Santa Maria Valley, CA

- Sump Assessment and Remediation
- Remediation construction

- Target compounds: Metals, volatile and semi-volatile organics, hydrocarbons,
- Soil Excavation
- Health and Safety Plan Preparation

Project manager for sump assessment and remediation activities for multiple land leases within the Santa Maria Valley. Former oil field features were identified by reviewing historic maps and aerial photographs. The lateral and vertical limits of identified features were assessed in the field using direct push technology. Nonhazardous sump material was excavated and transported to a local landfill for reuse. Confirmation samples were collected and based on the results, closure reports were prepared and submitted to the lead oversight agency (County Santa Barbara Fire Prevention Division).

Operations and Maintenance, Ex-situ Bioremediation, San Luis Obispo, CA

- Groundwater monitoring well installation
- Remediation construction Vapor extraction

system O&M

- Soil Excavation • • Field safety
 - coordinator

• Groundwater sampling

Feasibility Study and Remedial Action Plan, Thousand Oaks, CA

- Project Coordinator
- Conducted dual phase
- Managed and performed O & M

- Permitting
- Oversee field activities
 extraction events

Site Investigations, Multiple Clients

- Oversee well installation
- Oversee boring installation
- Remediation construction
- Perform Monitoring and Optimization.
- Soil and Soil Vapor Sampling
 - Risk Analysis
- Managed Subcontractors
- Construction

Publications

Roth, A. E., Lingle, E. L., Haro, E. R., Stark, J. M., Unkefer, P. J. and Kitts, C. L. 2005. Sample Preservation Method and Storage Time Can Affect 16S rRNA Terminal Restriction Fragment Patterns Made From Soil DNA. Soil Biology and Biochemistry.

Haro Environmental, Inc.

Page 5