# GLENN COUNTY Planning & Community Development Services Agency

225 North Tehama Street Willows, CA 95988 530.934.6540 www.countyofglenn.net



## NOTICE OF EARLY CONSULTATION & REQUEST FOR REVIEW

#### COUNTY DEPARTMENTS/DISTRICTS

DATE:

#### STATE AGENCIES

<ul> <li>Glenn County Agricultural Commissioner</li> <li>Glenn County Air Pollution Control District/CUPA</li> <li>Glenn County Assessor</li> <li>Glenn County Building Inspector</li> <li>Glenn County Engineering &amp; Surveying Division</li> <li>Glenn County Environmental Health Department</li> <li>Glenn County Sheriff's Department</li> <li>Glenn County Board of Supervisors</li> <li>Glenn County Planning Commission</li> <li>Glenn LAFCO</li> <li>FEDERAL AGENCIES</li> <li>U.S. Army Corps of Engineers</li> <li>U.S. Fish and Wildlife Service</li> <li>U.S. Department of Agriculture</li> <li>U.S. Bureau of Reclamation - Willows</li> </ul>	<ul> <li>Central Valley Flood Protection Board</li> <li>Central Valley Regional Water Quality Control Board (RWQCB)</li> <li>State Water Resources Control Board – Division of Drinking Water</li> <li>Department of Alcoholic Beverage Control (ABC)</li> <li>Department of Conservation, Division of Land Resource Protection</li> <li>Department of Conservation, Office of Mine Reclamation (OMR)</li> <li>Department of Conservation, Division of Oil, Gas, and Geothermal Resources</li> <li>Department of Fish and Wildlife</li> <li>Department of Food and Agriculture</li> <li>Department of Forestry and Fire Protection (Cal Fire)</li> <li>Department of Public Health</li> <li>Department of Toxic Substances Control (DTSC)</li> <li>Department of Water Resources (DWR)</li> <li>Office of the State Fire Marshall</li> <li>CalRecycle</li> </ul>
<u>OTHER</u>	
<ul> <li>Orland Unit Water</li> <li>California Water Service Co. (Chico)</li> <li>Sacramento River National Wildlife Refuge</li> <li>City of Willows</li> <li>Comcast Cable (Chico Office)</li> <li>Community Services District:</li> <li>Pacific Gas and Electric Company (PG&amp;E)</li> <li>Fire Protection District: Orland</li> <li>Glenn County Resource Conservation District</li> <li>School District: Orland</li> </ul>	<ul> <li>Northeast Center of the California Historical Resources Information System</li> <li>Grindstone Rancheria of Wintun-Wailaki</li> <li>Paskenta Band of Nomlaki Indians</li> <li>Mechoopda Indian Tribe of Chico Rancheria</li> <li>Colusa Indian Community Council Cachi Dehe Band of Wintun Indians</li> </ul>

PROJECT:	Conditional Use Permit 2020-006
	Retail Sales Facility

November 18, 2020

PLANNER: Greg Conant, Assistant Planner; <u>gconant@countyofglenn.net</u>

APPLICANT/	Ajit Grewal
LANDOWNER:	6323 County Road 18
	Orland, CA, 95963
ENGINEER:	Jeff Cunha – CjC Construction
	4826 4 <sup>th</sup> Avenue
	Orland, CA 95963

PROPOSAL: Conditional Use Permit 2020-006 Retail Sales Facility

Ajit Grewal has applied for a Conditional Use Permit to establish a retail sales facility for the commercial sales of nuts and vegetables. The facility is proposed to operate on weekends and transition to daily operations. The facility is anticipated to have one employee. Deliveries are anticipated to be less than one per week. No new structures are being proposed, the retail sales will be conducted from an existing modular building approximate 30 feet by 40 feet. In addition to the proposed retail facility, a commercial bathroom is also proposed.

Additional project information/documentation has been included. Please refer to the attached application and plot plan.

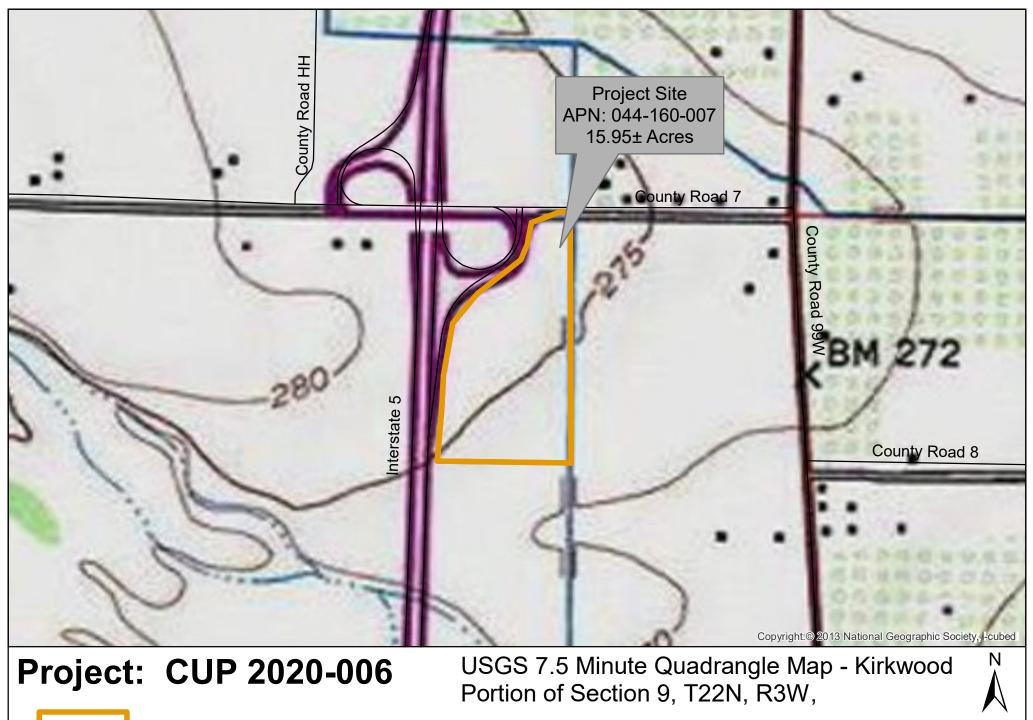
- LOCATION: The project site is 6455 County Road 7, approximately 2-miles north of Orland; located on the south side of County Road 7, west of County Road 99W, north of Stony Creek and east of Interstate 5, within the unincorporated area of Glenn County, California.
- ZONING: "AE-20" Exclusive Agriculture Zone (17-acre minimum parcel size)
- GENERAL PLAN: "General Agriculture"
- APN: 044-160-007 (15.95± acres)
- FLOOD ZONES: Flood Zone "X" according to Flood Insurance Rate Map (FIRM) No. 06007C165D, dated August 5, 2010 issued by the Federal Emergency Management Agency (FEMA). Flood Zone "X" (unshaded) consists of areas of minimal risk outside the 1-percent and 0.2-percent annual chance floodplains. No base flood elevations or base flood depths are shown within this zone.

The Glenn County Planning Division is requesting comments on this proposal for determination of completeness, potential constraints, and/or proposed conditions of approval. If comments are not received by **Monday, December 21, 2020**, it is assumed that there are no specific comments to be included in the initial analysis of the project. Comments submitted by e-mail are welcomed. Thank you for considering this matter.

### AGENCY COMMENTS:

Please consider the following:

- 1. Is the information in the application complete enough to analyze impacts and conclude review?
- 2. Comments may include project-specific code requirements unique to the project. Cite code section and document (i.e. General Plan, Subdivision Map Act, etc.).
- 3. What are the recommended Conditions of Approval for this project and justification for each Condition? When should each Condition be accomplished (i.e. prior to any construction at the site, prior to recording the parcel map, filing the Final Map, or issuance of a Certificate of Occupancy, etc.)?
- 4. Are there significant environmental impacts? What mitigation(s) would bring the impacts to a less than significant level? When should mitigation(s) be accomplished (i.e. prior to recording parcel map, filing Final Map, or Certificate of Occupancy, etc.)?



0	
1	1

500

1,000

2,000 Feet I

Glenn County Planning and Community Development Services Agency 2020

Date Submitted: 10-13-2020

### **GLENN COUNTY** PLANNING AND COMMUNITY **DEVELOPMENT SERVICES AGENCY** 255 Tehama Street Willows, CA 95988 (530) 934-6540 planning@countyofglenn.net

# APPLICATION FOR CONDITIONAL USE PERMIT

FAILURE TO ANSWER APPLICABLE QUESTIONS AND NOTE: REQUIRED ATTACHMENTS COULD DELAY THE PROCESSING OF YOUR APPLICATION.

1. Applicant(s):

2.

3.

4.

Name: Ajit S Grewal	
Address: 6323 Co Rd 18, Orland, CA 95963	
Phone: 530-321-0675 E-M	grewalajits@gmail.com
Property Owner(s):	
Name: Ajit S Grewal	
Address: 6455 COUNTY RD 7 ORLAND, CA 95	963
Phone: 530-321-0675 E-Ma	j grewalajits@gmail.com
Engineer/Person who Prepared Site	Plan (if applicable):
Name: Jeff Cunha - CjC Construction	
Address: 4826 4th Ave Orland Ca 95963	
Phone: 530-519-2462 E-Ma	cjcconstruction@live.com
Name and address of property owne who is to be furnished with notice of the Code).	r's duly authorized agent (if applicable) earing (§65091 California Government
Name: N/A	

\_\_\_\_\_

Mailing Address:\_\_\_\_\_

# RECEIVED 10-19-2020

Glenn County Planning & Community Development Services Agency Conditional Use Permit

5.	Existing Use of Property: Mixed
6.	Request or Proposal: Request for mixed use of property - Residential and Commercial
7.	Address and Location of Project: 6455 COUNTY RD 7 ORLAND, CA 95963
8.	Current Assessor's Parcel Number(s): 044-160-007
9.	Existing Zoning (http://gis.gcppwa.net/zoning/): Agriculture
10.	Provide any additional information that may be helpful in evaluating your proposal. Example - number of employees, hours of operation, number of truck deliveries/loadings per day: The proposed retail building is to have one employee and would be open on the weekends to start and gradually open daily. We expect less than one delivery per week.
11.	Setback Dimensions (Distance from property line to proposed structure):
	North: <u>300</u> ft. South: <u>1000</u> ft.
	East: 150 ft. West: 75 ft.
	Other Setback/s:ft.
12.	Provide the following information:
	Size of Assessor Parcel: 694782 sq.ft. 15.95 acres
	Mean height of structure: <u>12</u> ft. Peak height of structure: <u>16</u> ft.
	Dimensions of proposed including overhangs: 45ft. xft.
	Total Square Footage (Existing): _0sq.ft.
	Total Square Footage (Proposed): <u>3150</u> sq.ft.

### DECLARATION UNDER PENALTY OF PERJURY

(Must be signed by Applicant(s) and Property Owner(s)) (Additional sheets may be necessary)

The Applicant(s) and/or Property Owner(s), by signing this application, shall be deemed to have agreed to defend, indemnify, release and hold harmless the County, its agents, officers, attorneys, employees, boards and commissions from any claim, action or proceeding brought against the foregoing individuals or entities, the purpose of which is to attack, set aside, void or null the approval of this development entitlement or approval or certification of the environmental document which accompanies it, or to obtain damages relating to such action(s). This indemnification agreement shall include, but not be limited to, damages, costs expenses, attorney fees or expert witness fees that may be asserted by any person or entity, including the applicant, arising out of or in connection with the approval of the entitlement whether or not there is concurrent passive or active negligence on the part of the County.

Applicant(s):

Signed:		
Print:		
Date:	· · · · · · · · · · · · · · · · · · ·	
Address:		

I am (We are) the owner(s) of property involved in this application and I (We) have completed this application and all other documents required.

I am (We are) the owner(s) of the property involved in this application and I (We) acknowledge the preparation and submission of this application.

I (We) declare under penalty of perjury that the foregoing is true and correct.

Property Owner(s):

Signed:	Asir 5. Grewal
Print:	ANT S. GREWAL
Date:	10/16/2020
Address:	6323 CORD 18 ORLAND CA 95963

### GLENN COUNTY PLANNING AND COMMUNITY DEVELOPMENT SERVICES AGENCY 255 Tehama Street Willows, CA 95988 (530) 934-6540 planning@countyofglenn.net

### **ENVIRONMENTAL INFORMATION FOR**

To be completed by applicant or engineer Use extra sheets if necessary

NOTE: FAILURE TO ANSWER APPLICABLE QUESTIONS AND REQUIRED ATTACHMENTS COULD DELAY THE PROCESSING OF YOUR APPLICATION.

#### I. GENERAL INFORMATION:

1. <u>Applicant(s):</u>

Name: Ajit S Grewal

Address: 6323 Co Rd 18, Orland, CA 95963

Phone: 530-321-0675 E-Mail grewalajits@gmail.com

2. Property Owner(s):

Name: Ajit S Grewal

Address: 6455 COUNTY RD 7 ORLAND, CA 95963

Phone: 530-321-0675 E-Mail grewalajits@gmail.com

3. Engineer/Person who Prepared Site Plan (if applicable):

Name: Jeff Cunha - CjC Construction

Address: 4826 4th Ave Orland Ca 95963

Phone: 530-276-8570

E-Mail cjcconstruction@live.com

4. Name and address of property owner's duly authorized agent (if applicable) who is to be furnished with notice of hearing (§65091 California Government Code).

Name: <u>N/A</u> Mailing Address: N/A

- 5. Existing Use of Property: Agriculture
- Request or Proposal: <u>We are requesting a change of use for the property to include a small</u> <u>commercial nut and vegetable vending as well as a public bathroom</u>
- 7. Address and Location of Project: 6323 Co Rd 18, Orland, CA 95963
- 8. Current Assessor's Parcel Number(s): 044-160-007
- 9. Existing Zoning (<u>http://gis.gcppwa.net/zoning</u>/): Agriculture
- 10. Indicate the type of permit(s) application(s) to which this form pertains: Building Permit
- 11. If the project involves a variance, conditional use permit, or rezoning application, state this and indicate clearly why the application is required: <u>This project involves a conditional use permit because of adding public</u> <u>bathroom as well as a site for the sale of local nuts and vegetables.</u>
- List and describe any other related permit(s) and other public approvals required for this project, including those required by city, regional, state, and federal agencies: <u>Unknown at this time, please advise.</u>

13. List any special studies been prepared for the project site that are related to the proposed project including, but not limited to traffic, biology, wetlands delineation, archaeology, etc? <u>No special studies at this time.</u>

### I. ENVIRONMENTAL SETTING:

- 1. Describe in detail the project site as it exists before the project, including information on topography, soil stability, plants and animals (wetlands, if any), different crops, irrigation systems, streams, creeks, rivers, canals, water table depth, and any cultural historical or scenic aspects. Describe any existing structures on the site, and the use of the structures. Attach photographs of the site. Snapshots or Polaroid photos will be accepted. The project site is on flat agriculture land. The project site is adjacent to the I-5 freeway. There is irrigation provided by the Agriculture water district. There are currently two structures on the site. One commercial building and one permitted Ag building.
- 2. Describe the surrounding properties, including information on plants, animals, and any cultural, historical or scenic aspects. Indicate the type of land use (residential, commercial, agricultural, etc.), intensity of land use (one-family, apartment houses, shops, department stores, dairy, row crops, orchards, etc.) Attach photographs of the vicinity. Snapshots or Polaroid photos will be accepted.

North: North of the project is residential property.

East: East of the project is Ag land and one residential home.

North: South of the project is Ag land

North: West of the project is Interstate 5

## DECLARATION UNDER PENALTY OF PERJURY

Must be signed by Applicant(s) and Property Owner(s)) (Additional sheets may be necessary)

The Applicant(s) and/or Property Owner(s), by signing this application, shall be deemed to have agreed to defend, indemnify, release and hold harmless the County, its agents, officers, attorneys, employees, boards and commissions from any claim, action or proceeding brought against the foregoing individuals or entities, the purpose of which is to attack, set aside, void or null the approval of this development entitlement or approval or certification of the environmental document which accompanies it, or to obtain damages relating to such action(s). This indemnification agreement shall include, but not be limited to, damages, costs expenses, attorney fees or expert witness fees that may be asserted by any person or entity, including the applicant, arising out of or in connection with the approval of the entitlement whether or not there is concurrent passive or active negligence on the part of the County.

Applicant(s):

Signed:	Asir 3. Grewal
Print: Ajit S Grewal	
Date:	11/5/2020
Address: 6455 COL	JNTY RD 7 ORLAND, CA 95963

I am (We are) the owner(s) of property involved in this application and I (We) have completed this application and all other documents required.

I am (We are) the owner(s) of the property involved in this application and I (We) acknowledge the preparation and submission of this application.

I (We) declare under penalty of perjury that the foregoing is true and correct.

Property Owner(s):

Signed:	ASIF S. Golward
Print: Ajit S Grewal	
Date:	11 / 5/2020.
Address: 6455 CO	UNTY RD 7 ORLAND, CA 95963



Conformed Copy 2018-1392 04/09/2018 02:27:52 PM OFFICIAL RECORDS Charles M. Meriam, Clerk-Recorder Glenn County, CA

RECORDING REQUESTED BY: Timios Title, A California Corporation 134 E. Walker St. Orland, CA 95963 No: 138716

After Recording Return And Mail Tax Statements To: AJIT GREWAL 6323 COUNTY ROAD 18 ORLAND, CALIFORNIA 95963

SPACE ABOVE THIS LINE FOR RECORDER'S USE

A.P.N. NO. 044-160-007-000

#### GRANT DEED

The undersigned grantor(s) declare(s):

City transfer tax is \$\_\_\_\_

County Transfer Tax is \$251.35

Monument preservation fee is \$

(X) computed on full value of property conveyed, or

() computed on full value less value of liens and encumbrances remaining at time of sale.

(X) Unincorporated area: () City of ORLAND, and

(X) This document is exempt from GC 27388.1, Building Homes & Jobs Tax as it is subject to the imposition of documentary transfer tax.

()This document is exempt from GC 27388.1, Building Homes & Jobs Tax as it transfers a residential dwelling to an owner-occupier.

FOR VALUABLE CONSIDERATION, receipt of which is hereby acknowledged, WILLIAM A. RETZER AND CHRISTINE C. RETZER, AS TRUSTEES OF THE WILLIAM A. RETZER AND CHRISTINE C. RETZER REVOCABLE LIVING TRUST, DATED JULY 15, 2015 hereby GRANTS to

AJIT GREWAL, AN UNMARRIED MAN

me rollowing described real property in the City of Orland, County of GLENN, State of California:

THE EAST HALF OF THE NORTHWEST QUARTER OF THE NORTHEAST QUARTER (E 1/2 OF NW 1/4 OF 1/4 OF 1/4) OF SECTION 9, TOWNSHIP 22 NORTH, RANGE 3 WEST, M.D.B.& M.

EXCEPTING THEREFROM ALL THAT PORTION AS DESCRIBED IN THE DEED FROM CARL M. FRLA AND MARY C. FRLAN TO THE STATE OF CALIFORNIA RECORDED JUNE 25. 1964 IN BOOK 467 ( OFFICIAL RECORDS. AT PAGE 25)

More commonly known as: 6455 COUNTY ROAD 7. ORLAND. CA 95963-92

4/4/2018

WILLIAM A. RETZER, TRUSTEE

18

CHRISTINE C. RETZER, TRUSTÉE

A notary public or other officer completing this certificate verifies only the identity of the individual who signed the document to which this certificate is attached, and not the truthfulness, accuracy, or validity of that document.

State of CALIFORNIA

County of GLENN

On 4-4-, 20 18, before me, 064 Valoress , a notary public, personally appeared WILLIAM A. RETZER AND CHRISTINE C. RETZER who proved to me on the basis of satisfactory evidence to be the person(s) whose name(s) is/are subscribed to the within instrument and acknowledged to me that he/she/they executed the same in his/her/their authorized capacity(ies), and that by his/her/their signature(s) on the instrument the person(s), or the entity upon behalf of which the person(s) acted, executed the instrument.

I certify under PENALTY OF PERJURY under the laws of the State of California that the foregoing paragraph is true and correct.

WITNESS my hand and official seal.

Signature of Notary Public

OLGA VALOROSC COMM. # 2086558 NOTARY PUBLIC - CALIFORNIA GLENN COUNTY COMM. EXPIRES OCT. 17, 2055

(Notary Sea



AJIT GREWAL 6323 COUNTY ROAD 18 ORLAND, CA 95963

> DATE: 6/14/2018 TITLE NO.: 138715

In connection with your recent purchase of the above referenced property, enclosed are the following items:

1. Owner's copy of the Title Insurance Policy

AS THE OWNER OF THIS PROPERTY, YOU SHOULD BE ADVISED THAT THE TAX BILL FOR THIS PROPERTY MAY NOT, UNDER CERTAIN CIRCUMSTANCES, BE MAILED TO YOU OR MAY HAVE BEEN MAILED TO THE FORMER OWNER. FOR YOUR PROTECTION YOU SHOULD BE AWARE THAT IT IS YOUR RESPONSIBILITY TO MAKE CERTAIN THAT THE TAXES ON THIS PROPERTY ARE PAID.

We appreciate the opportunity to be of service to you and hope that you will not hesitate to contact us should you require assistance with your real estate transaction(s) in the future.

Sincerely,

TIMIOS TITLE

MARCIA HOLDER

Enclosure(s)

TIMIOS TITLE, INC. Formerly GLENN COUNTY TITLE COMPANY 250 W. Sycamore Street, Willows, CA 95988 Tel. 530-934-3338 Fax 530-934-5206 www.timios.com

First American Title

***	AMERIC
	Action 1
The	ALLE I

# Owner's Policy of Title Insurance

ISSUED BY

#### First American Title Insurance Company

POLICY NUMBER

# **Owner's Policy**

# 5011400-1956446

Any notice of claim and any other notice or statement in writing required to be given to the Company under this policy must be given to the Company at the address shown in Section 18 of the Conditions.

#### **COVERED RISKS**

SUBJECT TO THE EXCLUSIONS FROM COVERAGE, THE EXCEPTIONS FROM COVERAGE CONTAINED IN SCHEDULE B, AND THE CONDITIONS, FIRST AMERICAN TITLE INSURANCE COMPANY, a Nebraska corporation (the "Company") insures, as of Date of Policy and, to the extent stated in Covered Risks 9 and 10, after Date of Policy, against loss or damage, not exceeding the Amount of Insurance, sustained or incurred by the Insured by reason of:

- 1. Title being vested other than as stated in Schedule A.
  - Any defect in or lien or encumbrance on the Title. This Covered Risk includes but is not limited to insurance against loss from
  - (a) A defect in the Title caused by
    - (i) forgery, fraud, undue influence, duress, incompetency, incapacity, or impersonation;
    - (ii) failure of any person or Entity to have authorized a transfer or conveyance:
    - (iii) a document affecting Tille not properly created, executed, witnessed, sealed, acknowledged, notarized, or delivered;
    - (iv) failure to perform those acts necessary to create a document by electronic means authorized by law;
    - (v) a document executed under a falsified, expired, or otherwise invalid power of attorney;
    - (vi) a document not properly filed, recorded, or indexed in the Public Records including failure to perform those acts by electronic means authorized by law; or
    - (vii) a defective judicial or administrative proceeding.
  - (b) The lien of real estate taxes or assessments imposed on the Title by a governmental authority due or payable, but unpaid.
  - (c) Any encroachment, encumbrance, violation, variation, or adverse circumstance affecting the Title that would be disclosed by an accurate and complete land survey of the Land. The term "encroachment" includes encroachments of existing improvements located on the Land onto adjoining land, and encroachments onto the Land of existing improvements located on adjoining land.
- 3. Unmarketable Title.

2.

No right of access to and from the Land. 4.

(Covered Risks Continued on Page 2)

In Witness Whereof, First American Title Insurance Company has caused its corporate name to be hereunto affixed by its authorized officers as of Date of Policy shown in Schedule A.

### First American Title Insurance Company

( AMERICA ... Dennis J. Gilmore COMPA President 12813 **SEPTEMBER 24** 

Timothy Kemp Secretary

(This Policy is valid only when Schedules A and B are attached)

This jacket was created electronically and constitutes an original document

Copyright 2008-2009 American Land Title Association. All rights reserved. The use of this form is restricted to ALTA licensees and ALTA members in good stending as of the date of use All other uses are prohibited. Reprinted under license from the American Land Title Association

#### **COVERED RISKS (Continued)**

- 5. The violation or enforcement of any law, ordinance, permit, or governmental regulation (including those relating to building and zoning) restricting, regulating, prohibiting, or relating to
  - (a) the occupancy, use, or enjoyment of the Land;
  - (b) the character, dimensions, or location of any improvement erected on the Land;
  - (c) the subdivision of land; or
  - (d) environmental protection

if a notice, describing any part of the Land, is recorded in the Public Records setting forth the violation or intention to enforce, but only to the extent of the violation or enforcement referred to in that notice.

- 6. An enforcement action based on the exercise of a governmental police power not covered by Covered Risk 5 if a notice of the enforcement action, describing any part of the Land, is recorded in the Public Records, but only to the extent of the enforcement referred to in that notice.
- 7. The exercise of the rights of eminent domain if a notice of the exercise, describing any part of the Land, is recorded in the Public Records.
- 8. Any taking by a governmental body that has occurred and is binding on the rights of a purchaser for value without Knowledge.
- 9. Title being vested other than as stated in Schedule A or being defective
  - (a) as a result of the avoidance in whole or in part, or from a court order providing an alternative remedy, of a transfer of all or any part of the title to or any interest in the Land occurring prior to the transaction vesting Title as shown in Schedule A because that prior transfer constituted a fraudulent or preferential transfer under federal bankruptcy, state insolvency, or similar creditors' rights laws; or
  - (b) because the instrument of transfer vesting Title as shown in Schedule A constitutes a preferential transfer under federal bankruptcy, state insolvency, or similar creditors' rights laws by reason of the failure of its recording in the Public Records
    - (i) to be timely, or
    - (ii) to impart notice of its existence to a purchaser for value or to a judgment or lien creditor.
- 10. Any defect in or lien or encumbrance on the Title or other matter included in Covered Risks 1 through 9 that has been created or attached or has been filed or recorded in the Public Records subsequent to Date of Policy and prior to the recording of the deed or other instrument of transfer in the Public Records that vests Title as shown in Schedule A.

The Company will also pay the costs, attorneys' fees, and expenses incurred in defense of any matter insured against by this Policy, but only to the extent provided in the Conditions.

#### EXCLUSIONS FROM COVERAGE

The following matters are expressly excluded from the coverage of this policy, and the Company will not pay loss or damage, costs, attorneys' fees, or expenses that arise by reason of:

- (a) Any law, ordinance, permit, or governmental regulation (including those relating to building and zoning) restricting, regulating, prohibiting, or relating to
  - (i) the occupancy, use, or enjoyment of the Land;
  - (ii) the character, dimensions, or location of any improvement erected on the Land;
  - (iii) the subdivision of land; or
  - (iv) environmental protection;

or the effect of any violation of these laws, ordinances, or governmental regulations. This Exclusion 1(a) does not modify or limit the coverage provided under Covered Risk 5.

- (b) Any governmental police power. This Exclusion 1(b) does not modify or limit the coverage provided under Covered Risk 6.
- 2. Rights of eminent domain. This Exclusion does not modify or limit the coverage provided under Covered Risk 7 or 8.
- 3. Defects, liens, encumbrances, adverse claims, or other matters
  - (a) created, suffered, assumed, or agreed to by the insured Claimant;

- (b) not Known to the Company, not recorded in the Public Records at Date of Policy, but Known to the Insured Claimant and not disclosed in writing to the Company by the Insured Claimant prior to the date the Insured Claimant became an Insured under this policy.
- (c) resulting in no loss or damage to the Insured Claimant;
- (d) attaching or created subsequent to Date of Policy (however, this does not modify or limit the coverage provided under Covered Risk 9 and 10); or
- (e) resulting in loss or damage that would not have been sustained if the Insured Claimant had paid value for the Title.
- Any claim, by reason of the operation of federal bankruptcy, state insolvency, or similar creditors' rights laws, that the transaction vesting the Title as shown in Schedule A, is
  - (a) a fraudulent conveyance or fraudulent transfer; or
  - (b) a preferential transfer for any reason not stated in Covered Risk 9 of this policy.
- 5. Any lien on the Title for real estate taxes or assessments imposed by governmental authority and created or attaching between Date of Policy and the date of recording of the deed or other instrument of transfer in the Public Records that vests Title as shown in Schedule A.

#### 1. DEFINITION OF TERMS

The following terms when used in this policy mean:

- (a) "Amount of Insurance": The amount stated in Schedule A, as may be increased or decreased by endorsement to this policy, increased by Section 8(b), or decreased by Sections 10 and 11 of these Conditions.
- (b) "Date of Policy": The date designated as "Date of Policy" in Schedule A.
- (c) "Entity": A corporation, partnership, trust, limited liability company, or other similar legal entity.
- (d) "Insured": The Insured named in Schedule A.
  - (i) The term "Insured" also includes
    - (A) successors to the Title of the Insured by operation of law as distinguished from purchase, including heirs, devisees, survivors, personal representatives, or next of kin;
    - (B) successors to an Insured by dissolution, merger, consolidation, distribution, or reorganization;
    - (C) successors to an Insured by its conversion to another kind of Entity;
    - (D) a grantee of an Insured under a deed delivered without payment of actual valuable consideration conveying the Title
      - if the stock, shares, memberships, or other equity interests of the grantee are wholly-owned by the named Insured,
      - (2) if the grantee wholly owns the named Insured,
      - (3) if the grantee is wholly-owned by an affiliated Entity of the named Insured, provided the affiliated Entity and the named Insured are both wholly-owned by the same person or Entity, or
      - (4) if the grantee is a trustee or beneficiary of a trust created by a written instrument established by the Insured named in Schedule A for estate planning purposes.
  - (ii) With regard to (A), (B), (C), and (D) reserving, however, all rights and defenses as to any successor that the Company would have had against any predecessor Insured.
- (e) "Insured Claimant": An Insured claiming loss or damage.
- (f) "Knowledge" or "Known": Actual knowledge, not constructive knowledge or notice that may be imputed to an Insured by reason of the Public Records or any other records that impart constructive notice of matters affecting the Title.
- (g) "Land": The land described in Schedule A, and affixed improvements that by law constitute real property. The term "Land" does not include any property beyond the lines of the area described in Schedule A, nor any right, title, interest, estate, or easement in abulting streets, roads, avenues, alleys, lanes, ways, or waterways, but this does not modify or limit the extent that a right of access to and from the Land is insured by this policy.
- (h) "Mortgage": Mortgage, deed of trust, trust deed, or other security instrument, including one evidenced by electronic means authorized by law.
- (I) "Public Records": Records established under state statutes at Date of Policy for the purpose of imparting constructive notice of matters relating to real property to purchasers for value and without Knowledge. With respect to Covered

Risk 5(d), "Public Records" shall also include environmental protection liens filed in the records of the clerk of the United States District Court for the district where the Land is located.

- (j) "Title": The estate or interest described in Schedule A.
- (k) "Unmarketable Title": Title affected by an alleged or apparent matter that would permit a prospective purchaser or lessee of the Title or lender on the Title to be released from the obligation to purchase, lease, or lend if there is a contractual condition requiring the delivery of marketable title.

#### 2. CONTINUATION OF INSURANCE

The coverage of this policy shall continue in force as of Date of Policy in favor of an Insured, but only so long as the Insured retains an estate or interest in the Land, or holds an obligation secured by a purchase money Mortgage given by a purchaser from the Insured, or only so long as the Insured shall have liability by reason of warranties in any transfer or conveyance of the Title. This policy shall not continue in force in favor of any purchaser from the Insured of either (i) an estate or interest in the Land, or (ii) an obligation secured by a purchase money Mortgage given to the Insured.

#### 3. NOTICE OF CLAIM TO BE GIVEN BY INSURED CLAIMANT

The Insured shall notify the Company promptly in writing (i) in case of any litigation as set forth in Section 5(a) of these Conditions, (ii) in case Knowledge shall come to an Insured hereunder of any claim of tille or interest that is adverse to the Title, as insured, and that might cause loss or damage for which the Company may be liable by virtue of this policy, or (iii) if the Title, as insured, is rejected as Unmarketable Title. If the Company is prejudiced by the failure of the Insured Clalmant to provide prompt notice, the Company's liability to the Insured Claimant under the policy shall be reduced to the extent of the prejudice.

#### 4. PROOF OF LOSS

In the event the Company is unable to determine the amount of loss or damage, the Company may, at its option, require as a condition of payment that the Insured Claimant furnish a signed proof of loss. The proof of loss must describe the defect, lien, encumbrance, or other matter insured against by this policy that constitutes the basis of loss or damage and shall state, to the extent possible, the basis of calculating the amount of the loss or damage.

#### 5. DEFENSE AND PROSECUTION OF ACTIONS

- (a) Upon written request by the Insured, and subject to the options contained in Section 7 of these Conditions, the Company, at its own cost and without unreasonable delay, shall provide for the defense of an Insured in litigation in which any third party asserts a claim covered by this policy adverse to the Insured. This obligation is limited to only those stated causes of action alleging matters insured against by this policy. The Company shall have the right to select counsel of its choice (subject to the right of the Insured as to object for reasonable cause) to represent the Insured as to those stated causes of action. It shall not be liable for and will not pay the fees of any other counsel. The Company will not pay any fees, costs, or expenses incurred by the Insured in the defense of those causes of action that allege matters not insured against by this policy.
- (b) The Company shall have the right, in addition to the options contained in Section 7 of these Conditions, at its own cost, to institute and prosecute any action or proceeding or to do any

### RECEIVED 11-10-2029NDITIONS (Continued)

other act that in its opinion may be necessary or desirable to establish the Title, as insured, or to prevent or reduce loss or damage to the Insured. The Company may take any appropriate action under the terms of this policy, whether or not it shall be liable to the Insured. The exercise of these rights shall not be an admission of liability or waiver of any provision of this policy. If the Company exercises its rights under this subsection, it must do so diligently.

(c) Whenever the Company brings an action or asserts a defense as required or permitted by this policy, the Company may pursue the litigation to a final determination by a court of competent jurisdiction, and it expressly reserves the right, in its sole discretion, to appeal any adverse judgment or order.

#### 6. DUTY OF INSURED CLAIMANT TO COOPERATE

- (a) In all cases where this policy permits or requires the Company to prosecute or provide for the defense of any action or proceeding and any appeals, the Insured shall secure to the Company the right to so prosecute or provide defense in the action or proceeding, including the right to use, at its option, the name of the Insured for this purpose. Whenever requested by the Company, the Insured, at the Company's expense, shall give the Company all reasonable aid (i) in securing evidence, obtaining witnesses, prosecuting or defending the action or proceeding, or effecting settlement, and (ii) in any other lawful act that in the opinion of the Company may be necessary or desirable to establish the Title or any other matter as insured. If the Company is prejudiced by the failure of the Insured to furnish the required cooperation, the Company's obligations to the Insured under the policy shall terminate, including any liability or obligation to defend, prosecute, or continue any litigation, with regard to the matter or matters requiring such cooperation.
- The Company may reasonably require the Insured Claimant (b) to submit to examination under oath by any authorized representative of the Company and to produce for examination, inspection, and copying, at such reasonable times and places as may be designated by the authorized representative of the Company, all records, in whatever medium maintained, including books, ledgers, checks, memoranda, correspondence, reports, e-mails, disks, tapes, and videos whether bearing a date before or after Date of Policy, that reasonably pertain to the loss or damage. Further, if requested by any authorized representative of the Company, the Insured Claimant shall grant its permission, in writing, for any authorized representative of the Company to examine, inspect, and copy all of these records in the custody or control of a third party that reasonably pertain to the loss or damage. All information designated as confidential by the Insured Claimant provided to the Company pursuant to this Section shall not be disclosed to others unless, in the reasonable judgment of the Company, it is necessary in the administration of the claim. Failure of the Insured Claimant to submit for examination under oath, produce any reasonably requested information, or grant permission to secure reasonably necessary information from third parties as required in this subsection, unless prohibited by law or governmental regulation, shall terminate any liability of the Company under this policy as to that claim.
- OPTIONS TO PAY OR OTHERWISE SETTLE CLAIMS; TERMINATION OF LIABILITY

In case of a claim under this policy, the Company shall have the following additional options:

- (a) To Pay or Tender Payment of the Amount of Insurance.
- To pay or tender payment of the Amount of Insurance under this policy together with any costs, altorneys' fees, and expenses incurred by the Insured Claimant that were authorized by the Company up to the time of payment or tender of payment and that the Company is obligated to pay. Upon the exercise by the Company of this option, all liability and obligations of the Company to the Insured under this policy, other than to make the payment required in this subsection, shall terminate, including any liability or obligation to defend, prosecute, or continue any litigation.
- (b) To Pay or Otherwise Settle With Parties Other Than the Insured or With the Insured Claimant.
  - (i) To pay or otherwise settle with other parties for or in the name of an Insured Claimant any claim insured against under this policy. In addition, the Company will pay any costs, attorneys' fees, and expenses incurred by the Insured Claimant that were authorized by the Company up to the time of payment and that the Company is obligated to pay; or
  - (ii) To pay or otherwise settle with the Insured Claimant the loss or damage provided for under this policy, together with any costs, attorneys' fees, and expenses incurred by the Insured Claimant that were authorized by the Company up to the time of payment and that the Company is obligated to pay.

Upon the exercise by the Company of either of the options provided for in subsections (b)(i) or (ii), the Company's obligations to the Insured under this policy for the claimed loss or damage, other than the payments required to be made, shall terminate, including any liability or obligation to defend, prosecute, or continue any litigation.

#### 8. DETERMINATION AND EXTENT OF LIABILITY

This policy is a contract of indemnity against actual monetary loss or damage sustained or incurred by the Insured Claimant who has suffered loss or damage by reason of matters insured against by this policy.

- (a) The extent of liability of the Company for loss or damage under this policy shall not exceed the lesser of
  - (i) the Amount of Insurance; or
  - (ii) the difference between the value of the Title as insured and the value of the Title subject to the risk insured against by this policy.
- (b) If the Company pursues its rights under Section 5 of these Conditions and is unsuccessful in establishing the Title, as insured,
  - (i) the Amount of Insurance shall be increased by 10%, and
  - (ii) the Insured Claimant shall have the right to have the loss or damage determined either as of the date the claim was made by the Insured Claimant or as of the date it is settled and paid.
- (c) In addition to the extent of liability under (a) and (b), the Company will also pay those costs, attorneys' fees, and expenses incurred in accordance with Sections 5 and 7 of these Conditions.

#### 9. LIMITATION OF LIABILITY

- (a) If the Company establishes the Title, or removes the alleged defect, lien, or encumbrance, or cures the lack of a right of access to or from the Land, or cures the claim of Unmarketable Title, all as insured, in a reasonably diligent manner by any method, including litigation and the completion of any appeals, it shall have fully performed its obligations with respect to that matter and shall not be liable for any loss or damage caused to the Insured.
- (b) In the event of any litigation, including litigation by the Company or with the Company's consent, the Company shall have no liability for loss or damage until there has been a final determination by a court of competent jurisdiction, and disposition of all appeals, adverse to the Title, as insured.
- (c) The Company shall not be liable for loss or damage to the Insured for liability voluntarily assumed by the Insured in settling any claim or suit without the prior written consent of the Company.
- 10. REDUCTION OF INSURANCE; REDUCTION OR TERMINATION OF LIABILITY

All payments under this policy, except payments made for costs, attorneys' fees, and expenses, shall reduce the Amount of Insurance by the amount of the payment.

#### 11. LIABILITY NONCUMULATIVE

The Amount of Insurance shall be reduced by any amount the Company pays under any policy insuring a Mortgage to which exception is taken in Schedule B or to which the Insured has agreed, assumed, or taken subject, or which is executed by an Insured after Date of Policy and which is a charge or lien on the Title, and the amount so paid shall be deemed a payment to the Insured under this policy.

#### 12. PAYMENT OF LOSS

When liability and the extent of loss or damage have been definitely fixed in accordance with these Conditions, the payment shall be made within 30 days.

#### 13. RIGHTS OF RECOVERY UPON PAYMENT OR SETTLEMENT

(a) Whenever the Company shall have settled and paid a claim under this policy, it shall be subrogated and entitled to the rights of the Insured Claimant in the Title and all other rights and remedies in respect to the claim that the Insured Claimant has against any person or property, to the extent of the amount of any loss, costs, attorneys' fees, and expenses paid by the Company. If requested by the Company, the Insured Claimant shall execute documents to evidence the transfer to the Company of these rights and remedies. The Insured Claimant shall permit the Company to sue, compromise, or settle in the name of the Insured Claimant and to use the name of the Insured Claimant in any transaction or litigation involving these rights and remedies.

If a payment on account of a claim does not fully cover the loss of the Insured Claimant, the Company shall defer the exercise of its right to recover until after the Insured Claimant shall have recovered its loss.

(b) The Company's right of subrogation includes the rights of the Insured to indemnities, guaranties, other policies of insurance, or bonds, notwithstanding any terms or conditions contained in those instruments that address subrogation rights.

#### 14. ARBITRATION

Either the Company or the Insured may demand that the claim or controversy shall be submitted to arbitration pursuant to the Title Insurance Arbitration Rules of the American Land Title Association

("Rules"). Except as provided in the Rules, there shall be no joinder or consolidation with claims or controversies of other persons. Arbitrable matters may include, but are not limited to, any controversy or claim between the Company and the Insured arising out of or relating to this policy, any service in connection with its issuance or the breach of a policy provision, or to any other controversy or claim arising out of the transaction giving rise to this policy. All arbitrable matters when the Amount of Insurance is \$2,000,000 or less shall be arbitrated at the option of either the Company or the Insured. All arbitrable matters when the Amount of insurance is in excess of \$2,000,000 shall be arbitrated only when agreed to by both the Company and the Insured. Arbitration pursuant to this policy and under the Rules shall be binding upon the parties. Judgment upon the award rendered by the Arbitrator(s) may be entered in any court of competent jurisdiction.

- 15. LIABILITY LIMITED TO THIS POLICY; POLICY ENTIRE CONTRACT
  - (a) This policy together with all endorsements, if any, attached to it by the Company is the entire policy and contract between the Insured and the Company. In interpreting any provision of this policy, this policy shall be construed as a whole.
  - (b) Any claim of loss or damage that arises out of the status of the Title or by any action asserting such claim shall be restricted to this policy.
  - (c) Any amendment of or endorsement to this policy must be in writing and authenticated by an authorized person, or expressly incorporated by Schedule A of this policy.
  - (d) Each endorsement to this policy issued at any time is made a part of this policy and is subject to all of its terms and provisions. Except as the endorsement expressly states, it does not (i) modify any of the terms and provisions of the policy, (ii) modify any prior endorsement, (iii) extend the Date of Policy, or (iv) increase the Amount of Insurance.

#### 16. SEVERABILITY

In the event any provision of this policy, in whole or in part, is held invalid or unenforceable under applicable law, the policy shall be deemed not to include that provision or such part held to be invalid, but all other provisions shall remain in full force and effect.

#### 17. CHOICE OF LAW; FORUM

- (a) Choice of Law: The Insured acknowledges the Company has underwritten the risks covered by this policy and determined the premium charged therefor in reliance upon the law affecting interests in real property and applicable to the interpretation, rights, remedies, or enforcement of policies of tille insurance of the jurisdiction where the Land is located. Therefore, the court or an arbitrator shall apply the law of the jurisdiction where the Land is located to determine the validity of claims against the Title that are adverse to the Insured and to interpret and enforce the terms of this policy. In neither case shall the court or arbitrator apply its conflicts of law principles to determine the applicable law.
- (b) Choice of Forum: Any litigation or other proceeding brought by the Insured against the Company must be filed only in a state or federal court within the United States of America or its territories having appropriate jurisdiction.

#### 18. NOTICES, WHERE SENT

Any notice of claim and any other notice or statement in writing required to be given to the Company under this policy must be given to the Company at First American Title Insurance Company, Attn: Claims National Intake Center, 1 First American Way, Santa Ana, California 92707. Phone: 888-632-1642.



Owner's Policy of Title Insurance ISSUED BY First American Title Insurance Company POLICY NUMBER 5011400-1956446

# Schedule A

Name and Address of Title Insurance Company: FIRST AMERICAN TITLE INSURANCE COMPANY, 1 First American Way, Santa Ana, California 92707.

File No.: 138715

Address Reference: 6455 COUNTY ROAD 7 ORLAND, CA

Amount of Insurance: \$228,500.00

Premium: \$903.00

Date of Policy: APRIL 9, 2018 AT 2:27 PM

- 1. Name of Insured: AJIT GREWAL
- 2. The estate or interest in the Land that is insured by this policy is: Fee Simple
- 3. Title is vested in: AJIT GREWAL, AN UNMARRIED MAN
- 4. The Land referred to in this policy is described as follows:

SEE EXHIBIT "A" ATTACHED HERETO AND MADE A PART HEREOF

By:

Authorized Countersignature (This Schedule A valid only when Schedule B is attached)

Fi	First American Title	Owner's Policy of Title Insurance
Mar all		First American Title Insurance Company
		POLICY NUMBER
		5011400-1956446

#### LEGAL DESCRIPTION

EXHIBIT "A"

THE LAND REFERRED TO HEREIN BELOW IS SITUATED IN THE COUNTY OF GLENN, STATE OF CALIFORNIA, AND IS DESCRIBED AS FOLLOWS:

THE EAST HALF OF THE NORTHWEST QUARTER OF THE NORTHEAST QUARTER (E 1/2 OF NW 1/4 OF NE 1/4) OF SECTION 9, TOWNSHIP 22 NORTH, RANGE 3 WEST, M.D.B.& M.

EXCEPTING THEREFROM ALL THAT PORTION AS DESCRIBED IN THE DEED FROM CARL M. FRLAN AND MARY C. FRLAN TO THE STATE OF CALIFORNIA RECORDED JUNE 25, 1964 IN BOOK 467 OF OFFICIAL RECORDS, AT PAGE 258

APN: 044-160-007-000

First American Title	Owner's Policy of Title Insurance
	ISSUED BY
- State	First American Title Insurance Company
	POLICY NUMBER
Schedule B	5011400-1956446

File No.: 138715

#### EXCEPTIONS FROM COVERAGE

This policy does not insure against loss or damage, and the Company will not pay costs, attorneys' fees, or expenses that arise by reason of:

PARTI

I. (A) TAXES OR ASSESSMENTS THAT ARE NOT SHOWN AS EXISTING LIENS BY THE RECORDS OF ANY TAXING AUTHORITY THAT LEVIES TAXES OR ASSESSMENTS ON REAL PROPERTY OR BY THE PUBLIC RECORDS; (B) PROCEEDINGS BY A PUBLIC AGENCY THAT MAY RESULT IN TAXES OR ASSESSMENTS, OR NOTICES OF SUCH PROCEEDINGS, WHETHER OR NOT SHOWN BY THE RECORDS OF SUCH AGENCY OR BY THE PUBLIC RECORDS.

II. ANY FACTS, RIGHTS, INTERESTS, OR CLAIMS THAT ARE NOT SHOWN BY THE PUBLIC RECORDS BUT THAT COULD BE ASCERTAINED BY AN INSPECTION OF THE LAND OR THAT MAY BE ASSERTED BY PERSONS IN POSSESSION OF THE LAND.

III. EASEMENTS, LIENS OR ENCUMBRANCES, OR CLAIMS THEREOF, NOT SHOWN BY THE PUBLIC RECORDS.

IV. ANY ENCROACHMENT, ENCUMBRANCE, VIOLATION, VARIATION, OR ADVERSE CIRCUMSTANCE AFFECTING THE TITLE THAT WOULD BE DISCLOSED BY AN ACCURATE AND COMPLETE SURVEY OF THE LAND AND NOT SHOWN BY THE PUBLIC RECORDS.

V. (A) UNPATENTED MINING CLAIMS; (B) RESERVATIONS OR EXCEPTIONS IN PATENTS OR IN ACTS AUTHORIZING THE ISSUANCE THEREOF; (C) WATER RIGHTS, CLAIMS OR TITLE TO WATER, WHETHER OR NOT THE MATTERS EXCEPTED UNDER (A), (B) OR (C) ARE SHOWN BY THE PUBLIC RECORDS.

VI. ANY LIEN OR RIGHT TO A LIEN FOR SERVICES, LABOR OR MATERIAL NOT SHOWN BY THE PUBLIC RECORDS.

PART II

- 1. PROPERTY TAXES, INCLUDING ANY ASSESSMENTS COLLECTED WITH TAXES, TO BE LEVIED FOR THE FISCAL YEAR 2018-2019 THAT ARE A LIEN NOT YET DUE.
- 2. THE LIEN OF SUPPLEMENTAL OR ESCAPED ASSESSMENTS OF PROPERTY TAXES, IF ANY, MADE PURSUANT TO THE PROVISIONS OF PART 0.5, CHAPTER 3.5 OR PART 2, CHAPTER 3, ARTICLES 3 AND 4 RESPECTIVELY (COMMENCING WITH SECTION 75) OF THE REVENUE AND TAXATION CODE OF THE STATE OF CALIFORNIA AS A RESULT OF THE TRANSFER OF TITLE TO THE VESTEE NAMED IN SCHEDULE A; OR AS A RESULT OF CHANGES IN OWNERSHIP OR NEW CONSTRUCTION OCCURRING PRIOR TO THE DATE OF THE POLICY.
- 3. RIGHTS OF THE UNITED STATES OF AMERICA AND THE ORLAND UNIT WATER USERS' ASSOCIATION IN AND TO THE LAND HEREINAFTER DESCRIBED AND WATER RIGHTS APPURTENANT THERETO AND ALL TRUSTS, AGREEMENTS, EASEMENTS, RIGHTS OF WAY, CHARGES AND LIENS OF EVERY NATURE ARISING OUT OF THE CONSTRUCTION, OPERATION AND MAINTENANCE OF THE UNITED STATES AND ORLAND IRRIGATION PROJECT, WITHIN WHICH PROJECT SAID LAND IS SITUATE. SUBJECT TO FUNDED AND DEFERRED CHARGES.
- 4. RIGHTS OF THE PUBLIC IN AND TO ANY PORTION OF SAID LAND LYING WITHIN COUNTY ROAD 7.

- 5. A WAIVER OF ANY CLAIMS FOR DAMAGES BY REASON OF THE LOCATION, CONSTRUCTION, LANDSCAPING OR MAINTENANCE OF A CONTIGUOUS FREEWAY, HIGHWAY OR ROADWAY, AS CONTAINED IN THE DOCUMENT RECORDED JUNE 25, 1964 IN BOOK 467 OF OFFICIAL RECORDS AT PAGE 258.
- 6. ABUTTER'S RIGHTS OF INGRESS AND EGRESS TO OR FROM INTERSTATE 5 HAVE BEEN RELINQUISHED IN THE DOCUMENT RECORDED JUNE 25, 1964 IN BOOK 467 OF OFFICIAL RECORDS AT PAGE 258, EXCEPTING AND RESERVING UNTO GRANTOR, HIS SUCCESSORS OR ASSIGNS, THE RIGHT OF ACCESS TO THE FREEWAY OVER AND ACROSS COURSE (6) AS NUMBERED AND DESCRIBED THEREIN.

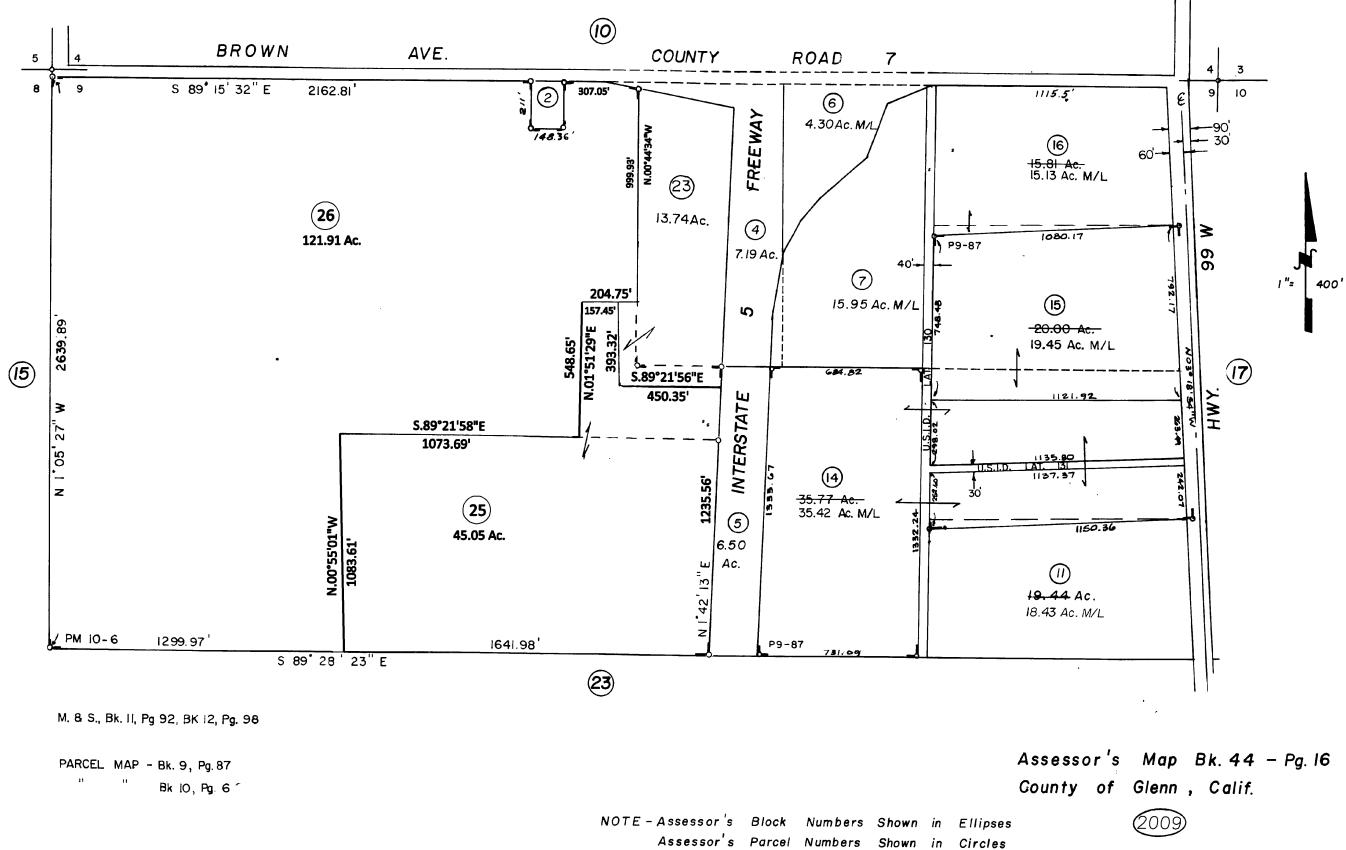
7.A DEED OF TRUST TO SECURE AN INDEBTEDNESS IN THE ORIGINAL AMOUNT SHOWN BELOW.<br/>AMOUNT:AMOUNT:\$228,500.00DATED:APRIL 4, 2018TRUSTOR:AJIT GREWAL, AN UNMARRIED MANTRUSTEE:TIMIOS TITLE, A CALIFORNIA CORPORATION<br/>BENEFICIARY:<br/>RECORDED:APRIL 9, 2018 AS INSTRUMENT NO. 2018-1393 OF OFFICIAL RECORDS.

5

\$

5

# POR. SEC. 9, T. 22 N., R. 3 W., M. D. B. & M.

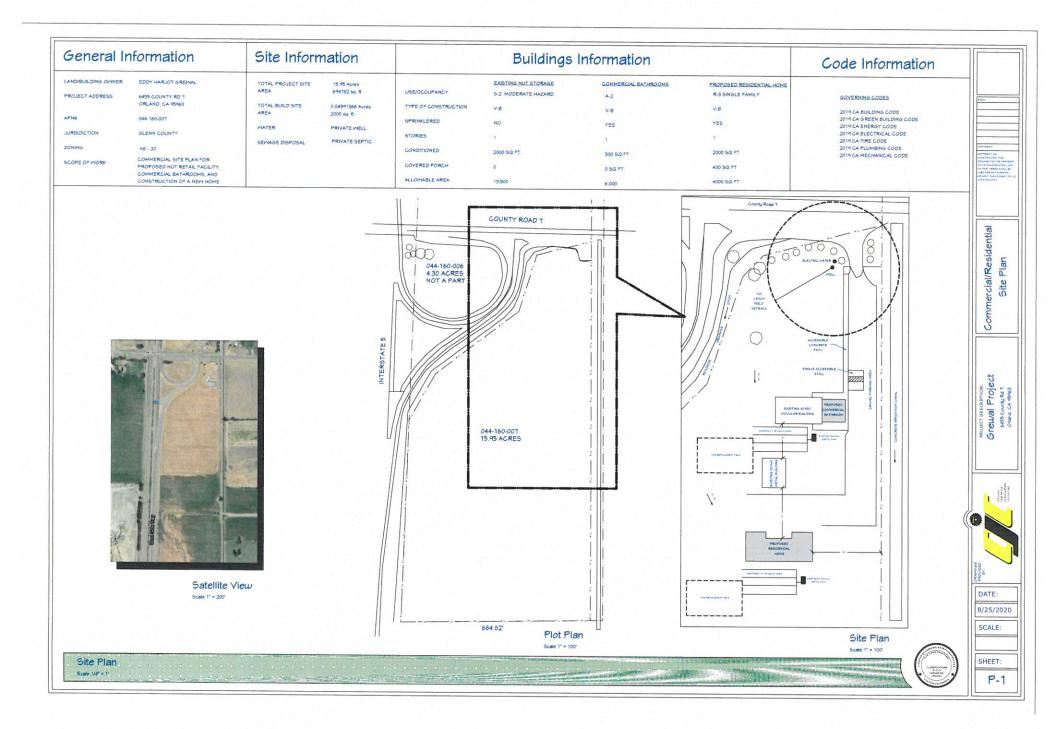


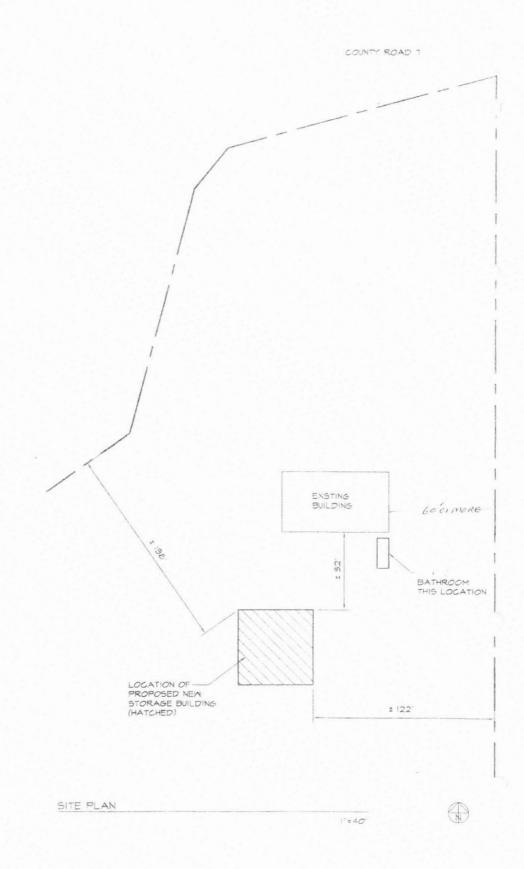
\$

44-16

\$

\$





26

AUIC UTL