

GABRIELENO BAND OF MISSION INDIANS - KIZH NATION Historically known as The San Gabriel Band of Mission Indians recognized by the State of California as the aboriginal tribe of the Los Angeles basin

Project Name: AB52/SB18 Rorimer & La Seda Residential Project located at 18616 Rormier Street in the City of La Puente

Dear Jodie Sackett,

Thank you for your letter dated March 10, 2020 regarding AB52 consultation. The above proposed project location is within our Ancestral Tribal Territory; therefore, our Tribal Government requests to schedule a consultation with you as the lead agency, to discuss the project and the surrounding location in further detail.

Please contact us at your earliest convenience. *Please Note:AB 52, "consultation" shall have the same meaning as provided in SB 18 (Govt. Code Section 65352.4).* 

Thank you for your time,

dy Sl

Andrew Salas, Chairman Gabrieleno Band of Mission Indians – Kizh Nation 1(844)390-0787

Andrew Salas, Chairman Albert Perez, treasurer I Nadine Salas, Vice-Chairman Martha Gonzalez Lemos, treasurer II Dr. Christina Swindall Martinez, secretary Richard Gradias, Chairman of the council of Elders

PO Box 393 Covina, CA 91723

admin@gabrielenoindians.org



Planning for the Challenges Ahead



Amy J. Bodek, AICP Director of Regional Planning

Dennis Slavin Chief Deputy Director, Regional Planning

March 10, 2020

Fernandeño Tataviam Band of Mission Indians Jairo Avila Tribal Historic and Cultural Preservation Officer 1019 Second Street San Fernando CA, 91340 Tel: (818) 837-0794 Fax: (818) 837-0796 jairo.avila@tataviam-nsn.us

**RE:** Tribal Cultural Resources under the California Environmental Quality Act, SB 18 (Burton 2004) and AB 52 (Gatto, 2014). Formal Notification of the Proposed Project pursuant to Public Resources Code (PRC) §21080.3.1.

The Los Angeles County Department of Regional Planning is issuing this formal notification of the proposed project. This project includes a General Plan amendment. Below please find a description of the proposed project, a map showing the project location, and our contact information along with the name of our point of contact, pursuant to PRC §21080.3.1(d).

Proposed Project: Rorimer & La Seda Residential

Project Nos: RPPL2019004824 – Plan Amendment RPPL2019004775 – Tentative Tract Map TR82836 RPPL2019004825 – Zone Change RPPL2019004777 – Environmental Project No. SUPERVISOR'S DISTRICT – 1

**Project Description:** The Project is an infill development that would replace an existing religious facility building with 56 new residential townhome units, including four units set aside as affordable. The project is on a 2.18 acre site with a gross density of 25.7 units per acre. Maximum depth of grading would be 6 feet.

Project Location: 18616 Rorimer Street, La Puente, CA 91744 APN 8726-002-015

320 West Temple Street • Los Angeles, CA 90012 • 213-974-6411 • TDD: 213-617-2292

### Lead Agency Contact Information:

Department of Regional Planning Land Divisions Section 320 W. Temple Street, Room 1340 Los Angeles, CA 90012 Tel: 213-974-6433

Pursuant to Government Code Section §65352.3, you have 90 days from the receipt of this letter, unless a shorter timeframe has been agreed to by the tribe, to request consultation, in writing, with the Department of Regional Planning. Written request must be submitted to the contact information listed above.

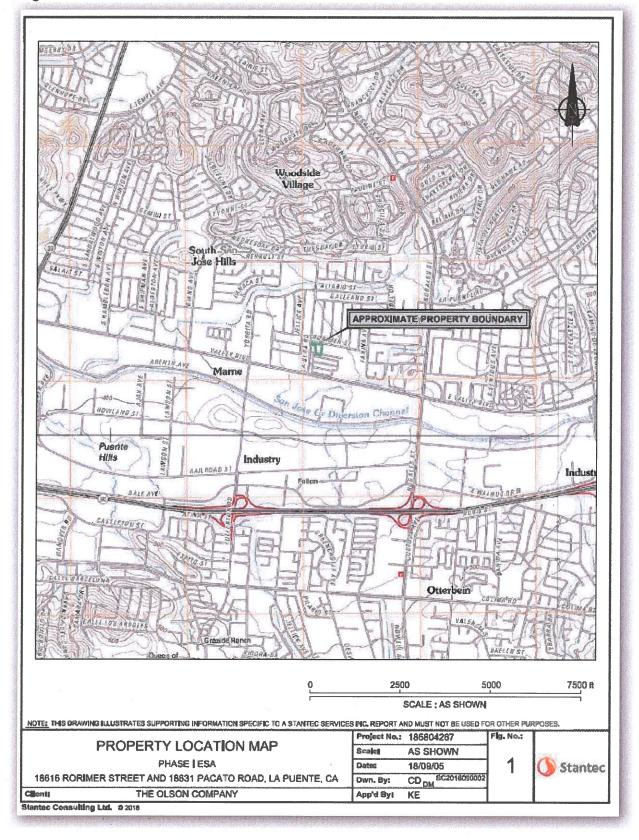
Our office hours are Monday through Thursday, 7:30 a.m. to 5:30 p.m. We are closed on Fridays.

Sincerely,

AMY J. BODEK, AICP Director of Regional Planning

jetus

Jodie Sackett, Senior Planner Land Divisions Section





Planning for the Challenges Ahead



Amy J. Bodek, AICP Director of Regional Planning

> Dennis Slavin Chief Deputy Director, Regional Planning

March 10, 2020

Gabrieleno Band of Mission Indians-Kizh Nation Andrew Salas, Chairman Gabrieleno Band of Mission Indians - Kizh Nation P.O. Box 393 Covina, CA 91723 Office: (844) 390-0787 / (626) 521-5827 admin@gabrielenoindians.org

**RE:** Tribal Cultural Resources under the California Environmental Quality Act, SB 18 (Burton 2004) and AB 52 (Gatto, 2014). Formal Notification of the Proposed Project pursuant to Public Resources Code (PRC) §21080.3.1.

The Los Angeles County Department of Regional Planning is issuing this formal notification of the proposed project. This project includes a General Plan amendment. Below please find a description of the proposed project, a map showing the project location, and our contact information along with the name of our point of contact, pursuant to PRC §21080.3.1(d).

Proposed Project: Rorimer & La Seda Residential Project Nos: RPPL2019004824 – Plan Amendment RPPL2019004775 – Tentative Tract Map TR82836 RPPL2019004825 – Zone Change RPPL2019004777 – Environmental Project No. SUPERVISOR'S DISTRICT – 1

**Project Description:** The Project is an infill development that would replace an existing religious facility building with 56 new residential townhome units, including four units set aside as affordable. The project is on a 2.18 acre site with a gross density of 25.7 units per acre. Maximum depth of grading would be 6 feet.

Project Location: 18616 Rorimer Street, La Puente, CA 91744 APN 8726-002-015

320 West Temple Street • Los Angeles, CA 90012 • 213-974-6411 • TDD: 213-617-2292

### Lead Agency Contact Information:

Department of Regional Planning Land Divisions Section 320 W. Temple Street, Room 1340 Los Angeles, CA 90012 Tel: 213-974-6433

Pursuant to Government Code Section §65352.3, you have 90 days from the receipt of this letter, unless a shorter timeframe has been agreed to by the tribe, to request consultation, in writing, with the Department of Regional Planning. Written request must be submitted to the contact information listed above.

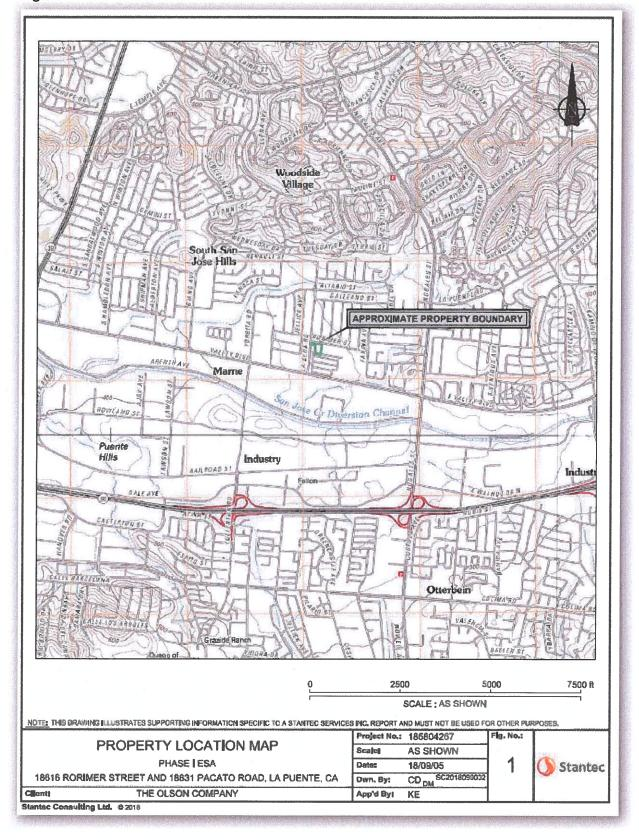
Our office hours are Monday through Thursday, 7:30 a.m. to 5:30 p.m. We are closed on Fridays.

Sincerely,

AMY J. BODEK, AICP Director of Regional Planning

The faction

Jodie Sackett, Senior Planner Land Divisions Section





Planning for the Challenges Ahead



Amy J. Bodek, AICP Director of Regional Planning Dennis Slavin

Chief Deputy Director, Regional Planning

March 10, 2020

Gabrieleno Tongva San Gabriel Band of Mission Indians Anthony Morales, Chief P.O. Box 693 San Gabriel, CA 91778 Fax: (626) 286-1262 Phone: (626) 483-3564 GTTribalcouncil@aol.com

**RE:** Tribal Cultural Resources under the California Environmental Quality Act, SB 18 (Burton 2004) and AB 52 (Gatto, 2014). Formal Notification of the Proposed Project pursuant to Public Resources Code (PRC) §21080.3.1.

The Los Angeles County Department of Regional Planning is issuing this formal notification of the proposed project. This project includes a General Plan amendment. Below please find a description of the proposed project, a map showing the project location, and our contact information along with the name of our point of contact, pursuant to PRC §21080.3.1(d).

Proposed Project: Rorimer & La Seda Residential

Project Nos: RPPL2019004824 – Plan Amendment RPPL2019004775 – Tentative Tract Map TR82836 RPPL2019004825 – Zone Change RPPL2019004777 – Environmental Project No. SUPERVISOR'S DISTRICT – 1

**Project Description:** The Project is an infill development that would replace an existing religious facility building with 56 new residential townhome units, including four units set aside as affordable. The project is on a 2.18 acre site with a gross density of 25.7 units per acre. Maximum depth of grading would be 6 feet.

Project Location: 18616 Rorimer Street, La Puente, CA 91744 APN 8726-002-015

320 West Temple Street • Los Angeles, CA 90012 • 213-974-6411 • TDD: 213-617-2292

### Lead Agency Contact Information:

Department of Regional Planning Land Divisions Section 320 W. Temple Street, Room 1340 Los Angeles, CA 90012 Tel: 213-974-6433

Pursuant to Government Code Section §65352.3, you have 90 days from the receipt of this letter, unless a shorter timeframe has been agreed to by the tribe, to request consultation, in writing, with the Department of Regional Planning. Written request must be submitted to the contact information listed above.

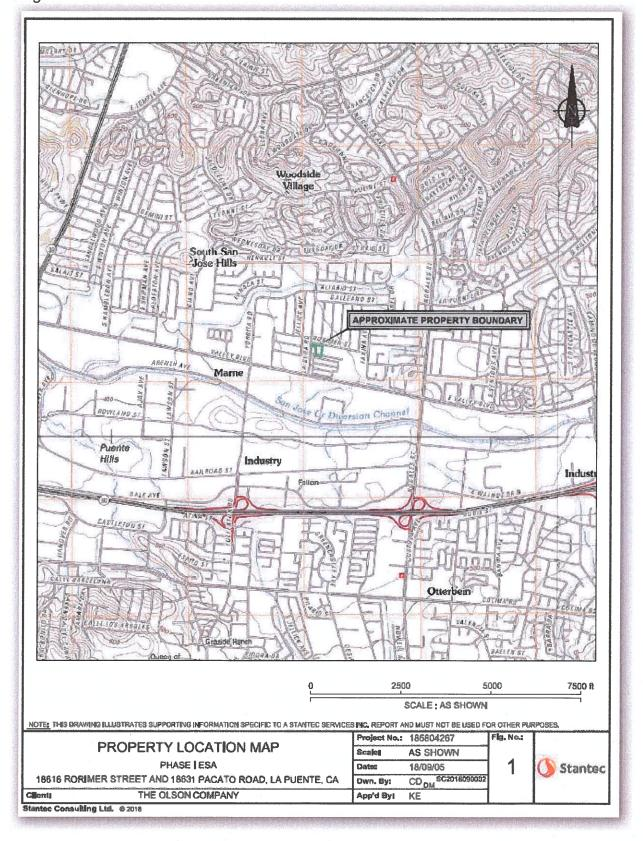
Our office hours are Monday through Thursday, 7:30 a.m. to 5:30 p.m. We are closed on Fridays.

Sincerely,

AMY J. BODEK, AICP Director of Regional Planning

atin

Jodie Sackett, Senior Planner Land Divisions Section





Planning for the Challenges Ahead



Amy J. Bodek, AICP Director of Regional Planning

> Dennis Slavin Chief Deputy Director, Regional Planning

March 10, 2020

San Manuel Band of Mission Indians Attn: Lee Clauss 26569 Community Center Drive Highland, CA 92346 (909) 864-8933 SMConsultation@sanmanuel-nsn.gov

**RE:** Tribal Cultural Resources under the California Environmental Quality Act, SB 18 (Burton 2004) and AB 52 (Gatto, 2014). Formal Notification of the Proposed Project pursuant to Public Resources Code (PRC) §21080.3.1.

The Los Angeles County Department of Regional Planning is issuing this formal notification of the proposed project. This project includes a General Plan amendment. Below please find a description of the proposed project, a map showing the project location, and our contact information along with the name of our point of contact, pursuant to PRC §21080.3.1(d).

Proposed Project: Rorimer & La Seda Residential

Project Nos: RPPL2019004824 – Plan Amendment RPPL2019004775 – Tentative Tract Map TR82836 RPPL2019004825 – Zone Change RPPL2019004777 – Environmental Project No. SUPERVISOR'S DISTRICT – 1

**Project Description:** The Project is an infill development that would replace an existing religious facility building with 56 new residential townhome units, including four units set aside as affordable. The project is on a 2.18 acre site with a gross density of 25.7 units per acre. Maximum depth of grading would be 6 feet.

Project Location: 18616 Rorimer Street, La Puente, CA 91744 APN 8726-002-015

#### Lead Agency Contact Information:

Department of Regional Planning Land Divisions Section 320 W. Temple Street, Room 1340 Los Angeles, CA 90012 Tel: 213-974-6433

Pursuant to Government Code Section §65352.3, you have 90 days from the receipt of this letter, unless a shorter timeframe has been agreed to by the tribe, to request consultation, in writing, with the Department of Regional Planning. Written request must be submitted to the contact information listed above.

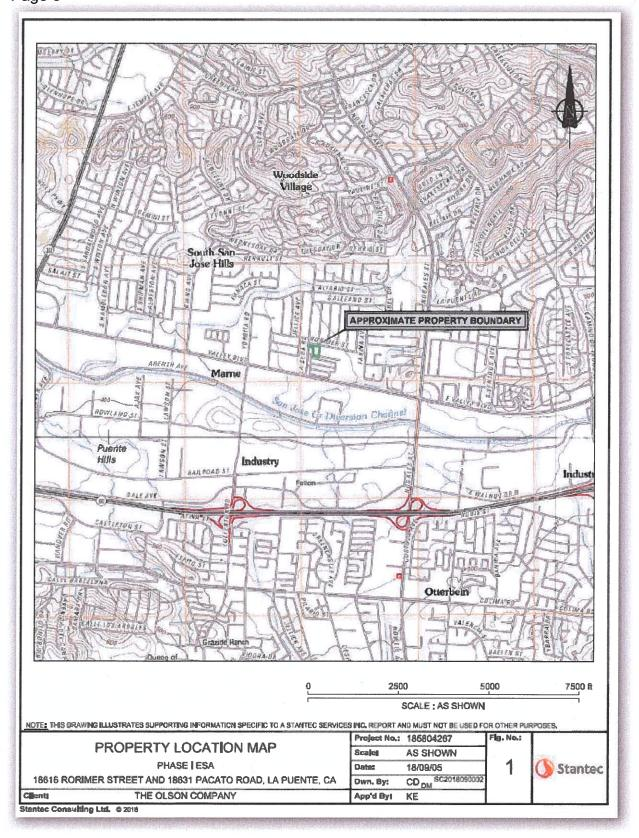
Our office hours are Monday through Thursday, 7:30 a.m. to 5:30 p.m. We are closed on Fridays.

Sincerely,

AMY J. BODEK, AICP Director of Regional Planning

orform.

Jodie Sackett, Senior Planner Land Divisions Section





Planning for the Challenges Ahead



Amy J. Bodek, AICP Director of Regional Planning

> Dennis Slavin Chief Deputy Director, Regional Planning

March 10, 2020

Tejon Indian Tribe Mr. Octavio Escobedo Tribal Chair 1761 Hasti Acres Drive, Suite 108 Bakersfield, CA 93309 Phone (661) 834-8566 oescobedo@tejontribe.net

**RE:** Tribal Cultural Resources under the California Environmental Quality Act, SB 18 (Burton 2004) and AB 52 (Gatto, 2014). Formal Notification of the Proposed Project pursuant to Public Resources Code (PRC) §21080.3.1.

The Los Angeles County Department of Regional Planning is issuing this formal notification of the proposed project. This project includes a General Plan amendment. Below please find a description of the proposed project, a map showing the project location, and our contact information along with the name of our point of contact, pursuant to PRC §21080.3.1(d).

Proposed Project: Rorimer & La Seda Residential Project Nos: RPPL2019004824 – Plan Amendment RPPL2019004775 – Tentative Tract Map TR82836 RPPL2019004825 – Zone Change RPPL2019004777 – Environmental Project No. SUPERVISOR'S DISTRICT – 1

**Project Description:** The Project is an infill development that would replace an existing religious facility building with 56 new residential townhome units, including four units set aside as affordable. The project is on a 2.18 acre site with a gross density of 25.7 units per acre. Maximum depth of grading would be 6 feet.

Project Location: 18616 Rorimer Street, La Puente, CA 91744 APN 8726-002-015

#### Lead Agency Contact Information:

Department of Regional Planning Land Divisions Section 320 W. Temple Street, Room 1340 Los Angeles, CA 90012 Tel: 213-974-6433

Pursuant to Government Code Section §65352.3, you have 90 days from the receipt of this letter, unless a shorter timeframe has been agreed to by the tribe, to request consultation, in writing, with the Department of Regional Planning. Written request must be submitted to the contact information listed above.

Our office hours are Monday through Thursday, 7:30 a.m. to 5:30 p.m. We are closed on Fridays.

Sincerely,

AMY J. BODEK, AICP Director of Regional Planning

ashitt

Jodie Sackett, Senior Planner Land Divisions Section

