## **Notice of Exemption**

To:

Office of Planning and Research

1400 Tenth Street, Room 121 Sacramento, CA 95814

From: City of Paso Robles 1000 Spring Street

Paso Robles, CA 93446

County of San Luis Obispo County Government Center San Luis Obispo, CA 93408

#### **Project Title:**

City of Paso Robles Annual Drainage Maintenance, San Luis Obispo County

#### **Project Applicant:**

City of Paso Robles, Public Works Department, 1000 Spring Street, Paso Robles, CA 93446.

Project Location(s) - Specific: Refer to Attachment 1

Project Location - City: Paso Robles Project Location - County: San Luis Obispo

# Description of Nature, Purpose, and Beneficiaries of Project:

The City's Public Works Department plans to trim riparian and emergent vegetation as well as remove any accumulated sediment from selected sites within the City limits to enhance channel capacity, storm water flow, as well as mitigate fire hazards minimizing risk to public health and safety.. To the extent possible, work would be done when sites and the surrounding areas are dry and devoid of surface flow. No grubbing or disking would occur as part of the Project. Brushy vegetation will be thinned using pruners, loppers, and/or string trimmers. Willow shrubs located near culverts would be pruned as they have the potential to block the stormwater flow. Goats and/or sheep may be used to remove low-growing vegetation that could result in compromised flows by catching debris. Dead and downed trees and limbs would be removed from drainages and basins. A backhoe may be positioned along ephemeral drainages and/or basins outside the top of bank and used to pick up woody material too large to be removed by hand. In some cases, small tractors may be used to remove large woody material. Invasive non-native vegetation may be controlled by hand removal. Vegetation maintenance is anticipated to occur at all Project sites.

In some cases, accumulated sediment may be removed from ephemeral drainages. Sediment would be removed by crews using hand tools such as shovels; in other cases, a backhoe operated outside the top of bank would be used to reach in and remove sediment. To the extent possible, sediment would be placed directly into a dump truck or other container for disposal at an offsite location where the material cannot enter waters of the State. If stockpiling sediment is necessary for any reason, sediment control best management practices would be implemented at all stockpiles to prevent sediment loss. Stockpiles would be removed as soon as practicable.

The project consists of cutting and trimming riparian vegetation within drainages and detention basins located in the City of Paso Robles. Native plants will be trimmed within approximately six

(6) inches of ground height, removing the stems but leaving roots in place. Non-native plants will be pulled by hand to the extent possible. Lateral branches on trees within project sites will be trimmed between ground level and six (6) feet above ground to allow water to pass while maintaining an overhead canopy. All trimmings will be removed and disposed of offsite or chipped/shredded and applied onsite as mulch. Accumulated sediment within drainages will be removed at culvert inlets/outlets and disposed of offsite where the sediment cannot reenter the stream channel. Domestic goats may be used in the Salinas River channel within City limits to remove low-growing vegetation. Depending on the circumstance and vegetation conditions, the City may elect to use various methods of vegetation maintenance in the Salinas River. These methodologies may include the use of livestock, masticators, low-intensity prescribed burns, etc. However, the use of these methods will be based on the annual pre=project assessments to determine the correct, environmentally friendly, and efficient method.

Lastly, the project will incorporate trash clean-up related to homeless encampments located within the Salinas River. Trash clearing will be done mostly by hand. However, there may be some instances where small tractors will be used to haul bigger items (e.g., mattresses, large wood frames, appliances, etc.) from the riverbed. The trash will be placed in large roll-off trach bins located outside of the river corridor. The removal of trash from the riverbed will reduce downstream pollution and enhance the quality of the surrounding habitat.

Name of Public Agency Approving Project: City of Paso Robles, Department of Building and Planning, 1000 Spring Street, Paso Robles.

Exempt Status: (check one)

☐ Ministerial (Sec 21080(b)(1); 15268);
☐ Declared Emergency (Sec 21080(b)(3); 15269(a));
☐ Emergency Project (Sec 21080(b)(4); 15269(b)(c));
☐ Categorical Exemption. State type and section number:
Public Resources Code, Article 19, Sec. 15301(h), Existing Facilities, CCR.
☐ Statutory Exemptions. State code number:

Name of Person or Agency Carrying Out Project: City of Paso Robles, Public Work

#### Reasons why project is exempt:

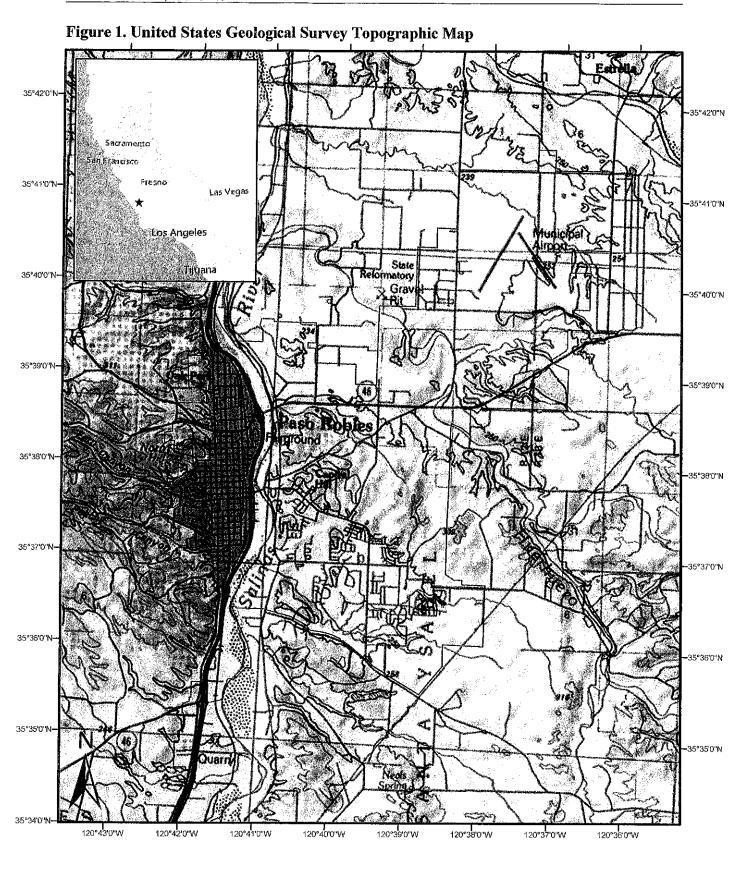
The Project involves maintenance of vegetation along ephemeral drainages and within detention basins in riparian zones. The project involves trimming of trees, removal of sediment, and trash removal. All protective measures of regulatory agency permits will be followed and the impacts to the environment will be less than significant.

the impacts to the environment will be less than	
Lead Agency Contact Person: David LaCaro,	Stormwater Manager Phone: (805) 237-3861
Signature:  ✓ Signed by Lead Agency	Date: 1/30/2020
Date received for filing at OPR:  30vernor's Office of Plenning & Research Signature:	Date: Title:
SEP 22 2020	

STATE CLEARINGHOUSE

Date receiv	ed for	filing a	at OPR:	
-------------	--------	----------	---------	--

Authority cited: Sections 21083 and 21110, Public Resources Code Reference: Sections 21108, 21152, and 21152.1, Public Resources Code



0.5

Updated March 28, 2018 09:23 AM by JBB

City of Paso Robles

Figure 2. Routine Maintenance Locations

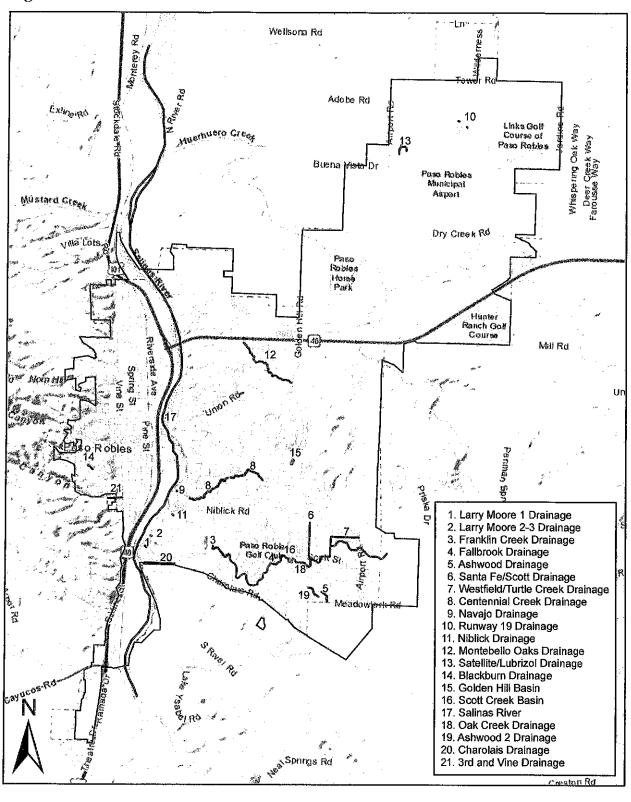





Figure 3. Fuel Reduction Areas





Fuel Reduction Area

N
0 2,000 4,000 Feet

City of Paso Robles -Salinas River Fuel Break Map Center: 120.68582°W 35.63086°N Paso Robles, San Luis Obispo County

Imagery Source: USDA NAIP, 07/14/2018



Map Updated: July 29, 2020 03:17 PM by SAF



# SAN LUIS OBISPO COUNTY

TOMMY GONG -- County Clerk-Recorder

1055 Monterey Street, Room D120 San Luis Obispo, CA 93408 Phone: (805) 781-5080 Fax: (805) 781-1111 www.slovote.com

# PLEASE RETURN THIS FORM WITH THE CORRECTED DOCUMENT(S)

CITY OF PASO ROBLES-PUBLIC WORKS DEPT. DAVID LACARO
1000 SPRING STREET
PASO ROBLES, CA 93446-2534

REJR202000854 08/10/2020 11:38:04 AM

Amount Received:

8

### OFFICIAL RECORDS RETURN NOTICE

Regarding Document(s): NOTICE OF EXEMPTION
Grantor: CITY OF PASO ROBLES, PUBLIC WORKS DEPARTMENT
Grantee:



ENCLOSED IS YOUR UNRECORDED DOCUMENT. Please review the corrections necessary as indicated below. A green check mark may be placed on your document indicating areas to be corrected.

#### Code and Reason

51. Make checks to: County Clerk-Recorder

Notes: Administrative Fee \$50.00 was omitted.

Recording Fee:

Real Estate Fraud Fee:

Transfer Tax:

\$50.00

Survey Monument Fee: Lien Notification Fee:

Other:


**Total Fees Due:** 

\$50.00

If you have any questions or need clarification, please telephone (805) 781-5228.

Return corrected document to:

San Luis Obispo County Clerk-Recorder 1055 Monterey Street, Room D120 San Luis Obispo, CA 93408



Vendor No.	Vendor Name	Check No:	Check Date	Check Amount
899	SAN LUIS OBISPO COUNTY CLERK RECORDER	42506	09/18/2020	\$50.00



City of El Paso de Robles

"The Pass of the Oaks" 1000 Spring St. Paso Robles, CA 93446 (805) 237-3999

Vendor Number 899

Check Date 09/18/2020

Check Number 42506

**VOID 90 DAYS FROM DATE OF ISSUE** 

\$50.00

Pay

\*Fifty Dollars and 00 Cents\*

To the Order Of

SAN LUIS OBISPO COUNTY CLERK RECORDER

1055 MONTEREY ST D-120 SAN LUIS OBISPO, CA 93408-0000

MP