

PHASE I ENVIRONMENTAL SITE ASSESSMENT FORT ORD TRANSFER PARCELS L20.16.1, L20.16.2, L20.16.3 AND PORTIONS OF E2B3.2 AND L2.1 MONTEREY COUNTY, CALIFORNIA

> File No. 109205 December 13, 2010

This document was prepared for use only by the client, only for the purposes stated, and within a reasonable time from issuance. Non-commercial, educational and scientific use of this report by regulatory agencies is regarded as "fair use" and not a violation of copyright. Regulatory agencies may make additional copies of this document for internal use. Copies may also be made available to the public as required by law. The reprint must acknowledge the copyright and indicate that permission to reprint has been received.



40 Clark Street, Suite J Salinas, CA 93901 p| 831.755.7900 f| 831.755.7909 kleinfelder.com

Mr. Robert Scales Parsons 100 Park Center Plaza, Suite 450 San Jose, California 95113 Mr. Gilberto Ruiz Parsons 100 West Walnut Street Pasadena, California 91124

PHASE I ENVIRONMENTAL SITE ASSESSMENT FORT ORD PARCEL NUMBERS L20.16.1, L20.16.2, L20.16.3 AND PORTIONS OF PARCELS E2b3.2 AND L2.1 MONTEREY COUNTY, CALIFORNIA

Kleinfelder Job No: 109205/ENV December 13, 2010

arch Kalika

Śarah Kalika, PG Project Geologist

Reviewed By:

Bradley G. Erskine, PhD, PG, CHG, CEG Area Manager

KLEINFELDER WEST, INC.

40 Clark Street, Suite J Salinas, California 93901 (831) 755-7900 (831) 755-7909 (facsimile)

109205(SAL10R207)ss Copyright 2010 Kleinfelder



TABLE OF CONTENTS

| Secti | <u>on</u> | | <u>Page</u> |
|-------|-----------|-------------------------------------|-------------|
| 1. | SUM | MARY | 1 |
| 2. | INTR | ODUCTION | 3 |
| | 2.1 | PURPOSE | |
| | 2.2 | DETAILED SCOPE OF SERVICES | 4 |
| | 2.3 | SIGNIFICANT ASSUMPTIONS | 5 |
| | 2.4 | LIMITATIONS AND EXCEPTIONS | 5 |
| | 2.5 | SPECIAL TERMS AND CONDITIONS | |
| 3. | SITE | DESCRIPTION | 8 |
| | 3.1 | SITE DESCRIPTION | 8 |
| | 3.2 | SITE SOILS | 9 |
| | 3.3 | REGIONAL AND LOCAL GEOLOGY | 10 |
| | | 3.3.1 Regional Geology | 10 |
| | | 3.3.2 Local Geology | |
| | 3.4 | GROUNDWATER | 10 |
| 4. | HIST | ORY OF THE SITE | 12 |
| | 4.1 | AERIAL PHOTOGRAPHS | |
| | 4.2 | SANBORN FIRE INSURANCE MAPS | 14 |
| | 4.3 | HISTORICAL TOPOGRAPHIC MAPS | - |
| | 4.4 | BUILDING DEPARTMENT RECORDS | 16 |
| | 4.5 | PREVIOUS ASSESSMENTS | 16 |
| | 4.6 | CITY DIRECTORIES | |
| | 4.7 | PRELIMINARY TITLE REPORT | 22 |
| | 4.8 | ENVIRONMENTAL LIENS | 22 |
| | 4.9 | | 22 |
| 5. | RECO | ORDS REVIEW | |
| | 5.1 | REGULATORY AGENCY DATABASE REVIEW | 23 |
| | 5.2 | RESULTS OF DATABASE SEARCH | |
| | 5.3 | REGULATORY AGENCY CONTACTS | 27 |
| 6. | SITE | RECONNAISSANCE | |
| | 6.1 | METHODOLOGY AND LIMITING CONDITIONS | |
| | 6.2 | ON-SITE OBSERVATIONS | |
| | 6.3 | OFF-SITE OBSERVATIONS | 33 |
| 7. | INTE | RVIEWS | |
| | 7.1 | INTERVIEW WITH OWNER/MANAGER | 34 |
| | 7.2 | INTERVIEW WITH OCCUPANTS | 34 |



| | 7.3 | INTERVIEW WITH CLIENT | |
|----|-----|--|----|
| | 7.4 | INTERVIEWS WITH LOCAL GOVERNMENT OFFICIALS | |
| 8. | EVA | LUATION | 35 |
| | 8.1 | FINDINGS | |
| | 8.2 | OTHER ENVIRONMENTAL ISSUES | |
| | 8.3 | DEVIATIONS AND ADDITIONAL SERVICES | |
| | 8.4 | CONCLUSIONS AND RECOMMENDATIONS | |
| | | 8.4.1 Data Gaps | |
| 9. | REF | ERENCES | |

TABLES (IN TEXT)

- 3.1 Site Setting
- 4.1 Historical Information Reviewed
- 5.1 Records Reviewed / Search Distances
- 6.1 Site Observations
- 6.2 Surrounding Properties

APPENDICES

- A Plates
 - 1 Site Vicinity Map
 - 2 Site Plan
 - 3-4 Site Photographs
- B Qualifications of Environmental Professionals
- C Regulatory Agency Documentation
- D Historical Research Documentation: Assessor's Parcel Map Aerial Photograph(s) Topographic Map(s) City Directory Search Sanborn Map Search Results
- E EDR report



1. SUMMARY

A Phase I Environmental Site Assessment (ESA) was performed for four parcels identified as Fort Ord Track Parcels L20.16.1, L20.16.2, L20.16.3, and L2.1 and portions of adjacent parcel E2b.3.2. The main portion of the site is owned by the Transportation Agency of Monterey County and the rest is owned by the City of Marina. The site is located in the former Fort Ord, California (Plate 1). This report was prepared in general accordance with the American Society for Testing and Materials (ASTM), *Standard Practice for Environmental Site Assessments: Phase I Environmental Site Assessment Process* E1527-05 and the All Appropriate Inquiry (AAI) section of the Small Business Liability Relief and Revitalization Act (the Federal Brownfields Law). The property is hereafter referred to as the "subject site".

The subject site consists of mainly of four parcels over approximately 15 acres. The site is located mostly southwest of the intersection of 8th Street and 1st Avenue in Fort Ord and is currently occupied by the storage for Habitat for Humanity and storage for the Monterey Peninsula College (MPC) Theatre Department. The subject site has a history with activities associated with the Quartermaster's receiving and storage of food and supplies for the base.

Kleinfelder's Phase I ESA of the subject site revealed the following RECs associated with the site:

- Based on documented site use (gas station at northwestern end of site), there is the potential for leaked petroleum hydrocarbons to be present in site soils and groundwater in the area of the former gas station. Even though Fort Ord documents indicate that the tanks were removed under guidance of the MCEHD, letters of closure were not available. Based on information provided within the FOST, eleven 12,000-gallon USTs were in operation in the northwest corner of the site, indicated on Plate 2 as "former tank area." Specifics for each tank are presented in Section 4.5.
- Three rail spurs were reportedly located on the site and, based on observations, remain on the site. Potential contamination associated with railroads includes



petroleum hydrocarbons, polychlorinated biphenyls (PCBs), pesticides, herbicides, polynuclear aromatic hydrocarbons (PAHs), and metals.

• A monitoring well established on the site indicates that there is a potential for impacted groundwater from the OU-2 plume (located to the north and northeast) to migrate beneath the site. In addition, the site is located within a restricted land use zone that prohibits drilling wells for drinking water or landscaping use.

In addition, while not considered to be RECs by definition, the following environmental conditions were revealed that could affect the site:

- A portion of the site is used for vehicle parking and storage. This area has a gravel cover over soil. Kleinfelder assumes that minor leaks have occurred from these parked vehicles, however, these small leaks are likely to be a *de minimis* condition that does not require additional investigation. In the event that leaks are determined to be significant based on other information, this conclusion should be re-evaluated.
- Paint and coatings that contain lead, such as Lead Based Paint (LBP), and building materials that contain asbestos, such as Asbestos Containing Materials (ACM), Asbestos Containing Building Materials (ACBM), and Asbestos Containing Construction Materials (ACCM), are specifically excluded from ASTM Standard 1527-05 and therefore have not been evaluated in this assessment. However, based on the age of the structures on the site, it is possible that paint and coatings that contain lead and materials that contain asbestos may be present. If structures at the project site are to be demolished or renovated, an asbestos and lead paint survey should be performed in accordance with Federal, State, and local regulations to comply with EPA and OSHA regulations.

Any data gaps, deviations, historical environmental conditions, and *de minimis* findings are discussed in Section 8 of this report. This report is subject to the limitations in Section 2.5.



2. INTRODUCTION

The following report is a summary of work performed in general accordance with the scope and limitations set forth in the ASTM Standard E-1527-05, *Standard Practice for Environmental Site Assessments: Phase I Environmental Site Assessment Process* (ASTM Standard), the All Appropriate Inquiry (AAI) section of the Small Business Liability Relief and Revitalization Act (the Federal Brownfields Law), and our proposal to Parsons dated April 21, 2009, and revised May 14, 2009. This report also generally conforms to the ASTM Standard's suggested table of contents. This report is for the property located at 8th Street and 1st Avenue and the adjacent property to the south, located in former Fort Ord, California (together, the "site" or "subject site").

2.1 PURPOSE

The purpose of this Phase I ESA is to identify, to the extent feasible pursuant to the scope of work defined in our work order, and the limitations discussed in this report, RECs and other environmental issues related to the subject site. As defined in the ASTM Standard, a REC is:

The presence or likely presence of any hazardous substances or petroleum products on a property under conditions that indicate an existing release, a past release, or a material threat of a release of any hazardous substances or petroleum products into structures on the property or into the ground, ground water or surface water of the property. The term includes hazardous substances or petroleum products even under conditions in compliance with laws. The term is not intended to include de minimis conditions that generally do not present a threat to human health or the environment and that generally would not be the subject of an enforcement action if brought to the attention of appropriate governmental agencies. Conditions determined to be de minimis are not recognized environmental conditions.

This report describes Kleinfelder's assessment methodology and documents our assessment findings, subject to the limitations presented in Section 2.5 of this report.



2.2 DETAILED SCOPE OF SERVICES

The following sections describe Kleinfelder's work scope:

- Section 2, Introduction, includes a discussion of the purpose/reason for performing the Phase I ESA, additional services requested by the Client (e.g., an evaluation of business environmental risk factors associated with the subject site), significant assumptions (e.g., property boundaries if not marked in the field), limitations, exceptions, and special terms and conditions (e.g., contractual), and user reliance parameters.
- Section 3, **Site Description**, is a compilation of information concerning the site location, legal description (if provided), current and proposed use of the subject site, physical setting, and geologic and hydrogeologic conditions.
- Section 4, **History of the Site**, summarizes the history of land use at the site and on adjoining properties. The history was developed by conducting interviews, reviewing information provided to Kleinfelder by the client and by consulting various resources such as aerial photographs, agency files, and historic maps.
- Section 5, **Records Review**, is a compilation of Kleinfelder's review of several databases available from the Federal, State, and local regulatory agencies regarding hazardous substance use, storage, or disposal at the subject site; and for off-site facilities up to a one-mile radius around the site.
- Section 6, **Site Reconnaissance**, describes Kleinfelder's site observations during the site reconnaissance and observations of adjacent parcels.
- Section 7, Interviews, is a summary of telephone and personal interviews conducted with "Key Site Managers" that may include the owner/manager of the facility, occupants/tenants, local government officials, and the Client. Additional interview sources may be contacted if "Key Site Managers" are not available prior to production of this report, and may include adjoining landowners and people with historical knowledge of the area.
- Section 8, **Evaluation**, is a presentation of our findings and conclusions regarding the information in Chapters 3 through 6; and presents our opinion



regarding the presence of Recognized Environmental Conditions of concern at the site.

• Section 9, **References**, is a summary of some of the resources used to compile this report.

The appendices contain certain pertinent documentation regarding the subject site. Appendix A presents site maps and photographs. Appendix B contains the qualifications of the environmental professionals responsible for the preparation of this report. Appendices C, D, and E contain supporting documentation for interview and regulatory agency documentation, historical records review, and database review records, respectively. Appendix F contains user-provided information.

2.3 SIGNIFICANT ASSUMPTIONS

The property boundaries were estimated for records searches and the site reconnaissance using maps provided by Parsons (Sheet LRT 17(C)).

2.4 LIMITATIONS AND EXCEPTIONS

Phase I ESAs are non-comprehensive by nature and are unlikely to identify all environmental problems or eliminate all risk. The attached report is a qualitative assessment. Kleinfelder offers a range of investigative and engineering services to suit the needs of our clients, including more quantitative investigations.

The scope of this ESA does not incorporate ASTM Standard non-scope considerations, such as asbestos in building materials or lead in paint, radon, lead in drinking water, wetlands, regulatory compliance, cultural and historical resources, industrial hygiene, health and safety, ecological resources, endangered species, high voltage power lines, indoor air quality, and vapor intrusion as a contributing indoor air quality issue.

Kleinfelder offers various levels of investigative and engineering services to suit the varying needs of different clients. It should be recognized that definition and evaluation of geologic and environmental conditions are a difficult and inexact science. Judgments leading to conclusions and recommendations are generally made with incomplete knowledge of the subsurface conditions present due to the limitations of



data from field studies. Although risk can never be eliminated, more-detailed and extensive studies yield more information, which may help understand and manage the level of risk. Since detailed study and analysis involves greater expense, our clients participate in determining levels of service that provide adequate information for their purposes at acceptable levels of risk. More extensive studies, including subsurface studies or field tests, can be performed to reduce uncertainties. Acceptance of this report will indicate that Parsons has reviewed the document and determined that it does not need or want a greater level of service than provided.

Kleinfelder performed this environmental site assessment in general accordance with the guidelines set forth in the ASTM and AAI Standards, and the proposed scope subsequently approved by our Client. This work was performed in a manner consistent with that level of care and skill ordinarily exercised by other members of Kleinfelder's profession practicing in the same locality, under similar conditions and at the date the services are provided. Our conclusions, opinions and recommendations are based on a limited number of observations and data. It is possible that conditions could vary between or beyond the data evaluated. Kleinfelder makes no other representation, guarantee or warranty, express or implied, regarding the services, communication (oral or written), report, opinion, or instrument of service provided. Environmental issues not specifically addressed in this report were beyond the scope of our services and not included in our evaluation.

This report may be used only by the Client and only for the purposes stated within a reasonable time from its issuance, but in no event later than 180 days from the date of the report (ASTM Standard, Section 4.6). Land or facility use, on- and off-site conditions, regulations, or other factors may change over time, and additional work may be required with the passage of time. Since site activities and regulations beyond our control could change at any time after the completion of this report, our observations, findings, and opinions can be considered valid only as of the date of the site visit.

During the course of the performance of Kleinfelder's services, hazardous materials may have been discovered. Kleinfelder assumes no responsibility or liability whatsoever for any claim, loss of property value, damage, or injury that results from preexisting hazardous materials being encountered or present on the project site, or from the discovery of such hazardous materials. Nothing contained in this report should



be construed or interpreted as requiring Kleinfelder to assume the status of an owner, operator, or generator, or person who arranges for disposal, transport, storage or treatment of hazardous materials within the meaning of any governmental statute, regulation or order. Parsons or the property owner is solely responsible for directing notification of all governmental agencies, and the public at large, of the existence, release, treatment or disposal of any hazardous materials observed at the project site, either before or during performance of Kleinfelder's services. Parsons or the property owner is responsible for directing all arrangements to lawfully store, treat, recycle, dispose, or otherwise handle hazardous materials, including cuttings and samples resulting from Kleinfelder's services.

2.5 SPECIAL TERMS AND CONDITIONS

No special terms and conditions in addition to those discussed previously were agreed to by the Client and Kleinfelder in our work order for this project.



3. SITE DESCRIPTION

This section describes the condition of the site at the time the Phase I ESA was conducted and provides information about the site description and local geologic and hydrogeologic conditions.

3.1 SITE DESCRIPTION

The site consists of four adjacent parcels over 15 acres, and is in the same general configuration as it was when it was an operational station for the base's Quartermaster through its closure in 1994. The western and southern parcels are currently owned by the Transportation Agency of Monterey County (TAMC); the eastern parcel is owned by the City of Marina. The site is shown on Plates 1 and 2 in Appendix A.

The information presented in Table 3.1 describes the physical location of the subject site. This information was obtained from maps, public records, and interviews.



| DESIGNATION | DESCRIPTION |
|---|--|
| Address | There is no current address for the site. |
| Location | The southwest corner of the intersection of 8 th Street and 1st Avenue and other areas (see Plate 2) in former Fort Ord, California |
| Township & Range | Township 15 South, Range 1 East; Section 01 |
| Assessor's Parcel Numbers | 031-221-002-000, 031-221-003-000, 031-221- 005-000, and 031-221-015-000 |
| Approximate Acreage | Approximately 15 total acres |
| Current Use | Access to Fort Ord Dunes State Park; Rescue training area for Seaside Fire Department; Storage for Naval Postgraduate School; Storage for Monterey Peninsula College Theatre Department; Storage for Habitat for Humanity |
| Potable Water Supply | Marina Coast Water District |
| Waste Water System | Marina Coast Water District |
| USGS TOPOGRAPHIC QUADRANGLE Marina, California 7.5 Minute Series. 1947, photorevised 1983 | Almost the entire site is approximately 100 feet above mean sea level (msl); the southern end of the site rises to approximately 120 feet msl. The subject site is shown as developed with roads and structures. |
| MUNGER MAP California Division of Oil, Gas, and Geothermal Resources Website Map Page (<u>http://maps.conservation.ca.gov/doms/</u> index.html) | There are no mapped oil wells or dry holes located on the subject site. |

TABLE 3.1: SITE SETTING

3.2 SITE SOILS

According to the information provided by the USDA web soil survey (http://websoilsurvey.nrcs.usda.gov/app/WebSoilSurvey.aspx) soils in the northern two-thirds of the subject site consist of Baywood sand (2 to 15 percent slopes) and soils in the southern one-third consist of Oceano loamy sand (2 to 15 percent slopes). The Baywood sand consists of somewhat excessively drained soils located on sand dune



toeslopes and rises. The Oceano loamy sand consists of excessively drained soils located on hill backslopes and side slopes.

3.3 REGIONAL AND LOCAL GEOLOGY

3.3.1 Regional Geology

The site lies within the Coast Range Geologic Province of California. This province is characterized by northwest-trending mountain ranges and intervening valleys, which are a reflection of the dominant northwest structural trend in bedrock of the region. In the vicinity of the project site within Monterey County, bedrock is comprised of granitic plutonic rocks of the late Mesozoic Salinian Block, which are similar in mineral composition, chemistry, and age to the central Sierran Batholith and are assumed to have been separated from the southern Sierra Nevada and transported north by the San Andreas Fault system (Harden, Deborah R., 1998, California Geology). The Salinian Block is fault bounded on the west by the Sur-Nacimiento fault and on the east by the San Andreas fault. Surface soils in the vicinity of the project site are composed of alluvium derived from granitic rock.

3.3.2 Local Geology

The project area is located on Older dune sands of Pleistocene age composed of coastal dunes with a maximum thickness of 82 feet consisting of weakly to moderately consolidated, moderately to well-sorted, silt and sand. The upper six meters are locally indurated by clay and iron oxide cementation in the weathered zone (Clark et al, 1997). The topography consists of generally flat areas surrounding and including the site.

3.4 GROUNDWATER

The California Department of Water Resources well data library (http://www.water.ca.gov/waterdatalibrary/) does not show any wells within six miles of the subject site. Research performed by EDR showed one well within one mile of the subject site, although depth to groundwater was not recorded. As part of the Base Realignment and Closure (BRAC) process at the Former Fort Ord, groundwater elevations in the northern portion of the military installation are being measured and reported on a quarterly basis. The most current, publicly-available report (MACTEC,



2009) reports that there is one well adjacent to the subject site, at which groundwater was measured at 95.89 feet below the top of the well casing (3.86 feet above mean sea level). Based on the contours presented by MACTEC, the groundwater gradient appears to be to the west-southwest toward the Monterey Bay in the A Aquifer, which is the shallowest of the aquifers in this area. General groundwater depth and direction may be influenced by local pumping, rainfall, and irrigation patterns. Evaluation of such factors is beyond the scope of this assessment.



4. HISTORY OF THE SITE

The history of the site was researched to identify obvious uses of the site from the present to first developed use or back to 1940, whichever is earlier. The objective was to evaluate the likelihood that past uses resulted in Recognized Environmental Conditions. Table 4.1 summarizes the information reviewed during this assessment. Kleinfelder used this information to establish the site history.

| HISTORICAL SOURCE | YEARS REVIEWED | AVAILABILITY |
|-----------------------------|--|---|
| Aerial Photographs | 1956, 1968, 1975, 1981, 1987, 1998, 2005 | EDR |
| Topographic Maps | 1913, 1947, 1948, 1968, 1974, 1983. | EDR & USGS |
| Sanborn Fire Insurance Maps | None Available | EDR |
| Building Department Records | None Available | FORA |
| Previous Assessments | September 2003 | (adjacent) Kleinfelder, Phase II Environmental Site Assessment |
| | January 2004 | (adjacent) Environmental Science Associates, Draft Environmental Impact Report |
| | July 2008 | (adjacent) Denise Duffy & Associates, Draft Environmental Impact Report |
| City Directories | None Available | EDR |
| EDR Environmental Liens | None Available | EDR |

TABLE 4.1: HISTORICAL INFORMATION REVIEWED



4.1 AERIAL PHOTOGRAPHS

A review of historical aerial photography may indicate past activities at a site that may not be documented by other means or observed during a site visit. The effectiveness of this technique depends on the scale and quality of the photographs and the available coverage. Aerial photographs were obtained from several historical photograph collections through EDR. Copies of the aerial photographs obtained by Kleinfelder are included in Appendix D.

1956

The site is shown as developed with paved roads and parking areas surrounding most of the structures. A rail spur is visible entering the southwestern corner of the site and splitting into two spurs: one running along the western side of the site, and the other running through the middle of the site; both extending almost to 8th Street. Twenty structures, likely warehouses, are visible on the subject site, as are what appear to be rail cars on the spur line through the middle of the site. Most of the buildings are visible in three rows oriented north-south. Objects that appear to be automobiles are visible on empty lots at the northern and southern ends of the easternmost row of buildings.

State Highway 1 is visible on the western border of the subject site, as is the railroad beyond it. The properties to the north, east, and south of the subject site are developed with paved roads and structures. Roads in the locations of the present-day 8th Street and 1st Avenue are visible.

1968

The quality of this photo is poor. A 21st structure is visible on the subject site near the northern end of the westernmost row of buildings. Another structure appears to have been added to the property adjacent to the east side of the northernmost part of the site. Structures that appear to be a wastewater treatment plant are visible approximately 450 feet northwest of the site (across State Highway 1 and the railroad tracks). Otherwise, the surrounding properties appear to be essentially unchanged from the 1956 photo.



1975

The quality of this photo is poor. The subject site and surrounding properties appear to be essentially unchanged from the 1968 photo.

1981

The quality of this photo is poor. The building first visible in the 1968 photo appears to have been replaced by a larger structure. Buildings on a property approximately 1800 feet east of the site appear to have been replaced by other buildings. Otherwise, the site and surrounding properties appear to be essentially unchanged from the 1975 photo.

1987

The quality of this photo is very poor. The building first visible in the 1981 photo is no longer visible. Demolition of additional buildings and adding others appears to have happened on the property approximately 1,800 feet east of the site. Otherwise, the subject site and surrounding properties appear to be essentially unchanged from the 1981 photo.

1998

The subject site and surrounding properties appear to be essentially unchanged from the 1987 photo.

2005

The subject site and surrounding properties appear to be essentially unchanged from the 1998 photo.

4.2 SANBORN FIRE INSURANCE MAPS

Sanborn Fire Insurance Maps provide historical land use information for some metropolitan areas and small, established towns. Sanborn maps were not available for this site.



4.3 HISTORICAL TOPOGRAPHIC MAPS

Kleinfelder obtained information regarding historical topographic map of the site vicinity from EDR. The topographic maps reviewed for this assessment are summarized below. Copies of the maps are included in Appendix D.

MONTEREY, 15 Minute Series, 1913, 1 inch = 5,208 feet

The area around the subject site is depicted as undeveloped and denoted as the Lands of Monterey. The Southern Pacific Rail Road line west of the site is visible, as are a paved road to the east and a paved road (indicated on the map by a solid line) to the west along the coastline.

MONTEREY, 15 Minute Series, 1947, 1 inch = 5,208 feet

The subject site is shown as developed, with 15 structures and a railroad spur on the site, and denoted as part of the Main Garrison portion of Fort Ord. The railroad spur appears to split from the main line and cross State Highway 1 southwest of the site, enter the site at its southwestern corner, continue past a road in the location of the present-day 8th Street, cross the northern site boundary, and then re-cross State Highway 1 and rejoin the main line. State Highway 1 is shown on the map at its present-day location west of the subject site and east of the railroad. Additional structures and paved roads are shown to the north, east and south of the site.

MARINA, 7.5 Minute Series, 1948, 1 inch = 2,083 feet

The subject site is shown with 20 structures. On this map, the rail spur is depicted as splitting into three spurs on the site: one that runs along the western side of the westernmost row of buildings and terminates after passing the fourth building; one that runs along the eastern side of the westernmost row of buildings and terminates just after that row; and one that runs along the westerns side of the middle row of buildings, crosses 8th Street, and then crosses State Highway 1 and rejoins the main line. A sewage disposal plant is depicted northwest of the site, across State Highway 1 and the railroad tracks. Otherwise, the site and surrounding areas appear unchanged from the 1947 topographic map.



MARINA, 7.5 Minute Series, 1947 photorevised 1968, 1 inch = 2,000 feet

The subject site is shown as essentially unchanged from the 1948 topographic map. Additional development is depicted in other areas on Fort Ord and in an area south of the site labeled Noche Buena. The sewage disposal plant is not shown on this map.

MARINA, 7.5 Minute Series, 1947 photorevised 1974, 1 inch = 2,000 feet

The subject site is shown as essentially unchanged from the 1968 topographic map, with the exception that a major paved east-west road that formerly passed through the southern portion of the subject site is no longer shown on the map. Additional development is depicted on and off of Fort Ord. No other changes on surrounding properties are depicted.

MARINA, 7.5 Minute Series, 1947 photorevised 1983, 1 inch = 2,000 feet

The subject site and surrounding properties are shown as essentially unchanged from the 1974 topographic map.

4.4 BUILDING DEPARTMENT RECORDS

Because both Seaside and Marina have jurisdiction in this portion of Fort Ord, Kleinfelder contacted both their planning departments to obtain records related to site development. Because the base remained a federal property until the early 1990s with no construction at the subject site since the base's closure, there were no files available for review from the planning departments of Marina or Seaside.

4.5 PREVIOUS ASSESSMENTS

Fort Ord Redevelopment Agency (FORA) Parcel Transfer Documents

According to the FORA Parcel transfer documents, the subject site is made up of three Transfer Parcels: 16.1, 16.2, and 16.3. According to these documents, seven storehouses were built on the subject site in 1940, six warehouses were built in 1941, five structures associated with a gas station were built in 1941, and an additional warehouse was built in 1953. An administration building was also listed on the subject site, but no construction date was noted. Due to the age of the structures, lead-based paint and asbestos-containing building materials are likely to be encountered.



Based on the most recently-available quarterly groundwater monitoring report, a groundwater contamination plume exists adjacent to, and north of, the subject site (MACTEC, 2009). This plume is defined by trichloroethene (TCE) and is assumed to be a result of historical use and improper disposal of solvents in the Site 12 area. A groundwater treatment system is being operated to contain and remediate the Site 2/12 TCE plume.

Phase II Environmental Site Assessment, Kleinfelder, 2003

Kleinfelder performed a Phase II Environmental Site Assessment along the railroad alignment to the west of the subject site in 2003. In the area of the subject site, metals and diesel-range organics were not found in excess of regulatory limits. Chlorinated herbicides and creosote concentrations were reported to be below laboratory detection limits. The top two feet of soil excavated for these samples was classified as fine- to medium-grained, low plasticity, clayey sand (Kleinfelder, 2003).

Draft Environmental Impact Report, Environmental Science Associates, 2004

A DEIR was also prepared for the property adjacent to, and west of, the subject site (Environmental Science Associates, 2004). This DEIR noted that this property adjacent to the subject site was used by the military as a firing range. The dune soils have been remediated, and the DEIR stated that human health risks and hazards posed by residual metals from the firing ranges were considered unlikely. The DEIR also stated that cleanup of oil and petroleum-impacted soils along the railroad line has been completed. The DEIR noted the likely presence of lead-based paint and asbestos-containing building materials in any structures, and also described the presence of a groundwater contamination plume.

Draft Environmental Impact Report, Denise Duffy & Associates, 2008

A Draft Environmental Impact Report (DEIR) was prepared for the property adjacent to, and south of, the subject site (Denise Duffy & Associates, 2008). The DEIR identified this property adjacent to the subject site as a former motor pool which had been adequately remediated. The DEIR also noted the potential for lead-based paints, asbestos-containing building materials, and ordnance and explosives to be present on the property, based on its history and age. The possible presence of a groundwater contamination plume under the property was also stated.



Finding of Suitability to Transfer (FOST) Track 0 Parcels, Fort Ord, California, May 2003, by Thomas Lederle, DA BRAC

The following information was presented within the FOST, which discusses four of the five parcels located at the site. A copy of the FOST and applicable appendices is included in Appendix C.

Parcel: L20.16.1

- Categorized as Environmental Condition of Property (ECP) Category 3, which consists of "areas where release, disposal, and/or migration of hazardous substances has occurred, but at concentrations that do not require a removal or remedial response"
- Recipient: Monterey County, for use as RR Spur Intermodal Warehouses
- Acreage: 3.9 acres
- Structures: 6 warehouses, constructed in 1941, building numbers: 2060, 2061, 2062, 2063, 2064, 2065. Asbestos is present at each structure. Lead-based paint is assumed for each structure based on date of construction.
- Subsurface concerns: Migration of VOCs from RI sites 2 and 12 groundwater plume, but at concentrations that do not require a remedial response.
- Applicable Environmental Protection Provision Notices:
 - Notice of contaminated groundwater
 - Notice of hazardous substance storage, release or disposal
 - Notice of the potential for ordnance and explosives
 - Notice of the presence of asbestos
 - Notice of the presence of lead-based paint
 - Notice of the presence of PCBs

Parcel: L20.16.2 (southern portion of parcel is within subject site boundaries)

- Categorized as ECP Category 4, which consists of "areas where release, disposal, and/or migration of hazardous substances has occurred, and all removal or remedial actions to protect human health and the environment have been taken"
- Recipient: Monterey County, for use as RR Spur Intermodal Trans
- Acreage: 10.6 acres
- Structures:



- 7 storehouses, constructed in 1940, building numbers: 2030, 2031, 2032, 2033, 2034, 2035, 2036;
- 5 gas station structures, constructed in 1941, building numbers: 2037, 2039, 2040, 2041, 2042;
- 1 warehouse, constructed in 1953, building number: 2071;
- 1 administration building, constructed at an unknown date, building number: R203
- Subsurface concerns:
 - Migration of VOCs from RI sites 2 and 12 groundwater plume at concentrations exceeding MCLs¹.
 - Underground storage tanks, removed from the site (see table below):

| Building | UST Contents & | Operational Years | Removal | Closure |
|----------|----------------|--------------------|--------------|--------------|
| | Size | & Evidence for | | Granted by |
| | | release | | MCDOH |
| 2037.1 | Diesel | About 1941 to 1996 | January 1996 | January 1997 |
| | 12,000-gallon | No evidence of | | |
| | | petroleum release | | |
| 2037.2 | Gasoline | About 1941 to 1996 | January 1996 | January 1997 |
| | 12,000-gallon | No evidence of | | |
| | | petroleum release | | |
| 2038.1 | Diesel | About 1941 to 1995 | June 1995 | April 2000 |
| | 12,000-gallon | No evidence of | | |
| | | petroleum release | | |
| 2038.2 | Diesel | About 1941 to 1995 | June 1995 | April 2000 |
| | 12,000-gallon | No evidence of | | |
| | | petroleum release | | |
| 2039.1 | Diesel | About 1941 to 1996 | January 1996 | January 1997 |
| | 12,000-gallon | No evidence of | | |
| | | petroleum release | | |
| 2039.2 | Gasoline | About 1941 to 1996 | January 1996 | January 1997 |
| | 12,000-gallon | No evidence of | | |
| | | petroleum release | | |

¹ HOWEVER, this applies to the northern portion of the parcel that is not within the subject site boundaries.



| | T | | | 1 |
|--------|---------------|--------------------|--------------|--------------|
| 2040.1 | Diesel | About 1941 to 1996 | January 1996 | January 1997 |
| | 12,000-gallon | No evidence of | | |
| | | petroleum release | | |
| 2040.2 | Diesel | About 1941 to 1996 | January 1996 | January 1997 |
| | 12,000-gallon | No evidence of | | |
| | | petroleum release | | |
| 2041.1 | Diesel | About 1941 to 1996 | January 1996 | January 1997 |
| | 12,000-gallon | No evidence of | | |
| | | petroleum release | | |
| 2041.2 | Gasoline | About 1941 to 1996 | January 1996 | January 1997 |
| | 12,000-gallon | No evidence of | | |
| | | petroleum release | | |
| 2042.1 | Kerosene | About 1941 to 1993 | October 1993 | April 1994 |
| | 12,000-gallon | No evidence of | | |
| | | petroleum release | | |

- Applicable Environmental Protection Provision Notices:
 - Notice of contaminated groundwater
 - Notice of hazardous substance storage, release or disposal
 - Notice of the potential for ordnance and explosives
 - Notice of the presence of asbestos
 - Notice of the presence of lead-based paint
 - Notice of the presence of PCBs

Parcel: L20.16.3

- Categorized as Environmental Condition of Property (ECP) Category 3, which consists of "areas where release, disposal, and/or migration of hazardous substances has occurred, but at concentrations that do not require a removal or remedial response"
- Recipient: Monterey County, for use as RR Spur Intermodal 8th Street
- Acreage: 0.1 acres
- Structures: No structures (railroad spur & 8th Street)
- Subsurface concerns: Migration of VOCs from RI sites 2 and 12 groundwater plume, but at concentrations that do not require a remedial response.
- Applicable Environmental Protection Provision Notices:
 - Notice of contaminated groundwater



- Notice of hazardous substance storage, release or disposal
- Notice of the potential for ordnance and explosives

Parcel: E2B.3.2

- Categorized as Environmental Condition of Property (ECP) Category 3, which consists of "areas where release, disposal, and/or migration of hazardous substances has occurred, but at concentrations that do not require a removal or remedial response"
- Recipient: FORA, for use as right of way for 8th Street
- Acreage: 0.1 acres
- Structures: No structures (ROW 8th Street)
- Subsurface concerns: Migration of VOCs from RI sites 2 and 12 groundwater plume, but at concentrations that do not require a remedial response.
- Applicable Environmental Protection Provision Notices:
 - Notice of contaminated groundwater
 - Notice of hazardous substance storage, release or disposal
 - Notice of the potential for ordnance and explosives

Finding of Suitability for Transfer (FOST) Blanco Road Parcel, Former Fort Ord, California, June 1993, by Toni B. Wainwright, US Army TRADOC

Kleinfelder reviewed this FOST, which was described on the fortordcleanup.com website to contain information on the Blanco Road and Building 2058 parcel transfers, however, upon review of this document, the structure at the site labeled Building 2058 is not included. Kleinfelder was unable to obtain additional information regarding parcel L2.1 or Building 2058, however, based on the usage, construction years, and concerns of the structures on the site to the north (belonging to parcels L.20.16.1 and L.20.16.2) Kleinfelder assumes that parcel L2.1 and structure have similar environmental concerns.

4.6 CITY DIRECTORIES

Since the subject site did not have a standard US Post Office address, and would not have been listed in the City Directories, a City Directory search was not performed.



4.7 PRELIMINARY TITLE REPORT

Kleinfelder was not provided a preliminary title report for the site prior to the completion date of this report.

4.8 ENVIRONMENTAL LIENS

EDR was unable to obtain an environmental lien report for the subject site.

4.9 VALUE REDUCTION

As part of the ASTM E 1527-05 process, information must be gathered regarding the prospective purchase price of the property relative to the fair market value of the subject site. If there appears to be a value reduction, that reduction must be identified with respect to whether the difference could be attributed to environmental degradation of the property. At this time, the project is in the feasibility stage. Purchase price has not yet been evaluated. As such, a comparison of purchase price to fair market value cannot be made.



5. RECORDS REVIEW

5.1 REGULATORY AGENCY DATABASE REVIEW

The purpose of the records review is to obtain and review records that would help to reveal Recognized Environmental Conditions in connection with the subject site and bordering properties.

Federal, State and local regulatory agencies publish databases or "lists" of businesses and properties that handle hazardous materials or waste, or are known locations of a release of hazardous substances. These databases are available for review or purchase at the regulatory agencies, or they can be obtained through a commercial database service. Kleinfelder contracted with a commercial database service, Environmental Data Resources, Inc., to review the agency lists for references to the site and any listings within the appropriate ASTM minimum search distance from the site. The federal and state databases reviewed are summarized on Table 5.1.

TABLE 5.1: RECORDS REVIEWED/SEARCH DISTANCES

| Database | Search Radius |
|--|----------------------|
| NPL (National Priority List) | 1-mile |
| Proposed NPL | 1-mile |
| NPL LIENS | Site |
| Delisted NPL | 1-mile |
| CERCLIS (Comprehensive Environmental Response, Compensation and Liability Information System) | ½-mile |
| FEDERAL FACILITY | 1-mile |
| CERC-NFRAP | 1/2-mile |
| CORRACTS (Corrective Action Activity) | 1-mile |
| RCRA-TSDF (Resource Conservation and Recovery Act Treatment Storage and Disposal Facility) | ½-mile |
| RCRA-LQG (Resource Conservation and Recovery Act Large Quantity Generator) | ¹ ⁄4-mile |
| RCRA-SQG (Resource Conservation and Recovery Act Small Quantity Generator) | ¹ ⁄4-mile |
| RCRA-CESQG | ¹ /4-mile |
| US ENG CONTROLS (U.S. Engineering Controls) | ½-mile |

STANDARD ENVIRONMENTAL RECORDS



| Database | Search Radius |
|--|----------------------|
| US INST CONTROL (U.S. Institutional Controls) | ½-mile |
| ERNS | Site |
| RESPONSE | 1-mile |
| ENVIROSTOR | 1-mile |
| SWF/LF (Solid Waste Facilities/Landfill Sites) | ¹ /2-mile |
| LUST (Leaking Underground Storage Tank) | ¹ /2-mile |
| SLIC | ½-mile |
| INDIAN LUST | ½-mile |
| UST | 1/4-mile |
| AST | ¹ /4-mile |
| INDIAN UST | ¹ /4-mile |
| FEMA UST | 1/4-mile |
| INDIAN VCP | ½-mile |
| VCP | ½-mile |

ADDITIONAL ENVIRONMENTAL RECORDS

| Database | Search Radius |
|---|----------------------|
| US BROWNFIELDS | ½-mile |
| ODI | 1/2-mile |
| DEBRIS REGION 9 | 1/2-mile |
| WMUDS/SWAT | 1/2-mile |
| SWRCY (California Recycling Facilities) | ½-mile |
| HAULERS | Site |
| INDIAN ODI | 1/2-mile |
| US CDL | Site |
| HIST Cal-Sites | 1-mile |
| SCH | ¹ /4-mile |
| Toxic Pits | 1-mile |
| CDL | Site |
| US HIST CDL | Site |
| CA FID UST | ¹ /4-mile |
| HIST UST (Historical Underground Storage Tank | 1⁄4-mile |
| SWEEPS UST (Statewide Environmental Evaluation and Planning System Underground Storage Tank) | 1⁄4-mile |
| LIENS 2 | Site |
| LUCIS | 1/2-mile |
| LIENS | Site |
| DEED | 1/2-mile |
| HMIRS | Site |
| CHMIRS | Site |
| LDS | Site |



| Database | Search Radius |
|-----------------------------|----------------------|
| MCS | Site |
| RCRA-NonGen | 1⁄4-mile |
| DOT OPS | Site |
| DOD (Department of Defense) | 1-mile |
| FUDS | 1-mile |
| CONSENT | 1-mile |
| ROD (Record of Decision) | 1-mile |
| UMTRA | ½-mile |
| MINES | ¹ /4-mile |
| TRIS | Site |
| TSCA | Site |
| FTTS | Site |
| HIST FTTS | Site |
| SSTS | Site |
| ICIS | Site |
| PADS | Site |
| MLTS | Site |
| RADINFO | Site |
| FINDS | Site |
| RAATS | Site |
| CA BOND EXP. PLAN | 1-mile |
| CAWDS | Site |
| NPDES | Site |
| Cortese | ½-mile |
| HIST CORTESE | ½-mile |
| Notify 65 | 1-mile |
| DRYCLEANERS | ¹ /4-mile |
| WIP | ¹ /4-mile |
| HAZNET | Site |
| EMI | Site |
| INDIAN RESERV | 1-mile |
| SCRD DRYCLEANERS | ½-mile |
| PROC | ½-mile |
| MWMP | 1⁄4-mile |
| COAL ASH DOE | Site |
| PCB TRANSFORMER | Site |
| НѠТ | 1⁄4-mile |
| HWP | 1-mile |
| COAL ASH EPA | ½-mile |



EDR PROPRIETARY RECORDS

| Database | Search Radius | |
|-------------------------|---------------|--|
| Manufactured Gas Plants | 1-mile | |

(Databases shown in bold contained one or more facility listing within the search radius specified.)

A summary of facilities listed in the databases is presented in the executive summary of the EDR report, and each facility is cross-referenced with a radius map showing the location of the listed facility with respect to the subject property. Kleinfelder conducted a review of the EDR report to assess which listings have a significant potential to impact the subject property. Factors used to screen the listed properties include distance to the site, geology, presumed or known direction of groundwater flow, type and magnitude of hazardous material release, and nature of sensitive receptors. A copy of the EDR report is included in Appendix E of this report.

5.2 RESULTS OF DATABASE SEARCH

The database report contained four listings, two of which are referred to as Fort Ord, within the applicable search distances. Kleinfelder reviewed the information in the database report; this information is summarized below.

 The Former Fort Ord, which includes the site, was listed in the databases as a DOD site; as a RCRA treatment, storage and disposal facility; as being on the Final NPL list; in CERCLIS documenting all BRAC closure and remediation activities; in CORRACTS for the remediation activities; as a RCRA large-quantity generator; in US Engineering Controls for the various RODs; in US Institutional Controls for the groundwater use restriction due to contamination plumes; in ROD for a record of decision; PADS; and FINDS.

Wastes generated and stored onsite included batteries, lamps, pesticides, ignitable wastes, corrosive wastes, reactive wastes, arsenic, cadmium, chromium, lead, mercury, silver, benzene, and tetrachloroethene (PCE). Approximately 30 violations were reported from 1987 to 1997.



Groundwater contamination with PCE, carbon tetrachloride, 111,-trichloroethane, and trichloroethene (TCE) was reported. See Section 4.5 for further discussion.

- Building 4493 8th Avenue on Fort Ord is listed in the LUST database for a leaking diesel underground storage tank discovered during tank closure and removal. The contaminated soil was removed and treated, and the file was closed in December 1998. According to the EDR report, this location is located in the presumed down-gradient direction from the subject site and, therefore, is not considered likely to impact the subject site.
- University Villages (VCA), 8th Street/1st Street in Marina is listed in the Envirostor database because the former Fort Ord was listed as a Federal Superfund site. According to a "No Further Action" letter from the California Department of Toxic Substances Control (DTSC) to Shea Homes Limited Partnership obtained from DTSC, a removal action was performed to remove soil impacted by lead-based paint (LBP). According to the EDR report, University Villages is approximately 700 feet northeast of the site.

Sites not plotted by EDR due to poor or inadequate address information are referred to as orphan sites. There are 25 unmapped sites in the EDR Report. The orphan summary/unmapped sites report was reviewed to assess the potential for off-site properties to be listed on databases that fall within the ASTM search distances. Based on our review, these orphan sites appear to be already discussed within the database listings, to be outside of the ASTM search distances or lacked sufficient address information to determine the location. Facilities lacking address information are not readily available based on the ASTM standard.

5.3 REGULATORY AGENCY CONTACTS

The following additional sources of environmental records were reviewed during this Phase I ESA for the purposes of meeting the ASTM Standard. Local regulatory agencies were contacted for reasonably ascertainable and practically reviewable documentation regarding RECs present at the subject site and adjoining facilities (Interview documentation is included in Appendix C). The following agencies were contacted for documentation:



- Air Quality District
- City Building and Planning Department
- County Environmental Management/Health Department
- City/County Fire Department
- County/State Office of Emergency Services
- State Water or Environmental Quality Agency
- State Fire Marshal, Pipeline Safety Office
- Regional Water Board
- City or Municipal Utility District
- City or Municipal Water District

Several of the agencies listed above were not contacted because information from the agency is listed in one or more of the regulatory databases reviewed by EDR, Inc. and summarized in the EDR Radius Map report (see Appendix B). The State Division of Oil and Gas was not contacted because information concerning oil and gas fields was obtained from published maps available in the EDR report. Map findings are discussed in Table 4-2. Information/responses from the agencies contacted is presented below:

City of Seaside's Building and Planning Departments

Kleinfelder spoke with Mr. Rick Medina of Seaside's Planning Department about files related to the subject site. According to Mr. Medina, there were no files relating to the site with in the City's records.

Marina and Seaside Fire Departments

Kleinfelder contacted Marina and Seaside Fire Departments to request relevant records for the subject site. According to Chief Hinley of the Marina Fire Department and Katherine of the Seaside Fire Departments, no files are available for the subject site.

Monterey County Environmental Health Department

The Monterey County Department of Environmental Health Department was contacted regarding files for the site. According to Bronwyn Feikert and Diane Bernal, there are no files are available for the subject site. They referred Kleinfelder to BRAC and FORA contacts for more information.



Fort Ord Reuse Authority and Base Realignment and Closure Office

Kleinfelder contacted Melissa Broadston and Rob Robinson for in-house files related to the subject site. They referred Kleinfelder to www.fortordcleanup.com and the Finding of Suitability for Transfer (FOST) report for more information about the site. The FOST reports are summarized in Section 4.5 Previous Assessments.

State Fire Marshall, Pipeline Safety Division

Lisa Dowdy of the State's Pipeline Safety Division was contacted about any natural gas pipelines within the ASTM search radii. According to Ms. Dowdy, there are no records within her office of pipelines at or adjacent to the subject site.

Regional Water Quality Control Board

Kleinfelder spoke with Mr. Grant Himbaugh of the RWQCB, who explained that the site falls within a "groundwater protection zone" where the drilling of wells is prohibited. He referred us to the Fort Ord Reuse Authority for additional information on the land use restriction.

Pacific Gas & Electric

Kleinfelder contacted Christian Kuhn of Pacific Gas and Electric (PG&E) to see if PG&E had easements on the site. Mr. Kuhn replied that there are none for the subject site, but a pipeline did run along the east side near 2nd Avenue.

The Marina Coast Water District

According to Mr. Gary Rogers, the MCWD maintains the on-site potable water source. The MCWD also maintains the storm drains and runoff control measures at the site.

Monterey Bay Unified Air Pollution Control District

Kleinfelder contacted Ms. Cindy Searson of the Monterey Bay Unified Air Pollution Control District (MBUAPCD). According to Ms. Searson, there are no files for the site.



6. SITE RECONNAISSANCE

Kleinfelder's assessment activities included a site reconnaissance. This section summarizes the findings from the site reconnaissance.

6.1 METHODOLOGY AND LIMITING CONDITIONS

Kleinfelder representative Jim Woodard conducted a site reconnaissance on March 22, 2010, to assess and photograph present site conditions. The approximate site boundaries are shown on Plates 2 & 3, and color photographs of the site are shown on Plates 4 and 5. Site conditions discussed below are limited to readily apparent environmental conditions observed on the date of site reconnaissance.

6.2 ON-SITE OBSERVATIONS

The subject site consists of series of 13 buildings (the seven buildings comprising the westernmost row of buildings in aerial photographs are no longer present) within subject site area. Site access is by means of 2nd Avenue and following the detour signs to the south side of the site.

Structures and improvements include 13 buildings near the southeast corner of the site and chain-link fencing enclosing the loading areas along Quartermaster Avenue. Storm drains and fire hydrants were observed throughout the site.

The rail spurs are visible at the south end of the site; however, the railways are paved over with asphalt concrete on the rest of the site.

In general, most of the buildings were secured with pad locks to prevent dumping and trespassing into the vacant buildings. Hazardous materials were not observed in buildings that were open for viewing.

Building 2071 on the north end of the site was open and showed signs of its use as a rescue training area for local fire departments. Numerous burned wood structures and furniture were observed in the building. No fuel or other hazardous substances were observed in the building.



One monitoring well was observed on site near Building 2071.

A pipeline marker was observed at the southeast corner of the site, near 2nd Avenue.

Faded, cracked, and flaking paint was observed on all onsite buildings.

In addition, Mr. Woodard observed dumped debris and discarded garbage such as old tires and broken concrete debris near the south end of the site.

Site observations are summarized in Table 6.1.

| General Observations | Remarks | Observed | Not Observed |
|--|---|----------|-----------------|
| Hazardous chemical and petroleum products in connection with known use. | | | Х |
| Fill dirt from an unknown source. | 2 piles located near road on western half of the site. | X | |
| Aboveground storage tanks (ASTs) | Open area, but no on-site markers for former tank locations | | Х |
| Underground storage tanks (USTs) | Open area, but no on-site markers for former tank locations, see approximate locations identified by Kleinfelder on Photo 4.2 | | Х |
| Odors | | | Х |
| Pools of Liquid | Water from recent rain | Х | |
| Drums | | | Х |
| Hazardous chemical and petroleum products in connection with unknown use. | | | Х |
| Unidentified substance containers | | | Х |

TABLE 6.1: SITE OBSERVATIONS



TABLE 6.1 (CONTINUED) SITE OBSERVATIONS

| Interior and exterior observations or environmental conditions that may involve the use, storage, disposal or generation of hazardous substances or petroleum products. | | Observed | Not Observed |
|--|---|----------|-----------------|
| Chemical storage or agricultural chemical mixing areas | | | Х |
| Polychlorinated biphenyls (PCBs) | | | Х |
| Pits, Ponds, or Lagoons | | | Х |
| Stained soil or pavement | | X | |
| Stressed vegetation | | | Х |
| Hazardous Waste Storage | | | Х |
| Solid Waste | Construction-related debris in parking area spaces. | X | |
| Waste Water | | | Х |
| Process waste water | | | Х |
| Wells | On-site monitoring well owned by FORA | X | |
| Dry wells | | | Х |



TABLE 6.1 (CONTINUED)SITE OBSERVATIONS

| Interior and exterior obse conditions that may invol or generation of hazardou products. | Observed | Not Observed | |
|---|--|-----------------|---|
| Surface water | Some puddles from recent rain | Х | |
| Storm basins/catch | | | Х |
| Storm drains | | Х | |
| Drains and sumps | | | Х |
| Septic system | | | Х |
| Loading and unloading areas | Along 1 st Avenue and Quartermaster Avenue | Х | |
| Burned or buried debris | Burned debris observed within Building 2071; used as a training area for the Seaside and Marina Fire Departments | Х | |

6.3 OFF-SITE OBSERVATIONS

Kleinfelder conducted a brief drive-by survey of the parcels adjacent to the site on the same day as the site reconnaissance. A summary of the off-site properties is summarized in the following table:

TABLE 6.2SURROUNDING PROPERTIES

| North | Boarded up barracks building owner by Fort Ord developers |
|-------|---|
| South | Gradual incline to landscape area and fenceline |
| East | 2 nd Avenue and boarded-up barrack buildings |
| West | Paved bike trail and access to local beach park |



7. INTERVIEWS

Kleinfelder requested a list of "Key Site Managers" for the project. Due to the nature of the project, which is in the initial feasibility stage, Key Site Managers were not available to interview.

7.1 INTERVIEW WITH OWNER/MANAGER

At the client's request, Kleinfelder did not attempt to interview the building owner.

7.2 INTERVIEW WITH OCCUPANTS

At the client's request, Kleinfelder did not attempt to interview building occupants.

7.3 INTERVIEW WITH CLIENT

Client did not provide a person with knowledge of the site to interview.

7.4 INTERVIEWS WITH LOCAL GOVERNMENT OFFICIALS

Local government officials were contacted to obtain further information about environmental enforcement actions pending or ongoing at the site and adjacent facilities, or relevant permits (e.g. building, air quality, well abandonment, etc.) for the site and adjoining properties.

Kleinfelder's conversations with government officials are summarized in Section 5.3 Regulatory Agency Contacts.



8. EVALUATION

Kleinfelder performed this Phase I ESA in general accordance with the scope and limitations of ASTM Practice E-1527-05 and the All Appropriate Inquiry (AAI) section of the Small Business Liability Relief and Revitalization Act (the Federal Brownfields Law). The purpose of this assessment was to evaluate the likelihood of RECs or other environmental conditions resulting from the present or past usage, storage, or disposal of hazardous substances or petroleum hydrocarbons at the subject site and in the surrounding area. Kleinfelder's findings and conclusions are presented below.

8.1 FINDINGS

The subject site consists of three parcels, Monterey County Assessor's APN 031-221-014, 031-122-003, and a portion of 031-221-005. All three parcels are located on the former Fort Ord, and are developed with 13 structures, paved roads and parking areas. The remaining structures were used as warehouses, storehouses and an administrative building. A set of railroad spurs on the subject site were used to supply the warehouses.

Kleinfelder's Phase I ESA of the subject site revealed the following RECs associated with the site:

- Based on documented site use (gas station at southern end of site), there is the potential for leaked petroleum hydrocarbons to be present in site soils and groundwater in the area of the former gas station. Even though Fort Ord documents indicate that the tanks were removed under guidance of the MCEHD, letters of closure were not available. Based on information provided within the FOST, eleven 12,000-gallon USTs were in operation in the northwest corner of the site, indicated on Plate 2 as "former tank area." Specifics for each tank are presented in Section 4.5.
- Three rail spurs were reportedly located on the site and, based on observations, remain on the site. Potential contamination associated with railroads includes petroleum hydrocarbons, polychlorinated biphenyls (PCBs), pesticides, herbicides, polynuclear aromatic hydrocarbons (PAHs), and metals.



 A monitoring well established on the site indicates that there is a potential for impacted groundwater from the OU-2 plume (located to the north and northeast) to migrate beneath the site. In addition, the site is located within a restricted land use zone that prohibits drilling wells for drinking water or landscaping use.

8.2 OTHER ENVIRONMENTAL ISSUES

Although not considered RECs by definition, the following other environmental conditions are described below:

- A portion of the site is used for vehicle parking and storage. This area has a gravel cover over soil. Kleinfelder assumes that minor leaks have occurred from these parked vehicles, however, these small leaks are likely to be a *de minimis* condition that does not require additional investigation. In the event that leaks are determined to be significant based on other information, this conclusion should be re-evaluated.
- Lead-based paint (LBP) and asbestos-containing materials (ACM) are outside our scope of work. However, based on the age of the structures, LBP and ACM could be present in or on structures on the site. A survey of LBP and ACM would need to be performed to confirm or deny the presence of these materials.

8.3 DEVIATIONS AND ADDITIONAL SERVICES

The scope of this ESA does not incorporate ASTM Standard non-scope considerations, such as asbestos/lead-based paint, radon, lead in drinking water, wetlands, regulatory compliance, cultural and historical resources, industrial hygiene, health and safety, ecological resources, endangered species, high voltage power lines, indoor air quality, and therefore vapor intrusion as a contributing indoor air quality issues.

8.4 CONCLUSIONS AND RECOMMENDATIONS

Kleinfelder identified RECs related to the potential for release of petroleum hydrocarbons and other hazardous materials from on-site sources. Off-site sources may include the potential TCE plume north of the subject site. Kleinfelder recommends that this report be updated to include interviews with the owner and occupants and a complete site reconnaissance. The additional information should be used to establish a



soil and groundwater sampling strategy to assess actual impacts to soil and groundwater. Additional work may also be recommended depending on the results of the interview and reconnaissance.

8.4.1 Data Gaps

Although Kleinfelder attempted to obtain reasonably ascertainable information regarding the site, some information was either not received or not readily available at the time of this report. Therefore, consistent with ASTM Standard Practice E-1527-05, the following data failure (data gaps) have been identified:

- Kleinfelder was unable to obtain an EDR lien search report for the site.
- Kleinfelder was unable to interview the client, due to confidentiality issues of this project.
- Kleinfelder did not attempt to interview the current tenants from the Seaside Fire Department, Marina Fire Department, the Naval Postgraduate School, and Habitat for Humanity.
- Kleinfelder did not access the buildings' interiors of all on-site buildings during the site reconnaissance, due to the confidentiality issues of this project.

Based on a review of the data gaps presented above, it is Kleinfelder's opinion that the data failures may have affected the evaluation of the RECs at the site. If the client proceeds with site acquisition, Kleinfelder recommends that attempts be made to address the above-referenced data gaps.



9. REFERENCES

1. BRAC DA, Thomas Lederle, Finding of Suitability to Transfer (FOST) Track 0 Parcels, Fort Ord, California, May 2003

- Clark, C.C., Dupré, W.R., Rosenberg, L.I., 1997. Geologic Map of the Monterey and Seaside 7.5-Minute Quadrangles, Monterey County, California: A Digital Database. U.S. Geologic Survey, Open-File 97-30.
- 3. Denise Duffy & Associates, 2008. Draft Environmental Impact Report, The Projects at Main Gate Specific Plan. July.
- Environmental Data Resources, 2010. The EDR Aerial Photo Decade Package -Transit Oriented Development Site, 8th Street and 1st Avenue, Fort Ord, CA, 93933. February 12.
- Environmental Data Resources, 2010. The EDR Historical Topographic Map Report

 Transit Oriented Development Site, 8th Street and 1st Avenue, Fort Ord, CA, 93933. February 10.
- Environmental Data Resources, 2010. The EDR Property Tax Map Report Transit Oriented Development Site, 8th Street and 1st Avenue, Fort Ord, CA, 93933. February 9.
- Environmental Data Resources, 2010. The EDR Radius Map Report with GeoCheck - Transit Oriented Development Site, 8th Street and 1st Avenue, Fort Ord, CA, 93933. February 9.
- Environmental Data Resources, 2010. The EDR Certified Sanborn Map Report -Transit Oriented Development Site, 8th Street and 1st Avenue, Fort Ord, CA, 93933. February 9.
- 9. Environmental Science Associates, 2004. Fort Ord Dunes State Park, Preliminary General Plan and Draft Environmental Impact Report. January.
- 10. Kleinfelder, 2003. Phase II Environmental Site Assessment, 13-mile Segment, Monterey Branch Line, Monterey County, California. September 4.

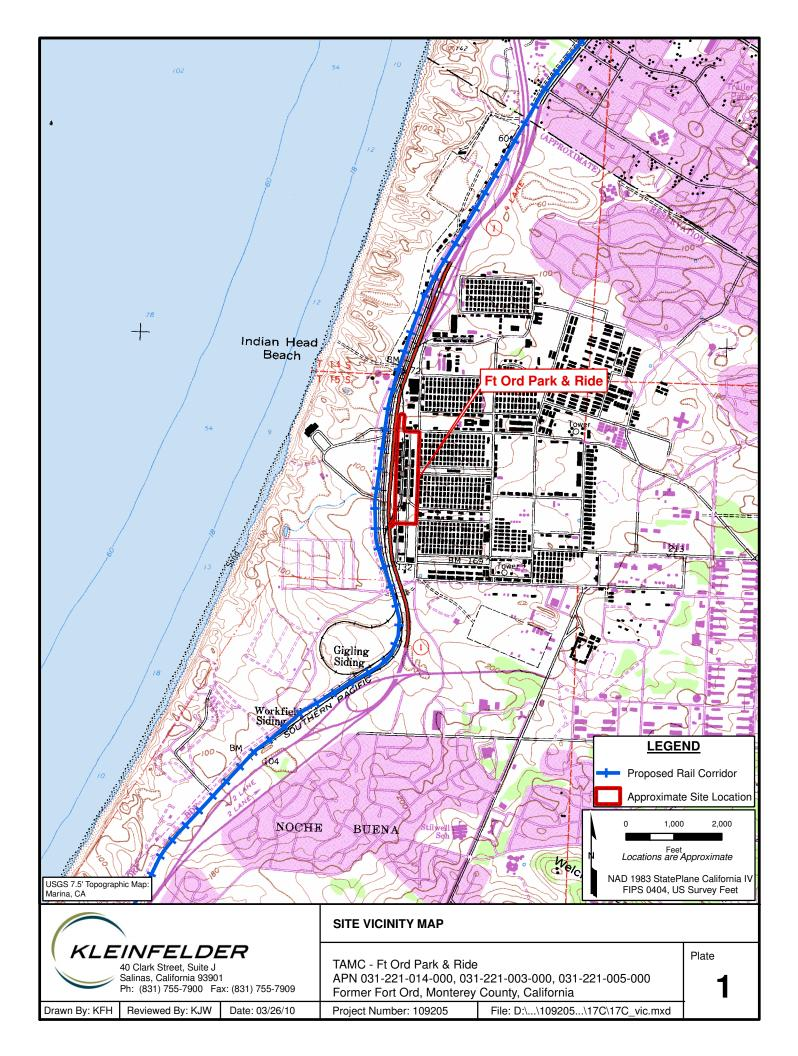


- 11.MACTEC, 2009. Report of Quarterly Monitoring, April through June 2009, Groundwater Monitoring Program Sites 2 and 12, OU2 and OUCTP, Former Fort Ord, California.
- 12. State of California Department of Conservation, Division of Oil, Gas, and Geothermal Resources. DOGGR Online Mapping System. <u>http://maps.conservation.ca.gov/doms/index.html</u>. Accessed February 26, 2010.

13. US Army TRADOC Toni B. Wainwright, Finding of Suitability for Transfer (FOST) Blanco Road Parcel, Former Fort Ord, California, June 1993

- 14. United States Geological Survey, Marina 7.5' Quadrangle, 1947 photorevised 1983 (1 inch = 2,000 feet).
- 15. United States Department of Agriculture, Web Soil Survey. <u>http://websoilsurvey.nrcs.usda.gov/app/WebSoilSurvey.aspx</u>. Accessed February 26, 2010.
- 16. Wagner, D.L., H.G. Greene, G.J. Saucedo, C.L. Pridmore, 2002. Geologic Map of the Monterey 30' x 60' Quadrangle and Adjacent Areas, California.

APPENDIX A





| | Salinas, California 9390 Ph: (831) 755-7900 Fa | | APN 031-221-014-000, 031-221-003-000, 031-221-005-000 Monterey, Monterey County, California | | |
|---------------|---|----------------|--|-----------------------------------|--|
| Drawn By: KFH | Reviewed By: KJW | Date: 03/26/10 | Project Number: 109205 | File: D:\\109205\17C\17C_site.mxd | |

Plate

2



PHOTO 3.1: View of Building 2071 facing north from 8th Street. Note location of nearby monitoring well.



PHOTO 3.3: View of cap plate for on-site monitoring well



PHOTO 3.5: Example of Interior of Fort Ord Quartermaster Building



PHOTO 3.2: View of site from northwest corner toward southeast. Note former tank area near bike trail.



PHOTO 3.4: View from southwest corner of site facing northeast. Note rail junction in foreground.



PHOTO 3.6: View of east side of site. Note buildings to left are storage buildings east of Quartermaster Ave.

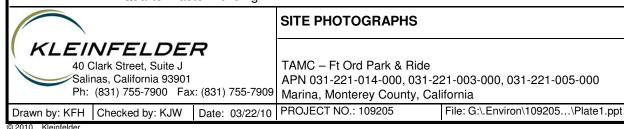






PHOTO 4.1: View of south edge of site, facing north



PHOTO 4.3: View of Former tank area facing north



PHOTO 4.5: View of observed pipeline marker on southeast corner of site.



PHOTO 4.2: South portion of site and tire debris left on site.



PHOTO 4.4: View of 1st avenue and former rail yard, facing south.



PHOTO 4.5: Interior of Building 2071 and Fire Department training area.

| | · | |
|--|---|-------------------|
| \frown | SITE PHOTOGRAPHS | Original in Color |
| KLEINFELDER | | PLATE |
| 40 Clark Street, Suite J | TAMC – Ft Ord Park & Ride | |
| Salinas, California 93901 | APN 031-221-014-000, 031-221-003-000, 031-221-005-000 | |
| Ph: (831) 755-7900 Fax: (831) 755- | ⁷⁹⁰⁹ Marina, Monterey County, California | 4 |
| Drawn by: KFH Checked by: KJW Date: 03/2 | 2/10 PROJECT NO.: 109205 File: G:\.Environ\109205\Plate1. | ppt |
| © 2010 Kleinfelder | | |

APPENDIX B

QUALIFICATIONS OF ENVIRONMENTAL PROFESSIONALS

STATEMENT OF QUALIFICATIONS

We declare that to the best of our professional knowledge and belief, we meet the definition of Environmental Professional as defined in Section 312.10 of 40 CFR 312. We have the specific qualifications based on education, training, and experience to assess a property of the nature, history, and setting of the subject property. We have developed and performed the all appropriate inquiries in conformance with the standards and practices set forth in CFR Part 312.

Bradley G. Erskine, PhD, PG, CHG, CEG Environmental Practice Lead Transportation Division

Derby Davidson, PE Senior Engineer

Sarah Kalika

Sarah Kalika, PG, REA Project Geologist

The resumes of above-listed environmental professionals performing this environmental site assessment are on file at the Kleinfelder office and are available on request.

APPENDIX C



OPERATION UNDER THIS PERMIT MUST BE CONDUCTED IN COMPLIANCE WITH ALL DATA AND SPECIFICATIONS INCLUDED WITH THE APPLICATION UNDER WHICH THIS PERMIT IS ISSUED. THE EQUIPMENT MUST BE PROPERLY MAINTAINED AND KEPT IN GOOD CONDITION AT ALL TIMES. THIS PERMIT TO OPERATE MUST BE POSTED OR ACCESSIBLE.

LEGAL OWNER U. S. ARMY OR OPERATOR: Building 2041

EQUIPMENT LOCATED AT: Fort Ord, CA 93941

EQUIPMENT GASOLINE STORAGE TANKS DESCRIPTION AND CONDITIONS:

> Two 12,000 Gallon Underground Gasoline Storage Tanks Each Equipped With A Submerged Fill Pipe and OPW Vapor Recovery Equipment.

THIS PERMIT BECOMES VOID UPON ANY CHANGE OF OWNERSHIP OR ADDRESS, OR ANY ALTERATION.

THIS PERMIT DOES NOT AUTHORIZE THE EMISSIONS OF AIR CONTAMINANTS IN EXCESS OF THOSE ALLOWED BY ARTICLE 1, CHAPTER 3, PART 4, DIVISION 26 OF THE HEALTH & SAFETY CODE OF THE STATE OF CALIFORNIA OR THE RULES AND REGULATIONS OF THE AIR POLLUTION CONTROL DISTRICT. THIS PERMIT CANNOT BE CONSIDERED AS PERMISSION TO VIOLATE EXISTING LAWS, ORDINANCES, REGULATION OR STATUTES OF OTHER GOVERNMENTAL AGENCIES.

AIR POLLUTIO August 30, 1979

DATE.

MONTEREY BAY UNIFIED AIR POLLUTION CONTROL DISTRICT 1270 Natividad Rd. Salinas 93906 - (408) 758-3861 APPLICATION FOR AUTHORITY TO CONSTRUCT AND PERMIT TO OPERATE RULE 418 - GASOLINE STORAGE AND VAPOR RECOVERY

| | Application Ins | structions | | | | | |
|--|---|---------------------------------------|--|--|--|--|--|
| A. Use this form for gasoline storage tanks only. Gasoline is defined as any | | | | | | | |
| - | petroleum distillate with a Reid vapor pressure of 4 pounds or more. B. Submit application in duplicate. One application will suffice for each storage | | | | | | |
| location. | · · | | | | | | |
| C. A file fee of \$20 is requ | ired per application | on. | | | | | |
| D. If storage facility is und | | - | valid District | | | | |
| permit exists, the appli | • | | | | | | |
| E. Make checks payable to | | | • | | | | |
| IA. Permit to be issued to: | : U.S. ARMY, F | FORT ORD | 1B | | | | |
| | | | Sta. No. | | | | |
| 2A. Mailing address: HQ, | - | sion and Fort Ord | 2B. | | | | |
| | N: AFZW-FE | | <u>93941</u> | | | | |
| | Ord, CA 93941 | | Zip Code | | | | |
| 3A. Tank Status: Bldg #20 Fort Ord | | | 3B. Nearest Intersection | | | | |
| | Est. Date Est. Dat | te 5. Type of | 6. Gen'l Nature | | | | |
| | Start Comple | te Organization | e: of Business | | | | |
| Existing as of 1-1-76 X | | Corporation _ | Retail Serv Sta | | | | |
| New Construction | | Partnership | Garage | | | | |
| Change of Ownership | | Lessee or | Bulk Plant | | | | |
| Replacement | | Indiv. Owner | Other (List) X | | | | |
| Vapor Recovery X | Oct 78 Apr 79 | 9_ Gov't Agency _ | X Military | | | | |
| · · · · · · · · · · · · · · · · · · · | · · · | | · · · | | | | |
| 7. Name and address of | | | | | | | |
| gasoline supplier | | | | | | | |
| • ; ; | | | | | | | |
| Tank Type of Gasoline | Tank Fill T | | | | | | |
| | | Offset Length Darmeter | 1 | | | | |
| | gallons) merged | | Ground Ground | | | | |
| | 2,000 | | | | | | |
| 2. 114 | 2,000 | | <u> </u> | | | | |
| 3 | | · · · · · · · · · · · · · · · · · · · | | | | | |
| 4. <u>I</u> . | 1 | | | | | | |
| APCD Use Only | | / | | | | | |
| | 9595 | 2 Dect | 21 JUN 1978 | | | | |
| | | DBERT D. CREMER, | | | | | |
| Action Taken | | lonel, CE | · · · · | | | | |
| | · · · · · · · · · · · · · · · · · · · | r, Fac Eng | arang ny manananina ila ili ili ili ili ili ili ili ili il | | | | |
| | | | | | | | |
| | | | | | | | |

Unknown at this time.

Contractor's name, address & phone No.

MONTEREY BAY UNIFIED AIR POLLUTION CONTROL DISTRICT

754A

The.

1164 Monroe St., Suite #10

Salinas, CA

93906 o (408)443-1135

OPERATION UNDER THIS PERMIT MUST BE CONDUCTED IN COMPLIANCE WITH ALL DATA AND SPECIFICATIONS INCLUDED WITH THE APPLICATION UNDER WHICH THIS PERMIT IS ISSUED, THE EQUIPMENT MUST BE PROPERLY MAINTAINED AND KEPT IN GOOD CONDITION AT ALL TIMES. THIS PERMIT TO OPERATE MUST BE POSTED OR ACCESSIBLE.

0

LEGAL OWNER

OR OPERATOR: FORT ORD

PF

EQUIPMENT

LOCATED AT: Bldg. 2039 Fort Ord, CA

EQUIPMENT

AND THIS PERMIT TO OPERATE IS ISSUED AND IS VALID FOR THIS EQUIPMENT ONLY WHILE CONDITIONS: IT IS IN THE CONFIGURATION SET FORTH IN THE FOLLOWING DESCRIPTION:

GASOLINE STORAGE TANKS AND LOADING FACILITY

Two 12,000-Gallon Underground Gasoline Storage Tanks, Each With Dual Point Recovery And Submerged Fill Equipment.

Loading Rack Equipped For Top-Loading Of Delivery Vessels.

THE EOUIPMENT FOR WHICH THIS PERMIT TO OPERATE IS ISSUED MAY BE OPERATED ONLY WHEN IN COMPLIANCE WITH THE FOLLOWING CONDITIONS:

Conditions :

- 1. Annual gasoline throughput shall be reported to the District, upon request, at the time of annual permit renewal.
- 2. The permittee shall notify the District if there is any change in ownership or operation of this facility.
- 3. No more than 500,000 gallons per year or 20,000 gallons per day shall be delivered to non-exempt tanks.
- Note: This Permit replaces P/O #754, issued to Fort Ord in the year 1979. The annual permit renewal date remains as before: August 30.

THIS PERMIT BECOMES VOID UPON ANY CHANGE OF OWNERSHIP OR ADDRESS, OR ANY ALTERATION.

HIS PERMIT DOES NOT AUTHORIZE THE EMISSIONS OF AIR CONTAMINANTS IN EXCESS OF THOSE ALLOWED BY ARTICLE 1, CHAPTER 3, PART 4, DIVISION 26 OF THE HEALTH & SAFETY CODE OF THE STATE OF CALIFORNIA OR THE RULES AND REGULATIONS OF THE AIR POLLUTION CONTROL DISTRICT. THIS PERMIT CANNOT BE CONSIDERED AS PERMISSION TO VIOLATE EXISTING LAWS, ORDINANCES, REGULATION OR STATUTES OF OTHER GOVERNMENTAL AGENCIES.

ence N. Udlo AIR POLLUTION CONTROL OFFICER

DATE February 4, 1986

MONTEREY BAY UNIFIED AIR POLLUTION CONTROL DISTRICT 1270 Natividad Rd. Salinas 93906 - (408) 758-3861 APPLICATION FOR AUTHORITY TO CONSTRUCT AND PERMIT TO OPERATE RULE 418 - GASOLINE STORAGE AND VAPOR RECOVERY

| | Appli | ication | Instru | ctic | ons | | | | |
|--|---|---------------|---------------------------------------|---------------|---------|-----------|---|------------------|--------------|
| A. Use this form for gase | oline stora | ige tan | ks only | • | Gasoli | ne is def | fined as | any | |
| petroleum distillate w | A. Use this form for gasoline storage tanks only. Gasoline is defined as any petroleum distillate with a Reid vapor pressure of 4 pounds or more. | | | | | | | | |
| B. Submit application in e | duplicate. | One a | pplical | ion | will s | uffice fo | or each | storage | |
| location. | | | | | | | | | |
| C. A file fee of \$20 is real | quired per | applic | cation. | | | | | | |
| D. If storage facility is u | | | | fοv | vnershi | ip and a | valid D | istrict | |
| permit exists, the app | | | | | | | | | |
| E. Make checks payable | | | | A E | PCD. | | . | | |
| 1A. Permit to be issued | to: U.S. | ARM | Y, FOR | T (| DRD | · | 1B | | |
| | | | | | | | Sta | . No. | |
| 2A. Mailing address: HC |), 7th Infa | ntry D | ivision | an | d Fort | Ord | 2B. | | |
| . AT | TN: AFZ | W-FE | | | | | 1 | 93941 | - |
| Fo | rt Ord, CA | <u>4 9394</u> | 1 | | | | | p Code | . |
| 3A. Tank Status: Bldg # | 2039 | | | | | | 3B | | |
| Fort O | | | | * | | | | rest Intersectio | |
| 4A. Tank Status: | Est. Dat | - | Date | 5. | Type | | | en'l Natur | e |
| | Start | <u> </u> | plete | | 0 | nization | - 1 | Business | |
| Existing as of $1-1-76$ X | • | | | 1 | orpora | | | il Serv Sta | ı |
| New Construction | | | · · · · · · · · · · · · · · · · · · · | | artners | | Gara | Ç | , |
| Change of Ownership | | | | 1 | essee (| | 1 | Plant | ···· |
| Replacement | | | ~ ~ | E Contraction | Indiv. | | | r (List) | X |
| Vapor Recovery X | Oct 78 | A | or 79 | Į G | ov't Ag | ency _ | <u>X : 1</u> | Military | |
| 7. Name and address of gasoline supplier | · · | | | | | | | | |
| Tank Type of Gasoline | | | <u>11 Type</u> | | | Inside | | Location | |
| No. | Capacity | Sub- | | set | Length | Diameter | | Below | |
| | (gallons) | mer | ged | | | | Ground | Ground | |
|]• | 12,000 | | | | | | | ~~ | - |
| 2 | 12,000 | | | | | | | X | - |
| 3 | | | | | | | | X | - |
| 4 | 1 | | | | | | • · | 1 | - |
| $754 \frac{\text{APCD Use On}}{754}$ | | <u> as</u> ns | | | ~ | | | 1 JUN 1978 | |
| Application No, Da Action Tak | te Stamp | | ROBE Color | / | / / | REMER, | JR | Date | |
| | | l | Dirk | | , · | | | | |
| | | | | | / | | | | |
| | | | | | | | | 1 | |
| | | | | | | t this ti | | | ····· |
| · · · · · · · · · · · · · · · · · · · | | | Contr | act | or's n | ame, ad | dress & | phone No | • |
| ` | | | | | | | | • | |
| • | | | | | | | | | |
| an a | • | • | • | | • | | ية "م. منابع المراجع ا | | |
| | | | | | | | | | |

and the second s p232. E-3 MONTEREY BAY UNIFIED AIR POLLUTION CONTROL DISTRICT 752 not Leote Stenger ; State and the

OPERATION UNDER THIS PERMIT MUST BE CONDUCTED IN COMPLIANCE WITH ALL DATA AND SPECIFICATIONS INCLUDED WITH THE Application under which this permit is issued, the equipment must be properly maintained and kept in good condition at all times. This permit to operate must be posted or accessible.

| LECAL OWNER | - | .' | | • |
|-----------------------------|---|----|----------------|-----|
| LEGAL OWNER OR OPERATOR: | | | ARMY ing 20 |)37 |
| CONDUCT | | | | |

EQUIPMENT Fort Ord, CA 93941 LOCATED AT:

EQUIPMENT DESCRIPTION AND CONDITIONS:

** 15

GASOLINE STORAGE TANKS

Two 12,000 Gallon Underground Gasoline Storage Tanks Each Equipped With A Submerged Fill Pipe and OPW Vapor Recovery Equipment.

THIS PERMIT BECOMES VOID UPON ANY CHANGE OF OWNERSHIP OR ADDRESS, OR ANY ALTERATION.

THIS PERMIT DOES NOT AUTHORIZE THE EMISSIONS OF AIR CONTAMINANTS IN EXCESS OF THOSE ALLOWED BY ARTICLE 1, CHAPTER 3, PART 4, DIVISION 26 OF THE HEALTH & SA FETY CODE OF THE STATE OF CALIFORNIA OR THE RULES AND REGULATIONS OF THE AIR POLLUTION CONTROL DISTRICT. THIS PERMIT CANNOT BE CONSIDERED AS PERMISSION TO VIOLATE EXISTING LAWS, ORDINANCES, REGULATION OR STATUTES OF OTHER GOVERNMENTAL AGENCIES.

August 30, 1979

DATE

1.6.6

MONTEREY BAY UNIFIED AIR POLLUTION CONTROL DISTRICT 1270 Natividad Rd. Salinas 93906 - (408) 758-3861 APPLICATION FOR AUTHORITY TO CONSTRUCT AND PERMIT TO OPERATE RULE 418 - GASOLINE STORAGE AND VAPOR RECOVERY

| | · Appl | ication | Instru | ctic | ons | | • | | |
|---|---|--------------------|---------------|-------------|----------|--|-------------------|---------------------------------------|---------------|
| A. Use this form for gas petroleum distillate w | | | | | | | | any | |
| B. Submit application in location. | duplicate. | One a | applica | tion | wills | uffice f | or each | storage | |
| C. A file fee of \$20 is re | quired per | appli | cation. | | | | | | |
| D. If storage facility is u | | | | f ov | vnersh | ip and a | valid D | istrict | |
| permit exists, the ap | | | | | | - | | | |
| E. Make checks payable | - | | | dΑ | PCD. | | | | |
| 1A. Permit to be issued | to: U.S. | ARM | Y, FOF | tT C | ORD | | 1B | | |
| | | | | | | | Sta | . No. | |
| 2A. Mailing address: H(| | | | ı an | d Fort | Ord | 2B. | | |
| L AT | TTN: AFZ | W-FE | | | | | | 93941 | - |
| | rt Ord, C. | <u>A 9394</u> | 1 | | | | | p Code | · · · |
| 3A. Tank Status: Bldg # | | | | | | | 3B | ···· | |
| | rd, CA | | | · · · · · · | | | | rest Intersectio | |
| 4A. Tank Status: | Est. Dat | | | 5. | | | 1 | en'l Natur | |
| | Start | Con | nplete | 1 | <i>•</i> | nization | 1 | Business | |
| Existing as of $1-1-76$ X | . | | | | orpora | | | il Serv Sta | 3 |
| New Construction | - | | | | artners | | Gara | 0 | |
| Change of Ownership | • | ••••• ••• ••• | | | essee (| | 1 | Plant | |
| Replacement | · | | P 0 | 1 | | Owner_ | | r (List) | <u> </u> |
| Vapor Recovery X | Oct 78 | <u>Ap</u> | or 79 | ļGo | ov't Ag | gency _ | X] | Military | |
| gasoline supplier Tank Type of Gasoline No. | Tank Capacity (gallons) | Fi Sub- merg | 1 | | | Inside Dameter | Above | Location Below Ground | . : |
| 1. | 12,000 | | | | | | | X | |
| 2. | 12,000 | | | | | | <u></u> | X | - |
| 3 | | | | | | | | | _ |
| 4 | <u> </u> | | | | | <u> </u> | | | |
| APCD Use On | <u>(</u> | গন্ধ্য | | 222,122 | | | | L JUN 1978 | |
| | te Stamp | | ROBI | | 1/ / | EMER | , JR | Date | |
| Action Tal | cen | | Colon Dir, | 100 | /- | <u></u> | aloure.letimente. | <u></u> | men here al A |
| | | | | | / | | <u> </u> | <u>, and the standard annual to a</u> | |
| | | | 12 | | | | | | |
| | | | Unk | nov | vn at th | nis time | • | | |
| | | | | | | | | phone No. | • |
| | | | | | | ́, | | | |
| | | | | | | | | | |
| | | | | | | | | • | |

| ROM: <u>FWT</u> | DATE: <u>August</u> | <u>20, 1997</u> PRIC | DRITY: |
|---|--|----------------------|---|
| CTION: CANCELLEN FOLLOW & REP REVIEW & COM CONFER/SCHED FOR DISCUSS | ORT BACKPLEAS MENTPROVI ULE MEETINGDIREC | | INFO ONLY TYPING CIRCULATE SIGNATURE |
| OUTE TO: EXECUTIVE | ENFORCEMENT | ENGINEERING | PAM |
| DQ | EK | FT | |
| LM | IN | sн <u>2 М</u> | HP |
| WF | JН <u>3 Д/4</u> | DC | JF |
| EM | КК | GC | JS |
| JH <u>1</u> | oz | | WM |
| DS | GM MM | EG | SN |
| CS | MS | LB | JB |
| JF | TS | JS | ММ |
| AS | TC | MG | AS |
| TM | AT | JJ | BN |
| JD | DF | MS | DK |
| DD LS | JC | | |
| PERMIT #_53 | 69 | → CANCELED | |
| REPLACED BY | <i>V</i> PERMIT # | | |
| SOURCE NAM | Ξ | | |
| | | | |



MONTEREY BAY

Commander, DLIFLC & POM

ATTN: ATZP-EP (Mark Reese)

Presidio of Monterey, CA

Department of the Army

Unified Air Pollution Control District serving Monterey, San Benito, and Santa Cruz counties AIR POLLUTION CONTROL OFFICER Douglas Quetin

24580 Silver Cloud Court • Monterey, California 93940 • 408/647-9411 • FAX 408/647-8501

August 20, 1997

DISTRICT BOARD MEMBERS

CHAIR: Oscar Rios Watsonville

VICE CHAIR: Judy Pennycook Monterey County SUBJECT: Cancellation of Permits to Operate P-1402, P-1775, 5369, 6514, and 6781

Jack Barlich Del Rey Oaks

Ray Belgard Santa Cruz County

Edith Johnsen Monterey County

John Myers King City

Tom Perkins Monterey County

Ron Rodrigues San Benito County

Celia Scott Santa Cruz

Alan Styles Salinas

Walt Symons Santa Cruz County Dear Mr. Reese:

93944-5006

I have canceled the following permits in response to your August 18, 1997 letter request:

Permit No. Location Description

| P-1402 | BLDG. 2042 | Solvent Storage Tank |
|--------|------------|------------------------------|
| P-1775 | BLDG. 1665 | Paint Spray Facility |
| 5369 | BLDG. 2041 | Gasoline Dispensing Facility |
| 6514 | BLDG. 1434 | Solvent Storage Tanks |
| 6781 | BLDG. 1670 | Gasoline Dispensing Facility |

If you should have any questions please feel free to contact me at the District office.

Sincerely,

Fred Thoits Engineering Division Manager



DEPARTMENT OF THE ARMY DEFENSE LANGUAGE INSTITUTE FOREIGN LANGUAGE CENTER AND PRESIDIO OF MONTEREY PRESIDIO OF MONTEREY, CA 93944-5005

August 18, 1997

and the second second

'97 AUG 19 P2:17

(a) A second s second s Second secon second sec

Directorate of Environmental and Natural Resources Management

Mr. Fred Thoits Monterey Bay Unified Air Pollution Control District 24580 Silver Cloud Court Monterey, CA 93940

Dear Mr. Thoits:


Please cancel permits #1402, 1775, 5369, 6514, and 6781. Activities associated with these permits are no longer needed due to the closure of Fort Ord.

If you have any questions regarding this matter, contact Ms. Christine Lawson, Environmental Scientist, at (408)242-7929.

Sincerely,

James M. Willison Director, Environmental and Natural Resources Management

| MONTERLY BAY UNIFIED AIR POLLUTION CONTROL DISTRICT |
|---|
| 24580 Silver Cloud Court, Monterey (NEL) 410 |
| ANNUAL RENEWAL INFORMATION SHEET |
| '97 AUG 19 P2:17 |
| - ISSUE DATE: July 15, 1997 |
| SOURCE: Department of the Army (dba) |
| PROCESS: gasoline dispensing facility (2); Bldg #2041 (8th & Railroad Ave), Fort Ord |
| PERMIT #5369 PTO ANNIVERSARY DATE: August 30, 1997 |
| Please fill in the following information, reflecting the activity for this permit unit during the past 12 months. |
| I consider this information to be:ConfidentialNot Confidential |
| X 1. Normal Operating Hours |
| Hours/Day;Days/Week;Week/Year |
| |
| X 2. Gasoline Throughput: |
| - Less Than 7,500 Gallons Per Year |
| - If greater than 7,500 Gallons Per Year, indicate to the nearest 1000Gallons Per Year. |
| <u>X</u> 3. Number of Gasoline Dispensing Nozzles: (<u>exclude</u> diesel nozzles) |
| Signature |
| Print name: Mark G. Reese |
| Title: Chief, Environmental Management Division |
| Phone #: (408)242-7925 Date: |
| Change of mailing or billing address: |
| |
| |
| |
| |
| |
| |
| |



MONTEREY BAY UNIFIED AIR POLLUTION CONTROL DISTRICT

PHASE II INSPECTION REPORT

JAN 97 FACILITY NAME: DA-Ft.Ord

1

P/O # : 5369

ADDRESS:SS,CA TITLE: CONTACT NAME: PHONE NUMBER: EXHIBIT #: NUMBER OF NOZZLES: NOZZLE TYPE: REMOTE CK VALVES: YES\NO DEFICIENCIES: NOTE: Closed not operational. Tanks Removed ACTION TAKEN: X NONE; FACILITY COMPONENTS IN GOOD WORKING ORDER. 2/7 DAY NOTICE TO CORRECT [ATTACHED] OUT OF SERVICE TAG [ATTACHED] NOTICE OF NONCOMPLIANCE NOTICE TO APPLY ISSUED; RESPONSE DATE INSPECTED BY: Gus Moutos BY DATE: DATE:1-2-97 DATE: FOLLOW UP BY: REPAIRED: YES NO COMMENTS:

MBUAPCD FORM [11/91]

.

| MONTEREY BAY MONTEREY BAY UNIFIED AIR POLLUTION CONTROM DISTRIPTY BAY UNIFIED APCD 24580 Silver Cloud Court, Monterey, CA UNB940APCD |
|---|
| 96 OCT -4 P4:15 ANNUAL RENEWAL INFORMATION SHEET 96 SEP -5 P3:22 |
| _ ISSUE DATE: July 15, 1996 |
| SOURCE: Department of the Army (dba) |
| PROCESS: gasoline dispensing facility (2); Bldg #2041 (8th & Railroad Ave), Fort Ord |
| PERMIT #5369 PTO ANNIVERSARY DATE: August 30, 1996 |
| Please fill in the following information, reflecting the activity for this permit unit during the past 12 months. |
| I consider this information to be:Confidential_ \succ _Not Confidential |
| <u>XX</u> 1. Normal Operating Hours: <u>()</u> Hours/Day; <u>D</u> Days/Week; <u>0</u> Week/Year |
| XX 2. Gasoline Throughput: - Less Than 7,500 Gallons Per Year - If greater than 7,500 Gallons Per Year, indicate to the nearest 1000 |
| XX 3. Number of Gasoline Dispensing Nozzles: <u>2</u> |
| 9/9 E.G. Call to Christine Lawson, 242-7929Emission Statement She will confirm if P/O should be canceled |
| 9/13 6.9. Renew per C.L. signature |
| Print name: Mark G. Reese |
| Title: Chief, Environmental Management Division |
| Bate: August 20, 1996 Change of mailing or billing address: |
| 135 thro 54- 102 Change of mailing or billing address: |
| |
| 5189 |
| |
| |

3 ..-



MONTEREY BAY UNIFIED AIR POLLUTION CONTROL DISTRICT

f

PHASE II INSPECTION REPORT

JAN 95 FACILITY NAME: DA-Ft.Ord **P/O # :** 5369 ADDRESS:SS,CA TITLE: CONTACT NAME: PHONE NUMBER: EXHIBIT #: NUMBER OF NOZZLES: NOZZLE TYPE: REMOTE CK VALVES: YES\NO DEFICIENCIES: NOTE: Closed not operational. Tanks Removed ACTION TAKEN: X NONE; FACILITY COMPONENTS IN GOOD WORKING ORDER. 2/7 DAY NOTICE TO CORRECT [ATTACHED] OUT OF SERVICE TAG [ATTACHED] NOTICE OF NONCOMPLIANCE NOTICE TO APPLY ISSUED; RESPONSE DATE NO BY DATE: FOLLOW UP REQUIRED: INSPECTED BY: Gus Moutos DATE: 1-/9-95 FOLLOW UP BY: DATE: REPAIRED: YES NO COMMENTS:

MBUAPCD FORM [11/91]

| | | | 4 - E 1. | 17 x | |
|---|--|--|---------------|-----------------------------|--|
| MONTEREY BAY UNIFIED MONTEREY BAY UNIFIED AIR POLLUTION CONTROL DISBRICT 24580 Silver Cloud Court, Monterey, GAFE 340 | | | | | |
| | 95 SEP 14 P 2:28 ANI | VUAL RENEWAL I | NFORMATION SI | HEET AUG -7 P4:11 | |
| | | ISSUE | DATE: July | 17, 1995 | |
| SOURCE: (dba) | Department of the | e Army | | | |
| PROCESS: gasoline dispensing facility (2); Bldg #2041 (8th & Railroad Ave), Fort Ord | | | | | |
| PERMIT | #5369 PTO | ANNIVERSARY | DATE: August | 30, 1995 | |
| Please fill in the following information, reflecting the activity for this permit unit during the past 12 months. | | | | | |
| I consi | der this informat | ion to be: | _Confidentia | 1 <u>X</u> Not Confidential | |
| XX_1. Normal Operating Hours: 0_Hours/Day;0_Days/Week;0_Week/Year | | | | | |
| <u>XX</u> 2. | XX_2. Gasoline Throughput: | | | | |
| | - Less Than 7,50 | | | i. Ji saka ka | |
| | - If greater tha the nearest 10 | n 7,500 Gallor 000 | Gal | lons Per Year. | |
| <u>XX</u> 3. | XX_3. Number of Gasoline Dispensing Nozzles: 2 (exclude diesel nozzles) | | | | |
| | (<u>excru</u> | <u>de</u> dieser nos. | | sion Statement | |
| | | | | | |
| | - (. | Signature | Mar 1 | 1 rere | |
| | 155 | | Mark G. Reese | | |
| | | - | Environmental | | |
| | \$ 189 | | | Date: July 19, 1995 | |
| | t | <u>Change</u> of m | ailing or bil | lling address: | |
| | | angle of the state | | | |
| | | | | | |
| | | | | | |

9

file---x- file---reviewed by ALE --

MONTEREY BAY UNIFIED AIR POLLUTION CONTROL DISTRICT

PHASE II INSPECTION REPORT

JAN 95 FACILITY NAME: DA-Ft.Ord

P/O # : 5369

TITLE:

EXHIBIT #:

ADDRESS:SS,CA CONTACT NAME: PHONE NUMBER: NUMBER OF NOZZLES: NOZZLE TYPE: REMOTE CK VALVES: YES\NO DEFICIENCIES: NOTE:Closed not operational.

ACTION TAKEN: X NONE; FACILITY COMPONENTS IN GOOD WORKING ORDER. 2/7 DAY NOTICE TO CORRECT [ATTACHED] OUT OF SERVICE TAG [ATTACHED] NOTICE OF NONCOMPLIANCE NOTICE TO APPLY ISSUED; RESPONSE DATE FOLLOW UP REQUIRED: YES NO BY DATE: INSPECTED BY: Gus Moutos DATE:1-6-95 FOLLOW UP BY: DATE: REPAIRED: YES NO COMMENTS:

MBUAPCD FORM [11/91]

MONTEREY BAY UNIFIED AIR POLLUTION CONTROL DISTRICT 24580 Silver Cloud Court, Monterey, CA 93940

ANNUAL RENEWAL INFORMATION SHEET

July 15, 1994

20

SOURCE: Department of the Army (dba)

PROCESS: gasoline dispensing facility (2); Bldg #2041 (8th & Railroad Ave), Fort Ord

PERMIT #5369 PTO ANNIVERSARY DATE: August 30, 1994

Please fill in the following information, reflecting the activity for this permit unit during the past 12 months.

I consider this information to be: ____Confidential X Not Confidential

<u>XX</u>1. Normal Operating Hours:

<u>0</u> Hours/Day; <u>0</u> Days/Week; <u>0</u> Week/Year Shutdown 7/1993

XX_2. Gasoline Throughput:

135

- Less Than 7,500 Gallons Per Year

- If greater than 7,500 Gallons Per Year, indicate to the nearest 1000_____Gallons Per Year.

XX_3. Number of Gasoline Dispensing Nozzles: _____2 (exclude diesel nozzles)

Signature

Print name: Mark REese Environmental Protection Specialist Title: (408)242-2743 7-21-94 Phone #: Date: Change of mailing or billing address:

MONTEREY BAY UNIFIED AIR POLLUTION CONTROL DISTRICT 24580 Silver Cloud Court, Monterey, CA 93940

ANNUAL RENEWAL INFORMATION SHEET

July 15, 1994

Ś

. .

() Series

SOURCE: Department of the Army (dba)

PROCESS: gasoline dispensing facility (2); Bldg #2041 (8th & Railroad Ave), Fort Ord

PERMIT #5369 PTO ANNIVERSARY DATE: August 30, 1994

Please fill in the following information, reflecting the activity for this permit unit during the past 12 months.

I consider this information to be: ____Confidential X Not Confidential

XX 1. Normal Operating Hours:

<u>0 Hours/Day; 0 Days/Week; 0 Week/Year Shutdown 7/1993</u>

<u>XX</u>2. Gasoline Throughput:

135

- Less Than 7,500 Gallons Per Year

- If greater than 7,500 Gallons Per Year, indicate to the nearest 1000 _____Gallons Per Year.

<u>XX</u>3. Number of **Gasoline** Dispensing Nozzles: 2 (<u>exclude</u> diesel nozzles)

Signature_<u>Machine</u>

Print name: Mark REese Environmental Protection Specialist Title: 7-21-94 (408)242-2743 Phone #:____ Date: Change of mailing or billing address:

| Filo: | \mathcal{C} |
|----------------|---------------|
| X-File; | |
| Reviewed By: { | JUC/ |

MONTEREY BAY UNIFIED AIR POLLUTION CONTROL DISTRICT PHASE II INSPECTION REPORT

P/O #: 5369 Department of the Army - Fort Ord FACILITY NAME: Building 2041 (8th St. and Railroad Ave.) ADDRESS: Fort Ord, CA TITLE: Environmental Coordinator CONTACT NAME: Mark Reese PHONE NUMBER: 242-2743 2 NUMBER OF NOZZLES: EW 4001 (Thermoid hoses) NOZZLE TYPE: EXHIBIT #: 5 REMOTE CHECK VALVE: YES / NO

DEFICIENCIES: None noted. Dispensers and underground tanks have been removed.

ACTION TAKEN: ____XX_ NONE: FACILITY COMPONENTS IN GOOD WORKING ORDER

7-DAY NOTICE TO CORRECT (ATTACHED)

OUT OF SERVICE TAG (ATTACHED)

NOTICE OF NONCOMPLIANCE

NOTICE TO APPLY ISSUED; RESPONSE DATE:

| FOLLOW UP REQUIRED: YES _XX_ NO | BY DATE: | |
|------------------------------------|--------------------|--------|
| INSPECTED BY: Heather Newton Level | DATE: 5 January 94 | |
| FOLLOW UP BY: | DATE: | |
| REPAIRED: YES NO | | |
| COMMENTS: | | ······ |
| | | |

MBUAPCD FORM (11/91)

| AUG |
|--|
| <u> []</u> [] [] [] [] [] [] [] [] [] [] [] [] [] |
| |
| |
| or |
| ntial |
| <u>.</u> |
| |
| |
| |
| ad Pump |
| 93 |
| |

NK

| PHASE II INSPECTION REPORT | | | | | |
|---|--|----------------------------------|--|--|--|
| FACILITY NAME: | Department of the Army - Fort Ord | P/O #: 5369 | | | |
| ADDRESS: | DDRESS: Building 2041 (8th Street & Railroad Avenue) Fort Ord, CA | | | | |
| CONTACT NAME: | Mark Reese | TITLE: Environmental Coordinator | | | |
| PHONE NUMBER: | 242-2743 | | | | |
| NUMBER OF NOZZLES: 2 | | | | | |
| NOZZLE TYPE: | EW 4001 (Thermoid hoses) | | | | |
| REMOTE CHECK VALVE: YES / NO EXHIBIT #: 9 | | | | | |

DEFICIENCIES: None noted. The station is currently not in use, but the permit will be kept active until the future reuse of Fort Ord is determined.

| CTION TAKEN: _XX_ NONE: FACILITY COMPONENTS IN GOOD WORKING ORDER | | | | |
|---|-------------------------|------------------|--|--|
| | 7-DAY NOTICE TO CORRECT | (ATTACHED) | | |
| OUT OF SERVICE TAG (AT | | ACHED) | | |
| | NOTICE OF NONCOMPLIANCE | | | |
| | NOTICE TO APPLY ISSUED; | RESPONSE DATE: | | |
| FOLLOW UP REQUI | RED: YES _XX_ NO | BY DATE: | | |
| INSPECTED BY: Her | ther Newton | DATE: 15 July 93 | | |
| FOLLOW UP BY: | | DATE: | | |
| REPAIRED: YI | es No | | | |
| COMMENTS: | | | | |
| Learning | | | | |

MBUAPCO FORM (11/91)

~

File: X-File: Reviewed By:

MONTEREY BAY UNIFIED AIR POLLUTION CONTROL DISTRICT

193

Jan 93

| file C x-file |
|---|
| reviewed by 9(a MONTEREY BAY UNIFIED AIR POLLUTION CONTROL DISTRICT |
| PHASE II INSPECTION REPORT |
| FACILITY NAME: <u>Department of the Army</u> P/O #: <u>5369</u> ADERESS: <u>B12041 (3th St. & Railroad Ave.)</u> CONTACT NAME: <u>Lt. Col. Weinstock</u> TITLE: <u>Env. Coord.</u> PHONE NUMBER: <u>242-2729</u> |
| NUMBER OF NOZZLES: 2 NOZZLE TYPE: EW 4001 REMOTE CK VALVES: (TES / NO |
| DEFICIENCIES: Faceplate on Unleaded nozzle torn >1 "(7-Day Notice issued). |
| |
| ACTION TAKEN: NONE; FACILITY COMPONENTS IN GOOD WORKING ORDER X 7 DAY NOTICE TO CORRECT (ATTACHED) OUT OF SERVICE TAG (ATTACHED) NOTICE OF NONCOMPLIANCE NOTICE TO APPLY ISSUED: RESPONSE DATE: |
| FOLLOW UP REQUIRED: XYES NO BY DATE: Feb 93 |
| INSPECTED BY: Heather Menton DATE: 25 Jan 93 FOLLOW UP BY: Heather Mut DATE: 9 Feb 93 REPAIRED: Marine DATE: 9 Feb 93 |
| FOLLOW UP BY: feather Mut DATE: 9 Feb 93 |
| X YES NO |
| DOMMENTS: New noggle installed. |
| MEUAPCD FORM (11/91) |



ABRA BENNETT

erving Monterey, San Benito, and Santa Cruz counties

24580 Silver Cloud Court • Monterey, California 93940 • 408/647 • 9411 • FAX 408/647 • 8501

SEVEN-DAY NOTICE TO CORRECT

FACILITY:

LOCATION:

ADDRESS:

PERMIT NO.:

536

Pursuant to the provisions of Section 41960.2(e) of the California Health and Safety Code, you are hereby notified that a component of the gasoline vapor recovery system at this facility has been found to be not in good working order, as follows:

PROBLEM: И

REQUIRED CORRECTION: 010

Operation of this facility in this condition constitutes a violation of District Rule 1002, which requires operation of a vapor recovery system as it was certified by the California Air Resources Board. If this problem is corrected within seven (7) days, you will not be subject to liability for the violation.

If correction is not made by $\frac{1}{1}$ $\frac{1}{2}$ $\frac{1}{3}$, you will be liable for this violation of Rule 1002, and may be liable for any continuing violation if operation continues beyond that date.

| SERVED TO: | H. Col. 1 | Neinstack | ۹ ۲۰۰۰ | | |
|------------|-----------|-----------|-----------|--------|-----------|
| BY: Head | ha SM | afr- | DATE: | 25 Jan | <u>93</u> |

MONTEREY BAY UNIFIED AIR POLLUTION CONTROL DISTRICT 24580 Silver Cloud Court, Monterey, CA 93940

ANNUAL RENEWAL INFORMATION SHEET

1622

ISSUANCE DATE: July 17, 1992

SOURCE: Department of the Army (dba)

PROCESS: 'gasoline dispensing facility; (2) Bldg #2041 (8th & Railroad Ave), Fort Ord

PERMIT #5369 ANNIVERSARY DATE: 08/30/92

Please fill in the following information, reflecting the activity for this permit unit during the past 12 months.

I consider this information to be: ____Confidential X Not Confidential

XX 1. Normal Operating Hours:

<u>8</u>Hours/Day;<u>5</u>Days/Week;<u>52</u>Week/Year

XX_2. Gasoline Throughput:

- Less Than 7,500 Gallons Per Year

- If greater than 7,500 Gallons Per Year, indicate to the nearest 1000 200,000 Gallons Per Year.


XX_3. Number of **Gasoline** Dispensing Nozzles: <u>2 Nozzles & 1 Overhead</u> for Bulk (exclude diesel nozzles)

25T/45

| Signature |). 100- | Johnon |
|--------------|----------------|------------------------|
| Print name:_ | WILLIAM JOH | NSON |
| Title: Chief | , POL Section, | Svc Br., Sup & Svc Div |
| Phone #: | 2-5810 | Date: <u>28 Jul 92</u> |
| | | |

AUG 27 1992

<u>Change</u> of mailing or billing address:



MONTEREY BAY UNIFIED AIR POLLUTION CONTROL DISTRICT 24580 Silver Cloud Court, Monterey, CA 93940

ANNUAL RENEWAL INFORMATION SHEET

ISSUANCE DATE: July 17, 1991

ないなななんでないとないのないではないとうというと

SOURCE: Department of the Army (dba)

PROCESS: gasoline dispensing facility; Bldg #2041 (8th & Railroad Ave), Fort Ord

PERMIT #5369

المراجعة المراجع المراج المراجع المراجع

ANNIVERSARY DATE: 08/30/91

Please fill in the following information, reflecting the activity for this permit unit during the past 12 months.

I consider this information to be: ____Confidential X Not Confidential

XX_1. Normal Operating Hours:

<u>8 Hours/Day; 5 Days/Week; 52 Week/Year</u>

XX_2. Gasoline Throughput:

- Less Than 7,500 Gallons Per Year

- If greater than 7,500 Gallons Per Year, indicate to the nearest 1000 <u>120,000</u> Gallons Per Year.



1164 Monroe Street, Suite #10 Salinas, California 93906-3596 (408) 443-1135 FAX (408) 443-1064

Abra Bennett Air Pollution Control Officer

JUN 18 1991

Colonel Wesley A. Ludwig Director of Engineering and Housing Attn: AFZW-DE Fort Ord, CA 93941-5777

> SUBJECT: Permits to Operate Nos. 5369-5373, 5641, 5644, and 6062 Gasoline Dispensing Facilities

Dear Colonel Ludwig:

The District has completed its inspection and evaluation of eight gasoline dispensing facilities at the following locations:

| <u>Permit No.</u> | <u>Location</u> |
|-------------------|-------------------------------|
| 5369 | Bldg. 2041, Ft. Ord |
| 5370 | Bldg. 1060, Ft. Ord |
| 5371 | Bldg. 4220, Ft. Ord |
| 5372 | Bldg. 230, Presidio |
| 5373 | Bldg. 1670, Ft. Ord |
| 5641 - | Bldg. 4493, Ft. Ord |
| 5644 | Bldg. 116, Ft. Hunter Liggett |
| 6062 | Bldg. 258, Ft. Hunter Liggett |

We have determined the facilities are currently in compliance with District Rules 418 and 1002, "Transfer of Gasoline Into Stationary Storage Containers," and, "Transfer of Gasoline Into Vehicle Fuel Tanks," respectively. Accordingly, Permits to Operate have been issued and are enclosed. EACH PERMIT MUST BE POSTED OR KEPT READILY AVAILABLE AT THE OPERATING PREMISES. Please note the conditions associated with the Permits to Operate.

A permit fee balance of \$2138.00 is due and payable within thirty (30) days, and is based on the provisions of Rule 301, Schedule 9. Annual renewal fees will remain due as indicated on the second page of each permit. A courtesy reminder statement will be mailed to you before the permit renewal dates.

If you have any questions, please contact me at the District office.

Sincerely,

Eva Goodman Eva Goodman Air Pollution Control Engineer I

Enclosures:

PtoO Nos. 5369-5373, 5641, 5644, and 6062 Permit Fee Balance Statement District Board Members

Supervisor Marc Del Piero, Chair Monterey County Supervisor Robley Levy, Vice Chair Santa Cruz County Supervisor Mike Graves San Benito County Supervisor Gary Patton Santa Cruz County Supervisor Barbara Shipnuck Monterey County Supervisor Tom Perkins Monterey County Supervisor Karin Strasser Kauffman Monterey County Supervisor Ruth Kesler, Alternate San Benito County

MONTEREY BAY UNIFIED AIR POLLUTION CONTROL DISTRICT

PERMIT TO OPERATE

OPERATION UNDER THIS PERMIT MUST BE CONDUCTED IN COMPLIANCE WITH ALL DATA AND SPECIFICATIONS INCLUDED WITH THE APPLICATION UNDER WHICH THIS PERMIT IS ISSUED. THE EQUIPMENT MUST BE PROPERLY MAINTAINED AND KEPT IN GOOD CONDITION AT ALL TIMES. THIS PERMIT TO OPERATE MUST BE POSTED OR ACCESSIBLE.

LEGAL OWNER DEPARTMENT OF ARMY

OR OPERATOR:

EQUIPMENT Building 2041 (8th St. and Railroad Ave.) LOCATED AT: Fort Ord, CA

EQUIPMENT

AND CONDITIONS: THIS PERMIT TO OPERATE IS ISSUED AND IS VALID FOR THIS EQUIPMENT ONLY WHILE IT IS IN THE CONFIGURATION SET FORTH IN THE FOLLOWING DESCRIPTION:

GASOLINE DISPENSING FACILITY (2):

Three 12,000 Gallon Underground Gasoline Storage Tanks, Each With Dual Point Vapor Recovery And Submerged Fill Equipment.

Two Tokheim Bennett Dual Dispensers With A Total Of Two Emco Wheaton Model 4001 Coaxial Balance Vapor Recovery Nozzles With Model 226 Remote Vapor Check Valves And Thermoid Coaxial Hoses.

THE EQUIPMENT FOR WHICH THIS PERMIT TO OPERATE IS ISSUED MAY BE OPERATED ONLY WHEN IN COMPLIANCE WITH THE FOLLOWING CONDITIONS:

Conditions:

- 1. Annual gasoline throughput shall be reported to the District, upon request, at the time of annual permit renewal.
- 2. The permittee shall notify the District if there is any change in ownership or operation of this facility.

page 1 of 2

THIS PERMIT BECOMES VOID UPON ANY CHANGE OF OWNERSHIP OR ADDRESS, OR ANY ALTERATION.

THIS PERMIT DOES NOT AUTHORIZE THE EMISSIONS OF AIR CONTAMINANTS IN EXCESS OF THOSE ALLOWED BY ARTICLE 1. CHAPTER 3. PART 4. DIVISION 26 OF THE HEALTH & SAFETY CODE OF THE STATE OF CALIFORNIA OR THE RULES AND REGULATIONS OF THE AIR POLLUTION CONTROL DISTRICT. THIS PERMIT CANNOT BE CONSIDERED AS PERMISSION TO VIOLATE EXISTING LAWS, ORDINANCES, REGULATION OR STATUTES OF OTHER GOVERNMENTAL AGENCIES.

| Fred I least | 2 |
|-------------------------------|---|
| AIR POLLUTION CONTROL OFFICER | |

JUN 18 1991

#5369

DATE _____

Department of the Army Permit to Operate #5369 Page two:

- 3. All vapor line connections, fittings, lines and caps, and seals between nozzles and vehicles shall be vapor tight.
- Nozzle operating instruction signs with the District or State telephone number for reporting complaints shall be clearly posted.
- 5. The gasoline pumping rate shall not exceed 10 gallons per minute.
- 6. The dispensers shall be equipped with the high-retractor or high-hang hose configuration.
- 7. Any representative of the Monterey Bay Unified Air Pollution Control District authorized by the Air Pollution Control Officer shall be permitted, pursuant to the authority contained in Section 41510 of the California Health and Safety Code:
 - a) to enter upon the premises where the source is located or in which any records are required to be kept under the terms and conditions of the Permit to Operate;
 - b) to have access to and copy any records required to be kept under the terms and conditions of this Permit to Operate;
 - c) to inspect any equipment, operation, or process described or required in this Permit to Operate; and,
 - d) to sample emissions from the source.
- Note: This Permit to Operate replaces permit #755A issued to U.S. Army, Ft. Ord in the year 1989. The annual renewal date will remain August 30.

| Test Date: MAY \$ 1991 Tester: C RAIG MEACHER Site Name: FORT ORD Test Company: Groundwatter Resources Address: BLD (5, 2041 Tester Phone Number: SDE-836 #760 Site Plan: IN DUV PURC WARDE LINES Test Equipment: OF I2 K sach D D D Press Company: OF I2 K sach D D D D Press Company: OF I2 K sach D D D D Press Company: OF OF I2 K sach D D D D Nozzle md # Euchestandor OF Studges press Studges press Exhibit # 5 Refliction for Nozzle md # Euchestandor Nozzle md # Euchestandor Studges press Studges press Exhibit # 5 Refliction for Nozzle md # Euchestandor Noz Studges press Studges press Studges for for Nozzle md # Euchestandor Noz Studges press Studges for for Studges for for Noz Nozzle md # Euchestandor Noz 1 D OH Studges for for | 1164 | Monroe | St., Sui | te #10, | Salina | s, CA 9 | CONT DISTRICT 3906 (408) 443-1135 | | | | | |
|--|--|-----------------|------------------------|---|----------------------------|---------------|---|--------|--|--|--|--|
| Site Name: FORT ORD Test Company: Grandwater Resources Address: BLD G 2041 Tester Phone Number: 205-2835 7780 Site Plan: In Division Under Linkes Test Equipment: 000 I2 K FALH D D Test Equipment: 000 I2 K FALH D D 000 000 000 I2 K FALH D D 000 000 000 000 I2 K FALH D D D 000 000 000 000 I2 MORED FOR COMMENTS Exhibit #5 S Subset of 000 | 29 g 30 | PHA | se ii ba Malv | | | | | | | | | |
| Address: BLD G D41 Tester Phone Number: BDG - 835 - 835 - 7760 Site Plan: In Divipunt UAPOR LIARS Test Equipment: OR 12 K EACH D D Nozzle : OR 14 G - 10 Image: Division of the second | | ' | DET DE | | | | | | | | | |
| 2 MORZELES 760 Site Plan: In DIVIPUAL UAPOR LIAPES 12 K EACH D D D au^{U_1} u^{U_1} | | | / | 2041 | | - | <u>₹</u> . | | | | | |
| International and the second secon | | .2 | 40770 | 2 | | | | õŊ | | | | |
| Image: Second | Site Pla | n: in | DIVIPUAL | UAPOR | LINES | | Flex Connected: OK | •. | | | | |
| Hose md # There would be the formation of the formation | 12 K EAL | ~ H | | ~ | ~ | | Decals: OK no | ne | | | | |
| Image: Strategy of the strate | | Ţ | > | | D : | | Hose md # THERMOID | | | | | |
| STUBLED FYCHUND ZD STUBLED FYCHUND DE REMUNDANCE S = Super unleaded U = Unleaded R Regular Exhibit #5 S = Super unleaded U = Unleaded R Regular Fill Caps: @God5 Bad NOZ. # PROD. FLOWMETER CFH COMMENTS 20 60 100 1 U .04 .25 2 .04 .25 .26 2 .04 .26 .26 1 U .04 .25 .26 2 .04 .25 .26 .26 1 .04 .27 .60 .26 1 .04 .24 .55 .26 2 .04 .26 .26 .26 1 .24 .24 .25 .26 1 .24 .24 .25 .26 1 .25 .26 .26 .26 1 .24 .24 .24 .25 2 .24 .24 .24 .24 1 .25 .26 .26 .26 | VAPOT VILL | roclust varor z | L FILL | VAPOR | 3 FILL O | | Disp. md # TOCHEM | | | | | |
| STUBER: DYCEREAD DYCEREAD DYCEREAD Exhibit #5 S = Super unleaded U = Unleaded R = Regular Retractors: Good Bad NOZ. # PROD. FLOWMETER CFH COMMENTS 1 U 0.44 .25 3 CALLEDS 3 CALLEDS 2 U .04 .24 .65 3 CALLEDS CALLEDS 2 U .04 .29 .60 3 U .04 4 U 1 U .04 2 U 1 U 1 U 1 U | | ropuer ; | [| | | | Fill Caps: Good Bad | | | | | |
| Image: Second secon | STUBBED OVER | LI Q - | | | | | Check Valves Good: (Y) N | | | | | |
| Breakaway Md# none NoZ. # PROD. FLOWMETER CFH COMMENTS 1 U .04 .24 .55 3 GALLONS GASOLINE 2 U .04 .29 .60 | FACK | 571/131 | BANDONED BED PLASEI | RAILR | | - | | | | | | |
| NOZ. # PROD. COMMENTS 1 U .04 .24 .55 3 GALLONS GASOLINC. 2 U .04 .29 .60 | S = Super | unleade | | nleaded | | Regular | | | | | | |
| 20 60 100 1 U .04 .24 .55 3 GALLONS GASOLINE 2 U .04 .29 .60 | | | FLOW | METER | CFH | 1 | 410 AM PERSONNAL AND A PROPERTY AND A REAL AND A R | | | | | |
| | NOZ. # | PROD. | 20 | 60 | 100 | | COMMENTS | | | | | |
| | | | | | | 36 | ALLONS GASOLINP | | | | | |
| OBSERVED BY: Eva Goodman Pass FAIL | | | .09 | <u>. 2 </u> | - 60 | | | | | | | |
| OBSERVED BY: Eva Goodman Pass FAIL | | | | | | | | | | | | |
| OBSERVED BY: Eva Goodman Pass Fail | | | | | | | | | | | | |
| OBSERVED BY: Eva Goodman Pass FAIL | · · · | | | | | | | | | | | |
| OBSERVED BY: Eva Goodman Reserved by: Eva Goodman Reserved by: FAIL | | | | | _ | | | | | | | |
| OBSERVED BY: Eva Goodman Rass FAIL | | | | | | | | | | | | |
| OBSERVED BY: Eva Goodman Angeler FAIL | ······································ | | | | | | | | | | | |
| OBSERVED BY: Eva Goodman Angeleration (INTER- | | | | | | | | | | | | |
| OBSERVED BY: Eva Goodman PASS FAIL | | | | | | | | | | | | |
| OBSERVED BY: Eva Goodman Ass FAIL | | | | | | | | | | | | |
| OBSERVED BY: Eva Goodman Ass FAIL | | | | | | | · · · | | | | | |
| OBSERVED BY: Eura Goodman PASS FAIL | | | | | | | | | | | | |
| OBSERVED BY: Euro Goodman PASS FAIL | | | | | | | | | | | | |
| APCD #409 (3/91) . 1) 10" LOOP CRITERIA (ITEM 1' through 3) | APCD #409 | (3/91) | <u> </u> | 1) 10 | 92 dm " LOOP | ON- Criter | 21a TEM 1'through 3 | | | | | |
| OBSERVED BY: APCD #409 (3/91) 3) OPERATING NEEDED TO THIRD TAUK (U1) PERIOD DECALS OF CHITERIA (U1) REPAIR OF CASHED INES | 3) | Stephen P | 5 | 2) 1 | APOR | RETURN | U PIPIDG THED TANK (1). REPAIR | Atines | | | | |

Harding Lawson Associates



July 18, 1990

ល

ッコョ

IJ

Л

8

07579,300.02

Monterey Bay Unified Air Pollution Control District 1 64 Monroe Street, Suite 10 Salinas, California 93906

Attention: Mr. Gregory Chee

Gentlemen:

Phase II Vapor Recovery Permits

Enclosed please find the Permit Applications and associated fees for Phase II vapor recovery systems at the following buildings at the Fort Ord Complex:

Fort Ord

S. A. Carrows

Building 1497 Building 4493 Building 4545

Presidio of Monterey

Building 124

Fort Hunter Liggett

Building 116 Building 194

The drawings contained in the permit applications are submitted in draft. If revisions are necessary after the Army's review, Harding Lawson Associates will resubmit drawings.

Also enclosed are revised drawings for Buildings 2041, 1060, 4220, 230 and 1670 at the Fort Ord Complex. As directed in your letter of March 28, 1990 to Harvey Jones of the Army Corps of Engineers, we have modified the designs for vapor recovery systems at these facilities so that Phase I and Phase II systems are not manifolded together. The permit application previously submitted for these buildings should be issued to Fort Ord

July 18, 1990 MBUAPCD 07579,300.02 Mr. Gregory Chee Page 2

at the address contained on the attached applications. The information contained in Section 1A, 2A, and 2B of the previous applications are incorrect.

If you have any questions, please call either the undersigned or Mr. Phil Crispell.


Yours very truly,


HARDING LAWSON ASSOCIATES

Christopher R. Smith Senior Associate Hydrogeologist

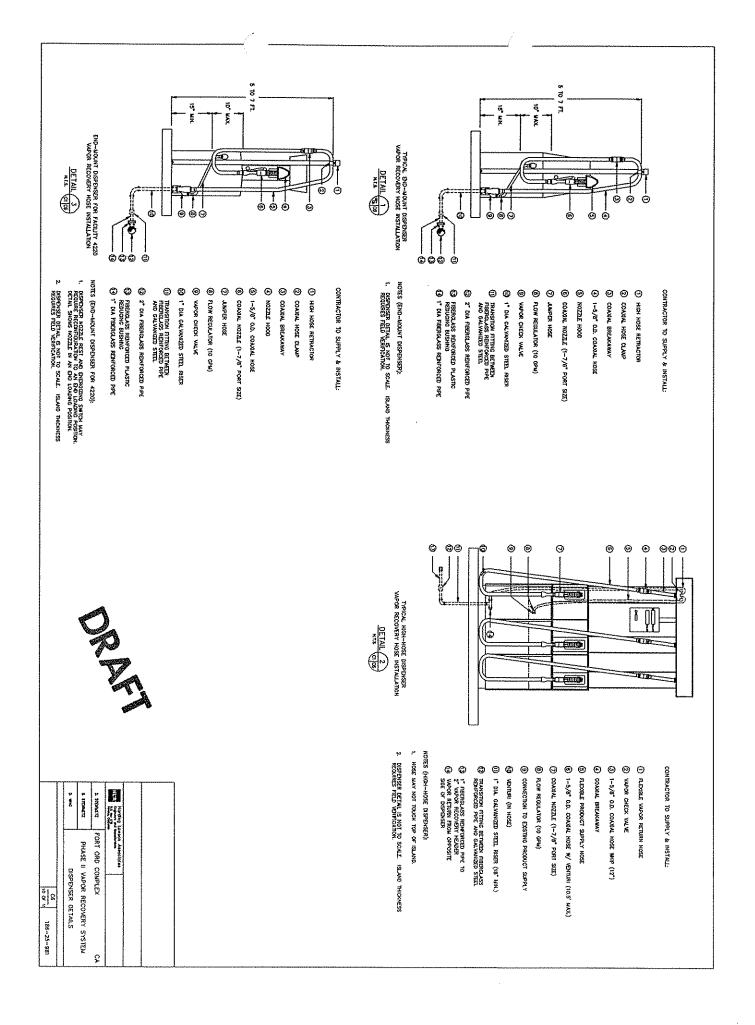
CRS:SS:ld/SS977-R

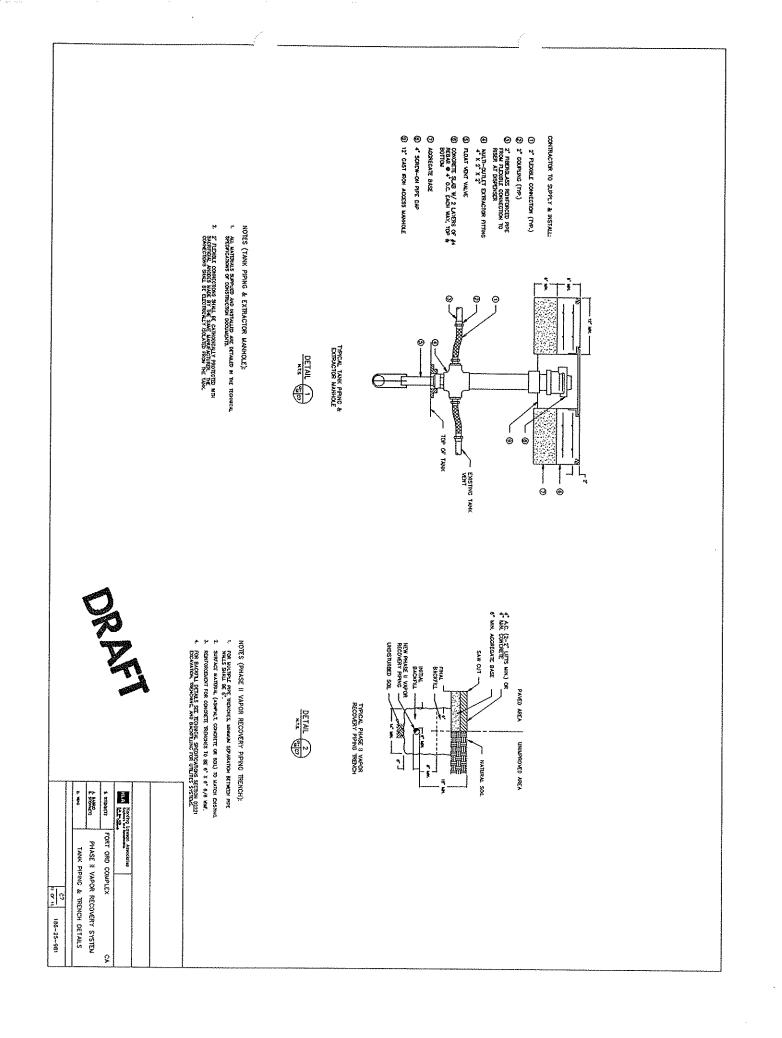
cc: Harvey D. Jones, Sacramento District Corps of Engineers





| | | | | | | | | | W HATER MELDED WAR FABRIC | V TANK VENT VR VAPOR RECOVERY | R REDULAR SS SANITARY SEMER | | OH OKENHEND UTUTRES | NTS NOT TO SCALE | MC NOTOR CONTROL | | 6 | | ABBREVIATIONS |
|--|---|--|--|--|--|--|---|---|--|---|--------------------------------|---|---|------------------|---|---|--|--|---------------|
| POR DARK I Indexes Annealer I Indexes Anneal | 15. CONTRACTOR STALL BE RESENCES FOR OBVIAND ALL FERMINE ALL FERMINE TO FORGOM IN 18 WORK, EXCEPT FOR ME ANALONATE OLOSTRUCT ISSUED BY THE MONTEREY BAY UNFRED AR POLLUTION CONTROL DISTRICT. | 14. THEORIESS OF EXSTING A.C. OR CONCRETE IS UNKNOWN AND SHOULD BE VOTIMED BY CONTRACTOR AT MOMBULAL SITES. | 13. THE CONTRACTOR SHALL VEHILY WITH THE FACULTES ENGINEER THE DATES AND THES WHEN EQUIPHENT AND HATERIALS WILL BE ALLOWED ONTO BASE. | 12. CONTRACTOR TO POTHCLE PRIOR TO TRENCHING IN AREAS WHICH REPRESENT POTENTIAL INTEREDENCE WITH EASTING UTILITIES OR PIPARS. | 11. GF A UTILITY DISCOMMECTION WIL INTERRUPT THE UTILITY SERVICES TO AN AREA NOT INCLUEDE IN THE CONTRACTA GRANUZSURITS FOR SUCH INTERRUPTION SHALL BE MADE WITH THE CONTRACTING OFFICERS DESIGNATED REPRESENTATIVE AT LEAST 72 HOURS IN ADVANCE OF THE INTERRUPTION. | 10. CONTRACTOR SHALL PRESERVE IN GAPRATING CONDITION, UNLESS OTHERWISE NOTED, ACTIVE UTILITIES TRAVERSING DEVERTION CONTRACTOR SHALL REPAR DAMAGE TO SUCH UTILITIES CAUSED OF WORK UNDER THIS CONTRACT TO THE SATEFACTION OF THE CONTRACTING OFFICER'S DESIGNATED REPRESENTATIVE. | WHEN UTUITY LINES NOT INDICATED ON THE DRAWINGS ARE ENCOUNTERED, THE CONTRACTING OFFICER'S DESIGNATED REPRESENTATIVE SHALL BE NOTIFIED BAREDIATELY. | B. VAPOR RECOVERY SYSTEMS SHALL BE IN COMPLANCE WITH ALL APPLICABLE CODES MAD STANDARDS, AND SHALL BE CERTIFIED BY THE CAUFORMA AR RESOURCES BOARD. | 7. UNSTALLATION OF SYSTEM COMPONENTS SHALL BE IN STRICT ACCORDANCE WITH MANUFACTUREDS' INSTRUCTIONS AND RECOMMENDATIONS. | 5. AL YOOW KEKA KASUNE SUKSING AND STOAKE YAWA AEAS SHALL BE Dome in Accurbance: With Class 1 Division 1 Hazabooks (ocation hatomal Electrical Code Recurrenents) | | 4. PITCH ALL VAPOR RECOVERY SPIRIC UP 1/8" PER FT. MINIMUM FROM TAXX COMMECTIONS TO DESENS AT EACH DESPINSTR | 3. HAUL ROUTES SHALL BE VERFIED WITH THE FACULINES ENGINEER. ALL BASE REGULATIONS AND REQUIREMENTS SHALL BE STRICTLY FOLLOWED. | | 2. CONTRACTOR SHALL MANTAN SUIVAGE VEAMS OF ACCESS TO FACULTES TO WANNA ANYONG IN COMMITTEEN MERCEGARY OF THE CANADANAMA AND ANY | REPRESENTATIVE AND APPROVED BY HAN PROVE OF STARTING OR CONTINUING ANY WORK. | THE CONTROL OF A STRATCH OF A STRATCH OF A STRATCH OF A STRATCH AND A ST | L LOCATIONS OF EXSTING UTILITIES AND STRUCTURES SHOWN ON THE DRAWING ARE | GENERAL NOTES |





MONTEREY BAY UNIFIED AIR POLLUTION CONTROL DISTRICT 1164 Monroe Street, Suite #10, Salinas, California 93906-3596 (Facsimile #408 443-1064) FACSIMILE COVER SHEET 1/4/90 CHUCK MYRICK TO: HARDING, LAWSEN, & Asse. FROM: EVA GOODMAN AIR POILUTION CONTROL ENGR. TITLE: PHASE IT VAPOR RECOVERY INStallations SUBJECT: at FORT ORD & Presidio COMMENT: letter sent to Corp of Engr. (Man, 28, 1990) INDICATINGS NEW PRAWINGS NEEDED Number of pages transmitted (including cover sheet): If you do not receive all the pages or should you have any problems, please call (408) 443-1135. 443-1135 Thank you,

Eva Joedman



MONTEREY BAY UNIFIED AIR POLLUTION CONTROL DISTRICT 1164 Monroe Street, Suite #10 Salinas, California 93906-3596 (408) 443-1135 FAX (408) 443-1064

MAR 28 1990

District Board Members Supervisor Mike Graves, Chair San Benito County Supervisor Marc Del Piero, Vice Chair Monterey County Supervisor Robley Levy Santa Cruz County Supervisor Gary Patton Santa Cruz County Supervisor Barbara Shipnuck Monterey County Supervisor Sam Karas Monterey County Supervisor Karin Strasser Kauffman Monterey County Supervisor Ruth Kesler, Alternate San Benito County

Mr. Harvey Jones U.S. Army Corp. of Engineer 650 Capitol Mall Sacramento, CA 95814-4794

SUBJECT: Authority to Construct Nos. 5369 through 5373 Gasoline Dispensing Facilities

Lawrence D. Odle Air Pollution Control Officer

Dear Mr. Jones:

The District has completed its evaluation of the proposal to install the required Phase II vapor recovery systems at five gasoline dispensing facilities located at:

Building 2041, Railroad Ave., Ft. Ord Building 1060, 2nd St. and Quarter Master, Ft. Ord Building 4220, North-South Blvd., Ft. Ord Building 230, Ft. Mervine Pl., Presidio, Monterey Building 1670, 8th St. and 4th Ave., Ft. Ord

The proposed modifications have been tentatively approved. Accordingly, Authorities to Construct have been issued and enclosed, and must be posted or kept readily available at the respective operating premises.

With regards to the drawings already submitted to the District, we telephoned Mr. Christopher Smith of Harding Lawson Associates, on March 26, 1990 to indicate the systems proposed in the drawings were unapprovable. The systems are unapprovable because Phase I and Phase II are manifolded together, this is not certified by the California Air Resources Board to achieve 95 percent efficiency. Therefore, BEFORE CONSTRUCTION BEGINS NEW DRAWINGS MUST BE SUBMITTED TO THE DISTRICT FOR APPROVAL-note Authority to Construct conditions 1a. and 1b.

Furthermore, please note condition three requires performing a vapor blockage test, and condition number five requires posting

Mr. Harvey Jones U.S. Army Corp. of Engineer Page two:

signs with operating instructions and the District telephone number. The District has a limited supply of these signs available for \$1.00 each.

Based on the provisions of Rule 301 Schedule 9, the fee balance due for issuing the five Authorities to Construct is \$3,701.00. This represents eighty (80) percent of the permit issuance fee and must be paid within thirty days. The remaining twenty (20) percent is due and payable thirty days after the Permit to Operate is issued. The Permit to Operate will be issued when the modification is completed and approved by the District.

Your cooperation in this matter is appreciated. Should you have any questions, please do not hesitate to contact me at the District office.

Sincerely,

Eva goodman

Eva Goodman APC Engineer I

Enclosures: Authorities to Construct Nos. 5169-5373 Permit Fee Balance Statement

MONTEREY BAY UNIFIED AIR POLLUTION CONTROL DISTRICT

AUTHORITY TO CONSTRUCT

APPLICATION NUMBER

5369

MAR 28 1990

AN AUTHORITY TO CONSTRUCT IS GRANTED AS OF _

U.S. ARMY, FORT ORD

LEGAL OWNER OR OPERATOR:

EQUIPMENT Building 2041 LOCATEDAT: Railroad Avenue Fort Ord, CA

EQUIPMENT DESCRIPTION AND CONDITIONS:

THIS AUTHORITY TO CONSTRUCT IS ISSUED AND IS VALID FOR THIS EQUIPMENT ONLY WHILE IT IS IN THE CONFIGURATION SET FORTH IN THE FOLLOWING DESCRIPTION:

GASOLINE DISPENSING FACILITY (3):

Installation Of A California Air Resources Board Certified Phase II Vapor Recovery System Including Three Coaxial Nozzles, Associated Nozzle Component Parts, and Underground Piping And Manifolding.

THE EQUIPMENT FOR WHICH THIS AUTHORITY TO CONSTRUCT IS ISSUED MAY BE OPERATED ONLY WHEN IN COMPLIANCE WITH THE FOLLOWING CONDITIONS:

Conditions:

- 1a. Details of the Phase II vapor recovery system, including but not limited to, drawings showing underground piping configuration, and nozzle, vapor check valve, flow limiter, dispenser, coaxial hose, and high hose retractor specifications, must be submitted to the District and receive District approval before construction or installation begins.
- 1b. The name of the contractor shall be furnished to the District before construction begins.

page 1 of 2

THIS AUTHORITY TO CONSTRUCT IS NOT A PERMIT TO OPERATE!

APPROVAL OR DENIAL OF THE APPLICATION FOR PERMIT TO OPERATE THE ABOVE EQUIPMENT WILL BE MADE AFTER AN INSPECTION TO DETERMINE IF THE EQUIPMENT HAS BEEN CONSTRUCTED IN ACCORDANCE WITH THE APPROVED PLANS AND SPECIFICATIONS, AND IF THE EQUIPMENT CAN BE OPERATED IN COMPLIANCE WITH ALL RULES AND REGULATIONS OF THE AIR POLLUTION CONTROL DISTRICT.

PLEASE NOTIFY EVA GOODMAN AT (408) 443-1135 WHEN CONSTRUCTION OF EQUIPMENT IS COMPLETED.

IT IS THE APPLICANT'S RESPONSIBILITY TO COMPLY WITH ALL LAWS, ORDINANCES, AND REGULATIONS OF OTHER GOVERNMENTAL AGENCIES WHICH ARE APPLICABLE TO THE EQUIPMENT TO BE CONSTRUCTED.

THIS AUTHORITY TO CONSTRUCT WILL EXPIRE TWO YEARS FROM DATE SHOWN, OR EARLIER, IF ANY CHANGE OF OWNERSHIP OR LOCATION, OR MODIFICATION OCCURS.

| AIR POLLUTION | | | OFFICER |
|---------------|----|------|---------|
| MAR | 28 | 1990 | V |

U.S. Army Authority to Construct No. 5369 Page two:

- 2. The Phase II vapor recovery system shall be installed and fully operational by February 22, 1991.
- 3. Within thirty (30) days upon completion of construction, the permittee shall conduct and submit the results of a vapor blockage test of the Phase II vapor recovery system including nozzle, vapor hose, swivels, and underground piping. The District shall be notified a minimum of 48 hours prior to the vapor blockage test so that the District may be present to observe. The maximum allowable pressure drop through the system is as follows:

a. 0.15 inch water at a flow of 20 CFH; or
b. 0.45 inch water at a flow of 60 CFH; or
c. 0.95 inch water at a flow of 100 CFH.

- 4. All vapor line connections, fittings, lines and caps, and seals between nozzles and vehicles shall be vapor tight.
- Nozzle operating instruction signs with the District's telephone number for reporting complaints shall be clearly posted.
- 6. The gasoline dispensing rate shall not exceed 10 gallons per minute.
- 7. All dispensers shall be equipped with the high-retractor high-hang hose configuration.
- 8. Any representative of the Monterey Bay Unified Air Pollution Control District authorized by the Air Pollution Control Officer shall be permitted:
 - a) to enter upon the premises where the source is located or in which any records are required to be kept under the terms and conditions of the Authority to Construct;
 - b) to have access to and copy any records required to be kept under the terms and conditions of this Authority to Construct;
 - c) to inspect any equipment, operation, or process described or required in this Authority to Construct; and,
 - d) to sample emissions from the source.


NOTE: The permit to be issued upon completion of construction shall replace Permit to Operate No. 755A issued to the U.S. Army, Fort Ord in the year 1989. The annual permit renewal date will remain August 30.

F. MIT FEE DETERMINATION

By: EVA GOODMAN Date: 3/2 7/90 Appl. ** 5369 Source: U.S. ARMY, F+ DRD Frocass: GAS DISPENSING FACILITY

Rule 301 Fees - Schedule 9 #230+ 44 (# nozzle) 230 + 44(3)230+132-362 #362(0.80) For AC Issuance (80%): = 289.60 => 290.00 For PO Isuance : # 300+46(2) in letters reemphasje phare I & IL shall not be manifolded 300+92 392 issue to Hervey fores -290 greg phoned Covies Smith indications drawing and indications and an inter insertifies systems bould 102 phase I & I Manifololed. problem. Chris source noblem. Chris source problem. chris designers

Harding Lawson Associates



February 20, 1990

07579,300.02

Monterey Bay Unified Air Pollution Control District 1164 Monroe Street, Suite 10 Salinas, California 93906

Attention: Mr. Gregory Chee

Gentlemen:

Phase II Vapor Recovery Permits

Enclosed please find the Permit Application for the following buildings at the Fort Ord Complex:

Fort Ord

Building 1060

Building 1670

Building 2041

no info on # Of nozzles in DATABASE

Building 4220

Presidio of Monterey

Building 230

Buildings 2037, 2039 and 2041 are considered one facility and are herein labeled Building 2041. The drawings contained in the permit applications are submitted in draft. If revisions are necessary after the Army's review, Harding Lawson Associates will resubmit revised drawings.

If you have any questions, please call either the undersigned or Mr. Phil Crispell.

Yours very truly,

HARDING LAWSON ASSOCIATES

Christopher R. Smith Senior Associate Hydrogeologist

CRS/dc/crs266#3

cc: Harvey D. Jones. Sacramento District Corps of Engineers Joseph Cochran, Headquarters 7th Infantry Division, Fort Ord

RESPONSIBLE PARTY:

•••

•

US Army Corps of Engineers Sacramento District

1

HARVEY D. JONES

Project Manager Installation Support Section 550 Capitol Mali Sacramento, CA 95814-4794 (916) 551-2254 (FTS) 460-2254 Harding Lawson Associates

Transmittal/Memorandum



To: Monterey Bay Unified Air Pollution Control District 1164 Monroe Street, Suite 10 Salinas, California 93906

Attention: Mr. Gregory Chee

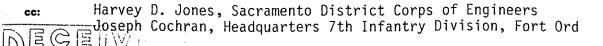
From: Philip B. Crispell Phil Date: February 23, 1990 Subject: Permit Application Fee Job No.: 07579,300.02

Remarks:

FEB 2 6 1990

Engineering a Environmental

Enclosed please find the Permit Application Fee for the five (5) applications for Phase II Vapor Recovery that HLA submitted on February 22, 1990 on behalf of Fort Ord and the Army Corps of Engineers.



| | PH. 415-892-0821 7655 REDWOOD BLVD. NOVATO, CA 94947 | TES. INC. | Ul Bank of A. Frica MTAS Novato Branch 0675 P.O. Box 28 Novato, CA 94948 February 23 | | 7609 |
|--------------------------|--|------------|--|---------------------------------------|--------|
| PAY | o Hundred Ninety & no/ | 100 | | _ DOLLARS \$ | 290.00 |
| TO THE ORDER OF | Monterey Bay Unfied A Control District 1164 Monroe Street, S Salinas,California | Suite 10 | MUST HAV | VE HUNDRED DOLLA E SECOND SIGNATUR | |
| N | "OO7609" I | 1210003584 | 06759**04400** | | |

×

•

February 21, 1990

Attachment to APCD Form #408 for Building 2041, Fort Ord, California

The drawings included with this permit application are part of a design package which Harding Lawson Associates (HLA) is submitting to the Sacramento District of the Army Corps of Engineers. When this package has been approved by the Corps and put into final form, the project will go out for competitive bid.

The contractor selected in the bid process will be responsible for satisfying all requirements of the bid package, including the installation of equipment which satisfies California Air Resources Board regulations, Monterey Bay Unified Air Pollution Control District rules, and other applicable rules and regulations.

The schedule for completion of the work will be agreed upon by the selected contractor and the Army.

This draft permit application will be resubmitted by HLA upon finalization of the design package. Contractor-specific information will be submitted by either the Army or HLA when a contractor is selected.

| | DRAFT |
|--|---|
| PHASE II VAPOR | |
| RECOVERY SYSTEM | |
| | · · · |
| The second secon | |
| | \$3 ₩2 |
| | 3 0F 9 CI STE PLAN FACIUTY 4220 4 0F 9 C2 STE PLAN FACIUTY 420 5 0F 9 C3 STE PLAN FACIUTY 2041 6 0F 9 C3 STE PLAN FACULTY 1050 7 0F 9 C3 STE PLAN FACULTY 2041 8 0F 9 C5 STE PLAN FACULTY 230 8 0F 9 C5 STE PLAN FACULTY 230 9 0F 9 C7 TANK PIPANG SARANCEMENT DETAIL |
| FORT ORD COMPLEX, CA | |
| | |
| | Inscript Lemison Associates Inscript Lemison Examination Examination Satisfies FORT ORD COMPLEX CALL PHASE II VAPOR RECOVERY SYSTEM a structure PHASE II VAPOR RECOVERY SYSTEM a visit VICINITY MAP & SCHEDULE OF DRAWINGS |
| | GI GI 136-25-961 1 or a 1 or a 1 |

DRAFT

GENERAL NOTES

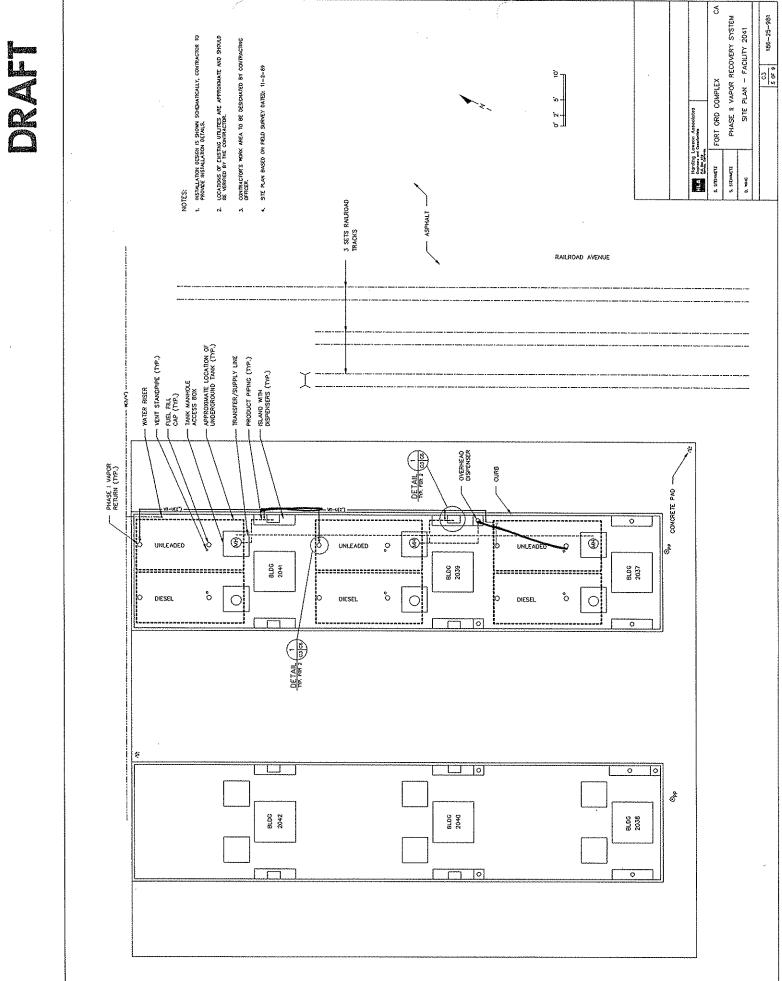
ند.


- THE CONTRACTOR SHALL VERIEY ALL DIMENSIONS AND CONDITIONS AT EACH SITE, ANY DEVINITION FROM THE DRAWNISS OF RECESSITIATE OF FIELD EDDITIONS SHALL BE REQUERT TO THE ATTENTION OF THE CONTRACTING OFFICER AND APPROVED BY HIM PRIOR TO STARTING ANY VORK.
- THE CONTRACTOR SHALL VERIFY VITH THE FACILITIES ENGINEER THE DATES AND TIMES VHEN EQUIPMENT AND MATERIALS VILL BE ALLOVED DATD BASE.
- 3. HAUL ROUTES SHALL BE VERIFIED VITH THE FACILITIES ENGNEER. ALL BASE REGULATIONS AND REQUIREMENTS SHALL BE STRICTLY FOLLOVED.
- 4. PITCH ALL VAPOR RECOVEREY PIPING UP I/B" MINIMUM PER FT. FROM TAKK CONNECTIONS TO RISERS AT EACH DISPENSER.
- 5. ALL VAPOR RECOVERY PIPE SHALL BE FIBERGLASS-REINFORCED PLASTIC EXCEPT VHERE INDICATED ON DETAILS.
- ALL VIDK NEAR GASQLINE DISPENSING AND STORAGE TANK AREAS SHALL BE DDME IN ACCORPANCE THIN CLASS I DIVISION 1 HAZARDOUS LICATION NATIONAL LICENTROL. CODE REGURENERS'N.
- 7. INSTALLATION OF SYSTEM COMPONENTS SHALL BE IN STRICT ACCORDANCE WITH MANUFACTURERS' INSTRUCTIONS AND RECOMMENDATIONS.
- VAPOR RECOVERY SYSTEMS SHALL BE IN COMPLIANCE VITH ALL APPLICABLE CODES AND STANDARDS, AND SHALL BE CERTIFIED BY THE CALIFURNIA AIR RECOUCES SHARP STANDARD
- VHEN UTLITY LINES ARE ENCOUNTERED, THAT ARE NOT INDICATED ON THE DRAVINGS, THE CONTRACTING DFTICER SHALL BE NOTIFIED IMMEDIATELY.
- 10. CONTRACTOR SHALL PRESERVE IN DPERATING CONDITION UNLESS DTHERVISE NOTED ACTIVE UTLITES TRAVERSING PRDLECT SITE. CONTRACTOR SHALL REPARE DAMAGE TO SUMU VILLITIES CAUGED BY VORK UNDER THIS CONTRACT TO THE SATISFACTION OF THE CURLING DEFICER.
- F A UTLITY DISCOMECTION VILL INTERNAT THE UTLITY SERVICES TO AN AREA NOT INCLUED IN THE CONTRACT, ARRANGENENTS FOR SUCH INTERNATION SHALL BE NOTE NUTHE CONTRACTING OFFICER AT LEAST 72 HOURS IN ADVANCE OF THE INTERNETION

| 9 | |
|-----|--|
| ÷. | |
| 3 | |
| ţu) | |
| | |
| | |

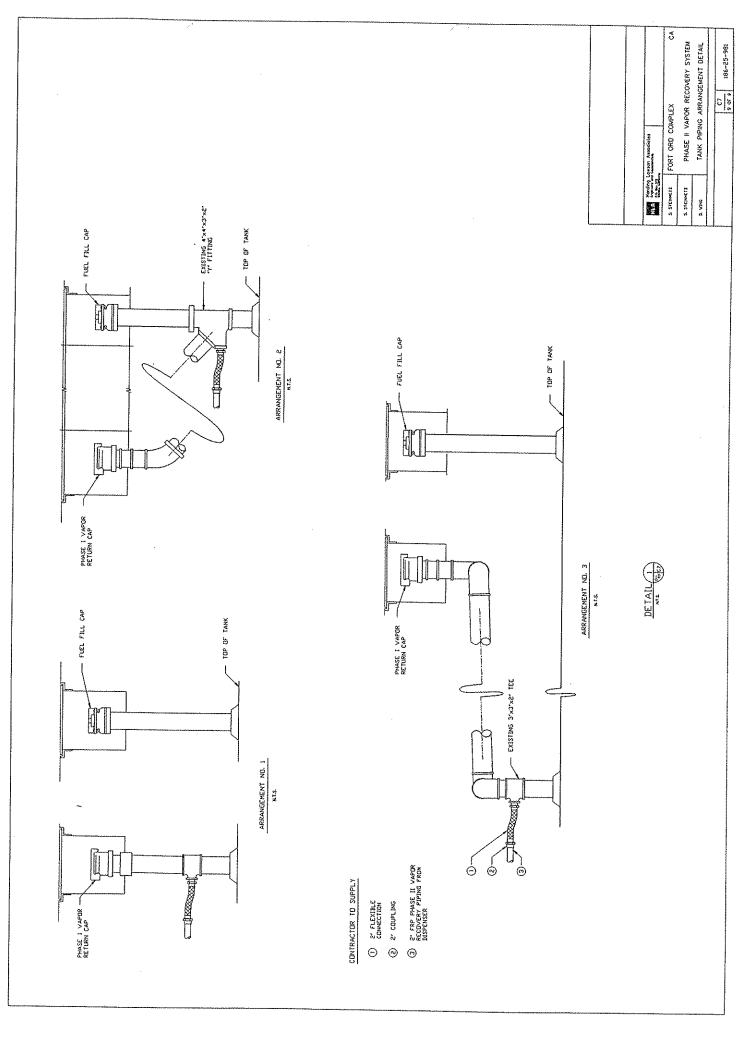
| CDNCRETE | ELECTRICAL | GAS (NATURAL) | HANHGLE | HOTOR CONTROL | OVEREAD UTILITIES | POVER POLE | SANITARY SEVER | VAPOR RECOVERY - PREMIUM | VAPOR RECOVERY - REGULAR | VAPOR RECOVERY - UNLEADED | TANK VENT | VATER | |
|----------|------------|---------------|---------|---------------|--|------------|----------------|--------------------------|--------------------------|---------------------------|-----------|-------|--|
| * | E | 0 | E | | —————————————————————————————————————— | ©pp | SS | | | | | | |

A boding Lemon Associates Expension 4 strong to COMPLEX 5 strong to C









MONTEREY .Y UNIFIED AIR POLLUTION CL TROL DISTRICT 1164 Monroe St., Suite #10, Salinas, CA 93906 - (408) 443-1135 APPLICATION FOR AUTHORITY TO CONSTRUCT AND PERMIT TO OPERATE GASOLINE DISPENSING FACILITIES

| APPLICATION INSTRUCTIONS | | | | | | | | |
|--|---|-----------------------------------|----------------------|-------------------------------|----------------|------------------------------------|-------------------------------|--|
| B. A for C. If D. Fee | A. This form contains two sides. Use this form for gasoline storage tanks and Phase II vapor recovery equipment. Refer to APCD Form #407 for complete requirements. B. A filing fee of \$58.00 is required per application. C. If a facility is undergoing a transfer of ownership without modification and a valid District permit exists, the application fee is \$30.00. D. Fees must be paid by check or money order; your cancelled check is your receipt. (Cash will not be accepted.) | | | | | | | |
| 1A. P | ermit to be issu | mit to be issued to: 1B. DBA: | | | | | 1C. | |
| L | U.S. Army | | | | | | 2041 | |
| Business License - Name of Organization to Receive Permit | | | | | | | t Station No. | |
| 2A. Mailing Address: | | | | | | | 28. | |
| 650 Capitol MallSacramentoCANumberStreetCity/CommunityState | | | | | | | <u>95814-4794</u> | |
| | | | | | | | Zip Code | |
| | Building 2041 | Fort | Ord | СА | | 3B. Railr | road Avenue | |
| Number | · · · | | | | | - | Cross Street | |
| 4. Fa | cility Status | Est.Date Start | Est.Date Complete | e 5. Type e Organ | of nization | n N | eneral ature of | |
| Change of Ownership [] | | | | | | | il ge Plant r (list) | |
| 7. Name & Address of Gas Supplier: varies by monthly contract8. Type of Delivery Vehicle: Bottom-unloading w/Phase I | | | | | | | | |
| PHASE I VAPOR RECOVERY SYSTEM INFORMATION 9. System Type: Dual Point χ Coaxial Other (list) | | | | | | | | |
| 10. G Tank Number | asoline Storage Type of Gasoline | Tanks Tank Capaci (gallo | | Fill Type Vertical Drop | | <u>Tank Lo</u> Above- Ground | cation Below- Ground | |
| _ 1 | Unleaded | 12,000 | | X | | | Х | |
| 2 | Unleaded | 12,000 | | Х | | | Х | |
| 3 | Unleaded | 12,000 | | Х | | | Х | |
| 4 | | | | | | | | |
| APCD #408 (7/89) (OVER) #5369 | | | | | | | | |

Page 1

From:"Robinson, Clinton W Mr CIV USA" <clinton.w.robinson@us.army.mil>To:JWoodard@kleinfelder.comDate:2/9/2010 11:33 AMSubject:FW: Address for L20.16.1, L20.16.2, and L20.16.3 (UNCLASSIFIED)Attachments:APNs off Second avenue.pdf

Classification: UNCLASSIFIED Caveats: FOUO

Jim,

I don't have any address for these parcels, but the attachment has APN numbers and building numbers. Rob

-----Original Message-----From: Stiebel, Cary A SPK Contractor [mailto:Cary.A.Stiebel@usace.army.mil] Sent: Tuesday, February 09, 2010 11:04 AM To: Robinson, Clinton W Mr CIV USA Subject: RE: Address for L20.16.1, L20.16.2, and L20.16.3 (UNCLASSIFIED)

apns are in green, building numbers are in grey

-----Original Message-----From: Robinson, Clinton W Mr CIV USA [mailto:clinton.w.robinson@us.army.mil]

Sent: Tuesday, February 09, 2010 9:33 AM To: Stiebel, Cary A SPK Contractor Subject: FW: Address for L20.16.1, L20.16.2, and L20.16.3 (UNCLASSIFIED)

Classification: UNCLASSIFIED Caveats: FOUO

Cary,

It there anything on your data base that might have and address?

-----Original Message-----From: Jim Woodard [mailto:JWoodard@kleinfelder.com] Sent: Tuesday, February 09, 2010 9:06 AM To: Robinson, Clinton W Mr CIV USA Subject: Address for L20.16.1, L20.16.2, and L20.16.3

Rob,

Thanks for your help. We're looking for an address for each of the following parcels:

- L20.16.1 - L20.16.2 - L20 16.3

I've attached a couple of maps with the parcels. The sites are split up between the two. Please call me if you have any questions. I should be in the office all day today.

Thanks again, Rob,

~ Jim

K. James Woodard

Staff Professional

40 Clark Street, Suite J

Salinas, CA 93901

o| 831.755.7900 ext. 2201

c| 831.212.7664

f | 831.755.7909

<blockedhttp://www.kleinfelder.com/>

Warning: Information provided via electronic media is not guaranteed against defects including translation and transmission errors.

If the reader is not the intended recipient, you are hereby notified that any dissemination, distribution or copying of this communication is strictly prohibited. If you have received this information in error, please notify the sender immediately. Classification: UNCLASSIFIED Caveats: FOUO

Classification: UNCLASSIFIED Caveats: FOUO



Jim Woodard - Re: Fwd: Records Check for Fort Ord Parcels

| From: | "Grant Himebaugh" <ghimebaugh@waterboards.ca.gov></ghimebaugh@waterboards.ca.gov> |
|----------|---|
| To: | "Woodard, Jim" <jwoodard@kleinfelder.com></jwoodard@kleinfelder.com> |
| Date: | 3/8/2010 10:47 AM |
| Subject: | Re: Fwd: Records Check for Fort Ord Parcels |

Hi Jim,

After my meeting with the Ft. Ord environmental staff and their consultants, we located your parcels on one of their master parcel maps and here's the results:

1. These parcels are in a "Track O - 'read zero' area" meaning munitions were not used in the area. There are no munitions concerns.

2. The parcels overlie a Monterey County groundwater protection ordinance area. That means no water wells drilled on these parcels without the

permission of the County, Army and Ft. Ord regulators (Water Board, DTSC and EPA).

3. These parcels most likely have land use covenants - again relating to the prohibition of drilling water wells. DTSC would be the source for any

additional information on this topic.

That covers it.

- Grant

Grant Himebaugh Engineering Geologist 805-542-4636 - work 805-788-3533 - direct fax

Please take the time to fill out our electronic customer service survey located at: http://www.calepa.ca.gov/customer/CSForm.asp

>>> "Jim Woodard" <JWoodard@kleinfelder.com> 3/3/2010 4:06 PM >>> To the best of my knowledge, six feet is too far down the currently proposed construction for the site. If there is any change to that, I will let you know.

- Jim

>>> "Grant Himebaugh" <Ghimebaugh@waterboards.ca.gov> 3/3/2010 3:56 PM >>> In case any of the property has explosives issues (outside my authority), does TAMC plan to excavate more than 6 feet deep anywhere on this property?

>>> "Jim Woodard" <JWoodard@kleinfelder.com> 3/3/2010 3:52 PM >>> Yes, it's for a Phase I Environmental Site Assessment for the Transportation Agency of Monterey County (TAMC). TAMC owns the property.

- Jim

>>> "Grant Himebaugh" <Ghimebaugh@waterboards.ca.gov> 3/3/2010 3:46 PM >>> Also, am I correct that this information is for a Phase I environmental assessment?

>>> "Jim Woodard" <JWoodard@kleinfelder.com> 3/3/2010 3:43 PM >>> Thanks for clarifying. Yes, that's exactly what I'm looking for.

- Jim

K. James Woodard Staff Professional 40 Clark Street, Suite J Salinas, CA 93901 ol 831.755.7900 ext. 2201 cl 831.212.7664 f | 831.755.7909



>>> "Grant Himebaugh" <Ghimebaugh@waterboards.ca.gov> 3/3/2010 3:39 PM >>> Hi Jim,

There was enough lag between your original phone call and February 24th email, that when your email didn't ask anything specific of me, I thought the email was just an fyi follow-up.

I've printed out your PDF map and will bring it to a meeting I have at Ft. Ord tomorrow. I should have a definitive answer to your question on Monday.

To clarify, I'm looking for known or suspected groundwater impacts. I'll also ask the Ft. Ord staff regarding any soil contamination (normally outside my scope). If you want any additional information, please let me know in the next hour.

- Grant

Grant Himebaugh Engineering Geologist 805-542-4636 - work 805-788-3533 - direct fax

Please take the time to fill out our electronic customer service survey located at: http://www.calepa.ca.gov/customer/CSForm.asp

>>> "Jim Woodard" <JWoodard@kleinfelder.com> 3/3/2010 2:40 PM >>> Hi Grant,

Did you find any records relating to the listed parcels below? Please call me with any questions about the sites. (831) 755-7900 x 2201

- Jim

>>> Jim Woodard 2/24/2010 10:23 AM >>> Hi Grant,

Please see the attached reference and site information below. Parcel numbers are L16.20.1, L16.20.2, and L16.20.3

Based on other records, the site was a connection point for the rail line along the western edge of Fort Ord,

west and southwest of the intersection of 8th Street and 1st Avenue. There were some tanks removed in the mid '90s and there's an existing prohibition on tapping the groundwater below the site.

Thank you very much for your time. If you have any other questions, please call me at the office.

Jim

K. James Woodard Staff Professional 40 Clark Street, Suite J Salinas, CA 93901 ol 831.755.7900 ext. 2201 cl 831.212.7664 fl 831.755.7909 KLEINFELDER Bright People. Right Solutions.

Warning: Information provided via electronic media is not guaranteed against defects including translation and transmission errors.

If the reader is not the intended recipient, you are hereby notified that any dissemination, distribution or copying of this communication is strictly prohibited. If you have received this information in error, please notify the sender immediately.

Warning: Information provided via electronic media is not guaranteed against defects including translation and transmission errors.

If the reader is not the intended recipient, you are hereby notified that any dissemination, distribution or copying of this communication is strictly prohibited. If you have received this information in error, please notify the sender immediately.

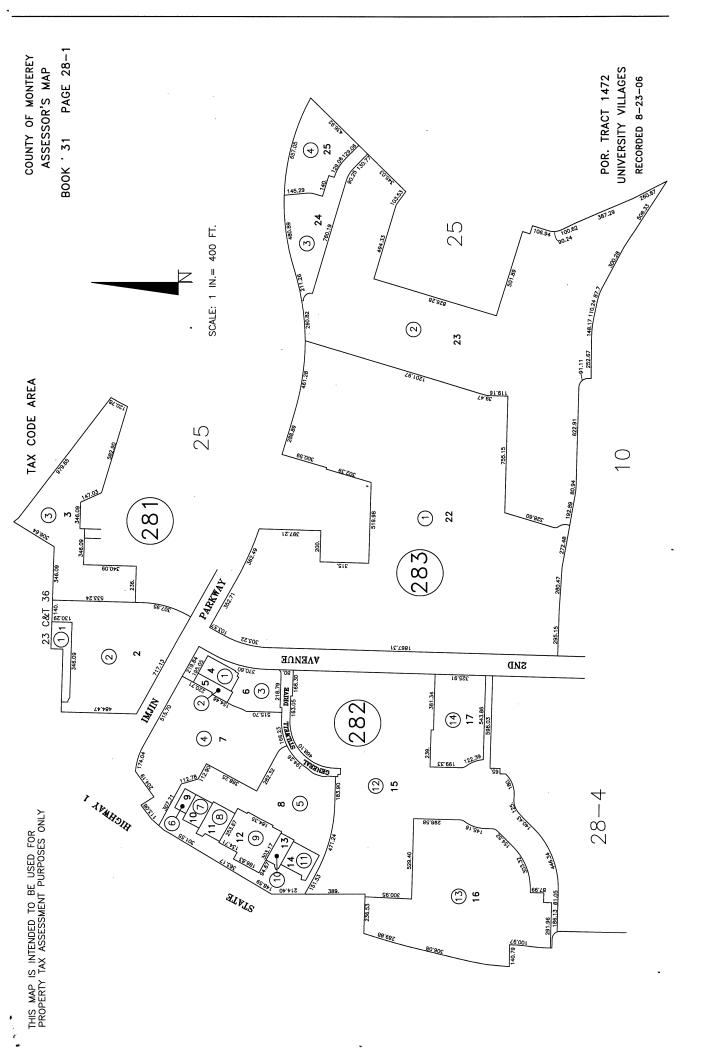
Warning: Information provided via electronic media is not guaranteed against defects including translation and transmission errors.

If the reader is not the intended recipient, you are hereby notified that any dissemination, distribution or copying of this communication is strictly prohibited. If you have received this information in error, please notify the sender immediately.

Warning: Information provided via electronic media is not guaranteed against defects including translation and transmission errors.

If the reader is not the intended recipient, you are hereby notified that any dissemination, distribution or copying of this communication is strictly prohibited. If you have received this information in error, please notify the sender immediately.

APPENDIX D



Transit Oriented Development Site

8th Street and 1st Avenue Fort Ord, CA 93944

Inquiry Number: 2696391.5 February 12, 2010

The EDR Aerial Photo Decade Package



440 Wheelers Farms Road Milford, CT 06461 800.352.0050 www.edrnet.com

EDR Aerial Photo Decade Package

Environmental Data Resources, Inc. (EDR) Aerial Photo Decade Package is a screening tool designed to assist environmental professionals in evaluating potential liability on a target property resulting from past activities. EDRs professional researchers provide digitally reproduced historical aerial photographs, and when available, provide one photo per decade.

When delivered electronically by EDR, the aerial photo images included with this report are for ONE TIME USE ONLY. Further reproduction of these aerial photo images is prohibited without permission from EDR. For more information contact your EDR Account Executive.

Thank you for your business. Please contact EDR at 1-800-352-0050 with any questions or comments.

Disclaimer - Copyright and Trademark Notice

This Report contains certain information obtained from a variety of public and other sources reasonably available to Environmental Data Resources, Inc. It cannot be concluded from this Report that coverage information for the target and surrounding properties does not exist from other sources. NO WARRANTY EXPRESSED OR IMPLIED, IS MADE WHATSOEVER IN CONNECTION WITH THIS REPORT. ENVIRONMENTAL DATA RESOURCES, INC. SPECIFICALLY DISCLAIMS THE MAKING OF ANY SUCH WARRANTIES, INCLUDING WITHOUT LIMITATION, MERCHANTABILITY OR FITNESS FOR A PARTICULAR USE OR PURPOSE. ALL RISK IS ASSUMED BY THE USER. IN NO EVENT SHALL ENVIRONMENTAL DATA RESOURCES, INC. BE LIABLE TO ANYONE, WHETHER ARISING OUT OF ERRORS OR OMISSIONS, NEGLIGENCE, ACCIDENT OR ANY OTHER CAUSE, FOR ANY LOSS OF DAMAGE, INCLUDING, WITHOUT LIMITATION, SPECIAL, INCIDENTAL, CONSEQUENTIAL, OR EXEMPLARY DAMAGES. ANY LIABILITY ON THE PART OF ENVIRONMENTAL DATA RESOURCES, INC. IS STRICTLY LIMITED TO A REFUND OF THE AMOUNT PAID FOR THIS REPORT. Purchaser accepts this Report AS IS. Any analyses, estimates, ratings, environmental risk levels or risk codes provided in this Report are provided for illustrative purposes only, and are not intended to provide, nor should they be interpreted as providing any facts regarding, or prediction or forecast of, any environmental risk for any property. Only a Phase I Environmental Site Assessment performed by an environmental professional can provide information regarding the environmental risk for any property. Additionally, the information provided in this Report is not to be construed as legal advice.

Copyright 2010 by Environmental Data Resources, Inc. All rights reserved. Reproduction in any media or format, in whole or in part, of any report or map of Environmental Data Resources, Inc., or its affiliates, is prohibited without prior written permission.

EDR and its logos (including Sanborn and Sanborn Map) are trademarks of Environmental Data Resources, Inc. or its affiliates. All other trademarks used herein are the property of their respective owners.

Date EDR Searched Historical Sources:

Aerial Photography February 12, 2010

Target Property:

8th Street and 1st Avenue Fort Ord, CA 93944

| <u>Year</u> | Scale | <u>Details</u> | <u>Source</u> |
|-------------|-----------------------------------|-------------------|---------------|
| 1956 | Aerial Photograph. Scale: 1"=555' | Flight Year: 1956 | Aero |
| 1968 | Aerial Photograph. Scale: 1"=500' | Flight Year: 1968 | USGS |
| 1975 | Aerial Photograph. Scale: 1"=533' | Flight Year: 1975 | NASA |
| 1981 | Aerial Photograph. Scale: 1"=690' | Flight Year: 1981 | USGS |
| 1987 | Aerial Photograph. Scale: 1"=666' | Flight Year: 1987 | USGS |
| 1998 | Aerial Photograph. Scale: 1"=666' | Flight Year: 1998 | USGS |
| 2005 | Aerial Photograph. 1" = 604' | Flight Year: 2005 | EDR |















Transit Oriented Development Site

8th Street and 1st Avenue Fort Ord, CA 93944

Inquiry Number: 2696391.4 February 10, 2010

The EDR Historical Topographic Map Report



440 Wheelers Farms Road Milford, CT 06461 800.352.0050 www.edrnet.com

EDR Historical Topographic Map Report

Environmental Data Resources, Inc.s (EDR) Historical Topographic Map Report is designed to assist professionals in evaluating potential liability on a target property resulting from past activities. EDRs Historical Topographic Map Report includes a search of a collection of public and private color historical topographic maps, dating back to the early 1900s.

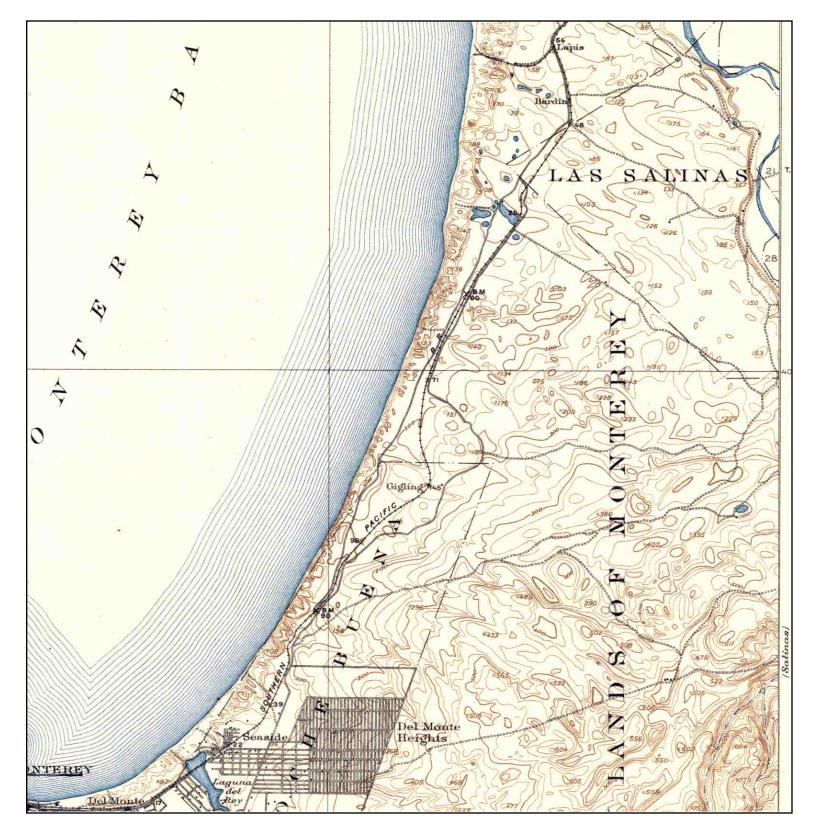
Thank you for your business. Please contact EDR at 1-800-352-0050 with any questions or comments.

Disclaimer - Copyright and Trademark Notice

This Report contains certain information obtained from a variety of public and other sources reasonably available to Environmental Data Resources, Inc. It cannot be concluded from this Report that coverage information for the target and surrounding properties does not exist from other sources. **NO WARRANTY EXPRESSED OR IMPLIED, IS MADE WHATSOEVER IN CONNECTION WITH THIS REPORT. ENVIRONMENTAL DATA RESOURCES, INC. SPECIFICALLY DISCLAIMS THE MAKING OF ANY SUCH WARRANTIES, INCLUDING WITHOUT LIMITATION, MERCHANTABILITY OR FITNESS FOR A PARTICULAR USE OR PURPOSE. ALL RISK IS ASSUMED BY THE USER. IN NO EVENT SHALL ENVIRONMENTAL DATA RESOURCES, INC. BE LIABLE TO ANYONE, WHETHER ARISING OUT OF ERRORS OR OMISSIONS, NEGLIGENCE, ACCIDENT OR ANY OTHER CAUSE, FOR ANY LOSS OF DAMAGE, INCLUDING, WITHOUT LIMITATION, SPECIAL, INCIDENTAL, CONSEQUENTIAL, OR EXEMPLARY DAMAGES. ANY LIABILITY ON THE PART OF ENVIRONMENTAL DATA RESOURCES, INC. IS STRICTLY LIMITED TO A REFUND OF THE AMOUNT PAID FOR THIS REPORT.** Purchaser accepts this Report AS IS. Any analyses, estimates, ratings, environmental risk levels or risk codes provided in this Report are provided for illustrative purposes only, and are not intended to provide, nor should they be interpreted as providing any facts regarding, or prediction or forecast of, any environmental risk for any property. Only a Phase I Environmental Site Assessment performed by an environmental professional can provide information regarding the environmental risk for any property. Additionally, the information provided in this Report is not to be construed as legal advice.

Copyright 2010 by Environmental Data Resources, Inc. All rights reserved. Reproduction in any media or format, in whole or in part, of any report or map of Environmental Data Resources, Inc., or its affiliates, is prohibited without prior written permission.

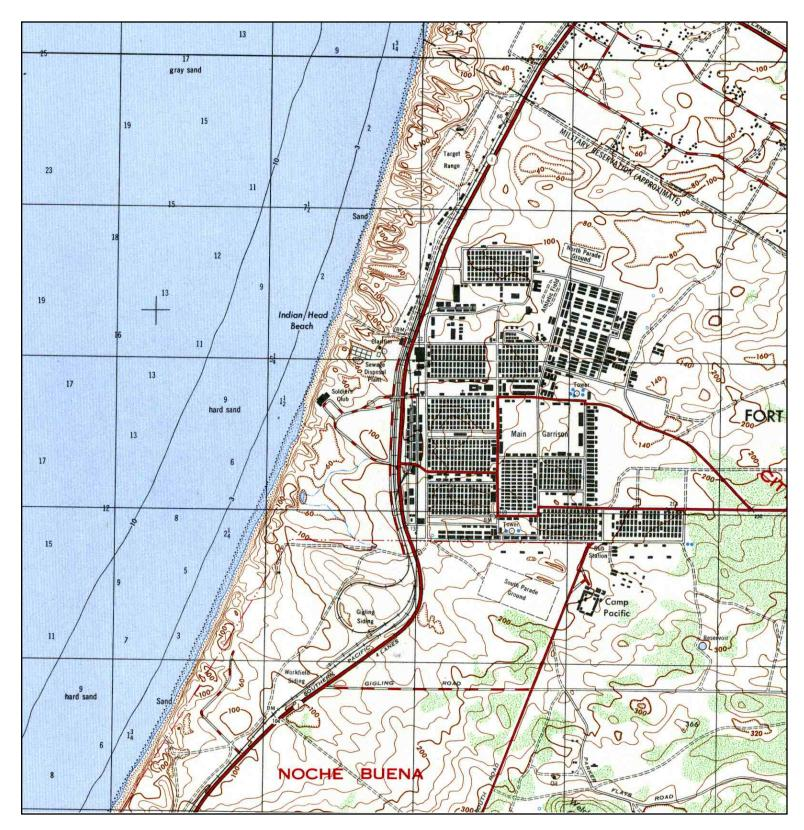
EDR and its logos (including Sanborn and Sanborn Map) are trademarks of Environmental Data Resources, Inc. or its affiliates. All other trademarks used herein are the property of their respective owners.



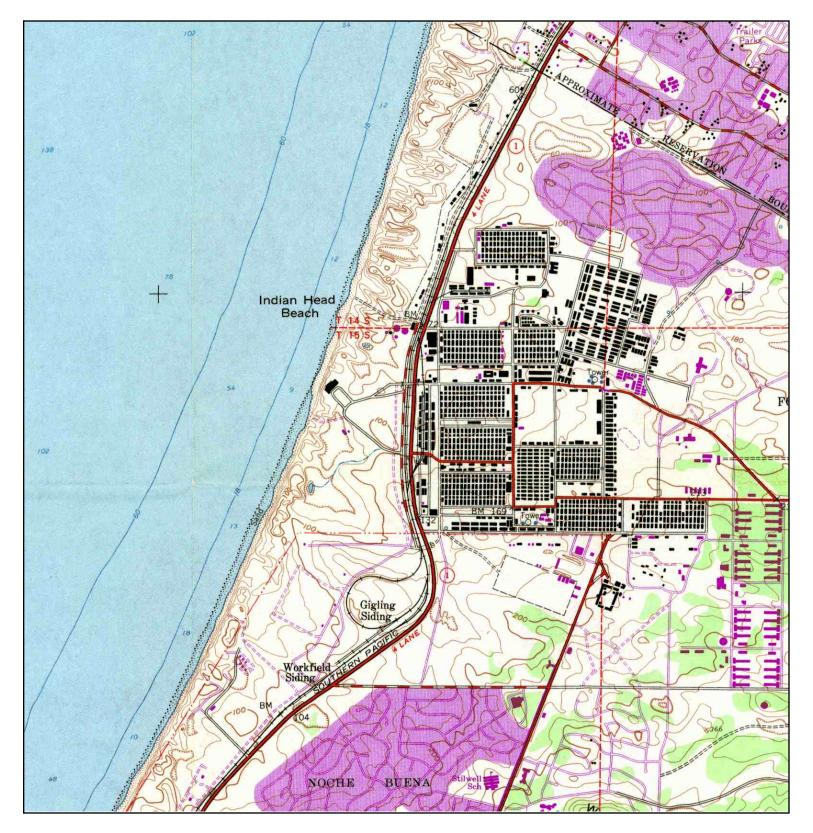
| | TARGET QUAD NAME: MONTEREY MAP YEAR: 1913 SERIES: 15 SCALE: 1:62500 | Sit ADDRESS: 8th Fo | ransit Oriented Development ite th Street and 1st Avenue ort Ord, CA 93944 6.6598 / 121.8157 | CLIENT: CONTACT: INQUIRY#: RESEARCH | Kleinfelder, Inc. Jim Woodard 2696391.4 DATE: 02/10/2010 |
|--|---|---------------------------|--|--|---|
|--|---|---------------------------|--|--|---|



| N TARGET QUAD SITE NAME: Trans NAME: MONTEREY ADDRESS: 8th St MAP YEAR: 1947 ADDRESS: 8th St SERIES: 15 LAT/LONG: 36.65 SCALE: 1:62500 LAT/LONG: 36.65 | CONTACT: Jim Woodard INQUIRY#: 2696391.4 RESEARCH DATE: 02/10/2010 |
|--|--|
|--|--|



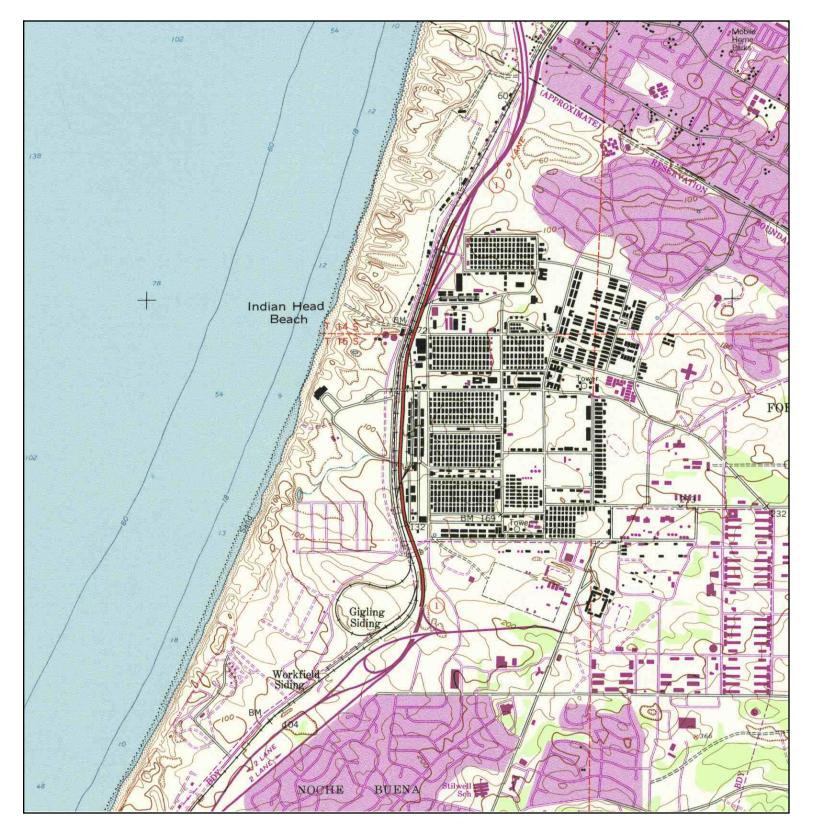
| N TARGET QUAD NAME: SITE NAME: Transit Oriented Development Site CLIEN CONT NAME: MARINA MAP YEAR: 1948 ADDRESS: 8th Street and 1st Avenue Fort Ord, CA 93944 CLIEN CONT SERIES: 7.5 SCALE: 1:25000 LAT/LONG: 36.6598 / 121.8157 RESE | ACT: Jim Woodard |
|--|------------------|
|--|------------------|



| N A | TARGET QUAD NAME: MARINA MAP YEAR: 1968 PHOTOREVISED FROM:1947 | SITE NAME: ADDRESS: | Transit Oriented Development Site 8th Street and 1st Avenue Fort Ord, CA 93944 | CLIENT: CONTACT: INQUIRY#: RESEARCH I | Kleinfelder, Inc. Jim Woodard 2696391.4 DATE: 02/10/2010 |
|-----|---|------------------------|---|--|---|
| I | SERIES: 7.5 SCALE: 1:24000 | LAT/LONG: | 36.6598 / 121.8157 | | |



| z 🔨 | TARGET QUAD NAME: MARINA MAP YEAR: 1974 PHOTOREVISED FROM:1947 SERIES: 7.5 SCALE: 1:24000 | SITE NAME: Transit Oriented Development Site ADDRESS: 8th Street and 1st Avenue Fort Ord, CA 93944 LAT/LONG: 36.6598 / 121.8157 | CLIENT: Kleinfelder, Inc. CONTACT: Jim Woodard INQUIRY#: 2696391.4 RESEARCH DATE: 02/10/2010 |
|-----|--|---|---|
|-----|--|---|---|



| → z | TARGET QUAD NAME: MARINA MAP YEAR: 1983 PHOTOREVISED FROM:1947 SERIES: 7.5 SCALE: 1:24000 | SITE NAME: ADDRESS: LAT/LONG: | Transit Oriented Development Site 8th Street and 1st Avenue Fort Ord, CA 93944 36.6598 / 121.8157 | CLIENT: Kleinfelder, Inc. CONTACT: Jim Woodard INQUIRY#: 2696391.4 RESEARCH DATE: 02/10/2010 |
|------------|--|-------------------------------------|---|---|
| | SCALE: 1:24000 | | | |

Transit Oriented Development Site

8th Street and 1st Avenue Fort Ord, CA 93944

Inquiry Number: 2696391.8 February 09, 2010

The EDR Property Tax Map Report



440 Wheelers Farms Road Milford, CT 06461 800.352.0050 www.edrnet.com

EDR Property Tax Map Report

Environmental Data Resources, Inc.'s EDR Property Tax Map Report is designed to assist environmental professionals in evaluating potential environmental conditions on a target property by understanding property boundaries and other characteristics. The report includes a search of available property tax maps, which include information on boundaries for the target property and neighboring properties, addresses, parcel identification numbers, as well as other data typically used in property location and identification.

NO COVERAGE

Thank you for your business. Please contact EDR at 1-800-352-0050 with any questions or comments.

Disclaimer - Copyright and Trademark Notice

This Report contains certain information obtained from a variety of public and other sources reasonably available to Environmental Data Resources, Inc. It cannot be concluded from this Report that coverage information for the target and surrounding properties does not exist from other sources. NO WARRANTY EXPRESSED OR IMPLIED, IS MADE WHATSOEVER IN CONNECTION WITH THIS REPORT. ENVIRONMENTAL DATA RESOURCES, INC. SPECIFICALLY DISCLAIMS THE MAKING OF ANY SUCH WARRANTIES, INCLUDING WITHOUT LIMITATION, MERCHANTABILITY OR FITNESS FOR A PARTICULAR USE OR PURPOSE. ALL RISK IS ASSUMED BY THE USER. IN NO EVENT SHALL ENVIRONMENTAL DATA RESOURCES, INC. BE LIABLE TO ANYONE, WHETHER ARISING OUT OF ERRORS OR OMISSIONS, NEGLIGENCE, ACCIDENT OR ANY OTHER CAUSE, FOR ANY LOSS OR DAMAGE, INCLUDING, WITHOUT LIMITATION, SPECIAL, INCIDENTAL, CONSEQUENTIAL, OR EXEMPLARY DAMAGES. ANY LIABILITY ON THE PART OF ENVIRONMENTAL DATA RESOURCES, INC. IS STRICTLY LIMITED TO A REFUND OF THE AMOUNT PAID FOR THIS REPORT. Purchaser accepts this Report "AS IS". Any analyses, estimates, ratings, environmental risk levels or risk codes provided in this Report are provided for illustrative purposes only, and are not intended to provide, nor should they be interpreted as providing any facts regarding, or prediction orforecast of, any environmental risk for any property. Only a Phase I Environmental Site Assessment performed by an environmental professional can provide information regarding the environmental risk for any property. Additionally, the information provided in this Report is not to be construed as legal advice.

Copyright 2008 by Environmental Data Resources, Inc. All rights reserved. Reproduction in any media or format, in whole or in part, of any report or map of Environmental Data Resources, Inc. or its affiliates is prohibited without prior written permission.

EDR and its logos (including Sanborn and Sanborn Map) are trademarks of Environmental Data Resources, Inc. or its affiliates. All other trademarks used herein are the property of their respective owners.

Transit Oriented Development Site

8th Street and 1st Avenue Fort Ord, CA 93944

Inquiry Number: 2696391.3 February 09, 2010

Certified Sanborn® Map Report



440 Wheelers Farms Road Milford, CT 06461 800.352.0050 www.edrnet.com

Certified Sanborn® Map Report

| Site Name: | Client Name: | |
|---|---|---|
| Transit Oriented Development 8th Street and 1st Avenue Fort Ord, CA 93944 | Kleinfelder, Inc. 40 Clark Street Salinas, CA 93901 | EDR [®] Environmental Data Resources Inc |
| EDR Inquiry # 2696391.3 | Contact: Jim Woodard | |

The complete Sanborn Library collection has been searched by EDR, and fire insurance maps covering the target property location provided by Kleinfelder, Inc. were identified for the years listed below. The certified Sanborn Library search results in this report can be authenticated by visiting www.edrnet.com/sanborn and entering the certification number. Only Environmental Data Resources Inc. (EDR) is authorized to grant rights for commercial reproduction of maps by Sanborn Library LLC, the copyright holder for the collection.

Certified Sanborn Results:

| Site Name: | Transit Oriented Development Site | | |
|-------------------|-----------------------------------|--|--|
| Address: | 8th Street and 1st Avenue | | |
| City, State, Zip: | Fort Ord, CA 93944 | | |
| Cross Street: | | | |
| P.O. # | 109205 | | |
| Project: | GEO ENV Study TAMC MBL | | |
| Certification # | A9BC-4A82-8522 | | |

UNMAPPED PROPERTY

This report certifies that the complete holdings of the Sanborn Library, LLC collection have been searched based on client supplied target property information, and fire insurance maps covering the target property were not found.



2/09/10

Sanborn® Library search results Certification # A9BC-4A82-8522

The Sanborn Library includes more than 1.2 million Sanborn fire insurance maps, which track historical property usage in approximately 12,000 American cities and towns. Collections searched:

Library of Congress
 University Publications of America
 EDR Private Collection

Limited Permission To Make Copies

Kleinfelder, Inc. (the client) is permitted to make up to THREE photocopies of this Sanborn Map transmittal and each fire insurance map accompanying this report solely for the limited use of its customer. No one other than the client is authorized to make copies. Upon request made directly to an EDR Account Executive, the client may be permitted to make a limited number of additional photocopies. This permission is conditioned upon compliance by the client, its customer and their agents with EDR's copyright policy; a copy of which is available upon request.

Disclaimer - Copyright and Trademark notice

This Report contains certain information obtained from a variety of public and other sources reasonably available to Environmental Data Resources, Inc. It cannot be concluded from this Report that coverage information for the target and surrounding properties does not exist from other sources. NO WARRANTY EXPRESSED OR IMPLIED, IS MADE WHATSOEVER IN CONNECTION WITH THIS REPORT. ENVIRONMENTAL DATA RESOURCES, INC. SPECIFICALLY DISCLAIMS THE MAKING OF ANY SUCH WARRANTIES, INCLUDING WITHOUT LIMITATION, MERCHANTABILITY OR FITNESS FOR A PARTICULAR USE OR PURPOSE. ALL RISK IS ASSUMED BY THE USER. IN NO EVENT SHALL ENVIRONMENTAL DATA RESOURCES, INC. BE LIABLE TO ANYONE, WHETHER ARISING OUT OF ERRORS OR OMISSIONS, NEGLIGENCE, ACCIDENT OR ANY OTHER CAUSE, FOR ANY LOSS OF DAMAGE, INCLUDING, WITHOUT LIMITATION, SPECIAL, INCIDENTAL CONSEQUENTIAL, OR EXEMPLARY DAMAGES. ANY LIABILITY ON THE PART OF ENVIRONMENTAL DATA RESOURCES, INC. IS STRICTLY LIMITED TO A REFUND OF THE AMOUNT PAID FOR THIS REPORT. Purchaser accepts this Report "AS IS". Any analyses, estimates, ratings, environmental risk for any property. Only a Phase I Environmental Site Assessment performed by an environmental professional can provide information regarding the environmental risk for any property. Additionally, the information provided in this Report is not to be construed as legal advice.

Copyright 2010 by Environmental Data Resources, Inc. All rights reserved. Reproduction in any media or format, in whole or in part, of any report or map of Environmental Data Resources, Inc., or its affiliates, is prohibited without prior written permission.

EDR and its logos (including Sanborn and Sanborn Map) are trademarks of Environmental Data Resources, Inc. or its affiliates. All other trademarks used herein are the property of their respective owners.

APPENDIX E

Transit Oriented Development Site

8th Street and 1st Avenue Fort Ord, CA 93933

Inquiry Number: 2696391.2s February 09, 2010

The EDR Radius Map[™] Report with GeoCheck®



440 Wheelers Farms Road Milford, CT 06461 Toll Free: 800.352.0050 www.edrnet.com

TABLE OF CONTENTS

SECTION

PAGE

| Executive Summary | ES1 |
|--|------|
| Overview Map | 2 |
| Detail Map | 3 |
| Map Findings Summary | 4 |
| Map Findings | 7 |
| Orphan Summary | 66 |
| Government Records Searched/Data Currency Tracking | GR-1 |

GEOCHECK ADDENDUM

| Physical Setting Source Addendum | A-1 |
|--|------|
| Physical Setting Source Summary | A-2 |
| Physical Setting SSURGO Soil Map | A-5 |
| Physical Setting Source Map | A-8 |
| Physical Setting Source Map Findings | A-9 |
| Physical Setting Source Records Searched | A-11 |

Thank you for your business. Please contact EDR at 1-800-352-0050 with any questions or comments.

Disclaimer - Copyright and Trademark Notice

This Report contains certain information obtained from a variety of public and other sources reasonably available to Environmental Data Resources, Inc. It cannot be concluded from this Report that coverage information for the target and surrounding properties does not exist from other sources. NO WARRANTY EXPRESSED OR IMPLIED, IS MADE WHATSOEVER IN CONNECTION WITH THIS REPORT. ENVIRONMENTAL DATA RESOURCES, INC. SPECIFICALLY DISCLAIMS THE MAKING OF ANY SUCH WARRANTIES, INCLUDING WITHOUT LIMITATION, MERCHANTABILITY OR FITNESS FOR A PARTICULAR USE OR PURPOSE. ALL RISK IS ASSUMED BY THE USER. IN NO EVENT SHALL ENVIRONMENTAL DATA RESOURCES, INC. BE LIABLE TO ANYONE, WHETHER ARISING OUT OF ERRORS OR OMISSIONS, NEGLIGENCE, ACCIDENT OR ANY OTHER CAUSE, FOR ANY LOSS OF DAMAGE, INCLUDING, WITHOUT LIMITATION, SPECIAL, INCIDENTAL, CONSEQUENTIAL, OR EXEMPLARY DAMAGES. ANY LIABILITY ON THE PART OF ENVIRONMENTAL DATA RESOURCES, INC. IS STRICTLY LIMITED TO A REFUND OF THE AMOUNT PAID FOR THIS REPORT. Purchaser accepts this Report "AS IS". Any analyses, estimates, ratings, environmental risk levels or risk codes provided in this Report are provided for illustrative purposes only, and are not intended to provide, nor should they be interpreted as providing any facts regarding, or prediction or forecast of, any environmental risk for any property. Only a Phase I Environmental St Assessment performed by an environmental professional can provide information regarding the environmental risk for any property. Additionally, the information provided in this Report is not to be construed as legal advice.

Copyright 2010 by Environmental Data Resources, Inc. All rights reserved. Reproduction in any media or format, in whole or in part, of any report or map of Environmental Data Resources, Inc., or its affiliates, is prohibited without prior written permission.

EDR and its logos (including Sanborn and Sanborn Map) are trademarks of Environmental Data Resources, Inc. or its affiliates. All other trademarks used herein are the property of their respective owners.

A search of available environmental records was conducted by Environmental Data Resources, Inc (EDR). The report was designed to assist parties seeking to meet the search requirements of EPA's Standards and Practices for All Appropriate Inquiries (40 CFR Part 312), the ASTM Standard Practice for Environmental Site Assessments (E 1527-05) or custom requirements developed for the evaluation of environmental risk associated with a parcel of real estate.

TARGET PROPERTY INFORMATION

ADDRESS

8TH STREET AND 1ST AVENUE FORT ORD, CA 93933

COORDINATES

| Latitude (North): | 36.659800 - 36° 39' 35.3'' |
|-------------------------------|-----------------------------|
| Longitude (West): | 121.815700 - 121° 48' 56.5" |
| Universal Tranverse Mercator: | Zone 10 |
| UTM X (Meters): | 605846.7 |
| UTM Y (Meters): | 4057584.8 |
| Elevation: | 105 ft. above sea level |

USGS TOPOGRAPHIC MAP ASSOCIATED WITH TARGET PROPERTY

| Target Property Map: | 36121-F7 MARINA, CA |
|-----------------------|---------------------|
| Most Recent Revision: | 1983 |

AERIAL PHOTOGRAPHY IN THIS REPORT

Portions of Photo from: Source:

TARGET PROPERTY SEARCH RESULTS

The target property was not listed in any of the databases searched by EDR.

DATABASES WITH NO MAPPED SITES

No mapped sites were found in EDR's search of available ("reasonably ascertainable ") government records either on the target property or within the search radius around the target property for the following databases:

2006, 2005

USDA

STANDARD ENVIRONMENTAL RECORDS

Federal NPL site list
Proposed NPL_____ Proposed National Priority List Sites

NPL LIENS...... Federal Superfund Liens

Federal Delisted NPL site list

Delisted NPL..... National Priority List Deletions

Federal CERCLIS list

FEDERAL FACILITY_____ Federal Facility Site Information listing

Federal CERCLIS NFRAP site List

CERC-NFRAP...... CERCLIS No Further Remedial Action Planned

Federal RCRA generators list

RCRA-SQG......RCRA - Small Quantity Generators RCRA-CESQG.....RCRA - Conditionally Exempt Small Quantity Generator

Federal ERNS list

ERNS_____ Emergency Response Notification System

State- and tribal - equivalent NPL

RESPONSE..... State Response Sites

State and tribal landfill and/or solid waste disposal site lists

SWF/LF_____ Solid Waste Information System

State and tribal leaking storage tank lists

SLIC...... Statewide SLIC Cases INDIAN LUST...... Leaking Underground Storage Tanks on Indian Land

State and tribal registered storage tank lists

| UST | Active UST Facilities |
|------------|---|
| AST | Aboveground Petroleum Storage Tank Facilities |
| INDIAN UST | . Underground Storage Tanks on Indian Land |
| | Underground Storage Tank Listing |

State and tribal voluntary cleanup sites

ADDITIONAL ENVIRONMENTAL RECORDS

Local Brownfield lists

US BROWNFIELDS_____ A Listing of Brownfields Sites

Local Lists of Landfill / Solid Waste Disposal Sites

ODI_____ Open Dump Inventory

| | . Torres Martinez Reservation Illegal Dump Site Locations |
|------------|---|
| WMUDS/SWAT | . Waste Management Unit Database |
| SWRCY | Recycler Database |
| HAULERS | Registered Waste Tire Haulers Listing |
| INDIAN ODI | . Report on the Status of Open Dumps on Indian Lands |

Local Lists of Hazardous waste / Contaminated Sites

| US CDL | Clandestine Drug Labs |
|----------------|--|
| HIST Cal-Sites | Historical Calsites Database |
| SCH | . School Property Evaluation Program |
| Toxic Pits | Toxic Pits Cleanup Act Sites |
| CDL | Clandestine Drug Labs |
| US HIST CDL | National Clandestine Laboratory Register |

Local Lists of Registered Storage Tanks

| CA FID UST | Facility Inventory Database |
|------------|--|
| HIST UST | Hazardous Substance Storage Container Database |
| SWEEPS UST | . SWEEPS UST Listing |

Local Land Records

| LIENS 2 | _ CERCLA Lien Information |
|---------|-------------------------------------|
| LUCIS | Land Use Control Information System |
| | - Environmental Liens Listing |
| DEED | _ Deed Restriction Listing |

Records of Emergency Release Reports

| HMIRS | Hazardous Materials Information Reporting System |
|-------|--|
| | California Hazardous Material Incident Report System |
| LDS | Land Disposal Sites Listing |
| MCS | Military Cleanup Sites Listing |

Other Ascertainable Records

| RCRA-NonGen | RCRA - Non Generators |
|-------------|--|
| DOT OPS | Incident and Accident Data |
| FUDS | Formerly Used Defense Sites |
| CONSENT | Superfund (CERCLA) Consent Decrees |
| UMTRA | Uranium Mill Tailings Sites |
| MINES | Mines Master Index File |
| TRIS | Toxic Chemical Release Inventory System |
| TSCA | Toxic Substances Control Act |
| FTTS | _ FIFRA/ TSCA Tracking System - FIFRA (Federal Insecticide, Fungicide, & Rodenticide |
| | Act)/TSCA (Toxic Substances Control Act) |
| HIST FTTS | FIFRA/TSCA Tracking System Administrative Case Listing |
| SSTS | . Section 7 Tracking Systems |
| ICIS | Integrated Compliance Information System |
| PADS | PCB Activity Database System |
| MLTS | Material Licensing Tracking System |
| RADINFO | Radiation Information Database |
| FINDS | . Facility Index System/Facility Registry System |
| RAATS | RCRA Administrative Action Tracking System |

| HIST CORTESE Notify 65 DRYCLEANERS WIP HAZNET EMI INDIAN RESERV SCRD DRYCLEANERS PROC MWMP COAL ASH DOE PCB TRANSFORMER HWT | Waste Discharge System NPDES Permits Listing "Cortese" Hazardous Waste & Substances Sites List Hazardous Waste & Substance Site List Proposition 65 Records Cleaner Facilities Well Investigation Program Case List Facility and Manifest Data Emissions Inventory Data Indian Reservations State Coalition for Remediation of Drycleaners Listing Certified Processors Database Medical Waste Management Program Listing Sleam-Electric Plan Operation Data PCB Transformer Registration Database Registered Hazardous Waste Transporter Database |
|---|---|
| HWP | Registered Hazardous Waste Transporter Database EnviroStor Permitted Facilities Listing Coal Combustion Residues Surface Impoundments List |

EDR PROPRIETARY RECORDS

EDR Proprietary Records

Manufactured Gas Plants..... EDR Proprietary Manufactured Gas Plants

SURROUNDING SITES: SEARCH RESULTS

Surrounding sites were identified in the following databases.

Elevations have been determined from the USGS Digital Elevation Model and should be evaluated on a relative (not an absolute) basis. Relative elevation information between sites of close proximity should be field verified. Sites with an elevation equal to or higher than the target property have been differentiated below from sites with an elevation lower than the target property.

Page numbers and map identification numbers refer to the EDR Radius Map report where detailed data on individual sites can be reviewed.

Sites listed in **bold italics** are in multiple databases.

Unmappable (orphan) sites are not considered in the foregoing analysis.

STANDARD ENVIRONMENTAL RECORDS

Federal NPL site list

NPL: Also known as Superfund, the National Priority List database is a subset of CERCLIS and identifies over 1,200 sites for priority cleanup under the Superfund program. The source of this database is the U.S. EPA.

A review of the NPL list, as provided by EDR, and dated 11/01/2009 has revealed that there is 1 NPL site within approximately 1 mile of the target property.

| Equal/Higher Elevation | Address | Direction / Distance | Map ID | Page |
|------------------------|-----------------------|----------------------|--------|------|
| USARMY FORT ORD | DIR ENGR HOUSING AFZW | 0 - 1/8 (0.000 mi.) | 0 | 7 |

Federal CERCLIS list

CERCLIS: The Comprehensive Environmental Response, Compensation and Liability Information System contains data on potentially hazardous waste sites that have been reported to the USEPA by states, municipalities, private companies and private persons, pursuant to Section 103 of the Comprehensive Environmental Response, Compensation and Liability Act (CERCLA). CERCLIS contains sites which are either proposed to or on the National Priorities List (NPL) and sites which are in the screening and assessment phase for possible inclusion on the NPL.

A review of the CERCLIS list, as provided by EDR, and dated 06/30/2009 has revealed that there is 1 CERCLIS site within approximately 0.5 miles of the target property.

| Equal/Higher Elevation | Address | Direction / Distance | Map ID | Page |
|------------------------|-----------------------|----------------------|--------|------|
| USARMY FORT ORD | DIR ENGR HOUSING AFZW | 0 - 1/8 (0.000 mi.) | 0 | 7 |

Federal RCRA CORRACTS facilities list

CORRACTS: CORRACTS is a list of handlers with RCRA Corrective Action Activity. This report shows which nationally-defined corrective action core events have occurred for every handler that has had corrective action activity.

A review of the CORRACTS list, as provided by EDR, and dated 09/15/2009 has revealed that there is 1 CORRACTS site within approximately 1 mile of the target property.

| Equal/Higher Elevation | Address | Direction / Distance | Map ID | Page |
|------------------------|-----------------------|----------------------|--------|------|
| USARMY FORT ORD | DIR ENGR HOUSING AFZW | 0 - 1/8 (0.000 mi.) | 0 | 7 |

Federal RCRA non-CORRACTS TSD facilities list

RCRA-TSDF: RCRAInfo is EPA's comprehensive information system, providing access to data supporting the Resource Conservation and Recovery Act (RCRA) of 1976 and the Hazardous and Solid Waste Amendments (HSWA) of 1984. The database includes selective information on sites which generate, transport, store, treat and/or dispose of hazardous waste as defined by the Resource Conservation and Recovery Act (RCRA). Transporters are individuals or entities that move hazardous waste from the generator offsite to a facility that can recycle, treat, store, or dispose of the waste. TSDFs treat, store, or dispose of the waste.

A review of the RCRA-TSDF list, as provided by EDR, and dated 12/11/2009 has revealed that there is 1 RCRA-TSDF site within approximately 0.5 miles of the target property.

| Equal/Higher Elevation | Address | Direction / Distance | Map ID | Page |
|------------------------|-----------------------|----------------------|--------|------|
| USARMY FORT ORD | DIR ENGR HOUSING AFZW | 0 - 1/8 (0.000 mi.) | 0 | 7 |

Federal RCRA generators list

RCRA-LQG: RCRAInfo is EPA's comprehensive information system, providing access to data supporting the Resource Conservation and Recovery Act (RCRA) of 1976 and the Hazardous and Solid Waste Amendments (HSWA) of 1984. The database includes selective information on sites which generate, transport, store, treat and/or dispose of hazardous waste as defined by the Resource Conservation and Recovery Act (RCRA). Large quantity generators (LQGs) generate over 1,000 kilograms (kg) of hazardous waste, or over 1 kg of acutely hazardous waste per month.

A review of the RCRA-LQG list, as provided by EDR, and dated 12/11/2009 has revealed that there is 1 RCRA-LQG site within approximately 0.25 miles of the target property.

| Equal/Higher Elevation | Address | Direction / Distance | Map ID | Page |
|------------------------|-----------------------|----------------------|--------|------|
| USARMY FORT ORD | DIR ENGR HOUSING AFZW | 0 - 1/8 (0.000 mi.) | 0 | 7 |

Federal institutional controls / engineering controls registries

US ENG CONTROLS: A listing of sites with engineering controls in place.

A review of the US ENG CONTROLS list, as provided by EDR, and dated 10/01/2009 has revealed that there is 1 US ENG CONTROLS site within approximately 0.5 miles of the target property.

| Equal/Higher Elevation | Address | Direction / Distance | Map ID | Page |
|------------------------|-----------------------|----------------------|--------|------|
| USARMY FORT ORD | DIR ENGR HOUSING AFZW | 0 - 1/8 (0.000 mi.) | 0 | 7 |

US INST CONTROL: A listing of sites with institutional controls in place. Institutional controls include administrative measures, such as groundwater use restrictions, construction restrictions, property use restrictions, and post remediation care requirements intended to prevent exposure to contaminants remaining on site. Deed restrictions are generally required as part of the institutional controls.

A review of the US INST CONTROL list, as provided by EDR, and dated 10/01/2009 has revealed that there is 1 US INST CONTROL site within approximately 0.5 miles of the target property.

| Equal/Higher Elevation | Address | Direction / Distance | Map ID | Page |
|------------------------|-----------------------|----------------------|--------|------|
| USARMY FORT ORD | DIR ENGR HOUSING AFZW | 0 - 1/8 (0.000 mi.) | 0 | 7 |

State- and tribal - equivalent CERCLIS

ENVIROSTOR: The Department of Toxic Substances Control's (DTSC's) Site Mitigation and Brownfields Reuse Program's (SMBRP's) EnviroStor database identifes sites that have known contamination or sites for which there may be reasons to investigate further. The database includes the following site types: Federal Superfund sites (National Priorities List (NPL)); State Response, including Military Facilities and State Superfund; Voluntary Cleanup; and School sites. EnviroStor provides similar information to the information that was available in CalSites, and provides additional site information, including, but not limited to, identification of formerly-contaminated properties that have been released for reuse, properties where environmental deed restrictions have been recorded to prevent inappropriate land uses, and risk characterization information that is used to assess potential impacts to public health and the environment at contaminated sites.

A review of the ENVIROSTOR list, as provided by EDR, and dated 11/09/2009 has revealed that there is

1 ENVIROSTOR site within approximately 1 mile of the target property.

| Equal/Higher Elevation | Address | Direction / Distance | Map ID | Page |
|------------------------------------|-------------------------|--------------------------|--------|------|
| FORT ORD - UNIVERSITY VILLAGES | 8TH STREET / 1ST STREET | NE 1/8 - 1/4 (0.137 mi.) | 2 | 63 |
| Status: Inactive - Action Required | | | | |

State and tribal leaking storage tank lists

LUST: The Leaking Underground Storage Tank Incident Reports contain an inventory of reported leaking underground storage tank incidents. The data come from the State Water Resources Control Board Leaking Underground Storage Tank Information System.

A review of the LUST list, as provided by EDR, and dated 12/21/2009 has revealed that there is 1 LUST site within approximately 0.5 miles of the target property.

| Lower Elevation | Address | Direction / Distance | Map ID | Page |
|--------------------------|-------------------|------------------------|--------|------|
| BUILDING 4493.3 & 4493.5 | BLDG 4493 8TH AVE | NW 0 - 1/8 (0.104 mi.) | 1 | 62 |

ADDITIONAL ENVIRONMENTAL RECORDS

Other Ascertainable Records

DOD: Consists of federally owned or administered lands, administered by the Department of Defense, that have any area equal to or greater than 640 acres of the United States, Puerto Rico, and the U.S. Virgin Islands.

A review of the DOD list, as provided by EDR, and dated 12/31/2005 has revealed that there is 1 DOD site within approximately 1 mile of the target property.

| Equal/Higher Elevation | Address | Direction / Distance | Map ID | Page |
|-------------------------------|---------|----------------------|--------|------|
| FORT ORD MILITARY RESERVATION | | 0 - 1/8 (0.000 mi.) | 0 | 7 |

ROD: Record of Decision. ROD documents mandate a permanent remedy at an NPL (Superfund) site containing technical and health information to aid the cleanup.

A review of the ROD list, as provided by EDR, and dated 12/01/2009 has revealed that there is 1 ROD site within approximately 1 mile of the target property.

| Equal/Higher Elevation | Address | Direction / Distance | Map ID | Page |
|------------------------|-----------------------|----------------------|--------|------|
| USARMY FORT ORD | DIR ENGR HOUSING AFZW | 0 - 1/8 (0.000 mi.) | 0 | 7 |

EXECUTIVE SUMMARY

Due to poor or inadequate address information, the following sites were not mapped:

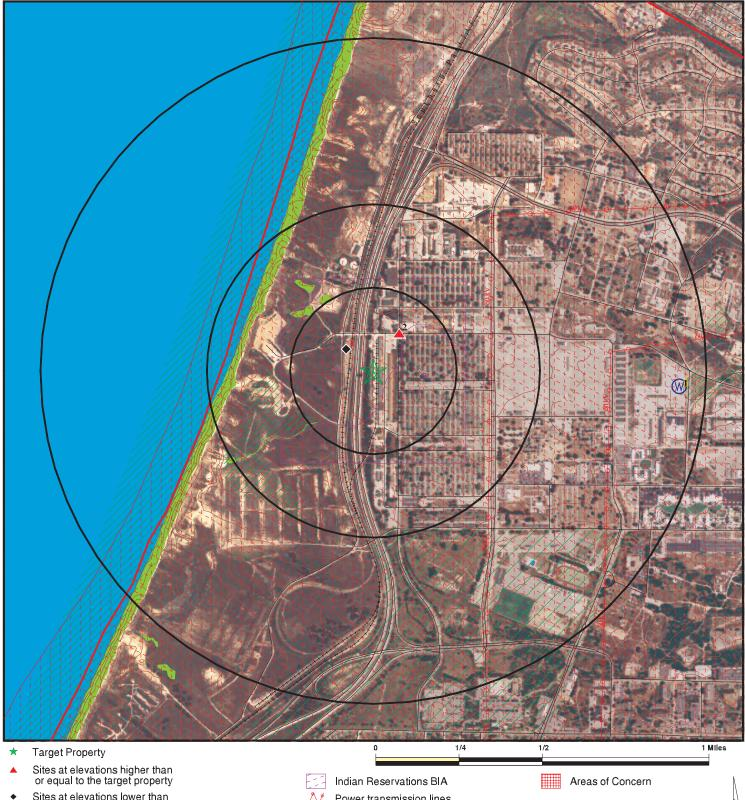
Site Name

HIGHLANDS SA WWTP POINT LOBOS STATE RESERVE BUILDING 4493-4 MARINA DISPOSAL SITE SAND CITY DUMP SITE FORT ORD STATE PARK-MOU WITH DPR MARINA WELL #9 RMC PACIFIC MATERIALS DBO DEVELOPMENT #25 OLSON ELEMENTARY SCHOOL EXPANSION

Database(s)

HIST CORTESE, LUST HIST CORTESE HIST CORTESE, LUST, MCS CA WDS, WMUDS/SWAT, LDS CA WDS, LDS Cortese, ENVIROSTOR CERC-NFRAP LUST HAZNET SCH, ENVIROSTOR

OVERVIEW MAP - 2696391.2s




 Target Property
 Sites at elevations higher than or equal to the target property
 Sites at elevations lower than the target property
 Manufactured Gas Plants
 National Priority List Sites
 Dept. Defense Sites
 Indian Reservations BIA
 Oil & Gas pipelines
 100-year flood zone
 500-year flood zone
 National Wetland Inventory

This report includes Interactive Map Layers to display and/or hide map information. The legend includes only those icons for the default map view.

| SITE NAME: | Transit Oriented Development Site |
|------------|-----------------------------------|
| ADDRESS: | 8th Street and 1st Avenue |
| | Fort Ord CA 93933 |
| LAT/LONG: | 36.6598 / 121.8157 |

CLIENT: Kleinfelder, Inc. CONTACT: Jim Woodard INQUIRY #: 2696391.2s DATE: February 09, 2010 3:31 pm Copyright © 2010 EDR, Inc. © 2010 Tele Atlas Rel. 07/2007.

DETAIL MAP - 2696391.2s



- Target Property ★
- Sites at elevations higher than or equal to the target property
- Sites at elevations lower than the target property
- Manufactured Gas Plants
- Sensitive Receptors 4
- National Priority List Sites
- Dept. Defense Sites



Indian Reservations BIA Oil & Gas pipelines 100-year flood zone 500-year flood zone National Wetland Inventory Areas of Concern

1/8

This report includes Interactive Map Layers to display and/or hide map information. The legend includes only those icons for the default map view.

樹

| SITE NAME: | Transit Oriented Development Site |
|------------|---|
| ADDRESS: | 8th Street and 1st Avenue |
| LAT/LONG: | Fort Ord CA 93933 36.6598 / 121.8157 |

CLIENT: CONTACT: Kleinfelder, Inc. Jim Woodard INQUIRY #: 2696391.2s February 09, 2010 3:31 pm DATE: Copyright © 2010 EDR, Inc. © 2010 Tele Atlas Rel. 07/2007.

MAP FINDINGS SUMMARY

| Database | Target Property | Search Distance (Miles) | < 1/8 | 1/8 - 1/4 | 1/4 - 1/2 | 1/2 - 1 | > 1 | Total Plotted |
|---|--------------------|-------------------------------|--------------|--------------|----------------|----------------|----------------|------------------|
| STANDARD ENVIRONMEN | TAL RECORDS | | | | | | | |
| Federal NPL site list | | | | | | | | |
| NPL Proposed NPL NPL LIENS | | 1.000 1.000 TP | 1 0 NR | 0 0 NR | 0 0 NR | 0 0 NR | NR NR NR | 1 0 0 |
| Federal Delisted NPL si | te list | | | | | | | |
| Delisted NPL | | 1.000 | 0 | 0 | 0 | 0 | NR | 0 |
| Federal CERCLIS list | | | | | | | | |
| CERCLIS FEDERAL FACILITY | | 0.500 1.000 | 1 0 | 0 0 | 0 0 | NR 0 | NR NR | 1 0 |
| Federal CERCLIS NFRA | P site List | | | | | | | |
| CERC-NFRAP | | 0.500 | 0 | 0 | 0 | NR | NR | 0 |
| Federal RCRA CORRAC | TS facilities li | st | | | | | | |
| CORRACTS | | 1.000 | 1 | 0 | 0 | 0 | NR | 1 |
| Federal RCRA non-COR | RACTS TSD fa | acilities list | | | | | | |
| RCRA-TSDF | | 0.500 | 1 | 0 | 0 | NR | NR | 1 |
| Federal RCRA generato | rs list | | | | | | | |
| RCRA-LQG RCRA-SQG RCRA-CESQG | | 0.250 0.250 0.250 | 1 0 0 | 0 0 0 | NR NR NR | NR NR NR | NR NR NR | 1 0 0 |
| Federal institutional con engineering controls re | | | | | | | | |
| US ENG CONTROLS US INST CONTROL | | 0.500 0.500 | 1 1 | 0 0 | 0 0 | NR NR | NR NR | 1 1 |
| Federal ERNS list | | | | | | | | |
| ERNS | | TP | NR | NR | NR | NR | NR | 0 |
| State- and tribal - equiva | alent NPL | | | | | | | |
| RESPONSE | | 1.000 | 0 | 0 | 0 | 0 | NR | 0 |
| State- and tribal - equiva | alent CERCLIS | 5 | | | | | | |
| ENVIROSTOR | | 1.000 | 0 | 1 | 0 | 0 | NR | 1 |
| State and tribal landfill and/or solid waste disposal site lists | | | | | | | | |
| SWF/LF | | 0.500 | 0 | 0 | 0 | NR | NR | 0 |
| State and tribal leaking | storage tank l | ists | | | | | | |
| LUST SLIC | | 0.500 0.500 | 1 0 | 0 0 | 0 0 | NR NR | NR NR | 1 0 |

MAP FINDINGS SUMMARY

| Database | Target Property | Search Distance (Miles) | < 1/8 | 1/8 - 1/4 | 1/4 - 1/2 | 1/2 - 1 | > 1 | Total Plotted |
|--|--------------------|---|--------------------------|--------------------------|--------------------------------|----------------------------------|----------------------------|-----------------------|
| INDIAN LUST | | 0.500 | 0 | 0 | 0 | NR | NR | 0 |
| State and tribal registere | d storage tai | nk lists | | | | | | |
| UST AST INDIAN UST FEMA UST | | 0.250 0.250 0.250 0.250 | 0 0 0 0 | 0 0 0 0 | NR NR NR NR | NR NR NR NR | NR NR NR NR | 0 0 0 0 |
| State and tribal voluntary | y cleanup sit | es | | | | | | |
| INDIAN VCP VCP | | 0.500 0.500 | 0 0 | 0 0 | 0 0 | NR NR | NR NR | 0 0 |
| ADDITIONAL ENVIRONMEN | TAL RECORD | <u>s</u> | | | | | | |
| Local Brownfield lists | | | | | | | | |
| US BROWNFIELDS | | 0.500 | 0 | 0 | 0 | NR | NR | 0 |
| Local Lists of Landfill / S Waste Disposal Sites | Solid | | | | | | | |
| ODI DEBRIS REGION 9 WMUDS/SWAT SWRCY HAULERS INDIAN ODI | | 0.500 0.500 0.500 0.500 TP 0.500 | 0 0 0 NR 0 | 0 0 0 NR 0 | 0 0 0 NR 0 | NR NR NR NR NR NR | NR NR NR NR NR | 0 0 0 0 0 |
| Local Lists of Hazardous Contaminated Sites | s waste / | | | | | | | |
| US CDL HIST Cal-Sites SCH Toxic Pits CDL US HIST CDL | | TP 1.000 0.250 1.000 TP TP | NR 0 0 NR NR | NR 0 0 NR NR | NR 0 NR 0 NR NR | NR 0 NR 0 NR NR | NR NR NR NR NR | 0 0 0 0 0 |
| Local Lists of Registered | d Storage Tai | nks | | | | | | |
| CA FID UST HIST UST SWEEPS UST | | 0.250 0.250 0.250 | 0 0 0 | 0 0 0 | NR NR NR | NR NR NR | NR NR NR | 0 0 0 |
| Local Land Records | | | | | | | | |
| LIENS 2 LUCIS LIENS DEED | | TP 0.500 TP 0.500 | NR 0 NR 0 | NR 0 NR 0 | NR 0 NR 0 | NR NR NR NR | NR NR NR NR | 0 0 0 0 |
| Records of Emergency F | Release Repo | orts | | | | | | |
| HMIRS CHMIRS LDS | | TP TP TP | NR NR NR | NR NR NR | NR NR NR | NR NR NR | NR NR NR | 0 0 0 |

MAP FINDINGS SUMMARY

| Database | Target Property | Search Distance (Miles) | < 1/8 | 1/8 - 1/4 | 1/4 - 1/2 | 1/2 - 1 | > 1 | Total Plotted |
|---|--------------------|--|---|--|---|---|--|------------------|
| MCS | | TP | NR | NR | NR | NR | NR | 0 |
| Other Ascertainable Rec | ords | | | | | | | |
| | | 0.250 TP 1.000 1.000 1.000 0.500 0.250 TP TP TP TP TP TP TP TP TP TP TP TP TP | 0 R 1 0 0 1 0 0 R R R R R R R R R R R R | OROOOORRRRRRRRRRRNNONNOOOONRNOOONRNOOO | NR NR 0 0 0 0 NR RR RR NR NR NR NR 0 0 0 NR NR 0 0 0 NR NR NR NR NR NR NR NR NR 0 NR NR NR 0 0 0 NR NR NR 0 NR NR 0 NR NR 0 NR NR 0 0 0 NR NR NR 0 0 0 NR NR NR 0 0 0 NR NR NR 0 0 0 NR NR NR 0 0 0 NR NR NR 0 0 0 NR NR NR 0 NR NR 0 NR NR 0 NR NR 0 0 0 NR NR NR NR 0 NR NR NR NR 0 NR NR NR 0 NR NR NR NR NR 0 NR | NR NR O O O NR NR NR NR NR NR NR NR NR NR NR NR NR | NR R R R R R R R R R R R R R R R R R R | |
| | | | | | | | | |
| EDR Proprietary Record Manufactured Gas Plants | S | 1.000 | 0 | 0 | 0 | 0 | NR | 0 |

NOTES:

TP = Target Property

NR = Not Requested at this Search Distance

Sites may be listed in more than one database

| Map ID | | | MAP FINDINGS | | |
|------------------------------------|--|--|---|---|--------------------------------|
| Direction Distance Elevation | Site | | | Database(s) | EDR ID Number EPA ID Number |
| DOD Region < 1/8 1 ft. | FORT ORD MILITAR FORT ORD MILITAR | | | DOD | CUSA137370 N/A |
| | DOD: Feature 1: Feature 2: Feature 3: URL: Name 1: Name 2: Name 3: State: DOD Site: Tile name: | Army DOD Not reporte Not reporte Fort Ord M Not reporte Not reporte CA Yes CAMONTE | ed ed ed lilitary Reservation (Closed) ed ed | | |
| NPL Region < 1/8 | USARMY FORT ORE DIR ENGR HOUSIN FORT ORD, CA 939 | G AFZW DE | PD | RCRA-TSDF NPL CERCLIS CORRACTS | 1000393341 CA7210020676 |
| 1 ft. | | | | RCRA-LQG S ENG CONTROLS JS INST CONTROL ROD PADS FINDS | |
| | RCRA-TSDF: Date form receive Facility name: Facility address: EPA ID: Contact: Contact address Contact country Contact telepho Contact telepho Contact enail: EPA Region: Land type: Classification: Description: TSD commence Classification: Description: | : : ne: | y: 02/18/2006 ORD MILITARY COMMUNITY HAZARDOUS WASTE OFFICE BLDG. 4495, JOE LLOYD WAY MONTEREY, CA 93944 CA7210020676 BARBARA L SCHMITT Not reported Not reported (831) 242-7204 BARBARA.SCHMITT@MONTEREY.ARMY.MIL 09 Federal TSDF Handler is engaged in the treatment, storage or dispo waste Not reported Large Quantity Generator Handler: generates 1,000 kg or more of hazardous w calendar month; or generates more than 1 kg of acut during any calendar month; or generates more than 1 residue or contaminated soil, waste or other debris re cleanup of a spill, into or on any land or water, of acu waste during any calendar month; or generates 1 kg hazardous waste during any calendar month, and acc kg of acutely hazardous waste at any time; or generate of any residue or contaminated soil, waste or other define from the cleanup of a spill, into or on any land or water hazardous waste during any calendar month, and acc kg of acutely hazardous waste at any time; or generate of any residue or contaminated soil, waste or other define from the cleanup of a spill, into or on any land or water hazardous waste during any calendar month, and acc | vaste during any tely hazardous waste 100 kg of any esulting from the utely hazardous or less of acutely ecumulates more than ates 100 kg or less lebris resulting rer, of acutely | |

Database(s)

EDR ID Number EPA ID Number

1000393341

USARMY FORT ORD (Continued)

100 kg of that material at any time

| Owner/Operator Summary: Owner/operator name: Owner/operator address: Owner/operator country: Owner/operator telephone: Legal status: Owner/Operator Type: Owner/Op start date: Owner/Op end date: | JEFFREY S. CAIRNS, COL., US Not reported US Not reported Federal Operator 07/09/2003 Not reported |
|---|--|
| Owner/operator name: Owner/operator address: Owner/operator country: Owner/operator telephone: Legal status: Owner/Operator Type: Owner/Op start date: Owner/Op end date: | U.S. ARMY P.O. BOX 5005 MONTEREY, CA 93944 US Not reported Federal Owner 01/11/1917 Not reported |
| Handler Activities Summary: U.S. importer of hazardous wa Mixed waste (haz. and radioa Recycler of hazardous waste: Transporter of hazardous waste Treater, storer or disposer of I Underground injection activity On-site burner exemption: Furnace exemption: Used oil fuel burner: Used oil fuel burner: Used oil fuel burner: Used oil fuel marketer to burn Used oil fuensfer facility: Used oil transfer facility: Used oil transporter: Off-site waste receiver: | ctive): No No ste: No HW: No : No No No No No No No No No No |
| Universal Waste Summary: Waste type: Accumulated waste on-site: Generated waste on-site: | Batteries No No |
| Waste type: Accumulated waste on-site: Generated waste on-site: | Lamps No No |
| Waste type: Accumulated waste on-site: Generated waste on-site: | Pesticides No No |
| Waste type: Accumulated waste on-site: | Thermostats No |

Database(s)

EDR ID Number EPA ID Number

| USARMY FORT ORD (Continued) 100039 | | | | |
|------------------------------------|--|--|--|--|
| Generated waste on-site: | No | | | |
| Historical Generators: | | | | |
| Date form received by agency | :02/18/2004 | | | |
| Facility name: | ORD MILITARY COMMUNITY | | | |
| Classification: | Large Quantity Generator | | | |
| Date form received by agency | :02/04/2002 | | | |
| Facility name: | ORD MILITARY COMMUNITY | | | |
| - | Large Quantity Generator | | | |
| Date form received by agency | :10/12/2000 | | | |
| Facility name: | ORD MILITARY COMMUNITY | | | |
| Site name: | HQ, DLI, POM ANNEX | | | |
| Classification: | Large Quantity Generator | | | |
| Classification. | Large Quantity Generator | | | |
| Date form received by agency | :03/04/1999 | | | |
| Facility name: | ORD MILITARY COMMUNITY | | | |
| Site name: | HQ, DEFENSE LANGUAGE INST., POM ANNEX | | | |
| Classification: | Large Quantity Generator | | | |
| Classification. | | | | |
| Date form received by agency | :09/01/1996 | | | |
| Facility name: | ORD MILITARY COMMUNITY | | | |
| Site name: | USARMY FORT ORD | | | |
| Classification: | Large Quantity Generator | | | |
| Classification. | | | | |
| Date form received by agency | :03/01/1996 | | | |
| Facility name: | ORD MILITARY COMMUNITY | | | |
| Site name: | DEF LANGUAGE INST & PRESIDIO OF MONTEREY | | | |
| Classification: | | | | |
| Classification. | Large Quantity Generator | | | |
| Date form received by agency | :02/29/1992 | | | |
| Facility name: | | | | |
| Site name: | FORT ORD, US ARMY BASE | | | |
| Classification: | Large Quantity Generator | | | |
| Classification. | Large Quantity Generator | | | |
| Date form received by agency | | | | |
| Facility name: | ORD MILITARY COMMUNITY | | | |
| Site name: | FORT ORD, US ARMY | | | |
| Classification: | Large Quantity Generator | | | |
| | | | | |
| Date form received by agency | | | | |
| Facility name: | ORD MILITARY COMMUNITY | | | |
| Site name: | USARMY FORT ORD | | | |
| Classification: | Large Quantity Generator | | | |
| | | | | |
| Hazardous Waste Summary: | | | | |
| Waste code: | 122 | | | |
| Waste name: | 122 | | | |
| Waste code: | 133 | | | |
| Waste name: | 133 | | | |
| | | | | |
| Waste code: | 135 | | | |
| Waste name: | 135 | | | |
| | | | | |

Database(s)

EDR ID Number EPA ID Number

| | 100000041 |
|-------------|--|
| Waste code: | 141 |
| Waste name: | 141 |
| Waste Hame. | |
| Maste este: | 454 |
| Waste code: | 151 |
| Waste name: | 151 |
| | |
| Waste code: | 181 |
| Waste name: | 181 |
| | |
| Waste code: | 221 |
| Waste name: | 221 |
| | |
| Wasta anda: | 202 |
| Waste code: | 223 |
| Waste name: | 223 |
| | |
| Waste code: | 232 |
| Waste name: | 232 |
| | |
| Waste code: | 261 |
| Waste name: | 261 |
| | |
| Waste code: | 281 |
| Waste name: | 281 |
| waste name. | 201 |
| | 004 |
| Waste code: | 291 |
| Waste name: | 291 |
| | |
| Waste code: | 331 |
| Waste name: | 331 |
| | |
| Waste code: | 341 |
| Waste name: | 341 |
| Waste Hame. | |
| Waste code: | 343 |
| | |
| Waste name: | 343 |
| | |
| Waste code: | 352 |
| Waste name: | 352 |
| | |
| Waste code: | 512 |
| Waste name: | 512 |
| | |
| Waste code: | 541 |
| Waste name: | 541 |
| Waste Hame. | |
| Waste code: | 551 |
| | |
| Waste name: | 551 |
| | |
| Waste code: | 611 |
| Waste name: | 611 |
| | |
| Waste code: | 791 |
| Waste name: | 791 |
| | |
| Waste code: | D001 |
| Waste name: | IGNITABLE HAZARDOUS WASTES ARE THOSE WASTES WHICH HAVE A FLASHPOINT OF |
| Trade name. | |
| | LESS THAN 140 DEGREES FAHRENHEIT AS DETERMINED BY A PENSKY-MARTENS |

EDR ID Number Database(s) EPA ID Number

| USARMY FORT ORD (Continue | d) | 1000393341 |
|---|--|---|
| | CLOSED CUP FLASH POINT TESTER. ANOTHER METHOD OF DETER FLASH POINT OF A WASTE IS TO REVIEW THE MATERIAL SAFETY DA WHICH CAN BE OBTAINED FROM THE MANUFACTURER OR DISTRIBL MATERIAL. LACQUER THINNER IS AN EXAMPLE OF A COMMONLY US WHICH WOULD BE CONSIDERED AS IGNITABLE HAZARDOUS WASTE | MINING THE ITA SHEET, JTOR OF THE SED SOLVENT |
| Waste code: Waste name: | D002 A WASTE WHICH HAS A PH OF LESS THAN 2 OR GREATER THAN 12.5 CONSIDERED TO BE A CORROSIVE HAZARDOUS WASTE. SODIUM H CAUSTIC SOLUTION WITH A HIGH PH, IS OFTEN USED BY INDUSTRIE OR DEGREASE PARTS. HYDROCHLORIC ACID, A SOLUTION WITH A L USED BY MANY INDUSTRIES TO CLEAN METAL PARTS PRIOR TO PAI THESE CAUSTIC OR ACID SOLUTIONS BECOME CONTAMINATED AND DISPOSED, THE WASTE WOULD BE A CORROSIVE HAZARDOUS WAS | YDROXIDE, A ES TO CLEAN LOW PH, IS INTING. WHEN D MUST BE |
| Waste code: Waste name: | D003 A MATERIAL IS CONSIDERED TO BE A REACTIVE HAZARDOUS WAST NORMALLY UNSTABLE, REACTS VIOLENTLY WITH WATER, GENERAT WHEN EXPOSED TO WATER OR CORROSIVE MATERIALS, OR IF IT IS DETONATION OR EXPLOSION WHEN EXPOSED TO HEAT OR A FLAMI OF SUCH WASTE WOULD BY WASTE GUNPOWDER. | ES TOXIC GASES CAPABLE OF |
| Waste code: | | |
| Waste name: | ARSENIC | |
| Waste code: Waste name: | D006 CADMIUM | |
| Waste code: Waste name: | D007 CHROMIUM | |
| Waste code: Waste name: | D008 LEAD | |
| Waste code: Waste name: | D009 MERCURY | |
| Waste code: Waste name: | D011 SILVER | |
| Waste code: Waste name: | D018 BENZENE | |
| Waste code: Waste name: | D039 TETRACHLOROETHYLENE | |
| Corrective Action Summary: Event date: Event: | 04/01/1986 CA049PA | |
| Event date: Event: | 04/01/1986 CA029SF | |
| Event date: Event: | 06/01/1987 CA049SI | |
| Event date: | 01/01/1988 | |

EDR ID Number Database(s) EPA ID Number

| USARMY FORT ORD (Continued | d) | 1000393341 |
|----------------------------|--|------------|
| Event: | Stabilization Measures Implemented, Groundwater extraction and treatment (e.g., to achieve groundwater containment, to achieve MCL). | |
| Event date: Event: | 12/01/1988 Stabilization Construction Completed | |
| Event date: Event: | 07/23/1990 RFI Imposition | |
| Event date: Event: | 07/23/1990 CMS Imposition | |
| Event date: Event: | 12/01/1991 CMS Workplan Approved | |
| Event date: Event: | 12/01/1991 RFI Workplan Approved | |
| Event date: Event: | 01/17/1995 CA Prioritization, Facility or area was assigned a high corrective action priority. | |
| Event date: Event: | 01/01/1996 CA Responsibility Referred To A Non-RCRA Federal Authority, Corrective Action at the facility or area referred to CERCLA. |) |
| Event date: Event: | 08/08/1996 RFA Completed, Assessment was an RFA. | |
| Event date: Event: | 01/13/1997 CMS Approved | |
| Event date: Event: | 01/13/1997 Date For Remedy Selection (CM Imposed) | |
| Event date: Event: | 01/13/1997 RFI Approved | |
| Event date: Event: | 04/08/1998 Igration of Contaminated Groundwater under Control, Unacceptable migration of contaminated groundwater is observed or expected. | |
| Event date: Event: | 04/08/1998 CA Responsibility Referred To A Non-RCRA Federal Authority | |
| Event date: Event: | 04/08/1998 Stabilization Measures Evaluation, This facility is not amenable to stabilization activity at the present time for reasons other than 1- it appears to be technically infeasible or inappropriate (NF) or 2- there is a lack of technical information (IN). Reasons for this conclusion may be the status of closure at the facility, the degree of risk, timing considerations, the status of corrective action work at the facility, or other administrative considerations. | |
| Event date: Event: | 04/08/1998 Current Human Exposures under Control, Current human exposures are I under control. | NOT |

EDR ID Number Database(s) **EPA ID Number**

USARMY FORT ORD (Continued) 1000393341 Event date: 05/22/2000 Event: Igration of Contaminated Groundwater under Control, Unacceptable migration of contaminated groundwater is observed or expected. Event date: 05/22/2000 Current Human Exposures under Control, Current human exposures are NOT Event: under control. Facility Has Received Notices of Violations: Regulation violated: F - 262.50-60 Area of violation: Generators - General Date violation determined: 12/02/1997 Date achieved compliance: 12/02/1997 Violation lead agency: State WRITTEN INFORMAL Enforcement action: Enforcement action date: 12/02/1997 Enf. disposition status: Not reported Enf. disp. status date: Not reported Enforcement lead agency: State Proposed penalty amount: Not reported Final penalty amount: Not reported Paid penalty amount: Not reported Regulation violated: FR - 262.50-60 Generators - General Area of violation: Date violation determined: 04/13/1995 05/11/1995 Date achieved compliance: Violation lead agency: State WRITTEN INFORMAL Enforcement action: Enforcement action date: 04/13/1995 Enf. disposition status: Not reported Enf. disp. status date: Not reported Enforcement lead agency: State Proposed penalty amount: Not reported Final penalty amount: Not reported Paid penalty amount: Not reported Regulation violated: FR - 264.110-120.G Area of violation: TSD - Closure/Post-Closure 04/13/1995 Date violation determined: Date achieved compliance: 05/11/1995 Violation lead agency: State Enforcement action: WRITTEN INFORMAL Enforcement action date: 04/13/1995 Enf. disposition status: Not reported Enf. disp. status date: Not reported Enforcement lead agency: State Proposed penalty amount: Not reported Final penalty amount: Not reported Paid penalty amount: Not reported Regulation violated: FR - 268.7 LDR - General Area of violation: 04/13/1995 Date violation determined: Date achieved compliance: 05/11/1995 Violation lead agency: State WRITTEN INFORMAL Enforcement action:

Database(s)

EDR ID Number EPA ID Number

USARMY FORT ORD (Continued)

| Enforcement action date: Enf. disposition status: Enf. disp. status date: Enforcement lead agency: Proposed penalty amount: Final penalty amount: Paid penalty amount: | 04/13/1995 Not reported Not reported State Not reported Not reported Not reported |
|--|--|
| Regulation violated: Area of violation: Date violation determined: Date achieved compliance: Violation lead agency: Enforcement action: Enforcement action date: Enf. disposition status: Enf. disp. status date: Enforcement lead agency: Proposed penalty amount: Final penalty amount: Paid penalty amount: | FR - 262.10-12.A Generators - General 04/13/1995 05/11/1995 State WRITTEN INFORMAL 04/13/1995 Not reported Not reported State Not reported Not reported Not reported Not reported Not reported Not reported |
| Regulation violated: Area of violation: Date violation determined: Date achieved compliance: Violation lead agency: Enforcement action: Enforcement action date: Enf. disposition status: Enf. disp. status date: Enforcement lead agency: Proposed penalty amount: Final penalty amount: Paid penalty amount: | FR - 268.7 LDR - General 08/05/1993 09/21/1993 State WRITTEN INFORMAL 08/05/1993 Not reported Not reported State Not reported Not reported Not reported Not reported Not reported Not reported |
| Regulation violated: Area of violation: Date violation determined: Date achieved compliance: Violation lead agency: Enforcement action: Enforcement action date: Enf. disposition status: Enf. disp. status date: Enforcement lead agency: Proposed penalty amount: Final penalty amount: Paid penalty amount: | FR - 262.50-60 Generators - General 06/25/1993 09/21/1993 State WRITTEN INFORMAL 08/05/1993 Not reported Not reported State Not reported Not reported Not reported Not reported Not reported Not reported |
| Regulation violated: Area of violation: Date violation determined: Date achieved compliance: Violation lead agency: Enforcement action: Enforcement action date: | FR - 262.30-34.C Generators - General 06/25/1993 09/21/1993 State WRITTEN INFORMAL 08/05/1993 |

Database(s)

EDR ID Number EPA ID Number

USARMY FORT ORD (Continued)

| Enf. disposition status: Enf. disp. status date: Enforcement lead agency: Proposed penalty amount: Final penalty amount: Paid penalty amount: | Not reported Not reported State Not reported Not reported Not reported |
|--|--|
| Regulation violated: Area of violation: Date violation determined: Date achieved compliance: Violation lead agency: Enforcement action: Enforcement action date: Enf. disposition status: Enf. disp. status date: Enforcement lead agency: Proposed penalty amount: Final penalty amount: Paid penalty amount: | FR - 270 TSD - General 04/01/1992 06/24/1992 State WRITTEN INFORMAL 04/10/1992 Not reported Not reported State Not reported Not reported Not reported Not reported Not reported |
| Regulation violated: Area of violation: Date violation determined: Date achieved compliance: Violation lead agency: Enforcement action: Enforcement action date: Enf. disposition status: Enf. disp. status date: Enforcement lead agency: Proposed penalty amount: Final penalty amount: Paid penalty amount: | FR - 264.190-201.J TSD - General 04/01/1992 06/24/1993 State REFERRAL TO ATTORNEY GENERAL 07/30/1992 Not reported Not reported State Not reported Not reported Not reported Not reported Not reported Not reported |
| Regulation violated: Area of violation: Date violation determined: Date achieved compliance: Violation lead agency: Enforcement action: Enforcement action date: Enf. disposition status: Enf. disp. status date: Enforcement lead agency: Proposed penalty amount: Final penalty amount: Paid penalty amount: | FR - 262.50-60 Generators - General 04/01/1992 09/21/1993 State REFERRAL TO ATTORNEY GENERAL 07/30/1992 Not reported Not reported State Not reported Not reported Not reported Not reported Not reported Not reported |
| Regulation violated: Area of violation: Date violation determined: Date achieved compliance: Violation lead agency: Enforcement action: Enforcement action date: Enf. disposition status: | FR - 262.30-34.C Generators - General 04/01/1992 06/24/1992 State REFERRAL TO ATTORNEY GENERAL 07/30/1992 Not reported |

Map ID Direction Distance Elevation Site MAP FINDINGS

Database(s)

EDR ID Number EPA ID Number

USARMY FORT ORD (Continued)

| Enf. disp. status date: Enforcement lead agency: Proposed penalty amount: Final penalty amount: Paid penalty amount: | Not reported State Not reported Not reported Not reported |
|--|---|
| Regulation violated: Area of violation: Date violation determined: Date achieved compliance: Violation lead agency: Enforcement action: Enforcement action date: Enf. disposition status: Enf. disp. status date: Enforcement lead agency: Proposed penalty amount: Final penalty amount: Paid penalty amount: | FR - 264.10-18.B TSD - General 04/01/1992 06/24/1993 State WRITTEN INFORMAL 04/10/1992 Not reported Not reported State Not reported Not reported Not reported Not reported Not reported Not reported |
| Regulation violated: Area of violation: Date violation determined: Date achieved compliance: Violation lead agency: Enforcement action: Enforcement action date: Enf. disposition status: Enf. disp. status date: Enforcement lead agency: Proposed penalty amount: Final penalty amount: Paid penalty amount: | FR - 264.30-37.C TSD - General 04/01/1992 06/24/1992 State REFERRAL TO ATTORNEY GENERAL 07/30/1992 Not reported Not reported State Not reported Not reported Not reported Not reported Not reported Not reported |
| Regulation violated: Area of violation: Date violation determined: Date achieved compliance: Violation lead agency: Enforcement action: Enforcement action date: Enf. disposition status: Enf. disp. status date: Enforcement lead agency: Proposed penalty amount: Final penalty amount: Paid penalty amount: | FR - 270 TSD - General 04/01/1992 06/24/1992 State REFERRAL TO ATTORNEY GENERAL 07/30/1992 Not reported Not reported State Not reported Not reported Not reported Not reported Not reported Not reported |
| Regulation violated: Area of violation: Date violation determined: Date achieved compliance: Violation lead agency: Enforcement action: Enforcement action date: Enf. disposition status: Enf. disp. status date: | FR - 262.50-60 Generators - General 04/01/1992 09/21/1993 State WRITTEN INFORMAL 04/10/1992 Not reported Not reported |

Database(s)

EDR ID Number EPA ID Number

USARMY FORT ORD (Continued)

| Enforcement lead agency: Proposed penalty amount: Final penalty amount: Paid penalty amount: | State Not reported Not reported Not reported |
|--|---|
| Regulation violated: Area of violation: Date violation determined: Date achieved compliance: Violation lead agency: Enforcement action: Enforcement action date: Enf. disposition status: Enf. disp. status date: Enforcement lead agency: Proposed penalty amount: Final penalty amount: Paid penalty amount: | FR - 264.30-37.C TSD - General 04/01/1992 06/24/1992 State WRITTEN INFORMAL 04/10/1992 Not reported Not reported State Not reported Not reported Not reported Not reported Not reported |
| Regulation violated: Area of violation: Date violation determined: Date achieved compliance: Violation lead agency: Enforcement action: Enforcement action date: Enf. disposition status: Enf. disp. status date: Enforcement lead agency: Proposed penalty amount: Final penalty amount: Paid penalty amount: | FR - 264.10-18.B TSD - General 04/01/1992 06/24/1993 State REFERRAL TO ATTORNEY GENERAL 07/30/1992 Not reported Not reported State Not reported Not reported Not reported Not reported Not reported Not reported |
| Regulation violated: Area of violation: Date violation determined: Date achieved compliance: Violation lead agency: Enforcement action: Enforcement action date: Enf. disposition status: Enf. disp. status date: Enforcement lead agency: Proposed penalty amount: Final penalty amount: Paid penalty amount: | FR - 262.30-34.C Generators - General 04/01/1992 06/24/1992 State WRITTEN INFORMAL 04/10/1992 Not reported Not reported State Not reported Not reported Not reported Not reported Not reported Not reported |
| Regulation violated: Area of violation: Date violation determined: Date achieved compliance: Violation lead agency: Enforcement action: Enforcement action date: Enf. disposition status: Enf. disp. status date: Enforcement lead agency: | FR - 270 TSD - General 03/19/1991 02/04/1992 EPA WRITTEN INFORMAL 06/21/1991 Not reported Not reported EPA |

Database(s)

EDR ID Number EPA ID Number

USARMY FORT ORD (Continued)

| Proposed penalty amount: Final penalty amount: Paid penalty amount: | Not reported Not reported Not reported |
|--|---|
| Regulation violated: Area of violation: Date violation determined: Date achieved compliance: Violation lead agency: Enforcement action: Enforcement action date: Enf. disposition status: Enf. disp. status date: Enforcement lead agency: Proposed penalty amount: Final penalty amount: Paid penalty amount: | FR - 270 TSD - General 04/11/1989 12/19/1989 EPA WRITTEN INFORMAL 06/09/1989 Not reported Not reported EPA Not reported Not reported Not reported Not reported Not reported Not reported |
| Regulation violated: Area of violation: Date violation determined: Date achieved compliance: Violation lead agency: Enforcement action: Enforcement action date: Enf. disposition status: Enf. disp. status date: Enforcement lead agency: Proposed penalty amount: Final penalty amount: Paid penalty amount: | FR - 270 TSD - General 04/11/1989 12/19/1989 EPA EPA TO STATE ADMINISTRATIVE REFERRAL 06/09/1989 Not reported Not reported EPA Not reported Not reported Not reported Not reported Not reported Not reported |
| Regulation violated: Area of violation: Date violation determined: Date achieved compliance: Violation lead agency: Enforcement action: Enforcement action date: Enf. disposition status: Enf. disp. status date: Enforcement lead agency: Proposed penalty amount: Final penalty amount: Paid penalty amount: | FR - 270 TSD - General 01/05/1988 04/11/1989 EPA EPA TO STATE ADMINISTRATIVE REFERRAL 03/18/1988 Not reported Not reported EPA Not reported Not reported Not reported Not reported Not reported Not reported |
| Regulation violated: Area of violation: Date violation determined: Date achieved compliance: Violation lead agency: Enforcement action: Enforcement action date: Enf. disposition status: Enf. disp. status date: Enforcement lead agency: Proposed penalty amount: | FR - 270 TSD - General 01/05/1988 04/11/1989 EPA REFERRAL TO ATTORNEY GENERAL 06/06/1988 Not reported Not reported State Not reported |

Database(s)

EDR ID Number EPA ID Number

USARMY FORT ORD (Continued)

| Final penalty amount: Paid penalty amount: | Not reported Not reported |
|--|---|
| Regulation violated: Area of violation: Date violation determined: Date achieved compliance: Violation lead agency: Enforcement action: Enforcement action date: Enf. disposition status: Enf. disp. status date: Enforcement lead agency: Proposed penalty amount: Final penalty amount: Paid penalty amount: | FR - 270 TSD - General 04/20/1987 12/19/1989 State REFERRAL TO ATTORNEY GENERAL 06/06/1988 Not reported Not reported State Not reported Not reported Not reported Not reported Not reported |
| Regulation violated: Area of violation: Date violation determined: Date achieved compliance: Violation lead agency: Enforcement action: Enforcement action date: Enf. disposition status: Enf. disp. status date: Enforcement lead agency: Proposed penalty amount: Final penalty amount: Paid penalty amount: | FR - 270 TSD - General 04/20/1987 12/19/1989 State WRITTEN INFORMAL 10/22/1987 Not reported Not reported State Not reported Not reported Not reported Not reported Not reported |
| Regulation violated: Area of violation: Date violation determined: Date achieved compliance: Violation lead agency: Enforcement action: Enforcement action date: Enf. disposition status: Enf. disp. status date: Enforcement lead agency: Proposed penalty amount: Final penalty amount: Paid penalty amount: | FR - 270 TSD - General 04/20/1987 12/19/1989 State FINAL 3008(A) COMPLIANCE ORDER 03/08/1990 Not reported Not reported State Not reported Not reported Not reported Not reported Not reported Not reported |
| Regulation violated: Area of violation: Date violation determined: Date achieved compliance: Violation lead agency: Enforcement action: Enforcement action date: Enf. disposition status: Enf. disp. status date: Enforcement lead agency: Proposed penalty amount: Final penalty amount: | FR - 268 ALL LDR - General 04/07/1987 04/20/1987 EPA Not reported Not reported Not reported Not reported Not reported Not reported Not reported Not reported Not reported Not reported |

Database(s)

EDR ID Number EPA ID Number

USARMY FORT ORD (Continued)

| SARINIT FORT ORD (Continued) |) |
|--|---|
| Paid penalty amount: | Not reported |
| Regulation violated: Area of violation: Date violation determined: Date achieved compliance: Violation lead agency: Enforcement action: Enforcement action date: Enf. disposition status: Enf. disp. status date: Enforcement lead agency: Proposed penalty amount: Final penalty amount: Paid penalty amount: | FR - 270 TSD - General 04/07/1987 04/20/1987 EPA REFERRAL TO ATTORNEY GENERAL 06/06/1988 Not reported Not reported State Not reported Not reported Not reported Not reported Not reported |
| Regulation violated: Area of violation: Date violation determined: Date achieved compliance: Violation lead agency: Enforcement action: Enforcement action date: Enf. disposition status: Enf. disp. status date: Enforcement lead agency: Proposed penalty amount: Final penalty amount: Paid penalty amount: | FR - 270 TSD - General 04/07/1987 04/20/1987 EPA EPA TO STATE ADMINISTRATIVE REFERRAL 09/30/1987 Not reported Not reported EPA Not reported Not reported Not reported Not reported Not reported |
| Regulation violated: Area of violation: Date violation determined: Date achieved compliance: Violation lead agency: Enforcement action date: Enf. disposition status: Enf. disp. status date: Enforcement lead agency: Proposed penalty amount: Final penalty amount: Paid penalty amount: | FR - 268.7 LDR - General 04/07/1987 04/20/1987 EPA Not reported Not reported Not reported Not reported Not reported Not reported Not reported Not reported Not reported Not reported |
| Evaluation Action Summary: Evaluation date: Evaluation: Area of violation: Date achieved compliance: Evaluation lead agency: | 12/02/1997 COMPLIANCE EVALUATION INSPECTION ON-SITE Generators - General 12/02/1997 State |
| Evaluation date: Evaluation: Area of violation: Date achieved compliance: Evaluation lead agency: | 01/22/1997 COMPLIANCE EVALUATION INSPECTION ON-SITE Not reported Not reported State |

Database(s)

EDR ID Number EPA ID Number

1000393341

USARMY FORT ORD (Continued)

| | l) |
|---------------------------|--|
| Evaluation date: | 05/23/1996 |
| Evaluation: | COMPLIANCE EVALUATION INSPECTION ON-SITE |
| Area of violation: | Not reported |
| Date achieved compliance: | Not reported |
| Evaluation lead agency: | State |
| Evaluation date: | 09/27/1995 |
| Evaluation: | FOCUSED COMPLIANCE INSPECTION |
| Area of violation: | Not reported |
| Date achieved compliance: | Not reported |
| Evaluation lead agency: | State |
| Evaluation date: | 04/11/1995 |
| Evaluation: | COMPLIANCE EVALUATION INSPECTION ON-SITE |
| Area of violation: | TSD - Closure/Post-Closure |
| Date achieved compliance: | 05/11/1995 |
| Evaluation lead agency: | State |
| Evaluation date: | 04/11/1995 |
| Evaluation: | COMPLIANCE EVALUATION INSPECTION ON-SITE |
| Area of violation: | Generators - General |
| Date achieved compliance: | 05/11/1995 |
| Evaluation lead agency: | State |
| Evaluation date: | 04/11/1995 |
| Evaluation: | COMPLIANCE EVALUATION INSPECTION ON-SITE |
| Area of violation: | LDR - General |
| Date achieved compliance: | 05/11/1995 |
| Evaluation lead agency: | State |
| Evaluation date: | 06/22/1993 |
| Evaluation: | COMPLIANCE EVALUATION INSPECTION ON-SITE |
| Area of violation: | LDR - General |
| Date achieved compliance: | 09/21/1993 |
| Evaluation lead agency: | State |
| Evaluation date: | 06/22/1993 |
| Evaluation: | COMPLIANCE EVALUATION INSPECTION ON-SITE |
| Area of violation: | Generators - General |
| Date achieved compliance: | 09/21/1993 |
| Evaluation lead agency: | State |
| Evaluation date: | 02/04/1992 |
| Evaluation: | COMPLIANCE EVALUATION INSPECTION ON-SITE |
| Area of violation: | TSD - General |
| Date achieved compliance: | 06/24/1993 |
| Evaluation lead agency: | State |
| Evaluation date: | 02/04/1992 |
| Evaluation: | COMPLIANCE EVALUATION INSPECTION ON-SITE |
| Area of violation: | Generators - General |
| Date achieved compliance: | 09/21/1993 |
| Evaluation lead agency: | State |
| Evaluation date: | 02/04/1992 |
| Evaluation: | COMPLIANCE EVALUATION INSPECTION ON-SITE |
| Area of violation: | Generators - General |

Database(s)

EDR ID Number EPA ID Number

USARMY FORT ORD (Continued)

| | indea) |
|---|--------------------------------------|
| Date achieved compliar Evaluation lead agency | |
| Evaluation date: Evaluation: Area of violation: Date achieved compliar Evaluation lead agency | |
| Evaluation date: Evaluation: Area of violation: Date achieved compliar Evaluation lead agency | |
| Evaluation date: Evaluation: Area of violation: Date achieved compliar Evaluation lead agency | |
| Evaluation date: Evaluation: Area of violation: Date achieved compliar Evaluation lead agency | |
| Evaluation date: Evaluation: Area of violation: Date achieved compliar Evaluation lead agency | |
| Evaluation date: Evaluation: Area of violation: Date achieved compliar Evaluation lead agency | |
| Evaluation date: Evaluation: Area of violation: Date achieved compliar Evaluation lead agency | |
| Evaluation date: Evaluation: Area of violation: Date achieved compliar Evaluation lead agency | |
| NPL: EPA ID: EPA Region: Federal: Final Date: | CA7210020676 09 Y 2/21/1990 |

Database(s)

EDR ID Number **EPA ID Number**

USARMY FORT ORD (Continued)

Category Details: NPL Status:

Pathway:

Depth To Aquifer-> 50 And <= 100 Feet Category Description: Category Value: 80 Currently on the Final NPL NPL Status: Category Description: Distance To Nearest Population-> 0 And <= 1/4 Mile Category Value: 10 Site Details: FORT ORD Site Name: Site Status: Final Site Zip: 93933 Site City: MARINA Site State: CA Federal Site: Yes MONTEREY Site County: EPA Region: 09 Date Proposed: 07/14/89 Date Deleted: Not reported Date Finalized: 02/21/90 Substance Details: NPL Status: Currently on the Final NPL Substance ID: Not reported Substance: Not reported CAS #: Not reported Pathway: Not reported Not reported Scoring: NPL Status: Currently on the Final NPL Substance ID: U210 TETRACHLOROETHENE Substance: CAS #: 127-18-4 **GROUND WATER PATHWAY** Pathway: Scoring: 2 NPL Status: Currently on the Final NPL Substance ID: U211 Substance: CARBON TETRACHLORIDE CAS #: 56-23-5 Pathway: **GROUND WATER PATHWAY** Scoring: 4 NPL Status: Currently on the Final NPL Substance ID: U226 TRICHLOROETHANE, 1,1,1-Substance: CAS #: 71-55-6 **GROUND WATER PATHWAY** Pathway: Scoring: 2 NPL Status: Currently on the Final NPL Substance ID: U228 Substance: TRICHLOROETHYLENE (TCE) CAS #: 79-01-6 GROUND WATER PATHWAY

Currently on the Final NPL

EDR ID Number EPA ID Number

1000393341

USARMY FORT ORD (Continued)

Summary Details:

Conditions at proposal July 14, 1989): Fort Ord covers 46 square miles on Monterey Bay approximately 5.6 miles north of Monterey, Monterey County, California. The installation is bordered by the City of Marina and the Salinas River to the north, El Toro Creek to the east, Seaside and Del Rey Oaks to the south, and Monterey Bay to the west. Fort Ord was established in 1917 as a maneuver area and field artillery target range for units then stationed at the Presidio of Monterey. Its primary mission now is training. Industrial operations at Fort Ord include vehicle maintenance areas, a battery charging/repair facility, photographic processing laboratories, spray painting operations, a plastics shop, laundry/dry cleaning facilities, vehicle wash racks, and a small arms repair shop. Chemicals and ha ardous wastes were managed and disposed of at Fort Ord. According to tests conducted by the Army in 1986, elevated levels of contaminants were detected in off-base ground water. The contamination is emanating from the base and may be contaminating the drinking water supplies of the City of Marina; however, the exact location of the source has not yet been identified. The contaminants includecarbon tetrachloride, tetrachloroethylene, trichloroethylene, 1,1,1-trichloroethane, and trans-1.2-dichloroethylene. An estimated 38,600 people obtain drinking water from wells within 3 miles of ha ardous substances on the fort. Ground water is also used for irrigation. In addition, soil and ground water are contaminated at the Fire Drill Area, where approximately 600 gallons of petroleum products have been spilled. Fort Ord has identified at least 18 other contamination problems. Fort Ord is participating in the Installation Restoration Program IRP), established in 1978. Under this program, the Department of Defense seeks to identify, investigate, and clean up contamination from ha ardous materials. As part of IRP, theArmy is implementing a sampling plan to investigate ground water contamination. The Army is treating contaminated soil and ground water at nearby Frit sche Army Airfield Fire Drill Area. Status February 21, 1990): IRP activities continue.

| Site Status Details: NPL Status: Proposed Date: Final Date: Deleted Date: | Final 07/14/1989 02/21/1990 Not reported |
|---|---|
| Narratives Details: NPL Name: City: State: | FORT ORD MARINA CA |
| CERCLIS: Site ID: Federal Facility: NPL Status: Non NPL Status: | 0902783 Federal Fa Currently o Not reporte |

Federal Facility Currently on the Final NPL Not reported

CERCLIS Site Contact Name(s): Contact Name: Not reported Contact Tel: Not reported

Database(s)

EDR ID Number EPA ID Number

USARMY FORT ORD (Continued)

| Contact Title: | 90001 |
|----------------|--------------|
| Contact Name: | Not reported |
| Contact Tel: | Not reported |
| Contact Title: | 92704 |
| Contact Name: | Not reported |
| Contact Tel: | Not reported |
| Contact Title: | 92711 |
| Contact Name: | Not reported |
| Contact Tel: | Not reported |
| Contact Title: | 92711 |
| Contact Name: | Not reported |
| Contact Tel: | Not reported |
| Contact Title: | 92700 |
| Contact Name: | Not reported |
| Contact Tel: | Not reported |
| Contact Title: | 13002 |
| Contact Name: | Not reported |
| Contact Tel: | Not reported |
| Contact Title: | 92700 |

Site Description: The north landfill was used from 1956 to 1966. The main landfill was operated from 1960 until 1987 when disposal was ceased due to interim closure of the facility. During operation of the base, both landfills were used for disposal of residential and commercial waste, including dried sewage sludge, construction debris, and small amounts of chemical waste (such as paint, oil, pesticides, electrical equipment, ink, and epoxy adhesive). Waste received at the landfills was placed in trenches approximately 30 feet wide, 10 to 15 feet apart, and 10 to 12 feet below ground surface. Environmental investigations began at Fort Ord in 1984 under the Regional Water Quality Control Board (RWQCB) cleanup or abatement orders. In 1986, further investigations began at Operable Unit 2 (OU2). In 1990, Fort Ord was placed on the National Priorities List (NPL) because of Volatile Organic Compounds (VOCs) found in ground water beneath OU2. A Federal Facility Agreement (FFA) was signed in 1990 by the Army, U.S. Environmental Protection Agency, the California Environmental Protection Agency's Department of Toxic Substances Control (DSTC) and Regional Water Quality control Board (RWQCB). The FFA established schedules for commencing Remedial Investigations and Feasibility Studies (RI/FS). In 1991, the basewide RI/FS began and Fort Ord was placed on the Base Realignment and Closure list. The final FS for OU2 was completed on October 1, 1993, and the Record of Decision (ROD) was signed in August 1994. An Interim Action Plug-In ROD was signed in March 1994 for excavation and treatment of shallow contaminated soils. The Draft and Draft Final Versions of the Basewide RI/FS were completed in August 1994 and December 1994, respectively. The Former Fort Ord is located near Monterey Bay in northwestern Monterey County, California, approximately 80 miles south of San Francisco. The base comprises approximately 28,000 acres adjacent to the cities of Seaside, Sand City, Monterey, and Del Rey Oaks to the south and Marina to the north. The Southern Pacific Railroad and Highway 1 pass through the western portion of former Fort Ord, separating the beachfront from the rest of the base. Laguna Seca Recreation Area and Toro Regional Park border former Fort Ord to the south and southeast, respectively, as well as several small communities such as Toro

EDR ID Number EPA ID Number

USARMY FORT ORD (Continued)

Park Estates and San Benancio. There are three main developed areas within Fort Ord: the Main Garrison, the East Garrison and Fritzsche Army Airfield (FAAF). The Main Garrison contains commercial, residential, and light industrial facilities. The East Garrison occupies 350 acres on the northeastern edge of the base and consists of military and industrial support areas, recreational facilities, and recreational open space. The FAAF serves as the general airfield for Fort Ord. EPA placed the site on the National Priorities List in 1990. Several areas of contamination exist on site. Generally, chemicals present in soil are the result of former routine maintenance and support activities on Fort Ord. Such activities include: maintenance of military vehicles at wash racks, tank storage of chemicals such as waste oil, the use of oil/water separators in drainage areas, and pesticide use and storage. The facility contained leaking petroleum underground storage tanks, containers of waste oil and various automotive chemicals, chemical storage areas, oil-waste separators, target ranges, and landfills. One on-site area is a 150-acre landfill that was primarily used to dispose of residential waste, as well as small amounts of commercial waste generated by the base. The north landfill covers approximately 30 acres and has residences nearby. Pursuant to a Recordof Decision (ROD), this 30 acre portion was clean-closed. The main landfill covers approximately 120 acres that have not been developed. Other areas include a former fire drill area, motor pool maintenance areas, small dump sites, and small arms target ranges. Over 12,000 acres are suspected of containing ordnance and explosives (OE). In particular, the 8,000 acre Multi-Range Area (MRA) is known to contain dangerous unexploded ordnance. OE investigations are complicated by technological limitations and protected habitat that covers the area and requires special management pursuant to the base Habitat Management Plan (HMP). This includes the current requirement to use prescribed burns to clear vegetation prior to OE removal. The HMP currently restricts burns to 800 acres/year, thus requiring at least 10 years to address OE in the MRA. The aquifers at the site are called the upper aquifer and the 180-foot aquifer. Approximately 40,000 people obtain drinking water from wells located within 3 miles of the site. Since opening in 1917, Fort Ord served as a training and staging facility for Army infantry troops. No permanent improvements were made until the late 1930s when administrative buildings, barracks, mess halls, tent pads, and a sewage treatment plant were constructed. The Main Garrison was constructed between 1940 and the 1960s, starting in the northwest corner of the base and expanding southeastward. The FAAF was incorporated into Fort Ord in 1961. Since 1917, portions of the Installation were used by infantry units for maneuvers, target ranges, and other purposes. Ordnance and explosives (OE) that have been fired into, fired upon, or used on the facility include artillery and mortar projectiles, rockets and guided missiles, rifle and hand grenades, practice land mines, pyrotechnics, bombs, and demolition materials. A wide variety of conventional OE items have been located at sites throughout the former Fort Ord, including pyrotechnics and explosives. Since the base was selected in 1991 for base realignment and closure (BRAC) and was officially closed in September 1994, site visits, historic and archival investigations, OE sampling, and removal actions have been performed and documented in preparation for transfer and reuse of former Fort Ord property. The Ord Military Community, located within the Main Garrison portion of former Fort Ord, will be retained by the Army. Since base closure in September 1994, lands outside the Ord Military Community have been subjected to the reuse process. Some of the property on the installation has been transferred. A large portion of the Inland Training Ranges was assigned to the Bureau of Land Management (BLM). The other major recipient of Fort Ord property has been the California State University (CSU) system. The CSU Monterey campus is located on the site of the former Fort Ord and is expected to expand in the future. Other areas on the installation have

USARMY FORT ORD (Continued)

1000393341

been or will be transferred to federal, state, local, and private entities through economic development conveyance, public benefit conveyance, negotiated sale, or other means. The reuse of the former Fort Ord following transfer of property increases the possibility of the public beingexposed to explosive hazards. In November 1998, the Army agreed to evaluate OE at former Fort Ord in an OE Remedial Investigation/Feasibility Study (RI/FS) consistent with the Comprehensive Environmental Response, Compensation, and Liability Act (CERCLA). A Federal Facility Agreement (FFA) was signed in 1990 by the Army, EPA, and the California Environmental Protection Agency's Department of Toxic Substances control (DTSC; formerly the Department of Health Services or DHS). The FFA established schedules for performing remedial investigations and feasibility studies and requires that remedial actions be completed as expeditiously as possible. In April 2000, an agreement was signed between the Army, EPA and DTSC to evaluate OE at theformer Fort Ord subject to the provisions of the Fort Ord FFA.EPA OU-01: Fritzsche Army Airfield Fire Drill AreaAn investigation into the nature and extent of contamination in the Fritzsche Army Airfield practice fire area began in 1984. The ROD wassigned in September 1995. Groundwater cleanup standards were established in the ROD which must be met through the existing pump and treat system. The selected remedy is consistent with the initial action described above. The groundwater treatment system was installed in 1988. In 2004, the Army awarded a fixed price contract for the management and completion of the groundwater cleanup remedy at Operable Unit 1.EPA OU-02: Fort Ord LandfillOne on-site area is a 150-acre landfill that was primarily used to dispose of residential waste, as well as small amounts of commercial waste generated by the base. The north landfill covers approximately 30 acres and has residences nearby. Pursuant to a Record of Decision (ROD), this 30 acre portion was clean-closed. The main landfill covers approximately 120 acres that have not been developed. The north landfill was used from 1956 to 1966. The main landfill was operated from 1960 until 1987 when disposal was ceased due to interim closure of the facility. During operation of the base, both landfills were used for disposal of residential and commercial waste, including dried sewage sludge, construction debris, and small amounts of chemical waste (such as paint, oil, pesticides, electrical equipment, ink, and epoxy adhesive). Waste received at the landfills was placed in trenches approximately 30 feet wide, 10 to 15 feet apart, and 10 to 12 feet below ground surface. In 1994, the Army completed an investigation focusing on groundwater andsoil contamination originating from the landfill. A Record of Decision (ROD) was signed in August 1994. The ROD included capping the landfill and installing a groundwater pump and treatment system. Construction of the groundwater treatment system is complete and is operational. In May 1995, the Army proposed to consolidate wastes from several areas around the main landfill which will provide more clean land for re-use. The changes are documented in the Explanation of Significant Differences (ESD) in August 1996. The consolidation is complete and capping of the main landfill was completed in December 2002. The Army has installed an active landfill gas extraction and treatment system to capture and remediate methane andother volatile organic compound gases that are being generated by decaying materials in the landfill. The Army continues to monitor landfill gases to ensure that do not pose a health hazardEPA OU-03: Overall SiteIn 1990, the Army began further investigations into the nature and extent of on- and off-site soil and groundwater contamination, as well as any ecological or health threats that may be present. The investigation identified three waste disposal sites, firing ranges, and a vehicle maintenance area that require extensive cleanup actions. The Army completed the RI/FS and ROD in 1997, and all soil cleanup actions are complete, and groundwater pump and treatment systems are operational. The action included remediating the Sites 2/12 maintenance/disposal area by soil excavation and ongoing groundwater remediation, Sites 16/17 disposal area by soil excavation, Site 31 disposal

EDR ID Number Database(s) EPA ID Number

USARMY FORT ORD (Continued)

area by soil excavation, and Site 39 small arms ranges by soil excavation. Most of the excavated soils were placed at the Fort Ord Landfill, which was closed in December 2002. The Army is currently evaluating treatment/disposal options for additional Site 39 soils to be excavated. Site 39, which includes the Multi-Range Area (MRA), was reportedly used since the early 1900s for small arms training and ordnance training exercises, including onshore naval gunfire. Over the years, in addition to small arms rounds, various types of ordnance have been used or found in the MRA, including hand grenades, mortars, rockets, mines, and artillery rounds. The remedy for Site 39 as described in the Remedial Investigation (RI) Sites Record of Decision (ROD) addresses lead contamination at the Small Arms Ranges, as well as explosive compounds, petroleum hydrocarbons, and other metals associated with training activities. Ordnance is being addressed through other remedial or removal actions.Site 39 comprises approximately 8,500 acres in the southern portion of Fort Ord. Site 39 is bounded by Eucalyptus Road to the north, Barloy Canyon Road to the east, Boundary Road and South Boundary Road to the south, and General Jim Moore Blvd to the west. Results of the RI indicate the metals lead and beryllium, explosive compounds, and organic compounds are present in shallow soil above background concentrations in localized areas at Site 39, and are associated with past military training activities.Spent ammunition found at the Small Arms Ranges consists of bullets, black powder rifle balls, and lead shot. Lead is the primary chemical of concern in soil at the Small Arms Ranges at Site 39. In localized areas, spent ammunition is found on the ground surface. An Explanation of Significant Differences addressing OU 3 was completed in December2003.EPA OU-04: Surface SoilsEPA OU-05: No Action SoilsEPA OU-07: Site 3 Beach RangeSite 3 is situated within about 3.2 miles (780 acres) of dunes along the coastline of Monterey Bay at the western boundary of Fort Ord. Results of the investigation indicate lead from small arms is the main contaminant at the site. The site is also home of the Smith's Blue butterfly, an endangered species, and buckwheat plants which the butterflies use to lay their eggs on. In 1997, the Army completed a ROD allowing them to first clean up the lead contamination to address human health concerns by soil excavation and placement in the Fort Ord Landfill, which was simultaneously being remediated (capped). This cleanup was completed in 2000, with the dunes being re-contoured and re-vegetated. The Army is finalizing a post-cleanup ecological risk assessment which suggests the initial cleanup is protective of ecological species as well.EPA OU-08: OE Track 0 (No Further Action)The Track 0 process addresses single or grouped areas of land at the former Fort Ord that have no history of OE-related use and for which No Action is necessary to protect human health and the environment. These areas consist largely of land that has been developed for military support or residential use throughout Fort Ord's history and areas that have no physical or documented evidence of OE-related training. A Track 0 Special Case area includes a former landfill where OE scrap items were found buried with refuse. No OE-related activities occurred in the area and the OE scrap items and the refuse were entirely removed. Track 0 areas were grouped geographically: e.g., all non-OE land in the Main Garrison was grouped and discussed together as one area. Track 0 includes parcels in the following areas:- Highway 1 Area- Golf Course Maintenance Area- Brostrom Park Area-Patton/Abrams Park Housing Area- Open Space, Main Entrance Area- Surplus II Area- Fritzsche Army Airfield Area- East Garrison Area- Main Garrison Area- OU 2 Landfill Area- Reservation Road AreaTrack 0 sites were addressed by a No Further Action Record of Decision (ROD) dated July 2, 2002. The Army has been conducting military munitions sampling and removal actions at identified Munitions Response Sites (MRS) and will continue these actions to mitigate imminent MEC-related hazards to the public while gathering data about the type of military munitions and level of hazard at each of the sites for use in the base-wide MR RI/FS. The Army is performing its activities pursuant to the

USARMY FORT ORD (Continued)

President's authority under the CERCLA Section 104, as delegated to the Army in accordance with Executive Order 12580 and in compliance with the process set out in CERCLA Section 120. Because this is a National Priority List (NPL) site, the Army and EPA jointly select remedial actions including No Action determinations. Therefore, regulatory agencies (EPA and DTSC) have been and will continue to be involved. The Army is preparing the MR RI/FS for Fort Ord to address MEC-related hazards. The MR RI/FS will review and evaluate past investigative and removal actions, as well as recommend future response actions deemed necessary to protect human health and the environment on the basis of proposed reuses specified in the Fort Ord Reuse Authority (FORA) Reuse Plan. The information to be evaluated during the MR RI/FS will include site knowledge, the quality of the available information, work completed, and intended future land uses. The base-wide MR RI/FS will contain a comprehensive evaluation of all MEC-related data for the entire former Fort Ord and will evaluate long-term response alternatives for cleanup and risk management of MEC. The MR RI/FS is organized as a "tracking" process whereby sites with similar characteristics will be grouped to expedite cleanup, reuse, and/or transfer based on current knowledge. The Track 0 Record of Decision (ROD) addresses areas on the former Fort Ord that have been identified as requiring no munitions response to protect human health (public safety) and the environment (Track 0 areas). Other Track (1 through 3) areas will be addressed separately for the other lands that have or are suspected to have a history of military munitions-related use and investigations completed to date. Track 1 sites were suspected to have been used for training with military munitions but for which no further response action is required because they fall into one of the three categories defined in Record of Decision, No Further Action Related to Munitions and Explosives of Concern-Track 1 Sites: No Further Remedial Action with Monitoring for Ecological Risks from Chemical Contamination at Site 3 (MRS-22); Former Fort Ord, California (Track 1 ROD). Track 2 sites are areas at the former Fort Ord where MEC items were present, and MEC removal actions have been completed. Track 3 sites are areas at the former Fort Ord where MEC items are known or suspected to be present, but MEC investigations have not yet been completed.All base-wide MR RI/FS documents have been or will be prepared in cooperation with the EPA and DTSC in accordance with the Fort Ord FFA; made available for public review and comment; and placed in the Administrative Record and local information repositories. A ROD addressing OU 8 was completed in 2002. An Explanation of Significant Difference (ESD) pertaining to the OU8 ROD was completed in April of 2005.EPA OU-09: OE Track 1 Track 1 sites are sites where munitions and explosives of concern were suspected but no further remedial action was deemed necessary to protect human health and the environment. The Track 1 Proposed Plan was issued for public comment on September 15, 2004 and the ROD is scheduled to be signed in 2005.EPA OU-10: OE at Ranges 43-48, Range 30A, and Site OE-16Ranges 43-48 cover approximately 498 acres to the south of Eucalyptus Road in the south-central portion of the former Fort Ord. The majority of the site is designated as habitat reserve and will remain undeveloped (473 acres), and a limited portion of the site (25 acres) will be developed and reused. These ranges were part of the former Fort Ord's Multi-Range Area (MRA) and are categorized as firing ranges where personnel were trained in the use of live ammunition. The MRA is fenced and posted with signs warning of the dangers associated with OE. Vegetation at Ranges 43-48 mainly consists of central maritime chaparral (CMC)with some grassland areas. Training facilities maps indicate these ranges were used for a variety of live fire exercises from the 1940s through the 1990s. Records and recent field investigations indicate the ammunition used at these ranges included 4.2-inch, 60mm, and 81mm mortars; 14.5mm subcaliber projectiles; 35mm subcaliber rockets; 90mm recoilless rifle rounds; 84mm high explosive antitank (HEAT) projectiles; 40mm high explosive (HE) grenades; 66mm light antitank weapon (LAW); small

Database(s) EPA

EDR ID Number EPA ID Number

USARMY FORT ORD (Continued)

arms; practice anti-personnel mines; dragon guided missiles; practice claymore mines; and fragmentation hand grenades. The former firing ranges contain sensitively fuzed, highly dangerous OE present on the ground surface or at shallow depths below the ground. As described above, numerous types of OE ranging from hand grenades to 90mm recoilless rifle rounds are known or suspected to be on the site. During recent limited surface removals in 2001, thousands of OE items were recovered at Ranges 43-48. This Interim Action site is adjacent to (less than 4,000 feet from) residential neighborhoods at Ord Military Community (Fitch and Marshall Parks) and is near the City of Seaside. The Fitch and Martin Luther King Jr. Middle Schools are located less than a mile from Ranges 43-48. Existing site security measures include: four-strand barbed-wire fencing with one to two rolls of concertina wire behind it, chain link gates reinforced with concertina wire, and warning signs posted approximately every 500 feet along the fencing. In the last three years, five documented incidents of persons trespassing into the Ranges 43-48 site occurred. In 1999, there were two documented cases of children entering the fenced MRA at Ranges44 and 45, and collecting and removing 40mm practice grenades found on the ground surface. Although no one was injured in these incidents, it substantiates the premise that fences posted with warning signs deter, but do not prevent entry. The majority of this Interim Action site is designated as habitat reserve and will remain undeveloped. Future reuse of Transfer Parcel E21b.3 is development.Range 30A includes approximately 388 acres located in the southeastern portion of the MRA, approximately 1,500 feet north of South Boundary Road and to the west of Barloy Canyon Road. The Interim Action site was identified based on the presence of 40mm HE projectiles and is designated as habitat reserve. Range 30A is part of the formerFort Ord MRA and is categorized as a firing range where personnel were trained in the use of live ammunition. The MRA is fenced and posted with signs warning of the dangers associated with OE. Vegetation at Range 30A mainly consists of CMC with somegrassland areas. Range 30A was constructed in 1990 as a 40mm machine gun range and was in use until 1993. According to the Fort Ord Training Ranges Standard Operating Procedure (SOP), the only weapon authorized for use at Range 30A from 1991 and 1992was the MK19 40mm machine gun, Mod 3. Ammunition authorized for use at Range 30A included HE, high explosive dual purpose (HEDP) and target practice (TP). Range 30A is known to contain sensitively fuzed, highly dangerous 40mm grenades and evidence of60mm and 81mm mortars and 37mm, 75mm, 155mm, and 8-inch projectiles. Limited surface removals in 2001 in the accessible areas of Range 30A have recovered hundreds of whole or partial OE and OE scrap items. The Range 30A Interim Action site is locatedin close proximity (approximately 2,200 feet north) to the Laguna Seca residential area and Laguna Seca Golf Course, and less than a mile from the Laguna Seca Raceway. South Boundary Road, located approximately 2,000 feet to the south, is open to vehicular traffic during events at Laguna Seca Raceway and is always open to the public for jogging, hiking, and biking. This range was part of the former Fort Ord's MRA and is categorized as a firing range where personnel were trained in the use of live ammunition. The MRA is fenced and posted with signs warning of the dangers associated with OE. Existing access deterrents include: four-strand barbed-wire fencing with one to two rolls of concertina wire behind it, chain link gates reinforced with concertina wire, and warning signs posted approximately every 500 feet along the fencing. In 2001 alone, two incidents of damaged fencing that may have been caused by trespassers occurred within 2,000 feet of Range 30A (near Range 30), and three other incidents of fence damage were reported within 4,000 feet of the range (near Range 29). Although no one was injured in these incidents, it substantiates the premise that fences posted with warning signs deter, but do not prevent entry. As part of the closure of the former Fort Ord, the MRA will be transferred to the BLM and most of the MRA will remain undeveloped as habitat reserve. The habitat management plan (HMP)

USARMY FORT ORD (Continued)

presents the revised boundaries of the habitat reserve areas and describes special land restrictions and habitat management requirements for target species within the reserve areas. Management of the habitat reserve area will fall under the jurisdiction of BLM.Site OE-16 includes approximately 80 acres located immediately north of the former Fort Ord MRA, between Eucalyptus and Parker Flats roads and bounded by Watkins Gate Road to the east (Plate 5). This site will become habitat reserve and will remain undeveloped. The Bureau of Land Management (BLM) land (immediately adjacent) is open to the public for hiking, biking, jogging, and horseback riding. Site OE-16 is surrounded by a temporary 6-foot high chain linked fence. The site is posted with signs warning of the dangers associated with unexploded ordnance. Vegetation at Site OE-16 mainly consists of CMC with some grassland areas.Site OE-16 is a World War II (WWII) era rocket range, and is identified as a "bazooka practice" area on Fort Ord Training Facilities maps dating from 1945 and 1946. Available training maps after 1946 do not identify the bazooka practice area. According to Fort Ord Range Control, this range was probably used as an antitank rocket range during and shortly after WWII. Available information indicates that Site OE-16 had been used for training and live fire exercises from approximately the 1940s until the time the base was officially closed in 1994. Practice and HEAT rockets and rifle grenades were used in the 1940s and possibly the early 1950s. The site was later used for a portion of time as an anti-armor training area. Evidence from the site indicates that both practice and HEAT rounds were used.Site OE-16 contains sensitively fuzed, highly dangerous OE, such as HEAT projectiles, present on the ground surface or at shallow depths below the ground. During recent limited surface removals in 2001, hundreds of OE items, including expended and live 2.36-inch rockets (practice and HEAT), practice antitank mines, rifle grenades, hand grenade fuzes, and OE scrap were recovered.Site OE-16 is located adjacent to the MRA and land that has been transferred to the BLM. The BLM land is open to the public for hiking, biking, jogging, and horseback riding. Site OE-16 is surrounded by a temporary 6-foot high chain linked fence posted with signs warning of the dangers associated with unexploded ordnance. The site is in close proximity to a residential neighborhood (Fitch Park) on the former Fort Ord. In 2001, an incident of persons trespassing within the MRA adjacent to Site OE-16 was reported. In addition, five incidents of trespassing into the MRA adjacent to Site OE-16 occurred within the last three years. Although no one was injured in these incidents, it substantiates the premise that fences posted with warning signs deter, but do not prevent entry. The land that includes Site OE-16 will be transferred to the BLM and will remain undeveloped as habitat reserve. The HMP for former Fort Ord presents the revised boundaries of the habitat reserve areas and describes special land restrictions and habitat management requirements for target species within the reserve areas. Management of the habitat reserve area will fall under the jurisdiction of BLM.An Interim Action Record of Decision addressing OE at EPA OU-10 was signed in September 2002. The first prescribed burn took place on October 24, 2003. The burn escaped the initial boundaries and 1000 acres was burned. The Army is studying the October 2003 burn to understand both what went right and what went wrong. Ordnance has been cleared from the surface of the entire burned area and subsurface clearance is ongoing. The next prescribed burn is scheduled to take place in 2005.OU-10 Track 2 Sites: Track 2 sites are sites where munitions and explosives of concern were found and a removal action was conducted to clean it up. The first of several Track 2 RI/FS reports is due to be issued in 2005 for the area of Fort Ord known as Parker Flats. EPA OU-11: OE Track 3Track 3 sites are sites where munitions and explosives of concern are known to be present but no cleanup has been conducted yet. The final Track 3 ROD is expected to be completed by 2007, with UXO cleanup work continuing for at least 10 years thereafter.EPA OU-12: Carbon Tetrachloride PlumeThe Army has initiated a

USARMY FORT ORD (Continued)

remedial investigation/feasibility study of another area of groundwater contamination, the so-called "carbon tetrachloride plume operable unit", near the City of Marina. Contaminants slightly above regulatory standards have been found in offsite groundwater. This area of contamination is not being used for drinking water. Potential source areas are also being investigated. A soil vapor sampling and extraction system pilot study was conducted in 2004 to address the vadose zone above the carbon tetrachloride plume area. The pilot study was very successful and appears to have removed significant mass from the vadose zone. The Army expects to complete the draft Remedial Investigation/Feasibility Study Report for the carbon tetrachloride plume operable unit in 2005.OU 9:A list of the 21 Track 1 sites for which No Further Action Related to MEC is required is comprised of:MRS-1-Flame Thrower Range: The site is 25 acres in size, and is located in the northwestern part of former Fort Ord. MRS-1 is currently occupied by housing. Proposed reuse plans include residential development. Based on the literature review and sampling, the site appears to have been used for camouflage training, mine and booby trap training, non-firing mortar training, and flame thrower training. Most of this area has been used for military housing for over 40 years.MRS-6-Mine and Booby Trap Training Area: The site is 2 acres in size, and is located in the northwest portion of former Fort Ord near residential housing. The site is currently undeveloped with proposed reuse plans to include development with reserve areas or development with restrictions. Review of training maps, aerial photographs, and other Fort Ord maps indicate mine and booby trap training occurred at the site. The adjacent areas have been used as a school and military housing for over 40 years.MRS-13A-Practice Mortar Range: The site is 61 acres in size, and is located in the northern portion of the former Fort Ord. Proposed reuse plans for MRS-13A include residential development and a park. The majority of the site has contained residential housing for nearly 30 years. The area was extensively graded in the 1970s and housing was built on portions of the site. The western portion of the site was used as a landfill in the 1960s. All landfill material in the western portion of MRS-13A was excavated (removed) and transported to the main landfill south of Immix Road in the 1990s. Several munitions debris items and three unexploded ordnance (UXO) items were identified within and adjacent to MRS-13A during landfill excavation and housing development grading activities and were removed: three live ground signals and loose pyrotechnic material; three inert hand grenade primer detonators; two inert 40mm signal cartridges; an inert fin assembly for a 3.5-inch rocket; a live rifle grenade; miscellaneous projectiles; and two inert 3.5-inch rocket motors.MRS-20-Recoilless Rifle Training Range: The site is 7 acres in size, and is located in the southwestern portion of the Main Garrison near residential housing and Highway 1. This site is currently open space with proposed reuse plans, which include development. The site was identified as a potential Recoilless Rifle Training Range and was reportedly used for various training activities including recoilless rifle, machine gun, and other unknown types of training. Recoilless rifles are portable antitank weapons that were either shoulder- or ground-fired, and in some cases, could be fired by either method.MRS-22 (Site 3)-Beach Trainfire Ranges: The site is 952 acres in size, and is located on the Monterey Baycoastline along the western margin of former Fort Ord as shown on Plate 2. The site is currently open space with the proposed reuse of the site to include a State park with open space and recreational areas. Training maps, aerial photographs, and interviews indicate the site was used as the Beach Trainfire Ranges from 1940s until base closure in 1994. The ranges contained 17 small arms firing ranges; an obstacle course; a bivouac area; a rifle instruction circle; a bayonet assault course; chemical, biological, and radiological (CBR) training areas; target detection training areas: an infiltration course: and a former ammunition supply point. CBR training at MRS-22 (Site 3) only involved training troops in the identification

EDR ID Number Database(s) EPA ID Number

USARMY FORT ORD (Continued)

1000393341

of targets while wearing gas masks, and did not involve the use of chemical, biological or radiological materials. Training at the Beach Trainfire Ranges reportedly also included occasional practice mortar use with inert training devices, amphibious assault landings, and battle demonstrations.MRS-24B-Practice Hand Grenade Range: The site is 14.2 acres in size, and is located in the west-central portion of former Fort Ord that contains military residential housing. The site is also located south of the Main Garrison and just north of the Impact Area. MRS-24B will continue to be used for military housing. Historical and sampling information indicate the site was used as practice hand grenade range in the 1940s.MRS-24D-Booby Traps: The site is 1.8 acres in size, and is located in the west central portion of former Fort Ord that contains military residential housing. The site is also located south of the Main Garrison and just north of the former Impact Area. MRS-24D will continue to be used for military housing The site was identified as a "Booby Traps" and squad patrol training area based on review of a 1946 historical map; however, the site boundary was northwest of the area shown as "Booby Traps" on 1945 and 1946 training maps.MRS-24E-Practice Rifle Grenade Range: The site is 2.7 acres in size, and is located in the west central portion of former Fort Ord. The site is also located south of the Main Garrison and just north of the former Impact Area within a military housing complex. MRS-24E will continue to be used for military housing. MRS-24E was identified as a Practice Rifle Grenade Range on 1945/1946 training maps, but no evidence of this use was discovered during sampling at the site.MRS-27X-Training Site 24: The site is 79.5 acres in size, and is undeveloped open space located in the southeastern portion of former Fort Ord. MRS-27X is currently a habitat reserve area managed by the Bureau of Land Management (BLM), and is open to the public for recreational use. Based on review of Fort Ord training maps, the site was used as a troop training and maneuver area from the 1950s to 1970s. and as an overnight bivouac area and medical training area in the 1980s.MRS-27Y-Training Site 25: The site is 25 acres in size, and is mainly undeveloped open space located in the eastern portion of former Fort Ord along Inter-Garrison Road. A small portion of the site also lies on property that was transferred to California State University Monterey Bay in 1995 for development. The site was identified as one of 26 training sites within Fort Ord Training and Maneuver Areas used as troop training, maneuver, and overnight bivouac areas.MRS-32A-Oil Well Road Training Area: The site is 38 acres in size, and is located in the southeastern portion of former Fort Ord, surrounded by undeveloped open space. Proposed reuse plans for MRS-32A include maintaining the land as habitat reserve. Based on training maps and interviews, the site may have been used as atank gunnery range in 1950s, for training with shoulder-launched projectiles in 1950s and 1960s, and as a troop training and maneuver area from 1950s to 1980s.MRS-32B-Oil Well Road Training Area II: The site is 47 acres in size, and is located in the southeastern portion of former Fort Ord, surrounded by undeveloped open space. Proposed reuse plans for MRS-32B include maintaining the land as habitat reserve. Based on historical training maps (circa 1954 and 1956), it was identified as the "Oil Well Road Training Area"; a portion of the site was reportedly used as a Tank Gunnery Range in 1950s; and the site may also have been used for firing of shoulder-launched projectiles.MRS-39-Mine and Booby Trap Area: The site is 12.1 acres in size, and is located east of General Jim Moore Boulevard and south of Gigling Road in the Marshall Park housing area. MRS-39 will continue to be used for military housing. The site was identified as a Mine and Booby Trap Training Area on 1957/1958 maps.MRS-49-Former Rifle Grenade Range: The site is 28 acres in size, and is located in the west central portion of former Fort Ord, south of Main Garrison and just north of military housing. The site is currently undeveloped and proposed reuse plans include development. The site was identified as a training area and rifle grenade range in the 1940s and 1950s

USARMY FORT ORD (Continued)

based on interviews conducted during the Preliminary Assessment/Site Inspection (PA/SI) phase of the Fort Ord Archive Search.MRS-59A-Unnamed: The site is 41 acres in size, and is located in the eastern portion of former Fort Ord near the East Garrison and MRS-5. The site is currently undeveloped and proposed reuse plans include development. The site was identified as a possible 2.36-inch rocket range during interviews conducted during the PA/SI phase of the Fort Ord Archive Search. The site appears to have been used for/or been within the downrange area of small arms ranges from the 1930s until base closure in 1994. No training areas where military munitions would be used were identified on historical training maps.MRS-62-Laguna Seca Open Space: The site is 247 acres in size, and is located at the southern end of former Fort Ord. The site is currently open space and proposed reuse plans include development. The site was identified as a small arms and flare training area during an interview with a former Fort Ord Fire Chief conducted during the PA/SI phase of Fort Ord Archive Search. Based on review of training maps, aerial photographs, and site reconnaissance, the site was used as a troop training and maneuver area from the late 1940s through 1980s; and the southern half of the site was included in a "Noise Buffer Zone" from 1978 to 1987, where no firing of ammunition was allowed, including pyrotechnics, explosives, or simulators. MRS-62 lies within a larger area identified during interviews conducted as part of the Archives Search as "Area T" and was a described as a general area where training may have occurred. The boundary of MRS-62 is based on transfer parcel delineation and not on evidence of munitions use. The boundary of MRS-62 was established to correspond to with disposal Parcel L20.6. Although the size of the parcel to be transferred has changed over time, the boundary of MRS-62 corresponds with the current boundary of Parcel L20.6.MRS-63-Canyon Training Area: The site is 28 acres in size, and is located at the southern end of former Fort Ord east of MRS-62. MRS-63 is currently a habitat reserve area managed by the BLM, and is open to the public for recreational use. The site was identified as a small arms and flare training area during the PA/SI phase of the Fort Ord Archive Search. Based on review of training maps, aerial photographs, and site reconnaissance, most of the site was included in a "Noise Buffer Zone" from 1978 to 1987, where no firing of ammunition was allowed, including pyrotechnics, explosives, or simulators.MRS-66-Signal Corps Small Arms: The site is 41 acres in size, and is located in the northeastern portion of former Fort Ord Plate 2. The majority of the site lies on property transferred to California State University Monterey Bay (CSUMB) that is currently used for student housing or is proposed for development. A small portion of the site lies on property that is designated as habitat reserve. The site was identified as a reported signal corps field training area during the PA/SI phase of Fort Ord Archive Search, and other uses included aviation training, basic unit training, and a bivouac area from 1950s until housing construction in 1989.MRS-69-Unnamed: The site is 37 acres in size, and is undeveloped open space located on the eastern side of former Fort Ord. MRS-69 is currently a habitat reserve area managed by the BLM, and is open to the public for recreational use. The site was identified as an area of possible rifle grenade use based on interviews with a former Fort Ord Fire Chief. This site is within land transferred to the BLM and is open to the public for hiking, biking, and horseback riding. Use is limited to marked trails. The public has had access to this area for approximately 6 years.MRS-70-Unnamed: The site is 14 acres in size, and is located on the southeastern side of former Fort Ord, south of Oil Well Road. The site is currently a habitat reserve area managed by BLM, and is open to the public for recreational use. The area encompassing MRS-70 was identified as containing firing berms based on interviews with a former Fort Ord Fire Chief. A ROD addressing OU 9 was completed in April 2005. Operable Unit 2: The Fort Ord Landfills area was designated as Operable Unit 2 (OU2) when a remedial investigation identified

EDR ID Number Database(s) EPA ID Number

USARMY FORT ORD (Continued)

the presence of volatile organic compounds (VOCs) associated with landfilled materials in groundwater beneath the site. Based on frequency of detection and measured concentrations, trichloroethene (TCE) was the most significant groundwater contaminant detected during the remedial investigation. Remedial actions have been implemented to address contaminated groundwater and ongoing remediation of groundwater associated with OU2 is being conducted in accordance with the OU2 Record of Decision (ROD) and the Explanation of Significant Differences, Operable Unit 2, Fort Ord Landfills (OU2 ESD). In accordance with the OU2 ROD and the Explanation of Significant Differences, Area A, Operable Unit 2, Fort Ord Landfills, the Army completed removal and consolidation of refuse from the north landfill into the main landfill in October 1998 and installation of an engineered cover system for the main landfill in December 2002 as part of the closure process for the Fort Ord Landfills.At the Fort Ord Landfills, the perimeter fence line was initially designated as the boundary for landfill gas (LFG) compliance monitoring in accordance with applicable or relevant and appropriate requirements (ARARS) and LFG monitoring probes were installed inside the fence line. Monitoring of these probes commenced in June 2000. Fixed-based laboratory results and field measurements showed methane concentration exceeding the 5% regulatory standard in most probes. The Army performed an additional investigation in August 2000 and sampling results showed that methane was detectable extending out about 70 feet front the fence line on the east side of Area F. All probes were monitored again in September and December 2000, with the results again showing methane concentrations exceeding the 5% standard. In response the Army installed additional probes at locations around the outer parts of the OU2 property beyond the fence line in April and May 2001. Analytical results for these probes indicated that methane concentrations at the property boundary were less than the 5% standard, with the exception of the east side of Area F.The Army also performed ambient air monitoring in October 2000, November 2000, September 2001 and September 2002 to determine landfill gas dispersion in ambient air on the east side of Area F. The results showed trace concentrations of volatile organic compounds (VOCs) in air between the Fort Ord Landfills and the nearest housing. These data were used to complete a screening levelhuman health risk assessment (HHRA) for nearby residences. The HHRA was updated after each monitoring event and attached as an appendix to each ambient air monitoring report. The HHRA concluded that there is a health risk for long-term exposure to VOCs in ambient air; however, the Army determined the data evaluated in the HHRA were limited and additional monitoring would be appropriate. Additional ambient air monitoring was conducted on a quarterly basis in 2003 and the HHRA updated to include these data and evaluate specifically landfill-related risk. The updated HHRA indicated the Fort Ord Landfills are not a significant contributor of VOCs in ambient air or risk to downwind receptors. The following remedies for the Fort Ord Landfills were selected in the OU2 ROD:- A cover system to (1) prevent rainwater from percolating through the landfilled areas into the underlying aguifers; (2) collect and remove methane offgas (if necessary); and (3) prevent exposure of sanitary waste in the landfills to the surrounding environment.- Institutional controls (i.e., deed restrictions) to be placed on the property to ensure that the integrity of the cover system is maintained and prevent potential direct exposures of VOCs to the environment or people associated with future use of the site.- Institutional controls (i.e., deed restrictions) that prevent the use of groundwater within the contaminant plume.- Groundwater extraction and treatment, to be monitored on a regular basis and adjusted as warranted by the performance data collected during operation. Additionally, treated groundwater will be discharged to the A-aquifer and Upper 180-foot aquifer by means of recharge systems or reused at the surface. Three previous ESDs to the OU2 ROD have been completed:- Explanation of Significant Differences, Operable Unit 2, Fort Ord Landfills (OU2 ESD). The

USARMY FORT ORD (Continued)

OU2 ESD finalized the cleanup standard for the Upper 180-foot Aquifer to be consistent with those of the A-aquifer to facilitate the coordinated cleanup strategy for both aguifers. - Explanation of Significant Differences, Area A, Operable Unit 2, Fort Ord Landfills (Area A ESD). The Area A ESD addressed excavation and consolidation of refuse from the north landfill (Area A) into the main landfill (Areas B through F).- Explanation of Significant Differences, Consolidation of Remediation Waste in a Corrective Action Management Unit, Operable Unit 2, Fort Ord Landfills (CAMU ESD). The CAMU ESD addressed using remediation waste as foundation layer material instead of "clean" (uncontaminated) soil as described in the OU2 ROD.An additional ESD addressing OU2 was completed in October of 2006. The Former Fort Ord is located near Monterey Bay in northwestern Monterey County, California, approximately 80 miles south of San Francisco. The base comprises approximately 28,000 acres adjacent to the cities of Seaside, Sand City, Monterey, and Delof Decision (ROD), this 30 acre portion was clean-closed. The main landfill covers approximately 120 acres that have not been developed. Other areas include a former fire drill area, motor pool maintenance areas, small dump sites, and small arms tarsives. Since the base was selected in 1991 for base realignment and closure (BRAC) and was officially closed in September 1994, site visits, historic and archival investigations, OE sampling, and removal actions have been performed and documented informer Fort Ord subject to the provisions of the Fort Ord FFA. EPA OU-01: Fritzsche Army Airfield Fire Drill Area An investigation into the nature and extent of contamination in the Fritzsche Army Airfield practice fire area began in 1984. The ROD wter treatment system is complete and is operational. In May 1995, the Army proposed to consolidate wastes from several areas around the main landfill which will provide more clean land for re-use. The changes are documented in the Explanation of Signd grenades, mortars, rockets, mines, and artillery rounds. The remedy for Site 39 as described in the Remedial Investigation (RI) Sites Record of Decision (ROD) addresses lead contamination at the Small Arms Ranges, as well as explosive compounds, p in 2000, with the dunes being re-contoured and re-vegetated. The Army is finalizing a post-cleanup ecological risk assessment which suggests the initial cleanup is protective of ecological species as well. EPA OU-08: OE Track 0 (No Further Action) the process set out in CERCLA Section 120. Because this is a National Priority List (NPL) site, the Army and EPA jointly select remedial actions including No Action determinations. Therefore, regulatory agencies (EPA and DTSC) have been and will contite 3 (MRS-22); Former Fort Ord, California (Track 1 ROD). Track 2 sites are areas at the former Fort Ord where MEC items were present, and MEC removal actions have been completed. Track 3 sites are areas at the former Fort Ord where MEC items are kned at these ranges included 4.2-inch, 60mm, and 81mm mortars; 14.5mm subcaliber projectiles; 35mm subcaliber rockets; 90mm recoilless rifle rounds; 84mm high explosive antitank (HEAT) projectiles; 40mm high explosive (HE) grenades; 66mm light antitanA, approximately 1,500 feet north of South Boundary Road and to the west of Barloy Canyon Road. The Interim Action site was identified based on the presence of 40mm HE projectiles and is designated as habitat reserve. Range 30A is part of the formerforced with concertina wire, and warning signs posted approximately every 500 feet along the fencing. In 2001 alone, two incidents of damaged fencing that may have been caused by trespassers occurred within 2,000 feet of Range 30A (near Range 30), an OE-16 had been used for training and live fire exercises from approximately the 1940s until the time the base was officially closed in 1994. Practice and HEAT rockets and rifle grenades were used in the 1940s and possibly the early 1950s. The site wd of Decision addressing OE at EPA OU-10 was signed in September 2002. Operable Unit 10: MRS-3 Based on the MRS-3 sampling results, a MEC removal to four feet bgs was recommended per the Final Phase | Engineering Evaluation/Cost Analysis (Phase | E MEC items were removed. In addition, 293 items were removed, inspected and determined not to

USARMY FORT ORD (Continued)

1000393341

pose an explosive hazard; these items were classified as MD and were disposed or recycled. Most of the items found at MRS-4B were consistent with the reportt MRS-13B at depths ranging from a few to 48 inches bgs. The DMM and MD recovered from burial pits included grenade and mine fuzes, firing devices, pyrotechnics (signal, illumination and smoke), rockets, rifle and hand smoke grenades, blasting caps, items found within MRS-27G were generally of the types associated with overnight bivouac training sites and general maneuver areas. Within MRS-27G's boundaries a small number of 75 millimeter (mm) and 37mm items were removed, inspected and determinedemoval to four feet bgs. This MRS was subsequently subdivided into 240 100- X 100-foot removal grids. An investigation for MEC was conducted using the Schonstedt Model GA-52/Cx magnetometer, with all detected MEC removed. 50 MEC items were removed. Iere removed. In addition, 149 pounds of debris was removed, inspected and determined not to pose an explosive hazard; these items were classified as MD and were disposed or recycled. Of the 26 MEC items recovered, 2 munitions (a MK 175mm Shrapnel prtems were non-penetrating (e.g., pyrotechnics, grenades, and grenade and projectile fuzes) munitions. The penetrating military munitions found included projectiles, rifle grenades, and rockets. Both DMM and MD were found in numerous burial pits thatated all detected anomalies at 52 100- X 100-foot grids using a Schonstedt Model GA-52/Cx magnetometer. During this investigation, 19 MEC items were removed. In addition, 453 pounds of debris was removed, inspected and determined not to pose an exploal pits were discovered during the removal conducted at MRS-53. Both DMM and MD were found in burial pits at depths ranging from a few to 48 inches bgs. The DMM and MD recovered from these pits included fuzes (grenade, mine, time, and projectile), sich 1998, 23 100- X 200-foot grids were identified at MRS-55. Subsequently, 19 of these grids were surveyed using a Schonstedt Model GA-52/Cx magnetometer with a maximum search lane width of 5 feet. Following the survey, anomalies were selected for in). Other sources of future land use information include public benefit conveyance, negotiated sale requests, transfer documents, and the Installation-Wide Multispecies Habitat Management Plan for Former Fort Ord, California. The Reuse Plan identifiedin ground disturbing activities (e.g., during construction/excavation). A ROD addressing Operable Unit 10 was completed in August 2008. The first prescribed burn took place on October 24, 2003. The burn escaped the initial boundaries and 1000 acresm Action in the Record of Decision, Interim Action for Ordnance and Explosives at Ranges 43-48, Range 30.A, and Site OE-16, Former Fort Ord, California (Interim Action ROD; .Army, 2002), and the implementation of MEC remediation under the Interim Acton tetrachloride (CT) detected in three different aquifers up to 550 feet below ground surface (bgs). No records exist to indicate exactly when, how often, or how much CT may have been used, stored, or disposed of; however, by delineating the areas od by the Marina Coast Water District (MCWD) and is pumped from wells that are located east of the OUCTP area screened in the Lower 180-Foot Aquifer. Based on groundwater monitoring data and data provided by the MCWD, these drinking water wells have nnd flame thrower training. Most of this area has been used for military housing for over 40 years. MRS-6-Mine and Booby Trap Training Area: The site is 2 acres in size, and is located in the northwest portion of former Fort Ord near residential housTraining Range and was reportedly used for various training activities including recoilless rifle, machine gun, and other unknown types of training. Recoilless rifles are portable antitank weapons that were either shoulder- or ground-fired, and in soesidential housing. The site is also located south of the Main Garrison and just north of the former Impact Area. MRS-24D will continue to be used for military housing The site was identified as aBooby Traps and squad patrol training area based on revied reuse plans for MRS-32A include maintaining the land as habitat reserve. Based on training maps and interviews, the site may have been used as a tank gunnery range in 1950s, for training with

EDR ID Number Database(s) EPA ID Number

USARMY FORT ORD (Continued)

1000393341

shoulder-launched projectiles in 1950s and 1960s, and a. The site appears to have been used for/or been within the downrange area of small arms ranges from the 1930s until base closure in 1994. No training areas where military munitions would be used were identified on historical training maps. MRS-62-L78 to 1987, where no firing of ammunition was allowed, including pyrotechnics, explosives, or simulators. MRS-66-Signal Corps Small Arms: The site is 41 acres in size, and is located in the northeastern portion of former Fort Ord Plate 2. The majoritiste. Based on frequency of detection and measured concentrations, trichloroethene (TCE) was the most significant groundwater contaminant detected during the remedial investigation. Remedial actions have been implemented to address contaminated grounof Area F. The Army also performed ambient air monitoring in October 2000, November 2000, September 2001 and September 2002 to determine landfill gas dispersion in ambient air on the east side of Area F. The results showed trace concentrations of volroundwater will be discharged to the A-aquifer and Upper 180-foot aquifer by means of recharge systems or reused at the surface. Three previous ESDs to the OU2 ROD have been completed: - Explanation of Significant Differences, Operable Unit 2, Fort O

CERCLIS Assessment History:

DISCOVERY Action: Date Started: Not reported Date Completed: 11/1/1980 0:00:00 Priority Level: Not reported PRELIMINARY ASSESSMENT Action: Date Started: 3/1/1986 0:00:00 Date Completed: 4/1/1986 0:00:00 Priority Level: Low priority for further assessment SITE INSPECTION Action: Date Started: Not reported Date Completed: 6/1/1987 0:00:00 Priority Level: Higher priority for further assessment HRS PACKAGE Action: Date Started: Not reported Date Completed: 6/1/1987 0:00:00 Priority Level: Not reported PROPOSAL TO NPL Action: Date Started: Not reported Date Completed: 7/14/1989 0:00:00 Priority Level: Not reported Action: NPL RP SEARCH Date Started: Not reported 2/20/1990 0:00:00 Date Completed: Priority Level: Not reported FINAL LISTING ON NPL Action: Date Started: Not reported 2/21/1990 0:00:00 Date Completed: Priority Level: Not reported Action: Notice Letters Issued Date Started: Not reported 2/26/1990 0:00:00 Date Completed:

Database(s) EPA ID N

EDR ID Number EPA ID Number

USARMY FORT ORD (Continued)

Priority Level:

Priority Level: Not reported IAG NEGOTIATIONS Action: Date Started: 2/28/1990 0:00:00 Date Completed: 7/23/1990 0:00:00 Priority Level: Not reported FEDERAL INTERAGENCY AGREEMENT Action: Date Started: 7/23/1990 0:00:00 Date Completed: 7/23/1990 0:00:00 Priority Level: Not reported FF RI/FS Action: Date Started: 11/4/1993 0:00:00 Date Completed: 3/15/1994 0:00:00 Priority Level: Not reported RECORD OF DECISION Action: Date Started: Not reported Date Completed: 3/15/1994 0:00:00 Priority Level: Not reported Action: FF RI/FS Date Started: 7/23/1990 0:00:00 Date Completed: 8/23/1994 0:00:00 Priority Level: Not reported Action: RECORD OF DECISION Date Started: Not reported 8/23/1994 0:00:00 Date Completed: Priority Level: Not reported Action: FF REMOVAL Date Started: 7/13/1994 0:00:00 Date Completed: 10/24/1994 0:00:00 Priority Level: Partially Cleaned up Action: FF REMOVAL 7/19/1994 0:00:00 Date Started: Date Completed: 11/10/1994 0:00:00 Priority Level: Partially Cleaned up FF RD Action: 5/17/1994 0:00:00 Date Started: Date Completed: 12/20/1994 0:00:00 Priority Level: Not reported FF RI/FS Action: Date Started: 7/23/1990 0:00:00 Date Completed: 4/13/1995 0:00:00 Priority Level: Not reported RECORD OF DECISION Action: Date Started: Not reported 4/13/1995 0:00:00 Date Completed:

Not reported

Database(s)

EDR ID Number EPA ID Number

1000393341

USARMY FORT ORD (Continued)

Action: Date Started: Date Completed: Priority Level:

Action: Date Started: Explanation Of Significant Differences Not reported 8/23/1995 0:00:00 Not reported

FF RI/FS 7/23/1990 0:00:00 9/29/1995 0:00:00 Not reported

FF RD 9/29/1995 0:00:00 9/29/1995 0:00:00 Not reported

RECORD OF DECISION Not reported 9/29/1995 0:00:00 Not reported

FF RD 9/15/1994 0:00:00 10/25/1995 0:00:00 Not reported

FF RD 9/15/1994 0:00:00 3/7/1996 0:00:00 Not reported

FF RA 6/19/1995 0:00:00 3/7/1996 0:00:00 Not reported

FF RA 7/10/1995 0:00:00 3/7/1996 0:00:00 Not reported

FF RA 6/21/1995 0:00:00 9/19/1996 0:00:00 Not reported

FF RA 7/10/1995 0:00:00 9/19/1996 0:00:00 Not reported

FF RI/FS 7/23/1990 0:00:00 1/17/1997 0:00:00 Not reported

FF RI/FS 7/23/1990 0:00:00

Database(s)

EDR ID Number **EPA ID Number**

USARMY FORT ORD (Continued)

Date Completed: 1/17/1997 0:00:00 Priority Level: Not reported Action: RECORD OF DECISION Date Started: Not reported 1/17/1997 0:00:00 Date Completed: Not reported Priority Level: Action: Explanation Of Significant Differences Date Started: Not reported 1/17/1997 0:00:00 Date Completed: Priority Level: Not reported Action: RECORD OF DECISION Not reported Date Started: 1/17/1997 0:00:00 Date Completed: Priority Level: Not reported Action: FF RA 4/11/1995 0:00:00 Date Started: Date Completed: 1/31/1997 0:00:00 Priority Level: Not reported Action: FF RA 7/1/1996 0:00:00 Date Started: 1/31/1997 0:00:00 Date Completed: Priority Level: Not reported FF RD Action: Date Started: 2/1/1997 0:00:00 Date Completed: 3/5/1997 0:00:00 Priority Level: Not reported FF RD Action: 2/1/1997 0:00:00 Date Started: Date Completed: 3/5/1997 0:00:00 Priority Level: Not reported FF RD Action: 2/1/1997 0:00:00 Date Started: Date Completed: 3/5/1997 0:00:00 Priority Level: Not reported FF RD Action: 2/1/1997 0:00:00 Date Started: Date Completed: 3/5/1997 0:00:00 Priority Level: Not reported FF RA Action: Date Started: 8/1/1995 0:00:00 Date Completed: 4/9/1997 0:00:00 Priority Level: Not reported FF RA Action: 9/2/1994 0:00:00 Date Started:

4/14/1997 0:00:00 Not reported

Date Completed:

Priority Level:

Database(s)

EDR ID Number EPA ID Number

USARMY FORT ORD (Continued)

Action: Date Started: Date Completed: Priority Level: Action:

Date Started: Date Completed: Priority Level:

Action: Date Started: Date Completed: Priority Level:

Action: Date Started: Date Completed: Priority Level:

Action: Date Started: Date Completed: Priority Level:

Action: Date Started: Date Completed: Priority Level:

Action: Date Started: Date Completed: Priority Level:

Action: Date Started: Date Completed: Priority Level:

Action: Date Started: Date Completed: Priority Level:

Action: Date Started: Date Completed: Priority Level:

Action: Date Started: Date Completed: Priority Level:

Action: Date Started: FF RA 6/26/1995 0:00:00 4/14/1997 0:00:00 Not reported

FF RA 7/26/1995 0:00:00 4/14/1997 0:00:00 Not reported

FF RD 1/17/1997 0:00:00 6/3/1997 0:00:00 Not reported

FF RD 2/1/1997 0:00:00 6/9/1997 0:00:00 Not reported

FF RA 3/2/1997 0:00:00 7/22/1997 0:00:00 Not reported

FF RA 5/20/1997 0:00:00 7/23/1997 0:00:00 Not reported

FF RA 7/5/1995 0:00:00 7/28/1997 0:00:00 Not reported

FF RA 2/20/1996 0:00:00 1/13/1998 0:00:00 Not reported

FF RA 4/27/1997 0:00:00 3/18/1998 0:00:00 Not reported

FF RA 6/26/1995 0:00:00 4/6/1998 0:00:00 Not reported

FF REMOVAL 5/8/1998 0:00:00 5/8/1998 0:00:00 Not reported

Restoration Advisory Board 5/10/1994 0:00:00

Database(s)

EDR ID Number EPA ID Number

USARMY FORT ORD (Continued)

Date Completed: Priority Level:

Action: Date Started: Date Completed: Priority Level: 6/1/1999 0:00:00 Not reported FF RA 3/3/1997 0:00:00

9/20/1999 0:00:00 Not reported

FF RA 3/6/1997 0:00:00 9/20/1999 0:00:00 Not reported

FF RA 5/14/1998 0:00:00 9/20/1999 0:00:00 Not reported

FF RA 5/31/1997 0:00:00 9/20/2000 0:00:00 Not reported

FF RA 6/1/1995 0:00:00 2/5/2002 0:00:00 Not reported

FF RA 11/10/1997 0:00:00 2/5/2002 0:00:00 Not reported

FF RI/FS 4/11/2000 0:00:00 7/2/2002 0:00:00 Not reported

RECORD OF DECISION Not reported 7/2/2002 0:00:00 Not reported

TECHNICAL ASSISTANCE GRANT 10/1/1996 0:00:00 8/16/2002 0:00:00 Not reported

FF RI/FS 4/11/2000 0:00:00 9/20/2002 0:00:00 Not reported

FF FIVE-YEAR REVIEW 2/27/2002 0:00:00 9/20/2002 0:00:00 Not reported

Database(s)

EDR ID Number EPA ID Number

USARMY FORT ORD (Continued)

Action:RECODate Started:Not repDate Completed:9/20/20Priority Level:Not repAction:FF RADate Started:8/23/15Date Completed:9/27/20Priority Level:Not repAction:FF RADate Completed:9/27/20Priority Level:Not repAction:FF RADate Started:5/27/20

Date Started: Date Completed: Priority Level:

Action: Date Started: RECORD OF DECISION Not reported 9/20/2002 0:00:00 Not reported

FF RA 8/23/1994 0:00:00 9/27/2002 0:00:00 Not reported

FF RA 5/5/1998 0:00:00 9/27/2002 0:00:00 Not reported

FF REMOVAL 10/26/2001 0:00:00 10/24/2003 0:00:00 Not reported

FF REMOVAL 12/1/2003 0:00:00 12/1/2003 0:00:00 Not reported

Explanation Of Significant Differences Not reported 12/1/2003 0:00:00 Not reported

FF REMOVAL 2/6/2004 0:00:00 5/4/2004 0:00:00 Not reported

FF RA 7/18/1997 0:00:00 3/16/2005 0:00:00 Not reported

FF RI/FS 4/11/2000 0:00:00 4/6/2005 0:00:00 Not reported

RECORD OF DECISION Not reported 4/6/2005 0:00:00 Not reported

Explanation Of Significant Differences Not reported 4/26/2005 0:00:00 Not reported

FF RI/FS 7/29/2002 0:00:00

Database(s)

EDR ID Number EPA ID Number

USARMY FORT ORD (Continued)

 Date Completed:
 5/

 Priority Level:
 No

 Action:
 FF

 Date Started:
 7/

Date Completed: Priority Level:

Action: Date Started: Date Completed: Priority Level: 5/1/2006 0:00:00 Not reported

> FF RD 7/1/2006 0:00:00 8/8/2006 0:00:00 Not reported

Explanation Of Significant Differences Not reported 10/4/2006 0:00:00 Not reported

FF RA 10/24/2003 0:00:00 2/12/2007 0:00:00 Interim RA Report

ADMIN ORDER ON CONSENT Not reported 5/14/2007 0:00:00 Not reported

FF FIVE-YEAR REVIEW 4/2/2007 0:00:00 9/25/2007 0:00:00 Not reported

TECHNICAL ASSISTANCE GRANT 11/1/2007 0:00:00 12/21/2007 0:00:00 Not reported

RECORD OF DECISION Not reported 2/6/2008 0:00:00 Not reported

FF REMOVAL 1/23/2002 0:00:00 5/15/2008 0:00:00 Not reported

FF RI/FS 6/3/2005 0:00:00 5/15/2008 0:00:00 Not reported

RECORD OF DECISION Not reported 5/15/2008 0:00:00 Not reported

FF RI/FS 4/11/2000 0:00:00 8/26/2008 0:00:00 Not reported

Database(s)

EDR ID Number EPA ID Number

USARMY FORT ORD (Continued)

Action: Date Started: Date Completed: Priority Level:

Action: Date Started: RECORD OF DECISION Not reported 8/26/2008 0:00:00 Not reported

FF REMOVAL 12/14/2001 0:00:00 8/28/2008 0:00:00 Not reported

FF RI/FS 3/27/2007 0:00:00 11/21/2008 0:00:00 Not reported

RECORD OF DECISION Not reported 11/21/2008 0:00:00 Not reported

FF RD 5/15/2008 0:00:00 12/10/2008 0:00:00 Not reported

FF REMOVAL 5/20/1994 0:00:00 Not reported Not reported

FF RA 8/23/1994 0:00:00 Not reported Not reported

FF RA 9/29/1995 0:00:00 Not reported Not reported

FF RA 5/17/1997 0:00:00 Not reported Not reported

FF REMOVAL 9/1/1997 0:00:00 Not reported Not reported

FF RA 5/5/1998 0:00:00 Not reported Not reported

FF RA 4/1/1999 0:00:00

Database(s)

EDR ID Number EPA ID Number

USARMY FORT ORD (Continued)

| RMY FORT ORD (Continued) | | |
|--------------------------|----------------------------|--|
| Date Completed: | Not reported | |
| Priority Level: | Not reported | |
| Action: | OPERATIONS AND MAINTENANCE | |
| Date Started: | 9/27/2002 0:00:00 | |
| Date Completed: | Not reported | |
| Priority Level: | Not reported | |
| Action: | OPERATIONS AND MAINTENANCE | |
| Date Started: | 9/27/2002 0:00:00 | |
| Date Completed: | Not reported | |
| Priority Level: | Not reported | |
| Action: | TECHNICAL ASSISTANCE GRANT | |
| Date Started: | 8/15/2003 0:00:00 | |
| Date Completed: | Not reported | |
| Priority Level: | Not reported | |
| Action: | FF RA | |
| Date Started: | 10/19/2006 0:00:00 | |
| Date Completed: | Not reported | |
| Priority Level: | Not reported | |
| Action: | FF RD | |
| Date Started: | 2/6/2008 0:00:00 | |
| Date Completed: | Not reported | |
| Priority Level: | Not reported | |
| Action: | FF RI/FS | |
| Date Started: | 5/24/2008 0:00:00 | |
| Date Completed: | Not reported | |
| Priority Level: | Not reported | |
| Action: | FF RA | |
| Date Started: | 8/1/2008 0:00:00 | |
| Date Completed: | Not reported | |
| Priority Level: | Not reported | |
| Action: | FF RI/FS | |
| Date Started: | 8/1/2008 0:00:00 | |
| Date Completed: | Not reported | |
| Priority Level: | Not reported | |
| Action: | FF RA | |
| Date Started: | 11/25/2008 0:00:00 | |
| Date Completed: | Not reported | |
| Priority Level: | Not reported | |
| Action: | FF RD | |
| Date Started: | 11/25/2008 0:00:00 | |
| Date Completed: | Not reported | |
| Priority Level: | Not reported | |
| Action: | FF RA | |
| Date Started: | 12/10/2008 0:00:00 | |
| Date Completed: | Not reported | |
| Priority Level: | Not reported | |

Database(s)

EDR ID Number EPA ID Number

1000393341

USARMY FORT ORD (Continued)

| Action: | FF RI/FS |
|-----------------|-------------------|
| Date Started: | 2/27/2009 0:00:00 |
| Date Completed: | Not reported |
| Priority Level: | Not reported |
| | |

CORRACTS:

| EPA ID: EPA Region: Area Name: Actual Date: Action: NAICS Code(s): | CA7210020676 09 OU#1 FIRE DRILL AREA 1/1/1988 CA600GW - Stabilization Measures Implemented, Groundwater extraction and treatment 56121 61163 Facilities Support Services |
|--|--|
| Original schedule date: Schedule end date: | Language Schools Not reported Not reported |
| EPA ID: EPA Region: Area Name: Actual Date: Action: | CA7210020676 09 ENTIRE FACILITY 1/1/1996 CA210SF - CA Responsibility Referred To A Non-RCRA Federal Authority, Corrective Action at the facility or area referred to CERCLA |
| NAICS Code(s): Original schedule date: Schedule end date: | 56121 61163 Facilities Support Services Language Schools Not reported Not reported |
| EPA ID: EPA Region: Area Name: Actual Date: Action: NAICS Code(s): Original schedule date: Schedule end date: | CA7210020676 09 BASEWIDE RI SITES 1/13/1997 CA400 - Date For Remedy Selection (CM Imposed) 56121 61163 Facilities Support Services Language Schools Not reported Not reported |
| EPA ID: EPA Region: Area Name: Actual Date: Action: NAICS Code(s): Original schedule date: Schedule end date: | CA7210020676 09 BASEWIDE RI SITES 1/13/1997 CA200 - RFI Approved 56121 61163 Facilities Support Services Language Schools Not reported Not reported |
| EPA ID: EPA Region: | CA7210020676 09 |

Database(s)

EDR ID Number EPA ID Number

1000393341

USARMY FORT ORD (Continued)

| Area Name: | BASEWIDE RI SITES |
|---|---|
| Actual Date: Action: | 1/13/1997 CA350 - CMS Approved |
| NAICS Code(s): | 56121 61163 |
| | Facilities Support Services Language Schools |
| Original schedule date: | Not reported |
| Schedule end date: | Not reported |
| EPA ID: | CA7210020676 |
| EPA Region: Area Name: | 09 ENTIRE FACILITY |
| Actual Date: | 1/17/1995 |
| Action: | CA075HI - CA Prioritization, Facility or area was assigned a high |
| NAICS Code(s): | corrective action priority 56121 61163 |
| 10,100,0000(0). | Facilities Support Services |
| | Language Schools |
| Original schedule date: Schedule end date: | Not reported Not reported |
| | |
| EPA ID: EPA Region: | CA7210020676 09 |
| Area Name: | ENTIRE FACILITY |
| Actual Date: | 4/8/1998 |
| Action: | CA225NR - Stabilization Measures Evaluation, This facility is, not |
| | amenable to stabilization activity at the, present time for reasons |
| | other than (1) it appears to be technically, infeasible or inappropriate (NF) or (2) there is a lack of technical, information |
| | (IN). Reasons for this conclusion may be the status of, closure at the |
| | facility, the degree of risk, timing considerations, the status of |
| | corrective action work at the facility, or other, administrative considerations |
| NAICS Code(s): | 56121 61163 |
| | Facilities Support Services |
| Original ashadula data: | Language Schools |
| Original schedule date: Schedule end date: | Not reported |
| | |
| EPA ID: EPA Region: | CA7210020676 09 |
| Area Name: | ENTIRE FACILITY |
| Actual Date: | 4/8/1998 |
| Action: | CA750NO - Migration of Contaminated Groundwater under Control, |
| | Unacceptable migration of contaminated groundwater is observed or expected |
| NAICS Code(s): | 56121 61163 |
| | Facilities Support Services |
| Original schedule date: | Language Schools |
| Schedule end date: | Not reported |
| | |
| EPA ID: EPA Region: | CA7210020676 09 |
| Area Name: | ENTIRE FACILITY |
| Actual Date: | 4/8/1998 |
| Action: | CA725NO - Current Human Exposures Under Control, Current human |
| | |

Database(s)

EDR ID Number EPA ID Number

1000393341

USARMY FORT ORD (Continued)

| (| ·····, |
|--|---|
| NAICS Code(s): | exposures are NOT under control 56121 61163 Facilities Support Services |
| Original schedule date: Schedule end date: | Language Schools Not reported Not reported |
| EPA ID: EPA Region: Area Name: Actual Date: Action: NAICS Code(s): Original schedule date: Schedule end date: | CA7210020676 09 ENTIRE FACILITY 4/8/1998 CA210 - CA Responsibility Referred To A Non-RCRA Federal Authority 56121 61163 Facilities Support Services Language Schools Not reported Not reported |
| EPA ID: EPA Region: Area Name: Actual Date: Action: | CA7210020676 09 ENTIRE FACILITY 5/22/2000 CA750NO - Migration of Contaminated Groundwater under Control, Unacceptable migration of contaminated groundwater is observed or expected |
| NAICS Code(s): | 56121 61163 Facilities Support Services Language Schools |
| Original schedule date: Schedule end date: | Not reported Not reported |
| EPA ID: EPA Region: Area Name: Actual Date: Action: NAICS Code(s): | CA7210020676 09 ENTIRE FACILITY 5/22/2000 CA725NO - Current Human Exposures Under Control, Current human exposures are NOT under control 56121 61163 Facilities Support Services Language Schools |
| Original schedule date: Schedule end date: | |
| EPA ID: EPA Region: Area Name: Actual Date: Action: NAICS Code(s): | CA7210020676 09 ENTIRE FACILITY 7/23/1990 CA250 - CMS Imposition 56121 61163 Facilities Support Services Language Schools |
| Original schedule date: Schedule end date: | Not reported Not reported |
| EPA ID: EPA Region: Area Name: | CA7210020676 09 ENTIRE FACILITY |

Database(s)

EDR ID Number EPA ID Number

1000393341

USARMY FORT ORD (Continued)

| Actual Date: | 7/23/1990 |
|---|---|
| Action: NAICS Code(s): | CA100 - RFI Imposition 56121 61163 Facilities Support Services Language Schools |
| Original schedule date: Schedule end date: | |
| EPA ID: EPA Region: Area Name: Actual Date: Action: NAICS Code(s): | CA7210020676 09 ENTIRE FACILITY 8/8/1996 CA050RF - RFA Completed, Assessment was an RFA 56121 61163 Facilities Support Services Language Schools |
| Original schedule date: Schedule end date: | |
| EPA ID: EPA Region: Area Name: Actual Date: Action: NAICS Code(s): | CA7210020676 09 OU#1 FIRE DRILL AREA 12/1/1988 CA650 - Stabilization Construction Completed 56121 61163 Facilities Support Services |
| Original schedule date: Schedule end date: | Language Schools Not reported Not reported |
| EPA ID: EPA Region: Area Name: Actual Date: Action: NAICS Code(s): | CA7210020676 09 ENTIRE FACILITY 12/1/1991 CA300 - CMS Workplan Approved 56121 61163 Facilities Support Services |
| Original schedule date: Schedule end date: | Language Schools Not reported Not reported |
| EPA ID: EPA Region: Area Name: Actual Date: Action: NAICS Code(s): | CA7210020676 09 ENTIRE FACILITY 12/1/1991 CA150 - RFI Workplan Approved 56121 61163 Facilities Support Services |
| Original schedule date: Schedule end date: | Language Schools Not reported Not reported |
| US ENG CONTROLS: EPA ID: Site ID: Name: Address: | CA7210020676 0902783 FORT ORD FORMER ARMY BASE FORT ORD |

Database(s)

EDR ID Number EPA ID Number

USARMY FORT ORD (Continued)

MARINA, CA 93933 EPA Region: 09 County: MONTEREY Event Code: Not reported Actual Date: Not reported Action ID: 003 Explanation Of Significant Differences Action Name: Action Completion date: 12/1/2003 Planned Complet. date: Not reported Operable Unit: 03 Contaminated Media : Soil Engineering Control: Disposal Action ID: 003 Action Name: **Explanation Of Significant Differences** Action Completion date: 12/1/2003 Planned Complet. date: Not reported Operable Unit: 03 Contaminated Media : Soil Engineering Control: Excavation Action ID: 004 Action Name: **Explanation Of Significant Differences** Action Completion date: 4/26/2005 Planned Complet. date: Not reported Operable Unit: 08 Contaminated Media : Debris Engineering Control: No Action Action ID: 001 Action Name: RECORD OF DECISION Action Completion date: 3/15/1994 Planned Complet. date: 3/31/1994 Operable Unit: 04 Contaminated Media : Soil Engineering Control: Bioremediation Treatment, (N.O.S.) Action ID: 001 RECORD OF DECISION Action Name: Action Completion date: 3/15/1994 Planned Complet. date: 3/31/1994 Operable Unit: 04 Contaminated Media : Soil Engineering Control: Disposal Action ID: 001 RECORD OF DECISION Action Name: Action Completion date: 3/15/1994 Planned Complet. date: 3/31/1994 Operable Unit: 04 Contaminated Media : Soil Engineering Control: Excavation Action ID: 001

Action ID: 001 Action Name: RECORD OF DECISION Action Completion date: 3/15/1994

Database(s)

EDR ID Number EPA ID Number

USARMY FORT ORD (Continued)

Planned Complet. date: 3/31/1994 Operable Unit: 04 Contaminated Media : Soil Engineering Control: Liner Action ID: 001 **RECORD OF DECISION** Action Name: Action Completion date: 3/15/1994 Planned Complet. date: 3/31/1994 Operable Unit: 04 Contaminated Media : Soil Engineering Control: Monitoring Action ID: 001 RECORD OF DECISION Action Name: Action Completion date: 3/15/1994 Planned Complet. date: 3/31/1994 Operable Unit: 04 Contaminated Media : Soil Engineering Control: Recycling Action ID: 001 Action Name: RECORD OF DECISION Action Completion date: 3/15/1994 Planned Complet. date: 3/31/1994 Operable Unit: 04 Contaminated Media : Soil Engineering Control: Soil Vapor Extraction (ex-situ) Action ID: 001 Action Name: RECORD OF DECISION Action Completion date: 3/15/1994 Planned Complet. date: 3/31/1994 Operable Unit: 04 Contaminated Media : Soil Engineering Control: Storage - Temporary Action ID: 002 **RECORD OF DECISION** Action Name: Action Completion date: 8/23/1994 Planned Complet. date: 9/30/1994 Operable Unit: 02 Contaminated Media : Groundwater Engineering Control: Carbon Adsorption Action ID: 002 Action Name: RECORD OF DECISION Action Completion date: 8/23/1994

Action Completion date:8/23/1994Planned Complet. date:9/30/1994Operable Unit:02Contaminated Media:GroundwaterEngineering Control:Discharge

Action ID:002Action Name:RECORD OF DECISIONAction Completion date:8/23/1994Planned Complet. date:9/30/1994

Database(s)

EDR ID Number EPA ID Number

USARMY FORT ORD (Continued)

Operable Unit: 02 Contaminated Media : Groundwater Engineering Control: Monitoring Action ID: 002 **RECORD OF DECISION** Action Name: Action Completion date: 8/23/1994 Planned Complet. date: 9/30/1994 Operable Unit: 02 Contaminated Media : Groundwater Engineering Control: Reinjection Action ID: 002 Action Name: RECORD OF DECISION Action Completion date: 8/23/1994 Planned Complet. date: 9/30/1994 Operable Unit: 02 Contaminated Media : Soil Engineering Control: Cap Action ID: 002 **RECORD OF DECISION** Action Name: Action Completion date: 8/23/1994 Planned Complet. date: 9/30/1994 Operable Unit: 02 Contaminated Media : Solid Waste Engineering Control: Cap Action ID: 003 RECORD OF DECISION Action Name: Action Completion date: 4/13/1995 Planned Complet. date: 6/30/1995 Operable Unit: 05 Contaminated Media : Groundwater Engineering Control: Monitoring Action ID: 004 RECORD OF DECISION Action Name: Action Completion date: 9/29/1995 Planned Complet. date: 9/30/1995 Operable Unit: 01 Contaminated Media : Groundwater Engineering Control: Carbon Adsorption Action ID: 004 RECORD OF DECISION Action Name: Action Completion date: 9/29/1995 Planned Complet. date: 9/30/1995 Operable Unit: 01 Contaminated Media : Groundwater Engineering Control: Extraction Action ID: 004 Action Name: RECORD OF DECISION Action Completion date: 9/29/1995 Planned Complet. date: 9/30/1995

01

Operable Unit:

Database(s)

EDR ID Number EPA ID Number

USARMY FORT ORD (Continued)

| | nueu) |
|---|---------------------------|
| Contaminated Media : Engineering Control: | Groundwater Monitoring |
| Action ID: Action Name: Action Completion date: Planned Complet. date: Operable Unit: Contaminated Media : Engineering Control: | |
| Action ID: Action Name: Action Completion date: Planned Complet. date: Operable Unit: Contaminated Media : Engineering Control: | |
| Action ID: Action Name: Action Completion date: Planned Complet. date: Operable Unit: Contaminated Media : Engineering Control: | |
| Action ID: Action Name: Action Completion date: Planned Complet. date: Operable Unit: Contaminated Media : Engineering Control: | |
| Action ID: Action Name: Action Completion date: Planned Complet. date: Operable Unit: Contaminated Media : Engineering Control: | |
| Action ID: Action Name: Action Completion date: Planned Complet. date: Operable Unit: Contaminated Media : Engineering Control: | |
| Action ID: Action Name: Action Completion date: Planned Complet. date: Operable Unit: Contaminated Media : | |

Contaminated Media : Soil

Database(s)

EDR ID Number EPA ID Number

USARMY FORT ORD (Continued)

Engineering Control: Disposal

Action ID:005Action Name:RECORD OF DECISIONAction Completion date:1/17/1997Planned Complet. date:3/31/1997Operable Unit:03Contaminated Media :SoilEngineering Control:Excavation

Action ID:005Action Name:RECORD OF DECISIONAction Completion date:1/17/1997Planned Complet. date:3/31/1997Operable Unit:03Contaminated Media:SoilEngineering Control:No Further Action

Action ID:006Action Name:RECORD OF DECISIONAction Completion date:1/17/1997Planned Complet. date:3/31/1997Operable Unit:07Contaminated Media :SoilEngineering Control:Disposal

Action ID:006Action Name:RECORD OF DECISIONAction Completion date:1/17/1997Planned Complet. date:3/31/1997Operable Unit:07Contaminated Media:SoilEngineering Control:Excavation

Action ID:006Action Name:RECORD OF DECISIONAction Completion date:1/17/1997Planned Complet. date:3/31/1997Operable Unit:07Contaminated Media:SoilEngineering Control:Revegetation

Action ID:008Action Name:RECORD OF DECISIONAction Completion date:7/2/2002Planned Complet. date:9/30/2002Operable Unit:08Contaminated Media :Solid WasteEngineering Control:No Action

Action ID:009Action Name:RECORD OF DECISIONAction Completion date:4/6/2005Planned Complet. date:4/1/2005Operable Unit:09Contaminated Media:SoilEngineering Control:No Further Action

Database(s)

EDR ID Number EPA ID Number

USARMY FORT ORD (Continued)

Action ID: 011 RECORD OF DECISION Action Name: Action Completion date: 5/15/2008 Planned Complet. date: 5/30/2008 Operable Unit: 11 Contaminated Media : Solid Waste Engineering Control: Other, (N.O.S.) Action ID: 013 Action Name: RECORD OF DECISION Action Completion date: 9/20/2002 Planned Complet. date: Not reported Operable Unit: 10 Contaminated Media : Solid Waste Engineering Control, (N.O.S.) Engineering Control: Action ID: 013 **RECORD OF DECISION** Action Name: Action Completion date: 9/20/2002 Planned Complet. date: Not reported Operable Unit: 10 Contaminated Media : Solid Waste Engineering Control: Excavation Action ID: 013 Action Name: RECORD OF DECISION Action Completion date: 9/20/2002 Planned Complet. date: Not reported Operable Unit: 10 Contaminated Media : Solid Waste Engineering Control: Explosive/Unexplosive Ordnance Action ID: 013 **RECORD OF DECISION** Action Name: Action Completion date: 9/20/2002 Planned Complet. date: Not reported Operable Unit: 10 Contaminated Media : Solid Waste Engineering Control: Open Burn/Open Detonation Action ID: 013 Action Name: **RECORD OF DECISION** Action Completion date: 9/20/2002 Planned Complet. date: Not reported Operable Unit: 10 Contaminated Media : Solid Waste Engineering Control: Population Relocation, Temporary Action ID: 014 Action Name: RECORD OF DECISION Action Completion date: 2/6/2008 Planned Complet. date: 12/31/2007 Operable Unit: 12 Contaminated Media : Groundwater Engineering Control: Bioremediation (In-Situ)

Action ID:

014

Database(s)

EDR ID Number EPA ID Number

USARMY FORT ORD (Continued)

| SARMITTORTORD (Continued) | | | |
|---|---|--|--|
| Action Name: Action Completion date: Planned Complet. date: Operable Unit: Contaminated Media : Engineering Control: | 12/31/2007 12 Groundwater | | |
| Action ID: Action Name: Action Completion date: Planned Complet. date: Operable Unit: Contaminated Media : Engineering Control: | 12/31/2007 12 Groundwater | | |
| Action ID: Action Name: Action Completion date: Planned Complet. date: Operable Unit: Contaminated Media : Engineering Control: | 12/31/2007 12 | | |
| Action ID: Action Name: Action Completion date: Planned Complet. date: Operable Unit: Contaminated Media : Engineering Control: | 12/31/2007 12 Groundwater | | |
| US INST CONTROL: EPA ID: Site ID: Name: Action Name: Address: EPA Region: County: Event Code: Inst. Control: Actual Date: Complet. Date: Operable Unit: Contaminated Media : | CA7210020676 0902783 FORT ORD RECORD OF DECISION FORMER ARMY BASE FORT ORD MARINA, CA 93933 09 MONTEREY Not reported Water Supply Use Restriction Not reported 08/23/94 02 Groundwater | | |
| EPA ID: Site ID: Name: Action Name: Address: EPA Region: County: Event Code: | CA7210020676 0902783 FORT ORD RECORD OF DECISION FORMER ARMY BASE FORT ORD MARINA, CA 93933 09 MONTEREY Not reported | | |

Database(s)

EDR ID Number EPA ID Number

USARMY FORT ORD (Continued)

| RINT FORT ORD (Cont | inueuj |
|----------------------|---|
| Inst. Control: | Deed Restriction |
| Actual Date: | Not reported |
| Complet. Date: | 08/23/94 |
| Operable Unit: | 02 |
| Contaminated Media : | Soil |
| EPA ID: | CA7210020676 |
| Site ID: | 0902783 |
| Name: | FORT ORD |
| Action Name: | RECORD OF DECISION |
| Address: | FORMER ARMY BASE FORT ORD MARINA, CA 93933 |
| EPA Region: | 09 |
| County: | MONTEREY |
| Event Code: | Not reported |
| Inst. Control: | Deed Restriction |
| Actual Date: | Not reported |
| Complet. Date: | 08/23/94 |
| Operable Unit: | 02 |
| Contaminated Media : | Solid Waste |
| EPA ID: | CA7210020676 |
| Site ID: | 0902783 |
| Name: | FORT ORD |
| Action Name: | RECORD OF DECISION |
| Address: | FORMER ARMY BASE FORT ORD |
| | MARINA, CA 93933 |
| EPA Region: | 09 |
| County: | MONTEREY |
| Event Code: | Not reported |
| Inst. Control: | Deed Restriction |
| Actual Date: | Not reported |
| Complet. Date: | 01/17/97 |
| Operable Unit: | 03 |
| Contaminated Media : | Groundwater |
| EPA ID: | CA7210020676 |
| Site ID: | 0902783 |
| Name: | FORT ORD |
| Action Name: | RECORD OF DECISION |
| Address: | FORMER ARMY BASE FORT ORD |
| | MARINA, CA 93933 |
| EPA Region: | 09 |
| County: | MONTEREY |
| Event Code: | Not reported |
| Inst. Control: | Water Supply Use Restriction |
| Actual Date: | Not reported |
| Complet. Date: | 01/17/97 |
| Operable Unit: | 03 |
| Contaminated Media : | Groundwater |
| EPA ID: | CA7210020676 |
| Site ID: | 0902783 |
| Name: | FORT ORD |
| Action Name: | RECORD OF DECISION |
| Address: | FORMER ARMY BASE FORT ORD |
| | MARINA, CA 93933 |
| | |

Database(s)

EDR ID Number EPA ID Number

1000393341

| EPA Region: County: Event Code: Inst. Control: Actual Date: Complet. Date: Operable Unit: Contaminated Media : | 09 MONTEREY Not reported Deed Restriction Not reported 01/17/97 03 Soil |
|---|--|
| EPA ID: | CA7210020676 |
| Site ID: | 0902783 |
| Name: | FORT ORD |
| Action Name: | RECORD OF DECISION |
| Address: | FORMER ARMY BASE FORT ORD |
| EPA Region: | MARINA, CA 93933 09 |
| County: | MONTEREY |
| Event Code: | Not reported |
| Inst. Control: | Building, demolition, or excavation regulation |
| Actual Date: | Not reported |
| Complet. Date: | 05/15/08 |
| Operable Unit: | 11 |
| Contaminated Media : | Solid Waste |
| EPA ID: | CA7210020676 |
| Site ID: | 0902783 |
| Name: | FORT ORD |
| Action Name: | RECORD OF DECISION |
| Address: | FORMER ARMY BASE FORT ORD |
| | MARINA, CA 93933 |
| EPA Region: | 09 |
| County: | MONTEREY |
| Event Code: | Not reported |
| Inst. Control: | Zoning regulation |
| Actual Date: | Not reported |
| Complet. Date: | 05/15/08 |

USARMY FORT ORD (Continued)

Operable Unit:

Action Name: Address:

EPA Region:

Inst. Control: Actual Date:

Complet. Date:

Operable Unit:

Contaminated Media :

County: Event Code:

EPA ID:

Site ID:

Name:

EPA ID:

Site ID:

Name:

Contaminated Media :

11

09

12

Solid Waste

0902783

FORT ORD

MONTEREY

Not reported Deed Notices

Not reported

Groundwater

CA7210020676

02/06/08

0902783 FORT ORD

CA7210020676

RECORD OF DECISION

MARINA, CA 93933

FORMER ARMY BASE FORT ORD

TC2696391.2s Page 60

Database(s)

EDR ID Number EPA ID Number

USARMY FORT ORD (Continued)

| Action Name: Address: EPA Region: County: Event Code: Inst. Control: Actual Date: Complet. Date: Operable Unit: Contaminated Media : | RECORD OF DECISION FORMER ARMY BASE FORT ORD MARINA, CA 93933 09 MONTEREY Not reported Groundwater use/well drilling regulation Not reported 02/06/08 12 Groundwater |
|---|---|
| EPA ID: Site ID: Name: Action Name: Address: EPA Region: County: Event Code: Inst. Control: Actual Date: Complet. Date: Operable Unit: Contaminated Media : | CA7210020676 0902783 FORT ORD RECORD OF DECISION FORMER ARMY BASE FORT ORD MARINA, CA 93933 09 MONTEREY Not reported Building, demolition, or excavation regulation Not reported 08/26/08 10 Solid Waste |
| EPA ID: Site ID: Name: Action Name: Address: EPA Region: County: Event Code: Inst. Control: Actual Date: Complet. Date: Operable Unit: Contaminated Media : | CA7210020676 0902783 FORT ORD RECORD OF DECISION FORMER ARMY BASE FORT ORD MARINA, CA 93933 09 MONTEREY Not reported Zoning regulation Not reported 08/26/08 10 Solid Waste |

ROD:

Full-text of USEPA Record of Decision(s) is available from EDR.

FINDS:

Registry ID: 110000874929

Environmental Interest/Information System

NCDB (National Compliance Data Base) supports implementation of the Federal Insecticide, Fungicide, and Rodenticide Act (FIFRA) and the Toxic Substances Control Act (TSCA). The system tracks inspections in regions and states with cooperative agreements, enforcement actions, and settlements.

1

MAP FINDINGS

Database(s) EPA ID N

EDR ID Number EPA ID Number

USARMY FORT ORD (Continued)

BUILDING 4493.3 & 4493.5

RCRAInfo is a national information system that supports the Resource Conservation and Recovery Act (RCRA) program through the tracking of events and activities related to facilities that generate, transport, and treat, store, or dispose of hazardous waste. RCRAInfo allows RCRA program staff to track the notification, permit, compliance, and corrective action activities required under RCRA.

CERCLIS (Comprehensive Environmental Response, Compensation, and Liability Information System) is the Superfund database that is used to support management in all phases of the Superfund program. The system contains information on all aspects of hazardous waste sites, including an inventory of sites, planned and actual site activities, and financial information.

LUST S102556674 MCS N/A

| , NW < 1/8 0.104 mi. 551 ft. | BLDG 4493 8TH AVE FORT ORD, CA 93941 | MCS N/A |
|--|---|--|
| Relative: Lower | LUST REG 3: Region: | 3 Control Coast Region |
| Actual: 88 ft. | Regional Board: Facility County: Status: Case Number: Local Case Num: Case Type: Substance: Quantity: Abatement Method: Global ID: Leak Source: Leak Cause: How Stopped: How Discovered: Release Date: Discovered Date: Enter Date: Stop Date: Review Date: Enforce Date: Close Date: Enforce Date: Close Date: Enforcement Type: Responsible Party: RP Address: Contact: Cross Street: Local Agency: Lead Agency: Staff Initials: Confirm Leak: Workplan: Prelim Assess: Pollution Char: | Central Coast Region Montrey Case Closed 2832 Not reported S Diesel Not reported Excavate and Treat - remove contaminated soil and treat (includes spreading or land farming) T0605300189 UNK UNK UNK Not reported Tank Closure 05/15/1997 Not reported 05/23/1997 Not reported 05/23/1997 Not reported // Not reported 12/16/98 Not reported Not rep |
| | Remedial Plan: Remedial Action: | Not reported Not reported |

Database(s)

EDR ID Number EPA ID Number

BUILDING 4493.3 & 4493.5 (Continued)

S102556674

| | | , | |
|---|-------------------------|---------------|--|
| | Monitoring: | / / | |
| | Pilot Program: | UST | |
| | Interim Action: | 0 | |
| | Funding: | 0 | |
| | MTBE Class: | * | |
| | Max MTBE Grnd Wtr: | Not reported | |
| | Max MTBE Soil: | Not reported | |
| | Max MTBE Data: | / / | |
| | MTBE Tested: | NRQ | |
| | Lat/Long: | | / -121.8007617 |
| | Soil Qualifier: | Not reported | |
| | Grnd Wtr Qualifier: | Not reported | |
| | Mtbe Concentratn: | 0 | |
| | Mtbe Fuel: | 0 | |
| | Org Name: | Not reported | |
| | Basin Plan: | 9.50 | |
| | Beneficial: | Not reported | |
| | Priority: | 3A3 | |
| | UST Cleanup Fund ID: | | |
| | Suspended: | Not reported | |
| | Operator: | Not reported | |
| | Water System: | | POM ENVIR & NAT RESOURCES |
| | Well Name: | WELL 18 - A | |
| | Distance From Well: | 0 | BANDONED |
| | Assigned Name: | 14S/02E-31N | |
| | | | ED CLOSURE IN LETTERS DATED MARCH 3, 1995 AND AUGUST 22, |
| | | | ATIVELY DETERMINED CLOSURE DATE |
| | 1990 | | |
| | | | |
| M | CS: | | |
| | Global Id: | | T0605300189 |
| | Latitude: | | 36.6242 |
| | Longitude: | | -121.780801 |
| | Case Type: | | Military UST Site |
| | Status: | | Completed - Case Closed |
| | Status Date: | | 1998-12-16 00:00:00 |
| | Lead Agency: | | MONTEREY COUNTY |
| | Caseworker: | | Not reported |
| | Local Agency: | | MONTEREY COUNTY |
| | RB Case Number: | | 2832 |
| | LOC Case Number: | | Not reported |
| | File Location: | | Not reported |
| | Potential Media Affect: | | Soil |
| | Potential Contaminants | s of Concern: | Diesel |
| | Site History: | | Not reported |
| | | | |

2FORT ORD - UNIVERSITY VILLAGES (VCA)NE8TH STREET / 1ST STREET TO THE SOUTH AND HWY 1 TO1/8-1/4CITY OF MARINA, CA 939330.137 mi.

0.137 mi. 724 ft.

| Relative: Higher | ENVIROSTOR: Site Type: | Federal Superfund |
|---------------------|---------------------------|-------------------|
| J | Site Type Detailed: | Closed Base |
| Actual: | Acres: | 0.01 |
| 111 ft. | NPL: | YES |
| | Regulatory Agencies: | SMBRP |

ENVIROSTOR S107736352 N/A

Database(s)

EDR ID Number EPA ID Number

FORT ORD - UNIVERSITY VILLAGES (VCA) (Continued)

Lead Agency: SMBRP Program Manager: THERESA MCGARRY Supervisor: **Charles Ridenour** Division Branch: Sacramento Facility ID: 80001188 Site Code: 201615 Assembly: 27 Senate: 15 Voluntary Cleanup Program Special Program: Status: Inactive - Action Required 2009-06-02 00:00:00 Status Date: Restricted Use: NO NONE SPECIFIED Site Mgmt. Req.: Funding: Other Non-Military Funds Latitude: 36.6612931089799 Longitude: -121.814346313477 APN: NONE SPECIFIED RESIDENTIAL AREA, RESIDENTIAL AREA, RESIDENTIAL AREA Past Use: Potential COC: 30013, 30013, 30013 30013-NO,, ,30013,, ,30013-NO Confirmed COC: Potential Description: SOIL, SOIL, NMA Alias Name: 80001188 Alias Type: Envirostor ID Number Alias Name: 110033614747 Alias Type: EPA (FRS #) Alias Name: 201615 Alias Type: Project Code (Site Code) Completed Info: Completed Area Name: PROJECT WIDE Not reported Completed Sub Area Name: Completed Document Type: Removal Action Workplan Completed Date: 2006-05-30 00:00:00 Completed Area Name: University Villages VCA Completed Sub Area Name: Not reported Completed Document Type: Technical Workplan Completed Date: 2006-03-01 00:00:00 Completed Area Name: University Villages VCA Not reported Completed Sub Area Name: Technical Workplan Completed Document Type: Completed Date: 2006-03-01 00:00:00 Completed Area Name: University Villages VCA Completed Sub Area Name: Not reported Completed Document Type: **Removal Action Completion Report** Completed Date: 2008-02-07 00:00:00 PROJECT WIDE Completed Area Name: Completed Sub Area Name: Not reported Completed Document Type: Voluntary Cleanup Agreement Completed Date: 2006-02-04 00:00:00 Completed Area Name: University Villages VCA Completed Sub Area Name: Not reported Completed Document Type: **Environmental Assessment** Completed Date: 2006-05-30 00:00:00

S107736352

EDR ID Number Database(s) EPA ID Number

FORT ORD - UNIVERSITY VILLAGES (VCA) (Continued)

| Future Area Name: | Not reported |
|-------------------------|--------------|
| Future Sub Area Name: | Not reported |
| Future Document Type: | Not reported |
| Future Due Date: | Not reported |
| Schedule Area Name: | Not reported |
| Schedule Sub Area Name: | Not reported |
| Schedule Document Type: | Not reported |
| Schedule Due Date: | Not reported |
| Schedule Revised Date: | Not reported |

S107736352

ORPHAN SUMMARY

| City | EDR ID | Site Name | Site Address | Zip | Database(s) |
|-----------|------------|-----------------------------------|----------------------------|-------|-------------------------|
| CARMEL | S102509571 | HIGHLANDS SA WWTP | RT 1 | 93933 | HIST CORTESE, LUST |
| CARMEL | S105023083 | POINT LOBOS STATE RESERVE | RT. 1 BOX 62 | 93933 | HIST CORTESE |
| MARINA | S107138443 | RMC PACIFIC MATERIALS | HWY 1 | 93933 | LUST |
| MARINA | S108974304 | FORT ORD STATE PARK-MOU WITH DPR | 1 AND 8TH ST | 93933 | Cortese, ENVIROSTOR |
| MARINA | S102628500 | BUILDING 4493-4 | BLDG 4493 8TH AVE | 93933 | HIST CORTESE, LUST, MCS |
| MARINA | S101612179 | MARINA DISPOSAL SITE | DEL MONTE BLVD & HWY 1 | 93933 | CA WDS, WMUDS/SWAT, LDS |
| MARINA | 1003878860 | MARINA WELL #9 | 1 MI E OF & DEL MONTE BLVD | 93933 | CERC-NFRAP |
| MARINA | S108054425 | OLSON ELEMENTARY SCHOOL EXPANSION | 175011 STREET | 93933 | SCH, ENVIROSTOR |
| SAND CITY | S106203336 | SAND CITY DUMP SITE | HWY 1 | 93955 | CA WDS, LDS |
| SAND CITY | S103619355 | DBO DEVELOPMENT #25 | 5TH & METZ RD | 93955 | HAZNET |

To maintain currency of the following federal and state databases, EDR contacts the appropriate governmental agency on a monthly or quarterly basis, as required.

Number of Days to Update: Provides confirmation that EDR is reporting records that have been updated within 90 days from the date the government agency made the information available to the public.

STANDARD ENVIRONMENTAL RECORDS

Federal NPL site list

NPL: National Priority List

National Priorities List (Superfund). The NPL is a subset of CERCLIS and identifies over 1,200 sites for priority cleanup under the Superfund Program. NPL sites may encompass relatively large areas. As such, EDR provides polygon coverage for over 1,000 NPL site boundaries produced by EPA's Environmental Photographic Interpretation Center (EPIC) and regional EPA offices.

Date of Government Version: 11/01/2009 Date Data Arrived at EDR: 11/13/2009 Date Made Active in Reports: 01/11/2010 Number of Days to Update: 59 Source: EPA Telephone: N/A Last EDR Contact: 01/14/2010 Next Scheduled EDR Contact: 04/26/2010 Data Release Frequency: Quarterly

NPL Site Boundaries

Sources:

EPA's Environmental Photographic Interpretation Center (EPIC) Telephone: 202-564-7333

EPA Region 1 Telephone 617-918-1143

EPA Region 3 Telephone 215-814-5418

EPA Region 4 Telephone 404-562-8033

EPA Region 5 Telephone 312-886-6686

EPA Region 10 Telephone 206-553-8665

Proposed NPL: Proposed National Priority List Sites

A site that has been proposed for listing on the National Priorities List through the issuance of a proposed rule in the Federal Register. EPA then accepts public comments on the site, responds to the comments, and places on the NPL those sites that continue to meet the requirements for listing.

EPA Region 6

EPA Region 7

EPA Region 8

EPA Region 9

Telephone: 214-655-6659

Telephone: 913-551-7247

Telephone: 303-312-6774

Telephone: 415-947-4246

Date of Government Version: 11/01/2009 Date Data Arrived at EDR: 11/13/2009 Date Made Active in Reports: 01/11/2010 Number of Days to Update: 59

Source: EPA Telephone: N/A Last EDR Contact: 01/14/2010 Next Scheduled EDR Contact: 04/26/2010 Data Release Frequency: Quarterly

NPL LIENS: Federal Superfund Liens

Federal Superfund Liens. Under the authority granted the USEPA by CERCLA of 1980, the USEPA has the authority to file liens against real property in order to recover remedial action expenditures or when the property owner received notification of potential liability. USEPA compiles a listing of filed notices of Superfund Liens.

Date of Government Version: 10/15/1991 Date Data Arrived at EDR: 02/02/1994 Date Made Active in Reports: 03/30/1994 Number of Days to Update: 56 Source: EPA Telephone: 202-564-4267 Last EDR Contact: 08/17/2009 Next Scheduled EDR Contact: 11/16/2009 Data Release Frequency: No Update Planned

Federal Delisted NPL site list

DELISTED NPL: National Priority List Deletions

The National Oil and Hazardous Substances Pollution Contingency Plan (NCP) establishes the criteria that the EPA uses to delete sites from the NPL. In accordance with 40 CFR 300.425.(e), sites may be deleted from the NPL where no further response is appropriate.

Date of Government Version: 11/01/2009 Date Data Arrived at EDR: 11/13/2009 Date Made Active in Reports: 01/11/2010 Number of Days to Update: 59 Source: EPA Telephone: N/A Last EDR Contact: 01/14/2010 Next Scheduled EDR Contact: 04/26/2010 Data Release Frequency: Quarterly

Federal CERCLIS list

CERCLIS: Comprehensive Environmental Response, Compensation, and Liability Information System CERCLIS contains data on potentially hazardous waste sites that have been reported to the USEPA by states, municipalities, private companies and private persons, pursuant to Section 103 of the Comprehensive Environmental Response, Compensation, and Liability Act (CERCLA). CERCLIS contains sites which are either proposed to or on the National Priorities List (NPL) and sites which are in the screening and assessment phase for possible inclusion on the NPL.

Date of Government Version: 06/30/2009 Date Data Arrived at EDR: 08/11/2009 Date Made Active in Reports: 09/21/2009 Number of Days to Update: 41 Source: EPA Telephone: 703-412-9810 Last EDR Contact: 02/09/2010 Next Scheduled EDR Contact: 04/12/2010 Data Release Frequency: Quarterly

FEDERAL FACILITY: Federal Facility Site Information listing

A listing of NPL and Base Realighnment & Closure sites found in the CERCLIS database where FERRO is involved in cleanup projects.

Date of Government Version: 10/03/2008 Date Data Arrived at EDR: 07/10/2009 Date Made Active in Reports: 09/29/2009 Number of Days to Update: 81 Source: Environmental Protection Agency Telephone: 703-603-8704 Last EDR Contact: 01/15/2010 Next Scheduled EDR Contact: 04/26/2010 Data Release Frequency: Varies

Federal CERCLIS NFRAP site List

CERCLIS-NFRAP: CERCLIS No Further Remedial Action Planned

Archived sites are sites that have been removed and archived from the inventory of CERCLIS sites. Archived status indicates that, to the best of EPA's knowledge, assessment at a site has been completed and that EPA has determined no further steps will be taken to list this site on the National Priorities List (NPL), unless information indicates this decision was not appropriate or other considerations require a recommendation for listing at a later time. This decision does not necessarily mean that there is no hazard associated with a given site; it only means that, based upon available information, the location is not judged to be a potential NPL site.

Date of Government Version: 06/23/2009 Date Data Arrived at EDR: 09/02/2009 Date Made Active in Reports: 09/21/2009 Number of Days to Update: 19 Source: EPA Telephone: 703-412-9810 Last EDR Contact: 11/24/2009 Next Scheduled EDR Contact: 03/15/2010 Data Release Frequency: Quarterly

Federal RCRA CORRACTS facilities list

CORRACTS: Corrective Action Report

CORRACTS identifies hazardous waste handlers with RCRA corrective action activity.

Date of Government Version: 09/15/2009 Date Data Arrived at EDR: 09/22/2009 Date Made Active in Reports: 11/09/2009 Number of Days to Update: 48 Source: EPA Telephone: 800-424-9346 Last EDR Contact: 11/16/2009 Next Scheduled EDR Contact: 03/01/2010 Data Release Frequency: Quarterly

Federal RCRA non-CORRACTS TSD facilities list

RCRA-TSDF: RCRA - Treatment, Storage and Disposal

RCRAInfo is EPA's comprehensive information system, providing access to data supporting the Resource Conservation and Recovery Act (RCRA) of 1976 and the Hazardous and Solid Waste Amendments (HSWA) of 1984. The database includes selective information on sites which generate, transport, store, treat and/or dispose of hazardous waste as defined by the Resource Conservation and Recovery Act (RCRA). Transporters are individuals or entities that move hazardous waste from the generator offsite to a facility that can recycle, treat, store, or dispose of the waste. TSDFs treat, store, or dispose of the waste.

Date of Government Version: 12/11/2009 Date Data Arrived at EDR: 12/17/2009 Date Made Active in Reports: 01/11/2010 Number of Days to Update: 25 Source: Environmental Protection Agency Telephone: (415) 495-8895 Last EDR Contact: 01/15/2010 Next Scheduled EDR Contact: 04/19/2010 Data Release Frequency: Quarterly

Federal RCRA generators list

RCRA-LQG: RCRA - Large Quantity Generators

RCRAInfo is EPA's comprehensive information system, providing access to data supporting the Resource Conservation and Recovery Act (RCRA) of 1976 and the Hazardous and Solid Waste Amendments (HSWA) of 1984. The database includes selective information on sites which generate, transport, store, treat and/or dispose of hazardous waste as defined by the Resource Conservation and Recovery Act (RCRA). Large quantity generators (LQGs) generate over 1,000 kilograms (kg) of hazardous waste, or over 1 kg of acutely hazardous waste per month.

Date of Government Version: 12/11/2009 Date Data Arrived at EDR: 12/17/2009 Date Made Active in Reports: 01/11/2010 Number of Days to Update: 25 Source: Environmental Protection Agency Telephone: (415) 495-8895 Last EDR Contact: 01/15/2010 Next Scheduled EDR Contact: 04/19/2010 Data Release Frequency: Quarterly

RCRA-SQG: RCRA - Small Quantity Generators

RCRAInfo is EPA's comprehensive information system, providing access to data supporting the Resource Conservation and Recovery Act (RCRA) of 1976 and the Hazardous and Solid Waste Amendments (HSWA) of 1984. The database includes selective information on sites which generate, transport, store, treat and/or dispose of hazardous waste as defined by the Resource Conservation and Recovery Act (RCRA). Small quantity generators (SQGs) generate between 100 kg and 1,000 kg of hazardous waste per month.

Date of Government Version: 12/11/2009 Date Data Arrived at EDR: 12/17/2009 Date Made Active in Reports: 01/11/2010 Number of Days to Update: 25 Source: Environmental Protection Agency Telephone: (415) 495-8895 Last EDR Contact: 01/15/2010 Next Scheduled EDR Contact: 04/19/2010 Data Release Frequency: Quarterly

RCRA-CESQG: RCRA - Conditionally Exempt Small Quantity Generators

RCRAInfo is EPA's comprehensive information system, providing access to data supporting the Resource Conservation and Recovery Act (RCRA) of 1976 and the Hazardous and Solid Waste Amendments (HSWA) of 1984. The database includes selective information on sites which generate, transport, store, treat and/or dispose of hazardous waste as defined by the Resource Conservation and Recovery Act (RCRA). Conditionally exempt small quantity generators (CESQGs) generate less than 100 kg of hazardous waste, or less than 1 kg of acutely hazardous waste per month.

Date of Government Version: 12/11/2009 Date Data Arrived at EDR: 12/17/2009 Date Made Active in Reports: 01/11/2010 Number of Days to Update: 25 Source: Environmental Protection Agency Telephone: (415) 495-8895 Last EDR Contact: 01/15/2010 Next Scheduled EDR Contact: 04/19/2010 Data Release Frequency: Varies

Federal institutional controls / engineering controls registries

US ENG CONTROLS: Engineering Controls Sites List

A listing of sites with engineering controls in place. Engineering controls include various forms of caps, building foundations, liners, and treatment methods to create pathway elimination for regulated substances to enter environmental media or effect human health.

Date of Government Version: 10/01/2009 Date Data Arrived at EDR: 10/09/2009 Date Made Active in Reports: 11/09/2009 Number of Days to Update: 31

Source: Environmental Protection Agency Telephone: 703-603-0695 Last EDR Contact: 12/10/2009 Next Scheduled EDR Contact: 03/29/2010 Data Release Frequency: Varies

US INST CONTROL: Sites with Institutional Controls

A listing of sites with institutional controls in place. Institutional controls include administrative measures, such as groundwater use restrictions, construction restrictions, property use restrictions, and post remediation care requirements intended to prevent exposure to contaminants remaining on site. Deed restrictions are generally required as part of the institutional controls.

Date of Government Version: 10/01/2009 Date Data Arrived at EDR: 10/09/2009 Date Made Active in Reports: 11/09/2009 Number of Days to Update: 31 Source: Environmental Protection Agency Telephone: 703-603-0695 Last EDR Contact: 12/10/2009 Next Scheduled EDR Contact: 03/29/2010 Data Release Frequency: Varies

Federal ERNS list

ERNS: Emergency Response Notification System

Emergency Response Notification System. ERNS records and stores information on reported releases of oil and hazardous substances.

Date of Government Version: 08/31/2009 Date Data Arrived at EDR: 09/17/2009 Date Made Active in Reports: 11/09/2009 Number of Days to Update: 53 Source: National Response Center, United States Coast Guard Telephone: 202-267-2180 Last EDR Contact: 01/15/2010 Next Scheduled EDR Contact: 04/19/2010 Data Release Frequency: Annually

State- and tribal - equivalent NPL

RESPONSE: State Response Sites

Identifies confirmed release sites where DTSC is involved in remediation, either in a lead or oversight capacity. These confirmed release sites are generally high-priority and high potential risk.

| Date of Government Version: 11/09/2009 | Source: Department of Toxic Substances Control |
|---|--|
| Date Data Arrived at EDR: 11/10/2009 | Telephone: 916-323-3400 |
| Date Made Active in Reports: 12/04/2009 | Last EDR Contact: 02/09/2010 |
| Number of Days to Update: 24 | Next Scheduled EDR Contact: 05/24/2010 |
| | Data Release Frequency: Quarterly |

State- and tribal - equivalent CERCLIS

ENVIROSTOR: EnviroStor Database

The Department of Toxic Substances Control's (DTSC's) Site Mitigation and Brownfields Reuse Program's (SMBRP's) EnviroStor database identifes sites that have known contamination or sites for which there may be reasons to investigate further. The database includes the following site types: Federal Superfund sites (National Priorities List (NPL)); State Response, including Military Facilities and State Superfund; Voluntary Cleanup; and School sites. EnviroStor provides similar information to the information that was available in CalSites, and provides additional site information, including, but not limited to, identification of formerly-contaminated properties that have been released for reuse, properties where environmental deed restrictions have been recorded to prevent inappropriate land uses, and risk characterization information that is used to assess potential impacts to public health and the environment at contaminated sites.

Date of Government Version: 11/09/2009 Date Data Arrived at EDR: 11/10/2009 Date Made Active in Reports: 12/04/2009 Number of Days to Update: 24 Source: Department of Toxic Substances Control Telephone: 916-323-3400 Last EDR Contact: 02/09/2010 Next Scheduled EDR Contact: 05/24/2010 Data Release Frequency: Quarterly

State and tribal landfill and/or solid waste disposal site lists

SWF/LF (SWIS): Solid Waste Information System

Active, Closed and Inactive Landfills. SWF/LF records typically contain an inventory of solid waste disposal facilities or landfills. These may be active or inactive facilities or open dumps that failed to meet RCRA Section 4004 criteria for solid waste landfills or disposal sites.

| Date of Government Version: 11/23/2009 | Source: Integrated Waste Management Board |
|---|---|
| Date Data Arrived at EDR: 11/24/2009 | Telephone: 916-341-6320 |
| Date Made Active in Reports: 12/04/2009 | Last EDR Contact: 11/24/2009 |
| Number of Days to Update: 10 | Next Scheduled EDR Contact: 03/08/2010 |
| | Data Release Frequency: Quarterly |
| | |

State and tribal leaking storage tank lists

LUST REG 6L: Leaking Underground Storage Tank Case Listing For more current information, please refer to the State Water Resources Control Board's LUST database.

| Date of Government Version: 09/09/2003 Date Data Arrived at EDR: 09/10/2003 | Source: California Regional Water Quality Control Board Lahontan Region (6) |
|--|---|
| Date Made Active in Reports: 10/07/2003 | Telephone: 530-542-5572 Last EDR Contact: 11/13/2009 |
| Number of Days to Update: 27 | Next Scheduled EDR Contact: 03/01/2010 |
| | Data Release Frequency: No Update Planned |

LUST: Geotracker's Leaking Underground Fuel Tank Report

Leaking Underground Storage Tank Incident Reports. LUST records contain an inventory of reported leaking underground storage tank incidents. Not all states maintain these records, and the information stored varies by state. For more information on a particular leaking underground storage tank sites, please contact the appropriate regulatory agency.

Date of Government Version: 12/21/2009 Date Data Arrived at EDR: 12/21/2009 Date Made Active in Reports: 01/18/2010 Number of Days to Update: 28 Source: State Water Resources Control Board Telephone: see region list Last EDR Contact: 02/05/2010 Next Scheduled EDR Contact: 04/05/2010 Data Release Frequency: Quarterly

LUST REG 9: Leaking Underground Storage Tank Report

Orange, Riverside, San Diego counties. For more current information, please refer to the State Water Resources Control Board's LUST database.

| Date of Government Version: 03/01/2001Source: California Regional Water Quality Control Board San DiegoDate Data Arrived at EDR: 04/23/2001Telephone: 858-637-5595Date Made Active in Reports: 05/21/2001Last EDR Contact: 12/23/2009Number of Days to Update: 28Next Scheduled EDR Contact: 04/12/2010Data Release Frequency: No Update Planned |
|--|
|--|

LUST REG 2: Fuel Leak List

Leaking Underground Storage Tank locations. Alameda, Contra Costa, Marin, Napa, San Francisco, San Mateo, Santa Clara, Solano, Sonoma counties.

| Date of Government Version: 09/30/2004 | Source: California Regional Water Quality Control Board San Francisco Bay Region (2) |
|---|--|
| Date Data Arrived at EDR: 10/20/2004 | Telephone: 510-622-2433 |
| Date Made Active in Reports: 11/19/2004 | Last EDR Contact: 12/18/2009 |
| Number of Days to Update: 30 | Next Scheduled EDR Contact: 04/05/2010 |
| | Data Release Frequency: Quarterly |

LUST REG 4: Underground Storage Tank Leak List

Los Angeles, Ventura counties. For more current information, please refer to the State Water Resources Control Board's LUST database.

| Date of Government Version: 09/07/2004 | Source: California Regional Water Quality Control Board Los Angeles Region (4) |
|---|--|
| Date Data Arrived at EDR: 09/07/2004 | Telephone: 213-576-6710 |
| Date Made Active in Reports: 10/12/2004 | Last EDR Contact: 12/04/2009 |
| Number of Days to Update: 35 | Next Scheduled EDR Contact: 03/22/2010 |
| | Data Release Frequency: No Update Planned |

LUST REG 5: Leaking Underground Storage Tank Database

Leaking Underground Storage Tank locations. Alameda, Alpine, Amador, Butte, Colusa, Contra Costa, Calveras, El Dorado, Fresno, Glenn, Kern, Kings, Lake, Lassen, Madera, Mariposa, Merced, Modoc, Napa, Nevada, Placer, Plumas, Sacramento, San Joaquin, Shasta, Solano, Stanislaus, Sutter, Tehama, Tulare, Tuolumne, Yolo, Yuba counties.

| Date of Government Version: 07/01/2008 | Source: California Regional Water Quality Control Board Central Valley Region (5) |
|---|---|
| Date Data Arrived at EDR: 07/22/2008 | Telephone: 916-464-4834 |
| Date Made Active in Reports: 07/31/2008 | Last EDR Contact: 01/05/2010 |
| Number of Days to Update: 9 | Next Scheduled EDR Contact: 04/19/2010 |
| | Data Release Frequency: Quarterly |
| | |

LUST REG 3: Leaking Underground Storage Tank Database

Leaking Underground Storage Tank locations. Monterey, San Benito, San Luis Obispo, Santa Barbara, Santa Cruz counties.

| Date of Government Version: 05/19/2003 | Source: California Regional Water Quality Control Board Central Coast Region (3) |
|---|--|
| Date Data Arrived at EDR: 05/19/2003 | Telephone: 805-542-4786 |
| Date Made Active in Reports: 06/02/2003 | Last EDR Contact: 01/18/2010 |
| Number of Days to Update: 14 | Next Scheduled EDR Contact: 05/03/2010 |
| | Data Release Frequency: No Update Planned |

LUST REG 6V: Leaking Underground Storage Tank Case Listing

Leaking Underground Storage Tank locations. Inyo, Kern, Los Angeles, Mono, San Bernardino counties.

| Date of Government Version: 06/07/2005 Date Data Arrived at EDR: 06/07/2005 Date Made Active in Reports: 06/29/2005 Number of Days to Update: 22 | Source: California Regional Water Quality Control Board Victorville Branch Office (6) Telephone: 760-241-7365 Last EDR Contact: 12/10/2009 Next Scheduled EDR Contact: 03/29/2010 Data Release Frequency: No Update Planned |
|---|---|
| | Data Release Frequency: No Update Planned |
| | |

LUST REG 1: Active Toxic Site Investigation

Del Norte, Humboldt, Lake, Mendocino, Modoc, Siskiyou, Sonoma, Trinity counties. For more current information, please refer to the State Water Resources Control Board's LUST database.

| Date of Government Version: 02/01/2001 | Source: California Regional Water Quality Control Board North Coast (1) |
|---|---|
| Date Data Arrived at EDR: 02/28/2001 | Telephone: 707-570-3769 |
| Date Made Active in Reports: 03/29/2001 | Last EDR Contact: 02/01/2010 |
| Number of Days to Update: 29 | Next Scheduled EDR Contact: 05/17/2010 |
| | Data Release Frequency: No Update Planned |

LUST REG 8: Leaking Underground Storage Tanks

California Regional Water Quality Control Board Santa Ana Region (8). For more current information, please refer to the State Water Resources Control Board's LUST database.

| Date of Government Version: 02/14/2005 | Source: California Regional Water Quality Control Board Santa Ana Region (8) |
|---|--|
| Date Data Arrived at EDR: 02/15/2005 | Telephone: 909-782-4496 |
| Date Made Active in Reports: 03/28/2005 | Last EDR Contact: 01/18/2010 |
| Number of Days to Update: 41 | Next Scheduled EDR Contact: 05/03/2010 |
| | Data Release Frequency: Varies |

| | ık Case Listing ıs. Imperial, Riverside, San Diego, Santa Barbara counties. |
|---|--|
| Date of Government Version: 02/26/2004 Date Data Arrived at EDR: 02/26/2004 Date Made Active in Reports: 03/24/2004 Number of Days to Update: 27 | Source: California Regional Water Quality Control Board Colorado River Basin Region (7 Telephone: 760-776-8943 Last EDR Contact: 02/01/2010 Next Scheduled EDR Contact: 05/17/2010 Data Release Frequency: No Update Planned |
| SLIC: Statewide SLIC Cases The SLIC (Spills, Leaks, Investigations and C from spills, leaks, and similar discharges. | Cleanup) program is designed to protect and restore water quality |
| Date of Government Version: 12/21/2009 Date Data Arrived at EDR: 12/21/2009 Date Made Active in Reports: 01/18/2010 Number of Days to Update: 28 | Source: State Water Resources Control Board Telephone: 866-480-1028 Last EDR Contact: 02/05/2010 Next Scheduled EDR Contact: 04/05/2010 Data Release Frequency: Varies |
| SLIC REG 1: Active Toxic Site Investigations The SLIC (Spills, Leaks, Investigations and C from spills, leaks, and similar discharges. | Cleanup) program is designed to protect and restore water quality |
| Date of Government Version: 04/03/2003 Date Data Arrived at EDR: 04/07/2003 Date Made Active in Reports: 04/25/2003 Number of Days to Update: 18 | Source: California Regional Water Quality Control Board, North Coast Region (1) Telephone: 707-576-2220 Last EDR Contact: 02/01/2010 Next Scheduled EDR Contact: 05/17/2010 Data Release Frequency: No Update Planned |
| SLIC REG 2: Spills, Leaks, Investigation & Cleant The SLIC (Spills, Leaks, Investigations and C from spills, leaks, and similar discharges. | up Cost Recovery Listing Cleanup) program is designed to protect and restore water quality |
| Date of Government Version: 09/30/2004 Date Data Arrived at EDR: 10/20/2004 Date Made Active in Reports: 11/19/2004 Number of Days to Update: 30 | Source: Regional Water Quality Control Board San Francisco Bay Region (2) Telephone: 510-286-0457 Last EDR Contact: 12/18/2009 Next Scheduled EDR Contact: 04/05/2010 Data Release Frequency: Quarterly |
| SLIC REG 3: Spills, Leaks, Investigation & Clean The SLIC (Spills, Leaks, Investigations and C from spills, leaks, and similar discharges. | up Cost Recovery Listing Cleanup) program is designed to protect and restore water quality |
| Date of Government Version: 05/18/2006 Date Data Arrived at EDR: 05/18/2006 Date Made Active in Reports: 06/15/2006 Number of Days to Update: 28 | Source: California Regional Water Quality Control Board Central Coast Region (3) Telephone: 805-549-3147 Last EDR Contact: 01/18/2010 Next Scheduled EDR Contact: 05/03/2010 |
| | Data Release Frequency: Semi-Annually |
| SLIC REG 4: Spills, Leaks, Investigation & Clean | |

| SLIC REG 5: Spills, Leaks, Investigation & Cleanu The SLIC (Spills, Leaks, Investigations and C from spills, leaks, and similar discharges. | p Cost Recovery Listing leanup) program is designed to protect and restore water quality |
|---|--|
| Date of Government Version: 04/01/2005 Date Data Arrived at EDR: 04/05/2005 Date Made Active in Reports: 04/21/2005 Number of Days to Update: 16 | Source: Regional Water Quality Control Board Central Valley Region (5) Telephone: 916-464-3291 Last EDR Contact: 12/10/2009 Next Scheduled EDR Contact: 03/29/2010 Data Release Frequency: Semi-Annually |
| SLIC REG 6V: Spills, Leaks, Investigation & Cleanup Cost Recovery Listing The SLIC (Spills, Leaks, Investigations and Cleanup) program is designed to protect and restore water quality from spills, leaks, and similar discharges. | |
| Date of Government Version: 05/24/2005 Date Data Arrived at EDR: 05/25/2005 Date Made Active in Reports: 06/16/2005 Number of Days to Update: 22 | Source: Regional Water Quality Control Board, Victorville Branch Telephone: 619-241-6583 Last EDR Contact: 12/10/2009 Next Scheduled EDR Contact: 03/29/2010 Data Release Frequency: Semi-Annually |
| SLIC REG 6L: SLIC Sites The SLIC (Spills, Leaks, Investigations and C from spills, leaks, and similar discharges. | leanup) program is designed to protect and restore water quality |
| Date of Government Version: 09/07/2004 Date Data Arrived at EDR: 09/07/2004 Date Made Active in Reports: 10/12/2004 Number of Days to Update: 35 | Source: California Regional Water Quality Control Board, Lahontan Region Telephone: 530-542-5574 Last EDR Contact: 11/13/2009 Next Scheduled EDR Contact: 03/01/2010 Data Release Frequency: No Update Planned |
| SLIC REG 7: SLIC List The SLIC (Spills, Leaks, Investigations and C from spills, leaks, and similar discharges. | leanup) program is designed to protect and restore water quality |
| Date of Government Version: 11/24/2004 Date Data Arrived at EDR: 11/29/2004 Date Made Active in Reports: 01/04/2005 Number of Days to Update: 36 | Source: California Regional Quality Control Board, Colorado River Basin Region Telephone: 760-346-7491 Last EDR Contact: 02/01/2010 Next Scheduled EDR Contact: 05/17/2010 Data Release Frequency: No Update Planned |
| SLIC REG 8: Spills, Leaks, Investigation & Cleanu The SLIC (Spills, Leaks, Investigations and C from spills, leaks, and similar discharges. | p Cost Recovery Listing leanup) program is designed to protect and restore water quality |
| Date of Government Version: 04/03/2008 Date Data Arrived at EDR: 04/03/2008 Date Made Active in Reports: 04/14/2008 Number of Days to Update: 11 | Source: California Region Water Quality Control Board Santa Ana Region (8) Telephone: 951-782-3298 Last EDR Contact: 12/10/2009 Next Scheduled EDR Contact: 03/29/2010 Data Release Frequency: Semi-Annually |
| SLIC REG 9: Spills, Leaks, Investigation & Cleanu The SLIC (Spills, Leaks, Investigations and C from spills, leaks, and similar discharges. | p Cost Recovery Listing leanup) program is designed to protect and restore water quality |
| Date of Government Version: 09/10/2007 Date Data Arrived at EDR: 09/11/2007 Date Made Active in Reports: 09/28/2007 Number of Days to Update: 17 | Source: California Regional Water Quality Control Board San Diego Region (9) Telephone: 858-467-2980 Last EDR Contact: 02/08/2010 Next Scheduled EDR Contact: 05/24/2010 Data Release Frequency: Annually |

Data Release Frequency: Annually

| INDIAN LUST R4: Leaking Underground Storage T | anks on Indian I and |
|---|---|
| LUSTs on Indian land in Florida, Mississippi ar | |
| Date of Government Version: 12/07/2009 Date Data Arrived at EDR: 12/09/2009 Date Made Active in Reports: 12/16/2009 Number of Days to Update: 7 | Source: EPA Region 4 Telephone: 404-562-8677 Last EDR Contact: 02/01/2010 Next Scheduled EDR Contact: 05/17/2010 Data Release Frequency: Semi-Annually |
| INDIAN LUST R9: Leaking Underground Storage T LUSTs on Indian land in Arizona, California, N | |
| Date of Government Version: 11/24/2009 Date Data Arrived at EDR: 11/25/2009 Date Made Active in Reports: 12/16/2009 Number of Days to Update: 21 | Source: Environmental Protection Agency Telephone: 415-972-3372 Last EDR Contact: 02/01/2010 Next Scheduled EDR Contact: 05/17/2010 Data Release Frequency: Quarterly |
| INDIAN LUST R10: Leaking Underground Storage LUSTs on Indian land in Alaska, Idaho, Oregor | |
| Date of Government Version: 11/10/2009 Date Data Arrived at EDR: 11/12/2009 Date Made Active in Reports: 12/16/2009 Number of Days to Update: 34 | Source: EPA Region 10 Telephone: 206-553-2857 Last EDR Contact: 02/01/2010 Next Scheduled EDR Contact: 05/17/2010 Data Release Frequency: Quarterly |
| INDIAN LUST R1: Leaking Underground Storage T A listing of leaking underground storage tank lo | |
| Date of Government Version: 02/19/2009 Date Data Arrived at EDR: 02/19/2009 Date Made Active in Reports: 03/16/2009 Number of Days to Update: 25 | Source: EPA Region 1 Telephone: 617-918-1313 Last EDR Contact: 02/01/2010 Next Scheduled EDR Contact: 05/17/2010 Data Release Frequency: Varies |
| INDIAN LUST R6: Leaking Underground Storage T LUSTs on Indian land in New Mexico and Okla | |
| Date of Government Version: 11/12/2009 Date Data Arrived at EDR: 11/12/2009 Date Made Active in Reports: 12/16/2009 Number of Days to Update: 34 | Source: EPA Region 6 Telephone: 214-665-6597 Last EDR Contact: 02/01/2010 Next Scheduled EDR Contact: 05/17/2010 Data Release Frequency: Varies |
| INDIAN LUST R7: Leaking Underground Storage T LUSTs on Indian land in Iowa, Kansas, and Ne | |
| Date of Government Version: 03/24/2009 Date Data Arrived at EDR: 05/20/2009 Date Made Active in Reports: 06/17/2009 Number of Days to Update: 28 | Source: EPA Region 7 Telephone: 913-551-7003 Last EDR Contact: 02/01/2010 Next Scheduled EDR Contact: 05/17/2010 Data Release Frequency: Varies |
| INDIAN LUST R8: Leaking Underground Storage T LUSTs on Indian land in Colorado, Montana, N | anks on Indian Land North Dakota, South Dakota, Utah and Wyoming. |
| Date of Government Version: 12/01/2009 Date Data Arrived at EDR: 12/01/2009 Date Made Active in Reports: 12/16/2009 Number of Days to Update: 15 | Source: EPA Region 8 Telephone: 303-312-6271 Last EDR Contact: 02/01/2010 Next Scheduled EDR Contact: 05/17/2010 Data Release Frequency: Quarterly |

| State and tribal registered storage tank lists | | |
|---|---|--|
| UST: Active UST Facilities Active UST facilities gathered from the local regulatory agencies | | |
| Date of Government Version: 12/21/2009 Date Data Arrived at EDR: 12/21/2009 Date Made Active in Reports: 01/18/2010 Number of Days to Update: 28 | Source: SWRCB Telephone: 916-480-1028 Last EDR Contact: 02/05/2010 Next Scheduled EDR Contact: 04/05/2010 Data Release Frequency: Semi-Annually | |
| AST: Aboveground Petroleum Storage Tank Facilit Registered Aboveground Storage Tanks. | ies | |
| Date of Government Version: 08/01/2009 Date Data Arrived at EDR: 09/10/2009 Date Made Active in Reports: 10/01/2009 Number of Days to Update: 21 | Source: State Water Resources Control Board Telephone: 916-341-5712 Last EDR Contact: 01/11/2010 Next Scheduled EDR Contact: 04/26/2010 Data Release Frequency: Quarterly | |
| | ndian Land database provides information about underground storage tanks on Indian assachusetts, New Hampshire, Rhode Island, Vermont and ten Tribal | |
| Date of Government Version: 02/19/2009 Date Data Arrived at EDR: 02/19/2009 Date Made Active in Reports: 03/16/2009 Number of Days to Update: 25 | Source: EPA, Region 1 Telephone: 617-918-1313 Last EDR Contact: 02/01/2010 Next Scheduled EDR Contact: 05/17/2010 Data Release Frequency: Varies | |
| INDIAN UST R6: Underground Storage Tanks on I The Indian Underground Storage Tank (UST) Iand in EPA Region 6 (Louisiana, Arkansas, C | database provides information about underground storage tanks on Indian | |
| Date of Government Version: 11/12/2009 Date Data Arrived at EDR: 11/12/2009 Date Made Active in Reports: 12/16/2009 Number of Days to Update: 34 | Source: EPA Region 6 Telephone: 214-665-7591 Last EDR Contact: 02/01/2010 Next Scheduled EDR Contact: 05/17/2010 Data Release Frequency: Semi-Annually | |
| INDIAN UST R10: Underground Storage Tanks on The Indian Underground Storage Tank (UST) Iand in EPA Region 10 (Alaska, Idaho, Oregor | database provides information about underground storage tanks on Indian | |
| Date of Government Version: 11/10/2009 Date Data Arrived at EDR: 11/12/2009 Date Made Active in Reports: 12/16/2009 Number of Days to Update: 34 | Source: EPA Region 10 Telephone: 206-553-2857 Last EDR Contact: 02/17/2010 Next Scheduled EDR Contact: 05/17/2010 Data Release Frequency: Quarterly | |
| INDIAN UST R7: Underground Storage Tanks on In The Indian Underground Storage Tank (UST) Iand in EPA Region 7 (Iowa, Kansas, Missouri | database provides information about underground storage tanks on Indian | |
| Date of Government Version: 04/01/2008 Date Data Arrived at EDR: 12/30/2008 | Source: EPA Region 7 Telephone: 913-551-7003 Last EDB Contact: 02/01/2010 | |

Last EDR Contact: 02/01/2010

Next Scheduled EDR Contact: 05/17/2010 Data Release Frequency: Varies

Date Made Active in Reports: 03/16/2009

Number of Days to Update: 76

INDIAN UST R9: Underground Storage Tanks on Indian Land

The Indian Underground Storage Tank (UST) database provides information about underground storage tanks on Indian land in EPA Region 9 (Arizona, California, Hawaii, Nevada, the Pacific Islands, and Tribal Nations).

| Date of Government Version: 11/12/2009 |
|---|
| Date Data Arrived at EDR: 11/20/2009 |
| Date Made Active in Reports: 12/16/2009 |
| Number of Days to Update: 26 |

Source: EPA Region 9 Telephone: 415-972-3368 Last EDR Contact: 02/01/2010 Next Scheduled EDR Contact: 05/17/2010 Data Release Frequency: Quarterly

INDIAN UST R8: Underground Storage Tanks on Indian Land

The Indian Underground Storage Tank (UST) database provides information about underground storage tanks on Indian land in EPA Region 8 (Colorado, Montana, North Dakota, South Dakota, Utah, Wyoming and 27 Tribal Nations).

| Date of Government Version: 12/01/2009 | Source: EPA Region 8 |
|---|--|
| Date Data Arrived at EDR: 12/01/2009 | Telephone: 303-312-6137 |
| Date Made Active in Reports: 12/16/2009 | Last EDR Contact: 02/01/2010 |
| Number of Days to Update: 15 | Next Scheduled EDR Contact: 05/17/2010 |
| | Data Release Frequency: Quarterly |

INDIAN UST R4: Underground Storage Tanks on Indian Land

The Indian Underground Storage Tank (UST) database provides information about underground storage tanks on Indian land in EPA Region 4 (Alabama, Florida, Georgia, Kentucky, Mississippi, North Carolina, South Carolina, Tennessee and Tribal Nations)

Date of Government Version: 12/07/2009 Date Data Arrived at EDR: 12/09/2009 Date Made Active in Reports: 12/16/2009 Number of Days to Update: 7 Source: EPA Region 4 Telephone: 404-562-9424 Last EDR Contact: 02/01/2010 Next Scheduled EDR Contact: 05/17/2010 Data Release Frequency: Semi-Annually

INDIAN UST R5: Underground Storage Tanks on Indian Land

The Indian Underground Storage Tank (UST) database provides information about underground storage tanks on Indian land in EPA Region 5 (Michigan, Minnesota and Wisconsin and Tribal Nations).

Date of Government Version: 11/05/2009 Date Data Arrived at EDR: 11/05/2009 Date Made Active in Reports: 12/16/2009 Number of Days to Update: 41 Source: EPA Region 5 Telephone: 312-886-6136 Last EDR Contact: 02/01/2010 Next Scheduled EDR Contact: 05/17/2010 Data Release Frequency: Varies

FEMA UST: Underground Storage Tank Listing A listing of all FEMA owned underground storage tanks.

| Date of Government Version: 10/01/2009 Date Data Arrived at EDR: 10/29/2009 Date Made Active in Reports: 12/16/2009 Number of Days to Lodate: 48 | Source: FEMA Telephone: 202-646-5797 Last EDR Contact: 01/18/2010 Next Scheduled EDR Contact: 05/03/2010 |
|---|---|
| Number of Days to Update: 48 | Next Scheduled EDR Contact: 05/03/2010 |
| | Data Release Frequency: Varies |

State and tribal voluntary cleanup sites

VCP: Voluntary Cleanup Program Properties

Contains low threat level properties with either confirmed or unconfirmed releases and the project proponents have request that DTSC oversee investigation and/or cleanup activities and have agreed to provide coverage for DTSC's costs.

Date of Government Version: 11/09/2009 Date Data Arrived at EDR: 11/10/2009 Date Made Active in Reports: 12/04/2009 Number of Days to Update: 24 Source: Department of Toxic Substances Control Telephone: 916-323-3400 Last EDR Contact: 02/09/2010 Next Scheduled EDR Contact: 02/22/2010 Data Release Frequency: Quarterly

INDIAN VCP R7: Voluntary Cleanup Priority Lisitng

A listing of voluntary cleanup priority sites located on Indian Land located in Region 7.

Date of Government Version: 03/20/2008 Date Data Arrived at EDR: 04/22/2008 Date Made Active in Reports: 05/19/2008 Number of Days to Update: 27 Source: EPA, Region 7 Telephone: 913-551-7365 Last EDR Contact: 04/20/2009 Next Scheduled EDR Contact: 07/20/2009 Data Release Frequency: Varies

0

INDIAN VCP R1: Voluntary Cleanup Priority Listing

A listing of voluntary cleanup priority sites located on Indian Land located in Region 1.

| Source: EPA, Region 1 |
|---------------------------------------|
| Telephone: 617-918-1102 |
| Last EDR Contact: 01/05/2010 |
| Next Scheduled EDR Contact: 04/19/201 |
| Data Release Frequency: Varies |
| |

ADDITIONAL ENVIRONMENTAL RECORDS

Local Brownfield lists

US BROWNFIELDS: A Listing of Brownfields Sites

Included in the listing are brownfields properties addresses by Cooperative Agreement Recipients and brownfields properties addressed by Targeted Brownfields Assessments. Targeted Brownfields Assessments-EPA's Targeted Brownfields Assessments (TBA) program is designed to help states, tribes, and municipalities--especially those without EPA Brownfields Assessment Demonstration Pilots--minimize the uncertainties of contamination often associated with brownfields. Under the TBA program, EPA provides funding and/or technical assistance for environmental assessments at brownfields sites throughout the country. Targeted Brownfields Assessments supplement and work with other efforts under EPA's Brownfields Initiative to promote cleanup and redevelopment of brownfields. Cooperative Agreement Recipients-States, political subdivisions, territories, and Indian tribes become Brownfields Cleanup Revolving Loan Fund (BCRLF) cooperative agreement recipients when they enter into BCRLF cooperative agreements with the U.S. EPA. EPA selects BCRLF cooperative agreement recipients based on a proposal and application process. BCRLF cooperative agreement recipients must use EPA funds provided through BCRLF cooperative agreement for specified brownfields-related cleanup activities.

Date of Government Version: 10/01/2009 Date Data Arrived at EDR: 11/04/2009 Date Made Active in Reports: 12/16/2009 Number of Days to Update: 42 Source: Environmental Protection Agency Telephone: 202-566-2777 Last EDR Contact: 01/07/2010 Next Scheduled EDR Contact: 04/12/2010 Data Release Frequency: Semi-Annually

Local Lists of Landfill / Solid Waste Disposal Sites

DEBRIS REGION 9: Torres Martinez Reservation Illegal Dump Site Locations A listing of illegal dump sites location on the Torres Martinez Indian Reservation located in eastern Riverside County and northern Imperial County, California.

Date of Government Version: 01/12/2009 Date Data Arrived at EDR: 05/07/2009 Date Made Active in Reports: 09/21/2009 Number of Days to Update: 137 Source: EPA, Region 9 Telephone: 415-972-3336 Last EDR Contact: 01/07/2010 Next Scheduled EDR Contact: 03/22/2010 Data Release Frequency: Varies

ODI: Open Dump Inventory

An open dump is defined as a disposal facility that does not comply with one or more of the Part 257 or Part 258 Subtitle D Criteria.

Date of Government Version: 06/30/1985 Date Data Arrived at EDR: 08/09/2004 Date Made Active in Reports: 09/17/2004 Number of Days to Update: 39 Source: Environmental Protection Agency Telephone: 800-424-9346 Last EDR Contact: 06/09/2004 Next Scheduled EDR Contact: N/A Data Release Frequency: No Update Planned

WMUDS/SWAT: Waste Management Unit Database

Waste Management Unit Database System. WMUDS is used by the State Water Resources Control Board staff and the Regional Water Quality Control Boards for program tracking and inventory of waste management units. WMUDS is composed of the following databases: Facility Information, Scheduled Inspections Information, Waste Management Unit Information, SWAT Program Information, SWAT Report Summary Information, SWAT Report Summary Data, Chapter 15 (formerly Subchapter 15) Information, Chapter 15 Monitoring Parameters, TPCA Program Information, RCRA Program Information, Closure Information, and Interested Parties Information.

| | - | |
|-----|---|---|
| | Date of Government Version: 04/01/2000 Date Data Arrived at EDR: 04/10/2000 Date Made Active in Reports: 05/10/2000 Number of Days to Update: 30 | Source: State Water Resources Control Board Telephone: 916-227-4448 Last EDR Contact: 11/13/2009 Next Scheduled EDR Contact: 03/01/2010 Data Release Frequency: Quarterly |
| SW | RCY: Recycler Database A listing of recycling facilities in California. | |
| | Date of Government Version: 12/18/2009 Date Data Arrived at EDR: 12/21/2009 Date Made Active in Reports: 01/18/2010 Number of Days to Update: 28 | Source: Department of Conservation Telephone: 916-323-3836 Last EDR Contact: 12/21/2009 Next Scheduled EDR Contact: 04/05/2010 Data Release Frequency: Quarterly |
| HAL | ILERS: Registered Waste Tire Haulers Listing A listing of registered waste tire haulers. | |
| | Date of Government Version: 01/11/2010 Date Data Arrived at EDR: 01/12/2010 Date Made Active in Reports: 01/18/2010 Number of Days to Update: 6 | Source: Integrated Waste Management Board Telephone: 916-341-6422 Last EDR Contact: 01/05/2010 Next Scheduled EDR Contact: 03/08/2010 Data Release Frequency: Varies |
| IND | AN ODI: Report on the Status of Open Dumps of Location of open dumps on Indian land. | on Indian Lands |
| | Date of Government Version: 12/31/1998 | Source: Environmental Protection Agency |

Date Data Arrived at EDR: 12/03/2007Telephone: 703-308-8245Date Made Active in Reports: 01/24/2008Last EDR Contact: 02/08/2010Number of Days to Update: 52Next Scheduled EDR Contact: 05/24/2010Data Release Frequency: Varies

Local Lists of Hazardous waste / Contaminated Sites

US CDL: Clandestine Drug Labs

A listing of clandestine drug lab locations. The U.S. Department of Justice ("the Department") provides this web site as a public service. It contains addresses of some locations where law enforcement agencies reported they found chemicals or other items that indicated the presence of either clandestine drug laboratories or dumpsites. In most cases, the source of the entries is not the Department, and the Department has not verified the entry and does not guarantee its accuracy. Members of the public must verify the accuracy of all entries by, for example, contacting local law enforcement and local health departments.

| Date of Government Version: 03/01/2009 |
|---|
| Date Data Arrived at EDR: 06/22/2009 |
| Date Made Active in Reports: 09/21/2009 |
| Number of Days to Update: 91 |

Source: Drug Enforcement Administration Telephone: 202-307-1000 Last EDR Contact: 12/14/2009 Next Scheduled EDR Contact: 03/22/2010 Data Release Frequency: Quarterly

HIST CAL-SITES: Calsites Database

The Calsites database contains potential or confirmed hazardous substance release properties. In 1996, California EPA reevaluated and significantly reduced the number of sites in the Calsites database. No longer updated by the state agency. It has been replaced by ENVIROSTOR.

Date of Government Version: 08/08/2005 Date Data Arrived at EDR: 08/03/2006 Date Made Active in Reports: 08/24/2006 Number of Days to Update: 21 Source: Department of Toxic Substance Control Telephone: 916-323-3400 Last EDR Contact: 02/23/2009 Next Scheduled EDR Contact: 05/25/2009 Data Release Frequency: No Update Planned

SCH: School Property Evaluation Program

This category contains proposed and existing school sites that are being evaluated by DTSC for possible hazardous materials contamination. In some cases, these properties may be listed in the CalSites category depending on the level of threat to public health and safety or the environment they pose.

Date of Government Version: 11/09/2009 Date Data Arrived at EDR: 11/10/2009 Date Made Active in Reports: 12/04/2009 Number of Days to Update: 24 Source: Department of Toxic Substances Control Telephone: 916-323-3400 Last EDR Contact: 02/09/2010 Next Scheduled EDR Contact: 05/24/2010 Data Release Frequency: Quarterly

TOXIC PITS: Toxic Pits Cleanup Act Sites

Toxic PITS Cleanup Act Sites. TOXIC PITS identifies sites suspected of containing hazardous substances where cleanup has not yet been completed.

Date of Government Version: 07/01/1995 Date Data Arrived at EDR: 08/30/1995 Date Made Active in Reports: 09/26/1995 Number of Days to Update: 27 Source: State Water Resources Control Board Telephone: 916-227-4364 Last EDR Contact: 01/26/2009 Next Scheduled EDR Contact: 04/27/2009 Data Release Frequency: No Update Planned

CDL: Clandestine Drug Labs

A listing of drug lab locations. Listing of a location in this database does not indicate that any illegal drug lab materials were or were not present there, and does not constitute a determination that the location either requires or does not require additional cleanup work.

Date of Government Version: 06/30/2009 Date Data Arrived at EDR: 07/23/2009 Date Made Active in Reports: 08/03/2009 Number of Days to Update: 11 Source: Department of Toxic Substances Control Telephone: 916-255-6504 Last EDR Contact: 02/09/2010 Next Scheduled EDR Contact: 04/19/2010 Data Release Frequency: Varies

US HIST CDL: National Clandestine Laboratory Register

A listing of clandestine drug lab locations. The U.S. Department of Justice ("the Department") provides this web site as a public service. It contains addresses of some locations where law enforcement agencies reported they found chemicals or other items that indicated the presence of either clandestine drug laboratories or dumpsites. In most cases, the source of the entries is not the Department, and the Department has not verified the entry and does not guarantee its accuracy. Members of the public must verify the accuracy of all entries by, for example, contacting local law enforcement and local health departments.

| Date of Government Version: 09/01/2007 | Source: Drug Enforcement Administration |
|---|---|
| Date Data Arrived at EDR: 11/19/2008 | Telephone: 202-307-1000 |
| Date Made Active in Reports: 03/30/2009 | Last EDR Contact: 03/23/2009 |
| Number of Days to Update: 131 | Next Scheduled EDR Contact: 06/22/2009 |
| | Data Release Frequency: No Update Planned |

Local Lists of Registered Storage Tanks

CA FID UST: Facility Inventory Database

The Facility Inventory Database (FID) contains a historical listing of active and inactive underground storage tank locations from the State Water Resource Control Board. Refer to local/county source for current data.

Date of Government Version: 10/31/1994 Date Data Arrived at EDR: 09/05/1995 Date Made Active in Reports: 09/29/1995 Number of Days to Update: 24 Source: California Environmental Protection Agency Telephone: 916-341-5851 Last EDR Contact: 12/28/1998 Next Scheduled EDR Contact: N/A Data Release Frequency: No Update Planned

UST MENDOCINO: Mendocino County UST Database

A listing of underground storage tank locations in Mendocino County.

| Date of Government Version: 09/23/2009 | Source: Department of Public Health |
|---|--|
| Date Data Arrived at EDR: 09/23/2009 | Telephone: 707-463-4466 |
| Date Made Active in Reports: 10/01/2009 | Last EDR Contact: 12/07/2009 |
| Number of Days to Update: 8 | Next Scheduled EDR Contact: 03/22/2010 |
| | Data Release Frequency: Varies |

HIST UST: Hazardous Substance Storage Container Database

The Hazardous Substance Storage Container Database is a historical listing of UST sites. Refer to local/county source for current data.

| Date of Government Version: 10/15/1990 | Source: State Water Resources Control Board |
|---|---|
| Date Data Arrived at EDR: 01/25/1991 | Telephone: 916-341-5851 |
| Date Made Active in Reports: 02/12/1991 | Last EDR Contact: 07/26/2001 |
| Number of Days to Update: 18 | Next Scheduled EDR Contact: N/A |
| | Data Release Frequency: No Update Planned |

SWEEPS UST: SWEEPS UST Listing

Statewide Environmental Evaluation and Planning System. This underground storage tank listing was updated and maintained by a company contacted by the SWRCB in the early 1990's. The listing is no longer updated or maintained. The local agency is the contact for more information on a site on the SWEEPS list.

| Date of Government Version: 06/01/1994 | Source: State Water Resources Control Board |
|---|---|
| Date Data Arrived at EDR: 07/07/2005 | Telephone: N/A |
| Date Made Active in Reports: 08/11/2005 | Last EDR Contact: 06/03/2005 |
| Number of Days to Update: 35 | Next Scheduled EDR Contact: N/A |
| | Data Release Frequency: No Update Planned |

Local Land Records

LIENS 2: CERCLA Lien Information

A Federal CERCLA ('Superfund') lien can exist by operation of law at any site or property at which EPA has spent Superfund monies. These monies are spent to investigate and address releases and threatened releases of contamination. CERCLIS provides information as to the identity of these sites and properties.

| Date of Government Version: 11/03/2009 |
|---|
| Date Data Arrived at EDR: 11/05/2009 |
| Date Made Active in Reports: 12/16/2009 |
| Number of Days to Update: 41 |

Source: Environmental Protection Agency Telephone: 202-564-6023 Last EDR Contact: 02/01/2010 Next Scheduled EDR Contact: 05/17/2010 Data Release Frequency: Varies

LUCIS: Land Use Control Information System

LUCIS contains records of land use control information pertaining to the former Navy Base Realignment and Closure properties.

Date of Government Version: 12/09/2005 Date Data Arrived at EDR: 12/11/2006 Date Made Active in Reports: 01/11/2007 Number of Days to Update: 31 Source: Department of the Navy Telephone: 843-820-7326 Last EDR Contact: 11/20/2009 Next Scheduled EDR Contact: 03/08/2010 Data Release Frequency: Varies

LIENS: Environmental Liens Listing

A listing of property locations with environmental liens for California where DTSC is a lien holder.

| Date of Government Version: 10/29/2009 | Source: Department of Toxic Substances Control |
|---|--|
| Date Data Arrived at EDR: 10/30/2009 | Telephone: 916-323-3400 |
| Date Made Active in Reports: 11/13/2009 | Last EDR Contact: 01/18/2010 |
| Number of Days to Update: 14 | Next Scheduled EDR Contact: 05/03/2010 |
| | Data Release Frequency: Varies |

DEED: Deed Restriction Listing

Site Mitigation and Brownfields Reuse Program Facility Sites with Deed Restrictions & Hazardous Waste Management Program Facility Sites with Deed / Land Use Restriction. The DTSC Site Mitigation and Brownfields Reuse Program (SMBRP) list includes sites cleaned up under the program's oversight and generally does not include current or former hazardous waste facilities that required a hazardous waste facility permit. The list represents deed restrictions that are active. Some sites have multiple deed restrictions. The DTSC Hazardous Waste Management Program (HWMP) has developed a list of current or former hazardous waste facilities that have a recorded land use restriction at the local county recorder's office. The land use restrictions on this list were required by the DTSC HWMP as a result of the presence of hazardous substances that remain on site after the facility (or part of the facility) has been closed or cleaned up. The types of land use restriction include deed notice, deed restriction, or a land use restriction that binds current and future owners.

Date of Government Version: 12/15/2009 Date Data Arrived at EDR: 12/15/2009 Date Made Active in Reports: 01/18/2010 Number of Days to Update: 34 Source: Department of Toxic Substances Control Telephone: 916-323-3400 Last EDR Contact: 12/30/2009 Next Scheduled EDR Contact: 12/28/2009 Data Release Frequency: Semi-Annually

Records of Emergency Release Reports

HMIRS: Hazardous Materials Information Reporting System

Hazardous Materials Incident Report System. HMIRS contains hazardous material spill incidents reported to DOT.

| Date of Government Version: 10/05/2009 | Source: U.S. Department of Transportation |
|---|---|
| Date Data Arrived at EDR: 10/05/2009 | Telephone: 202-366-4555 |
| Date Made Active in Reports: 11/09/2009 | Last EDR Contact: 01/06/2010 |
| Number of Days to Update: 35 | Next Scheduled EDR Contact: 04/12/2010 |
| | Data Release Frequency: Annually |

CHMIRS: California Hazardous Material Incident Report System

California Hazardous Material Incident Reporting System. CHMIRS contains information on reported hazardous material incidents (accidental releases or spills).

| Date of Government Version: 12/31/2007 | Source: Office of Emergency Services |
|---|--|
| Date Data Arrived at EDR: 05/09/2008 | Telephone: 916-845-8400 |
| Date Made Active in Reports: 06/20/2008 | Last EDR Contact: 02/01/2010 |
| Number of Days to Update: 42 | Next Scheduled EDR Contact: 05/17/2010 |
| | Data Release Frequency: Varies |

LDS: Land Disposal Sites Listing

The Land Disposal program regulates of waste discharge to land for treatment, storage and disposal in waste management units.

| Date of Government Version: 12/21/2009 | : |
|---|---|
| Date Data Arrived at EDR: 12/21/2009 | - |
| Date Made Active in Reports: 01/18/2010 | 1 |
| Number of Days to Update: 28 | I |
| • | |

Source: State Water Quality Control Board Telephone: 866-480-1028 Last EDR Contact: 02/05/2010 Next Scheduled EDR Contact: 04/05/2010 Data Release Frequency: Quarterly

MCS: Military Cleanup Sites Listing

The State Water Resources Control Board and nine Regional Water Quality Control Boards partner with the Department of Defense (DoD) through the Defense and State Memorandum of Agreement (DSMOA) to oversee the investigation and remediation of water quality issues at military facilities.

| Date of Government Version: 12/21/2009 | Source: State Water Resources Control Board |
|---|---|
| Date Data Arrived at EDR: 12/21/2009 | Telephone: 866-480-1028 |
| Date Made Active in Reports: 01/18/2010 | Last EDR Contact: 02/05/2010 |
| Number of Days to Update: 28 | Next Scheduled EDR Contact: 04/05/2010 |
| | Data Release Frequency: Quarterly |

Other Ascertainable Records

RCRA-NonGen: RCRA - Non Generators

RCRAInfo is EPA's comprehensive information system, providing access to data supporting the Resource Conservation and Recovery Act (RCRA) of 1976 and the Hazardous and Solid Waste Amendments (HSWA) of 1984. The database includes selective information on sites which generate, transport, store, treat and/or dispose of hazardous waste as defined by the Resource Conservation and Recovery Act (RCRA). Non-Generators do not presently generate hazardous waste.

| Date of Government Version: 12/11/2009 | Source: Environmental Protection Agency |
|---|--|
| Date Data Arrived at EDR: 12/17/2009 | Telephone: (415) 495-8895 |
| Date Made Active in Reports: 01/11/2010 | Last EDR Contact: 01/15/2010 |
| Number of Days to Update: 25 | Next Scheduled EDR Contact: 04/19/2010 |
| | Data Release Frequency: Varies |
| DOT OPS: Incident and Accident Data Department of Transporation, Office of Pipelin | e Safety Incident and Accident data. |
| Date of Government Version: 10/13/2009 | Source: Department of Transporation, Office of Pipeline Safety |
| Date Data Arrived at EDR: 11/10/2009 | Telephone: 202-366-4595 |
| Date Made Active in Reports: 12/16/2009 | Last EDR Contact: 02/09/2010 |
| Number of Days to Update: 36 | Next Scheduled EDR Contact: 05/24/2010 |
| | Data Release Frequency: Varies |

DOD: Department of Defense Sites

This data set consists of federally owned or administered lands, administered by the Department of Defense, that have any area equal to or greater than 640 acres of the United States, Puerto Rico, and the U.S. Virgin Islands.

Date of Government Version: 12/31/2005 Date Data Arrived at EDR: 11/10/2006 Date Made Active in Reports: 01/11/2007 Number of Days to Update: 62 Source: USGS Telephone: 703-692-8801 Last EDR Contact: 01/19/2010 Next Scheduled EDR Contact: 05/03/2010 Data Release Frequency: Semi-Annually

FUDS: Formerly Used Defense Sites

The listing includes locations of Formerly Used Defense Sites properties where the US Army Corps of Engineers is actively working or will take necessary cleanup actions.

Date of Government Version: 12/31/2008 Date Data Arrived at EDR: 09/30/2009 Date Made Active in Reports: 12/01/2009 Number of Days to Update: 62 Source: U.S. Army Corps of Engineers Telephone: 202-528-4285 Last EDR Contact: 12/18/2009 Next Scheduled EDR Contact: 03/29/2010 Data Release Frequency: Varies

CONSENT: Superfund (CERCLA) Consent Decrees

Major legal settlements that establish responsibility and standards for cleanup at NPL (Superfund) sites. Released periodically by United States District Courts after settlement by parties to litigation matters.

| Date of Government Version: 08/03/2009 | Source: Department of Justice, Consent Decree Library |
|---|---|
| Date Data Arrived at EDR: 10/27/2009 | Telephone: Varies |
| Date Made Active in Reports: 11/09/2009 | Last EDR Contact: 01/05/2010 |
| Number of Days to Update: 13 | Next Scheduled EDR Contact: 04/19/2010 |
| | Data Release Frequency: Varies |

ROD: Records Of Decision

Record of Decision. ROD documents mandate a permanent remedy at an NPL (Superfund) site containing technical and health information to aid in the cleanup.

| Date of Government Version: 12/01/2009 | Source: EPA |
|---|--|
| Date Data Arrived at EDR: 12/15/2009 | Telephone: 703-416-0223 |
| Date Made Active in Reports: 01/19/2010 | Last EDR Contact: 12/15/2009 |
| Number of Days to Update: 35 | Next Scheduled EDR Contact: 03/29/2010 |
| | Data Release Frequency: Annually |

UMTRA: Uranium Mill Tailings Sites

Uranium ore was mined by private companies for federal government use in national defense programs. When the mills shut down, large piles of the sand-like material (mill tailings) remain after uranium has been extracted from the ore. Levels of human exposure to radioactive materials from the piles are low; however, in some cases tailings were used as construction materials before the potential health hazards of the tailings were recognized.

| Date of Government Version: 01/05/2009 Date Data Arrived at EDR: 05/07/2009 Date Made Active in Reports: 05/08/2009 Number of Days to Update: 1 | Source: Department of Energy Telephone: 505-845-0011 Last EDR Contact: 12/23/2009 Next Scheduled EDR Contact: 03/15/2010 Data Release Frequency: Varies |
|---|---|
| MINES: Mines Master Index File Contains all mine identification numbers issue violation information. | ed for mines active or opened since 1971. The data also includes |
| Date of Government Version: 11/17/2009 Date Data Arrived at EDR: 12/08/2009 Date Made Active in Reports: 01/19/2010 Number of Days to Update: 42 | Source: Department of Labor, Mine Safety and Health Administration Telephone: 303-231-5959 Last EDR Contact: 12/08/2009 Next Scheduled EDR Contact: 03/22/2010 Data Release Frequency: Semi-Annually |
| TRIS: Toxic Chemical Release Inventory System Toxic Release Inventory System. TRIS identi land in reportable quantities under SARA Title | fies facilities which release toxic chemicals to the air, water and e III Section 313. |
| Date of Government Version: 12/31/2007 Date Data Arrived at EDR: 04/09/2009 Date Made Active in Reports: 06/17/2009 Number of Days to Update: 69 | Source: EPA Telephone: 202-566-0250 Last EDR Contact: 01/13/2010 Next Scheduled EDR Contact: 03/15/2010 Data Release Frequency: Annually |
| | es manufacturers and importers of chemical substances included on the includes data on the production volume of these substances by plant |
| Date of Government Version: 12/31/2002 Date Data Arrived at EDR: 04/14/2006 Date Made Active in Reports: 05/30/2006 Number of Days to Update: 46 | Source: EPA Telephone: 202-260-5521 Last EDR Contact: 01/20/2010 Next Scheduled EDR Contact: 04/12/2010 Data Release Frequency: Every 4 Years |
| FTTS tracks administrative cases and pestici | ederal Insecticide, Fungicide, & Rodenticide Act)/TSCA (Toxic Substances Control Act) de enforcement actions and compliance activities related to FIFRA, d Community Right-to-Know Act). To maintain currency, EDR contacts the |
| Date of Government Version: 04/09/2009 Date Data Arrived at EDR: 04/16/2009 Date Made Active in Reports: 05/11/2009 Number of Days to Update: 25 | Source: EPA/Office of Prevention, Pesticides and Toxic Substances Telephone: 202-566-1667 Last EDR Contact: 12/14/2009 Next Scheduled EDR Contact: 03/15/2010 Data Release Frequency: Quarterly |
| FTTS INSP: FIFRA/ TSCA Tracking System - FIFI A listing of FIFRA/TSCA Tracking System (F | RA (Federal Insecticide, Fungicide, & Rodenticide Act)/TSCA (Toxic Substances Control Act) TTS) inspections and enforcements. |
| Date of Government Version: 04/09/2009 Date Data Arrived at EDR: 04/16/2009 Date Made Active in Reports: 05/11/2009 Number of Days to Update: 25 | Source: EPA Telephone: 202-566-1667 Last EDR Contact: 12/14/2009 Next Scheduled EDR Contact: 03/15/2010 Data Release Frequency: Quarterly |

HIST FTTS: FIFRA/TSCA Tracking System Administrative Case Listing

A complete administrative case listing from the FIFRA/TSCA Tracking System (FTTS) for all ten EPA regions. The information was obtained from the National Compliance Database (NCDB). NCDB supports the implementation of FIFRA (Federal Insecticide, Fungicide, and Rodenticide Act) and TSCA (Toxic Substances Control Act). Some EPA regions are now closing out records. Because of that, and the fact that some EPA regions are not providing EPA Headquarters with updated records, it was decided to create a HIST FTTS database. It included records that may not be included in the newer FTTS database updates. This database is no longer updated.

| Date of Government Version: 10/19/2006 | Source: Environmental Protection Agency |
|---|---|
| Date Data Arrived at EDR: 03/01/2007 | Telephone: 202-564-2501 |
| Date Made Active in Reports: 04/10/2007 | Last EDR Contact: 12/17/2007 |
| Number of Days to Update: 40 | Next Scheduled EDR Contact: 03/17/2008 |
| | Data Release Frequency: No Update Planned |

HIST FTTS INSP: FIFRA/TSCA Tracking System Inspection & Enforcement Case Listing

A complete inspection and enforcement case listing from the FIFRA/TSCA Tracking System (FTTS) for all ten EPA regions. The information was obtained from the National Compliance Database (NCDB). NCDB supports the implementation of FIFRA (Federal Insecticide, Fungicide, and Rodenticide Act) and TSCA (Toxic Substances Control Act). Some EPA regions are now closing out records. Because of that, and the fact that some EPA regions are not providing EPA Headquarters with updated records, it was decided to create a HIST FTTS database. It included records that may not be included in the newer FTTS database updates. This database is no longer updated.

| Date of Government Version: 10/19/2006 | Sou |
|---|------|
| Date Data Arrived at EDR: 03/01/2007 | Tele |
| Date Made Active in Reports: 04/10/2007 | Las |
| Number of Days to Update: 40 | Nex |
| | |

Source: Environmental Protection Agency Telephone: 202-564-2501 Last EDR Contact: 12/17/2008 Next Scheduled EDR Contact: 03/17/2008 Data Release Frequency: No Update Planned

SSTS: Section 7 Tracking Systems

Section 7 of the Federal Insecticide, Fungicide and Rodenticide Act, as amended (92 Stat. 829) requires all registered pesticide-producing establishments to submit a report to the Environmental Protection Agency by March 1st each year. Each establishment must report the types and amounts of pesticides, active ingredients and devices being produced, and those having been produced and sold or distributed in the past year.

Date of Government Version: 12/31/2007 Date Data Arrived at EDR: 05/19/2009 Date Made Active in Reports: 09/21/2009 Number of Days to Update: 125 Source: EPA Telephone: 202-564-4203 Last EDR Contact: 02/01/2010 Next Scheduled EDR Contact: 05/17/2010 Data Release Frequency: Annually

ICIS: Integrated Compliance Information System

The Integrated Compliance Information System (ICIS) supports the information needs of the national enforcement and compliance program as well as the unique needs of the National Pollutant Discharge Elimination System (NPDES) program.

Date of Government Version: 11/10/2009 Date Data Arrived at EDR: 11/18/2009 Date Made Active in Reports: 01/19/2010 Number of Days to Update: 62 Source: Environmental Protection Agency Telephone: 202-564-5088 Last EDR Contact: 12/23/2009 Next Scheduled EDR Contact: 04/12/2010 Data Release Frequency: Quarterly

PADS: PCB Activity Database System

PCB Activity Database. PADS Identifies generators, transporters, commercial storers and/or brokers and disposers of PCB's who are required to notify the EPA of such activities.

| Date of Government Version: 09/01/2009 | Source: EPA |
|---|--|
| Date Data Arrived at EDR: 10/21/2009 | Telephone: 202-566-0500 |
| Date Made Active in Reports: 12/01/2009 | Last EDR Contact: 01/22/2010 |
| Number of Days to Update: 41 | Next Scheduled EDR Contact: 05/03/2010 |
| | Data Release Frequency: Annually |

MLTS: Material Licensing Tracking System

MLTS is maintained by the Nuclear Regulatory Commission and contains a list of approximately 8,100 sites which possess or use radioactive materials and which are subject to NRC licensing requirements. To maintain currency, EDR contacts the Agency on a quarterly basis.

| Date of Government Version: 09/25/2009 | Source: Nuclear Regulatory Commission |
|---|--|
| Date Data Arrived at EDR: 10/23/2009 | Telephone: 301-415-7169 |
| Date Made Active in Reports: 12/16/2009 | Last EDR Contact: 12/14/2009 |
| Number of Days to Update: 54 | Next Scheduled EDR Contact: 03/29/2010 |
| | Data Release Frequency: Quarterly |

RADINFO: Radiation Information Database

The Radiation Information Database (RADINFO) contains information about facilities that are regulated by U.S. Environmental Protection Agency (EPA) regulations for radiation and radioactivity.

Date of Government Version: 10/15/2009 Date Data Arrived at EDR: 10/16/2009 Date Made Active in Reports: 12/01/2009 Number of Days to Update: 46 Source: Environmental Protection Agency Telephone: 202-343-9775 Last EDR Contact: 01/13/2010 Next Scheduled EDR Contact: 04/26/2010 Data Release Frequency: Quarterly

FINDS: Facility Index System/Facility Registry System

Facility Index System. FINDS contains both facility information and 'pointers' to other sources that contain more detail. EDR includes the following FINDS databases in this report: PCS (Permit Compliance System), AIRS (Aerometric Information Retrieval System), DOCKET (Enforcement Docket used to manage and track information on civil judicial enforcement cases for all environmental statutes), FURS (Federal Underground Injection Control), C-DOCKET (Criminal Docket System used to track criminal enforcement actions for all environmental statutes), FFIS (Federal Facilities Information System), STATE (State Environmental Laws and Statutes), and PADS (PCB Activity Data System).

Date of Government Version: 10/19/2009 Date Data Arrived at EDR: 10/22/2009 Date Made Active in Reports: 12/01/2009 Number of Days to Update: 40 Source: EPA Telephone: (415) 947-8000 Last EDR Contact: 12/10/2009 Next Scheduled EDR Contact: 03/29/2010 Data Release Frequency: Quarterly

RAATS: RCRA Administrative Action Tracking System

RCRA Administration Action Tracking System. RAATS contains records based on enforcement actions issued under RCRA pertaining to major violators and includes administrative and civil actions brought by the EPA. For administration actions after September 30, 1995, data entry in the RAATS database was discontinued. EPA will retain a copy of the database for historical records. It was necessary to terminate RAATS because a decrease in agency resources made it impossible to continue to update the information contained in the database.

Date of Government Version: 04/17/1995 Date Data Arrived at EDR: 07/03/1995 Date Made Active in Reports: 08/07/1995 Number of Days to Update: 35

Source: EPA Telephone: 202-564-4104 Last EDR Contact: 06/02/2008 Next Scheduled EDR Contact: 09/01/2008 Data Release Frequency: No Update Planned

BRS: Biennial Reporting System

The Biennial Reporting System is a national system administered by the EPA that collects data on the generation and management of hazardous waste. BRS captures detailed data from two groups: Large Quantity Generators (LQG) and Treatment, Storage, and Disposal Facilities.

| Date of Government Version: 12/31/2007 Date Data Arrived at EDR: 02/19/2009 | Source: EPA/NTIS Telephone: 800-424-9 |
|--|--|
| Date Made Active in Reports: 05/22/2009 | Last EDR Contact: 11/ |
| Number of Days to Update: 92 | Next Scheduled EDR |
| | |

Source: EPA/NTIS Telephone: 800-424-9346 Last EDR Contact: 11/20/2009 Next Scheduled EDR Contact: 03/05/2010 Data Release Frequency: Biennially

CA BOND EXP. PLAN: Bond Expenditure Plan

Department of Health Services developed a site-specific expenditure plan as the basis for an appropriation of Hazardous Substance Cleanup Bond Act funds. It is not updated.

| | | • |
|---|---|---|
| | Date of Government Version: 01/01/1989 Date Data Arrived at EDR: 07/27/1994 Date Made Active in Reports: 08/02/1994 Number of Days to Update: 6 | Source: Department of Health Services Telephone: 916-255-2118 Last EDR Contact: 05/31/1994 Next Scheduled EDR Contact: N/A Data Release Frequency: No Update Planned |
| NPDES: NPDES Permits Listing A listing of NPDES permits, including stormwater. | | |
| | Date of Government Version: 11/20/2009 Date Data Arrived at EDR: 11/24/2009 Date Made Active in Reports: 12/04/2009 Number of Days to Update: 10 | Source: State Water Resources Control Board Telephone: 916-445-9379 Last EDR Contact: 11/24/2009 Next Scheduled EDR Contact: 03/05/2010 Data Release Frequency: Quarterly |
| | CA WDS: Waste Discharge System Sites which have been issued waste discharge | e requirements. |
| | Date of Government Version: 06/19/2007 Date Data Arrived at EDR: 06/20/2007 Date Made Active in Reports: 06/29/2007 Number of Days to Update: 9 | Source: State Water Resources Control Board Telephone: 916-341-5227 Last EDR Contact: 11/25/2009 Next Scheduled EDR Contact: 03/15/2010 Data Release Frequency: Quarterly |
| CORTESE: "Cortese" Hazardous Waste & Substances Sites List The sites for the list are designated by the State Water Resource Control Board (LUST), the Integrated Waste Board (SWF/LS), and the Department of Toxic Substances Control (Cal-Sites). This listing is no longer updated by the state agency. | | |

| Date of Government Version: 01/06/2010 | Source: CAL EPA/Office of Emergency Information |
|---|---|
| Date Data Arrived at EDR: 01/06/2010 | Telephone: 916-323-3400 |
| Date Made Active in Reports: 01/18/2010 | Last EDR Contact: 01/06/2010 |
| Number of Days to Update: 12 | Next Scheduled EDR Contact: 04/19/2010 |
| | Data Release Frequency: Quarterly |

HIST CORTESE: Hazardous Waste & Substance Site List

The sites for the list are designated by the State Water Resource Control Board [LUST], the Integrated Waste Board [SWF/LS], and the Department of Toxic Substances Control [CALSITES].

| Date of Government Version: 04/01/2001 | Source: Department of Toxic Substances Control |
|---|--|
| Date Data Arrived at EDR: 01/22/2009 | Telephone: 916-323-3400 |
| Date Made Active in Reports: 04/08/2009 | Last EDR Contact: 01/22/2009 |
| Number of Days to Update: 76 | Next Scheduled EDR Contact: N/A |
| | Data Release Frequency: No Update Planned |

NOTIFY 65: Proposition 65 Records

Proposition 65 Notification Records. NOTIFY 65 contains facility notifications about any release which could impact drinking water and thereby expose the public to a potential health risk.

| Date of Government Version: 10/21/1993 | Source: State Water Resources Control Board |
|---|---|
| Date Data Arrived at EDR: 11/01/1993 | Telephone: 916-445-3846 |
| Date Made Active in Reports: 11/19/1993 | Last EDR Contact: 12/23/2009 |
| Number of Days to Update: 18 | Next Scheduled EDR Contact: 04/12/2010 |
| | Data Release Frequency: No Update Planned |

DRYCLEANERS: Cleaner Facilities

A list of drycleaner related facilities that have EPA ID numbers. These are facilities with certain SIC codes: power laundries, family and commercial; garment pressing and cleaner's agents; linen supply; coin-operated laundries and cleaning; drycleaning plants, except rugs; carpet and upholster cleaning; industrial launderers; laundry and garment services.

| Date of Government Version: 12/22/2009 | Source: Department of Toxic Substance Control |
|---|---|
| Date Data Arrived at EDR: 01/25/2010 | Telephone: 916-327-4498 |
| Date Made Active in Reports: 01/29/2010 | Last EDR Contact: 12/14/2009 |
| Number of Days to Update: 4 | Next Scheduled EDR Contact: 03/29/2010 |
| | Data Release Frequency: Annually |

WIP: Well Investigation Program Case List

Well Investigation Program case in the San Gabriel and San Fernando Valley area.

Date of Government Version: 07/03/2009 Date Data Arrived at EDR: 07/21/2009 Date Made Active in Reports: 08/03/2009 Number of Days to Update: 13 Source: Los Angeles Water Quality Control Board Telephone: 213-576-6726 Last EDR Contact: 01/07/2010 Next Scheduled EDR Contact: 04/19/2010 Data Release Frequency: Varies

HAZNET: Facility and Manifest Data

Facility and Manifest Data. The data is extracted from the copies of hazardous waste manifests received each year by the DTSC. The annual volume of manifests is typically 700,000 - 1,000,000 annually, representing approximately 350,000 - 500,000 shipments. Data are from the manifests submitted without correction, and therefore many contain some invalid values for data elements such as generator ID, TSD ID, waste category, and disposal method.

Date of Government Version: 12/31/2008 Date Data Arrived at EDR: 10/21/2009 Date Made Active in Reports: 10/28/2009 Number of Days to Update: 7 Source: California Environmental Protection Agency Telephone: 916-255-1136 Last EDR Contact: 01/21/2010 Next Scheduled EDR Contact: 05/03/2010 Data Release Frequency: Annually

EMI: Emissions Inventory Data

Toxics and criteria pollutant emissions data collected by the ARB and local air pollution agencies.

| Date of Government Version: 12/31/2007 | | |
|---|--|--|
| Date Data Arrived at EDR: 07/14/2009 | | |
| Date Made Active in Reports: 07/23/2009 | | |
| Number of Days to Update: 9 | | |

Source: California Air Resources Board Telephone: 916-322-2990 Last EDR Contact: 01/06/2010 Next Scheduled EDR Contact: 04/12/2010 Data Release Frequency: Varies

0

INDIAN RESERV: Indian Reservations

This map layer portrays Indian administered lands of the United States that have any area equal to or greater than 640 acres.

| Date of Government Version: 12/31/2005 | Source: USGS |
|---|--|
| Date Data Arrived at EDR: 12/08/2006 | Telephone: 202-208-3710 |
| Date Made Active in Reports: 01/11/2007 | Last EDR Contact: 01/19/2010 |
| Number of Days to Update: 34 | Next Scheduled EDR Contact: 05/03/2010 |
| | Data Release Frequency: Semi-Annually |

SCRD DRYCLEANERS: State Coalition for Remediation of Drycleaners Listing

The State Coalition for Remediation of Drycleaners was established in 1998, with support from the U.S. EPA Office of Superfund Remediation and Technology Innovation. It is comprised of representatives of states with established drycleaner remediation programs. Currently the member states are Alabama, Connecticut, Florida, Illinois, Kansas, Minnesota, Missouri, North Carolina, Oregon, South Carolina, Tennessee, Texas, and Wisconsin.

Date of Government Version: 11/16/2009 Date Data Arrived at EDR: 11/16/2009 Date Made Active in Reports: 01/19/2010 Number of Days to Update: 64

Source: Environmental Protection Agency Telephone: 615-532-8599 Last EDR Contact: 02/08/2010 Next Scheduled EDR Contact: 05/10/2010 Data Release Frequency: Varies

| COAL ASH EPA: Coal Combustion Residues Surface Impoundments List A listing of coal combustion residues surface impoundments with high hazard potential ratings. | |
|--|---|
| Date of Government Version: 09/21/2009 Date Data Arrived at EDR: 09/25/2009 Date Made Active in Reports: 11/09/2009 Number of Days to Update: 45 | Source: Environmental Protection Agency Telephone: N/A Last EDR Contact: 12/15/2009 Next Scheduled EDR Contact: 03/29/2010 Data Release Frequency: Varies |
| PCB TRANSFORMER: PCB Transformer Registration Database The database of PCB transformer registrations that includes all PCB registration submittals. | |
| Date of Government Version: 01/01/2008 Date Data Arrived at EDR: 02/18/2009 Date Made Active in Reports: 05/29/2009 Number of Days to Update: 100 | Source: Environmental Protection Agency Telephone: 202-566-0517 Last EDR Contact: 11/13/2009 Next Scheduled EDR Contact: 02/15/2010 Data Release Frequency: Varies |
| COAL ASH DOE: Sleam-Electric Plan Operation E A listing of power plants that store ash in surf | |
| Date of Government Version: 12/31/2005 Date Data Arrived at EDR: 08/07/2009 Date Made Active in Reports: 10/22/2009 Number of Days to Update: 76 | Source: Department of Energy Telephone: 202-586-8719 Last EDR Contact: 01/27/2010 Next Scheduled EDR Contact: 05/03/2010 Data Release Frequency: Varies |
| PROC: Certified Processors Database A listing of certified processors. | |
| Date of Government Version: 12/18/2009 Date Data Arrived at EDR: 12/21/2009 Date Made Active in Reports: 01/18/2010 Number of Days to Update: 28 | Source: Department of Conservation Telephone: 916-323-3836 Last EDR Contact: 12/21/2009 Next Scheduled EDR Contact: 04/05/2010 Data Release Frequency: Quarterly |
| HWP: EnviroStor Permitted Facilities Listing Detailed information on permitted hazardous in EnviroStor. | waste facilities and corrective action (a??cleanupsa??) tracked |
| Date of Government Version: 03/13/2009 Date Data Arrived at EDR: 03/27/2009 Date Made Active in Reports: 04/08/2009 Number of Days to Update: 12 | Source: Department of Toxic Substances Control Telephone: 916-323-3400 Last EDR Contact: 02/09/2010 Next Scheduled EDR Contact: 05/24/2010 Data Release Frequency: Quarterly |
| person to transport hazardous wastes unless | Database California, unless specifically exempted, it is unlawful for any the person holds a valid registration issued by DTSC. A hazardous year and is assigned a unique registration number. |
| Date of Government Version: 01/18/2010 Date Data Arrived at EDR: 01/19/2010 Date Made Active in Reports: 01/29/2010 Number of Days to Update: 10 | Source: Department of Toxic Substances Control Telephone: 916-440-7145 Last EDR Contact: 01/19/2010 Next Scheduled EDR Contact: 05/03/2010 Data Belaase Fraguency: Quarterly |

MWMP: Medical Waste Management Program Listing

The Medical Waste Management Program (MWMP) ensures the proper handling and disposal of medical waste by permitting and inspecting medical waste Offsite Treatment Facilities (PDF) and Transfer Stations (PDF) throughout the state. MWMP also oversees all Medical Waste Transporters.

Data Release Frequency: Quarterly

Date of Government Version: 11/24/2009 Date Data Arrived at EDR: 12/17/2009 Date Made Active in Reports: 01/18/2010 Number of Days to Update: 32 Source: Department of Public Health Telephone: 916-558-1784 Last EDR Contact: 12/15/2009 Next Scheduled EDR Contact: 03/29/2010 Data Release Frequency: Varies

FEDLAND: Federal and Indian Lands

Federally and Indian administrated lands of the United States. Lands included are administrated by: Army Corps of Engineers, Bureau of Reclamation, National Wild and Scenic River, National Wildlife Refuge, Public Domain Land, Wilderness, Wilderness Study Area, Wildlife Management Area, Bureau of Indian Affairs, Bureau of Land Management, Department of Justice, Forest Service, Fish and Wildlife Service, National Park Service.

Date of Government Version: 12/31/2005 Date Data Arrived at EDR: 02/06/2006 Date Made Active in Reports: 01/11/2007 Number of Days to Update: 339 Source: U.S. Geological Survey Telephone: 888-275-8747 Last EDR Contact: 01/19/2010 Next Scheduled EDR Contact: 05/03/2010 Data Release Frequency: N/A

EDR PROPRIETARY RECORDS

EDR Proprietary Records

Manufactured Gas Plants: EDR Proprietary Manufactured Gas Plants

The EDR Proprietary Manufactured Gas Plant Database includes records of coal gas plants (manufactured gas plants) compiled by EDR's researchers. Manufactured gas sites were used in the United States from the 1800's to 1950's to produce a gas that could be distributed and used as fuel. These plants used whale oil, rosin, coal, or a mixture of coal, oil, and water that also produced a significant amount of waste. Many of the byproducts of the gas production, such as coal tar (oily waste containing volatile and non-volatile chemicals), sludges, oils and other compounds are potentially hazardous to human health and the environment. The byproduct from this process was frequently disposed of directly at the plant site and can remain or spread slowly, serving as a continuous source of soil and groundwater contamination.

Date of Government Version: N/A Date Data Arrived at EDR: N/A Date Made Active in Reports: N/A Number of Days to Update: N/A Source: EDR, Inc. Telephone: N/A Last EDR Contact: N/A Next Scheduled EDR Contact: N/A Data Release Frequency: No Update Planned

COUNTY RECORDS

ALAMEDA COUNTY:

Contaminated Sites

A listing of contaminated sites overseen by the Toxic Release Program (oil and groundwater contamination from chemical releases and spills) and the Leaking Underground Storage Tank Program (soil and ground water contamination from leaking petroleum USTs).

Date of Government Version: 01/19/2010 Date Data Arrived at EDR: 01/21/2010 Date Made Active in Reports: 01/29/2010 Number of Days to Update: 8 Source: Alameda County Environmental Health Services Telephone: 510-567-6700 Last EDR Contact: 01/18/2010 Next Scheduled EDR Contact: 04/19/2010 Data Release Frequency: Semi-Annually

Underground Tanks

Underground storage tank sites located in Alameda county.

| Date of Government Version: 01/19/2010 | Source: Alameda County Environmental Health Services |
|---|--|
| Date Data Arrived at EDR: 01/21/2010 | Telephone: 510-567-6700 |
| Date Made Active in Reports: 02/02/2010 | Last EDR Contact: 01/18/2010 |
| Number of Days to Update: 12 | Next Scheduled EDR Contact: 04/19/2010 |
| | Data Release Frequency: Semi-Annually |

CONTRA COSTA COUNTY:

Site List

List includes sites from the underground tank, hazardous waste generator and business plan/2185 programs.

Date of Government Version: 11/18/2009 Date Data Arrived at EDR: 11/20/2009 Date Made Active in Reports: 12/04/2009 Number of Days to Update: 14 Source: Contra Costa Health Services Department Telephone: 925-646-2286 Last EDR Contact: 02/08/2010 Next Scheduled EDR Contact: 05/24/2010 Data Release Frequency: Semi-Annually

FRESNO COUNTY:

CUPA Resources List

Certified Unified Program Agency. CUPA's are responsible for implementing a unified hazardous materials and hazardous waste management regulatory program. The agency provides oversight of businesses that deal with hazardous materials, operate underground storage tanks or aboveground storage tanks.

Date of Government Version: 12/31/2009 Date Data Arrived at EDR: 01/20/2010 Date Made Active in Reports: 01/29/2010 Number of Days to Update: 9 Source: Dept. of Community Health Telephone: 559-445-3271 Last EDR Contact: 01/18/2010 Next Scheduled EDR Contact: 05/03/2010 Data Release Frequency: Semi-Annually

KERN COUNTY:

Underground Storage Tank Sites & Tank Listing Kern County Sites and Tanks Listing.

> Date of Government Version: 11/18/2009 Date Data Arrived at EDR: 11/20/2009 Date Made Active in Reports: 12/08/2009 Number of Days to Update: 18

Source: Kern County Environment Health Services Department Telephone: 661-862-8700 Last EDR Contact: 11/16/2009 Next Scheduled EDR Contact: 03/01/2010 Data Release Frequency: Quarterly

LOS ANGELES COUNTY:

San Gabriel Valley Areas of Concern

San Gabriel Valley areas where VOC contamination is at or above the MCL as designated by region 9 EPA office.

| Sourc |
|--------|
| Telep |
| Last I |
| Next |
| |

Source: EPA Region 9 Telephone: 415-972-3178 Last EDR Contact: 12/28/2009 Next Scheduled EDR Contact: 04/12/2010 Data Release Frequency: No Update Planned

HMS: Street Number List

Industrial Waste and Underground Storage Tank Sites.

Date of Government Version: 09/30/2009 Date Data Arrived at EDR: 12/28/2009 Date Made Active in Reports: 01/18/2010 Number of Days to Update: 21 Source: Department of Public Works Telephone: 626-458-3517 Last EDR Contact: 01/18/2010 Next Scheduled EDR Contact: 05/03/2010 Data Release Frequency: Semi-Annually

List of Solid Waste Facilities

Solid Waste Facilities in Los Angeles County.

| Date of Government Version: 10/26/2009 | |
|---|--|
| Date Data Arrived at EDR: 10/27/2009 | |
| Date Made Active in Reports: 11/13/2009 | |
| Number of Days to Update: 17 | |

Source: La County Department of Public Works Telephone: 818-458-5185 Last EDR Contact: 01/25/2010 Next Scheduled EDR Contact: 05/10/2010 Data Release Frequency: Varies

City of Los Angeles Landfills

Landfills owned and maintained by the City of Los Angeles.

| Date of Government Version: 03/05/2009 | Source: Engineering & Construction Division |
|---|---|
| Date Data Arrived at EDR: 03/10/2009 | Telephone: 213-473-7869 |
| Date Made Active in Reports: 04/08/2009 | Last EDR Contact: 11/20/2009 |
| Number of Days to Update: 29 | Next Scheduled EDR Contact: 03/08/2010 |
| | Data Release Frequency: Varies |
| - Mittanting Link | |

Site Mitigation List

Industrial sites that have had some sort of spill or complaint.

| Date of Government Version: 02/11/2009 | Source: Community Health Services |
|---|--|
| Date Data Arrived at EDR: 04/23/2009 | Telephone: 323-890-7806 |
| Date Made Active in Reports: 05/11/2009 | Last EDR Contact: 01/25/2010 |
| Number of Days to Update: 18 | Next Scheduled EDR Contact: 05/10/2010 |
| | Data Release Frequency: Annually |

City of El Segundo Underground Storage Tank

Underground storage tank sites located in El Segundo city.

Date of Government Version: 01/25/2010 Date Data Arrived at EDR: 01/25/2010 Date Made Active in Reports: 02/02/2010 Number of Days to Update: 8 Source: City of El Segundo Fire Department Telephone: 310-524-2236 Last EDR Contact: 01/25/2010 Next Scheduled EDR Contact: 05/10/2010 Data Release Frequency: Semi-Annually

City of Long Beach Underground Storage Tank

Underground storage tank sites located in the city of Long Beach.

| Date of Government Version: 03/28/2003 | |
|---|--|
| Date Data Arrived at EDR: 10/23/2003 | |
| Date Made Active in Reports: 11/26/2003 | |
| Number of Days to Update: 34 | |

Source: City of Long Beach Fire Department Telephone: 562-570-2563 Last EDR Contact: 02/01/2010 Next Scheduled EDR Contact: 05/17/2010 Data Release Frequency: Annually

City of Torrance Underground Storage Tank

Underground storage tank sites located in the city of Torrance.

Date of Government Version: 01/21/2010 Date Data Arrived at EDR: 01/25/2010 Date Made Active in Reports: 02/02/2010 Number of Days to Update: 8 Source: City of Torrance Fire Department Telephone: 310-618-2973 Last EDR Contact: 01/18/2010 Next Scheduled EDR Contact: 05/03/2010 Data Release Frequency: Semi-Annually

MARIN COUNTY:

Underground Storage Tank Sites Currently permitted USTs in Marin County.

> Date of Government Version: 10/19/2009 Date Data Arrived at EDR: 10/27/2009 Date Made Active in Reports: 11/20/2009 Number of Days to Update: 24

Source: Public Works Department Waste Management Telephone: 415-499-6647 Last EDR Contact: 01/11/2010 Next Scheduled EDR Contact: 04/26/2010 Data Release Frequency: Semi-Annually

NAPA COUNTY:

Sites With Reported Contamination A listing of leaking underground storage tank sites located in Napa county. Date of Government Version: 07/09/2008 Source: Napa County Department of Environmental Management Date Data Arrived at EDR: 07/09/2008 Telephone: 707-253-4269 Date Made Active in Reports: 07/31/2008 Last EDR Contact: 12/07/2009 Number of Days to Update: 22 Next Scheduled EDR Contact: 03/22/2010 Data Release Frequency: Semi-Annually Closed and Operating Underground Storage Tank Sites Underground storage tank sites located in Napa county. Date of Government Version: 01/15/2008 Source: Napa County Department of Environmental Management Date Data Arrived at EDR: 01/16/2008 Telephone: 707-253-4269 Last EDR Contact: 12/07/2009 Date Made Active in Reports: 02/08/2008 Number of Days to Update: 23 Next Scheduled EDR Contact: 03/22/2010 Data Release Frequency: Annually ORANGE COUNTY: List of Industrial Site Cleanups Petroleum and non-petroleum spills. Date of Government Version: 11/04/2009 Source: Health Care Agency Date Data Arrived at EDR: 11/18/2009 Telephone: 714-834-3446 Date Made Active in Reports: 12/04/2009 Last EDR Contact: 11/13/2009 Next Scheduled EDR Contact: 03/01/2010 Number of Days to Update: 16 Data Release Frequency: Annually List of Underground Storage Tank Cleanups Orange County Underground Storage Tank Cleanups (LUST). Date of Government Version: 11/04/2009 Source: Health Care Agency Date Data Arrived at EDR: 11/18/2009 Telephone: 714-834-3446 Date Made Active in Reports: 12/04/2009 Last EDR Contact: 11/13/2009 Next Scheduled EDR Contact: 03/01/2010 Number of Days to Update: 16 Data Release Frequency: Quarterly List of Underground Storage Tank Facilities Orange County Underground Storage Tank Facilities (UST). Date of Government Version: 11/04/2009 Source: Health Care Agency Date Data Arrived at EDR: 11/18/2009 Telephone: 714-834-3446 Date Made Active in Reports: 11/20/2009 Last EDR Contact: 12/02/2009 Number of Days to Update: 2 Next Scheduled EDR Contact: 03/01/2010 Data Release Frequency: Quarterly PLACER COUNTY: Master List of Facilities List includes aboveground tanks, underground tanks and cleanup sites. Date of Government Version: 12/29/2009 Source: Placer County Health and Human Services Date Data Arrived at EDR: 12/29/2009 Telephone: 530-889-7312 Last EDR Contact: 12/14/2009 Date Made Active in Reports: 01/18/2010 Next Scheduled EDR Contact: 03/29/2010 Number of Days to Update: 20 Data Release Frequency: Semi-Annually

RIVERSIDE COUNTY:

| Listing of Underground Tank Cleanup Sites Riverside County Underground Storage Tank Cleanup Sites (LUST). | | |
|---|--|--|
| Date of Government Version: 10/28/2009 Date Data Arrived at EDR: 10/30/2009 Date Made Active in Reports: 11/13/2009 Number of Days to Update: 14 | Source: Department of Public Health Telephone: 951-358-5055 Last EDR Contact: 12/28/2009 Next Scheduled EDR Contact: 04/12/2010 Data Release Frequency: Quarterly | |
| Underground Storage Tank Tank List Underground storage tank sites located in Riverside county. | | |
| Date of Government Version: 01/21/2010 Date Data Arrived at EDR: 01/27/2010 Date Made Active in Reports: 02/02/2010 Number of Days to Update: 6 | Source: Health Services Agency Telephone: 951-358-5055 Last EDR Contact: 12/28/2009 Next Scheduled EDR Contact: 04/12/2010 Data Release Frequency: Quarterly | |
| SACRAMENTO COUNTY: | | |
| Toxic Site Clean-Up List List of sites where unauthorized releases of potentially hazardous materials have occurred. | | |
| Date of Government Version: 01/05/2010 Date Data Arrived at EDR: 01/15/2010 Date Made Active in Reports: 01/29/2010 Number of Days to Update: 14 | Source: Sacramento County Environmental Management Telephone: 916-875-8406 Last EDR Contact: 01/12/2010 Next Scheduled EDR Contact: 04/26/2010 Data Release Frequency: Quarterly | |
| Master Hazardous Materials Facility List Any business that has hazardous materials on site - hazardous material storage sites, underground storage tanks, waste generators. | | |
| Date of Government Version: 11/12/2009 Date Data Arrived at EDR: 11/20/2009 Date Made Active in Reports: 12/04/2009 Number of Days to Update: 14 | Source: Sacramento County Environmental Management Telephone: 916-875-8406 Last EDR Contact: 01/22/2010 Next Scheduled EDR Contact: 04/26/2010 Data Release Frequency: Quarterly | |
| SAN BERNARDINO COUNTY: | | |

Hazardous Material Permits

This listing includes underground storage tanks, medical waste handlers/generators, hazardous materials handlers, hazardous waste generators, and waste oil generators/handlers.

Date of Government Version: 12/08/2009 Date Data Arrived at EDR: 12/09/2009 Date Made Active in Reports: 01/18/2010 Number of Days to Update: 40 Source: San Bernardino County Fire Department Hazardous Materials Division Telephone: 909-387-3041 Last EDR Contact: 11/16/2009 Next Scheduled EDR Contact: 03/01/2010 Data Release Frequency: Quarterly

SAN DIEGO COUNTY:

Hazardous Materials Management Division Database

The database includes: HE58 - This report contains the business name, site address, business phone number, establishment 'H' permit number, type of permit, and the business status. HE17 - In addition to providing the same information provided in the HE58 listing, HE17 provides inspection dates, violations received by the establishment, hazardous waste generated, the quantity, method of storage, treatment/disposal of waste and the hauler, and information on underground storage tanks. Unauthorized Release List - Includes a summary of environmental contamination cases in San Diego County (underground tank cases, non-tank cases, groundwater contamination, and soil contamination are included.)

Date of Government Version: 07/16/2008 Date Data Arrived at EDR: 10/29/2008 Date Made Active in Reports: 11/26/2008 Number of Days to Update: 28 Source: Hazardous Materials Management Division Telephone: 619-338-2268 Last EDR Contact: 12/22/2009 Next Scheduled EDR Contact: 03/29/2010 Data Release Frequency: Quarterly

Solid Waste Facilities

San Diego County Solid Waste Facilities.

Date of Government Version: 10/01/2009 Date Data Arrived at EDR: 12/04/2009 Date Made Active in Reports: 01/18/2010 Number of Days to Update: 45 Source: Department of Health Services Telephone: 619-338-2209 Last EDR Contact: 02/01/2010 Next Scheduled EDR Contact: 05/17/2010 Data Release Frequency: Varies

Environmental Case Listing

The listing contains all underground tank release cases and projects pertaining to properties contaminated with hazardous substances that are actively under review by the Site Assessment and Mitigation Program.

Date of Government Version: 09/23/2009 Date Data Arrived at EDR: 12/15/2009 Date Made Active in Reports: 01/18/2010 Number of Days to Update: 34 Source: San Diego County Department of Environmental Health Telephone: 619-338-2371 Last EDR Contact: 12/15/2009 Next Scheduled EDR Contact: 03/29/2010 Data Release Frequency: Varies

SAN FRANCISCO COUNTY:

Local Oversite Facilities

A listing of leaking underground storage tank sites located in San Francisco county.

Date of Government Version: 09/19/2008 Date Data Arrived at EDR: 09/19/2008 Date Made Active in Reports: 09/29/2008 Number of Days to Update: 10 Source: Department Of Public Health San Francisco County Telephone: 415-252-3920 Last EDR Contact: 11/16/2009 Next Scheduled EDR Contact: 03/01/2010 Data Release Frequency: Quarterly

Underground Storage Tank Information

Underground storage tank sites located in San Francisco county.

Date of Government Version: 09/19/2008 Date Data Arrived at EDR: 09/19/2008 Date Made Active in Reports: 10/01/2008 Number of Days to Update: 12 Source: Department of Public Health Telephone: 415-252-3920 Last EDR Contact: 11/30/2009 Next Scheduled EDR Contact: 03/01/2010 Data Release Frequency: Quarterly

SAN JOAQUIN COUNTY:

San Joaquin Co. UST

A listing of underground storage tank locations in San Joaquin county.

| Date of Government Version: 10/14/2009 | Source: |
|---|----------|
| Date Data Arrived at EDR: 10/15/2009 | Telephor |
| Date Made Active in Reports: 11/02/2009 | Last EDF |
| Number of Days to Update: 18 | Next Sch |
| | |

Source: Environmental Health Department Telephone: N/A Last EDR Contact: 12/28/2009 Next Scheduled EDR Contact: 04/12/2010 Data Release Frequency: Semi-Annually

SAN MATEO COUNTY:

Business Inventory

List includes Hazardous Materials Business Plan, hazardous waste generators, and underground storage tanks.

Date of Government Version: 12/31/2009 Date Data Arrived at EDR: 01/05/2010 Date Made Active in Reports: 01/18/2010 Number of Days to Update: 13 Source: San Mateo County Environmental Health Services Division Telephone: 650-363-1921 Last EDR Contact: 12/18/2009 Next Scheduled EDR Contact: 04/05/2010 Data Release Frequency: Annually

Fuel Leak List

A listing of leaking underground storage tank sites located in San Mateo county.

| Date of Government Version: 04/07/2009 | Source: San Mateo County Environmental Health Services Division |
|---|---|
| Date Data Arrived at EDR: 04/07/2009 | Telephone: 650-363-1921 |
| Date Made Active in Reports: 05/11/2009 | Last EDR Contact: 12/18/2009 |
| Number of Days to Update: 34 | Next Scheduled EDR Contact: 04/05/2010 |
| | Data Release Frequency: Semi-Annually |

SANTA CLARA COUNTY:

HIST LUST - Fuel Leak Site Activity Report

A listing of open and closed leaking underground storage tanks. This listing is no longer updated by the county. Leaking underground storage tanks are now handled by the Department of Environmental Health.

| Date of Government Version: 03/29/2005 | Source: Santa Clara Valley Water District |
|---|---|
| Date Data Arrived at EDR: 03/30/2005 | Telephone: 408-265-2600 |
| Date Made Active in Reports: 04/21/2005 | Last EDR Contact: 03/23/2009 |
| Number of Days to Update: 22 | Next Scheduled EDR Contact: 06/22/2009 |
| | Data Release Frequency: No Update Planned |

LOP Listing

A listing of leaking underground storage tanks located in Santa Clara county.

| Date of Government Version: 05/29/2009 | Source: Department of Environmental Health |
|---|--|
| Date Data Arrived at EDR: 06/01/2009 | Telephone: 408-918-3417 |
| Date Made Active in Reports: 06/15/2009 | Last EDR Contact: 12/07/2009 |
| Number of Days to Update: 14 | Next Scheduled EDR Contact: 03/22/2010 |
| | Data Release Frequency: Varies |

Hazardous Material Facilities

Hazardous material facilities, including underground storage tank sites.

| Date of Government Version: 08/31/2009 | Source: City of San Jose Fire Department |
|---|--|
| Date Data Arrived at EDR: 08/31/2009 | Telephone: 408-277-4659 |
| Date Made Active in Reports: 09/18/2009 | Last EDR Contact: 11/16/2009 |
| Number of Days to Update: 18 | Next Scheduled EDR Contact: 03/01/2010 |
| | Data Release Frequency: Annually |

SOLANO COUNTY:

Leaking Underground Storage Tanks

A listing of leaking underground storage tank sites located in Solano county.

| Date of Government Version: 12/07/2009 Date Data Arrived at EDR: 12/10/2009 | Source: Solano County Department of Environmental Management Telephone: 707-784-6770 |
|--|---|
| Date Made Active in Reports: 01/18/2010 | Last EDR Contact: 12/07/2009 |
| Number of Days to Update: 39 | Next Scheduled EDR Contact: 03/22/2010 |
| | Data Release Frequency: Quarterly |

Underground Storage Tanks

Underground storage tank sites located in Solano county.

Date of Government Version: 12/07/2009 Date Data Arrived at EDR: 12/10/2009 Date Made Active in Reports: 12/22/2009 Number of Days to Update: 12 Source: Solano County Department of Environmental Management Telephone: 707-784-6770 Last EDR Contact: 12/07/2009 Next Scheduled EDR Contact: 03/22/2010 Data Release Frequency: Quarterly

SONOMA COUNTY:

Leaking Underground Storage Tank Sites

A listing of leaking underground storage tank sites located in Sonoma county.

Date of Government Version: 01/05/2010 Date Data Arrived at EDR: 01/06/2010 Date Made Active in Reports: 01/18/2010 Number of Days to Update: 12 Source: Department of Health Services Telephone: 707-565-6565 Last EDR Contact: 01/05/2010 Next Scheduled EDR Contact: 04/19/2010 Data Release Frequency: Quarterly

SUTTER COUNTY:

Underground Storage Tanks

Underground storage tank sites located in Sutter county.

Date of Government Version: 04/01/2009 Date Data Arrived at EDR: 04/02/2009 Date Made Active in Reports: 04/09/2009 Number of Days to Update: 7 Source: Sutter County Department of Agriculture Telephone: 530-822-7500 Last EDR Contact: 12/28/2009 Next Scheduled EDR Contact: 03/29/2010 Data Release Frequency: Semi-Annually

VENTURA COUNTY:

Business Plan, Hazardous Waste Producers, and Operating Underground Tanks The BWT list indicates by site address whether the Environmental Health Division has Business Plan (B), Waste Producer (W), and/or Underground Tank (T) information.

Date of Government Version: 10/26/2009 Date Data Arrived at EDR: 11/30/2009 Date Made Active in Reports: 12/04/2009 Number of Days to Update: 4 Source: Ventura County Environmental Health Division Telephone: 805-654-2813 Last EDR Contact: 11/23/2009 Next Scheduled EDR Contact: 03/08/2010 Data Release Frequency: Quarterly

Inventory of Illegal Abandoned and Inactive Sites

Ventura County Inventory of Closed, Illegal Abandoned, and Inactive Sites.

| Date of Government Version: 08/01/2009 | Source: Environmental Health Division |
|---|--|
| Date Data Arrived at EDR: 10/05/2009 | Telephone: 805-654-2813 |
| Date Made Active in Reports: 10/13/2009 | Last EDR Contact: 02/01/2010 |
| Number of Days to Update: 8 | Next Scheduled EDR Contact: 05/17/2010 |
| | Data Release Frequency: Annually |
| sting of Underground Tank Cleanup Sites | |

Listing of Underground Tank Cleanup Sites Ventura County Underground Storage Tank Cleanup Sites (LUST).

Date of Government Version: 05/29/2008 Date Data Arrived at EDR: 06/24/2008 Date Made Active in Reports: 07/31/2008 Number of Days to Update: 37

Source: Environmental Health Division Telephone: 805-654-2813 Last EDR Contact: 11/20/2009 Next Scheduled EDR Contact: 03/08/2010 Data Release Frequency: Quarterly

Underground Tank Closed Sites List

Ventura County Operating Underground Storage Tank Sites (UST)/Underground Tank Closed Sites List.

Date of Government Version: 11/27/2009 Date Data Arrived at EDR: 12/21/2009 Date Made Active in Reports: 01/18/2010 Number of Days to Update: 28 Source: Environmental Health Division Telephone: 805-654-2813 Last EDR Contact: 12/21/2009 Next Scheduled EDR Contact: 04/05/2010 Data Release Frequency: Quarterly

YOLO COUNTY:

Underground Storage Tank Comprehensive Facility Report Underground storage tank sites located in Yolo county.

Date of Government Version: 12/28/2009 Date Data Arrived at EDR: 12/31/2009 Date Made Active in Reports: 01/18/2010 Number of Days to Update: 18 Source: Yolo County Department of Health Telephone: 530-666-8646 Last EDR Contact: 12/28/2009 Next Scheduled EDR Contact: 04/12/2010 Data Release Frequency: Annually

OTHER DATABASE(S)

Depending on the geographic area covered by this report, the data provided in these specialty databases may or may not be complete. For example, the existence of wetlands information data in a specific report does not mean that all wetlands in the area covered by the report are included. Moreover, the absence of any reported wetlands information does not necessarily mean that wetlands do not exist in the area covered by the report.

CT MANIFEST: Hazardous Waste Manifest Data

Facility and manifest data. Manifest is a document that lists and tracks hazardous waste from the generator through transporters to a tsd facility.

| Date of Government Version: 12/31/2007 Date Data Arrived at EDR: 08/26/2009 Date Made Active in Reports: 09/11/2009 Number of Days to Update: 16 | Source: Department of Environmental Protection Telephone: 860-424-3375 Last EDR Contact: 11/24/2009 Next Scheduled EDR Contact: 03/08/2010 Data Release Frequency: Annually |
|---|---|
| NJ MANIFEST: Manifest Information Hazardous waste manifest information. | |
| Date of Government Version: 12/31/2009 Date Data Arrived at EDR: 01/20/2010 Date Made Active in Reports: 02/05/2010 Number of Days to Update: 16 | Source: Department of Environmental Protection Telephone: N/A Last EDR Contact: 01/20/2010 Next Scheduled EDR Contact: 05/03/2010 Data Release Frequency: Annually |

NY MANIFEST: Facility and Manifest Data

Manifest is a document that lists and tracks hazardous waste from the generator through transporters to a TSD facility.

| Date of Government Version: 10/27/2009 Date Data Arrived at EDR: 11/10/2009 Date Made Active in Reports: 12/09/2009 | Source: Department of Environmental Conservation Telephone: 518-402-8651 Last EDR Contact: 11/10/2009 |
|---|---|
| Number of Days to Update: 29 | Next Scheduled EDR Contact: 02/22/2010 |
| | Data Release Frequency: Annually |

PA MANIFEST: Manifest Information Hazardous waste manifest information. Date of Government Version: 12/31/2008

Date Data Arrived at EDR: 12/01/2009 Date Made Active in Reports: 12/14/2009 Number of Days to Update: 13

RI MANIFEST: Manifest information Hazardous waste manifest information

Date of Government Version: 06/01/2009 Date Data Arrived at EDR: 06/12/2009 Date Made Active in Reports: 06/29/2009 Number of Days to Update: 17 Source: Department of Environmental Protection Telephone: N/A Last EDR Contact: 11/23/2009 Next Scheduled EDR Contact: 03/08/2010 Data Release Frequency: Annually

Source: Department of Environmental Management Telephone: 401-222-2797 Last EDR Contact: 11/30/2009 Next Scheduled EDR Contact: 03/15/2010 Data Release Frequency: Annually

WI MANIFEST: Manifest Information Hazardous waste manifest information.

Date of Government Version: 12/31/2008 Date Data Arrived at EDR: 07/17/2009 Date Made Active in Reports: 08/10/2009 Number of Days to Update: 24

Source: Department of Natural Resources Telephone: N/A Last EDR Contact: 12/21/2009 Next Scheduled EDR Contact: 04/05/2010 Data Release Frequency: Annually

Oil/Gas Pipelines: This data was obtained by EDR from the USGS in 1994. It is referred to by USGS as GeoData Digital Line Graphs from 1:100,000-Scale Maps. It was extracted from the transportation category including some oil, but primarily gas pipelines.

Electric Power Transmission Line Data

Source: PennWell Corporation

Telephone: (800) 823-6277

This map includes information copyrighted by PennWell Corporation. This information is provided

on a best effort basis and PennWell Corporation does not guarantee its accuracy nor warrant its

fitness for any particular purpose. Such information has been reprinted with the permission of PennWell.

Sensitive Receptors: There are individuals deemed sensitive receptors due to their fragile immune systems and special sensitivity to environmental discharges. These sensitive receptors typically include the elderly, the sick, and children. While the location of all sensitive receptors cannot be determined, EDR indicates those buildings and facilities - schools, daycares, hospitals, medical centers, and nursing homes - where individuals who are sensitive receptors are likely to be located.

AHA Hospitals:

Source: American Hospital Association, Inc. Telephone: 312-280-5991

The database includes a listing of hospitals based on the American Hospital Association's annual survey of hospitals.

Medical Centers: Provider of Services Listing

Source: Centers for Medicare & Medicaid Services

Telephone: 410-786-3000

A listing of hospitals with Medicare provider number, produced by Centers of Medicare & Medicaid Services,

a federal agency within the U.S. Department of Health and Human Services.

Nursing Homes

Source: National Institutes of Health

Telephone: 301-594-6248

Information on Medicare and Medicaid certified nursing homes in the United States.

Public Schools

Source: National Center for Education Statistics

Telephone: 202-502-7300

The National Center for Education Statistics' primary database on elementary

and secondary public education in the United States. It is a comprehensive, annual, national statistical database of all public elementary and secondary schools and school districts, which contains data that are

Private Schools Source: National Center for Education Statistics Telephone: 202-502-7300 The National Center for Education Statistics' primary database on private school locations in the United States. Daycare Centers: Licensed Facilities Source: Department of Social Services Telephone: 916-657-4041

Flood Zone Data: This data, available in select counties across the country, was obtained by EDR in 2003 & 2009 from the Federal Emergency Management Agency (FEMA). Data depicts 100-year and 500-year flood zones as defined by FEMA.

NWI: National Wetlands Inventory. This data, available in select counties across the country, was obtained by EDR in 2002 and 2005 from the U.S. Fish and Wildlife Service.

Scanned Digital USGS 7.5' Topographic Map (DRG)

Source: United States Geologic Survey

A digital raster graphic (DRG) is a scanned image of a U.S. Geological Survey topographic map. The map images are made by scanning published paper maps on high-resolution scanners. The raster image is georeferenced and fit to the Universal Transverse Mercator (UTM) projection.

STREET AND ADDRESS INFORMATION

© 2010 Tele Atlas North America, Inc. All rights reserved. This material is proprietary and the subject of copyright protection and other intellectual property rights owned by or licensed to Tele Atlas North America, Inc. The use of this material is subject to the terms of a license agreement. You will be held liable for any unauthorized copying or disclosure of this material.

GEOCHECK ®- PHYSICAL SETTING SOURCE ADDENDUM

TARGET PROPERTY ADDRESS

TRANSIT ORIENTED DEVELOPMENT SITE 8TH STREET AND 1ST AVENUE FORT ORD, CA 93933

TARGET PROPERTY COORDINATES

| Latitude (North): | 36.65980 - 36° 39' 35.3'' |
|-------------------------------|---------------------------|
| Longitude (West): | 121.8157 - 121° 48' 56.5" |
| Universal Tranverse Mercator: | Zone 10 |
| UTM X (Meters): | 605846.7 |
| UTM Y (Meters): | 4057584.8 |
| Elevation: | 105 ft. above sea level |

USGS TOPOGRAPHIC MAP

| Target Property Map: | 36121-F7 MARINA, CA |
|-----------------------|---------------------|
| Most Recent Revision: | 1983 |

EDR's GeoCheck Physical Setting Source Addendum is provided to assist the environmental professional in forming an opinion about the impact of potential contaminant migration.

Assessment of the impact of contaminant migration generally has two principle investigative components:

- 1. Groundwater flow direction, and
- 2. Groundwater flow velocity.

Groundwater flow direction may be impacted by surface topography, hydrology, hydrogeology, characteristics of the soil, and nearby wells. Groundwater flow velocity is generally impacted by the nature of the geologic strata.

GROUNDWATER FLOW DIRECTION INFORMATION

Groundwater flow direction for a particular site is best determined by a qualified environmental professional using site-specific well data. If such data is not reasonably ascertainable, it may be necessary to rely on other sources of information, such as surface topographic information, hydrologic information, hydrogeologic data collected on nearby properties, and regional groundwater flow information (from deep aquifers).

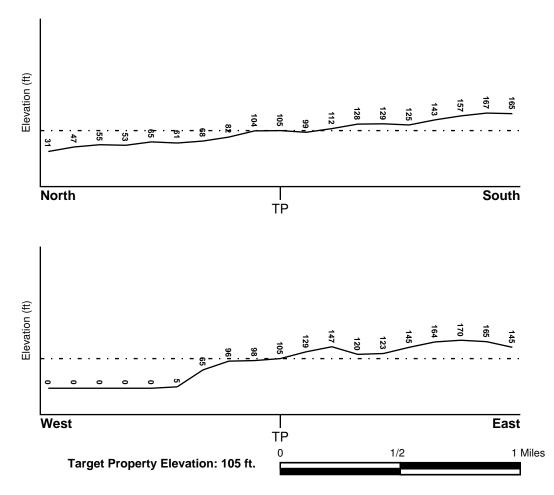
TOPOGRAPHIC INFORMATION

Surface topography may be indicative of the direction of surficial groundwater flow. This information can be used to assist the environmental professional in forming an opinion about the impact of nearby contaminated properties or, should contamination exist on the target property, what downgradient sites might be impacted.

TARGET PROPERTY TOPOGRAPHY

General Topographic Gradient: General NNW

SURROUNDING TOPOGRAPHY: ELEVATION PROFILES



Source: Topography has been determined from the USGS 7.5' Digital Elevation Model and should be evaluated on a relative (not an absolute) basis. Relative elevation information between sites of close proximity should be field verified.

HYDROLOGIC INFORMATION

Surface water can act as a hydrologic barrier to groundwater flow. Such hydrologic information can be used to assist the environmental professional in forming an opinion about the impact of nearby contaminated properties or, should contamination exist on the target property, what downgradient sites might be impacted.

Refer to the Physical Setting Source Map following this summary for hydrologic information (major waterways and bodies of water).

FEMA FLOOD ZONE

Ν

| Target Property County MONTEREY, CA | FEMA Flood <u>Electronic Data</u> YES - refer to the Overview Map and Detail Map |
|--|--|
| Flood Plain Panel at Target Property: | 06053C - FEMA DFIRM Flood data |
| Additional Panels in search area: | Not Reported |
| NATIONAL WETLAND INVENTORY | NWI Electronic |
| NWI Quad at Target Property MARINA | <u>Data Coverage</u> YES - refer to the Overview Map and Detail Map |

HYDROGEOLOGIC INFORMATION

Hydrogeologic information obtained by installation of wells on a specific site can often be an indicator of groundwater flow direction in the immediate area. Such hydrogeologic information can be used to assist the environmental professional in forming an opinion about the impact of nearby contaminated properties or, should contamination exist on the target property, what downgradient sites might be impacted.

Site-Specific Hydrogeological Data*:

| Search Radius: | U | 1.25 miles |
|----------------|---|------------|
| Status: | | Not found |

AQUIFLOW®

Search Radius: 1.000 Mile.

EDR has developed the AQUIFLOW Information System to provide data on the general direction of groundwater flow at specific points. EDR has reviewed reports submitted by environmental professionals to regulatory authorities at select sites and has extracted the date of the report, groundwater flow direction as determined hydrogeologically, and the depth to water table.

MAP ID Not Reported LOCATION FROM TP

GENERAL DIRECTION GROUNDWATER FLOW

GROUNDWATER FLOW VELOCITY INFORMATION

Groundwater flow velocity information for a particular site is best determined by a qualified environmental professional using site specific geologic and soil strata data. If such data are not reasonably ascertainable, it may be necessary to rely on other sources of information, including geologic age identification, rock stratigraphic unit and soil characteristics data collected on nearby properties and regional soil information. In general, contaminant plumes move more quickly through sandy-gravelly types of soils than silty-clayey types of soils.

GEOLOGIC INFORMATION IN GENERAL AREA OF TARGET PROPERTY

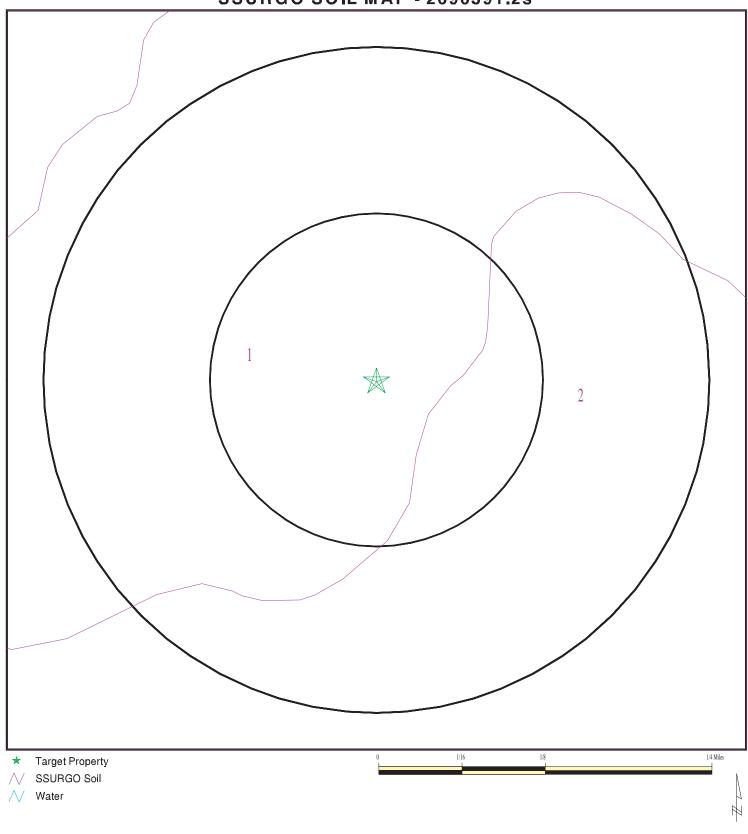
Geologic information can be used by the environmental professional in forming an opinion about the relative speed at which contaminant migration may be occurring.

ROCK STRATIGRAPHIC UNIT

GEOLOGIC AGE IDENTIFICATION

| Era: | Cenozoic Category: Stratifed Sequence |
|---------|---|
| System: | Quaternary |
| Series: | Quaternary |
| Code: | Q (decoded above as Era, System & Series) |

Geologic Age and Rock Stratigraphic Unit Source: P.G. Schruben, R.E. Arndt and W.J. Bawiec, Geology of the Conterminous U.S. at 1:2,500,000 Scale - a digital representation of the 1974 P.B. King and H.M. Beikman Map, USGS Digital Data Series DDS - 11 (1994).



| | | Transit Oriented Development Site | CLIENT: | Kleinfe |
|---|-----------|-----------------------------------|------------|--------------|
| | ADDRESS: | | CONTACT: | |
| | | Fort Ord CA 93933 | INQUIRY #: | 269639 |
| | LAT/LONG: | 36.6598 / 121.8157 | DATE: | Februa |
| 1 | | | Copyright | t © 2010 EDR |

T: Kleinfelder, Inc. ACT: Jim Woodard RY #: 2696391.2s February 09, 2010 3:31 pm Copyright © 2010 EDR, Inc. © 2010 Tele Atlas Rel. 07/2007.

DOMINANT SOIL COMPOSITION IN GENERAL AREA OF TARGET PROPERTY

The U.S. Department of Agriculture's (USDA) Soil Conservation Service (SCS) leads the National Cooperative Soil Survey (NCSS) and is responsible for collecting, storing, maintaining and distributing soil survey information for privately owned lands in the United States. A soil map in a soil survey is a representation of soil patterns in a landscape. The following information is based on Soil Conservation Service SSURGO data.

| Soil Map ID: 1 | |
|---------------------------------------|---|
| Soil Component Name: | Baywood |
| Soil Surface Texture: | sand |
| Hydrologic Group: | Class A - High infiltration rates. Soils are deep, well drained to excessively drained sands and gravels. |
| Soil Drainage Class: | Somewhat excessively drained |
| Hydric Status: Not hydric | |
| Corrosion Potential - Uncoated Steel: | High |
| Depth to Bedrock Min: | > 0 inches |
| Depth to Watertable Min: | > 0 inches |

| Soil Layer Information | | | | | | | |
|------------------------|----------|-----------|--------------------|----------------|---|---------------------|-----------------------|
| | Boundary | | | Classification | | Saturated hydraulic | |
| Layer | Upper | Lower | Soil Texture Class | AASHTO Group | Unified Soil | | Soil Reaction (pH) |
| 1 | 0 inches | 59 inches | sand | Not reported | COARSE-GRAINED SOILS, Sands, Sands with fines, Silty Sand. | Max: 141 Min: 42 | Max: 7.8 Min: 5.1 |

| Soil Map ID: 2 | |
|-----------------------|---|
| Soil Component Name: | Oceano |
| Soil Surface Texture: | loamy sand |
| Hydrologic Group: | Class A - High infiltration rates. Soils are deep, well drained to excessively drained sands and gravels. |
| Soil Drainage Class: | Excessively drained |

Hydric Status: Not hydric

Corrosion Potential - Uncoated Steel: Moderate

Depth to Bedrock Min: > 0 inches

Depth to Watertable Min: > 0 inches

| | Soil Layer Information | | | | | | | |
|-------|-------------------------|-----------|--------------------|--------------|---|---------------------|-----------------------|--|
| | Boundary Classification | | | | Saturated hydraulic | | | |
| Layer | Upper | Lower | Soil Texture Class | AASHTO Group | Unified Soil | | Soil Reaction (pH) | |
| 1 | 0 inches | 79 inches | loamy sand | Not reported | COARSE-GRAINED SOILS, Sands, Sands with fines, Silty Sand. | Max: 141 Min: 42 | Max: 6.5 Min: 5.1 | |

LOCAL / REGIONAL WATER AGENCY RECORDS

EDR Local/Regional Water Agency records provide water well information to assist the environmental professional in assessing sources that may impact ground water flow direction, and in forming an opinion about the impact of contaminant migration on nearby drinking water wells.

WELL SEARCH DISTANCE INFORMATION

| DATABASE | SEARCH DISTANCE (miles) |
|------------------|---------------------------|
| Federal USGS | 1.000 |
| Federal FRDS PWS | Nearest PWS within 1 mile |
| State Database | 1.000 |

FEDERAL USGS WELL INFORMATION

| | | LOCATION |
|----------------|---------|----------|
| MAP ID | WELL ID | FROM TP |
| No Wells Found | | |

FEDERAL FRDS PUBLIC WATER SUPPLY SYSTEM INFORMATION

| MAP ID | WELL ID | LOCATION FROM TP |
|---------------------|---------|---------------------|
| No PWS System Found | | |

Note: PWS System location is not always the same as well location.

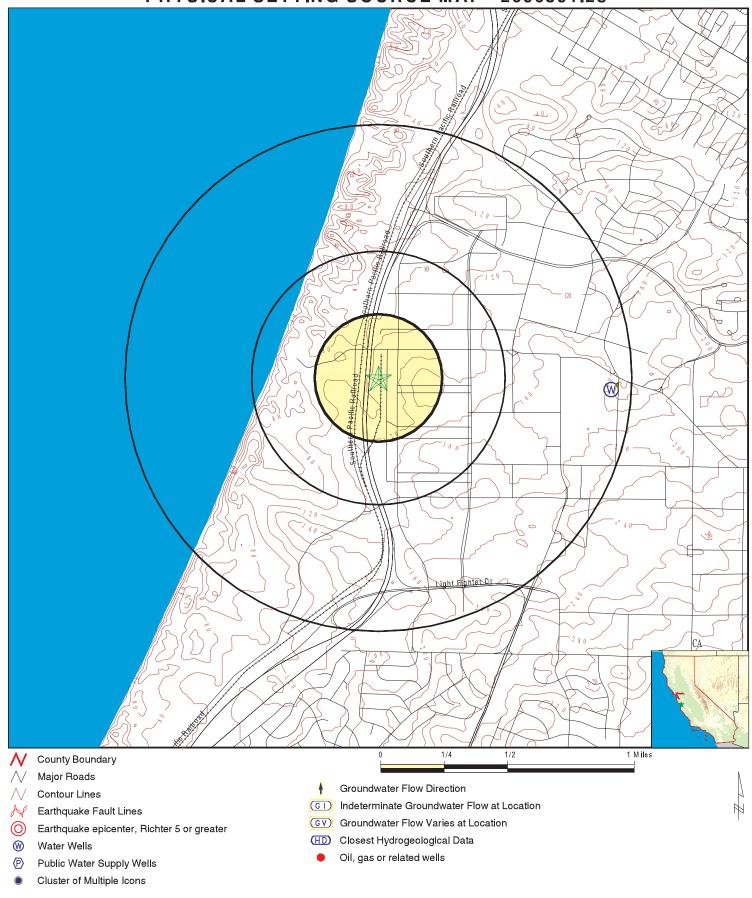
STATE DATABASE WELL INFORMATION

MAP ID

WELL ID

LOCATION FROM TP 1/2 - 1 Mile East

PHYSICAL SETTING SOURCE MAP - 2696391.2s



| ADDRESS: | INQUIRY #: | Kleinfelder, Inc. Jim Woodard 2696391.2s February 09, 2010 3:31 pm |
|----------|------------|---|
| | Convrigh | t © 2010 EDR. Inc. © 2010 Tele Atlas Rel. 07/2007. |

GEOCHECK®- PHYSICAL SETTING SOURCE MAP FINDINGS

| Map ID Direction Distance Elevation | | | Database | EDR ID Number |
|--|-----------------------------|---------------|-------------------------|---------------|
| 1 East 1/2 - 1 Mile Higher | | | CA WELLS | 11463 |
| Water System Information | on: | | | |
| Prime Station Code: | 13S/03E-17Q05 M | User ID: | 27C | |
| FRDS Number: | 2700649001 | County: | Monterey | |
| District Number: | 57 | Station Type: | WELL/AMBNT/MUN/INTAK | E |
| Water Type: | Well/Groundwater | Well Status: | Active Raw | |
| Source Lat/Long: | 363933.5 1214753.4 | Precision: | 1,000 Feet (10 Seconds) | |
| Source Name: | WELL 01 | | | |
| System Number: | 2700649 | | | |
| System Name: | ESSICK ROAD WATER SYSTEM #1 | | | |
| Organization That Oper | rates System: | | | |
| | Not Reported | | | |
| Pop Served: | Unknown, Small System | Connections: | Unknown, Small System | |
| Area Served: | Not Reported | | | |
| Sample Collected: | 07/27/2004 | Findings: | 38 MG/L | |
| Chemical: | NITRATE (AS NO3) | | | |

GEOCHECK® - PHYSICAL SETTING SOURCE MAP FINDINGS RADON

AREA RADON INFORMATION

State Database: CA Radon

Radon Test Results

| Zip | Total Sites | > 4 Pci/L | Pct. > 4 Pci/L |
|-------|-------------|-----------|----------------|
| | | | |
| 93933 | 3 | 0 | 0.00 |

Federal EPA Radon Zone for MONTEREY County: 2

Note: Zone 1 indoor average level > 4 pCi/L. : Zone 2 indoor average level >= 2 pCi/L and <= 4 pCi/L. : Zone 3 indoor average level < 2 pCi/L.

Federal Area Radon Information for MONTEREY COUNTY, CA

Number of sites tested: 16

| Area | Average Activity | % <4 pCi/L | % 4-20 pCi/L | % >20 pCi/L |
|-------------------------|------------------|--------------|--------------|--------------|
| Living Area - 1st Floor | 0.788 pCi/L | 94% | 6% | 0% |
| Living Area - 2nd Floor | Not Reported | Not Reported | Not Reported | Not Reported |
| Basement | 2.133 pCi/L | 67% | 33% | 0% |

PHYSICAL SETTING SOURCE RECORDS SEARCHED

TOPOGRAPHIC INFORMATION

USGS 7.5' Digital Elevation Model (DEM)

Source: United States Geologic Survey

EDR acquired the USGS 7.5' Digital Elevation Model in 2002 and updated it in 2006. The 7.5 minute DEM corresponds to the USGS 1:24,000- and 1:25,000-scale topographic quadrangle maps. The DEM provides elevation data with consistent elevation units and projection.

Scanned Digital USGS 7.5' Topographic Map (DRG)

Source: United States Geologic Survey

A digital raster graphic (DRG) is a scanned image of a U.S. Geological Survey topographic map. The map images are made by scanning published paper maps on high-resolution scanners. The raster image is georeferenced and fit to the Universal Transverse Mercator (UTM) projection.

HYDROLOGIC INFORMATION

Flood Zone Data: This data, available in select counties across the country, was obtained by EDR in 2003 & 2009 from the Federal Emergency Management Agency (FEMA). Data depicts 100-year and 500-year flood zones as defined by FEMA.

NWI: National Wetlands Inventory. This data, available in select counties across the country, was obtained by EDR in 2002 and 2005 from the U.S. Fish and Wildlife Service.

HYDROGEOLOGIC INFORMATION

AQUIFLOW^R Information System

Source: EDR proprietary database of groundwater flow information

EDR has developed the AQUIFLOW Information System (AIS) to provide data on the general direction of groundwater flow at specific points. EDR has reviewed reports submitted to regulatory authorities at select sites and has extracted the date of the report, hydrogeologically determined groundwater flow direction and depth to water table information.

GEOLOGIC INFORMATION

Geologic Age and Rock Stratigraphic Unit

Source: P.G. Schruben, R.E. Arndt and W.J. Bawiec, Geology of the Conterminous U.S. at 1:2,500,000 Scale - A digital representation of the 1974 P.B. King and H.M. Beikman Map, USGS Digital Data Series DDS - 11 (1994).

STATSGO: State Soil Geographic Database

Source: Department of Agriculture, Natural Resources Conservation Services

The U.S. Department of Agriculture's (USDA) Natural Resources Conservation Service (NRCS) leads the national Conservation Soil Survey (NCSS) and is responsible for collecting, storing, maintaining and distributing soil survey information for privately owned lands in the United States. A soil map in a soil survey is a representation of soil patterns in a landscape. Soil maps for STATSGO are compiled by generalizing more detailed (SSURGO) soil survey maps.

SSURGO: Soil Survey Geographic Database

Source: Department of Agriculture, Natural Resources Conservation Services (NRCS) Telephone: 800-672-5559

SSURGO is the most detailed level of mapping done by the Natural Resources Conservation Services, mapping scales generally range from 1:12,000 to 1:63,360. Field mapping methods using national standards are used to construct the soil maps in the Soil Survey Geographic (SSURGO) database. SSURGO digitizing duplicates the original soil survey maps. This level of mapping is designed for use by landowners, townships and county natural resource planning and management.

PHYSICAL SETTING SOURCE RECORDS SEARCHED

LOCAL / REGIONAL WATER AGENCY RECORDS

FEDERAL WATER WELLS

PWS: Public Water Systems

Source: EPA/Office of Drinking Water

Telephone: 202-564-3750

Public Water System data from the Federal Reporting Data System. A PWS is any water system which provides water to at least 25 people for at least 60 days annually. PWSs provide water from wells, rivers and other sources.

PWS ENF: Public Water Systems Violation and Enforcement Data

Source: EPA/Office of Drinking Water

Telephone: 202-564-3750

Violation and Enforcement data for Public Water Systems from the Safe Drinking Water Information System (SDWIS) after August 1995. Prior to August 1995, the data came from the Federal Reporting Data System (FRDS).

USGS Water Wells: USGS National Water Inventory System (NWIS) This database contains descriptive information on sites where the USGS collects or has collected data on surface water and/or groundwater. The groundwater data includes information on wells, springs, and other sources of groundwater.

STATE RECORDS

Water Well Database Source: Department of Water Resources Telephone: 916-651-9648

California Drinking Water Quality Database Source: Department of Health Services

Telephone: 916-324-2319

The database includes all drinking water compliance and special studies monitoring for the state of California since 1984. It consists of over 3,200,000 individual analyses along with well and water system information.

OTHER STATE DATABASE INFORMATION

California Oil and Gas Well Locations Source: Department of Conservation Telephone: 916-323-1779 Oil and Gas well locations in the state.

RADON

State Database: CA Radon Source: Department of Health Services Telephone: 916-324-2208 Radon Database for California

Area Radon Information

Source: USGS Telephone: 703-356-4020 The National Radon Database has been developed by the U.S. Environmental Protection Agency (USEPA) and is a compilation of the EPA/State Residential Radon Survey and the National Residential Radon Survey. The study covers the years 1986 - 1992. Where necessary data has been supplemented by information collected at private sources such as universities and research institutions.

EPA Radon Zones Source: EPA Telephone: 703-356-4020 Sections 307 & 309 of IRAA directed EPA to list and identify areas of U.S. with the potential for elevated indoor radon levels.

PHYSICAL SETTING SOURCE RECORDS SEARCHED

OTHER

Airport Landing Facilities: Private and public use landing facilities Source: Federal Aviation Administration, 800-457-6656

Epicenters: World earthquake epicenters, Richter 5 or greater Source: Department of Commerce, National Oceanic and Atmospheric Administration

California Earthquake Fault Lines: The fault lines displayed on EDR's Topographic map are digitized quaternary fault lines, prepared in 1975 by the United State Geological Survey. Additional information (also from 1975) regarding activity at specific fault lines comes from California's Preliminary Fault Activity Map prepared by the California Division of Mines and Geology.

STREET AND ADDRESS INFORMATION

© 2010 Tele Atlas North America, Inc. All rights reserved. This material is proprietary and the subject of copyright protection and other intellectual property rights owned by or licensed to Tele Atlas North America, Inc. The use of this material is subject to the terms of a license agreement. You will be held liable for any unauthorized copying or disclosure of this material.