APPENDIX A:

Professional Qualifications

JEANETTE A. McKENNA

Owner and Principal Investigator McKenna et al., Whittier CA

Ms. McKenna specializes in the discipline of Cultural Resource Management: prehistoric archaeology, historic archaeology, historic architecture, and history. She holds a Master's Degree in Anthropology/Archaeology and was recently awarded an Honorary Doctorate of Letters (HonDL) by the International Biographical Centre of Cambridge, England. She is a past member of the Board of Directors for the Society of Professional Archaeologists (SOPA 1993-97) and was certified by the Society to conduct both prehistoric and historic archaeological studies. Ms. McKenna is also recognized by the California Office of Historic Preservation as qualified to complete historic architectural studies. Ms. McKenna was on the Board of Directors for SOPA when the Society established the Registry of Professional Archaeologists (RPA) and has been a Registered Professional Archaeologist since 1998. Ms. McKenna has over 39 years of professional experience as an archaeologist/cultural resource manager and has participated on over 1700 projects of various sizes and complexities. The majority of her work has been conducted as a Field Director, Project Manager, and/or Principal Investigator throughout California and the Greater Southwest.

TECHNICAL CAPABILITIES

- Vast experience in the greater Southwest, Great Basin, and Southern California regions. Familiar with the full range of cultural resource investigations and has completed projects within the public and private sectors, including environmental management firms, planning and engineering firms, and State and federal agencies.
- Active in the discipline of Cultural Resource Management since 1976; over 39 years of professional experience in Southern California, Arizona, and Nevada.
- Particular interest in the desert regions of California and Arizona, with specializations in the Protohistoric and Historic Contact Periods.
- Considerable experience in dealing with prehistoric cultural remains and working directly with Native American groups in archaeological training programs (Arizona State University; the Southern California Indian Center, Garden Grove).

EDUCATION AND AFFILIATIONS

B.A., Anthropology, 1977, CSU Fullerton M.A., Anthropology, 1982, CSU Fullerton HonDL, 2015, Int. Biog. Centre, Cambridge Lambda Alpha Lambda Honors Society Post Graduate Studies, Arizona St. Univ., 1982-85 Post Graduate Studies, UC Riverside, 1991-92 Certification Program: CEQA, Land Use and Environmental Planning, UC Riverside, 1997-98 Society of Professional Archaeologists (SOPA) Certification: Field/ Prehistoric Archaeology and Historical Archaeology (1984 to Present) Registry of Professional Archaeologists (RPA) Board of Directors, Society of Professional Archaeologists 1993-1997 (American Society of Conservation Archaeologists Representative) BLM California Permit (renewable) BLM Arizona State Permit (renewable) Riverside County Registration No. 161 Arizona State Antiquities Permit (renewable) Curation, San Bernardino Co. Museum Curation, Arizona State University

SELECTED PROJECT EXPERIENCE

- Historic Architectural Studies for Renovation and Restoration, the Greek Theatre, Los Angeles CA
- Evaluation of Cultural Resources: Burbank and West Hollywood Redevelopment Project Areas, Los Angeles County, CA
- Historic Property Survey for the City of Whittier, Los Angeles County, CA
- Archaeological Investigations and Resource Evaluations for the Proposed Cajon Pipeline, San Bernardino and Los Angeles Counties, CA
- Archaeological Class I Investigations, Proposed Mojave Pipeline, San Bernardino County, CA
- Cultural Resources Investigations (Phases I, II, III, and Mitigation Monitoring) for the RIX/SARI Projects, Santa Ana Watershed Project Authority (SAWPA), San Bernardino and Riverside Counties, CA
- Phase I, II, and III Archaeological Investigations for the County Sanitation Districts of Los Angeles County, Puente Hills Landfill Solid Waste Management Facility Expansion Project, Whittier, CA
- Archaeological Mitigation Program, Phoenix Indian School Track Site Project. Arizona State University Office of Cultural Resource Management and the Bureau of Indian Affairs, Phoenix, AZ
- Archaeological and Testing Program for the Hidden Valley Golf Course and Van Buren Golf Course Properties, Riverside County, CA
- Cultural Resources Overview Studies for the Annexation of Unincorporated County Lands to the City of Ontario, CA
- Historic Property Survey Reports: Warner Bros. Main Lot Ranch Lot Properties, Burbank, CA
- Historic Archaeological Investigations for L.A. County Sheriff's Facility, Lancaster, CA.

APPENDIX B:

Archaeological Records Search

South Central Coastal Information Center

Orange, Los Angeles, Ventura and San Bernardino Counties

California Historical Resources Inventory System

California State University, Fullerton,

Department of Anthropology, MH-426

800 North State College, Fullerton, CA 92834

Telephone 657.278.5395

April 3, 2020 SCCIC JOB #21191

Jeanette A. McKenna McKenna et al.

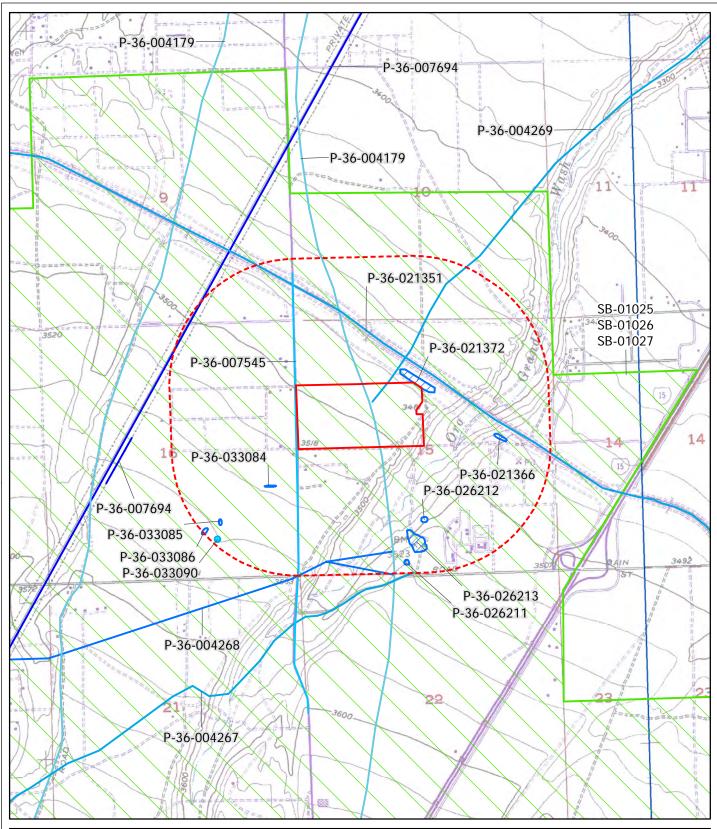
RE: McKenna et al. Job No. 2070

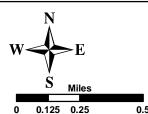
These records search results are provided to you under emergency conditions due to the Covid-19 Virus. You were provided with instructions for requesting a records search under our emergency protocols for San Bernardino County. The data request form you submitted for the above referenced job may or may not have been in compliance with our instructions. When your request was in conflict with our instructions, we may have defaulted to our emergency protocols and provided you with what was available. See the next page if there were any notes that we needed to convey to you.

We can only provide you information that is already in digital format; therefore, your record search may or may not be complete. Some records are only available in paper formats and so may not be available here. This also means that there may be data missing from the database bibliographies; locations of resource and report boundaries may be missing or mis-mapped on our digital maps; and that no pdf of a resource or report is available or may be incomplete.

As for the mapped data, bibliographic databases, and pdfs of records and reports; not all the data in our digital archive for San Bernardino County was processed by SCCIC, therefore, we cannot vouch for its accuracy. Accuracy checking and back-filling of missing information is an on-going process under normal working conditions and cannot be conducted under the emergency protocols.

Sincerely,
Stacy St. James
South Central Coastal Information Center
sccic@fullerton.edu Phone 657.278.5395





Resources within the project area: P-36-004179, P-36-004269

14 additional resources within a 1/2-mile radius Reports within the project area: SB-01025, SB-01026, SB-01027

Baldy Mesa, CA PR: 1988 USGS 7.5' 1:24,000 INV #21191 Apr 2020

South Central Coastal Information Center

Report List

Report No.	Other IDs	Year	Author(s)	Title	Affiliation	Resources
SB-00191	NADB-R - 1060191; Voided - 73-12.2A	1973	SMITH, GERALD A.	ARCHAEOLOGICAL, HISTORICAL AND PALEONTOLOGICAL SITE SURVEY FOR COUNTY SERVICE AREA NO. 70 IMPROVEMENT ZONE "J", ASSESSMENT OF IMPACT AND RECOMMENDATIONS	SAN BERNARDINO COUNTY MUSEUM ASSOCIATION	36-002208
SB-01025	NADB-R - 1061025; Paleo - ; Voided - 80-9.13A	1973	HARRIS, RUTH	ARCHAEOLOGICAL, HISTORICAL, AND PALEONTOLOGICAL SITE SURVEY FOR COUNTY SERVICE AREA NO. 70 IMPROVEMENT ZONE "J", ASSESSMENTS OF IMPACT AND RECOMMENDATIONS	SAN BERNARDINO COUNTY MUSEUM ASSOCIATION	36-002208
SB-01026	NADB-R - 1061026; Paleo - ; Voided - 80-9.13B	1974	HARRIS, RUTH	ARCHAEOLOGICAL, HISTORICAL AND PALEONTOLOGICAL SITE SURVEY FOR COUNTY SERVICE AREA NO. 70, IMPROVEMENT ZONE "J", ASSESSMENTS OF IMPACT AND RECOMMENDATIONS	SAN BERNARDINO COUNTY MUSEUM ASSOCIATION	36-002208
SB-01027	NADB-R - 1061027; Voided - 80-9.13C	1980	REYNOLDS, ROBERT E.	CULTURAL RESOURCES ASSESSMENT: BALDY MESA WATER LINES, COUNTY SERVICE AREA 70, IMPROVEMENT ZONE J, SAN BERNARDINO COUNTY, CALIFORNIA	SAN BERNARDINO COUNTY MUSEUM ASSOCIATION	36-001081, 36-003698, 36-004179, 36-004203, 36-004251, 36-004252, 36-004253, 36-004254, 36-004255, 36-004259, 36-004260, 36-004262, 36-004265, 36-004265, 36-004268, 36-004268, 36-004268, 36-004268, 36-004271, 36-004278, 36-004277, 36-004277, 36-004277, 36-004277, 36-004277, 36-004277, 36-004277, 36-004277, 36-004277, 36-004277, 36-004277, 36-004277, 36-004277, 36-004277, 36-004277, 36-004278, 36-004277, 36-004278, 36-004277, 36-004278, 36-004277, 36-004278,
SB-02476	NADB-R - 1062476; Voided - 91-11.6	1991	MCKENNA, JEANETTE A.	A PHASE I LINEAR SURVEY: CULTURAL RESOURCES INVESTIGATIONS FOR THE HESPERIA IMPROVEMENT DISTRICT, HESPERIA, SAN BERNARDINO COUNTY, CALIFORNIA	MCKENNA ET AL.	
SB-02507	NADB-R - 1062507; Voided - 92-2.8	1992	SUNDBERG, FREDERICK A. and NANCY WHITNEY- DESAUTELS	ARCHAEOLOGICAL AND PALEONTOLOGICAL SURVEY FOR A THREE MILE SEGMENT OF PHELAN ROAD, SAN BERNARDINO COUNTY, CALIFORNIA	SCIENTIFIC RESOURCE SURVEY	
SB-03110	NADB-R - 1063110	1996	BROCK, JAMES and CHRISTINE L. D'IORIO	HISTORIC PROPERTY SURVEY AND HISTORIC ARCHITECTURAL EVALUATION REPORT FOR THE WIDENING OF PHELAN ROAD FROM BALDY MESA ROAD TO STATE HWY 395, SAN BERNARDINO COUNTY, CA. 68PP	ARCHAEOLOGICAL ADVISORY GROUP	36-004252, 36-004268, 36-004271, 36- 004272, 36-007694, 36-007755, 36- 007756, 36-008077, 36-008078, 36- 008082

SBAIC 4/3/2020 5:16:03 PM Page 1 of 2

Report List

Report No.	Other IDs	Year	Author(s)	Title	Affiliation	Resources
SB-04281	NADB-R - 1064281	2004	CERRETO, RICHARD, CHRISTY MALAN, and KATHERINE WARD	CULTURAL RESOURCES ASSESSMENT FOR APN: 3064-481-12, CITY OF HESPERIA, SAN BERNARDINO COUNTY, CA. 16PP	ANALYTIC ARCHAEOLOGY	
SB-04290	NADB-R - 1064290	1997	HAMMOND, STEPHEN and DAVID BRICKER	THE REALIGBMENT OF US HIGHWAY 395 & MAIN ST IN THE CITY OF HESPERIA, SAN BERNARDINO COUNTY, CA. 26PP	CALTRANS	36-004179, 36-004267, 36-004268, 36- 007545, 36-007755, 36-007756, 36- 008077, 36-008082
SB-04796	NADB-R - 1064796	2005	BRUNZELL, DAVID	CULTURAL RESOURCE ASSESSMENT VISTA DEL VALLE CITY OF VICTORVILLE SAN BERNADINO COUNTY, CALIFORNIA		
SB-06333	NADB-R - 1066333	2005	HORNE, MELINDA C.	CULTURAL RESOURCES SURVEY FOR THE MOJAVE WATER AGENCY WATER BANKING PROJECT		36-000176
SB-06602	NADB-R - 1066602; OHP OTIS Report Nbr - FCC090824Q	2009	2009 Wlodarski, Robert J.	Cultural Resources Record Search and Archaeological Survey Results for the proposed Royal Street Communications, California, LLC, Site LAee28A (Vacant Lot TMO-Pine Colo) located at 9980 Lassen Street, Hesperia, San Bernardino County, California 92345.	HEART	
SB-06652	NADB-R - 1066652	2010	ESA	PRELIMINARY ARCHAEOLOGICAL SURVEY REPORT FOR 98 LINEAR MILES OF THE EAST BRANCH EXTENSION OF THE CALIFORNIA AQUEDUCT FOR THE DWR EAST BRNACH ENLARGEMENT PROJECT LOS ANGELES AND SAN BERNARDINO COUNTIES (CA)		36-002910, 36-021351, 36-021352, 36-021353, 36-021354, 36-021355, 36-021360, 36-021361, 36-021372, 36-021372, 36-021372, 36-021372
SB-07156	NADB-R - 1067156	2011	Tang, Bai "Tom", Daniel Ballester, and Nina Gallardo	Historical/Archaeological Resources Survey Report: Water Supply System Improvements Projects, Fiscal Years 2010/2011 – 2014/2015, Victorville Water District, San Bernardino County, California.	CRM TECH	36-000968, 36-002910, 36-006793, 36- 007545, 36-007694, 36-009360, 36- 010316, 36-012658
SB-07493	NADB-R - 1067493	2013	Dahdul, Miriam, Daniel Ballester, John D. Goodman II, and Nina Gallardo	Historical/Archaeological Resources Survey Report: Westside Terraces Project, Assessor's Parcel No's 3064-441-01 to -03, City of Hesperia, San Bernardino County, California.		
SB-07971		2007	McDougall, Dennis	Cultural Resources Survey of Approximately 522.7 Acres Within the Oro Grande Wash North - Recharge Basins Project Area for the Mojave Water Agency Water Banking Project	Applied Earthworks	36-004179, 36-004269, 36-007545, 36- 007694, 36-010316, 36-060831

SBAIC 4/3/2020 5:16:04 PM Page 2 of 2

All mapped resources within the project radius have been previously verified by SCCIC staff.

Resource List

Primary No.	Trinomial	Other IDs	Туре	Age	Attribute codes	Recorded by	Reports
P-36-004179	CA-SBR-004179H	Other - Canal Lane Historic Road; Resource Name - Lanes Crossing Toll Road; Resource Name - SBCM-4579	Other	Historic	АН07	1980 (R. Reynolds); 1980 (R. Reynolds); 2007 (Ballester, CRM TECh); 2007 (Ballester, CRM TECH); 2009 (ESA); 2010 (Molly Valask)	SB-00986, SB- 01027, SB-01734, SB-02732, SB- 04290, SB-05698, SB-07081, SB- 07495, SB-07971
P-36-004267	CA-SBR-004267H	Resource Name - Oro Grande Wash - Oak Hill Cutoff; Other - SBCM-4657	Site	Historic	АН07	1980 (R.Reynolds, SBCM); 1993 (Kenneth Becker, RMW Paleo Associates); 2007 (Daniel Ballester, CRM Tech); 2007 (M. Linder, Applied Earthworks)	SB-01027, SB- 03020, SB-04290, SB-05698
P-36-004268	CA-SBR-004268H	Resource Name - Oro Grande Wash - White Road Cutoff; Other - SBCM-4658	Site	Historic	АН07	1980 (R.Reynolds, SBCM); 1993 (Kenneth Becker, RMW); 1993 (Jeanette Mckenna, McKenna et al.); 1995 (J. Brock, Archaeo. Advisory Group); 2007 (Daniel Ballester, CRM TECH)	SB-01027, SB- 01734, SB-02795, SB-02796, SB- 03020, SB-03110, SB-04290, SB-05698
P-36-004269	CA-SBR-004269H	Resource Name - Oro Grande Wash Road; Resource Name - SBCM-4659	Other	Historic	АН07	1980 (R.Reynolds); 1993 (RMW Paleo); 2007 (CRM Tech); 2009 (ESA)	SB-01027, SB- 03020, SB-04186, SB-05553, SB- 06957, SB-07495, SB-07971
P-36-007545	CA-SBR-007545H	Other - State Route 395/PM 29.3-PM 30, Adelanto; Resource Name - U.S. Highway 395; Other - GD-36-4; Other - Hwy 395	Structure	Historic	AH07; AH16; HP37	8 Moore); 1993 (T Wahoff, L Peterson, Dames & Moore); 1996 (David Bricker, Caltrans District 8); 1997 (David Bricker, Caltrans District 8); 2000 (Dr J Underwood, S Rose, KEA Environmental); 2007 (Daniel Ballester, CRM Tech); 2007 (Laniel Ballester, CRM Tech); 2010 (Katherine Anderson, ESA); 2010 (S. Jow, AECOM); 2010 (S. Jow, AECOM); 2011 (Linda Honey, Great Basin Sage, Inc); 2013 (Linda Honey, Great Basin Sage, Inc); 2014 (J Hall, C Morgan, LSA)	SB-03070, SB-03112, SB-04290, SB-05116, SB-05698, SB-06224, SB-06860, SB-07081, SB-07381, SB-07381, SB-07895, SB-07895, SB-07894, SB-07971, SB-08031, SB-08030

SBAIC 4/3/2020 5:16:20 PM Page 1 of 3

Resource List

1937 1938 (D. Powers, Dames & Moore);	Primary No. P-36-007694	Trinomial CA-SBR-007694H	Other IDs Resource Name - I ADWP Boulder	Type Age Structure Site Historic	Age Historic	Attribute codes AH04: AH07: HP11:	Recorded by 1986 (John F Filiott FCOS):	Reports
1997 (Neal Neuenschwander, Peak & Associates, Inc); 2000 (Stephen Van Wormer, KEA Environmental); 2001 (Jeffrey Wedding, Harry Reid Center for Environmental); 2004 (S. Hogan-Conrad, Earth Tech Inc); 2007 (Daneil Ballester, CRM Tech); 2017 (W. Jones, ECORP); 2017 (W. Jones, ECORP); 2012 (Steph Velasquez); 2012 (Steph Velasquez); 2013 (G. Granger, Chambers Group, Inc); 2013 (G. Granger, Chambers Group, Inc); 2013 (C. Higgins, Far Western); 2014 (M. Vader, ESA); 2015 (M. Vader, ESA); 2016 (M. Vader, ESA); 2017 (Dicken Ersen); 2016 (M. Vader, ESA); 2016 (M. Vader, ESA); 2017 (Dicken Ersen); 2016 (M. Vader, ESA); 2017 (Dicken Ersen); 2016 (M. Vader, ESA); 2016 (M. Vader, ESA); 2017 (Dicken Ersen); 2016 (M. Vader, ESA); 2017 (M. Vader, ESA); 2018 (M. Vader, ESA); 2019 (M. Vader, ESA); 2019 (M. Vader, ESA); 2010 (M. Vader, ESA); 2011 (M. Vader, ESA); 2011 (M. Vader, ESA); 2012 (M. Vader, ESA); 2013 (M. Vader, ESA); 2014 (M. Vader, ESA); 2015 (M. Vader, ESA); 2016 (M. Vader, ESA); 2017 (M. Vader, ESA); 2018 (M. Vader, ESA); 2019 (M. Vader, ESA); 2019 (M. Vader, ESA); 2010 (M. Vader, ESA); 2011 (M. Vader, ESA); 2011 (M. Vader, ESA); 2012 (M. Vader, ESA); 2013 (M. Vader, ESA); 2014 (M. Vader, ESA); 2015 (M. Vader, ESA); 2016 (M. Vader, ESA); 2017 (M. Vader, ESA); 2018 (M. Vader, ESA); 2019 (M. Vader, ESA); 2010 (M.		CA-SBR-00/094H	se Name - LADW P boulder ission Lines; Lytle Canyon Transmission	Structure, Sit		Anot; Anot; nP II; HP37	1980 (John F. Elliott, ECCS); 1993 (D. Powers, Dames & Moore); 1995 (J. Brock, Archaeo Advisory Group);	SB-01300, SB- 03011, SB-03071, SB-03110, SB- 03530, SB-03537,
Environmental); 2001 (Jeffrey Wedding, Harry Reid Center for Environmental Studies); 2004 (S. Hogan-Conrad, Earth Tech Inc); 2006 (K. Crawford); 2007 (Daniel Ballester, CRM Tech); 2007 (Daniel Ballester, CRM Tech); 2007 (Daniel Ballester, CRM Tech); 2017 (S. Kremfau, SR); 2011 (W. Jones, ECORP); 2012 (Steph Velasquez); 2012 (Steph Velasquez); 2012 (Candace Ehringer, ESA); 2013 (G. Granger, Chambers Group, Inc); 2013 (G. Granger, Chambers Group, Inc); 2013 (G. Higgins, Far Western); 2013 (C. Higgins, Far Western); 2014 (M. Vader, ESA); 2015 (M. Vader, ESA); 2016 (M. Vader, ESA); 2017 (Dicken Everson, Califrans);			Boulder Transmission d 3 segment;				1997 (Neal Neuenschwander, Peak & Associates, Inc);	SB-04427, SB- 04861, SB-04973, SB 05325, SB
Center for Environmental Studies): 2004 (S. Hogan-Conrad, Earth Tech Inc); 2006 (K. Crawford); 2007 (Daneil Ballester, CRM Tech); 2007 (Daneil Ballester, CRM Tech); 2008 (Jeremy Hollins, URS); 2011 (S. Kremkau, SRI); 2011 (W. Jones, ECORP); 2011 (W. Jones, ECORP); 2012 (Steph Velasquez); 2012 (Steph Velasquez); 2013 (G. Grandece Ehringer, ESA); 2013 (G. Grandece Ehringer, ESA); 2013 (G. Grandece Ehringer, ESA); 2013 (G. Grandere, Chambers Group, Inc); 2013 (G. Higgins, Far Western); 2014 (Experimental Steph Velasquez); 2015 (M. Vader, ESA); 2016 (M. Vader, ESA); 2017 (Dicken Everson, Caltrans); 2017 (Dicken Everson, Caltrans); 2017 (Dicken Everson, Caltrans); 2017 (M. Vader, ESA); 2017 (M. Vader			Other - SKI-4006, Other - LSA's Site #8; Other - Cincular FS-130-01 / DWP				2000 (Stephen van Womet, NEA Environmental); 2001 (Jeffrey Wedding Harry Reid	SB-05353, SB- 05354, SB-05357, SB-05466, SB-
Inc); 2006 (K. Crawford); 2007 (Daniel Ballester, CRM Tech); 2007 (Daniel Ballester, CRM Tech); 2007 (Daniel Ballester, CRM Tech); 2008 (Jeremy Hollins, URS); 2011 (S. Kremkau, SR); 2011 (W. Jones, ECORP); 2011 (Wichael Dice, MBA); 2012 (Steph Velasquez); 2012 (Steph Velasquez); 2012 (Steph Velasquez); 2013 (G. Granger, Chambers Group, Inc); 2013 (G. Higgins, Far Western); 2013 (C. Higgins, Far Western); 2014 (M. Vader, ESA); 2015 (M. Vader, ESA); 2016 (M. Vader, ESA); 2017 (M. Vader, ESA); 2016 (M. Vader, ESA); 2017 (M. Vader, ESA); 2017 (M. Vader, ESA); 2016 (M. Vader, ESA); 2017 (M. Vader, ESA); 2017 (M. Vader, ESA); 2018 (M. Vader, ESA); 2019 (M. Vader, ESA); 2019 (M. Vader, ESA); 2011 (M. Vader, ESA); 2014 (M. Vader, ESA); 2015 (M. Vader, ESA); 2016 (M. Vader, ESA); 2017 (M. Vader, ESA); 2018 (M. Vader, ESA); 2019 (M. Vader, ESA); 2019 (M. Vader, ESA); 2019 (M. Vader, ESA); 2010 (M. Vader, ESA); 2010 (M. Vader, ESA); 2010 (M. Vader, ESA); 2011 (M. Vader, ESA); 2011 (M. Vader, ESA); 2012 (M. Vader, ESA); 2013 (M. Vader, ESA); 2014 (M. Vader, ESA); 2015 (M. Vader, ESA); 2016 (M. Vader, ESA); 2017 (M. Vader, ESA); 2018 (M. Vader, ESA); 2019 (M. Vader, ESA); 2019 (M. Vader, ESA); 2010 (M. Vader, ESA); 2010 (M. Vader, ESA); 2011 (M. Vader, ESA); 2012 (M. Vader, ESA); 2013 (M. Vader, ESA); 2014 (M. Vader, ESA); 2015 (M. Vader, ESA); 2016 (M. Vader, ESA); 2017 (M. Vader, ESA); 2018 (M. Vader, ESA); 2019 (M. Vader, ESA); 2019 (M. Vader, ESA); 2010 (M. Vader, ESA); 2011 (M. Vader, ESA); 2012 (M. Vader, ESA); 2013 (M. Vader, ESA); 2014 (M. Vader, ESA); 2015 (M. Vader, ESA); 2016 (M. Vader, ESA); 2017 (M. Vader, ESA); 2018 (M. Vader, ESA); 2019 (M. Vader, ESA); 2019 (M. Vader, ESA); 2019 (M. Vader, ESA); 2010 (M. Vader, ESA); 2011 (M. Vader, ESA); 2011 (M. Vader, ESA); 2012 (M. Vader, ESA); 2013 (M. Vader, ESA); 2014 (M. Vader, ESA); 2015 (M. Vader, ESA); 2016 (M. Vader, ESA); 2017 (M. Vader, ESA); 2018 (M. Vader, ESA); 2019 (M. Vader, ESA); 2019 (M. Vader, ESA); 2010 (M. Vader, ESA); 2010 (M. Vader, ESA); 2010 (M. V			Almond No. 22316 Transmission				Center for Environmental Studies); 2004 (S. Hogan-Conrad Earth Tech	05508, SB-05698, SB-05741, SB-
dho							lnc);	05985, SB-06517, SB-07071, SB-
.; (d							2007 (Daneil Ballester, CRM Tech);	07156, SB-07170,
'dno							2007 (Daniel Ballester, CRM Tech); 2008 (Jeremy Hollins, URS);	SB-07318, SB- 07358, SB-07495,
d inc							2011 (S. Kremkau, SRI);	SB-07506, SB-
'dno							2011 (W. Jarles, ECORP), 2011 (Michael Dice, MBA);	07.523, SB-07.540, SB-07541, SB-
'dno							2011 (D. Winslow, ASM);	07565, SB-07818, SB 07870, SB
'dno							2012 (Stepri Velasquez), 2012 (Candace Ehringer, ESA);	SB-07670, SB- 07971, SB-08031,
ono,							2012 (Katherine Anderson, ESA);	SB-08238, SB-
2013 (C. Higgins, Far Western); 2013 (C. Higgins, Far Western); 2013 (T. Fuerstenberg, Pacific legacy); 2014; 2015 (M. Vader, ESA); 2015 (M. Vader, ESA); 2017 (Dicken Everson, Cattrans); 2018 (M. Cattrans);							2013 (G. Granger, Chambers Group,	08302, SB-08303
2013 (C. Higgins, Far Western); 2013 (T. Fuerstenberg, Pacific legacy); 2014; 2015 (M. Vader, ESA); 2015 (M. Vader, ESA); 2016 (M. Vader, ESA); 2017 (Dicken Everson, Cattrans);							2013 (Brad Comeau, Dudek);	
2014; 1902y); 2014; 2015 (M. Vader, ESA); 2016 (M. Vader, ESA); 2017 (Dicken Everson, Caltrans);							2013 (C. Higgins, Far Western);	
2014; 2015 (M. Vader, ESA); 2016 (M. Vader, ESA); 2016 (M. Vader, ESA); 2017 (Dicken Everson, Caltrans);							Lord (1.1 delateriberg, racino legacy);	
2015 (M. Vader, ESA); 2016 (M. Vader, ESA); 2017 (Dicken Everson);							2014; 2015 (M. Vader, ESA);	
2010 (M. Vader, ESA), 2010 (Dicken Everson, Caltrans); 2019 (M. Oceanik, Linder).							2015 (M. Vader, ESA);	
							2017 (Mr. vader, LOA), 2017 (Dicken Everson, Caltrans);	

Page 2 of 3

Resource List

Primary No.	Trinomial	Other IDs	Туре	Age	Attribute codes	Recorded by	Reports
P-36-021351	CA-SBR-015913H	Resource Name - East Branch of the California Aqueduct; Other - Goodwin Drive/Goss Road Bridge; Other - Duncan Road Bridge; Other - Maple Avenue Bridge; Other - Mesquite Street Bridge; Other - Ranchero Road Bridge; Other - Ranchero Road Bridge; Other - CNX-19	Structure	Historic	АНО6; НР19; НР20	2008 (Jeremy Hollins, URS); 2009 (ESA); 2011 (Kremkau, SRI); 2011 (Ambacher, AECOM); 2011 (Anderson, ESA); 2012 (M. O'Neill, Pacific Legacy); 2018 (Laura Voisin George, ASM)	SB-06652, SB-07405
P-36-021366	CA-SBR-013725H	Resource Name - D-35	Site	Historic	AH04	2009 (Bray, Madeliene, ESA)	
P-36-021372	CA-SBR-013731H	Resource Name - EBE-110	Site	Historic	AH04	2009 (M. Bray, ESA)	SB-06652
P-36-026211	CA-SBR-016620H	Resource Name - CRM TECH 2727-1H	Site	Historic	AH04	2013 (Daniel Balleser, CRM Tech)	
P-36-026212	CA-SBR-016621H	Resource Name - CRM TECH 2727-2H	Site	Historic	AH04	2013 (Daniel Ballester, CRM TECH)	
P-36-026213	CA-SBR-016622H	Resource Name - CRM TECH 2727-3H	Site	Historic	AH04	2013 (Daniel Ballester, CRM Tech)	
P-36-033084	CA-SBR-033084H	Resource Name - LSA-CGI1801-S-	Site	Historic	AH04	2018 (Riordan Goodwin, LSA)	
P-36-033085	CA-SBR-033085H	Resource Name - LSA-CGI1801-S-2	Site	Historic	AH04	2018 (Riordan Goodwin, LSA)	
P-36-033086	CA-SBR-033086H	Resource Name - LSA-CGI1801-S-3	Site	Historic	AH04	2018 (Riordan Goodwin, LSA)	
P-36-033090		Resource Name - LSA-CGI1801-S-Other 7/I-1	Other	Historic	AH16	2018 (Riordan Goodwin, LSA)	

APPENDIX C:

Native American Consultation



NATIVE AMERICAN HERITAGE COMMISSION

March 19, 2020

Jeanette A. McKenna McKenna et al.

Via Email to: jeanette.mckennaetal@gmail.com

Re: Yucca Terrace Drive Warehouse Development Project, San Bernardino County

Dear Ms. McKenna:

A record search of the Native American Heritage Commission (NAHC) Sacred Lands File (SLF) was completed for the information you have submitted for the above referenced project. The results were <u>negative</u>. However, the absence of specific site information in the SLF does not indicate the absence of cultural resources in any project area. Other sources of cultural resources should also be contacted for information regarding known and recorded sites.

Attached is a list of Native American tribes who may also have knowledge of cultural resources in the project area. This list should provide a starting place in locating areas of potential adverse impact within the proposed project area. I suggest you contact all of those indicated; if they cannot supply information, they might recommend others with specific knowledge. By contacting all those listed, your organization will be better able to respond to claims of failure to consult with the appropriate tribe. If a response has not been received within two weeks of notification, the Commission requests that you follow-up with a telephone call or email to ensure that the project information has been received.

If you receive notification of change of addresses and phone numbers from tribes, please notify me. With your assistance, we can assure that our lists contain current information.

If you have any questions or need additional information, please contact me at my email address: Andrew.Green@nahc.ca.gov.

Sincerely,

Andrew Green Cultural Resources Analyst

Indrew Green

Attachment

CHAIRPERSON Laura Miranda Luiseño

VICE CHAIRPERSON Reginald Pagaling Chumash

Secretary Merri Lopez-Keifer Luiseño

PARLIAMENTARIAN Russell Attebery Karuk

COMMISSIONER Marshall McKay Wintun

COMMISSIONER
William Mungary
Paiute/White Mountain
Apache

COMMISSIONER Joseph Myers Pomo

COMMISSIONER
Julie TumamaitStenslie
Chumash

COMMISSIONER [Vacant]

EXECUTIVE SECRETARY Christina Snider Pomo

NAHC HEADQUARTERS 1550 Harbor Boulevard Suite 100 West Sacramento, California 95691 (916) 373-3710 nahc@nahc.ca.gov NAHC.ca.gov

Native American Heritage Commission Native American Contact List San Bernardino County 3/19/2020

Morongo Band of Mission Indians

Robert Martin, Chairperson 12700 Pumarra Rroad

Banning, CA, 92220 Phone: (951) 849 - 8807

Fax: (951) 922-8146 dtorres@morongo-nsn.gov

Morongo Band of Mission Indians

Denisa Torres, Cultural Resources

Manager

12700 Pumarra Rroad Cahuilla Banning, CA, 92220 Serrano

Cahuilla

Serrano

Phone: (951) 849 - 8807 Fax: (951) 922-8146 dtorres@morongo-nsn.gov

Quechan Tribe of the Fort Yuma Reservation

Jill McCormick, Historic Preservation Officer

P.O. Box 1899 Quechan

Yuma, AZ, 85366 Phone: (760) 572 - 2423

historicpreservation@quechantrib

e.com

Quechan Tribe of the Fort Yuma Reservation

Manfred Scott, Acting Chairman Kw'ts'an Cultural Committee

P.O. Box 1899 Quechan

Yuma, AZ, 85366 Phone: (928) 750 - 2516 scottmanfred@yahoo.com

San Fernando Band of Mission Indians

Donna Yocum, Chairperson

P.O. Box 221838 Kitanemuk
Newhall, CA, 91322 Vanyume
Phone: (503) 539 - 0933 Tataviam

Fax: (503) 574-3308 ddyocum@comcast.net

San Manuel Band of Mission Indians

Jessica Mauck, Director of Cultural Resources

26569 Community Center Drive Serrano

Highland, CA, 92346 Phone: (909) 864 - 8933 jmauck@sanmanuel-nsn.gov

Serrano Nation of Mission Indians

Wayne Walker, Co-Chairperson

P. O. Box 343 Serrano

Patton, CA, 92369 Phone: (253) 370 - 0167 serranonation1@gmail.com

Serrano Nation of Mission Indians

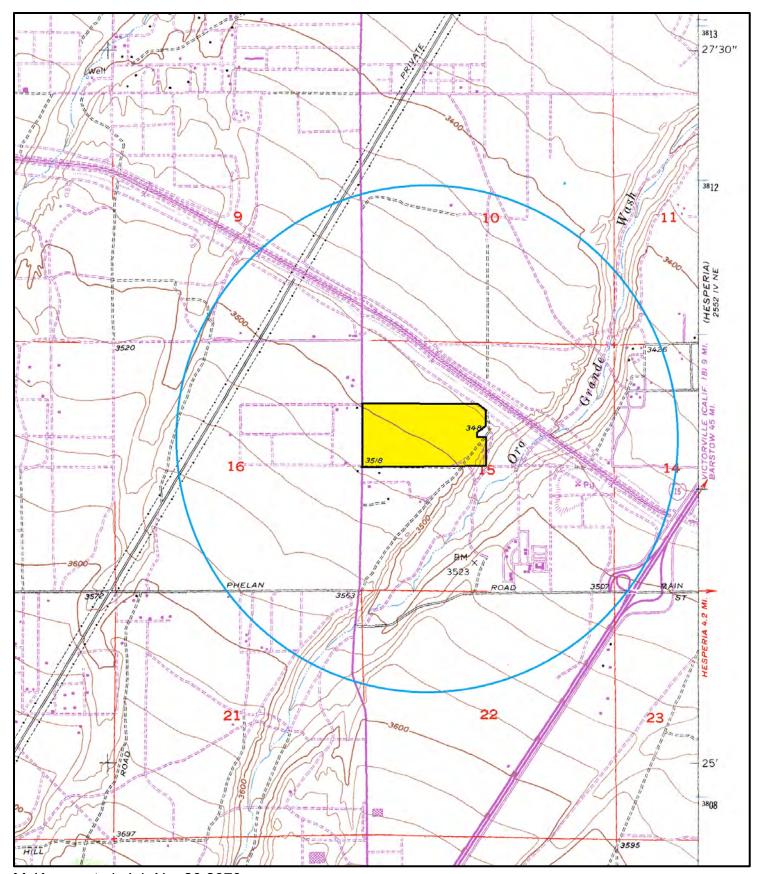
Mark Cochrane, Co-Chairperson

P. O. Box 343 Serrano Patton, CA, 92369

Phone: (909) 528 - 9032 serranonation1@gmail.com

This list is current only as of the date of this document. Distribution of this list does not relieve any person of statutory responsibility as defined in Section 7050.5 of the Health and Safety Code, Section 5097.94 of the Public Resource Section 5097.98 of the Public Resource Code.

This list is only applicable for contacting local Native Americans with regard to cultural resources assessment for the proposed Yucca Terrace Drive Warehouse Development Project, San Bernardino County.



McKenna et al. Job No. 20.2070

Yucca Terrace Drive Warehouse Development

Township 4 North; Range 5 West, Section 15 (79+ Acres)

USGS Baldy Mesa Quadrangle (rev. 1988)

APNs 3064-421-01; -02, and -03



Yucca Terrace Drive Warehouse Development Project Area

FEBRUARY 1995

History/Archaeology/Architectural History/Ethnography/Paleontology

April 28, 2020

Jeanette A. McKenna, MA, HonDL Reg. Professional Archaeologist Owner and Principal Investigator

Morongo Band of Mission Indians Attn: Robert Martin, Chair 12700 Pumarra Road Banning, California 92220

RE: Proposed Yucca Terrace Drive Warehouse, Hesperia, San Bernardino County, CA.

Mr. Martin:

McKenna et al. is working on the proposed Yucca Terrace Warehouse development project in Hesperia, San Bernardino County, CA. The project area involves 79+/- acres of vacant land located northeast of the intersection of Yucca Terrace and State Highway 395 (see attached graphics). The California Aqueduct bounds the northeast corner of the property and a small portion of Oro Grande Wash define the southeastern corner. The construction of the aqueduct has impacted the natural flow of the wash.

Native American Heritage Commission has reported negative findings with respect to their Sacred Lands Files. However, McKenna et al. has completed other studies in and around Hesperia and is aware of the presence of Native American resources in the general area, including the Oro Grande habitation site with the earliest known evidence of human footprints in San Bernardino County.

A recently completed archaeological records search by the California State University, Fullerton, South Central Coastal Information Center confirmed the property was not previously surveyed for cultural resources, although three reports addressed small portions of the property (SB-01025, SB-01026 and SB-01027). These studies were completed in 1973 and 1974 and are not considered applicable to the current undertaking.

Sincerely,

Jeanette A. McKenna

History/Archaeology/Architectural History/Ethnography/Paleontology

April 28, 2020

Jeanette A. McKenna, MA, HonDL Reg. Professional Archaeologist Owner and Principal Investigator

Morongo Band of Mission Indians Attn: Denisa Torres, Cultural Resources Manager 12700 Pumarra Road Banning, California 92220

RE: Proposed Yucca Terrace Drive Warehouse, Hesperia, San Bernardino County, CA.

Ms. Torres:

McKenna et al. is working on the proposed Yucca Terrace Warehouse development project in Hesperia, San Bernardino County, CA. The project area involves 79+/- acres of vacant land located northeast of the intersection of Yucca Terrace and State Highway 395 (see attached graphics). The California Aqueduct bounds the northeast corner of the property and a small portion of Oro Grande Wash define the southeastern corner. The construction of the aqueduct has impacted the natural flow of the wash.

Native American Heritage Commission has reported negative findings with respect to their Sacred Lands Files. However, McKenna et al. has completed other studies in and around Hesperia and is aware of the presence of Native American resources in the general area, including the Oro Grande habitation site with the earliest known evidence of human footprints in San Bernardino County.

A recently completed archaeological records search by the California State University, Fullerton, South Central Coastal Information Center confirmed the property was not previously surveyed for cultural resources, although three reports addressed small portions of the property (SB-01025, SB-01026 and SB-01027). These studies were completed in 1973 and 1974 and are not considered applicable to the current undertaking.

Sincerely,

Jeanette A. McKenna

History/Archaeology/Architectural History/Ethnography/Paleontology

Jeanette A. McKenna, MA, HonDL Reg. Professional Archaeologist April 28, 2020 Owner and Principal Investigator

Quechan Tribe of the Fort Yuma Reservation Attn: Jill McCormick, THPO P.O. Box 1899 Yuma, Arizona 85366

RE: Proposed Yucca Terrace Drive Warehouse, Hesperia, San Bernardino County, CA.

Ms. McCormick:

McKenna et al. is working on the proposed Yucca Terrace Warehouse development project in Hesperia, San Bernardino County, CA. The project area involves 79+/- acres of vacant land located northeast of the intersection of Yucca Terrace and State Highway 395 (see attached graphics). The California Aqueduct bounds the northeast corner of the property and a small portion of Oro Grande Wash define the southeastern corner. The construction of the aqueduct has impacted the natural flow of the wash.

Native American Heritage Commission has reported negative findings with respect to their Sacred Lands Files. However, McKenna et al. has completed other studies in and around Hesperia and is aware of the presence of Native American resources in the general area, including the Oro Grande habitation site with the earliest known evidence of human footprints in San Bernardino County.

A recently completed archaeological records search by the California State University, Fullerton, South Central Coastal Information Center confirmed the property was not previously surveyed for cultural resources, although three reports addressed small portions of the property (SB-01025, SB-01026 and SB-01027). These studies were completed in 1973 and 1974 and are not considered applicable to the current undertaking.

Sincerely,

Jeanette A. McKenna

History/Archaeology/Architectural History/Ethnography/Paleontology

Jeanette A. McKenna, MA, HonDL Reg. Professional Archaeologist April 28, 2020 Owner and Principal Investigator

Quechan Tribe of the Fort Yuma Reservation Attn: Manfred Scott, Chair P.O. Box 1899 Yuma, Arizona 85366

RE: Proposed Yucca Terrace Drive Warehouse, Hesperia, San Bernardino County, CA.

Mr. Scott:

McKenna et al. is working on the proposed Yucca Terrace Warehouse development project in Hesperia, San Bernardino County, CA. The project area involves 79+/- acres of vacant land located northeast of the intersection of Yucca Terrace and State Highway 395 (see attached graphics). The California Aqueduct bounds the northeast corner of the property and a small portion of Oro Grande Wash define the southeastern corner. The construction of the aqueduct has impacted the natural flow of the wash.

Native American Heritage Commission has reported negative findings with respect to their Sacred Lands Files. However, McKenna et al. has completed other studies in and around Hesperia and is aware of the presence of Native American resources in the general area, including the Oro Grande habitation site with the earliest known evidence of human footprints in San Bernardino County.

A recently completed archaeological records search by the California State University, Fullerton, South Central Coastal Information Center confirmed the property was not previously surveyed for cultural resources, although three reports addressed small portions of the property (SB-01025, SB-01026 and SB-01027). These studies were completed in 1973 and 1974 and are not considered applicable to the current undertaking.

Sincerely,

Jeanette A. McKenna

History/Archaeology/Architectural History/Ethnography/Paleontology

Jeanette A. McKenna, MA, HonDL Reg. Professional Archaeologist Owner and Principal Investigator

April 28, 2020

San Fernando Band of Mission Indians Attn: Donna Yocum, Chair P.O. Box 221838 Newhall, California 91322

RE: Proposed Yucca Terrace Drive Warehouse, Hesperia, San Bernardino County, CA.

Ms. Yokum:

McKenna et al. is working on the proposed Yucca Terrace Warehouse development project in Hesperia, San Bernardino County, CA. The project area involves 79+/- acres of vacant land located northeast of the intersection of Yucca Terrace and State Highway 395 (see attached graphics). The California Aqueduct bounds the northeast corner of the property and a small portion of Oro Grande Wash define the southeastern corner. The construction of the aqueduct has impacted the natural flow of the wash.

Native American Heritage Commission has reported negative findings with respect to their Sacred Lands Files. However, McKenna et al. has completed other studies in and around Hesperia and is aware of the presence of Native American resources in the general area, including the Oro Grande habitation site with the earliest known evidence of human footprints in San Bernardino County.

A recently completed archaeological records search by the California State University, Fullerton, South Central Coastal Information Center confirmed the property was not previously surveyed for cultural resources, although three reports addressed small portions of the property (SB-01025, SB-01026 and SB-01027). These studies were completed in 1973 and 1974 and are not considered applicable to the current undertaking.

Sincerely,

Jeanette A. McKenna

History/Archaeology/Architectural History/Ethnography/Paleontology

April 28, 2020

Jeanette A. McKenna, MA, HonDL Reg. Professional Archaeologist Owner and Principal Investigator

San Manuel Band of Mission Indians Attn: Jessica Mauck, Director of Cultural Resources 26569 Community Center Drive Highland, California 92346

RE: Proposed Yucca Terrace Drive Warehouse, Hesperia, San Bernardino County, CA.

Ms. Mauck:

McKenna et al. is working on the proposed Yucca Terrace Warehouse development project in Hesperia, San Bernardino County, CA. The project area involves 79+/- acres of vacant land located northeast of the intersection of Yucca Terrace and State Highway 395 (see attached graphics). The California Aqueduct bounds the northeast corner of the property and a small portion of Oro Grande Wash define the southeastern corner. The construction of the aqueduct has impacted the natural flow of the wash.

Native American Heritage Commission has reported negative findings with respect to their Sacred Lands Files. However, McKenna et al. has completed other studies in and around Hesperia and is aware of the presence of Native American resources in the general area, including the Oro Grande habitation site with the earliest known evidence of human footprints in San Bernardino County.

A recently completed archaeological records search by the California State University, Fullerton, South Central Coastal Information Center confirmed the property was not previously surveyed for cultural resources, although three reports addressed small portions of the property (SB-01025, SB-01026 and SB-01027). These studies were completed in 1973 and 1974 and are not considered applicable to the current undertaking.

Sincerely,

Jeanette A. McKenna

History/Archaeology/Architectural History/Ethnography/Paleontology

Jeanette A. McKenna, MA, HonDL Reg. Professional Archaeologist Owner and Principal Investigator

April 28, 2020

Serrano Nation of Mission Indians Attn: Mark Cochrane, Co-Chair P.O. Box 343 Patton, California 92369

RE: Proposed Yucca Terrace Drive Warehouse, Hesperia, San Bernardino County, CA.

Mr. Cochrane:

McKenna et al. is working on the proposed Yucca Terrace Warehouse development project in Hesperia, San Bernardino County, CA. The project area involves 79+/- acres of vacant land located northeast of the intersection of Yucca Terrace and State Highway 395 (see attached graphics). The California Aqueduct bounds the northeast corner of the property and a small portion of Oro Grande Wash define the southeastern corner. The construction of the aqueduct has impacted the natural flow of the wash.

Native American Heritage Commission has reported negative findings with respect to their Sacred Lands Files. However, McKenna et al. has completed other studies in and around Hesperia and is aware of the presence of Native American resources in the general area, including the Oro Grande habitation site with the earliest known evidence of human footprints in San Bernardino County.

A recently completed archaeological records search by the California State University, Fullerton, South Central Coastal Information Center confirmed the property was not previously surveyed for cultural resources, although three reports addressed small portions of the property (SB-01025, SB-01026 and SB-01027). These studies were completed in 1973 and 1974 and are not considered applicable to the current undertaking.

Sincerely,

Jeanette A. McKenna

History/Archaeology/Architectural History/Ethnography/Paleontology

Jeanette A. McKenna, MA, HonDL Reg. Professional Archaeologist Owner and Principal Investigator

April 28, 2020

Serrano Nation of Mission Indians Attn: Wayne Walker, Co-Chair P.O. Box 343 Patton, California 92369

RE: Proposed Yucca Terrace Drive Warehouse, Hesperia, San Bernardino County, CA.

Mr. Walker:

McKenna et al. is working on the proposed Yucca Terrace Warehouse development project in Hesperia, San Bernardino County, CA. The project area involves 79+/- acres of vacant land located northeast of the intersection of Yucca Terrace and State Highway 395 (see attached graphics). The California Aqueduct bounds the northeast corner of the property and a small portion of Oro Grande Wash define the southeastern corner. The construction of the aqueduct has impacted the natural flow of the wash.

Native American Heritage Commission has reported negative findings with respect to their Sacred Lands Files. However, McKenna et al. has completed other studies in and around Hesperia and is aware of the presence of Native American resources in the general area, including the Oro Grande habitation site with the earliest known evidence of human footprints in San Bernardino County.

A recently completed archaeological records search by the California State University, Fullerton, South Central Coastal Information Center confirmed the property was not previously surveyed for cultural resources, although three reports addressed small portions of the property (SB-01025, SB-01026 and SB-01027). These studies were completed in 1973 and 1974 and are not considered applicable to the current undertaking.

Sincerely,

Jeanette A. McKenna

APPENDIX D:

Paleontological Overview



Natural History Museum of Los Angeles County 900 Exposition Boulevard Los Angeles, CA 90007

tel 213.763.DINO www.nhm.org

Vertebrate Paleontology Section Telephone: (213) 763-3325

e-mail: smcleod@nhm.org

19 March 2020

McKenna et al. 6008 Friends Avenue Whittier, California 90601-3724

Attn: Jeanette A. McKenna

re: Paleontological resources for the proposed Yucca Terrace Drive Warehouse Development Project, McKenna et al. Job No. 20.2070, in the City of Hesperia, San Bernardino County, project area

Dear Jeanette:

I have conducted a thorough search of our paleontology collection records for the locality and specimen data for the proposed Yucca Terrace Drive Warehouse Development Project, McKenna et al. Job No. 20.2070, in the City of Hesperia, San Bernardino County, project area as outlined on the portion of the Baldy Mesa USGS topographic quadrangle map that you sent to me on 7 March 2020. We do not have any vertebrate fossil localities that lie directly within the proposed project area boundaries, but we do have localities nearby from sedimentary deposits similar to those that may occur at depth in the proposed project area.

Surficial sediments in the entire proposed project area consist of younger Quaternary Alluvium, derived as alluvial fan deposits from the San Gabriel Mountains to the south. These deposits typically do not contain significant vertebrate fossils in the uppermost layers, but they may be underlain by older Quaternary deposits that do contain significant vertebrate fossil remains. Our closest fossil vertebrate locality in these older Quaternary deposits is LACM 1224, northeast of the proposed project area west of Spring Valley Lake, that produced a specimen of fossil camel, *Camelops*. Additionally, east-noutheast of the proposed project area, on the western side of the Mojave River below the bluffs, an otherwise unrecorded specimen of mammoth was collected in 1961 from older Quaternary Alluvium deposits. Further to the north-northwest of

the proposed project area, between Adelanto and the former George Air Force Base, our older Quaternary locality LACM 7786 produced a fossil specimen of meadow vole, *Microtus*.

Shallow excavations in the younger Quaternary Alluvium in the proposed project area are unlikely to produce significant vertebrate fossils. Deeper excavations in the proposed project area that extend down into older Quaternary deposits, however, may well encounter significant fossil vertebrate remains. Any substantial excavations in the proposed project area, therefore, should be monitored closely to quickly and professionally recover any fossil remains discovered while not impeding development. Also, sediment samples should be collected and processed to determine the small fossil potential in the proposed project area. Any fossils recovered during mitigation should be deposited in an accredited and permanent scientific institution for the benefit of current and future generations.

This records search covers only the vertebrate paleontology records of the Natural History Museum of Los Angeles County. It is not intended to be a thorough paleontological survey of the proposed project area covering other institutional records, a literature survey, or any potential on-site survey.

Sincerely,


Samuel A. McLeod, Ph.D. Vertebrate Paleontology


Summel a. M. Leod

enclosure: invoice

APPENDIX E:

Supplemental Research Data





APPENDIX F:

Photographic Record



Overview of Frontage along State Highway 395, from Yucca Terrace, Hesperia (N)




Overview of Project Area from Yucca Terrace at State Highway 395, Hesperia (NE)



Overview of the Yucca Terrace Alignment from State Highway 395, Hesperia (E)




Buried Utility Boxalong Yucca Terrace and Associated with Cell Tower South of Project Area, (463873E/3812154N; Detail)



Ov erview of Oror Grande Wash Channel from Yucca Terrace, Hesperia (464052E/3810154N;(E)



Ceramic Scatter Identified at 464047E/3810160N; Detail)




Overview of Project Area from 464308E/3812151N (N)




Unmarked Stake Identified along Strate Highway 395 (463387E/3810355N; Detail)



Stake within Project Area, Marked "JBA #110 GPS #110" at 464308E/3812305N (Detail; E)




Overview of Project Area from 464308E/3812151N (NW)




Overview of Project Area from 464308E/3812151N, along Yucca Terrace, Hesperia (W)




Isolated Ceramin Cup Fragment (463841E/3810366; Collected)



Overview of Property from 463827E/3810461N; N)




Overview of Property from 463827E/3810461N; E)




Overview of Property from 463827E/3810461N; S)




Overview of Property from 463827E/3810461N; W)




Fenceline Identified along Aqueduct in Northeast Corner of Property (464239E/3810471N; N)



Overview from Northeast Corner of Property (464239E/3810471N; W)




Overview from Northeast Corner of Property (464239E/3810471N; S)




Overview from Northeast Corner of Property (464239E/3810471N; E)




Blue and White Decal Ceramic Fragment (464097E/3810431N; Detail)



Overview from Northeast Corner of Property (433386E/3810502N; N)



Overview from Northeast Corner of Property (433386E/3810502N; E)



Overview from Northeast Corner of Property (433386E/3810502N; SE)



Overview from Northeast Corner of Property (433386E/3810502N; S)

APPENDIX G:

California DPR-523 Forms

These pages contain confidential information and should not be included in public versions.

State of California — The Resources Agency DEPARTMENT OF PARKS AND RECREATION	Primary # 36-00 4179 UPD ATE HRI#	
CONTINUATION SHEET	Trinomial SB-4179	


Page 1 of 2

*Resource Name or # Toll Road-Lanes Crossing

Toll Road-Lanes Crossing could not be located within the current APE, which includes the area between Eucalyptus Street and Mesa Street. Portions of this historic route may exist elsewhere.



View of P-36-004 179 toward south west at Eucalyptus St. No evidence of road.



View of P-36-004179 toward north at Mesa St. No evidence of road. See also:

Gust, Sherri & Molly Valasik

2010a Cultural Resources Assessment for the Mojave Water Agency Groundwater Regional Recharge and Recovery (R') Project. San Bernardino County, California On file at San Bernardino Archaeological Information Center.

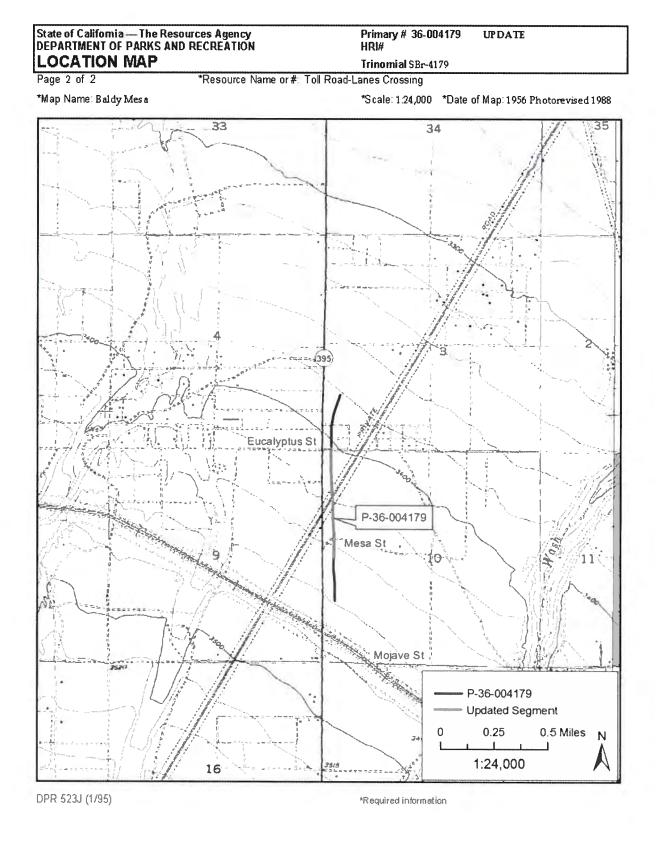
2010b — Cultural Resources Assessment for the Mojave Water Agency Oro Grande Wash Recharge (OGWR) Project, San Bernardino County, California. On file at San Bernardino Archaeological Information Center.

*Recorded by: Molly Valask DPR 523L (1.95)

*Date:September 10, 2010

☐ Continuation X Update
*Required listomatos

These pages contain confidential information and should not be included in public versions.



Cogstone 58

1066652

State of California — The Resources Agency DEPARTMENT OF PARKS AND RECREATION

CONTINUATION SHEET

Primary # 36-004179

HRI#

*Date: 6/16/2009

Trinomiai CA-SBR-4179H

Page 1 of 2

*Resource Name or # Lane's Crossing Toll Road (CA-SBR-4179H)

*Recorded by: Katherine Anderson,

ESA | 2600 Capitol Ave, STE 200.

Sacramento, CA 95816

Update 5/11

Continuation

■Update

This update applies to a segment of Lane's Crossing Toll Road which appears as an unimproved dirt road on the north side of the right of way (ROW) of the East Branch of the California Aqueduct (EBA). This site was **not** relocated during survey for the Department of Water Resources' East Branch Enlargement Project. Survey was conducted solely within the fenced California Aqueduct Right-of-Way (ROW).

The resource is not visible within the ROW of the EBA and appears to have been destroyed in the ROW. Outside of the ROW, the road appears on aerial maps, but is not distinctly visible from the ground examination.

Resource identified: Lane's Crossing Toll Road

Date of Field Survey: 6/16/09

Reference: ESA, Preliminary Archaeological Survey Report for 98 Linear Miles of the East Branch Extension of the California Aqueduct for the DWR East Branch Enlargement Project, Los Angeles and San Bernardino Counties (CA), April, 2010.

Location of Resource: (approximately) GPS 34.44245, -117.39664 (see page 2)

USGS Quad: Baldy Mesa (1956)

LOCATION MAP

Primary # HRI #

Trinomiai CA-SBR-4179

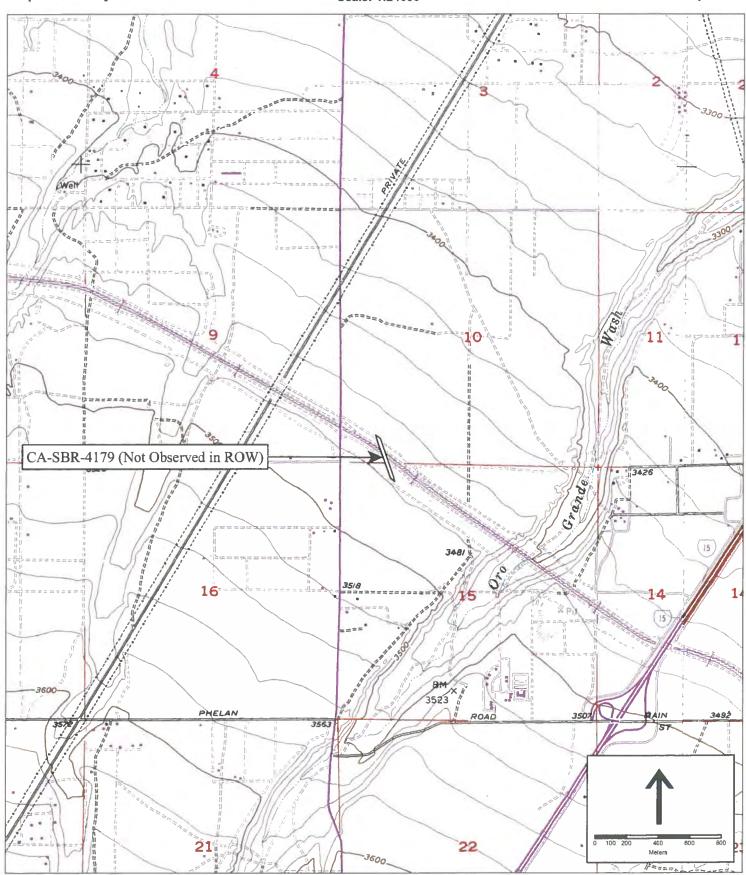
Page 2 of 2

*Map name: Baidy Mesa

* Resource Name or Number: CA-SBR-4179

*Scale: 1:24000

*Date of Map: 1980



1065466

State of California--The Resources Agency
DEPARTMENT OF PARKS AND RECREATION
CONTINUATION SHEET

Primary # 36-004179 (Update)

HRI #

Trinomiai CA-SBR-4179H (Update)

Page 1 of 2

Resource name or # (Assigned by recorder)

 Recorded by __Daniel Ballester
 *Date __May 2007
 Continuation __√ Update

 Affiliation: __CRM TECH, Colton
 Project No: __CRM TECH 2067A

A small portion of Site CA-SBR-4179H was re-visited on May 8-9, 2007, during a historical/archaeological resources survey for a proposed underground pipeline project (see p. 2). No physical remnants of Lane's Crossing Toll Road were observed at that location.

Report Citation:

Tang, Bai "Tom," Josh Smallwood, Daniel Ballester, and Laura H. Shaker
2007 Historical/Archaeological Resources Survey Report, Victor Valley Water
District Pipeline Project, City of Victorville, San Bernardino County,
California. On file, Archaeological Information Center, San Bernardino County
Museum, Redlands.

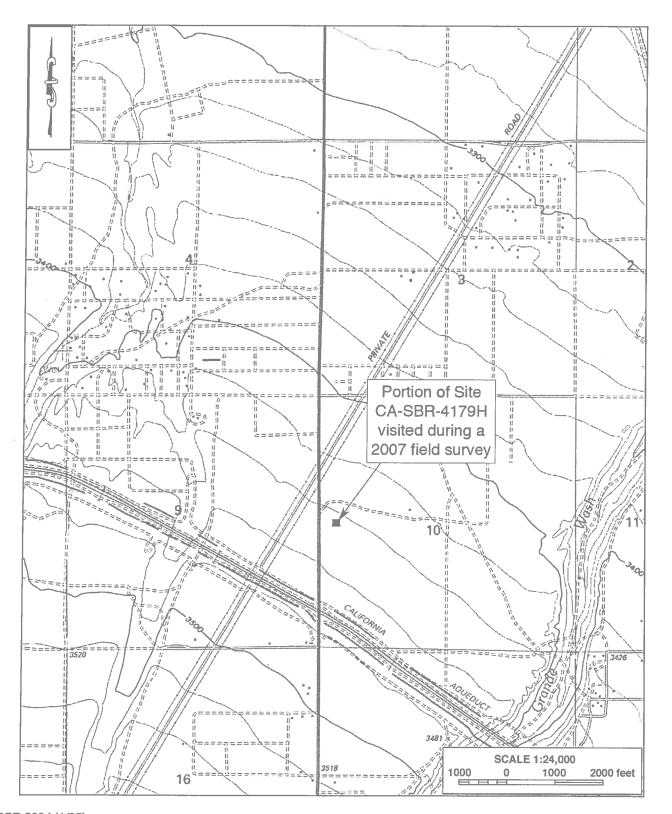
USGS BALDYHESA

State of California	aThe Resources Agency	
DEPARTMENT OF	F PARKS AND RECREATION	ON
LOCATION	MAP	

Primary # 36-004179 (Update)
HRI #_____
Trinomial CA-SBR-4179H (Update)

Page 2 of 2

*Resource Name or # (Assigned by recorder)



065698

State of California--The Resources Agency DEPARTMENT OF PARKS AND RECREATION

CONTINUATION SHEET

Primary # 36-004179 (Update) HRI#

Trinomiai CA-SBR-4179H (Update)

Page 1 of 2

Resource name or # (Assigned by recorder)

Recorded by	Daniel	Ballester	*Date_	March,	2007	Continuation		Update
Affiiiation:	CRM TECH	, Riverside			Project No:	CRM TECH 19	949A	

A segment of Site CA-SBR-4179H was re-visited in March 2007, during a historical/archaeological resources survey for a proposed road realignment project (see p. 2). The field survey revealed the presence of a dirt road at the reported location, although it appears modern and retains no identifiable characteristics to suggest that it is a historic-era road.

Report Citation:

Smallwood, Josh, Daniel Ballester, and Laura H. Shaker
2007 Historical/Archaeological Resources Survey Report, U.S. Highway 395
Realignment EIR, Victor Valley Area, San Bernardino County, California. On
file, Archaeological Information Center, San Bernardino County Museum, Redlands.

USGS DALDY MESA

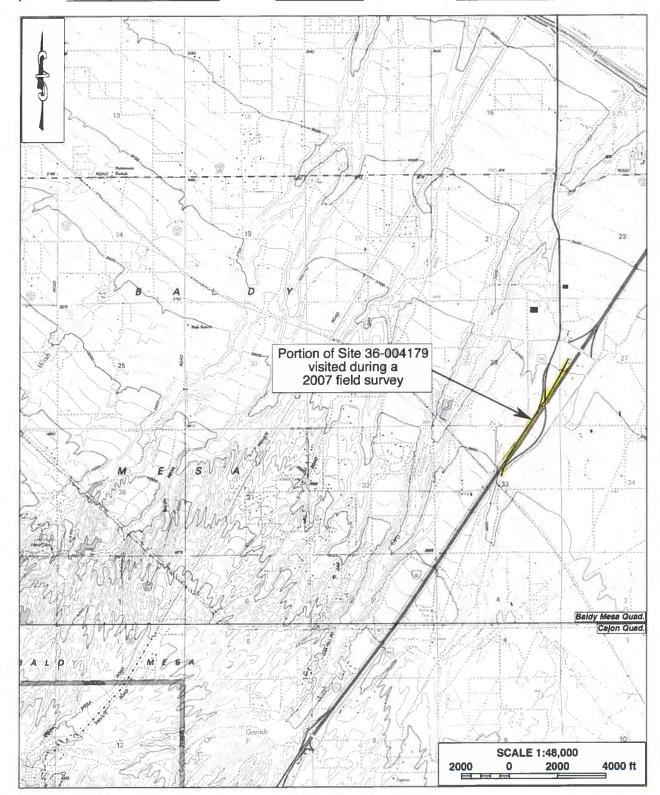
DOY GUSU SCAN State of California--The Resources Agency
DEPARTMENT OF PARKS AND RECREATION
LOCATION MAP

Primary # 36-004179 (Update)
HRI # ______
Trinomial CA-SBR-4179H (Update)

Page 2 of 2

*Resource Name or # (Assigned by recorder)

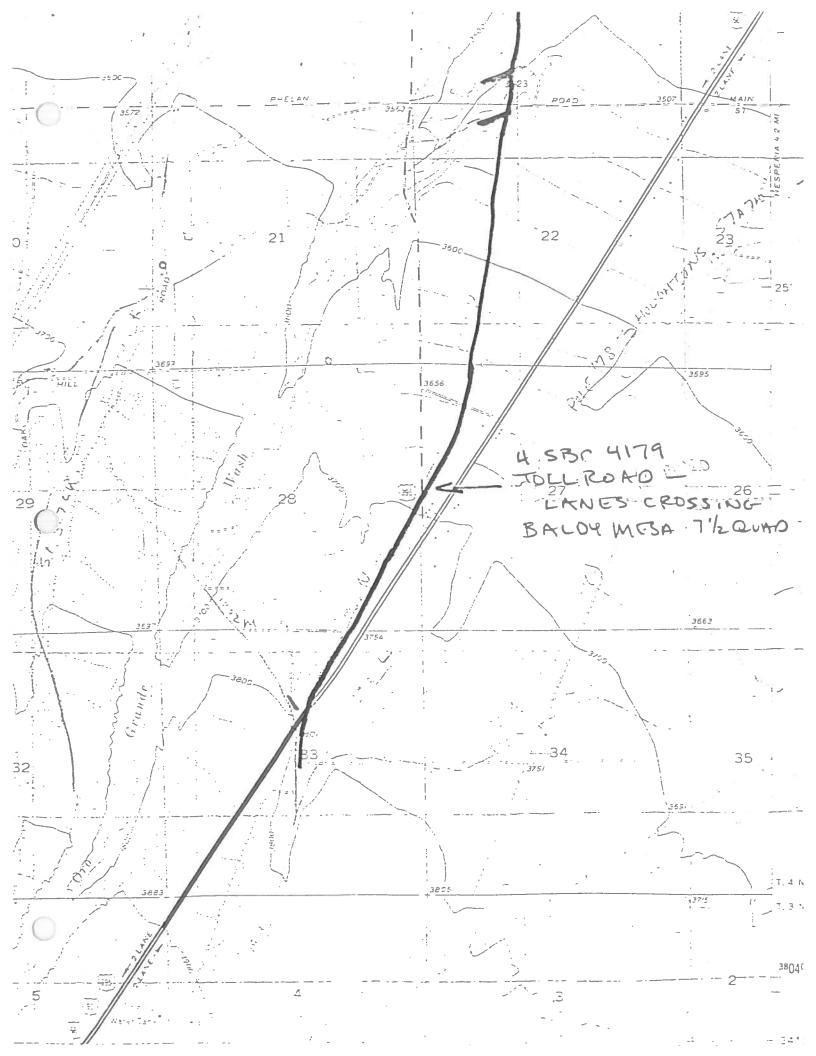
*Map Name: Baldy Mesa, Calif. *Scale: 1:24,000 *Date of Map: 1996



SAN BERNARDINO COUNTY MUSEUM Archaeological Site Record Form SBCM # 45 79
Smithsonian # SBr 4179 /7

· · · · · · · · · · · · · · · · · · ·
Site name Toll Road-Lanes Crossing County San Bernardino
USGS quad maps: Hesperia (1902) 15', Baldy Mesa 7½' sec 27, 34 T5N R5W, sec 3, 10, 15, 22, 27, 33 T4N R5W of of of of of of section
Twp, Rng, SB Base Meridian. Elevation 3800-3140
Distance along bearing from 464870ME, 3817450MN TO UTM grid #s or lat. and long. ZONE 11 462625 ME, 3805570 MN
Site dimensions: area 7 miles depth 1'
Site description, features, artifacts, owner, etc. A northerly and more direct
branch road from Browns toll road runs north from Browns road in sec 33 T4N R
and rejoins the Salt Lake Trail in sec 34, T5N R5W, and then runs northerly t
Janes Crossing on the Mojave River. This road may postdate the building of
Browns Toll Road (1861) but predates the So. Calif. No. 1 USGS quad 1901 and
the Hesperia quad 1902, both surveyed 1898-99.
Possibility of destruction will be crossed by Zone J waterlines
Other references
Informant Address
Recorded by Robert E. Reynolds Date Sept 1980
Address SBCM
Remarks

Sketch artifacts, site location, and features on back

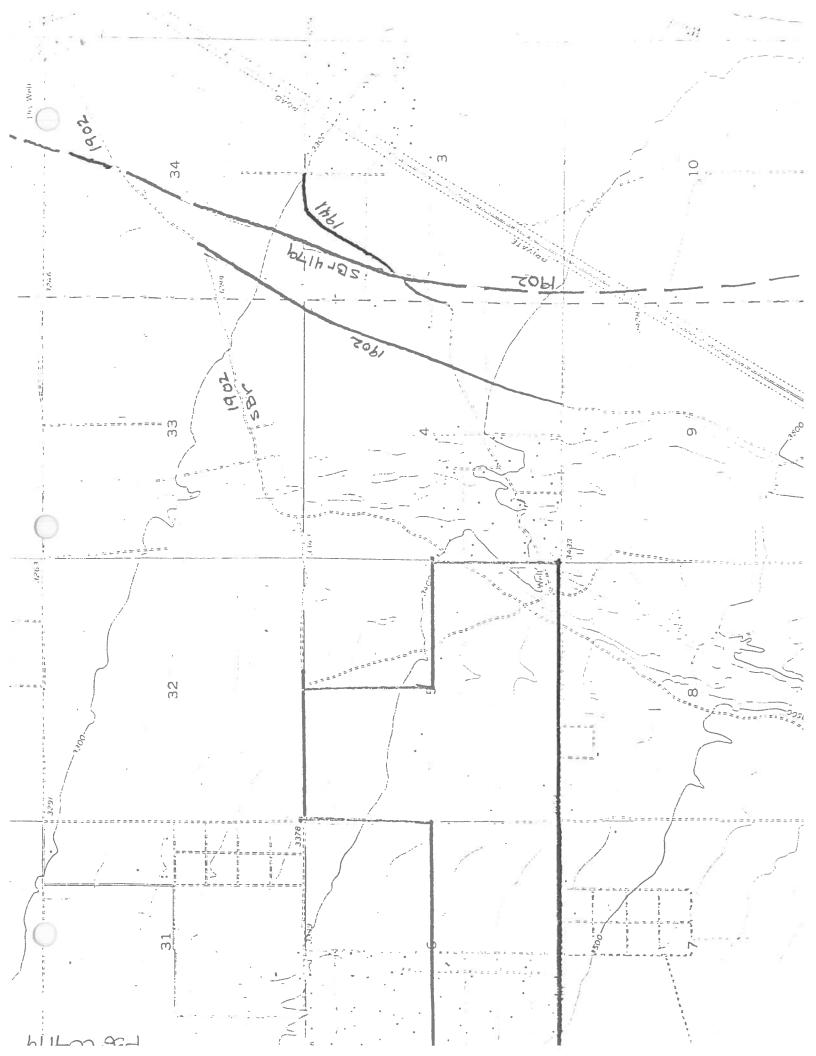


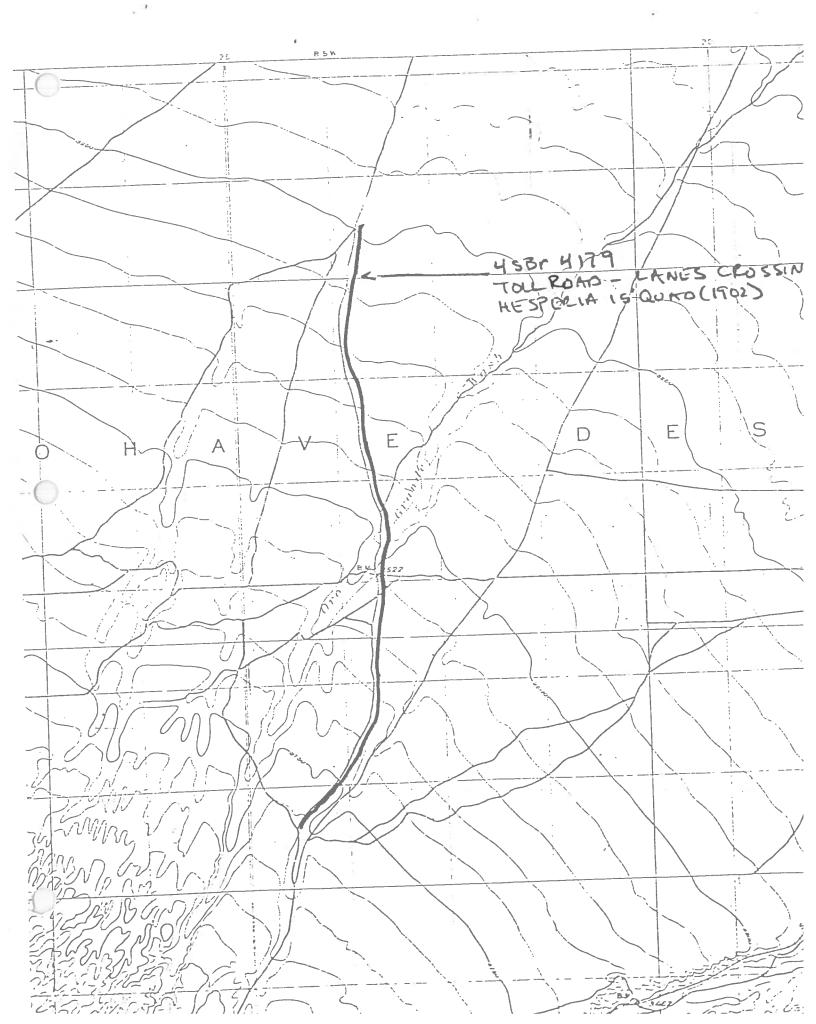
SAN BERNARDINO COUNTY MUSEUM Archaeological Site Record Form

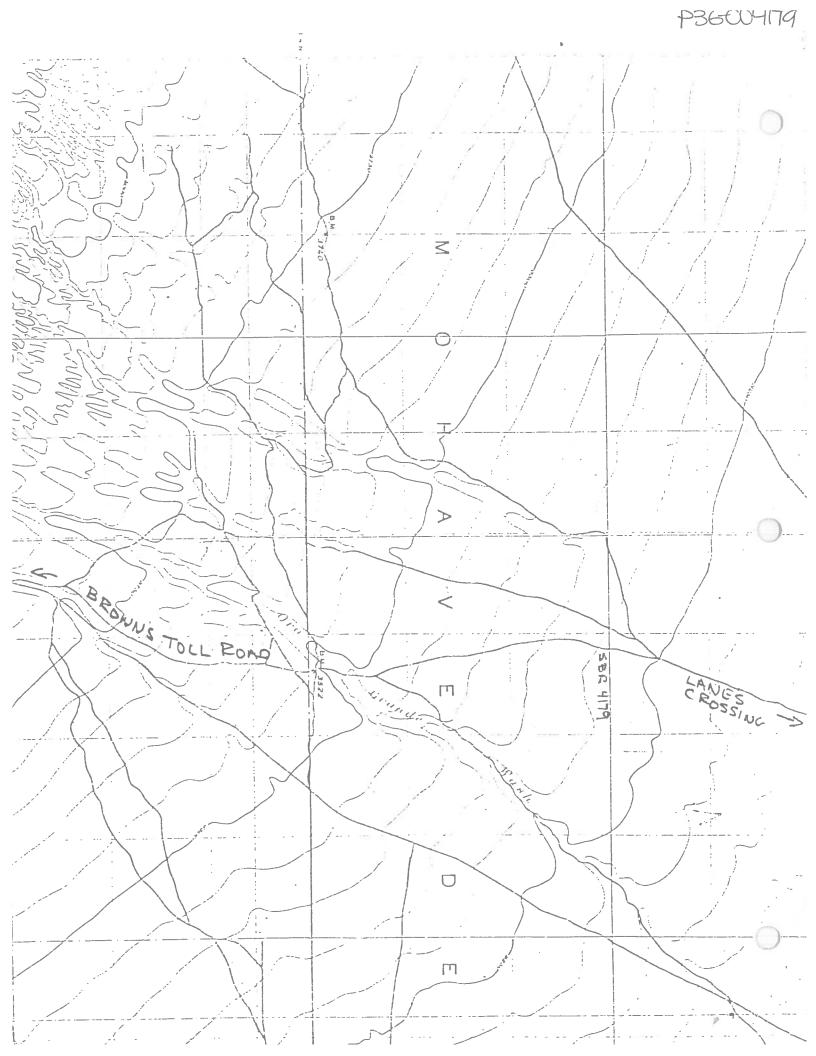
SBCM # 4579
Smithsonian #SBr-4179-H

Site name Canal Lane Historic Road County	San Bernardino
USGS quad maps:15',	Baldy Mesa 7½'
of of of of of $\overline{\mathbb{W}_{2}^{1}}$ of	
Twp. 4N , Rng. 5W , SB Base Meridia	
Distance 0.4 mi E along bearing due E	Hwy 395, on Bear Valley Road
UTM grid #s or lat. and long. zone 11, 46403	
Site dimensions: area 2000' NE to SW	depth 5"
Site description, features, artifacts, owner,	
SW from Bear Valley Cutoff towards a well in t	the SE% of Sec. 5. The road is
shown on the 1941 A.M.S. Hesperia quad but not	on the 1902 Hesperia (1:62500)
quad. Also a rusty can along the road.	·
Possibility of destruction road will be cros	sed by Baldy Mesa waterlines
Other references	Table 1
Informant Address	
Recorded by Robert E. Reynolds	Date July 1980
Address SBCM	
Romerks	

Sketch artifacts, site location, and features on back







4SBr 4179 Toll Road-Lane's Crossing



View south of the road from Lane's Crossing to Brown's toll road



View north of the road from Lane's Crossing to Brown's toll road

lodate Slin

□ Continuation

■Update

State of California — The Resources Agency DEPARTMENT OF PARKS AND RECREATION

CONTINUATION SHEET

Primary # 36-004269 HRI#

*Date: 6/16/2009

Trinomial CA-SBR-4269H

Page 1 of 2

*Resource Name or # Oro Grande Wash Road (CA-SBR-4269H)

*Recorded by: Katherine Anderson,

ESA | 2600 Capitol Ave, STE 200.

Sacramento, CA 95816

This update applies to a segment of Oro Grande Wash Road, which had been previously recorded as an unimproved dirt road near a wash located adjacent to the right of way (ROW) of the East Branch of the California Aqueduct (EBA). Oro Grande Wash Road is a historic, late 19th century road that appeared on both the on the Southern California No. 1 USGS map (1902) and the Hesperia (1909) 15' quad.

This site was not relocated during survey for the Department of Water Resources' East Branch Enlargement Project. Survey was conducted solely within the fenced California Aqueduct ROW.

Based on historic maps, Oro Grande Wash Road appears to have run along the north bank of the Oro Grande Wash near a California Aqueduct culvert at mile marker 394.51, however there are several other trails, many highly disturbed by OHV activity, running through and near the wash so it is not apparent which is the resource. In any case, field inspection was unable to definitively identify this resource among the other trails located near where the resource had been previously recorded. The portion of the trail extending into the ROW of the EBA appears to have been destroyed by construction of the EBA and is no longer visible.

The location of the resource as noted on the attached location map is based on the 1909 Hesperia 15' USGS topographic map.

Resource Identified: Oro Grande Wash Road

Date of Field Survey: 6/16/09

Reference: ESA, Preliminary Archaeological Survey Report for 98 Linear Miles of the East Branch Extension of the California Aqueduct for the DWR East Branch Enlargement Project, Los Angeles and San Bernardino Counties (CA), April, 2010.

Location of Resource: GPS 34.43944, -117.39173 to 34.43882, -117.39271 (see page 2)

USGS Quad: Baldy Mesa (1956)

State of Claifornia- The Resources Agency **DEPARTMENT OF PARKS AND RECREATION**

LOCATION MAP

Primary # HRI#

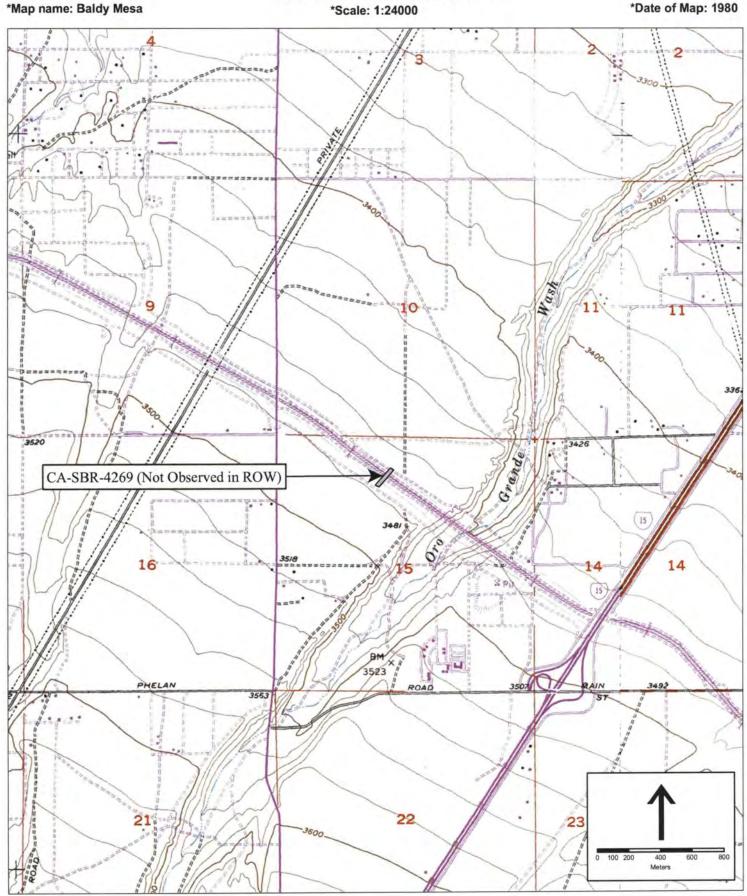
Trinomial CA-SBR-4269

Page 2 of 2

* Resource Name or Number: CA-SBR-4269

*Scale: 1:24000

*Date of Map: 1980



State of California-The Resources Agency **DEPARTMENT OF PARKS AND RECREATION**

CONTINUATION SHEET

Primary # 36-004269 (Update

HRI#

Trinomial CA-SBR-4269H (Update)

Page 1 of 2

Resource name or # (Assigned by recorder)_

Recorded by Daniel Ballester	*Date May 2007_	Continuation	_√_Update
Affiliation: CRM TECH, Colton	Project No:_	CRM TECH 20	67A

A small portion of Site CA-SBR-4269H was re-visited on May 8-9, 2007, during a historical/archaeological resources survey for a proposed underground pipeline project (see p. 2). No physical remnants of the Oro Grande Wash Road were observed at that location.

Report Citation:

Tang, Bai "Tom," Josh Smallwood, Daniel Ballester, and Laura H. Shaker 2007 Historical/Archaeological Resources Survey Report, Victor Valley Water District Pipeline Project, City of Victorville, San Bernardino County, California. On file, Archaeological Information Center, San Bernardino County Museum, Redlands.

USGS BALDY HESA

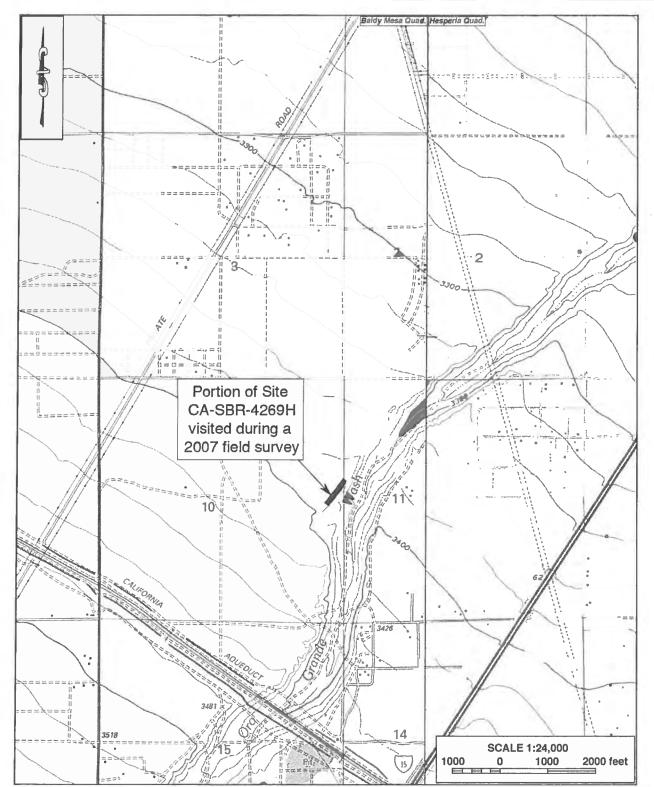
State of California	The Re	sources	Agency
DEPARTMENT OF	PARKS	AND RE	CREATION
LOCATION	MAP		

Primary #_ 36-004269 (Update)
HRI#_____

Trinomial CA-SBR-4269H (Update)

Page 2 of 2 *Resource Name or # (Assigned by recorder)

*Map Name: Baldy Mesa and Hesperia, Calif. *Scale: 1:24,000 *Date of Map: 1980/1996



DPR 523J (1/95) *Required information

P36-004268

ARCHAEOLOGICAL SITE RECORD	Permanent Trinomial: CA-SBr-4269H	Supplement [x]
	Other Designations:	
Page 1 of 2	Common Name:	

- 1. County: San Bernardino
- 2. USGS Quad: Hesperia 7.5' (x) 15' () Year 1956 (Photorevised) 1980
- 3. UTM Coordinates: Zone 11 466020m Easting 3812620m Northing
- 4. Township 4 N Range 5 W; SE 1/4 of SW 1/4 of SW 1/4 of SE 1/4 of Sec. 2 Base Mer. SBM
- 5. Map Coordinates: 21mmS 19mmE (from NW map corner) 6. Elevation 3280 feet.

Description: The Archaeological Information Center's master site location maps indicate that Historic Site CA-SBr-4269H (Oro Grande Wash Road [Reynolds 1980]) crosses the study area in the vicinity described in items 1 through 6 above and as shown on the accompanying Archaeological Site Location Map.

Observation: No indication of the trail could be found in the vicinity indicated. Significant disturbance of the area from off-road vehicles could have obliterated surface indications if the trail did cross in this location.

Type of Investigation: Surface reconnaissance.

Date Observed: 28 April 1993

Recorded By: Kenneth Becker and Jodie Phillips.

Affiliation and Address: RMW Paleo Associates. 23352 Madero Suite J, Mission Viejo, California 92691.

Landowner(s) and Address: Lessee, Southern California Edison Company, 2244 Walnut Grove Avenue, Rosemead, California.

Name of Project: Adelanto-Lugo Transmission Project.

References:

Reynolds, Robert E.

1980 Archaeological Site Record for CA-SBr-4269H. On file at the Archaeological Information Center, San Bernardino County Museum.



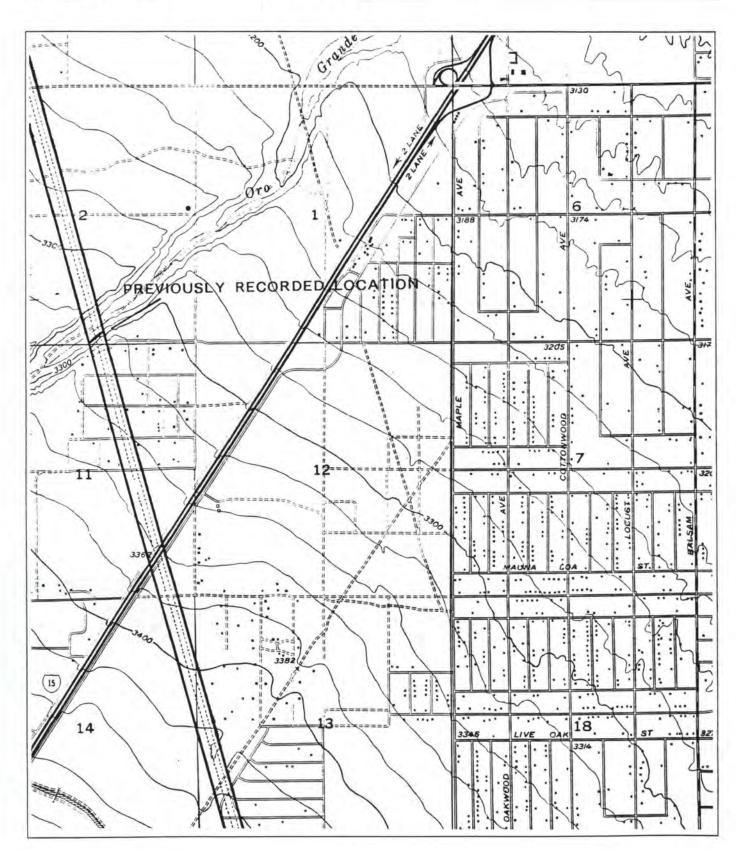
RMW Paleo Associates

ARCHAEOLOGICAL SITE LOCATION MAP

Page 2 of 2

Permanent Trinomial: <u>CA-SBr-4269H</u> Supplement [x]
Other Designations:

Common Name:

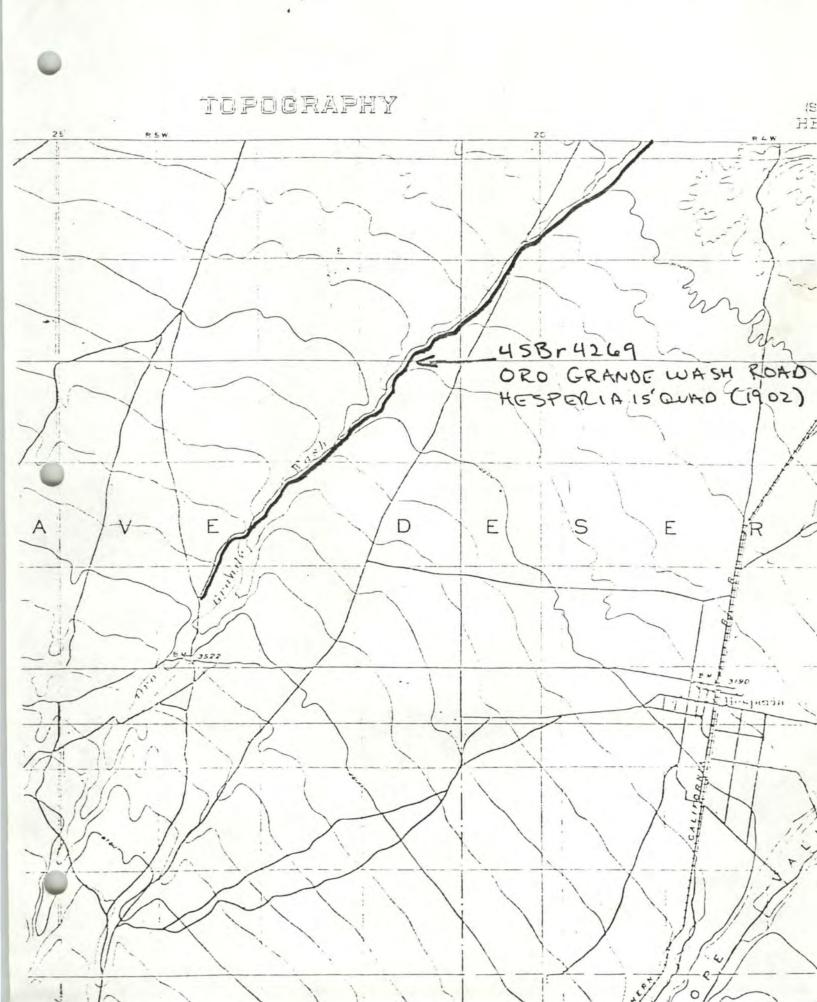


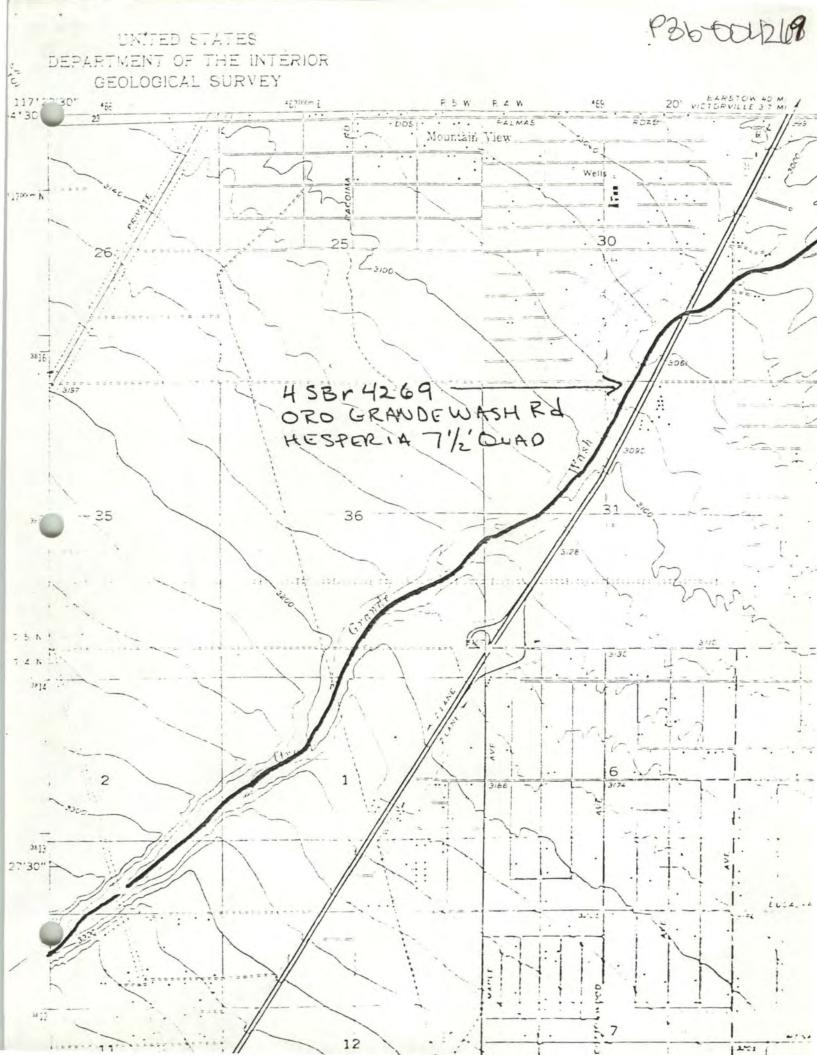
P36-00-1218

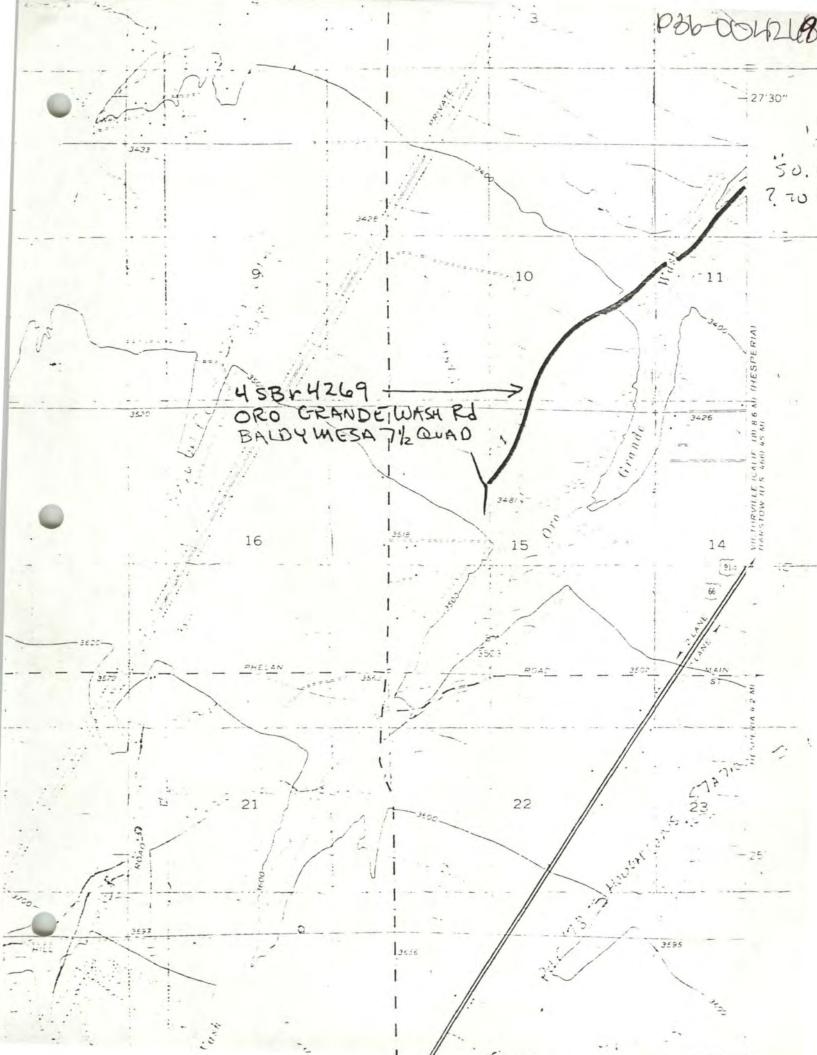
SAN BERNARDINO COUNTY MUSEUM Archaeological Site Record Form SBCM # 4659 H
Smithsonian #SB 4269 H

Site name Oro G	rande Wash Road	County _	San Bernardi	no	
USGS quad maps: sec 29, 30, 31 T	Hesperia (1902) 5N R4W; sec 36 T5N R of of of	15', 5W; sec 1 of	Baldy Mesa, 2, 11, 10, of	Hesperia 15 T4N R5w of section	7½'
	, <u>SB</u> Ba				
Distance	along bearing _ lat. and long. aone	46395 11 47100	from) MN to	
	: area 6 miles				
Site description	n, features, artifac	ts, owner	, etc		
This road leaves	the Toll Road-Lanes	Crossing	Road in the	NW\ sec. 15	and runs
northeasterly or	the bluff above and	then in	Oro Grande Wa	ash until rea	ching
U.S.G.S. map (19	Victorville. It is	a (1902) 1	5' quad, both		
in 1898.					
Possibility of	destruction	-			
	28				
					4
	Robert E. Reynold				
Address SBCM					
Pomarke					

Sketch artifacts, site location, and features on back







5/10

State of California — The Resources Agency DEPARTMENT OF PARKS AND RECREATION

PRIMARY RECORD

Primary # 36-001372
HRI #
Trinomial (A-SBR-1373/ #

Other Listings Review Code

Reviewer

Date

Page 1 of 4

*Resource Name or #: EBE-110

P1. Other Identifier:

*P2. Location: ☑ Not for Publication ☐ Unrestricted

*a. County: San Bernardino

and (P2b and P2c or P2d. Attach a Location Map as necessary.)

*b. USGS 7.5' Quad: Baldy Mesa Date:

Date: 1980 T 4N; R 5W; NE 1/4 of NW 1/4 & NW1/4 of NE1/4 of Sec15;

S.B.B.M.

c. Address:

DPR 523A (1/95)

d. UTM: Zone: 11; 464173 mE/ 3810707 mN (G.P.S.)

City:

NRHP Status Code

Zip:

e. Other Locational Data: (e.g., parcel #, directions to resource, elevation, etc., as appropriate) Elevation: 3485

From Interstate 15, exit to Hwy 395 and follow Hwy 395 north for 2.5 miles. Enter the California Aqueduct ROW on the east side of the road and follow the unpaved access road on the south side of the aqueduct east for about 0.5 mile. The site is located on the SW side of the California Aqueduct, within the Aqueduct ROW, approximately 1200 ft northwest of the concrete culvert at Aqueduct mile marker 394.51.

*P3a. Description: (Describe resource and its major elements. Include design, materials, condition, alterations, size, setting, and boundaries)

An extensive historic debris dump along the California Aqueduct, concentrated in the area between the access roads that run along the aqueduct to the northeast and along the fenceline to the southwest, and north of a dirt road running perpendicular to the canal. The site is 800 feet long, northwest-southeast, and 50 feet wide.

*P3b. Resource Attributes: (List attributes and codes) AH4. Privies/dumps/trash scatters

*P4. Resources Present:

Building

Structure

Object

P5a. Photo or Drawing (Photo required for buildings, structures, and objects.)

□Structure □Object ☑Site □District □Element of District □Other (Isolates, etc.)

P5b. Description of Photo: (View, date, accession #)

Facing west, aqueduct berm is to right (out of frame).

*P6. Date Constructed/Age and Sources: ☑Historic ☐Both

*P7. Owner and Address: Department of Water Resources 1416 9th Street Sacramento, CA 95814

*P8. Recorded by: (Name, affiliation, and address)
M. Bray
ESA | Cultural Resources
707 Wilshire Boulevard, Suite 1450
Los Angeles, CA 90017

*P9. Date Recorded: 19 June 2009

*P10. Survey Type: (Describe) Intensive Pedestrian

P11. Report Citation: (Cite survey

report and other sources, or enter "none.") ESA, Preliminary Archaeological Survey Report for 98 Linear Miles of the East Branch Extension of the California Aqueduct for the DWR East Branch Enlargement Project, Los Angeles and San Bernardino Counties (CA), April, 2010.

*Attachments: □NONE ☑Location Map ☑Sketch Map □Continuation Sheet □Building, Structure, and Object Record ☑Archaeological Record □District Record □Linear Feature Record □Milling Station Record □Rock Art Record □Artifact Record □Photograph Record □Other (List):

*Required information

State of California — The Resources Agency DEPARTMENT OF PARKS AND RECREATION

ARCHAEOLOGICAL SITE RECORD

Primary # 36-02/372-Trinomial SBR-1373/ #

Page 2 of 4

*Resource Name or #: EBE-110

*A1. Dimensions: a. Length: 800 ft. (NW/SE) × b. Width: 50 ft. (NE/SW) Method of Measurement: □ Paced □ Taped □ Visual estimate ☑ Other: GPS Method of Determination (Check any that apply.): ☑ Artifacts □ Features □ Soil □ Vegetation □ Topography □ Cut bank □ Animal burrow □ Excavation ☑ Property boundary □ Other (Explain):
Reliability of Determination: ☐ High ☑ Medium ☐ Low Explain: Site may extend outside property boundary.
Limitations (Check any that apply): ☑ Restricted access ☑ Paved/built over ☐ Site limits incompletely defined ☑ Disturbances ☐ Vegetation ☐ Other (Explain):
A2. Depth: ☐ None ☑ Unknown Method of Determination: *A3. Human Remains: ☐ Present ☑ Absent ☐ Possible ☐ Unknown (Explain):
*A4. Features (Number, briefly describe, indicate size, list associated cultural constituents, and show location of each feature on sketch map.):
*A5. Cultural Constituents (Describe and quantify artifacts, ecofacts, cultural residues, etc., not associated with features.):
35 sanitary cans, 24 church key open "beer" cans, 3 church key open "stubby" sanitary cans, 6 hole-in-top cans (3 13/16 by 2 14/16 in), 5 coffee cans, 3 metal can lids, 3 1-gallon paint cans, 2 motor oil cans, 19 aluminum top pull-tab cans, 1 non-aluminum top pull-tab can, 20 ½-gallon "juice" type sanitary cans with church key openings, 2 cone top cans, 10 crushed unidentifiable cans, 1 animal bone.
*A6. Were Specimens Collected? ☑ No ☐ Yes (If yes, attach Artifact Record or catalog and identify where specimens are curated.) *A7. Site Condition: ☐ Good ☑ Fair ☐ Poor (Describe disturbances.): Along the California Aqueduct ROW, disturbed by aqueduct construction. The artifacts are evenly dispersed and may have been spread out by earth-moving activities associated wit aqueduct construction.
*A8. Nearest Water (Type, distance, and direction.): Oro Grande Wash 200m E
*A9. Elevation: A10. Environmental Setting (Describe culturally relevant variables such as vegetation, fauna, soils, geology, landform, slope, aspect, exposuretc.): open desert near the West bank of the Oro Grande Wash.
A11. Historical Information: The 1956 USGS Baldy Mesa 7.5' topo shows a dirt road running through the site along the section lir. The Oro Grande Wash runs about 1200 feet southwest of the site, although the 1909 Hesperia 30' USGS map shows the Oro Grande Wash Road running directly through the site. The site is probably associated with dumping along these desert roads.
*A12. Age: ☐ Prehistoric ☐ Protohistoric ☐ 1542-1769 ☐ 1769-1848 ☐ 1848-1880 ☐ 1880-1914 ☐ 1914-1945 ☐ Post 1945 ☐ Undetermined Describe position in regional prehistoric chronology or factual historic dates if known: The artifacts appear date primarily to the second half of the 20th century, with the possible exception of the cone top cans and church-key opened beer cans, which may date as early as the late 1930s.
A13. Interpretations (Discuss data potential, function[s], ethnic affiliation, and other interpretations):
A14. Remarks:
A15. References (Documents, informants, maps, and other references):
A16. Photographs (List subjects, direction of view, and accession numbers or attach a Photograph Record.):
Original Media/Negatives Kept at: *A17. Form Prepared by: D. Tietjen Affiliation and Address: ESA 707 Wilshire Boulevard, Suite 1450 Los Angeles, CA 90017

State of Claifornia- The Resources Agency DEPARTMENT OF PARKS AND RECREATION

LOCATION MAP

Primary # 34021372

HRI#

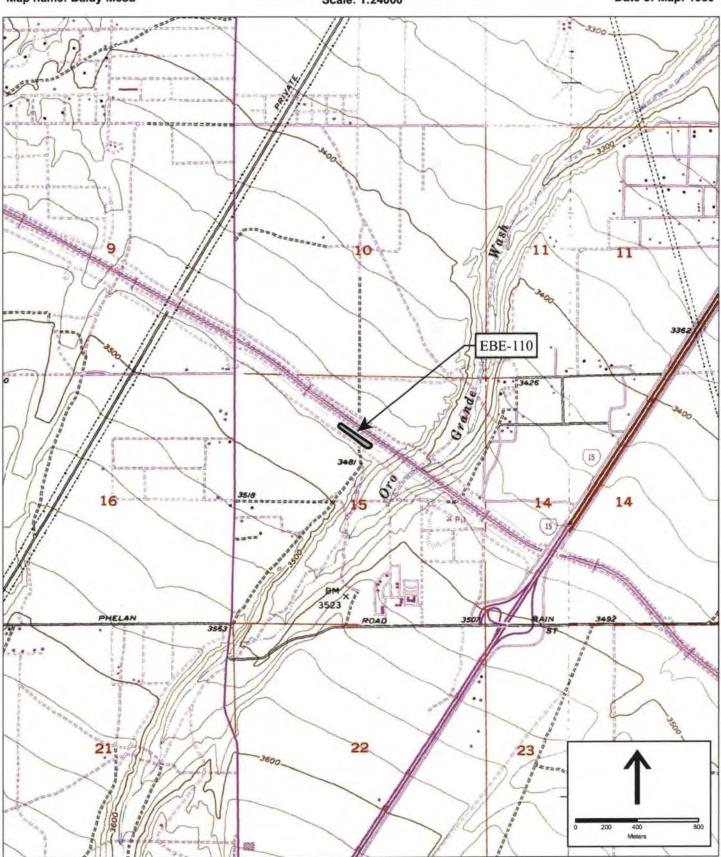
Trinomial SBR-B731 #

Page 3 of 4

* Resource Name or Number: EBE-110

*Map name: Baldy Mesa *Scale: 1:24000

*Date of Map: 1980



State of California-The Resources Agency DEPARTMENT OF PARKS AND RECREATION


SKETCH MAP

Primary # 36-021312 HRI#

Trinomial SBR-13731 H

Page 4 of 4

* Resource Name or Number: EBE-110



*Drawn By: D. Tietjen

DPR 523K (1/95)

*Date: 8 October 2009

* Required Information