Appendix J

AB 52 Consultation Letters



January 24, 2020

San Luis Obispo County Chumash Council Chief Mark Steven Vigil 1030 Ritchie Road Grover Beach, CA 93433

RE: AB 52 Consultation, Central Coast Blue Project, City of Pismo Beach, San Luis Obispo County,

California

Dear Chief Vigil:

The City of Pismo Beach is preparing an Environmental Impact Report for the proposed Central Coast Blue (CCB) Project. The CCB Project is a regional advanced purified water project intended to enhance supply reliability by reducing the Santa Maria Groundwater Basin's (SMGB) vulnerability to drought and seawater intrusion. The CCB Project includes construction of an advanced treatment facility, an advanced purified water storage tank, an equalization basin, a pump station, distribution pipelines, injection wells, monitoring wells, and one new production well. Water for the project would be sourced from two of the region's wastewater treatment facilities, the Pismo Beach and the South San Luis Obispo County Sanitation District (SSLOCSD) Wastewater Treatment Plants (WWTPs). The project would involve injection of advanced purified water into the SMGB via a series of seven injection wells to develop a seawater intrusion barrier. At this time, only the locations of the injection wells are known. Five injection wells would be installed at the Coastal Dunes RV Park and Campground in Oceano/Grover Beach, and two injection wells would be installed at the SSLOCSD WWTP in Oceano. The remaining project components would be constructed at yet to be determined locations in Grover Beach, Oceano, and the agricultural lands south of Oceano. The EIR will include a project-level analysis of the injection wells and a programmatic-level analysis for all other project components with locations that are yet to be determined. The proposed project is subject to the California Environmental Quality Act (CEQA).

The proposed project must comply with California Public Resources Code § 21080.3.1 (Assembly Bill [AB] 52 of 2014), which requires local governments to conduct meaningful consultation with California Native American tribes that have requested to be notified by lead agencies of proposed projects in the geographic area with which the tribe is traditionally and culturally affiliated.

The input of the San Luis Obispo County Chumash Council is important to the City's planning process. Under AB 52, you have 30 days from receipt of this letter to respond in writing if you wish you consult on the proposed project. If you require any additional information or have any questions, please contact me at 805-773-7044 or via e-mail at mdowning@pismobeach.org. Thank you for your assistance.

Sincerely,

Matthew Downing Planning Manager



January 24, 2020

yak tityu tityu yak tiłhini – Northern Chumash Tribe Mona Tucker, Chairperson 660 Camino Del Rey Arroyo Grande, CA 93420

RE: AB 52 Consultation, Central Coast Blue Project, City of Pismo Beach, San Luis Obispo County,

California

Dear Chairperson Tucker:

The City of Pismo Beach is preparing an Environmental Impact Report for the proposed Central Coast Blue (CCB) Project. The CCB Project is a regional advanced purified water project intended to enhance supply reliability by reducing the Santa Maria Groundwater Basin's (SMGB) vulnerability to drought and seawater intrusion. The CCB Project includes construction of an advanced treatment facility, an advanced purified water storage tank, an equalization basin, a pump station, distribution pipelines, injection wells, monitoring wells, and one new production well. Water for the project would be sourced from two of the region's wastewater treatment facilities, the Pismo Beach and the South San Luis Obispo County Sanitation District (SSLOCSD) Wastewater Treatment Plants (WWTPs). The project would involve injection of advanced purified water into the SMGB via a series of seven injection wells to develop a seawater intrusion barrier. At this time, only the locations of the injection wells are known. Five injection wells would be installed at the Coastal Dunes RV Park and Campground in Oceano/Grover Beach, and two injection wells would be installed at the SSLOCSD WWTP in Oceano. The remaining project components would be constructed at yet to be determined locations in Grover Beach, Oceano, and the agricultural lands south of Oceano. The EIR will include a project-level analysis of the injection wells and a programmatic-level analysis for all other project components with locations that are yet to be determined. The proposed project is subject to the California Environmental Quality Act (CEQA).

The proposed project must comply with California Public Resources Code § 21080.3.1 (Assembly Bill [AB] 52 of 2014), which requires local governments to conduct meaningful consultation with California Native American tribes that have requested to be notified by lead agencies of proposed projects in the geographic area with which the tribe is traditionally and culturally affiliated.

The input of the yak tityu tityu yak tiłhini – Northern Chumash Tribe is important to the City's planning process. Under AB 52, you have 30 days from receipt of this letter to respond in writing if you wish you consult on the proposed project. If you require any additional information or have any questions, please contact me at 805-773-7044 or via e-mail at mdowning@pismobeach.org. Thank you for your assistance.

Sincerely,

Matthew Downing Planning Manager



January 24, 2020

Northern Chumash Tribal Council Fred Collins, Spokesperson P.O. Box 6533 Los Osos, CA 93412

RE: AB 52 Consultation, Central Coast Blue Project, City of Pismo Beach, San Luis Obispo County,

California

Dear Mr. Collins:

The City of Pismo Beach is preparing an Environmental Impact Report for the proposed Central Coast Blue (CCB) Project. The CCB Project is a regional advanced purified water project intended to enhance supply reliability by reducing the Santa Maria Groundwater Basin's (SMGB) vulnerability to drought and seawater intrusion. The CCB Project includes construction of an advanced treatment facility, an advanced purified water storage tank, an equalization basin, a pump station, distribution pipelines, injection wells, monitoring wells, and one new production well. Water for the project would be sourced from two of the region's wastewater treatment facilities, the Pismo Beach and the South San Luis Obispo County Sanitation District (SSLOCSD) Wastewater Treatment Plants (WWTPs). The project would involve injection of advanced purified water into the SMGB via a series of seven injection wells to develop a seawater intrusion barrier. At this time, only the locations of the injection wells are known. Five injection wells would be installed at the Coastal Dunes RV Park and Campground in Oceano/Grover Beach, and two injection wells would be installed at the SSLOCSD WWTP in Oceano. The remaining project components would be constructed at yet to be determined locations in Grover Beach, Oceano, and the agricultural lands south of Oceano. The EIR will include a project-level analysis of the injection wells and a programmatic-level analysis for all other project components with locations that are yet to be determined. The proposed project is subject to the California Environmental Quality Act (CEQA).

The proposed project must comply with California Public Resources Code § 21080.3.1 (Assembly Bill [AB] 52 of 2014), which requires local governments to conduct meaningful consultation with California Native American tribes that have requested to be notified by lead agencies of proposed projects in the geographic area with which the tribe is traditionally and culturally affiliated.

The input of the Northern Chumash Tribal Council is important to the City's planning process. Under AB 52, you have 30 days from receipt of this letter to respond in writing if you wish you consult on the proposed project. If you require any additional information or have any questions, please contact me at 805-773-7044 or via e-mail at mdowning@pismobeach.org. Thank you for your assistance.

Sincerely,

Matthew Downing Planning Manager



January 24, 2020

Barbareño/Ventureño Band of Mission Indians Julie Lynn Tumamait-Stenslie, Chair 365 North Poli Ave Ojai, CA 93023

RE: AB 52 Consultation, Central Coast Blue Project, City of Pismo Beach, San Luis Obispo County, California

Dear Chairperson Tumamait-Stenslie:

The City of Pismo Beach is preparing an Environmental Impact Report for the proposed Central Coast Blue (CCB) Project. The CCB Project is a regional advanced purified water project intended to enhance supply reliability by reducing the Santa Maria Groundwater Basin's (SMGB) vulnerability to drought and seawater intrusion. The CCB Project includes construction of an advanced treatment facility, an advanced purified water storage tank, an equalization basin, a pump station, distribution pipelines, injection wells, monitoring wells, and one new production well. Water for the project would be sourced from two of the region's wastewater treatment facilities, the Pismo Beach and the South San Luis Obispo County Sanitation District (SSLOCSD) Wastewater Treatment Plants (WWTPs). The project would involve injection of advanced purified water into the SMGB via a series of seven injection wells to develop a seawater intrusion barrier. At this time, only the locations of the injection wells are known. Five injection wells would be installed at the Coastal Dunes RV Park and Campground in Oceano/Grover Beach, and two injection wells would be installed at the SSLOCSD WWTP in Oceano. The remaining project components would be constructed at yet to be determined locations in Grover Beach, Oceano, and the agricultural lands south of Oceano. The EIR will include a project-level analysis of the injection wells and a programmatic-level analysis for all other project components with locations that are yet to be determined. The proposed project is subject to the California Environmental Quality Act (CEQA).

The proposed project must comply with California Public Resources Code § 21080.3.1 (Assembly Bill [AB] 52 of 2014), which requires local governments to conduct meaningful consultation with California Native American tribes that have requested to be notified by lead agencies of proposed projects in the geographic area with which the tribe is traditionally and culturally affiliated.

The input of the Barbareño/Ventureño Band of Mission Indians is important to the City's planning process. Under AB 52, you have 30 days from receipt of this letter to respond in writing if you wish you consult on the proposed project. If you require any additional information or have any questions, please contact me at 805-773-7044 or via e-mail at mdowning@pismobeach.org. Thank you for your assistance.

Sincerely,

Matthew Downing Planning Manager



January 24, 2020

Salinan Tribe of Monterey, San Luis Obispo Counties Fredrick Segobia, Tribal Representative 7070 Morro Road, Suite A Atascadero, CA 93422

RE: AB 52 Consultation, Central Coast Blue Project, City of Pismo Beach, San Luis Obispo County, California

Dear Representative Segobia:

The City of Pismo Beach is preparing an Environmental Impact Report for the proposed Central Coast Blue (CCB) Project. The CCB Project is a regional advanced purified water project intended to enhance supply reliability by reducing the Santa Maria Groundwater Basin's (SMGB) vulnerability to drought and seawater intrusion. The CCB Project includes construction of an advanced treatment facility, an advanced purified water storage tank, an equalization basin, a pump station, distribution pipelines, injection wells, monitoring wells, and one new production well. Water for the project would be sourced from two of the region's wastewater treatment facilities, the Pismo Beach and the South San Luis Obispo County Sanitation District (SSLOCSD) Wastewater Treatment Plants (WWTPs). The project would involve injection of advanced purified water into the SMGB via a series of seven injection wells to develop a seawater intrusion barrier. At this time, only the locations of the injection wells are known. Five injection wells would be installed at the Coastal Dunes RV Park and Campground in Oceano/Grover Beach, and two injection wells would be installed at the SSLOCSD WWTP in Oceano. The remaining project components would be constructed at yet to be determined locations in Grover Beach, Oceano, and the agricultural lands south of Oceano. The EIR will include a project-level analysis of the injection wells and a programmatic-level analysis for all other project components with locations that are yet to be determined. The proposed project is subject to the California Environmental Quality Act (CEQA).

The proposed project must comply with California Public Resources Code § 21080.3.1 (Assembly Bill [AB] 52 of 2014), which requires local governments to conduct meaningful consultation with California Native American tribes that have requested to be notified by lead agencies of proposed projects in the geographic area with which the tribe is traditionally and culturally affiliated.

The input of the Salinan Tribe of Monterey, San Luis Obispo Counties is important to the City's planning process. Under AB 52, you have 30 days from receipt of this letter to respond in writing if you wish you consult on the proposed project. If you require any additional information or have any questions, please contact me at 805-773-7044 or via e-mail at mdowning@pismobeach.org. Thank you for your assistance.

Sincerely,

Matthew Downing Planning Manager



January 24, 2020

Xolon-Salinan Tribe Karen White P.O. Box 7045 Spreckels, CA 93962

RE: AB 52 Consultation, Central Coast Blue Project, City of Pismo Beach, San Luis Obispo County,

California

Dear Ms. White:

The City of Pismo Beach is preparing an Environmental Impact Report for the proposed Central Coast Blue (CCB) Project. The CCB Project is a regional advanced purified water project intended to enhance supply reliability by reducing the Santa Maria Groundwater Basin's (SMGB) vulnerability to drought and seawater intrusion. The CCB Project includes construction of an advanced treatment facility, an advanced purified water storage tank, an equalization basin, a pump station, distribution pipelines, injection wells, monitoring wells, and one new production well. Water for the project would be sourced from two of the region's wastewater treatment facilities, the Pismo Beach and the South San Luis Obispo County Sanitation District (SSLOCSD) Wastewater Treatment Plants (WWTPs). The project would involve injection of advanced purified water into the SMGB via a series of seven injection wells to develop a seawater intrusion barrier. At this time, only the locations of the injection wells are known. Five injection wells would be installed at the Coastal Dunes RV Park and Campground in Oceano/Grover Beach, and two injection wells would be installed at the SSLOCSD WWTP in Oceano. The remaining project components would be constructed at yet to be determined locations in Grover Beach, Oceano, and the agricultural lands south of Oceano. The EIR will include a project-level analysis of the injection wells and a programmatic-level analysis for all other project components with locations that are yet to be determined. The proposed project is subject to the California Environmental Quality Act (CEQA).

The proposed project must comply with California Public Resources Code § 21080.3.1 (Assembly Bill [AB] 52 of 2014), which requires local governments to conduct meaningful consultation with California Native American tribes that have requested to be notified by lead agencies of proposed projects in the geographic area with which the tribe is traditionally and culturally affiliated.

The input of Xolon-Salinan Tribe is important to the City's planning process. Under AB 52, you have 30 days from receipt of this letter to respond in writing if you wish you consult on the proposed project. If you require any additional information or have any questions, please contact me at 805-773-7044 or via e-mail at mdowning@pismobeach.org. Thank you for your assistance.

Sincerely,

Matthew Downing Planning Manager



January 24, 2020

Coastal Band of the Chumash Nation Gino Altamirano, Chairperson P.O. Box 4464 Santa Barbara, CA 93140

RE: AB 52 Consultation, Central Coast Blue Project, City of Pismo Beach, San Luis Obispo County, California

Dear Chairperson Altamirano:

The City of Pismo Beach is preparing an Environmental Impact Report for the proposed Central Coast Blue (CCB) Project. The CCB Project is a regional advanced purified water project intended to enhance supply reliability by reducing the Santa Maria Groundwater Basin's (SMGB) vulnerability to drought and seawater intrusion. The CCB Project includes construction of an advanced treatment facility, an advanced purified water storage tank, an equalization basin, a pump station, distribution pipelines, injection wells, monitoring wells, and one new production well. Water for the project would be sourced from two of the region's wastewater treatment facilities, the Pismo Beach and the South San Luis Obispo County Sanitation District (SSLOCSD) Wastewater Treatment Plants (WWTPs). The project would involve injection of advanced purified water into the SMGB via a series of seven injection wells to develop a seawater intrusion barrier. At this time, only the locations of the injection wells are known. Five injection wells would be installed at the Coastal Dunes RV Park and Campground in Oceano/Grover Beach, and two injection wells would be installed at the SSLOCSD WWTP in Oceano. The remaining project components would be constructed at yet to be determined locations in Grover Beach, Oceano, and the agricultural lands south of Oceano. The EIR will include a project-level analysis of the injection wells and a programmatic-level analysis for all other project components with locations that are yet to be determined. The proposed project is subject to the California Environmental Quality Act (CEQA).

The proposed project must comply with California Public Resources Code § 21080.3.1 (Assembly Bill [AB] 52 of 2014), which requires local governments to conduct meaningful consultation with California Native American tribes that have requested to be notified by lead agencies of proposed projects in the geographic area with which the tribe is traditionally and culturally affiliated.

The input of the Coastal Band of the Chumash Nation is important to the City's planning process. Under AB 52, you have 30 days from receipt of this letter to respond in writing if you wish you consult on the proposed project. If you require any additional information or have any questions, please contact me at 805-773-7044 or via e-mail at mdowning@pismobeach.org. Thank you for your assistance.

Sincerely,

Matthew Downing Planning Manager



January 24, 2020

Santa Ynez Band of Chumash Indians Kenneth Kahn, Chairperson P.O. Box 517 Santa Ynez, CA 93460

RE: AB 52 Consultation, Central Coast Blue Project, City of Pismo Beach, San Luis Obispo County,

California

Dear Chairperson Kahn:

The City of Pismo Beach is preparing an Environmental Impact Report for the proposed Central Coast Blue (CCB) Project. The CCB Project is a regional advanced purified water project intended to enhance supply reliability by reducing the Santa Maria Groundwater Basin's (SMGB) vulnerability to drought and seawater intrusion. The CCB Project includes construction of an advanced treatment facility, an advanced purified water storage tank, an equalization basin, a pump station, distribution pipelines, injection wells, monitoring wells, and one new production well. Water for the project would be sourced from two of the region's wastewater treatment facilities, the Pismo Beach and the South San Luis Obispo County Sanitation District (SSLOCSD) Wastewater Treatment Plants (WWTPs). The project would involve injection of advanced purified water into the SMGB via a series of seven injection wells to develop a seawater intrusion barrier. At this time, only the locations of the injection wells are known. Five injection wells would be installed at the Coastal Dunes RV Park and Campground in Oceano/Grover Beach, and two injection wells would be installed at the SSLOCSD WWTP in Oceano. The remaining project components would be constructed at yet to be determined locations in Grover Beach, Oceano, and the agricultural lands south of Oceano. The EIR will include a project-level analysis of the injection wells and a programmatic-level analysis for all other project components with locations that are yet to be determined. The proposed project is subject to the California Environmental Quality Act (CEQA).

The proposed project must comply with California Public Resources Code § 21080.3.1 (Assembly Bill [AB] 52 of 2014), which requires local governments to conduct meaningful consultation with California Native American tribes that have requested to be notified by lead agencies of proposed projects in the geographic area with which the tribe is traditionally and culturally affiliated.

The input of the Santa Ynez Band of Chumash Indians is important to the City's planning process. Under AB 52, you have 30 days from receipt of this letter to respond in writing if you wish you consult on the proposed project. If you require any additional information or have any questions, please contact me at 805-773-7044 or via e-mail at mdowning@pismobeach.org. Thank you for your assistance.

Sincerely,

Matthew Downing Planning Manager



January 24, 2020

Chumash Council of Bakersfield Julio Quair, Chairperson 729 Texas Street Bakersfield, CA 93307

RE: AB 52 Consultation, Central Coast Blue Project, City of Pismo Beach, San Luis Obispo County,

California

Dear Chairperson Quair:

The City of Pismo Beach is preparing an Environmental Impact Report for the proposed Central Coast Blue (CCB) Project. The CCB Project is a regional advanced purified water project intended to enhance supply reliability by reducing the Santa Maria Groundwater Basin's (SMGB) vulnerability to drought and seawater intrusion. The CCB Project includes construction of an advanced treatment facility, an advanced purified water storage tank, an equalization basin, a pump station, distribution pipelines, injection wells, monitoring wells, and one new production well. Water for the project would be sourced from two of the region's wastewater treatment facilities, the Pismo Beach and the South San Luis Obispo County Sanitation District (SSLOCSD) Wastewater Treatment Plants (WWTPs). The project would involve injection of advanced purified water into the SMGB via a series of seven injection wells to develop a seawater intrusion barrier. At this time, only the locations of the injection wells are known. Five injection wells would be installed at the Coastal Dunes RV Park and Campground in Oceano/Grover Beach, and two injection wells would be installed at the SSLOCSD WWTP in Oceano. The remaining project components would be constructed at yet to be determined locations in Grover Beach, Oceano, and the agricultural lands south of Oceano. The EIR will include a project-level analysis of the injection wells and a programmatic-level analysis for all other project components with locations that are yet to be determined. The proposed project is subject to the California Environmental Quality Act (CEQA).

The proposed project must comply with California Public Resources Code § 21080.3.1 (Assembly Bill [AB] 52 of 2014), which requires local governments to conduct meaningful consultation with California Native American tribes that have requested to be notified by lead agencies of proposed projects in the geographic area with which the tribe is traditionally and culturally affiliated.

The input of the Chumash Council of Bakersfield is important to the City's planning process. Under AB 52, you have 30 days from receipt of this letter to respond in writing if you wish you consult on the proposed project. If you require any additional information or have any questions, please contact me at 805-773-7044 or via e-mail at mdowning@pismobeach.org. Thank you for your assistance.

Sincerely,

Matthew Downing Planning Manager



April 10, 2020

San Luis Obispo County Chumash Council Chief Mark Steven Vigil 1030 Ritchie Road Grover Beach, CA 93433

RE: Supplemental AB 52 Consultation, Central Coast Blue Project, City of Pismo Beach, San Luis Obispo County, California

Dear Chief Vigil:

Table 2-1 Known Locations of Project Components

Project Component	APN	Address/Description	Existing Use
ATF Complex and MW-3D/3E	060-543-016	980 Huber Street (between Huber Street and Barca Street approximately 120 feet north of Calvin Court), Grover Beach ¹	An approximately 1.5-acre parcel that contains several unpaved storage yards separated with chain link fencing that are used for the storage of automobiles, trucks, recreational vehicles, storage containers, boats,

Project Component	APN	Address/Description	Existing Use
			trailers and miscellaneous equipment storage. Northwestern portion of the parcel occupied by American Roof Removal/American Roofing Co.
W-1	060-267-001	West of the western terminus of Manhattan Avenue, Grover Beach	Coastal Dunes RV Park and Campground
W-2A and -2B and MW-2A/2B/2C	060-323-004	West of South 4th Street between Trouville Avenue and Farroll Road, Grover Beach	Coastal Dunes RV Park and Campground
IW-3	061-111-018	Northeast of intersection of SR 1 and Coolidge Drive, Oceano	Coastal Dunes RV Park and Campground
W-4	061-111-017	East of SR 1 between Truman Drive and Pershing Drive, Oceano	Coastal Dunes RV Park and Campground
IW-5A and -5B and MW-5A/5B/5C	061-093-047	1600 Aloha Place, Oceano	SSLOCSD WWTP
MW-1A/1B	060-193-022	Northeast corner of Longbranch Avenue and South 6th Street, Grover Beach	Undeveloped land
MW-1C/1D	Public right-of-way of Manhattan Avenue	Manhattan Avenue right-of- way west of South 4th Street, Grover Beach	Paved roadway
MW-2D/2E/2F	Public right-of-way of South 6 th Street	South 6th Street right-of-way between Mentone Avenue and Farroll Road, Grover Beach	Paved roadway
MW-3A/3B	Public right-of-way of South 4 th Street	South 4th Street right-of-way between Leoni Drive and Calvin Court, Grover Beach	Paved roadway
MW-4A/4B	061-111-017	East of the eastern terminus of Pier Avenue, Oceano	Coastal Dunes RV Park and Campground
MW-4C/4D	060-591-018	West of the western terminus of The Pike, Grover Beach	Stormwater detention basin
MW-5D/5E/5F	062-271-006	1650 Front Street, Oceano	Oceano Depot
Water Distribution Pipelines	Public rights-of-way of Barca Street, South 4 th Street, Calvin Court, SR 1, Coolidge Drive, Norswing Drive, Pershing Drive, and Mendel Drive	Barca Street, South 4 th Street, Calvin Court, SR 1, Coolidge Drive, Norswing Drive, Pershing Drive, and Mendel Drive in Oceano and Grover Beach	Paved roadways
	061-093-047	1600 Aloha Place, Oceano	SSLOCSD WWTP
	061-093-044	561 Air Park Drive, Oceano	Oceano County Airport
	061-111-017 and -018	East of intersection of SR 1 and Coolidge Drive, Oceano	Coastal Dunes RV Park and Campground
	061-111-019, -021 and -022	East of intersection of SR 1 and Coolidge Drive, Oceano	Union Pacific Railroad track

APN = Assessor's Parcel Number; ATF = advanced treatment facility; IW = injection well; MW = monitoring well; SSLOCSD = South San Luis Obispo County Sanitation District; WWTP = wastewater treatment plant

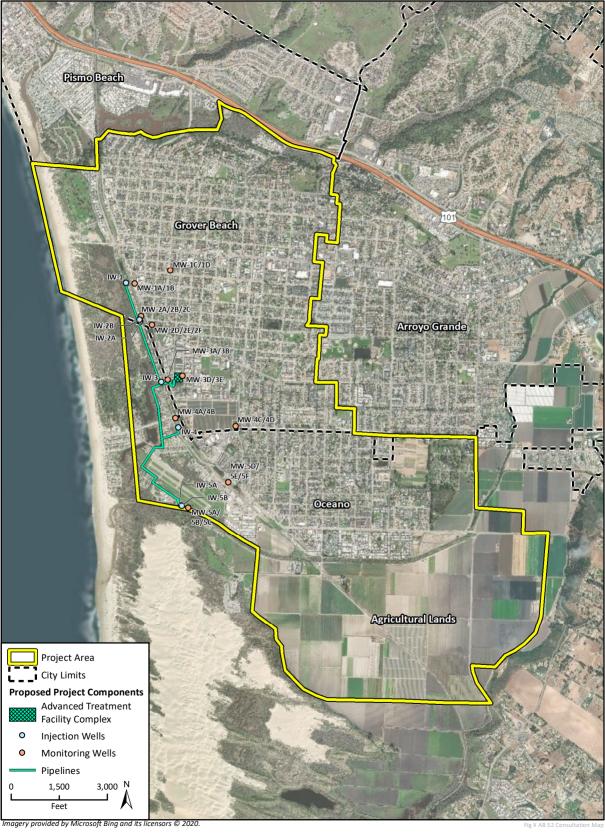
The proposed project must comply with California Public Resources Code § 21080.3.1 (Assembly Bill [AB] 52 of 2014), which requires local governments to conduct meaningful consultation with California Native American tribes that have requested to be notified by lead agencies of proposed projects in the geographic area with which the tribe is traditionally and culturally affiliated.

The input of the San Luis Obispo County Chumash Council is important to the City's planning process. Under AB 52, you have 30 days from receipt of this letter to respond in writing if you wish you consult on the proposed project. If you require any additional information or have any questions, please contact me at 805-773-7044 or via e-mail at mdowning@pismobeach.org. Thank you for your assistance.

Sincerely,

Matthew Downing, Aler Planning Manager

¹ A sign on one of the gates that provides access to this parcel identifies the site address as 980 Huber Street.





April 10, 2020

yak tityu tityu yak tiłhini – Northern Chumash Tribe Mona Tucker, Chairperson 660 Camino Del Rey Arroyo Grande, CA 93420

RE: Supplemental AB 52 Consultation, Central Coast Blue Project, City of Pismo Beach, San Luis Obispo County, California

Dear Chairperson Tucker:

Table 2-2 Known Locations of Project Components

Project Component	APN	Address/Description	Existing Use
ATF Complex and MW-3D/3E	060-543-016	980 Huber Street (between Huber Street and Barca Street approximately 120 feet north of Calvin Court), Grover Beach ¹	An approximately 1.5-acre parcel that contains several unpaved storage yards separated with chain link fencing that are used for the storage of automobiles, trucks, recreational vehicles, storage containers, boats,

Project Component	APN	Address/Description	Existing Use
			trailers and miscellaneous equipment storage. Northwestern portion of the parcel occupied by American Roof Removal/American Roofing Co.
IW-1	060-267-001	West of the western terminus of Manhattan Avenue, Grover Beach	Coastal Dunes RV Park and Campground
IW-2A and -2B and MW-2A/2B/2C	060-323-004	West of South 4th Street between Trouville Avenue and Farroll Road, Grover Beach	Coastal Dunes RV Park and Campground
IW-3	061-111-018	Northeast of intersection of SR 1 and Coolidge Drive, Oceano	Coastal Dunes RV Park and Campground
IW-4	061-111-017	East of SR 1 between Truman Drive and Pershing Drive, Oceano	Coastal Dunes RV Park and Campground
IW-5A and -5B and MW-5A/5B/5C	061-093-047	1600 Aloha Place, Oceano	SSLOCSD WWTP
MW-1A/1B	060-193-022	Northeast corner of Longbranch Avenue and South 6th Street, Grover Beach	Undeveloped land
MW-1C/1D	Public right-of-way of Manhattan Avenue	Manhattan Avenue right-of- way west of South 4th Street, Grover Beach	Paved roadway
MW-2D/2E/2F	Public right-of-way of South 6 th Street	South 6th Street right-of-way between Mentone Avenue and Farroll Road, Grover Beach	Paved roadway
MW-3A/3B	Public right-of-way of South 4 th Street	South 4th Street right-of-way between Leoni Drive and Calvin Court, Grover Beach	Paved roadway
MW-4A/4B	061-111-017	East of the eastern terminus of Pier Avenue, Oceano	Coastal Dunes RV Park and Campground
MW-4C/4D	060-591-018	West of the western terminus of The Pike, Grover Beach	Stormwater detention basin
MW-5D/5E/5F	062-271-006	1650 Front Street, Oceano	Oceano Depot
Water Distribution Pipelines	Public rights-of-way of Barca Street, South 4 th Street, Calvin Court, SR 1, Coolidge Drive, Norswing Drive, Pershing Drive, and Mendel Drive	Barca Street, South 4 th Street, Calvin Court, SR 1, Coolidge Drive, Norswing Drive, Pershing Drive, and Mendel Drive in Oceano and Grover Beach	Paved roadways
	061-093-047	1600 Aloha Place, Oceano	SSLOCSD WWTP
	061-093-044	561 Air Park Drive, Oceano	Oceano County Airport
	061-111-017 and -018	East of intersection of SR 1 and Coolidge Drive, Oceano	Coastal Dunes RV Park and Campground
	061-111-019, -021 and -022	East of intersection of SR 1 and Coolidge Drive, Oceano	Union Pacific Railroad track

APN = Assessor's Parcel Number; ATF = advanced treatment facility; IW = injection well; MW = monitoring well; SSLOCSD = South San Luis Obispo County Sanitation District; WWTP = wastewater treatment plant


The proposed project must comply with California Public Resources Code § 21080.3.1 (Assembly Bill [AB] 52 of 2014), which requires local governments to conduct meaningful consultation with California Native American tribes that have requested to be notified by lead agencies of proposed projects in the geographic area with which the tribe is traditionally and culturally affiliated.

The input of the yak tityu tityu yak tiłhini – Northern Chumash Tribe is important to the City's planning process. Under AB 52, you have 30 days from receipt of this letter to respond in writing if you wish you consult on the proposed project. If you require any additional information or have any questions, please contact me at 805-773-7044 or via e-mail at mdowning@pismobeach.org. Thank you for your assistance.

Sincerely,

Matthew Downing, Al-Planning Manager

 $^{^{1}}$ A sign on one of the gates that provides access to this parcel identifies the site address as 980 Huber Street.





April 10, 2020

Northern Chumash Tribal Council Fred Collins, Spokesperson P.O. Box 6533 Los Osos, CA 93412

RE: Supplemental AB 52 Consultation, Central Coast Blue Project, City of Pismo Beach, San Luis Obispo County, California

Dear Mr. Collins:

Table 2-3 Known Locations of Project Components

Project Component	APN	Address/Description	Existing Use
ATF Complex and MW-3D/3E	060-543-016	980 Huber Street (between Huber Street and Barca Street approximately 120 feet north of Calvin Court), Grover Beach ¹	An approximately 1.5-acre parcel that contains several unpaved storage yards separated with chain link fencing that are used for the storage of automobiles, trucks, recreational vehicles, storage containers, boats,

Project Component	APN	Address/Description	Existing Use
			trailers and miscellaneous equipment storage. Northwestern portion of the parcel occupied by American Roof Removal/American Roofing Co.
IW-1	060-267-001	West of the western terminus of Manhattan Avenue, Grover Beach	Coastal Dunes RV Park and Campground
IW-2A and -2B and MW-2A/2B/2C	060-323-004	West of South 4th Street between Trouville Avenue and Farroll Road, Grover Beach	Coastal Dunes RV Park and Campground
IW-3	061-111-018	Northeast of intersection of SR 1 and Coolidge Drive, Oceano	Coastal Dunes RV Park and Campground
IW-4	061-111-017	East of SR 1 between Truman Drive and Pershing Drive, Oceano	Coastal Dunes RV Park and Campground
IW-5A and -5B and MW-5A/5B/5C	061-093-047	1600 Aloha Place, Oceano	SSLOCSD WWTP
MW-1A/1B	060-193-022	Northeast corner of Longbranch Avenue and South 6th Street, Grover Beach	Undeveloped land
MW-1C/1D	Public right-of-way of Manhattan Avenue	Manhattan Avenue right-of- way west of South 4th Street, Grover Beach	Paved roadway
MW-2D/2E/2F	Public right-of-way of South 6 th Street	South 6th Street right-of-way between Mentone Avenue and Farroll Road, Grover Beach	Paved roadway
MW-3A/3B	Public right-of-way of South 4 th Street	South 4th Street right-of-way between Leoni Drive and Calvin Court, Grover Beach	Paved roadway
MW-4A/4B	061-111-017	East of the eastern terminus of Pier Avenue, Oceano	Coastal Dunes RV Park and Campground
MW-4C/4D	060-591-018	West of the western terminus of The Pike, Grover Beach	Stormwater detention basin
MW-5D/5E/5F	062-271-006	1650 Front Street, Oceano	Oceano Depot
Water Distribution Pipelines	Public rights-of-way of Barca Street, South 4 th Street, Calvin Court, SR 1, Coolidge Drive, Norswing Drive, Pershing Drive, and Mendel Drive	Barca Street, South 4 th Street, Calvin Court, SR 1, Coolidge Drive, Norswing Drive, Pershing Drive, and Mendel Drive in Oceano and Grover Beach	Paved roadways
	061-093-047	1600 Aloha Place, Oceano	SSLOCSD WWTP
	061-093-044	561 Air Park Drive, Oceano	Oceano County Airport
	061-111-017 and -018	East of intersection of SR 1 and Coolidge Drive, Oceano	Coastal Dunes RV Park and Campground
	061-111-019, -021 and -022	East of intersection of SR 1 and Coolidge Drive, Oceano	Union Pacific Railroad track

APN = Assessor's Parcel Number; ATF = advanced treatment facility; IW = injection well; MW = monitoring well; SSLOCSD = South San Luis Obispo County Sanitation District; WWTP = wastewater treatment plant


The proposed project must comply with California Public Resources Code § 21080.3.1 (Assembly Bill [AB] 52 of 2014), which requires local governments to conduct meaningful consultation with California Native American tribes that have requested to be notified by lead agencies of proposed projects in the geographic area with which the tribe is traditionally and culturally affiliated.

The input of the Northern Chumash Tribal Council is important to the City's planning process. Under AB 52, you have 30 days from receipt of this letter to respond in writing if you wish you consult on the proposed project. If you require any additional information or have any questions, please contact me at 805-773-7044 or via e-mail at mdowning@pismobeach.org. Thank you for your assistance.

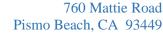
Sincerely,

Matthew Downing, Aler Planning Manager

 $^{^{1}}$ A sign on one of the gates that provides access to this parcel identifies the site address as 980 Huber Street.



City of Pismo Beach





Community Development Department - Planning Division

April 10, 2020

Barbareño/Ventureño Band of Mission Indians Julie Lynn Tumamait-Stenslie, Chair 365 North Poli Ave Ojai, CA 93023

RE: Supplemental AB 52 Consultation, Central Coast Blue Project, City of Pismo Beach, San Luis Obispo County, California

Dear Chairperson Tumamait-Stenslie:

Table 2-4 Known Locations of Project Components

Project Component	APN	Address/Description	Existing Use
ATF Complex and MW-3D/3E	060-543-016	980 Huber Street (between Huber Street and Barca Street approximately 120 feet north of Calvin Court), Grover Beach ¹	An approximately 1.5-acre parcel that contains several unpaved storage yards separated with chain link fencing that are used for the storage of automobiles, trucks, recreational vehicles,

Project Component	APN	Address/Description	Existing Use
			storage containers, boats, trailers and miscellaneous equipment storage. Northwestern portion of the parcel occupied by American Roof Removal/American Roofing Co.
IW-1	060-267-001	West of the western terminus of Manhattan Avenue, Grover Beach	Coastal Dunes RV Park and Campground
IW-2A and -2B and MW-2A/2B/2C	060-323-004	West of South 4th Street between Trouville Avenue and Farroll Road, Grover Beach	Coastal Dunes RV Park and Campground
IW-3	061-111-018	Northeast of intersection of SR 1 and Coolidge Drive, Oceano	Coastal Dunes RV Park and Campground
IW-4	061-111-017	East of SR 1 between Truman Drive and Pershing Drive, Oceano	Coastal Dunes RV Park and Campground
IW-5A and -5B and MW-5A/5B/5C	061-093-047	1600 Aloha Place, Oceano	SSLOCSD WWTP
MW-1A/1B	060-193-022	Northeast corner of Longbranch Avenue and South 6th Street, Grover Beach	Undeveloped land
MW-1C/1D	Public right-of-way of Manhattan Avenue	Manhattan Avenue right-of- way west of South 4th Street, Grover Beach	Paved roadway
MW-2D/2E/2F	Public right-of-way of South 6 th Street	South 6th Street right-of-way between Mentone Avenue and Farroll Road, Grover Beach	Paved roadway
MW-3A/3B	Public right-of-way of South 4 th Street	South 4th Street right-of-way between Leoni Drive and Calvin Court, Grover Beach	Paved roadway
MW-4A/4B	061-111-017	East of the eastern terminus of Pier Avenue, Oceano	Coastal Dunes RV Park and Campground
MW-4C/4D	060-591-018	West of the western terminus of The Pike, Grover Beach	Stormwater detention basin
MW-5D/5E/5F	062-271-006	1650 Front Street, Oceano	Oceano Depot
Water Distribution Pipelines	Public rights-of-way of Barca Street, South 4 th Street, Calvin Court, SR 1, Coolidge Drive, Norswing Drive, Pershing Drive, and Mendel Drive	Barca Street, South 4 th Street, Calvin Court, SR 1, Coolidge Drive, Norswing Drive, Pershing Drive, and Mendel Drive in Oceano and Grover Beach	Paved roadways
	061-093-047	1600 Aloha Place, Oceano	SSLOCSD WWTP
	061-093-044	561 Air Park Drive, Oceano	Oceano County Airport
	061-111-017 and -018	East of intersection of SR 1 and Coolidge Drive, Oceano	Coastal Dunes RV Park and Campground
	061-111-019, -021 and -022	East of intersection of SR 1	Union Pacific Railroad track

Project Component	APN	Address/Description	Existing Use
		and Coolidge Drive, Oceano	

APN = Assessor's Parcel Number; ATF = advanced treatment facility; IW = injection well; MW = monitoring well; SSLOCSD = South San Luis Obispo County Sanitation District; WWTP = wastewater treatment plant


The proposed project must comply with California Public Resources Code § 21080.3.1 (Assembly Bill [AB] 52 of 2014), which requires local governments to conduct meaningful consultation with California Native American tribes that have requested to be notified by lead agencies of proposed projects in the geographic area with which the tribe is traditionally and culturally affiliated.

The input of the Barbareño/Ventureño Band of Mission Indians is important to the City's planning process. Under AB 52, you have 30 days from receipt of this letter to respond in writing if you wish you consult on the proposed project. If you require any additional information or have any questions, please contact me at 805-773-7044 or via e-mail at mdowning@pismobeach.org. Thank you for your assistance.

Sincerely,

Matthew Downing, Alei Planning Manager

¹ A sign on one of the gates that provides access to this parcel identifies the site address as 980 Huber Street.





April 10, 2020

Salinan Tribe of Monterey, San Luis Obispo Counties Fredrick Segobia, Tribal Representative 7070 Morro Road, Suite A Atascadero, CA 93422

RE: Supplemental AB 52 Consultation, Central Coast Blue Project, City of Pismo Beach, San Luis Obispo County, California

Dear Representative Segobia:

Table 2-5 Known Locations of Project Components

Project Component	APN	Address/Description	Existing Use
ATF Complex and MW-3D/3E	060-543-016	980 Huber Street (between Huber Street and Barca Street approximately 120 feet north of Calvin Court), Grover Beach ¹	An approximately 1.5-acre parcel that contains several unpaved storage yards separated with chain link fencing that are used for the storage of automobiles, trucks, recreational vehicles, storage containers, boats,

Project Component	APN	Address/Description	Existing Use
			trailers and miscellaneous equipment storage. Northwestern portion of the parcel occupied by American Roof Removal/American Roofing Co.
IW-1	060-267-001	West of the western terminus of Manhattan Avenue, Grover Beach	Coastal Dunes RV Park and Campground
IW-2A and -2B and MW-2A/2B/2C	060-323-004	West of South 4th Street between Trouville Avenue and Farroll Road, Grover Beach	Coastal Dunes RV Park and Campground
IW-3	061-111-018	Northeast of intersection of SR 1 and Coolidge Drive, Oceano	Coastal Dunes RV Park and Campground
IW-4	061-111-017	East of SR 1 between Truman Drive and Pershing Drive, Oceano	Coastal Dunes RV Park and Campground
IW-5A and -5B and MW-5A/5B/5C	061-093-047	1600 Aloha Place, Oceano	SSLOCSD WWTP
MW-1A/1B	060-193-022	Northeast corner of Longbranch Avenue and South 6th Street, Grover Beach	Undeveloped land
MW-1C/1D	Public right-of-way of Manhattan Avenue	Manhattan Avenue right-of- way west of South 4th Street, Grover Beach	Paved roadway
MW-2D/2E/2F	Public right-of-way of South 6 th Street	South 6th Street right-of-way between Mentone Avenue and Farroll Road, Grover Beach	Paved roadway
MW-3A/3B	Public right-of-way of South 4 th Street	South 4th Street right-of-way between Leoni Drive and Calvin Court, Grover Beach	Paved roadway
MW-4A/4B	061-111-017	East of the eastern terminus of Pier Avenue, Oceano	Coastal Dunes RV Park and Campground
MW-4C/4D	060-591-018	West of the western terminus of The Pike, Grover Beach	Stormwater detention basin
MW-5D/5E/5F	062-271-006	1650 Front Street, Oceano	Oceano Depot
Water Distribution Pipelines	Public rights-of-way of Barca Street, South 4 th Street, Calvin Court, SR 1, Coolidge Drive, Norswing Drive, Pershing Drive, and Mendel Drive	Barca Street, South 4 th Street, Calvin Court, SR 1, Coolidge Drive, Norswing Drive, Pershing Drive, and Mendel Drive in Oceano and Grover Beach	Paved roadways
	061-093-047	1600 Aloha Place, Oceano	SSLOCSD WWTP
	061-093-044	561 Air Park Drive, Oceano	Oceano County Airport
	061-111-017 and -018	East of intersection of SR 1 and Coolidge Drive, Oceano	Coastal Dunes RV Park and Campground
	061-111-019, -021 and -022	East of intersection of SR 1 and Coolidge Drive, Oceano	Union Pacific Railroad track

APN = Assessor's Parcel Number; ATF = advanced treatment facility; IW = injection well; MW = monitoring well; SSLOCSD = South San Luis Obispo County Sanitation District; WWTP = wastewater treatment plant


The proposed project must comply with California Public Resources Code § 21080.3.1 (Assembly Bill [AB] 52 of 2014), which requires local governments to conduct meaningful consultation with California Native American tribes that have requested to be notified by lead agencies of proposed projects in the geographic area with which the tribe is traditionally and culturally affiliated.

The input of the Salinan Tribe of Monterey, San Luis Obispo Counties is important to the City's planning process. Under AB 52, you have 30 days from receipt of this letter to respond in writing if you wish you consult on the proposed project. If you require any additional information or have any questions, please contact me at 805-773-7044 or via e-mail at mdowning@pismobeach.org. Thank you for your assistance.

Sincerely,

Matthew Downing, Aler Planning Manager

 $^{^{1}}$ A sign on one of the gates that provides access to this parcel identifies the site address as 980 Huber Street.





April 10, 2020

Xolon-Salinan Tribe Karen White P.O. Box 7045 Spreckels, CA 93962

RE: Supplemental AB 52 Consultation, Central Coast Blue Project, City of Pismo Beach, San Luis Obispo County, California

Dear Ms. White:

Table 2-6 Known Locations of Project Components

Project Component	APN	Address/Description	Existing Use
ATF Complex and MW-3D/3E	060-543-016	980 Huber Street (between Huber Street and Barca Street approximately 120 feet north of Calvin Court), Grover Beach ¹	An approximately 1.5-acre parcel that contains several unpaved storage yards separated with chain link fencing that are used for the storage of automobiles, trucks, recreational vehicles, storage containers, boats,

Project Component	APN	Address/Description	Existing Use
			trailers and miscellaneous equipment storage. Northwestern portion of the parcel occupied by American Roof Removal/American Roofing Co.
IW-1	060-267-001	West of the western terminus of Manhattan Avenue, Grover Beach	Coastal Dunes RV Park and Campground
IW-2A and -2B and MW-2A/2B/2C	060-323-004	West of South 4th Street between Trouville Avenue and Farroll Road, Grover Beach	Coastal Dunes RV Park and Campground
IW-3	061-111-018	Northeast of intersection of SR 1 and Coolidge Drive, Oceano	Coastal Dunes RV Park and Campground
IW-4	061-111-017	East of SR 1 between Truman Drive and Pershing Drive, Oceano	Coastal Dunes RV Park and Campground
IW-5A and -5B and MW-5A/5B/5C	061-093-047	1600 Aloha Place, Oceano	SSLOCSD WWTP
MW-1A/1B	060-193-022	Northeast corner of Longbranch Avenue and South 6th Street, Grover Beach	Undeveloped land
MW-1C/1D	Public right-of-way of Manhattan Avenue	Manhattan Avenue right-of- way west of South 4th Street, Grover Beach	Paved roadway
MW-2D/2E/2F	Public right-of-way of South 6 th Street	South 6th Street right-of-way between Mentone Avenue and Farroll Road, Grover Beach	Paved roadway
MW-3A/3B	Public right-of-way of South 4 th Street	South 4th Street right-of-way between Leoni Drive and Calvin Court, Grover Beach	Paved roadway
MW-4A/4B	061-111-017	East of the eastern terminus of Pier Avenue, Oceano	Coastal Dunes RV Park and Campground
MW-4C/4D	060-591-018	West of the western terminus of The Pike, Grover Beach	Stormwater detention basin
MW-5D/5E/5F	062-271-006	1650 Front Street, Oceano	Oceano Depot
Water Distribution Pipelines	Public rights-of-way of Barca Street, South 4 th Street, Calvin Court, SR 1, Coolidge Drive, Norswing Drive, Pershing Drive, and Mendel Drive	Barca Street, South 4 th Street, Calvin Court, SR 1, Coolidge Drive, Norswing Drive, Pershing Drive, and Mendel Drive in Oceano and Grover Beach	Paved roadways
	061-093-047	1600 Aloha Place, Oceano	SSLOCSD WWTP
	061-093-044	561 Air Park Drive, Oceano	Oceano County Airport
	061-111-017 and -018	East of intersection of SR 1 and Coolidge Drive, Oceano	Coastal Dunes RV Park and Campground
	061-111-019, -021 and -022	East of intersection of SR 1 and Coolidge Drive, Oceano	Union Pacific Railroad track

APN = Assessor's Parcel Number; ATF = advanced treatment facility; IW = injection well; MW = monitoring well; SSLOCSD = South San Luis Obispo County Sanitation District; WWTP = wastewater treatment plant


The proposed project must comply with California Public Resources Code § 21080.3.1 (Assembly Bill [AB] 52 of 2014), which requires local governments to conduct meaningful consultation with California Native American tribes that have requested to be notified by lead agencies of proposed projects in the geographic area with which the tribe is traditionally and culturally affiliated.

The input of Xolon-Salinan Tribe is important to the City's planning process. Under AB 52, you have 30 days from receipt of this letter to respond in writing if you wish you consult on the proposed project. If you require any additional information or have any questions, please contact me at 805-773-7044 or via e-mail at mdowning@pismobeach.org. Thank you for your assistance.

Sincerely,

Matthew Downing, Ale Planning Manager

¹ A sign on one of the gates that provides access to this parcel identifies the site address as 980 Huber Street.





April 10, 2020

Coastal Band of the Chumash Nation Gino Altamirano, Chairperson P.O. Box 4464 Santa Barbara, CA 93140

RE: Supplemental AB 52 Consultation, Central Coast Blue Project, City of Pismo Beach, San Luis Obispo County, California

Dear Chairperson Altamirano:

Table 2-7 Known Locations of Project Components

Project Component	APN	Address/Description	Existing Use
ATF Complex and MW-3D/3E	060-543-016	980 Huber Street (between Huber Street and Barca Street approximately 120 feet north of Calvin Court), Grover Beach ¹	An approximately 1.5-acre parcel that contains several unpaved storage yards separated with chain link fencing that are used for the storage of automobiles, trucks, recreational vehicles, storage containers, boats,

Project Component	APN	Address/Description	Existing Use
			trailers and miscellaneous equipment storage. Northwestern portion of the parcel occupied by American Roof Removal/American Roofing Co.
IW-1	060-267-001	West of the western terminus of Manhattan Avenue, Grover Beach	Coastal Dunes RV Park and Campground
IW-2A and -2B and MW-2A/2B/2C	060-323-004	West of South 4th Street between Trouville Avenue and Farroll Road, Grover Beach	Coastal Dunes RV Park and Campground
IW-3	061-111-018	Northeast of intersection of SR 1 and Coolidge Drive, Oceano	Coastal Dunes RV Park and Campground
IW-4	061-111-017	East of SR 1 between Truman Drive and Pershing Drive, Oceano	Coastal Dunes RV Park and Campground
IW-5A and -5B and MW-5A/5B/5C	061-093-047	1600 Aloha Place, Oceano	SSLOCSD WWTP
MW-1A/1B	060-193-022	Northeast corner of Longbranch Avenue and South 6th Street, Grover Beach	Undeveloped land
MW-1C/1D	Public right-of-way of Manhattan Avenue	Manhattan Avenue right-of- way west of South 4th Street, Grover Beach	Paved roadway
MW-2D/2E/2F	Public right-of-way of South 6 th Street	South 6th Street right-of-way between Mentone Avenue and Farroll Road, Grover Beach	Paved roadway
MW-3A/3B	Public right-of-way of South 4 th Street	South 4th Street right-of-way between Leoni Drive and Calvin Court, Grover Beach	Paved roadway
MW-4A/4B	061-111-017	East of the eastern terminus of Pier Avenue, Oceano	Coastal Dunes RV Park and Campground
MW-4C/4D	060-591-018	West of the western terminus of The Pike, Grover Beach	Stormwater detention basin
MW-5D/5E/5F	062-271-006	1650 Front Street, Oceano	Oceano Depot
Water Distribution Pipelines	Public rights-of-way of Barca Street, South 4 th Street, Calvin Court, SR 1, Coolidge Drive, Norswing Drive, Pershing Drive, and Mendel Drive	Barca Street, South 4 th Street, Calvin Court, SR 1, Coolidge Drive, Norswing Drive, Pershing Drive, and Mendel Drive in Oceano and Grover Beach	Paved roadways
	061-093-047	1600 Aloha Place, Oceano	SSLOCSD WWTP
	061-093-044	561 Air Park Drive, Oceano	Oceano County Airport
	061-111-017 and -018	East of intersection of SR 1 and Coolidge Drive, Oceano	Coastal Dunes RV Park and Campground
	061-111-019, -021 and -022	East of intersection of SR 1 and Coolidge Drive, Oceano	Union Pacific Railroad track

APN = Assessor's Parcel Number; ATF = advanced treatment facility; IW = injection well; MW = monitoring well; SSLOCSD = South San Luis Obispo County Sanitation District; WWTP = wastewater treatment plant


The proposed project must comply with California Public Resources Code § 21080.3.1 (Assembly Bill [AB] 52 of 2014), which requires local governments to conduct meaningful consultation with California Native American tribes that have requested to be notified by lead agencies of proposed projects in the geographic area with which the tribe is traditionally and culturally affiliated.

The input of the Coastal Band of the Chumash Nation is important to the City's planning process. Under AB 52, you have 30 days from receipt of this letter to respond in writing if you wish you consult on the proposed project. If you require any additional information or have any questions, please contact me at 805-773-7044 or via e-mail at mdowning@pismobeach.org. Thank you for your assistance.

Sincerely,

Matthew Downing, Ale Planning Manager

 $^{^{1}}$ A sign on one of the gates that provides access to this parcel identifies the site address as 980 Huber Street.





April 10, 2020

Santa Ynez Band of Chumash Indians Kenneth Kahn, Chairperson P.O. Box 517 Santa Ynez, CA 93460

RE: Supplemental AB 52 Consultation, Central Coast Blue Project, City of Pismo Beach, San Luis Obispo County, California

Dear Chairperson Kahn:

Table 2-8 Known Locations of Project Components

Project Component	APN	Address/Description	Existing Use
ATF Complex and MW-3D/3E	060-543-016	980 Huber Street (between Huber Street and Barca Street approximately 120 feet north of Calvin Court), Grover Beach ¹	An approximately 1.5-acre parcel that contains several unpaved storage yards separated with chain link fencing that are used for the storage of automobiles, trucks, recreational vehicles, storage containers, boats,

Project Component	APN	Address/Description	Existing Use
			trailers and miscellaneous equipment storage. Northwestern portion of the parcel occupied by American Roof Removal/American Roofing Co.
W-1	060-267-001	West of the western terminus of Manhattan Avenue, Grover Beach	Coastal Dunes RV Park and Campground
W-2A and -2B and MW-2A/2B/2C	060-323-004	West of South 4th Street between Trouville Avenue and Farroll Road, Grover Beach	Coastal Dunes RV Park and Campground
IW-3	061-111-018	Northeast of intersection of SR 1 and Coolidge Drive, Oceano	Coastal Dunes RV Park and Campground
W-4	061-111-017	East of SR 1 between Truman Drive and Pershing Drive, Oceano	Coastal Dunes RV Park and Campground
IW-5A and -5B and MW-5A/5B/5C	061-093-047	1600 Aloha Place, Oceano	SSLOCSD WWTP
MW-1A/1B	060-193-022	Northeast corner of Longbranch Avenue and South 6th Street, Grover Beach	Undeveloped land
MW-1C/1D	Public right-of-way of Manhattan Avenue	Manhattan Avenue right-of- way west of South 4th Street, Grover Beach	Paved roadway
MW-2D/2E/2F	Public right-of-way of South 6 th Street	South 6th Street right-of-way between Mentone Avenue and Farroll Road, Grover Beach	Paved roadway
MW-3A/3B	Public right-of-way of South 4 th Street	South 4th Street right-of-way between Leoni Drive and Calvin Court, Grover Beach	Paved roadway
MW-4A/4B	061-111-017	East of the eastern terminus of Pier Avenue, Oceano	Coastal Dunes RV Park and Campground
MW-4C/4D	060-591-018	West of the western terminus of The Pike, Grover Beach	Stormwater detention basin
MW-5D/5E/5F	062-271-006	1650 Front Street, Oceano	Oceano Depot
Water Distribution Pipelines	Public rights-of-way of Barca Street, South 4 th Street, Calvin Court, SR 1, Coolidge Drive, Norswing Drive, Pershing Drive, and Mendel Drive	Barca Street, South 4 th Street, Calvin Court, SR 1, Coolidge Drive, Norswing Drive, Pershing Drive, and Mendel Drive in Oceano and Grover Beach	Paved roadways
	061-093-047	1600 Aloha Place, Oceano	SSLOCSD WWTP
	061-093-044	561 Air Park Drive, Oceano	Oceano County Airport
	061-111-017 and -018	East of intersection of SR 1 and Coolidge Drive, Oceano	Coastal Dunes RV Park and Campground
	061-111-019, -021 and -022	East of intersection of SR 1 and Coolidge Drive, Oceano	Union Pacific Railroad track

APN = Assessor's Parcel Number; ATF = advanced treatment facility; IW = injection well; MW = monitoring well; SSLOCSD = South San Luis Obispo County Sanitation District; WWTP = wastewater treatment plant


The proposed project must comply with California Public Resources Code § 21080.3.1 (Assembly Bill [AB] 52 of 2014), which requires local governments to conduct meaningful consultation with California Native American tribes that have requested to be notified by lead agencies of proposed projects in the geographic area with which the tribe is traditionally and culturally affiliated.

The input of the Santa Ynez Band of Chumash Indians is important to the City's planning process. Under AB 52, you have 30 days from receipt of this letter to respond in writing if you wish you consult on the proposed project. If you require any additional information or have any questions, please contact me at 805-773-7044 or via e-mail at mdowning@pismobeach.org. Thank you for your assistance.

Sincerely,

Matthew Downing, AICP Planning Manager

 $^{^{1}}$ A sign on one of the gates that provides access to this parcel identifies the site address as 980 Huber Street.



City of Pismo Beach



760 Mattie Road Pismo Beach, CA 93449

Community Development Department - Planning Division

April 10, 2020

Chumash Council of Bakersfield Julio Quair, Chairperson 729 Texas Street Bakersfield, CA 93307

RE: Supplemental AB 52 Consultation, Central Coast Blue Project, City of Pismo Beach, San Luis Obispo County, California

Dear Chairperson Quair:

Table 2-9 Known Locations of Project Components

Project Component	APN	Address/Description	Existing Use
ATF Complex and MW-3D/3E	060-543-016	980 Huber Street (between Huber Street and Barca Street approximately 120 feet north of Calvin Court), Grover Beach ¹	An approximately 1.5-acre parcel that contains several unpaved storage yards separated with chain link fencing that are used for the storage of automobiles, trucks, recreational vehicles,

Project Component	APN	Address/Description	Existing Use
			storage containers, boats, trailers and miscellaneous equipment storage. Northwestern portion of the parcel occupied by American Roof Removal/American Roofing Co.
IW-1	060-267-001	West of the western terminus of Manhattan Avenue, Grover Beach	Coastal Dunes RV Park and Campground
IW-2A and -2B and MW-2A/2B/2C	060-323-004	West of South 4th Street between Trouville Avenue and Farroll Road, Grover Beach	Coastal Dunes RV Park and Campground
IW-3	061-111-018	Northeast of intersection of SR 1 and Coolidge Drive, Oceano	Coastal Dunes RV Park and Campground
IW-4	061-111-017	East of SR 1 between Truman Drive and Pershing Drive, Oceano	Coastal Dunes RV Park and Campground
IW-5A and -5B and MW-5A/5B/5C	061-093-047	1600 Aloha Place, Oceano	SSLOCSD WWTP
MW-1A/1B	060-193-022	Northeast corner of Longbranch Avenue and South 6th Street, Grover Beach	Undeveloped land
MW-1C/1D	Public right-of-way of Manhattan Avenue	Manhattan Avenue right-of- way west of South 4th Street, Grover Beach	Paved roadway
MW-2D/2E/2F	Public right-of-way of South 6 th Street	South 6th Street right-of-way between Mentone Avenue and Farroll Road, Grover Beach	Paved roadway
MW-3A/3B	Public right-of-way of South 4 th Street	South 4th Street right-of-way between Leoni Drive and Calvin Court, Grover Beach	Paved roadway
MW-4A/4B	061-111-017	East of the eastern terminus of Pier Avenue, Oceano	Coastal Dunes RV Park and Campground
MW-4C/4D	060-591-018	West of the western terminus of The Pike, Grover Beach	Stormwater detention basin
MW-5D/5E/5F	062-271-006	1650 Front Street, Oceano	Oceano Depot
Water Distribution Pipelines	Public rights-of-way of Barca Street, South 4 th Street, Calvin Court, SR 1, Coolidge Drive, Norswing Drive, Pershing Drive, and Mendel Drive	Barca Street, South 4 th Street, Calvin Court, SR 1, Coolidge Drive, Norswing Drive, Pershing Drive, and Mendel Drive in Oceano and Grover Beach	Paved roadways
	061-093-047	1600 Aloha Place, Oceano	SSLOCSD WWTP
	061-093-044	561 Air Park Drive, Oceano	Oceano County Airport
	061-111-017 and -018	East of intersection of SR 1 and Coolidge Drive, Oceano	Coastal Dunes RV Park and Campground
	061-111-019, -021 and -022	East of intersection of SR 1	Union Pacific Railroad track

Project Component	APN	Address/Description	Existing Use
		and Coolidge Drive, Oceano	

APN = Assessor's Parcel Number; ATF = advanced treatment facility; IW = injection well; MW = monitoring well; SSLOCSD = South San Luis Obispo County Sanitation District; WWTP = wastewater treatment plant

The proposed project must comply with California Public Resources Code § 21080.3.1 (Assembly Bill [AB] 52 of 2014), which requires local governments to conduct meaningful consultation with California Native American tribes that have requested to be notified by lead agencies of proposed projects in the geographic area with which the tribe is traditionally and culturally affiliated.

The input of the Chumash Council of Bakersfield is important to the City's planning process. Under AB 52, you have 30 days from receipt of this letter to respond in writing if you wish you consult on the proposed project. If you require any additional information or have any questions, please contact me at 805-773-7044 or via e-mail at mdowning@pismobeach.org. Thank you for your assistance.

Sincerely,

Matthew Downing, Ale Planning Manager City of Pismo Beach

¹ A sign on one of the gates that provides access to this parcel identifies the site address as 980 Huber Street.

