

PHASE I ENVIRONMENTAL SITE ASSESSMENT

Garden City Shopping Center Stevens Creek Boulevard and Saratoga Avenue San Jose, California, 95117 January 3, 2020

Prepared by:
Emery Anderson-Merritt
Staff Geologist

Garden City Shopping Center Project number: 321751

Prepared For:

Cypress Equities 8144 Walnut Hill Lane Suite. 1200 Dallas, Texas 75231

Prepared By:

TRC 2300 Clayton Rd. Ste. 610 Concord, California, 94520 (925) 688-1200



Reviewed and Approved by: Glenn S. Young, PG, LEED AP Principal Geologist





Table of Contents

EXEC	UTIVE	SUMMA	NRY	1
1.0	INTR	ODUCTI	ON	3
	1.1	Purpos	e and Scope of Services	3
	1.2	Additio	nal Services	4
	1.3	Deviati	ons to ASTM E 1527-13 Standard	4
2.0	SITE	DESCR	IPTION	5
	2.1	Site Lo	cation and Legal Description	5
	2.2	Site Im	provements	5
	2.3	Curren	t and Historic Site Use	5
		2.3.1	Current Site Use(s)	5
		2.3.2	Previous Owner and Operator Information	5
	2.4	Physica	al Setting	6
3.0	USEF	R PROVI	DED INFORMATION	7
	3.1	Title an	d Judicial Records for Environmental Liens or AULs	7
	3.2	Specia	lized Knowledge	7
	3.3	Propert	y Value Reduction Issues	7
	3.4	Commo	only Known or Reasonably Ascertainable Information	7
	3.5	Reasor	n for Conducting Phase I ESA	7
4.0	RECO	ORDS R	EVIEW	8
	4.1	Historio	Use Information	8
		4.1.1	Site History	8
		4.1.2	Adjoining Property History	9
		4.1.3	Surrounding Property History	9
	4.2	Databa	se Report and Environmental Record Review	10
		4.2.1	Subject Site	10
		4.2.2	Adjoining and Surrounding Property Record Review	11
			4.2.2.1 Adjoining Properties	12
			4.2.2.2 Surrounding Properties	16
	4.3	Previou	us Reports	33
	4.4	Other E	Environmental Record Sources	34
5.0	SITE	RECON	NAISSANCE	37
	5.1	Method	lology and Limiting Conditions	37
	5.2	Interior	and Exterior Site Observations	37
		5.2.1	Hazardous Substances	38
		5.2.2	Solid and Liquid Wastes	38
		5.2.3	USTs	38
		5.2.4	ASTs	38
	5.3	Adjoini	ng and Surrounding Properties Reconnaissance	39



		5.3.1	Adjoining Properties	39
		5.3.2	Surrounding Properties	39
6.0	INTE	RVIEWS	S	39
7.0	FIND	INGS, C	PINIONS, AND CONCLUSIONS	40
	7.1	-	and CRECs	
	7.2	HREC	S	41
	7.3	De Mir	nimis Conditions	41
	7.4	Data G	Gaps	41
	•		g Conditions and Deviations	41
		7.5.1	Accuracy and Completeness	
		7.5.2	Warranties and Representations	43
		7.5.3	Continued Validity/User Reliance	43
		7.5.4	Significant Assumptions	43
8.0	REFI	ERENCE	S	
9.0	NON	-SCOPE	ITEMS	45



Table 2.1 - Site Improvements	5
Table 2.2 - Previous Owner Information	
Table 4.1 - Site History	8
Table 4.2 - Adjoining Property History	
Table 4.3 - Surrounding Property History	
Table 4.4 - Other Environmental Record Sources	
Table 5.1 - Interior and Exterior Site Observations	37
Table 5.6 - Adjoining Properties Reconnaissance	39
Table 8.1 - Reference Information	

Figures

Figure 1: Vicinity Map

Figure 2: Site Plan and Detail

Appendices

Appendix A: Database Radius Report
Appendix B: User Questionnaire(s)

Appendix C: Historical Research Documentation

Appendix D: Photograph Log

Appendix E: Other Reference Information

Appendix F: TRC Staff and Environmental Professional Qualifications/Resumes

Appendix G: Environmental Professional Statement



EXECUTIVE SUMMARY

TRC Solutions, Inc. (TRC) was retained by Cypress Equities (also known as "Client" or "User") to perform a Phase I Environmental Site Assessment (ESA) for the northern portion of the Garden City Shopping Center located at Stevens Creek Boulevard and Saratoga Avenue in San Jose, California, 95117 (herein referred to as the "Site"). TRC conducted the ESA in connection with the Client's planned redevelopment of the Site. The Phase I ESA described in this report was performed in accordance with the scope and limitations of the American Society for Testing and Materials Practice E 1527-13 Standard Practice for Environmental Site Assessments: Phase I Environmental Site Assessment Process (ASTM E 1527-13). Limiting conditions and/or deviations from the ASTM E 1527-13 standard are described in Sections 1.3 and 7.5 of this report.

The approximately 4.9-acre Site is currently operated as a shopping center with paved parking and limited landscaping.

This assessment has revealed no evidence of recognized environmental conditions (RECs) and/or controlled recognized environmental conditions (CRECs) in connection with the Site, except for the following:

REC No. 1:

The Phase II environmental investigation identified elevated lead in shallow soil near the center of the Site. The Phase II investigation detected 220 mg/kg of total lead in soil collected from Boring B6 at 1 foot below ground surface, which exceeds the Regional Water Quality Control Board's Environmental Screening Level for a residential land use of 80 mg/kg. Analyses of samples from step-out borings around B6 indicate elevated lead concentrations are limited to within 10 feet of Boring B6. The presence of this area of elevated lead concentrations in soil at the Site is considered a REC.

In TRC's opinion, exposure to elevated lead in soil can be mitigated during and after construction. Accordingly, TRC recommends preparing and implementing a Soil Management Plan (SMP) to summarize existing chemical conditions at the Site, provide worker notification, and present guidance and safety considerations for soil handling and disposal during construction or redevelopment activities.

This Executive Summary is part of this complete report; any findings, opinions, or conclusions in this Executive Summary are made in context with the complete report. TRC recommends that the User read the entire report for supporting information related to findings, opinions, and conclusions.

Legal Notice

TRC has prepared this Phase I ESA for Cypress Equities (hereinafter "Client" or "User"). This document was prepared by TRC solely for the benefit of the Client and the User. With regard to third-party recipients of this document, neither TRC, nor the Client, nor the User, nor any of their respective parents, affiliates, or subsidiaries, nor any person acting on their behalf: (a) makes any warranty, expressed or implied, with respect to the use of any information or methods disclosed in this document; or (b) assumes any liability with respect to the use of any information or methods disclosed in this document. Any third-party recipient of this document, by its acceptance or use of this document, releases TRC, the Client, the User, and their parents, affiliates, and subsidiaries



from any liability for direct, indirect, economic, incidental, consequential, or special loss or damage whether arising in contract, warranty, express or implied, tort, or otherwise, and irrespective of fault, negligence, and strict liability.



1.0 INTRODUCTION

TRC Solutions, Inc. (TRC) has prepared this Phase I Environmental Site Assessment (ESA) for Cypress Equities (hereinafter "Client" or "User").

This report was prepared for and may be relied upon by Client and User for the purposes set forth herein; it may not be relied on by any party other than the Client and User. TRC will consider authorization for third-party reliance on this report if requested by the Client. TRC reserves the right to deny reliance on this report by third parties.

1.1 Purpose and Scope of Services

The following Phase I ESA was performed for the property located at Stevens Creek Boulevard and Saratoga Avenue in San Jose, California 95117 (hereinafter the "Site"). A Vicinity Map is included as **Figure 1**. This Phase I ESA has been prepared by TRC in accordance with the American Society for Testing and Materials E 1527-13 *Standard Practice for Environmental Site Assessments: Phase I ESA Process* (ASTM E 1527-13) and is intended for the sole use of Cypress Equities per TRC's December 11, 2019 *Proposal – Phase I Environmental Site Assessment, Garden City Shopping Center, San Jose, California*, authorized on December 12, 2019.

The purpose of this assessment is to identify *Recognized Environmental Conditions* (RECs) at the Site, as defined by the ASTM E 1527-13 standard. The completion of this Phase I ESA report may be used to satisfy one of the requirements for the User to qualify for the *innocent landowner*, *contiguous property owner*, or *bona fide prospective purchaser* liability protections pursuant to the Comprehensive Environmental Response, Compensation and Liability Act (CERCLA), thereby constituting *all appropriate inquiries into the previous ownership and uses of the property consistent with good commercial or customary practice* as defined by 42 U.S.C. §9601(35)(B) of CERCLA.

TRC understands that this assessment is not funded with a federal grant awarded under the United States Environmental Protection Agency (U.S. EPA) Brownfields Assessment and Characterization program or for lending under the guidance of the Small Business Administration.

The Scope of Services for this Phase I ESA included the following tasks:

- Site and vicinity reconnaissance;
- Site and vicinity description and physical setting;
- Historical source review and description of historic Site conditions;
- Interviews with owners, operators, and/or occupants of the Site, and/or local officials;
- Review of environmental databases and regulatory agency records;
- Review of previous environmental reports/documentation, as applicable;
- Review of environmental liens, if provided or authorized to obtain by the User; and
- Preparation of a report summarizing findings, opinions, and conclusions.



1.2 Additional Services

Items outside the scope of the ASTM E 1527-13 standard include but are not limited to the following:

- Asbestos-containing building materials
- Radon
- Lead-based paint
- Lead in drinking water
- Wetlands
- Regulatory compliance
- Cultural and historic resources
- Industrial hygiene
- Emerging contaminants

- Health and safety
- Ecological resources
- Endangered species
- Indoor air quality unrelated to releases of hazardous substances or petroleum products into the environment
- Biological agents
- Mold

No additional services were performed outside the scope of the ASTM E 1527-13 standard.

1.3 Deviations to ASTM E 1527-13 Standard

No significant deviations or deletions to the ASTM standard were made during this Phase I ESA.



2.0 SITE DESCRIPTION

2.1 Site Location and Legal Description

The Site comprises approximately 4.9 acres of land located southeast of the the intersection of Stevens Creek Boulevard and Saratoga Avenue in San Jose, California. The Site is located in a mixed commercial and residential use area. The Site is described by the Santa Clara County tax assessor as parcel numbers 303-025-012, 303-025-013, 303-025-016, 303-025-022, and 303-025-023. A Vicinity Map is included as **Figure 1**.

2.2 Site Improvements

Current on-Site improvements are listed in the following table. A Site Plan is included as **Figure 2**.

Site Feature Description Buildings (stories) Several single-story commercial buildings Construction date(s) 1956 - 1958Paved, landscaped Exterior areas On-Site roads/rail lines N/A Other large equipment N/A Potable water supply Municipal Sewage disposal system(s) Municipal Heating/cooling system fuel Natural gas source(s) Back-up fuel source(s) N/A Electricity supplier(s) PG&E Stormwater system Municipal

Table 2.1 - Site Improvements

2.3 Current and Historic Site Use

2.3.1 Current Site Use(s)

The Site is currently operated as a shopping center with four separate free-standing buildings with paved parking and landscaping.

2.3.2 Previous Owner and Operator Information

Based on information provided by the User (Section 3.0), the historical record review (Section 4.0), and/or interviews conducted during this Phase I ESA (Section 6.0), historic Site ownership and operator information are provided in the tables below.



Table 2.2 - Previous Owner Information

Site Owner	From	То
Prometheus Real Estate Group, Inc.	Unknown	October 25, 2017
Edenvale Inv. Co., Ann Rubino Family PTR, Rubino TR, JDING Stevens Creek Prop, Alicia and Patrick Curci, the Curci Residuary Trust, and the Curci Family Trust	October 25, 2017	Present

2.4 Physical Setting

According to the United States Geological Survey, 2012, 7.5-Minute Topographic Map for San Jose West, California (refer to Figure 1), the Site topographic elevation is approximately 136 feet above mean sea level, and local topography slopes gently to the northeast. The topographic downward slope observed at the Site during the Site reconnaissance is generally toward the northeast. Based on local topography and historical environmental reports, the assumed direction of shallow groundwater flow is to the northeast; however, a subsurface investigation would be required to determine actual groundwater flow direction.

The database radius report, supplied by Environmental Data Resources, Inc. (EDR) of Shelton, Connecticut, was reviewed to obtain information regarding the dominant soil composition in the Site vicinity. This information is summarized below:

Hydric Status: Soil does not meet the requirements for a hydric soil.

Soil Surface Texture: Clay loam Soil Component Name: Botella

Deeper Soil Types: Silty clay loam, sandy clay loam

Please refer to the Geocheck Physical Setting Source Summary of the EDR report presented in **Appendix A** for further information regarding the soil composition in the Site vicinity. According to EDR, the Site is not located in a Federal Emergency Management Agency flood zone.



3.0 USER PROVIDED INFORMATION

According to the ASTM E 1527-13 standard, certain tasks that may help identify the presence of RECs associated with the Site are generally conducted by the Phase I ESA User. These tasks include providing or authorizing the *environmental professional* to obtain recorded land title records for environmental liens or activity and use limitations (AULs); providing specialized knowledge related to RECs at the Site (e.g., information about previous ownership or environmental litigation); providing commonly known or *reasonably ascertainable* information within the local community about the *property* that is material to RECs in connection with the *property*; and informing the *environmental professional* if, as believed by the User, the purchase price of the *property* is lower than the fair market value due to contamination. Information provided by the User is listed in Section 3.0. A copy of the User guestionnaire is included in **Appendix B**.

3.1 Title and Judicial Records for Environmental Liens or AULs

In addition to reviewing the EDR report (discussed in Section 4.2), local municipal records (Section 4.4), and the Regional Water Quality Control Board's (RWQCB) GeoTracker and Department of Toxic Substances Control's (DTSC) EnviroStor online databases were reviewed (Section 4.4). No environmental liens were listed for the Site, and no evidence of AULS associated with the Site was identified.

3.2 Specialized Knowledge

The User was not aware of specialized knowledge related to RECs at the Site.

3.3 Property Value Reduction Issues

The User was not aware of property valuation reduction issues regarding the Site.

3.4 Commonly Known or Reasonably Ascertainable Information

No commonly known or reasonably ascertainable information was provided to TRC by the User.

3.5 Reason for Conducting Phase I ESA

TRC understands the User requires a Phase I for their planned redevelopment of the Site.



4.0 RECORDS REVIEW

4.1 Historic Use Information

Information regarding Site and vicinity historic uses was obtained from various publicly available and practically reviewable sources including:

- Aerial photographs (scale: 1" = 500') dated 1939, 1948, 1950, 1956, 1963, 1968, 1974, 1982, 1993, 1998, 2006, 2009, 2012, and 2016;
- Historical Sanborn® Fire Insurance Maps (Sanborn Maps) dated 1961 and 1966;
- Topographic maps dated 1889, 1897, 1899, 1953, 1961, 1968, 1973, 1980, and 2012;
- City directories dated 1922, 1925, 1926, 1930, 1931, 1935, 1936, 1940, 1942, 1946, 1950, 1955, 1957, 1960, 1962, 1963, 1964, 1965, 1966, 1968, 1970, 1974, 1975, 1978, 1980, 1982, 1985, 1986, 1991, 1996, 2000, 2001, 2006, 2010, and 2014;
- Local municipal records;
- An environmental database report; and
- Interviews with Site representative(s) and regulatory agency official(s), as necessary.

Historical research documentation is included in **Appendix C**.

4.1.1 Site History

Operational History

Table 4.1 - Site History

Year	Site History
1889 – 1950	From at least 1889 until 1950, the Site was operated as an open field with a rural residence. In the 1950 aerial photograph, the Site appears to be under development.
c. 1956	By 1956, a gasoline station was operating on the northwestern corner of the Site, and a large building had been constructed on the southeastern area of the Site.
1963 – 1974	By 1963, the Site was in use as a shopping center. Three additional buildings had been constructed onsite, and most of the remaining area had been paved for use as a parking lot. By 1968, several buildings had been expanded.
c. 1977	The gasoline station was closed and replaced by a used car dealership.
1982 – Present	In the present day, the Site continues to be operated as a shopping center, including a restaurant, a gymnastics studio, a gift shop, a used car dealership, several unoccupied retail spaces, and a parking lot.

It does not appear that topographic contours in the Site area have significantly changed during the time period reviewed.



4.1.2 Adjoining Property History

Table 4.2 - Adjoining Property History

Year	Adjoining Property History
North	Prior to 1956, the adjoining property to the north of the Site was operated as an orchard with a rural residence. By 1956, the orchard had been removed and two buildings constructed. A parking lot was added by 1963. By the late 1960s, this area was in operation as a shopping center; expansion and development of this shopping center continued through the early 1990s. This area continues to be operated as a shopping center in the present day. Stevens Creek Boulevard has been present to the north of the Site since at least 1889, and first appears as paved in the 1956 aerial photograph.
East	The adjoining property to the east of the Site was operated as an open field with a rural residence and several farm buildings until at least 1939. By 1948, a new building had been constructed on the northwestern corner of this property. The original use of this building is unknown but in the present day, this building is operated as an auto parts store and repair shop. By 1963, a nursing home had also been constructed on the southern part of the property. Northlake Drive has been present to the east of the Site as a dirt access road since at least 1948, and first appears as paved in the 1963 aerial photograph.
South	The adjoining property to the south of the Site was operated as an orchard until at least 1956. By 1963, the orchard had been removed and replaced with a parking lot and shopping center. By 1982, a temple was added in the northeastern corner, along the Site boundary. Use of this area as a shopping center and temple continues in the present day.
West	Until at least 1939, the adjoining property to the west of the Site was operated as an open field with a rural residence. By 1948, several residences had been constructed in this area and by 1963 these residences had been replaced with a shopping center. This area remains a shopping center in the present day. Saratoga Avenue has been present to the west of the Site since at least 1889, and first appears as paved in the 1956 aerial photograph.

4.1.3 Surrounding Property History

Table 4.3 - Surrounding Property History

Year	Surrounding Property History
North	Surrounding properties to the north of the Site were generally used for agricultural purposes until at least 1956; by 1963, this area was under development as a mixed commercial and residential area and appears fully developed by 1982.
East	Surrounding properties to the east of the Site were generally used for agricultural purposes, primarily orchards, until at least 1939. By 1948, residential and commercial development had begun in the area, and appears fully developed by 1993.
South	Surrounding properties to the south of the Site were generally used for agricultural purposes, primarily orchards, until at least 1956; by 1963, residential development and construction of Highway 280 had begun in this area. Highway 280 was completed by 1968, and residential development was completed by 2006.
West	Surrounding properties to the west of the Site were generally used for agricultural purposes, primarily orchards, until at least 1963. By 1968, redevelopment as a commercial area was underway, and this area appears fully developed by 1982.



4.2 Database Report and Environmental Record Review

A database search report that identifies properties listed on state and federal databases within the ASTM-required radii of the Site was obtained from EDR and is included in **Appendix A**.

The environmental database report identified 3 records/listings for the Site and 233 other records/listings within the search radii of the Site. No listings for orphan properties (i.e. properties that could not be mapped) were identified.

4.2.1 Subject Site

Site information included in the database search report is summarized in the following table:

Site Facility Name(s) and/or Listed Address(es)	1X Plaza II, 3896 Stevens Creek Blvd., San Jose, CA 95177 1X Bank of the West, 3888 Stevens Creek Blvd., San Jose, CA 95177 Zaknik's Flying A Service, 3896 Stevens Creek Rd., San Jose, CA
EDR Map No(s).	A1, A2, A3
Database(s)	HAZNET, EDR Hist Auto
Description/ID No(s).	HAZNET: Facility and manifest data extracted from the copies of hazardous waste manifests received each year by the DTSC. This database begins with the calendar year 1993. EDR Hist Auto: A listing of potential gas station/filling station/service station sites compiled from national collections of business directories.



Database Review Summary

The Site is listed as a former gasoline station location. This gasoline station operated on the northwestern corner of the Site at 3896 Stevens Creek Blvd, from the mid-1950s to the mid-1970s. In June 1978, the San Jose Fire Department issued a permit for temporary abandonment of the fuel tanks, and a proposal for removal of two 10,000-gallon tanks was submitted in September of the same year. There are no City or County records confirming removal of the fuel tanks; however, a 1978 invoice for "work performed as agreed per contract" suggests the tanks were removed and is consistent with a 1993 schematic map of the gasoline station that states that no USTS are present beneath the former fueling stations. The schematic map does show a 500-gallon waste oil tank and two 60-gallon sump/grease traps draining to a 1,000-gallon vault. Inspection records indicate that the 500-gallon waste oil tank and associated piping were removed and the 1.000-gallon vault filled on May 6, 1993. Pitting and holes were observed on the bottom of the 500-gallon tank during removal, and underlying fill appeared reddish in color as if stained by rust from the tank. The 1,000-gallon vault appeared intact and was not leaking. Analyses of two soil samples collected during underground tank closure operations detected no oil, grease, diesel, gasoline, benzene, ethylbenzene, toluene, or xylenes in the samples tested; analysis for the 5 leaking underground fuel tank (LUFT) metals did not detect cadmium in either sample, but did detect up to 36 mg/kg of chromium, 15 mg/kg of lead, 48 mg/kg of nickel, and 62 mg/kg of zinc. A subsequent investigation in 2019 did not detect any total petroleum hydrocarbons, volatile organic compounds, or metals exceeding screening levels in this area of the Site, and no evidence of the former tanks remains. Based on this information, the former presence of underground storage tanks at the Site is considered an HREC. The Site is also listed as a facility from which hazardous wastes, including asbestos-containing materials and aqueous solutions with organic residues, have been removed, related to remodeling of one of the commercial spaces onsite. Based on this information, this listing does not constitute a REC.

4.2.2 Adjoining and Surrounding Property Record Review

TRC evaluated the following factors to determine whether additional environmental records should be reviewed with respect to the potential for contaminant migration from the adjoining and surrounding properties:

- (1) Whether the property is upgradient or downgradient of the Site related to potential groundwater migration based on the local topography, and the assumed (or known) groundwater depth and shallow groundwater flow direction;
- (2) Whether the property is upgradient or downgradient of the Site related to potential vapor migration based on readily available information pursuant to the ASTM E 1527-13 standard including soil and geological characteristics; contaminant characteristics; contaminated plume migration data; and significant conduits that might provide preferential pathways for vapor migration such as major utility corridors, sanitary sewers, storm sewers, and significant natural conduits such as Karst terrain (vapor migration may also be influenced by the age and design of infrastructure features associated with these conduits):



- (3) Property case status (i.e., whether the state environmental agency or applicable regulatory authority has issued a No Further Action letter or other similar closure document);
- (4) Type of database and whether the presence of contamination is known; and
- (5) The distance between the listed property and the Site.

Based on this evaluation, TRC limited the review of additional environmental records to the properties listed below because the potential for contamination to be migrating to the Site from the other properties identified by the database search is considered low.

4.2.2.1 Adjoining Properties

Information regarding adjoining properties (those which share a common property boundary with the Site) included in the database search report is summarized in the following table(s):

Facility Name(s) and/or Listed Address(es)	Out of Business/Rockbar Theater/The Garden City Café and Casino, 680 Saratoga Ave. San Jose, CA 95129
EDR Map No(s).	B4
Database(s)	EMI, HAZMAT, CERS
Description/ID No(s)	EMI: The Emissions Inventory Database contains toxics and criteria pollutant emissions data collected by the ARB and local air pollution agencies. CERS: The CalEPA Regulated Site Portal database combines data about environmentally regulated sites and facilities in California into a single database and provides an overview of regulated activities across the spectrum of environmental programs for any given location in California. These activities include hazardous materials and waste, state and federal cleanups, impacted ground and surface waters, and toxic materials.
Database Review Summary	The EMI database contains emissions data for this facility from 2007 through 2014. This facility closed in 2014 and is not considered a REC with respect to the Site.

Facility Name(s) and/or Listed Address(es)	Beautiful Smile Dental, 335 Saratoga Ave. Ste. 20, San Jose, CA 95129
EDR Map No(s).	C5
Database(s)	RCRA NonGen/NLR
Description/ID No(s)	RCRA NonGen/NLR: RCRAInfo is EPA's comprehensive information system, providing access to data supporting the Resource Conservation and Recovery Act (RCRA) of 1976 and the Hazardous and Solid Waste Amendments (HSWA) of 1984. The database includes selective information on sites that generate, transport, store, treat, and/or dispose of hazardous waste as defined by the RCRA. Non-Generators do not presently generate hazardous waste.



Database Review Summary	This facility is listed as a handler of hazardous waste. No violations or releases are reported. Based on this information, this facility is not considered a REC with respect to the Site.
Facility Name(s) and/or Listed Address(es)	United Imports (automotive dealer), 3910 Stevens Creek Blvd., San Jose, CA, 95129
EDR Map No(s).	C6, C7
Database(s)	CERZ HAZ WASTE, CUPA Listings, CERS, RCRA NonGen/NLR
Description/ID No(s)	CERS HAZ WASTE: List of sites in the CalEPA Regulated Site Portal that fall under the Hazardous Chemical Management, Hazardous Waste Onsite, Treatment, Household Hazardous Waste Collection, Hazardous Waste Generator, and RCRA LQ HW Generator programs. CUPA Listings: A listing of Certified Unified Program sites. RCRA NonGen/NLR: RCRAInfo is EPA's comprehensive information system, providing access to data supporting the Resource Conservation and Recovery Act (RCRA) of 1976 and the Hazardous and Solid Waste Amendments (HSWA) of 1984. The database includes selective information on sites that generate, transport, store, treat, and/or dispose of hazardous waste as defined by the RCRA. Non-Generators do not presently generate hazardous waste.
Database Review Summary	This facility is listed as a handler of waste oil. Based on this information, this facility is not considered a REC with respect to the Site.
Facility Name(s) and/or Listed Address(es)	Pep Boys Store #0873, 3780 Stevens Creek Blvd., San Jose, CA 95117
EDR Map No(s).	D9, D10
Database(s)	CERS HAZ WASTE, CUPA Listings, HAZNET, HAZMAT, CERS, RCRA NonGen/NLR



Description/ID No(s)	CERS HAZ WASTE: List of sites in the CalEPA Regulated Site Portal that fall under the Hazardous Chemical Management, Hazardous Waste Onsite, Treatment, Household Hazardous Waste Collection, Hazardous Waste Generator, and RCRA LQ HW Generator programs. CUPA Listings: A listing of Certified Unified Program sites. HAZNET: Facility and manifest data extracted from the copies of hazardous waste manifests received each year by the DTSC. This database begins with the calendar year 1993. CERS: The CalEPA Regulated Site Portal database combines data about environmentally regulated sites and facilities in California into a single database and provides an overview of regulated activities across the spectrum of environmental programs for any given location in California. These activities include hazardous materials and waste, state and federal cleanups, impacted ground and surface waters, and toxic materials. RCRA NonGen/NLR: RCRAInfo is EPA's comprehensive information system, providing access to data supporting the Resource Conservation and Recovery Act (RCRA) of 1976 and the Hazardous and Solid Waste Amendments (HSWA) of 1984. The database includes selective information on sites that generate, transport, store, treat, and/or dispose of hazardous waste as defined by the RCRA. Non-Generators do not presently generate hazardous waste.
Database Review Summary	This facility is listed as a generator of oil-containing hazardous waste. Several administrative violations are listed for the facility, which has since returned to compliance. Based on this information, this facility is not considered to be a REC with respect to the Site.
Facility Name(s) and/or Listed Address(es)	Exxon service station, 3895 Stevens Creek Boulevard, Santa Clara, CA 95050
EDR Map No(s).	E11, E12, E13, E14
Database(s)	EDR Hist Auto, LUST, HIST LUST, HIST CORTESE, CERS, RCRA-SQG, HIST UST, FINDS, ECHO



Description/ID No(s)	EDR Hist Auto: A listing of potential gas station/filling station/service station sites compiled from national collections of business directories. LUST: A listing of leaking underground storage tank sites included in GeoTracker, the Water Board's data management system for sites that impact, or have the potential to impact, water quality in California, with emphasis on groundwater. HIST LUST: A listing of historical leaking underground fuel tank sites. HIST CORTESE: Hazardous Waste and Substance Site List. The sites for this list are designated by the State Water Resource Control Board, the Integrated Waste Board, and the Department of Toxic Substances Control. This listing is no longer updated. CERS: The CalEPA Regulated Site Portal database combines data about environmentally regulated sites and facilities in California into a single database and provides an overview of regulated activities across the spectrum of environmental programs for any given location in California. These activities include hazardous materials and waste, state and federal cleanups, impacted ground and surface waters, and toxic materials. RCRA-SQG: This database includes selective information on sites that generate, transport, store, treat, and/or dispose of hazardous waste as defined by the Resource Conservation and Recovery Act. Small-quantity generators generate between 100kg and 1,000kg of hazardous waste per month. HIST UST: The Hazardous Substance Storage Container Database is a historical listing of UST sites. It does not contain current data. FINDS: The Facility Index System/Facility Registry System database contains both facility information and pointers to other sources that contain more detail. ECHO: The Enforcement & Compliance History Information for about 800,000 facilities nationwide.
Database Review Summary	This facility is listed for an underground storage tank leak discovered during tank removal during closure of the gasoline station. Only soil was affected by the leak, and the case was closed on July 15, 1994. Based on this information, this facility is not considered a REC with respect to the Site.

Facility Name(s) and/or Listed Address(es)	Camino Camper, 3939 Stevens Creek Blvd., Santa Clara, CA 95051
EDR Map No(s).	F15, F16, F17, F18
Database(s)	SWEEPS UST, HIST UST
Description/ID No(s)	SWEEPS UST: Statewide Environmental Evaluation and Planning System UST list. This listing is no longer updated or maintained. HIST UST: The Hazardous Substance Storage Container Database is a historical listing of UST sites. It does not contain current data.
Database Review Summary	This address is listed as a former underground storage tank location. No releases have been reported for this facility, and the facility is no longer in operation. Based on this information, this facility is not considered a REC with respect to the Site.



4.2.2.2 Surrounding Properties

The database search identified a total of 236 environmental database listings for properties within the minimum search distance for the Site. Listings for surrounding properties are commonly for the current or former presence of storage tanks, gasoline stations, and dry cleaners; and for facilities listed as handlers or small-quantity generators of hazardous waste as defined by the Resource Conservation and Recovery Act (RCRA).

TRC limited detailed investigation of environmental database listings to the following properties within 0.25 miles of the Site. The locations of these properties are displayed in **Figure 1** and are labeled with the first EDR database number under which each is listed. Facilities listed only for administrative violations are not shown on Figure 1.

Facility Name(s) and/or Address(es)	San Jose British Motors/Jaguar San Jose, 4040 Stevens Creek Blvd., San Jose, CA, 95129
Approximate Location Relative to Site	0.064 miles (338 feet) west
EDR Map No(s).	C26, C27
Database(s)	RCRA NonGen/NLR, RCRA-SQG, CERS HAZ WASTE, CERS TANKS, FINDS, ECHO, CUPA Listings, HAZNET, HAZMAT, CERS



Description/ID No(s).	RCRA NonGen/NLR: RCRAInfo is EPA's comprehensive information system, providing access to data supporting the Resource Conservation and Recovery Act (RCRA) of 1976 and the Hazardous and Solid Waste Amendments (HSWA) of 1984. The database includes selective information on sites that generate, transport, store, treat, and/or dispose of hazardous waste as defined by the RCRA. Non-Generators do not presently generate hazardous waste. RCRA-SQG: This database includes selective information on sites that generate, transport, store, treat, and/or dispose of hazardous waste as defined by the Resource Conservation and Recovery Act. Small-quantity generators generate between 100kg and 1,000kg of hazardous waste per month. CERS HAZ WASTE: List of sites in the CalEPA Regulated Site Portal that fall under the Hazardous Chemical Management, Hazardous Waste Onsite, Treatment, Household Hazardous Waste Collection, Hazardous Waste Generator, and RCRA LQ HW Generator programs. CERS TANKS: List of sites in the California Environmental Protection Agency Regulated Site Portal that fall under the Aboveground Petroleum Storage and Underground Storage Tank regulatory programs. FINDS: The Facility Index System/Facility Registry System database contains both facility information and pointers to other sources that contain more detail. ECHO: The Enforcement & Compliance History Information database provides integrated compliance and enforcement information for about 800,000 facilities nationwide. CUPA Listings: A listing of Certified Unified Program sites. HAZNET: Facility and manifest data extracted from the copies of hazardous waste manifests received each year by the DTSC. This database begins with the calendar year 1993. CERS: The CalEPA Regulated Site Portal database combines data about environmentally regulated sites and facilities in California into a single database and provides an overview of regulated activities across the spectrum of environmental programs for any given location in California. These activities include haz
Presumed Hydrogeologic Setting	Cross-gradient
Database Review Summary	This automotive facility is listed as a generator of hazardous waste. Several administrative violations and hazardous waste storage violations are listed, but no releases have been reported for this facility. Based on this information, this facility is not considered a REC with respect to the Site.

Facility Name(s) and/or Address(es)	Kelly-Moore Paint, Sands Cleaner/Holt Pacific Associates, and Sara Creek Veterinary Clinic, West Marine,375 Saratoga Ave., San Jose, CA 95129
Approximate Location Relative to Site	0.076 miles (403 feet) west-southwest
EDR Map No(s).	G32, G33, G34, G35, G36, G37, G38, G39
Database(s)	RCRA NonGen/NLR, CUPA Listings, HAZNET, CERS, DRYCLEANERS, HAZMAT, CERS HAZ WASTE



Description/ID No(s).	RCRA NonGen/NLR: RCRAInfo is EPA's comprehensive information system, providing access to data supporting the Resource Conservation and Recovery Act (RCRA) of 1976 and the Hazardous and Solid Waste Amendments (HSWA) of 1984. The database includes selective information on sites that generate, transport, store, treat, and/or dispose of hazardous waste as defined by the RCRA. Non-Generators do not presently generate hazardous waste. CUPA Listings: A listing of Certified Unified Program sites. HAZNET: Facility and manifest data extracted from the copies of hazardous waste manifests received each year by the DTSC. This database begins with the calendar year 1993. CERS: The CalEPA Regulated Site Portal database combines data about environmentally regulated sites and facilities in California into a single database and provides an overview of regulated activities across the spectrum of environmental programs for any given location in California. These activities include hazardous materials and waste, state and federal cleanups, impacted ground and surface waters, and toxic materials. DRYCLEANERS: A listing of drycleaner-related facilities that have EPA ID numbers. CERS HAZ WASTE: List of sites in the CalEPA Regulated Site Portal that fall under the Hazardous Chemical Management, Hazardous Waste Onsite, Treatment, Household Hazardous Waste Collection, Hazardous Waste Generator, and RCRA LQ HW Generator programs.
Presumed Hydrogeologic Setting	Upgradient
Database Review Summary	These listings are for several facilities located in different units of a strip mall building. Of these facilities, only Kelly-Moore paints and Sands Cleaner appear to be in operation; both of these facilities are listed as handlers of hazardous waste and have related business/administrative violations. The other facilities are listed as hazardous waste generators. No releases have been reported for any of the facilities located at this address. Based on this information, none of these facilities is considered a REC with respect to the Site.
	·
Facility Name(s) and/or Address(es)	St. Claire Cadillac, Silicon Valley Pre-Owned, Stevens Creek BMW, West Coast All-Pro, Stevens Creek BMW-Subaru, Stevens Creek BMW Motorsport, 3737 Stevens Creek Blvd., Santa Clara, CA 95051; St. Claire Cadillac, 4343 Stevens Creek Blvd, Santa Clara, CA 95051
Approximate Location Relative to Site	0.086 miles (131 feet) northeast, or 0.397 miles (2098 feet) west (see database review summary)
EDR Map No(s).	H41, H42, H43, H44, H45, H46, H47, 137
Database(s)	AST, RCRA NonGen/NLR, SWEEPS UST, HIST UST, FINDS, ECHO, EMI, CERS HAZ WASTE, CERS TANKS, CUPA Listings, CERS, LUST, HIST LUST, HIST CORTESE



	AST: A listing of aboveground storage tank petroleum storage tank
	locations. RCRA NonGen/NLR: RCRAInfo is EPA's comprehensive information
	system, providing access to data supporting the Resource Conservation
	and Recovery Act (RCRA) of 1976 and the Hazardous and Solid Waste
	Amendments (HSWA) of 1984. The database includes selective
	information on sites that generate, transport, store, treat, and/or dispose of
	hazardous waste as defined by the RCRA. Non-Generators do not
	presently generate hazardous waste.
	SWEEPS UST: Statewide Environmental Evaluation and Planning System UST list. This listing is no longer updated or maintained.
	HIST UST: The Hazardous Substance Storage Container Database is a
	historical listing of UST sites. It does not contain current data.
	FINDS: The Facility Index System/Facility Registry System database
	contains both facility information and pointers to other sources that contain
	more detail.
	ECHO: The Enforcement & Compliance History Information database
	provides integrated compliance and enforcement information for about 800,000 facilities nationwide.
	EMI: The Emissions Inventory Database contains toxics and criteria
	pollutant emissions data collected by the ARB and local air pollution
	agencies.
Description/ID No(s).	CERS HAZ WASTE: List of sites in the CalEPA Regulated Site Portal that
	fall under the Hazardous Chemical Management, Hazardous Waste Onsite,
	Treatment, Household Hazardous Waste Collection, Hazardous Waste
	Generator, and RCRA LQ HW Generator programs. CERS TANKS: List of sites in the California Environmental Protection
	Agency Regulated Site Portal that fall under the Aboveground Petroleum
	Storage and Underground Storage Tank regulatory programs.
	CUPA Listings: A listing of Certified Unified Program sites.
	CERS: The CalEPA Regulated Site Portal database combines data about
	environmentally regulated sites and facilities in California into a single
	database and provides an overview of regulated activities across the
	spectrum of environmental programs for any given location in California.
	These activities include hazardous materials and waste, state and federal cleanups, impacted ground and surface waters, and toxic materials.
	LUST: A listing of leaking underground storage tank sites included in
	GeoTracker, the Water Board's data management system for sites that
	impact, or have the potential to impact, water quality in California, with
	emphasis on groundwater.
	HIST LUST: A listing of historical leaking underground fuel tank sites.
	HIST CORTESE: Hazardous Waste and Substance Site List. The sites for
	this list are designated by the State Water Resource Control Board, the Integrated Waste Board, and the Department of Toxic Substances Control.
	This listing is no longer updated.
Presumed	Downgradient/cross gradient
Hydrogeologic Setting	Downgradient/cross-gradient



The facilities at 3737 Stevens Creek Blvd. are listed as AST/UST locations and as handlers of hazardous waste. The database report identifies the St. Claire Cadillac facility at both 3737 and 4343 Stevens Creek Blvd, though this business does not appear to be located at either address in the present day or has been renamed. The 4343 Stevens Creek location of St. Claire Cadillac is listed for a gasoline UST leak, which affected only soil. The case was closed on May 17, 1996. Based on this information, this facility is not considered a REC with respect to the Site.

Facility Name(s) and/or Address(es)	Arco/BP West/Anacleto M. Ponce Jr., 401 Saratoga Ave., San Jose, CA 95129
Approximate Location Relative to Site	0.103 miles (543 feet) southwest
EDR Map No(s).	G48, G49, G53, G55, G56, G58, G59, G61, G63, G67
Database(s)	UST, EDR Hist Auto, RCRA NonGen/NLR, LUST, HIST LUST, HIST UST, CUPA Listings, HAZNET, CERS, CERS HAZ WASTE, CERS TANKS, SWEEPS UST, CHMIRS, HIST CORTESE, HAZMAT



	UST: A listing of underground storage tank sites.
	EDR Hist Auto: A listing of potential gas station/filling station/service
	station sites compiled from national collections of business directories.
	RCRA NonGen/NLR: RCRAInfo is EPA's comprehensive information
	system, providing access to data supporting the Resource Conservation
	and Recovery Act (RCRA) of 1976 and the Hazardous and Solid Waste
	Amendments (HSWA) of 1984. The database includes selective
	information on sites that generate, transport, store, treat, and/or dispose of
	hazardous waste as defined by the RCRA. Non-Generators do not
	presently generate hazardous waste.
	LUST: A listing of leaking underground storage tank sites included in
	GeoTracker, the Water Board's data management system for sites that
	impact, or have the potential to impact, water quality in California, with
	emphasis on groundwater.
	HIST LUST: A listing of historical leaking underground fuel tank sites.
	HIST UST: The Hazardous Substance Storage Container Database is a
	historical listing of UST sites. It does not contain current data.
	CUPA Listings: A listing of Certified Unified Program sites.
	HAZNET: Facility and manifest data extracted from the copies of
	hazardous waste manifests received each year by the DTSC. This
	database begins with the calendar year 1993.
Description/ID No(s).	CERS: The CalEPA Regulated Site Portal database combines data about
	environmentally regulated sites and facilities in California into a single
	database and provides an overview of regulated activities across the
	spectrum of environmental programs for any given location in California.
	These activities include hazardous materials and waste, state and federal
	cleanups, impacted ground and surface waters, and toxic materials.
	CERS HAZ WASTE: List of sites in the CalEPA Regulated Site Portal that
	fall under the Hazardous Chemical Management, Hazardous Waste Onsite,
	Treatment, Household Hazardous Waste Collection, Hazardous Waste
	Generator, and RCRA LQ HW Generator programs.
	CERS TANKS: List of sites in the California Environmental Protection
	Agency Regulated Site Portal that fall under the Aboveground Petroleum
	Storage and Underground Storage Tank regulatory programs.
	SWEEPS UST: Statewide Environmental Evaluation and Planning System
	UST list. This listing is no longer updated or maintained.
	CHMIRS: The California Hazardous Material Incident Report System
	database contains information on reported hazardous material incidents
	(accidental releases or spills).
	HIST CORTESE: Hazardous Waste and Substance Site List. The sites for
	this list are designated by the State Water Resource Control Board, the
	Integrated Waste Board, and the Department of Toxic Substances Control.
	This listing is no longer updated.
Presumed	Upgradient
Hydrogeologic Setting	-10



Database Review Summary	This facility is listed for several administrative/business plan violations, for a gasoline spill from a pump station nozzle failure, and for a gasoline UST leak. The nozzle failure occurred on June 12, 2015. Approximately 3 gallons of gasoline were released, and cleanup was completed the same day, with no known residual impacts. The UST leak affected soil and groundwater; remediation activities, including removal of soil, soil vapor extraction, were effective in reducing contamination, and the case was closed on November 12, 1999. The contaminated area does not appear to have extended beyond the boundaries of this facility. Based on this information, this facility is not considered to be a REC with respect to the Site.
----------------------------	---

Facility Name(s) and/or Address(es)	Chevron, 404 Saratoga Ave., San Jose, CA 94129
Approximate Location Relative to Site	0.103 miles (545 feet) southwest
EDR Map No(s).	G50, G51, G52, G54, G57, G60, G62, G64, G65, G66
Database(s)	UST, LUST, HIST LUST, HIST UST, RCRA NonGen/NLR, EDR Hist Auto, SWEEPS UST, RCRA-SQG, FINDS, ECHO, HAZNET, CERS HAZ WASTE, CERS TANKS, CHMIRS, Cortese, CUPA Listings, HIST CORTESE, HAZMAT, CERS, AST



UST: A listing of underground storage tank sites.

LUST: A listing of leaking underground storage tank sites included in GeoTracker, the Water Board's data management system for sites that impact, or have the potential to impact, water quality in California, with emphasis on groundwater.

HIST LUST: A listing of historical leaking underground fuel tank sites. **HIST UST:** The Hazardous Substance Storage Container Database is a historical listing of UST sites. It does not contain current data.

RCRA NonGen/NLR: RCRAInfo is EPA's comprehensive information system, providing access to data supporting the Resource Conservation and Recovery Act (RCRA) of 1976 and the Hazardous and Solid Waste Amendments (HSWA) of 1984. The database includes selective information on sites that generate, transport, store, treat, and/or dispose of hazardous waste as defined by the RCRA. Non-Generators do not presently generate hazardous waste.

EDR Hist Auto: A listing of potential gas station/filling station/service station sites compiled from national collections of business directories.

SWEEPS UST: Statewide Environmental Evaluation and Planning System UST list. This listing is no longer updated or maintained.

RCRA-SQG: This database includes selective information on sites that generate, transport, store, treat, and/or dispose of hazardous waste as defined by the Resource Conservation and Recovery Act. Small-quantity generators generate between 100kg and 1,000kg of hazardous waste per month.

FINDS: The Facility Index System/Facility Registry System database contains both facility information and pointers to other sources that contain more detail.

ECHO: The Enforcement & Compliance History Information database provides integrated compliance and enforcement information for about 800,000 facilities nationwide.

HAZNET: Facility and manifest data extracted from the copies of hazardous waste manifests received each year by the DTSC. This database begins with the calendar year 1993.

CERS HAZ WASTE: List of sites in the CalEPA Regulated Site Portal that fall under the Hazardous Chemical Management, Hazardous Waste Onsite, Treatment, Household Hazardous Waste Collection, Hazardous Waste Generator, and RCRA LQ HW Generator programs.

CERS TANKS: List of sites in the California Environmental Protection Agency Regulated Site Portal that fall under the Aboveground Petroleum Storage and Underground Storage Tank regulatory programs.

CHMIRS: The California Hazardous Material Incident Report System database contains information on reported hazardous material incidents (accidental releases or spills).

CORTESE: Sites for this list are designated by the State Water Resource Control Board (LUST), the Integrated Waste Board (SWF/LS), and the Department of Toxic Substances Control (Cal-Sites).

CUPA Listings: A listing of Certified Unified Program sites.

HIST CORTESE: Hazardous Waste and Substance Site List. The sites for this list are designated by the State Water Resource Control Board, the Integrated Waste Board, and the Department of Toxic Substances Control. This listing is no longer updated.

CERS: The CalEPA Regulated Site Portal database combines data about environmentally regulated sites and facilities in California into a single database and provides an overview of regulated activities across the

Description/ID No(s).



	spectrum of environmental programs for any given location in California. These activities include hazardous materials and waste, state and federal cleanups, impacted ground and surface waters, and toxic materials. AST: A listing of aboveground storage tank petroleum storage tank locations.
Presumed Hydrogeologic Setting	Upgradient
Database Review Summary	This facility is listed for several hazardous materials storage violations and business/administrative violations. Two releases have also occurred at the facility: in 2015, a vehicle released 1.5 gallons of engine oil onto a paved area of the gasoline station; the spill was contained and cleaned up the same day, with no known residual impacts. The facility is also listed for a gasoline UST leak discovered in 1992. The UST case is still open, but data from the most recent semi-annual monitoring report indicate that groundwater impacts are localized near the location of the original release and do not extend to the Site. Based on this information, this facility is not considered a REC with respect to the Site.

Facility Name(s) and/or Address(es)	Kiely Park Cleaners, 445 South Kiely Blvd., San Jose, CA 95117
Approximate Location Relative to Site	0.117 miles (617 feet) south-southwest
EDR Map No(s).	J70, J71, J72, J73, 78
Database(s)	CPS-SLIC, EMI, ENF, CERS, RCRA-SQG, CERS HAZ WASTE, CUPA Listings, DRYCLEANERS, HAZMAT, FINDS, ECHO, HAZNET



	000 0110 111 ()
Description/ID No(s).	CPS-SLIC: List of cleanup program sites included in GeoTracker, which is the Water Board's data management system for sites that impact, or have the potential to impact, water quality in California, with emphasis on groundwater. EMI: Toxics and criteria pollutant emissions data collected by the ARB and local air pollution agencies ENF: A listing of Water Board Enforcement Actions. CERS: The CalEPA Regulated Site Portal database combines data about environmentally regulated sites and facilities in California into a single database and provides an overview of regulated activities across the spectrum of environmental programs for any given location in California. These activities include hazardous materials and waste, state and federal cleanups, impacted ground and surface waters, and toxic materials. RCRA-SQG: This database includes selective information on sites that generate, transport, store, treat, and/or dispose of hazardous waste as defined by the Resource Conservation and Recovery Act. Small-quantity generators generate between 100kg and 1,000kg of hazardous waste per month. CERS HAZ WASTE: List of sites in the CalEPA Regulated Site Portal that fall under the Hazardous Chemical Management, Hazardous Waste Onsite, Treatment, Household Hazardous Waste Collection, Hazardous Waste Generator, and RCRA LQ HW Generator programs. CUPA Listings: A listing of Certified Unified Program sites. DRYCLEANERS: A listing of drycleaner-related facilities that have EPA ID numbers. FINDS: The Facility Index System/Facility Registry System database contains both facility information and pointers to other sources that contain more detail. ECHO: The Enforcement & Compliance History Information database provides integrated compliance and enforcement information for about 800,000 facilities nationwide. HAZNET: Facility and manifest data extracted from the copies of hazardous waste manifests received each year by the DTSC. This
Presumed	database begins with the calendar year 1993.
Hydrogeologic Setting	Upgradient
Database Review Summary	Prior to 2006, several spills of tetrachloroethene (PCE) occurred during dry cleaning operations at this facility, resulting in a PCE plume extending northeast from Kiely Park Cleaners in the shallow water-bearing zone. Groundwater investigation, remediation, and monitoring activities have been conducted at the site since 1996, and the case is still open pending completion of an indoor air investigation. Data from the most recent semiannual monitoring report, dated August 19, 2015, indicates that the groundwater gradient is northeastward, the PCE plume does not extend beneath the Site, and PCE concentrations in groundwater are decreasing. PCE has not been used at Kiely Park Cleaners since 2006, when it was replaced with a petroleum-based alternative. This facility is also listed for several business, administrative, and employee training requirement violations. Based on this information, this facility is not considered a REC with respect to the Site.



Facility Name(s) and/or Address(es)	Walmart #2486, 4080 Stevens Creek Blvd., San Jose, CA 95129
Approximate Location Relative to Site	0.136 miles (720 feet) west
EDR Map No(s).	K75, K76, K77
Database(s)	CERS HAZ WASTE, CERS, RCRA-SQG, FINDS, ECHO, CUPA Listings, HAZMAT
Description/ID No(s).	CERS HAZ WASTE: List of sites in the CalEPA Regulated Site Portal that fall under the Hazardous Chemical Management, Hazardous Waste Onsite, Treatment, Household Hazardous Waste Collection, Hazardous Waste Generator, and RCRA LQ HW Generator programs. CERS: The CalEPA Regulated Site Portal database combines data about environmentally regulated sites and facilities in California into a single database and provides an overview of regulated activities across the spectrum of environmental programs for any given location in California. These activities include hazardous materials and waste, state and federal cleanups, impacted ground and surface waters, and toxic materials. RCRA-SQG: This database includes selective information on sites that generate, transport, store, treat, and/or dispose of hazardous waste as defined by the Resource Conservation and Recovery Act. Small-quantity generators generate between 100kg and 1,000kg of hazardous waste per month. FINDS: The Facility Index System/Facility Registry System database contains both facility information and pointers to other sources that contain more detail. ECHO: The Enforcement & Compliance History Information database provides integrated compliance and enforcement information for about 800,000 facilities nationwide. CUPA Listings: A listing of Certified Unified Program sites.
Presumed Hydrogeologic Setting	Cross-gradient
Database Review Summary	This facility is listed for several business/administrative violations but has since returned to compliance. Based on this information, this facility is not considered to be a REC with respect to the Site.
<u> </u>	
Facility Name(s) and/or Address(es)	Texaco, 3690 Stevens Creek Blvd., San Jose, CA 95117
Approximate Location Relative to Site	0.153 miles (809 feet) east-northeast
EDR Map No(s).	N87, N88, N105
Database(s)	LUST, HIST LUST, HIST UST, Cortese, EMI, HAZNET, CERS



Description/ID No(s).	LUST: Leaking underground fuel tank report from GeoTracker. HIST LUST: A listing of historical leaking underground fuel tank sites. HIST UST: A listing of historical underground storage tank sites. Cortese: The sites for this list are designated by the State Water Resource Control Board (LUST), the Integrated Waste Board (SWF/LS), and the Department of Toxic Substances Control (Cal-Sites). EMI: Toxics and criteria pollutant emissions data collected by the ARB and local air pollution agencies HAZNET: Facility and manifest data extracted from the copies of hazardous waste manifests received each year by the DTSC. This database begins with the calendar year 1993. CERS: The CalEPA Regulated Site Portal database combines data about environmentally regulated sites and facilities in California into a single database and provides an overview of regulated activities across the spectrum of environmental programs for any given location in California. These activities include hazardous materials and waste, state and federal cleanups, impacted ground and surface waters, and toxic materials. HIST CORTESE: Hazardous Waste and Substance Site List. The sites for this list are designated by the State Water Resource Control Board, the Integrated Waste Board, and the Department of Toxic Substances Control. This listing is no longer updated.
Presumed Hydrogeologic Setting	Downgradient
Database Review Summary	This former gasoline station facility is listed for a 1985 gasoline UST leak affecting groundwater and soil. The LUST case is still open, with monitoring and remediation activities ongoing. The most recent groundwater monitoring report indicates that contamination does not extend to the Site, and that the direction of groundwater flow is away from the Site. Based on this information, this facility is not considered a REC with respect to the Site.
Facility Name(s) and/or	F (F 0704.0)
Address(es)	Frontier Ford, 3701 Stevens Creek Blvd., Santa Clara, CA 95051

Facility Name(s) and/or Address(es)	Frontier Ford, 3701 Stevens Creek Blvd., Santa Clara, CA 95051
Approximate Location Relative to Site	0.158 miles (833 feet) northeast
EDR Map No(s).	O91, O92, O93, 130
Database(s)	CUPA Listings, SWEEPS UST, RCRA-SQG, LUST, UST, AST, CERS HAZ WASTE, HIST UST, CA FID UST, CERS TANKS, FINDS, ECHO, HAZNET, CERS



Description/ID No(s).	CUPA Listings: A listing of Certified Unified Program sites. SWEEPS UST: Statewide Environmental Evaluation and Planning System UST list. This listing is no longer updated or maintained. RCRA-SQG: This database includes selective information on sites that generate, transport, store, treat, and/or dispose of hazardous waste as defined by the Resource Conservation and Recovery Act. Small-quantity generators generate between 100kg and 1,000kg of hazardous waste per month. LUST: Leaking underground fuel tank report from GeoTracker. UST: A listing of underground storage tank locations. AST: A listing of aboveground storage tank petroleum storage tank locations. CERS HAZ WASTE: List of sites in the CalEPA Regulated Site Portal that fall under the Hazardous Chemical Management, Hazardous Waste Onsite, Treatment, Household Hazardous Waste Collection, Hazardous Waste Generator, and RCRA LQ HW Generator programs. HIST UST: The Hazardous Substance Storage Container Database is a historical listing of UST sites. It does not contain current data. CA FID UST: The Facility Inventory Database contains a historical listing of active and inactive underground storage tank locations from the State Water Resource Control Board. CERS TANKS: List of sites in the California Environmental Protection Agency Regulated Site Portal that fall under the Aboveground Petroleum Storage and Underground Storage Tank regulatory programs. FINDS: The Facility Index System/Facility Registry System database contains both facility information and pointers to other sources that contain more detail. ECHO: The Enforcement & Compliance History Information database provides integrated compliance and enforcement information for about 800,000 facilities nationwide. HAZNET: Facility and manifest data extracted from the copies of hazardous waste manifests received each year by the DTSC. This database begins with the calendar year 1993. CERS: The CalEPA Regulated Site Portal database combines data about environmentally regulated sites and facilities
Presumed Hydrogeologic Setting	Downgradient
Database Review Summary	This facility is listed for several business plan/administrative violations and for a UST leak case. Holes and rusting were discovered on the bottom of a 550-gallon waste oil tank during its removal in 1985. Contaminants of concern were not detected in soil samples taken from the excavation, and the case was closed in 1995. Based on this information, this facility is not considered a REC with respect to the Site.
Facility Name(s) and/or	
Address(es)	Momentum Chevrolet, 3640 Stevens Creek Blvd., San Jose, CA 95117
Approximate Location Relative to Site	0.185 miles (977 feet) east



EDR Map No(s).	N96, N97, N98
Database(s)	RCRA-SQG, CPS-SLIC, CERS HAZ WASTE, CERS TANKS, FINDS, ECHO, CUPA Listings, HAZNET, CERS, RCRA NonGen/NLR, AST, HAZMAT
Description/ID No(s).	RCRA-SQG: This database includes selective information on sites that generate, transport, store, treat, and/or dispose of hazardous waste as defined by the Resource Conservation and Recovery Act. Small-quantity generators generate between 100kg and 1,000kg of hazardous waste per month. CPS-SLIC: A list of cleanup program sites included in GeoTracker. CERS HAZ WASTE: List of sites in the CalEPA Regulated Site Portal that fall under the Hazardous Chemical Management, Hazardous Waste Onsite, Treatment, Household Hazardous Waste Collection, Hazardous Waste Generator, and RCRA LQ HW Generator programs. CERS TANKS: List of sites in the California Environmental Protection Agency Regulated Site Portal that fall under the Aboveground Petroleum Storage and Underground Storage Tank regulatory programs. FINDS: The Facility Index System/Facility Registry System database contains both facility information and pointers to other sources that contain more detail. ECHO: The Enforcement & Compliance History Information database provides integrated compliance and enforcement information for about 800,000 facilities nationwide. CUPA Listings: A listing of Certified Unified Program sites. HAZNET: Facility and manifest data extracted from the copies of hazardous waste manifests received each year by the DTSC. This database begins with the calendar year 1993. CERS: The CalEPA Regulated Site Portal database combines data about environmentally regulated sites and facilities in California into a single database and provides an overview of regulated activities across the spectrum of environmental programs for any given location in California. These activities include hazardous materials and waste, state and federal cleanups, impacted ground and surface waters, and toxic materials. RCRA NonGen/NLR: RCRAInfo is EPA's comprehensive information and Recovery Act (RCRA) of 1976 and the Hazardous and Solid Waste Amendments (HSWA) of 1984. The database includes selective information on sites that generate, transport, store, treat, and/or
Presumed Hydrogeologic Setting	Cross-gradient
Database Review Summary	This facility is listed as a generator of hazardous waste and an AST location. It is also listed for site investigation activities following removal of an underground storage tank in 1986. Impacts from the UST were found to be minimal, and the case was closed in 2016. Based on this information, this facility is not considered to be a REC with respect to the Site.



Facility Name(s) and/or Address(es)	Chevron/Jiffy Lube, 403 Saratoga Ave., San Jose, CA 95129
Approximate Location Relative to Site	0.198 miles (1047 feet) southwest, 403 Saratoga Ave, San Jose, California, 95129
EDR Map No(s).	Q99, Q101, Q102, Q103, Q104
Database(s)	CUPA Listings, AST, SWEEPS UST, FINDS, LUST, HIST LUST, HIST UST, CERS
Description/ID No(s).	CUPA Listings: A listing of Certified Unified Program sites. AST: A listing of aboveground storage tank petroleum storage tank locations. SWEEPS UST: Statewide Environmental Evaluation and Planning System UST list. This listing is no longer updated or maintained. FINDS: The Facility Index System/Facility Registry System database contains both facility information and pointers to other sources that contain more detail. LUST: Leaking underground fuel tank report from GeoTracker. HIST LUST: A listing of historical leaking underground fuel tank sites. HIST UST: The Hazardous Substance Storage Container Database is a historical listing of UST sites. It does not contain current data. CERS: The CalEPA Regulated Site Portal database combines data about environmentally regulated sites and facilities in California into a single database and provides an overview of regulated activities across the spectrum of environmental programs for any given location in California. These activities include hazardous materials and waste, state and federal cleanups, impacted ground and surface waters, and toxic materials.
Presumed Hydrogeologic Setting	Upgradient
Database Review Summary	This former gasoline station facility is listed for a UST leak discovered during tank removal. Only soil was impacted by this leak, and the case was closed in 1992. Based on this information, this facility is not considered to be a REC with respect to the Site.
Facility Name(s) and/or Address(es)	Stevens Creek Chrysler/Jeep/Dodge, 4100 Stevens Creek Blvd., San Jose, CA 95129
Approximate Location Relative to Site	0.213 miles (1126 feet) west
EDR Map No(s).	R107, R108, R109
Database(s)	CERS HAZ WASTE, HIST UST, CERS TANKS, CUPA Listings, HAZMAT, CERS, HAZNET, RCRA NonGen/NLR



Description/ID No(s).	CERS HAZ WASTE: List of sites in the CalEPA Regulated Site Portal that fall under the Hazardous Chemical Management, Hazardous Waste Onsite, Treatment, Household Hazardous Waste Collection, Hazardous Waste Generator, and RCRA LQ HW Generator programs. HIST UST: The Hazardous Substance Storage Container Database is a historical listing of UST sites. It does not contain current data. CERS TANKS: List of sites in the California Environmental Protection Agency Regulated Site Portal that fall under the Aboveground Petroleum Storage and Underground Storage Tank regulatory programs. CUPA Listings: A listing of Certified Unified Program sites. CERS: The CalEPA Regulated Site Portal database combines data about environmentally regulated sites and facilities in California into a single database and provides an overview of regulated activities across the spectrum of environmental programs for any given location in California. These activities include hazardous materials and waste, state and federal cleanups, impacted ground and surface waters, and toxic materials. HAZNET: Facility and manifest data extracted from the copies of hazardous waste manifests received each year by the DTSC. This database begins with the calendar year 1993. RCRA NonGen/NLR: RCRAInfo is EPA's comprehensive information system, providing access to data supporting the Resource Conservation and Recovery Act (RCRA) of 1976 and the Hazardous and Solid Waste Amendments (HSWA) of 1984. The database includes selective information on sites that generate, transport, store, treat, and/or dispose of hazardous waste as defined by the RCRA. Non-Generators do not presently generate hazardous waste.	
Presumed Hydrogeologic Setting	Cross-gradient	
Database Review Summary	This facility is listed for several business/administrative and hazardous waste container management violations. Based on this information, this facility is not considered to be a REC with respect to the Site.	
Facility Name(s) and/or Address(es)	San Tomas Express Car Wash, 3657 Stevens Creek Blvd., Santa Clara, CA 95050	
Approximate Location Relative to Site	0.214 miles (1129 feet) east-northeast	
EDR Map No(s).	S110, S111, S112, S113, S114	
Database(s)	LUST, HIST LUST, HIST UST, SWEEPS UST, CA FID UST, CERS HAZ WASTE, CERS, HIST CORTESE	



Description/ID No(s).	LUST: Leaking underground fuel tank report from GeoTracker. HIST LUST: A listing of historical leaking underground fuel tank sites. HIST UST: The Hazardous Substance Storage Container Database is a historical listing of UST sites. It does not contain current data. SWEEPS UST: Statewide Environmental Evaluation and Planning System UST list. This listing is no longer updated or maintained. CA FID UST: The Facility Inventory Database contains a historical listing of active and inactive underground storage tank locations from the State Water Resource Control Board. CERS HAZ WASTE: List of sites in the CalEPA Regulated Site Portal that fall under the Hazardous Chemical Management, Hazardous Waste Onsite, Treatment, Household Hazardous Waste Collection, Hazardous Waste Generator, and RCRA LQ HW Generator programs. CERS: The CalEPA Regulated Site Portal database combines data about environmentally regulated sites and facilities in California into a single database and provides an overview of regulated activities across the spectrum of environmental programs for any given location in California. These activities include hazardous materials and waste, state and federal cleanups, impacted ground and surface waters, and toxic materials. HIST CORTESE: Hazardous Waste and Substance Site List. The sites for this list are designated by the State Water Resource Control Board, the Integrated Waste Board, and the Department of Toxic Substances
Presumed Hydrogeologic Setting	Control. This listing is no longer updated. Downgradient
Database Review Summary	Prior to becoming a car wash, this facility was a gasoline station. A release of gasoline occurred in 1990 as a result of UST overfill. Although impacts to soil and groundwater remain at the facility, the impacted area is limited to the immediate vicinity of the former USTs, and the case was closed in 1994. Based on this information, this facility is not considered a REC with respect to the Site.
Facility Name(s) and/or	Porsche of Stevens Creek, 4155 Stevens Creek Blvd., Santa Clara, CA
Address(es)	95051
Approximate Location Relative to Site	0.223 miles (1176 feet) west-northwest
EDR Map No(s).	R117, R118, R119, R120
Database(s)	CERS HAZ WASTE, CERS, RCRA-LQG, HAZNET, HAZMAT, RCRA NonGen/NLR



Description/ID No(s).	CERS HAZ WASTE: List of sites in the CalEPA Regulated Site Portal that fall under the Hazardous Chemical Management, Hazardous Waste Onsite, Treatment, Household Hazardous Waste Collection, Hazardous Waste Generator, and RCRA LQ HW Generator programs. CERS: The CalEPA Regulated Site Portal database combines data about environmentally regulated sites and facilities in California into a single database and provides an overview of regulated activities across the spectrum of environmental programs for any given location in California. These activities include hazardous materials and waste, state and federal cleanups, impacted ground and surface waters, and toxic materials. RCRA-LQG: RCRAInfo is EPA's comprehensive information system, providing access to data supporting the Resource Conservation and Recovery Act (RCRA) of 1976 and the Hazardous and Solid Waste Amendments (HSWA) of 1984. The database includes selective information on sites that generate, transport, store, treat, and/or dispose of hazardous waste as defined by the RCRA. Large-quantity generators generate over 1,000 kg of hazardous waste, or over 1 kg of acutely hazardous waste manifests data extracted from the copies of hazardous waste manifests received each year by the DTSC. This database begins with the calendar year 1993. RCRA NonGen/NLR: RCRAInfo is EPA's comprehensive information system, providing access to data supporting the Resource Conservation and Recovery Act (RCRA) of 1976 and the Hazardous and Solid Waste Amendments (HSWA) of 1984. The database includes selective information on sites that generate, transport, store, treat, and/or dispose of hazardous waste as defined by the RCRA. Non-Generators do not presently generate hazardous waste.
Presumed Hydrogeologic Setting	Cross-gradient
Database Review Summary	This facility is listed as a large-quantity generator of hazardous waste, and has violations related to employee training requirements and classification of waste prior to disposal. Based on this information, this facility is not considered a REC with respect to the Site.

4.3 Previous Reports

TRC also reviewed the following environmental report for the Site:

 December 5, 2019, Limited Phase II Site Investigation Report, Garden City Shopping Center, prepared by TRC.

Information provided in this report is summarized below and throughout this report:

Six soil borings were completed at the Site in June 2019 to characterize potential impacts to the Site from previous agricultural and gasoline station operations. Soil samples were analyzed for total petroleum hydrocarbons, volatile organic compounds, organochlorine pesticides, and Title 22 metals. The results of these analyses detected no chemicals exceeding Regional Water Quality Control Board (RWQCB) Environmental Screening Levels (ESLs) for a residential land use except for 220 mg/kg of lead in boring B6 at 1 foot below ground surface, which exceeds the



residential ESL of 80 mg/kg. Analyses of samples from step-out borings around B6 indicate that lead impacts are limited to within 10 feet of B6. The presence of this area of elevated lead concentrations in soil at the Site is considered a REC.

4.4 Other Environmental Record Sources

Per the ASTM standard, local and additional state records were reviewed to enhance and supplement the ASTM-required federal and state records reviewed and discussed earlier in this report. These additional records include the Department of Health/Environmental Division, the Fire Department, the Department of Toxic Substances Control, and the Regional Water Quality Control Board. Information from these sources is discussed below:

Table 4.4 - Other Environmental Record Sources

Regulatory Agency/ Department	Available Information
Department of Health/ Environmental Division	The Santa Clara County Department of Environmental Health was contacted on December 26, 2019 for any information pertaining to the Site. The Department responded stating that they do not have any records regarding the Site.
Santa Clara County Fire Department	The Santa Clara County Fire Department was contacted on December 26, 2019 for any information pertaining to the Site. The Fire Department responded stating that they do not have any records for the Site.
San Jose Fire Department	The San Jose Fire Department was contacted on December 26, 2019 for any information pertaining to the Site. The Fire Department has not responded at the time of this report; TRC will forward any records received should pertinent information become available.
Department of Toxic Substances Control	The Department of Toxic Substances Control's online EnviroStor database was accessed on January 3, 2020 for any records pertaining to the Site and for adjoining and surrounding properties within 0.5 miles of the Site. No cases were listed for the Site or for surrounding facilities within the search radius.



The Regional Water Quality Control Board's online GeoTracker database was accessed on January 3, 2020 for any records pertaining to the Site and for adjoining and surrounding properties within 0.5 miles of the Site. No cases were listed for the Site, but 16 cases were listed for surrounding properties. The following 10 cases are discussed in Section 4.2:

- Arco #2134, 401 Saratoga Ave., San Jose, CA
- Chevron #9-4304, 404 Saratoga Ave., San Jose, CA
- Chevron #9-4510, 403 Saratoga Ave., San Jose, CA
- Deuces Car Wash, 3657 Stevens Creek Blvd, Santa Clara, CA
- San Tomas Express Car Wash, 3657 Stevens Creek Blvd., Santa Clara, CA
- Exxon, 3895 Stevens Creek Blvd., Santa Clara, CA
- Exxon #7-3521, 3895 Stevens Creek Blvd, Santa Clara, CA
- Frontier Ford, 3701 Stevens Creek Blvd., Santa Clara, CA
- Momentum Chevrolet, 3640 Stevens Creek Blvd., San Jose, CA
- Texaco, 3690 Stevens Creek Blvd., San Jose, CA

The remaining 6 cases are described below:

- Century Chrysler Plymouth, 4202 Stevens Creek Blvd.: A waste oil UST and an antifreeze UST were removed from this facility in 1994. Soil samples collected during tank removal were analyzed for aromatic hydrocarbons and Title 22 metals. No analytes were detected above their respective screening levels, and the case was closed in 1995. Based on this information, this facility is not considered a REC with respect to the Site.
- Joe Kerley Lincoln Mercury, 3566 Stevens Creek Blvd.: Several gasoline and waste oil USTs were historically present at this facility, but were removed by the late 1990s. Subsequent investigation revealed the presence of TPH, BTEX, and MTBE in soil and groundwater. Following remedial actions, no significant contamination remains in soil, and only MTBE remains in groundwater; the MTBE plume remains stable and localized in the area of the former USTs. The case was closed in 2007. Based on this information, this facility is not considered a REC with respect to the Site.
- Kwik Wau Muffler, 350 S Keily Blvd.: This facility has an open case for an investigation related to the removal of several hydraulic lifts. TPH and PCBs were detected in soil at the facility following lift removal; the case remains open as facility investigation and remediation efforts continue. No groundwater impacts related to this facility have been reported. Based on this information, this facility is not considered a REC with respect to the Site.
- Shell, 4198 Stevens Creek Blvd: This facility is listed for a UST leak that affected only soil; contaminated soil was excavated, and the case was closed in 1991. Based on this information, this facility is not considered a REC with respect to the Site.
- Smythe Buick, 4201 Stevens Creek Blvd.: This facility is listed for a gasoline UST leak that affected only soil. Affected soil was excavated, and the case was closed in 1992. Based on this information, this facility is not considered a REC with respect to the Site.
- Tosco 76 #4382, 4185 Stevens Creek Blvd.: Following UST and fuel line replacement at this facility in 1998, TPH, benzene,

Regional Water Quality Control Board



Table 4.4 - Other Environmental Record Sources

Regulatory Agency/ Department	Available Information
	toluene, and xylene were detected in soil and groundwater. Natural processes appear to have reduced concentrations of contaminants in soil and groundwater, and by 2008, no contaminants of concern were detected above laboratory reporting limits at the facility, and the case was closed. Based on this information, this facility is not considered a REC with respect to the Site.



5.0 SITE RECONNAISSANCE

5.1 Methodology and Limiting Conditions

Mr. Nathan Berube, PG, conducted a Site reconnaissance of accessible areas on and around the Site on December 31, 2019 for the purpose of confirming Site land uses and identifying potential RECs. Photographs taken during the Site reconnaissance are provided in **Appendix D**. A Site Plan is included as **Figure 2**.

During the Site reconnaissance, TRC was not able to access the building interiors.

5.2 Interior and Exterior Site Observations

Unless otherwise noted, the items listed in the table below appeared in good condition with no visual evidence of staining, deterioration, or a discharge of hazardous materials; and there are no records of a release in these areas. Items where further description is warranted are discussed in the section(s) following the table.

Table 5.1 - Interior and Exterior Site Observations

Item	Present (Current/ Historic/ Not Observed)	Description
Hazardous material storage or handling areas	Not Observed	(see Section 5.2.1)
Solid and liquid wastes including municipal wastes	Present	(see Section 5.2.2)
USTs and associated piping	Not Observed	(see Section 5.2.3)
ASTs and associated piping	Not Observed	(see Section 5.2.4)
Drums and containers (≥5 gallons)	Present	A 55-gallon drum containing soil cuttings is present near the southeast corner of the Formula One Motors building.
Odors	Not Observed	
Pools of liquid, including surface water bodies and sumps (handling hazardous substances or substances likely to be hazardous only)	Not Observed	
PCBs/transformers	Present	A ground-level transformer is present on the eastern side of the site along Northlake Drive. A pole-mounted transformer is also present along the southern boundary of the Site. Both transformers appear to be in good condition with no signs of spills or staining.
Stains or corrosion	Present	Minor stains from parked vehicles are present on paved areas of the Site. These stains do not extend beyond the paved areas and are considered to be de minimis.
Drains and sumps	Not Observed	
Pits, ponds, and lagoons	Not Observed	
Stressed vegetation	Not Observed	



Table 5.1 - Interior and Exterior Site Observations

Item	Present (Current/ Historic/ Not Observed)	Description
Historic fill or other fill material	Not Observed	
Wastewater (including stormwater or discharge into a drain, ditch, underground injection system, or stream on or adjacent to the Site) Wells (including dry wells, irrigation wells, injection wells, abandoned	Present Not Observed	Several municipal stormwater drains are present onsite.
wells, or other wells)	140t Observed	
Septic systems or cesspools	Not Observed	
Vehicle storage area	Present	A vehicle storage area surrounded by a chain link fence is present on the central southern area of the Site. The vehicles appear to be in good condition.

5.2.1 Hazardous Substances

No hazardous substances including raw materials; finished products and formulations; hazardous wastes; or hazardous constituents and pollutants including intermediates and byproducts are currently present at the Site.

5.2.2 Solid and Liquid Wastes

Several dumpsters are present onsite. All appear to be in good condition with no signs of leaks or damage. Several shopping carts containing abandoned items were also observed onsite. A 55-gallon drum of soil cuttings from a Phase II environmental investigation is present onsite near the southeastern corner of Formula One Motors at 3896 Stevens Creek Boulevard. This drum appears to be in good condition with no signs of leaks or damage. TRC is currently arranging for the disposal of this investigation derived waste as non-hazardous waste.

No liquid wastes were observed onsite.

5.2.3 USTs

No USTs were observed during the Site visit.

5.2.4 ASTs

No ASTs were observed during the Site visit.



5.3 Adjoining and Surrounding Properties Reconnaissance

5.3.1 Adjoining Properties

During the Site reconnaissance, TRC viewed the adjoining properties from the Site and publicly accessible areas (e.g., public roadways, etc.).

Table 5.6 - Adjoining Properties Reconnaissance

Direction from Site	Current Land Use Description
North	Stevens Creek Boulevard borders the Site to the north. Adjoining properties to the north are operated as a shopping center, including several restaurants and retail stores.
East	The Site is bordered to the East by Northlake Drive. An auto service and parts shop and a nursing home are located to the east of the Site.
South	Adjoining properties to the south include a parking lot, a Goodwill donation center, and an Islamic center.
West	The Site is bordered on the west by Saratoga Avenue. Adjoining properties to the west are operated as car dealerships and a dentist's office.

5.3.2 Surrounding Properties

Surrounding properties generally include mixed residential and commercial entities to the north, south, east, and west.

6.0 INTERVIEWS

The following persons were interviewed to obtain historically and/or environmentally pertinent information regarding RECs associated with the Site. Interview documentation is included in **Appendix B**

Tom Ryan of Cypress Acquisitions, LLC

The information provided by each is discussed and referenced in the text or provided below. Other references and sources of information are included in **Appendix E**.



7.0 FINDINGS, OPINIONS, AND CONCLUSIONS

Potential findings can include RECs, including CREC), HRECs, and *de minimis* conditions, pursuant to the ASTM E 1527-13 standard.

RECs are defined as the presence or likely presence of any *hazardous substances* or *petroleum products* in, on, or at a *property*: (1) due to any *release* to the environment; (2) under conditions indicative of a *release* to the *environment*; or (3) under conditions that pose a *material threat* of a future *release* to the *environment*.

CRECs are defined as RECs resulting from past *releases* of *hazardous substances* or *petroleum products* that have been addressed to the satisfaction of the applicable regulatory authority (for example, as evidenced by the issuance of a no further action letter or equivalent, or meeting risk-based criteria established by regulatory authority), with *hazardous substances* or *petroleum products* allowed to remain in place subject to the implementation of required controls (e.g., *property* use restrictions, *AULs*, *institutional controls*, or *engineering controls*).

HRECs are defined as past *releases* of any *hazardous substances* or *petroleum products* that have occurred in connection with the *property* and have been addressed to the satisfaction of the applicable regulatory authority or meeting unrestricted use criteria established by a regulatory authority, without subjecting the *property* to any required controls (for example, *property* use restrictions, *AULs, institutional controls*, or *engineering controls*).

De minimis conditions are defined as conditions that generally do not present a threat to human health or the *environment* and that generally would not be the subject of an enforcement action if brought to the attention of appropriate governmental agencies. Conditions determined to be *de minimis conditions* are not RECs nor CRECs.

TRC has performed a Phase I ESA in conformance with the scope and limitations of ASTM E 1527-13 at the property located at the Garden City Shopping Center at Stevens Creek Boulevard and Saratoga Avenue in San Jose, California 95117 (Site), see **Appendices F** and **G**. Deviations from this standard are described in Sections 1.3 and 7.6 of this report.

7.1 RECs and CRECs

This assessment has revealed no evidence of RECs (including CRECs) in connection with the Site, except for the following:

REC No. 1

The Phase II environmental investigation identified elevated lead in shallow soil near the center of the Site. The Phase II investigation detected 220 mg/kg of total lead in soil collected from Boring B6 at 1 foot below ground surface, which exceeds the Regional Water Quality Control Board's Environmental Screening Level for a residential land use of 80 mg/kg. Analyses of samples from step-out borings around B6 indicate elevated lead concentrations are limited to within 10 feet of Boring B6. The presence of this area of elevated lead concentrations in soil at the Site is considered a REC.

In TRC's opinion, exposure to elevated lead in soil can be mitigated during and after construction. Accordingly, TRC recommends preparing and implementing a Soil Management



Plan (SMP) to summarize existing chemical conditions at the Site, provide worker notification, and present guidance and safety considerations for soil handling and disposal during construction or redevelopment activities.

7.2 HRECs

This assessment has revealed no evidence of HRECs in connection with the Site except for the following:

HREC No. 1

The northwestern area of the Site was operated as a gasoline station from the mid-1950s to the mid-1970s, and three underground storage tanks (USTs) were present onsite as a part of those operations. These USTs were removed in the late 1970s following closure of the gasoline station. A limited Phase II Site investigation conducted in 2019 included analyses of several soil samples from this area of the Site; no total petroleum hydrocarbons (TPH), volatile organic compounds (VOCs), or leaking underground fuel tank (LUFT 5) metals were detected exceeding Regional Water Quality Control Board (RWQCB) screening levels. The former presence of USTs at the Site is considered an HREC.

7.3 De Minimis Conditions

This assessment has revealed no evidence of *de minimis* conditions in connection with the Site except for the various oil stains on pavement from parked vehicles.

7.4 Data Gaps

TRC has made an appropriate inquiry into the commonly known and reasonably ascertainable resources concerning the historic ownership and use of the Site back to the first development per 40 CFR Part 312.24 (*Reviews of Historical Sources of Information*). Data gaps identified during this assessment include the following:

- 1. No access to the building interiors was obtained during Site reconnaissance; and
- 2. The San Jose Fire Department did not respond to our request for records pertaining to the Site.

Based on other historical sources reviewed, Data Gap Nos. 1 and 2 are not considered significant.

7.5 Limiting Conditions and Deviations

7.5.1 Accuracy and Completeness

The ASTM E 1527-13 standard recognizes inherent limitations for Phase I ESAs that apply to this report, including:



- Uncertainty Not Eliminated No Phase I ESA can wholly eliminate uncertainty regarding the potential for RECs in connection with a property. Data gaps identified during this Phase I ESA are listed in Section 7.4.
- Not Exhaustive A Phase I ESA is not an exhaustive investigation.
- Past Uses of the Property A review of standard historical sources at intervals less than 5 years is not required.

The Client is advised that the Phase I ESA conducted at the Site is a <u>limited inquiry</u> into a property's environmental status, cannot wholly eliminate uncertainty, and is not an exhaustive assessment to discover every potential source of environmental liability at the Site. Therefore, TRC does not make a statement i) of warranty or guarantee, express or implied for any specific use; ii) that the Site is free of RECs or environmental impairment; iii) that the Site is "clean;" or iv) that impairments, if any, are limited to those that were discovered while TRC was performing the Phase I ESA. This limiting statement is not meant to compromise the findings of this report; rather, it is meant as a statement of limitations within the ASTM standard and intended scope of this assessment. Specific limiting conditions identified during the Site reconnaissance are described in Section 5.1. Subsurface conditions may differ from the conditions implied by surface observations and can be evaluated more thoroughly through intrusive techniques that are beyond the scope of this assessment. Information in this report is not intended to be used as a construction document and should not be used for demolition, renovation, or other construction purposes.

This report presents TRC's Site reconnaissance observations, findings, and conclusions as they existed at the time of the Site reconnaissance. TRC makes no representation or warranty that the past or current operations at the property are or have been in compliance with applicable federal, state, and local laws, regulations, and codes. TRC makes no guarantees as to the accuracy or completeness of information obtained from others during the course of this Phase I ESA report. It is possible that information exists beyond the scope of this assessment, or that information was not provided to TRC. Additional information subsequently provided, discovered, or produced may alter findings or conclusions made in this Phase I ESA report. TRC is under no obligation to update this report to reflect such subsequent information. The findings presented in this report are based upon reasonably ascertainable information and observed Site conditions at the time of the assessment.

This report does not warrant against future operations or conditions, nor does it warrant against operations or conditions present of a type or at a location not assessed. Regardless of the findings stated in this report, TRC is not responsible for consequences or conditions arising from facts that were not fully disclosed to TRC during the assessment.

An independent data research company provided the government agency database referenced in this report. Information regarding surrounding area properties was requested for approximate minimum search distances and was assumed to be correct and complete unless obviously contradicted by TRC's observations or other credible referenced sources reviewed during the assessment.

TRC is not a professional title insurance or land surveyor firm and makes no guarantee, explicit or implied, that any land title records acquired or reviewed, or any physical descriptions or



depictions of the property in this report, represent a comprehensive definition or precise delineation of property ownership or boundaries.

7.5.2 Warranties and Representations

This report does not warrant against: (1) operations or conditions which were not evident from visual observations or historical information provided; (2) conditions which could only be determined by physical sampling or other intrusive investigation techniques; (3) locations other than the client-provided addresses and/or legal parcel description; or (4) information regarding off-Site location(s) (with possible impact to the Site) not published in publicly available records.

7.5.3 Continued Validity/User Reliance

This report is presumed to be valid, in accordance with, and subject to, the limitations specified in the ASTM E 1527-13 standard, for a period of 180 days from completion, or until the Client obtains specific information that may materially alter a finding, opinion, or conclusion in this report, or until the Client is notified by TRC that it has obtained specific information that may materially alter a finding, opinion, or conclusion in this report. Additionally, pursuant to the ASTM E 1527-13 standard, this report is presumed valid if completed less than 180 days prior to the date of acquisition of the property or (for transactions not involving an acquisition) the date of the intended transaction.

7.5.4 Significant Assumptions

During this Phase I ESA, TRC relied on database information; interviews with Site representatives, regulatory officials, and other individuals having knowledge of Site operations; and information provided by the User as requested in our authorized Scope of Work. TRC has assumed that the information provided is true and accurate. Reliance on electronic database search reports is subject to the limitations set forth in those reports. TRC did not independently verify the information provided. TRC found no reason to question the validity of the information received unless explicitly noted elsewhere in this report. If other information is discovered and/or if previous reports exist that were not provided to TRC, our conclusions may not be valid.




8.0 REFERENCES

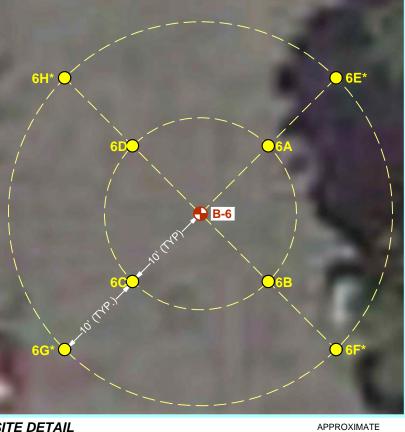
Description/Title of Document(s) Received or Agency Contacted	Date Information Request Filled/Date of Agency Contact	Reference Source	
Regulatory database search and historical sources discussed herein	December 18, 2019	EDR Inquiry Number: 5909614	
The EDR Aerial Photo Decade Package	December 18, 2019	EDR Inquiry Number: 5909614	
EDR Building Permit Report	December 18, 2019	EDR Inquiry Number: 5909614	
The EDR-City Directory Abstract	December 18, 2019	EDR Inquiry Number: 5909614	
EDR Environmental Lien and AUL Search	December 26, 2019	EDR Inquiry Number: 5909614	
Certified Sanborn® Map Report	December 18, 2019	EDR Inquiry Number: 5909614	
EDR Historical Topo Map Report with QuadMatch™	December 18, 2019	EDR Inquiry Number: 5909614	
Interview with Tom Ryan	December 18, 2019	User Questionnaire (Appendix B)	
Fire Department	December 26, 2019	Records request via email	
Health Department	December 26, 2019	Records request via email	
Provided prior environmental reports as discussed in Section 4.4	December 2019	N/A	
Regional Water Quality Control Board	January 3, 2020	GeoTracker online database accessed via https://geotracker.waterboards.ca.gov/	
Department of Toxic Substances Control	January 3, 2020	EnviroStor online database accessed via https://www.envirostor.dtsc.ca.gov/public/	



9.0 NON-SCOPE ITEMS

This Phase I ESA report was limited to those items in the ASTM E1527-13 standard. No ASTM E1527-13 non-scope services were performed as part of this Phase I ESA.





LEGEND

Approximate locations of:



Monitoring well

Stepout boring



Boring



SCALE (FEET)

NOTE: * = Soil samples were archived but not tested.

SOURCE AERIAL PHOTO (BOTH VIEWS): Google Earth, May 2018.

SITE PLAN AND DETAIL

Garden City Shopping Center Saratoga Avenue and Stevens Creek Boulevard San Jose, California





Appendix A: Database Radius Report Garden City Project Stevens Creek Boulevard San Jose, CA 95117

Inquiry Number: 5909614.2s

December 18, 2019

The EDR Radius Map™ Report with GeoCheck®



6 Armstrong Road, 4th floor Shelton, CT 06484 Toll Free: 800.352.0050 www.edrnet.com

TABLE OF CONTENTS

SECTION	PAGE
Executive Summary	ES1
Overview Map	2
Detail Map.	3
Map Findings Summary.	4
Map Findings	9
Orphan Summary	473
Government Records Searched/Data Currency Tracking	GR-1
GEOCHECK ADDENDUM	
Physical Setting Source Addendum	A-1
Physical Setting Source Summary	A-2
Physical Setting Source Map	A-7
Physical Setting Source Map Findings	A-8
Physical Setting Source Records Searched	PSGR-

Thank you for your business.Please contact EDR at 1-800-352-0050 with any questions or comments.

Disclaimer - Copyright and Trademark Notice

This Report contains certain information obtained from a variety of public and other sources reasonably available to Environmental Data Resources, Inc. It cannot be concluded from this Report that coverage information for the target and surrounding properties does not exist from other sources. NO WARRANTY EXPRESSED OR IMPLIED, IS MADE WHATSOEVER IN CONNECTION WITH THIS REPORT. ENVIRONMENTAL DATA RESOURCES, INC. SPECIFICALLY DISCLAIMS THE MAKING OF ANY SUCH WARRANTIES, INCLUDING WITHOUT LIMITATION, MERCHANTABILITY OR FITNESS FOR A PARTICULAR USE OR PURPOSE. ALL RISK IS ASSUMED BY THE USER. IN NO EVENT SHALL ENVIRONMENTAL DATA RESOURCES, INC. BE LIABLE TO ANYONE, WHETHER ARISING OUT OF ERRORS OR OMISSIONS, NEGLIGENCE, ACCIDENT OR ANY OTHER CAUSE, FOR ANY LOSS OF DAMAGE, INCLUDING, WITHOUT LIMITATION, SPECIAL, INCIDENTAL, CONSEQUENTIAL, OR EXEMPLARY DAMAGES. ANY LIABILITY ON THE PART OF ENVIRONMENTAL DATA RESOURCES, INC. IS STRICTLY LIMITED TO A REFUND OF THE AMOUNT PAID FOR THIS REPORT. Purchaser accepts this Report "AS IS". Any analyses, estimates, ratings, environmental risk levels or risk codes provided in this Report are provided for illustrative purposes only, and are not intended to provide, nor should they be interpreted as providing any facts regarding, or prediction or forecast of, any environmental risk for any property. Only a Phase I Environmental Site Assessment performed by an environmental professional can provide information regarding the environmental risk for any property. Additionally, the information provided in this Report is not to be construed as legal advice.

Copyright 2019 by Environmental Data Resources, Inc. All rights reserved. Reproduction in any media or format, in whole or in part, of any report or map of Environmental Data Resources, Inc., or its affiliates, is prohibited without prior written permission.

EDR and its logos (including Sanborn and Sanborn Map) are trademarks of Environmental Data Resources, Inc. or its affiliates. All other trademarks used herein are the property of their respective owners.

A search of available environmental records was conducted by Environmental Data Resources, Inc (EDR). The report was designed to assist parties seeking to meet the search requirements of EPA's Standards and Practices for All Appropriate Inquiries (40 CFR Part 312), the ASTM Standard Practice for Environmental Site Assessments (E 1527-13), the ASTM Standard Practice for Environmental Site Assessments for Forestland or Rural Property (E 2247-16), the ASTM Standard Practice for Limited Environmental Due Diligence: Transaction Screen Process (E 1528-14) or custom requirements developed for the evaluation of environmental risk associated with a parcel of real estate.

TARGET PROPERTY INFORMATION

ADDRESS

STEVENS CREEK BOULEVARD SAN JOSE, CA 95117

COORDINATES

Latitude (North): 37.3223640 - 37° 19' 20.51" Longitude (West): 121.9693760 - 121° 58' 9.75"

Universal Tranverse Mercator: Zone 10 UTM X (Meters): 591315.9 UTM Y (Meters): 4130928.2

Elevation: 136 ft. above sea level

USGS TOPOGRAPHIC MAP ASSOCIATED WITH TARGET PROPERTY

Target Property Map: 5640416 SAN JOSE WEST, CA

Version Date: 2012

AERIAL PHOTOGRAPHY IN THIS REPORT

Portions of Photo from: 20140606 Source: USDA

Target Property Address: STEVENS CREEK BOULEVARD SAN JOSE, CA 95117

MAP ID	SITE NAME	ADDRESS	DATABASE ACRONYMS	RELATIVE ELEVATION	DIST (ft. & mi.) DIRECTION
A1	1X PLAZA II	3896 STEVENS CREEK B	HAZNET	Lower	1 ft.
A2	1X BANK OF THE WEST	3888 STEVENS CREEK B	HAZNET	Higher	1 ft.
A3	ZAKNICK S FLYING A S	3896 STEVENS CREEK R	EDR Hist Auto	Lower	1 ft.
B4	OUT OF BUSINESS (ROC	360 SARATOGA AV	EMI, HAZMAT, CERS	Higher	50, 0.009, SW
C5	BEAUTIFUL SMILE DENT	335 SARATOGA AVE STE	RCRA NonGen / NLR	Higher	154, 0.029, West
C6	UNITED IMPORTS	3910 STEVENS CREEK B	CERS HAZ WASTE, CUPA Listings, CERS	Higher	169, 0.032, WNW
C7	UNITED IMPORTS FINAN	3910 STEVENS CREEK B	RCRA NonGen / NLR	Higher	169, 0.032, WNW
C8	ALLEN S BOB CHEVRON	315 SARATOGA VILLA P	EDR Hist Auto	Higher	171, 0.032, WNW
D9	PEP BOYS STORE#0873	3780 STEVENS CREEK B	CERS HAZ WASTE, CUPA Listings, HAZNET, HAZMAT,	. Lower	201, 0.038, ENE
D10	PEP BOYS STORE#0873	3780 STEVENS CREEK B	RCRA NonGen / NLR	Lower	201, 0.038, ENE
E11	RONS EXXON	3895 STEVENS CREEK	EDR Hist Auto	Lower	203, 0.038, NNE
E12	EXXON #7-3521	3895 STEVENS CREEK B	LUST, HIST LUST, HIST CORTESE, CERS	Lower	203, 0.038, NNE
E13	EXXON SERVICE STATIO	3895 STEVENS CREEK R	RCRA-SQG, HIST UST, FINDS, ECHO	Lower	203, 0.038, NNE
E14	STEVENS CREEK EXXON	3895 STEVENS CREEK B	HIST UST	Lower	203, 0.038, NNE
F15	CAMINO CAMPER OF SAN	3939 STEVENS CREEK B	SWEEPS UST, HIST UST	Lower	270, 0.051, NW
F16	CAMINO CAMPER OF SAN	3939 STEVENS CRK BLV	HIST UST	Lower	270, 0.051, NW
F17	CAMINO CAMP/S/J INC	3939 STEVENS CK BD	EDR Hist Auto	Lower	270, 0.051, NW
F18	CAMINO CAMPER	3939 STEVENS CREEK B	CA FID UST	Lower	270, 0.051, NW
E19	ALASIA INC	3787 STEVENS CREEK B	EDR Hist Cleaner	Lower	278, 0.053, NNE
E20	DRY CLEAN 4U	3787 STEVENS CREEK B	DRYCLEANERS	Lower	278, 0.053, NNE
E21	DRY CLEAN USA	3787 STEVENS CREEK B	RCRA-SQG	Lower	278, 0.053, NNE
E22	FOTOMASTER	3787 STEVENS CREEK B	RCRA-SQG, FINDS, ECHO, HAZNET	Lower	278, 0.053, NNE
G23	GRAND CENTRAL SAUNA	376 SARATOGA AV 1	HAZMAT	Higher	303, 0.057, SW
B24	BAY MART DRY CLEANIN	400 S SARATOGA AV	EDR Hist Cleaner	Higher	313, 0.059, SSW
B25	BAY MART SERVICE STA	400 S SARATOGA AV	EDR Hist Auto	Higher	313, 0.059, SSW
C26	SAN JOSE BRITISH MOT	4040 STEVENS CREEK B	RCRA-SQG, CERS HAZ WASTE, CERS TANKS, FINDS,	ECHO <u>H</u> igher	338, 0.064, West
C27	JAGUAR SAN JOSE	4040 STEVENS CREEK B	RCRA NonGen / NLR	Higher	338, 0.064, West
H28	JULES DUC CONSTRUCTI	3777 STEVENS CREEK	San Mateo Co. BI	Lower	381, 0.072, NNE
D29	NATIONWIDE SAFTI-RAK	3744 STEVENS CREEK R	EDR Hist Auto	Lower	383, 0.073, ENE
D30	STRESS FREE AUTO CAR	3744 STEVENS CREEK B	CUPA Listings	Lower	383, 0.073, ENE
D31	DISCOUNT TIRE CENTER	3744 STEVENS CREEK B	RCRA-SQG, FINDS, ECHO	Lower	383, 0.073, ENE
G32	KELLY-MOORE PAINT CO	375 SARATOGA AVE STE	RCRA NonGen / NLR	Higher	403, 0.076, WSW
G33	KELLY-MOORE PAINT CO	375 SARATOGA AVE STE	CUPA Listings, HAZNET, CERS	Higher	403, 0.076, WSW
G34	SANDS CLEANER	375 SARATOGA AVE STE	RCRA NonGen / NLR	Higher	403, 0.076, WSW
G35	WEST MARINE	375 SARATOGA AVE STE	RCRA NonGen / NLR	Higher	403, 0.076, WSW
G36	KELLY-MOORE PAINT CO	375 SARATOGA AV STE	CUPA Listings	Higher	403, 0.076, WSW
G37	HOLT PACIFIC ASSOCIA	375 SARATOGA AVE STE	CERS HAZ WASTE, CUPA Listings, DRYCLEANERS,	Higher	403, 0.076, WSW
G38	SARA CREEK VETERINAR	375 S SARATOGA AV	CUPA Listings	Higher	403, 0.076, WSW
G39	0826 KELLY MOORE PAI	375 SARATOGA AVE	CERS HAZ WASTE, CERS	Higher	403, 0.076, WSW
			·	J	,

Target Property Address: STEVENS CREEK BOULEVARD SAN JOSE, CA 95117

MAP ID	SITE NAME	ADDRESS		RELATIVE ELEVATION	DIST (ft. & mi.) DIRECTION
140	KEMP S SHELL SERVICE	3998 STEVENS CREEK B	EDR Hist Auto	Higher	438, 0.083, WNW
H41	ST. CLAIRE CADILLAC	STEVENS CREEK	AST	Lower	455, 0.086, NE
H42	SILICON VALLEY PRE-O	3737 STEVENS CREEK B	RCRA NonGen / NLR	Lower	456, 0.086, NE
H43	STEVENS CREEK BMW	3737 STEVENS CREEK B	SWEEPS UST	Lower	456, 0.086, NE
H44	ST CLAIRE CADILLAC	3737 STEVENS CREEK B	AST	Lower	456, 0.086, NE
H45	WEST COAST ALL-PRO	3737 STEVENS CREEK B	RCRA NonGen / NLR	Lower	456, 0.086, NE
H46	STEVENS CREEK BMW-SU	3737 STEVENS CREEK B	HIST UST, RCRA NonGen / NLR, FINDS, ECHO, EMI	Lower	456, 0.086, NE
H47	STEVENS CREEK BMW MO	3737 STEVENS CREEK B	CERS HAZ WASTE, CERS TANKS, CUPA Listings, CERS	Lower	456, 0.086, NE
G48	M S ARCO	401 S SARATOGA AVE	UST	Higher	545, 0.103, SW
G49	J R ARCO AM PM	401 SARATOGA AVE	EDR Hist Auto	Higher	545, 0.103, SW
G50	CHEVRON STATION #943	404 SARATOGA AV	UST	Higher	545, 0.103, SW
G51	USA PETROLEUM COMPAN	404 S SARATOGA AVENU	LUST, HIST LUST, HIST UST	Higher	545, 0.103, SW
G52	OILSTOP INC	404 SARATOGA AVE	RCRA NonGen / NLR	Higher	545, 0.103, SW
G53	M&S ARCO DBA ROYAL G	401 SARATOGA AVE	RCRA NonGen / NLR	Higher	545, 0.103, SW
G54	CHEVRON STATIONS INC	404 SARATOGA AVE	EDR Hist Auto	Higher	545, 0.103, SW
G55	ARCO #2134	401 S SARATOGA AVE	LUST, HIST LUST, HIST UST, CUPA Listings, HAZNET,	Higher	545, 0.103, SW
G56	M S ARCO	401 S SARATOGA AVE	CERS HAZ WASTE, CERS	Higher	545, 0.103, SW
G57	CHEVRON USA INC	404 SARATOGA AVE A	SWEEPS UST	Higher	545, 0.103, SW
G58	ARCO 02134	401 S SARATOGA AVE	UST	Higher	545, 0.103, SW
G59	BP WEST COAST PRODUC	401 SARATOGA AVE	RCRA NonGen / NLR	Higher	545, 0.103, SW
G60	CHEVRON	404 SARATOGA AVE	RCRA-SQG, FINDS, ECHO, HAZNET	Higher	545, 0.103, SW
G61	ARCO 02134	401 S SARATOGA AVE	CERS HAZ WASTE, CERS TANKS	Higher	545, 0.103, SW
G62	OIL STOP LLC	404 SARATOGA AVE	RCRA NonGen / NLR	Higher	545, 0.103, SW
G63	ANACLETO M PONCE JR	401 SARATOGA AVE	SWEEPS UST, HIST UST	Higher	545, 0.103, SW
G64	CHEVRON	404 SARATOGA	LUST, CERS HAZ WASTE, CERS TANKS, CHMIRS, Cortes	e,Higher	545, 0.103, SW
G65	USA PETROLEUM COMPAN	404 SARATOGA AVE	HIST UST	Higher	545, 0.103, SW
G66	OILSTOP INC.	404 SARATOGA AV B	AST	Higher	545, 0.103, SW
G67	ARCO FACILITY #02134	401 SARATOGA AV	CHMIRS, CUPA Listings, HIST CORTESE, HAZMAT	Higher	545, 0.103, SW
168	COST PLUS INC #6013	4050 STEVENS CREEK B	RCRA NonGen / NLR	Higher	614, 0.116, WNW
169	COST PLUS INC #6013	4050 STEVENS CREEK B	CUPA Listings, HAZNET	Higher	614, 0.116, WNW
J70	KIELY PARK CLEANERS	445 SOUTH KIELY BLVD	CPS-SLIC, EMI, ENF, CERS	Higher	617, 0.117, SSW
J71	KIELY PARK CLEANERS	445 S KIELY BLVD	RCRA-SQG, CPS-SLIC, CERS HAZ WASTE, CUPA Listings	s, Higher	617, 0.117, SSW
J72	SOUTH KIELY	445 S KIELY BLVD	CPS-SLIC	Higher	617, 0.117, SSW
J73	S & N COMPANY	445 S KIELY BLVD NO	RCRA-SQG, FINDS, ECHO, HAZNET	Higher	617, 0.117, SSW
J74	7-ELEVEN INC STORE #	497 KIELY BL	CUPA Listings, CERS	Higher	664, 0.126, SSW
K75	WALMART NEIGHBORHOOD	4080 STEVENS CREEK B	RCRA-SQG, FINDS, ECHO	Higher	720, 0.136, West
K76	WALMART NEIGHBORHOOD	4080 STEVENS CREEK B	CUPA Listings, HAZMAT	Higher	720, 0.136, West
K77	WALMART #2486	4080 STEVENS CREEK B	CERS HAZ WASTE, CERS	Higher	720, 0.136, West
78	KIELY PARK CLEANERS	445 KIELY BLVD STE 2	DRYCLEANERS	Higher	750, 0.142, SW

Target Property Address: STEVENS CREEK BOULEVARD SAN JOSE, CA 95117

Silck Of	I Map ID to see Idii detali.				
MAP ID	SITE NAME	ADDRESS		RELATIVE ELEVATION	DIST (ft. & mi.) DIRECTION
79	AVERY H SMITH AND CO	354 BOYNTON AVE	HIST UST	Lower	757, 0.143, ESE
L80	PRECISION MOTOR WORK	2545 KEYSTONE AV 1	CUPA Listings, HAZNET	Lower	766, 0.145, NNE
L81	PRECISION MOTOR WORK	2545 KEYSTONE AVE	CERS HAZ WASTE, HAZNET, CERS	Lower	766, 0.145, NNE
L82	PRECISION MOTORWORKS	2545 KEYSTONE AVE	RCRA NonGen / NLR	Lower	766, 0.145, NNE
L83	SOWELL & SON LLC - P	2545 KEYSTONE AVE	RCRA NonGen / NLR	Lower	766, 0.145, NNE
M84	AAA NCNU CAR CARE PL	2615 KEYSTONE AVE	AST	Lower	774, 0.147, North
M85	CAR CARE PLUS	2615 KEYSTONE AVE	AST	Lower	774, 0.147, North
M86	STEVENS CREEK MITSUB	2615 KEYSTONE AVE	CERS HAZ WASTE, CERS	Lower	774, 0.147, North
N87	TEXACO	3690 STEVENS CREEK B	LUST, HIST LUST, HIST UST, Cortese, EMI, HAZNET,	Lower	809, 0.153, ENE
N88	TEXACO DOWNSTREAM #2	3690 STEVENS CREEK B	RCRA NonGen / NLR	Lower	809, 0.153, ENE
L89	KEYSTONE AUTO SERVIC	2525 KEYSTONE AVE	CERS HAZ WASTE, HAZNET, CERS	Lower	832, 0.158, NE
L90	KEYSTONE AUTO SERVIC	2525 KEYSTONE AVE	RCRA NonGen / NLR	Lower	832, 0.158, NE
O91	FRONTIER FORD	3701 STEVENS CREEK B	CUPA Listings	Lower	833, 0.158, NE
O92	ANDERSON BEHEL	3701 STEVENS CREEK B	SWEEPS UST	Lower	833, 0.158, NE
O93	FFBH MOTORS LLC DBA	3701 STEVENS CREEK B	RCRA-SQG, LUST, UST, AST, CERS HAZ WASTE, SWEE	PSLower	833, 0.158, NE
P94	ABL PROPERTIES, INC.	2650 KEYSTONE AVENUE	RCRA NonGen / NLR	Lower	918, 0.174, NNW
P95	VISTA DEL LAGO	2650 KEYSTONE AVE.	RCRA NonGen / NLR	Lower	918, 0.174, NNW
N96	SAN JOSE CHEVROLET	3640 STEVENS CREEK B	RCRA-SQG, CPS-SLIC, CERS HAZ WASTE, CERS TANKS	S, Lower	977, 0.185, East
N97	RMH3 INC DBA MOMENTV	3640 STEVENS CREEK B	RCRA NonGen / NLR	Lower	977, 0.185, East
N98	MOMENTUM CHEVROLET	3640 STEVENS CREEK B	AST, HAZNET, HAZMAT	Lower	977, 0.185, East
Q99	IA 052813 JIFFY LUBE	403 SARATOGA AV	CUPA Listings	Higher	1047, 0.198, SW
Q100	JIFFY LUBE #1299	403 SARATOGA AVE	AST, SWEEPS UST, FINDS	Higher	1047, 0.198, SW
Q101	CHEVRON #9-4510	403 S SARATOGA AVE	LUST, HIST LUST, HIST UST, CERS	Higher	1047, 0.198, SW
Q102	CHEVRON	403 SARATOGA	HIST CORTESE, HAZMAT	Higher	1047, 0.198, SW
Q103	94510	403 SARATOGA AVE	HIST UST	Higher	1047, 0.198, SW
Q104	JIFFY LUBE #1299	403 SARATOGA AV	CUPA Listings	Higher	1047, 0.198, SW
N105	TEXACO	3690 STEVENS CREEK	LUST, HIST UST, HIST CORTESE	Lower	1051, 0.199, ENE
106	JOHN MICHAEL SOBRATO	470 SARATOGA AVE	RCRA NonGen / NLR	Higher	1080, 0.205, SSW
R107	STEVENS CREEK CHRYSL	4100 STEVENS CREEK B	CERS HAZ WASTE, HIST UST, CERS TANKS, CUPA	Higher	1126, 0.213, West
R108	STEVENS CREEK CHRYSL	4100 STEVENS CREEK B	CUPA Listings, HAZNET	Higher	1126, 0.213, West
R109	STEVENS CREEK CHRYSL	4100 STEVENS CREEK B	RCRA NonGen / NLR	Higher	1126, 0.213, West
S110	SAN TOMAS EXPRESS CA	3657 STEVENS CREEK B	LUST, HIST LUST, HIST UST	Lower	1129, 0.214, ENE
S111	SAN TOMAS EXPRESS CA	3657 STEVENS CREEK B	SWEEPS UST, CA FID UST	Lower	1129, 0.214, ENE
S112	STEVENS CREEK AUTO C	3657 STEVENS CREEK B	CERS HAZ WASTE, CERS	Lower	1129, 0.214, ENE
S113	SAN TOMAS EXPRESS WA	3657 STEVENS CK BLVD	HIST UST	Lower	1129, 0.214, ENE
S114	SAN TOMAS EXPRESS CA	3657 STEVENS CREEK B	LUST, HIST CORTESE, CERS	Lower	1129, 0.214, ENE
T115	NORTHERN DENTAL CARE	122 SARATOGA AVE	CERS HAZ WASTE, CERS	Lower	1150, 0.218, NNE
T116	SOUTH BAY HEALTH CEN	122 SARATOGA AV	CUPA Listings	Lower	1150, 0.218, NNE
R117	PORSCHE OF STEVENS C	4155 STEVENS CREEK B	CERS HAZ WASTE, CERS	Higher	1176, 0.223, WNW
				-	

Target Property Address: STEVENS CREEK BOULEVARD SAN JOSE, CA 95117

MAP ID	SITE NAME	ADDRESS		RELATIVE ELEVATION	DIST (ft. & mi.) DIRECTION
R118	PORSCHE OF STEVENS C	4155 STEVENS CREEK B	RCRA-LQG	Higher	1176, 0.223, WNW
R119	PORSCHE OF STEVENS C	4155 STEVENS CREEK B	HAZNET, HAZMAT	Higher	1176, 0.223, WNW
R120	UAG STEVENS CREEK II	4155 STEVENS CREEK B	RCRA NonGen / NLR	Higher	1176, 0.223, WNW
R121	CONTINENTAL \$1.75 CL	4160 STEVENS CREEK B	CUPA Listings	Higher	1317, 0.249, West
R122	CONTINENTAL CLEANERS	4160 STEVENS CREEK B	DRYCLEANERS, EMI, CERS	Higher	1317, 0.249, West
R123	TOSCO 76 #4832	4185 STEVENS CREEK B	LUST, HIST LUST	Higher	1350, 0.256, WNW
R124	UNION OIL SS 4832	4185 STEVENS CREEK B	LUST, HIST UST, HAZNET, HIST CORTESE, CERS	Higher	1350, 0.256, WNW
U125	KWICK WAU MUFFLER	350 S. KILEY BLVD	CPS-SLIC	Higher	1384, 0.262, WSW
U126	KWICK WAU MUFFLER	350 S. KILEY BLVD	CPS-SLIC, CERS	Higher	1384, 0.262, WSW
V127	SHELL	4198 STEVENS CREEK B	LUST	Higher	1427, 0.270, West
V128	SHELL	4198 STEVENS CREEK	LUST, HIST CORTESE, CERS	Higher	1427, 0.270, West
V129	SHELL	4198 STEVENS CREEK B	HIST LUST	Higher	1427, 0.270, West
130	FRONTIER FORD	3701 STEVENS CREEK	HIST CORTESE	Lower	1440, 0.273, ENE
W131	CENTURY CHRYSLER PLY	4202 STEVENS CREEK B	HIST LUST, SWEEPS UST, EMI	Higher	1618, 0.306, West
W132	STEVENS CREEK TOYOTA	4202 STEVENS CREEK B	RCRA-SQG, LUST, AST, CERS HAZ WASTE, HIST UST,	Higher	1618, 0.306, West
V133	SMYTHE EUROPEAN COLL	4201 STEVENS CREEK B	RCRA-SQG, LUST, HIST LUST, HIST UST, FINDS, ECHO,	Higher	1633, 0.309, WNW
V134	SMYTHE BUICK	4201 STEVENS CREEK	LUST, HIST CORTESE, CERS	Higher	1633, 0.309, WNW
135	JOE KERLEY FORD LINC	3566 STEVENS CREEK B	RCRA-LQG, LUST, HIST LUST, SWEEPS UST, HIST UST,	Lower	1760, 0.333, East
136	CLASSIC CLEANERS	220 SARATOGA AVE	RCRA-SQG, CPS-SLIC, CERS HAZ WASTE, FINDS, ECHC), Lower	2034, 0.385, NNE
137	ST CLAIRE CADILLAC	4343 STEVENS CREEK B	LUST, HIST LUST, HIST UST, RCRA NonGen / NLR,	Higher	2098, 0.397, West
X138	ANDERSON-BEHEL	4355 STEVENS CREEK B	LUST, HIST LUST, HIST CORTESE, CERS	Higher	2396, 0.454, West
139	TEXACO	3500 STEVENS CREEK B	LUST, HIST LUST, CUPA Listings, HIST CORTESE, CERS	Lower	2424, 0.459, East
Y140	BP #11211	590 SARATOGA AVE	LUST, CERS HAZ WASTE, CERS TANKS, CUPA Listings,	. Higher	2436, 0.461, SW
Y141	CONOCOPHILLIPS #1121	590 SARATOGA AVE	LUST, HIST LUST	Higher	2436, 0.461, SW
Y142	BP #11211	590 SARATOGA AVE	LUST, HIST LUST	Higher	2436, 0.461, SW
X143	FRONTIER INFINITI	4355 STEPHENS CREEK	LUST, CERS	Higher	2441, 0.462, West
Z144	CHEVRON #9-7162	275 SARATOGA AVE	LUST, HIST LUST, SWEEPS UST	Lower	2540, 0.481, NNE
145	EXXON #7-3544	601 SARATOGA AVE	LUST, HIST LUST, SWEEPS UST, CUPA Listings,	Higher	2560, 0.485, SW
Z146	UNOCAL #5815	298 SARATOGA AVE	LUST, HIST LUST	Lower	2620, 0.496, NNE
Z147	UNOCAL #5815	298 SARATOGA AVENUE	LUST, HIST CORTESE, CERS	Lower	2620, 0.496, NNE

TARGET PROPERTY SEARCH RESULTS

The target property was not listed in any of the databases searched by EDR.

DATABASES WITH NO MAPPED SITES

No mapped sites were found in EDR's search of available ("reasonably ascertainable ") government records either on the target property or within the search radius around the target property for the following databases:

STANDARD ENVIRONMENTAL RECORDS

Federal NPL si	ite list
----------------	----------

NPL	National Priority List
	Proposed National Priority List Sites

NPL LIENS..... Federal Superfund Liens

Federal Delisted NPL site list

Delisted NPL...... National Priority List Deletions

Federal CERCLIS list

FEDERAL FACILITY	Federal Facility Site Information listing
SEMS	Superfund Enterprise Management System

Federal CERCLIS NFRAP site list

SEMS-ARCHIVE...... Superfund Enterprise Management System Archive

Federal RCRA CORRACTS facilities list

CORRACTS..... Corrective Action Report

Federal RCRA non-CORRACTS TSD facilities list

RCRA-TSDF...... RCRA - Treatment, Storage and Disposal

Federal RCRA generators list

Federal institutional controls / engineering controls registries

LUCIS	Land Use Control Information System
US ENG CONTROLS	Engineering Controls Sites List
	Sites with Institutional Controls

Federal ERNS list

ERNS..... Emergency Response Notification System

State- and tribal - equivalent NPL

RESPONSE...... State Response Sites

State- and tribal - equivalent CERCLIS

ENVIROSTOR EnviroStor Database

State and tribal landfill and/or solid waste disposal site lists

SWF/LF..... Solid Waste Information System

State and tribal leaking storage tank lists

INDIAN LUST..... Leaking Underground Storage Tanks on Indian Land

State and tribal registered storage tank lists

FEMA UST...... Underground Storage Tank Listing

INDIAN UST...... Underground Storage Tanks on Indian Land

State and tribal voluntary cleanup sites

State and tribal Brownfields sites

BROWNFIELDS..... Considered Brownfieds Sites Listing

ADDITIONAL ENVIRONMENTAL RECORDS

Local Brownfield lists

US BROWNFIELDS..... A Listing of Brownfields Sites

Local Lists of Landfill / Solid Waste Disposal Sites

WMUDS/SWAT..... Waste Management Unit Database

SWRCY..... Recycler Database

HAULERS...... Registered Waste Tire Haulers Listing

INDIAN ODI...... Report on the Status of Open Dumps on Indian Lands

ODI..... Open Dump Inventory

DEBRIS REGION 9..... Torres Martinez Reservation Illegal Dump Site Locations

IHS OPEN DUMPS..... Open Dumps on Indian Land

Local Lists of Hazardous waste / Contaminated Sites

US HIST CDL..... Delisted National Clandestine Laboratory Register

HIST Cal-Sites _____ Historical Calsites Database SCH_____ School Property Evaluation Program

Local Land Records

LIENS...... Environmental Liens Listing
LIENS 2...... CERCLA Lien Information
DEED...... Deed Restriction Listing

Records of Emergency Release Reports

HMIRS..... Hazardous Materials Information Reporting System CHMIRS..... California Hazardous Material Incident Report System

LDS...... Land Disposal Sites Listing
MCS..... Military Cleanup Sites Listing
SPILLS 90..... SPILLS 90 data from FirstSearch

Other Ascertainable Records

FUDS....... Formerly Used Defense Sites DOD...... Department of Defense Sites

SCRD DRYCLEANERS...... State Coalition for Remediation of Drycleaners Listing

US FIN ASSUR_____ Financial Assurance Information

EPA WATCH LIST..... EPA WATCH LIST

TSCA...... Toxic Substances Control Act

RAATS......RCRA Administrative Action Tracking System

ICIS...... Integrated Compliance Information System

FTTS......FIFŘA/ TSCA Tracking System - FIFŘA (Federal Insecticide, Fungicide, & Rodenticide

Act)/TSCA (Toxic Substances Control Act)

COAL ASH EPA..... Coal Combustion Residues Surface Impoundments List

PCB TRANSFORMER...... PCB Transformer Registration Database

RADINFO...... Radiation Information Database

HIST FTTS..... FIFRA/TSCA Tracking System Administrative Case Listing

DOT OPS...... Incident and Accident Data

CONSENT...... Superfund (CERCLA) Consent Decrees

INDIAN RESERV.....Indian Reservations

FUSRAP..... Formerly Utilized Sites Remedial Action Program

UMTRA..... Uranium Mill Tailings Sites

LEAD SMELTERS..... Lead Smelter Sites

US AIRS..... Aerometric Information Retrieval System Facility Subsystem

US MINES...... Mines Master Index File ABANDONED MINES..... Abandoned Mines

FINDS..... Facility Index System/Facility Registry System ECHO..... Enforcement & Compliance History Information

UXO...... Unexploded Ordnance Sites

DOCKET HWC..... Hazardous Waste Compliance Docket Listing

FUELS PROGRAM..... EPA Fuels Program Registered Listing

CA BOND EXP. PLAN_____ Bond Expenditure Plan EMI..... Emissions Inventory Data ENF..... Enforcement Action Listing

Financial Assurance Information Listing

ICE.....ICE

HWP..... EnviroStor Permitted Facilities Listing

HWT...... Registered Hazardous Waste Transporter Database

MINES..... Mines Site Location Listing

MWMP..... Medical Waste Management Program Listing

NPDES Permits Listing

PEST LIC..... Pesticide Regulation Licenses Listing

PROC..... Certified Processors Database

Notify 65..... Proposition 65 Records

UIC ______UIC Listing
UIC GEO _____UIC GEO (GEOTRACKER) WASTEWATER PITS..... Oil Wastewater Pits Listing WDS..... Waste Discharge System

WIP..... Well Investigation Program Case List MILITARY PRIV SITES..... MILITARY PRIV SITES (GEOTRACKER)

PROJECT......PROJECT (GEOTRACKER)

WDR...... Waste Discharge Requirements Listing CIWQS California Integrated Water Quality System

CERS..... CERS

NON-CASE INFO...... NON-CASE INFO (GEOTRACKER) OTHER OIL GAS..... OTHER OIL & GAS (GEOTRACKER) PROD WATER PONDS...... PROD WATER PONDS (GEOTRACKER) SAMPLING POINT..... SAMPLING POINT (GEOTRACKER) WELL STIM PROJ...... Well Stimulation Project (GEOTRACKER)

MINES MRDS..... Mineral Resources Data System

EDR HIGH RISK HISTORICAL RECORDS

EDR Exclusive Records

EDR MGP..... EDR Proprietary Manufactured Gas Plants

EDR RECOVERED GOVERNMENT ARCHIVES

Exclusive Recovered Govt. Archives

RGA LUST...... Recovered Government Archive Leaking Underground Storage Tank

SURROUNDING SITES: SEARCH RESULTS

Surrounding sites were identified in the following databases.

Elevations have been determined from the USGS Digital Elevation Model and should be evaluated on a relative (not an absolute) basis. Relative elevation information between sites of close proximity should be field verified. Sites with an elevation equal to or higher than the target property have been differentiated below from sites with an elevation lower than the target property. Page numbers and map identification numbers refer to the EDR Radius Map report where detailed data on individual sites can be reviewed.

Sites listed in **bold italics** are in multiple databases.

Unmappable (orphan) sites are not considered in the foregoing analysis.

STANDARD ENVIRONMENTAL RECORDS

Federal RCRA generators list

RCRA-LQG: RCRAInfo is EPA's comprehensive information system, providing access to data supporting the Resource Conservation and Recovery Act (RCRA) of 1976 and the Hazardous and Solid Waste Amendments (HSWA) of 1984. The database includes selective information on sites which generate, transport, store, treat and/or dispose of hazardous waste as defined by the Resource Conservation and Recovery Act (RCRA). Large quantity generators (LQGs) generate over 1,000 kilograms (kg) of hazardous waste, or over 1 kg of acutely hazardous waste per month.

A review of the RCRA-LQG list, as provided by EDR, and dated 06/24/2019 has revealed that there is 1 RCRA-LQG site within approximately 0.25 miles of the target property.

Equal/Higher Elevation	Address	Direction / Distance	Map ID	Page
PORSCHE OF STEVENS C	4155 STEVENS CREEK B	WNW 1/8 - 1/4 (0.223 mi.)	R118	337
EPA ID:: CAR000169557				

RCRA-SQG: RCRAInfo is EPA's comprehensive information system, providing access to data supporting the Resource Conservation and Recovery Act (RCRA) of 1976 and the Hazardous and Solid Waste Amendments (HSWA) of 1984. The database includes selective information on sites which generate, transport, store, treat and/or dispose of hazardous waste as defined by the Resource Conservation and Recovery Act (RCRA). Small quantity generators (SQGs) generate between 100 kg and 1,000 kg of hazardous waste per month.

A review of the RCRA-SQG list, as provided by EDR, and dated 06/24/2019 has revealed that there are 11 RCRA-SQG sites within approximately 0.25 miles of the target property.

Equal/Higher Elevation	Address	Direction / Distance	Map ID	Page
SAN JOSE BRITISH MOT EPA ID:: CAD049233430	4040 STEVENS CREEK B	W 0 - 1/8 (0.064 mi.)	C26	48
CHEVRON EPA ID:: CAR000119008	404 SARATOGA AVE	SW 0 - 1/8 (0.103 mi.)	G60	109
KIELY PARK CLEANERS EPA ID:: CAD981632029	445 S KIELY BLVD	SSW 0 - 1/8 (0.117 mi.)	J71	183
S & N COMPANY EPA ID:: CAR000089649	445 S KIELY BLVD NO	SSW 0 - 1/8 (0.117 mi.)	J73	203
WALMART NEIGHBORHOOD EPA ID:: CAR000245795	4080 STEVENS CREEK B	W 1/8 - 1/4 (0.136 mi.)	K75	208
Lower Elevation	Address	Direction / Distance	Map ID	Page
EXXON SERVICE STATIO	3895 STEVENS CREEK R	NNE 0 - 1/8 (0.038 mi.)	E13	36

EPA ID:: CAD9814117	62				
DRY CLEAN U S A EPA ID:: CAD9836022	10	3787 STEVENS CREEK B	NNE 0 - 1/8 (0.053 mi.)	E21	44
FOTOMASTER EPA ID:: CAD9836305	59	3787 STEVENS CREEK B	NNE 0 - 1/8 (0.053 mi.)	E22	44
DISCOUNT TIRE CENTE EPA ID:: CAD9825126		3744 STEVENS CREEK B	ENE 0 - 1/8 (0.073 mi.)	D31	64
FFBH MOTORS LLC DE EPA ID:: CAD9811708		3701 STEVENS CREEK B	NE 1/8 - 1/4 (0.158 mi.)	O93	259
SAN JOSE CHEVROLET EPA ID:: CAR0000985		3640 STEVENS CREEK B	E 1/8 - 1/4 (0.185 mi.)	N96	282

State and tribal leaking storage tank lists

Date Closed: 05/06/1992 Global Id: T0608500384

LUST: Leaking Underground Storage Tank (LUST) Sites included in GeoTracker. GeoTracker is the Water Boards data management system for sites that impact, or have the potential to impact, water quality in California, with emphasis on groundwater.

A review of the LUST list, as provided by EDR, has revealed that there are 29 LUST sites within approximately 0.5 miles of the target property.

Equal/Higher Elevation	Address	Direction / Distance	Map ID	Page
USA PETROLEUM COMPAN Database: LUST REG 2, Date of Governr Database: LUST SANTA CLARA, Date of Facility Status: Pollution Characterization SCVWD ID: 07S1W16J03F	Government Version: 03/03/2014	SW 0 - 1/8 (0.103 mi.)	G51	91
ARCO #2134 Database: LUST REG 2, Date of Governr Database: LUST SANTA CLARA, Date of Database: LUST, Date of Government Ve Status: Completed - Case Closed Facility Status: Case Closed Date Closed: 11/12/1999 Global Id: T0608500177 SCVWD ID: 07S1W16J01F date9: 11/12/1999	Government Version: 03/03/2014	SW 0 - 1/8 (0.103 mi.)	G55	95
CHEVRON Database: LUST, Date of Government Ve Status: Open - Verification Monitoring Global Id: T0608500255	404 SARATOGA ersion: 09/09/2019	SW 0 - 1/8 (0.103 mi.)	G64	131
CHEVRON #9-4510 Database: LUST REG 2, Date of Governr Database: LUST SANTA CLARA, Date of Database: LUST, Date of Government Ve Status: Completed - Case Closed Facility Status: Case Closed	Government Version: 03/03/2014	SW 1/8 - 1/4 (0.198 mi.)	Q101	299

SCVWD ID: 07S1W16J02F

date9: 5/6/1992

TOSCO 76 #4832 4185 STEVENS CREEK B WNW 1/4 - 1/2 (0.256 mi.) R123 344

Database: LUST REG 2, Date of Government Version: 09/30/2004

Facility Status: Case Closed

date9: 11/7/2003

UNION OIL SS 4832 4185 STEVENS CREEK B WNW 1/4 - 1/2 (0.256 mi.) R124 345

Database: LUST SANTA CLARA, Date of Government Version: 03/03/2014

Database: LUST, Date of Government Version: 09/09/2019

Status: Completed - Case Closed Date Closed: 12/09/2008

Date Closed: 12/09/2008 Global Id: T0608502134 SCVWD ID: 07S1W16G03F

SHELL 4198 STEVENS CREEK B W 1/4 - 1/2 (0.270 mi.) V127 352

Database: LUST REG 2, Date of Government Version: 09/30/2004

Facility Status: Case Closed

date9: 2/26/1991

SHELL 4198 STEVENS CREEK W 1/4 - 1/2 (0.270 mi.) V128 352

Database: LUST SANTA CLARA, Date of Government Version: 03/03/2014

Database: LUST, Date of Government Version: 09/09/2019

Status: Completed - Case Closed

Date Closed: 02/26/1991 Global Id: T0608501296 SCVWD ID: 07S1W16F01F

STEVENS CREEK TOYOTA 4202 STEVENS CREEK B W 1/4 - 1/2 (0.306 mi.) W132 358

Database: LUST REG 2, Date of Government Version: 09/30/2004 Database: LUST SANTA CLARA, Date of Government Version: 03/03/2014

Database: LUST, Date of Government Version: 09/09/2019

Status: Completed - Case Closed

Facility Id: 43-2039

Facility Status: Case Closed Date Closed: 05/03/1995 Global Id: T0608501877 SCVWD ID: 07S1W16K01F

date9: 5/4/1995

SMYTHE EUROPEAN COLL 4201 STEVENS CREEK B WNW 1/4 - 1/2 (0.309 mi.) V133 374

Database: LUST REG 2, Date of Government Version: 09/30/2004

Facility Status: Case Closed

date9: 6/24/1992

SMYTHE BUICK 4201 STEVENS CREEK WNW 1/4 - 1/2 (0.309 mi.) V134 383

Database: LUST SANTA CLARA, Date of Government Version: 03/03/2014

Database: LUST, Date of Government Version: 09/09/2019

Status: Completed - Case Closed Date Closed: 06/24/1992

Global Id: T0608501334 SCVWD ID: 07S1W16G01F

ST CLAIRE CADILLAC 4343 STEVENS CREEK B W 1/4 - 1/2 (0.397 mi.) 137 415

Database: LUST REG 2, Date of Government Version: 09/30/2004

Database: LUST SANTA CLARA, Date of Government Version: 03/03/2014

Database: LUST, Date of Government Version: 09/09/2019

Status: Completed - Case Closed Facility Status: Case Closed

Date Closed: 05/17/1996 Global Id: T0608501154 SCVWD ID: 07S1W16G02F

date9: 5/17/1996

ANDERSON-BEHEL 4355 STEVENS CREEK B W 1/4 - 1/2 (0.454 mi.) X138 424

Database: LUST REG 2, Date of Government Version: 09/30/2004

Database: LUST SANTA CLARA, Date of Government Version: 03/03/2014

Database: LUST, Date of Government Version: 09/09/2019

Status: Completed - Case Closed Facility Status: Case Closed Date Closed: 03/04/1996 Global Id: T0608500142 SCVWD ID: 07S1W16F02F

date9: 3/4/1996

BP #11211 590 SARATOGA AVE SW 1/4 - 1/2 (0.461 mi.) Y140 430

Database: LUST SANTA CLARA, Date of Government Version: 03/03/2014

Database: LUST, Date of Government Version: 09/09/2019

Status: Completed - Case Closed Date Closed: 02/09/2006 Date Closed: 08/01/2000 Global Id: T0608535386

Global Id: T0608502125 SCVWD ID: 07S1W16Q04F SCVWD ID: 07S1W16Q02F

CONOCOPHILLIPS #1121 590 SARATOGA AVE SW 1/4 - 1/2 (0.461 mi.) Y141 449

Database: LUST REG 2, Date of Government Version: 09/30/2004

Facility Status: Preliminary site assessment underway

BP #11211 590 SARATOGA AVE SW 1/4 - 1/2 (0.461 mi.) Y142 450

Database: LUST REG 2, Date of Government Version: 09/30/2004

Facility Status: Case Closed

date9: 8/1/2000

FRONTIER INFINITI 4355 STEPHENS CREEK W 1/4 - 1/2 (0.462 mi.) X143 450

Database: LUST, Date of Government Version: 09/09/2019

Status: Completed - Case Closed

Global Id: T10000005227

EXXON #7-3544 601 SARATOGA AVE SW 1/4 - 1/2 (0.485 mi.) 145 455

Database: LUST REG 2, Date of Government Version: 09/30/2004

Database: LUST SANTA CLARA, Date of Government Version: 03/03/2014

Database: LUST, Date of Government Version: 09/09/2019

Status: Completed - Case Closed Facility Status: Case Closed Date Closed: 08/31/1995 Date Closed: 09/27/2000 Global Id: T0608502295 Global Id: T0608500898 SCVWD ID: 07S1W16Q01F SCVWD ID: 07S1W16Q03F

date9: 9/27/2000 date9: 8/31/1995

 Lower Elevation
 Address
 Direction / Distance
 Map ID
 Page

 EXXON #7-3521
 3895 STEVENS CREEK B
 NNE 0 - 1/8 (0.038 mi.)
 E12
 32

Database: LUST REG 2, Date of Government Version: 09/30/2004

Database: LUST SANTA CLARA, Date of Government Version: 03/03/2014

Database: LUST, Date of Government Version: 09/09/2019

Status: Completed - Case Closed

Facility Id: 43-0530

Facility Status: Case Closed Date Closed: 07/15/1994 Global Id: T0608525076 Global Id: T0608500572 SCVWD ID: 07S1W16H01F

date9: 7/15/1994

TEXACO 3690 STEVENS CREEK B ENE 1/8 - 1/4 (0.153 mi.) N87 234

Database: LUST REG 2, Date of Government Version: 09/30/2004 Database: LUST, Date of Government Version: 09/09/2019

Status: Open - Verification Monitoring Facility Status: Pollution Characterization

Global Id: T0608501423

FFBH MOTORS LLC DBA 3701 STEVENS CREEK B NE 1/8 - 1/4 (0.158 mi.) 093 259

Database: LUST REG 2, Date of Government Version: 09/30/2004 Database: LUST, Date of Government Version: 09/09/2019

Status: Completed - Case Closed

Facility Id: 43-0617

Facility Status: Case Closed Global Id: T0608500651 date9: 12/11/1995

TEXACO 3690 STEVENS CREEK ENE 1/8 - 1/4 (0.199 mi.) N105 304

Database: LUST SANTA CLARA, Date of Government Version: 03/03/2014

SCVWD ID: 07S1W15M01F

SAN TOMAS EXPRESS CA 3657 STEVENS CREEK B ENE 1/8 - 1/4 (0.214 mi.) S110 320

Database: LUST REG 2, Date of Government Version: 09/30/2004

Facility Status: Case Closed

date9: 7/26/2004 date9: 11/10/1994

SAN TOMAS EXPRESS CA 3657 STEVENS CREEK B ENE 1/8 - 1/4 (0.214 mi.) S114 326

Database: LUST SANTA CLARA, Date of Government Version: 03/03/2014

Database: LUST, Date of Government Version: 09/09/2019

Status: Completed - Case Closed

Date Closed: 11/10/1994 Date Closed: 07/26/2004 Global Id: T0608501193 Global Id: T0608502294 SCVWD ID: 07S1W15E01F SCVWD ID: 07S1W15E02F

JOE KERLEY FORD LINC 3566 STEVENS CREEK B E 1/4 - 1/2 (0.333 mi.) 135 386

Database: LUST REG 2, Date of Government Version: 09/30/2004

Database: LUST SANTA CLARA, Date of Government Version: 03/03/2014

Database: LUST, Date of Government Version: 09/09/2019

Status: Completed - Case Closed Facility Status: Pollution Characterization

Date Closed: 03/15/2007 Global Id: T0608509399 SCVWD ID: 07S1W15L02F

TEXACO 3500 STEVENS CREEK B E 1/4 - 1/2 (0.459 mi.) 139 427

Database: LUST REG 2, Date of Government Version: 09/30/2004

Database: LUST SANTA CLARA, Date of Government Version: 03/03/2014

Database: LUST, Date of Government Version: 09/09/2019

Status: Completed - Case Closed Facility Status: Case Closed Date Closed: 07/14/2000 Global Id: T0608524143 SCVWD ID: 07S1W15L01F

date9: 7/14/2000

date9: 7/14/2000				
CHEVRON #9-7162	275 SARATOGA AVE	NNE 1/4 - 1/2 (0.481 mi.)	Z144	452
Database: LUST REG 2, Date of G	overnment Version: 09/30/2004			
Facility Status: Pollution Characteri	zation			
UNOCAL #5815	298 SARATOGA AVE	NNE 1/4 - 1/2 (0.496 mi.)	Z146	467
Database: LUST REG 2, Date of G	overnment Version: 09/30/2004			
Facility Status: Case Closed				
date9: 11/7/2003				

UNOCAL #5815 298 SARATOGA AVENUE NNE 1/4 - 1/2 (0.496 mi.) Z147 468

Database: LUST SANTA CLARA, Date of Government Version: 03/03/2014

Database: LUST, Date of Government Version: 09/09/2019

Status: Completed - Case Closed Date Closed: 12/19/2008 Global Id: T0608501516 SCVWD ID: 07S1W15D01F

CPS-SLIC: Cleanup Program Sites (CPS; also known as Site Cleanups [SC] and formerly known as Spills, Leaks, Investigations, and Cleanups [SLIC] sites) included in GeoTracker. GeoTracker is the Water Boards data management system for sites that impact, or have the potential to impact, water quality in California, with emphasis on groundwater.

A review of the CPS-SLIC list, as provided by EDR, has revealed that there are 7 CPS-SLIC sites within approximately 0.5 miles of the target property.

Equal/Higher Elevation	Address	Direction / Distance	Map ID	Page
KIELY PARK CLEANERS Database: CPS-SLIC, Date of Governme Facility Status: Open - Remediation Global Id: SL1823R923	445 SOUTH KIELY BLVD ent Version: 09/09/2019	SSW 0 - 1/8 (0.117 mi.)	J70	174
KIELY PARK CLEANERS Database: SLIC REG 2, Date of Government Facility Id: SL1823R923	445 S KIELY BLVD nent Version: 09/30/2004	SSW 0 - 1/8 (0.117 mi.)	J71	183
SOUTH KIELY Database: SLIC REG 2, Date of Government Facility Id: SL1823R1138	445 S KIELY BLVD nent Version: 09/30/2004	SSW 0 - 1/8 (0.117 mi.)	J72	202
KWICK WAU MUFFLER Database: CPS-SLIC, Date of Governme Facility Status: Open - Inactive Global Id: SLT2O283174	350 S. KILEY BLVD ant Version: 09/09/2019	WSW 1/4 - 1/2 (0.262 mi.)	U125	351
KWICK WAU MUFFLER Database: SLIC REG 2, Date of Government Facility Id: SLT2O283174	350 S. KILEY BLVD nent Version: 09/30/2004	WSW 1/4 - 1/2 (0.262 mi.)	U126	351
Lower Elevation	Address	Direction / Distance	Map ID	Page
SAN JOSE CHEVROLET Database: CPS-SLIC, Date of Governme	3640 STEVENS CREEK B ent Version: 09/09/2019	E 1/8 - 1/4 (0.185 mi.)	N96	282

Facility Status: Completed - Case Closed

Global Id: T10000007754

CLASSIC CLEANERS 220 SARATOGA AVE NNE 1/4 - 1/2 (0.385 mi.) 136 403

Database: SLIC REG 2, Date of Government Version: 09/30/2004 Database: CPS-SLIC, Date of Government Version: 09/09/2019

Facility Status: Open - Verification Monitoring

Global Id: SL608592510 Facility Id: 43S0953

HIST LUST: A listing of open and closed leaking underground storage tanks. This listing is no longer updated by the county. Leaking underground storage tanks are now handled by the Department of Environmental Health.

A review of the HIST LUST list, as provided by EDR, and dated 03/29/2005 has revealed that there are 19 HIST LUST sites within approximately 0.5 miles of the target property.

Equal/Higher Elevation	Address	Direction / Distance	Map ID	Page
USA PETROLEUM COMPAN SCVWD ID: 07S1W16J03	404 S SARATOGA AVENU	SW 0 - 1/8 (0.103 mi.)	G51	91
ARCO #2134 SCVWD ID: 07S1W16J01	401 S SARATOGA AVE	SW 0 - 1/8 (0.103 mi.)	G55	95
CHEVRON #9-4510 SCVWD ID: 07S1W16J02	403 S SARATOGA AVE	SW 1/8 - 1/4 (0.198 mi.)	Q101	299
TOSCO 76 #4832 SCVWD ID: 07S1W16G03	4185 STEVENS CREEK B	WNW 1/4 - 1/2 (0.256 mi.)	R123	344
SHELL SCVWD ID: 07S1W16F01	4198 STEVENS CREEK B	W 1/4 - 1/2 (0.270 mi.)	V129	355
CENTURY CHRYSLER PLY SCVWD ID: 07S1W16K01	4202 STEVENS CREEK B	W 1/4 - 1/2 (0.306 mi.)	W131	355
SMYTHE EUROPEAN COLL SCVWD ID: 07S1W16G01	4201 STEVENS CREEK B	WNW 1/4 - 1/2 (0.309 mi.)	V133	374
ST CLAIRE CADILLAC SCVWD ID: 07S1W16G02	4343 STEVENS CREEK B	W 1/4 - 1/2 (0.397 mi.)	137	415
ANDERSON-BEHEL SCVWD ID: 07S1W16F02	4355 STEVENS CREEK B	W 1/4 - 1/2 (0.454 mi.)	X138	424
CONOCOPHILLIPS #1121 SCVWD ID: 07S1W16Q04	590 SARATOGA AVE	SW 1/4 - 1/2 (0.461 mi.)	Y141	449
BP #11211 SCVWD ID: 07S1W16Q02	590 SARATOGA AVE	SW 1/4 - 1/2 (0.461 mi.)	Y142	450
EXXON #7-3544 SCVWD ID: 07S1W16Q01 SCVWD ID: 07S1W16Q03	601 SARATOGA AVE	SW 1/4 - 1/2 (0.485 mi.)	145	455
Lower Elevation	Address	Direction / Distance	Map ID	Page
EXXON #7-3521 SCVWD ID: 07S1W16H01	3895 STEVENS CREEK B	NNE 0 - 1/8 (0.038 mi.)	E12	32
TEXACO	3690 STEVENS CREEK B	ENE 1/8 - 1/4 (0.153 mi.)	N87	234

SCVWD ID: 07S1W15M01				
SAN TOMAS EXPRESS CA SCVWD ID: 07S1W15E01 SCVWD ID: 07S1W15E02	3657 STEVENS CREEK B	ENE 1/8 - 1/4 (0.214 mi.)	S110	320
JOE KERLEY FORD LINC SCVWD ID: 07S1W15L02	3566 STEVENS CREEK B	E 1/4 - 1/2 (0.333 mi.)	135	386
TEXACO SCVWD ID: 07S1W15L01	3500 STEVENS CREEK B	E 1/4 - 1/2 (0.459 mi.)	139	427
CHEVRON #9-7162 SCVWD ID: 08S1W16N04	275 SARATOGA AVE	NNE 1/4 - 1/2 (0.481 mi.)	Z144	452
UNOCAL #5815 SCVWD ID: 07S1W15D01	298 SARATOGA AVE	NNE 1/4 - 1/2 (0.496 mi.)	Z146	467

State and tribal registered storage tank lists

UST: The Underground Storage Tank database contains registered USTs. USTs are regulated under Subtitle I of the Resource Conservation and Recovery Act (RCRA). The data come from the State Water Resources Control Board's Hazardous Substance Storage Container Database.

A review of the UST list, as provided by EDR, has revealed that there are 4 UST sites within approximately 0.25 miles of the target property.

Equal/Higher Elevation	Address	Direction / Distance	Map ID	Page
M S ARCO Database: UST, Date of Government	401 S SARATOGA AVE ent Version: 09/09/2019	SW 0 - 1/8 (0.103 mi.)	G48	89
CHEVRON STATION #943 Database: UST, Date of Governme Facility Id: FA0259420	404 SARATOGA AV ent Version: 09/09/2019	SW 0 - 1/8 (0.103 mi.)	G50	90
ARCO 02134 Database: UST, Date of Governme Facility Id: 43-000-261977	401 S SARATOGA AVE ent Version: 09/09/2019	SW 0 - 1/8 (0.103 mi.)	G58	107
Lower Elevation	Address	Direction / Distance	Map ID	Page
FFBH MOTORS LLC DBA Database: UST, Date of Government	3701 STEVENS CREEK B ent Version: 09/09/2019	NE 1/8 - 1/4 (0.158 mi.)	O93	259

Facility Id: 43-010-202058 Facility Id: 43-010-300650

AST: A listing of aboveground storage tank petroleum storage tank locations.

A review of the AST list, as provided by EDR, has revealed that there are 8 AST sites within approximately 0.25 miles of the target property.

Equal/Higher Elevation	Address	Direction / Distance	Map ID	Page
OILSTOP INC.	404 SARATOGA AV B	SW 0 - 1/8 (0.103 mi.)	G66	168
Database: AST, Date of Governme	ent Version: 07/06/2016			
JIFFY LUBE #1299	403 SARATOGA AVE	SW 1/8 - 1/4 (0.198 mi.)	Q100	297
Database: AST, Date of Governme	ent Version: 07/06/2016			

Lower Elevation	Address	Direction / Distance	Map ID	Page
ST. CLAIRE CADILLAC Database: AST, Date of Gover	STEVENS CREEK Inment Version: 07/06/2016	NE 0 - 1/8 (0.086 mi.)	H41	79
ST CLAIRE CADILLAC Database: AST, Date of Gover	3737 STEVENS CREEK B rnment Version: 07/06/2016	NE 0 - 1/8 (0.086 mi.)	H44	82
AAA NCNU CAR CARE PL Database: AST, Date of Gover	2615 KEYSTONE AVE rnment Version: 07/06/2016	N 1/8 - 1/4 (0.147 mi.)	M84	232
CAR CARE PLUS Database: AST, Date of Gover	2615 KEYSTONE AVE rnment Version: 07/06/2016	N 1/8 - 1/4 (0.147 mi.)	M85	233
FFBH MOTORS LLC DBA Database: AST, Date of Gover	3701 STEVENS CREEK B rnment Version: 07/06/2016	NE 1/8 - 1/4 (0.158 mi.)	O93	259
MOMENTUM CHEVROLET Database: AST, Date of Gover	3640 STEVENS CREEK B Inment Version: 07/06/2016	E 1/8 - 1/4 (0.185 mi.)	N98	294

ADDITIONAL ENVIRONMENTAL RECORDS

Local Lists of Hazardous waste / Contaminated Sites

CERS HAZ WASTE: List of sites in the California Environmental Protection Agency (CalEPA) Regulated Site Portal which fall under the Hazardous Chemical Management, Hazardous Waste Onsite Treatment, Household Hazardous Waste Collection, Hazardous Waste Generator, and RCRA LQ HW Generator programs.

A review of the CERS HAZ WASTE list, as provided by EDR, and dated 08/14/2019 has revealed that there are 20 CERS HAZ WASTE sites within approximately 0.25 miles of the target property.

Equal/Higher Elevation	Address	Direction / Distance	Map ID	Page
UNITED IMPORTS	3910 STEVENS CREEK B	WNW 0 - 1/8 (0.032 mi.)	C6	15
SAN JOSE BRITISH MOT	4040 STEVENS CREEK B	W 0 - 1/8 (0.064 mi.)	C26	48
HOLT PACIFIC ASSOCIA	375 SARATOGA AVE STE	WSW 0 - 1/8 (0.076 mi.)	G37	71
0826 KELLY MOORE PAI	375 SARATOGA AVE	WSW 0 - 1/8 (0.076 mi.)	G39	<i>7</i> 6
M S ARCO	401 S SARATOGA AVE	SW 0 - 1/8 (0.103 mi.)	G56	100
ARCO 02134	401 S SARATOGA AVE	SW 0 - 1/8 (0.103 mi.)	G61	112
CHEVRON	404 SARATOGA	SW 0 - 1/8 (0.103 mi.)	G64	131
KIELY PARK CLEANERS	445 S KIELY BLVD	SSW 0 - 1/8 (0.117 mi.)	J71	183
WALMART #2486	4080 STEVENS CREEK B	W 1/8 - 1/4 (0.136 mi.)	K77	214
STEVENS CREEK CHRYSL	4100 STEVENS CREEK B	W 1/8 - 1/4 (0.213 mi.)	R107	306
PORSCHE OF STEVENS C	4155 STEVENS CREEK B	WNW 1/8 - 1/4 (0.223 mi.)	R117	334
Lower Elevation	Address	Direction / Distance	Map ID	Page
PEP BOYS STORE#0873	3780 STEVENS CREEK B	ENE 0 - 1/8 (0.038 mi.)	D9	19
STEVENS CREEK BMW MO	3737 STEVENS CREEK B	NE 0 - 1/8 (0.086 mi.)	H47	86
PRECISION MOTOR WORK	2545 KEYSTONE AVE	NNE 1/8 - 1/4 (0.145 mi.)	L81	226
STEVENS CREEK MITSUB	2615 KEYSTONE AVE	N 1/8 - 1/4 (0.147 mi.)	M86	233
KEYSTONE AUTO SERVIC	2525 KEYSTONE AVE	NE 1/8 - 1/4 (0.158 mi.)	L89	254
FFBH MOTORS LLC DBA	3701 STEVENS CREEK B	NE 1/8 - 1/4 (0.158 mi.)	O93	259
SAN JOSE CHEVROLET	3640 STEVENS CREEK B	E 1/8 - 1/4 (0.185 mi.)	N96	282
STEVENS CREEK AUTO C	3657 STEVENS CREEK B	ENE 1/8 - 1/4 (0.214 mi.)	S112	323
NORTHERN DENTAL CARE	122 SARATOGA AVE	NNE 1/8 - 1/4 (0.218 mi.)	T115	332

Local Lists of Registered Storage Tanks

SWEEPS UST: Statewide Environmental Evaluation and Planning System. This underground storage tank listing was updated and maintained by a company contacted by the SWRCB in the early 1990's. The listing is no longer updated or maintained. The local agency is the contact for more information on a site on the SWEEPS list.

A review of the SWEEPS UST list, as provided by EDR, and dated 06/01/1994 has revealed that there are 8 SWEEPS UST sites within approximately 0.25 miles of the target property.

Equal/Higher Elevation	Address	Direction / Distance	Map ID	Page
CHEVRON USA INC Status: A Tank Status: A Comp Number: 400224	404 SARATOGA AVE A	SW 0 - 1/8 (0.103 mi.)	G57	105
ANACLETO M PONCE JR Comp Number: 405323	401 SARATOGA AVE	SW 0 - 1/8 (0.103 mi.)	G63	129
JIFFY LUBE #1299 Comp Number: 402980	403 SARATOGA AVE	SW 1/8 - 1/4 (0.198 mi.)	Q100	297
Lower Elevation	Address	Direction / Distance	Map ID	Page
CAMINO CAMPER OF SAN Comp Number: 91108	3939 STEVENS CREEK B	NW 0 - 1/8 (0.051 mi.)	F15	40
STEVENS CREEK BMW Comp Number: 9160	3737 STEVENS CREEK B	NE 0 - 1/8 (0.086 mi.)	H43	81
ANDERSON BEHEL Status: A Comp Number: 41840	3701 STEVENS CREEK B	NE 1/8 - 1/4 (0.158 mi.)	O92	258
FFBH MOTORS LLC DBA Status: A Tank Status: A Comp Number: 91168	3701 STEVENS CREEK B	NE 1/8 - 1/4 (0.158 mi.)	O93	259
SAN TOMAS EXPRESS CA Status: A Tank Status: A Comp Number: 53038	3657 STEVENS CREEK B	ENE 1/8 - 1/4 (0.214 mi.)	S111	321

HIST UST: Historical UST Registered Database.

A review of the HIST UST list, as provided by EDR, and dated 10/15/1990 has revealed that there are 18 HIST UST sites within approximately 0.25 miles of the target property.

Equal/Higher Elevation	Address	Direction / Distance	Map ID	Page
USA PETROLEUM COMPAN	404 S SARATOGA AVENU	SW 0 - 1/8 (0.103 mi.)	G51	91
ARCO #2134	401 S SARATOGA AVE	SW 0 - 1/8 (0.103 mi.)	G55	95
ANACLETO M PONCE JR Facility Id: 00000027016	401 SARATOGA AVE	SW 0 - 1/8 (0.103 mi.)	G63	129
USA PETROLEUM COMPAN	404 SARATOGA AVE	SW 0 - 1/8 (0.103 mi.)	G65	167

403 S SARATOGA AVE 403 SARATOGA AVE	SW 1/8 - 1/4 (0.198 mi.) SW 1/8 - 1/4 (0.198 mi.)	Q101 Q103	299 303
4100 STEVENS CREEK B	W 1/8 - 1/4 (0.213 mi.)	R107	306
Address	Direction / Distance	Map ID	Page
3895 STEVENS CREEK R	NNE 0 - 1/8 (0.038 mi.)	E13	36
3895 STEVENS CREEK B	NNE 0 - 1/8 (0.038 mi.)	E14	39
3939 STEVENS CREEK B	NW 0 - 1/8 (0.051 mi.)	F15	40
3939 STEVENS CRK BLV 3737 STEVENS CREEK B	NW 0 - 1/8 (0.051 mi.) NE 0 - 1/8 (0.086 mi.)	F16 <i>H4</i> 6	41 84
354 BOYNTON AVE	ESE 1/8 - 1/4 (0.143 mi.)	79	225
3690 STEVENS CREEK B 3701 STEVENS CREEK B	ENE 1/8 - 1/4 (0.153 mi.) NE 1/8 - 1/4 (0.158 mi.)	N87 O93	234 259
3690 STEVENS CREEK	ENE 1/8 - 1/4 (0.199 mi.)	N105	304
3657 STEVENS CREEK B	ENE 1/8 - 1/4 (0.214 mi.)	S110	320
3657 STEVENS CK BLVD	ENE 1/8 - 1/4 (0.214 mi.)	S113	325
	403 SARATOGA AVE 4100 STEVENS CREEK B Address 3895 STEVENS CREEK R 3895 STEVENS CREEK B 3939 STEVENS CREEK B 3939 STEVENS CREEK B 354 BOYNTON AVE 3690 STEVENS CREEK B 3690 STEVENS CREEK B	403 SARATOGA AVE ### SW 1/8 - 1/4 (0.198 mi.) ### Address ### Direction / Distance ### 3895 STEVENS CREEK R ### NNE 0 - 1/8 (0.038 mi.) ### NNE 0 - 1/8 (0.038 mi.) ### 3939 STEVENS CREEK B ### NW 0 - 1/8 (0.051 mi.) ### NW 0 - 1/8 (0.051 mi.) ### 3939 STEVENS CREEK B ### NW 0 - 1/8 (0.051 mi.) ### NW 0 - 1/8 (0.086 mi.) ### 354 BOYNTON AVE ### ESE 1/8 - 1/4 (0.143 mi.) ### 3690 STEVENS CREEK B ### 3701 STEVENS CREEK B ### 3690 STEVENS CREEK B ### 3690 STEVENS CREEK B ### 3690 STEVENS CREEK B ### SW 1/8 - 1/4 (0.198 mi.) ### NE 0 - 1/8 (0.038 mi.) ### STEVENS CREEK B ### SW 1/8 - 1/4 (0.198 mi.) ### SW 1/8 - 1/4 (0.198 mi.)	403 SARATOGA AVE SW 1/8 - 1/4 (0.198 mi.) Q103 4100 STEVENS CREEK B W 1/8 - 1/4 (0.213 mi.) R107 Address Direction / Distance NNE 0 - 1/8 (0.038 mi.) E13 3895 STEVENS CREEK B NNE 0 - 1/8 (0.038 mi.) E14 3939 STEVENS CREEK B NW 0 - 1/8 (0.051 mi.) F15 3939 STEVENS CREEK B NW 0 - 1/8 (0.051 mi.) F16 3737 STEVENS CREEK B NE 0 - 1/8 (0.086 mi.) H46 354 BOYNTON AVE ESE 1/8 - 1/4 (0.143 mi.) 79 3690 STEVENS CREEK B NE 1/8 - 1/4 (0.153 mi.) N87 NE 1/8 - 1/4 (0.158 mi.) O93 3690 STEVENS CREEK B ENE 1/8 - 1/4 (0.199 mi.) N105 3657 STEVENS CREEK B ENE 1/8 - 1/4 (0.214 mi.) S110

CA FID UST: The Facility Inventory Database contains active and inactive underground storage tank locations. The source is the State Water Resource Control Board.

A review of the CA FID UST list, as provided by EDR, and dated 10/31/1994 has revealed that there are 3 CA FID UST sites within approximately 0.25 miles of the target property.

Lower Elevation	Address	Direction / Distance	Map ID	Page
CAMINO CAMPER Facility Id: 43012269 Status: A	3939 STEVENS CREEK B	NW 0 - 1/8 (0.051 mi.)	F18	42
FFBH MOTORS LLC DBA Facility Id: 43000767 Status: A	3701 STEVENS CREEK B	NE 1/8 - 1/4 (0.158 mi.)	O93	259
SAN TOMAS EXPRESS CA Facility Id: 43001241 Status: A	3657 STEVENS CREEK B	ENE 1/8 - 1/4 (0.214 mi.)	S111	321

CERS TANKS: List of sites in the California Environmental Protection Agency (CalEPA) Regulated Site Portal which fall under the Aboveground Petroleum Storage and Underground Storage Tank regulatory programs.

A review of the CERS TANKS list, as provided by EDR, and dated 08/14/2019 has revealed that there are 7 CERS TANKS sites within approximately 0.25 miles of the target property.

Equal/Higher Elevation	Address	Direction / Distance	Map ID	Page
SAN JOSE BRITISH MOT	4040 STEVENS CREEK B	W 0 - 1/8 (0.064 mi.)	C26	48
ARCO 02134	401 S SARATOGA AVE	SW 0 - 1/8 (0.103 mi.)	G61	112
CHEVRON	404 SARATOGA	SW 0 - 1/8 (0.103 mi.)	G64	131
STEVENS CREEK CHRYSL	4100 STEVENS CREEK B	W 1/8 - 1/4 (0.213 mi.)	R107	306
Lower Elevation	Address	Direction / Distance	Map ID	Page
STEVENS CREEK BMW MO	3737 STEVENS CREEK B	NE 0 - 1/8 (0.086 mi.)	H47	86
FFBH MOTORS LLC DBA	3701 STEVENS CREEK B	NE 1/8 - 1/4 (0.158 mi.)	O93	259
SAN JOSE CHEVROLET	3640 STEVENS CREEK B	E 1/8 - 1/4 (0.185 mi.)	N96	282

Other Ascertainable Records

RCRA NonGen / NLR: RCRAInfo is EPA's comprehensive information system, providing access to data supporting the Resource Conservation and Recovery Act (RCRA) of 1976 and the Hazardous and Solid Waste Amendments (HSWA) of 1984. The database includes selective information on sites which generate, transport, store, treat and/or dispose of hazardous waste as defined by the Resource Conservation and Recovery Act (RCRA). Non-Generators do not presently generate hazardous waste.

A review of the RCRA NonGen / NLR list, as provided by EDR, and dated 06/24/2019 has revealed that there are 25 RCRA NonGen / NLR sites within approximately 0.25 miles of the target property.

Equal/Higher Elevation	Address	Direction / Distance	Map ID	Page
BEAUTIFUL SMILE DENT EPA ID:: CAL000343762	335 SARATOGA AVE STE	W 0 - 1/8 (0.029 mi.)	C5	14
UNITED IMPORTS FINAN EPA ID:: CAL000425868	3910 STEVENS CREEK B	WNW 0 - 1/8 (0.032 mi.)	C7	17
JAGUAR SAN JOSE EPA ID:: CAL000401166	4040 STEVENS CREEK B	W 0 - 1/8 (0.064 mi.)	C27	62
KELLY-MOORE PAINT CO EPA ID:: CAL000411462	375 SARATOGA AVE STE	WSW 0 - 1/8 (0.076 mi.)	G32	66
SANDS CLEANER EPA ID:: CAL000259163	375 SARATOGA AVE STE	WSW 0 - 1/8 (0.076 mi.)	G34	68
WEST MARINE EPA ID:: CAL000287477	375 SARATOGA AVE STE	WSW 0 - 1/8 (0.076 mi.)	G35	69
OILSTOP INC EPA ID:: CAL000163596	404 SARATOGA AVE	SW 0 - 1/8 (0.103 mi.)	G52	92
M&S ARCO DBA ROYAL G EPA ID:: CAL000401979	401 SARATOGA AVE	SW 0 - 1/8 (0.103 mi.)	G53	93
BP WEST COAST PRODUC EPA ID:: CAL000414855	401 SARATOGA AVE	SW 0 - 1/8 (0.103 mi.)	G59	108
OIL STOP LLC	404 SARATOGA AVE	SW 0 - 1/8 (0.103 mi.)	G62	128

EPA ID:: CAL000440882				
COST PLUS INC #6013 EPA ID:: CAL000387995	4050 STEVENS CREEK B	WNW 0 - 1/8 (0.116 mi.)	168	171
JOHN MICHAEL SOBRATO EPA ID:: CAC002996057	470 SARATOGA AVE	SSW 1/8 - 1/4 (0.205 mi.)	106	305
STEVENS CREEK CHRYSL EPA ID:: CAL000314285	4100 STEVENS CREEK B	W 1/8 - 1/4 (0.213 mi.)	R109	318
UAG STEVENS CREEK II EPA ID:: CAL000297821	4155 STEVENS CREEK B	WNW 1/8 - 1/4 (0.223 mi.)	R120	341
Lower Elevation	Address	Direction / Distance	Map ID	Page
PEP BOYS STORE#0873 EPA ID:: CAL000168364	3780 STEVENS CREEK B	ENE 0 - 1/8 (0.038 mi.)	D10	30
SILICON VALLEY PRE-O EPA ID:: CAL000218944	3737 STEVENS CREEK B	NE 0 - 1/8 (0.086 mi.)	H42	80
WEST COAST ALL-PRO EPA ID:: CAL000442945	3737 STEVENS CREEK B	NE 0 - 1/8 (0.086 mi.)	H45	82
STEVENS CREEK BMW-SU EPA ID:: CAD981434376	3737 STEVENS CREEK B	NE 0 - 1/8 (0.086 mi.)	H46	84
PRECISION MOTORWORKS EPA ID:: CAL000325436	2545 KEYSTONE AVE	NNE 1/8 - 1/4 (0.145 mi.)	L82	230
SOWELL & SON LLC - P EPA ID:: CAL000437119	2545 KEYSTONE AVE	NNE 1/8 - 1/4 (0.145 mi.)	L83	231
TEXACO DOWNSTREAM #2 EPA ID:: CAL000254302	3690 STEVENS CREEK B	ENE 1/8 - 1/4 (0.153 mi.)	N88	252
KEYSTONE AUTO SERVIC EPA ID:: CAL000179782	2525 KEYSTONE AVE	NE 1/8 - 1/4 (0.158 mi.)	L90	256
ABL PROPERTIES, INC. EPA ID:: CAC002977446	2650 KEYSTONE AVENUE	NNW 1/8 - 1/4 (0.174 mi.)	P94	280
VISTA DEL LAGO EPA ID:: CAL000442787	2650 KEYSTONE AVE.	NNW 1/8 - 1/4 (0.174 mi.)	P95	281
RMH3 INC DBA MOMENTV EPA ID:: CAL000397126	3640 STEVENS CREEK B	E 1/8 - 1/4 (0.185 mi.)	N97	293

Cortese: The sites for the list are designated by the State Water Resource Control Board (LUST), the Integrated Waste Board (SWF/LS), and the Department of Toxic Substances Control (Cal-Sites).

A review of the Cortese list, as provided by EDR, and dated 09/23/2019 has revealed that there are 2 Cortese sites within approximately 0.5 miles of the target property.

Equal/Higher Elevation	Address	Direction / Distance	Map ID	Page
CHEVRON	404 SARATOGA	SW 0 - 1/8 (0.103 mi.)	G64	131
Cleanup Status: OPEN - VERIFICA	ATION MONITORING			
Lower Elevation	Address	Direction / Distance	Map ID	Page
TEXACO	3690 STEVENS CREEK B	ENE 1/8 - 1/4 (0.153 mi.)	N87	234

Cleanup Status: OPEN - VERIFICATION MONITORING

CUPA Listings: A listing of sites included in the county's Certified Unified Program Agency database. California's Secretary for Environmental Protection established the unified hazardous materials and hazardous waste regulatory program as required by chapter 6.11 of the California Health and Safety Code. The Unified Program consolidates the administration, permits, inspections, and enforcement activities.

A review of the CUPA Listings list, as provided by EDR, has revealed that there are 25 CUPA Listings sites within approximately 0.25 miles of the target property.

Equal/Higher Elevation	Address	Direction / Distance	Map ID	Page
UNITED IMPORTS Database: CUPA SANTA CLARA, Date of	3910 STEVENS CREEK B of Government Version: 08/14/201	WNW 0 - 1/8 (0.032 mi.) 9	C6	15
SAN JOSE BRITISH MOT Database: CUPA SANTA CLARA, Date of	4040 STEVENS CREEK B of Government Version: 08/14/201	W 0 - 1/8 (0.064 mi.) 9	C26	48
KELLY-MOORE PAINT CO Database: CUPA SANTA CLARA, Date of	375 SARATOGA AVE STE of Government Version: 08/14/201	WSW 0 - 1/8 (0.076 mi.) 9	G33	67
KELLY-MOORE PAINT CO Database: CUPA SANTA CLARA, Date of	375 SARATOGA AV STE of Government Version: 08/14/201	WSW 0 - 1/8 (0.076 mi.) 9	G36	70
HOLT PACIFIC ASSOCIA Database: CUPA SANTA CLARA, Date of	375 SARATOGA AVE STE of Government Version: 08/14/201	WSW 0 - 1/8 (0.076 mi.) 9	G37	71
SARA CREEK VETERINAR Database: CUPA SANTA CLARA, Date of	375 S SARATOGA AV of Government Version: 08/14/201	WSW 0 - 1/8 (0.076 mi.) 9	G38	75
ARCO #2134 Database: CUPA SANTA CLARA, Date of	401 S SARATOGA AVE of Government Version: 08/14/201	SW 0 - 1/8 (0.103 mi.) 9	G55	95
CHEVRON Database: CUPA SANTA CLARA, Date of	404 SARATOGA of Government Version: 08/14/201	SW 0 - 1/8 (0.103 mi.) 9	G64	131
ARCO FACILITY #02134 Database: CUPA SANTA CLARA, Date of	401 SARATOGA AV of Government Version: 08/14/201	SW 0 - 1/8 (0.103 mi.) 9	G67	169
COST PLUS INC #6013 Database: CUPA SANTA CLARA, Date of	4050 STEVENS CREEK B of Government Version: 08/14/201	WNW 0 - 1/8 (0.116 mi.) 9	<i>1</i> 69	172
KIELY PARK CLEANERS Database: CUPA SANTA CLARA, Date of	445 S KIELY BLVD of Government Version: 08/14/201	SSW 0 - 1/8 (0.117 mi.) 9	J71	183
7-ELEVEN INC STORE # Database: CUPA SANTA CLARA, Date of	497 KIELY BL of Government Version: 08/14/201	SSW 1/8 - 1/4 (0.126 mi.) 9	J74	206
WALMART NEIGHBORHOOD Database: CUPA SANTA CLARA, Date of	4080 STEVENS CREEK B of Government Version: 08/14/201	W 1/8 - 1/4 (0.136 mi.) 9	K76	213
IA 052813 JIFFY LUBE Database: CUPA SANTA CLARA, Date of	403 SARATOGA AV of Government Version: 08/14/201	SW 1/8 - 1/4 (0.198 mi.) 9	Q99	296
JIFFY LUBE #1299 Database: CUPA SANTA CLARA, Date of	403 SARATOGA AV of Government Version: 08/14/201	SW 1/8 - 1/4 (0.198 mi.) 9	Q104	304
STEVENS CREEK CHRYSL Database: CUPA SANTA CLARA, Date of	4100 STEVENS CREEK B of Government Version: 08/14/201	W 1/8 - 1/4 (0.213 mi.) 9	R107	306
STEVENS CREEK CHRYSL Database: CUPA SANTA CLARA, Date of	4100 STEVENS CREEK B of Government Version: 08/14/201	W 1/8 - 1/4 (0.213 mi.) 9	R108	317
CONTINENTAL \$1.75 CL Database: CUPA SANTA CLARA, Date of	4160 STEVENS CREEK B of Government Version: 08/14/201	W 1/8 - 1/4 (0.249 mi.) 9	R121	343
Lower Elevation	Address	Direction / Distance	Map ID	Page
PEP BOYS STORE#0873 Database: CUPA SANTA CLARA, Date of	3780 STEVENS CREEK B of Government Version: 08/14/201	ENE 0 - 1/8 (0.038 mi.) 9	D9	19

Lower Elevation	Address	Direction / Distance	Map ID	Page
STRESS FREE AUTO CAR Database: CUPA SANTA CLARA, Date o	3744 STEVENS CREEK B f Government Version: 08/14/201	ENE 0 - 1/8 (0.073 mi.)	D30	64
STEVENS CREEK BMW MO Database: CUPA SANTA CLARA, Date o	3737 STEVENS CREEK B f Government Version: 08/14/201	NE 0 - 1/8 (0.086 mi.) 9	H47	86
PRECISION MOTOR WORK Database: CUPA SANTA CLARA, Date o	2545 KEYSTONE AV 1 f Government Version: 08/14/201	NNE 1/8 - 1/4 (0.145 mi.) 9	L80	225
FRONTIER FORD Database: CUPA SANTA CLARA, Date o	3701 STEVENS CREEK B f Government Version: 08/14/201	NE 1/8 - 1/4 (0.158 mi.) 9	O91	258
SAN JOSE CHEVROLET Database: CUPA SANTA CLARA, Date o	3640 STEVENS CREEK B f Government Version: 08/14/201	E 1/8 - 1/4 (0.185 mi.) 9	N96	282
SOUTH BAY HEALTH CEN Database: CUPA SANTA CLARA, Date o	122 SARATOGA AV f Government Version: 08/14/201	NNE 1/8 - 1/4 (0.218 mi.)	T116	334

DRYCLEANERS: A list of drycleaner related facilities that have EPA ID numbers. These are facilities with certain SIC codes: power laundries, family and commercial; garment pressing and cleaners' agents; linen supply; coin-operated laundries and cleaning; drycleaning plants except rugs; carpet and upholster cleaning; industrial launderers; laundry and garment services.

A review of the DRYCLEANERS list, as provided by EDR, has revealed that there are 5 DRYCLEANERS sites within approximately 0.25 miles of the target property.

Equal/Higher Elevation	Address	Direction / Distance	Map ID	Page
HOLT PACIFIC ASSOCIA Database: DRYCLEANERS, Date of EPA Id: CAL000259163	375 SARATOGA AVE STE of Government Version: 09/06/2019	WSW 0 - 1/8 (0.076 mi.)	G37	71
KIELY PARK CLEANERS Database: DRYCLEANERS, Date of EPA Id: CAL000207835 EPA Id: CAL000297957	445 S KIELY BLVD of Government Version: 09/06/2019	SSW 0 - 1/8 (0.117 mi.)	J71	183
KIELY PARK CLEANERS Database: DRYCLEANERS, Date of EPA Id: CAR000089649	445 KIELY BLVD STE 2 of Government Version: 09/06/2019	SW 1/8 - 1/4 (0.142 mi.)	78	224
CONTINENTAL CLEANERS Database: DRYCLEANERS, Date of EPA Id: CAL000278132	4160 STEVENS CREEK B of Government Version: 09/06/2019	W 1/8 - 1/4 (0.249 mi.)	R122	343
Lower Elevation	Address	Direction / Distance	Map ID	Page
DRY CLEAN 4U Database: DRYCLEANERS, Date of EPA Id: CAL000444511	3787 STEVENS CREEK B of Government Version: 09/06/2019	NNE 0 - 1/8 (0.053 mi.)	E20	43

HAZNET: The data is extracted from the copies of hazardous waste manifests received each year by the DTSC. The annual volume of manifests is typically 700,000-1,000,000 annually, representing approximately 350,000-500,000 shipments. Data from non-California manifests & continuation sheets are not included at the present time. Data are from the manifests submitted without correction, and therefore many contain some invalid values for data elements such as generator ID, TSD ID, waste category, & disposal method. The source is the Department of Toxic Substance Control is the agency. This database begins with calendar year 1993.

A review of the HAZNET list, as provided by EDR, and dated 12/31/2017 has revealed that there are 2 HAZNET sites within approximately 0.001 miles of the target property.

Equal/Higher Elevation	Address	Direction / Distance	Map ID	Page
1X BANK OF THE WEST GEPAID: CAC000816000	3888 STEVENS CREEK B	0 - 1/8 (0.000 mi.)	A2	9
Lower Elevation	Address	Direction / Distance	Map ID	Page
1X PLAZA II GEPAID: CAC000799376	3896 STEVENS CREEK B	0 - 1/8 (0.000 mi.)	A1	9

HIST CORTESE: The sites for the list are designated by the State Water Resource Control Board [LUST], the Integrated Waste Board [SWF/LS], and the Department of Toxic Substances Control [CALSITES]. This listing is no longer updated by the state agency.

A review of the HIST CORTESE list, as provided by EDR, and dated 04/01/2001 has revealed that there are 18 HIST CORTESE sites within approximately 0.5 miles of the target property.

Equal/Higher Elevation	Address	Direction / Distance	Map ID	Page
CHEVRON Reg ld: 43-0191	404 SARATOGA	SW 0 - 1/8 (0.103 mi.)	G64	131
ARCO FACILITY #02134 Reg ld: 43-0109	401 SARATOGA AV	SW 0 - 1/8 (0.103 mi.)	G67	169
CHEVRON Reg ld: 43-0327	403 SARATOGA	SW 1/8 - 1/4 (0.198 mi.)	Q102	302
UNION OIL SS 4832 Reg ld: 43-2322	4185 STEVENS CREEK B	WNW 1/4 - 1/2 (0.256 mi.)	R124	345
SHELL Reg ld: 43-1318	4198 STEVENS CREEK	W 1/4 - 1/2 (0.270 mi.)	V128	352
STEVENS CREEK TOYOTA Reg ld: 43-2039	4202 STEVENS CREEK B	W 1/4 - 1/2 (0.306 mi.)	W132	358
SMYTHE BUICK Reg ld: 43-1357	4201 STEVENS CREEK	WNW 1/4 - 1/2 (0.309 mi.)	V134	383
ST CLAIRE CADILLAC Reg ld: 43-1164	4343 STEVENS CREEK B	W 1/4 - 1/2 (0.397 mi.)	137	415
ANDERSON-BEHEL Reg ld: 43-0074	4355 STEVENS CREEK B	W 1/4 - 1/2 (0.454 mi.)	X138	424
BP #11211 Reg ld: 43-2312	590 SARATOGA AVE	SW 1/4 - 1/2 (0.461 mi.)	Y140	430
EXXON #7-3544 Reg ld: 43-0889	601 SARATOGA AVE	SW 1/4 - 1/2 (0.485 mi.)	145	455
Lower Elevation	Address	Direction / Distance	Map ID	Page
EXXON #7-3521	3895 STEVENS CREEK B	NNE 0 - 1/8 (0.038 mi.)	E12	32

3690 STEVENS CREEK	ENE 1/8 - 1/4 (0.199 mi.)	N105	304
3657 STEVENS CREEK B	ENE 1/8 - 1/4 (0.214 mi.)	S114	326
3701 STEVENS CREEK	ENE 1/4 - 1/2 (0.273 mi.)	130	355
3566 STEVENS CREEK B	E 1/4 - 1/2 (0.333 mi.)	135	386
3500 STEVENS CREEK B	E 1/4 - 1/2 (0.459 mi.)	139	427
298 SARATOGA AVENUE	NNE 1/4 - 1/2 (0.496 mi.)	Z147	468
	3657 STEVENS CREEK B 3701 STEVENS CREEK B 3566 STEVENS CREEK B 3500 STEVENS CREEK B	3657 STEVENS CREEK B ENE 1/8 - 1/4 (0.214 mi.) 3701 STEVENS CREEK ENE 1/4 - 1/2 (0.273 mi.) 3566 STEVENS CREEK B E 1/4 - 1/2 (0.333 mi.) 3500 STEVENS CREEK B E 1/4 - 1/2 (0.459 mi.)	3657 STEVENS CREEK B ENE 1/8 - 1/4 (0.214 mi.) S114 3701 STEVENS CREEK ENE 1/4 - 1/2 (0.273 mi.) 130 3566 STEVENS CREEK B E 1/4 - 1/2 (0.333 mi.) 135 3500 STEVENS CREEK B E 1/4 - 1/2 (0.459 mi.) 139

HAZMAT: San Jose Hazmat Facilities.

A review of the HAZMAT list, as provided by EDR, has revealed that there are 13 HAZMAT sites within approximately 0.25 miles of the target property.

Equal/Higher Elevation	Address	Direction / Distance	Map ID	Page	
OUT OF BUSINESS (ROC Database: SAN JOSE HAZMAT, I File Num: 402156	360 SARATOGA AV Date of Government Version: 07/30/2019	SW 0 - 1/8 (0.009 mi.)	B4	10	
GRAND CENTRAL SAUNA Database: SAN JOSE HAZMAT, I File Num: 402700	376 SARATOGA AV 1 Date of Government Version: 07/30/2019	SW 0 - 1/8 (0.057 mi.)	G23	47	
SAN JOSE BRITISH MOT Database: SAN JOSE HAZMAT, I File Num: 406215	4040 STEVENS CREEK B Date of Government Version: 07/30/2019	W 0 - 1/8 (0.064 mi.)	C26	48	
HOLT PACIFIC ASSOCIA Database: SAN JOSE HAZMAT, [File Num: 490208	375 SARATOGA AVE STE Date of Government Version: 07/30/2019	WSW 0 - 1/8 (0.076 mi.)	G37	71	
CHEVRON Database: SAN JOSE HAZMAT, I File Num: 400224 File Num: 402485	404 SARATOGA Date of Government Version: 07/30/2019	SW 0 - 1/8 (0.103 mi.)	G64	131	
ARCO FACILITY #02134 Database: SAN JOSE HAZMAT, I File Num: 405323	401 SARATOGA AV Date of Government Version: 07/30/2019	SW 0 - 1/8 (0.103 mi.)	G67	169	
KIELY PARK CLEANERS Database: SAN JOSE HAZMAT, I File Num: 411571	445 S KIELY BLVD Date of Government Version: 07/30/2019	SSW 0 - 1/8 (0.117 mi.)	J71	183	
WALMART NEIGHBORHOOD Database: SAN JOSE HAZMAT, I File Num: 402411	4080 STEVENS CREEK B Date of Government Version: 07/30/2019	W 1/8 - 1/4 (0.136 mi.)	K76	213	
CHEVRON Database: SAN JOSE HAZMAT, I File Num: 402980	403 SARATOGA Date of Government Version: 07/30/2019	SW 1/8 - 1/4 (0.198 mi.)	Q102	302	
STEVENS CREEK CHRYSL Database: SAN JOSE HAZMAT, [4100 STEVENS CREEK B Date of Government Version: 07/30/2019	W 1/8 - 1/4 (0.213 mi.)	R107	306	

File Num: 400168

PORSCHE OF STEVENS C 4155 STEVENS CREEK B WNW 1/8 - 1/4 (0.223 mi.) R119 339

Database: SAN JOSE HAZMAT, Date of Government Version: 07/30/2019

File Num: 412208

Lower Elevation	Address	Direction / Distance	Map ID D9	Page 19
PEP BOYS STORE#0873	3780 STEVENS CREEK B	ENE 0 - 1/8 (0.038 mi.)		
Database: SAN JOSE HAZMAT, Da File Num: 487456	te of Government Version: 07/30/2019	. ,		
MOMENTUM CHEVROLET	3640 STEVENS CREEK B	E 1/8 - 1/4 (0.185 mi.)	N98	294

Database: SAN JOSE HAZMAT, Date of Government Version: 07/30/2019

File Num: 495462

EDR HIGH RISK HISTORICAL RECORDS

EDR Exclusive Records

EDR Hist Auto: EDR has searched selected national collections of business directories and has collected listings of potential gas station/filling station/service station sites that were available to EDR researchers. EDR's review was limited to those categories of sources that might, in EDR's opinion, include gas station/filling station/service station establishments. The categories reviewed included, but were not limited to gas, gas station, gasoline station, filling station, auto, automobile repair, auto service station, service station, etc. This database falls within a category of information EDR classifies as "High Risk Historical Records", or HRHR. EDR's HRHR effort presents unique and sometimes proprietary data about past sites and operations that typically create environmental concerns, but may not show up in current government records searches.

A review of the EDR Hist Auto list, as provided by EDR, has revealed that there are 9 EDR Hist Auto sites within approximately 0.125 miles of the target property.

Equal/Higher Elevation	Address	Direction / Distance	Map ID	Page
ALLEN S BOB CHEVRON	315 SARATOGA VILLA P	WNW 0 - 1/8 (0.032 mi.)	C8	18
BAY MART SERVICE STA	400 S SARATOGA AV	SSW 0 - 1/8 (0.059 mi.)	B25	48
KEMP S SHELL SERVICE	3998 STEVENS CREEK B	WNW 0 - 1/8 (0.083 mi.)	I40	79
J R ARCO AM PM	401 SARATOGA AVE	SW 0 - 1/8 (0.103 mi.)	G49	90
CHEVRON STATIONS INC	404 SARATOGA AVE	SW 0 - 1/8 (0.103 mi.)	G54	94
Lower Elevation	Address	Direction / Distance	Map ID	Page
ZAKNICK S FLYING A S	3896 STEVENS CREEK R	0 - 1/8 (0.000 mi.)	A3	10
RONS EXXON	3895 STEVENS CREEK	NNE 0 - 1/8 (0.038 mi.)	E11	31
CAMINO CAMP/S/J INC	3939 STEVENS CK BD	NW 0 - 1/8 (0.051 mi.)	F17	42
NATIONWIDE SAFTI-RAK	3744 STEVENS CREEK R	ENE 0 - 1/8 (0.073 mi.)	D29	64

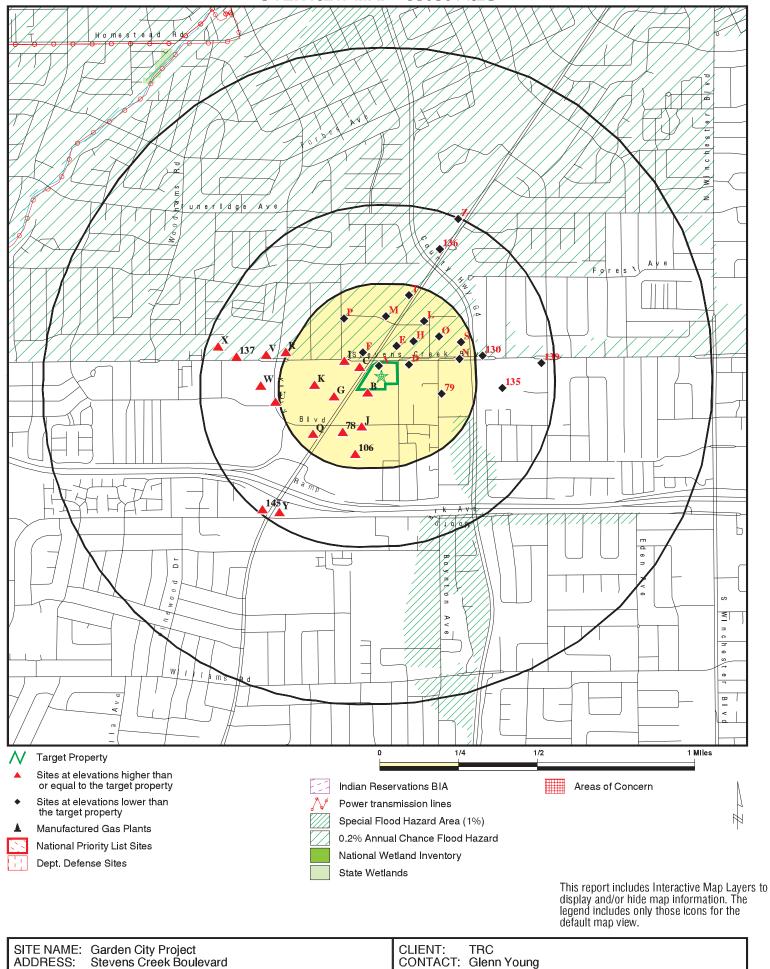
EDR Hist Cleaner: EDR has searched selected national collections of business directories and has collected listings of potential dry cleaner sites that were available to EDR researchers. EDR's review was limited to those categories of sources that might, in EDR's opinion, include dry cleaning establishments. The categories reviewed included, but were not limited to dry cleaners, cleaners, laundry, laundromat, cleaning/laundry, wash & dry etc. This database falls within a category of information EDR classifies as "High Risk Historical Records", or HRHR. EDR's HRHR effort presents unique and sometimes proprietary data about past sites and operations that typically create environmental concerns, but may not show up in current government records searches.

A review of the EDR Hist Cleaner list, as provided by EDR, has revealed that there are 2 EDR Hist Cleaner sites within approximately 0.125 miles of the target property.

Equal/Higher Elevation	Address	Direction / Distance	Map ID	Page	
BAY MART DRY CLEANIN	400 S SARATOGA AV	SSW 0 - 1/8 (0.059 mi.)	B24	48 Page	
Lower Elevation	Address	Direction / Distance	Map ID		
ALASIA INC	3787 STEVENS CREEK B	NNE 0 - 1/8 (0.053 mi.)	E19	42	

There were no unmapped sites in this report.

OVERVIEW MAP - 5909614.2S

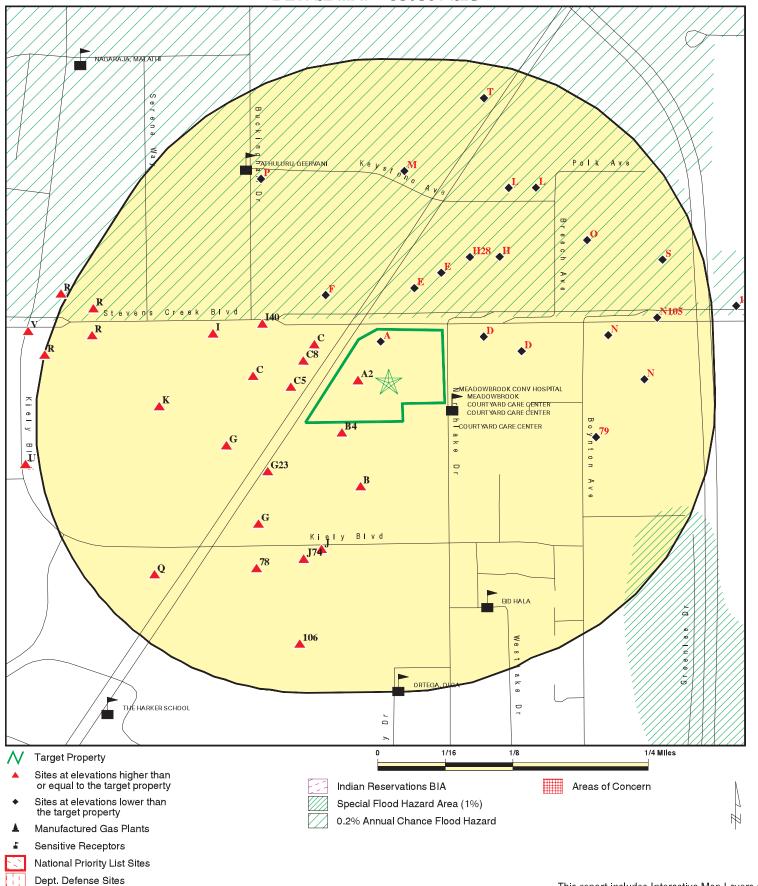


Stevens Creek Boulevard San Jose CA 95117 INQUIRY#: 5909614.2s 37.322364 / 121.969376 DATE: December 18, 2019 12:48 pm

ADDRESS:

LAT/LONG:

DETAIL MAP - 5909614.2S



This report includes Interactive Map Layers to display and/or hide map information. The legend includes only those icons for the default map view.

SITE NAME: Garden City Project CLIENT: TRC
ADDRESS: Stevens Creek Boulevard CONTACT: Glenn Young
San Jose CA 95117 INQUIRY #: 5909614.2s
LAT/LONG: 37.322364 / 121.969376 DATE: December 18, 2019 12:49 pm

Database	Search Distance (Miles)	Target Property	< 1/8	1/8 - 1/4	1/4 - 1/2	1/2 - 1	> 1	Total Plotted
STANDARD ENVIRONMENT	TAL RECORDS							
Federal NPL site list								
NPL Proposed NPL NPL LIENS	1.000 1.000 1.000		0 0 0	0 0 0	0 0 0	0 0 0	NR NR NR	0 0 0
Federal Delisted NPL sit	e list							
Delisted NPL	1.000		0	0	0	0	NR	0
Federal CERCLIS list								
FEDERAL FACILITY SEMS	0.500 0.500		0 0	0 0	0 0	NR NR	NR NR	0 0
Federal CERCLIS NFRA	P site list							
SEMS-ARCHIVE	0.500		0	0	0	NR	NR	0
Federal RCRA CORRAC	TS facilities li	st						
CORRACTS	1.000		0	0	0	0	NR	0
Federal RCRA non-COR	RACTS TSD f	acilities list						
RCRA-TSDF	0.500		0	0	0	NR	NR	0
Federal RCRA generator	rs list							
RCRA-LQG RCRA-SQG RCRA-VSQG	0.250 0.250 0.250		0 8 0	1 3 0	NR NR NR	NR NR NR	NR NR NR	1 11 0
Federal institutional con engineering controls reg								
LUCIS US ENG CONTROLS US INST CONTROL	0.500 0.500 0.500		0 0 0	0 0 0	0 0 0	NR NR NR	NR NR NR	0 0 0
Federal ERNS list								
ERNS	0.001		0	NR	NR	NR	NR	0
State- and tribal - equiva	alent NPL							
RESPONSE	1.000		0	0	0	0	NR	0
State- and tribal - equiva	alent CERCLIS	;						
ENVIROSTOR	1.000		0	0	0	0	NR	0
State and tribal landfill a solid waste disposal site								
SWF/LF	0.500		0	0	0	NR	NR	0
State and tribal leaking	storage tank li	ists						
LUST	0.500		4	6	19	NR	NR	29

Database	Search Distance (Miles)	Target Property	< 1/8	1/8 - 1/4	1/4 - 1/2	1/2 - 1	> 1	Total Plotted
INDIAN LUST CPS-SLIC HIST LUST	0.500 0.500 0.500		0 3 3	0 1 3	0 3 13	NR NR NR	NR NR NR	0 7 19
State and tribal registere	d storage tai	nk lists						
FEMA UST UST AST INDIAN UST	0.250 0.250 0.250 0.250		0 3 3 0	0 1 5 0	NR NR NR NR	NR NR NR NR	NR NR NR NR	0 4 8 0
State and tribal voluntary	cleanup site	es						
VCP INDIAN VCP	0.500 0.500		0 0	0 0	0 0	NR NR	NR NR	0 0
State and tribal Brownfie	lds sites							
BROWNFIELDS	0.500		0	0	0	NR	NR	0
ADDITIONAL ENVIRONMENT	TAL RECORD	<u>s</u>						
Local Brownfield lists								
US BROWNFIELDS	0.500		0	0	0	NR	NR	0
Local Lists of Landfill / S Waste Disposal Sites	olid							
WMUDS/SWAT SWRCY HAULERS INDIAN ODI ODI DEBRIS REGION 9 IHS OPEN DUMPS	0.500 0.500 0.001 0.500 0.500 0.500 0.500		0 0 0 0 0	0 0 NR 0 0 0	0 0 NR 0 0 0	NR NR NR NR NR NR	NR NR NR NR NR NR	0 0 0 0 0 0
Local Lists of Hazardous Contaminated Sites	waste /							
US HIST CDL HIST Cal-Sites SCH CDL Toxic Pits CERS HAZ WASTE US CDL PFAS	0.001 1.000 0.250 0.001 1.000 0.250 0.001 0.500		0 0 0 0 0 0 10 0	NR 0 0 NR 0 10 NR 0	NR 0 NR NR 0 NR NR	NR 0 NR NR 0 NR NR NR	NR NR NR NR NR NR NR	0 0 0 0 0 20 0
Local Lists of Registered	Storage Tar	nks						
SWEEPS UST HIST UST CA FID UST CERS TANKS	0.250 0.250 0.250 0.250		4 9 1 4	4 9 2 3	NR NR NR NR	NR NR NR NR	NR NR NR NR	8 18 3 7
Local Land Records								
LIENS	0.001		0	NR	NR	NR	NR	0

Database	Search Distance (Miles)	Target Property	< 1/8	1/8 - 1/4	1/4 - 1/2	1/2 - 1	> 1	Total Plotted
LIENS 2 DEED	0.001 0.500		0	NR 0	NR 0	NR NR	NR NR	0 0
Records of Emergency I	Release Repo	rts						
HMIRS CHMIRS LDS MCS SPILLS 90	0.001 0.001 0.001 0.001 0.001		0 0 0 0	NR NR NR NR NR	NR NR NR NR NR	NR NR NR NR NR	NR NR NR NR NR	0 0 0 0
Other Ascertainable Rec	cords							
RCRA NonGen / NLR FUDS DOD SCRD DRYCLEANERS US FIN ASSUR EPA WATCH LIST 2020 COR ACTION TSCA TRIS SSTS ROD RMP RAATS PRP PADS ICIS FTTS MLTS COAL ASH DOE COAL ASH EPA PCB TRANSFORMER RADINFO HIST FTTS DOT OPS CONSENT INDIAN RESERV FUSRAP UMTRA LEAD SMELTERS US AIRS US MINES ABANDONED MINES	0.250 1.000 1.000 0.500 0.001 0.001 0.001 0.001 0.001 0.001 0.001 0.001 0.001 0.001 0.001 0.001 0.001 0.001 0.001 0.500 0.001 0.001 1.000 1.000 1.000 1.000 1.000 1.000 1.000 1.000 1.000 1.000 1.000 0.500 0.001 0.500 0.001 0.500 0.500 0.500 0.500 0.500 0.500 0.500 0.500 0.500 0.500 0.500 0.500 0.500 0.500 0.500 0.500 0.500 0.500 0.500 0.550		15 0 0 0 0 0 0 0 0 0 0 0 0 0 0 0 0 0 0 0	10 0 0 0 RR 0 RR R 0 R R R R R R R R R O R R R R	NOOORRAR ORRARRAR ORRAN OOOORRAR NOOOONRAR OOONRAR OOOON NA	NR	NR	25 0 0 0 0 0 0 0 0 0 0 0 0 0 0 0 0 0 0 0
FINDS ECHO UXO DOCKET HWC FUELS PROGRAM CA BOND EXP. PLAN Cortese CUPA Listings	0.001 0.001 1.000 0.001 0.250 1.000 0.500 0.250		0 0 0 0 0 0 0 1 14	NR NR 0 NR 0 1	NR NR 0 NR NR 0 0	NR NR 0 NR NR NR 0 NR	NR NR NR NR NR NR NR	0 0 0 0 0 0 0 2 25

Database	Search Distance (Miles)	Target Property	< 1/8	1/8 - 1/4	1/4 - 1/2	1/2 - 1	> 1	Total Plotted
DRYCLEANERS	0.250		3	2	NR	NR	NR	5
EMI	0.001		0	NR	NR	NR	NR	0
ENF	0.001		0	NR	NR	NR	NR	0
Financial Assurance	0.001		0	NR	NR	NR	NR	0
HAZNET	0.001		2	NR	NR	NR	NR	2
ICE	0.001		0	NR	NR	NR	NR	0
HIST CORTESE	0.500		3	3	12	NR	NR	18
HWP	1.000		0	0	0	0	NR	0
HWT	0.250		0	0	NR	NR	NR	0
MINES	0.250		0	0	NR	NR	NR	0
MWMP	0.250		0	0	NR	NR	NR	0
NPDES	0.001		0	NR	NR	NR	NR	0
PEST LIC	0.001		0	NR	NR	NR	NR	0
PROC	0.500		0	0	0	NR	NR	0
Notify 65	1.000		0	0	0 ND	0 NR	NR NR	0
HAZMAT UIC	0.250 0.001		8 0	5 NR	NR NR	NR NR	NR NR	13 0
UIC GEO	0.001		0	NR	NR	NR	NR	0
WASTEWATER PITS	0.500		0	0	0	NR	NR	0
WDS	0.001		0	NR	NR	NR	NR	0
WIP	0.250		0	0	NR	NR	NR	0
MILITARY PRIV SITES	0.001		0	NR	NR	NR	NR	0
PROJECT	0.001		Ő	NR	NR	NR	NR	Ö
WDR	0.001		Ö	NR	NR	NR	NR	Ö
CIWQS	0.001		Ō	NR	NR	NR	NR	Ō
CERS	0.001		0	NR	NR	NR	NR	0
NON-CASE INFO	0.001		0	NR	NR	NR	NR	0
OTHER OIL GAS	0.001		0	NR	NR	NR	NR	0
PROD WATER PONDS	0.001		0	NR	NR	NR	NR	0
SAMPLING POINT	0.001		0	NR	NR	NR	NR	0
WELL STIM PROJ	0.001		0	NR	NR	NR	NR	0
MINES MRDS	0.001		0	NR	NR	NR	NR	0
EDR HIGH RISK HISTORICAL RECORDS								
EDR Exclusive Records								
EDR MGP	1.000		0	0	0	0	NR	0
EDR Hist Auto	0.125		9	NR	NR	NR	NR	9
EDR Hist Cleaner	0.125		2	NR	NR	NR	NR	2
	00		_					_
EDR RECOVERED GOVERNMENT ARCHIVES								
Exclusive Recovered Go	vt. Archives							
RGA LF	0.001		0	NR	NR	NR	NR	0
RGA LUST	0.001		0	NR	NR	NR	NR	0
	0.001		J			. •••		J
- Totals		0	109	80	47	0	0	236

Search

Distance (Miles)

Target Property

< 1/8 1/8 - 1/4

1/4 - 1/2

1/2 - 1

> 1

Total Plotted

NOTES:

Database

TP = Target Property

NR = Not Requested at this Search Distance

Sites may be listed in more than one database

Map ID MAP FINDINGS

Direction Distance

EDR ID Number Elevation Site **EPA ID Number** Database(s)

Α1 **1X PLAZA II HAZNET** S112845878 N/A

3896 STEVENS CREEK BLVD

< 1/8 SAN JOSE, CA 95117

1 ft.

Site 1 of 3 in cluster A

Relative: HAZNET:

Lower Name: 1X PLAZA II

3896 STEVENS CREEK BLVD Address: Actual: City,State,Zip: SAN JOSE, CA 951170000 135 ft.

> Year: 1993

GEPAID: CAC000799376 **ANTHONY CURCI** Contact: Telephone: 4082418970 Mailing Name: Not reported

Mailing Address: 1307 CENTRAL AVENUE Mailing City, St, Zip: SAN JOSE, CA 951280000

Gen County: Santa Clara TSD EPA ID: CAD980695761 TSD County: San Mateo Tons:

CA Waste Code: 134-Aqueous solution with total organic residues less than 10 percent

Method:

Santa Clara Facility County:

Name: 1X PLAZA II

3896 STEVENS CREEK BLVD Address: SAN JOSE, CA 951170000 City,State,Zip:

Year: 1993

GEPAID: CAC000799376 Contact: **ANTHONY CURCI** 4082418970 Telephone: Mailing Name: Not reported

Mailing Address: 1307 CENTRAL AVENUE Mailing City, St, Zip: SAN JOSE, CA 951280000

Gen County: Santa Clara CAD009466392 TSD EPA ID: TSD County: Contra Costa

Tons: 0.25

CA Waste Code: 512-Other empty containers 30 gallons or more

Method:

Facility County: Santa Clara

A2 1X BANK OF THE WEST HAZNET \$123747797 3888 STEVENS CREEK BLVD N/A

< 1/8 SAN JOSE, CA 95117

1 ft.

Site 2 of 3 in cluster A

Relative: HAZNET:

Higher Name: 1X BANK OF THE WEST 3888 STEVENS CREEK BLVD Address: Actual: City,State,Zip: SAN JOSE, CA 951170000 136 ft.

> Year: 1992

GEPAID: CAC000816000 Contact: DARRELL CHAPMAN

Telephone: 4089986834 Mailing Name: Not reported

3888 STEVENS CREEK BLVD Mailing Address: Mailing City, St, Zip: SAN JOSE, CA 951170000

Map ID MAP FINDINGS

Direction Distance

EDR ID Number Elevation Site Database(s) **EPA ID Number**

1X BANK OF THE WEST (Continued)

Gen County: Santa Clara CAL000027741 TSD EPA ID:

TSD County: 5 Tons: 2.5284

CA Waste Code: 151-Asbestos containing waste D80-Disposal, Land Fill Method:

Santa Clara Facility County:

Name: 1X BANK OF THE WEST Address: 3888 STEVENS CREEK BLVD City,State,Zip: SAN JOSE, CA 951170000

1992 Year:

GEPAID: CAC000816000 Contact: DARRELL CHAPMAN

Telephone: 4089986834 Mailing Name: Not reported

Mailing Address: 3888 STEVENS CREEK BLVD Mailing City, St, Zip: SAN JOSE, CA 951170000

Gen County: Santa Clara TSD EPA ID: CAL000027741

TSD County: 5 Tons: 0.2107 CA Waste Code: Method: 03-

Facility County: Santa Clara

ZAKNICK S FLYING A SERVICE EDR Hist Auto

3896 STEVENS CREEK RD SAN JOSE, CA

< 1/8 1 ft.

A3

Site 3 of 3 in cluster A

Relative: **EDR Hist Auto**

Lower

Year: Name: Actual:

135 ft. 1960 DAY & NITE RICHFIELD SERVICE **GASOLINE STATIONS**

1966 ZAKNICK S FLYING A SERVICE **GASOLINE STATIONS**

В4 **OUT OF BUSINESS (ROCKBAR THEATER) EMI** S109604242 SW **360 SARATOGA AV HAZMAT** N/A < 1/8 **SAN JOSE, CA 95129 CERS**

Type:

0.009 mi.

50 ft. Site 1 of 3 in cluster B

Relative: EMI:

Higher THE GARDEN CITY CAFE & CASINO Name:

Address: 360 SO SARATOGA AVE Actual: SAN JOSE, CA 95129 City,State,Zip: 138 ft.

Year: 2007 County Code: 43 SF Air Basin: Facility ID: 14050 Air District Name: BA SIC Code: 7999

Air District Name: BAY AREA AQMD Community Health Air Pollution Info System: Not reported

S123747797

1009000494

N/A

MAP FINDINGS Map ID

Direction Distance

EDR ID Number Elevation Site Database(s) **EPA ID Number**

OUT OF BUSINESS (ROCKBAR THEATER) (Continued)

S109604242

Not reported Consolidated Emission Reporting Rule: Total Organic Hydrocarbon Gases Tons/Yr: .001 Reactive Organic Gases Tons/Yr: .0008367 Carbon Monoxide Emissions Tons/Yr: .005 NOX - Oxides of Nitrogen Tons/Yr: .027 SOX - Oxides of Sulphur Tons/Yr: .001 Particulate Matter Tons/Yr: 0 Part. Matter 10 Micrometers and Smllr Tons/Yr:0

Name: THE GARDEN CITY CAFE & CASINO

Address: 360 SO SARATOGA AVE SAN JOSE, CA 95129 City,State,Zip:

Year: 2008 County Code: 43 Air Basin: SF Facility ID: 14050 Air District Name: ВА SIC Code: 7999

Air District Name: BAY AREA AQMD Community Health Air Pollution Info System: Not reported Consolidated Emission Reporting Rule: Not reported Total Organic Hydrocarbon Gases Tons/Yr: .001 Reactive Organic Gases Tons/Yr: .0008367 Carbon Monoxide Emissions Tons/Yr: .005 NOX - Oxides of Nitrogen Tons/Yr: .027

SOX - Oxides of Sulphur Tons/Yr: .001 Particulate Matter Tons/Yr: 0 Part. Matter 10 Micrometers and Smllr Tons/Yr:0

THE GARDEN CITY CAFE & CASINO Name:

360 SO SARATOGA AVE Address: City, State, Zip: SAN JOSE, CA 95129

2009 Year: County Code: 43 SF Air Basin: 14050 Facility ID: Air District Name: BA SIC Code: 7999

BAY AREA AQMD Air District Name: Community Health Air Pollution Info System: Not reported Consolidated Emission Reporting Rule: Not reported

Total Organic Hydrocarbon Gases Tons/Yr: 4.000000000000001E-3

Reactive Organic Gases Tons/Yr: 0.0033468

Carbon Monoxide Emissions Tons/Yr: 2.19999999999999E-2

NOX - Oxides of Nitrogen Tons/Yr: 0.13 SOX - Oxides of Sulphur Tons/Yr: 0 Particulate Matter Tons/Yr: 0.002 Part. Matter 10 Micrometers and Smllr Tons/Yr:0.001952

THE GARDEN CITY CAFE & CASINO Name:

360 SO SARATOGA AVE Address: City,State,Zip: SAN JOSE, CA 95129

2010 Year: County Code: 43 Air Basin: SF Facility ID: 14050 Air District Name: ВА

MAP FINDINGS Map ID

Direction Distance

EDR ID Number Elevation Site Database(s) **EPA ID Number**

OUT OF BUSINESS (ROCKBAR THEATER) (Continued)

SIC Code: 7999

BAY AREA AQMD Air District Name: Community Health Air Pollution Info System: Not reported Consolidated Emission Reporting Rule: Not reported

4.000000000000001E-3 Total Organic Hydrocarbon Gases Tons/Yr:

Reactive Organic Gases Tons/Yr: 0.0033468

Carbon Monoxide Emissions Tons/Yr: 2.19999999999999E-2

NOX - Oxides of Nitrogen Tons/Yr: 0.13 SOX - Oxides of Sulphur Tons/Yr:

Particulate Matter Tons/Yr: 0.00204918032786885

Part. Matter 10 Micrometers and Smllr Tons/Yr:0.002

THE GARDEN CITY CAFE & CASINO Name:

Address: 360 SO SARATOGA AVE City, State, Zip: SAN JOSE, CA 95129

Year: 2011 County Code: 43 Air Basin: SF Facility ID: 14050 Air District Name: BA SIC Code: 7999

Air District Name: **BAY AREA AQMD** Community Health Air Pollution Info System: Not reported Consolidated Emission Reporting Rule: Not reported Total Organic Hydrocarbon Gases Tons/Yr: 0.004 Reactive Organic Gases Tons/Yr: 0.0033468 Carbon Monoxide Emissions Tons/Yr: 0.022 NOX - Oxides of Nitrogen Tons/Yr: 0.13 SOX - Oxides of Sulphur Tons/Yr: 0 Particulate Matter Tons/Yr: 0 Part. Matter 10 Micrometers and Smllr Tons/Yr:0

THE GARDEN CITY CAFE & CASINO Name:

Address: 360 SO SARATOGA AVE SAN JOSE, CA 95129 City, State, Zip:

2012 Year: County Code: 43 Air Basin: SF Facility ID: 14050 Air District Name: BA SIC Code: 7999

BAY AREA AQMD Air District Name: Community Health Air Pollution Info System: Not reported Consolidated Emission Reporting Rule: Not reported Total Organic Hydrocarbon Gases Tons/Yr: 0.004 0.0033468 Reactive Organic Gases Tons/Yr: Carbon Monoxide Emissions Tons/Yr: 0.022 NOX - Oxides of Nitrogen Tons/Yr: 0.13 SOX - Oxides of Sulphur Tons/Yr:

Particulate Matter Tons/Yr: 0.0020491803279

Part. Matter 10 Micrometers and Smllr Tons/Yr:0.002

THE GARDEN CITY CAFE & CASINO Name:

Address: 360 SO SARATOGA AVE City, State, Zip: SAN JOSE, CA 95129

2013 Year: County Code: 43

S109604242

Map ID MAP FINDINGS

Direction Distance

Elevation Site Database(s) EPA ID Number

OUT OF BUSINESS (ROCKBAR THEATER) (Continued)

S109604242

EDR ID Number

Air Basin: SF
Facility ID: 14050
Air District Name: BA
SIC Code: 7999

Air District Name: **BAY AREA AQMD** Community Health Air Pollution Info System: Not reported Consolidated Emission Reporting Rule: Not reported Total Organic Hydrocarbon Gases Tons/Yr: 0.004 Reactive Organic Gases Tons/Yr: 0.0033468 Carbon Monoxide Emissions Tons/Yr: 0.022 NOX - Oxides of Nitrogen Tons/Yr: 0.13 SOX - Oxides of Sulphur Tons/Yr: 0 Particulate Matter Tons/Yr: 0.002 Part. Matter 10 Micrometers and Smllr Tons/Yr:0.002

Name: THE GARDEN CITY CAFE & CASINO

Address: 360 SO SARATOGA AVE City,State,Zip: SAN JOSE, CA 95129

 Year:
 2014

 County Code:
 43

 Air Basin:
 SF

 Facility ID:
 14050

 Air District Name:
 BA

 SIC Code:
 7999

Air District Name:

Community Health Air Pollution Info System:
Consolidated Emission Reporting Rule:
Total Organic Hydrocarbon Gases Tons/Yr:

BAY AREA AQMD
Not reported
Not reported
0.003935226

Reactive Organic Gases Tons/Yr: 0

Carbon Monoxide Emissions Tons/Yr: 0.022079332
NOX - Oxides of Nitrogen Tons/Yr: 0.130281382
SOX - Oxides of Sulphur Tons/Yr: 8.526e-005
Particulate Matter Tons/Yr: 0.001959362
Part. Matter 10 Micrometers and Smllr Tons/Yr:0.001880988

SAN JOSE HAZMAT:

Name: OUT OF BUSINESS (ROCKBAR THEATER)

Address: 360 SARATOGA AV City,State,Zip: SAN JOSE, CA 95129

Region: SAN JOSE File Num: 402156

Class: Auto Wrecking/Misc Simple Facility

Name: OUT OF BUSINESS
Address: 360 SARATOGA AV
City,State,Zip: SAN JOSE, CA 95129-1396

 Date of Data:
 AS OF 02/07/2014

 Region:
 SAN JOSE

 File Num:
 402156

Class: Auto Wrecking/Misc Simple Facility

CERS:

Name: THE GARDEN CITY CAFE & CASINO

Address: 360 SO SARATOGA AVE City, State, Zip: SAN JOSE, CA 95129

Site ID: 498533

MAP FINDINGS Map ID

Direction Distance

EDR ID Number Elevation Site Database(s) **EPA ID Number**

OUT OF BUSINESS (ROCKBAR THEATER) (Continued)

S109604242

CERS ID: 110054259707

CERS Description: US EPA Air Emission Inventory System (EIS)

C5 **BEAUTIFUL SMILE DENTAL** RCRA NonGen / NLR 1024823309 West 335 SARATOGA AVE STE 20 CAL000343762

< 1/8 **SAN JOSE, CA 95129**

0.029 mi.

154 ft. Site 1 of 6 in cluster C Relative: RCRA NonGen / NLR:

Higher Date form received by agency: 2009-06-08 00:00:00.0 BEAUTIFUL SMILE DENTAL Facility name: Actual: 138 ft. Facility address: 335 SARATOGA AVE STE 20 SAN JOSE, CA 95129-1377

> EPA ID: CAL000343762 Contact: ZIBA ZADEH

Contact address: 335 SARATOGA AVE STE 20

SAN JOSE, CA 95129

Contact country: Not reported Contact telephone: 408-260-7447

Contact email: ZIBAMM@YAHOO.COM

EPA Region:

Classification: Non-Generator

Description: Handler: Non-Generators do not presently generate hazardous waste

Owner/Operator Summary:

Owner/operator name: ZIBA M ZADEH DDS INC Owner/operator address: 335 SARATOGA AVE STE 20

SAN JOSE, CA 95129

Owner/operator country: Not reported Owner/operator telephone: 408-260-7447 Owner/operator email: Not reported Owner/operator fax: Not reported Not reported Owner/operator extension: Other Legal status: Owner/Operator Type: Owner Owner/Op start date: Not reported Owner/Op end date: Not reported

Owner/operator name: ZIBA ZADEH

Owner/operator address: 335 SARATOGA AVE STE 20

> SAN JOSE, CA 95129 Not reported

Owner/operator telephone: 408-260-7447 Owner/operator email: Not reported Owner/operator fax: Not reported Owner/operator extension: Not reported Other Legal status: Owner/Operator Type: Operator Owner/Op start date: Not reported Owner/Op end date: Not reported

Handler Activities Summary:

Owner/operator country:

U.S. importer of hazardous waste: No Mixed waste (haz. and radioactive): No Recycler of hazardous waste: No Transporter of hazardous waste: Yes Map ID MAP FINDINGS

Direction Distance

Distance Elevation Site EDR ID Number

Database(s) EPA ID Number

BEAUTIFUL SMILE DENTAL (Continued)

1024823309

CERS

Treater, storer or disposer of HW: No Underground injection activity: No On-site burner exemption: No Furnace exemption: No Used oil fuel burner: No Used oil processor: No User oil refiner: No Used oil fuel marketer to burner: Nο Used oil Specification marketer: No Used oil transfer facility: No Used oil transporter: No

Violation Status: No violations found

C6 UNITED IMPORTS CERS HAZ WASTE S121469879
WNW 3910 STEVENS CREEK BL CUPA Listings N/A

< 1/8 SAN JOSE, CA 95129 0.032 mi.

169 ft. Site 2 of 6 in cluster C

Relative: CERS HAZ WASTE:

Higher Name: UNITED IMPORTS

 Actual:
 Address:
 3910 STEVENS CREEK BLVD

 136 ft.
 City,State,Zip:
 SAN JOSE, CA 95129

Site ID: 520558 CERS ID: 10788373

CERS Description: Hazardous Waste Generator

CUPA SANTA CLARA:

Name: UNITED IMPORTS
Address: 3910 STEVENS CREEK BL
City,State,Zip: SAN JOSE, CA 95129
Region: SANTA CLARA

PE#: SANTA CLARA
Not reported

Program Description: HMBP FACILITY, 1-3 CHEMICALS

 Latitude:
 37.323073

 Longitude:
 -121.971007

 Record ID:
 PR0434888

 Facility ID:
 FA0209238

Name: UNITED IMPORTS
Address: 3910 STEVENS CREEK BL
City,State,Zip: SAN JOSE, CA 95129

Region: SANTA CLARA

PE#: 2201

Program Description: GENERATES WASTE OIL ONLY

 Latitude:
 37.323073

 Longitude:
 -121.971007

 Record ID:
 PR0315193

 Facility ID:
 FA0209238

CERS:

Name: UNITED IMPORTS

Address: 3910 STEVENS CREEK BLVD

City,State,Zip: SAN JOSE, CA 95129

Site ID: 520558 CERS ID: 10788373

CERS Description: Chemical Storage Facilities

Map ID MAP FINDINGS

Distance Elevation

Site Database(s) EPA ID Number

UNITED IMPORTS (Continued)

S121469879

EDR ID Number

Affiliation:

Affiliation Type Desc: Identification Signer Entity Name: Peter Amin Dealer Principle Entity Title: Affiliation Address: Not reported Affiliation City: Not reported Affiliation State: Not reported Affiliation Country: Not reported Affiliation Zip: Not reported Affiliation Phone: Not reported

Affiliation Type Desc:

Entity Name:

Entity Title:

Affiliation Address:

Legal Owner

Pedram Amin

Not reported

325 Saratoga Ave

Affiliation City: San Jose
Affiliation State: CA

Affiliation Country: United States
Affiliation Zip: 95129

Affiliation Phone: (408) 476-3531

Affiliation Type Desc: Operator Entity Name: Pedram Amin Entity Title: Not reported Affiliation Address: Not reported Affiliation City: Not reported Not reported Affiliation State: Affiliation Country: Not reported Affiliation Zip: Not reported Affiliation Phone: (408) 476-3531

Affiliation Type Desc: Parent Corporation **Entity Name: United Imports** Entity Title: Not reported Affiliation Address: Not reported Affiliation City: Not reported Affiliation State: Not reported Affiliation Country: Not reported Not reported Affiliation Zip: Affiliation Phone: Not reported

Affiliation Type Desc: Document Preparer

Entity Name: KPA, LLC Not reported Entity Title: Affiliation Address: Not reported Affiliation City: Not reported Affiliation State: Not reported Affiliation Country: Not reported Not reported Affiliation Zip: Not reported Affiliation Phone:

Affiliation Type Desc: Environmental Contact

Entity Name: Issak Asefaw Entity Title: Not reported

Affiliation Address: 3910 Stevens Creek Blvd

Affiliation City: San Jose
Affiliation State: CA

MAP FINDINGS Map ID

Direction Distance

EDR ID Number Elevation Site Database(s) **EPA ID Number**

UNITED IMPORTS (Continued)

S121469879

Affiliation Country: Not reported Affiliation Zip: 95129 Affiliation Phone: Not reported

Facility Mailing Address Affiliation Type Desc: Mailing Address **Entity Name:** Entity Title: Not reported

Affiliation Address: 3910 Stevens Creek Blvd

Affiliation City: San Jose Affiliation State: CA Affiliation Country: Not reported Affiliation Zip: 95129 Affiliation Phone: Not reported

Property Owner Affiliation Type Desc: **Entity Name:** Peter Amin Entity Title: Not reported Affiliation Address: 48 Wessex Way Affiliation City: San Carlos

Affiliation State: CA

United States Affiliation Country: Affiliation Zip: 94070 Affiliation Phone: (714) 309-2850

Affiliation Type Desc: **CUPA District**

Entity Name: Santa Clara County Environmental Health

Entity Title: Not reported

Affiliation Address: 1555 Berger Drive, Suite 300

Affiliation City: San Jose Affiliation State: CA

Affiliation Country: Not reported Affiliation Zip: 95112-2716 Affiliation Phone: (408) 918-3400

C7 UNITED IMPORTS FINANCIAL OF NORTH AMERICA DBA UNIT RCRA NonGen / NLR 1024859012 CAL000425868

WNW 3910 STEVENS CREEK BLVD **SAN JOSE, CA 95129**

< 1/8 0.032 mi.

169 ft. Site 3 of 6 in cluster C Relative: RCRA NonGen / NLR:

Higher Date form received by agency: 2017-03-20 00:00:00.0

Facility name: UNITED IMPORTS FINANCIAL OF NORTH AMERICA DBA UNITED IMPORTS Actual:

Facility address: 3910 STEVENS CREEK BLVD 136 ft.

SAN JOSE, CA 95129 EPA ID: CAL000425868

PEDRAM AMIN Contact: Contact address: 325 SARATOGA AVE SAN JOSE, CA 95129

Contact country: Not reported Contact telephone: 408-476-3531

Contact email: 4UNITEDIMPORTS@GMAIL.COM

EPA Region: 09

Classification: Non-Generator

Description: Handler: Non-Generators do not presently generate hazardous waste

MAP FINDINGS Map ID

Direction Distance

EDR ID Number Elevation Site Database(s) **EPA ID Number**

UNITED IMPORTS FINANCIAL OF NORTH AMERICA DBA UNITED IMPORTS (Continued)

1024859012

Owner/Operator Summary:

Owner/operator name: PEDRAM AMIN Owner/operator address: 5598 CORNELL DR SAN JOSE, CA 95118

Owner/operator country: Not reported Owner/operator telephone: 408-476-3531 Owner/operator email: Not reported Owner/operator fax: Not reported Owner/operator extension: Not reported Legal status: Other Owner/Operator Type: Owner Not reported Owner/Op start date: Owner/Op end date: Not reported

Owner/operator name: PEDRAM AMIN Owner/operator address: 325 SARATOGA AVE

SAN JOSE, CA 95129

Owner/operator country: Not reported Owner/operator telephone: 408-476-3531 Owner/operator email: Not reported Owner/operator fax: Not reported Owner/operator extension: Not reported Legal status: Other Operator Owner/Operator Type: Owner/Op start date: Not reported Owner/Op end date: Not reported

Handler Activities Summary:

U.S. importer of hazardous waste: No Mixed waste (haz. and radioactive): No Recycler of hazardous waste: No Transporter of hazardous waste: Yes Treater, storer or disposer of HW: No Underground injection activity: No On-site burner exemption: No Furnace exemption: No Used oil fuel burner: No Used oil processor: No User oil refiner: No Used oil fuel marketer to burner: No Used oil Specification marketer: No Used oil transfer facility: No Used oil transporter: Nο

Violation Status: No violations found

C8 **ALLEN S BOB CHEVRON SERVICE EDR Hist Auto** 1009003273 N/A

WNW 315 SARATOGA VILLA PL SAN JOSE, CA

< 1/8 0.032 mi.

Site 4 of 6 in cluster C 171 ft.

Relative:

EDR Hist Auto

Higher Actual:

Year: Name:

ALLEN S BOB CHEVRON SERVICE **GASOLINE STATIONS** 1960 137 ft.

Map ID MAP FINDINGS

Direction Distance

Distance Elevation Site EDR ID Number

EDR ID Number

EPA ID Number

D9 PEP BOYS STORE#0873 CERS HAZ WASTE S103981462
ENE 3780 STEVENS CREEK BLVD CUPA Listings N/A

ENE 3780 STEVENS CREEK BLVD < 1/8 SAN JOSE, CA 95117

< 1/8 SAN JO 0.038 mi.

201 ft. Site 1 of 5 in cluster D

Relative: CERS HAZ WASTE:

Lower Name: PEP BOYS MANNY MOE & JACK #873

 Actual:
 Address:
 3780 STEVENS CREEK BL

 133 ft.
 City,State,Zip:
 SAN JOSE, CA 95117

Site ID: 142405 CERS ID: 10352353

CERS Description: Hazardous Waste Generator

CUPA SANTA CLARA:

Name: PEP BOYS MANNY MOE & JACK #873

Address: 3780 STEVENS CREEK BL City,State,Zip: SAN JOSE, CA 95117 Region: SANTA CLARA

PE#: 2011

Program Description: APSA FACILITY-SPCC TEMPLATE (<10,000 GAL CAP)

 Latitude:
 37.323089

 Longitude:
 -121.967785

 Record ID:
 PR0434836

 Facility ID:
 FA0230252

Name: PEP BOYS MANNY MOE & JACK #873

Address: 3780 STEVENS CREEK BL
City,State,Zip: SAN JOSE, CA 95117
Region: SANTA CLARA
PE#: Not reported

Program Description: HMBP FACILITY, 4-6 CHEMICALS

 Latitude:
 37.323089

 Longitude:
 -121.967785

 Record ID:
 PR0396650

 Facility ID:
 FA0230252

Name: PEP BOYS MANNY MOE & JACK #873

Address: 3780 STEVENS CREEK BL City,State,Zip: SAN JOSE, CA 95117 Region: SANTA CLARA

PE#: 2206

Program Description: GENERATES 5 TO <25 TONS/YR

 Latitude:
 37.323089

 Longitude:
 -121.967785

 Record ID:
 PR0330257

 Facility ID:
 FA0230252

HAZNET:

Name: PEP BOYS STORE#0873
Address: 3780 STEVENS CREEK BLVD
City,State,Zip: SAN JOSE, CA 951170000

Year: 2017

GEPAID: CAL000168364
Contact: ALANA PERSAD
Telephone: 2154309226
Mailing Name: Not reported

Mailing Address: 3111 W ALLEGHENY AVE

HAZNET

HAZMAT CERS Map ID MAP FINDINGS

Direction Distance

Elevation Site **EPA ID Number** Database(s)

PEP BOYS STORE#0873 (Continued)

S103981462

EDR ID Number

Mailing City, St, Zip: PHILADELPHIA, PA 191321116

Gen County: Santa Clara CAD097030993 TSD EPA ID: TSD County: Los Angeles Tons: 0.0975

CA Waste Code: 352-Other organic solids

H141-Storage, Bulking, And/Or Transfer Off Site--No Treatment/Reovery Method:

(H010-H129) Or (H131-H135)

Facility County: Santa Clara

Name: PEP BOYS STORE#0873 Address: 3780 STEVENS CREEK BLVD City,State,Zip: SAN JOSE, CA 951170000

2017 Year:

GEPAID: CAL000168364 Contact: ALANA PERSAD 2154309226 Telephone: Mailing Name: Not reported

Mailing Address: 3111 W ALLEGHENY AVE Mailing City, St, Zip: PHILADELPHIA, PA 191321116

Gen County: Santa Clara TSD EPA ID: AZR000515924 TSD County: 99

Tons: 0.315

CA Waste Code: 181-Other inorganic solid waste

Method: H141-Storage, Bulking, And/Or Transfer Off Site--No Treatment/Reovery

(H010-H129) Or (H131-H135)

Facility County: Santa Clara

PEP BOYS STORE#0873 Name: 3780 STEVENS CREEK BLVD Address: City,State,Zip: SAN JOSE, CA 951170000

Year: 2017

GEPAID: CAL000168364 ALANA PERSAD Contact: 2154309226 Telephone: Mailing Name: Not reported

Mailing Address: 3111 W ALLEGHENY AVE Mailing City, St, Zip: PHILADELPHIA, PA 191321116

Gen County: Santa Clara TSD EPA ID: CAT080012602

Solano TSD County: Tons: 0.3336

CA Waste Code: 223-Unspecified oil-containing waste

H141-Storage, Bulking, And/Or Transfer Off Site--No Treatment/Reovery Method:

(H010-H129) Or (H131-H135)

Facility County: Santa Clara

Name: PEP BOYS STORE#0873 Address: 3780 STEVENS CREEK BLVD SAN JOSE, CA 951170000 City, State, Zip:

Year:

CAL000168364 GEPAID: Contact: ALANA PERSAD Telephone: 2154309226 Mailing Name: Not reported

Mailing Address: 3111 W ALLEGHENY AVE

MAP FINDINGS Map ID

Direction Distance

Elevation Site **EPA ID Number** Database(s)

PEP BOYS STORE#0873 (Continued)

S103981462

EDR ID Number

Mailing City, St, Zip: PHILADELPHIA, PA 191321116

Gen County: Santa Clara TSD EPA ID: CAT080013352 TSD County: Los Angeles Tons: 0.06255

CA Waste Code: 223-Unspecified oil-containing waste

Method: H039-Other Recovery Of Reclamation For Reuse Including Acid

Regeneration, Organics Recovery Ect

Facility County: Santa Clara

PEP BOYS STORE#0873 Name: 3780 STEVENS CREEK BLVD Address: City,State,Zip: SAN JOSE, CA 951170000

2016 Year:

GEPAID: CAL000168364 **DEBORAH WARNER** Contact:

2154309688 Telephone: Mailing Name: Not reported

Mailing Address: 3111 W ALLEGHENY AVE Mailing City, St, Zip: PHILADELPHIA, PA 191321116

Gen County: Santa Clara TSD EPA ID: NVD980895338 TSD County: 99

Tons: 0.006

CA Waste Code: 214-Unspecified solvent mixture

Method: H141-Storage, Bulking, And/Or Transfer Off Site--No Treatment/Reovery

(H010-H129) Or (H131-H135)

Facility County: Santa Clara

> Click this hyperlink while viewing on your computer to access 95 additional CA_HAZNET: record(s) in the EDR Site Report.

SAN JOSE HAZMAT:

PEP BOYS(MANNY-MOE-JACK)#8 Name: 3780 STEVENS CREEK BL 873 Address:

City,State,Zip: SAN JOSE, CA 95117

Region: SAN JOSE File Num: 487456 Auto Repair Class:

CERS:

Name: PEP BOYS MANNY MOE & JACK #873

Address: 3780 STEVENS CREEK BL SAN JOSE, CA 95117 City, State, Zip:

Site ID: 142405 CERS ID: 10352353

CERS Description: Chemical Storage Facilities

Violations:

Site ID: 142405

Site Name: PEP BOYS MANNY MOE & JACK #873

Violation Date: 03-13-2018

22 CCR 15 66265.53 - California Code of Regulations, Title 22, Chapter Citation:

15, Section(s) 66265.53

Violation Description: Failure to maintain a copy of the contingency plan and all its

revisions at the facility and to submit a copy to all local police departments, fire departments, hospitals, and State and local Map ID MAP FINDINGS
Direction

Distance Elevation

tion Site Database(s) EPA ID Number

PEP BOYS STORE#0873 (Continued)

S103981462

EDR ID Number

emergency response teams that may be called upon to provide emergency

services.

Violation Notes: Returned to compliance on 04/10/2018. A current copy was not available

at the time of this inspection. This is a repeat violation from

12/21/17.

Violation Division: Santa Clara County Environmental Health

Violation Program: HW
Violation Source: CERS

Site ID: 142405

Site Name: PEP BOYS MANNY MOE & JACK #873

Violation Date: 12-21-2017

Citation: 22 CCR 15 66265.195(c) - California Code of Regulations, Title 22,

Chapter 15, Section(s) 66265.195(c)

Violation Description: Failure to conduct and document inspections of hazardous waste tank

systems each operating day and retain records of those inspections at

the facility.

Violation Notes: Returned to compliance on 04/10/2018. Daily inspections of all

aboveground hazardous waste tanks are not being documented as required. Make sure that the log clearly identifies which tank is

being inspected daily.

Violation Division: Santa Clara County Environmental Health

Violation Program: HW
Violation Source: CERS

Site ID: 142405

Site Name: PEP BOYS MANNY MOE & JACK #873

Violation Date: 12-18-2017

Citation: HSC 6.95 25508(a)(1) - California Health and Safety Code, Chapter

6.95, Section(s) 25508(a)(1)

Violation Description: Failure to complete and electronically submit hazardous material

inventory information for all reportable hazardous materials on site

at or above reportable quantities.

Violation Notes: The current copy of the hazardous materials inventory available on

CERS needs to be updated to include the following; 1)New motor oil-Max qty.,= 907 gal. this must include all of the new motor oil stored in the back of the storage area as listed below; Motor Oil (from tank) =300 gal Motor Oil (6 gallon boxes) =294 gal Motor Oil 0w-20 (in boxed quarts) =121 gal Motor Oil 5w-20 & 5w-30 (in boxed quarts) = 93 gal Motor Oil 20w-50 (in boxed quarts) =39 gal Motor Oil 5w-30 (in boxed quarts) =30 gal Motor Oil "other" (in boxed quarts) =30 gal 2) Spent lead acid batteries must be reported in gallons for the electrolyte content and not in pounds. 3) Used oil Max qty., = 590 gal. 4) Drained used oil filters = Max qty., 110 gal. (2 x 55gal.,) 5) Drained used oil paper filters = 55 gal (must be reported in pounds). 6) Waste aerosol = 30 gal. 7) Waste brake fluid- 15 gal. 8) Hazardous waste stored inside the plastic totes stored in the back of the store.

Violation Division: Santa Clara County Environmental Health

Violation Program: HMRRP Violation Source: CERS

Site ID: 142405

Site Name: PEP BOYS MANNY MOE & JACK #873

Violation Date: 12-21-2017

Citation: 22 CCR 12 66262.40(a) - California Code of Regulations, Title 22,

Chapter 12, Section(s) 66262.40(a)

Violation Description: Failure to keep a copy of each properly signed manifest for at least

Map ID MAP FINDINGS

Direction Distance Elevation

n Site Database(s) EPA ID Number

PEP BOYS STORE#0873 (Continued)

S103981462

EDR ID Number

three years from the date the waste was accepted by the initial transporter. The manifest signed at the time the waste was accepted for transport shall be kept until receiving a signed copy from the

designated facility which received the waste.

Violation Notes: Returned to compliance on 04/10/2018. During paperwork review,

hazardous waste manifests for the hazardous wastes stored inside the plastic totes in the back of the store from broken consumer goods. Within 30 days provide to our office copies of hazardous waste manifests for these wastes for the past 3 years. In the future, ensure that copies of these hazardous waste manifests are made available

during an inspection.

Violation Division: Santa Clara County Environmental Health

Violation Program: HW
Violation Source: CERS

Site ID: 142405

Site Name: PEP BOYS MANNY MOE & JACK #873

Violation Date: 12-21-2017

Citation: 22 CCR 23 66273.34 - California Code of Regulations, Title 22, Chapter

23, Section(s) 66273.34

Violation Description: Failure to label or mark each individual or container or the

designated area of universal waste as required. 1) Waste batteries shall be marked with "Universal Waste-Battery(ies)?. 2) Mercury containing equipment shall be marked with "Universal Waste-Mercury-Containing Equipment?. 3) Lamps shall be marked with ?Universal Waste-Lamp(s)?. 4)Each electronic devices or the container

or the designated area shall be marked with ?Universal

Waste-Electronic Device(s)?. 5) Each CRTs or the container or the designated area shall be marked with "Universal Waste-CRT(s)?. 6) CRT glass or the designated area shall be marked with ?Universal Waste-CRT

glass?.

Violation Notes: Based on the accumulation date on the aerosol drum has an accumulation

date of 12/16/15. There were no records to show that this waste has been disposed of in the past three years. Within 30 days dispose of this waste and provide copies of hazardous waste disposal receipts to

my office.

Violation Division: Santa Clara County Environmental Health

Violation Program: HW
Violation Source: CERS

Site ID: 142405

Site Name: PEP BOYS MANNY MOE & JACK #873

Violation Date: 12-21-2017

Citation: 22 CCR 15 66265.53 - California Code of Regulations, Title 22, Chapter

15, Section(s) 66265.53

Violation Description: Failure to maintain a copy of the contingency plan and all its

revisions at the facility and to submit a copy to all local police departments, fire departments, hospitals, and State and local

emergency response teams that may be called upon to provide emergency

services.

Violation Notes: Returned to compliance on 04/10/2018. A current copy of the

contingency plan was not available for review during this inspection. Ensure that the most current copy of the contingency plan is available

for review during an inspection.

Violation Division: Santa Clara County Environmental Health

Violation Program: HW
Violation Source: CERS

Map ID MAP FINDINGS
Direction

Distance

Elevation Site Database(s) EPA ID Number

PEP BOYS STORE#0873 (Continued)

S103981462

EDR ID Number

Site ID: 142405

Site Name: PEP BOYS MANNY MOE & JACK #873

Violation Date: 03-13-2018

Citation: HSC 6.95 25508(a)(1) - California Health and Safety Code, Chapter

6.95, Section(s) 25508(a)(1)

Violation Description: Failure to complete and electronically submit a site map with all

required content.

Violation Notes: Returned to compliance on 04/11/2018. The site map currently found on

CERS needs to be updated to include the hazardous waste stored inside

the plastic totes in the back of the store, as well as the used

oily-debris, waste brake fluid, waste aerosol cans. Update the map to reflect this information. This is a repeat violation from inspection

on 12/21/17.

Violation Division: Santa Clara County Environmental Health

Violation Program: HMRRP Violation Source: CERS

Site ID: 142405

Site Name: PEP BOYS MANNY MOE & JACK #873

Violation Date: 12-21-2017

Citation: HSC 6.95 25508.1(a)-(f) - California Health and Safety Code, Chapter

6.95, Section(s) 25508.1(a)-(f)

Violation Description: Failure to electronically update business plan within 30 days of any

one of the following events: A 100 percent or more increase in the quantity of a previously disclosed material. Any handling of a previously undisclosed hazardous materials at or above reportable quantities. A change of business address, business ownership, or business name. A substantial change in the handler's operations that

requires modification to any portion of the business plan.

Violation Notes: Returned to compliance on 04/11/2018. The HMBP Business owner/operator

page needs to be updated to reflect the change in the Secondary emergency coordinator as; Jeremy Valenzuela is no longer the Service Manager at this store. Within 30 days update this information via CERS

immediately.

Violation Division: Santa Clara County Environmental Health

Violation Program: HMRRP Violation Source: CERS

Site ID: 142405

Site Name: PEP BOYS MANNY MOE & JACK #873

Violation Date: 12-18-2017

Citation: HSC 6.95 25505(c) - California Health and Safety Code, Chapter 6.95,

Section(s) 25505(c)

Violation Description: Failure to have a business plan readily available to personnel of the

business or the unified program facility with responsibilities for

emergency response or training.

Violation Notes: Returned to compliance on 04/11/2018. The most current copy of the

Hazardous Materials Business Plan (HMBP) was not readily available at the time of this inspection. Ensure that a current copy of the HMBP is

readily available during any future inspections.

Violation Division: Santa Clara County Environmental Health

Violation Program: HMRRP
Violation Source: CERS

Site ID: 142405

Site Name: PEP BOYS MANNY MOE & JACK #873

Violation Date: 03-13-2018

Map ID MAP FINDINGS Direction

Distance **EDR ID Number** Elevation **EPA ID Number** Site Database(s)

PEP BOYS STORE#0873 (Continued)

S103981462

Citation: HSC 6.5 25201 - California Health and Safety Code, Chapter 6.5,

Section(s) 25201

Violation Description: Failure to obtain a permit or grant of interim status after generator has accumulated hazardous waste on-site for longer than 90 days.

Returned to compliance on 04/10/2018. At the time of this inspection I

Violation Notes: was unable to determined if waste waster was disposed as there were no

hazardous waste disposal receipts for this waste. This is a repeat

violation from 12/21/2017.

Violation Division: Santa Clara County Environmental Health

Violation Program: HW **CERS** Violation Source:

Site ID: 142405

Site Name: PEP BOYS MANNY MOE & JACK #873

Violation Date: 03-13-2018

Citation: HSC 6.95 25505(c) - California Health and Safety Code, Chapter 6.95,

Section(s) 25505(c)

Violation Description: Failure to have a business plan readily available to personnel of the

business or the unified program facility with responsibilities for

emergency response or training.

Violation Notes: Returned to compliance on 04/10/2018. This is a repeat violation from

inspection conducted on 12/21/17.

Violation Division: Santa Clara County Environmental Health

Violation Program: **HMRRP** Violation Source: CERS

Site ID: 142405

Site Name: PEP BOYS MANNY MOE & JACK #873

Violation Date: 03-13-2018

22 CCR 12 66262.34(f) - California Code of Regulations, Title 22, Citation:

Chapter 12, Section(s) 66262.34(f)

Violation Description: Failure to properly label hazardous waste accumulation containers and

portable tanks with the following requirements: "Hazardous Waste", name and address of the generator, physical and chemical

characteristics of the Hazardous Waste, and starting accumulation

date.

Returned to compliance on 04/10/2018. At the time of this follow-up Violation Notes:

inspection all of the used oil roll-off containers used for used oil

had incomplete hazardous waste labels. Containers only had a hazardous

waste label, with used oil and empty daily written on the label. All of the hazardous waste containers must have all of the required

information filled out on the hazardous waste label.

Violation Division: Santa Clara County Environmental Health

Violation Program: HW Violation Source: **CERS**

Site ID: 142405

Site Name: PEP BOYS MANNY MOE & JACK #873

Violation Date: 12-21-2017

HSC 6.95 25508(a)(1) - California Health and Safety Code, Chapter Citation:

6.95, Section(s) 25508(a)(1)

Violation Description: Failure to complete and electronically submit a site map with all

required content.

Violation Notes: Returned to compliance on 04/11/2018. The site map currently found on

CERS needs to be updated to include the hazardous waste stored inside the plastic totes in the back of the store. Update the map to reflect

this information.

Map ID MAP FINDINGS

Direction Distance

Elevation Site Database(s) EPA ID Number

PEP BOYS STORE#0873 (Continued)

S103981462

EDR ID Number

Violation Division: Santa Clara County Environmental Health

Violation Program: HMRRP
Violation Source: CERS

Site ID: 142405

Site Name: PEP BOYS MANNY MOE & JACK #873

Violation Date: 03-13-2018

Citation: 22 CCR 12 66262.40(a) - California Code of Regulations, Title 22,

Chapter 12, Section(s) 66262.40(a)

Violation Description: Failure to keep a copy of each properly signed manifest for at least

three years from the date the waste was accepted by the initial transporter. The manifest signed at the time the waste was accepted for transport shall be kept until receiving a signed copy from the

designated facility which received the waste.

Violation Notes: Returned to compliance on 04/10/2018. During paperwork review,

hazardous waste manifests for the hazardous wastes stored inside the plastic totes in the back of the store from broken consumer goods. Within 30 days provide to our office copies of hazardous waste manifests for these wastes for the past 3 years. In the future, ensure that copies of these hazardous waste manifests are made available during an inspection. I was informed by service manager that the retail- hazardous waste program has been implemented at all Pep Boys for at least 3 years. Provide a written explanation as to why there hasn't been any hazardous waste disposal of such wastes from this

stores for the past 3 years.

Violation Division: Santa Clara County Environmental Health

Violation Program: HW
Violation Source: CERS

Site ID: 142405

Site Name: PEP BOYS MANNY MOE & JACK #873

Violation Date: 03-13-2018

Citation: HSC 6.5 Multiple - California Health and Safety Code, Chapter 6.5,

Section(s) Multiple

Violation Description: Hazardous Waste Generator Program - Administration/Documentation -

General

Violation Notes: Returned to compliance on 04/10/2018. Written corrective actions taken

was not provided to our office for inspection report issued on

12/21/17. Respond to that inspection report as well as this inspection

report.

Violation Division: Santa Clara County Environmental Health

Violation Program: HW
Violation Source: CERS

Site ID: 142405

Site Name: PEP BOYS MANNY MOE & JACK #873

Violation Date: 12-21-2017

Citation: HSC 6.5 25201 - California Health and Safety Code, Chapter 6.5,

Section(s) 25201

Violation Description: Failure to obtain a permit or grant of interim status after generator

has accumulated hazardous waste on-site for longer than 90 days. Returned to compliance on 04/10/2018. Based on records review waste

water, waste coolant and waste brake fluid has not been disposed every

90 days as is required. Within 30 days dispose of this waste and

provide copies of disposal receipts to our office.

Violation Division: Santa Clara County Environmental Health

Violation Program: HW

Violation Notes:

Direction Distance

Elevation Site Database(s) EPA ID Number

PEP BOYS STORE#0873 (Continued)

S103981462

EDR ID Number

Violation Source: CERS

Site ID: 142405

Site Name: PEP BOYS MANNY MOE & JACK #873

Violation Date: 03-13-2018

Citation: HSC 6.95 25508(a)(1) - California Health and Safety Code, Chapter

6.95, Section(s) 25508(a)(1)

Violation Description: Failure to complete and electronically submit hazardous material

inventory information for all reportable hazardous materials on site

at or above reportable quantities.

Violation Notes: The most current CERS submittal as of 3/7/18 is still missing the

following information; 1)New motor oil- Max qty.,= 907 gal. this must include all of the new motor oil stored in the back of the storage area as listed below; Motor Oil (from tank) =300 gal Motor Oil (6 gallon boxes) =294 gal Motor Oil 0w-20 (in boxed quarts) =121 gal Motor Oil 5w-20 & 5w-30 (in boxed quarts) = 93 gal Motor Oil 20w-50 (in boxed quarts) =39 gal Motor Oil 5w-30 (in boxed quarts) =30 gal Motor Oil "other" (in boxed quarts) =30 gal 2) Spent lead acid batteries must be reported in gallons for the electrolyte content and not in pounds. 3) Used oil Max qty., = 590 gal. 4) Drained used oil filters = Max qty., 110 gal. (2 x 55gal.,) 5) Drained used oil paper filters = 55 gal (must be reported in pounds). 6) Waste aerosol = 30 gal. 7) Waste brake fluid- 15 gal. 8) Hazardous waste stored inside the plastic totes stored in the back of the store. This is a repeat

violation from 12/21/17.

Violation Division: Santa Clara County Environmental Health

Violation Program: HMRRP Violation Source: CERS

Evaluation:

Eval General Type: Other/Unknown
Eval Date: 03-13-2018
Violations Found: Yes

Eval Type: Other, not routine, done by local agency

Eval Notes: Facility walk-through was conducted on 3/6/18 with Sammy Ortiz and a

copy of this inspection report was provided via e-mail on this date to store manager and Pep Boys Environmental Contact, Angela Banks and

Alana Persad.

Eval Division: Santa Clara County Environmental Health

Eval Program: HMRRP Eval Source: CERS

Eval General Type: Other/Unknown
Eval Date: 03-13-2018
Violations Found: Yes

Eval Type: Other, not routine, done by local agency

Eval Notes: Facility walk-through was conducted on 3/6/18 with Sammy Ortiz and a

copy of this inspection report was provided via e-mail on this date to store manager and Pep Boys Environmental Contact, Angela Banks and Alana Persad. Notes; 1) VCG440- Illegal Disposal of Universal Waste (CORRECTED)- Observed one non-empty aerosol can (Brake-cleaner) inside

the trash can at the service bay. This container was removed from service manager at the time of this inspection and was placed inside a plastic tote labeled "Universal Waste" with other aerosol cans. 2) Sammy Ortiz is the new Service Manager for this store as of the end of December 2017. 3) According to service manager there was a hazardous

waste training provided by corporate in Modesto earlier this year.

Map ID MAP FINDINGS
Direction

Distance Elevation Site

Site Database(s) EPA ID Number

PEP BOYS STORE#0873 (Continued)

S103981462

EDR ID Number

Provide copies of the training that was provided as well as a copy of the employees that were trained. 4) Based on my observations and information provided by service manager the following violations from

inspection [Truncated]

Eval Division: Santa Clara County Environmental Health

Eval Program: HW Eval Source: CERS

Eval General Type: Compliance Evaluation Inspection

Eval Date: 12-21-2017 Violations Found: Yes

Eval Type: Routine done by local agency

Eval Notes: Facility walk-through was conducted on 12/12/17, most of the paperwork

review took place on this date and the rest of the paperwork was reviewed on 12/14/17. Inspection report was issued on this date via e-mail to the store manager as well as the Corporate office. Present during this inspection were; Yoni Fajardo, Hazardous Materials Technician with the County of Santa Clara, Carlos Cid, Assistant Service Manager for Pep Boys, and Wendy Bugarin, Assistant Service Manager with Pep Boys provided the paperwork. Notes: 1) Hazardous Materials Business Plan (HMBP) training for all employees is provided electronically and is documented electronically as well. Training records were reviewed during this inspection for; Carlos Murga, Carlos

Cid, and Wendy Bugarin. HMBP training was current as of; November 2017. 2) The most current HMBP submittal was submitted via CERS as of 1/29/2017. This was reviewed during this inspection. 3) Within 30 days

provide to our office a copy of [Truncated] Santa Clara County Environmental Health

Eval Program: HMRRP Eval Source: CERS

Eval Division:

Eval General Type: Compliance Evaluation Inspection

Eval Date: 12-21-2017 Violations Found: Yes

Eval Type: Routine done by local agency

Eval Notes: Facility walk-through was conducted on 12/12/17, most of the paperwork

review took place on this date and the rest of the paperwork was reviewed on 12/14/17. Inspection report was issued on this date via e-mail to the store manager as well as the Corporate office. Present during this inspection were; Yoni Fajardo, Hazardous Materials Technician with the County of Santa Clara, Carlos Cid, Assistant Service Manager for Pep Boys, and Wendy Bugarin, Assistant Service Manager with Pep Boys provided the paperwork. Notes: 1) The most recent copy (09/05/17) of the Hazardous waste tank system assessment for th used oil, waste water and waste coolant was reviewed during this inspection and was found to be in order. The tank system assessment was signed by a Certified Professional Engineer (PE). 2) This store is a Used Oil Certified Center with the State. It collects an average of 150 gallons of used oil annually. 3) VCG020- Marking of

a hazardous waste (CORRECTED)- Observed [Truncated]

Eval Division: Santa Clara County Environmental Health

Eval Program: HW
Eval Source: CERS

Affiliation:

Affiliation Type Desc: CUPA District

Entity Name: Santa Clara County Environmental Health

Direction Distance

Elevation Site Database(s) EPA ID Number

PEP BOYS STORE#0873 (Continued)

S103981462

EDR ID Number

Entity Title: Not reported

Affiliation Address: 1555 Berger Drive, Suite 300

Affiliation City: San Jose
Affiliation State: CA
Affiliation Country: Not reported
Affiliation Zip: 95112-2716
Affiliation Phone: (408) 918-3400

Affiliation Type Desc: Parent Corporation

Entity Name: Pep Boys- Manny, Moe & Jack

Entity Title: Not reported
Affiliation Address: Not reported
Affiliation City: Not reported
Affiliation State: Not reported
Affiliation Country: Not reported
Affiliation Zip: Not reported
Affiliation Phone: Not reported

Affiliation Type Desc: Environmental Contact

Entity Name: Alana Persad Entity Title: Not reported

Affiliation Address: 3111 W Allegheny Avenue, Attn: Environmental Department

Affiliation City: Philadelphia

Affiliation State: PA

Affiliation Country: Not reported Affiliation Zip: 19132
Affiliation Phone: Not reported

Affiliation Type Desc: Identification Signer Entity Name: Identification Signer Alana Persad

Entity Title: Environmental Coordinator

Affiliation Address: Not reported
Affiliation City: Not reported
Affiliation State: Not reported
Affiliation Country: Not reported
Affiliation Zip: Not reported
Affiliation Phone: Not reported

Affiliation Type Desc: Operator

Entity Name: Pep Boys - Manny, Moe & Jack

Entity Title: Not reported
Affiliation Address: Not reported
Affiliation City: Not reported
Affiliation State: Not reported
Affiliation Country: Not reported
Affiliation Zip: Not reported
Affiliation Phone: (215) 430-9226

Affiliation Type Desc: **Document Preparer** Entity Name: Alana Persad Entity Title: Not reported Affiliation Address: Not reported Affiliation City: Not reported Affiliation State: Not reported Affiliation Country: Not reported Not reported Affiliation Zip: Affiliation Phone: Not reported

Direction Distance

EDR ID Number Elevation Site Database(s) **EPA ID Number**

PEP BOYS STORE#0873 (Continued)

S103981462

Affiliation Type Desc: Facility Mailing Address **Entity Name:** Mailing Address Entity Title: Not reported

Affiliation Address: 3111 W Allegheny Avenue, Attn: Environmental Department

Affiliation City: Philadelphia

Affiliation State:

Affiliation Country: Not reported Affiliation Zip: 19132 Affiliation Phone: Not reported

Affiliation Type Desc: Legal Owner

Entity Name: Pep Boys - Manny, Moe & Jack

Entity Title: Not reported

Affiliation Address: 3111 W Allegheny Avenue, Attn: Environmental Department

Affiliation City: Philadelphia

Affiliation State: PΑ

Affiliation Country: **United States** Affiliation Zip: 19132

Affiliation Phone: (215) 430-9095

Affiliation Type Desc: Property Owner Entity Name: Don Ichikawa Entity Title: Not reported Affiliation Address: 12889 Pierce Road

Affiliation City: Saratoga

Affiliation State: CA Affiliation Country: **United States** Affiliation Zip: 95070 Affiliation Phone: (408) 504-2934

D10 PEP BOYS STORE#0873 RCRA NonGen / NLR 1024795611 **ENE 3780 STEVENS CREEK BLVD** CAL000168364

SAN JOSE, CA 95117 < 1/8

0.038 mi.

201 ft. Site 2 of 5 in cluster D

Relative: RCRA NonGen / NLR: Lower Date form received by agency: 1996-07-12 00:00:00.0

PEP BOYS STORE#0873 Facility name: Actual: Facility address: 3780 STEVENS CREEK BLVD 133 ft. SAN JOSE, CA 95117-0000

EPA ID: CAL000168364

Mailing address: 3111 W ALLEGHENY AVE

PHILADELPHIA, PA 19132-1116

Contact: ALANA PERSAD

Contact address: PEP BOYS -MANNY, MOE & JACK 3111 WEST ALLEGHENY AVENUE

PHILADELPHIA, PA 19132

Contact country: Not reported Contact telephone: 215-430-9226

Contact email: ALANA_PERSAD@PEPBOYS.COM

EPA Region: 09

Classification: Non-Generator

Description: Handler: Non-Generators do not presently generate hazardous waste

Owner/Operator Summary:

Owner/operator name: THE PEP BOYS MANNY MOE & JACK OF CA

Direction Distance

Elevation Site Database(s) EPA ID Number

PEP BOYS STORE#0873 (Continued)

1024795611

EDR ID Number

Owner/operator address: 3111 WEST ALLEGHENY AVE ENVIRONMENTAL DEPT

PHILADELPHIA, PA 19132

Not reported Owner/operator country: Owner/operator telephone: 215-430-9226 Owner/operator email: Not reported Owner/operator fax: Not reported Owner/operator extension: Not reported Legal status: Other Owner/Operator Type: Owner Owner/Op start date: Not reported Owner/Op end date: Not reported

Owner/operator name: ALANA PERSAD

Owner/operator address: PEP BOYS -MANNY, MOE & JACK 3111 WEST ALLEGHENY AVENUE

PHILADELPHIA, PA 19132

Owner/operator country:
Owner/operator telephone:
Owner/operator email:
Owner/operator fax:
Owner/operator extension:
Legal status:
Owner/Operator Type:
Owner/Operator detay:
Owner/Operator detay:
Owner/Operator detay:
Owner/Operator detay:
Owner/Operator detay:
Owner/Operator Operator

Owner/Op end date:

Owner/Op end date:

Not reported

Not reported

Handler Activities Summary:

U.S. importer of hazardous waste: No Mixed waste (haz. and radioactive): No Recycler of hazardous waste: No Transporter of hazardous waste: Yes Treater, storer or disposer of HW: No Underground injection activity: No On-site burner exemption: No Furnace exemption: No Used oil fuel burner: No Used oil processor: No User oil refiner: No Used oil fuel marketer to burner: No Used oil Specification marketer: No Used oil transfer facility: No Used oil transporter: No

Violation Status: No violations found

E11 RONS EXXON EDR Hist Auto 1020613902
NNE 3895 STEVENS CREEK N/A

NNE 3895 STEVENS CREEK < 1/8 SANTA CLARA, CA 95050

0.038 mi.

203 ft. Site 1 of 8 in cluster E

Relative: Lower

133 ft.

EDR Hist Auto

Actual: Year: Name: Type:

1976RONS EXXONGasoline Service Stations1977STEVENS CREEK EXXONGasoline Service Stations1978STEVENS CREEK EXXONGasoline Service Stations1979STEVENS CREEK EXXONGasoline Service Stations1980STEVENS CREEK EXXONGasoline Service Stations

Direction Distance

EDR ID Number Elevation Site Database(s) **EPA ID Number**

RONS EXXON (Continued) 1020613902

1982 STEVENS CREEK EXXON **Gasoline Service Stations** 1983 STEVENS CREEK EXXON **Gasoline Service Stations** 1985 STEVENS CREEK EXXON **Gasoline Service Stations** 1986 STEVENS CREEK EXXON **Gasoline Service Stations** 1987 STEVENS CREEK EXXON **Gasoline Service Stations** 1988 STEVENS CREEK EXXON **Gasoline Service Stations**

E12 **EXXON #7-3521** LUST S103881209

NNE 3895 STEVENS CREEK BLVD **HIST LUST** N/A SANTA CLARA, CA 95050 **HIST CORTESE** < 1/8

0.038 mi.

203 ft. Site 2 of 8 in cluster E

Relative: LUST REG 2: Lower Region:

Facility Id: Not reported Actual: Facility Status: Case Closed 133 ft. Case Number: 07S1W16H01f

How Discovered: Not reported Not reported Leak Cause: Leak Source: Not reported Date Leak Confirmed: Not reported Oversight Program: LUST

Prelim. Site Assesment Wokplan Submitted: Not reported Preliminary Site Assesment Began: Not reported Pollution Characterization Began: Not reported Pollution Remediation Plan Submitted: Not reported Date Remediation Action Underway: Not reported Date Post Remedial Action Monitoring Began: Not reported

Region: Facility Id: 43-0530 Facility Status: Case Closed 43-0530 Case Number: How Discovered: Tank Closure Leak Cause: Structure Failure Leak Source: Tank

Date Leak Confirmed: Not reported Oversight Program: LUST Prelim. Site Assesment Wokplan Submitted: Not reported Preliminary Site Assesment Began:

Not reported Pollution Characterization Began: Not reported Pollution Remediation Plan Submitted: Not reported Date Remediation Action Underway: Not reported Date Post Remedial Action Monitoring Began: Not reported

LUST SANTA CLARA:

EXXON #7-3521 Name:

Address: 3895 STEVENS CREEK BLVD

City,State,Zip: SANTA CLARA, CA Region: SANTA CLARA 07S1W16H01F SCVWD ID: Date Closed: 07/15/1994 EDR Link ID: 07S1W16H01F

LUST:

Name: EXXON #7-3521 **CERS**

Direction Distance

EDR ID Number Elevation Site Database(s) **EPA ID Number**

EXXON #7-3521 (Continued) S103881209

Address: 3895 STEVENS CREEK BLVD SANTA CLARA, CA 95050 City,State,Zip: Lead Agency: SANTA CLARA COUNTY LOP

Case Type: **LUST Cleanup Site**

Geo Track: http://geotracker.waterboards.ca.gov/profile_report.asp?global_id=T0608525076

Global Id: T0608525076 37.323543 Latitude: -121.968959 Longitude:

Status: Completed - Case Closed

Status Date: 07/15/1994 Case Worker: UST RB Case Number: Not reported

SANTA CLARA COUNTY LOP Local Agency:

File Location: All Files are on GeoTracker or in the Local Agency Database

Local Case Number: Not reported Potential Media Affect: Soil Potential Contaminants of Concern: Not reported Site History: Not reported

LUST:

T0608525076 Global Id:

Regional Board Caseworker Contact Type: Regional Water Board Contact Name:

SAN FRANCISCO BAY RWQCB (REGION 2) Organization Name:

Address: 1515 CLAY ST SUITE 1400

OAKLAND City: Email: Not reported Phone Number: Not reported

Global Id: T0608525076

Local Agency Caseworker Contact Type: Contact Name: **UST CASE WORKER**

Organization Name: SANTA CLARA COUNTY LOP Address: 1555 Berger Drive, Suite 300

City: SAN JOSE Email: Not reported 4089183400 Phone Number:

LUST:

T0608525076 Global Id: RESPONSE Action Type: Date: 12/14/1994

Action: Other Report / Document

Global Id: T0608525076 **ENFORCEMENT** Action Type: Date: 07/15/1994

Action: Closure/No Further Action Letter

Global Id: T0608525076 Action Type: Other 01/01/1990 Date: Action: Leak Reported

LUST:

Global Id: T0608525076

Status: Open - Case Begin Date

Direction Distance

Elevation Site Database(s) EPA ID Number

EXXON #7-3521 (Continued) \$103881209

Status Date: 01/01/1990

Global Id: T0608525076

Status: Completed - Case Closed

Status Date: 07/15/1994

Name: EXXON

Address: 3895 STEVENS CREEK BLVD City, State, Zip: SANTA CLARA, CA 95051

Lead Agency: SAN FRANCISCO BAY RWQCB (REGION 2)

Case Type: LUST Cleanup Site

Geo Track: http://geotracker.waterboards.ca.gov/profile_report.asp?global_id=T0608500572

 Global Id:
 T0608500572

 Latitude:
 37.3232

 Longitude:
 -121.968812

Status: Completed - Case Closed

 Status Date:
 07/15/1994

 Case Worker:
 UUU

 RB Case Number:
 43-0530

Local Agency: SANTA CLARA COUNTY LOP

File Location: Not reported Local Case Number: Not reported

Potential Media Affect: Soil

Potential Contaminants of Concern: Waste Oil / Motor / Hydraulic / Lubricating

Site History: Not reported

LUST:

Global Id: T0608500572

Contact Type: Regional Board Caseworker
Contact Name: Regional Water Board

Organization Name: SAN FRANCISCO BAY RWQCB (REGION 2)

Address: 1515 CLAY ST SUITE 1400

City: OAKLAND
Email: Not reported
Phone Number: Not reported

Global Id: T0608500572

Contact Type: Local Agency Caseworker
Contact Name: UST CASE WORKER
Organization Name: SANTA CLARA COUNTY LOP
Address: 1555 Berger Drive, Suite 300

City: SAN JOSE
Email: Not reported
Phone Number: 4089183400

LUST:

 Global Id:
 T0608500572

 Action Type:
 Other

 Date:
 05/04/1988

 Action:
 Leak Stopped

 Global Id:
 T0608500572

 Action Type:
 Other

 Date:
 05/04/1988

 Action:
 Leak Reported

EDR ID Number

Direction Distance

EDR ID Number Elevation Site Database(s) **EPA ID Number**

EXXON #7-3521 (Continued) S103881209

Global Id: T0608500572 Action Type: Other 05/04/1988 Date: Action: Leak Discovery

LUST:

Global Id: T0608500572

Status: Open - Case Begin Date

Status Date: 05/04/1988

T0608500572 Global Id:

Completed - Case Closed Status:

07/15/1994 Status Date:

HIST LUST SANTA CLARA:

Exxon #7-3521 Name:

Address: 3895 Stevens Creek Blvd

City: Santa Clara Region: SANTA CLARA Region Code: 2 SCVWD ID: 07S1W16H01 Oversite Agency: SCVWD

1991-02-04 00:00:00 Date Listed: Closed Date: 1994-07-15 00:00:00

HIST CORTESE:

edr_fname: **EXXON**

edr_fadd1: 3895 STEVENS CREEK City,State,Zip: SANTA CLARA, CA

Region: **CORTESE** Facility County Code: 43 Reg By: **LTNKA** 43-0530 Reg Id:

CERS:

EXXON #7-3521 Name:

Address: 3895 STEVENS CREEK BLVD City,State,Zip: SANTA CLARA, CA 95050

Site ID: 188250 CERS ID: T0608525076

CERS Description: Leaking Underground Storage Tank Cleanup Site

Affiliation:

Affiliation Type Desc: Regional Board Caseworker

Regional Water Board - SAN FRANCISCO BAY RWQCB (REGION 2) Entity Name:

Entity Title: Not reported

Affiliation Address: 1515 CLAY ST SUITE 1400

Affiliation City: OAKLAND Affiliation State: CA

Affiliation Country: Not reported Affiliation Zip: Not reported Affiliation Phone: Not reported

Affiliation Type Desc: Local Agency Caseworker

UST CASE WORKER - SANTA CLARA COUNTY LOP **Entity Name:**

Direction Distance

EDR ID Number Elevation Site Database(s) **EPA ID Number**

EXXON #7-3521 (Continued) S103881209

Entity Title: Not reported

Affiliation Address: 1555 Berger Drive, Suite 300

Affiliation City: SAN JOSE Affiliation State: CA Affiliation Country: Not reported Not reported Affiliation Zip: 4089183400 Affiliation Phone:

Name: **EXXON**

Address: 3895 STEVENS CREEK BLVD City,State,Zip: SANTA CLARA, CA 95051

Site ID: 238162 CERS ID: T0608500572

CERS Description: Leaking Underground Storage Tank Cleanup Site

Affiliation:

Affiliation Type Desc: Local Agency Caseworker

Entity Name: UST CASE WORKER - SANTA CLARA COUNTY LOP

Entity Title: Not reported

Affiliation Address: 1555 Berger Drive, Suite 300

Affiliation City: SAN JOSE Affiliation State: CA

Affiliation Country: Not reported Affiliation Zip: Not reported 4089183400 Affiliation Phone:

Regional Board Caseworker Affiliation Type Desc:

Entity Name: Regional Water Board - SAN FRANCISCO BAY RWQCB (REGION 2)

Entity Title: Not reported

1515 CLAY ST SUITE 1400 Affiliation Address:

Affiliation City: OAKLAND Affiliation State: CA

Affiliation Country: Not reported Affiliation Zip: Not reported Affiliation Phone: Not reported

EXXON SERVICE STATION NO 7-3521 RCRA-SQG 1000337886 E13 NNE 3895 STEVENS CREEK RD/SARATOGA HIST UST CAD981411762

< 1/8 SANTA CLARA, CA 95050 0.038 mi.

203 ft. Site 3 of 8 in cluster E

Relative: RCRA-SQG:

Lower Date form received by agency: 1986-05-13 00:00:00.0

Facility name: **EXXON SERVICE STATION NO 7-3521** Actual: 133 ft. Facility address: 3895 STEVENS CREEK RD/SARATOGA

SANTA CLARA, CA 95050

EPA ID: CAD981411762 Mailing address: 1700 NORTH BROADWAY STE 400

WALNUT CREEK, CA 94596

ENVIRONMENTAL MANAGER Contact:

Contact address: 3895 STEVENS CREEK RD/SARATOGA

SANTA CLARA, CA 95050

Contact country: US

415-937-2991 Contact telephone: Contact email: Not reported

FINDS

ECHO

Direction Distance Elevation

Site Database(s) **EPA ID Number**

EXXON SERVICE STATION NO 7-3521 (Continued)

1000337886

EDR ID Number

EPA Region: 09

Classification: Small Small Quantity Generator

Description: Handler: generates more than 100 and less than 1000 kg of hazardous

waste during any calendar month and accumulates less than 6000 kg of hazardous waste at any time; or generates 100 kg or less of hazardous waste during any calendar month, and accumulates more than 1000 kg of

hazardous waste at any time

Owner/Operator Summary:

EXXON COMPANY USA Owner/operator name:

Owner/operator address: **NOT REQUIRED**

NOT REQUIRED, ME 99999

Owner/operator country: Not reported Owner/operator telephone: 415-555-1212 Owner/operator email: Not reported Owner/operator fax: Not reported Owner/operator extension: Not reported Legal status: Private Owner/Operator Type: Owner Owner/Op start date: Not reported Owner/Op end date: Not reported

Owner/operator name: NOT REQUIRED **NOT REQUIRED** Owner/operator address:

NOT REQUIRED, ME 99999

Owner/operator country: Not reported Owner/operator telephone: 415-555-1212 Owner/operator email: Not reported Owner/operator fax: Not reported Not reported Owner/operator extension: Legal status: Private Owner/Operator Type: Operator Owner/Op start date: Not reported

Owner/Op end date: Not reported

Handler Activities Summary:

U.S. importer of hazardous waste: No Mixed waste (haz. and radioactive): No Recycler of hazardous waste: No Transporter of hazardous waste: Nο Treater, storer or disposer of HW: No Underground injection activity: No On-site burner exemption: No Furnace exemption: No Used oil fuel burner: No Used oil processor: No User oil refiner: No Used oil fuel marketer to burner: No Used oil Specification marketer: No Used oil transfer facility: No Used oil transporter: No

Violation Status: No violations found

HIST UST:

Name: **EXXON SERVICE STATION** Address: 3895 STEVENS CREEK BLVD

Direction Distance

Elevation Site Database(s) EPA ID Number

EXXON SERVICE STATION NO 7-3521 (Continued)

1000337886

EDR ID Number

City,State,Zip: SANTA CLARA, CA 95050

File Number: Not reported URL: Not reported Region: STATE 00000023972 Facility ID: Facility Type: Other Other Type: Not reported P. MAWACOS Contact Name: Telephone: 4082416696

Owner Name: EXXON COMPANY U.S.A.
Owner Address: 16945 NORTHCHASE BLVD.
Owner City, St, Zip: HOUSTON, TX 77210

Total Tanks: 0004

Tank Num: 001
Container Num: 1
Year Installed: 1967
Tank Capacity: 00010000
Tank Used for: PRODUCT
Type of Fuel: UNLEADED
Container Construction Thickness: Not reported
Leak Detection: Stock Inventor

Tank Num: 002 Container Num: 2 Year Installed: 1967 Tank Capacity: 0008000 Tank Used for: **PRODUCT REGULAR** Type of Fuel: Container Construction Thickness: Not reported Leak Detection: Stock Inventor

Tank Num: 003 Container Num: 3 1967 Year Installed: Tank Capacity: 00006000 Tank Used for: **PRODUCT** Type of Fuel: **PREMIUM** Container Construction Thickness: Not reported Leak Detection: Stock Inventor

Tank Num: 004 Container Num: 4 Year Installed: 1967 Tank Capacity: 00001000 Tank Used for: **PRODUCT** Type of Fuel: WASTE OIL Container Construction Thickness: Not reported Leak Detection: Stock Inventor

FINDS:

Registry ID: 110002697868

Environmental Interest/Information System

RCRAInfo is a national information system that supports the Resource Conservation and Recovery Act (RCRA) program through the tracking of

Direction Distance

Elevation Site Database(s) EPA ID Number

EXXON SERVICE STATION NO 7-3521 (Continued)

1000337886

EDR ID Number

events and activities related to facilities that generate, transport, and treat, store, or dispose of hazardous waste. RCRAInfo allows RCRA program staff to track the notification, permit, compliance, and corrective action activities required under RCRA.

<u>Click this hyperlink</u> while viewing on your computer to access additional FINDS: detail in the EDR Site Report.

ECHO:

Envid: 1000337886 Registry ID: 110002697868

DFR URL: http://echo.epa.gov/detailed-facility-report?fid=110002697868

E14 STEVENS CREEK EXXON HIST UST U001601890
NNE 3895 STEVENS CREEK BLVD N/A

< 1/8 SANTA CLARA, CA 95051

0.038 mi.

203 ft. Site 4 of 8 in cluster E

Relative: HIST UST:

 Lower
 Name:
 STEVENS CREEK EXXON

 Actual:
 Address:
 3895 STEVENS CREEK BLVD

 133 ft.
 City,State,Zip:
 SANTA CLARA, CA 95051

File Number: 00020940

URL: http://geotracker.waterboards.ca.gov/ustpdfs/pdf/00020940.pdf

Region: STATE
Facility ID: 00000059394
Facility Type: Gas Station
Other Type: Not reported
Contact Name: PH. G. MAMACOS
Telephone: 4082416696

Owner Name: STEVENS CREEK EXXON
Owner Address: 3895 STEVENS CREEK BLVD.
Owner City,St,Zip: SANTA CLARA, CA 95051

Total Tanks: 0004

Tank Num: 001 Container Num: 1

Year Installed:
Tank Capacity:
00006000
Tank Used for:
Type of Fuel:
Container Construction Thickness:
Leak Detection:
Not reported
Not reported

Tank Num: 002 Container Num: 2

Year Installed:
Tank Capacity:
O0010000
Tank Used for:
Type of Fuel:
Container Construction Thickness:
Leak Detection:
Not reported
Not reported

Tank Num: 003 Container Num: 3

Direction Distance

Distance Elevation Site EDR ID Number

Database(s) EPA ID Number

STEVENS CREEK EXXON (Continued)

U001601890

U001601857

N/A

HIST UST

Year Installed:

Tank Capacity:

00008000

Tank Used for:

Type of Fuel:

Container Construction Thickness:

Leak Detection:

Not reported

Not reported

Tank Num: 004 Container Num: 4

Year Installed:

Tank Capacity:

O0001000

Tank Used for:

Type of Fuel:

Container Construction Thickness:

Leak Detection:

Not reported

Not reported

Click here for Geo Tracker PDF:

F15 CAMINO CAMPER OF SAN JOSE SWEEPS UST

F15 CAMINO CAMPER OF SAN JOSE NW 3939 STEVENS CREEK BLVD < 1/8 SANTA CLARA, CA 95051

0.051 mi.

270 ft. Site 1 of 4 in cluster F

Relative: SWEEPS UST: Lower Name:

 Lower
 Name:
 CAMINO CAMPER

 Actual:
 Address:
 3939 STEVENS CREEK BLVD

134 ft. City: SANTA CLARA Status: Not reported

Comp Number: 91108
Number: Not reported
Board Of Equalization: 44-026348
Referral Date: Not reported
Action Date: Not reported
Created Date: Not reported
Owner Tank Id: Not reported

SWRCB Tank ld: 43-010-091108-000001

Tank Status: Not reported
Capacity: 1104
Active Date: Not reported
Tank Use: M.V. FUEL
STG: PRODUCT
Content: REG UNLEADED

Number Of Tanks: 1

HIST UST:

Name: CAMINO CAMPER OF SAN JOSE Address: 3939 STEVENS CREEK BLVD City, State, Zip: SANTA CLARA, CA 95051

File Number: Not reported URL: Not reported Region: STATE Facility ID: 0000002723 Facility Type: Other

Other Type: RECREATIONAL VEHICLE

Contact Name: MARK ROBERTS Telephone: 4089852575

Direction Distance

EDR ID Number Elevation Site Database(s) **EPA ID Number**

CAMINO CAMPER OF SAN JOSE (Continued)

U001601857

Owner Name: THOMAS BONA SERA 900 S WINCHESTER #4 Owner Address: Owner City,St,Zip: SAN JOSE, CA 95128

Total Tanks: 0002

001 Tank Num: Container Num: 1 Year Installed: 1963 Tank Capacity: 00000550 Tank Used for: **PRODUCT UNLEADED** Type of Fuel: Container Construction Thickness: Not reported Leak Detection: Stock Inventor

Tank Num: 002 Container Num: 2 Year Installed: 1963 Tank Capacity: 00000550 Tank Used for: WASTE Type of Fuel: WASTE OIL Container Construction Thickness: Not reported Leak Detection: Visual

HIST UST \$118408370 **CAMINO CAMPER OF SAN JOSE** N/A

NW 3939 STEVENS CRK BLVD < 1/8 SANTA CLARA, CA 95051

0.051 mi.

F16

Site 2 of 4 in cluster F 270 ft.

HIST UST: Relative: Lower Name: CAMINO CAMPER OF SAN JOSE Address: 3939 STEVENS CRK BLVD Actual: City, State, Zip: SANTA CLARA, CA 95051 134 ft.

000209B1 File Number:

URL: http://geotracker.waterboards.ca.gov/ustpdfs/pdf/000209B1.pdf

Region: Not reported Facility ID: Not reported Not reported Facility Type: Not reported Other Type: Not reported Contact Name: Telephone: Not reported Owner Name: Not reported Owner Address: Not reported Owner City, St, Zip: Not reported Total Tanks: Not reported

Tank Num: Not reported Container Num: Not reported Year Installed: Not reported Not reported Tank Capacity: Tank Used for: Not reported Not reported Type of Fuel: **Container Construction Thickness:** Not reported Leak Detection: Not reported

Click here for Geo Tracker PDF:

Direction Distance

EDR ID Number Elevation Site **EPA ID Number** Database(s)

F17 **CAMINO CAMP/S/J INC EDR Hist Auto** 1020273514 NW N/A

3939 STEVENS CK BD SANTA CLARA, CA 95050

< 1/8 0.051 mi.

270 ft. Site 3 of 4 in cluster F Relative: **EDR Hist Auto**

Lower

Year: Name: Type:

Actual: 1982 CAMINO CAMP/S/J INC Gasoline Service Stations 134 ft.

CAMINO CAMP/S/J INC Gasoline Service Stations 1983 1985 CAMINO CAMPER OF SAN JOSE INC **Gasoline Service Stations** 1986 CAMINO CAMPER OF SAN JOSE INC **Gasoline Service Stations** Recreational Vehicle Dealers 1987 CAMINO CAMPER OF SAN JOSE INC 2008 AUTO FIRST FINANCIAL CORP General Automotive Repair Shops 2009 AUTO FIRST FINANCIAL CORP General Automotive Repair Shops 2010 AUTO FIRST FINANCIAL CORP General Automotive Repair Shops

F18 **CAMINO CAMPER** CA FID UST \$101625278 NW 3939 STEVENS CREEK BLVD BLVD N/A

< 1/8 SANTA CLARA, CA 95051

0.051 mi.

270 ft. Site 4 of 4 in cluster F

CA FID UST: Relative:

Lower Facility ID: 43012269 Regulated By: UTNKA Actual: Regulated ID: Not reported 134 ft.

Cortese Code: Not reported SIC Code: Not reported Facility Phone: 4089852575 Not reported Mail To:

Mailing Address: 3939 STEVENS CREEK BLVD BLVD

Mailing Address 2: Not reported

Mailing City, St, Zip: SANTA CLARA 95051

Contact: Not reported Contact Phone: Not reported **DUNs Number:** Not reported NPDES Number: Not reported Not reported EPA ID: Not reported Comments: Status: Active

E19 **ALASIA INC EDR Hist Cleaner** 1019922547

NNE **3787 STEVENS CREEK BLVD** < 1/8 SANTA CLARA, CA 95051

EDR Hist Cleaner

0.053 mi.

Site 5 of 8 in cluster E 278 ft.

Relative: Lower

Year: Name:

Actual: 1995 **DRYCLEAN 4U** Drycleaning Plants, Except Rugs 133 ft.

1996 DRYCLEAN 4U Drycleaning Plants, Except Rugs **DRYCLEAN 4U** Drycleaning Plants, Except Rugs 1997 1998 **DRYCLEAN 4U** Drycleaning Plants, Except Rugs 1999 ALASIA INC Drycleaning Plants, Except Rugs, NEC 2000 ALASIA INC Drycleaning Plants, Except Rugs, NEC N/A

Direction Distance

EDR ID Number Elevation Site Database(s) **EPA ID Number**

ALASIA INC (Continued) 1019922547

2001 ALASIA INC Drycleaning Plants, Except Rugs, NEC 2002 Drycleaning Plants, Except Rugs, NEC ALASIA INC 2003 ALASIA INC Drycleaning Plants, Except Rugs, NEC 2004 ALASIA INC Drycleaning Plants, Except Rugs, NEC 2005 **ALASIA INC** Drycleaning Plants, Except Rugs, NEC Drycleaning Plants, Except Rugs, NEC 2006 **ALASIA INC** Drycleaning Plants, Except Rugs, NEC 2007 ALASIA INC Drycleaning Plants, Except Rugs, NEC 2008 ALASIA INC 2009 ALASIA INC Drycleaning Plants, Except Rugs, NEC 2010 ALASIA INC Drycleaning Plants, Except Rugs, NEC Drycleaning Plants, Except Rugs, NEC 2011 ALASIA INC ALASIA INC Drycleaning Plants, Except Rugs, NEC 2012 Drycleaning Plants, Except Rugs, NEC 2013 ALASIA INC 2014 ALASIA INC Drycleaning Plants, Except Rugs, NEC

E20 **DRY CLEAN 4U DRYCLEANERS** S124451336

NNE 3787 STEVENS CREEK BLVD 101 N/A SANTA CLARA, CA 95051 < 1/8

0.053 mi.

278 ft. Site 6 of 8 in cluster E

Relative: DRYCLEANERS: Lower DRY CLEAN 4U Name:

3787 STEVENS CREEK BLVD 101 Address: Actual: City,State,Zip: SANTA CLARA, CA 950510000

133 ft. CAL000444511 EPA Id:

NAICS Code: 812320

NAICS Description: Drycleaning and Laundry Services (except Coin-Operated)

SIC Code: 7211

SIC Description: Power Laundries, Family and Commercial

Create Date: 03/19/2019 Facility Active: Yes

Inactive Date: Not reported Facility Addr2: Not reported

Owner Name: FISHAYE GEBREHIWET

Owner Address: 3787 STEVENS CREEK BLVD # 101

Owner Address 2: Not reported 4089855270 Owner Telephone:

Contact Name: FISHAYE GEBREHIWET

Contact Address: 3787 STEVENS CREEK BLVD # 101

Contact Address 2: Not reported Contact Telephone: 4089855270 Mailing Name: Not reported

Mailing Address 1: 3787 STEVENS CREEK BLVD # 101

Mailing Address 2: Not reported Mailing City: SANTA CLARA

Mailing State: CA Mailing Zip: 950517336 000000000 Owner Fax:

Region Code:

Direction Distance

Elevation Site Database(s) EPA ID Number

E21 DRY CLEAN U S A RCRA-SQG 1000596257

NNE 3787 STEVENS CREEK BLVD 101 CAD983602210

NNE 3787 STEVENS CREEK BLVD 101 < 1/8 SANTA CLARA, CA 95051

0.053 mi.

278 ft. Site 7 of 8 in cluster E

Relative: RCRA-SQG:

Lower Date form received by agency: 1995-04-20 00:00:00.0

Actual: DRY CLEAN U S A

133 ft. Facility address: 3787 STEVENS CREEK BLVD 101

SANTA CLARA, CA 95051

EPA ID: CAD983602210 Contact: HARRIS CHARITON

Contact address: 3787 STEVENS CREEK BLVD 101

SANTA CLARA, CA 95051

Contact country: US

Contact telephone: 408-985-5270 Contact email: Not reported

EPA Region: 09

Classification: Small Small Quantity Generator

Description: Handler: generates more than 100 and less than 1000 kg of hazardous

waste during any calendar month and accumulates less than 6000 kg of hazardous waste at any time; or generates 100 kg or less of hazardous waste during any calendar month, and accumulates more than 1000 kg of

hazardous waste at any time

Handler Activities Summary:

U.S. importer of hazardous waste: No Mixed waste (haz. and radioactive): No Recycler of hazardous waste: No Transporter of hazardous waste: No Treater, storer or disposer of HW: No Underground injection activity: Nο On-site burner exemption: No Furnace exemption: No Used oil fuel burner: No Used oil processor: No User oil refiner: No Used oil fuel marketer to burner: No Used oil Specification marketer: No Used oil transfer facility: No Used oil transporter: No

Violation Status: No violations found

E22 FOTOMASTER RCRA-SQG 1000686040
NNE 3787 STEVENS CREEK BLVD 103 FINDS CAD983630559

NNE 3787 STEVENS CREEK BLVD 103 FINDS CAI
< 1/8 SANTA CLARA, CA 95051 ECHO

< 1/6 SANTA CLARA, CA 95051 ECHO
0.053 mi. HAZNET

278 ft. Site 8 of 8 in cluster E

Relative: RCRA-SQG:

Lower Date form received by agency: 1992-03-23 00:00:00.0

Actual: Facility name: FOTOMASTER

133 ft. Facility address: 3787 STEVENS CREEK BLVD 103

SANTA CLARA, CA 95051

EPA ID: CAD983630559

Mailing address: STEVENS CREEK BLVD 103

SANTA CLARA, CA 95051

Contact: HAO LI LIN

EDR ID Number

Direction Distance Elevation

ion Site Database(s) EPA ID Number

FOTOMASTER (Continued) 1000686040

Contact address: 3787 STEVENS CREEK BLVD 103

SANTA CLARA, CA 95051

Contact country: US

Contact telephone: 408-985-6898 Contact email: Not reported

EPA Region: 09

Classification: Small Small Quantity Generator

Description: Handler: generates more than 100 and less than 1000 kg of hazardous

waste during any calendar month and accumulates less than 6000 kg of hazardous waste at any time; or generates 100 kg or less of hazardous waste during any calendar month, and accumulates more than 1000 kg of

hazardous waste at any time

Owner/Operator Summary:

Owner/operator name: HAO LI L LIN JEFF C LIN

Owner/operator address: 3787 STEVENS CREEK BLVD 103

SANTA CLARA, CA 95051

Owner/operator country: Not reported Owner/operator telephone: 408-985-6898 Owner/operator email: Not reported Owner/operator fax: Not reported Owner/operator extension: Not reported Legal status: Private Owner/Operator Type: Owner Owner/Op start date: Not reported Owner/Op end date: Not reported

Handler Activities Summary:

U.S. importer of hazardous waste: No Mixed waste (haz. and radioactive): No Recycler of hazardous waste: No Transporter of hazardous waste: No Treater, storer or disposer of HW: No Underground injection activity: No On-site burner exemption: No Furnace exemption: No Used oil fuel burner: No Used oil processor: No User oil refiner: No Used oil fuel marketer to burner: Nο Used oil Specification marketer: No Used oil transfer facility: No Used oil transporter: Nο

Violation Status: No violations found

FINDS:

Registry ID: 110002873739

Environmental Interest/Information System

RCRAInfo is a national information system that supports the Resource Conservation and Recovery Act (RCRA) program through the tracking of events and activities related to facilities that generate, transport, and treat, store, or dispose of hazardous waste. RCRAInfo allows RCRA program staff to track the notification, permit, compliance, and corrective action activities required under RCRA.

EDR ID Number

Direction Distance

EDR ID Number Elevation Site Database(s) **EPA ID Number**

FOTOMASTER (Continued)

1000686040

Click this hyperlink while viewing on your computer to access additional FINDS: detail in the EDR Site Report.

ECHO:

1000686040 Envid: Registry ID: 110002873739

DFR URL: http://echo.epa.gov/detailed-facility-report?fid=110002873739

HAZNET:

FOTOMASTER Name:

3787 STEVENS CREEK BLVD 103 Address: City,State,Zip: SANTA CLARA, CA 950510000

Year: 1994

GEPAID: CAD983630559

Contact: UNDELIVERABLE 1996 FEES FORM

Telephone:

Mailing Name: Not reported

3787 STEVENS CREEK BLVD 103 Mailing Address: Mailing City, St, Zip: SANTA CLARA, CA 950510000

Gen County: Santa Clara TSD EPA ID: CAD003963592 TSD County: Santa Clara Tons: 1.1259

CA Waste Code: 541-Photochemicals/photoprocessing waste

Method: R01-Recycler Facility County: Santa Clara

FOTOMASTER Name:

3787 STEVENS CREEK BLVD 103 Address: City,State,Zip: SANTA CLARA, CA 950510000

Year:

GEPAID: CAD983630559

UNDELIVERABLE 1996 FEES FORM Contact:

Telephone:

Mailing Name: Not reported

Mailing Address: 3787 STEVENS CREEK BLVD 103 Mailing City, St, Zip: SANTA CLARA, CA 950510000

Gen County: Santa Clara TSD EPA ID: CAD003963592 TSD County: Santa Clara Tons: 0.3336

CA Waste Code: 541-Photochemicals/photoprocessing waste

Method:

Facility County: Santa Clara

Name: **FOTOMASTER**

Address: 3787 STEVENS CREEK BLVD 103 SANTA CLARA, CA 950510000 City,State,Zip:

Year: 1993

GEPAID: CAD983630559

UNDELIVERABLE 1996 FEES FORM Contact:

Telephone:

Mailing Name: Not reported

Mailing Address: 3787 STEVENS CREEK BLVD 103 Mailing City, St, Zip: SANTA CLARA, CA 950510000

Direction Distance

EDR ID Number Elevation Site Database(s) **EPA ID Number**

FOTOMASTER (Continued)

1000686040

Gen County: Santa Clara CAD003963592 TSD EPA ID: TSD County: Santa Clara 0.8004 Tons:

CA Waste Code: 541-Photochemicals/photoprocessing waste

Method: R01-Recycler Facility County: Santa Clara

FOTOMASTER Name:

Address: 3787 STEVENS CREEK BLVD 103 City,State,Zip: SANTA CLARA, CA 950510000

Year: 1993

GEPAID: CAD983630559

Contact: UNDELIVERABLE 1996 FEES FORM

Telephone:

Mailing Name: Not reported

Mailing Address: 3787 STEVENS CREEK BLVD 103 SANTA CLARA, CA 950510000 Mailing City, St, Zip:

Gen County: Santa Clara CAD003963592 TSD EPA ID: TSD County: Santa Clara Tons: 0.2502

CA Waste Code: 171-Metal sludge (Alkaline solution (pH >= 12.5) with metals)

Method:

Facility County: Santa Clara

Name: **FOTOMASTER**

Address: 3787 STEVENS CREEK BLVD 103 City, State, Zip: SANTA CLARA, CA 950510000

Year: 1992

GEPAID: CAD983630559

Contact: UNDELIVERABLE 1996 FEES FORM

Telephone:

Mailing Name: Not reported

Mailing Address: 3787 STEVENS CREEK BLVD 103 Mailing City, St, Zip: SANTA CLARA, CA 950510000

Gen County: Santa Clara TSD EPA ID: CAD070148432

TSD County: Tons: 0.1251

CA Waste Code: 541-Photochemicals/photoprocessing waste

T03-Treatment, Incineration Method:

Facility County: Santa Clara

> Click this hyperlink while viewing on your computer to access 1 additional CA_HAZNET: record(s) in the EDR Site Report.

G23 **GRAND CENTRAL SAUNA & HOT**

SW 376 SARATOGA AV 1 < 1/8 **SAN JOSE, CA 95129**

0.057 mi.

303 ft. Site 1 of 29 in cluster G Relative: SAN JOSE HAZMAT:

Higher Name: **GRAND CENTRAL SAUNA & HOT**

Address: 376 SARATOGA AV 1 Actual: City,State,Zip: SAN JOSE, CA 95129 140 ft.

Region: SAN JOSE S102416588

N/A

HAZMAT

Direction Distance

EDR ID Number Elevation Site Database(s) **EPA ID Number**

GRAND CENTRAL SAUNA & HOT (Continued) S102416588

File Num: 402700

Auto Wrecking/Misc Simple Facility Class:

B24 BAY MART DRY CLEANING 1009131784 **EDR Hist Cleaner** SSW N/A

400 S SARATOGA AV

< 1/8 SAN JOSE, CA

0.059 mi.

313 ft. Site 2 of 3 in cluster B Relative: **EDR Hist Cleaner**

Higher

Name: Year: Type: Actual:

CLEANERS AND DYERS 139 ft. 1966 **BAY MART DRY CLEANING** ALEC DRY CLEANING & SHOE REPAIR **CLEANERS AND DYERS** 1970

1009002040 **B25 BAY MART SERVICE STATION EDR Hist Auto** N/A

SSW **400 S SARATOGA AV**

EDR Hist Auto

SAN JOSE, CA < 1/8

0.059 mi.

313 ft. Site 3 of 3 in cluster B

Relative:

Higher Year: Name: Type:

Actual: 1966 **BAY MART SERVICE STATION GASOLINE STATIONS** 139 ft.

1970 ALEC SERVICE STATION **GASOLINE STATIONS** 1973 CANADIAN AMERICAN OIL CO * Gasoline Service Stations CANADIAN AMERICAN OIL CO * Gasoline Service Stations 1974 1975 CANADIAN AMERICAN OIL CO * Gasoline Service Stations 1976 CANADIAN AMERICAN OIL CO * Gasoline Service Stations 1977 CANADIAN AMERICAN OIL CO * **Gasoline Service Stations**

C26 **SAN JOSE BRITISH MOTORS** RCRA-SQG 1000121090 **CERS HAZ WASTE** CAD049233430 West **4040 STEVENS CREEK BLVD**

SAN JOSE, CA 95129 < 1/8 0.064 mi.

338 ft. Site 5 of 6 in cluster C

Relative: Higher

Actual: 138 ft.

RCRA-SQG:

EPA ID:

Date form received by agency: 1996-09-01 00:00:00.0

SAN JOSE BRITISH MOTORS Facility name: Facility address: 4040 STEVENS CREEK BLVD

SAN JOSE, CA 95129 CAD049233430

Contact: Not reported Contact address: Not reported Not reported

Contact country: US

Contact telephone: Not reported Contact email: Not reported

EPA Region: 09 **CERS TANKS**

CUPA Listings

FINDS

ECHO

HAZNET

HAZMAT

CERS

MAP FINDINGS Map ID Direction

Distance Elevation

EDR ID Number Site Database(s) **EPA ID Number**

SAN JOSE BRITISH MOTORS (Continued)

1000121090

Classification: Small Small Quantity Generator

Description: Handler: generates more than 100 and less than 1000 kg of hazardous

waste during any calendar month and accumulates less than 6000 kg of hazardous waste at any time; or generates 100 kg or less of hazardous waste during any calendar month, and accumulates more than 1000 kg of

hazardous waste at any time

Owner/Operator Summary:

Owner/operator name: **BOBBY ROBINSON** Owner/operator address: NOT REQUIRED

NOT REQUIRED, ME 99999

Owner/operator country: Not reported Owner/operator telephone: 415-555-1212 Owner/operator email: Not reported Owner/operator fax: Not reported Not reported Owner/operator extension: Legal status: Private Owner/Operator Type: Owner Owner/Op start date: Not reported Owner/Op end date: Not reported

NOT REQUIRED Owner/operator name: Owner/operator address: NOT REQUIRED

NOT REQUIRED, ME 99999

Owner/operator country: Not reported Owner/operator telephone: 415-555-1212 Owner/operator email: Not reported Owner/operator fax: Not reported Owner/operator extension: Not reported Legal status: Private Owner/Operator Type: Operator Owner/Op start date: Not reported Owner/Op end date: Not reported

Handler Activities Summary:

U.S. importer of hazardous waste: No Mixed waste (haz. and radioactive): No Recycler of hazardous waste: No Transporter of hazardous waste: No Treater, storer or disposer of HW: Nο Underground injection activity: No On-site burner exemption: No Furnace exemption: No Used oil fuel burner: No Used oil processor: No User oil refiner: No Used oil fuel marketer to burner: No Used oil Specification marketer: No Used oil transfer facility: No Used oil transporter: No

Historical Generators:

Date form received by agency: 1996-09-01 00:00:00.0 Site name: SAN JOSE BRITISH MOTORS

Classification: Small Quantity Generator

Direction Distance

Elevation Site Database(s) EPA ID Number

SAN JOSE BRITISH MOTORS (Continued)

1000121090

EDR ID Number

Date form received by agency: 1992-01-23 00:00:00.0

Site name: SAN JOSE BRITISH MOTORS Classification: Large Quantity Generator

Date form received by agency: 1986-08-19 00:00:00.0

Site name: SAN JOSE BRITISH MOTORS
Classification: Large Quantity Generator

Violation Status: No violations found

CERS HAZ WASTE:

Name: JAGUAR LAND ROVER SAN JOSE

Address: 4040 STEVENS CREEK BL City, State, Zip: SAN JOSE, CA 95129

Site ID: 125435 CERS ID: 10352665

CERS Description: Hazardous Waste Generator

CERS TANKS:

Name: JAGUAR LAND ROVER SAN JOSE

Address: 4040 STEVENS CREEK BL City,State,Zip: SAN JOSE, CA 95129

Site ID: 125435 CERS ID: 10352665

CERS Description: Aboveground Petroleum Storage

FINDS:

Registry ID: 110002647547

Environmental Interest/Information System

California Hazardous Waste Tracking System - Datamart (HWTS-DATAMART) provides California with information on hazardous waste shipments for generators, transporters, and treatment, storage, and disposal facilities.

RCRAInfo is a national information system that supports the Resource Conservation and Recovery Act (RCRA) program through the tracking of events and activities related to facilities that generate, transport, and treat, store, or dispose of hazardous waste. RCRAInfo allows RCRA program staff to track the notification, permit, compliance, and corrective action activities required under RCRA.

STATE MASTER

<u>Click this hyperlink</u> while viewing on your computer to access additional FINDS: detail in the EDR Site Report.

ECHO:

Envid: 1000121090 Registry ID: 110002647547

DFR URL: http://echo.epa.gov/detailed-facility-report?fid=110002647547

CUPA SANTA CLARA:

Name: JAGUAR LAND ROVER SAN JOSE

Direction Distance

Elevation Site Database(s) EPA ID Number

SAN JOSE BRITISH MOTORS (Continued)

1000121090

EDR ID Number

Address: 4040 STEVENS CREEK BL City,State,Zip: SAN JOSE, CA 95129 Region: SANTA CLARA

PE#: 2011

Program Description: APSA FACILITY-SPCC TEMPLATE (<10,000 GAL CAP)

 Latitude:
 37.323036

 Longitude:
 -121.972514

 Record ID:
 PR0400743

 Facility ID:
 FA0209341

Name: JAGUAR LAND ROVER SAN JOSE

Address: 4040 STEVENS CREEK BL City,State,Zip: SAN JOSE, CA 95129 Region: SANTA CLARA

PE#: 2205

Program Description: GENERATES 100 KG YR TO <5 TONS/YR

 Latitude:
 37.323036

 Longitude:
 -121.972514

 Record ID:
 PR0315411

 Facility ID:
 FA0209341

Name: JAGUAR LAND ROVER SAN JOSE

Address: 4040 STEVENS CREEK BL
City,State,Zip: SAN JOSE, CA 95129
Region: SANTA CLARA

PE#: Not reported

Program Description: HMBP FACILITY, 7-9 CHEMICALS

 Latitude:
 37.323036

 Longitude:
 -121.972514

 Record ID:
 PR0396548

 Facility ID:
 FA0209341

HAZNET:

Name: SAN JOSE BRITISH MOTORS Address: 4040 STEVENS CREEK BLVD City,State,Zip: SAN JOSE, CA 951290000

Year: 2012

GEPAID: CAD049233430
Contact: DEBBIE FAROTTE
Telephone: 4082467600
Mailing Name: Not reported

Mailing Address: 4040 STEVENS CREEK BLVD Mailing City,St,Zip: SAN JOSE, CA 951291334

Gen County: Santa Clara
TSD EPA ID: CAD980887418
TSD County: Alameda
Tons: 0.15

CA Waste Code: 223-Unspecified oil-containing waste

Method: H141-Storage, Bulking, And/Or Transfer Off Site--No Treatment/Reovery

(H010-H129) Or (H131-H135)

Facility County: Santa Clara

Name: SAN JOSE BRITISH MOTORS Address: 4040 STEVENS CREEK BLVD City,State,Zip: SAN JOSE, CA 951290000

Year: 2006

GEPAID: CAD049233430

Direction Distance

Elevation Site Database(s) EPA ID Number

SAN JOSE BRITISH MOTORS (Continued)

1000121090

EDR ID Number

Contact: DEBBIE FAROTTE
Telephone: 4082467600
Mailing Name: Not reported

Mailing Address: 4040 STEVENS CREEK BLVD Mailing City,St,Zip: SAN JOSE, CA 951291334

Gen County: Santa Clara
TSD EPA ID: CAD009452657
TSD County: San Mateo
Tons: 0.612

CA Waste Code: 343-Unspecified organic liquid mixture

Method: R01-Recycler Facility County: Santa Clara

Name: SAN JOSE BRITISH MOTORS Address: 4040 STEVENS CREEK BLVD City,State,Zip: SAN JOSE, CA 951290000

Year: 2005

GEPAID: CAD049233430
Contact: DEBBIE FAROTTE
Telephone: 4082467600
Mailing Name: Not reported

Mailing Address: 4040 STEVENS CREEK BLVD Mailing City,St,Zip: SAN JOSE, CA 951291334

Gen County: Santa Clara
TSD EPA ID: CAD009452657
TSD County: San Mateo
Tons: 1.292

CA Waste Code: 343-Unspecified organic liquid mixture

Method: R01-Recycler Facility County: Santa Clara

Name: SAN JOSE BRITISH MOTORS Address: 4040 STEVENS CREEK BLVD City,State,Zip: SAN JOSE, CA 951290000

Year: 2004

GEPAID: CAD049233430
Contact: DEBBIE FAROTTE
Telephone: 4082467600
Mailing Name: Not reported

Mailing Address: 4040 STEVENS CREEK BLVD Mailing City,St,Zip: SAN JOSE, CA 951291334

Gen County: Santa Clara
TSD EPA ID: CAD009452657
TSD County: San Mateo
Tons: 2.074

CA Waste Code: 343-Unspecified organic liquid mixture

Method: R01-Recycler Facility County: Santa Clara

Name: SAN JOSE BRITISH MOTORS Address: 4040 STEVENS CREEK BLVD City,State,Zip: SAN JOSE, CA 951290000

Year: 2003

GEPAID: CAD049233430
Contact: DEBBIE FAROTTE
Telephone: 4082467600
Mailing Name: Not reported

Direction Distance

EDR ID Number Elevation Site **EPA ID Number** Database(s)

SAN JOSE BRITISH MOTORS (Continued)

1000121090

Mailing Address: 4040 STEVENS CREEK BLVD SAN JOSE, CA 951291334 Mailing City, St, Zip:

Gen County: Santa Clara TSD EPA ID: CAD009452657 TSD County: San Mateo Tons: 2.516

CA Waste Code: 343-Unspecified organic liquid mixture

Method: R01-Recycler Santa Clara Facility County:

> Click this hyperlink while viewing on your computer to access 26 additional CA_HAZNET: record(s) in the EDR Site Report.

SAN JOSE HAZMAT:

JAGUAR LAND ROVER SAN JOSE Name:

4040 STEVENS CREEK BL Address: City,State,Zip: SAN JOSE, CA 95129

SAN JOSE Region: File Num: 406215 Class: Auto Repair

CERS:

Name: JAGUAR LAND ROVER SAN JOSE

Address: 4040 STEVENS CREEK BL SAN JOSE, CA 95129 City,State,Zip:

Site ID: 125435 CERS ID: 10352665

CERS Description: Chemical Storage Facilities

Violations:

Site ID: 125435

Site Name: JAGUAR LAND ROVER SAN JOSE

Violation Date: 08-14-2017

HSC 6.5 25250.22 - California Health and Safety Code, Chapter 6.5, Citation:

Section(s) 25250.22

Violation Description: Failure to properly manage used oil and/or fuel filters in accordance

with the requirements.

Violation Notes: 1) Per the bill of lading/consolidated manifest review and on-site

observations, the facility separates metal-encased used oil filters from paper used oil filters and manages them as ?drained used oil filters,? but the one 55 gallon drum of metal-encased used oil filters on-site during inspection was observed to be almost completely full of metal-encased used oil filters that have not been fully drained. Per DTSC guidance, ?oil filters in use today are equipped with an anti-drain-back valve device located just inside the filter inlet opening? and gravity draining alone will not fully drain the new filters. The metal-encased used oil filters must be crushed,

punctured, or the anti-drain back-valve manipulated to ensure that all used oil is removed from the metal filter. A copy of the DTSC used oil filter advisory will be provided with this inspection report. 2) The metal-encased used oil filters are incorrectly labeled with a full

hazardous waste label (paper [Truncated] Santa Clara County Environmental Health

Violation Program: H\// Violation Source: **CERS**

Site ID: 125435

Violation Division:

Map ID MAP FINDINGS
Direction

Distance EDR ID Number Elevation Site EDR ID Number Database(s) EPA ID Number

SAN JOSE BRITISH MOTORS (Continued)

1000121090

Site Name: JAGUAR LAND ROVER SAN JOSE

Violation Date: 08-14-2017

Citation: 22 CCR 12 66262.11 - California Code of Regulations, Title 22, Chapter

12, Section(s) 66262.11

Violation Description: Failure to determine if wastes generated are hazardous waste by using

generator knowledge or applying testing method.

Violation Notes:

1) Outside Service Department near parking lot: Observed three

un-labeled, black, 55 gallon drums containing unknown contents. Determine whether the contents are a waste. If determined to be usable, adequately label the containers to identify their contents within 10 days [22CCR 66261.2(f)(1)]. If determined to be a waste, determine if the contents are a hazardous waste as instructed below. If determined to be a hazardous waste, label the drums with a properly completed hazardous waste label and manage the contents as hazardous waste. 2) Mop Buckets: A layer of sludge and sediment that appeared to be used oil sludge was observed at the bottom of a mop bucket. Per facility staff, the mop bucket waste is not managed as hazardous watse. Determine if the mop bucket waste and layer of sludge are

hazardous wastes or meet the definition of used oil.

Violation Division: Santa Clara County Environmental Health

Violation Program: HW
Violation Source: CERS

Site ID: 125435

Site Name: JAGUAR LAND ROVER SAN JOSE

Violation Date: 08-14-2017

Citation: 22 CCR 15 66265.52 - California Code of Regulations, Title 22, Chapter

15, Section(s) 66265.52

Violation Description: Failure to include one or more elements in the Contingency Plan

including but not limited to the following: description of actions personnel will take in response to a release or emergency, arrangements with local authorities, list of emergency coordinators including name, addresses & phone numbers, list of emergency equipment and their physical description, location and capabilities,?evacuation plan, and OES phone number. (If the owner or operator has already prepared a Spill Prevention, Control, and Countermeasures (SPCC) Plan or some other emergency or contingency plan, the owner or operator need only amend that plan to incorporate hazardous waste management

provisions.)

Violation Notes: The facility's CERS submittal states that the Consolidated Emergency

Response/Contingency Plan has been ?Provided to Regulator? in the local portal, but only contains HMBP Emergency Response Plan information and does not meet the requirements of a Hazardous Waste Contingency Plan. Any additional Contingency Plan was also not available for review on-site during inspection. In addition to the

information provided in the HMBP Emergency Response Plan, prepare a Contingency Plan that contains: - names, addresses, and phone numbers

(office and home) of all persons qualified to act as emergency coordinator. If more than one person is listed, one shall be named as primary emergency coordinator and others shall be listed in the order in which they will assume responsibility as alternates. - a list of all emergency equipment at the facility and include the location and a physical description of each item on the list, and a brief outline of

its capabilities. NOTE: A copy of this [Truncated]

Violation Division: Santa Clara County Environmental Health

Violation Program: HW
Violation Source: CERS

Map ID MAP FINDINGS
Direction

Distance

Elevation Site Database(s) EPA ID Number

SAN JOSE BRITISH MOTORS (Continued)

1000121090

EDR ID Number

Site ID: 125435

Site Name: JAGUAR LAND ROVER SAN JOSE

Violation Date: 08-14-2017

Citation: 22 CCR 12 66262.42(a), (b), (d) - California Code of Regulations,

Title 22, Chapter 12, Section(s) 66262.42(a), (b), (d)

Violation Description: Failure to determine the status of any hazardous waste if a signed

copy of the manifest isn?t received within 35 days of the date the waste was accepted by the initial transporter and/or to submit an Exception Report to DTSC if a signed copy of the manifest isn?t received within 45 days of the date the waste was accepted by the

initial transporter.

Violation Notes: A generator-copy of the following Uniform Hazardous Waste Manifests

were observed in the facility binder for un-matched manifests and no TSDF-copy was able to be located: - 016775716JJK (Ship Date: 1/9/2017)

- 016863228JJK (Ship Date: 4/4/2017)

Violation Division: Santa Clara County Environmental Health

Violation Program: HW
Violation Source: CERS

Site ID: 125435

Site Name: JAGUAR LAND ROVER SAN JOSE

Violation Date: 08-14-2017

Citation: 22 CCR 12 66262.34(f) - California Code of Regulations, Title 22,

Chapter 12, Section(s) 66262.34(f)

Violation Description: Failure to properly label hazardous waste accumulation containers and

portable tanks with the following requirements: "Hazardous Waste", name and address of the generator, physical and chemical characteristics of the Hazardous Waste, and starting accumulation

date.

Violation Notes: Service Department: Observed the following un-labeled containers of

used oil and hazardous waste: black used oil roller; used coolant evacuator; 5 gallon bucket of used oil drained from contaminated containers; two green used coolant rollers; three black used oil rollers; two white used oil rollers Hazardous Waste Accumulation Area: Observed one 55 gallon drum of paper used oil filters missing an initial accumulation date and one 55 gallon drum of ?oily solids? (used absorbent) missing the hazardous properties and initial

accumulation date.

Violation Division: Santa Clara County Environmental Health

Violation Program: HW
Violation Source: CERS

Site ID: 125435

Site Name: JAGUAR LAND ROVER SAN JOSE

Violation Date: 08-14-2017

Citation: 22 CCR 15 66265.195(c) - California Code of Regulations, Title 22,

Chapter 15, Section(s) 66265.195(c)

Violation Description: Failure to conduct and document inspections of hazardous waste tank

systems each operating day and retain records of those inspections at

the facility.

Violation Notes: Upon inquiry about whether used oil and used coolant tank inspections

are conducted, the facility employees stated that they believe the hazardous waste transporter inspects them during pick-ups and no records are available for review. NOTE: The single-walled aboveground fill piping must also be visually inspected for leaks on a daily basis or provided with full secondary containment. A hazardous waste tank

inspection template will be provided with this inspection report.

Direction Distance

Elevation Site Database(s) EPA ID Number

SAN JOSE BRITISH MOTORS (Continued)

1000121090

EDR ID Number

Violation Division: Santa Clara County Environmental Health

Violation Program: HW
Violation Source: CERS

Site ID: 125435

Site Name: JAGUAR LAND ROVER SAN JOSE

Violation Date: 08-14-2017

Citation: 22 CCR 16 66266.81(a)(4)(B) - California Code of Regulations, Title

22, Chapter 16, Section(s) 66266.81(a)(4)(B)

Violation Description: Failure to retain for at least three years a legible copy of each

manifest or bill of lading which identifies spent lead-acid storage batteries shipped to a person who stores the batteries or who uses, reuses, recycles or reclaims the batteries or their components. Automotive lead-acid batteries are collected and picked up by

Violation Notes: Automotive lead-acid batteries are collected and picked up by

Interstate per facility employees, but no records of used battery

shipment since 2009 are available on-site for review.

Violation Division: Santa Clara County Environmental Health

Violation Program: HW
Violation Source: CERS

Site ID: 125435

Site Name: JAGUAR LAND ROVER SAN JOSE

Violation Date: 08-14-2017

Citation: HSC 6.67 25270.4.5(a) - California Health and Safety Code, Chapter

6.67, Section(s) 25270.4.5(a)

Violation Description: Failure to prepare and implement a Spill Prevention Control and

Countermeasure (SPCC) Plan.

Violation Notes: The facility appears to be an APSA-eligible Tier I Qualified Facility

by having a storage capacity of 1,485 gallons of petroleum in aboveground tanks and 55 gallon drums (APSA-eligible inventory observed in comments section below). By reviewing correspondence between HMCD and the facility, as well as discussions with site personnel during inspection, the facility appeared to be unaware that they were subject to APSA requirements and an SPCC Plan has not been prepared. (Containers less than 55 gallons or those that don't contain petroleum (e.g. antifreeze) do not need to be addressed in the plan.) A copy of the template will be provided with this inspection report.

Violation Division: Santa Clara County Environmental Health

Violation Program: APSA Violation Source: CERS

Site ID: 125435

Site Name: JAGUAR LAND ROVER SAN JOSE

Violation Date: 08-14-2017

Citation: HSC 6.5 25201(a) - California Health and Safety Code, Chapter 6.5,

Section(s) 25201(a)

Violation Description: Failure to dispose of hazardous waste at a facility which has a permit

from DTSC or disposing of hazardous waste at any point which is not

authorized according to this chapter.

Violation Notes: 1) Observed small quantities of free-flowing used oil and a layer of

used oil sludge at the bottom of the trash cans and scrap metal recycling bins located throughout the Service Department. All used oil and used oil sludge (e.g. container and tank bottoms) must be collected and managed as hazardous waste. 2) Observed one almost completely full aerosol can of spray lube (identified as flammable) in the trash can in the middle service bay area. The aerosol was removed at the time of inspection, but ensure that all waste aerosol cans that

Map ID MAP FINDINGS
Direction

Distance EDR ID Number Elevation Site EDR ID Number Database(s) EPA ID Number

SAN JOSE BRITISH MOTORS (Continued)

1000121090

are not fully empty of all contents and propellant are collected and

managed as hazardous waste or universal waste.

Violation Division: Santa Clara County Environmental Health

Violation Program: HW
Violation Source: CERS

Site ID: 125435

Site Name: JAGUAR LAND ROVER SAN JOSE

Violation Date: 08-14-2017

Citation: 22 CCR 15 66265.192(h) - California Code of Regulations, Title 22,

Chapter 15, Section(s) 66265.192(h)

Violation Description: Failure of generator to obtain assessment or reassessment every five

(5) years or the remaining service life of the tank system, as stated in the engineer's assessment, whichever is less. This assessment applies to onground or aboveground tank systems containing only non-RCRA hazardous wastes generated onsite, or for a small quantity generator onground or aboveground tank systems containing RCRA

hazardous wastes generated onsite.

Violation Notes: No tank system assessment for the used oil tank system and the used

antifreeze tank was available for review during inspection and all facility employees stated that they have no recollection of any type of assessment being conducted. Either make arrangements to have both tank systems assessed, as described below, or apply for and receive a tank system assessment exemption. A tank system assessment exemption

form will be provided with this inspection report.

Violation Division: Santa Clara County Environmental Health

Violation Program: HW
Violation Source: CERS

Site ID: 125435

Site Name: JAGUAR LAND ROVER SAN JOSE

Violation Date: 08-14-2017

Citation: 22 CCR 11 66261.7 - California Code of Regulations, Title 22, Chapter

11, Section(s) 66261.7

Violation Description: Failure to manage empty containers greater than 5 gallons in capacity

that previously held a hazardous material/waste in accordance with 22 CCR 11 66261.7 including but not limited to the following: (e)(2)By reclaiming its scrap value onsite or shipping the container or inner

liner to a person who reclaims its scrap value; or (3) By

reconditioning or remanufacturing the container or inner liner onsite for subsequent reuse, or shipping the container or inner liner to a person who reconditions or remanufactures the container or inner liner; or (4) By shipping the container or inner liner to a supplier or to another intermediate collection location for accumulation prior to managing the container or inner liner pursuant to subsections (e)(2) or (e)(3) of this section; or (i) By shipping the container or inner liner back to the supplier for the purpose of being refilled. (f) A container or an inner liner removed from a container larger than five gallons in capacity which is managed pursuant to subsection (e) of this section shall be marked with the date it has been emptied and

shall be managed within one year of being emptied.

Violation Notes: The following containers in the trash cans throughout the facility

were observed with visible quantities of free-flowing oil remaining in the container: - Six 1 quart containers of SAE 5W-30 - Eight 1 quart containers of SAE 0W-30 Strongly recommend implementing the draining

procedures conducted in the northeast service bay to ensure all containers are fully drained of pourable and scrapable contents prior

Direction Distance

Elevation Site Database(s) EPA ID Number

SAN JOSE BRITISH MOTORS (Continued)

1000121090

EDR ID Number

to disposal.

Violation Division: Santa Clara County Environmental Health

Violation Program: HW
Violation Source: CERS

Site ID: 125435

Site Name: JAGUAR LAND ROVER SAN JOSE

Violation Date: 08-14-2017

Citation: HSC 6.11 25404.1 - California Health and Safety Code, Chapter 6.11,

Section(s) 25404.1

Violation Description: Failure to maintain a valid permit.

Violation Notes: The facility?s Business Activities page is marked NO to the question:

?Does your facility own or operate aboveground tanks or containers with regulated storage greater than 1,320 gallons of petroleum products (new or used)?? and previously told HMCD that they are not subject to APSA requirements. Amend the Business Activities page to

YES for the question above and pay all permit fees and State

surcharges as described below.

Violation Division: Santa Clara County Environmental Health

Violation Program: APSA Violation Source: CERS

Site ID: 125435

Site Name: JAGUAR LAND ROVER SAN JOSE

Violation Date: 08-14-2017

Citation: 40 CFR 1 265.31 - U.S. Code of Federal Regulations, Title 40, Chapter

1, Section(s) 265.31

Violation Description: Failure to maintain and operate the facility to minimize the

possibility of a fire, explosion, or any unplanned sudden or

non-sudden release of hazardous waste or hazardous waste constituents

to air, soil, or surface water which could threaten human health or

the environment.

Violation Notes: Observed large quantities of metal and paper used oil filters laying

on their sides (not being drained) and accumulating on top of all black used oil rollers in the Service Department. Ensure that unless

actively being drained of used oil, the used oil filters are

immediately collected and managed as hazardous waste or in accordance

with ?drained used oil filters? requirements for the metal-encased

used oil filters.

Violation Division: Santa Clara County Environmental Health

Violation Program: HW
Violation Source: CERS

Site ID: 125435

Site Name: JAGUAR LAND ROVER SAN JOSE

Violation Date: 08-14-2017

Citation: HSC 6.5 25250.7 - California Health and Safety Code, Chapter 6.5,

Section(s) 25250.7

Violation Description: Failure to prevent intentional contamination of used oil with other

hazardous waste other than minimal amounts of vehicle fuel.

Violation Notes: Per facility employees, used brake fluid is commingled with used oil

and managed as ?used oil.? Used oil cannot be contaminated with anything other than incidental amounts of vehicle fuel (e.g. engine blow-by). Either begin collecting and managing the used brake fluid as a separate hazardous waste stream or begin managing the used oil/used brake fluid as fully-regulated hazardous waste. NOTE: Numerous fully empty aerosol cans of parts cleaner (flammable) were observed on top

Direction Distance

Elevation Site Database(s) EPA ID Number

SAN JOSE BRITISH MOTORS (Continued)

1000121090

EDR ID Number

of the used oil rollers waiting to be pumped into the used oil tank. Ensure that any residual aerosol can contents are not commingled with used oil and managed as used oil. Aerosol cans not empty of both contents and propellant must be separately managed as hazardous waste or universal waste. Otherwise, the commingled used oil/used aerosol waste must be managed as fully-regulated hazardous waste.

Violation Division: Santa Clara County Environmental Health

Violation Program: HW
Violation Source: CERS

Site ID: 125435

Site Name: JAGUAR LAND ROVER SAN JOSE

Violation Date: 08-14-2017

Citation: HSC 6.95 25508(a)(1) - California Health and Safety Code, Chapter

6.95, Section(s) 25508(a)(1)

Violation Description: Failure to complete and electronically submit hazardous material

inventory information for all reportable hazardous materials on site

at or above reportable quantities.

Violation Notes: 1) The type of storage container is incorrectly identified for the

following hazardous materials/wastes: - Motor Oil (identified as UST) - Used Oil (identified as UST) - Used Antifreeze/Coolant (identified as steel drum) - Lubricants (identified as plastic bottle) 2) The used paper filters are reported in gallons, rather than pounds. Ensure that

all solids are reported in pounds.

Violation Division: Santa Clara County Environmental Health

Violation Program: HMRRP Violation Source: CERS

Evaluation:

Eval General Type: Compliance Evaluation Inspection

Eval Date: 08-14-2017 Violations Found: Yes

Eval Type: Routine done by local agency

Eval Notes: NOTES TO FACILITY: 1) Per a review of the training procedures,

employees are provided with hazardous waste training via an online training program that records all required information, but the

training records were unable to be reviewed during inspection. ENSURE

THAT THE EMPLOYEE TRAINING RECORDS INCLUDE ALL INFORMATION REQUIERD BY

22CCR 66265.16(d). An employee training record template will be provided with this inspection report. 2) Noted that the facility is currently changing out lighting fixtures and replacing fluorescent

lamps with LED lamps. ENSURE THAT ALL FLUORSCENT LAMPS ARE COLLECTED AND MANAGED AS UNIVERSAL WASTE AND A HAZARDOUS WASTE DETERMINATION IS

CONDUCTED ON ALL WASTE BALLASTS. On-site to conduct a routine hazardous waste inspection. The facility walk through was conducted and records review initiated on 8/11/2017 with the inspection being completed and report issued on 8/14/2017. The facility is an automotive dealership that generates hazardous [Truncated]

Eval Division: Santa Clara County Environmental Health

Eval Program: HW
Eval Source: CERS

Eval General Type: Compliance Evaluation Inspection

Eval Date: 08-14-2017 Violations Found: Yes

Eval Type: Routine done by local agency

Eval Notes: On-site to conduct a routine hazardous materials business plan (HMBP)

Map ID MAP FINDINGS
Direction

Distance EDR ID Number Elevation Site EDR ID Number Database(s) EPA ID Number

SAN JOSE BRITISH MOTORS (Continued)

1000121090

inspection. The following hazardous materials/wastes were observed at or above HMBP reportable thresholds: 1) Lubricating Oils: 1163 gallons total - 5W-30: one 55 gallon drum; 110 gallons of one quart containers - 10W-30: one 55 gallon drum; one 480 gallon aboveground tank (approximate volume) - 5W-20: one 275 gallon aboveground tank (approximate volume) - OW-20: 50 gallons in one quart containers - ATF: one 120 gallon aboveground tank (approximate volume); 18 gallons in one gallon containers 2) Used Oil: 640 gallons total - one 500 gallon aboveground tank (approximate volume) - nine used oil rollers: approximately 140 gallons total 3) Acetylene compressed gas cylinders: 214 cubic feet 4) Oxygen compressed gas cylinders: 375 cubic feet 5) Used Antifreeze: 200 gallons total (approximate) ? one aboveground tank - three used antifreeze rollers, two evacuators 6) Antifreeze:

108 gallons [Truncated]
Santa Clara County Environmental Health

Eval Program: HMRRP Eval Source: CERS

Eval Division:

Eval General Type: Compliance Evaluation Inspection

Eval Date: 08-14-2017

Violations Found: Yes

Eval Type: Routine done by local agency

Eval Notes: While on-site to conduct a routine hazardous waste and hazardous

materials inspection, it was observed that the facility has an aboveground petroleum storage capacity greater than 1,320 gallons and

is subject to the Aboveground Petroleum Storage Act (APSA). Lubricating oils and motor oil are stored on-site for use in the

Service Department and used oil is generated from vehicle repair work. At the time of inspection, the facility?s APSA petroleum storage

capacity was observed to be 1,485 gallons. All petroleum products are stored in either 55 gallon drums or larger aboveground tanks (reported capacity below) located in both the Service Department and just outside the Service Department The following petroleum-containing materials and wastes were observed at the time of inspection and are subject to APSA: Service Department: Lubricating Oils: 985 gallons total - 5W-30: one 55 gallon drum - 10W-30: one 55 gallon drum; one

480 gallon aboveground tank - 5W-20: one [Truncated]

Eval Division: Santa Clara County Environmental Health

Eval Program: APSA Eval Source: CERS

Affiliation:

Affiliation Type Desc: Identification Signer **Entity Name:** manuel reves Entity Title: service director Affiliation Address: Not reported Affiliation City: Not reported Affiliation State: Not reported Affiliation Country: Not reported Affiliation Zip: Not reported Affiliation Phone: Not reported

Affiliation Type Desc: Document Preparer

Entity Name: KPA, LLC
Entity Title: Not reported
Affiliation Address: Not reported
Affiliation City: Not reported

Direction Distance

Elevation Site Database(s) EPA ID Number

SAN JOSE BRITISH MOTORS (Continued)

1000121090

EDR ID Number

Affiliation State: Not reported
Affiliation Country: Not reported
Affiliation Zip: Not reported
Affiliation Phone: Not reported

Affiliation Type Desc: Facility Mailing Address
Entity Name: Mailing Address
Entity Title: Not reported

Affiliation Address: 4040 STEVENS CREEK BL

Affiliation City: SAN JOSE

Affiliation State: CA

Affiliation Country: Not reported
Affiliation Zip: 95129
Affiliation Phone: Not reported

Affiliation Type Desc: Operator

Entity Name: MANUEL REYES Entity Title: Not reported Affiliation Address: Not reported Affiliation City: Not reported Affiliation State: Not reported Affiliation Country: Not reported Affiliation Zip: Not reported Affiliation Phone: (707) 774-2867

Affiliation Type Desc: Legal Owner

Entity Name: ASIAN PACIFIC INDUSTRIES INC

Entity Title: Not reported
Affiliation Address: 901 VAN NESS AV
Affiliation City: SAN FRANCISCO

Affiliation State: CA

Affiliation Country: United States
Affiliation Zip: 94109

Affiliation Phone: (415) 351-5122

Affiliation Type Desc: Parent Corporation
Entity Name: LAND ROVER SAN JOSE

Entity Title: Not reported
Affiliation Address: Not reported
Affiliation City: Not reported
Affiliation State: Not reported
Affiliation Country: Not reported
Affiliation Zip: Not reported
Affiliation Phone: Not reported

Affiliation Type Desc: Property Owner

Entity Name: Asian Pacific Industries Inc

Entity Title: Not reported
Affiliation Address: 901 VAN NESS AV
Affiliation City: SAN FRANCISCO

Affiliation State: CA

Affiliation Country: United States
Affiliation Zip: 94109
Affiliation Phone: (415) 351-5122

Affiliation Type Desc: CUPA District

Entity Name: Santa Clara County Environmental Health

Direction Distance

Distance Elevation Site EDR ID Number

EDR ID Number

EPA ID Number

SAN JOSE BRITISH MOTORS (Continued)

1000121090

1024846765

CAL000401166

RCRA NonGen / NLR

Entity Title: Not reported

Affiliation Address: 1555 Berger Drive, Suite 300

Affiliation City:

Affiliation State:

Affiliation Country:

Affiliation Zip:

Affiliation Phone:

San Jose
CA
Not reported
95112-2716
(408) 918-3400

Affiliation Type Desc: Environmental Contact
Entity Name: MANUEL REYES
Entity Title: Not reported

Affiliation Address: 4040 stevens creeks blvd

Affiliation City: san jose
Affiliation State: CA
Affiliation Country: Not reported
Affiliation Zip: 95129
Affiliation Phone: Not reported

C27 JAGUAR SAN JOSE
West 4040 STEVENS CREEK BLVD

< 1/8 SAN JOSE, CA 95129

0.064 mi.

338 ft. Site 6 of 6 in cluster C

Relative: RCRA NonGen / NLR:
Higher Date form received by agency: 2014-10-08 00:00:00.0

Actual: Facility name: JAGUAR SAN JOSE

138 ft. Facility address: 4040 STEVENS CREEK BLVD SAN JOSE, CA 95129

EPA ID: CAL000401166

Contact: MANUEL REYES
Contact address: 4040 STEVENS CREEK BLVD

SAN JOSE, CA 95129

Contact country: Not reported Contact telephone: 408-246-7600

Contact email: MREYES@LANDROVERSJ.COM

EPA Region: 09

Classification: Non-Generator

Description: Handler: Non-Generators do not presently generate hazardous waste

Owner/Operator Summary:

Owner/operator name: MANUEL REYES

Owner/operator address: 4040 STEVENS CREEK BLVD

SAN JOSE, CA 95129

Owner/operator country: Not reported Owner/operator telephone: 408-246-7600 Owner/operator email: Not reported Owner/operator fax: Not reported Owner/operator extension: Not reported Legal status: Other Owner/Operator Type: Operator Owner/Op start date: Not reported Owner/Op end date: Not reported

Owner/operator name: ASIAN PACIFIC INDUSTRIES INC

Owner/operator address: 901 VAN NESS AVE

Direction Distance

EDR ID Number Elevation Site Database(s) **EPA ID Number**

JAGUAR SAN JOSE (Continued)

1024846765

SAN FRANCISCO, CA 94109

Owner/operator country: Not reported Owner/operator telephone: 415-351-5122 Owner/operator email: Not reported Owner/operator fax: Not reported Not reported Owner/operator extension: Other Legal status: Owner/Operator Type: Owner Owner/Op start date: Not reported Owner/Op end date: Not reported

Handler Activities Summary:

U.S. importer of hazardous waste: No Mixed waste (haz. and radioactive): No Recycler of hazardous waste: No Transporter of hazardous waste: Yes Treater, storer or disposer of HW: No Underground injection activity: No On-site burner exemption: No Furnace exemption: No Used oil fuel burner: Nο Used oil processor: No User oil refiner: No Used oil fuel marketer to burner: No Used oil Specification marketer: No Used oil transfer facility: No Used oil transporter: No

Violation Status: No violations found

H28 JULES DUC CONSTRUCTION NNE **3777 STEVENS CREEK** SANTA CLARA, CA 95051 < 1/8

0.072 mi.

Site 1 of 8 in cluster H 381 ft.

Relative: San Mateo Co. BI: Lower Name:

JULES DUC CONSTRUCTION Address: 3777 STEVENS CREEK Actual: City,State,Zip: SANTA CLARA, CA 95051 131 ft.

SAN MATEO Region: Facility ID: FA0017331

Prog Element Code: **UNDERGROUND TANK - GENERAL**

Record Id: PR0022420

UNDERGROUND TANK - GENERAL Description:

Facility Status: Inactive, non-billable

UNDERGROUND TANK PROGRAM Program Category:

San Mateo Co. BI \$106981504

N/A

Direction Distance

EDR ID Number Elevation Site **EPA ID Number** Database(s)

D29 NATIONWIDE SAFTI-RAKE CENTERS EDR Hist Auto 1009001726 **ENE**

3744 STEVENS CREEK RD N/A

SAN JOSE, CA < 1/8

0.073 mi.

383 ft. Site 3 of 5 in cluster D Relative: **EDR Hist Auto**

Lower

Year: Name: Type: Actual:

AUTOMOBILE REPAIRING 1966 NATIONWIDE SAFTI-RAKE CENTERS 132 ft.

NATIONWIDE SAFETI-BRAKE CENTER 1969 Automotive Repair Shops, NEC 1971 NATIONWIDE SAFETI-BRAKE CENTER Automotive Repair Shops, NEC C & B TIRE SERVICE INC 1985 General Automotive Repair Shops 1986 C & B TIRE SERVICE INC General Automotive Repair Shops 1987 C & B TIRE SERVICE INC General Automotive Repair Shops 1987 CHUCKS TIRE SERVICE Auto And Home Supply Stores

D30 STRESS FREE AUTO CARE **CUPA Listings** S121469867 **ENE**

3744 STEVENS CREEK BL N/A

SAN JOSE, CA 95117 < 1/8

0.073 mi.

383 ft. Site 4 of 5 in cluster D Relative: CUPA SANTA CLARA:

Lower STRESS FREE AUTO CARE Name: 3744 STEVENS CREEK BL Address: Actual: City,State,Zip: SAN JOSE, CA 95117 132 ft.

> Region: SANTA CLARA

PE#: 2205

Program Description: GENERATES 100 KG YR TO <5 TONS/YR

Latitude: 37.323093 Longitude: -121.967023 Record ID: PR0314329 Facility ID: FA0209160

DISCOUNT TIRE CENTER #86 D31 RCRA-SQG 1000180598 **ENE 3744 STEVENS CREEK BLVD FINDS** CAD982512683 **ECHO**

SAN JOSE, CA 95117 < 1/8

0.073 mi.

383 ft. Site 5 of 5 in cluster D

Relative: RCRA-SQG:

Lower Date form received by agency: 1988-05-23 00:00:00.0

Facility name: **DISCOUNT TIRE CENTER #86** Actual: Facility address: 3744 STEVENS CREEK BLVD 132 ft.

SAN JOSE, CA 95117

EPA ID: CAD982512683

Mailing address: 6565 E WASHINGTON BLVD CITY OF COMMERCE, CA 90040 Contact: **ENVIRONMENTAL MANAGER**

Contact address: 3744 STEVENS CREEK BLVD SAN JOSE, CA 95117

US Contact country:

Contact telephone: 213-725-0099 Contact email: Not reported

EPA Region:

Classification: Small Small Quantity Generator

Handler: generates more than 100 and less than 1000 kg of hazardous Description:

Distance EDR ID Number
Elevation Site EDR ID Number
Database(s) EPA ID Number

DISCOUNT TIRE CENTER #86 (Continued)

1000180598

waste during any calendar month and accumulates less than 6000 kg of hazardous waste at any time; or generates 100 kg or less of hazardous waste during any calendar month, and accumulates more than 1000 kg of hazardous waste at any time

Owner/Operator Summary:

Owner/operator name: AKH CORP
Owner/operator address: NOT REQUIRED

NOT REQUIRED, ME 99999

Owner/operator country: Not reported Owner/operator telephone: 415-555-1212 Owner/operator email: Not reported Owner/operator fax: Not reported Owner/operator extension: Not reported Private Legal status: Owner/Operator Type: Owner Owner/Op start date: Not reported Owner/Op end date: Not reported

Owner/operator name: NOT REQUIRED Owner/operator address: NOT REQUIRED

NOT REQUIRED, ME 99999

Owner/operator country: Not reported Owner/operator telephone: 415-555-1212 Owner/operator email: Not reported Owner/operator fax: Not reported Owner/operator extension: Not reported Legal status: Private Owner/Operator Type: Operator Not reported Owner/Op start date: Owner/Op end date: Not reported

Handler Activities Summary:

U.S. importer of hazardous waste: No Mixed waste (haz. and radioactive): No Recycler of hazardous waste: No Transporter of hazardous waste: No Treater, storer or disposer of HW: No Underground injection activity: No On-site burner exemption: Nο Furnace exemption: No Used oil fuel burner: No Used oil processor: No User oil refiner: No Used oil fuel marketer to burner: No Used oil Specification marketer: No Used oil transfer facility: No Used oil transporter: No

Violation Status: No violations found

FINDS:

Registry ID: 110002838216

Environmental Interest/Information System

RCRAInfo is a national information system that supports the Resource

Direction Distance

EDR ID Number Elevation Site Database(s) **EPA ID Number**

DISCOUNT TIRE CENTER #86 (Continued)

1000180598

Conservation and Recovery Act (RCRA) program through the tracking of events and activities related to facilities that generate, transport, and treat, store, or dispose of hazardous waste. RCRAInfo allows RCRA program staff to track the notification, permit, compliance, and corrective action activities required under RCRA.

Click this hyperlink while viewing on your computer to access additional FINDS: detail in the EDR Site Report.

ECHO:

1000180598 Envid: Registry ID: 110002838216

DFR URL: http://echo.epa.gov/detailed-facility-report?fid=110002838216

G32 **KELLY-MOORE PAINT CO** RCRA NonGen / NLR 1024852379 **WSW** 375 SARATOGA AVE STE C CAL000411462

< 1/8 **SAN JOSE, CA 95129**

0.076 mi.

403 ft. Site 2 of 29 in cluster G

Relative: RCRA NonGen / NLR:

Higher Date form received by agency: 2015-10-22 00:00:00.0 Facility name: KELLY-MOORE PAINT CO Actual: Facility address: 375 SARATOGA AVE STE C 141 ft. SAN JOSE, CA 95129

> EPA ID: CAL000411462 987 COMMERCIAL ST Mailing address:

SAN CARLOS, CA 94070-4108

Contact: JANET BAILEY Contact address: 987 COMMERCIAL ST SAN CARLOS, CA 94070

Contact country: Not reported Contact telephone: 650-610-4151

Contact email: JBAILEY@KELLYMOORE.COM

EPA Region: 09

Classification: Non-Generator

Description: Handler: Non-Generators do not presently generate hazardous waste

Owner/Operator Summary:

Owner/operator name: JANET BAILEY Owner/operator address: 987 COMMERCIAL ST SAN CARLOS, CA 94070

Owner/operator country: Not reported Owner/operator telephone: 650-610-4151 Owner/operator email: Not reported Owner/operator fax: Not reported Owner/operator extension: Not reported Other Legal status: Owner/Operator Type: Operator Owner/Op start date: Not reported Owner/Op end date: Not reported

Owner/operator name: KELLY-MOORE PAINT CO INC Owner/operator address: 987 COMMERCIAL ST

SAN CARLOS, CA 94070

Owner/operator country: Not reported

Direction Distance

Elevation Site Database(s) EPA ID Number

KELLY-MOORE PAINT CO (Continued)

1024852379

S121474660

N/A

CUPA Listings

HAZNET

CERS

EDR ID Number

Owner/operator telephone: 650-592-8337 Owner/operator email: Not reported Owner/operator fax: Not reported Owner/operator extension: Not reported Legal status: Other Owner/Operator Type: Owner Owner/Op start date: Not reported Owner/Op end date: Not reported

Handler Activities Summary:

U.S. importer of hazardous waste: No Mixed waste (haz. and radioactive): No Recycler of hazardous waste: No Transporter of hazardous waste: Yes Treater, storer or disposer of HW: No Underground injection activity: No On-site burner exemption: No Furnace exemption: No Used oil fuel burner: No Used oil processor: No User oil refiner: No Used oil fuel marketer to burner: No Used oil Specification marketer: No Used oil transfer facility: No Used oil transporter: No

Violation Status: No violations found

G33 KELLY-MOORE PAINT CO
WSW 375 SARATOGA AVE STE C
< 1/8 SAN JOSE, CA 95129
0.076 mi.

403 ft. Site 3 of 29 in cluster G

Relative: CUPA SANTA CLARA: Higher Name:

Actual: 141 ft.

Name: WEST MARINE #8
Address: 375 SARATOGA AV
City,State,Zip: SAN JOSE, CA 95129

Region: SANTA CLARA
PE#: 2240

Program Description: GENERATES < 10 GAL/YR

 Latitude:
 37.321132

 Longitude:
 -121.971749

 Record ID:
 PR0409835

 Facility ID:
 FA0271414

HAZNET:

Name: KELLY-MOORE PAINT CO Address: 375 SARATOGA AVE STE C City,State,Zip: SAN JOSE, CA 95129

Year: 2017

GEPAID: CAL000411462
Contact: JANET BAILEY
Telephone: 6506104151
Mailing Name: Not reported

Mailing Address: 987 COMMERCIAL ST
Mailing City,St,Zip: SAN CARLOS, CA 940704108

Gen County: Santa Clara

Direction Distance

EDR ID Number Elevation Site Database(s) **EPA ID Number**

KELLY-MOORE PAINT CO (Continued)

S121474660 ARD981057870

TSD County: 99 Tons: 0.0485

TSD EPA ID:

CA Waste Code: 331-Off-specification, aged or surplus organics

Method: H061-Fuel Blending Prior To Energy Recovery At Another Site

Facility County: Santa Clara

CERS:

Name: SANDS CLEANERS Address: 375 SARATOGA AVE City, State, Zip: SAN JOSE, CA 95129

Site ID: 492315 CERS ID: 110010462374

CERS Description: US EPA Air Emission Inventory System (EIS)

G34 **SANDS CLEANER** RCRA NonGen / NLR 1024804612 **WSW** 375 SARATOGA AVE STE F CAL000259163

< 1/8 **SAN JOSE, CA 95129**

0.076 mi.

403 ft. Site 4 of 29 in cluster G

Contact:

Relative: RCRA NonGen / NLR: Higher

Date form received by agency: 2002-09-13 00:00:00.0 Facility name: SANDS CLEANER Actual:

Facility address: 375 SARATOGA AVE STE F 141 ft.

SAN JOSE, CA 95129

EPA ID: CAL000259163

375 SARATOGA AVE #F Mailing address:

SAN JOSE, CA 95129-0000 BAHRAM GHOLIZADEH 375 SARATOGA AVE STE F

Contact address: SAN JOSE, CA 95129-0000

Contact country: Not reported 408-246-9377 Contact telephone: Contact email: Not reported

EPA Region: 09

Classification: Non-Generator

Description: Handler: Non-Generators do not presently generate hazardous waste

Owner/Operator Summary:

Owner/operator name: **BAHRAM GHOLIZADEH** Owner/operator address: 375 SARATOGA AVE STE F

SAN JOSE, CA 95129

Owner/operator country: Not reported Owner/operator telephone: 408-246-9377 Owner/operator email: Not reported Owner/operator fax: Not reported Owner/operator extension: Not reported Other Legal status: Owner/Operator Type: Operator Owner/Op start date: Not reported Owner/Op end date: Not reported

Owner/operator name: BAHRAM GHOLIZADEH Owner/operator address: 1104 GRIMLEY LN SAN JOSE, CA 95120

Owner/operator country: Not reported

Direction Distance

EDR ID Number Elevation Site Database(s) **EPA ID Number**

SANDS CLEANER (Continued)

1024804612

Owner/operator telephone: 408-202-6067 Owner/operator email: Not reported Owner/operator fax: Not reported Owner/operator extension: Not reported Legal status: Other Owner/Operator Type: Owner Owner/Op start date: Not reported Owner/Op end date: Not reported

Handler Activities Summary:

U.S. importer of hazardous waste: No Mixed waste (haz. and radioactive): No Recycler of hazardous waste: No Transporter of hazardous waste: Yes Treater, storer or disposer of HW: No Underground injection activity: No On-site burner exemption: No Furnace exemption: No Used oil fuel burner: No Used oil processor: No User oil refiner: Nο Used oil fuel marketer to burner: No Used oil Specification marketer: No Used oil transfer facility: No Used oil transporter: No

Violation Status: No violations found

G35 **WEST MARINE** RCRA NonGen / NLR 1024809981 CAL000287477

wsw 375 SARATOGA AVE STE C < 1/8 **SAN JOSE, CA 95129**

0.076 mi.

Site 5 of 29 in cluster G 403 ft.

Relative: RCRA NonGen / NLR:

Higher Date form received by agency: 2004-10-25 00:00:00.0 Facility name: WEST MARINE Actual:

141 ft. Facility address: 375 SARATOGA AVE STE C

SAN JOSE, CA 95129-1339

EPA ID: CAL000287477

Mailing address: 500 WESTRIDGE DR MS-G4

WATSONVILLE, CA 95076-0000

Contact: MARIA RIOS

TAX DEPARTMENT 500 WESTRIDGE DR. MS-G4 Contact address:

WATSONVILLE, CA 95076

Contact country: Not reported Contact telephone: 831-761-4925

Contact email: MARIARI@WESTMARINE.COM

EPA Region: 09

Classification: Non-Generator

Description: Handler: Non-Generators do not presently generate hazardous waste

Owner/Operator Summary:

Owner/operator name: WEST MARINE PRODUCTS INC

Owner/operator address: 500 WESTRIDGE DR

WATSONVILLE, CA 95076

Owner/operator country: Not reported Owner/operator telephone: 831-761-4925

Direction Distance

EDR ID Number Elevation Site Database(s) **EPA ID Number**

WEST MARINE (Continued) 1024809981

Owner/operator email: Not reported Not reported Owner/operator fax: Owner/operator extension: Not reported Legal status: Other Owner/Operator Type: Owner Not reported Owner/Op start date: Owner/Op end date: Not reported

Owner/operator name: MARIA RIOS

TAX DEPARTMENT 500 WESTRIDGE DR. MS-G4 Owner/operator address:

WATSONVILLE, CA 95076

Owner/operator country: Not reported Owner/operator telephone: 831-761-4925 Owner/operator email: Not reported Owner/operator fax: Not reported Owner/operator extension: Not reported Other Legal status: Owner/Operator Type: Operator Owner/Op start date: Not reported Owner/Op end date: Not reported

Handler Activities Summary:

U.S. importer of hazardous waste: No Mixed waste (haz. and radioactive): No Recycler of hazardous waste: No Transporter of hazardous waste: Yes Treater, storer or disposer of HW: No Underground injection activity: No On-site burner exemption: No Furnace exemption: No Used oil fuel burner: No Used oil processor: No User oil refiner: No Used oil fuel marketer to burner: No Used oil Specification marketer: No Used oil transfer facility: No Used oil transporter: No

Violation Status: No violations found

G36 **KELLY-MOORE PAINT CO 0826 CUPA Listings** S121474942 **WSW** 375 SARATOGA AV STE C N/A

SAN JOSE, CA 95129 < 1/8 0.076 mi.

Site 6 of 29 in cluster G 403 ft.

Relative: CUPA SANTA CLARA:

Higher Name: **KELLY-MOORE PAINT CO 0826** Address: 375 SARATOGA AV STE C Actual: SAN JOSE, CA 95129 City,State,Zip: 141 ft. Region: SANTA CLARA

PE#: Not reported Program Description:

HMBP FACILITY, 1-3 CHEMICALS

Latitude: 37.321476 Lonaitude: -121.972068 Record ID: PR0428348 Facility ID: FA0285749

Direction Distance

Elevation Site Database(s) EPA ID Number

KELLY-MOORE PAINT CO 0826 (Continued)

S121474942

N/A

CUPA Listings

HAZNET

HAZMAT CERS

DRYCLEANERS

EDR ID Number

Name: KELLY-MOORE PAINT CO 0826
Address: 375 SARATOGA AV STE C
City,State,Zip: SAN JOSE, CA 95129
Region: SANTA CLARA

PE#: 2240

Program Description: GENERATES < 10 GAL/YR

 Latitude:
 37.321476

 Longitude:
 -121.972068

 Record ID:
 PR0428349

 Facility ID:
 FA0285749

G37 HOLT PACIFIC ASSOCIATES CERS HAZ WASTE S103176895

G37 HOLT PACIFIC ASSOCIATES
WSW 375 SARATOGA AVE STE G
< 1/8 SAN JOSE, CA 95129

< 1/8 SAN JOSE, CA 95129 0.076 mi.

403 ft. Site 7 of 29 in cluster G

03 ft. Site / of 29 in cluster

Relative:

Higher CERS HAZ WASTE:

 Actual:
 Name:
 SANDS CLEANERS

 141 ft.
 Address:
 375 SARATOGA AV F

 City,State,Zip:
 SAN JOSE, CA 95129

Site ID: 64868 CERS ID: 10352338

CERS Description: Hazardous Waste Generator

CUPA SANTA CLARA:

Name: SANDS CLEANERS
Address: 375 SARATOGA AV F
City,State,Zip: SAN JOSE, CA 95129
Region: SANTA CLARA

PE#: 2240

Program Description: GENERATES < 10 GAL/YR

 Latitude:
 37.320989

 Longitude:
 -121.971967

 Record ID:
 PR0367686

 Facility ID:
 FA0252575

Name: SANDS CLEANERS
Address: 375 SARATOGA AV F
City,State,Zip: SAN JOSE, CA 95129
Region: SANTA CLARA
PE#: Not reported

Program Description: HMBP FACILITY, 1-3 CHEMICALS

 Latitude:
 37.320989

 Longitude:
 -121.971967

 Record ID:
 PR0397588

 Facility ID:
 FA0252575

DRYCLEANERS:

Name: SANDS CLEANER

Address: 375 SARATOGA AVE STE F
City,State,Zip: SAN JOSE, CA 95129
EPA Id: CAL000259163

NAICS Code: 81232

NAICS Description: Drycleaning and Laundry Services (except Coin-Operated)

SIC Code: 7211

Direction Distance

Elevation Site Database(s) EPA ID Number

HOLT PACIFIC ASSOCIATES (Continued)

S103176895

EDR ID Number

SIC Description: Power Laundries, Family and Commercial

Create Date: 09/13/2002 Facility Active: Yes

Inactive Date: Not reported Facility Addr2: Not reported

Owner Name: BAHRAM GHOLIZADEH
Owner Address: 1104 GRIMLEY LN
Owner Address 2: Not reported

Owner Address 2: Not reported 4082026067

Contact Name: BAHRAM GHOLIZADEH
Contact Address: 375 SARATOGA AVE STE F

Contact Address 2: Not reported Contact Telephone: 4082469377 Mailing Name: Not reported

Mailing Address 1: 375 SARATOGA AVE #F

Mailing Address 2: Not reported Mailing City: SAN JOSE Mailing State: CA Mailing Zip: 951290000 Owner Fax: 0000000000

Region Code: 2

HAZNET:

Name: HOLT PACIFIC ASSOCIATES
Address: 375 SARATOGA AVE STE G
City,State,Zip: SAN JOSE, CA 951291339

Year: 2015

GEPAID: CAC002833235
Contact: IRENE BORGIA
Telephone: 4084724578
Mailing Name: Not reported

Mailing Address: 333 E EL CAMINO REAL STE 240

Mailing City, St, Zip: SUNNYVALE, CA 94087

Gen County: Santa Clara
TSD EPA ID: CAD981382732
TSD County: Alameda
Tons: 0.46

CA Waste Code: 151-Asbestos containing waste

Method: H132-Landfill Or Surface Impoundment That Will Be Closed As Landfill(

To Include On-Site Treatment And/Or Stabilization)

Facility County: Santa Clara

SAN JOSE HAZMAT:

Name: SANDS CLEANERS Address: 375 SARATOGA AV F City,State,Zip: SAN JOSE, CA 95129

Region: SAN JOSE File Num: 490208

Class: Auto Wrecking/Misc Simple Facility

CERS:

Name: SANDS CLEANERS
Address: 375 SARATOGA AV F
City,State,Zip: SAN JOSE, CA 95129

Site ID: 64868 CERS ID: 10352338 Map ID MAP FINDINGS
Direction

Distance

Elevation Site Database(s) EPA ID Number

HOLT PACIFIC ASSOCIATES (Continued)

S103176895

EDR ID Number

CERS Description: Chemical Storage Facilities

Violations:

Site ID: 64868

Site Name: SANDS CLEANERS

Violation Date: 07-31-2017

Citation: HSC 6.95 25505.1 - California Health and Safety Code, Chapter 6.95,

Section(s) 25505.1

Violation Description: Failure to notify property owner in writing that the business is

subject to the business plan program and has complied with its

provisions

Violation Notes: Returned to compliance on 08/03/2017. Facility did not notify the

property owner that they are subject to HMBP requirements.

Violation Division: Santa Clara County Environmental Health

Violation Program: HMRRP Violation Source: CERS

Site ID: 64868

Site Name: SANDS CLEANERS

Violation Date: 07-31-2017

Citation: 22 CCR 12 66262.12 - California Code of Regulations, Title 22, Chapter

12, Section(s) 66262.12

Violation Description: Failure to obtain an Identification Number prior to treating, storing,

disposing of, transporting or offering for transportation any

hazardous waste.

Violation Notes: Returned to compliance on 08/03/2017. Per the hazardous waste tracking

system, EPA ID# CAL000259163 is inactive. Provided facility with DTSC

form 1358 to reactivate EPA ID#.

Violation Division: Santa Clara County Environmental Health

Violation Program: HW
Violation Source: CERS

Evaluation:

Eval General Type: Compliance Evaluation Inspection

Eval Date: 07-31-2017 Violations Found: Yes

Eval Type: Routine done by local agency

Eval Notes: On site to conduct a routine hazardous materials business plan

inspection CERS ID# 10352338 Facility's last HMBP submittal was 8/22/16 via FrontCounter and was accepted Observed the following reportable chemicals on site: 70 gallons DF-2000 Documented annual

employee training was reviewed on site

Eval Division: Santa Clara County Environmental Health

Eval Program: HMRRP Eval Source: CERS

Eval General Type: Compliance Evaluation Inspection

Eval Date: 07-31-2017

Violations Found: Yes

Eval Type: Routine done by local agency

Eval Notes: On site to conduct a routine hazardous waste inspection In 2010,

facility switched to a Natura Em Hydro machine which uses large filters. No petroleum distillate sludge is generated from this new machine No waste containers were observed on site Fire extinguishers have had annual maintenance Spill control is available on site Emergency information is posted on site Employees are thoroughly familiar with hazardous waste management No disposal records were

Direction Distance

Elevation Site Database(s) EPA ID Number

HOLT PACIFIC ASSOCIATES (Continued)

S103176895

EDR ID Number

reviewed because no waste had been shipped in the past 3 years

Eval Division: Santa Clara County Environmental Health

Eval Program: HW
Eval Source: CERS

Affiliation:

Affiliation Type Desc: CUPA District

Entity Name: Santa Clara County Environmental Health

Entity Title: Not reported

Affiliation Address: 1555 Berger Drive, Suite 300

Affiliation City: San Jose
Affiliation State: CA

Affiliation Country: Not reported
Affiliation Zip: 95112-2716
Affiliation Phone: (408) 918-3400

Affiliation Type Desc: Property Owner

Entity Name: BIAGINI PROPERTIES

Entity Title: Not reported
Affiliation Address: Not reported
Affiliation City: Not reported
Affiliation State: Not reported
Affiliation Country: United States
Affiliation Zip: Not reported
Affiliation Phone: (408) 331-2300

Affiliation Type Desc: Environmental Contact

Entity Name: PAUL SHAH
Entity Title: Not reported

Affiliation Address: 375 SARATOGA AVE #F

Affiliation City: SAN JOSE

Affiliation State: CA

Affiliation Country: Not reported
Affiliation Zip: 95129
Affiliation Phone: Not reported

Affiliation Type Desc: Legal Owner
Entity Name: SRSP INC
Entity Title: Not reported

Affiliation Address: 375 SARATOGA AV STE F

Affiliation City: SAN JOSE

Affiliation State: CA

Affiliation Country: United States
Affiliation Zip: 95129

Affiliation Phone: (916) 710-3968

Affiliation Type Desc: Parent Corporation
Entity Name: SANDS CLEANERS

Entity Title: Not reported
Affiliation Address: Not reported
Affiliation City: Not reported
Affiliation State: Not reported
Affiliation Country: Not reported
Affiliation Zip: Not reported
Affiliation Phone: Not reported

Affiliation Type Desc: Facility Mailing Address

Direction Distance

EDR ID Number Elevation Site Database(s) **EPA ID Number**

HOLT PACIFIC ASSOCIATES (Continued)

S103176895

Entity Name: Mailing Address Entity Title: Not reported

Affiliation Address: 375 SARATOGA AV #F

Affiliation City: SAN JOSE Affiliation State: CA

Affiliation Country: Not reported Affiliation Zip: 95129 Affiliation Phone: Not reported

Affiliation Type Desc: Operator **Entity Name:** PAUL SHAH Entity Title: Not reported Affiliation Address: Not reported Affiliation City: Not reported Affiliation State: Not reported Not reported Affiliation Country: Affiliation Zip: Not reported Affiliation Phone: (916) 710-3968

Affiliation Type Desc: **Document Preparer Entity Name:** PAUL SHAH **Entity Title:** Not reported Affiliation Address: Not reported Affiliation City: Not reported Not reported Affiliation State: Affiliation Country: Not reported Affiliation Zip: Not reported Affiliation Phone: Not reported

Affiliation Type Desc: Identification Signer Entity Name: PAUL SHAH **Entity Title: PRESIDENT** Affiliation Address: Not reported Affiliation City: Not reported Affiliation State: Not reported Affiliation Country: Not reported Affiliation Zip: Not reported Affiliation Phone: Not reported

G38 SARA CREEK VETERINARY CLINIC

wsw **375 S SARATOGA AV** < 1/8 **SAN JOSE, CA 95129**

0.076 mi.

403 ft. Site 8 of 29 in cluster G

Relative: CUPA SANTA CLARA:

Higher SARA CREEK VETERINARY CLINIC Name:

Address: 375 S SARATOGA AV Actual: City,State,Zip: SAN JOSE, CA 95129 141 ft. Region: SANTA CLARA

PE#: 2202

Program Description: GENERATES < 100 KG/YR

Latitude: 37.320989 Longitude: -121.971967 Record ID: PR0364365 Facility ID: FA0209166

S121469868

N/A

CUPA Listings

Direction Distance

Elevation Site Database(s) EPA ID Number

G39 0826 KELLY MOORE PAINT COMPANY CERS HAZ WASTE S121781896

WSW 375 SARATOGA AVE < 1/8 SAN JOSE, CA 95129

0.076 mi.

403 ft. Site 9 of 29 in cluster G

Relative: CERS HAZ WASTE:

Higher Name: 0826 KELLY MOORE PAINT COMPANY

 Actual:
 Address:
 375 SARATOGA AVE

 141 ft.
 City,State,Zip:
 SAN JOSE, CA 95129

 Site ID:
 424590

 CERS ID:
 10352335

CERS Description: Hazardous Waste Generator

CERS:

Name: 0826 KELLY MOORE PAINT COMPANY

Address: 375 SARATOGA AVE City,State,Zip: SAN JOSE, CA 95129

Site ID: 424590 CERS ID: 10352335

CERS Description: Chemical Storage Facilities

Violations:

Site ID: 424590

Site Name: 0826 Kelly Moore Paint Company

Violation Date: 08-11-2017 Citation: Un-Specified

Violation Description: Hazardous Waste Generator Program - Administration/Documentation -

General Local Ordinance

Violation Notes: Facility began operations at this location October 2015.

Violation Division: Santa Clara County Environmental Health

Violation Program: HW
Violation Source: CERS

Site ID: 424590

Site Name: 0826 Kelly Moore Paint Company

Violation Date: 08-11-2017

Citation: HSC 6.95 25508(a)(1) - California Health and Safety Code, Chapter

6.95, Section(s) 25508(a)(1)

Violation Description: Failure to complete and electronically submit a business plan when

storing/handling a hazardous material at or above reportable

quantities.

Violation Notes: Facility failed to submit Hazardous Materials Business Plan (HMBP)

when storing or handling hazardous materials at or above HMBP Reporting thresholds. You may submit a HMBP electronically at https://frontcounter.sccgov.org/scc/frontcounter.html by completing the following sections: - Regulated Activities - Owner Operator ID -

Chemical Inventory - Emergency Response and Training Plan - Facility Maps (template available by request) If you would like assistance with submitting you HMBP, you may contact either of our Hazardous Materials

Technicians, Michelle Santos at (408) 918-1981,

michelle.santos@cep.sccgov.org or Myra Reichardt at (408) 918-1984,

myra.reichardt@cep.sccgov.org.

Violation Division: Santa Clara County Environmental Health

Violation Program: HMRRP Violation Source: CERS

Evaluation:

Eval General Type: Compliance Evaluation Inspection

EDR ID Number

N/A

CERS

Direction Distance

Elevation Site Database(s) EPA ID Number

0826 KELLY MOORE PAINT COMPANY (Continued)

S121781896

EDR ID Number

Eval Date: 08-11-2017

Violations Found: Yes

Eval Type: Routine done by local agency

Eval Notes:

Initially on site to conduct a permit investigation. A full routine inspection was conducted. Facility began operations at this location October 2015 Observed the following reportable chemicals on site: 110 gallons of recyclable paint Documented annual employee training was

reviewed on site

Eval Division: Santa Clara County Environmental Health

Eval Program: HMRRP Eval Source: CERS

Eval General Type: Compliance Evaluation Inspection

Eval Date: 08-11-2017 Violations Found: Yes

Eval Type: Routine done by local agency

Eval Notes: On site to initially conduct a permit investigation. A full routine

inspection was conducted. Facility began operations at this location October 2015 Observed the following wastes on site: 3 x 1 gallon container of paint colorants Fire extinguishers have had annual maintenance Spill control is available on site Rags are managed by Aramark Containers areas are inspected weekly Employees are thoroughly familiar with hazardous waste management Facility participates in the CA Paint Care Program. Bills of Lading were reviewed for this program No manifests were reviewed as waste had not been shipped in the past 3 years EPA ID# CAL000411462 is active The following violations were

corrected on site: Emergency information was not posted. Emergency Procedures template was provided and posted during inspection

Eval Division: Santa Clara County Environmental Health

Eval Program: HW
Eval Source: CERS

Affiliation:

Affiliation Type Desc: Legal Owner

Entity Name: Kelly-Moore Paint Co., Inc.

Entity Title: Not reported

Affiliation Address: jbailey@kellymoore.com

Affiliation City: San Carlos

Affiliation State: CA

Affiliation Country: United States
Affiliation Zip: 94070

Affiliation Phone: (650) 592-8337

Affiliation Type Desc: Environmental Contact
Entity Name: James Cordova
Entity Title: Not reported

Affiliation Address: 375 Saratoga Ave. Suite C

Affiliation City: San Jose
Affiliation State: CA
Affiliation Country: Not reported
Affiliation Zip: 95129
Affiliation Phone: Not reported

Affiliation Type Desc: Identification Signer
Entity Name: James Cordova
Entity Title: Store Manager
Affiliation Address: Not reported

Direction Distance

Elevation Site Database(s) EPA ID Number

0826 KELLY MOORE PAINT COMPANY (Continued)

S121781896

EDR ID Number

Affiliation City: Not reported
Affiliation State: Not reported
Affiliation Country: Not reported
Affiliation Zip: Not reported
Affiliation Phone: Not reported

Affiliation Type Desc: Property Owner

Entity Name: Holt-Pacific Associates/Biagini Prop

Entity Title: Not reported

Affiliation Address: Attn: Irene, 333 W. El Camino Real Suite 240

Affiliation City: Sunnyvale
Affiliation State: CA
Affiliation Country: United States
Affiliation Zip: 94087

Affiliation Phone: (408) 331-2300

Affiliation Type Desc: CUPA District

Entity Name: Santa Clara County Environmental Health

Entity Title: Not reported

Affiliation Address: 1555 Berger Drive, Suite 300

Affiliation City: San Jose Affiliation State: CA

Affiliation Country: Not reported
Affiliation Zip: 95112-2716
Affiliation Phone: (408) 918-3400

Affiliation Type Desc: Operator

Entity Name: Kelly Moore Paint Company

Entity Title: Not reported
Affiliation Address: Not reported
Affiliation City: Not reported
Affiliation State: Not reported
Affiliation Country: Not reported
Affiliation Zip: Not reported
Affiliation Phone: (650) 592-8337

Affiliation Type Desc: Parent Corporation

Entity Name: 0810 & 0826 Kelly Moore Paint Company

Entity Title: Not reported Affiliation Address: Not reported Affiliation City: Not reported Affiliation State: Not reported Affiliation Country: Not reported Affiliation Zip: Not reported Affiliation Phone: Not reported

Affiliation Type Desc: **Document Preparer** Entity Name: James Cordova **Entity Title:** Not reported Affiliation Address: Not reported Affiliation City: Not reported Affiliation State: Not reported Affiliation Country: Not reported Affiliation Zip: Not reported Affiliation Phone: Not reported

Affiliation Type Desc: Facility Mailing Address

Direction Distance

Distance Elevation Site EDR ID Number

EDR ID Number

EPA ID Number

0826 KELLY MOORE PAINT COMPANY (Continued)

S121781896

N/A

Entity Name: Mailing Address
Entity Title: Not reported

Affiliation Address: Attn: Mary Logue, 987 Commercial St.

Affiliation City: San Carlos

Affiliation State: CA

Affiliation Country: Not reported
Affiliation Zip: 94070
Affiliation Phone: Not reported

I40 KEMP S SHELL SERVICE EDR Hist Auto 1009002943

WNW 3998 STEVENS CREEK BLVD

< 1/8 SAN JOSE, CA

0.083 mi.

438 ft. Site 1 of 3 in cluster I

Relative: EDR Hist Auto

Higher

Actual: Year: Name: Type:

137 ft. 1970 KEMP S SHELL SERVICE GASOLINE STATIONS

H41 ST. CLAIRE CADILLAC AST A100424826
NE STEVENS CREEK N/A

< 1/8 SANTA CLARA, CA 95051

0.086 mi.

455 ft. Site 2 of 8 in cluster H

Relative: AST: Lower Na

 Lower
 Name:
 ST. CLAIRE CADILLAC

 Actual:
 Address:
 STEVENS CREEK

 131 ft.
 City/Zip:
 SANTA CLARA,95051

Certified Unified Program Agencies: Not reported

Owner: Sonic Automotive Group

 Total Gallons:
 Not reported

 CERSID:
 10085689

 Facility ID:
 43-010-300655

Business Name: Sonic Automotive - NCA

Phone: (408) 244-1000 Not reported Fax: Mailing Address: Not reported Not reported Mailing Address City: Mailing Address State: Not reported Mailing Address Zip Code: Not reported Operator Name: Sonic Automotive Operator Phone: (408) 244-1000 Owner Phone: 408-244-1000 Owner Mail Address: Not reported Owner State: CA Owner Zip Code: 95051 **United States** Owner Country: Property Owner Name:

Owner Country:
Property Owner Name:
Property Owner Phone:
Property Owner Mailing Address:
Property Owner City:
Property Owner Stat:
Property Owner Zip Code:
United States
Not reported
Not reported
Not reported
Not reported
Not reported

Direction Distance

Distance Elevation Site EDR ID Number

Database(s) EPA ID Number

ST. CLAIRE CADILLAC (Continued)

A100424826

Property Owner Country: Not reported EPAID: CAL000218944

 H42
 SILICON VALLEY PRE-OWNED
 RCRA NonGen / NLR
 1024800236

 NE
 3737 STEVENS CREEK BLVD
 CAL000218944

 < 1/8</td>
 SANTA CLARA, CA 95051

0.086 mi.

Relative:

456 ft. Site 3 of 8 in cluster H

RCRA NonGen / NLR:

Lower Date form received by agency: 2000-12-29 00:00:00.0

Actual: Facility name: SILICON VALLEY PRE-OWNED
131 ft. Facility address: 3737 STEVENS CREEK BLVD
SANTA CLARA, CA 95051-7336

EPA ID: CAL000218944

Mailing address: 4343 STEVENS CREEK BLVD

SANTA CLARA, CA 95051-7336

Contact: LISA MCCALL

Contact address: 24181 CALABASAS RD

CALABASAS, CA 91302

Contact country: Not reported 818-602-5025

Contact email: LISA.MCCALL@SONICAUTOMOTIVE.COM

EPA Region: 09

Classification: Non-Generator

Description: Handler: Non-Generators do not presently generate hazardous waste

Owner/Operator Summary:

Owner/operator name: SONIC AUTOMOTIVE, INC
Owner/operator address: 4401 COLWICK ROAD

CHARLOTTE, NC 28212

Owner/operator country: Not reported 704-566-2400 Owner/operator telephone: Owner/operator email: Not reported Owner/operator fax: Not reported Owner/operator extension: Not reported Legal status: Other Owner/Operator Type: Owner Owner/Op start date: Not reported Owner/Op end date: Not reported

Owner/operator name: LISA MCCALL

Owner/operator address: 24181 CALABASAS RD

CALABASAS, CA 91302

Owner/operator country: Not reported Owner/operator telephone: 818-602-5025 Owner/operator email: Not reported Owner/operator fax: Not reported Owner/operator extension: Not reported Legal status: Other Owner/Operator Type: Operator Owner/Op start date: Not reported Owner/Op end date: Not reported

Handler Activities Summary:

U.S. importer of hazardous waste: No Mixed waste (haz. and radioactive): No

Direction Distance

Distance Elevation Site EDR ID Number

Database(s) EPA ID Number

SILICON VALLEY PRE-OWNED (Continued)

1024800236

S106932600

N/A

SWEEPS UST

Recycler of hazardous waste: No Transporter of hazardous waste: Yes Treater, storer or disposer of HW: No Underground injection activity: No On-site burner exemption: No Furnace exemption: No Used oil fuel burner: No Used oil processor: No User oil refiner: No Used oil fuel marketer to burner: No Used oil Specification marketer: No Used oil transfer facility: No Used oil transporter: No

Violation Status: No violations found

H43 STEVENS CREEK BMW
NE 3737 STEVENS CREEK BLVD.
< 1/8 SANTA CLARA, CA 95051

0.086 mi.

456 ft. Site 4 of 8 in cluster H

Relative: SWEEPS UST:

LowerName:STEVENS CREEK BMWActual:Address:3737 STEVENS CREEK BLVD.131 ft.City:SANTA CLARA

City: SANTA CLARA
Status: Not reported
Comp Number: 9160
Number: Not reported
Board Of Equalization: Not reported

Referral Date: Not reported
Action Date: Not reported
Created Date: Not reported
Owner Tank Id: Not reported
Not reported
Not reported
Not reported

SWRCB Tank Id: 43-010-009160-000001

Tank Status: Not reported Capacity: 500

Active Date: Not reported
Tank Use: OIL
STG: WASTE
Content: WASTE OIL

Number Of Tanks: 2

Name: STEVENS CREEK BMW
Address: 3737 STEVENS CREEK BLVD.

City: SANTA CLARA
Status: Not reported
Comp Number: 9160
Number: Not reported
Board Of Equalization: Not reported
Referral Date: Not reported

Action Date: Not reported
Created Date: Not reported
Owner Tank Id: Not reported

SWRCB Tank Id: 43-010-009160-000002

Tank Status: Not reported Capacity: 1000
Active Date: Not reported Tank Use: N.V. FUEL

Direction Distance

Distance Elevation Site EDR ID Number

EDR ID Number

EPA ID Number

STEVENS CREEK BMW (Continued) \$106932600

STG: PRODUCT
Content: REG UNLEADED
Number Of Tanks: Not reported

H44 ST CLAIRE CADILLAC AST A100325032
NE 3737 STEVENS CREEK BLVD N/A

< 1/8 SANTA CLARA, CA

0.086 mi.

456 ft. Site 5 of 8 in cluster H

 Relative:
 AST:

 Lower
 Name:
 ST CLAIRE CADILLAC

 Actual:
 Address:
 3737 STEVENS CREEK BLVD

 131 ft.
 City/Zip:
 SANTA CLARA,

City/Zip: SANTA CLARA,
Certified Unified Program Agencies: Santa Clara City
Owner: Not reported

Total Gallons: 2,000 CERSID: Not reported Facility ID: Not reported Business Name: Not reported Phone: Not reported Fax: Not reported Mailing Address: Not reported Mailing Address City: Not reported Not reported Mailing Address State: Mailing Address Zip Code: Not reported Operator Name: Not reported Operator Phone: Not reported Owner Phone: Not reported Owner Mail Address: Not reported Not reported Owner State: Owner Zip Code: Not reported Owner Country: Not reported Not reported Property Owner Name: Property Owner Phone: Not reported Property Owner Mailing Address: Not reported Property Owner City: Not reported Property Owner Stat: Not reported Property Owner Zip Code: Not reported

 H45
 WEST COAST ALL-PRO
 RCRA NonGen / NLR
 1024874290

 NE
 3737 STEVENS CREEK BLVD
 CAL000442945

< 1/8 SANTA CLARA, CA 95051

EPAID:

Property Owner Country:

0.086 mi.

456 ft. Site 6 of 8 in cluster H

Relative: RCRA NonGen / NLR:

LowerDate form received by agency: 2019-02-01 00:00:00.0Actual:Facility name:WEST COAST ALL-PRO131 ft.Facility address:3737 STEVENS CREEK BLVD

SANTA CLARA, CA 95051

Not reported

Not reported

EPA ID: CAL000442945

Mailing address: 14141 SW FWY #165

SUGAR LAND, TX 77478

TC5909614.2s Page 82

Direction Distance

EDR ID Number Elevation Site Database(s) **EPA ID Number**

WEST COAST ALL-PRO (Continued)

1024874290

Contact: THOMAS ROCHA Contact address: 14141 SW FWY #165

SUGAR LAND, TX 77478

Contact country: Not reported Contact telephone: 713-973-8600

Contact email: TROCHA@ALLPRORECON.COM

EPA Region: 09

Classification: Non-Generator

Description: Handler: Non-Generators do not presently generate hazardous waste

Owner/Operator Summary:

Owner/operator name: THOMAS ROCHA Owner/operator address: 14141 SW FWY #165 SUGAR LAND, TX 77478

Owner/operator country: Not reported Owner/operator telephone: 713-973-8600 Owner/operator email: Not reported Owner/operator fax: Not reported Owner/operator extension: Not reported Legal status: Other Operator Owner/Operator Type: Owner/Op start date: Not reported Owner/Op end date: Not reported

ALL-PRO AUTO RECONDITIONING LLC Owner/operator name:

Owner/operator address: 14141 SW FWY #165

SUGAR LAND, TX 77478

Owner/operator country: Not reported Owner/operator telephone: 713-973-8600 Owner/operator email: Not reported Owner/operator fax: Not reported Owner/operator extension: Not reported Legal status: Other Owner/Operator Type: Owner Owner/Op start date: Not reported Owner/Op end date: Not reported

Handler Activities Summary:

U.S. importer of hazardous waste: No Mixed waste (haz. and radioactive): No Recycler of hazardous waste: No Transporter of hazardous waste: Yes Treater, storer or disposer of HW: No Underground injection activity: No On-site burner exemption: No Furnace exemption: No Used oil fuel burner: No Used oil processor: No User oil refiner: No Used oil fuel marketer to burner: No Used oil Specification marketer: No Used oil transfer facility: No Used oil transporter: No

Violation Status: No violations found

Direction Distance

Elevation Site Database(s) EPA ID Number

H46 STEVENS CREEK BMW-SUBARU HIST UST 1000430214
NE 3737 STEVENS CREEK BLVD RCRA NonGen / NLR CAD981434376

STEVENS CREEK BMW-SUBARU

3737 STEVENS CREEK BLVD

< 1/8 0.086 mi.

456 ft. Site 7 of 8 in cluster H

SANTA CLARA, CA 95051

FINDS ECHO EMI **EDR ID Number**

Relative: HIST UST: Lower Name:

Actual: Address: City,State,Zip:

City,State,Zip: SANTA CLARA, CA 95051
File Number: Not reported
URL: Not reported
Region: STATE
Facility ID: 0000009160
Facility Type: Other

Other Type: AUTO DEALERSHIP
Contact Name: SUPERVISOR JON WEIGEL

Telephone: 4082499070

Owner Name: SANTA CLARA IMPORTED CARS INC.

Owner Address: 3737 STEVENS CREEK BLVD.
Owner City,St,Zip: SANTA CLARA, CA 95051

Total Tanks: 0002

Tank Num: 001
Container Num: II
Year Installed: 1977
Tank Capacity: 00001000
Tank Used for: PRODUCT
Type of Fuel: UNLEADED
Container Construction Thickness: .187

Leak Detection: Stock Inventor

 Tank Num:
 002

 Container Num:
 I

 Year Installed:
 1977

 Tank Capacity:
 00000550

 Tank Used for:
 WASTE

 Type of Fuel:
 WASTE OIL

 Container Construction Thickness:
 .187

 Leak Detection:
 None

RCRA NonGen / NLR:

Date form received by agency: 2000-12-18 00:00:00.0

Facility name: STEVENS CREEK BMW-SUBARU Facility address: 3737 STEVENS CREEK BLVD

SANTA CLARA, CA 95051

EPA ID: CAD981434376 Contact: SCOOT FULLER

Contact address: 4343 STEVENS CREEK BLVD

SANTA CLARA, CA 95051

Contact country: US

Contact telephone: 408-249-9070 Contact email: Not reported

EPA Region: 09

Classification: Non-Generator

Description: Handler: Non-Generators do not presently generate hazardous waste

Owner/Operator Summary:

Direction Distance

EDR ID Number Elevation Site Database(s) **EPA ID Number**

STEVENS CREEK BMW-SUBARU (Continued)

1000430214

Owner/operator name: LUCAS DEALERSHIP NOT REQUIRED Owner/operator address:

NOT REQUIRED, ME 99999

Owner/operator country: Not reported Owner/operator telephone: 415-555-1212 Owner/operator email: Not reported Owner/operator fax: Not reported Owner/operator extension: Not reported Legal status: Private Owner/Operator Type: Owner Owner/Op start date: Not reported Owner/Op end date: Not reported

Owner/operator name: NOT REQUIRED Owner/operator address: NOT REQUIRED

NOT REQUIRED, ME 99999

Not reported Owner/operator country: Owner/operator telephone: 415-555-1212 Owner/operator email: Not reported Owner/operator fax: Not reported Owner/operator extension: Not reported Legal status: Private Owner/Operator Type: Operator Owner/Op start date: Not reported Owner/Op end date: Not reported

Handler Activities Summary:

U.S. importer of hazardous waste: No Mixed waste (haz. and radioactive): No Recycler of hazardous waste: No Transporter of hazardous waste: No Treater, storer or disposer of HW: No Underground injection activity: No On-site burner exemption: No Furnace exemption: No Used oil fuel burner: No Used oil processor: No User oil refiner: No Used oil fuel marketer to burner: No Used oil Specification marketer: No Used oil transfer facility: No Used oil transporter: No

Historical Generators:

Date form received by agency: 1996-09-01 00:00:00.0

STEVENS CREEK BMW-SUBARU Site name:

Classification: Small Quantity Generator

Violation Status: No violations found

FINDS:

Registry ID: 110009536528

Environmental Interest/Information System

California Hazardous Waste Tracking System - Datamart (HWTS-DATAMART) provides California with information on hazardous waste shipments for

Direction Distance

EDR ID Number Elevation Site Database(s) **EPA ID Number**

STEVENS CREEK BMW-SUBARU (Continued)

1000430214

generators, transporters, and treatment, storage, and disposal facilities.

RCRAInfo is a national information system that supports the Resource Conservation and Recovery Act (RCRA) program through the tracking of events and activities related to facilities that generate, transport, and treat, store, or dispose of hazardous waste. RCRAInfo allows RCRA program staff to track the notification, permit, compliance, and corrective action activities required under RCRA.

110055686191 Registry ID:

Environmental Interest/Information System

STATE MASTER

Click this hyperlink while viewing on your computer to access additional FINDS: detail in the EDR Site Report.

ECHO:

1000430214 Envid: Registry ID: 110009536528

DFR URL: http://echo.epa.gov/detailed-facility-report?fid=110009536528

ST. CLAIRE CADILLAC

EMI:

Name: STEVENS CREEK BMW MOTORSPORT

Address: 3737 STEVENS CREEK BLVD City, State, Zip: SANTA CLARA, CA 95051

1990 Year: County Code: 43 Air Basin: SF Facility ID: 3716 Air District Name: BA 5511 SIC Code:

BAY AREA AQMD Air District Name: Community Health Air Pollution Info System: Not reported Consolidated Emission Reporting Rule: Not reported

Total Organic Hydrocarbon Gases Tons/Yr: Reactive Organic Gases Tons/Yr: 0 Carbon Monoxide Emissions Tons/Yr: 0 NOX - Oxides of Nitrogen Tons/Yr: 0 SOX - Oxides of Sulphur Tons/Yr: 0 Particulate Matter Tons/Yr: Part. Matter 10 Micrometers and Smllr Tons/Yr:0

H47 STEVENS CREEK BMW MOTORSPORT

> **3737 STEVENS CREEK BL** SANTA CLARA, CA 95051

0.086 mi.

ΝE

< 1/8

456 ft. Site 8 of 8 in cluster H

Relative: CERS HAZ WASTE: Lower Name:

Address: 3737 STEVENS CREEK BOULEVARD Actual:

City,State,Zip: SANTA CLARA, CA 95051 131 ft.

> Site ID: 519961 CERS ID: 10085689

N/A

CERS HAZ WASTE \$121470611

CERS

CERS TANKS

CUPA Listings

Direction Distance

Elevation Site Database(s) EPA ID Number

STEVENS CREEK BMW MOTORSPORT (Continued)

S121470611

EDR ID Number

CERS Description: Hazardous Waste Generator

CERS TANKS:

Name: ST. CLAIRE CADILLAC

Address: 3737 STEVENS CREEK BOULEVARD

City, State, Zip: SANTA CLARA, CA 95051

Site ID: 519961 CERS ID: 10085689

CERS Description: Aboveground Petroleum Storage

CUPA SANTA CLARA:

Name: STEVENS CREEK BMW MOTORSPORT

Address: 3737 STEVENS CREEK BL City,State,Zip: SANTA CLARA, CA 95051

Region: SANTA CLARA

PE#: 2206

Program Description: GENERATES 5 TO <25 TONS/YR

 Latitude:
 37.323362

 Longitude:
 -121.966779

 Record ID:
 PR0314002

 Facility ID:
 FA0212478

CERS:

Name: ST. CLAIRE CADILLAC

Address: 3737 STEVENS CREEK BOULEVARD

City, State, Zip: SANTA CLARA, CA 95051

Site ID: 519961 CERS ID: 10085689

CERS Description: Chemical Storage Facilities

Violations:

Site ID: 519961

Site Name: ST. CLAIRE CADILLAC

Violation Date: 11-14-2013

Citation: HSC 6.67 25270.4.5(a) - California Health and Safety Code, Chapter

6.67, Section(s) 25270.4.5(a)

Violation Description: Failure to maintain SPCC plan onsite (applies if facility is manned at

least four (4) hours per day).

Violation Notes: Not reported

Violation Division: Santa Clara City Fire Department

Violation Program: APSA Violation Source: CERS

Evaluation:

Eval General Type: Compliance Evaluation Inspection

Eval Date: 11-14-2013 Violations Found: No

Eval Type: Routine done by local agency

Eval Notes: Not reported

Eval Division: Santa Clara City Fire Department

Eval Program: APSA Eval Source: CERS

Eval General Type: Compliance Evaluation Inspection

Eval Date: 11-14-2013

Violations Found: No

Direction Distance

Elevation Site Database(s) EPA ID Number

STEVENS CREEK BMW MOTORSPORT (Continued)

S121470611

EDR ID Number

Eval Type: Routine done by local agency

Eval Notes: Not reported

Eval Division: Santa Clara City Fire Department

Eval Program: HMRRP Eval Source: CERS

Eval General Type: Compliance Evaluation Inspection

Eval Date: 11-14-2013

Violations Found: No

Eval Type: Routine done by local agency

Eval Notes: Not reported

Eval Division: Santa Clara City Fire Department

Eval Program: HW
Eval Source: CERS

Eval General Type: Compliance Evaluation Inspection

Eval Date: 11-14-2013

Violations Found: Yes

Eval Type: Routine done by local agency

Eval Notes: Not reported

Eval Division: Santa Clara City Fire Department

Eval Program: APSA Eval Source: CERS

Affiliation:

Affiliation Type Desc: Identification Signer
Entity Name: RICK VARGAS
Entity Title: SERVICE MANAGER

Affiliation Address: Not reported
Affiliation City: Not reported
Affiliation State: Not reported
Affiliation Country: Not reported
Affiliation Zip: Not reported
Affiliation Phone: Not reported

Affiliation Type Desc: CUPA District

Entity Name: Santa Clara City Fire Dept

Entity Title: Not reported
Affiliation Address: 1675 Lincoln Street

Affiliation City: Santa Clara

Affiliation State: CA

Affiliation Country: Not reported Affiliation Zip: 95050

Affiliation Phone: (408) 615-4970

Affiliation Type Desc: Environmental Contact

Entity Name: PAUL CIMOLI Entity Title: Not reported

Affiliation Address: 3737 STEVENS CTEEK BOULEVARD

Affiliation City: SANTA CLARA

Affiliation State: CA

Affiliation Country: Not reported
Affiliation Zip: 95051
Affiliation Phone: Not reported

Affiliation Type Desc: Facility Mailing Address

Entity Name: Mailing Address

Direction Distance

EDR ID Number Elevation Site Database(s) **EPA ID Number**

STEVENS CREEK BMW MOTORSPORT (Continued)

S121470611

Entity Title: Not reported

Affiliation Address: 3737 STEVENS CREEK BOULEVARD

Affiliation City: SANTA CLARA

Affiliation State: CA

Affiliation Country: Not reported Affiliation Zip: 95051 Affiliation Phone: Not reported

Affiliation Type Desc: Legal Owner Entity Name: Sonic Automotive Entity Title: Not reported

Affiliation Address: 4401 COLWICK ROAD

Affiliation City: CHARLOTTE

Affiliation State: CA

Affiliation Country: **United States** Affiliation Zip: 28211

Affiliation Phone: (704) 566-2400

Affiliation Type Desc: Operator

Sonic Automotive **Entity Name:** Entity Title: Not reported Affiliation Address: Not reported Affiliation City: Not reported Affiliation State: Not reported Affiliation Country: Not reported Not reported Affiliation Zip: (408) 244-1000 Affiliation Phone:

Parent Corporation Affiliation Type Desc: **Entity Name:** Sonic Automotive - NCA

Entity Title: Not reported Not reported Affiliation Address: Affiliation City: Not reported Affiliation State: Not reported Affiliation Country: Not reported Affiliation Zip: Not reported Affiliation Phone: Not reported

G48 **M S ARCO** U004265958 N/A

SW **401 S SARATOGA AVE SAN JOSE, CA 95129** < 1/8

0.103 mi.

545 ft. Site 10 of 29 in cluster G

UST: Relative: Higher Name:

401 S SARATOGA AVE Address: Actual: City,State,Zip: SAN JOSE, CA 95129 142 ft.

Facility ID: Not reported

> Permitting Agency: Santa Clara County Environmental Health

M S ARCO

Latitude: 37.32047 Longitude: -121.97272

Direction Distance

EDR ID Number Elevation **EPA ID Number** Site Database(s)

G49 J R ARCO AM PM **EDR Hist Auto** 1020191961 N/A

SW **401 SARATOGA AVE** < 1/8 **SAN JOSE, CA 95129**

0.103 mi.

545 ft. Site 11 of 29 in cluster G

Relative: Higher

EDR Hist Auto

Year: Name: Type: Actual:

1969 WAIDS ARCO SERVICE STATION 142 ft.

Gasoline Service Stations 1970 WAIDS ARCO SERVICE STATION Gasoline Service Stations 1971 WAIDS ARCO SERVICE STATION Gasoline Service Stations 1972 **Gasoline Service Stations** WAIDS ARCO SERVICE STATION J R & FEL ARCO STATION 1986 Gasoline Service Stations 1987 J R ARCO AM PM Gasoline Service Stations 1988 J R ARCO AM PM Gasoline Service Stations 1989 J R ARCO AM PM Gasoline Service Stations 1990 J R ARCO AM PM

Gasoline Service Stations J R ARCO AM PM 1991 Gasoline Service Stations 1992 J R ARCO AM PM Gasoline Service Stations 1993 J R ARCO AM PM Gasoline Service Stations 1994 J R ARCO AM PM **Gasoline Service Stations** 1995 Gasoline Service Stations J R ARCO AM PM J R ARCO AM PM 1996 Gasoline Service Stations 1997 J R ARCO AM PM Gasoline Service Stations

1998 J R ARCO AM PM Gasoline Service Stations 1999 J R ARCO AM PM Gasoline Service Stations 2000 J R ARCO AM/PM MINI MARKET Gasoline Service Stations 2001 J R ARCO AM/PM MINI MARKET Gasoline Service Stations 2002 J R ARCO AM/PM MINI MARKET **Gasoline Service Stations** 2003 J R ARCO AM/PM MINI MARKET Gasoline Service Stations 2004 J R ARCO AM/PM MINI MARKET Gasoline Service Stations 2005 J R ARCO AM/PM MINI MARKET **Gasoline Service Stations** 2006 J R ARCO AM/PM MINI MARKET Gasoline Service Stations 2007 J R ARCO AM PM MINI MARKET Gasoline Service Stations 2008 J R ARCO AM PM MINI MARKET **Gasoline Service Stations** 2009 J R ARCO AM PM MINI MARKET **Gasoline Service Stations** J R ARCO AM PM MINI MARKET 2010 **Gasoline Service Stations**

2011 **RJP ARCO** Gasoline Service Stations, NEC 2011 J R ARCO AM PM MINI MARKET **Gasoline Service Stations**

2012 J R ARCO AM PM MINI MARKET Gasoline Service Stations 2012 **RJP ARCO** Gasoline Service Stations, NEC 2013 J R ARCO AM PM MINI MARKET Gasoline Service Stations

2013 **RJP ARCO** Gasoline Service Stations, NEC 2014 **RJP ARCO** Gasoline Service Stations, NEC J R ARCO AM PM MINI MARKET 2014 Gasoline Service Stations

G50 **CHEVRON STATION #94304** SW **404 SARATOGA AV** < 1/8 **SAN JOSE, CA 95129**

545 ft. Site 12 of 29 in cluster G

0.103 mi.

UST: Relative: Higher CHEVRON STATION #94304 Name: Address: 404 SARATOGA AV Actual: City, State, Zip: SAN JOSE, CA 95129 142 ft.

> Facility ID: FA0259420

Permitting Agency: Santa Clara County Environmental Health

Latitude: 37.32045 U004264594

N/A

UST

Direction Distance

EDR ID Number Elevation Site Database(s) **EPA ID Number**

CHEVRON STATION #94304 (Continued)

U004264594

HIST UST

Longitude: -121.97157

S104541950 G51 **USA PETROLEUM COMPANY 184** LUST SW **404 S SARATOGA AVENUE HIST LUST** N/A

SAN JOSE, CA 94129 < 1/8

0.103 mi.

545 ft. Site 13 of 29 in cluster G

Relative: LUST REG 2:

Higher Region: 2

Facility Id: Not reported Actual:

Facility Status: Pollution Characterization 142 ft.

Case Number: 07S1W16J03f How Discovered: Not reported Leak Cause: Not reported Leak Source: Not reported Date Leak Confirmed: Not reported Oversight Program: LUST

Prelim. Site Assesment Wokplan Submitted: Not reported Preliminary Site Assesment Began: 4/16/1992 Pollution Characterization Began: 7/8/1992 Pollution Remediation Plan Submitted: Not reported Date Remediation Action Underway: Not reported Date Post Remedial Action Monitoring Began: Not reported

LUST SANTA CLARA:

Name: CHEVRON #9-4304 Address: 404 S SARATOGA AVE

SAN JOSE, CA City,State,Zip: Region: SANTA CLARA SCVWD ID: 07S1W16J03F Date Closed: Not reported 07S1W16J03F EDR Link ID:

HIST LUST SANTA CLARA:

Name: Chevron #9-4304 404 S Saratoga Ave Address:

San Jose City: SANTA CLARA Region:

Region Code:

SCVWD ID: 07S1W16J03 Oversite Agency: SCVWD

1992-06-04 00:00:00 Date Listed: Closed Date: Not reported

HIST UST:

USA PETROLEUM COMPANY 184 Name: 404 S SARATOGA AVENUE Address:

City,State,Zip: SAN JOSE, CA 94129

File Number: 00020A66

URL: http://geotracker.waterboards.ca.gov/ustpdfs/pdf/00020A66.pdf

Region: Not reported Facility ID: Not reported Facility Type: Not reported Not reported Other Type: Contact Name: Not reported

Direction Distance

EDR ID Number Elevation Site Database(s) **EPA ID Number**

USA PETROLEUM COMPANY 184 (Continued)

S104541950

Telephone: Not reported Not reported Owner Name: Not reported Owner Address: Owner City,St,Zip: Not reported Total Tanks: Not reported

Tank Num: Not reported Container Num: Not reported Year Installed: Not reported Tank Capacity: Not reported Tank Used for: Not reported Type of Fuel: Not reported Container Construction Thickness: Not reported Leak Detection: Not reported

Click here for Geo Tracker PDF:

G52 **OILSTOP INC RCRA NonGen / NLR** 1024795486 **404 SARATOGA AVE** SW CAL000163596 < 1/8 **SAN JOSE, CA 95129**

0.103 mi.

545 ft. Site 14 of 29 in cluster G

Relative: RCRA NonGen / NLR:

Higher Date form received by agency: 1996-06-13 00:00:00.0 **OILSTOP INC** Facility name: Actual: Facility address: 404 SARATOGA AVE 142 ft. SAN JOSE, CA 95129-0000

CAL000163596

EPA ID: 5330 OLD REDWOOD HWY Mailing address:

SUITE C

PETALUMA, CA 94954-0000

KEN SWISHER Contact:

5330 OLD REDWOOD HWY SUITE C Contact address:

PETALUMA, CA 94954

Contact country: Not reported Contact telephone: 520-940-4044

KSWISHER@OILSTOPINC.COM Contact email:

EPA Region: 09

Classification: Non-Generator

Description: Handler: Non-Generators do not presently generate hazardous waste

Owner/Operator Summary:

Owner/Op end date:

OIL STOP INC Owner/operator name:

Owner/operator address: 5330 OLD REDWOOD HWY SUITE C

Not reported

PETALUMA, CA 94954

Owner/operator country: Not reported Owner/operator telephone: 707-586-1399 Owner/operator email: Not reported Owner/operator fax: Not reported Owner/operator extension: Not reported Legal status: Other Owner Owner/Operator Type: Owner/Op start date: Not reported

KEN SWISHER Owner/operator name:

Direction Distance

EDR ID Number Elevation Site Database(s) **EPA ID Number**

OILSTOP INC (Continued) 1024795486

Owner/operator address: 5330 OLD REDWOOD HWY SUITE C

PETALUMA, CA 94954

Not reported Owner/operator country: Owner/operator telephone: 520-940-4044 Owner/operator email: Not reported Owner/operator fax: Not reported Owner/operator extension: Not reported Legal status: Other Owner/Operator Type: Operator Owner/Op start date: Not reported Owner/Op end date: Not reported

Handler Activities Summary:

U.S. importer of hazardous waste: No Mixed waste (haz. and radioactive): No Recycler of hazardous waste: No Transporter of hazardous waste: Yes Treater, storer or disposer of HW: No Underground injection activity: No On-site burner exemption: No Furnace exemption: Nο Used oil fuel burner: No Used oil processor: No User oil refiner: No Used oil fuel marketer to burner: No Used oil Specification marketer: No Used oil transfer facility: No Used oil transporter: No

Violation Status: No violations found

G53 M&S ARCO DBA ROYAL GAS RCRA NonGen / NLR 1024847269

SW **401 SARATOGA AVE SAN JOSE, CA 95129** < 1/8 0.103 mi.

545 ft. Site 15 of 29 in cluster G

Relative: RCRA NonGen / NLR:

Higher Date form received by agency: 2014-11-05 00:00:00.0 Facility name: M&S ARCO DBA ROYAL GAS

Actual:

Facility address: 401 SARATOGA AVE 142 ft.

SAN JOSE, CA 95129 EPA ID: CAL000401979

ACHYUT (AMU) Contact: Contact address: 401 SARATOGA AVE SAN JOSE, CA 95129

Contact country: Not reported Contact telephone: 203-809-8665

MSPORTDIV@YAHOO.COM Contact email:

EPA Region: 09

Classification: Non-Generator

Description: Handler: Non-Generators do not presently generate hazardous waste

Owner/Operator Summary:

Owner/operator name: ACHYUT (AMU) Owner/operator address: 401 SARATOGA AVE SAN JOSE, CA 95129

Owner/operator country: Not reported CAL000401979

Direction Distance Elevation

evation Site Database(s) EPA ID Number

M&S ARCO DBA ROYAL GAS (Continued)

1024847269

EDR ID Number

Owner/operator telephone: 203-809-8665 Owner/operator email: Not reported Not reported Owner/operator fax: Owner/operator extension: Not reported Legal status: Other Owner/Operator Type: Operator Owner/Op start date: Not reported Owner/Op end date: Not reported

Owner/operator name: MANUBHAI TANDEL
Owner/operator address: 4021 PACIFIC BLVD

SAN MATEO, CA 94403

Owner/operator country: Not reported Owner/operator telephone: 650-345-0727 Owner/operator email: Not reported Owner/operator fax: Not reported Not reported Owner/operator extension: Legal status: Other Owner/Operator Type: Owner Owner/Op start date: Not reported Owner/Op end date: Not reported

Handler Activities Summary:

U.S. importer of hazardous waste: No Mixed waste (haz. and radioactive): No Recycler of hazardous waste: Nο Transporter of hazardous waste: Yes Treater, storer or disposer of HW: No Underground injection activity: No On-site burner exemption: No Furnace exemption: Nο Used oil fuel burner: No Used oil processor: No User oil refiner: No Used oil fuel marketer to burner: No Used oil Specification marketer: No Used oil transfer facility: No Used oil transporter: No

Violation Status: No violations found

G54 CHEVRON STATIONS INC SW 404 SARATOGA AVE < 1/8 SAN JOSE, CA 95129

0.103 mi.

545 ft. Site 16 of 29 in cluster G

Relative: Higher EDR Hist Auto

Actual: Year: Name: Type: 142 ft. 1993 AMERICAN PERSONNEL SERVICES Gasoline Service Stations

1994 AMERICAN PERSONNEL SERVICES **Gasoline Service Stations** AMERICAN PERSONNEL SERVICES 1995 **Gasoline Service Stations** 1996 CHEVRON STATIONS INC Gasoline Service Stations CHEVRON STATIONS INC Gasoline Service Stations 1997 1998 **CHEVRON STATIONS INC** Gasoline Service Stations 1999 **CHEVRON STATIONS INC** Gasoline Service Stations 2000 **CHEVRON STATIONS INC** Gasoline Service Stations

1022047840

N/A

EDR Hist Auto

Direction Distance

EDR ID Number Elevation Site Database(s) **EPA ID Number**

CHEVRON STATIONS INC (Continued)

1022047840

2001	CHEVRON STATIONS INC	Gasoline Service Stations
2002	CHEVRON STATIONS INC	Gasoline Service Stations
2003	CHEVRON STATIONS INC	Gasoline Service Stations
2004	OILSTOP DRIVE THRU OIL CHANGE	General Automotive Repair Shops
2004	CHEVRON STATIONS INC	Gasoline Service Stations
2005	OILSTOP DRIVE THRU OIL CHANGE	General Automotive Repair Shops
2005	CHEVRON STATIONS INC	Gasoline Service Stations, NEC
2006	OILSTOP DRIVE THRU OIL CHANGE	General Automotive Repair Shops
2006	CHEVRON STATIONS INC	Gasoline Service Stations, NEC
2007	OILSTOP DRIVE THRU OIL CHANGE	General Automotive Repair Shops
2007	CHEVRON STATIONS INC	Gasoline Service Stations, NEC
2008	CHEVRON STATIONS INC	Gasoline Service Stations, NEC
2008	OILSTOP DRIVE THRU OIL CHANGE	General Automotive Repair Shops
2009	OILSTOP DRIVE THRU OIL CHANGE	General Automotive Repair Shops
2009	CHEVRON STATIONS INC	Gasoline Service Stations, NEC
2010	CHEVRON STATIONS INC	Gasoline Service Stations, NEC
2010	OILSTOP DRIVE THRU OIL CHANGE	General Automotive Repair Shops
2011	CHEVRON STATIONS INC	Gasoline Service Stations, NEC
2011	OILSTOP DRIVE THRU OIL CHANGE	General Automotive Repair Shops
2012	OILSTOP DRIVE THRU OIL CHANGE	General Automotive Repair Shops
2012	CHEVRON STATIONS INC	Gasoline Service Stations, NEC
2013	CHEVRON STATIONS INC	Gasoline Service Stations, NEC
2013	OILSTOP DRIVE THRU OIL CHANGE	General Automotive Repair Shops
2014	CHEVRON STATIONS INC	Gasoline Service Stations, NEC
2014	OIL STOP INC	General Automotive Repair Shops

G55 ARCO #2134 LUST S103950624 HIST LUST N/A

SW **401 S SARATOGA AVE SAN JOSE, CA 95129** < 1/8 0.103 mi.

545 ft. Site 17 of 29 in cluster G

Relative: Higher

LUST REG 2: Region: 2 Actual:

142 ft. Facility Id: Not reported

Facility Status: Case Closed Case Number: 07S1W16J01f How Discovered: Not reported Leak Cause: Not reported Leak Source: Not reported Date Leak Confirmed: Not reported LUST Oversight Program:

Prelim. Site Assesment Wokplan Submitted: Not reported Preliminary Site Assesment Began: 5/24/1991 12/2/1991 Pollution Characterization Began: Pollution Remediation Plan Submitted: Not reported Date Remediation Action Underway: Not reported Date Post Remedial Action Monitoring Began: Not reported

LUST SANTA CLARA:

Name: ARCO #2134

401 S SARATOGA AVE Address:

City,State,Zip: SAN JOSE, CA Region: SANTA CLARA SCVWD ID: 07S1W16J01F Date Closed: 11/12/1999

HIST UST

HAZNET CERS

CUPA Listings

Direction Distance

EDR ID Number Elevation Site Database(s) **EPA ID Number**

ARCO #2134 (Continued) S103950624

EDR Link ID: 07S1W16J01F

LUST:

Name: ARCO #2134

Address: 401 S SARATOGA AVE **SAN JOSE, CA 95129** City, State, Zip: SANTA CLARA COUNTY LOP Lead Agency:

Case Type: **LUST Cleanup Site**

Geo Track: http://geotracker.waterboards.ca.gov/profile_report.asp?global_id=T0608500177

Global Id: T0608500177 37.3204480700503 Latitude: Longitude: -121.972725391388 Status: Completed - Case Closed

Status Date: 11/12/1999 Case Worker: UST Not reported RB Case Number:

SANTA CLARA COUNTY LOP Local Agency:

File Location: All Files are on GeoTracker or in the Local Agency Database

Local Case Number: Not reported

Potential Media Affect: Other Groundwater (uses other than drinking water)

Potential Contaminants of Concern: Gasoline Site History: Not reported

LUST:

Global Id: T0608500177

Regional Board Caseworker Contact Type: Contact Name: Regional Water Board

SAN FRANCISCO BAY RWQCB (REGION 2) Organization Name:

1515 CLAY ST SUITE 1400 Address:

City: OAKLAND Not reported Email: Phone Number: Not reported

Global Id: T0608500177

Local Agency Caseworker Contact Type: Contact Name: **UST CASE WORKER** Organization Name: SANTA CLARA COUNTY LOP Address: 1555 Berger Drive, Suite 300

SAN JOSE City: Email: Not reported Phone Number: 4089183400

LUST:

Global Id: T0608500177 Action Type: **RESPONSE** 12/14/2005 Date:

Action: Well Destruction Report

T0608500177 Global Id: Action Type: **RESPONSE** 01/21/1999 Date:

Action: Other Report / Document

Global Id: T0608500177 Action Type: RESPONSE Date: 01/21/1999

Action: Other Report / Document

Direction Distance

EDR ID Number Elevation Site Database(s) **EPA ID Number**

ARCO #2134 (Continued) S103950624

Global Id: T0608500177 RESPONSE Action Type: 08/29/2003 Date:

Action: Soil and Water Investigation Report

Global Id: T0608500177 **RESPONSE** Action Type: Date: 08/16/1999

Action: Monitoring Report - Quarterly

T0608500177 Global Id: **RESPONSE** Action Type: 12/20/1996 Date:

Action: Monitoring Report - Quarterly

Global Id: T0608500177 **RESPONSE** Action Type: 01/21/1999 Date:

Action: Other Report / Document

Global Id: T0608500177 RESPONSE Action Type: Date: 01/01/2002 Action: Correspondence

Global Id: T0608500177 Action Type: REMEDIATION Date: 04/07/1994

Ex Situ Physical/Chemical Treatment (other than P&T, SVE, or Excavation) Action:

Global Id: T0608500177 Action Type: REMEDIATION Date: 04/07/1994

Action: Soil Vapor Extraction (SVE)

Global Id: T0608500177 Action Type: **ENFORCEMENT** Date: 11/12/1999

Closure/No Further Action Letter Action:

T0608500177 Global Id: Action Type: Other Date: 10/05/1987 Leak Reported Action:

Global Id: T0608500177 Action Type: **RESPONSE** Date: 10/31/1999

Action: Monitoring Report - Quarterly

T0608500177 Global Id: Action Type: **ENFORCEMENT** Date: 03/04/1991

Action: Notice of Responsibility - #39579

Global Id: T0608500177 Action Type: **ENFORCEMENT**

Direction Distance

Elevation Site Database(s) EPA ID Number

ARCO #2134 (Continued) \$103950624

Date: 08/12/1999

Action: Staff Letter - #21945

 Global Id:
 T0608500177

 Action Type:
 ENFORCEMENT

 Date:
 12/18/1996

Action: Staff Letter - #22114

LUST:

Global Id: T0608500177

Status: Open - Case Begin Date

Status Date: 10/05/1987

Global Id: T0608500177

Status: Open - Site Assessment

Status Date: 05/24/1991

Global Id: T0608500177

Status: Open - Site Assessment

Status Date: 12/02/1991

Global Id: T0608500177

Status: Completed - Case Closed

Status Date: 11/12/1999

HIST LUST SANTA CLARA:

Name: Arco #2134

Address: 401 S Saratoga Ave

City: San Jose Region: SANTA CLARA

Region Code: 2

SCVWD ID: 07S1W16J01 Oversite Agency: SCVWD

Date Listed: 1988-01-01 00:00:00 Closed Date: 1999-11-12 00:00:00

HIST UST:

Name: ANACLETO M PONCE JR
Address: 401 S SARATOGA AVE
City,State,Zip: SAN JOSE, CA 95129

File Number: 0002CE0D

URL: http://geotracker.waterboards.ca.gov/ustpdfs/pdf/0002CE0D.pdf

Region: Not reported Facility ID: Not reported Facility Type: Not reported Other Type: Not reported Contact Name: Not reported Telephone: Not reported Owner Name: Not reported Owner Address: Not reported Owner City,St,Zip: Not reported Total Tanks: Not reported

Tank Num: Not reported Container Num: Not reported

EDR ID Number

Direction Distance

Elevation Site Database(s) EPA ID Number

ARCO #2134 (Continued) \$103950624

Year Installed:

Tank Capacity:

Tank Used for:

Type of Fuel:

Container Construction Thickness:

Leak Detection:

Not reported

Not reported

Not reported

Not reported

Not reported

Click here for Geo Tracker PDF:

CUPA SANTA CLARA:

Name: M & S ARCO

Address: 401 S SARATOGA AV
City,State,Zip: SAN JOSE, CA 95129

Region: SANTA CLARA

PE#: 2202

Program Description: GENERATES < 100 KG/YR

 Latitude:
 37.3204629

 Longitude:
 -121.97269

 Record ID:
 PR0392546

 Facility ID:
 FA0265816

Name: M & S ARCO
Address: 401 S SARATOGA AV
City,State,Zip: SAN JOSE, CA 95129
Region: SANTA CLARA
PE#: Not reported

Program Description: HMBP FACILITY, 1-3 CHEMICALS

 Latitude:
 37.3204629

 Longitude:
 -121.97269

 Record ID:
 PR0395923

 Facility ID:
 FA0265816

HAZNET:

Name: KAG - WEST

Address: 401 S. SARATOGA AVE City,State,Zip: SAN JOSE, CA 95129

Year: 2016

GEPAID: CAC002879876
Contact: CHRIS NEU
Telephone: 9168463300
Mailing Name: Not reported

Mailing Address: 401 S. SARATOGA AVE Mailing City, St, Zip: SAN JOSE, CA 95129

Gen County: Santa Clara TSD EPA ID: UTD981552177

TSD County: 99 Tons: 0.51

CA Waste Code: 343-Unspecified organic liquid mixture

Method: H040-Incineration--Thermal Destruction Other Than Use As A Fuel

Facility County: Santa Clara

CERS:

Name: ARCO #2134

Address: 401 S SARATOGA AVE City,State,Zip: SAN JOSE, CA 95129

Site ID: 212107

MAP FINDINGS Map ID

Direction Distance

EDR ID Number Elevation Site Database(s) **EPA ID Number**

ARCO #2134 (Continued) S103950624

CERS ID: T0608500177

Leaking Underground Storage Tank Cleanup Site **CERS** Description:

Affiliation:

Local Agency Caseworker Affiliation Type Desc:

Entity Name: UST CASE WORKER - SANTA CLARA COUNTY LOP

Entity Title: Not reported

Affiliation Address: 1555 Berger Drive, Suite 300

Affiliation City: SAN JOSE Affiliation State: CA Affiliation Country: Not reported

Not reported Affiliation Zip: Affiliation Phone: 4089183400

Affiliation Type Desc: Regional Board Caseworker

Entity Name: Regional Water Board - SAN FRANCISCO BAY RWQCB (REGION 2)

Entity Title: Not reported

Affiliation Address: 1515 CLAY ST SUITE 1400

Affiliation City: OAKLAND Affiliation State: CA

Affiliation Country: Not reported Affiliation Zip: Not reported Affiliation Phone: Not reported

G56 CERS HAZ WASTE \$121742820 **M S ARCO CERS** N/A

M S ARCO

SW **401 S SARATOGA AVE** < 1/8 **SAN JOSE, CA 95129**

0.103 mi.

545 ft. Site 18 of 29 in cluster G

Relative: **CERS HAZ WASTE:**

Higher Name:

401 S SARATOGA AVE Address: Actual: SAN JOSE, CA 95129 City,State,Zip: 142 ft.

Site ID: 131981 CERS ID: 10352638

CERS Description: Hazardous Waste Generator

CERS:

Name: M S ARCO

401 S SARATOGA AVE Address: City, State, Zip: **SAN JOSE, CA 95129**

Site ID: 131981 CERS ID: 10352638

CERS Description: Chemical Storage Facilities

Violations:

Site ID: 131981 Site Name: M S ARCO Violation Date: 12-03-2013

HSC 6.95 25505(a) - California Health and Safety Code, Chapter 6.95, Citation:

Section(s) 25505(a)

Violation Description: Owner/Operator failed to complete and/or submit a Hazardous Materials

Business Plan when storing hazardous materials at or above the

thresholds quantities of 55 gallons/500 lbs/200 cubic feet.

Violation Notes: Facility has not properly submitted a business plan for the reportable

chemicals (gasoline, propane) it owns on site. The business plan must

Distance Elevation Site

Database(s)

M S ARCO (Continued) S121742820

be electronically submitted via CERS. "Getting Started on CERS" handout was provided. Your CERS account ID number is 10352638. A hazardous materials business plan (HMBP) has been previously electronically submitted for BP West Coast Products LLC under CERS account # 10352641. However, the chemicals on site are owned by RJP ARCO AM/PM and the on-site employees are employed by RJP ARCO AM/PM and not BP West coast LLC. Therefore, the HMBP must be submitted by

RJP ARCO AM/PM. DISREGARD CORRECTIVE ACTION TEXT, BELOW REGARDING SUBMITTAL OF HARD COPY FORMS. SEE www.EHinfo.org/hazmat FOR DETAILS REGARDING ELECTRONIC REPORTING REQUIREMENTS. SUBMIT A HMBP WITHIN 30 DAYS USING THE CALIFORNIA ENVIRONMENTAL REPORTING SYSTEM (CERS)

EDR ID Number

EPA ID Number

WEBSITE AT http://cers.calepa.ca.gov. Santa Clara County Environmental Health

Violation Program: HW
Violation Source: CERS

Violation Division:

 Site ID:
 131981

 Site Name:
 M S ARCO

 Violation Date:
 11-15-2016

Citation: HSC 6.95 25508.2 - California Health and Safety Code, Chapter 6.95,

Section(s) 25508.2

Violation Description: Failure to annually review and electronically certify that the

business plan is complete and accurate on or before the annual due

date.

Violation Notes: HMBP was last electronically submitted in CERS on 8/15/2015.

Violation Division: Santa Clara County Environmental Health

Violation Program: HMRRP Violation Source: CERS

 Site ID:
 131981

 Site Name:
 M S ARCO

 Violation Date:
 12-03-2013

Citation: 40 CFR 1 262.34(d)(5)(ii) - U.S. Code of Federal Regulations, Title

40, Chapter 1, Section(s) 262.34(d)(5)(ii)

Violation Description: Failure to post, next to the telephone, Emergency Information (SQG)

containing the location of emergency equipment, contact names and

numbers.

Violation Notes: Returned to compliance on 12/03/2013. Emergency procedures were not

posted. Manager posted the procedures during the inspection. No

further action is required.

Violation Division: Santa Clara County Environmental Health

Violation Program: HW Violation Source: CERS

 Site ID:
 131981

 Site Name:
 M S ARCO

 Violation Date:
 12-03-2013

Citation: 22 CCR 23 66273.34 - California Code of Regulations, Title 22, Chapter

23, Section(s) 66273.34

Violation Description: Failure to properly label the following categories of universal waste

as: 1) Each batteries or the container in which the batteries are contained as "Universal Waste-Battery(ies)". 2) Each mercury-containing equipment or the container in which the mercury-containing equipment is contained as "Universal Waste-Mercury-Containing Equipment". 3) Each Florescent lamp or the

container or package in which the lamps are contained as "Universal Waste-Lamp(s)". 4) Each electronic devices or the container or pallet

Distance EDR ID Number
Elevation Site EDR ID Number
EDR ID Number

M S ARCO (Continued) S121742820

in or on which the electronic devices are contained as "Universal Waste-Electronic Device(s)". 5) Each CRTs or the container or pallet in or on which the CRTs are contained as "Universal Waste-CRT(s)". 6) A container of CRT glass shall be labeled or marked clearly with the following phrase: "Universal Waste-CRT glass". 7) In lieu of labeling individual electronic devices, CRTs, and/or containers of CRT glass pursuant to subsections d) through f) of this section, a universal waste handler may combine, package, and accumulate those universal

wastes in appropriate containers or within a designated area demarcated by boundaries that are clearly labeled with the applicable portion(s) of the following phrase: "Universal Waste-Electronic Device(s)/Universal Waste - CRT(s)/Universal Waste-CRT Glass". Universal Waste tube container in the rest room was incompletely

Violation Notes: Universal Waste tube container in the rest room was incompletely labeled. Label the type of waste and the generator name and address on

the label provided to you and stick it on the box.

Violation Division: Santa Clara County Environmental Health

Violation Program: HW
Violation Source: CERS

 Site ID:
 131981

 Site Name:
 M S ARCO

 Violation Date:
 11-15-2016

Citation: HSC 6.95 25505.1 - California Health and Safety Code, Chapter 6.95,

Section(s) 25505.1

Violation Description: Failure to notify property owner in writing that the business is

subject to the business plan program and has complied with its

provisions.

Violation Notes: Property Owner Notification Letter has not been sent by the business

to the property owner.

Violation Division: Santa Clara County Environmental Health

Violation Program: HMRRP Violation Source: CERS

Evaluation:

Eval General Type: Compliance Evaluation Inspection

Eval Date: 11-15-2016

Violations Found: Yes

Eval Type: Routine done by local agency

Eval Notes: A walkthrough and paperwork review was performed on this date.

Facility has two reportable chemicals: 40,000 gallons of gasoline 53

gallons of liquid nitrogen (>1000 cu. ft.) Facility had

below-threshold chemical 1X 30-gallon drum of contaminated waste absorbent. On-site propane is non-reportable because of the retail exemption. Training is preformed annually and is documented. Facility

is properly permitted for this level of reportable chemicals.

Eval Division: Santa Clara County Environmental Health

Eval Program: HMRRP Eval Source: CERS

Eval General Type: Compliance Evaluation Inspection

Eval Date: 12-03-2013

Violations Found: No

Eval Type: Routine done by local agency

Eval Notes: Facility has a current permit for a business plan filed electronically

in CERS in account # 10352641 in May of 2013. Onsite chemicals are not owned by BP West Coast Products LLC and on-site employees that will be responsible for implementing the emergercy response plan are not

Direction Distance

EDR ID Number Elevation **EPA ID Number** Site Database(s)

M S ARCO (Continued) S121742820

> employed by BP West Coast Products LLC. So, the business plan for this address should be submitted under CERS account ID # 10352638 for RJP ARCO AM/PM instead. The business plan permit at this address witll be switched from BP West Coast Products (FA0261977) to RJP ARCO AM/PM

(FA0265816).

Eval Division: Santa Clara County Environmental Health

HMRRP Eval Program: Eval Source: **CERS**

Eval General Type: Compliance Evaluation Inspection

Eval Date: 12-03-2013 Violations Found: Yes

Eval Type: Routine done by local agency

Eval Notes: Manifests were reviewed since last inspection and all documentation

> was in order. EPA ID# CAL000345366 is "Active". Fire extinguishers were current. Spill control equipment was available for use. Hazardous Waste training is current. Your hazardous materials business plan permit for this address is currently held by BP West Coast Products LLC and should be held by your business entity. This business plan permit will be switched from BP West Coast Products LLC to RJP ARCO

AM/PM. EFFECTIVE JANUARY 1, 2013, STATE LAW REQUIRES THAT HAZARDOUS MATERIALS BUSINESS PLAN (HMBP), HAZARDOUS WASTE TIERED PERMIT, AND CERTAIN UNDERGROUND STORAGE TANK (UST) SUBMITTALS (i.e., OPERATING

PERMIT APPLICATIONS AND UST MONITORING PLANS) BE SUBMITTED ELECTRONICALLY VIA THE CALIFORNIA ENVIRONMENTAL REPORTING SYSTEM (CERS) WEBSITE AT http://cers.calepa.ca.gov. HARD COPIES ARE NO LONGER ALLOWED FOR THOSE SUBMITTALS, SO PLEASE DISREGARD ANY PRE-PRINTED

CORRECTIVE ACTION TEXT IN THIS [Truncated]

Eval Division: Santa Clara County Environmental Health

HWEval Program: **CERS** Eval Source:

Eval General Type: Compliance Evaluation Inspection

Eval Date: 11-15-2016

Violations Found: Nο

Eval Type: Routine done by local agency

A walkthrough and paperwork review occurred on this date. EPA ID **Eval Notes:**

number CAL000401979 is ACTIVE. Manifests were reviewed and were proper. Training has been performed and documented Fire extinguishers were properly charged. Spill control equipment is available. 1 x 30 gallon contaminated debris waste container was closed and labeled.

Eval Division: Santa Clara County Environmental Health

Eval Program: HW **Eval Source: CERS**

Enforcement Action:

Site ID: 131981 Site Name: M S ARCO

Site Address: 401 S SARATOGA AVE

Site City: SAN JOSE 95129 Site Zip: Enf Action Date: 12-03-2013

Enf Action Type: Notice of Violation (Unified Program)

Enf Action Description: Notice of Violation Issued by the Inspector at the Time of Inspection

Enf Action Notes: Not reported

Enf Action Division: Santa Clara County Environmental Health

Enf Action Program: HW

Direction Distance

Elevation Site Database(s) EPA ID Number

M S ARCO (Continued) S121742820

Enf Action Source: CERS

Affiliation:

Affiliation Type Desc: Operator

Entity Name: ROYAL GAS ZONE, INC.

Entity Title: Not reported
Affiliation Address: Not reported
Affiliation City: Not reported
Affiliation State: Not reported
Affiliation Country: Not reported
Affiliation Zip: Not reported
Affiliation Phone: (408) 247-9595

Affiliation Type Desc: CUPA District

Entity Name: Santa Clara County Environmental Health

Entity Title: Not reported

Affiliation Address: 1555 Berger Drive, Suite 300

Affiliation City: San Jose
Affiliation State: CA

Affiliation Country: Not reported
Affiliation Zip: 95112-2716
Affiliation Phone: (408) 918-3400

Affiliation Type Desc: Property Owner

Entity Name: BP WEST COAST PRODUCTS LLC

Entity Title: Not reported
Affiliation Address: PO BOX 6038
Affiliation City: ARTESIA
Affiliation State: CA

Affiliation Country: United States
Affiliation Zip: 90702

Affiliation Phone: (360) 371-1500

Affiliation Type Desc: Facility Mailing Address
Entity Name: Mailing Address
Entity Title: Not reported

Affiliation Address: 401 S SARATOGA AVE

Affiliation City: SAN JOSE
Affiliation State: CA
Affiliation Country: Not reported
Affiliation Zip: 95129
Affiliation Phone: Not reported

Affiliation Type Desc: Legal Owner

Entity Name: ROYAL GAS ZONE, INC.

Entity Title: Not reported

Affiliation Address: 401 S SARATOGA AVE

Affiliation City: SAN JOSE Affiliation State: CA

Affiliation Country: United States
Affiliation Zip: 95129

Affiliation Phone: (408) 247-9595

Affiliation Type Desc: Environmental Contact
Entity Name: MANUBHAI TANDEL
Entity Title: Not reported

Affiliation Address: 401 S SARATOGA AVE

MAP FINDINGS Map ID

Direction Distance

Elevation Site Database(s) **EPA ID Number**

Not reported

M S ARCO (Continued) S121742820

SAN JOSE Affiliation City: Affiliation State: CA Affiliation Country: Not reported Affiliation Zip: 95129

Affiliation Phone:

Identification Signer Affiliation Type Desc: Entity Name: MANUBHAI TANDEL

Entity Title: **PRESIDENT** Affiliation Address: Not reported Affiliation City: Not reported Affiliation State: Not reported Affiliation Country: Not reported Affiliation Zip: Not reported Affiliation Phone: Not reported

Affiliation Type Desc: Parent Corporation M S ARCO **Entity Name:** Entity Title: Not reported Affiliation Address: Not reported Affiliation City: Not reported Affiliation State: Not reported Affiliation Country: Not reported Affiliation Zip: Not reported Affiliation Phone: Not reported

CHEVRON USA INC

404 SARATOGA AVE A

CHEVRON USA INC G57 SW **404 SARATOGA AVE A** < 1/8 **SAN JOSE, CA 95129**

0.103 mi.

545 ft. Site 19 of 29 in cluster G

Relative:

Actual:

SWEEPS UST: Higher Name:

142 ft. City: SAN JOSE

Address:

Status: Active 400224 Comp Number: Number:

Board Of Equalization: Not reported Referral Date: 09-30-92 09-08-92 Action Date: Created Date: 02-29-88 Owner Tank Id: Not reported

43-060-400224-000004 SWRCB Tank Id:

Tank Status: Α 12000 Capacity: Not reported Active Date: Tank Use: M.V. FUEL

STG:

Content: REG UNLEADED

Number Of Tanks:

Name: CHEVRON USA INC Address: 404 SARATOGA AVE A

SAN JOSE City: Status: Active

SWEEPS UST

S106924378

N/A

MAP FINDINGS Map ID

Direction Distance

Elevation Site Database(s) **EPA ID Number**

CHEVRON USA INC (Continued)

Comp Number: 400224 9 Number:

Board Of Equalization: Not reported Referral Date: 09-30-92 Action Date: 09-08-92 Created Date: 02-29-88 Not reported Owner Tank Id:

SWRCB Tank Id: 43-060-400224-000005

Tank Status: Α Capacity: 12000 Active Date: Not reported M.V. FUEL Tank Use:

STG:

Content: **REG UNLEADED** Number Of Tanks: Not reported

CHEVRON USA INC Name: 404 SARATOGA AVE A Address:

City: SAN JOSE Status: Active Comp Number: 400224 9

Number:

Board Of Equalization: Not reported Referral Date: 09-30-92 09-08-92 Action Date: Created Date: 02-29-88 Owner Tank Id: Not reported

SWRCB Tank Id: 43-060-400224-000006

Tank Status: Capacity: 12000 Active Date: Not reported Tank Use: M.V. FUEL

STG:

REG UNLEADED Content: Number Of Tanks: Not reported

Name: CHEVRON USA INC Address: 404 SARATOGA AVE A

SAN JOSE City: Not reported Status: Comp Number: 400224 Number: Not reported Board Of Equalization: Not reported Not reported Referral Date: Not reported Action Date: Created Date: Not reported Owner Tank Id: Not reported

43-060-400224-000001 SWRCB Tank Id:

Tank Status: Not reported 12000 Capacity: Active Date: Not reported Tank Use: M.V. FUEL **PRODUCT** STG: Content: **LEADED**

Number Of Tanks: 3

Name: CHEVRON USA INC **EDR ID Number**

S106924378

Direction Distance

Elevation Site Database(s) EPA ID Number

CHEVRON USA INC (Continued)

S106924378

EDR ID Number

Address: 404 SARATOGA AVE A

SAN JOSE City: Not reported Status: Comp Number: 400224 Number: Not reported Board Of Equalization: Not reported Referral Date: Not reported Action Date: Not reported Created Date: Not reported Owner Tank Id: Not reported

SWRCB Tank Id: 43-060-400224-000002

Tank Status: Not reported
Capacity: 12000
Active Date: Not reported
Tank Use: M.V. FUEL
STG: PRODUCT
Content: LEADED
Number Of Tanks: Not reported

Name: CHEVRON USA INC Address: 404 SARATOGA AVE A

City: SAN JOSE Status: Not reported Comp Number: 400224 Number: Not reported Board Of Equalization: Not reported Referral Date: Not reported Action Date: Not reported Created Date: Not reported Owner Tank Id: Not reported

SWRCB Tank Id: 43-060-400224-000003

Tank Status: Not reported
Capacity: 12000
Active Date: Not reported
Tank Use: M.V. FUEL
STG: PRODUCT
Content: REG UNLEADED
Number Of Tanks: Not reported

G58 ARCO 02134 UST U004262462 SW 401 S SARATOGA AVE N/A

SW 401 S SARATOGA AVE < 1/8 SAN JOSE, CA 95129

0.103 mi.

545 ft. Site 20 of 29 in cluster G

Relative: UST: Higher Name:

 Actual:
 Address:
 401 S SARATOGA AVE

 142 ft.
 City,State,Zip:
 SAN JOSE, CA 95129

 Facility ID:
 43-000-261977

Permitting Agency: Santa Clara County Environmental Health

ARCO 02134

Latitude: 37.32047 Longitude: -121.97272

Direction Distance

Elevation Site Database(s) EPA ID Number

G59 BP WEST COAST PRODUCTS LLC 02134 RCRA NonGen / NLR 1024854202 SW 401 SARATOGA AVE CAL000414855

SW 401 SARATOGA AVE < 1/8 SAN JOSE, CA 95129

0.103 mi.

545 ft. Site 21 of 29 in cluster G

Relative: RCRA NonGen / NLR:

Higher Date form received by agency: 2016-03-04 00:00:00.0

Actual: Facility name: BP WEST COAST PRODUCTS LLC 02134

142 ft. Facility address: 401 SARATOGA AVE

SAN JOSE, CA 95129-1325

EPA ID: CAL000414855

Mailing address: 600 SW 39TH ST #275

RENTON, CA 98057

Contact: SARAH SAMUELS

Contact address: 4519 GRANDVIEW RD BLDG. 1

BLAINE, WA 98230-0000

Contact country: Not reported Contact telephone: 360-371-8111

Contact email: SARAH.SAMUELS@BP.COM

EPA Region: 09

Classification: Non-Generator

Description: Handler: Non-Generators do not presently generate hazardous waste

Owner/Operator Summary:

Owner/operator name: SARAH SAMUELS

Owner/operator address: 4519 GRANDVIEW RD BLDG. 1

BLAINE, WA 98230

Owner/operator country: Not reported
Owner/operator telephone: 360-371-8111
Owner/operator email: Not reported
Owner/operator fax: Not reported
Owner/operator extension: Not reported
Owner/operator extension: Other
Owner/Operator Type: Operator

Owner/Op end date: Not reported
Owner/Op end date: Not reported

Owner/operator name: BP PRODUCTS NORTH AMERICA

Owner/operator address: 4519 GRANDVIEW RD BLAINE, WA 98230

Not reported Owner/operator country: Owner/operator telephone: 360-371-8111 Owner/operator email: Not reported Owner/operator fax: Not reported Owner/operator extension: Not reported Other Legal status: Owner/Operator Type: Owner Owner/Op start date: Not reported Owner/Op end date: Not reported

Handler Activities Summary:

U.S. importer of hazardous waste: No Mixed waste (haz. and radioactive): No Recycler of hazardous waste: No Transporter of hazardous waste: Yes Treater, storer or disposer of HW: No Underground injection activity: No

Direction Distance

Elevation Site Database(s) EPA ID Number

BP WEST COAST PRODUCTS LLC 02134 (Continued)

1024854202

EDR ID Number

On-site burner exemption: No No Furnace exemption: Used oil fuel burner: No Used oil processor: No User oil refiner: No Used oil fuel marketer to burner: No Used oil Specification marketer: No Used oil transfer facility: Nο Used oil transporter: No

Violation Status: No violations found

G60 CHEVRON RCRA-SQG 1006804963

SW 404 SARATOGA AVE FINDS CAR000119008 < 1/8 SAN JOSE, CA 95129 ECHO

0.103 mi. HAZNET

545 ft. Site 22 of 29 in cluster G

Relative: RCRA-SQG:

Higher Date form received by agency: 2002-05-16 00:00:00.0

Actual: Facility name: CHEVRON STATION NO 94304

142 ft. Facility address: 404 SARATOGA AVE

SAN JOSE, CA 95129-1324

EPA ID: CAR000119008 Mailing address: P O BOX 6004

SAN RAMON, CA 94583

Contact: KATHY NORRIS
Contact address: P O BOX 6004

SAN RAMON, CA 94583

Contact country: US

Contact telephone: 925-842-5931 Contact email: Not reported

EPA Region: 09

Classification: Small Small Quantity Generator

Description: Handler: generates more than 100 and less than 1000 kg of hazardous

waste during any calendar month and accumulates less than 6000 kg of hazardous waste at any time; or generates 100 kg or less of hazardous waste during any calendar month, and accumulates more than 1000 kg of

hazardous waste at any time

Owner/Operator Summary:

Owner/operator name: CHEVRON PRODUCTS CO

Owner/operator address: P O BOX 6004

SAN RAMON, CA 94583

Owner/operator country: Not reported Owner/operator telephone: 925-842-5931 Owner/operator email: Not reported Owner/operator fax: Not reported Not reported Owner/operator extension: Legal status: Private Owner/Operator Type: Owner Owner/Op start date: Not reported Owner/Op end date: Not reported

Handler Activities Summary:

U.S. importer of hazardous waste: No Mixed waste (haz. and radioactive): No Recycler of hazardous waste: No

Direction Distance Elevation

ce EDR ID Number ion Site Database(s) EPA ID Number

CHEVRON (Continued) 1006804963

Transporter of hazardous waste: No Treater, storer or disposer of HW: No Underground injection activity: No On-site burner exemption: No Furnace exemption: No Used oil fuel burner: No Used oil processor: No User oil refiner: Nο Used oil fuel marketer to burner: No Used oil Specification marketer: No Used oil transfer facility: No Used oil transporter: No

Hazardous Waste Summary:

Waste code: D001

Waste name: IGNITABLE WASTE

. Waste code: D018
. Waste name: BENZENE

Violation Status: No violations found

FINDS:

Registry ID: 110013311031

Environmental Interest/Information System

California Hazardous Waste Tracking System - Datamart (HWTS-DATAMART) provides California with information on hazardous waste shipments for generators, transporters, and treatment, storage, and disposal facilities.

RCRAInfo is a national information system that supports the Resource Conservation and Recovery Act (RCRA) program through the tracking of events and activities related to facilities that generate, transport, and treat, store, or dispose of hazardous waste. RCRAInfo allows RCRA program staff to track the notification, permit, compliance, and corrective action activities required under RCRA.

STATE MASTER

UORS (California - Used Oil Recycling System). California Integrated Waste Management Board (CIWMB) helps communities establish and promote convenient collection opportunities for used oil and used oil filters.

<u>Click this hyperlink</u> while viewing on your computer to access additional FINDS: detail in the EDR Site Report.

ECHO:

Envid: 1006804963 Registry ID: 110013311031

DFR URL: http://echo.epa.gov/detailed-facility-report?fid=110013311031

HAZNET:

Direction Distance

Elevation Site Database(s) EPA ID Number

CHEVRON (Continued) 1006804963

Name: CHEVRON STATION NO 94304

Address: 404 SARATOGA AVE
City,State,Zip: SAN JOSE, CA 951291324

Year: 2017

GEPAID: CAR000119008
Contact: KWAME AWUKU
Telephone: 8773866044
Mailing Name: Not reported
Mailing Address: PO BOX 6004

Mailing City, St, Zip: SAN RAMON, CA 945830000

Gen County: Santa Clara
TSD EPA ID: CAD059494310
TSD County: Santa Clara
Tons: 0.3405

CA Waste Code: 352-Other organic solids

Method: H141-Storage, Bulking, And/Or Transfer Off Site--No Treatment/Reovery

(H010-H129) Or (H131-H135)

Facility County: Santa Clara

Name: CHEVRON STATION NO 94304

Address: 404 SARATOGA AVE City,State,Zip: SAN JOSE, CA 951291324

Year: 2017

GEPAID: CAR000119008
Contact: KWAME AWUKU
Telephone: 8773866044
Mailing Name: Not reported
Mailing Address: PO BOX 6004

Mailing City, St, Zip: SAN RAMON, CA 945830000

Gen County: Santa Clara
TSD EPA ID: CAD059494310
TSD County: Santa Clara
Tons: 0.1815

CA Waste Code: 134-Aqueous solution with total organic residues less than 10 percent Method: H141-Storage, Bulking, And/Or Transfer Off Site--No Treatment/Reovery

(H010-H129) Or (H131-H135)

Facility County: Santa Clara

Name: CHEVRON STATION NO 94304

Address: 404 SARATOGA AVE City,State,Zip: SAN JOSE, CA 951291324

Year: 2016

GEPAID: CAR000119008
Contact: KWAME AWUKU
Telephone: 8773866044
Mailing Name: Not reported
Mailing Address: PO BOX 6004

Mailing City, St, Zip: SAN RAMON, CA 945830000

Gen County: Santa Clara
TSD EPA ID: CAD059494310
TSD County: Santa Clara
Tons: 0.291

CA Waste Code: 134-Aqueous solution with total organic residues less than 10 percent Method: H141-Storage, Bulking, And/Or Transfer Off Site--No Treatment/Reovery

(H010-H129) Or (H131-H135)

Facility County: Santa Clara

Direction Distance

Elevation Site Database(s) EPA ID Number

CHEVRON (Continued) 1006804963

Name: CHEVRON STATION NO 94304

Address: 404 SARATOGA AVE City,State,Zip: SAN JOSE, CA 951291324

Year: 2016

GEPAID: CAR000119008
Contact: KWAME AWUKU
Telephone: 8773866044
Mailing Name: Not reported
Mailing Address: PO BOX 6004

Mailing City, St, Zip: SAN RAMON, CA 945830000

Gen County: Santa Clara
TSD EPA ID: CAD059494310
TSD County: Santa Clara
Tons: 0.077

CA Waste Code: 352-Other organic solids

Method: H141-Storage, Bulking, And/Or Transfer Off Site--No Treatment/Reovery

(H010-H129) Or (H131-H135)

Facility County: Santa Clara

Name: CHEVRON STATION NO 94304

Address: 404 SARATOGA AVE City,State,Zip: SAN JOSE, CA 951291324

Year: 2015

GEPAID: CAR000119008

Contact: KATHY NORRIS-SLUSHER

Telephone: 8773866044
Mailing Name: Not reported
Mailing Address: PO BOX 6004

Mailing City, St, Zip: SAN RAMON, CA 945830000

Gen County: Santa Clara
TSD EPA ID: CAD059494310
TSD County: Santa Clara
Tons: 0.2025

CA Waste Code: 134-Aqueous solution with total organic residues less than 10 percent Method: H141-Storage, Bulking, And/Or Transfer Off Site--No Treatment/Reovery

(H010-H129) Or (H131-H135)

Facility County: Santa Clara

<u>Click this hyperlink</u> while viewing on your computer to access 34 additional CA_HAZNET: record(s) in the EDR Site Report.

G61 ARCO 02134 SW 401 S SARATOGA AVE < 1/8 SAN JOSE, CA 95129

0.103 mi.

545 ft. Site 23 of 29 in cluster G

Relative: CERS HAZ WASTE:

 Higher
 Name:
 ARCO 02134

 Actual:
 Address:
 401 S SARATO

 Actual:
 Address:
 401 S SARATOGA AVE

 142 ft.
 City,State,Zip:
 SAN JOSE, CA 95129

 Site ID:
 385382

 CERS ID:
 10352641

CERS Description: Hazardous Waste Generator

Violations:

 Site ID:
 385382

 Site Name:
 ARCO 02134

CERS HAZ WASTE \$121771065

N/A

CERS TANKS

Distance **EDR ID Number** Elevation Site **EPA ID Number** Database(s)

ARCO 02134 (Continued) S121771065

Violation Date: 11-03-2017

23 CCR 16 2636(f)(1) - California Code of Regulations, Title 23, Citation:

Chapter 16, Section(s) 2636(f)(1)

Failure of the double-walled pressurized piping to be continuously Violation Description:

monitored with a system that activates an audible and visual alarm or

stops flow at the dispenser when a leak is detected.

Violation Notes: Returned to compliance on 11/03/2017. The Veeder Root 208 sensor in

the premium STP sump did not function properly when tested. The technician adjusted the sensor and then it functioned properly when tested again. Violation is corrected. No further action is required.

Violation Division: Santa Clara County Environmental Health

UST Violation Program: Violation Source: **CERS**

Site ID: 385382 Site Name: ARCO 02134 Violation Date: 09-12-2018

Citation: HSC 6.7 25290.1(c),25290.2(c),25291(a)(2),2529.1(e) - California

> Health and Safety Code, Chapter 6.7, Section(s) 25290.1(c),25290.2(c),25291(a)(2),2529.1(e)

Violation Description: Failure to maintain secondary containment (e.g., failure of secondary

containment testing).

The following components failed when they were tested during this Violation Notes:

inspection; - The secondary product line of the 87 master tank failed the pressure test. After further investigation by the technician, he observed bubbles at UDC's 5/6 and 7/8. Technician believes that failure may come from the test or penetration boots. Repair/or replace components failing. A permit from our Department may be required. Within 30 days notify our office in writing how this issue will be

resolved.

Violation Division: Santa Clara County Environmental Health

Violation Program: UST Violation Source: **CERS**

Evaluation:

Eval General Type: Other/Unknown Eval Date: 01-26-2017

Violations Found: No

Eval Type: Other, not routine, done by local agency

On-site to witness the installation of Franklin Fueling Defender **Eval Notes:**

Series overfill prevention valve (OPV) 708-590 Series in all USTs, as well as confirmation of the removal of ball floats from all tanks. The modifications to the site's UST systems were completed by Brian Gan from Gettler-Ryan, Inc. Mr. Gan's ICC and mfg certifications were verified to be current for these modifications. Observed the

installation of the new OPV from box to install as well as the removal

of the ball floats. Franklin Fueling Defender Series overfill

prevention valve (OPV) 708-590 Series were demonstrated to provide positive shut-off at 95% by verifying the measurements of the upper and lower lengths of the drop-tubes, which were compared against the tank charts. Observed that the provided installation warning plates were installed around the fill-port. Photos of the installation

overview and drop tube calculation sheet uses to ensure 95% tank

volume were taken. The [Truncated] Santa Clara County Environmental Health

Eval Division:

Eval Program: UST **Eval Source: CERS** Map ID MAP FINDINGS
Direction
Distance

Distance EDR ID Number
Elevation Site EPA ID Number

ARCO 02134 (Continued) S121771065

Eval General Type: Other/Unknown Eval Date: 09-12-2018

Violations Found: Yes

Eval Notes:

Eval Division:

Eval Type: Other, not routine, done by local agency

On-site to oversee SB989 testing out at this site. Testing was conducted by Jarrod A. Cooke with Tanknology. Mr. Cooke has the following certifications; ICC#8155550 exp., 04/06/19 and VPLT-Level III Secondary testing certification- Tanknology exp., 04/26/22. Prior to and after testing there were no active alarms at the veeder root panel. The following components were tested and passed during this inspection; - 4 STP sumps were tested using the accelerated 30 minutes VPLT tester. - 4 annular spaces were tested at -10.0" of Hg and

passed. Vacuum held for a period of 60 minutes, no loss of vacuum was observed. - The following secondary product lines held pressure for 60 minutes as follows; a) 91 Product line b) 87-Syphon product line c) 87-Slave product line d) 87 Product line - 4 UDC's were

hydrostatically tested for 15 minutes using the VPLT tester. - 4 Fill sumps were hydrostatically tested for 30 minutes using the VPLT

tester. Notes; 1) Within 30 [Truncated]
Santa Clara County Environmental Health

Eval Program: UST Eval Source: CERS

Eval General Type: Other/Unknown Eval Date: 09-17-2015

Violations Found: No

Eval Type: Other, not routine, done by local agency
Eval Notes: SB-989 secondary containment testing v

SB-989 secondary containment testing was performed by Chris San Nicolas. All of his required certifications were reviewed and are current. The TLS-350 indicated "All Functions Normal" at the beginning of the inspection. The last SB-989 Secondary Containment Testing Report and agency inspection report dated 9/18/12 were reviewed to ensure consistency. The last SB-989 testing report indicated 2 back-to-back 15 minute accelerated tests performed on each UDC/tank sump component. The service technician called Incon and verified that per SWRCB and Incon requirements, the two back-to-back tests are required on each UST system component tested. The tank system consists of 4 tanks: 91 unleaded, 87 unleaded siphon 87(3); 87 unleaded master 87(1); and 87 unleaded slave 87(2). There are four UDC sumps at the dispenser islands. The following system components were observed being

tested with passing results: 91 product line tested at 5 psi nitrogen for one hour 87(2) [Truncated]

Eval Division: Santa Clara County Environmental Health

Eval Program: UST Eval Source: CERS

Eval General Type: Compliance Evaluation Inspection

Eval Date: 10-16-2018

Violations Found: No

Eval Type: Routine done by local agency

Eval Notes: I was on-site to witness functional testing of all liquid sensors and

PLLDs associated with work completed under SR0857086 (4-new Dispensers, 4-UDC Conversion Frames, Cold Start due to Veeder-Root software upgrade to version 334.01). At the request of Mr. Daryl Lee, ARCO Retail Compliance Coordinator the date for the Annual Monitoring Certification will be moved up to the month of OCTOBER. A follow-up inspection will be conducted by October 31st to complete a review of

Distance Elevation Site EDR ID Number

EDR ID Number

EPA ID Number

ARCO 02134 (Continued) \$121771065

all required documentation associated with an annual monitoring certification. On-site to observe the annual UST Monitoring Certification. The Service Technician that conducted all tests was Eludio Sanchez from Gettler-Ryan, Inc., Verified that Mr. Sanchez?s UST ICC/Mfg. certifications were current. The UST is a pressurized system with double walled fiberglass piping and double walled fiberglass tanks. System is monitored by a Veeder-Root TLS-350 panel

with a printer. ARCO has elected to have [Truncated]

Eval Division: Santa Clara County Environmental Health

Eval Program: UST Eval Source: CERS

Eval General Type: Other/Unknown
Eval Date: 10-29-2018
Violations Found: No

Eval Type: Other, not routine, done by local agency

Eval Notes: Conducted a follow-up inspection to review paperwork associated with

the UST inspection that was conducted on 10/16/18. Verified a full copy of the UST CERS submittal, dated 3/1/18 was available on-site. The UST CERS submittal was accepted following the inspection. Verified that copies of past test reports (AMC & secondary containment) were available on-site. Reviewed 12-months of DUSTO reports; all alarms were responded to and documented. UST training for employees took place on 9/13/18. The facility is using an insurance policy for financial responsibility; policy #ST1904230, 1/1/18 to 1/1/19, certification wording was identical to 40 CFR 280.97(b),(2). UST Permit is current until: 10/31/21. For questions regarding this

report, contact Ray Maiden at ray.maiden@cep.sccgov.org or at 408-918-1980 (mon-thurs).

Eval Division: Santa Clara County Environmental Health

Eval Program: UST Eval Source: CERS

Eval General Type: Compliance Evaluation Inspection

Eval Date: 11-03-2017 Violations Found: Yes

Eval Type: Routine done by local agency

Eval Notes: Annual monitoring system certification was performed by service

technician, Gilbert Garcia. All of his required certifications were reviewed and were current. The VMI LDT-890 tester 2-year calibration

date = 9/21/2016. BP representative Daryl Lee and Belshire

representative Christina Pena were also present during the inspection. "All Functions Normal" was observed at the TLS-350 at the beginning and end of the inspection. System set-up report and the alarm history report were reviewed at the beginning of the inspection and were proper. The following monitoring system components provided audible and visual alarms and positive shutdown when tested: 4 turbine/piping sump sensors, 4 fill sump sensors, and 4 UDC dispenser pan sensors. Overfill prevention was provided by observing 4 mechanical fill limiters in 4 tank drop tubes. The four tank annular space sensors also provided audible and visual alarms and positive shutdown when

tested. All 3 turbines [Truncated]

Eval Division: Santa Clara County Environmental Health

Eval Program: UST Eval Source: CERS

Eval General Type: Compliance Evaluation Inspection

Distance EDR ID Number Elevation Site EDR ID Number Database(s) EPA ID Number

ARCO 02134 (Continued) S121771065

Eval Date: 11-15-2016

Violations Found: No

Eval Type: Routine done by local agency

Eval Notes: A walkthrough and paperwork review occurred on this date. EPA ID

number CAL000414855 is ACTIVE. Manifests were reviewed and were proper. Training has been performed and documented Fire extinguishers were properly charged. Spill control equipment is available. 1 x 30 gallon gasoline and water mix waste container was closed and labeled.

Eval Division: Santa Clara County Environmental Health

Eval Program: HW Eval Source: CERS

Eval General Type: Compliance Evaluation Inspection

Eval Date: 11-15-2016 Violations Found: No

Eval Type: Routine done by local agency

Eval Notes: Annual monitoring system certification was performed by service

technician, Gilbert Garcia. All of his required certifications were reviewed and were current. The VMI LDT-890 tester 2-year calibration date = 9/21/2016. System set-up report and the Alarm History report were reviewed at the beginning of the inspection and were proper. The following monitoring system components provided audible and visual alarms and positive shutdown when tested: 4 turbine/piping sump sensors, 4 fill sump sensors, 4 UDC dispenser pan sensors, and 4 tank overfill sensors alarmed at 90% of tank capacity. The four tank annular space sensors provided audible and visual alarms when tested. All turbines provided positive shutdown under conditions of sensor-out and failsafe. 4 overspill buckets passed their one-hour lake tests. Two (2) electronic line leak detectors were successfully tested at 3

gph and 10 psi from dispenser 7/8. Sensors were properly tagged by the

service [Truncated]

Eval Division: Santa Clara County Environmental Health

Eval Program: UST Eval Source: CERS

Eval General Type: Compliance Evaluation Inspection

Eval Date: 11-17-2015 Violations Found: No

Eval Type: Routine done by local agency

Eval Notes: Annual monitoring system certification was performed by service

technician, Tim Adams. All of his required certifications were reviewed and were current. The VMI LDT-890 tester 2-year calibration date = 7/7/2014. System set-up report and the Alarm History report

date = ////2014. System set-up report and the Alarm History report were reviewed at the beginning of the inspection and were proper. The following monitoring system components provided audible and visual alarms and positive shutdown when tested: 4 turbine/piping sump sensors, 4 fill sump sensors, 4 UDC dispenser pan sensors, and the premium tank overfill sensor alarmed at 90% of tank capacity. The four tank annular space sensors provided audible and visual alarms when tested. All turbines provided positive shutdown under conditions of sensor-out and failsafe. 4 overspill buckets passed their one-hour lake tests. Sensors were properly tagged by the service technician. Sumps were dry, sensors were at their low points, and secondary

product piping test boots [Truncated]
Santa Clara County Environmental Health

Eval Division: Santa
Eval Program: UST
Eval Source: CERS

Distance EDR ID Number Elevation Site EDR ID Number Database(s) EPA ID Number

ARCO 02134 (Continued) S121771065

Eval General Type: Compliance Evaluation Inspection

Eval Date: 11-21-2014

Violations Found: No

Eval Type: Routine done by local agency

Eval Notes: ON-SITE TO OVERSEE AN ANNUAL MONITORING SYSTEM CERTIFICATION. TESTING

WAS CONDUCTED BY CHRIS SAN NICHOLAS WITH GETTLER- RYAN INC. MR. SAN NICHOLAS HAS THE FOLLOWING CERTIFICATIONS; ICC#8120746 EXP., 12/06/14;

VR#B33787 EXP., 1/20/15 AND VMI#1912 EXP., 10/29/16. THE FOLLOWING

COMPONENTS WERE TESTED DURING TODAY'S INSPECTION AND PASSED: - 4 STP SENSORS - 4 ANNULAR SENSORS - 4 FILL SUMP SENSORS - 4 UDC SENSORS ALL SENSORS ABOVE PROVIDED A POSITIVE SHUT-DOWN CONDITION AT THE TURBINE.

- FAIL SAFE AND SENSOR OUT CONDITION WERE VERIFIED. - 3 ESO WERE VERIFIED FOR FUNCTIONALITY. - 4 ATG PROBES WERE TESTED TO VERIFY OVERFILL PREVENTION AT 90%. - 4 SPILL BUCKETS WERE HYDROSTATICALLY TESTED AND PASSED. NOTES: - AS OF OCTOBER OF THIS YEAR THERE HAS BEEN A NEW DEALER AT THIS SITE; ROYAL GAS ZONE, INC. (MANU TANDEL & SRI PALUKURI ARE THE PARTNERS AND NEW DEALERS FOR THIS SITE). - DO REPORTS WERE REVIEWED AND WERE FOUND TO BE IN ORDER. - EMPLOYEE TRAINING IS

FOR [Truncated]

Eval Division: Santa Clara County Environmental Health

Eval Program: UST Eval Source: CERS

Eval General Type: Compliance Evaluation Inspection

Eval Date: 12-03-2013

Violations Found: No

Eval Type: Routine done by local agency
Eval Notes: Annual monitoring system cer

Annual monitoring system certification was performed by Chris San Nicolas, ICC Service Technician 8120746. All required certifications are current. The VMI LDT-890 tester 2-year calibration date = 9/13/12. The TLS-350 indicated "All Functions Normal" at the beginning and end of the inspection. System Set-up report and the Alarm History report were reviewed at the beginning of the inspection. The following monitoring system components provided audible and visual alarms and positive shutdown when tested: 4 turbine/piping sump sensors, 4 fill sump sensors, 4 tank annular space sensors, 4 UDC dispenser pan sensors, and 4 tank overfill sensors alarmed at 90% of tank capacity.

All turbines provided positive shutdown under conditions of sensor-out and failsafe. The 87 and 91 product piping electronic line leak detectors detected a leak and functioned properly when tested at the required leak rate of 3 gph @ 10 psi. Line leak detectors were tested

from dispenser [Truncated]

Eval Division: Santa Clara County Environmental Health

Eval Program: UST Eval Source: CERS

Eval General Type: Compliance Evaluation Inspection

Eval Date: 12-03-2013

Violations Found: No

Eval Type: Routine done by local agency

Eval Notes: Manifests since the last inspection were reviewed and were proper. EPA

ID # CAL000225720 is "Active". Observed abandoned piping, one abandoned 55-gallon drum partially-filled with liquid, and what appear to be approximately 20 spent filter pads that are on the floor of the locked, outside rear storage area. These items appear to be reminants of a ground water treatment system that used to operate on site. BP West Coast Products LLC to determine the status of these abandoned

Direction Distance

Elevation Site Database(s) EPA ID Number

ARCO 02134 (Continued) S121771065

items and manage them properly offsite.

Eval Division: Santa Clara County Environmental Health Eval Program: HW

Eval Source: HW CERS

Affiliation:

Affiliation Type Desc: Environmental Contact

Entity Name: DARYL LEE, RETAIL COMPLIANCE COORDINATOR

Entity Title: Not reported
Affiliation Address: PO BOX 6038
Affiliation City: ARTESIA
Affiliation State: CA
Affiliation Country: Not reported
Affiliation Zip: 90702
Affiliation Phone: Not reported

Affiliation Type Desc: Parent Corporation

Entity Name: BP West Coast Products LLC - Retail

Entity Title: Not reported
Affiliation Address: Not reported
Affiliation City: Not reported
Affiliation State: Not reported
Affiliation Country: Not reported
Affiliation Zip: Not reported
Affiliation Phone: Not reported

Affiliation Type Desc: UST Permit Applicant Entity Name: SARAH SAMUELS

Entity Title: RETAIL COMPLIANCE COORDINATOR

Affiliation Address:

Affiliation City:

Affiliation State:

Affiliation Country:

Affiliation Country:

Affiliation Zip:

Affiliation Phone:

Not reported

Not reported

Not reported

(360) 371-1500

Affiliation Type Desc: CUPA District

Entity Name: Santa Clara County Environmental Health

Entity Title: Not reported

Affiliation Address: 1555 Berger Drive, Suite 300

Affiliation City: San Jose
Affiliation State: CA

Affiliation Country: Not reported
Affiliation Zip: 95112-2716
Affiliation Phone: (408) 918-3400

Affiliation Type Desc: Document Preparer

Entity Name: BELSHIRE ENVIRONMENTAL SERVICES, INC.

Entity Title: Not reported
Affiliation Address: Not reported
Affiliation City: Not reported
Affiliation State: Not reported
Affiliation Country: Not reported
Affiliation Zip: Not reported
Affiliation Phone: Not reported

Affiliation Type Desc: Facility Mailing Address

Affiliation Phone:

Distance

Elevation Site Database(s) EPA ID Number

ARCO 02134 (Continued) \$121771065

Entity Name: Mailing Address
Entity Title: Not reported
Affiliation Address: PO BOX 6038
Affiliation City: ARTESIA
Affiliation State: CA
Affiliation Country: Not reported
Affiliation Zip: 90702

Affiliation Type Desc: Identification Signer Entity Name: DARYL LEE

Entity Title: RETAIL COMPLIANCE COORDINATOR

Not reported

Affiliation Address:

Affiliation City:

Affiliation State:

Affiliation Country:

Affiliation Country:

Affiliation Zip:

Affiliation Phone:

Not reported

Not reported

Affiliation Type Desc: Legal Owner

Entity Name: Bp West Coast Products, Llc

Entity Title:

Affiliation Address:

Affiliation City:

Affiliation State:

Affiliation Country:

Affiliation Country:

Affiliation Zip:

Affiliation Phone:

Not reported

Not reported

Not reported

ARTESIA

ARTESIA

CA

United States

4ffiliation Zip:

90702

Affiliation Phone:

(415) 902-5089

Affiliation Type Desc: UST Property Owner Name

Entity Name: BP WEST COAST PRODUCTS LLC

Entity Title: Not reported
Affiliation Address: PO BOX 6038
Affiliation City: ARTESIA
Affiliation State: CA

Affiliation Country: United States
Affiliation Zip: 90702

Affiliation Phone: (360) 371-1500

Affiliation Type Desc: Operator

Entity Name: ROYAL GAS ZONE, INC.

Entity Title: Not reported
Affiliation Address: Not reported
Affiliation City: Not reported
Affiliation State: Not reported
Affiliation Country: Not reported
Affiliation Zip: Not reported
Affiliation Phone: (408) 247-9595

Affiliation Type Desc: Property Owner

Entity Name: BP WEST COAST PRODUCTS LLC

Entity Title: Not reported
Affiliation Address: PO BOX 6038
Affiliation City: ARTESIA
Affiliation State: CA

Affiliation Country: United States
Affiliation Zip: 90702

Direction Distance

Elevation Site Database(s) EPA ID Number

ARCO 02134 (Continued) \$121771065

Affiliation Phone: (415) 902-5089

Affiliation Type Desc: UST Tank Operator Entity Name: ROYAL GAS ZONE, INC.

Entity Title: Not reported

Affiliation Address: 401 S SARATOGA AVE

Affiliation City: SAN JOSE

Affiliation State: CA

Affiliation Country: United States Affiliation Zip: 95129

Affiliation Phone: (408) 247-9595

Affiliation Type Desc: UST Tank Owner

Entity Name: BP WEST COAST PRODUCTS LLC

Entity Title: Not reported
Affiliation Address: PO BOX 6038
Affiliation City: ARTESIA
Affiliation State: CA

Affiliation Country: United States
Affiliation Zip: 90702

Affiliation Phone: (360) 371-1500

CERS TANKS:

Name: ARCO 02134

Address: 401 S SARATOGA AVE City,State,Zip: SAN JOSE, CA 95129

 Site ID:
 385382

 CERS ID:
 10352641

CERS Description: Underground Storage Tank

Violations:

 Site ID:
 385382

 Site Name:
 ARCO 02134

 Violation Date:
 11-03-2017

Citation: 23 CCR 16 2636(f)(1) - California Code of Regulations, Title 23,

Chapter 16, Section(s) 2636(f)(1)

Violation Description: Failure of the double-walled pressurized piping to be continuously

monitored with a system that activates an audible and visual alarm or

stops flow at the dispenser when a leak is detected.

Violation Notes: Returned to compliance on 11/03/2017. The Veeder Root 208 sensor in

the premium STP sump did not function properly when tested. The technician adjusted the sensor and then it functioned properly when tested again. Violation is corrected. No further action is required.

Violation Division: Santa Clara County Environmental Health

Violation Program: UST Violation Source: CERS

 Site ID:
 385382

 Site Name:
 ARCO 02134

 Violation Date:
 09-12-2018

Citation: HSC 6.7 25290.1(c),25290.2(c),25291(a)(2),2529.1(e) - California

Health and Safety Code, Chapter 6.7, Section(s) 25290.1(c),25290.2(c),25291(a)(2),2529.1(e)

Violation Description: Failure to maintain secondary containment (e.g., failure of secondary

containment testing).

Violation Notes: The following components failed when they were tested during this

Distance EDR ID Number Elevation Site EDR ID Number Database(s) EPA ID Number

ARCO 02134 (Continued) \$121771065

inspection; - The secondary product line of the 87 master tank failed the pressure test. After further investigation by the technician, he observed bubbles at UDC's 5/6 and 7/8. Technician believes that failure may come from the test or penetration boots. Repair/or replace components failing. A permit from our Department may be required. Within 30 days notify our office in writing how this issue will be

resolved.

Violation Division: Santa Clara County Environmental Health

Violation Program: UST Violation Source: CERS

Evaluation:

Eval Division:

Eval General Type: Other/Unknown Eval Date: 01-26-2017

Violations Found: No

Eval Type: Other, not routine, done by local agency
Eval Notes: On-site to witness the installation of Fran

On-site to witness the installation of Franklin Fueling Defender Series overfill prevention valve (OPV) 708-590 Series in all USTs, as well as confirmation of the removal of ball floats from all tanks. The modifications to the site's UST systems were completed by Brian Gan from Gettler-Ryan, Inc. Mr. Gan's ICC and mfg certifications were verified to be current for these modifications. Observed the

installation of the new OPV from box to install as well as the removal

of the ball floats. Franklin Fueling Defender Series overfill

prevention valve (OPV) 708-590 Series were demonstrated to provide positive shut-off at 95% by verifying the measurements of the upper and lower lengths of the drop-tubes, which were compared against the tank charts. Observed that the provided installation warning plates were installed around the fill-port. Photos of the installation

overview and drop tube calculation sheet uses to ensure 95% tank volume were taken. The [Truncated]

Santa Clara County Environmental Health

Eval Program: UST

Eval Source: CERS

Eval General Type: Other/Unknown
Eval Date: 09-12-2018
Violations Found: Yes

olations Found.

Eval Type: Other, not routine, done by local agency
Eval Notes: On-site to oversee SB989 testing out at this site. Testing was

conducted by Jarrod A. Cooke with Tanknology. Mr. Cooke has the following certifications; ICC#8155550 exp., 04/06/19 and VPLT-Level III Secondary testing certification- Tanknology exp., 04/26/22. Prior to and after testing there were no active alarms at the veeder root panel. The following components were tested and passed during this inspection; - 4 STP sumps were tested using the accelerated 30 minutes VPLT tester. - 4 annular spaces were tested at -10.0" of Hg and

passed. Vacuum held for a period of 60 minutes, no loss of vacuum was observed. - The following secondary product lines held pressure for 60 minutes as follows; a) 91 Product line b) 87-Syphon product line c) 87-Slave product line d) 87 Product line - 4 UDC's were

hydrostatically tested for 15 minutes using the VPLT tester. - 4 Fill sumps were hydrostatically tested for 30 minutes using the VPLT

tester. Notes; 1) Within 30 [Truncated]
Santa Clara County Environmental Health

Eval Division: Santa Clara County Environmental Health

Eval Program: UST Eval Source: CERS Map ID Direction Distance

Eval Notes:

Elevation

MAP FINDINGS

Site EDR ID Number

Database(s) EPA ID Number

ARCO 02134 (Continued) S121771065

Eval General Type: Other/Unknown Eval Date: 09-17-2015

Violations Found: No

Eval Type: Other, not routine, done by local agency

SB-989 secondary containment testing was performed by Chris San Nicolas. All of his required certifications were reviewed and are current. The TLS-350 indicated "All Functions Normal" at the beginning of the inspection. The last SB-989 Secondary Containment Testing Report and agency inspection report dated 9/18/12 were reviewed to ensure consistency. The last SB-989 testing report indicated 2 back-to-back 15 minute accelerated tests performed on each UDC/tank sump component. The service technician called Incon and verified that per SWRCB and Incon requirements, the two back-to-back tests are required on each UST system component tested. The tank system consists

of 4 tanks: 91 unleaded, 87 unleaded siphon 87(3); 87 unleaded master 87(1); and 87 unleaded slave 87(2). There are four UDC sumps at the dispenser islands. The following system components were observed being total with possing results: 91 product line tested at 5 pain integers.

tested with passing results: 91 product line tested at 5 psi nitrogen for one hour 87(2) [Truncated]

Eval Division: Santa Clara County Environmental Health

Eval Program: UST Eval Source: CERS

Eval General Type: Compliance Evaluation Inspection

Eval Date: 10-16-2018

Violations Found: No

Eval Type: Routine done by local agency
Eval Notes: I was on-site to witness function

I was on-site to witness functional testing of all liquid sensors and PLLDs associated with work completed under SR0857086 (4-new Dispensers, 4-UDC Conversion Frames, Cold Start due to Veeder-Root software upgrade to version 334.01). At the request of Mr. Daryl Lee, ARCO Retail Compliance Coordinator the date for the Annual Monitoring Certification will be moved up to the month of OCTOBER. A follow-up inspection will be conducted by October 31st to complete a review of all required documentation associated with an annual monitoring certification. On-site to observe the annual UST Monitoring Certification. The Service Technician that conducted all tests was Eludio Sanchez from Gettler-Ryan, Inc., Verified that Mr. Sanchez?s UST ICC/Mfg. certifications were current. The UST is a pressurized system with double walled fiberglass piping and double walled

fiberglass tanks. System is monitored by a Veeder-Root TLS-350 panel with a printer. ARCO has elected to have [Truncated]

Eval Division: Santa Clara County Environmental Health

Eval Program: UST Eval Source: CERS

Eval General Type: Other/Unknown Eval Date: 10-29-2018

Violations Found: No

Eval Type: Other, not routine, done by local agency

Eval Notes:

Conducted a follow-up inspection to review paperwork associated with the UST inspection that was conducted on 10/16/18. Verified a full copy of the UST CERS submittal, dated 3/1/18 was available on-site. The UST CERS submittal was accepted following the inspection. Verified that copies of past test reports (AMC & secondary containment) were available on-site. Reviewed 12-months of DUSTO reports; all alarms were responded to and documented. UST training for employees took

Distance **EDR ID Number** Elevation **EPA ID Number** Site Database(s)

ARCO 02134 (Continued) S121771065

> place on 9/13/18. The facility is using an insurance policy for financial responsibility; policy #ST1904230, 1/1/18 to 1/1/19, certification wording was identical to 40 CFR 280.97(b),(2). UST Permit is current until: 10/31/21. For questions regarding this report, contact Ray Maiden at ray.maiden@cep.sccgov.org or at

408-918-1980 (mon-thurs).

Eval Division: Santa Clara County Environmental Health

Eval Program: UST **Eval Source: CERS**

Eval General Type: Compliance Evaluation Inspection

Eval Date: 11-03-2017 Violations Found: Yes

Eval Type: Routine done by local agency

Eval Notes: Annual monitoring system certification was performed by service

technician, Gilbert Garcia. All of his required certifications were reviewed and were current. The VMI LDT-890 tester 2-year calibration

date = 9/21/2016. BP representative Daryl Lee and Belshire

representative Christina Pena were also present during the inspection. "All Functions Normal" was observed at the TLS-350 at the beginning and end of the inspection. System set-up report and the alarm history report were reviewed at the beginning of the inspection and were proper. The following monitoring system components provided audible and visual alarms and positive shutdown when tested: 4 turbine/piping sump sensors, 4 fill sump sensors, and 4 UDC dispenser pan sensors. Overfill prevention was provided by observing 4 mechanical fill limiters in 4 tank drop tubes. The four tank annular space sensors also provided audible and visual alarms and positive shutdown when

tested. All 3 turbines [Truncated]

Eval Division: Santa Clara County Environmental Health

Eval Program: UST **Eval Source: CERS**

Eval General Type: Compliance Evaluation Inspection

11-15-2016 **Eval Date:** Violations Found: Nο

Eval Type: Routine done by local agency

Eval Notes: A walkthrough and paperwork review occurred on this date. EPA ID

> number CAL000414855 is ACTIVE. Manifests were reviewed and were proper. Training has been performed and documented Fire extinguishers were properly charged. Spill control equipment is available. 1 x 30 gallon gasoline and water mix waste container was closed and labeled.

Eval Division: Santa Clara County Environmental Health

Eval Program: HW **Eval Source: CERS**

Eval General Type: Compliance Evaluation Inspection

Eval Date: 11-15-2016

Violations Found: No

Eval Type: Routine done by local agency

Eval Notes: Annual monitoring system certification was performed by service

technician, Gilbert Garcia. All of his required certifications were reviewed and were current. The VMI LDT-890 tester 2-year calibration date = 9/21/2016. System set-up report and the Alarm History report were reviewed at the beginning of the inspection and were proper. The following monitoring system components provided audible and visual alarms and positive shutdown when tested: 4 turbine/piping sump

Distance

Elevation **EPA ID Number** Site Database(s)

ARCO 02134 (Continued) S121771065

> sensors, 4 fill sump sensors, 4 UDC dispenser pan sensors, and 4 tank overfill sensors alarmed at 90% of tank capacity. The four tank annular space sensors provided audible and visual alarms when tested. All turbines provided positive shutdown under conditions of sensor-out and failsafe. 4 overspill buckets passed their one-hour lake tests. Two (2) electronic line leak detectors were successfully tested at 3 gph and 10 psi from dispenser 7/8. Sensors were properly tagged by the

service [Truncated]

Eval Division: Santa Clara County Environmental Health

Eval Program: UST **Eval Source: CERS**

Eval General Type: Compliance Evaluation Inspection

Eval Date: 11-17-2015 Violations Found:

Eval Type: Routine done by local agency

Eval Notes: Annual monitoring system certification was performed by service

technician, Tim Adams. All of his required certifications were

reviewed and were current. The VMI LDT-890 tester 2-year calibration date = 7/7/2014. System set-up report and the Alarm History report were reviewed at the beginning of the inspection and were proper. The following monitoring system components provided audible and visual alarms and positive shutdown when tested: 4 turbine/piping sump sensors, 4 fill sump sensors, 4 UDC dispenser pan sensors, and the premium tank overfill sensor alarmed at 90% of tank capacity. The four tank annular space sensors provided audible and visual alarms when tested. All turbines provided positive shutdown under conditions of sensor-out and failsafe. 4 overspill buckets passed their one-hour lake tests. Sensors were properly tagged by the service technician. Sumps were dry, sensors were at their low points, and secondary

product piping test boots [Truncated] Santa Clara County Environmental Health

Eval Program: UST **Eval Source: CERS**

Eval Division:

Eval General Type: Compliance Evaluation Inspection

11-21-2014 Eval Date: Violations Found: No

Eval Type: Routine done by local agency

Eval Notes: ON-SITE TO OVERSEE AN ANNUAL MONITORING SYSTEM CERTIFICATION. TESTING

WAS CONDUCTED BY CHRIS SAN NICHOLAS WITH GETTLER- RYAN INC. MR. SAN NICHOLAS HAS THE FOLLOWING CERTIFICATIONS; ICC#8120746 EXP., 12/06/14; VR#B33787 EXP., 1/20/15 AND VMI#1912 EXP., 10/29/16. THE FOLLOWING

COMPONENTS WERE TESTED DURING TODAY'S INSPECTION AND PASSED: - 4 STP SENSORS - 4 ANNULAR SENSORS - 4 FILL SUMP SENSORS - 4 UDC SENSORS ALL SENSORS ABOVE PROVIDED A POSITIVE SHUT-DOWN CONDITION AT THE TURBINE.

- FAIL SAFE AND SENSOR OUT CONDITION WERE VERIFIED. - 3 ESO WERE VERIFIED FOR FUNCTIONALITY. - 4 ATG PROBES WERE TESTED TO VERIFY OVERFILL PREVENTION AT 90%. - 4 SPILL BUCKETS WERE HYDROSTATICALLY TESTED AND PASSED. NOTES: - AS OF OCTOBER OF THIS YEAR THERE HAS BEEN A NEW DEALER AT THIS SITE; ROYAL GAS ZONE, INC. (MANU TANDEL & SRI PALUKURI ARE THE PARTNERS AND NEW DEALERS FOR THIS SITE). - DO REPORTS WERE REVIEWED AND WERE FOUND TO BE IN ORDER. - EMPLOYEE TRAINING IS

FOR [Truncated]

Eval Division: Santa Clara County Environmental Health

UST Eval Program: Eval Source: **CERS**

Direction

Elevation Site Database(s) EPA ID Number

ARCO 02134 (Continued) S121771065

Eval General Type: Compliance Evaluation Inspection

Eval Date: 12-03-2013

Violations Found: No

Eval Type: Routine done by local agency

Eval Notes: Annual monitoring system certification was performed by Chris San

Nicolas, ICC Service Technician 8120746. All required certifications are current. The VMI LDT-890 tester 2-year calibration date = 9/13/12. The TLS-350 indicated "All Functions Normal" at the beginning and end of the inspection. System Set-up report and the Alarm History report were reviewed at the beginning of the inspection. The following monitoring system components provided audible and visual alarms and positive shutdown when tested: 4 turbine/piping sump sensors, 4 fill sump sensors, 4 tank annular space sensors, 4 UDC dispenser pan sensors, and 4 tank overfill sensors alarmed at 90% of tank capacity. All turbines provided positive shutdown under conditions of sensor-out and failsafe. The 87 and 91 product piping electronic line leak detectors detected a leak and functioned properly when tested at the

required leak rate of 3 gph @ 10 psi. Line leak detectors were tested

from dispenser [Truncated]

Eval Division: Santa Clara County Environmental Health

Eval Program: UST Eval Source: CERS

Eval General Type: Compliance Evaluation Inspection

Eval Date: 12-03-2013

Violations Found: No

Eval Type: Routine done by local agency

Eval Notes: Manifests since the last inspection were reviewed and were proper. EPA

ID # CAL000225720 is "Active". Observed abandoned piping, one abandoned 55-gallon drum partially-filled with liquid, and what appear to be approximately 20 spent filter pads that are on the floor of the locked, outside rear storage area. These items appear to be reminants of a ground water treatment system that used to operate on site. BP West Coast Products LLC to determine the status of these abandoned

items and manage them properly offsite. Santa Clara County Environmental Health

Eval Program: HW
Eval Source: CERS

Affiliation:

Eval Division:

Affiliation Type Desc: Environmental Contact

Entity Name: DARYL LEE, RETAIL COMPLIANCE COORDINATOR

Entity Title: Not reported
Affiliation Address: PO BOX 6038
Affiliation City: ARTESIA
Affiliation State: CA

Affiliation Country: Not reported
Affiliation Zip: 90702
Affiliation Phone: Not reported

Affiliation Type Desc: Parent Corporation

Entity Name: BP West Coast Products LLC - Retail

Entity Title: Not reported
Affiliation Address: Not reported
Affiliation City: Not reported
Affiliation State: Not reported
Affiliation Country: Not reported

Distance

Elevation Site Database(s) EPA ID Number

ARCO 02134 (Continued) S121771065

Affiliation Zip: Not reported Affiliation Phone: Not reported

Affiliation Type Desc: UST Permit Applicant Entity Name: SARAH SAMUELS

Entity Title: RETAIL COMPLIANCE COORDINATOR

Affiliation Address: Not reported
Affiliation City: Not reported
Affiliation State: Not reported
Affiliation Country: Not reported
Affiliation Zip: Not reported
Affiliation Phone: (360) 371-1500

Affiliation Type Desc: CUPA District

Entity Name: Santa Clara County Environmental Health

Entity Title: Not reported

Affiliation Address: 1555 Berger Drive, Suite 300

Affiliation City: San Jose
Affiliation State: CA

Affiliation Country: Not reported
Affiliation Zip: 95112-2716
Affiliation Phone: (408) 918-3400

Affiliation Type Desc: Document Preparer

Entity Name: BELSHIRE ENVIRONMENTAL SERVICES, INC.

Entity Title: Not reported
Affiliation Address: Not reported
Affiliation City: Not reported
Affiliation State: Not reported
Affiliation Country: Not reported
Affiliation Zip: Not reported
Affiliation Phone: Not reported

Affiliation Type Desc: Facility Mailing Address

Entity Name: Mailing Address
Entity Title: Not reported
Affiliation Address: PO BOX 6038
Affiliation City: ARTESIA
Affiliation State: CA
Affiliation Country: Not reported

Affiliation Country: Not reported
Affiliation Zip: 90702
Affiliation Phone: Not reported

Affiliation Type Desc: Identification Signer

Entity Name: DARYL LEE

Entity Title: RETAIL COMPLIANCE COORDINATOR

Affiliation Address: Not reported
Affiliation City: Not reported
Affiliation State: Not reported
Affiliation Country: Not reported
Affiliation Zip: Not reported
Affiliation Phone: Not reported

Affiliation Type Desc: Legal Owner

Entity Name: Bp West Coast Products, Llc

Entity Title: Not reported
Affiliation Address: PO BOX 6038

Direction Distance

Elevation Site Database(s) EPA ID Number

ARCO 02134 (Continued) \$121771065

Affiliation City: ARTESIA
Affiliation State: CA
Affiliation Country: United States
Affiliation Zip: 90702

Affiliation Phone: (415) 902-5089

Affiliation Type Desc: UST Property Owner Name

Entity Name: BP WEST COAST PRODUCTS LLC

Entity Title:

Affiliation Address:

Affiliation City:

Affiliation State:

Not reported
PO BOX 6038
ARTESIA
CA

Affiliation Country: United States
Affiliation Zip: 90702

Affiliation Phone: (360) 371-1500

Affiliation Type Desc: Operator

Entity Name: ROYAL GAS ZONE, INC.

Entity Title:

Affiliation Address:

Affiliation City:

Affiliation State:

Affiliation Country:

Affiliation Country:

Affiliation Zip:

Affiliation Phone:

Not reported

Not reported

Not reported

Not reported

(408) 247-9595

Affiliation Type Desc: Property Owner

Entity Name: BP WEST COAST PRODUCTS LLC

Entity Title: Not reported
Affiliation Address: PO BOX 6038
Affiliation City: ARTESIA
Affiliation State: CA

Affiliation Country: United States
Affiliation Zip: 90702

Affiliation Phone: (415) 902-5089

Affiliation Type Desc: UST Tank Operator Entity Name: ROYAL GAS ZONE, INC.

Entity Title: Not reported

Affiliation Address: 401 S SARATOGA AVE

Affiliation City: SAN JOSE

Affiliation State: CA

Affiliation Country: United States
Affiliation Zip: 95129

Affiliation Phone: (408) 247-9595

Affiliation Type Desc: UST Tank Owner

Entity Name: BP WEST COAST PRODUCTS LLC

Entity Title: Not reported
Affiliation Address: PO BOX 6038
Affiliation City: ARTESIA
Affiliation State: CA

Affiliation Country: United States
Affiliation Zip: 90702

Affiliation Phone: (360) 371-1500

MAP FINDINGS Map ID

Direction Distance

Elevation Site Database(s) **EPA ID Number**

G62 **OIL STOP LLC** RCRA NonGen / NLR 1024872235 CAL000440882

SW **404 SARATOGA AVE SAN JOSE, CA 95129** < 1/8

0.103 mi.

545 ft. Site 24 of 29 in cluster G Relative: RCRA NonGen / NLR:

Higher Date form received by agency: 2018-11-19 00:00:00.0 Facility name: OIL STOP LLC Actual: 142 ft.

Facility address: 404 SARATOGA AVE SAN JOSE, CA 95129

EPA ID: CAL000440882

Mailing address: 5330 OLD REDWOOD HWY

PETALUMA, CA 94954-0000

Contact: KEN SWISHER

Contact address: 5330 OLD REDWOOD HWY

PETALUMA, CA 94954

Contact country: Not reported 520-940-4044 Contact telephone:

KSWISHER@OILSTOPINC.COM Contact email:

EPA Region: 09

Classification: Non-Generator

Description: Handler: Non-Generators do not presently generate hazardous waste

Owner/Operator Summary:

KEN SWISHER Owner/operator name:

5330 OLD REDWOOD HWY Owner/operator address:

PETALUMA, CA 94954

Owner/operator country: Not reported Owner/operator telephone: 520-940-4044 Owner/operator email: Not reported Owner/operator fax: Not reported Owner/operator extension: Not reported Legal status: Other Owner/Operator Type: Operator Owner/Op start date: Not reported Owner/Op end date:

Owner/operator name: PROJECT PETROS LLC

Owner/operator address: 5330 OLD REDWOOD HWY SUITE C

Not reported

Not reported

PETALUMA, CA 94954

Owner/operator telephone: 949-422-7764 Owner/operator email: Not reported Owner/operator fax: Not reported Not reported Owner/operator extension: Other Legal status: Owner/Operator Type: Owner Owner/Op start date: Not reported Owner/Op end date: Not reported

Handler Activities Summary:

Owner/operator country:

U.S. importer of hazardous waste: No Mixed waste (haz. and radioactive): No Recycler of hazardous waste: No Transporter of hazardous waste: Yes Treater, storer or disposer of HW: No Underground injection activity: No

MAP FINDINGS Map ID

Direction Distance

EDR ID Number Elevation Site Database(s) **EPA ID Number**

OIL STOP LLC (Continued)

On-site burner exemption: No Furnace exemption: No Used oil fuel burner: No Used oil processor: No User oil refiner: No Used oil fuel marketer to burner: No Used oil Specification marketer: No Used oil transfer facility: No

Violation Status: No violations found

No

G63 **ANACLETO M PONCE JR** SW **401 SARATOGA AVE** < 1/8 **SAN JOSE, CA 95129**

0.103 mi.

Site 25 of 29 in cluster G 545 ft.

SWEEPS UST: Relative:

Higher JR ARCO A/M P/M Name: Address: 401 SARATOGA AVE Actual: SAN JOSE City: 142 ft.

Used oil transporter:

Status: Not reported 405323 Comp Number: Not reported Number: Board Of Equalization: Not reported Referral Date: Not reported Action Date: Not reported Created Date: Not reported Not reported Owner Tank Id:

SWRCB Tank Id: 43-060-405323-000001

Not reported Capacity: 6000 Active Date: Not reported Tank Use: M.V. FUEL STG: **PRODUCT** Content: **LEADED** Number Of Tanks:

Tank Status:

JR ARCO A/M P/M Name: 401 SARATOGA AVE Address:

City: SAN JOSE Status: Not reported Comp Number: 405323 Number: Not reported Board Of Equalization: Not reported Referral Date: Not reported Not reported Action Date: Not reported Created Date: Not reported Owner Tank Id:

SWRCB Tank Id: 43-060-405323-000002

Tank Status: Not reported Capacity: 6000 Active Date: Not reported Tank Use: M.V. FUEL STG: **PRODUCT** LEADED Content: Number Of Tanks: Not reported

1024872235

U001602988

N/A

SWEEPS UST

HIST UST

Direction Distance

Elevation Site Database(s) EPA ID Number

ANACLETO M PONCE JR (Continued)

U001602988

EDR ID Number

Name: JR ARCO A/M P/M Address: 401 SARATOGA AVE

SAN JOSE City: Status: Not reported Comp Number: 405323 Number: Not reported Board Of Equalization: Not reported Referral Date: Not reported Action Date: Not reported Created Date: Not reported Owner Tank Id: Not reported

SWRCB Tank ld: 43-060-405323-000003

Tank Status: Not reported
Capacity: 6000
Active Date: Not reported
Tank Use: M.V. FUEL
STG: PRODUCT
Content: LEADED
Number Of Tanks: Not reported

Name: JR ARCO A/M P/M Address: 401 SARATOGA AVE

City: SAN JOSE Status: Not reported Comp Number: 405323 Number: Not reported Board Of Equalization: Not reported Referral Date: Not reported Not reported Action Date: Created Date: Not reported Owner Tank Id: Not reported

SWRCB Tank ld: 43-060-405323-000004

Tank Status: Not reported
Capacity: 6000
Active Date: Not reported
Tank Use: M.V. FUEL
STG: PRODUCT
Content: LEADED
Number Of Tanks: Not reported

HIST UST:

Name:ANACLETO M PONCE JRAddress:401 SARATOGA AVECity, State, Zip:SAN JOSE, CA 95129

File Number: Not reported URL: Not reported Region: STATE Facility ID: 00000027016 Facility Type: Gas Station Other Type: Not reported Contact Name: Not reported Telephone: 000000000

Owner Name: ARCO PETROLEUM PRODUCTS CO.
Owner Address: 515 SOUTH FLOWER STREET
Owner City,St,Zip: LOS ANGELES, CA 90071

Total Tanks: 0004

MAP FINDINGS Map ID

Direction Distance

EDR ID Number Elevation Site Database(s) **EPA ID Number**

ANACLETO M PONCE JR (Continued)

U001602988

Tank Num: 001

000000001 Container Num: Year Installed: 1968 Tank Capacity: 00006000 Tank Used for: **PRODUCT** Type of Fuel: 06 Container Construction Thickness: 0000240

Leak Detection: Stock Inventor, 10

Tank Num: 002

0000000002 Container Num: Year Installed: 1968 00006000 Tank Capacity: Tank Used for: **PRODUCT** Type of Fuel: Container Construction Thickness: 0000240

Leak Detection: Stock Inventor, 10

Tank Num: 003

000000003 Container Num: Year Installed: 1968 Tank Capacity: 00006000 Tank Used for: **PRODUCT** Type of Fuel: 06 Container Construction Thickness: 0000240

Leak Detection: Stock Inventor, 10

Tank Num: 004

000000004 Container Num: Year Installed: 1968 Tank Capacity: 00006000 Tank Used for: **PRODUCT** Type of Fuel: Container Construction Thickness: 0000240

Leak Detection: Stock Inventor, 10

S110060556 **G64 CHEVRON** LUST SW **404 SARATOGA CERS HAZ WASTE** N/A

< 1/8 **SAN JOSE, CA 94510**

0.103 mi.

Actual:

545 ft. Site 26 of 29 in cluster G

Relative: Higher

Lead Agency:

142 ft. LUST: CHEVRON #9-4304 Name: 404 SARATOGA AVENUE Address: City,State,Zip: SAN JOSE, CA 95101

> Case Type: LUST Cleanup Site

Geo Track: $http://geotracker.waterboards.ca.gov/profile_report.asp?global_id=T0608500255$

SANTA CLARA COUNTY LOP

T0608500255 Global Id: Latitude: 37.320414 Longitude: -121.971663

Open - Verification Monitoring Status:

Status Date: 10/12/2017 **CERS TANKS**

HIST CORTESE

CHMIRS

Cortese **CUPA Listings**

HAZMAT

CERS

Distance **EDR ID Number** Elevation **EPA ID Number** Site Database(s)

CHEVRON (Continued) S110060556

Case Worker: AC 03-068 RB Case Number:

Local Agency: SANTA CLARA COUNTY LOP

File Location: All Files are on GeoTracker or in the Local Agency Database

Local Case Number: 07S1W16J03f

Potential Media Affect: Aquifer used for drinking water supply, Other Groundwater (uses other

than drinking water), Soil

Potential Contaminants of Concern: Benzene, Toluene, Xylene, MTBE / TBA / Other Fuel Oxygenates, Gasoline

Site History:

The site is an operating Chevron service station located at the northeast corner of Saratoga Avenue and Kiely Boulevard in San Jose, California (Figure 1). The site vicinity is primarily commercial and residential. The station features currently include an Oilstop facility in the eastern portion of the site, three underground storage tanks (USTs) along the northern edge of the site, and a small cashiers kiosk situated between two dispenser islands in the central to western portion of the site (Figure 2). An operating ARCO service station at 401 South Saratoga Avenue is located west of the site, on the northwest corner of Saratoga Avenue and Kiely Boulevard. Petroleum hydrocarbons, including methyl tertiary butyl ether (MTBE), have been detected in soil and groundwater at the ARCO site. The ARCO service station received environmental case closure from the Santa Clara Valley Water District (SCVWD) and Regional Water Quality Control Board (RWQCB) in November 1999. On August 22, 2003, the URS Corporation performed a one-time groundwater monitoring and sampling event at the ARCO service station at the request of the RWQCB. Total petroleum hydrocarbons (TPH) calculated as gasoline (TPHg) were only detected in the groundwater sample collected from well MW-5, at a concentration of 270 micrograms per liter ("g/L). Benzene was not detected at or above the laboratory reporting limit in any of the groundwater samples collected. MTBE was detected in the groundwater samples collected from ARCO wells MW-1, MW-3, MW-4, and MW-8 at concentrations of 6.8 "g/L, 1.2 "g/L, 1.5 "g/L, and 1.6 "g/L, respectively. The ARCO wells were destroyed in November and December 2005. A Jiffy Lube facility, which reportedly has a UST, is located at 403 Saratoga Avenue, on the southwest corner of Saratoga Avenue and Kiely Boulevard. A Chevron service station previously operated at this location prior to Jiffy Lube, and received environmental case closure from the SCVWD and RWQCB in May 1992. KPC, located at 445 South Kiely Boulevard, upgradient of the Chevron site, currently has a network of groundwater monitoring wells located downgradient and cross-gradient of the Chevron station. The KPC monitoring wells are intended to monitor the dry cleaning solvent plume in the shallow and deeper water bearing zones in the site vicinity. Based on a review of available data in the Geotracker database, KPC well MW-13, located approximately 200 feet (ft) downgradient on adjacent property northeast of the Chevron station, has previously contained detections of MTBE. KPC wells MW-5 and MW-13 have been incorporated into the monitoring and sampling program for the Chevron station. Well construction specifications for KPC wells MW-5 and MW-13 are summarized in Table 1. The site is located in the confined zone of the Santa Clara Valley Groundwater Basin1. The topography at the subject site is nearly flat, with an elevation of approximately 135 ft above mean sea level (msl). Soils underlying the site are typical valley alluvial deposits, consisting of interbedded coarse and fine-grained units which appear to be laterally discontinuous across the site. The fine-grained units beneath the site consist of

unconsolidated clay and silt, and the coarse-grained units consist of

Map ID Direction Distance Elevation

Site

MAP FINDINGS

Database(s)

CHEVRON (Continued) S110060556

unconsolidated silty sand, clayey sand, clean sand, gravelly sand and sandy gravel. In general, from surface grade to the maximum depth explored of 79.5 ft bgs, the discontinuous horizons of coarse-grained sediments beneath the site varies in thickness from approximately 2 to 25 ft, and the discontinuous horizons of fine-grained sediments varies in thickness from approximately 1 to 20 ft. A laterally continuous fine-grained clay and silt unit that varies in thickness from approximately 4 to 15 ft, typically encountered at depths between approximately 55 and 70 ft bgs, appears to separate the two water bearing zones beneath the site and site vicinity. First-encountered groundwater beneath the site had historically been observed to occur within a perched layer at approximately 40 to 60 ft bgs. A second deeper water-bearing zone has been encountered at approximately 75 ft bgs. Between 1995 and August 2006, groundwater rose approximately 20 to 40 ft within site wells. Between August 2006 and August 2009, groundwater levels at site wells had decreased by approximately 20 ft. Since August 2009, groundwater has risen an average of approximately 2.53 ft within site wells. During the first semiannual 2010 groundwater monitoring event on March 16, 2010, groundwater was observed in site wells at a depth of approximately 42 ft bgs. During periods of low water table, the shallow water bearing zone appears to be perched above the deeper water bearing zone, as evidenced by differing roundwater levels between the shallow and deeper monitoring wells. This was observed during the site groundwater monitoring events between August 1992 and August 1998. During periods of higher water table after August 1998, the groundwater levels in the shallow and deeper monitoring wells appear to be similar, suggesting a hydraulic connection between the shallow and deeper water bearing zones. Based on recent and historical groundwater monitoring data, groundwater flow direction beneath the site is typically to the northeast. A rose diagram showing groundwater flow direction trend is included as Figure 3. Previous environmental site assessment activities have been performed by Youngdahl & Associates, Alton Geoscience, Touchstone Developments (TD), RESNA Industries, Inc. (RESNA), Weiss Associates (WA), Blaine Tech Services, Inc. (Blaine), and Gettler-Ryan, Inc. (G-R). Historical soil data from the previous environmental site investigations are tabulated on Table 2. Historical groundwater data from site monitoring wells is included as Appendix 2 of Attachment A. In 1991, Youngdahl & Associates, Inc. performed a geotechnical engineering study at the subject site in order to explore subsurface conditions in the location of the existing USTs and in the proposed location of the new USTs, as well as to evaluate the effects of the proposed UST removal on the foundations of the nearby station canopy and product islands. The findings of the investigation, and recommendations to stabilize the tank excavation were presented in a report dated January 10, 1992. On January 20, 1992, Alton Geoscience performed a preliminary site assessment to determine the presence or absence of petroleum hydrocarbons in soils beneath the site, prior to tank and product piping replacement activities. Nine exploratory soil borings, designated B-1 through B-9, were drilled to a maximum depth of 20 ft bgs. Soil samples were collected for laboratory analysis from borings B-2, B-4, B-5, B-6, and B-8 at a depth of 19.5 ft bgs, and from boring B-4 at a depth of 16 ft bgs. Concentrations of up to 4 parts per million (ppm) TPHg and 0.33 ppm benzene were detected in the soil sample collected from boring B-4 at a depth of 16 ft bgs. On April 17, 1992, three USTs were removed from the site by Wendt

EDR ID Number

EPA ID Number

Map ID Direction Distance Elevation MAP FINDINGS

Site

Database(s)

EDR ID Number EPA ID Number

CHEVRON (Continued)

S110060556

Construction of Lodi, California. Compliance soil samples, designated RU-1 through RU-3, SU-1 through SU-3, and L-1 through L-3 were collected by TD from beneath the tanks at approximately 13 to 13.5 ft bgs. Additional compliance soil samples, designated P-1 through P-4, were collected from beneath the old product pipelines. TPHg and benzene were detected at maximum concentrations of 4,400 ppm and 130 ppm, respectively, in soil sample RU-3, which was collected from the southern end of the northern tank. Areas of visible contamination were reportedly overexcavated. The new USTs were installed along the northern portion of the property, as shown on Figure 2. In August 1992, RESNA installed four two-inch diameter groundwater monitoring wells, designated C-1 through C-4. Well C-1 was screened from 54 to 61 ft bgs, well C-2 from 74 to 76.5 ft bgs, well C-3 from 44.5 to 59 ft bgs, and well C-4 from 43.5 to 50.5 ft bgs. Selected soil samples were analyzed for TPHg and benzene, toluene, ethylbenzene, and total xylenes (BTEX) by Environmental Protection Agency (EPA) methods 5030/8020/8015. Concentrations of up to 50,000 ppm TPHg and 640 ppm benzene were detected in the soil sample collected from the boring for well C-1 at a depth of 20.5 ft bgs. Groundwater samples were collected from wells C-1 through C-4 on August 24, 1992. The samples were analyzed for TPHg and BTEX by EPA methods 5030/8020/8015. Concentrations of up to 21,000 ppm TPHg and 2,000 ppm benzene were detected in the groundwater sample collected from well C-1. A well survey completed by RESNA reported 46 wells within a \\%-mile radius of the site. Of these, only three wells were identified as potential domestic or irrigation wells; while the remaining appeared to be monitoring wells. The domestic or irrigation wells appear to be located between 600 and 2,000 ft north of the site. In December 1993, WA installed two four-inch diameter soil vapor extraction (SVE) wells, designated C-6 and C-7, and one two-inch diameter groundwater monitoring well, designated C-8. Wells C-6 and C-7 were screened from 20 to 45 ft bgs, and well C-8 was screened from 40.5 to 50.5 ft bgs. A soil boring, designated BH-5, was also advanced offsite to a depth of approximately 3 ft bgs. Selected soil samples from each well boring were analyzed for TPHg and BTEX by EPA methods 8020/8015. Concentrations of up to 19 ppm TPHg and 1.4 ppmbenzene were detected in the soil sample collected from the boring for well C-6 at a depth of 40.5 ft bgs. In March 1994, a groundwater sample from well C-3 was analyzed for the presence of volatile organic compounds including 1,2-Dichloroethene (DCE), 1,1-DCE, 1,2-Dichloroethane (DCA), Trichloroethylene (TCE), and perchloroethylene (PCE). None of these constituents were detected at or above the laboratory reporting limits. In December 1995, groundwater monitoring wells C-3 and C-8 were destroyed prior to the reconstruction of the station building. Although documentation of the well destructions could not be found in the files, verbal confirmation was provided by Bill Cameron of the SCVWD during a phone conversation with an SAIC employee on October 5, 2004. Based on historical groundwater monitoring data between 1994 and 1995, well C-8 was dry, and dissolved petroleum hydrocarbons were typically not detected at well C-3. On February 9, 1999, Pacific Environmental Group submitted a work plan for additional site assessment to the SCVWD. On November 10, 2000, Delta Environmental Consultants, Inc. submitted an addendum to the work plan in response to comments from the SCVWD. An official response to the work plan addendum was never received. In December 2005, SAIC installed one four-inch diameter groundwater monitoring well, designated C-9, and one two-inch diameter groundwater monitoring well, designated C-10.

Distance Elevation Site

Site Database(s) EPA ID Number

CHEVRON (Continued) S110060556

Wells C-9 and C-10 were each screened from 20 to 40 ft bgs. Selected soil samples from each well boring were analyzed for TPHg by EPA method 8015, BTEX by EPA method 8021, and fuel oxygenates MTBE, tert-butyl alcohol (TBA), di-isopropyl ether (DIPE), ether tertiary butyl ether (ETBE), and tert-amyl methyl ether (TAME) by EPA methods 8260B. Concentrations of up to 0.01 milligram/kilogram (mg/kg) benzene, 0.03 mg/kg toluene, and 0.02 mg/kg total xylenes were detected in the soil sample collected from the well boring C-10 at a depth of 34.5 ft bgs. Concentrations of up to 0.004 mg/kg MTBE were detected in the soil sample collected from the boring for well C-9 at a depth of 35 ft bgs. The results of the soil and groundwater investigation are documented in the SAIC report entitled Soil and Groundwater Investigation Report, dated January 30, 2006.

LUST:

Global Id: T0608500255

Contact Type: Local Agency Caseworker

Contact Name: AARON COSTA

Organization Name: SANTA CLARA COUNTY LOP Address: SANTA CLARA COUNTY LOP 1555 Berger Drive, Suite 300

City: SAN JOSE

Email: aaron.costa@cep.sccgov.org

Phone Number: 4089181954

LUST:

 Global Id:
 T0608500255

 Action Type:
 ENFORCEMENT

 Date:
 10/27/2011

 Action:
 Staff Letter

 Global Id:
 T0608500255

 Action Type:
 RESPONSE

 Date:
 12/30/2011

Action: Well Installation Report

 Global Id:
 T0608500255

 Action Type:
 RESPONSE

 Date:
 10/30/2016

Action: Monitoring Report - Semi-Annually

 Global Id:
 T0608500255

 Action Type:
 RESPONSE

 Date:
 01/27/2003

Action: Other Report / Document

 Global Id:
 T0608500255

 Action Type:
 RESPONSE

 Date:
 11/22/2017

Action: Well Installation Report

 Global Id:
 T0608500255

 Action Type:
 RESPONSE

 Date:
 10/30/2018

Action: Monitoring Report - Semi-Annually

Global Id: T0608500255 Action Type: RESPONSE

Direction Distance

EDR ID Number Elevation Site Database(s) **EPA ID Number**

CHEVRON (Continued) S110060556

Date: 12/18/1992

Monitoring Report - Quarterly Action:

Global Id: T0608500255 Action Type: **RESPONSE** 09/20/2012 Date:

Action: Conceptual Site Model

Global Id: T0608500255 Action Type: **RESPONSE** Date: 06/03/2005

Other Report / Document Action:

Global Id: T0608500255 Action Type: **RESPONSE** Date: 12/27/2011

Action: Well Destruction Report

Global Id: T0608500255 RESPONSE Action Type: Date: 07/08/1992 Action: Other Workplan

Global Id: T0608500255 **RESPONSE** Action Type: Date: 05/01/1992

Action: Tank Removal Report / UST Sampling Report

T0608500255 Global Id: Action Type: RESPONSE 10/12/1992 Date:

Action: Soil and Water Investigation Report

Global Id: T0608500255 **RESPONSE** Action Type: 05/11/1992 Date:

Action: Unauthorized Release Form

Global Id: T0608500255 **RESPONSE** Action Type: Date: 10/29/2010

Action: Monitoring Report - Quarterly

Global Id: T0608500255 **RESPONSE** Action Type: Date: 01/01/1992 Action: Correspondence

Global Id: T0608500255 Action Type: **RESPONSE** Date: 02/20/1992

Action: Other Report / Document

Global Id: T0608500255 Action Type: RESPONSE Date: 06/03/2005

Action: Other Report / Document

Direction Distance

EDR ID Number Elevation Site Database(s) **EPA ID Number**

CHEVRON (Continued) S110060556

Global Id: T0608500255 **ENFORCEMENT** Action Type: 12/02/2015 Date: Action: Staff Letter

Global Id: T0608500255 Action Type: **RESPONSE** Date: 10/30/2019

Action: Monitoring Report - Semi-Annually

Global Id: T0608500255 **RESPONSE** Action Type: Date: 01/30/2017

Action: Remedial Progress Report

Global Id: T0608500255 **RESPONSE** Action Type: 05/24/2013 Date:

Action: Soil and Water Investigation Workplan - Addendum - Regulator Responded

Global Id: T0608500255 RESPONSE Action Type: 10/23/2015 Date:

Action: Request for Closure - Regulator Responded

T0608500255 Global Id: Action Type: **RESPONSE** Date: 09/30/2016

Action: Other Workplan - Regulator Responded

Global Id: T0608500255 Action Type: **RESPONSE** Date: 01/29/2016

Action: Other Workplan - Regulator Responded

Global Id: T0608500255 **RESPONSE** Action Type: Date: 06/30/2017

Well Installation Workplan - Regulator Responded Action:

Global Id: T0608500255 REMEDIATION Action Type: Date: 04/17/1992 Action: Excavation

Global Id: T0608500255 Action Type: REMEDIATION Date: 01/01/2017

Action: In Situ Physical/Chemical Treatment (other than SVE)

T0608500255 Global Id: Action Type: **ENFORCEMENT** Date: 01/11/2005 Staff Letter - #46288 Action:

Global Id: T0608500255 Action Type: **ENFORCEMENT** Map ID MAP FINDINGS

Direction Distance Elevation

evation Site Database(s) EPA ID Number

CHEVRON (Continued) S110060556

Date: 02/16/2005

Action: Staff Letter - #46477

 Global Id:
 T0608500255

 Action Type:
 ENFORCEMENT

 Date:
 05/11/1992

Action: Staff Letter - #21950

 Global Id:
 T0608500255

 Action Type:
 ENFORCEMENT

 Date:
 05/15/1992

Action: Staff Letter - #21969

 Global Id:
 T0608500255

 Action Type:
 ENFORCEMENT

 Date:
 07/06/1992

Action: Staff Letter - #21971

 Global Id:
 T0608500255

 Action Type:
 ENFORCEMENT

 Date:
 04/08/1994

Action: Staff Letter - #21976

Global Id: T0608500255
Action Type: ENFORCEMENT
Date: 05/23/1996

Action: Staff Letter - #21981

 Global Id:
 T0608500255

 Action Type:
 ENFORCEMENT

 Date:
 09/30/1997

Action: Staff Letter - #21986

 Global Id:
 T0608500255

 Action Type:
 ENFORCEMENT

 Date:
 06/15/1998

Action: Staff Letter - #21991

 Global Id:
 T0608500255

 Action Type:
 ENFORCEMENT

 Date:
 09/15/2001

Action: Staff Letter - #21832

 Global Id:
 T0608500255

 Action Type:
 ENFORCEMENT

 Date:
 02/05/2016

 Action:
 Staff Letter

 Global Id:
 T0608500255

 Action Type:
 ENFORCEMENT

 Date:
 05/04/2017

 Action:
 Staff Letter

 Global Id:
 T0608500255

 Action Type:
 ENFORCEMENT

 Date:
 10/28/2016

 Action:
 Staff Letter

Map ID MAP FINDINGS

Direction Distance

Elevation Site Database(s) EPA ID Number

CHEVRON (Continued) S110060556

 Global Id:
 T0608500255

 Action Type:
 ENFORCEMENT

 Date:
 06/14/2005

 Action:
 Staff Letter - #50614

 Global Id:
 T0608500255

 Action Type:
 ENFORCEMENT

 Date:
 07/06/1992

Action: Notice of Responsibility - #39581

 Global Id:
 T0608500255

 Action Type:
 ENFORCEMENT

 Date:
 09/29/1992

 Action:
 Staff Letter - #21974

 Global Id:
 T0608500255

 Action Type:
 ENFORCEMENT

 Date:
 08/01/1997

Action: Staff Letter - #21984

 Global Id:
 T0608500255

 Action Type:
 ENFORCEMENT

 Date:
 07/15/1999

Action: Staff Letter - #21825

 Global Id:
 T0608500255

 Action Type:
 ENFORCEMENT

 Date:
 07/10/2013

 Action:
 Staff Letter

 Global Id:
 T0608500255

 Action Type:
 ENFORCEMENT

 Date:
 11/17/2008

Action: Staff Letter - #80027111

 Global Id:
 T0608500255

 Action Type:
 ENFORCEMENT

 Date:
 07/14/2017

 Action:
 Staff Letter

 Global Id:
 T0608500255

 Action Type:
 Other

 Date:
 05/12/1992

 Action:
 Leak Reported

Global Id: T0608500255
Action Type: RESPONSE
Date: 02/12/2005

Action: Soil and Water Investigation Workplan

 Global Id:
 T0608500255

 Action Type:
 RESPONSE

 Date:
 08/15/1997

Action: Monitoring Report - Quarterly

Global Id: T0608500255
Action Type: RESPONSE

Direction Distance

EDR ID Number Elevation Site Database(s) **EPA ID Number**

CHEVRON (Continued) S110060556

Date: 05/13/2005

Soil and Water Investigation Report Action:

Global Id: T0608500255 Action Type: **RESPONSE** 04/30/1999 Date:

Action: Monitoring Report - Quarterly

Global Id: T0608500255 Action Type: **RESPONSE** Date: 10/31/2013

Action: Site Assessment Report

Global Id: T0608500255 Action Type: **ENFORCEMENT** Date: 04/17/2018 Action: Staff Letter

Global Id: T0608500255 **ENFORCEMENT** Action Type: Date: 10/12/2017 Action: Staff Letter

Global Id: T0608500255 Action Type: **RESPONSE** Date: 01/09/2009

Action: Preliminary Site Assessment Workplan - Addendum

T0608500255 Global Id: Action Type: **RESPONSE** 01/31/2010 Date:

Action: Monitoring Report - Quarterly

Global Id: T0608500255 **RESPONSE** Action Type: 10/31/2009 Date:

Action: Monitoring Report - Semi-Annually

T0608500255 Global Id: RESPONSE Action Type: Date: 08/26/1994

Action: Soil and Water Investigation Report

Global Id: T0608500255 Action Type: **RESPONSE** Date: 10/30/1997

Action: Monitoring Report - Quarterly

Global Id: T0608500255 Action Type: **RESPONSE** Date: 05/06/1996

Action: Monitoring Report - Quarterly

Global Id: T0608500255 Action Type: RESPONSE Date: 07/30/1999

Action: Monitoring Report - Quarterly

Distance

Elevation Site Database(s) EPA ID Number

CHEVRON (Continued) S110060556

 Global Id:
 T0608500255

 Action Type:
 RESPONSE

 Date:
 07/30/2002

Action: Monitoring Report - Quarterly

 Global Id:
 T0608500255

 Action Type:
 RESPONSE

 Date:
 04/30/2002

Action: Monitoring Report - Quarterly

 Global Id:
 T0608500255

 Action Type:
 RESPONSE

 Date:
 07/30/1998

Action: Monitoring Report - Quarterly

Global Id: T0608500255
Action Type: RESPONSE
Date: 07/22/1992

Action: Other Report / Document

Global Id: T0608500255
Action Type: RESPONSE
Date: 08/20/1992

Action: Soil and Water Investigation Workplan

Global Id: T0608500255
Action Type: RESPONSE
Date: 10/16/1992

Action: Soil and Water Investigation Report

 Global Id:
 T0608500255

 Action Type:
 RESPONSE

 Date:
 10/30/2001

Action: Monitoring Report - Quarterly

 Global Id:
 T0608500255

 Action Type:
 ENFORCEMENT

 Date:
 05/11/2009

Action: Staff Letter - #9002115

 Global Id:
 T0608500255

 Action Type:
 ENFORCEMENT

 Date:
 08/10/2009

 Action:
 Staff Letter

 Global Id:
 T0608500255

 Action Type:
 ENFORCEMENT

 Date:
 08/10/2009

 Action:
 Staff Letter

 Global Id:
 T0608500255

 Action Type:
 ENFORCEMENT

 Date:
 08/10/2009

 Action:
 Staff Letter

Global Id: T0608500255
Action Type: ENFORCEMENT

Distance

Elevation Site Database(s) EPA ID Number

CHEVRON (Continued) S110060556

Date: 06/03/2005 Action: Other Report

 Global Id:
 T0608500255

 Action Type:
 ENFORCEMENT

 Date:
 09/18/2017

 Action:
 Staff Letter

 Global Id:
 T0608500255

 Action Type:
 RESPONSE

 Date:
 04/30/2010

Action: Monitoring Report - Semi-Annually

 Global Id:
 T0608500255

 Action Type:
 RESPONSE

 Date:
 04/30/1998

Action: Monitoring Report - Quarterly

 Global Id:
 T0608500255

 Action Type:
 RESPONSE

 Date:
 05/11/1992

Action: Other Report / Document

 Global Id:
 T0608500255

 Action Type:
 ENFORCEMENT

 Date:
 05/13/2014

 Action:
 Staff Letter

Global Id: T0608500255
Action Type: RESPONSE
Date: 04/23/2010

Action: Soil and Water Investigation Report

Global Id: T0608500255
Action Type: RESPONSE
Date: 10/01/2014

Action: CAP/RAP - Other Report

Global Id: T0608500255
Action Type: RESPONSE
Date: 07/30/2015

Action: Remedial Progress Report

Global Id: T0608500255
Action Type: RESPONSE
Date: 04/30/2015

Action: Monitoring Report - Semi-Annually

Global Id: T0608500255
Action Type: ENFORCEMENT
Date: 03/19/2013
Action: Staff Letter

 Global Id:
 T0608500255

 Action Type:
 ENFORCEMENT

 Date:
 03/23/2015

 Action:
 Staff Letter

Map ID MAP FINDINGS

Direction Distance Elevation

vation Site Database(s) EPA ID Number

CHEVRON (Continued) S110060556

 Global Id:
 T0608500255

 Action Type:
 ENFORCEMENT

 Date:
 06/14/2019

 Action:
 Staff Letter

 Global Id:
 T0608500255

 Action Type:
 ENFORCEMENT

 Date:
 05/27/2016

Action: Clean Up Fund - Case Closure Review Summary Report (RSR)

Global Id: T0608500255
Action Type: RESPONSE
Date: 10/30/2014

Action: Monitoring Report - Semi-Annually

 Global Id:
 T0608500255

 Action Type:
 ENFORCEMENT

 Date:
 09/29/2005

Action: Staff Letter - #50929

 Global Id:
 T0608500255

 Action Type:
 ENFORCEMENT

 Date:
 07/26/2011

 Action:
 Staff Letter

 Global Id:
 T0608500255

 Action Type:
 ENFORCEMENT

 Date:
 08/22/2014

 Action:
 Staff Letter

Global Id: T0608500255
Action Type: Other
Date: 04/17/1992
Action: Leak Discovery

 Global Id:
 T0608500255

 Action Type:
 RESPONSE

 Date:
 04/30/2016

Action: Monitoring Report - Semi-Annually

LUST:

Global Id: T0608500255

Status: Open - Case Begin Date

Status Date: 04/16/1992

Global Id: T0608500255

Status: Open - Site Assessment

Status Date: 04/16/1992

Global Id: T0608500255

Status: Open - Site Assessment

Status Date: 07/08/1992

Global Id: T0608500255
Status: Open - Remediation

Status Date: 03/20/2015

Map ID MAP FINDINGS

Direction Distance

Elevation Site Database(s) EPA ID Number

CHEVRON (Continued) S110060556

Global Id: T0608500255

Status: Open - Verification Monitoring

Status Date: 10/12/2017

CERS HAZ WASTE:

Name: OILSTOP DRIVE THRU OIL CHANGE

Address: 404 SARATOGA AV B City,State,Zip: SAN JOSE, CA 95129

Site ID: 53575 CERS ID: 10088929

CERS Description: Hazardous Waste Generator

Name: CHEVRON STATION #94304

Address: 404 SARATOGA AV City,State,Zip: SAN JOSE, CA 95129

Site ID: 104954 CERS ID: 10352662

CERS Description: Hazardous Waste Generator

CERS TANKS:

Name: CHEVRON STATION #94304

Address: 404 SARATOGA AV City,State,Zip: SAN JOSE, CA 95129

Site ID: 104954 CERS ID: 10352662

CERS Description: Underground Storage Tank

Name: OILSTOP DRIVE THRU OIL CHANGE

Address: 404 SARATOGA AV B City,State,Zip: SAN JOSE, CA 95129

Site ID: 53575 CERS ID: 10088929

CERS Description: Aboveground Petroleum Storage

CHMIRS:

Name: Not reported Address: 404 SARATOGA AVE

City, State, Zip: SAN JOSE, CA 95129

OES Incident Number: 16-4946 OES notification: 08/13/2016 OES Date: Not reported **OES Time:** Not reported **Date Completed:** Not reported Property Use: Not reported Agency Id Number: Not reported Agency Incident Number: Not reported Time Notified: Not reported Time Completed: Not reported Not reported Surrounding Area: **Estimated Temperature:** Not reported Property Management: Not reported More Than Two Substances Involved?: Not reported Resp Agncy Personel # Of Decontaminated: Not reported Responding Agency Personel # Of Injuries: Not reported Responding Agency Personel # Of Fatalities: Not reported

Distance

Elevation Site Database(s) EPA ID Number

CHEVRON (Continued) S110060556

Others Number Of Decontaminated: Not reported Others Number Of Injuries: Not reported Others Number Of Fatalities: Not reported Vehicle Make/year: Not reported Vehicle License Number: Not reported Not reported Vehicle State: Not reported Vehicle Id Number: CA DOT PUC/ICC Number: Not reported Company Name: Not reported Reporting Officer Name/ID: Not reported Report Date: Not reported Facility Telephone: Not reported Waterway Involved: No

Waterway: Not reported Spill Site: Service Station Cleanup By: Contractor Containment: Not reported What Happened: Not reported Type: Not reported Measure: Not reported Other: Not reported **PETROLEUM** Type: Measure: Gal(s) Other: Not reported Date/Time: 2230 Year: 2016 Agency: Chevron Incident Date: 08/12/2016

Admin Agency: Santa Clara County Department of Environmental Health

Amount: Not reported Contained: Yes

Site Type:

Date:

Substance:

Quantity Released:

Not reported

Engine Oil

1.5

Unknown:

Substance #2:

Substance #3:

Evacuations:

Not reported

#1 Pipeline: No #2 Pipeline: No #3 Pipeline: No #1 Vessel >= 300 Tons: No #2 Vessel >= 300 Tons: No #3 Vessel >= 300 Tons: No Evacs: No Injuries: No Fatals: No

Comments: Not reported

Description: RP States: A customer's vehicle released 1.5

gallons of engine oil on to the concrete pad of the service station. The spill is contained and was cleaned by station personnel and a third-party contractor. No waterways were

impacted.

Direction Distance

EDR ID Number Elevation Site Database(s) **EPA ID Number**

CHEVRON (Continued) S110060556

CORTESE:

CHEVRON #9-4304 Name: 404 SARATOGA AVENUE Address: City,State,Zip: SAN JOSE, CA 95101

Region: CORTESE Envirostor Id: Not reported Global ID: T0608500255

Site/Facility Type: LUST CLEANUP SITE

Cleanup Status: **OPEN - VERIFICATION MONITORING**

Status Date: Not reported Site Code: Not reported Latitude: Not reported Longitude: Not reported Owner: Not reported Not reported Enf Type: Swat R: Not reported Flag: active Order No: Not reported Waste Discharge System No: Not reported Not reported Effective Date: Region 2: Not reported WID Id: Not reported Solid Waste Id No: Not reported Not reported Waste Management Uit Name:

CUPA SANTA CLARA:

File Name:

OILSTOP DRIVE THRU OIL CHANGE Name:

Active Open

Address: 404 SARATOGA AV B City,State,Zip: SAN JOSE, CA 95129 Region: SANTA CLARA PE#: Not reported

HMBP FACILITY, 7-9 CHEMICALS Program Description:

37.320338 Latitude: Longitude: -121.972114 Record ID: PR0396861 Facility ID: FA0254845

OILSTOP DRIVE THRU OIL CHANGE Name:

Address: 404 SARATOGA AV B SAN JOSE, CA 95129 City,State,Zip: Region: SANTA CLARA

PE#: 2011

Program Description: APSA FACILITY-SPCC TEMPLATE (<10,000 GAL CAP)

Latitude: 37.320338 Longitude: -121.972114 Record ID: PR0401003 Facility ID: FA0254845

OILSTOP DRIVE THRU OIL CHANGE Name:

Address: 404 SARATOGA AV B **SAN JOSE, CA 95129** City,State,Zip: SANTA CLARA Region:

PE#: 2206

Program Description: GENERATES 5 TO <25 TONS/YR

Latitude: 37.320338

Direction Distance

EDR ID Number Elevation Site Database(s) **EPA ID Number**

CHEVRON (Continued) S110060556

Longitude: -121.972114 Record ID: PR0371982 Facility ID: FA0254845

CHEVRON STATION #94304 Name:

Address: 404 SARATOGA AV City,State,Zip: **SAN JOSE, CA 95129** Region: SANTA CLARA

PE#: 2205

Program Description: GENERATES 100 KG YR TO <5 TONS/YR

Latitude: 37.320338 Longitude: -121.972114 Record ID: PR0380107 Facility ID: FA0259420

CHEVRON STATION #94304 Name:

Address: 404 SARATOGA AV **SAN JOSE, CA 95129** City,State,Zip: Region: SANTA CLARA PE#: Not reported

Program Description: HMBP FACILITY, 1-3 CHEMICALS

Latitude: 37.320338 Lonaitude: -121.972114 Record ID: PR0397785 Facility ID: FA0259420

Name: CHEVRON STATION #94304

Address: 404 SARATOGA AV City, State, Zip: SAN JOSE, CA 95129 Region: SANTA CLARA

PE#: 2399

Program Description: UNDERGROUND STORAGE TANK PROGRAM RECORD

Latitude: 37.320338 Longitude: -121.972114 Record ID: PR0397900 Facility ID: FA0259420

HIST CORTESE:

edr_fname: **CHEVRON** edr_fadd1: 404 SARATOGA City,State,Zip: SAN JOSE, CA 94510

Region: CORTESE Facility County Code: LTNKA Reg By: Reg Id: 43-0191

SAN JOSE HAZMAT:

CHEVRON USA STATION #94304 Name:

Address: 404 SARATOGA AV A SAN JOSE, CA 95129 City,State,Zip:

Region: SAN JOSE File Num: 400224

Class: Gasoline Station

Name: OIL STOP INC Address: 404 SARATOGA AV B Map ID MAP FINDINGS

Direction Distance

Elevation Site Database(s) EPA ID Number

CHEVRON (Continued) S110060556

City,State,Zip: SAN JOSE, CA 95129

Region: SAN JOSE File Num: 402485

Class: Auto Wrecking/Misc Simple Facility

CERS:

Name: OILSTOP DRIVE THRU OIL CHANGE

Address: 404 SARATOGA AV B City,State,Zip: SAN JOSE, CA 95129

Site ID: 53575 CERS ID: 10088929

CERS Description: Chemical Storage Facilities

Violations:

Site ID: 53575

Site Name: Ollstop Drive Thru Oil Change

Violation Date: 08-25-2017

Citation: 22 CCR 12 66262.34(f) - California Code of Regulations, Title 22,

Chapter 12, Section(s) 66262.34(f)

Violation Description: Failure to properly label hazardous waste accumulation containers and

portable tanks with the following requirements: "Hazardous Waste", name and address of the generator, physical and chemical

characteristics of the Hazardous Waste, and starting accumulation

date.

Violation Notes: Returned to compliance on 09/05/2017. Observed the following hazardous

waste containers and tanks un-labeled, incompletely labeled, or incorrectly labeled: Basement: - 1300 gallon used oil tank not marked with initial accumulation date (says "see top"- initial accumulation dates written on label affixed to the wall in the High Bay) - one 5 gallon bucket of used paper filters un-labeled - one 5 gallon bucket of used oil un-labeled - two 5 gallon buckets of used oil draining of off scrap metal un-labeled - one 5 gallon bucket of used oil drained

from "contaminated containers" un-labeled Hazardous Waste Accumulation Area: - two 55 gallon drums of "oily solids" (observed to contain used paper filters) missing initial accumulation date, physical state, and hazardous properties High Bay: - two funnel drain trays accumulating used oil un-labeled - two used power steering fluid evacuators un-labeled (emptied daily) - two used antifreeze/coolant evacuators

un-labeled (emptied daily)

Violation Division: Santa Clara County Environmental Health

Violation Program: HW
Violation Source: CERS

Site ID: 53575

Site Name: Ollstop Drive Thru Oil Change

Violation Date: 08-25-2017

Citation: HSC 6.95 25508(a)(1) - California Health and Safety Code, Chapter

6.95, Section(s) 25508(a)(1)

Violation Description: Failure to establish and electronically submit an adequate emergency

response plan and procedures for a release or threatened release of a

hazardous material.

Violation Notes: Returned to compliance on 09/14/2017. The Emergency Response Plan does

not instruct the facility to immediately notify CalOES and HMCD of a release or threatened release of a hazardous material (only includes

instructions to call 911 during an emergency).

Violation Division: Santa Clara County Environmental Health

Violation Program: HMRRP

Distance EDR ID Number Elevation Site EDR ID Number Database(s) EPA ID Number

CHEVRON (Continued) S110060556

Violation Source: CERS

Site ID: 53575

Site Name: Ollstop Drive Thru Oil Change

Violation Date: 08-25-2017

Citation: 22 CCR 15 66265.52 - California Code of Regulations, Title 22, Chapter

15, Section(s) 66265.52

Violation Description: Failure to include one or more elements in the Contingency Plan

including but not limited to the following: description of actions personnel will take in response to a release or emergency, arrangements with local authorities, list of emergency coordinators including name, addresses & phone numbers, list of emergency equipment and their physical description, location and capabilities,?evacuation plan, and OES phone number. (If the owner or operator has already prepared a Spill Prevention, Control, and Countermeasures (SPCC) Plan

prepared a Spill Prevention, Control, and Countermeasures (SPCC) Plan or some other emergency or contingency plan, the owner or operator need only amend that plan to incorporate hazardous waste management

provisions.)

Violation Notes: Returned to compliance on 09/18/2017. The SPCC and Contingency Plans

submitted on CERS and available on-site does not include the following required information: - a description of any arrangements with local emergency responders, contractors, or hospitals - addresses and phone numbers (both office and home) for the primary and secondary emergency coordinator - a list of all emergency equipment and decontamination equipment at the facility, including the location and a physical description of each item and a brief outline of its capabilities -

actions taken in response to explosions
Santa Clara County Environmental Health

Violation Division:

Violation Program:

Violation Source:

Santa Clara County Env
HW
CERS

Site ID: 53575

Site Name: Ollstop Drive Thru Oil Change

Violation Date: 08-25-2017

Citation: HSC 6.5 Multiple - California Health and Safety Code, Chapter 6.5,

Section(s) Multiple

Violation Description: Hazardous Waste Generator Program - Release/Leaks/Spills - General Violation Notes: Returned to compliance on 10/17/2017. The Contingency Plan incorrectly

states that the Environmental Health division must be notified of a release by calling 911, but does not instruct the emergency

release by calling 911, but does not instruct the emergency coordinator to report an incident to the California Office of Emergency Services and Santa Clara County Department of Environmental

Health (HMCD) and does not instruct the owner/operator to submit a Contingency Plan Activation Report to DTSC and HMCD within 15 days after the incident. A print-out of required Emergency Procedures

instructions will be provided with this inspection report.

Violation Division: Santa Clara County Environmental Health

Violation Program: HW
Violation Source: CERS

Site ID: 53575

Site Name: Ollstop Drive Thru Oil Change

Violation Date: 08-25-2017

Citation: HSC 6.5 25250.22 - California Health and Safety Code, Chapter 6.5,

Section(s) 25250.22

Violation Description: Failure to properly manage used oil and/or fuel filters in accordance

with the requirements.

Distance EDR ID Number
Elevation Site EPA ID Number

CHEVRON (Continued) S110060556

Violation Notes: Returned to compliance on 09/08/2017. 1) Two 55 gallon drums in the

hazardous waste accumulation area are labeled only as "used oil and gasoline filters" and with an initial accumulation date. Metal-encased used oil filters must be labeled with an initial accumulation date and as "drained used oil filters" or as 'drained used oil and gasoline filters" if gasoline filters are also accumulated. NOTE: A third 55 gallon drum is also missing the word "drained," but was empty at the time of inspection. 2) The facility is separating metal-encased used oil filters from paper used oil filters, crushing the metal-encased used oil filters, and intends to label the metal-encased used oil filters in accordance with the relaxed requirements of "drained used oil filters," rather than fully-regulated hazardous waste. Asbury Environmental is transporting the metal-encased used oil filters on a bill of lading to SA Recycling, but when the hazardous waste transporter, Clean Tech Environmental, is transporting the used oil

[Truncated]

Violation Division: Santa Clara County Environmental Health

Violation Program: HW
Violation Source: CERS

Site ID: 53575

Site Name: Ollstop Drive Thru Oil Change

Violation Date: 08-25-2017

Citation: 40 CFR 1 265.35 - U.S. Code of Federal Regulations, Title 40, Chapter

1, Section(s) 265.35

Violation Description: Failure to maintain aisle space to allow the unobstructed movement of

personnel, fire protection equipment, spill control equipment, and decontamination equipment to any area of facility operation in an emergency, unless aisle space is not needed for any of these purposes.

Violation Notes: Returned to compliance on 09/05/2017. Hazardous Waste Accumulation

Area: - One 55 gallon drum of "used oil and gasoline filters" could not be accessed during inspection, because the drum is completely blocked by other hazardous waste drums and construction equipment.

Violation Division: Santa Clara County Environmental Health

Violation Program: HW
Violation Source: CERS

Site ID: 53575

Site Name: Ollstop Drive Thru Oil Change

Violation Date: 08-25-2017

Citation: HSC 6.95 25508(a)(1) - California Health and Safety Code, Chapter

6.95, Section(s) 25508(a)(1)

Violation Description: Failure to complete and electronically submit hazardous material

inventory information for all reportable hazardous materials on site

at or above reportable quantities.

Violation Notes: Returned to compliance on 09/14/2017. The Hazardous Materials

Inventory does not include the following hazardous materials/wastes that are handled in HMBP reportable quantities: - three 55 gallon drums of crushed, metal-encased used oil filters - 63 one gallon

containers of 15W-40

Violation Division: Santa Clara County Environmental Health

Violation Program: HMRRP
Violation Source: CERS

Site ID: 53575

Site Name: Ollstop Drive Thru Oil Change

Violation Date: 08-25-2017

Distance EDR ID Number Elevation Site EDR ID Number Database(s) EPA ID Number

CHEVRON (Continued) S110060556

Citation: 22 CCR 15 66265.192(a) - California Code of Regulations, Title 22,

Chapter 15, Section(s) 66265.192(a)

Violation Description: Failure to obtain and maintain a written assessment reviewed and certified by an independent, qualified, professional engineer prior to

placing the tank system in service. The written assessment shall state that, the new hazardous waste tank system has sufficient structural integrity, is acceptable for the transferring, storing and treating of hazardous waste, and that the tanks and containment system including the foundation, structural support, seams, connections, and pressure controls (if applicable) are suitably designed to meet the regulation.

Violation Notes: A hazardous waste tank system assessment has not been prepared for the

used oil tank and the used antifreeze tank.

Violation Division: Santa Clara County Environmental Health

Violation Program: HW
Violation Source: CERS

Site ID: 53575

Site Name: Ollstop Drive Thru Oil Change

Violation Date: 08-25-2017

Citation: 22 CCR 15 66265.195(c) - California Code of Regulations, Title 22,

Chapter 15, Section(s) 66265.195(c)

Violation Description: Failure to conduct and document inspections of hazardous waste tank

systems each operating day and retain records of those inspections at

the facility.

Violation Notes: Returned to compliance on 10/17/2017. 1) The used oil tank is a

single-walled tank located in the basement and is placed directly up against the eastern wall. A means to inspect the tank wall for corrosion and releases of waste could not be demonstrated. All portions of the "aboveground" tank system must be inspected daily. Provide documentation as to how the facility will ensure that all sides of the tank system are inspected for corrosion and releases of waste. 2) The used oil and used antifreeze tanks are being inspected daily, but the tank inspection records only include the employee's initials next to "Oil Tank Insp." and "CL Tank Insp." on the facility calendar. The calendar instructs the employee to "Initial 'Tank Inspect' line to certify that all tanks were inspected for leaks," but does not instruct the employee to inspect for any of the other required information identified below. Note that spills of used oil and used oil sludge from old spills were observed around the used oil

tanks, which made [Truncated]

Violation Division: Santa Clara County Environmental Health

Violation Program: HW
Violation Source: CERS

Site ID: 53575

Site Name: Ollstop Drive Thru Oil Change

Violation Date: 08-25-2017

Citation: 22 CCR 12 66262.42(a), (b), (d) - California Code of Regulations,

Title 22, Chapter 12, Section(s) 66262.42(a), (b), (d)

Violation Description: Failure to determine the status of any hazardous waste if a signed

copy of the manifest isn?t received within 35 days of the date the waste was accepted by the initial transporter and/or to submit an Exception Report to DTSC if a signed copy of the manifest isn?t received within 45 days of the date the waste was accepted by the

initial transporter.

Violation Notes: Returned to compliance on 09/08/2017. A generator-copy of the

following Uniform Hazardous Waste Manifests are on-site, but no

Distance Elevation Site EDR ID Number

Database(s) EPA ID Number

CHEVRON (Continued) S110060556

TSDF-copy is on-site (NOTE: neither the TSDF-copy or the generator-copy are available for review on the State Hazardous Waste Tracking System either): - 016869376JJK (Ship Date: 6/9/2017) - 017341679JJK (Ship Date: 5/22/2017) - 017027826JJK (Ship Date: 3/2/2017) - 017027927JJK (Ship Date: 1/18/2017) - 016698605JJK (Ship Date: 12/8/2016) - 016341176JJK (Ship Date: 9/12/2016) - 016551691JJK (Ship Date: 10/18/2014) NOTE: All of the above manifests are used to transport used oil-saturated absorbent, paper used oil filters, and metal-encased used oil filters by Clean Tech Environmental to the

Clean Tech Environmental TSDF in Irwindale, CA.

Violation Division: Santa Clara County Environmental Health

Violation Program: HW
Violation Source: CERS

Site ID: 53575

Site Name: Ollstop Drive Thru Oil Change

Violation Date: 08-25-2017

Citation: HSC 6.95 25505(a)(4) - California Health and Safety Code, Chapter

6.95, Section(s) 25505(a)(4)

Violation Description: Failure to provide initial and annual training to all employees in

safety procedures in the event of a release or threatened release of a hazardous material or failure to document and maintain training

records for a minimum of three years.

Violation Notes: Returned to compliance on 09/14/2017. Employees are provided with HMBP

training on an annual basis, but the training only instructs the facility to retain HMBP training records for one year. Note that two years of HMBP training records (2017, 2016) were available for review during inspection. The HMBP training record does not include the names

of employees identified on other safety training records (e.g. Fernando Morales, Sasha Plornikov, Irwin M.). Ensure that all

employees are provided with HMBP training. Santa Clara County Environmental Health

Violation Program: HMRRP Violation Source: CERS

Violation Division:

Site ID: 53575

Site Name: Ollstop Drive Thru Oil Change

Violation Date: 08-25-2017

Citation: 22 CCR 15 66265.194 - California Code of Regulations, Title 22,

Chapter 15, Section(s) 66265.194

Violation Description: Failure of the operator for placing wastes or treatment reagents in a

tank system that could cause the tank , its ancillary equipment, or the secondary containment system to rupture, leak, corrode, or otherwise fail; and for not using appropriate controls and practices to prevent spills and overflows from tank or secondary containment systems. (Uncovered tanks shall be operated to ensure at least 60 centimeters (2 feet) of freeboard, unless the tank is equipped with a

containment structure).

Violation Notes: Returned to compliance on 10/17/2017. Used antifreeze is pumped into

the used antifreeze tank in the basement from the used antifreeze evacuators in the high bay, but no overfill prevention control is

installed

Violation Division: Santa Clara County Environmental Health

Violation Program: HW Violation Source: CERS

Site ID: 53575

Distance EDR ID Number Elevation Site EDR ID Number Database(s) EPA ID Number

CHEVRON (Continued) S110060556

Site Name: Ollstop Drive Thru Oil Change

Violation Date: 08-25-2017

Citation: 22 CCR 12 66262.23(a)(4) - California Code of Regulations, Title 22,

Chapter 12, Section(s) 66262.23(a)(4)

Violation Description: Failure to send a legible copy of each hazardous waste manifest to the

Department within 30 days of each shipment of hazardous waste.

Violation Notes: Returned to compliance on 09/08/2017. The facility is not mailing a

copy of the "generator-copy" of each Uniform Hazardous Waste Manifest to DTSC within 30 days of waste pick-up, as evidenced by neither a generator-copy nor a TSDF-copy of the manifests listed in the "Manifest Exception Reporting" being available for review of the

State's Hazardous Waste Tracking System.

Violation Division: Santa Clara County Environmental Health

Violation Program: HW
Violation Source: CERS

Site ID: 53575

Site Name: Ollstop Drive Thru Oil Change

Violation Date: 08-25-2017

Citation: HSC 6.5 Multiple - California Health and Safety Code, Chapter 6.5,

Section(s) Multiple

Violation Description: Hazardous Waste Generator Program - Administration/Documentation -

General

Violation Notes: Returned to compliance on 09/05/2017. The facility retains a copy of

each consolidated manifest on-site. With exception of a few consolidated manifest copies, information on the consolidated manifest copies from the past 3 years is illegible. Either retain a legible copy of each consolidated manifest or retain the original consolidated

manifest and ensure all required information is legible.

Violation Division: Santa Clara County Environmental Health

Violation Program: HW
Violation Source: CERS

Site ID: 53575

Site Name: Ollstop Drive Thru Oil Change

Violation Date: 08-25-2017

Citation: 40 CFR 1 265.31 - U.S. Code of Federal Regulations, Title 40, Chapter

1, Section(s) 265.31

Violation Description: Failure to maintain and operate the facility to minimize the

possibility of a fire, explosion, or any unplanned sudden or

non-sudden release of hazardous waste or hazardous waste constituents

to air, soil, or surface water which could threaten human health or

the environment.

Violation Notes: Returned to compliance on 09/05/2017. Basement: - One 5 gallon bucket

of used oil, one 5 gallon bucket of used paper filters, and one 5 gallon bucket of metal-encased used oil filters are situated so that half of the buckets are off the ledge of the used oil tank and are leaning at an approximately 30 degree angle against a pillar. The buckets are open, since waste is actively being added during oil and filter changes. - Observed free-flowing used oil and used oil sludge underneath the overhang of the used oil tank and the ATF tank. Used oil spills must be immediately collected and managed as hazardous waste. Hazardous Waste Accumulation Area: - Observed free-flowing quantities of used oil on top of a 55 gallon drum labeled as "used oil and gasoline filters" and a 55 gallon drum labeled as "oily solids"

Violation Division: Santa Clara County Environmental Health

Violation Program: HW

Distance EDR ID Number Elevation Site EDR ID Number Database(s) EPA ID Number

CHEVRON (Continued) S110060556

Violation Source: CERS

Site ID: 53575

Site Name: Ollstop Drive Thru Oil Change

Violation Date: 08-25-2017

Citation: 22 CCR 15 66265.16 - California Code of Regulations, Title 22, Chapter

15, Section(s) 66265.16

Violation Description: Failure to provide employees with hazardous waste training within the

first six months after the date of their employment or assignment to a facility, or to a new position at a facility and annually thereafter. Training records on current personnel shall be kept until closure of the facility and for former employees the record shall be kept for at least three years from the date the employee last worked at the

facility.

Violation Notes: Returned to compliance on 09/14/2017. 1) Hazardous waste training is

provided to employees in December of every year with the most recent training occurring on 12/17/2016, but the records only include the name of the employee and no other required information identified below. Note that employee names observed on other monthly training records are not included in the hazardous waste training record (Sasha Plornikov, Chris Chavez) . 2) Only the 2016 hazardous waste training record is available for review. Note that the hazardous waste training plan states that only one year of training records shall be retained. Hazardous waste training records must be retained for three years.

Canto Clara County Environmental Health

Violation Division: Santa Clara County Environmental Health

Violation Program: HW
Violation Source: CERS

Evaluation:

Eval General Type: Compliance Evaluation Inspection

Eval Date: 08-25-2017 Violations Found: Yes

Eval Type: Routine done by local agency

Eval Notes: On-site to conduct a routine hazardous materials business plan (HMBP)

inspection. The following hazardous materials/wastes were observed in HMBP-reportable quantities: 1. Lubricating Oils: a. 10W-30: two 1,000 gallon black tanks b. ATF: 890 gallon tank c. 5W-30: one 1,000 gallon black tank, one 500 gallon white tank d. 0W-20: one 500 gallon tank e. 80W-90 Gear Lube: one 890 gallon tank f. 5W-40: one 200 gallon tank g. 15W-40: 63 x 1 gallon containers 2. Used Oil: 1,405 gallons total a. one 1,300 gallon tank b. one 55 gallon DIY container c. transfer pans and containers: 50 gallons 4. 150 gallon Red Antifreeze 5. 150 gallon Amber Antifreeze 6. 300 gallon Green Cooalnt 7. Used Antifreeze: 340 gallons total a. one 300 gallon tank b. two evacuators ~ 20 gallons each 8. Three 55 gallon drums of metal-encased used oil filters (crushed): ~ 700 pounds It is of note that two 16 gallon containers of grease and two 55 gallon drums of ?oily solids? were [Truncated]

Eval Division: Santa Clara County Environmental Health

Eval Program: HMRRP Eval Source: CERS

Eval General Type: Compliance Evaluation Inspection

Eval Date: 08-25-2017 Violations Found: Yes

Eval Type: Routine done by local agency

Eval Notes: UNRESOLVED ISSUES THAT REQUIRE FOLLOW-UP WITHIN 30 DAYS: 1) The used

oil tank does not currently meet the requirements of a ?tank in an

Distance EDR ID Number Elevation Site EDR ID Number Database(s) EPA ID Number

CHEVRON (Continued) S110060556

underground area? pursuant to HSC 25270.2(o) of the Aboveground Petroleum Storage Act (APSA), since the longest side of the single-walled tank is directly against the basement wall, the basement in which the tank is located does not provide enough space for direct viewing of the longest side of the tank, and no leak detection equipment is installed. Pending the implementation of the revised APSA regulations, this tank will be non-compliant with both APSA ?tank in an underground area? requirements, as well as hazardous waste tank inspection requirements (see violation above). Provide documentation as to how the facility will ensure that the used oil tank is compliant with both APSA and hazardous waste requirements. 2) If the facility?s oily mop water is accumulated in the used antifreeze tank, as

observations made during inspection [Truncated]

Eval Division: Santa Clara County Environmental Health

Eval Program: HW Eval Source: CERS

Eval General Type: Compliance Evaluation Inspection

Eval Date: 10-19-2016

Violations Found: No

Eval Type: Routine done by local agency

Eval Notes: Onsite today for routine aboveground petroleum storage act inspection,

noted the following: -SPCC Plan is stored onsite, self-certified and signed by management - Ken Swisher, dated November 2013) -Emergency Contact is still employed at the facility; additional contact updated today - Fernando Morales -Daily Tank Inspections are completed, and marked on calendar checklist outside office -Monitoring Equipment maintenance is performed by personnel for waste oil tank(s) and is included with the daily inspections; however, SPCC Plan indicates facility is utilizing a fast response system for monitoring tanks, not the electronic system. The fast response system appears adequate as no spills have occurred that are recordable or reportable. Accorrding to

Fernando (employee for over 9 years), no significant spills have occurred at the site. All other tanks are monitored visually with a direct vision gauge. -Containment areas (basemenet area) is free of

leaks and spills; spill [Truncated]

Eval Division: Santa Clara County Environmental Health

Eval Program: APSA Eval Source: CERS

Affiliation:

Affiliation Type Desc:

Entity Name:
Entity Title:

Legal Owner
Ryan Callaghan
Not reported

Affiliation Address: 5330 Old Redwood Hwy Suite C

Affiliation City: Petaluma
Affiliation State: CA
Affiliation Country: United States

Affiliation Zip: 94954
Affiliation Phone: (949) 422-7764

Affiliation Type Desc: CUPA District

Entity Name: Santa Clara County Environmental Health

Entity Title: Not reported

Affiliation Address: 1555 Berger Drive, Suite 300

Affiliation City: San Jose
Affiliation State: CA

Direction Distance

EDR ID Number Elevation Site Database(s) **EPA ID Number**

CHEVRON (Continued) S110060556

Affiliation Country: Not reported 95112-2716 Affiliation Zip: Affiliation Phone: (408) 918-3400

Affiliation Type Desc: **Document Preparer Entity Name:** Ken Swisher Not reported Entity Title: Affiliation Address: Not reported Affiliation City: Not reported Affiliation State: Not reported Affiliation Country: Not reported Affiliation Zip: Not reported Affiliation Phone: Not reported

Affiliation Type Desc: **Environmental Contact**

Entity Name: Ken Swisher Entity Title: Not reported

Affiliation Address: 5330 Old Redwood Hwy Suite C

Affiliation City: Petaluma Affiliation State: CA

Affiliation Country: Not reported Affiliation Zip: 94954 Affiliation Phone: Not reported

Facility Mailing Address Affiliation Type Desc: Entity Name: Mailing Address **Entity Title:** Not reported

Affiliation Address: 5330 Old Redwood Hwy Sutie C

Affiliation City: Petaluma Affiliation State: CA

Affiliation Country: Not reported Affiliation Zip: 94954 Affiliation Phone: Not reported

Affiliation Type Desc: Identification Signer Entity Name: Ken Swisher

Entity Title: Maintenance Director

Affiliation Address: Not reported Affiliation City: Not reported Affiliation State: Not reported Affiliation Country: Not reported Affiliation Zip: Not reported Affiliation Phone: Not reported

Affiliation Type Desc: Operator

Entity Name: Oilstop Drive Thru Oil Change

Entity Title: Not reported Affiliation Address: Not reported Affiliation City: Not reported Affiliation State: Not reported Affiliation Country: Not reported Affiliation Zip: Not reported Affiliation Phone: (408) 241-8001

Affiliation Type Desc: Parent Corporation Entity Name: Oilstop Inc. **Entity Title:** Not reported

Distance EDR ID Number Elevation Site EDR ID Number Database(s) EPA ID Number

CHEVRON (Continued) S110060556

Affiliation Address:

Affiliation City:

Affiliation State:

Affiliation Country:

Affiliation Country:

Affiliation Zip:

Affiliation Phone:

Not reported

Not reported

Not reported

Name: CHEVRON STATION #94304

Address: 404 SARATOGA AV City,State,Zip: SAN JOSE, CA 95129

Site ID: 104954 CERS ID: 10352662

CERS Description: Chemical Storage Facilities

Violations:

Site ID: 104954

Site Name: CHEVRON STATION #94304

Violation Date: 09-11-2018

Citation: 23 CCR 16 2665 - California Code of Regulations, Title 23, Chapter 16,

Section(s) 2665

Violation Description: Failure to comply with one or more of the following: Failure to

install or maintain a liquid-tight spill bucket. Have a minimum capacity of five gallons. Have a functional drain valve or other method for the removal of liquid from the spill bucket/spill

container. Be resistant to galvanic corrosion.

Violation Notes: Returned to compliance on 01/02/2019. The 87-2 (center) tank spill

bucket failed hydrostatic testing on 9/6/2018 and again today. Disregard directive, below, to cease tank filling. Have bucket repaired and retested as soon as possible. If bucket needs to be replaced, apply for a permit as indicated below prior to beginning

work.

Violation Division: Santa Clara County Environmental Health

Violation Program: UST Violation Source: CERS

Site ID: 104954

Site Name: CHEVRON STATION #94304

Violation Date: 09-11-2018

Citation: 23 CCR 16 2636(f)(5) - California Code of Regulations, Title 23,

Chapter 16, Section(s) 2636(f)(5)

Violation Description: "Failure to meet one or more of the following monitoring requirements

in lieu of the requirement to be tightness tested annually: The monitoring system maintains all product piping outside the dispenser to be fail-safe and shut down the pump when a leak is detected. The monitoring system shuts down the pump or stops flow when a leak is

detected in the under dispenser containment (UDC)."

Violation Notes: Returned to compliance on 09/11/2018. The TLS-350 console's PLLD Line

Disable setup programming was incomplete for the 87 line leak detector (Q2). It was missing turbine shutdown for Sensor L2 (87-2 STP sump) Sensor Out Alarms and Short Alarms. The programming was corrected

today by Mr. Bowen. No further action is required.

Violation Division: Santa Clara County Environmental Health

Violation Program: UST Violation Source: CERS

Site ID: 104954

Site Name: CHEVRON STATION #94304

Distance EDR ID Number Elevation Site EDR ID Number Database(s) EPA ID Number

CHEVRON (Continued) S110060556

Violation Date: 02-13-2015

Citation: 23 CCR 16 2665 - California Code of Regulations, Title 23, Chapter 16,

Section(s) 2665

Violation Description: Failure to comply with one or more of the following: failure to

install a spill bucket, have a functional drain valve or other method for the removal of liquid from the spill bucket/spill container,

and/or be resistant to galvanic corrosion.

Violation Notes: Returned to compliance on 10/01/2015. THE SPILL BUCKETS FOR PREMIUM,

MIDGRADE AND REGULAR ARE NOT HOLDING LIQUID.

Violation Division: Santa Clara County Environmental Health

Violation Program: UST Violation Source: CERS

Site ID: 104954

Site Name: CHEVRON STATION #94304

Violation Date: 02-09-2016

Citation: 23 CCR 16 2636(f)(2) - California Code of Regulations, Title 23,

Chapter 16, Section(s) 2636(f)(2)

Violation Description: Failure of the pressurized piping to meet one or more of the following

requirements: monitored at least hourly with the capability of detecting a release of 3.0 gallons per hour, and will restrict the flow of product through the piping or trigger an alarm when a release

occurs

Violation Notes: Returned to compliance on 02/09/2016. The Veeder-Root Model 848480-001

electronic line leak detector (PLLD) for the Supreme-grade product piping failed to detect a 3.0-gallon per hour leak at 10 psi (i.e. Gross Line Failure). After ?purging? the lines of potential air pockets by pumping 91 product, the PLLD continued to be unable to detect a 3.0-gallon per hour leak at 10 psi. Mr. Willems confirmed that the FE Petro syphon jet was no longer functional and required replacement. Mr. Willems was able to replace the syphon jet with a ?like-for-like? syphon jet during the inspection. Upon replacement, a

third test was conducted and the Supreme-grade PLLD was able to detect a gross line failure, provide positive shutdown, and passed testing. A permit from HMCD is not required. This violation has been corrected

and no further action is required.

Violation Division: Santa Clara County Environmental Health

Violation Program: UST Violation Source: CERS

Site ID: 104954

Site Name: CHEVRON STATION #94304

Violation Date: 09-11-2018

Citation: HSC 6.7 25290.1(c),25290.2(c),25291(a)(2),2529.1(e) - California

Health and Safety Code, Chapter 6.7, Section(s) 25290.1(c),25290.2(c),25291(a)(2),2529.1(e)

Violation Description: Failure to maintain secondary containment (e.g., failure of secondary

containment testing).

Violation Notes: Returned to compliance on 01/02/2019. Five of the eight S. Bravo

Systems Ovation deflector plates intended to direct potential fuel releases from the dispensers into the under dispenser containment (UDC) sumps were improperly installed (i.e., the bottoms of the deflector plates were outside the UDC footprint). This was corrected today by Mr. Bowen, who removed and reinstalled the deflector plates. Ensure that the deflector plates remain in place with their upper edges against the inner walls of the dispenser ends and their lower

edges overhanging the UDC. The 3 submersible turbine pump (STP) sumps

Distance EDR ID Number Elevation Site EDR ID Number Database(s) EPA ID Number

CHEVRON (Continued) S110060556

failed periodic secondary containment testing on 9/6/2018 due to deteriorated penetration fittings. Apply for a repair permit to restore these sumps to product-tight condition as soon as possible as directed below. [Note: The 3 fill sumps also failed testing on 9/6/2018, but given the UST installation date and method of overfill prevention used, they are not regulated secondary containment and thus

are not in this [Truncated]

Violation Division: Santa Clara County Environmental Health

Violation Program: UST Violation Source: CERS

Evaluation:

Eval Division:

Eval General Type: Other/Unknown Eval Date: 09-16-2015

Violations Found: No

Eval Type: Other, not routine, done by local agency

Eval Notes: Inspection to witness triennial testing of underground storage tank

(UST) system secondary containment components UST Service Technician Nicholas Harvey of Wayne Perry, Inc. (CSLB License #300345). Mr.Harvey has current ICC UST Service Technician certification (exp. 2/26/2017) and Enhanced Leak Detection Systems, Inc. ELDS Secondary Containment

Leak Measurement Method certification (exp. 5/8/2016). Regular Unleaded Gasoline tank annular space was vacuum tested @ 10" Hg for 1 hour and passed. Midgrade Unleaded Gasoline tank annular testing was still underway (holding steady @ 10" Hg) and testing of Premium Unleaded Gasoline tank annular space had not yet begun by the end of today's inspection. Tanks are manufactured by Owens-Corning. Regular, Midgrade, and Premium Unleaded Gasoline Red Thread fiberglass reinforced plastic (FRP) secondary piping was pressure tested using

nitrogen at 5.0 p.s.i.g. for 1 hour. All 3 lines passed. Gauges

returned to zero when vacuum was [Truncated] Santa Clara County Environmental Health

Eval Program: UST Eval Source: CERS

Eval General Type: Compliance Evaluation Inspection

Eval Date: 09-22-2017

Violations Found: No

Eval Type: Routine done by local agency

Eval Notes:

ON SITE WITH JESSE RODRIGUEZ AN ICC CERTIFIED TECHNICIAN WITH SERVICE
STATION SYSTEMS TO OVERSEE THE ANNUAL MONITORING CERTIFICATION. THE

STATION SYSTEMS TO OVERSEE THE ANNUAL MONITORING CERTIFICATION. THE CERTIFICATION WAS TRIGGERED BY A COLD START. THE SITE HAS TWO 87 TANKS AND ONE 91 TANK. THE FOLLOWING COMPONENTS WERE TESTED AND FOUND OPERABLE: -PIPING SUMP LIQUID SENSORS TRIGGERED AN AUDIBLE, VISUAL

ALARM AND SHUTDOWN THE PUMP WHEN A LEAK WAS SIMULATED. -TANK ANNULARS SENSORS TRIGGERED AND AUDIBLE AND VISUAL ALARM WHEN A LEAK WAS SIMULATED -ELECTRONIC LEAK DETECTORS WERE TESTED A 3 GPH AT 10 PSI AND TRIGGERED A PLLD SHUTDOWN WHEN A LEAK WAS SIMULATED. -SENSOR OUT WAS

VERIFIED. -FAIL SAFE WAS VERIFIED. -SPILL BUCKETS WERE TESTED

HYDROSTATICALLY FOR 60 MINUTES WITHOUT WATER LOSS. NOTES: -TRAINING RECORDS WERE VERIFIED -REVIEWED THE LAST 12 MONTHS OF DESIGNATED OPERATOR REPORTS -CERS WAS REVIEWED ****** UPDATE THE MIDGRADE TANK PAGE AND SITE MAP WITHIN THE NEXT 30 DAYS TO REFLECT REGULAR GAS

STORAGE.

Eval Division: Santa Clara County Environmental Health

Eval Program: UST Eval Source: CERS

Distance EDR ID Number Elevation Site EDR ID Number Database(s) EPA ID Number

CHEVRON (Continued) S110060556

Eval General Type: Compliance Evaluation Inspection

Eval Date: 02-08-2017

Violations Found: No

Eval Type: Routine done by local agency

Eval Notes:

Onsite to witness UST monitoring equipment testing by UST service

technician Jarrod Cooke of Tanknology Inc. Mr. Cooke has current ICC UST service technician certification (Exp. 04/20/2017), Veeder-Root Level 4 certification (Exp. 05/09/2018) and VMI Tester (02/11/2017). The following UST monitoring equipment was tested and functioned properly: - Three STP sump sensors - Three Fill sump sensors - Three Tank Annular space sensors - Four UDC sensors A flapper valve was observed in each of the three drop tubes. Power out and sensor out provided positive turbine shutdown for all three tanks. The three line leak detectors were tested with a simulated 3.0 g.p.h. leak and passed. The three spill buckets were hydrostatically tested for one hour. 87 and 91 passed. The spill bucket for 89 was under retest when this inspection ended. Submit a copy of the completed monitoring system certification form and spill bucket test report within 30 days.

[Truncated]

Eval Division: Santa Clara County Environmental Health

Eval Program: UST Eval Source: CERS

Eval General Type: Compliance Evaluation Inspection

Eval Date: 02-09-2016

Violations Found: Yes

Eval Type: Routine done by local agency

Eval Notes:

On-site for an Annual Monitoring System Certification that was performed by UST Service Technician, Stephen Willems of Tanknology. Mr. Willems has a current ICC UST Service Technician certification (exp. 6/2/2016), Veeder-Root Level 4 Certification (exp. 7/7/2016), and Vaporless Manufacturing (VMI) LDT-5000 Certification (exp. 12/30/2016). The following UST components were tested using water to obtain an audible and visual fuel alarm on the Veeder-Root TLS-350 console. Positive shutdown of the turbine numbs was confirmed for all

console. Positive shutdown of the turbine pumps was confirmed for all components below that have ?PS? noted. - 3 Annular space sensors for Supreme (91), Plus (89), Regular (87) gasoline tanks (Veeder-Root model: 794390-409); PS - 3 Fill sump sensors (Veeder-Root model: 794380-209) - 3 Submersible Turbine Pump (STP) sump sensors (Veeder-Root: 794380-209); PS - 4 Under Dispenser Containment (UDC) sump sensors (Veeder-Root: 794380-208); PS - ?Sensor Out? (both sensor

terminals) and ?Failsafe? alarms; PS The 3 [Truncated]

Eval Division: Santa Clara County Environmental Health

Eval Program: UST Eval Source: CERS

Eval General Type: Compliance Evaluation Inspection

Eval Date: 02-13-2014

Violations Found: No

Eval Type: Routine done by local agency

Eval Notes: THE ANNUAL MONITORING CERTIFICATION WAS COMPLETED BY TANKNOLOGY. ALL

FUNCTIONAL TESTING WAS COMPLETED BY GILBERT GARCIA; ICC 8021864 EXP:

7/11/2015, V/R B42816 EXP: 3/13/2015. VEEDER-ROOT TLS-350 SYSTEM

SETUP: SOFTWARE VERSION: 327.04 TANK ID?S T-1: SUPREME T-2: PLUS T-3: REGULAR LIQUID SENSORS: L1-SUPREME STP SUMP (V/R: 794380-208) L2-PLUS

STP SUMP (V/R: 794380-208) L3-REGULAR STP SUMP (V/R: 794380-208)

L4-SUPREME ANNULAR (V/R 794390-409) L5-PLUS ANNULAR (V/R 794390-409)

Map ID MAP FINDINGS

Direction Distance

Elevation Site Database(s) EPA ID Number

CHEVRON (Continued) S110060556

L6-REGULAR ANNULAR (V/R 794390-409) L7-SUPREME FILL (V/R: 794380-208) L8-PLUS FILL (V/R: 794380-208) L9-REGULAR FILL (V/R: 794380-208)

EDR ID Number

L8-PLUS FILL (V/R: 794380-208) L9-REGULAR FILL (V/R: 794380-208) (REPLACED DURING TODAY'S INSPECTION) DISPENSERS: L-10: 1-2 (V/R: 794380-208) L-11: 3-4 (V/R: 794380-208) L-12: 5-6 (V/R: 794380-208) L-13: 7-8 (V/R: 794380-208) PLLD?S Q-1: (V/R: 848480-001) 2.0 IN F/G, LENGTH 215 FT Q-2: (V/R: 848480-001) 2.0 IN F/G, LENGTH 205 FT Q-3: (V/R: 848480-001) 2.0 IN F/G, LENGTH 195 FT VERIFIED FLAPPER

[Truncated]

Eval Division: Santa Clara County Environmental Health

Eval Program: UST Eval Source: CERS

Eval General Type: Compliance Evaluation Inspection

Eval Date: 02-13-2014

Violations Found: No

Eval Type: Routine done by local agency

Eval Notes: VERIFIED THAT THE CERS SUBMITTAL MATCHED THE SITE INCLUDING THE

HAZARDOUS MATERIAL INVENTORY SHEETS (HMIS), SITE CONTINGENCY PLAN, EMERGENCY EQUIPMENT, HAZARDOUS MATERIALS TRAINING FOR EMPLOYEES AND SITE MAP. THE HMBP SUBMITTED VIA CERS DATED 2/11/14, WILL BE ACCEPTED.

Eval Division: Santa Clara County Environmental Health

Eval Program: HMRRP Eval Source: CERS

Eval General Type: Compliance Evaluation Inspection

Eval Date: 02-13-2014

Violations Found: No

Eval Type: Routine done by local agency

Eval Notes: VERIFIED THE SITE'S EPA ID NUMBER CAR000119008 IS ACTIVE. ALL UNIFORM

MANIFESTS ARE MATCHED. FACILITY PERSONNEL HAVE RECEIVED HAZARDOUS WASTE TRAINING AND HAVE EXAMPLES OF COMMON HAZARDOUS WASTE LABELS

AVAILABLE FOR REFERENCE.

Eval Division: Santa Clara County Environmental Health

Eval Program: HW
Eval Source: CERS

Eval General Type: Compliance Evaluation Inspection

Eval Date: 02-13-2015

Violations Found: No

Eval Type: Routine done by local agency

Eval Notes: Not reported

Eval Division: Santa Clara County Environmental Health

Eval Program: HMRRP Eval Source: CERS

Eval General Type: Compliance Evaluation Inspection

Eval Date: 02-13-2015

Violations Found: No

Eval Type: Routine done by local agency

Eval Notes: Not reported

Eval Division: Santa Clara County Environmental Health

Eval Program: HW
Eval Source: CERS

Eval General Type: Compliance Evaluation Inspection

Eval Date: 02-13-2015 Violations Found: Yes

Distance EDR ID Number Elevation Site EDR ID Number Database(s) EPA ID Number

CHEVRON (Continued) S110060556

Eval Type: Routine done by local agency

Eval Notes: ON SITE WITH BRENT BROWN AN ICC CERTIFIED TECHNICIAN WITH TANKNOLOGY

TO OVERSEE THE MONITORING CERTIFICATION. MR. BROWNS CERTIFICATIONS WERE VERIFIED TO BE CURRENT ON SITE, ICC CERTIFICATION #8211862 EXP: 7-3-15, AND VEEDER-ROOT #B42815 EXP: 3-12-15. THE FOLLOWING COMPONENTS WERE TESTED AND VERIFIED TO BE OPERABLE: -LIQUID SENSORS IN THE ANNULAR SPACE TRIGGERED AN AUDIBLE/VISUAL ALARM WHEN A LEAK WAS

SIMULATED. -LIQUID SENSORS IN THE STP SUMPS TRIGGERED AN

AUDIBLE/VISUAL ALARM AND PUMP SHUT DOWN WHEN A LEAK WAS SIMULATED. -LIQUID SENSORS IN THE UDC'S TIGGERED AN AUDIBLE/VISUAL ALARM AND SHUT DOWN THE PUMP WHEN A LEAK WAS SIMULATED. -THE ELECTRONIC LINE LEAK DETECTORS FOR REGULAR, MIDGRADE, AND PREMIUM WHERE ABLE TO DETECT A 3 GPH LEAK AT 10 PSI -FAIL SAFE -SENSOR OUT -THE FILL SENSORS FOR THE PREMIUM AND MIDGRADE DID NOT TRIGGER AN AUDIBLE/VISUAL ALARM WHEN A LEAK WAS SIMULATED. THE SENSORS WERE REPLACED AND RE-TESTED.

Eval Division: Santa Clara County Environmental Health

Eval Program: UST Eval Source: CERS

Eval General Type: Compliance Evaluation Inspection

Eval Date: 02-22-2018

Violations Found: No

Eval Type: Routine done by local agency

Eval Notes: Submittal of Hazardous Materials Business Plan (HMBP) information via

the California Environmental Reporting System (CERS) website on 2/17/2018 was reviewed and Accepted. Notes: 1. Facility handles the following hazardous materials which were observed on-site today in HMBP-reportable quantities: Unleaded Gasoline. 2. HMBP employee

training records are in order.

Eval Division: Santa Clara County Environmental Health

Eval Program: HMRRP Eval Source: CERS

Eval General Type: Other/Unknown
Eval Date: 03-24-2015

Violations Found: No

Eval Type: Other, not routine, done by local agency

Eval Notes: ON SITE WITH NICHOLAS HARVEY AN ICC CERTIFIED TECHNICIAN WITH WAYNE

PERRY. MR. HARVEY'S CERTIFICATIONS WERE VERIFIED ON SITE, ICC 5115738 EXP 2-26-17, FRANKLIN FUELING SYSTEM PHIL TITE EVR PHASE I SYSTEM VR-101-M EXP: 10-20-16, ENHANCED LEAK DETECTION SYSTEMS INC WP12012120 EXP: 5-8-16. THE SUPREME, PLUS AND REGULAR WERE RE-TESTED TODAY. THE SPILL BUCKET RISERS WERE PLUGGED AT THE BASE OF THE BUCKET AND FILLED WITH WATER. THE WATER WAS VERIFIED TO BE 5 GALLONS. THE FASTECH

ENHANCED LEAK DETECTION SYSTEM WAS USED TO TEST THE BUCKETS. THE TEST DURATION WAS 15 MINUTES, AT THE END OF THE TEST THERE WAS NO LOSS IN WATER. NOTE: ***THE BUCKET ITSELF HOLDS 3.5 GALLONS OF WATER, THE RISER WHICH IS NOT AN INTEGRAL PART OF THE BUCKET HOLDS 1.5 GALLONS. PHIL TITE REQUIRES THE SPILL BUCKETS TO BE TESTED AS NOTED ABOVE. THIS AGENCY WILL CONTACT THE STATE RESOURCES CONTROL BOARD IN REGARDS TO

THIS MATTER.

Eval Division: Santa Clara County Environmental Health

Eval Program: UST Eval Source: CERS

Eval General Type: Other/Unknown Eval Date: 04-22-2016

Distance

Elevation **EPA ID Number** Site Database(s)

CHEVRON (Continued) S110060556

Violations Found: No

Eval Type: Other, not routine, done by local agency

Eval Notes: ON SITE WITH DONALD BAUGHN AN ICC TECHNICIAN WITH WAYNE PERRY TO

OVERSEE THE FINAL INSPECTION FOR THE SPILL BUCKET EXTENSION ON THE TANK 1, 2 AND 3. MR. BAUGHN'S CERTIFICATION WAS VERIFIED TO BE CURRENT ON SITE. THE EXTENSION COLLAR IS CONNECTED TO THE EXISTING BUCKET VIA AN O-RING SEAL. TO ACHIEVE THE MODIFICATION, THE RISER WAS CUT DOWN TO BE EVEN WITH THE SURFACE. THE FLAPPERS WERE VERIFIED TO HAVE REMAINED AS PART OF OVERFILL. THE SPILL BUCKETS WERE TESTED HYDROSTATICALLY FOR 60 MINUTES. THE WATER LEVEL REMAINED THE SAME FOR THE SUPREME AND REGULAR TANK. . PASSED AT THE CONCLUSION OF THE TEST A CALIBRATED 5 GALLON CANISTER WAS USED TO VERIFIED THAT SPILL BUCKETS HAVE A MINIMUM 5 GALLON CAPACITY. THE PREMIUM TANK FAILED TO MAINTAIN THE WATER LEVEL. FURTHER EXAMINATION OF THE SPILL BUCKET WILL BE EVALUATED AND A

EDR ID Number

Eval Division: Santa Clara County Environmental Health

UST Eval Program: **Eval Source: CERS**

Eval General Type: Other/Unknown Eval Date: 04-27-2016 Violations Found: No

Eval Type: Other, not routine, done by local agency

-ON SITE WITH DONALD BAUGH AN ICC CALIFORNIA CERTIFIED TECHNICIAN WITH **Eval Notes:**

RE-TEST IS SCHEDULED FOR APRIL 27, 2016.

WAYNE PERRY TO OVERSEE A FAILED SPILL BUCKET THAT WAS ORIGINALLY TESTED ON APRIL 22, 2016. -PER MR. DOUGLAS THE FUEL CAP WAS LOOSE, CAUSING WATER LOSS VIA THE DROP TUBE. THE FILL CAP WAS REPLACED. -PREMIUM TANK SPILL BUCKET WAS RE-TESTED HYDROSTATICALLY FOR 60 MINUTES, THE WATER LEVEL REMAINED CONSTANT FOR THE DURATION OF THE

TEST.

Eval Division: Santa Clara County Environmental Health

Eval Program: UST **Eval Source: CERS**

Eval General Type: Other/Unknown 09-06-2018 Eval Date:

Violations Found: Nο

Eval Type: Other, not routine, done by local agency

Eval Notes: Inspection to witness every-36-month testing of underground storage

tank (UST) system secondary containment components by UST Service Technician Nicholas Harvey of Wayne Perry, Inc. (CSLB License #300345). Mr. Harvey has current ICC UST Service Technician certification (#5115738, exp. 2/13/2019) and Enhanced Leak Detection Systems, Inc. ELDS Secondary Containment Leak Measurement Method certification (exp. 5/2/2020). The Owens-Corning tank annular spaces were vacuum tested @ 10" Hg for 1 hour. The 91 tank passed. Testing of the annular spaces of the two 87 tanks was just beginning at the end of today's inspection. The Red Thread fiberglass reinforced plastic (FRP) secondary product piping and vapor recovery piping was pressure tested using nitrogen at 5.0 p.s.i.g. for 1 hour. The 87-2 and 91

lines passed. Gauges returned to zero when vacuum was released at end of testing. Mr. Harvey visually failed the 87-1 and vapor recovery

lines due to damaged test boots. Mr. [Truncated] Santa Clara County Environmental Health

Eval Division:

Eval Program: UST **CERS Eval Source:**

Distance EDR ID Number Elevation Site EDR ID Number Database(s) EPA ID Number

CHEVRON (Continued) S110060556

Eval General Type: Compliance Evaluation Inspection

Eval Date: 09-11-2018

Violations Found: No

Eval Type: Routine done by local agency

Eval Notes: EPA ID CAR000119008 is active. Facility is a gas station with no auto

repair shop or car wash. It generates wastes typical of a motor vehicle fueling facility [i.e. primarily used filters from fuel

dispensers; petroleum; petroleum contaminated test water, hardware and debris; and Universal Waste (UW) Batteries]. Hazardous Waste tracking System (HWTS) data and hazardous waste and Universal Waste records for

the past 36 months were reviewed and are in order. Hazardous waste containers are properly labeled and sealed.

Eval Division: Santa Clara County Environmental Health

Eval Program: HW
Eval Source: CERS

Eval General Type: Compliance Evaluation Inspection

Eval Date: 09-11-2018 Violations Found: Yes

Eval Type: Routine done by local agency

Eval Notes: All underground storage tank (UST) system leak detection equipment was

tested today by UST Service Technician Brent Bowen of Tanknology and functioned properly. Mr. Bowen has current ICC California UST Service Technician certification (exp. 6/23/2019), Veeder-Root certification (exp. 4/26/2019), and Vaporless Manufacturing (VMI) TLDT-5000 line leak detector tester certification (exp. 6/8/2019). Veeder-Root model 794390-409 sensors monitoring the 3 tank annular spaces were tested

using water to obtain audible and visual Fuel Alarms on the

Veeder-Root TLS-350 console. Veeder-Root model 794380-208 sensors monitoring the 3 submersible turbine pump (STP) sumps, 3 fill sumps, and 4 under dispenser containment (UDC) sumps were tested using water to obtain audible and visual Fuel Alarms on the TLS-350 console.

Turbine shutdown was confirmed for the STP and UDC sump sensor Fuel

Alarms. Fail-safe turbine shutdown was confirmed for sensor out and

power out conditions. Secondary [Truncated] Santa Clara County Environmental Health

Eval Program: UST Eval Source: CERS

Enforcement Action:

Eval Division:

Site ID: 104954

Site Name: CHEVRON STATION #94304

Site Address: 404 SARATOGA AV

 Site City:
 SAN JOSE

 Site Zip:
 95129

 Enf Action Date:
 02-13-2015

Enf Action Type: Notice of Violation (Unified Program)

Enf Action Description: Notice of Violation Issued by the Inspector at the Time of Inspection

Enf Action Notes: Not reported

Enf Action Division: Santa Clara County Environmental Health

Enf Action Program: UST Enf Action Source: CERS

Affiliation:

Affiliation Type Desc: Identification Signer Entity Name: Ted Lamph

Direction Distance

EDR ID Number Elevation Site Database(s) **EPA ID Number**

CHEVRON (Continued) S110060556

Entity Title: Retail OE/HES Specialist

Affiliation Address: Not reported Affiliation City: Not reported Affiliation State: Not reported Affiliation Country: Not reported Affiliation Zip: Not reported Affiliation Phone: Not reported

Affiliation Type Desc: Parent Corporation

Entity Name: CHEVRON PRODUCTS COMPANY (A DIVISION OF CHEVRON U.S.A. INC.)

Entity Title: Not reported Affiliation Address: Not reported Affiliation City: Not reported Affiliation State: Not reported Affiliation Country: Not reported Affiliation Zip: Not reported Affiliation Phone: Not reported

Affiliation Type Desc: **UST Permit Applicant**

CHARLES BITTLE - 12/22/2015 **Entity Name:**

Entity Title: **RETAIL HES** Affiliation Address: Not reported Not reported Affiliation City: Affiliation State: Not reported Affiliation Country: Not reported Affiliation Zip: Not reported Affiliation Phone: (925) 842-9002

Affiliation Type Desc: **UST Property Owner Name**

CHEVRON PRODUCTS COMPANY (A DIVISION OF CHEVRON U.S.A. INC.) **Entity Name:**

Entity Title: Not reported

Affiliation Address: P.O. BOX 6004, ATTN: PERMIT DESK

Affiliation City: SAN RAMON

Affiliation State: CA

Affiliation Country: **United States** Affiliation Zip: 94583 Affiliation Phone: (925) 842-9002

Affiliation Type Desc: **Environmental Contact**

CHEVRON PRODUCTS COMPANY (A DIVISION OF CHEVRON U.S.A. INC.) Entity Name:

Entity Title: Not reported

Affiliation Address: P.O. BOX 6004, ATTN: PERMIT DESK

Affiliation City: SAN RMAON

Affiliation State: CA

Affiliation Country: Not reported 94583 Affiliation Zip: Affiliation Phone: Not reported

Affiliation Type Desc: Legal Owner

Entity Name: CHEVRON PRODUCTS COMPANY (A DIVISION OF CHEVRON U.S.A. INC.)

Entity Title: Not reported

P.O. BOX 6004, ATTN: PERMIT DESK Affiliation Address:

Affiliation City: SAN RAMON

Affiliation State: CA

United States Affiliation Country: Affiliation Zip: 94583

Affiliation Phone: (925) 842-9002

Direction Distance

EDR ID Number Elevation Site Database(s) **EPA ID Number**

CHEVRON (Continued) S110060556

Affiliation Type Desc: Operator

CHEVRON PRODUCTS COMPANY (A DIVISION OF CHEVRON U.S.A. INC.) **Entity Name:**

Entity Title: Not reported Affiliation Address: Not reported Affiliation City: Not reported Not reported Affiliation State: Affiliation Country: Not reported Affiliation Zip: Not reported Affiliation Phone: (408) 243-1423

Affiliation Type Desc: Property Owner

Entity Name: CHEVRON PRODUCTS COMPANY (A DIVISION OF CHEVRON U.S.A. INC.)

Entity Title: Not reported

Affiliation Address: P.O. BOX 6004, ATTN: PERMIT DESK

Affiliation City: SAN RAMON

Affiliation State: CA

Affiliation Country: **United States** Affiliation Zip: 94583

(925) 842-9002 Affiliation Phone:

Affiliation Type Desc: **UST Tank Operator**

Entity Name: CHEVRON PRODUCTS COMPANY (A DIVISION OF CHEVRON U.S.A. INC.)

Entity Title: Not reported

Affiliation Address: P.O. BOX 6004, ATTN: PERMIT DESK

Affiliation City: SAN RAMON

Affiliation State: CA

Affiliation Country: **United States** Affiliation Zip: 94583 Affiliation Phone: (925) 842-9002

Document Preparer Affiliation Type Desc: **Entity Name:** TED LAMPH **Entity Title:** Not reported Affiliation Address: Not reported Affiliation City: Not reported Affiliation State: Not reported Affiliation Country: Not reported Affiliation Zip: Not reported Affiliation Phone: Not reported

Affiliation Type Desc: **Facility Mailing Address**

Entity Name: Mailing Address **Entity Title:** Not reported

Affiliation Address: P.O. BOX 6004, ATTN: PERMIT DESK

Affiliation City: SAN RAMON

Affiliation State: CA

Affiliation Country: Not reported Affiliation Zip: 94583 Affiliation Phone: Not reported

Affiliation Type Desc: **UST Tank Owner**

CHEVRON PRODUCTS COMPANY (A DIVISION OF CHEVRON U.S.A. INC.) Entity Name:

Entity Title: Not reported

Affiliation Address: P.O. BOX 6004, ATTN: PERMIT DESK

SAN RAMON Affiliation City:

Affiliation State: CA

Affiliation Country: **United States**

Direction Distance

Elevation Site Database(s) **EPA ID Number**

CHEVRON (Continued) S110060556

Affiliation Zip: 94583

Affiliation Phone: (925) 842-9002

Affiliation Type Desc: **CUPA** District

Entity Name: Santa Clara County Environmental Health

Entity Title: Not reported

Affiliation Address: 1555 Berger Drive, Suite 300

Affiliation City: San Jose Affiliation State: CA

Affiliation Country: Not reported Affiliation Zip: 95112-2716 Affiliation Phone: (408) 918-3400

Name: CHEVRON #9-4304 404 SARATOGA AVENUE Address: City,State,Zip: SAN JOSE, CA 95101

Site ID: 256160 CERS ID: T0608500255

Leaking Underground Storage Tank Cleanup Site **CERS** Description:

Affiliation:

Local Agency Caseworker Affiliation Type Desc:

AARON COSTA - SANTA CLARA COUNTY LOP Entity Name:

Entity Title: Not reported

Affiliation Address: 1555 Berger Drive, Suite 300

SAN JOSE Affiliation City:

Affiliation State: CA

Affiliation Country: Not reported Affiliation Zip: Not reported 4089181954 Affiliation Phone:

G65 **USA PETROLEUM COMPANY #184** HIST UST U001595750 N/A

SW **404 SARATOGA AVE**

< 1/8 **SAN JOSE, CA 94129** 0.103 mi.

Site 27 of 29 in cluster G 545 ft.

HIST UST: Relative: Higher **USA PETROLEUM COMPANY #184** Name:

Address: 404 SARATOGA AVE Actual: City, State, Zip: **SAN JOSE, CA 94129** 142 ft.

File Number: Not reported URL: Not reported Region: STATE Facility ID: 0000002049 Facility Type: Gas Station Other Type: Not reported STEVE LAROSE Contact Name: Telephone: 2138294383

USA PETROLEUM COMPANY Owner Name:

P.O. BOX 1839 Owner Address:

Owner City, St, Zip: SANTA MONICA, CA 90406

Total Tanks: 0003

Tank Num: 001 Container Num: 2

Map ID MAP FINDINGS

Direction Distance

Distance Elevation Site EDR ID Number

Database(s) EPA ID Number

USA PETROLEUM COMPANY #184 (Continued)

U001595750

Year Installed:

Tank Capacity:

Tank Used for:

Type of Fuel:

Container Construction Thickness:

Not reported
00012000
PRODUCT
PRODUCT
REGULAR

Leak Detection: Stock Inventor

Tank Num: 002 Container Num: 3

Year Installed:
Tank Capacity:
O0012000
Tank Used for:
Type of Fuel:
Container Construction Thickness:
Policy PREMIUM
1/4"

Leak Detection: Stock Inventor

Tank Num: 003 Container Num: 1

Year Installed: Not reported
Tank Capacity: 00012000
Tank Used for: PRODUCT
Type of Fuel: UNLEADED

Container Construction Thickness: 1/4"

Leak Detection: Stock Inventor

G66 OILSTOP INC. AST S106779506 SW 404 SARATOGA AV B N/A

< 1/8 SAN JOSE, CA 95129

0.103 mi.

545 ft. Site 28 of 29 in cluster G

Relative: AST:

 Higher
 Name:
 OILSTOP INC.

 Actual:
 Address:
 404 SARATOGA AV B

 142 ft.
 City/Zip:
 SAN JOSE,95129

Certified Unified Program Agencies: Not reported Owner: Larry Dahl
Total Gallons: Not reported CERSID: 10088929
Facility ID: Not reported Business Name: Oilstop Inc.
Phone: 408-241-8001
Fax: 408-241-8041

Mailing Address: 5330 Old Redwood Hwy Sutie C

Mailing Address City:PetalumaMailing Address State:CAMailing Address Zip Code:94954Operator Name:Oilstop Inc.Operator Phone:408-241-8001Owner Phone:707-586-1399

Owner Mail Address: 5665 Redwood Dr. Suite 6

Owner State: CA
Owner Zip Code: 94928
Owner Country: United States
Property Owner Name: Not reported
Property Owner Phone: Not reported
Property Owner Mailing Address: Not reported
Property Owner City: Not reported

Direction Distance

EDR ID Number Elevation Site Database(s) **EPA ID Number**

OILSTOP INC. (Continued) S106779506

Property Owner Stat: Not reported Not reported Property Owner Zip Code: Property Owner Country: Not reported EPAID: CAL000163596

S101304062 **G67 ARCO FACILITY #02134 CHMIRS** SW **401 SARATOGA AV CUPA Listings** N/A

Not reported

Not reported

2015

< 1/8 **SAN JOSE, CA 95129**

HIST CORTESE HAZMAT

0.103 mi.

545 ft. Site 29 of 29 in cluster G

CHMIRS: Relative:

Higher Name: Not reported 401 SOUTH SARATOGA AVE Address: Actual: SAN JOSE, CA City, State, Zip: 142 ft. **OES Incident Number:** 15-3375 OES notification: 06/15/2015

> OES Date: Not reported **OES Time:** Not reported **Date Completed:** Not reported Property Use: Not reported Agency Id Number: Not reported Agency Incident Number: Not reported Time Notified: Not reported Time Completed: Not reported Surrounding Area: Not reported **Estimated Temperature:** Not reported **Property Management:** Not reported More Than Two Substances Involved?: Not reported Resp Agncy Personel # Of Decontaminated: Not reported Responding Agency Personel # Of Injuries: Not reported Responding Agency Personel # Of Fatalities: Not reported Others Number Of Decontaminated: Not reported Others Number Of Injuries: Not reported Others Number Of Fatalities: Not reported Vehicle Make/year: Not reported Vehicle License Number: Not reported Not reported Vehicle State: Not reported Vehicle Id Number: Not reported CA DOT PUC/ICC Number: Company Name: Not reported

Facility Telephone: Not reported Waterway Involved: No

Reporting Officer Name/ID:

Report Date:

Year:

Waterway: Not reported Spill Site: Service Station Cleanup By: service station Containment: Not reported What Happened: Not reported Type: Not reported Measure: Not reported Not reported Other: **PETROLEUM** Type: Measure: Gal(s) Other: Not reported Date/Time: 2130

TC5909614.2s Page 169

Direction Distance

EDR ID Number Elevation Site Database(s) **EPA ID Number**

ARCO FACILITY #02134 (Continued)

S101304062

ΒP Agency:

Incident Date: 06/12/2015

Santa Clara County Department of Environmental Health Admin Agency:

Amount: Not reported

Contained: Yes

Site Type: Not reported E Date: Not reported Gasoline Substance: Quantity Released:

Unknown: Not reported Substance #2: Not reported Not reported Substance #3: Not reported Evacuations: Number of Injuries: Not reported Number of Fatalities: Not reported

#1 Pipeline: No #2 Pipeline: No #3 Pipeline: No #1 Vessel >= 300 Tons: No #2 Vessel >= 300 Tons: No #3 Vessel >= 300 Tons: No Evacs: No Injuries: No Fatals: No

Comments: Not reported

Historical Report: RP states that a third party Description: reported that 3 gal of gasoline was released onto

the ground due to nossle failure. The release is contained, cleanup is complete, and no waterways

were imapcted.

CUPA SANTA CLARA:

ARCO FACILITY #02134 Name: Address: 401 SARATOGA AV City,State,Zip: SAN JOSE, CA 95129 Region: SANTA CLARA

PE#: 2205

Program Description: GENERATES 100 KG YR TO <5 TONS/YR

Latitude: 37.32049 Longitude: -121.972394 Record ID: PR0384198 Facility ID: FA0261977

ARCO FACILITY #02134 Name: Address: 401 SARATOGA AV SAN JOSE, CA 95129 City,State,Zip: Region: SANTA CLARA

PE#: 2399

Program Description: UNDERGROUND STORAGE TANK PROGRAM RECORD

Latitude: 37.32049 Longitude: -121.972394 Record ID: PR0395922 Facility ID: FA0261977

HIST CORTESE:

edr_fname: **ARCO**

Direction Distance

Elevation Site Database(s) EPA ID Number

ARCO FACILITY #02134 (Continued)

S101304062

EDR ID Number

edr_fadd1: 401 SARATOGA City,State,Zip: SAN JOSE, CA 95129

Region: CORTESE
Facility County Code: 43
Reg By: LTNKA
Reg Id: 43-0109

SAN JOSE HAZMAT:

Name: M & S ARCO
Address: 401 SARATOGA AV
City,State,Zip: SAN JOSE, CA 95129

Region: SAN JOSE File Num: 405323 Class: Gasoline Station

COST PLUS INC #6013 RCRA NonGen / NLR 1024839711 4050 STEVENS CREEK BLVD CAL000387995

WNW 4050 STEVENS CREEK BLVD < 1/8 SAN JOSE, CA 95129

0.116 mi.

168

614 ft. Site 2 of 3 in cluster I

Relative: RCRA NonGen / NLR:

Higher Date form received by agency: 2013-08-02 00:00:00.0

Actual: Facility name: COST PLUS INC #6013

138 ft. Facility address: 4050 STEVENS CREEK BLVD SAN JOSE, CA 95129

EPA ID: CAL000387995

Mailing address: 5151 SAN FELIPE ST STE 1000

HOUSTON, TX 77056

Contact: ASHLEY CAMPBELL

Contact address: 5151 SAN FELIPE ST, STE 1000

HOUSTON, TX 77056

Contact country: Not reported 713-985-5472

Contact email: ASHLEY.CAMPBELL@STERICYCLE.COM

EPA Region: 09

Classification: Non-Generator

Description: Handler: Non-Generators do not presently generate hazardous waste

Owner/Operator Summary:

Owner/operator name: COST PLUS INC

Owner/operator address: 1201 MARINA VALLEY PARKWAY

ALAMEDA, CA 94501

Owner/operator country: Not reported Owner/operator telephone: 510-808-9263 Owner/operator email: Not reported Not reported Owner/operator fax: Owner/operator extension: Not reported Other Legal status: Owner/Operator Type: Owner Owner/Op start date: Not reported Owner/Op end date: Not reported

Owner/operator name: ASHLEY CAMPBELL

Owner/operator address: 5151 SAN FELIPE ST, STE 1000

HOUSTON, TX 77056

Owner/operator country: Not reported

Direction Distance

Elevation Site Database(s) **EPA ID Number**

COST PLUS INC #6013 (Continued)

1024839711

EDR ID Number

Owner/operator telephone: 713-985-5472 Owner/operator email: Not reported Owner/operator fax: Not reported Owner/operator extension: Not reported Legal status: Other Owner/Operator Type: Operator Owner/Op start date: Not reported Owner/Op end date: Not reported

Handler Activities Summary:

U.S. importer of hazardous waste: No Mixed waste (haz. and radioactive): No Recycler of hazardous waste: No Transporter of hazardous waste: Yes Treater, storer or disposer of HW: No Underground injection activity: No On-site burner exemption: No Furnace exemption: No Used oil fuel burner: No Used oil processor: No User oil refiner: No Used oil fuel marketer to burner: No Used oil Specification marketer: No Used oil transfer facility: No Used oil transporter: No

Violation Status: No violations found

169 **COST PLUS INC #6013** WNW **4050 STEVENS CREEK BLVD** < 1/8 **SAN JOSE, CA 95129**

0.116 mi.

614 ft. Site 3 of 3 in cluster I

Relative: Higher

CUPA SANTA CLARA:

Actual: 138 ft.

Name: COST PLUS #6013 Address: 4050 STEVENS CREEK BL City, State, Zip: SAN JOSE, CA 95129 Region: SANTA CLARA

PE#: 2240

Program Description: GENERATES < 10 GAL/YR

Latitude: 37.3220397 Longitude: -121.972461 Record ID: PR0430751 Facility ID: FA0287175

HAZNET:

COST PLUS INC #6013 Name: Address: 4050 STEVENS CREEK BLVD

City,State,Zip: SAN JOSE, CA 95129

Year: 2015

GEPAID: CAL000387995 Contact: **CHRIS BAKER** Telephone: 7136257015 Mailing Name: Not reported

5151 SAN FELIPE ST STE 1000 Mailing Address:

Mailing City, St, Zip: HOUSTON, TX 77056

Gen County: Santa Clara **CUPA Listings**

HAZNET

S118233618

N/A

Direction Distance

EDR ID Number Elevation Site Database(s) **EPA ID Number**

COST PLUS INC #6013 (Continued)

S118233618

TSD EPA ID: NVD980895338

TSD County: 99 Tons: 0.002

CA Waste Code: 181-Other inorganic solid waste

Method: H141-Storage, Bulking, And/Or Transfer Off Site--No Treatment/Reovery

(H010-H129) Or (H131-H135)

Facility County: Santa Clara

COST PLUS INC #13 Name: Address: 4050 STEVENS CREEK BLVD SAN JOSE, CA 95129 City,State,Zip:

Year: 2014

CAL000387995 GEPAID: Contact: **CHRIS BAKER** Telephone: 7136257015 Mailing Name: Not reported

Mailing Address: 5151 SAN FELIPE ST STE 1000

HOUSTON, TX 77056 Mailing City, St, Zip:

Gen County: Santa Clara NVD980895338 TSD EPA ID:

TSD County: 99 0.002 Tons:

CA Waste Code: 331-Off-specification, aged or surplus organics

Method: H141-Storage, Bulking, And/Or Transfer Off Site--No Treatment/Reovery

(H010-H129) Or (H131-H135)

Facility County: Santa Clara

Name: COST PLUS INC #13

Address: 4050 STEVENS CREEK BLVD SAN JOSE, CA 95129 City,State,Zip:

Year: 2014

GEPAID: CAL000387995 Contact: **CHRIS BAKER** Telephone: 7136257015 Mailing Name: Not reported

5151 SAN FELIPE ST STE 1000 Mailing Address:

Mailing City, St, Zip: HOUSTON, TX 77056

Gen County: Santa Clara NVD980895338 TSD EPA ID:

TSD County: 99 0.003 Tons: CA Waste Code:

Method: H141-Storage, Bulking, And/Or Transfer Off Site--No Treatment/Reovery

(H010-H129) Or (H131-H135)

Santa Clara Facility County:

Name: COST PLUS INC #13

Address: 4050 STEVENS CREEK BLVD

City,State,Zip: SAN JOSE, CA 95129

2014 Year:

CAL000387995 GEPAID: Contact: **CHRIS BAKER** Telephone: 7136257015 Mailing Name: Not reported

Mailing Address: 5151 SAN FELIPE ST STE 1000

Mailing City, St, Zip: HOUSTON, TX 77056

Gen County: Santa Clara

Direction Distance

Elevation Site Database(s) EPA ID Number

COST PLUS INC #6013 (Continued)

TSD EPA ID: NVD980895338

TSD County: 99 Tons: 0.0035

CA Waste Code: 214-Unspecified solvent mixture

Method: H141-Storage, Bulking, And/Or Transfer Off Site--No Treatment/Reovery

(H010-H129) Or (H131-H135)

Facility County: Santa Clara

J70 KIELY PARK CLEANERS CPS-SLIC S105939479

SSW 445 SOUTH KIELY BLVD EMI N/A < 1/8 SAN JOSE, CA 95117 ENF 0.117 mi. CERS

617 ft. Site 1 of 5 in cluster J

Relative: CPS-SLIC:

HigherName:KIELY PARK CLEANERSActual:Address:445 SOUTH KIELY BLVD141 ft.City,State,Zip:SAN JOSE, CA 95117-1214

Region: STATE

Facility Status: Open - Remediation

 Status Date:
 07/02/2018

 Global Id:
 SL1823R923

Lead Agency: SAN FRANCISCO BAY RWQCB (REGION 2)

Lead Agency Case Number:
Latitude:
Solution 200726530295
Longitude:
Case Type:
Not reported
37.3200726530295
-121.971073150635
Cleanup Program Site

Case Worker: MBR
Local Agency: Not reported
RB Case Number: 43S0939
File Location: Regional Board

Potential Media Affected: Indoor Air, Other Groundwater (uses other than drinking water), Soil Potential Contaminants of Concern: Other Chlorinated Hydrocarbons, Tetrachloroethylene (PCE),

Trichloroethylene (TCE), Vinyl chloride

Site History: Background A chemical called perchloroethylene (PCE) has been

detected in the soil and groundwater beneath Kiely Park Cleaners located at 445 South Kiely Boulevard, San Jose, near the intersection of Kiely Boulevard and Saratoga Avenue. Land use in this area is predominantly commercial, with some multi-unit residential use in the area. A dry cleaners has operated at that location under six or seven different owners since approximately 1973. Each of the dry cleaners until this past year used PCE in its dry cleaning operations. In 1996, PCE was detected in the soil beneath the property by one of the dry cleaners, though S&N Company - Kiely Ltd. (S&N), the owner of the real property on which the dry cleaner is located, was not informed of this until May 2000. Site Investigation Since May 2000, S&N has been conducting investigations, under the Water Boards oversight, to determine the extent of the contamination and to develop a cleanup plan. Areas of soil and groundwater contamination are shown on the attached site map. Identified chemicals include PCE, as well as PCEs naturally occurring breakdown products, trichloroethylene (TCE), 1,1 dichloroethene (1,1-DCE), cis-1, 2-dichloroethene (cis-1, 2 DCE), and vinyl chloride. As part of the site investigation, S&N has installed 12 groundwater monitoring wells, nine in the shallow water bearing zone (encountered between approximately 27 to 35 feet below the surface and extending to depths of between 42 and 55 feet below the surface) and three in the lower water bearing zone (located between

approximately 70 to 80 feet below the surface). The PCE was

EDR ID Number

S118233618

Direction Distance Elevation

Site Database(s) EPA ID Number

KIELY PARK CLEANERS (Continued)

S105939479

EDR ID Number

apparently released into the environment as a result of historic operations of various dry cleaners that have conducted business at that location, and as a result of spills by delivery companies during the delivery of PCE to the dry cleaning location. Over time, the PCE has seeped into the groundwater in shallow groundwater. PCE has been detected either very close to or below regulatory action levels in the lower groundwater zone. The shallow groundwater exceeds regulatory levels, although no existing water supply wells are affected by the groundwater contamination. In addition to the installation and monitoring of groundwater monitoring wells, S&N has also collected numerous soil samples, grab-groundwater samples, conducted quarterly groundwater monitoring activities, and conducted a pilot study to assess in-situ (in ground) cleanup technologies. The pilot study was conducted from approximately June 2002 to September 2005. Based on the available site data, the PCE contamination extends in a north/ northeasterly direction towards Kiely Boulevard away from the dry cleaning facility, and appears to end at a location beneath the parking lot on the property across Kiely Boulevard.

Click here to access the California GeoTracker records for this facility:

EMI:

Name: KIELY PARK DRY CLEANER

Address: 445 SO KIELY BLVD City, State, Zip: SAN JOSE, CA 95117

 Year:
 1990

 County Code:
 43

 Air Basin:
 SF

 Facility ID:
 4715

 Air District Name:
 BA

 SIC Code:
 7216

Air District Name: BAY AREA AQMD
Community Health Air Pollution Info System: Not reported
Consolidated Emission Reporting Rule: Not reported

Total Organic Hydrocarbon Gases Tons/Yr: 2
Reactive Organic Gases Tons/Yr: 0
Carbon Monoxide Emissions Tons/Yr: 0
NOX - Oxides of Nitrogen Tons/Yr: 0
SOX - Oxides of Sulphur Tons/Yr: 0
Particulate Matter Tons/Yr: 0
Part. Matter 10 Micrometers and Smllr Tons/Yr:0

Name: KIELY PARK DRY CLEANER
Address: 445 SO KIELY BLVD
City,State,Zip: SAN JOSE, CA 95117

 Year:
 1993

 County Code:
 43

 Air Basin:
 SF

 Facility ID:
 4715

 Air District Name:
 BA

 SIC Code:
 7216

Air District Name:

Community Health Air Pollution Info System:

Consolidated Emission Reporting Rule:

Not reported

Not reported

Total Organic Hydrocarbon Gases Tons/Yr: 0
Reactive Organic Gases Tons/Yr: 0
Carbon Monoxide Emissions Tons/Yr: 0

Direction Distance

EDR ID Number Elevation Site Database(s) **EPA ID Number**

KIELY PARK CLEANERS (Continued)

S105939479

NOX - Oxides of Nitrogen Tons/Yr: 0 0 SOX - Oxides of Sulphur Tons/Yr: Particulate Matter Tons/Yr: O Part. Matter 10 Micrometers and Smllr Tons/Yr:0

KIELY PARK DRY CLEANER Name: Address: 445 SO KIELY BLVD SAN JOSE, CA 95117 City,State,Zip:

1996 Year: County Code: 43 SF Air Basin: Facility ID: 4715 Air District Name: BA SIC Code: 7216

BAY AREA AQMD Air District Name: Not reported Community Health Air Pollution Info System: Consolidated Emission Reporting Rule: Not reported

Total Organic Hydrocarbon Gases Tons/Yr: Reactive Organic Gases Tons/Yr: 0 Carbon Monoxide Emissions Tons/Yr: 0 NOX - Oxides of Nitrogen Tons/Yr: 0 SOX - Oxides of Sulphur Tons/Yr: 0 Particulate Matter Tons/Yr: Part. Matter 10 Micrometers and Smllr Tons/Yr:0

KIELY PARK DRY CLEANER Name: Address: 445 SO KIELY BLVD City, State, Zip: SAN JOSE, CA 95117

Year: 1997 County Code: 43 Air Basin: SF Facility ID: 4715 Air District Name: BA SIC Code: 7216

BAY AREA AQMD Air District Name: Community Health Air Pollution Info System: Not reported Consolidated Emission Reporting Rule: Not reported

Total Organic Hydrocarbon Gases Tons/Yr: Reactive Organic Gases Tons/Yr: 0 Carbon Monoxide Emissions Tons/Yr: 0 NOX - Oxides of Nitrogen Tons/Yr: 0 SOX - Oxides of Sulphur Tons/Yr: 0 Particulate Matter Tons/Yr: Part. Matter 10 Micrometers and Smllr Tons/Yr:0

SCFS PARTNERSHIP DBA KIELY PAR Name:

Address: 445 SO KIELY BLVD City, State, Zip: SAN JOSE, CA 95117

Year: 1999 County Code: 43 Air Basin: SF Facility ID: 4715 Air District Name: BA SIC Code: 7216

Air District Name: **BAY AREA AQMD** Community Health Air Pollution Info System: Not reported Consolidated Emission Reporting Rule: Not reported

MAP FINDINGS Map ID Direction

Distance

EDR ID Number Elevation Site Database(s) **EPA ID Number**

KIELY PARK CLEANERS (Continued)

S105939479

Total Organic Hydrocarbon Gases Tons/Yr: 0 Reactive Organic Gases Tons/Yr: 0 Carbon Monoxide Emissions Tons/Yr: 0 NOX - Oxides of Nitrogen Tons/Yr: 0 SOX - Oxides of Sulphur Tons/Yr: 0 Particulate Matter Tons/Yr: Part. Matter 10 Micrometers and Smllr Tons/Yr:0

SCFS PARTNERSHIP DBA KIELY PAR Name:

Address: 445 SO KIELY BLVD SAN JOSE, CA 95117 City, State, Zip:

2000 Year: County Code: 43 Air Basin: SF Facility ID: 4715 Air District Name: BA SIC Code: 7216

BAY AREA AQMD Air District Name: Community Health Air Pollution Info System: Not reported Consolidated Emission Reporting Rule: Not reported

Total Organic Hydrocarbon Gases Tons/Yr: 0 Reactive Organic Gases Tons/Yr: 0 Carbon Monoxide Emissions Tons/Yr: 0 NOX - Oxides of Nitrogen Tons/Yr: 0 SOX - Oxides of Sulphur Tons/Yr: 0 Particulate Matter Tons/Yr: Λ Part. Matter 10 Micrometers and Smllr Tons/Yr:0

SCFS PARTNERSHIP DBA KIELY PAR Name:

Address: 445 SO KIELY BLVD City,State,Zip: SAN JOSE, CA 95117

Year: 2001 County Code: 43 Air Basin: SF 4715 Facility ID: Air District Name: RΑ SIC Code: 7216

Air District Name: **BAY AREA AQMD** Community Health Air Pollution Info System: Not reported Consolidated Emission Reporting Rule: Not reported

Total Organic Hydrocarbon Gases Tons/Yr: 0 Reactive Organic Gases Tons/Yr: 0 Carbon Monoxide Emissions Tons/Yr: 0 NOX - Oxides of Nitrogen Tons/Yr: 0 SOX - Oxides of Sulphur Tons/Yr: 0 Particulate Matter Tons/Yr: Part. Matter 10 Micrometers and Smllr Tons/Yr:0

KIELY PARK DRY CLEANER Name:

Address: 445 SO KIELY BLVD SAN JOSE, CA 95117 City, State, Zip:

Year: 2002 County Code: 43 Air Basin: SF Facility ID: 4715 Air District Name: BA SIC Code: 7216

Direction Distance

EDR ID Number Elevation Site Database(s) **EPA ID Number**

KIELY PARK CLEANERS (Continued)

S105939479

Air District Name: **BAY AREA AQMD** Community Health Air Pollution Info System: Not reported Consolidated Emission Reporting Rule: Not reported

Total Organic Hydrocarbon Gases Tons/Yr: Reactive Organic Gases Tons/Yr: 0 Carbon Monoxide Emissions Tons/Yr: 0 NOX - Oxides of Nitrogen Tons/Yr: 0 SOX - Oxides of Sulphur Tons/Yr: 0 Particulate Matter Tons/Yr: 0 Part. Matter 10 Micrometers and Smllr Tons/Yr:0

KIELY PARK DRY CLEANER Name: Address: 445 SO KIELY BLVD City, State, Zip: SAN JOSE, CA 95117

Year: 2003 County Code: 43 SF Air Basin: Facility ID: 4715 Air District Name: ВА SIC Code: 7216

Air District Name: BAY AREA AQMD Community Health Air Pollution Info System: Not reported Consolidated Emission Reporting Rule: Not reported

Total Organic Hydrocarbon Gases Tons/Yr: Reactive Organic Gases Tons/Yr: 0 Carbon Monoxide Emissions Tons/Yr: 0 NOX - Oxides of Nitrogen Tons/Yr: 0 SOX - Oxides of Sulphur Tons/Yr: 0 Particulate Matter Tons/Yr: 0 Part. Matter 10 Micrometers and Smllr Tons/Yr:0

Name: KIELY PARK DRY CLEANER Address: 445 SO KIELY BLVD SAN JOSE, CA 95117 City, State, Zip:

2004 Year: County Code: 43 Air Basin: SF Facility ID: 4715 Air District Name: BA SIC Code: 7216

Air District Name: **BAY AREA AQMD** Community Health Air Pollution Info System: Not reported Consolidated Emission Reporting Rule: Not reported Total Organic Hydrocarbon Gases Tons/Yr: 0.324 Reactive Organic Gases Tons/Yr: 0 Carbon Monoxide Emissions Tons/Yr: 0 NOX - Oxides of Nitrogen Tons/Yr: 0 SOX - Oxides of Sulphur Tons/Yr: 0 Particulate Matter Tons/Yr: 0

Part. Matter 10 Micrometers and Smllr Tons/Yr:0

Name: KIELY PARK DRY CLEANER 445 SO KIELY BLVD Address: City, State, Zip: SAN JOSE, CA 95117

Year: 2005 County Code: 43 Air Basin: SF

Direction Distance

Elevation Site Database(s) EPA ID Number

KIELY PARK CLEANERS (Continued)

S105939479

EDR ID Number

Facility ID: 4715
Air District Name: BA
SIC Code: 7216

Air District Name:

Community Health Air Pollution Info System:

Consolidated Emission Reporting Rule:

BAY AREA AQMD

Not reported

Not reported

Total Organic Hydrocarbon Gases Tons/Yr: 0
Reactive Organic Gases Tons/Yr: 0
Carbon Monoxide Emissions Tons/Yr: 0
NOX - Oxides of Nitrogen Tons/Yr: 0
SOX - Oxides of Sulphur Tons/Yr: 0
Particulate Matter Tons/Yr: 0
Part. Matter 10 Micrometers and Smllr Tons/Yr:0

Name: KIELY PARK DRY CLEANER
Address: 445 SO KIELY BLVD
City,State,Zip: SAN JOSE, CA 95117

 Year:
 2006

 County Code:
 43

 Air Basin:
 SF

 Facility ID:
 4715

 Air District Name:
 BA

 SIC Code:
 7216

Air District Name: BAY AREA AQMD
Community Health Air Pollution Info System: Not reported
Consolidated Emission Reporting Rule: Not reported

Total Organic Hydrocarbon Gases Tons/Yr: .324
Reactive Organic Gases Tons/Yr: 0
Carbon Monoxide Emissions Tons/Yr: 0
NOX - Oxides of Nitrogen Tons/Yr: 0
SOX - Oxides of Sulphur Tons/Yr: 0
Particulate Matter Tons/Yr: 0
Part. Matter 10 Micrometers and Smllr Tons/Yr:0

Name:S & N COMPANY-KIELY LTDAddress:445 SO KIELY BLVDCity,State,Zip:SAN JOSE, CA 95117

 Year:
 2007

 County Code:
 43

 Air Basin:
 SF

 Facility ID:
 18025

 Air District Name:
 BA

 SIC Code:
 4953

Air District Name:

Community Health Air Pollution Info System:
Consolidated Emission Reporting Rule:
Not reported

Carbon Monoxide Emissions Tons/Yr: 0
NOX - Oxides of Nitrogen Tons/Yr: 0
SOX - Oxides of Sulphur Tons/Yr: 0
Particulate Matter Tons/Yr: 0
Part. Matter 10 Micrometers and Smllr Tons/Yr:0

Name: S & N COMPANY-KIELY LTD
Address: 445 SO KIELY BLVD
City,State,Zip: SAN JOSE, CA 95117

Direction Distance Elevation

ce EDR ID Number ion Site Database(s) EPA ID Number

KIELY PARK CLEANERS (Continued)

S105939479

 Year:
 2008

 County Code:
 43

 Air Basin:
 SF

 Facility ID:
 18025

 Air District Name:
 BA

 SIC Code:
 4953

Air District Name:

Community Health Air Pollution Info System:

Consolidated Emission Reporting Rule:

BAY AREA AQMD

Not reported

Not reported

Total Organic Hydrocarbon Gases Tons/Yr: 0
Reactive Organic Gases Tons/Yr: 0
Carbon Monoxide Emissions Tons/Yr: 0
NOX - Oxides of Nitrogen Tons/Yr: 0
SOX - Oxides of Sulphur Tons/Yr: 0
Particulate Matter Tons/Yr: 0
Part. Matter 10 Micrometers and Smllr Tons/Yr:0

Name:S & N COMPANY-KIELY LTDAddress:445 SO KIELY BLVDCity,State,Zip:SAN JOSE, CA 95117

 Year:
 2009

 County Code:
 43

 Air Basin:
 SF

 Facility ID:
 18025

 Air District Name:
 BA

 SIC Code:
 4953

Air District Name: BAY AREA AQMD
Community Health Air Pollution Info System: Not reported
Consolidated Emission Reporting Rule: Not reported

Total Organic Hydrocarbon Gases Tons/Yr: 4.00000000000000001E-3 Reactive Organic Gases Tons/Yr: 2.79439999999998E-3

Carbon Monoxide Emissions Tons/Yr: 0
NOX - Oxides of Nitrogen Tons/Yr: 0
SOX - Oxides of Sulphur Tons/Yr: 0
Particulate Matter Tons/Yr: 0
Part. Matter 10 Micrometers and Smllr Tons/Yr:0

Name:S & N COMPANY-KIELY LTDAddress:445 SO KIELY BLVDCity, State, Zip:SAN JOSE, CA 95117

 Year:
 2010

 County Code:
 43

 Air Basin:
 SF

 Facility ID:
 18025

 Air District Name:
 BA

 SIC Code:
 4953

Air District Name: BAY AREA AQMD
Community Health Air Pollution Info System: Not reported
Consolidated Emission Reporting Rule: Not reported

Total Organic Hydrocarbon Gases Tons/Yr: 4.0000000000000001E-3
Reactive Organic Gases Tons/Yr: 2.79439999999998E-3

Carbon Monoxide Emissions Tons/Yr: 0
NOX - Oxides of Nitrogen Tons/Yr: 0
SOX - Oxides of Sulphur Tons/Yr: 0
Particulate Matter Tons/Yr: 0
Part. Matter 10 Micrometers and Smllr Tons/Yr:0

Direction Distance

EDR ID Number Elevation Site Database(s) **EPA ID Number**

KIELY PARK CLEANERS (Continued)

S105939479

Name: S & N COMPANY-KIELY LTD 445 SO KIELY BLVD Address: City,State,Zip: SAN JOSE, CA 95117

2011 Year: County Code: 43 Air Basin: SF 18025 Facility ID: Air District Name: ВА SIC Code: 4953

Air District Name: BAY AREA AQMD Not reported Community Health Air Pollution Info System: Consolidated Emission Reporting Rule: Not reported Total Organic Hydrocarbon Gases Tons/Yr: 0.004 Reactive Organic Gases Tons/Yr: 0.0027944

Carbon Monoxide Emissions Tons/Yr: NOX - Oxides of Nitrogen Tons/Yr: 0 SOX - Oxides of Sulphur Tons/Yr: 0 Particulate Matter Tons/Yr: 0 Part. Matter 10 Micrometers and Smllr Tons/Yr:0

ENF:

KIELY PARK CLEANERS Name:

Address: 445 KIELY SAN JOSE, CA City,State,Zip:

Region: Facility Id: 234982

Agency Name: S & R Company

Place Type: Facility Place Subtype: Not reported Not reported Facility Type:

Agency Type: **Privately-Owned Business**

Of Agencies:

Place Latitude: Not reported Place Longitude: Not reported SIC Code 1: Not reported SIC Desc 1: Not reported Not reported SIC Code 2: SIC Desc 2: Not reported SIC Code 3: Not reported SIC Desc 3: Not reported NAICS Code 1: Not reported NAICS Desc 1: Not reported NAICS Code 2: Not reported NAICS Desc 2: Not reported NAICS Code 3: Not reported NAICS Desc 3: Not reported

Of Places:

Source Of Facility: Reg Meas Not reported Design Flow: Threat To Water Quality: Not reported Complexity: Not reported Pretreatment: Not reported Facility Waste Type: Not reported Facility Waste Type 2: Not reported Facility Waste Type 3: Not reported Facility Waste Type 4: Not reported COHEAL Program:

Direction Distance Elevation

Site Database(s) **EPA ID Number**

KIELY PARK CLEANERS (Continued)

S105939479

EDR ID Number

MONITORING Program Category1: MONITORING Program Category2:

Of Programs:

WDID: 43S0939 Reg Measure Id: 166707 Reg Measure Type: Unregulated

Region:

Order #: Not reported Npdes# CA#: Not reported Major-Minor: Not reported Npdes Type: Not reported Reclamation: Not reported Dredge Fill Fee: Not reported 301H: Not reported Not reported Application Fee Amt Received: Never Active Status: Status Date: 02/20/2013 Effective Date: Not reported Expiration/Review Date: Not reported Termination Date: Not reported WDR Review - Amend: Not reported WDR Review - Revise/Renew: Not reported Not reported WDR Review - Rescind: WDR Review - No Action Required: Not reported Not reported WDR Review - Pending:

WDR Review - Planned: Not reported Status Enrollee: Ν

Individual/General:

Fee Code: Not reported Direction/Voice: Passive Enforcement Id(EID): 225486 Region:

Order / Resolution Number: **UNKNOWN** Enforcement Action Type: 13267 Letter 07/05/2000 Effective Date: Adoption/Issuance Date: Not reported Achieve Date: Not reported Termination Date: Not reported Not reported ACL Issuance Date: Not reported EPL Issuance Date: Status: Historical

Title: Enforcement - 43S0939

Description: Not reported **COHEAL** Program: Latest Milestone Completion Date: Not reported

Of Programs1: **Total Assessment Amount:** 0 Initial Assessed Amount: 0 Liability \$ Amount: n Project \$ Amount: 0 Liability \$ Paid: 0 Project \$ Completed: 0 Total \$ Paid/Completed Amount: 0

CERS:

Name: S & N COMPANY-KIELY LTD

445 SO KIELY BLVD Address:

Direction Distance

Elevation Site Database(s) **EPA ID Number**

KIELY PARK CLEANERS (Continued)

S105939479

EDR ID Number

City, State, Zip: SAN JOSE, CA 95117

Site ID: 516279 CERS ID: 110058335314

CERS Description: US EPA Air Emission Inventory System (EIS)

J71 **KIELY PARK CLEANERS** RCRA-SQG 1000293485 SSW 445 S KIELY BLVD CPS-SLIC CAD981632029

CERS HAZ WASTE < 1/8 SAN JOSE, CA 95117

0.117 mi. **CUPA Listings** DRYCLEANERS 617 ft. Site 2 of 5 in cluster J **HAZMAT** Relative: **CERS**

Higher

RCRA-SQG: Actual:

141 ft. Date form received by agency: 1996-09-01 00:00:00.0 Facility name: **KIELY PARK CLEANERS**

Facility address: 445 S KIELY BLVD

SAN JOSE, CA 95117

EPA ID: CAD981632029 Contact: Not reported Contact address: Not reported

Not reported

Contact country: US

Not reported Contact telephone: Contact email: Not reported

EPA Region:

Classification: Small Small Quantity Generator

Description: Handler: generates more than 100 and less than 1000 kg of hazardous

waste during any calendar month and accumulates less than 6000 kg of hazardous waste at any time; or generates 100 kg or less of hazardous waste during any calendar month, and accumulates more than 1000 kg of

hazardous waste at any time

Owner/Operator Summary:

NOT REQUIRED Owner/operator name: Owner/operator address: NOT REQUIRED

NOT REQUIRED, ME 99999

Owner/operator country: Not reported Owner/operator telephone: 415-555-1212 Owner/operator email: Not reported Owner/operator fax: Not reported Owner/operator extension: Not reported Legal status: Private Owner/Operator Type: Operator

Owner/Op start date: Not reported Owner/Op end date: Not reported

DANIEL OH Owner/operator name: Owner/operator address: **NOT REQUIRED**

NOT REQUIRED, ME 99999

Owner/operator country: Not reported Owner/operator telephone: 415-555-1212 Owner/operator email: Not reported Owner/operator fax: Not reported Owner/operator extension: Not reported Legal status: Private Owner/Operator Type: Owner

Direction Distance

Elevation Site Database(s) EPA ID Number

KIELY PARK CLEANERS (Continued)

1000293485

EDR ID Number

Owner/Op start date: Not reported Owner/Op end date: Not reported

Handler Activities Summary:

U.S. importer of hazardous waste: No Mixed waste (haz. and radioactive): No Recycler of hazardous waste: No Transporter of hazardous waste: No Treater, storer or disposer of HW: No Underground injection activity: No On-site burner exemption: No Furnace exemption: Nο Used oil fuel burner: No Used oil processor: No User oil refiner: No Used oil fuel marketer to burner: No Used oil Specification marketer: No Used oil transfer facility: No Used oil transporter: No

Historical Generators:

Date form received by agency: 1986-12-09 00:00:00.0
Site name: KIELY PARK CLEANERS
Classification: Large Quantity Generator

Violation Status: No violations found

SLIC REG 2:

Region: 2

Facility ID: SL1823R923

Facility Status: Preliminary site assessment underway

Date Closed: Not reported Local Case #: Not reported How Discovered: GOV

Leak Cause: Not reported Leak Source: Not reported Date Confirmed: Not reported

Date Prelim Site Assmnt Workplan Submitted: Not reported Date Preliminary Site Assessment Began: Not reported Date Pollution Characterization Began: Not reported Date Remediation Plan Submitted: Not reported Date Remedial Action Underway: Not reported Date Post Remedial Action Monitoring Began: Not reported

CERS HAZ WASTE:

Name: KIELY PARK CLEANERS

Address: 445 S KIELY BL City,State,Zip: SAN JOSE, CA 95117

Site ID: 127852 CERS ID: 10352977

CERS Description: Hazardous Waste Generator

CUPA SANTA CLARA:

Name: KIELY PARK CLEANERS

Address: 445 S KIELY BL City,State,Zip: SAN JOSE, CA 95117

Direction Distance

Elevation Site Database(s) EPA ID Number

KIELY PARK CLEANERS (Continued)

1000293485

EDR ID Number

Region: SANTA CLARA

PE#: 2205

Program Description: GENERATES 100 KG YR TO <5 TONS/YR

 Latitude:
 37.319989

 Longitude:
 -121.970785

 Record ID:
 PR0382778

 Facility ID:
 FA0261079

Name: KIELY PARK CLEANERS
Address: 445 S KIELY BL
City,State,Zip: SAN JOSE, CA 95117
Region: SANTA CLARA

PE#: Not reported

Program Description: HMBP FACILITY, 1-3 CHEMICALS

 Latitude:
 37.319989

 Longitude:
 -121.970785

 Record ID:
 PR0397798

 Facility ID:
 FA0261079

Name: KIELY PARK CLEANERS
Address: 445 S KIELY BL
City,State,Zip: SAN JOSE, CA 95117
Region: SANTA CLARA

PE#: 2205

Program Description: GENERATES 100 KG YR TO <5 TONS/YR

 Latitude:
 37.319989

 Longitude:
 -121.970785

 Record ID:
 PR0317947

 Facility ID:
 FA0209511

DRYCLEANERS:

Name: KIELY PARK CLEANERS
Address: 445 S KIELY BLVD
City,State,Zip: SAN JOSE, CA 940220000

City, State, Zip. SAN JUSE, CA 94022000

EPA Id: CAL000207835

NAICS Code: 81232

NAICS Description: Drycleaning and Laundry Services (except Coin-Operated)

SIC Code: 721

SIC Description: Power Laundries, Family and Commercial

Create Date: 10/28/1999
Facility Active: No

Inactive Date: 06/30/2005
Facility Addr2: Not reported
Owner Name: MICHAEL SADEGHI
Owner Address: 445 S KIELY BLVD
Owner Address 2: Not reported

Owner Telephone: 4089846968

Contact Name: MICHAEL SADEGHI OWNER

Contact Address: 445 KIELY BLVD Contact Address 2: Not reported Contact Telephone: 4089846968 Mailing Name: Not reported Mailing Address 1: 445 S KIELY BLVD Mailing Address 2: Not reported Mailing City: SAN JOSE Mailing State: CA 940220000 Mailing Zip:

Direction Distance

EDR ID Number Elevation Site Database(s) **EPA ID Number**

KIELY PARK CLEANERS (Continued)

1000293485

Owner Fax: Not reported

Region Code:

KIELY PARK CLEANERS Name: Address: 445 S KIELY BLVD SAN JOSE, CA 95117 City, State, Zip: EPA Id: CAL000297957

NAICS Code: 81232

NAICS Description: Drycleaning and Laundry Services (except Coin-Operated)

SIC Code:

Power Laundries, Family and Commercial SIC Description:

Create Date: 08/26/2005 Facility Active: No Inactive Date: 06/30/2016 Not reported Facility Addr2: MICHAEL SADEGHI Owner Name: Owner Address: 313 DEWING Owner Address 2: Not reported Owner Telephone: 9253835879

Contact Name: MICHELLE GARCIA Contact Address: 1703 FAIRPLACE CT

Contact Address 2: Not reported Contact Telephone: 4084696996 Mailing Name: Not reported Mailing Address 1: 445 S KIELY BLVD Not reported Mailing Address 2: Mailing City: SAN JOSE Mailing State: CA

Mailing Zip: 940220000 Owner Fax: 9253850864

Region Code: 2

SAN JOSE HAZMAT:

KIELY PARK CLEANERS Name: 445 S KIELY BL Address: SAN JOSE, CA 95117 City,State,Zip:

Region: SAN JOSE File Num: 411571

Auto Wrecking/Misc Simple Facility Class:

CERS:

Name: KIELY PARK DRY CLEANER Address: 445 SOUTH KIELY BOULEVARD SAN JOSE, CA 95117-1214 City, State, Zip:

Site ID: 475782 CERS ID: 110001162198

CERS Description: US EPA Air Emission Inventory System (EIS)

Affiliation:

Regional Board Caseworker Affiliation Type Desc:

Entity Name: MICHAEL ROCHETTE SAN FRANCISCO BAY RWQCB REGN

Entity Title: Not reported

Affiliation Address: 1515 CLAY STREETNA SUITE 1400

Affiliation City: OAKLAND Affiliation State: Not reported Affiliation Country: Not reported Affiliation Zip: Not reported

Direction Distance

Elevation Site Database(s) EPA ID Number

KIELY PARK CLEANERS (Continued)

1000293485

EDR ID Number

Affiliation Phone: Not reported

Affiliation Type Desc: **Environmental Contact** Entity Name: MICHAEL SADEGHI **Entity Title:** Not reported 445 S KIELY BL Affiliation Address: Affiliation City: SANJOSE Affiliation State: Not reported Affiliation Country: Not reported Affiliation Zip: Not reported

Name: KIELY PARK CLEANERS

Address: 445 S KIELY BL City,State,Zip: SAN JOSE, CA 95117

 Site ID:
 127852

 CERS ID:
 SL1823R923

CERS Description: Cleanup Program Site

Violations:

Affiliation Phone:

Site ID: 127852

Site Name: KIELY PARK CLEANERS

Violation Date: 09-06-2018

Citation: HSC 6.95 25508.2 - California Health and Safety Code, Chapter 6.95,

Section(s) 25508.2

Not reported

Violation Description: Failure to annually review and electronically certify that the

business plan is complete and accurate on or before the annual due

date.

Violation Notes: Returned to compliance on 10/05/2018. The Hazardous Materials Business

Plan (HMBP) was last submitted on 7/18/2017 via Santa Clara County FrontCounter. Within 30 days, electronically re-certify the HMBP and include the following updates: - Per Mr. Sherbaf, Michelle Garcia is

no longer with the company. Update the Secondary Emergency Contact and Environmental Contact on the Owner Operator ID page with new contact information. - Include the waste drum of DF-2000 on your site map. For assistance with this, please contact Lead Hazardous Materials

Technician, Yoni Fajardo, at yoni.fajardo@cep.sccgov.org or

408-918-1966.

Violation Division: Santa Clara County Environmental Health

Violation Program: HMRRP
Violation Source: CERS

Site ID: 127852

Site Name: KIELY PARK CLEANERS

Violation Date: 05-15-2015

Citation: 22 CCR 12 66262.12 - California Code of Regulations, Title 22, Chapter

12, Section(s) 66262.12

Violation Description: Failure to obtain and/or maintain an Active EPA ID.

Violation Notes: Returned to compliance on 09/30/2018. Your EPA ID # CAL000297957 is

"inactive" according to a review on the California Department of Toxic Substances Control Hazardous Waste Tracking System. Complete the form 1358 provided to you and submit it to DTSC to re-activate your expired

number.

Violation Division: Santa Clara County Environmental Health

Violation Program: HW
Violation Source: CERS

Direction Distance

Elevation Site Database(s) EPA ID Number

KIELY PARK CLEANERS (Continued)

1000293485

EDR ID Number

Site ID: 127852

Site Name: KIELY PARK CLEANERS

Violation Date: 05-15-2015

Citation: 40 CFR 1 262.34(d)(5)(ii) - U.S. Code of Federal Regulations, Title

40, Chapter 1, Section(s) 262.34(d)(5)(ii)

Violation Description: Failure to post, next to the telephone, Emergency Information (SQG)

containing the location of emergency equipment, contact names and

numbers.

Violation Notes: Returned to compliance on 09/06/2018. Operator stated that emergency

procedures were not posted.

Violation Division: Santa Clara County Environmental Health

Violation Program: HW
Violation Source: CERS

Site ID: 127852

Site Name: KIELY PARK CLEANERS

Violation Date: 09-06-2018

Citation: HSC 6.95 25505(a)(4) - California Health and Safety Code, Chapter

6.95, Section(s) 25505(a)(4)

Violation Description: Failure to provide initial and annual training to all employees in

safety procedures in the event of a release or threatened release of a hazardous material or failure to document and maintain training

records for a minimum of three years.

Violation Notes: Returned to compliance on 09/18/2018. HMBP Emergency Response Training

is currently not being logged. Template form provided.

Violation Division: Santa Clara County Environmental Health

Violation Program: HMRRP
Violation Source: CERS

Site ID: 127852

Site Name: KIELY PARK CLEANERS

Violation Date: 09-06-2018

Citation: HSC 6.5 Multiple - California Health and Safety Code, Chapter 6.5,

Section(s) Multiple

Violation Description: Hazardous Waste Generator Program - Administration/Documentation -

General

Violation Notes: Returned to compliance on 09/27/2018. Facility did not submit

corrections to violations noted on the last inspection on 5/15/2015. A

copy of the report was provided.

Violation Division: Santa Clara County Environmental Health

Violation Program: HW
Violation Source: CERS

Site ID: 127852

Site Name: KIELY PARK CLEANERS

Violation Date: 05-15-2015

Citation: HSC 6.95 Multiple - California Health and Safety Code, Chapter 6.95,

Section(s) Multiple

Violation Description: Business Plan Program - Training - General

Violation Notes: Returned to compliance on 09/18/2018. Operator stated that annual

emergency response training had not been performed. Provide annual HMBP emergency response training, document the training, and keep the

training records for at least three years. (HSC section 25505 (a)(3)-(4), 19 CCR section 2732) Use the training record provided to

document your required training.

Violation Division: Santa Clara County Environmental Health

Violation Program: HMRRP

Distance

Elevation Site Database(s) EPA ID Number

KIELY PARK CLEANERS (Continued)

1000293485

EDR ID Number

Violation Source: CERS

Site ID: 127852

Site Name: KIELY PARK CLEANERS

Violation Date: 09-06-2018

Citation: 22 CCR 12 66262.34(f) - California Code of Regulations, Title 22,

Chapter 12, Section(s) 66262.34(f)

Violation Description: Failure to properly label hazardous waste accumulation containers and

portable tanks with the following requirements: "Hazardous Waste", name and address of the generator, physical and chemical

characteristics of the Hazardous Waste, and starting accumulation

date.

Violation Notes: Returned to compliance on 09/27/2018. The following hazardous waste

containers were observed to have incomplete or illegible labels: - container underneath spotting table (illegible label) - 1 x 30 gal waste DF-2000 drum outside (missing physical state and hazardous

properties)

Violation Division: Santa Clara County Environmental Health

Violation Program: HW
Violation Source: CERS

Site ID: 127852

Site Name: KIELY PARK CLEANERS

Violation Date: 09-06-2018

Citation: HSC 6.5 25160.2 - California Health and Safety Code, Chapter 6.5,

Section(s) 25160.2

Violation Description: Failure of a generator of hazardous waste that meets the conditions to

be transported on a consolidated manifest to comply with one or more of the required consolidated manifesting procedures and retain copies

of receipts for three years.

Violation Notes: Disposal records for 2016 and 2018 were unavailable at the time of

inspection on 9/6/2018. Obtain missing receipts from Technichem and

moving forward, retain all disposal records for 3 years.

Violation Division: Santa Clara County Environmental Health

Violation Program: HW
Violation Source: CERS

Site ID: 127852

Site Name: KIELY PARK CLEANERS

Violation Date: 09-06-2018

Citation: 40 CFR 1 262.34(d)(5)(iii) - U.S. Code of Federal Regulations, Title

40, Chapter 1, Section(s) 262.34(d)(5)(iii)

Violation Description: Failure to ensure that all employees are thoroughly familiar with

proper waste handling and emergency procedures, relevant to their responsibilities during normal facility operations and emergencies.

Violation Notes: Returned to compliance on 09/27/2018. Per Mr. Sherbaf, employees have

not received training on proper hazardous waste management.

Information on free County Hazardous Waste Management Training was

provided.

Violation Division: Santa Clara County Environmental Health

Violation Program: HW
Violation Source: CERS

Site ID: 127852

Site Name: KIELY PARK CLEANERS

Violation Date: 09-06-2018

Citation: HSC 6.95 25505.1 - California Health and Safety Code, Chapter 6.95,

Distance EDR ID Number Elevation Site EDR ID Number Database(s) EPA ID Number

KIELY PARK CLEANERS (Continued)

1000293485

Section(s) 25505.1

Violation Description: Failure to provide a copy of the business plan to the owner or the

owner's agent within five working days after receiving a request for a

copy from the owner or the owner's agent.

Violation Notes: Returned to compliance on 09/27/2018. Kiely Park Cleaners is a tenant

but has not provided written notification to the landlord of its

applicability and compliance with HMBP requirements. Template form

provided.

Violation Division: Santa Clara County Environmental Health

Violation Program: HMRRP Violation Source: CERS

Site ID: 127852

Site Name: KIELY PARK CLEANERS

Violation Date: 09-06-2018

Citation: 22 CCR 12 66262.12 - California Code of Regulations, Title 22, Chapter

12, Section(s) 66262.12

Violation Description: Failure to obtain an Identification Number prior to treating, storing,

disposing of, transporting or offering for transportation any

hazardous waste.

Violation Notes: Returned to compliance on 09/30/2018. Per the hazardous waste tracking

system, CAL000297957 is INACTIVE. DTSC form 1358 was provided.

Violation Division: Santa Clara County Environmental Health

Violation Program: HW
Violation Source: CERS

Site ID: 127852

Site Name: KIELY PARK CLEANERS

Violation Date: 05-15-2015

Citation: 22 CCR 12 66262.34(f) - California Code of Regulations, Title 22,

Chapter 12, Section(s) 66262.34(f)

Violation Description: Failure to properly label hazardous waste accumulation containers with

the following requirements: "Hazardous Waste", name and address of the generator, physical and chemical characteristics of the Hazardous

Waste, and starting accumulation date.

Violation Notes: Returned to compliance on 09/27/2018. 1 x 30 gallon dry cleaning waste

container did not have the physical state and hazardous property

marked.

Violation Division: Santa Clara County Environmental Health

Violation Program: HW
Violation Source: CERS

Site ID: 127852

Site Name: KIELY PARK CLEANERS

Violation Date: 05-15-2015

Citation: HSC 6.95 25508.2 - California Health and Safety Code, Chapter 6.95,

Section(s) 25508.2

Violation Description: Failure to annually review and electronically certify that the

business plan is complete, accurate, and up-to-date.

Violation Notes: Returned to compliance on 07/08/2017. The last certification date for

your HMBP was 3/1/2012. No certifications were certified and submitted for 2013, 2014, nor 2015. Please Review the "Getting Started of the California Environmental Reporting System (CERS)" document and follow instructions to electronically file your hazardous materials business plan (HMBP). Your CERS account number is 10352977. If you have questions or concerns pertaining to CERS and electronic filing, please contact our office by calling either Jean Nguyen at 408-918-1955 or

Distance

Elevation Site Database(s) EPA ID Number

KIELY PARK CLEANERS (Continued)

1000293485

EDR ID Number

Michelle Santos at 408-918-1981.

Violation Division: Santa Clara County Environmental Health

Violation Program: HMRRP Violation Source: CERS

Site ID: 127852

Site Name: KIELY PARK CLEANERS

Violation Date: 09-06-2018

Citation: 22 CCR 12 66262.11 - California Code of Regulations, Title 22, Chapter

12, Section(s) 66262.11

Violation Description: Failure to determine if wastes generated are hazardous waste by using

generator knowledge or applying testing method.

Violation Notes: Returned to compliance on 09/27/2018. Observed the following materials

being accumulated that are presumptively hazardous: - 1 x approx. 5 gal bucket of liquid collected from the vacuum pump in the rear outdoor storage area - solid debris above the metal filter in the

boiler room If determined to be hazardous, manage as hazardous waste

and retain receipts for 3 years.

Violation Division: Santa Clara County Environmental Health

Violation Program: HW
Violation Source: CERS

Evaluation:

Eval General Type: Compliance Evaluation Inspection

Eval Date: 05-15-2015 Violations Found: Yes

Eval Type: Routine done by local agency

Eval Notes: A physical walk-through and paperwork review was conducted on this

date. Facility has one reportable chemical: DF-2000, maximum = 180 gallons/average = 60 gallons. Property owner notification letter dated

2/7/2012 was observed on site.

Eval Division: Santa Clara County Environmental Health

Eval Program: HMRRP Eval Source: CERS

Eval General Type: Compliance Evaluation Inspection

Eval Date: 05-15-2015

Violations Found: Yes

Eval Type: Routine done by local agency

Eval Notes: A physical walk-through and paperwork review was conducted on this

date. Fire extinguisher was properly charged. Hazardous waste training documentation was observed. Dumpster was inspected and was proper.

Eval Division: Santa Clara County Environmental Health

Eval Program: HW
Eval Source: CERS

Eval General Type: Compliance Evaluation Inspection

Eval Date: 09-06-2018 Violations Found: Yes

Eval Type: Routine done by local agency

Eval Notes: On-site with Richard Owens of HMCD on 8/30/2018 to perform a routine

Hazardous Materials Business Plan (HMBP) inspection. Inspection commenced on 8/30/2018 and concluded on 9/6/2018 with review with owner, Michael Sadeghi, and delivery of report. Kiely Park Cleaners operates 1 dry cleaning machine that uses DF-2000 solvent. A walk-through of the facility on 8/30/2018 was conducted with manager Adel Sherbaf. The following hazardous material was observed at HMBP

Direction Distance

EDR ID Number Elevation Site **EPA ID Number** Database(s)

KIELY PARK CLEANERS (Continued)

Eval Division:

1000293485

State- reporting threshold: 3 x 63 gal belly tanks of DF-2000 dry cleaning solvent Facility is correctly permitted as BP01 for handling

between 1-3 reportable hazardous materials. Santa Clara County Environmental Health

Eval Program: HMRRP Eval Source: CERS

Eval General Type: Compliance Evaluation Inspection

09-06-2018 Eval Date: Violations Found: Yes

Eval Type: Routine done by local agency

On-site with Richard Owens of HMCD on 8/30/2018 to perform a routine **Eval Notes:**

Hazardous Waste Generator inspection. Inspection commenced on 8/30/2018 and concluded on 9/6/2018 with review of disposal records with owner, Michael Sadeghi and delivery of report. Kiely Park

Cleaners operates 1 dry cleaning machine that uses DF-2000 solvent. A walk-through of the facility on 8/30/2018 was conducted with manager Adel Sherbaf. The following was observed: - Fire extinguisher is annually maintained. Ensure receipt of purchase is retained. - Spill control is available via rags that are laundered on-site. - Inspection of the waste drum at the rear of the building is conducted weekly. The

following violations were corrected at the time of inspection on

9/6/2018: >EMERGENCY INFORMATION POSTED: SQG [3010022]- Information

was updated to reflect current personnel. Notes: - Contact email:

michaelsadeghi@sbcglobal.net

Eval Division: Santa Clara County Environmental Health

Eval Program: HW **Eval Source: CERS**

Enforcement Action:

Site ID: 127852

Site Name: KIELY PARK CLEANERS

Site Address: 445 S KIELY BL Site City: SAN JOSE Site Zip: 95117 Enf Action Date: 05-15-2015

Enf Action Type: Notice of Violation (Unified Program)

Enf Action Description: Notice of Violation Issued by the Inspector at the Time of Inspection

Enf Action Notes: Not reported

Enf Action Division: Santa Clara County Environmental Health

Enf Action Program: **HMRRP** Enf Action Source: **CERS**

Site ID: 127852

Site Name: KIELY PARK CLEANERS

Site Address: 445 S KIELY BL Site City: SAN JOSE Site Zip: 95117 Enf Action Date: 05-15-2015

Enf Action Type: Notice of Violation (Unified Program)

Enf Action Description: Notice of Violation Issued by the Inspector at the Time of Inspection

Enf Action Notes: Not reported

Santa Clara County Environmental Health Enf Action Division:

Enf Action Program: HW Enf Action Source: **CERS**

Direction Distance

EDR ID Number Elevation Site Database(s) **EPA ID Number**

KIELY PARK CLEANERS (Continued)

1000293485

Coordinates:

Site ID: 127852

KIELY PARK CLEANERS Facility Name:

Env Int Type Code: **HWG** Program ID: 10352977 Coord Name: Not reported

Ref Point Type Desc: Center of a facility or station.

37.319850 Latitude: Longitude: -121.971600

Affiliation:

Parent Corporation Affiliation Type Desc: Entity Name: KIELY PARK CLEANERS

Entity Title: Not reported Affiliation Address: Not reported Affiliation City: Not reported Affiliation State: Not reported Affiliation Country: Not reported Affiliation Zip: Not reported Affiliation Phone: Not reported

Affiliation Type Desc: Regional Board Caseworker

Entity Name: MICHAEL ROCHETTE - SAN FRANCISCO BAY RWQCB (REGION 2)

Entity Title: Not reported

1515 CLAY STREET, SUITE 1400 Affiliation Address:

Affiliation City: OAKLAND

Affiliation State: CA Affiliation Country:

Not reported Affiliation Zip: Not reported Affiliation Phone: Not reported

Affiliation Type Desc: Property Owner **Entity Name:** Niles Company Entity Title: Not reported Affiliation Address: Not reported Affiliation City: Not reported Affiliation State: Not reported **United States** Affiliation Country: Affiliation Zip: Not reported (707) 938-5616 Affiliation Phone:

Affiliation Type Desc: **Document Preparer** Entity Name: MICHAEL SADEGHI

Entity Title: Not reported Affiliation Address: Not reported Affiliation City: Not reported Affiliation State: Not reported Affiliation Country: Not reported Affiliation Zip: Not reported Affiliation Phone: Not reported

Affiliation Type Desc: Facility Mailing Address Entity Name: Mailing Address Entity Title: Not reported Affiliation Address: 445 S KEILY BLVD

Affiliation City: SAN JOSE

Distance Elevation Site

ation Site Database(s) EPA ID Number

KIELY PARK CLEANERS (Continued)

1000293485

EDR ID Number

Affiliation State: CA

Affiliation Country: Not reported
Affiliation Zip: 95117
Affiliation Phone: Not reported

Affiliation Type Desc: Identification Signer Entity Name: Michale Sadeghi

Entity Title: Owner

Affiliation Address: Not reported

Affiliation City: Not reported

Affiliation State: Not reported

Affiliation Country: Not reported

Affiliation Zip: Not reported

Affiliation Phone: Not reported

Affiliation Type Desc: CUPA District

Entity Name: Santa Clara County Environmental Health

Entity Title: Not reported

Affiliation Address: 1555 Berger Drive, Suite 300

Affiliation City: San Jose
Affiliation State: CA

Affiliation Country: Not reported
Affiliation Zip: 95112-2716
Affiliation Phone: (408) 918-3400

Affiliation Type Desc:
Entity Name:
Entity Title:
Affiliation Address:
Affiliation City:
Environmental Contact
Michael Sadeghi
Not reported
445 S KIELY BL
SAN JOSE

Affiliation State: CA

Affiliation Country: Not reported
Affiliation Zip: 95117
Affiliation Phone: Not reported

Affiliation Type Desc: Legal Owner
Entity Name: SADEGHI, MICHAEL

Entity Title: Not reported
Affiliation Address: 445 S KEILY BLVD

Affiliation City: SAN JOSE

Affiliation State: CA

Affiliation Country: United States
Affiliation Zip: 95117

Affiliation Phone: (408) 984-6968

Affiliation Type Desc: Operator

Entity Name: KIELY PARK CLEANERS

Entity Title: Not reported
Affiliation Address: Not reported
Affiliation City: Not reported
Affiliation State: Not reported
Affiliation Country: Not reported
Affiliation Zip: Not reported
Affiliation Phone: (408) 984-6868

Name: KIELY PARK CLEANERS

Direction Distance

Elevation Site Database(s) EPA ID Number

KIELY PARK CLEANERS (Continued)

1000293485

EDR ID Number

Address: 445 S KIELY BL City,State,Zip: SAN JOSE, CA 95117

 Site ID:
 127852

 CERS ID:
 10352977

CERS Description: Chemical Storage Facilities

Violations:

Site ID: 127852

Site Name: KIELY PARK CLEANERS

Violation Date: 09-06-2018

Citation: HSC 6.95 25508.2 - California Health and Safety Code, Chapter 6.95,

Section(s) 25508.2

Violation Description: Failure to annually review and electronically certify that the

business plan is complete and accurate on or before the annual due

date.

Violation Notes: Returned to compliance on 10/05/2018. The Hazardous Materials Business

Plan (HMBP) was last submitted on 7/18/2017 via Santa Clara County FrontCounter. Within 30 days, electronically re-certify the HMBP and include the following updates: - Per Mr. Sherbaf, Michelle Garcia is no longer with the company. Update the Secondary Emergency Contact and Environmental Contact on the Owner Operator ID page with new contact

Environmental Contact on the Owner Operator ID page with new contact information. - Include the waste drum of DF-2000 on your site map. For

assistance with this, please contact Lead Hazardous Materials Technician, Yoni Fajardo, at yoni.fajardo@cep.sccgov.org or

408-918-1966.

Violation Division: Santa Clara County Environmental Health

Violation Program: HMRRP Violation Source: CERS

Site ID: 127852

Site Name: KIELY PARK CLEANERS

Violation Date: 05-15-2015

Citation: 22 CCR 12 66262.12 - California Code of Regulations, Title 22, Chapter

12, Section(s) 66262.12

Violation Description: Failure to obtain and/or maintain an Active EPA ID.

Violation Notes: Returned to compliance on 09/30/2018. Your EPA ID # CAL000297957 is

"inactive" according to a review on the California Department of Toxic Substances Control Hazardous Waste Tracking System. Complete the form 1358 provided to you and submit it to DTSC to re-activate your expired

number.

Violation Division: Santa Clara County Environmental Health

Violation Program: HW
Violation Source: CERS

Site ID: 127852

Site Name: KIELY PARK CLEANERS

Violation Date: 05-15-2015

Citation: 40 CFR 1 262.34(d)(5)(ii) - U.S. Code of Federal Regulations, Title

40, Chapter 1, Section(s) 262.34(d)(5)(ii)

Violation Description: Failure to post, next to the telephone, Emergency Information (SQG)

containing the location of emergency equipment, contact names and

numbers.

Violation Notes: Returned to compliance on 09/06/2018. Operator stated that emergency

procedures were not posted.

Violation Division: Santa Clara County Environmental Health

Violation Program: HW
Violation Source: CERS

Distance

Elevation Site Database(s) EPA ID Number

KIELY PARK CLEANERS (Continued)

1000293485

EDR ID Number

Site ID: 127852

Site Name: KIELY PARK CLEANERS

Violation Date: 09-06-2018

Citation: HSC 6.95 25505(a)(4) - California Health and Safety Code, Chapter

6.95, Section(s) 25505(a)(4)

Violation Description: Failure to provide initial and annual training to all employees in

safety procedures in the event of a release or threatened release of a hazardous material or failure to document and maintain training

records for a minimum of three years.

Violation Notes: Returned to compliance on 09/18/2018. HMBP Emergency Response Training

is currently not being logged. Template form provided.

Violation Division: Santa Clara County Environmental Health

Violation Program: HMRRP Violation Source: CERS

Site ID: 127852

Site Name: KIELY PARK CLEANERS

Violation Date: 09-06-2018

Citation: HSC 6.5 Multiple - California Health and Safety Code, Chapter 6.5,

Section(s) Multiple

Violation Description: Hazardous Waste Generator Program - Administration/Documentation -

General

Violation Notes: Returned to compliance on 09/27/2018. Facility did not submit

corrections to violations noted on the last inspection on 5/15/2015. A

copy of the report was provided.

Violation Division: Santa Clara County Environmental Health

Violation Program: HW
Violation Source: CERS

Site ID: 127852

Site Name: KIELY PARK CLEANERS

Violation Date: 05-15-2015

Citation: HSC 6.95 Multiple - California Health and Safety Code, Chapter 6.95,

Section(s) Multiple

Violation Description: Business Plan Program - Training - General

Violation Notes: Returned to compliance on 09/18/2018. Operator stated that annual

emergency response training had not been performed. Provide annual HMBP emergency response training, document the training, and keep the

training records for at least three years. (HSC section 25505

(a)(3)-(4), 19 CCR section 2732) Use the training record provided to

document your required training.

Violation Division: Santa Clara County Environmental Health

Violation Program: HMRRP Violation Source: CERS

Site ID: 127852

Site Name: KIELY PARK CLEANERS

Violation Date: 09-06-2018

Citation: 22 CCR 12 66262.34(f) - California Code of Regulations, Title 22,

Chapter 12, Section(s) 66262.34(f)

Violation Description: Failure to properly label hazardous waste accumulation containers and

portable tanks with the following requirements: "Hazardous Waste", name and address of the generator, physical and chemical characteristics of the Hazardous Waste, and starting accumulation

date.

Violation Notes: Returned to compliance on 09/27/2018. The following hazardous waste

containers were observed to have incomplete or illegible labels: -

Direction Distance

Elevation Site Database(s) EPA ID Number

KIELY PARK CLEANERS (Continued)

1000293485

EDR ID Number

container underneath spotting table (illegible label) - 1 x 30 gal waste DF-2000 drum outside (missing physical state and hazardous

properties)

Violation Division: Santa Clara County Environmental Health

Violation Program: HW
Violation Source: CERS

Site ID: 127852

Site Name: KIELY PARK CLEANERS

Violation Date: 09-06-2018

Citation: HSC 6.5 25160.2 - California Health and Safety Code, Chapter 6.5,

Section(s) 25160.2

Violation Description: Failure of a generator of hazardous waste that meets the conditions to

be transported on a consolidated manifest to comply with one or more of the required consolidated manifesting procedures and retain copies

of receipts for three years.

Violation Notes: Disposal records for 2016 and 2018 were unavailable at the time of

inspection on 9/6/2018. Obtain missing receipts from Technichem and

moving forward, retain all disposal records for 3 years.

Violation Division: Santa Clara County Environmental Health

Violation Program: HW
Violation Source: CERS

Site ID: 127852

Site Name: KIELY PARK CLEANERS

Violation Date: 09-06-2018

Citation: 40 CFR 1 262.34(d)(5)(iii) - U.S. Code of Federal Regulations, Title

40, Chapter 1, Section(s) 262.34(d)(5)(iii)

Violation Description: Failure to ensure that all employees are thoroughly familiar with

proper waste handling and emergency procedures, relevant to their responsibilities during normal facility operations and emergencies.

Violation Notes: Returned to compliance on 09/27/2018. Per Mr. Sherbaf, employees have

not received training on proper hazardous waste management.

Information on free County Hazardous Waste Management Training was

provided.

Violation Division: Santa Clara County Environmental Health

Violation Program: HW
Violation Source: CERS

Site ID: 127852

Site Name: KIELY PARK CLEANERS

Violation Date: 09-06-2018

Citation: HSC 6.95 25505.1 - California Health and Safety Code, Chapter 6.95,

Section(s) 25505.1

Violation Description: Failure to provide a copy of the business plan to the owner or the

owner's agent within five working days after receiving a request for a

copy from the owner or the owner's agent.

Violation Notes: Returned to compliance on 09/27/2018. Kiely Park Cleaners is a tenant

but has not provided written notification to the landlord of its

applicability and compliance with HMBP requirements. Template form

provided.

Violation Division: Santa Clara County Environmental Health

Violation Program: HMRRP
Violation Source: CERS

Site ID: 127852

Site Name: KIELY PARK CLEANERS

Distance EDR ID Number Elevation Site EDR ID Number Database(s) EPA ID Number

KIELY PARK CLEANERS (Continued)

1000293485

Violation Date: 09-06-2018

Citation: 22 CCR 12 66262.12 - California Code of Regulations, Title 22, Chapter

12, Section(s) 66262.12

Violation Description: Failure to obtain an Identification Number prior to treating, storing,

disposing of, transporting or offering for transportation any

hazardous waste.

Violation Notes: Returned to compliance on 09/30/2018. Per the hazardous waste tracking

system, CAL000297957 is INACTIVE. DTSC form 1358 was provided.

Violation Division: Santa Clara County Environmental Health

Violation Program: HW
Violation Source: CERS

Site ID: 127852

Site Name: KIELY PARK CLEANERS

Violation Date: 05-15-2015

Citation: 22 CCR 12 66262.34(f) - California Code of Regulations, Title 22,

Chapter 12, Section(s) 66262.34(f)

Violation Description: Failure to properly label hazardous waste accumulation containers with

the following requirements: "Hazardous Waste", name and address of the

generator, physical and chemical characteristics of the Hazardous

Waste, and starting accumulation date.

Violation Notes: Returned to compliance on 09/27/2018. 1 x 30 gallon dry cleaning waste

container did not have the physical state and hazardous property

marked.

Violation Division: Santa Clara County Environmental Health

Violation Program: HW
Violation Source: CERS

Site ID: 127852

Site Name: KIELY PARK CLEANERS

Violation Date: 05-15-2015

Citation: HSC 6.95 25508.2 - California Health and Safety Code, Chapter 6.95,

Section(s) 25508.2

Violation Description: Failure to annually review and electronically certify that the

business plan is complete, accurate, and up-to-date.

Violation Notes: Returned to compliance on 07/08/2017. The last certification date for

your HMBP was 3/1/2012. No certifications were certified and submitted for 2013, 2014, nor 2015. Please Review the "Getting Started of the California Environmental Reporting System (CERS)" document and follow instructions to electronically file your hazardous materials business plan (HMBP). Your CERS account number is 10352977. If you have questions or concerns pertaining to CERS and electronic filing, please contact our office by calling either Jean Nguyen at 408-918-1955 or

Michelle Santos at 408-918-1981.

Violation Division: Santa Clara County Environmental Health

Violation Program: HMRRP
Violation Source: CERS

Site ID: 127852

Site Name: KIELY PARK CLEANERS

Violation Date: 09-06-2018

Citation: 22 CCR 12 66262.11 - California Code of Regulations, Title 22, Chapter

12, Section(s) 66262.11

Violation Description: Failure to determine if wastes generated are hazardous waste by using

generator knowledge or applying testing method.

Violation Notes: Returned to compliance on 09/27/2018. Observed the following materials

being accumulated that are presumptively hazardous: - 1 x approx. 5

Distance EDR ID Number
Elevation Site EPA ID Number

KIELY PARK CLEANERS (Continued)

1000293485

gal bucket of liquid collected from the vacuum pump in the rear outdoor storage area - solid debris above the metal filter in the

boiler room If determined to be hazardous, manage as hazardous waste

and retain receipts for 3 years.

Violation Division: Santa Clara County Environmental Health

Violation Program: HW
Violation Source: CERS

Evaluation:

Eval General Type: Compliance Evaluation Inspection

Eval Date: 05-15-2015

Violations Found: Yes

Eval Type: Routine done by local agency

Eval Notes: A physical walk-through and paperwork review was conducted on this

date. Facility has one reportable chemical: DF-2000, maximum = 180 gallons/average = 60 gallons. Property owner notification letter dated

2/7/2012 was observed on site.

Eval Division: Santa Clara County Environmental Health

Eval Program: HMRRP Eval Source: CERS

Eval General Type: Compliance Evaluation Inspection

Eval Date: 05-15-2015

Violations Found: Yes

Eval Type: Routine done by local agency

Eval Notes: A physical walk-through and paperwork review was conducted on this

date. Fire extinguisher was properly charged. Hazardous waste training documentation was observed. Dumpster was inspected and was proper.

Eval Division: Santa Clara County Environmental Health

Eval Program: HW
Eval Source: CERS

Eval General Type: Compliance Evaluation Inspection

Eval Date: 09-06-2018

Violations Found: Yes

Eval Type: Routine done by local agency

Eval Notes: On-site with Richard Owens of HMCD on 8/30/2018 to perform a routine

Hazardous Materials Business Plan (HMBP) inspection. Inspection commenced on 8/30/2018 and concluded on 9/6/2018 with review with owner, Michael Sadeghi, and delivery of report. Kiely Park Cleaners operates 1 dry cleaning machine that uses DF-2000 solvent. A walk-through of the facility on 8/30/2018 was conducted with manager Adel Sherbaf. The following hazardous material was observed at HMBP State- reporting threshold: 3 x 63 gal belly tanks of DF-2000 dry cleaning solvent Facility is correctly permitted as BP01 for handling

between 1-3 reportable hazardous materials.

Eval Division: Santa Clara County Environmental Health

Eval Program: HMRRP Eval Source: CERS

Eval General Type: Compliance Evaluation Inspection

Eval Date: 09-06-2018 Violations Found: Yes

Eval Type: Routine done by local agency

Eval Notes: On-site with Richard Owens of HMCD on 8/30/2018 to perform a routine

Hazardous Waste Generator inspection. Inspection commenced on 8/30/2018 and concluded on 9/6/2018 with review of disposal records

Direction Distance

Elevation Site Database(s) EPA ID Number

KIELY PARK CLEANERS (Continued)

1000293485

EDR ID Number

with owner, Michael Sadeghi and delivery of report. Kiely Park Cleaners operates 1 dry cleaning machine that uses DF-2000 solvent. A walk-through of the facility on 8/30/2018 was conducted with manager Adel Sherbaf. The following was observed: - Fire extinguisher is annually maintained. Ensure receipt of purchase is retained. - Spill control is available via rags that are laundered on-site. - Inspection of the waste drum at the rear of the building is conducted weekly. The following violations were corrected at the time of inspection on

9/6/2018: >EMERGENCY INFORMATION POSTED: SQG [3010022]- Information

was updated to reflect current personnel. Notes: - Contact email:

michaelsadeghi@sbcglobal.net

Eval Division: Santa Clara County Environmental Health

Eval Program: HW
Eval Source: CERS

Enforcement Action:

Site ID: 127852

Site Name: KIELY PARK CLEANERS

 Site Address:
 445 S KIELY BL

 Site City:
 SAN JOSE

 Site Zip:
 95117

 Enf Action Date:
 05-15-2015

Enf Action Type: Notice of Violation (Unified Program)

Enf Action Description: Notice of Violation Issued by the Inspector at the Time of Inspection

Enf Action Notes: Not reported

Enf Action Division: Santa Clara County Environmental Health

Enf Action Program: HMRRP Enf Action Source: CERS

Site ID: 127852

Site Name: KIELY PARK CLEANERS

 Site Address:
 445 S KIELY BL

 Site City:
 SAN JOSE

 Site Zip:
 95117

 Enf Action Date:
 05-15-2015

Enf Action Type: Notice of Violation (Unified Program)

Enf Action Description: Notice of Violation Issued by the Inspector at the Time of Inspection

Enf Action Notes: Not reported

Enf Action Division: Santa Clara County Environmental Health

Enf Action Program: HW
Enf Action Source: CERS

Coordinates:

Site ID: 127852

Facility Name: KIELY PARK CLEANERS

Env Int Type Code: HWG
Program ID: 10352977
Coord Name: Not reported

Ref Point Type Desc: Center of a facility or station.

Latitude: 37.319850 Longitude: -121.971600

Affiliation:

Affiliation Type Desc: Parent Corporation
Entity Name: KIELY PARK CLEANERS

Entity Title: Not reported

Direction Distance

EDR ID Number Elevation Site Database(s) **EPA ID Number**

KIELY PARK CLEANERS (Continued)

1000293485

Affiliation Address: Not reported Not reported Affiliation City: Affiliation State: Not reported Affiliation Country: Not reported Affiliation Zip: Not reported Affiliation Phone: Not reported

Affiliation Type Desc: Regional Board Caseworker

Entity Name: MICHAEL ROCHETTE - SAN FRANCISCO BAY RWQCB (REGION 2)

Entity Title: Not reported

Affiliation Address: 1515 CLAY STREET, SUITE 1400

Affiliation City: OAKLAND Affiliation State: CA

Affiliation Country: Not reported Affiliation Zip: Not reported Affiliation Phone: Not reported

Property Owner Affiliation Type Desc: Entity Name: Niles Company Entity Title: Not reported Affiliation Address: Not reported Affiliation City: Not reported Affiliation State: Not reported **United States** Affiliation Country: Not reported Affiliation Zip: Affiliation Phone: (707) 938-5616

Affiliation Type Desc: **Document Preparer** MICHAEL SADEGHI **Entity Name:**

Entity Title: Not reported Affiliation Address: Not reported Affiliation City: Not reported Affiliation State: Not reported Affiliation Country: Not reported Not reported Affiliation Zip: Affiliation Phone: Not reported

Affiliation Type Desc: Facility Mailing Address

Mailing Address **Entity Name:** Entity Title: Not reported Affiliation Address: 445 S KEILY BLVD

Affiliation City: SAN JOSE

Affiliation State: CA

Affiliation Country: Not reported Affiliation Zip: 95117 Affiliation Phone: Not reported

Affiliation Type Desc: Identification Signer Entity Name: Michale Sadeghi

Entity Title: Owner

Affiliation Address: Not reported Affiliation City: Not reported Affiliation State: Not reported Affiliation Country: Not reported Affiliation Zip: Not reported Affiliation Phone: Not reported

Direction Distance

EDR ID Number Elevation Site Database(s) **EPA ID Number**

KIELY PARK CLEANERS (Continued)

1000293485

Affiliation Type Desc: **CUPA District**

Santa Clara County Environmental Health **Entity Name:**

Entity Title: Not reported

Affiliation Address: 1555 Berger Drive, Suite 300

Affiliation City: San Jose Affiliation State: CA

Affiliation Country: Not reported 95112-2716 Affiliation Zip: Affiliation Phone: (408) 918-3400

Affiliation Type Desc: **Environmental Contact** Entity Name: Michael Sadeghi Entity Title: Not reported Affiliation Address: 445 S KIELY BL Affiliation City: SAN JOSE

Affiliation State: CA

Affiliation Country: Not reported Affiliation Zip: 95117 Affiliation Phone: Not reported

Affiliation Type Desc: Legal Owner

Entity Name: SADEGHI, MICHAEL **Entity Title:** Not reported

445 S KEILY BLVD Affiliation Address:

Affiliation City: SAN JOSE

Affiliation State: CA

Affiliation Country: **United States** Affiliation Zip: 95117

(408) 984-6968 Affiliation Phone:

Affiliation Type Desc: Operator

Entity Name: KIELY PARK CLEANERS

Entity Title: Not reported Affiliation Address: Not reported Not reported Affiliation City: Affiliation State: Not reported Affiliation Country: Not reported Affiliation Zip: Not reported (408) 984-6868 Affiliation Phone:

CPS-SLIC S106235127 **SOUTH KIELY**

SSW 445 S KIELY BLVD < 1/8 SAN JOSE, CA

0.117 mi.

J72

617 ft. Site 3 of 5 in cluster J

Relative: SLIC REG 2: Higher Region:

Facility ID: SL1823R1138 Actual: 141 ft.

Facility Status: Not reported Date Closed: Not reported Local Case #: Not reported How Discovered: Not reported Leak Cause: Not reported Leak Source: Not reported Date Confirmed: Not reported

Date Prelim Site Assmnt Workplan Submitted: Not reported

N/A

Direction Distance

EDR ID Number Elevation Site **EPA ID Number** Database(s)

SOUTH KIELY (Continued) S106235127

Date Preliminary Site Assessment Began: Not reported Date Pollution Characterization Began: Not reported Date Remediation Plan Submitted: Not reported Date Remedial Action Underway: Not reported Date Post Remedial Action Monitoring Began: Not reported

J73 **S & N COMPANY** RCRA-SQG 1004676803 SSW 445 S KIELY BLVD NO 2 **FINDS** CAR000089649

SAN JOSE, CA 95117 **ECHO** < 1/8 **HAZNET** 0.117 mi.

617 ft. Site 4 of 5 in cluster J

Relative: RCRA-SQG:

Higher Date form received by agency: 2001-01-05 00:00:00.0 S & N COMPANY Facility name: Actual: Facility address: 445 S KIELY BLVD NO 2 141 ft.

SAN JOSE, CA 95117-1214

EPA ID: CAR000089649 Mailing address: P O BOX 298

SONOMA, CA 95476

DENNIS LADUZINKSY Contact:

Contact address: 11875 DUBLIN BLVD SUITE A 200

DUBLIN, CA 94568

Contact country: US

Contact telephone: 925-551-7272 Contact email: Not reported

EPA Region:

Classification: Small Small Quantity Generator

Description: Handler: generates more than 100 and less than 1000 kg of hazardous

waste during any calendar month and accumulates less than 6000 kg of hazardous waste at any time; or generates 100 kg or less of hazardous waste during any calendar month, and accumulates more than 1000 kg of

hazardous waste at any time

Owner/Operator Summary:

Owner/operator name: S & N COMPANY Owner/operator address: P O BOX 298

SONOMA, CA 95476

Owner/operator country: Not reported 707-938-5616 Owner/operator telephone: Owner/operator email: Not reported Not reported Owner/operator fax: Owner/operator extension: Not reported Legal status: Private Owner/Operator Type: Owner Owner/Op start date: Not reported Owner/Op end date: Not reported

Handler Activities Summary:

U.S. importer of hazardous waste: No Mixed waste (haz. and radioactive): No Recycler of hazardous waste: Nο Transporter of hazardous waste: No Treater, storer or disposer of HW: No Underground injection activity: No On-site burner exemption: No Furnace exemption: No

Distance

Elevation Site Database(s) EPA ID Number

S & N COMPANY (Continued)

1004676803

EDR ID Number

Used oil fuel burner:

Used oil processor:

User oil refiner:

Used oil fuel marketer to burner:

Used oil Specification marketer:

Used oil transfer facility:

No

Used oil transporter:

No

Hazardous Waste Summary:

Waste code: D039

Waste name: TETRACHLOROETHYLENE

Violation Status: No violations found

FINDS:

Registry ID: 110012266617

Environmental Interest/Information System

RCRAInfo is a national information system that supports the Resource Conservation and Recovery Act (RCRA) program through the tracking of events and activities related to facilities that generate, transport, and treat, store, or dispose of hazardous waste. RCRAInfo allows RCRA program staff to track the notification, permit, compliance, and

corrective action activities required under RCRA.

<u>Click this hyperlink</u> while viewing on your computer to access additional FINDS: detail in the EDR Site Report.

ECHO:

Envid: 1004676803 Registry ID: 110012266617

DFR URL: http://echo.epa.gov/detailed-facility-report?fid=110012266617

HAZNET:

Name: KIELY PARK CLEANERS GROUNDWATER MONITORING PROGRAM

Address: 445 KIELY BLVD STE 2 City,State,Zip: SAN JOSE, CA 951171214

Year: 2011

GEPAID: CAR000089649
Contact: KIRSTEN DUEY
Telephone: 9259516376
Mailing Name: Not reported
Mailing Address: PO BOX 298

Mailing City, St, Zip: SONOMA, CA 954760298

Gen County: Santa Clara
TSD EPA ID: NVT330010000

TSD County: 99 Tons: 1.75

CA Waste Code: 352-Other organic solids

Method: H132-Landfill Or Surface Impoundment That Will Be Closed As Landfill(

To Include On-Site Treatment And/Or Stabilization)

Facility County: Santa Clara

Direction Distance

EDR ID Number Elevation Site **EPA ID Number** Database(s)

S & N COMPANY (Continued)

1004676803

KIELY PARK CLEANERS GROUNDWATER MONITORING PROGRAM Name:

Address: 445 KIELY BLVD STE 2 SAN JOSE, CA 951171214 City,State,Zip:

Year: 2011

GEPAID: CAR000089649 Contact: KIRSTEN DUEY Telephone: 9259516376 Mailing Name: Not reported Mailing Address: PO BOX 298

Mailing City, St, Zip: SONOMA, CA 954760298

Gen County: Santa Clara AZR000030452 TSD EPA ID:

TSD County: 99 0.11 Tons:

CA Waste Code: 343-Unspecified organic liquid mixture

Method: H135-Discharge To Sewer/Potw Or Npdes(With Prior Storage--With Or

Without Treatment)

Facility County: Santa Clara

KIELY PARK CLEANERS GROUNDWATER MONITORING PROGRAM Name:

Address: 445 KIELY BLVD STE 2 City,State,Zip: SAN JOSE, CA 951171214

2007 Year:

GEPAID: CAR000089649 Contact: KIRSTEN DUEY Telephone: 9259516376 Mailing Name: Not reported Mailing Address: PO BOX 298

Mailing City, St, Zip: SONOMA, CA 954760298

Gen County: Santa Clara TSD EPA ID: CAD009452657 TSD County: San Mateo 0.374 Tons:

CA Waste Code: 343-Unspecified organic liquid mixture

H141-Storage, Bulking, And/Or Transfer Off Site--No Treatment/Reovery Method:

(H010-H129) Or (H131-H135)

Santa Clara Facility County:

KIELY PARK CLEANERS GROUNDWATER MONITORING PROGRAM Name:

Address: 445 KIELY BLVD STE 2 City,State,Zip: SAN JOSE, CA 951171214

Year: 2007

GEPAID: CAR000089649 Contact: KIRSTEN DUEY Telephone: 9259516376 Mailing Name: Not reported Mailing Address: PO BOX 298

Mailing City, St, Zip: SONOMA, CA 954760298

Gen County: Santa Clara TSD EPA ID: CAD009452657 TSD County: San Mateo Tons:

CA Waste Code: 352-Other organic solids

H141-Storage, Bulking, And/Or Transfer Off Site--No Treatment/Reovery Method:

(H010-H129) Or (H131-H135)

Facility County: Santa Clara

Direction Distance

EDR ID Number Elevation Site Database(s) **EPA ID Number**

S & N COMPANY (Continued)

1004676803

KIELY PARK CLEANERS GROUNDWATER MONITORING PROGRAM Name:

445 KIELY BLVD STE 2 Address: City,State,Zip: SAN JOSE, CA 951171214

Year: 2006

GEPAID: CAR000089649 Contact: KIRSTEN DUEY Telephone: 9259516376 Mailing Name: Not reported Mailing Address: PO BOX 298

Mailing City, St, Zip: SONOMA, CA 954760298

Gen County: Santa Clara TSD EPA ID: CAD009452657 TSD County: San Mateo Tons: Not reported

CA Waste Code:

Method: H141-Storage, Bulking, And/Or Transfer Off Site--No Treatment/Reovery

(H010-H129) Or (H131-H135)

Santa Clara Facility County:

> Click this hyperlink while viewing on your computer to access 8 additional CA_HAZNET: record(s) in the EDR Site Report.

J74 7-ELEVEN INC STORE #14246 **CUPA Listings** S121785181 SSW 497 KIELY BL **CERS** N/A

1/8-1/4 SAN JOSE, CA 95117

0.126 mi.

664 ft. Site 5 of 5 in cluster J

Relative: CUPA SANTA CLARA:

Higher 7-ELEVEN INC STORE #14246 Name:

Address: 497 KIELY BL Actual: City, State, Zip: SAN JOSE, CA 95117 142 ft.

Region: SANTA CLARA PE#: Not reported

Program Description:

HMBP FACILITY, 1-3 CHEMICALS Latitude: 37.319742

-121.9707949 Longitude: Record ID: PR0430904 Facility ID: FA0287283

CERS:

7-ELEVEN INC. STORE #14246 Name:

Address: 497 KIELY BLVD SAN JOSE, CA 95117 City,State,Zip:

Site ID: 435923 CERS ID: 10466899

CERS Description: Chemical Storage Facilities

Coordinates:

Site ID: 435923

7-ELEVEN INC. STORE #14246 Facility Name:

HMBP Env Int Type Code: Program ID: 10466899 Coord Name: Not reported

Ref Point Type Desc: Center of a facility or station.

Latitude: 37.319860 -121.970790 Longitude:

Direction Distance

Elevation Site Database(s) EPA ID Number

7-ELEVEN INC STORE #14246 (Continued)

S121785181

EDR ID Number

Affiliation:

Affiliation Type Desc: Environmental Contact Entity Name: BRENT SMERCZYNSKI

Entity Title: Not reported

Affiliation Address: 3200 HACKBERRY ROAD

Affiliation City: IRVING
Affiliation State: TX

Affiliation Country: Not reported Affiliation Zip: 75063
Affiliation Phone: Not reported

Affiliation Type Desc: Document Preparer

Entity Name: Stantec Consulting Services Inc.

Entity Title: Not reported
Affiliation Address: Not reported
Affiliation City: Not reported
Affiliation State: Not reported
Affiliation Country: Not reported
Affiliation Zip: Not reported
Affiliation Phone: Not reported

Affiliation Type Desc: Identification Signer
Entity Name: BRENT SMERCZYNSKI

Entity Title: CORPORATE ASSET PROTECTION MANAGER

Affiliation Address:
Affiliation City:
Affiliation State:
Affiliation Country:
Affiliation Country:
Affiliation Zip:
Affiliation Phone:
Not reported
Not reported
Not reported

Affiliation Type Desc: Property Owner
Entity Name: 7-ELEVEN INC.
Entity Title: Not reported

Affiliation Address: LISCENSE RENEWAL DEPT.: 3200 HACKBERRY ROAD

Affiliation City: IRVING
Affiliation State: TX
Affiliation Country: United States
Affiliation Zip: 75063

Affiliation Phone: (972) 828-6586

Affiliation Type Desc: CUPA District

Entity Name: Santa Clara County Environmental Health

Entity Title: Not reported

Affiliation Address: 1555 Berger Drive, Suite 300

Affiliation City:

Affiliation State:

Affiliation Country:

Affiliation Zip:

Affiliation Phone:

San Jose
CA
Not reported
95112-2716
(408) 918-3400

Affiliation Type Desc: Operator

Entity Name: ENKAY ENTERPRISES INC.

Entity Title: Not reported
Affiliation Address: Not reported
Affiliation City: Not reported
Affiliation State: Not reported

Direction Distance

EDR ID Number Elevation Site Database(s) **EPA ID Number**

7-ELEVEN INC STORE #14246 (Continued)

S121785181

Affiliation Country: Not reported Not reported Affiliation Zip: Affiliation Phone: (408) 985-9294

Affiliation Type Desc: Parent Corporation

7-ELEVEN CONVENIENCE STORES **Entity Name:**

Not reported **Entity Title:** Affiliation Address: Not reported Affiliation City: Not reported Affiliation State: Not reported Affiliation Country: Not reported Affiliation Zip: Not reported Affiliation Phone: Not reported

Affiliation Type Desc: Facility Mailing Address **Entity Name:** Mailing Address Entity Title: Not reported Affiliation Address: 497 Kiely Blvd Affiliation City: San Jose Affiliation State: CA

Affiliation Country: Not reported Affiliation Zip: 95117 Affiliation Phone: Not reported

Affiliation Type Desc: Legal Owner

Entity Name: ENKAY ENTERPRISES INC.

Entity Title: Not reported Affiliation Address: 497 Kiely Blvd Affiliation City: San Jose Affiliation State: CA

Affiliation Country: **United States** Affiliation Zip: 95117

Affiliation Phone: (408) 985-9294

K75 **WALMART NEIGHBORHOOD MARKET NO 2486**

RCRA-SQG 1016674945 **4080 STEVENS CREEK BLVD FINDS** CAR000245795

SAN JOSE, CA 95129 1/8-1/4

0.136 mi.

West

Site 1 of 3 in cluster K 720 ft.

Relative: RCRA-SQG:

Date form received by agency: 2016-06-20 00:00:00.0 Higher

Facility name: WALMART NEIGHBORHOOD MARKET NO 2486 Actual:

4080 STEVENS CREEK BLVD Facility address: 141 ft. SAN JOSE, CA 95129

> EPA ID: CAR000245795 Mailing address: PO BOX 8041

> > BENTONVILLE, AR 72712-8041

ROSE ARNOLD Contact: Contact address: PO BOX 8041

BENTONVILLE, AR 72712-8041

Contact country: US

Contact telephone: 479-277-8972

Contact email: ROSE.ARNOLD@WALMART.COM

EPA Region: 09

Classification: Small Small Quantity Generator

Handler: generates more than 100 and less than 1000 kg of hazardous Description:

ECHO

Distance Elevation

Site Database(s) EPA ID Number

WALMART NEIGHBORHOOD MARKET NO 2486 (Continued)

1016674945

EDR ID Number

waste during any calendar month and accumulates less than 6000 kg of hazardous waste at any time; or generates 100 kg or less of hazardous waste during any calendar month, and accumulates more than 1000 kg of hazardous waste at any time

Owner/Operator Summary:

Owner/operator name: WAL MART STORES INC

Owner/operator address: PO BOX 8041

BENTONVILLE, AR 72712

Owner/operator country: US

Owner/operator telephone: 479-277-8972
Owner/operator email: Not reported
Owner/operator fax: Not reported
Owner/operator extension: Not reported
Legal status: Private
Owner/Operator Type: Owner

Owner/Op start date: 2014-07-16 00:00:00.0

Owner/Op end date: Not reported

Owner/operator name: WAL MART STORES INC

Owner/operator address: Not reported

Not reported

Owner/operator country: US

Owner/operator telephone: Not reported Owner/operator email: Not reported Owner/operator fax: Not reported Owner/operator extension: Not reported Legal status: Private Owner/Operator Type: Operator

Owner/Op start date: 2014-07-16 00:00:00.0

Owner/Op end date: Not reported

Handler Activities Summary:

U.S. importer of hazardous waste: No Mixed waste (haz. and radioactive): No Recycler of hazardous waste: No Transporter of hazardous waste: No Treater, storer or disposer of HW: No Underground injection activity: No On-site burner exemption: Nο Furnace exemption: No Used oil fuel burner: No Used oil processor: No User oil refiner: No Used oil fuel marketer to burner: No Used oil Specification marketer: No Used oil transfer facility: No Used oil transporter: No

Historical Generators:

Date form received by agency: 2014-05-05 00:00:00.0

Site name: WALMART NEIGHBORHOOD MARKET NO 2486

Classification: Small Quantity Generator

Hazardous Waste Summary:

Distance Elevation Site

ite Database(s) EPA ID Number

WALMART NEIGHBORHOOD MARKET NO 2486 (Continued)

1016674945

EDR ID Number

. Waste code: 122

. Waste name: Alkaline solution without metals (pH > 12.5)

. Waste code: 141

Waste name: Off-specification, aged, or surplus inorganics

Waste code: 181

. Waste name: Other inorganic solid waste

Waste code: 213

Waste name: Hydrocarbon solvents (benzene, hexane, Stoddard, etc.)

Waste code: 214

Waste name: Unspecified solvent mixture

Waste code: 221

. Waste name: Waste oil and mixed oil

Waste code: 223

. Waste name: Unspecified oil-containing waste

Waste code: 232

Waste name: Pesticides and other waste associated with pesticide production

. Waste code: 311

. Waste name: Pharmaceutical waste

. Waste code: 331

. Waste name: Off-specification, aged, or surplus organics

. Waste code: 352

Waste name: Other organic solids

Waste code: 541

Waste name: Photochemicals / photo processing waste

Waste code: 791

Waste name: Liquids with pH < 2

. Waste code: D001

Waste name: IGNITABLE WASTE

. Waste code: D002

Waste name: CORROSIVE WASTE

Waste code: D003

Waste name: REACTIVE WASTE

Waste code: D004
Waste name: ARSENIC

. Waste code: D005 . Waste name: BARIUM

. Waste code: D006 . Waste name: CADMIUM

Distance
Elevation Site Database(s)

WALMART NEIGHBORHOOD MARKET NO 2486 (Continued)

1016674945

EDR ID Number

EPA ID Number

. Waste code: D007
. Waste name: CHROMIUM

. Waste code: D008 . Waste name: LEAD

. Waste code: D009
. Waste name: MERCURY

. Waste code: D010
. Waste name: SELENIUM

. Waste code: D011 . Waste name: SILVER

. Waste code: D016

. Waste name: 2,4-D (2,4-DICHLOROPHENOXYACETIC ACID)

. Waste code: D018
. Waste name: BENZENE

. Waste code: D022

Waste name: CHLOROFORM

. Waste code: D024 . Waste name: M-CRESOL

. Waste code: D026 . Waste name: CRESOL

Waste code: D027

. Waste name: 1,4-DICHLOROBENZENE

. Waste code: D035

Waste name: METHYL ETHYL KETONE

. Waste code: D039

. Waste name: TETRACHLOROETHYLENE

. Waste code: D043

Waste name: VINYL CHLORIDE

. Waste code: P001

Waste name: 2H-1-BENZOPYRAN-2-ONE, 4-HYDROXY-3-(3-OXO-1-PHENYLBUTYL)-, & SALTS,

WHEN PRESENT AT CONCENTRATIONS GREATER THAN 0.3% (OR) WARFARIN, &

SALTS, WHEN PRESENT AT CONCENTRATIONS GREATER THAN 0.3%

Waste code: P075

Waste name: NICOTINE, & SALTS (OR) PYRIDINE, 3-(1-METHYL-2-PYRROLIDINYL)-,(S)-, &

SALTS

. Waste code: U002

. Waste name: 2-PROPANONE (I) (OR) ACETONE (I)

. Waste code: U034

. Waste name: ACETALDEHYDE, TRICHLORO- (OR) CHLORAL

Direction Distance Elevation

EDR ID Number

n Site Database(s) EPA ID Number

WALMART NEIGHBORHOOD MARKET NO 2486 (Continued)

1016674945

. Waste code: U035

. Waste name: BENZENEBUTANOIC ACID, 4-[BIS(2-CHLOROETHYL)AMINO]- (OR) CHLORAMBUCIL

. Waste code: U058

. Waste name: 2H-1,3,2-OXAZAPHOSPHORIN-2-AMINE, N,N-BIS(2-CHLOROETHYL)TETRAHYDRO-,

2-OXIDE (OR) CYCLOPHOSPHAMIDE

. Waste code: U072

. Waste name: BENZENE, 1,4-DICHLORO- (OR) P-DICHLOROBENZENE

Waste code: U089

. Waste name: DIETHYLSTILBESTEROL (OR) PHENOL, 4,4'-(1,2-DIETHYL-1,2-ETHENEDIYL)BIS,

(E)-

Waste code: U122

Waste name: FORMALDEHYDE

Waste code: U129

. Waste name: CYCLOHEXANE, 1,2,3,4,5,6-HEXACHLORO-, (1ALPHA, 2ALPHA, 3BETA, 4ALPHA,

5ALPHA, 6BETA)- (OR) LINDANE

Waste code: U132

Waste name: HEXACHLOROPHENE (OR) PHENOL, 2,2'-METHYLENEBIS[3,4,6-TRICHLORO-

Waste code: U134

. Waste name: HYDROFLUORIC ACID (C,T) (OR) HYDROGEN FLUORIDE (C,T)

Waste code: U150

. Waste name: L-PHENYLALANINE, 4-[BIS(2-CHLOROETHYL)AMINO]- (OR) MELPHALAN

. Waste code: U154

. Waste name: METHANOL (I) (OR) METHYL ALCOHOL (I)

. Waste code: U159

Waste name: 2-BUTANONE (I,T) (OR) METHYL ETHYL KETONE (MEK) (I,T)

Waste code: U165

. Waste name: NAPHTHALENE

Waste code: U188
Waste name: PHENOL

Waste code: U200

. Waste name: RESERPINE (OR) YOHIMBAN-16-CARBOXYLIC ACID,

11,17-DIMETHOXY-18-[(3,4,5-TRIMETHOXYBENZOYL)OXY]-, METHYL ESTER,

(3BETA, 16BETA, 17ALPHA, 18BETA, 20ALPHA)-

Waste code: U205

. Waste name: SELENIUM SULFIDE (OR) SELENIUM SULFIDE SES2 (R,T)

Waste code: U210

. Waste name: ETHENE, TETRACHLORO- (OR) TETRACHLOROETHYLENE

. Waste code: U249

. Waste name: ZINC PHOSPHIDE ZN3P2, WHEN PRESENT AT CONCENTRATIONS OF 10% OR LESS

. Waste code: U279

Direction Distance

EDR ID Number Elevation Site Database(s) **EPA ID Number**

WALMART NEIGHBORHOOD MARKET NO 2486 (Continued)

1016674945

. Waste name: CARBARYL (OR) 1-NAPHTHALENOL, METHYLCARBAMATE

U409 Waste code:

CARBAMIC ACID, [1,2-PHENYLENEBIS (IMINOCARBONOTHIOYL)]BIS-, DIMETHYL Waste name:

ESTER (OR) THIOPHANATE-METHYL

Violation Status: No violations found

FINDS:

110059764214 Registry ID:

Environmental Interest/Information System

RCRAInfo is a national information system that supports the Resource Conservation and Recovery Act (RCRA) program through the tracking of events and activities related to facilities that generate, transport, and treat, store, or dispose of hazardous waste. RCRAInfo allows RCRA program staff to track the notification, permit, compliance, and

corrective action activities required under RCRA.

Click this hyperlink while viewing on your computer to access additional FINDS: detail in the EDR Site Report.

ECHO:

Envid: 1016674945 Registry ID: 110059764214

DFR URL: http://echo.epa.gov/detailed-facility-report?fid=110059764214

K76 **WALMART NEIGHBORHOOD MARKET#2486 CUPA Listings** S118100001 West **4080 STEVENS CREEK BL HAZMAT** N/A

1/8-1/4 **SAN JOSE, CA 95129**

0.136 mi.

720 ft Site 2 of 3 in cluster K Relative: CUPA SANTA CLARA:

Higher Name: WALMART NEIGHBORHOOD MARKET#2486 4080 STEVENS CREEK BL Address: Actual: SAN JOSE, CA 95129 City,State,Zip: 141 ft.

Region: SANTA CLARA PE#: Not reported

Program Description: HMBP FACILITY, 1-3 CHEMICALS

Latitude: 37.3217542 Longitude: -121.9732432 Record ID: PR0422727 Facility ID: FA0281631

WALMART NEIGHBORHOOD MARKET#2486 Name:

Address: 4080 STEVENS CREEK BL City,State,Zip: SAN JOSE, CA 95129 Region: SANTA CLARA

PE#: 2205

Program Description: GENERATES 100 KG YR TO <5 TONS/YR

Latitude: 37.3217542 Longitude: -121.9732432 Record ID: PR0422726 Facility ID: FA0281631

Direction Distance

EDR ID Number Elevation Site Database(s) **EPA ID Number**

WALMART NEIGHBORHOOD MARKET#2486 (Continued)

S118100001

SAN JOSE HAZMAT:

Name: WALMART #2486 Address: 4080 STEVENS CREEK BL City,State,Zip: SAN JOSE, CA 95129

Region: SAN JOSE File Num: 402411

Class: Auto Wrecking/Misc Simple Facility

CERS HAZ WASTE \$121792829 K77 **WALMART #2486** West **4080 STEVENS CREEK BLVD CERS** N/A

SAN JOSE, CA 95129 1/8-1/4

0.136 mi.

Site 3 of 3 in cluster K 720 ft.

CERS HAZ WASTE: Relative:

Higher Name: WALMART #2486

Address: 4080 STEVENS CREEK BLVD Actual: City,State,Zip: SAN JOSE, CA 95129 141 ft.

Site ID: 84481 CERS ID: 10508683

CERS Description: Hazardous Waste Generator

CERS:

Name: WALMART #2486

4080 STEVENS CREEK BLVD Address: City, State, Zip: SAN JOSE, CA 95129

Site ID: 84481 10508683 CERS ID:

CERS Description: Chemical Storage Facilities

Violations:

Site ID: 84481 Walmart #2486 Site Name: Violation Date: 02-22-2017

22 CCR 18 66268.7(a) - California Code of Regulations, Title 22, Citation:

Chapter 18, Section(s) 66268.7(a)

Failure to determine if the waste has to be treated before it can be Violation Description:

land disposed and retain the documentation at least three years from

the date that the waste was last sent to on-site or off-site

treatment, storage, or disposal.

Violation Notes: The facility generates greater than 100 kilograms of non-acute hazards

> waste per month and is subject to land disposal restrictions, but has not properly determined whether the hazardous wastes identified in violation code G999: OTHER HAZARDOUS WASTE VIOLATION (Class I

violation) have to be treated before they can be land disposed as evidenced by the wastes' improper identification on the Uniform Hazardous Waste Manifests identified in violation G999 and the lack of

any corresponding notifications on-site. Santa Clara County Environmental Health

Violation Division: Violation Program: HW **CERS** Violation Source:

Site ID: 84481

Walmart #2486 Site Name: Violation Date: 01-05-2016

Citation: HSC 6.5 Multiple Sections - California Health and Safety Code, Chapter

6.5, Section(s) Multiple Sections

Distance EDR ID Number Elevation Site EDR ID Number Database(s) EPA ID Number

WALMART #2486 (Continued)

S121792829

Violation Description: Haz Waste Generator Program - Abandonment/Illegal

Disposal/Unauthorized Treatment - General

Violation Notes: Returned to compliance on 02/04/2016. A verbal explanation of the

facility's current hazardous waste disposal practice was provided to the inspector during the inspection. With the exception of flammable liquids, the facility's current practice is to solidify all hazardous liquids (ex. bleach and shampoos) with Spill Magic (an absorbent) prior to disposal. Posters of the facility?s disposal practice are

posted in the hazardous waste accumulation area. ?Treatment? means any

method, technique, or process? which is designed to change the physical, chemical, or biological character or composition of any hazardous waste or any material contained therein, or which removes or reduces its harmful properties or characteristics for any purpose (HSC 25123.5). Cease the practice of solidifying hazardous liquids prior to disposal, obtain an on-site hazardous waste treatment permit, or provide documentation as to why the current process is not considered

treatment.

Violation Division: Santa Clara County Environmental Health

Violation Program: HW
Violation Source: CERS

Site ID: 84481

Site Name: Walmart #2486 Violation Date: 02-22-2017

Citation: 22 CCR 12 66262.34(f) - California Code of Regulations, Title 22,

Chapter 12, Section(s) 66262.34(f)

Violation Description: Failure to properly label hazardous waste accumulation containers and

portable tanks with the following requirements: "Hazardous Waste", name and address of the generator, physical and chemical characteristics of the Hazardous Waste, and starting accumulation

date.

Violation Notes: 1) The following hazardous waste containers were observed to be marked

with a hazardous waste label, but the physical state of the hazardous waste in each container was not identified on the labels: - One, 5

gallon, black "toxics and corrosive acids" bucket (Initial

Accumulation Date: 2/16/2017) - One, 5 gallon, red "flammable solids" bucket (Initial Accumulation Date: 2/17/2017) - Two, 5 gallon, yellow "corrosive bases and reactive wastes" buckets (Initial Accumulation Dates: 2/17/2017, 2/19/2017) - One, approximately 30 gallon, blue "used aerosols" container (Initial Accumulation Date: 2/17/2017)* *The facility manages used aerosols in accordance with fully-regulated hazardous waste requirements rather than in accordance with the relaxed universal waste provisions of HSC 25201.16. 2) The facility only marked ?solid? for the physical property when both solids and liquids were observed in one black and one yellow hazardous waste

container. Examples of liquids [Truncated]
Santa Clara County Environmental Health

Violation Program: HW
Violation Source: CERS

Violation Division:

Site ID: 84481

Site Name: Walmart #2486 Violation Date: 01-05-2016

Citation: HSC 6.95 25505.1 - California Health and Safety Code, Chapter 6.95,

Section(s) 25505.1

Violation Description: Failure to notify property owner in writing that the business is

subject to the business plan program and has complied with its

Distance EDR ID Number
Elevation Site EPA ID Number

WALMART #2486 (Continued)

S121792829

provisions.

Violation Notes: Returned to compliance on 02/04/2016. Walmart is not the property

owner of the facility. Documentation that the property owner has been notified that the facility is subject to and in compliance with HMBP

requirements is not available on-site for review.

Violation Division: Santa Clara County Environmental Health

Violation Program: HMRRP Violation Source: CERS

Site ID: 84481

Site Name: Walmart #2486 Violation Date: 02-22-2017

Citation: 22 CCR 12 66262.23(a) - California Code of Regulations, Title 22,

Chapter 12, Section(s) 66262.23(a)

Violation Description: Failure to properly complete the Uniform Hazardous Waste Manifest.

Violation Notes: A thorough review of Uniform Hazardous Waste Manifests from January,

2016 to February, 2017 was conducted during the inspection. The below-listed violations were observed on the manifests that were thoroughly reviewed. All other Uniform Hazardous Waste Manifests from the past 3 years were confirmed to have been retained by the facility, but were not reviewed in detail. However, it is of note that the

below-identified violations were also observed on manifests from the past 3 years that were thoroughly reviewed. 1) A hazardous waste is identified on the following Uniform Hazardous Waste Manifests as

?UN1993 Waste flammable liquids, n.o.s. (D001):? - 009176177FLE (Ship Date: 2/13/2017) - 009176130FLE (Ship Date: 1/30/2017) - 010061597FLE (Ship Date: 11/21/2016) - 008666749FLE (Ship Date: 9/28/2016) -

008626861FLE (Ship Date: 9/13/2016) - 008626842FLE (Ship Date: 8/31/2016) - 008626796FLE (Ship Date: 8/18/2016) - 008489856FLE (Ship

Date: 6/26/2016) - (Ship Date: [Truncated] Santa Clara County Environmental Health

Violation Division: Santa (Violation Program: HW Violation Source: CERS

Site ID: 84481

Site Name: Walmart #2486 Violation Date: 01-05-2016

Citation: HSC 6.11 25404.1 - California Health and Safety Code, Chapter 6.11,

Section(s) 25404.1

Violation Description: Failure to obtain and/or maintain an active hazardous waste generator

permit.

Violation Notes: Returned to compliance on 02/04/2016. Hazardous waste has been

routinely generated on-site since the facility opened in July, 2014 without a Hazardous Waste Generator Permit from HMCD. Pay annual permit fee upon receiving an invoice from HMCD in obtain an active,

Hazardous Waste Generator Permit. Santa Clara County Environmental Health

Violation Division: Santa C Violation Program: HW

Violation Source: CERS

 Site ID:
 84481

 Site Name:
 Walmart #2486

 Violation Date:
 02-22-2017

Citation: HSC 6.95 25505.1 - California Health and Safety Code, Chapter 6.95,

Section(s) 25505.1

Violation Description: Failure to notify property owner in writing that the business is

subject to the business plan program and has complied with its

Distance EDR ID Number Elevation Site EDR ID Number Database(s) EPA ID Number

WALMART #2486 (Continued)

Violation Notes:

Violation Notes:

S121792829

provisions.

Violation Notes: Returned to compliance on 03/24/2017. The property owner detail report

identifies "MACHADO SAN ANTONIO PARTS LLC" as the property owner, but the facility's property owner notification that was mailed on 2/2/2016

identifies "SMYTHE EUROPEAN INC" as the property owner. Prior sale information states that "SMYTHE EUROPEAN INC" sold the property to

"MACHADO SAN ANTONIO PARTS LLC" on 11/23/2013. Ensure that the current

property owner is provided written notification that the facility is subject to and compliant with HMBP requirements.

Santa Clara County Environmental Health

Violation Division: Santa Clara Cou Violation Program: HMRRP Violation Source: CERS

Site ID: 84481

Site Name: Walmart #2486 Violation Date: 02-22-2017

Citation: 40 CFR 1 262.34(d)(5)(iii) - U.S. Code of Federal Regulations, Title

40, Chapter 1, Section(s) 262.34(d)(5)(iii)

Violation Description: Failure to ensure that all employees are thoroughly familiar with

proper waste handling and emergency procedures, relevant to their responsibilities during normal facility operations and emergencies. Based on the number and type of violations observed during the

inspection and documented in this inspection report, facility

employees have not been provided with adequate training on proper hazardous waste handling and management. However, it is of note that the employees training deficiencies observed are directly related on the deficiencies of the scanner system implemented. As documented in this inspection report, not all hazardous wastes generated by the facility are able to be scanned by the handheld terminals and the employees? knowledge about these waste streams is subsequently

limited.

Violation Division: Santa Clara County Environmental Health

Violation Program: HW
Violation Source: CERS

Site ID: 84481

Site Name: Walmart #2486 Violation Date: 02-22-2017

Citation: 22 CCR 12 66262.23(a)(4) - California Code of Regulations, Title 22,

Chapter 12, Section(s) 66262.23(a)(4)

Violation Description: Failure to send a legible copy of each hazardous waste manifest to the

Department within 30 days of each shipment of hazardous waste. Returned to compliance on 03/24/2017. The facility employee that

oversees hazardous waste handling and the Store Manager, Ryan Plesha,

both stated that the hazardous waste hauler, Stericycle Specialty Waste Solutions, provides the hard-copy of the ?Generator-Copy? of all Uniform Hazardous Waste Manifests directly to the store at the time of waste pick-up. The facility then files the Generator-Copy manifests as ?un-matched? until the TSDF-copy is mailed to them by Stericycle. Note that both the Generator?s Site Address and Mailing Address are identified as the store?s location on every manifest (i.e. the mailing address is not different than the site address). No Generator-Copies

of Uniform Hazardous Waste Manifests for EPA ID Number CAR000245795 are available for review on the State?s Hazardous Waste Tracking System. Upon inquiry, both the facility employee who oversees hazardous waste handling and Mr. Plesha were unaware of the

requirement to mail a copy of the ?Generator-Copy? of each manifest to

Distance EDR ID Number Elevation Site EDR ID Number Database(s) EPA ID Number

WALMART #2486 (Continued)

S121792829

DTSC. [Truncated]

Violation Division: Santa Clara County Environmental Health

Violation Program: HW
Violation Source: CERS

Site ID: 84481

Site Name: Walmart #2486 Violation Date: 02-22-2017

Citation: 22 CCR 12 66262.11 - California Code of Regulations, Title 22, Chapter

12, Section(s) 66262.11

Violation Description: Failure to determine if wastes generated are hazardous waste by using

generator knowledge or applying testing method.

Violation Notes: Two yellow boxes ?EpiPen 2-Pak (Epinephrine) Auto-Injectors 0.3mg? and

one green box of ?EpiPen Jr 2-Pak (Epinephrine) Auto-Injectors 0.15mg? were observed in a small green plastic basket on the lower shelf in the pharmacy area. Each box contains two auto-injectors and one grey ?trainer? injector. Both product types are manufactured by Mylan. During previous Walmart inspections, the facilities stated that

Walmart pharmacies only carry Genco pharmaceutical products. Upon inquiry as to why ?EpiPen? and ?EpiPen Jr? auto-injectors were on-site if the pharmacy does not dispense these items, the Pharmacist stated that the Mylan-brand auto-injectors are used to stock the ?emergency kit? that is maintained in case a patient has an allergic reaction to an immunization given on-site. The Pharmacist then indicated that the boxes were empty and that the auto-injectors from the boxes are located in the emergency kit on the table nearby. Three yellow EpiPen

auto-injectors and two [Truncated]

Violation Division: Santa Clara County Environmental Health

Violation Program: HW
Violation Source: CERS
Site ID: 84481

Site Name: Walmart #2486 Violation Date: 01-05-2016

Citation: 22 CCR 12 66262.40(a) - California Code of Regulations, Title 22,

Chapter 12, Section(s) 66262.40(a)

Violation Description: Failure to maintain uniform hazardous waste manifest, consolidated

manifest, or bills of lading copies for three years.

Violation Notes: Returned to compliance on 02/04/2016. Generator manifests for the

following manifest numbers are available on-site for review, but no

corresponding TSDF-signed copy was on-site: - 008491366FLE (Ship Date: 10/12/2015) - 008517918FLE (Ship Date: 10/29/2015) - 008491061FLE

(Ship Date: 6/10/2015)

Violation Division: Santa Clara County Environmental Health

Violation Program: HW Violation Source: CERS

Site ID: 84481

Site Name: Walmart #2486 Violation Date: 01-05-2016

Citation: 22 CCR 12 66262.40(c) - California Code of Regulations, Title 22,

Chapter 12, Section(s) 66262.40(c)

Violation Description: Failure to determine if the waste generated is a hazardous waste and

to maintain analysis results for three years.

Violation Notes: Returned to compliance on 02/04/2016. The facility?s pharmacy staff

stated that the facility?s current practice is to dispose of unidentifiable, loose pills in the ?Side A? compartment of the

Distance EDR ID Number
Elevation Site EDA ID Number

WALMART #2486 (Continued)

S121792829

pharmaceutical waste container. ?Side A? waste is only identified by California waste code 311 (Pharmaceutical Waste) on the facility?s uniform hazardous waste manifests. The facility?s pharmacy dispenses both RCRA and non-RCRA pharmaceuticals (CA-only regulated). A hazardous waste determination needs to be conducted on the unidentifiable, loose pills prior to disposal as non-RCRA

pharmaceutical waste. Provide documentation to HMCD as to how the facility ensures that RCRA pharmaceutical wastes are not disposed of

as non-RCRA pharmaceutical waste.

Violation Division: Santa Clara County Environmental Health

Violation Program: HW
Violation Source: CERS

Site ID: 84481

Site Name: Walmart #2486 Violation Date: 02-22-2017

Citation: HSC 6.5 25201(a) - California Health and Safety Code, Chapter 6.5,

Section(s) 25201(a)

Violation Description: Failure to dispose of hazardous waste at a facility which has a permit

from DTSC or disposing of hazardous waste at any point which is not

authorized according to this chapter.

Violation Notes: Returned to compliance on 03/24/2017. At the time of inspection,

bright yellow paint was observed in a non-hazardous trash bin located in the warehouse. The paint was liquid at the time of disposal as evidenced by the fact that the paint was affixed to the sides of the plastic trash bag and to other non-hazardous debris in the trash bin (e.g. paper towels, an empty Pocky container). Additionally, linear flow striations were observed in the paint residue affixed to the sides of the trash bag, indicating it was in liquid form at the time of disposal. A one gallon paint can of ?Behr Premium Plus Exterior Flat Paint and Primer in One? was observed approximately 1.5 feet away from the trash bin. Bright yellow paint was observed to be solidified on the outside of the container. The facility employees confirmed that the paint is used for building ?touch-ups.? A bright yellow paint stain approximately 15 inches by 11 inches was observed on the floor

next to the paint can. All facility employees present confirmed

[Truncated]

Violation Division: Santa Clara County Environmental Health

Violation Program: HW
Violation Source: CERS

Site ID: 84481

Site Name: Walmart #2486
Violation Date: 02-22-2017

Citation: HSC 6.5 Multiple - California Health and Safety Code, Chapter 6.5,

Section(s) Multiple

Violation Description: Hazardous Waste Generator Program - Administration/Documentation -

Genera

Violation Notes: The facility?s retail inventory includes products that would meet the

definition of discarded commercial chemical products listed in 22CCR 66261.33 if they were to become wastes, but no Uniform Hazardous Waste Manifests from the past 3 years identify discarded commercial chemical products listed in 22CCR 66261.33 (i.e. listed-CCPs). Products on the retail floor that would qualify as listed-CCPs include but are not limited to smoking/smoking cessation products in which nicotine is the sole active ingredient (P075 EPA Hazardous Waste Number) and chloraseptic sprays that have phenol as the sole active ingredient

Direction Distance Elevation

EDR ID Number tion Site Database(s) EPA ID Number

WALMART #2486 (Continued)

Violation Division:

S121792829

(U188 EPA Hazardous Waste Number). At the time of inspection, a chloraseptic spray was scanned with a ?handheld terminal? (i.e. scanner). Upon being prompted by the scanner, the facility employee marked ?No? to the question of whether the chloraseptic spray was leaking, but ?Yes? to whether the item was unsaleable. The scanner

prompted the employee to return [Truncated] Santa Clara County Environmental Health

Violation Program: HW
Violation Source: CERS

Site ID: 84481

Site Name: Walmart #2486 Violation Date: 02-22-2017

Citation: HSC 6.5 Multiple - California Health and Safety Code, Chapter 6.5,

Section(s) Multiple

Violation Description: Hazardous Waste Generator Program - Administration/Documentation -

General

Violation Notes: Facility failed to determine if the hazardous waste is listed as a

hazardous waste in articles 4 or 4.1 of chapter 11, division 4.5, title 22 of the California Code of Regulations, failed to determine if the hazardous waste exhibits any of the characteristics set forth in article 3 of chapter 11, division 4.5, title 22 of the California Code of Regulations, and failed to assign the proper EPA Hazardous Waste Number to the hazardous waste when complying with the applicable recordkeeping and reporting requirements under chapters 12 through 15,

18 and 20 of this division. ----- A

?Haztracker Report? is an inventory list of all items managed as hazardous waste for each hazardous waste shipment. The Haztracker Report identifies the manifest number in which the wastes were shipped, the date in which the report was run, and relevant information pertaining to the waste items, including but not limited to UPC number, description, size, supplier, and [Truncated]

Violation Division: Santa Clara County Environmental Health

Violation Program: HW
Violation Source: CERS

Site ID: 84481

Site Name: Walmart #2486
Violation Date: 01-05-2016

Citation: 22 CCR 12 66262.23(a) - California Code of Regulations, Title 22,

Chapter 12, Section(s) 66262.23(a)

Violation Description: Failure to properly complete the Hazardous Waste manifest.

Violation Notes: Returned to compliance on 02/04/2016. 1. Manifest #008517917FLE

(10/29/2015) is illegible. All required information on the uniform hazardous waste manifests must be legible and properly completed. 2. On the facility's uniform hazardous waste manifests, two waste streams

are routinely listed as "non-RCRA hazardous waste, liquid (CA regulated)" and 'non-RCRA hazardous waste, solids (CA regulated). No additional description of the wastes are provided. Pursuant to CCR 66262.23(a)(5)(A), non-RCRA hazardous waste should be identified with a commonly recognized industrial name for the waste (e.g. "used oil") or a generic name for non-RCRA hazardous waste should be obtained from

Appendix X when possible (e.g. acetic acid). 3. Manifest #006267815FLE lists waste ?UN1978, Propane, 2.1, ERG-115? but does not list any

corresponding waste code.

Violation Division: Santa Clara County Environmental Health

Violation Program: HW

Distance **EDR ID Number** Elevation **EPA ID Number** Site Database(s)

WALMART #2486 (Continued)

S121792829

Violation Source: **CERS**

84481 Site ID:

Walmart #2486 Site Name: Violation Date: 02-22-2017

Citation: 40 CFR 1 265.33 - U.S. Code of Federal Regulations, Title 40, Chapter

1, Section(s) 265.33

Violation Description: Failure to test and maintain as necessary all facility communications

> or alarm systems, fire protection equipment, spill control equipment, and decontamination equipment to assure its proper operation in time

of emergency.

Violation Notes: One large red, portable fire extinguisher was observed in the

> hazardous waste accumulation area. The fire extinguisher was covered in a thin layer of dust and debris. An annual maintenance receipt tag was observed on the fire extinguisher. However, the date in which the fire extinguisher?s maintenance was performed was not marked on the receipt tag (e.g. the month/day/year hole-punched) and the receipt tag did not indicate whether Annual Maintenance had been performed or if the fire extinguisher was a new fire extinguisher (i.e. the check boxes were both observed to be blank/not marked). It is of note that all other fire extinguishers located throughout the facility were

marked with a completed annual maintenance receipt (3/22/2016). Ensure

that all portable fire extinguishers are maintained annually and the

annual maintenance date is recorded for one year.

Violation Division: Santa Clara County Environmental Health

Violation Program: НΜ Violation Source: **CERS**

Evaluation:

Eval General Type: Compliance Evaluation Inspection

Eval Date: 02-22-2017 Violations Found: Yes

Eval Type: Routine done by local agency

UNRESOLVED ISSUE THAT REQUIRES IMMEDIATE FOLLOW-UP: The environmental **Eval Notes:**

> contact identified on the most recent HMBP submitted on 7/5/2016 is Stephen Murphy, but Sean Galli was confirmed to be the environmental contact during this inspection. It was unable to be determined how long Sean Galli has been the environmental contact for this location.

WITHIN 30 DAYS, PROVIDE DOCUMENTATION TO HMCD AS TO WHEN THE

ENVIRONMENTAL CONTACT CHANGED FROM STEPHEN MURPHY TO SEAN GALLI.

On-site to conduct a routine hazardous materials business plan (HMBP) inspection. The following hazardous materials/wastes are reported in quantities at or above HMBP-reportable thresholds and were observed during inspection: 1) Refrigerant (R407A) - 3150 cubic feet 2) Operational Equipment Batteries (Sulfuric Acid): 61 gallons It is of

note that two 200 cubic feet Helium compressed gas cylinders, small quantities of hazardous wastes, universal wastes-lamps, and universal

wastes-batteries were [Truncated]

Eval Division: Santa Clara County Environmental Health

Eval Program: **HMRRP Eval Source: CERS**

Eval General Type: Compliance Evaluation Inspection

02-22-2017 Eval Date: Violations Found: Yes

Eval Type: Routine done by local agency

Eval Notes: The following minor violations were observed, but corrected at the

Distance
Elevation Site Database(s)

WALMART #2486 (Continued)

S121792829

EDR ID Number

EPA ID Number

time of inspection: G114C: Emergency Aisle Space: Three boxes blocked access to the hazardous waste container in the pharmacy [40 CFR 265.35]. NOTES TO FACILITY: 1) A plastic tote labeled as ?Chemicals? located near the reverse logistics/hazardous waste accumulation area was observed to be accumulating aerosols with broken nozzles and soaps with broken caps. Upon inquiry, the facility employee who oversees hazardous waste processing stated that if an employee is unsure how to process a hazardous waste item or does not have time to do so, they place it in the ?Chemicals? bin for her to process. She immediately labels the item with its corresponding ?tote color? and processes the items as soon as possible during her work shift. She stated that no spill clean-up waste or leaking items are to be placed in the tote under any circumstances. Both the facility employee and Mr. Plesha stated that all items in [Truncated]

Eval Division: Santa Clara County Environmental Health

Eval Program: HW
Eval Source: CERS

Eval General Type: Compliance Evaluation Inspection

Eval Date: 01-05-2016

Violations Found: Yes

Eval Type: Routine done by local agency

Eval Notes: On-site to conduct a routine hazardous materials business plan (HMBP)

inspection. The following hazardous materials/wastes are observed in quantities above HMBP reportable thresholds: 1. Refrigerant (R407A) -

3150 cuft. NOTES & RECOMMENDATIONS: - CERS ID: 1040863 - Most recent

HMBP submittal: 7/8/2015 - All employees are trained on emergency response and safety immediately upon hire and are provided refresher training 1-2x per year via a computer-based learning program. An employee training record is available for all employees. - It is of note that 800cuft. of helium compressed gas (4 x cylinders) were observed on-site. Although observed below HMBP reportable thresholds, it is recommended that the facility amend its HMBP to include the helium gas. - **The facility does not currently have an HMBP permit with HMCD. An invoice itemizing Hazardous Waste Generator and HMBP

fees will be sent to the facility.

Eval Division: Santa Clara County Environmental Health

Eval Program: HMRRP Eval Source: CERS

Eval General Type: Compliance Evaluation Inspection

Eval Date: 01-05-2016 Violations Found: Yes

Eval Type: Routine done by local agency

Eval Notes:

On-site to conduct a routine hazardous waste inspection with Store Manager, Ryan Plesha. The facility is a grocery store and pharmacy

that generates waste from broken and unsaleable merchandise, as well as pharmaceutical waste. The facility has 2 x hazardous waste accumulation areas (Pharmacy and Back of Store). The following waste streams were observed during the inspection: PHARMACY AREA: - 1 x blue, dual-divided, plastic container is located in the pharmacy. The two compartments are labeled ?Side A? and ?Side B.? Side B of the container is for empty, Warfarin and Cumadin (P001) bottles and loose, Warfarin and Cumadin pills. The bottles are marked with the

accumulation date. Side A of the container is for all other loose pills (i.e. all pills, except Warfarin and Cumadin) and waste pharmaceuticals. - If an identifiable pill is discovered and

Direction Distance

EDR ID Number Elevation Site Database(s) **EPA ID Number**

WALMART #2486 (Continued)

S121792829

determined to be a waste, the pill is immediately bagged, labeled with the product name and accumulation date, and deposited [Truncated]

Santa Clara County Environmental Health **Eval Division:**

Eval Program: HW **Eval Source: CERS**

Affiliation:

CUPA District Affiliation Type Desc:

Entity Name: Santa Clara County Environmental Health

Entity Title: Not reported

Affiliation Address: 1555 Berger Drive, Suite 300

Affiliation City: San Jose Affiliation State: CA Affiliation Country: Not reported Affiliation Zip: 95112-2716 Affiliation Phone: (408) 918-3400

Affiliation Type Desc: **Environmental Contact**

Entity Name: Sean Galli; Sr. Mgr. Environmental Health & Safety Compliance

Entity Title: Not reported

702 Southwest 8th Street Affiliation Address:

Affiliation City: Bentonville

Affiliation State:

Affiliation Country: Not reported Affiliation Zip: 72716-0500 Affiliation Phone: Not reported

Affiliation Type Desc: **Document Preparer**

Entity Name: Aptim Environmental & Infrastructure, Inc.

Entity Title: Not reported Affiliation Address: Not reported Affiliation City: Not reported Affiliation State: Not reported Affiliation Country: Not reported Affiliation Zip: Not reported Affiliation Phone: Not reported

Affiliation Type Desc: Facility Mailing Address **Entity Name:** Mailing Address Entity Title: Not reported

Affiliation Address: 702 Southwest 8th Street

Affiliation City: Bentonville Affiliation State:

Affiliation Country: Not reported 72716-0500 Affiliation Zip: Affiliation Phone: Not reported

Affiliation Type Desc: Legal Owner Entity Name: Walmart Inc. Entity Title: Not reported

Affiliation Address: 702 Southwest 8th Street

Affiliation City: Bentonville

Affiliation State: AR

Affiliation Country: **United States** Affiliation Zip: 72716-0500 Affiliation Phone: (479) 204-3911

Direction Distance

Distance Elevation Site EDR ID Number

EDR ID Number

EPA ID Number

WALMART #2486 (Continued)

S121792829

Affiliation Type Desc: Identification Signer

Entity Name: Sean Galli

Entity Title: Sr. Mgr. Environmental Health & Safety Compliance

Affiliation Address:

Affiliation City:

Affiliation State:

Affiliation Country:

Affiliation Country:

Affiliation Zip:

Affiliation Phone:

Not reported

Not reported

Not reported

Affiliation Type Desc: Operator Entity Name: Walmart Inc. Entity Title: Not reported Affiliation Address: Not reported Affiliation City: Not reported Affiliation State: Not reported Affiliation Country: Not reported Affiliation Zip: Not reported Affiliation Phone: (479) 204-3911

Affiliation Type Desc: Parent Corporation

Entity Name: Walmart **Entity Title:** Not reported Affiliation Address: Not reported Affiliation City: Not reported Not reported Affiliation State: Affiliation Country: Not reported Affiliation Zip: Not reported Affiliation Phone: Not reported

78 KIELY PARK CLEANERS GROUNDWATER MONITORING PROGRAM DRYCLEANERS

78 KIELY PARK CLEANERS GROUNDWATER MONITORING PROGRAS
SW 445 KIELY BLVD STE 2

DRYCLEANERS S111417782

N/A

1/8-1/4 SAN JOSE, CA 95117

0.142 mi. 750 ft.

Relative: DRYCLEANERS:

Higher Name: KIELY PARK CLEANERS GROUNDWATER MONITORING PROGRAM

 Actual:
 Address:
 445 KIELY BLVD STE 2

 143 ft.
 City,State,Zip:
 SAN JOSE, CA 951171214

EPA Id: CAR000089649

NAICS Code: 81232

NAICS Description: Drycleaning and Laundry Services (except Coin-Operated)

SIC Code: 7211

SIC Description: Power Laundries, Family and Commercial

Create Date: 04/03/2001
Facility Active: No
Inactive Date: 06/30/2016
Facility Addr2: Not reported

Owner Name: S&N COMPANY-KIELY LTD

Owner Address: PO BOX 298
Owner Address 2: Not reported
Owner Telephone: 7079385616
Contact Name: KIRSTEN DUEY

Contact Address: 3478 BUSKIRK AVE SUITE 100

Contact Address 2: Not reported Contact Telephone: 9259516376

Direction Distance

Distance Elevation Site EDR ID Number

EDR ID Number

EPA ID Number

KIELY PARK CLEANERS GROUNDWATER MONITORING PROGRAM (Continued)

S111417782

Mailing Name: Not reported

Mailing Address 1: 3478 BUSKIRK AVE SUITE 100

Mailing Address 2: Not reported
Mailing City: PLEASANT HILL

Mailing State: CA
Mailing Zip: 94523
Owner Fax: 7079381886

Region Code: 2

AVERY H SMITH AND CO INC HIST UST U001602708

354 BOYNTON AVE N/A

ESE 354 BOYNTON AVE 1/8-1/4 SAN JOSE, CA 95117

0.143 mi. 757 ft.

79

Relative: HIST UST: Lower Name:

Lower Name: AVERY H SMITH AND CO INC

 Actual:
 Address:
 354 BOYNTON AVE

 133 ft.
 City,State,Zip:
 SAN JOSE, CA 95117

File Number: 0002CE65

URL: http://geotracker.waterboards.ca.gov/ustpdfs/pdf/0002CE65.pdf

Region: STATE
Facility ID: 0000065246
Facility Type: Other

Other Type: RETAIL/WAREHOUSE
Contact Name: ROBERT ROTH
Telephone: 4082419726

Owner Name: AVERY H. SMITH & CO. INC.
Owner Address: 354 BOYNTON AVE.
Owner City, St, Zip: SAN JOSE, CA 95117

Total Tanks: 0001

Tank Num: 001 2419726 Container Num: Year Installed: 1976 00007500 Tank Capacity: Tank Used for: **PRODUCT REGULAR** Type of Fuel: Container Construction Thickness: Not reported Stock Inventor Leak Detection:

Click here for Geo Tracker PDF:

L80 PRECISION MOTOR WORKS CUPA Listings S121470429
NNE 2545 KEYSTONE AV 1 HAZNET N/A

1/8-1/4 SANTA CLARA, CA 95051

CUPA SANTA CLARA:

0.145 mi.

Relative:

766 ft. Site 1 of 6 in cluster L

 Lower
 Name:
 PRECISION MOTOR WORKS

 Actual:
 Address:
 2545 KEYSTONE AV 1

 128 ft.
 City,State,Zip:
 SANTA CLARA, CA 95051

Region: SANTA CLARA

PE#: 2205

Program Description: GENERATES 100 KG YR TO <5 TONS/YR

Direction Distance

EDR ID Number Elevation Site Database(s) **EPA ID Number**

PRECISION MOTOR WORKS (Continued)

S121470429

S113032679

N/A

CERS HAZ WASTE

HAZNET

CERS

Latitude: 37.324909 Longitude: -121.967478 Record ID: PR0313993 Facility ID: FA0211858

HAZNET:

PRECISION MOTORWORKS Name: Address: 2545 KEYSTONE AVE

City, State, Zip: SANTA CLARA, CA 950517118

Year: 2017

GEPAID: CAL000325436 Contact: **CHRIS BASSETT** Telephone: 4088040453 Mailing Name: Not reported

Mailing Address: 2545 KEYSTONE AVE

Mailing City, St, Zip: SANTA CLARA, CA 950517118

Gen County: Santa Clara TSD EPA ID: CAD059494310 TSD County: Santa Clara

Tons: 0.1

CA Waste Code: 223-Unspecified oil-containing waste

Method: H141-Storage, Bulking, And/Or Transfer Off Site--No Treatment/Reovery

(H010-H129) Or (H131-H135)

Facility County: Santa Clara

L81 PRECISION MOTOR WORKS **NNE 2545 KEYSTONE AVE** SANTA CLARA, CA 95051 1/8-1/4

0.145 mi.

128 ft.

766 ft. Site 2 of 6 in cluster L

Relative: **CERS HAZ WASTE:** Lower PRECISION MOTOR WORKS Name: 2545 KEYSTONE AVE Address: Actual: City,State,Zip:

SANTA CLARA, CA 95051 Site ID: 58537 CERS ID: 10085014

> **CERS** Description: Hazardous Waste Generator

HAZNET:

Name: PRECISION MOTOR WORKS Address: 2545 KEYSTONE AVE

SANTA CLARA, CA 950517118 City, State, Zip:

Year: 1997

GEPAID: CAL000029594

Contact: Telephone:

Mailing Name: Not reported

Mailing Address: 2545 KEYSTONE AVE Mailing City, St, Zip: SANTA CLARA, CA 950517118

Gen County: Santa Clara CAD980887418 TSD EPA ID: TSD County: Alameda Tons:

CA Waste Code: 134-Aqueous solution with total organic residues less than 10 percent

Method: H01-Transfer Station

Facility County: Santa Clara

Direction Distance

Elevation Site Database(s) EPA ID Number

PRECISION MOTOR WORKS (Continued)

S113032679

EDR ID Number

Name: PRECISION MOTOR WORKS Address: 2545 KEYSTONE AVE City,State,Zip: SANTA CLARA, CA 950517118

Year: 1996 GEPAID: CAL000029594

Contact: --Telephone: --

Mailing Name: Not reported

Mailing Address: 2545 KEYSTONE AVE
Mailing City,St,Zip: SANTA CLARA, CA 950517118

Gen County: Santa Clara
TSD EPA ID: CAD980887418
TSD County: Alameda
Tons: 0.378

CA Waste Code: 134-Aqueous solution with total organic residues less than 10 percent

Method: H01-Transfer Station

Facility County: Santa Clara

Name: PRECISION MOTOR WORKS Address: 2545 KEYSTONE AVE

City,State,Zip: SANTA CLARA, CA 950517118

Year: 1994

GEPAID: CAL000029594

Contact: --Telephone: --

Mailing Name: Not reported

Mailing Address: 2545 KEYSTONE AVE

Mailing City, St, Zip: SANTA CLARA, CA 950517118

Gen County: Santa Clara
TSD EPA ID: CAD980887418
TSD County: Alameda
Tons: 0.21

CA Waste Code: 134-Aqueous solution with total organic residues less than 10 percent

Method: H01-Transfer Station

Facility County: Santa Clara

Name: PRECISION MOTOR WORKS
Address: 2545 KEYSTONE AVE
City,State,Zip: SANTA CLARA, CA 950517118

Year: 1990

GEPAID: CAL000029594

Contact: -Telephone: --

Mailing Name: Not reported

Mailing Address: 2545 KEYSTONE AVE

Mailing City, St, Zip: SANTA CLARA, CA 950517118

Gen County: Santa Clara
TSD EPA ID: CAD009452657
TSD County: San Mateo
Tons: 0.2293

CA Waste Code: 214-Unspecified solvent mixture

Method: R01-Recycler Facility County: Santa Clara

CERS:

Name: PRECISION MOTOR WORKS Address: 2545 KEYSTONE AVE

Direction Distance

Elevation Site Database(s) EPA ID Number

PRECISION MOTOR WORKS (Continued)

S113032679

EDR ID Number

City, State, Zip: SANTA CLARA, CA 95051

Site ID: 58537 CERS ID: 10085014

CERS Description: Chemical Storage Facilities

Coordinates:

Site ID: 58537

Facility Name: PRECISION MOTOR WORKS

Env Int Type Code: HWG
Program ID: 10085014
Coord Name: Not reported
Ref Point Type Desc: Unknown
Latitude: 37.325016
Longitude: -121.967361

Affiliation:

Affiliation Type Desc: CUPA District

Entity Name: Santa Clara City Fire Dept

Entity Title: Not reported
Affiliation Address: 1675 Lincoln Street
Affiliation City: Santa Clara

Affiliation State: CA

Affiliation Country: Not reported
Affiliation Zip: 95050
Affiliation Phone: (408) 615-4970

Affiliation Type Desc: Facility Mailing Address
Entity Name: Mailing Address
Entity Title: Not reported

Affiliation Address: 2545 Keystone Avenue

Affiliation City: Santa Clara

Affiliation State: CA

Affiliation Country: Not reported
Affiliation Zip: 95051
Affiliation Phone: Not reported

Affiliation Type Desc: Identification Signer

Entity Name: Jeff Sowell **Entity Title:** Owner Affiliation Address: Not reported Affiliation City: Not reported Affiliation State: Not reported Affiliation Country: Not reported Not reported Affiliation Zip: Affiliation Phone: Not reported

Affiliation Type Desc:

Entity Name:

Entity Title:

Affiliation Address:

Legal Owner

Jeffrey E Sowell

Not reported

4482 Heppner Lane

Affiliation City: San Jose Affiliation State: CA

Affiliation Country: United States
Affiliation Zip: 95136

Affiliation Phone: (408) 893-9915

Affiliation Type Desc: Property Owner

Direction Distance

Elevation Site Database(s) EPA ID Number

PRECISION MOTOR WORKS (Continued)

S113032679

EDR ID Number

Entity Name: bill puterbaugh Entity Title: Not reported

Affiliation Address: 183 Longmeadow Drive

Affiliation City: Los Gatos
Affiliation State: CA

Affiliation Country: United States
Affiliation Zip: 90532

Affiliation Phone: (408) 398-2082

Affiliation Type Desc: Environmental Contact

Entity Name: Jeff Sowell Entity Title: Not reported

Affiliation Address: 2545 Keystone Avenue

Affiliation City: Santa Clara

Affiliation State: CA

Affiliation Country: Not reported
Affiliation Zip: 95051
Affiliation Phone: Not reported

Affiliation Type Desc: Operator

Entity Name: Jeffrey E Sowell Entity Title: Not reported Affiliation Address: Not reported Affiliation City: Not reported Affiliation State: Not reported Affiliation Country: Not reported Affiliation Zip: Not reported Affiliation Phone: (408) 893-9915

Affiliation Type Desc: Parent Corporation
Entity Name: Precision Motorworks

Entity Title: Not reported
Affiliation Address: Not reported
Affiliation City: Not reported
Affiliation State: Not reported
Affiliation Country: Not reported
Affiliation Zip: Not reported
Affiliation Phone: Not reported

Affiliation Type Desc: Document Preparer

Entity Name: Jeff Sowell Entity Title: Not reported Affiliation Address: Not reported Not reported Affiliation City: Affiliation State: Not reported Affiliation Country: Not reported Affiliation Zip: Not reported Affiliation Phone: Not reported

Direction Distance

Distance Elevation Site EDR ID Number

EDR ID Number

EPA ID Number

 L82
 PRECISION MOTORWORKS
 RCRA NonGen / NLR
 1024818379

 NNE
 2545 KEYSTONE AVE
 CAL000325436

NNE 2545 KEYSTONE AVE 1/8-1/4 SANTA CLARA, CA 95051

0.145 mi.

766 ft. Site 3 of 6 in cluster L

Relative: RCRA NonGen / NLR:

LowerDate form received by agency: 2007-10-03 00:00:00.0Actual:Facility name:PRECISION MOTORWORKS128 ft.Facility address:2545 KEYSTONE AVE

SANTA CLARA, CA 95051-7118

EPA ID: CAL000325436
Contact: CHRIS BASSETT
Contact address: 2545 KEYSTONE AVE

SANTA CLARA, CA 95051-7118

Contact country: Not reported
Contact telephone: 408-804-0453
Contact email: Not reported

EPA Region: 09

Classification: Non-Generator

Description: Handler: Non-Generators do not presently generate hazardous waste

Owner/Operator Summary:

Owner/operator name: CHRIS BASSETT Owner/operator address: 901 TALBOT DR

HOLLISTER, CA 95023

Owner/operator country: Not reported Owner/operator telephone: 831-637-8832 Owner/operator email: Not reported Owner/operator fax: Not reported Owner/operator extension: Not reported Legal status: Other Owner/Operator Type: Owner Owner/Op start date: Not reported Owner/Op end date: Not reported

Owner/operator name: CHRIS BASSETT
Owner/operator address: 2545 KEYSTONE AVE
SANTA CLARA, CA 95051

Owner/operator country: Not reported Owner/operator telephone: 408-804-0453 Owner/operator email: Not reported Owner/operator fax: Not reported Owner/operator extension: Not reported Legal status: Other Operator Owner/Operator Type: Owner/Op start date: Not reported Owner/Op end date: Not reported

Handler Activities Summary:

U.S. importer of hazardous waste: No Mixed waste (haz. and radioactive): No Recycler of hazardous waste: No Transporter of hazardous waste: Yes Treater, storer or disposer of HW: No Underground injection activity: No On-site burner exemption: No Furnace exemption: No

Direction Distance

Elevation Site Database(s) EPA ID Number

PRECISION MOTORWORKS (Continued)

1024818379

EDR ID Number

Used oil fuel burner:
Used oil processor:
No
User oil refiner:
No
Used oil fuel marketer to burner:
No
Used oil Specification marketer:
No
Used oil transfer facility:
No
Used oil transporter:
No

Violation Status: No violations found

L83 SOWELL & SON LLC - PRECISION MOTORWORKS

RCRA NonGen / NLR 1024868514

CAL000437119

NNE 2545 KEYSTONE AVE 1/8-1/4 SANTA CLARA, CA 95051

0.145 mi.

766 ft. Site 4 of 6 in cluster L

Relative: RCRA NonGen / NLR:

Lower Date form received by agency: 2018-06-21 00:00:00.0

Actual: Facility name: SOWELL & SON LLC - PRECISION MOTORWORKS

128 ft. Facility address: 2545 KEYSTONE AVE

SANTA CLARA, CA 95051

EPA ID: CAL000437119
Contact: JEFFREY SOWELL
Contact address: 2545 KEYSTONE AVE

SANTA CLARA, CA 95051

Contact country: Not reported Contact telephone: 408-985-2316

Contact email: JEFF@PRECISION-MOTORWORKS.COM

EPA Region: 09

Classification: Non-Generator

Description: Handler: Non-Generators do not presently generate hazardous waste

Owner/Operator Summary:

Owner/operator name: JEFFREY SOWELL
Owner/operator address: 2545 KEYSTONE AVE

SANTA CLARA, CA 95051

Owner/operator country: Not reported 408-985-2316 Owner/operator telephone: Owner/operator email: Not reported Owner/operator fax: Not reported Owner/operator extension: Not reported Legal status: Other Owner/Operator Type: Operator Owner/Op start date: Not reported Owner/Op end date: Not reported

Owner/operator name: SOWELL & SON LLC
Owner/operator address: 2545 KEYSTONE AVE
SANTA CLARA, CA 95051

Owner/operator country: Not reported Owner/operator telephone: 408-985-2316 Owner/operator email: Not reported Owner/operator fax: Not reported Owner/operator extension: Not reported Legal status: Other Owner/Operator Type: Owner Owner/Op start date: Not reported Owner/Op end date: Not reported

Direction Distance

Elevation Site Database(s) EPA ID Number

SOWELL & SON LLC - PRECISION MOTORWORKS (Continued)

1024868514

AST

A100416865

N/A

EDR ID Number

Handler Activities Summary:

U.S. importer of hazardous waste: No Mixed waste (haz. and radioactive): No Recycler of hazardous waste: No Transporter of hazardous waste: Yes Treater, storer or disposer of HW: No Underground injection activity: No On-site burner exemption: No Furnace exemption: No Used oil fuel burner: No Used oil processor: No User oil refiner: Nο Used oil fuel marketer to burner: No Used oil Specification marketer: No Used oil transfer facility: No Used oil transporter: No

Violation Status: No violations found

M84 AAA NCNU CAR CARE PLUS, INC.

North 2615 KEYSTONE AVE 1/8-1/4 SANTA CLARA, CA 95051

0.147 mi.

774 ft. Site 1 of 3 in cluster M

Relative: AST: Lower Nar

LowerName:AAA NCNU CAR CARE PLUS, INC.Actual:Address:2615 KEYSTONE AVE

128 ft. City/Zip: SANTA CLARA,95051
Certified Unified Program Agencies: Not reported

Owner: AAA NCNU Car Care Plus Inc

Total Gallons: Not reported CERSID: 10169669 Facility ID: 43-010-701895 Business Name: AAA Car Care Plus Phone: 408-247-5405 Fax: 408-248-2875 Mailing Address: 2615 Keystone Ave Mailing Address City: Santa Clara

Mailing Address State:

Mailing Address State:

Operator Name:

Operator Phone:

Owner Phone:

Owner Mail Address:

Owner Mail Address:

ON Box 24502

Owner State: CA Owner Zip Code: 94623 Owner Country: **United States** Property Owner Name: Not reported Not reported Property Owner Phone: Property Owner Mailing Address: Not reported Property Owner City: Not reported Property Owner Stat: Not reported Property Owner Zip Code: Not reported Property Owner Country: Not reported EPAID: CAL000373358

Direction Distance

Distance EDR ID Number
Elevation Site EPA ID Number

M85 CAR CARE PLUS AST A100323351
North 2615 KEYSTONE AVE N/A

North 2615 KEYSTONE AVE 1/8-1/4 SANTA CLARA, CA

0.147 mi.

774 ft. Site 2 of 3 in cluster M

 Relative:
 AST:

 Lower
 Name:
 CAR CARE PLUS

 Actual:
 Address:
 2615 KEYSTONE AVE

 128 ft.
 City/Zip:
 SANTA CLARA,

Certified Unified Program Agencies: Santa Clara City
Owner: Not reported

Total Gallons: 1,675 CERSID: Not reported Not reported Facility ID: **Business Name:** Not reported Phone: Not reported Fax: Not reported Mailing Address: Not reported Mailing Address City: Not reported Mailing Address State: Not reported Mailing Address Zip Code: Not reported Operator Name: Not reported Operator Phone: Not reported Owner Phone: Not reported Owner Mail Address: Not reported Not reported Owner State: Not reported Owner Zip Code: Owner Country: Not reported Property Owner Name: Not reported Property Owner Phone: Not reported Property Owner Mailing Address: Not reported Property Owner City: Not reported Property Owner Stat: Not reported Property Owner Zip Code: Not reported

Not reported

Not reported

M86 STEVENS CREEK MITSUBISHI CERS HAZ WASTE S124446539
North 2615 KEYSTONE AVE CERS N/A
1/8-1/4 SANTA CLARA, CA 95051

0.147 mi.

774 ft. Site 3 of 3 in cluster M

Relative: CERS HAZ WASTE:
Lower Name:

EPAID:

Property Owner Country:

LowerName:STEVENS CREEK MITSUBISHIActual:Address:2615 KEYSTONE AVE128 ft.City,State,Zip:SANTA CLARA, CA 95051

Site ID: 555029 CERS ID: 10822459

CERS Description: Hazardous Waste Generator

CERS:

Name: STEVENS CREEK MITSUBISHI Address: 2615 KEYSTONE AVE

City,State,Zip: SANTA CLARA, CA 95051

 Site ID:
 555029

 CERS ID:
 10822459

CERS Description: Chemical Storage Facilities

Direction Distance

EDR ID Number Elevation Site Database(s) **EPA ID Number**

STEVENS CREEK MITSUBISHI (Continued)

S124446539

Coordinates:

Site ID: 555029

Facility Name: Stevens Creek Mitsubishi

Env Int Type Code: **HMBP** Program ID: 10822459 Coord Name: Not reported

Ref Point Type Desc: Center of a facility or station.

Latitude: 37.325520 Longitude: -121.969200

Affiliation:

Affiliation Type Desc: Parent Corporation

Entity Name: MMIP Dealer Corp DBA Stevens Creek Mitsubishi

Entity Title: Not reported Affiliation Address: Not reported Affiliation City: Not reported Affiliation State: Not reported Affiliation Country: Not reported Affiliation Zip: Not reported Affiliation Phone: Not reported

Affiliation Type Desc: **CUPA District**

Entity Name: Santa Clara City Fire Dept

Entity Title: Not reported Affiliation Address: 1675 Lincoln Street

Affiliation City: Santa Clara

Affiliation State: CA

Affiliation Country: Not reported Affiliation Zip: 95050

Affiliation Phone: (408) 615-4970

N87 **TEXACO**

ENE 3690 STEVENS CREEK BLVD HIST LUST N/A

1/8-1/4 SAN JOSE, CA 95117 **HIST UST** Cortese

0.153 mi. 809 ft. Site 1 of 6 in cluster N Relative:

Lower

LUST REG 2: Actual: Region: 130 ft.

Facility Id: Not reported

Facility Status: Pollution Characterization

Case Number: 07S1W15M01f How Discovered: Not reported Not reported Leak Cause: Leak Source: Not reported Date Leak Confirmed: Not reported Oversight Program: LUST

Prelim. Site Assesment Wokplan Submitted: Not reported Preliminary Site Assesment Began: 1/6/1988 Pollution Characterization Began: 12/27/1988 Pollution Remediation Plan Submitted: Not reported Date Remediation Action Underway: Not reported Date Post Remedial Action Monitoring Began: Not reported

LUST

EMI HAZNET

CERS

S105033629

Direction Distance Elevation

n Site Database(s) EPA ID Number

TEXACO (Continued) S105033629

LUST:

Name: TEXACO - 3690 STEVENS CREEK
Address: 3690 STEVENS CREEK BLVD.
City,State,Zip: SAN JOSE, CA 95117
Lead Agency: SANTA CLARA COUNTY LOP

Case Type: LUST Cleanup Site

Geo Track: http://geotracker.waterboards.ca.gov/profile_report.asp?global_id=T0608501423

Global Id: T0608501423
Latitude: 37.323074699
Longitude: -121.966005

Status: Open - Verification Monitoring

Status Date: 09/01/2015 Case Worker: AC RB Case Number: 20-015

Local Agency: SANTA CLARA COUNTY LOP

File Location: All Files are on GeoTracker or in the Local Agency Database

Local Case Number: 07S1W15M01f

Potential Media Affect: Other Groundwater (uses other than drinking water)

Potential Contaminants of Concern: Gasoline

Site History:

1985 Subsurface Investigation: In January 1985, Winters Petroleum (Winters) installed an unidentified groundwater monitoring well downgradient of the underground storage tank (UST) complex. Chevron records indicate hydrocarbons were detected during installation; however, no documentation is available regarding the well installation. 1988-1992 Soil and Groundwater Investigations: Groundwater Technology Inc. (GTI) installed monitoring wells MW-1 through MW-3, MW-4A, MW-4B, and MW-5, Additionally, soil borings SB-1, SB-14, SB-14A and monitoring wells MW-8 and MW-10 were installed to further characterize the site. Vapor extraction wells VP-1 through VP-4 were installed adjacent to the UST complex, prior to tank removal. Monitoring wells MW-2, MW-4A and MW-5 were converted to vapor extraction wells. 1990 UST Removal: Between May 14 and June 9, 1990, GTI and Petroleum Engineers removed the USTs, product and vapor lines, and dispenser islands. A maximum total purgeable hydrocarbons (TPH) concentration of 2,800 milligrams per kilogram (mg/kg) was detected in soil samples collected during removal activities. No benzene was detected in any soil sample above laboratory reporting limits. Over-excavation was performed in the vicinity of the former product and vapor lines to depths ranging from approximately 6 to 12 feet below grade (fbg). No TPH was detected above laboratory detection limits in compliance soil samples collected from the bottom of the excavation pits. 1990-1996 Soil Vapor Extraction and Treatment: A soil vapor extraction (SVE) system operated at the site from January 1990 to December 1996. Monitoring wells MW-2, MW-4A, MW-5 and vapor borings VP-1 through VP-7 were used as extraction points. The SVE system reportedly removed approximately 36,300 pounds of petroleum hydrocarbons from the vadose zone beneath the site. 1993 Subsurface Investigation: In 1993, Pacific Environmental Group (Pacific) installed soil borings T-A through T-F to investigate subsurface conditions beneath the former dispenser islands, and installed vapor extraction wells VP-6 and VP-7 for the SVE system. Additionally, Pacific completed an assessment to determine possible off-site petroleum hydrocarbon sources for hydrocarbons reported in monitoring wells MW-7 and MW-9. As part of the investigation, a forensic analyses was performed on light non-aqueous phase liquid (LNAPL) and groundwater samples from wells VP-3, MW-2 and MW-9. Pacific concluded, Evidence including the

Map ID Direction Distance Elevation

Site

MAP FINDINGS

Database(s)

TEXACO (Continued) S105033629

results of forensic analyses of groundwater samples, evaluation of contaminant distribution patterns and the identification of additional potential sources in the vicinity of well MW-9 supports the supposition that petroleum hydrocarbons detected in well MW-9 are not related to activities at the site. 1996 Subsurface Investigation: In 1996, Pacific installed monitoring wells MW-14 and MW-15 to define the vertical extent of hydrocarbons beneath the site. TPH and benzene were detected in soil samples collected from MW-14 between 40 and 90 fbg. 1997 Aguifer Geochemical Analysis: In 1997, Pacific evaluated geochemical data collected during two sampling events in an attempt to differentiate groundwater found in the various water bearing zones at the site. PEG determined the various groundwater zones source is likely the nearby San Tomas Aquino Creek. Pacific also indicated, that based on hydrocarbon distribution in groundwater, the presence of former and existing USTs in the area, groundwater flow direction, and forensic analysis hydrocarbons reported in monitoring well MW-9 likely originate from an offsite source. 2005 Regulatory Response: Secor International Inc. (Secor) prepared a regulatory response which was never submitted to the Santa Clara Valley Water District. The response included rose diagrams for the various water bearing zones, the current status of monitoring well MW-2, and a Department of Water Resources Well Survey. On October 11, 2004, Secor was onsite to attempt to remove the oxygen reducing compound (ORC) sock from monitoring well MW-2 and either repair or replace the well. A bend or break in the well casing was noted approximately 5 to 10 fbg. The well casing was loose from the surface to the bend or break. Woodward Drilling (Woodward) attempted to remove the sock by using a cork screw type apparatus. The cork screw brought up a tennis ball sized clump of silt and clay. Woodward attempted to jet out any material that may be on the ORC sock, the cleaning out process brought up coarse gravel. Upon closer look, the boring logs indicated MW-2 was constructed as a 4 inch monitoring well. However, the clogged well was a 2 inch well. Secor stopped work to determine the conflicting well diameters. On October 12, 2004, Secor located the actual MW-2 inside of a Pacific Gas and Electric (PG&E) utility vault. The 2 inch well, previously identified as well MW-2, is actually monitoring Well 1. Gettler-Ryan (G-R) had mistakenly identified Well 1 for MW-2. Secor notified G-R prior to the annual sampling event of December 2004. Therefore, a replacement well was not installed. 2006 Over-Purge Events: From March 30, 2006 to June 6, 2006, Cambria Environmental Technology Inc. (Cambria, now Conestoga-Rovers & Associates [CRA]) conducted a total of six groundwater over-purge events on monitoring well MW-2 to remediate light non-aqueous phase liquids (LNAPL) detected in well MW-2 between December 2004 and March 2006. Prior to each over-purge event, a groundwater grab sample was collected from MW-2. Each over-purge event was conducted over approximately 6 hours and a minimum of 1,500 gallons of hydrocarbon impacted groundwater was removed by a vacuum truck. Analytical results indicate the over-purge events were successful, with a significant reduction in TPHg and benzene concentrations. A total of 11,400 gallons of groundwater were purged from well MW-2. The interim remedial activities are detailed in CRAs Subsurface Investigation Report dated May 31, 2007. 2007 Well Installation: In April 2007, CRA installed off-site monitoring wells MW-16 and MW-17 to define the downgradient extent of the hydrocarbon plume in the shallow and deeper groundwater bearing zones. Soil samples were collected from each well boring. TPHg was detected at 50 fbg in MW-17 at 1.4 mg/kg.

EDR ID Number

EPA ID Number

Direction Distance

Elevation Site Database(s) EPA ID Number

TEXACO (Continued) S105033629

Benzene was detected in both wells at various depths at concentrations ranging from 0.007 to 0.002 mg/kg. No hydrocarbons are detected in groundwater from these two wells, therefore defining the downgradient extent of dissolved hydrocarbons. Well installations are detailed in CRAs Subsurface Investigation Report dated May 31, 2007. 2008 Soil Vapor Probe Installation: In January 2008, CRA installed permanent soil vapor probes VP-8, VP-9, VP-10, VP-11, and VP-12 to assess the shallow subsurface conditions and the potential for vapor intrusion into buildings on-site. No TPHq, benzene, toluene, ethylbenzene, and xylene (BTEX), methyl-tertiary butyl ether (MTBE), di-isopropyl ether (DIPE), TAME, ethyl tertiary ether (ETBE), tertiary butyl alcohol (TBA), methanol or ethanol were detected in any soil sample. Soil vapor probe installations are detailed in CRAs Soil Vapor Sampling Probe Installation Report dated January 31, 2008. Recurrent FP at this site. Soil contamination is primarily at depths of 40 feet and greater in a clay layer. Active remediation of this layer has not been conducted.

LUST:

Global Id: T0608501423

Contact Type: Local Agency Caseworker

Contact Name: AARON COSTA

Organization Name: SANTA CLARA COUNTY LOP Address: 1555 Berger Drive, Suite 300

City: SAN JOSE

Email: aaron.costa@cep.sccgov.org

Phone Number: 4089181954

Global Id: T0608501423

Contact Type: Regional Board Caseworker
Contact Name: Regional Water Board

Organization Name: SAN FRANCISCO BAY RWQCB (REGION 2)

Address: 1515 CLAY ST SUITE 1400

City: OAKLAND
Email: Not reported
Phone Number: Not reported

LUST:

Global Id: T0608501423
Action Type: ENFORCEMENT
Date: 11/14/2007

Action: Staff Letter - #704111

 Global Id:
 T0608501423

 Action Type:
 ENFORCEMENT

 Date:
 10/01/2010

 Action:
 Staff Letter

 Global Id:
 T0608501423

 Action Type:
 ENFORCEMENT

 Date:
 04/21/2016

 Action:
 Staff Letter

 Global Id:
 T0608501423

 Action Type:
 RESPONSE

 Date:
 07/04/1990

Action: Tank Removal Report / UST Sampling Report

Direction Distance

Elevation Site Database(s) EPA ID Number

TEXACO (Continued) S105033629

 Global Id:
 T0608501423

 Action Type:
 RESPONSE

 Date:
 10/19/1992

Action: Other Report / Document

Global Id: T0608501423
Action Type: RESPONSE
Date: 12/21/2012

Action: Conceptual Site Model

Global Id: T0608501423
Action Type: RESPONSE
Date: 07/23/1991

Action: Other Report / Document

Global Id: T0608501423
Action Type: RESPONSE
Date: 07/30/2019

Action: Monitoring Report - Annually

Global Id: T0608501423
Action Type: RESPONSE
Date: 10/17/2000

Action: CAP/RAP - Other Report

Global Id: T0608501423
Action Type: RESPONSE
Date: 07/13/2007

Action: Other Report / Document

Global Id: T0608501423
Action Type: RESPONSE
Date: 09/12/2005

Action: Other Report / Document

 Global Id:
 T0608501423

 Action Type:
 RESPONSE

 Date:
 08/30/1989

Action: Other Report / Document

 Global Id:
 T0608501423

 Action Type:
 RESPONSE

 Date:
 07/30/2018

Action: Monitoring Report - Semi-Annually

Global Id: T0608501423
Action Type: RESPONSE
Date: 05/07/1990

Action: Monitoring Report - Quarterly

Global Id: T0608501423
Action Type: RESPONSE
Date: 06/03/2005

Action: Other Report / Document

Global Id: T0608501423 Action Type: RESPONSE

Distance

Elevation Site Database(s) EPA ID Number

TEXACO (Continued) S105033629

Date: 12/22/1989

Action: Remedial Progress Report

 Global Id:
 T0608501423

 Action Type:
 RESPONSE

 Date:
 08/06/2019

Action: Email Correspondence

Global Id: T0608501423
Action Type: RESPONSE
Date: 12/27/1988

Action: Preliminary Site Assessment Report

 Global Id:
 T0608501423

 Action Type:
 RESPONSE

 Date:
 03/21/1989

 Action:
 Other Workplan

 Global Id:
 T0608501423

 Action Type:
 RESPONSE

 Date:
 07/14/1999

Action: Other Report / Document

 Global Id:
 T0608501423

 Action Type:
 RESPONSE

 Date:
 04/21/2008

Action: Monitoring Report - Quarterly

Global Id: T0608501423
Action Type: RESPONSE
Date: 10/30/2012

Action: Monitoring Report - Quarterly

 Global Id:
 T0608501423

 Action Type:
 RESPONSE

 Date:
 04/11/1997

Action: Other Report / Document

Global Id: T0608501423
Action Type: RESPONSE
Date: 04/13/2001

Action: CAP/RAP - Feasibility Study Report

 Global Id:
 T0608501423

 Action Type:
 RESPONSE

 Date:
 03/30/1993

Action: Site Assessment Report

 Global Id:
 T0608501423

 Action Type:
 RESPONSE

 Date:
 06/03/2005

Action: Other Report / Document

 Global Id:
 T0608501423

 Action Type:
 RESPONSE

 Date:
 09/21/1988

Action: Soil and Water Investigation Report

Direction Distance

EDR ID Number Elevation Site Database(s) **EPA ID Number**

TEXACO (Continued) S105033629

Global Id: T0608501423 RESPONSE Action Type: 07/12/2012 Date:

Action: Well Installation Report

Global Id: T0608501423 **RESPONSE** Action Type: Date: 09/28/2018

Action: Other Report / Document

Global Id: T0608501423 **ENFORCEMENT** Action Type: Date: 02/19/2008

Action: Staff Letter - #809120

Global Id: T0608501423 **ENFORCEMENT** Action Type: Date: 08/07/2007

Action: Staff Letter - #7076

Global Id: T0608501423 Action Type: **ENFORCEMENT** Date: 06/07/2007

Action: Staff Letter - #7076

T0608501423 Global Id: Action Type: **ENFORCEMENT** Date: 11/22/2011 Action: Staff Letter

Global Id: T0608501423 Action Type: Other Date: 05/18/1990 Action: Leak Stopped

Global Id: T0608501423 Action Type: **RESPONSE** Date: 04/30/2012

Action: Monitoring Report - Semi-Annually

Global Id: T0608501423 Action Type: **RESPONSE** Date: 01/01/1985 Action: Correspondence

Global Id: T0608501423 Action Type: **RESPONSE** Date: 07/02/1985

Action: Unauthorized Release Form

T0608501423 Global Id: Action Type: **RESPONSE** Date: 03/12/2012

Action: CAP/RAP - Other Report - Regulator Responded

Global Id: T0608501423 Action Type: **RESPONSE**

Direction Distance

EDR ID Number Elevation Site Database(s) **EPA ID Number**

TEXACO (Continued) S105033629

Date: 07/13/2012

CAP/RAP - Other Report - Regulator Responded Action:

Global Id: T0608501423 Action Type: **RESPONSE** 03/05/2013 Date:

Action: Soil and Water Investigation Workplan - Regulator Responded

Global Id: T0608501423 Action Type: **RESPONSE** 02/27/2015 Date:

Soil and Water Investigation Workplan - Regulator Responded Action:

Global Id: T0608501423 Action Type: **RESPONSE** Date: 01/08/2015

Action: Correspondence - Regulator Responded

Global Id: T0608501423 **RESPONSE** Action Type: Date: 07/16/2015

Action: Request for Closure - Regulator Responded

Global Id: T0608501423 Action Type: REMEDIATION Date: 06/13/1990 Action: Excavation

T0608501423 Global Id: REMEDIATION Action Type: 01/31/1990 Date:

Action: Soil Vapor Extraction (SVE)

Global Id: T0608501423 REMEDIATION Action Type: Date: 12/20/2004

Action: Free Product Removal

T0608501423 Global Id: Action Type: REMEDIATION Date: 01/27/2010

Action: In Situ Biological Treatment

Global Id: T0608501423 Action Type: REMEDIATION Date: 01/20/1989

Action: Free Product Removal

Global Id: T0608501423 Action Type: REMEDIATION Date: 08/28/2007

Action: Free Product Removal

Global Id: T0608501423 Action Type: REMEDIATION 03/10/2008 Date:

Action: Pump & Treat (P&T) Groundwater

Direction Distance

EDR ID Number Elevation Site Database(s) **EPA ID Number**

TEXACO (Continued) S105033629

Global Id: T0608501423 REMEDIATION Action Type: Date: 03/30/2006

Action: Pump & Treat (P&T) Groundwater

Global Id: T0608501423 REMEDIATION Action Type: Date: 02/01/1990

Action: Free Product Removal

Global Id: T0608501423 Action Type: REMEDIATION Date: 10/29/2014

Action: Free Product Removal

Global Id: T0608501423 **ENFORCEMENT** Action Type: 06/08/1988 Date:

Action: Notice of Responsibility - #39573

Global Id: T0608501423 **ENFORCEMENT** Action Type: Date: 02/23/2004

Action: Staff Letter - #44645

Global Id: T0608501423 Action Type: **ENFORCEMENT** Date: 02/17/2005

Action: Staff Letter - #46491

Global Id: T0608501423 Action Type: **ENFORCEMENT** Date: 09/01/2005

Action: Warning Letter - #50109

Global Id: T0608501423 Action Type: **ENFORCEMENT** Date: 10/17/2005

Staff Letter - #507110 Action:

Global Id: T0608501423 Action Type: **ENFORCEMENT** Date: 03/15/2012 Action: Staff Letter

Global Id: T0608501423 Action Type: **ENFORCEMENT** Date: 12/11/2015 Action: Staff Letter

T0608501423 Global Id: Action Type: **ENFORCEMENT** 09/23/2015 Date: Action: Staff Letter

Global Id: T0608501423 Action Type: **RESPONSE**

Direction Distance Elevation

tance EDR ID Number vation Site Database(s) EPA ID Number

TEXACO (Continued) S105033629

Date: 07/17/2015

Action: Pilot Study / Treatability Workplan

 Global Id:
 T0608501423

 Action Type:
 ENFORCEMENT

 Date:
 01/11/2013

 Action:
 Staff Letter

 Global Id:
 T0608501423

 Action Type:
 ENFORCEMENT

 Date:
 06/08/2012

 Action:
 Staff Letter

 Global Id:
 T0608501423

 Action Type:
 ENFORCEMENT

 Date:
 07/30/2012

 Action:
 Staff Letter

 Global Id:
 T0608501423

 Action Type:
 ENFORCEMENT

 Date:
 07/23/2013

 Action:
 Staff Letter

 Global Id:
 T0608501423

 Action Type:
 ENFORCEMENT

 Date:
 03/01/2013

 Action:
 Staff Letter

 Global Id:
 T0608501423

 Action Type:
 ENFORCEMENT

 Date:
 05/03/2018

 Action:
 Staff Letter

 Global Id:
 T0608501423

 Action Type:
 RESPONSE

 Date:
 12/31/2012

Action: Conceptual Site Model

Global Id: T0608501423
Action Type: RESPONSE
Date: 10/30/2013

Action: Monitoring Report - Semi-Annually

 Global Id:
 T0608501423

 Action Type:
 RESPONSE

 Date:
 04/30/2013

Action: Monitoring Report - Semi-Annually

 Global Id:
 T0608501423

 Action Type:
 RESPONSE

 Date:
 03/21/2014

Action: Soil and Water Investigation Report

 Global Id:
 T0608501423

 Action Type:
 ENFORCEMENT

 Date:
 02/25/2009

 Action:
 Staff Letter

Direction Distance

EDR ID Number Elevation Site Database(s) **EPA ID Number**

TEXACO (Continued) S105033629

Global Id: T0608501423 **ENFORCEMENT** Action Type: 09/17/2008 Date: Action: Staff Letter

Global Id: T0608501423 Action Type: **ENFORCEMENT** Date: 12/29/2014

Action: Clean Up Fund - Case Closure Review Summary Report (RSR)

Global Id: T0608501423 **ENFORCEMENT** Action Type: Date: 06/30/2017

Action: **Email Correspondence**

Global Id: T0608501423 Other Action Type: 07/02/1985 Date: Action: Leak Reported

Global Id: T0608501423 **RESPONSE** Action Type: Date: 04/30/2008

Action: Monitoring Report - Quarterly

Global Id: T0608501423 Action Type: **RESPONSE** Date: 07/30/2008

Action: Monitoring Report - Quarterly

Global Id: T0608501423 Action Type: **RESPONSE** Date: 01/30/2008

Action: Monitoring Report - Quarterly

Global Id: T0608501423 Action Type: **ENFORCEMENT** Date: 10/16/2012 Action: Staff Letter

T0608501423 Global Id: Action Type: **ENFORCEMENT** Date: 11/12/2013 Action: Staff Letter

Global Id: T0608501423 Action Type: **ENFORCEMENT** Date: 04/18/2018

Action: **Email Correspondence**

T0608501423 Global Id: Action Type: **ENFORCEMENT** 06/03/2005 Date: Action: Other Report

Global Id: T0608501423 Action Type: **RESPONSE**

MAP FINDINGS Map ID Direction

Distance

EDR ID Number Elevation Site Database(s) **EPA ID Number**

TEXACO (Continued) S105033629

Date: 01/30/2009

Monitoring Report - Quarterly Action:

Global Id: T0608501423 Action Type: **RESPONSE** 05/29/2009 Date:

CAP/RAP - Other Report Action:

Global Id: T0608501423 Action Type: **RESPONSE** Date: 03/24/2004

Action: Soil and Water Investigation Workplan

Global Id: T0608501423 Action Type: **RESPONSE** Date: 10/30/2008

Action: Monitoring Report - Quarterly

Global Id: T0608501423 **RESPONSE** Action Type: Date: 07/30/2007

Monitoring Report - Quarterly Action:

Global Id: T0608501423 **RESPONSE** Action Type: Date: 07/31/2007

Action: Other Report / Document

T0608501423 Global Id: Action Type: **RESPONSE** 01/31/2008 Date:

Action: Other Report / Document

Global Id: T0608501423 **RESPONSE** Action Type: 04/30/2014 Date:

Action: Monitoring Report - Semi-Annually

Global Id: T0608501423 **RESPONSE** Action Type: Date: 07/17/2015

Action: CAP/RAP - Other Report

Global Id: T0608501423 Action Type: **ENFORCEMENT** Date: 06/03/2009 Action: Staff Letter

Global Id: T0608501423 Action Type: **ENFORCEMENT** 06/03/2009 Date: Action: Staff Letter

Global Id: T0608501423 **ENFORCEMENT** Action Type: Date: 01/17/2014 Action: Staff Letter

Direction Distance Flevation

Elevation Site Database(s) EPA ID Number

TEXACO (Continued) S105033629

 Global Id:
 T0608501423

 Action Type:
 ENFORCEMENT

 Date:
 03/04/2015

 Action:
 Staff Letter

 Global Id:
 T0608501423

 Action Type:
 ENFORCEMENT

 Date:
 08/17/2018

 Action:
 Staff Letter

 Global Id:
 T0608501423

 Action Type:
 RESPONSE

 Date:
 12/01/2009

Action: CAP/RAP - Other Report

Global Id: T0608501423
Action Type: RESPONSE
Date: 10/30/2010

Action: Monitoring Report - Semi-Annually

Global Id: T0608501423
Action Type: RESPONSE
Date: 04/30/2010

Action: Monitoring Report - Semi-Annually

Global Id: T0608501423
Action Type: RESPONSE
Date: 10/30/2009

Action: Monitoring Report - Semi-Annually

Global Id: T0608501423
Action Type: RESPONSE
Date: 10/30/2007

Action: Monitoring Report - Quarterly

 Global Id:
 T0608501423

 Action Type:
 RESPONSE

 Date:
 03/30/2005

Action: Other Report / Document

 Global Id:
 T0608501423

 Action Type:
 RESPONSE

 Date:
 07/28/2006

Action: Soil and Water Investigation Report

Global Id: T0608501423
Action Type: RESPONSE
Date: 01/30/2006

Action: Monitoring Report - Quarterly

 Global Id:
 T0608501423

 Action Type:
 RESPONSE

 Date:
 09/30/2005

Action: Other Report / Document

Global Id: T0608501423 Action Type: RESPONSE **EDR ID Number**

Direction Distance

EDR ID Number Elevation Site Database(s) **EPA ID Number**

TEXACO (Continued) S105033629

Date: 01/30/2015

Monitoring Report - Quarterly Action:

Global Id: T0608501423 Action Type: **ENFORCEMENT** Date: 07/30/2009 Action: Staff Letter

Global Id: T0608501423 Action Type: **ENFORCEMENT** Date: 01/26/2010

Notification - Public Notice of ROD/RAP/CAP Action:

Global Id: T0608501423 Action Type: **ENFORCEMENT** Date: 06/05/2019 Action: Staff Letter

Global Id: T0608501423 **RESPONSE** Action Type: Date: 04/30/2009

Monitoring Report - Quarterly Action:

Global Id: T0608501423 **RESPONSE** Action Type: Date: 08/14/2009

Action: Pilot Study / Treatability Workplan

T0608501423 Global Id: Action Type: **RESPONSE** 04/26/2010 Date: Action: Other Workplan

Global Id: T0608501423 **RESPONSE** Action Type: 10/30/2010 Date:

Action: Remedial Progress Report

Global Id: T0608501423 RESPONSE Action Type: Date: 07/30/2010

Action: Remedial Progress Report

Global Id: T0608501423 **RESPONSE** Action Type: Date: 01/30/2011

Action: Remedial Progress Report

Global Id: T0608501423 Action Type: **RESPONSE** Date: 04/30/2015

Action: Monitoring Report - Semi-Annually

Global Id: T0608501423 Action Type: RESPONSE Date: 10/30/2014

Action: Monitoring Report - Semi-Annually Map ID MAP FINDINGS
Direction

Distance Elevation

tion Site Database(s) EPA ID Number

TEXACO (Continued) S105033629

 Global Id:
 T0608501423

 Action Type:
 ENFORCEMENT

 Date:
 11/10/2010

 Action:
 Staff Letter

 Global Id:
 T0608501423

 Action Type:
 ENFORCEMENT

 Date:
 03/08/2010

 Action:
 Staff Letter

 Global Id:
 T0608501423

 Action Type:
 ENFORCEMENT

 Date:
 04/26/2010

 Action:
 Staff Letter

 Global Id:
 T0608501423

 Action Type:
 ENFORCEMENT

 Date:
 11/03/2014

 Action:
 Staff Letter

 Global Id:
 T0608501423

 Action Type:
 ENFORCEMENT

 Date:
 01/13/2015

 Action:
 Staff Letter

 Global Id:
 T0608501423

 Action Type:
 Other

 Date:
 01/17/1985

 Action:
 Leak Discovery

Global Id: T0608501423
Action Type: RESPONSE
Date: 07/30/2014

Action: Monitoring Report - Quarterly

 Global Id:
 T0608501423

 Action Type:
 RESPONSE

 Date:
 01/29/2016

Action: Other Report / Document

 Global Id:
 T0608501423

 Action Type:
 ENFORCEMENT

 Date:
 09/01/2015

 Action:
 Staff Letter

Global Id: T0608501423
Action Type: RESPONSE
Date: 10/25/2010

Action: Remedial Progress Report

 Global Id:
 T0608501423

 Action Type:
 RESPONSE

 Date:
 04/30/2011

Action: Remedial Progress Report

Global Id: T0608501423 Action Type: RESPONSE **EDR ID Number**

Direction Distance Elevation

stance EDR ID Number evation Site Database(s) EPA ID Number

TEXACO (Continued) \$105033629

Date: 04/30/2011

Action: Monitoring Report - Semi-Annually

Global Id: T0608501423
Action Type: RESPONSE
Date: 10/30/2011

Action: Monitoring Report - Semi-Annually

 Global Id:
 T0608501423

 Action Type:
 RESPONSE

 Date:
 09/13/2019

Action: CAP/RAP - Other Report

 Global Id:
 T0608501423

 Action Type:
 RESPONSE

 Date:
 06/30/2016

Action: Well Destruction Report

 Global Id:
 T0608501423

 Action Type:
 RESPONSE

 Date:
 11/30/2015

Action: Interim Remedial Action Plan

 Global Id:
 T0608501423

 Action Type:
 RESPONSE

 Date:
 10/15/2015

Action: Other Report / Document

LUST:

Global Id: T0608501423

Status: Open - Case Begin Date

Status Date: 01/17/1985

Global Id: T0608501423

Status: Open - Site Assessment

Status Date: 01/06/1988

Global Id: T0608501423
Status: Open - Remediation

Status Date: 01/27/2010

Global Id: T0608501423

Status: Open - Verification Monitoring

Status Date: 03/23/2010

Global Id: T0608501423

Status: Open - Site Assessment

Status Date: 03/01/2013

Global Id: T0608501423

Status: Open - Verification Monitoring

Status Date: 09/01/2015

HIST LUST SANTA CLARA: Name: Texaco

Direction Distance

Elevation Site Database(s) EPA ID Number

TEXACO (Continued) S105033629

Address: 3690 Stevens Creek Blvd

City: San Jose Region: SANTA CLARA

Region Code: 2

SCVWD ID: 07S1W15M01 Oversite Agency: SCVWD

Date Listed: 1986-01-01 00:00:00
Closed Date: Not reported

HIST UST:

Name: TEXACO

Address: 3690 STEVENS CREEK BLVD AND BOYN

City, State, Zip: SAN JOSE, CA 95128

File Number: 00020992

URL: http://geotracker.waterboards.ca.gov/ustpdfs/pdf/00020992.pdf

Region: Not reported Facility ID: Not reported Facility Type: Not reported Other Type: Not reported Not reported Contact Name: Telephone: Not reported Owner Name: Not reported Owner Address: Not reported Owner City, St, Zip: Not reported Not reported Total Tanks:

Not reported Tank Num: Container Num: Not reported Year Installed: Not reported Tank Capacity: Not reported Tank Used for: Not reported Type of Fuel: Not reported Container Construction Thickness: Not reported Leak Detection: Not reported

Click here for Geo Tracker PDF:

CORTESE:

Name: TEXACO - 3690 STEVENS CREEK Address: 3690 STEVENS CREEK BLVD.

City, State, Zip: SAN JOSE, CA 95117

Region: CORTESE
Envirostor Id: Not reported
Global ID: T0608501423
Site/Facility Type: LUST CLEANUP SITE

Cleanup Status: OPEN - VERIFICATION MONITORING

Status Date: Not reported Site Code: Not reported Latitude: Not reported Not reported Longitude: Owner: Not reported Enf Type: Not reported Swat R: Not reported Flag: active Order No: Not reported Waste Discharge System No: Not reported **EDR ID Number**

Direction Distance

Elevation Site Database(s) EPA ID Number

TEXACO (Continued) S105033629

Effective Date:

Region 2:

WID Id:

Solid Waste Id No:

Waste Management Uit Name:

File Name:

Not reported

Not reported

Not reported

Not reported

Active Open

EMI:

Name: TEXACO C/O PACIFIC ENVIRONMENT

Address: 3690 STEVENS CREEK BLVD

City,State,Zip: SAN JOSE, CA 95117

 Year:
 1997

 County Code:
 43

 Air Basin:
 SF

 Facility ID:
 4058

 Air District Name:
 BA

 SIC Code:
 5541

Air District Name:

Community Health Air Pollution Info System:

Consolidated Emission Reporting Rule:

BAY AREA AQMD

Not reported

Not reported

Total Organic Hydrocarbon Gases Tons/Yr: 1
Reactive Organic Gases Tons/Yr: 0
Carbon Monoxide Emissions Tons/Yr: 0
NOX - Oxides of Nitrogen Tons/Yr: 0
SOX - Oxides of Sulphur Tons/Yr: 0
Particulate Matter Tons/Yr: 0

Part. Matter 10 Micrometers and Smllr Tons/Yr:0

Name: TEXACO C/O PACIFIC ENVIRONMENT

Address: 3690 STEVENS CREEK BLVD

City,State,Zip: SAN JOSE, CA 95117

 Year:
 1998

 County Code:
 43

 Air Basin:
 SF

 Facility ID:
 4058

 Air District Name:
 BA

 SIC Code:
 5541

Air District Name: BAY AREA AQMD
Community Health Air Pollution Info System: Not reported
Consolidated Emission Reporting Rule: Not reported

Total Organic Hydrocarbon Gases Tons/Yr:

Reactive Organic Gases Tons/Yr:

Carbon Monoxide Emissions Tons/Yr:

0

NOX - Oxides of Nitrogen Tons/Yr:

0

SOX - Oxides of Sulphur Tons/Yr:

0

Particulate Matter Tons/Yr:

0

Part. Matter 10 Micrometers and Smllr Tons/Yr:0

HAZNET:

Name: TEXACO DOWNSTREAM PROPERTIES INC 211190

Address: 3690 STEVENS CREEK BLVD

City, State, Zip: SAN JOSE, CA 95117

Year: 2017

GEPAID: CAP000271528 Contact: JOCKO RODRIGUEZ

Telephone: 8773866044

EDR ID Number

Direction Distance

EDR ID Number Elevation Site Database(s) **EPA ID Number**

TEXACO (Continued) S105033629

Mailing Name: Not reported PO BOX 6004 Mailing Address:

SAN RAMON, CA 94583 Mailing City, St, Zip:

Gen County: Santa Clara TSD EPA ID: UTD981552177

TSD County: 99 Tons: 0.025

CA Waste Code: 122-Alkaline solution without metals pH >= 12.5

H040-Incineration--Thermal Destruction Other Than Use As A Fuel Method:

Facility County: Santa Clara

CERS:

TEXACO - 3690 STEVENS CREEK Name: Address: 3690 STEVENS CREEK BLVD.

City,State,Zip: SAN JOSE, CA 95117

Site ID: 221704 CERS ID: T0608501423

CERS Description: Leaking Underground Storage Tank Cleanup Site

Affiliation:

Affiliation Type Desc: Regional Board Caseworker

Entity Name: Regional Water Board - SAN FRANCISCO BAY RWQCB (REGION 2)

Entity Title: Not reported

Affiliation Address: 1515 CLAY ST SUITE 1400

Affiliation City: OAKLAND Affiliation State: CA Affiliation Country:

Not reported Affiliation Zip: Not reported Affiliation Phone: Not reported

Local Agency Caseworker Affiliation Type Desc:

Entity Name: AARON COSTA - SANTA CLARA COUNTY LOP

Entity Title: Not reported

Affiliation Address: 1555 Berger Drive, Suite 300

SAN JOSE Affiliation City:

Affiliation State: CA

Affiliation Country: Not reported Affiliation Zip: Not reported 4089181954 Affiliation Phone:

TEXACO DOWNSTREAM #211190 RCRA NonGen / NLR 1024803701 **3690 STEVENS CREEK BLVD** CAL000254302

ENE 1/8-1/4 SAN JOSE, CA 95117

0.153 mi.

N88

809 ft. Site 2 of 6 in cluster N Relative: RCRA NonGen / NLR:

Lower Date form received by agency: 2002-06-20 00:00:00.0

Facility name: TEXACO DOWNSTREAM #211190 Actual: Facility address: 130 ft.

3690 STEVENS CREEK BLVD SAN JOSE, CA 95117-1252

EPA ID: CAL000254302

Mailing address: PO BOX 6004 SAN RAMON, CA 94583-0000

Contact: KWAME AWUKU

6001 BOLLINGER CANYON RD. Contact address:

SAN RAMON, CA 94583

Direction Distance

Elevation Site Database(s) EPA ID Number

TEXACO DOWNSTREAM #211190 (Continued)

1024803701

EDR ID Number

Contact country: Not reported 877-386-6044

Contact email: NAWTDESK@CHEVRON.COM

EPA Region: 09

Classification: Non-Generator

Description: Handler: Non-Generators do not presently generate hazardous waste

Owner/Operator Summary:

Owner/operator name: KWAME AWUKU

Owner/operator address: 6001 BOLLINGER CANYON RD.

SAN RAMON, CA 94583

Owner/operator country: Not reported 877-386-6044 Owner/operator telephone: Owner/operator email: Not reported Owner/operator fax: Not reported Owner/operator extension: Not reported Legal status: Other Owner/Operator Type: Operator Owner/Op start date: Not reported Owner/Op end date: Not reported

Owner/operator name: CHEVRON CANAL WATER DIST

Owner/operator address: PO BOX 6004

SAN RAMON, CA 94583

Owner/operator country: Not reported Owner/operator telephone: 877-386-6044 Owner/operator email: Not reported Owner/operator fax: Not reported Owner/operator extension: Not reported Legal status: Other Owner/Operator Type: Owner Owner/Op start date: Not reported Owner/Op end date: Not reported

Handler Activities Summary:

U.S. importer of hazardous waste: No Mixed waste (haz. and radioactive): No Recycler of hazardous waste: No Transporter of hazardous waste: Yes Treater, storer or disposer of HW: Nο Underground injection activity: No On-site burner exemption: No Furnace exemption: No Used oil fuel burner: No Used oil processor: No User oil refiner: No Used oil fuel marketer to burner: No Used oil Specification marketer: No Used oil transfer facility: No Used oil transporter: No

Violation Status: No violations found

Direction Distance

EDR ID Number Elevation Site Database(s) **EPA ID Number**

L89 **KEYSTONE AUTO SERVICE** CERS HAZ WASTE S113095198 NE

2525 KEYSTONE AVE HAZNET N/A

1/8-1/4 SANTA CLARA, CA 95051 **CERS**

0.158 mi.

832 ft. Site 5 of 6 in cluster L **CERS HAZ WASTE:** Relative:

Lower KEYSTONE AUTO SERVICE Name: Address: 2525 KEYSTONE AVE Actual: City,State,Zip: SANTA CLARA, CA 95051 127 ft.

Site ID: 41588 CERS ID: 10085011

CERS Description: Hazardous Waste Generator

HAZNET:

KEYSTONE AUTO SERVICE Name: 2525 KEYSTONE AVE Address: SANTA CLARA, CA 950510000 City, State, Zip:

Year: 2017

GEPAID: CAL000179782 Contact: **DECKARD PHAM** Telephone: 4082467708 Mailing Name: Not reported

Mailing Address: 2525 KEYSTONE AVE Mailing City, St, Zip: SANTA CLARA, CA 950510000

Gen County: Santa Clara TSD EPA ID: CAD059494310 TSD County: Santa Clara Tons: 0.16

CA Waste Code: 223-Unspecified oil-containing waste

H141-Storage, Bulking, And/Or Transfer Off Site--No Treatment/Reovery Method:

(H010-H129) Or (H131-H135)

Facility County: Santa Clara

KEYSTONE AUTO SERVICE Name: Address: 2525 KEYSTONE AVE

City,State,Zip: SANTA CLARA, CA 950510000

Year: 2006

GEPAID: CAL000179782 Contact: **DECKARD PHAM** 4082467708 Telephone: Mailing Name: Not reported

Mailing Address: 2525 KEYSTONE AVE

Mailing City, St, Zip: SANTA CLARA, CA 950510000

Gen County: Santa Clara TSD EPA ID: CAD980887418 TSD County: Alameda Tons: 0.18765

CA Waste Code: 223-Unspecified oil-containing waste

H141-Storage, Bulking, And/Or Transfer Off Site--No Treatment/Reovery Method:

(H010-H129) Or (H131-H135)

Facility County: Santa Clara

CERS:

Name: KEYSTONE AUTO SERVICE Address: 2525 KEYSTONE AVE City, State, Zip: SANTA CLARA, CA 95051

Site ID: 41588

Direction Distance

Elevation Site Database(s) EPA ID Number

KEYSTONE AUTO SERVICE (Continued)

S113095198

EDR ID Number

CERS ID: 10085011

CERS Description: Chemical Storage Facilities

Coordinates:

Site ID: 41588

Facility Name: KEYSTONE AUTO SERVICE

Env Int Type Code: HWG
Program ID: 10085011
Coord Name: Not reported
Ref Point Type Desc: Unknown
Latitude: 37.325020
Longitude: -121.966904

Affiliation:

Affiliation Type Desc: Identification Signer Entity Name: Identification Signer Pham Deckard

Entity Title: Owner

Affiliation Address: Not reported

Affiliation City: Not reported

Affiliation State: Not reported

Affiliation Country: Not reported

Affiliation Zip: Not reported

Affiliation Phone: Not reported

Affiliation Type Desc: Parent Corporation

Entity Name: KEYSTONE AUTO SERVICE

Entity Title: Not reported
Affiliation Address: Not reported
Affiliation City: Not reported
Affiliation State: Not reported
Affiliation Country: Not reported
Affiliation Zip: Not reported
Affiliation Phone: Not reported

Affiliation Type Desc: CUPA District

Entity Name: Santa Clara City Fire Dept

Entity Title: Not reported
Affiliation Address: 1675 Lincoln Street
Affiliation City: Santa Clara

Affiliation State: CA

Affiliation Country: Not reported Affiliation Zip: 95050

Affiliation Phone: (408) 615-4970

Affiliation Type Desc: Document Preparer

Entity Name: Kim Pham **Entity Title:** Not reported Affiliation Address: Not reported Affiliation City: Not reported Affiliation State: Not reported Not reported Affiliation Country: Affiliation Zip: Not reported Affiliation Phone: Not reported

Affiliation Type Desc: Facility Mailing Address
Entity Name: Mailing Address
Entity Title: Not reported

Direction Distance

Elevation Site Database(s) **EPA ID Number**

KEYSTONE AUTO SERVICE (Continued)

S113095198

EDR ID Number

Affiliation Address: 2525 Keystone Ave

Affiliation City: Santa Clara

Affiliation State: CA

Affiliation Country: Not reported Affiliation Zip: 95051 Affiliation Phone: Not reported

Affiliation Type Desc: Operator Entity Name: Deckard T. Pham **Entity Title:** Not reported Affiliation Address: Not reported Affiliation City: Not reported Affiliation State: Not reported Affiliation Country: Not reported Affiliation Zip: Not reported Affiliation Phone: (408) 246-7708

Affiliation Type Desc: **Environmental Contact**

Entity Name: Kim Pham Entity Title: Not reported Affiliation Address: 2525 Keystone Ave Affiliation City: Santa Clara

Affiliation State: CA

Affiliation Country: Not reported Affiliation Zip: 95151 Affiliation Phone: Not reported

Affiliation Type Desc: Legal Owner **Entity Name:** Deckard T. Pham Entity Title: Not reported Affiliation Address: 2525 Keystone Ave Santa Clara

Affiliation City:

Affiliation State: CA **United States** Affiliation Country:

95051 Affiliation Zip:

Affiliation Phone: (408) 246-7708

L90 **KEYSTONE AUTO SERVICE** RCRA NonGen / NLR ΝE **2525 KEYSTONE AVE** SANTA CLARA, CA 95051

1/8-1/4 0.158 mi.

Relative:

832 ft. Site 6 of 6 in cluster L

RCRA NonGen / NLR:

Lower Date form received by agency: 1997-09-16 00:00:00.0 KEYSTONE AUTO SERVICE Facility name: Actual: 2525 KEYSTONE AVE Facility address: 127 ft.

SANTA CLARA, CA 95051-0000

EPA ID: CAL000179782 Contact: DECKARD PHAM 2525 KEYSTONE AVE Contact address:

SANTA CLARA, CA 95051-0000

Contact country: Not reported Contact telephone: 408-246-7708

KEYSTONEAUTOSERVICE@PACBELL.NET Contact email:

EPA Region: 09

Classification: Non-Generator 1024796806

CAL000179782

Map ID MAP FINDINGS
Direction

Distance Elevation S

Site Database(s) EPA ID Number

KEYSTONE AUTO SERVICE (Continued)

1024796806

EDR ID Number

Description: Handler: Non-Generators do not presently generate hazardous waste

Owner/Operator Summary:

Owner/operator name: DECKARD PHAM
Owner/operator address: 2525 KEYSTONE AVE
SANTA CLARA, CA 95051

Owner/operator country: Not reported Owner/operator telephone: 408-246-7708 Owner/operator email: Not reported Owner/operator fax: Not reported Owner/operator extension: Not reported Other Legal status: Owner/Operator Type: Owner Owner/Op start date: Not reported Owner/Op end date: Not reported

Owner/operator name: DECKARD PHAM
Owner/operator address: 2525 KEYSTONE AVE

SANTA CLARA, CA 95051

Owner/operator country: Not reported 408-246-7708 Owner/operator telephone: Owner/operator email: Not reported Owner/operator fax: Not reported Owner/operator extension: Not reported Legal status: Other Owner/Operator Type: Operator Not reported Owner/Op start date: Owner/Op end date: Not reported

Handler Activities Summary:

U.S. importer of hazardous waste: No Mixed waste (haz. and radioactive): No Recycler of hazardous waste: No Transporter of hazardous waste: Yes Treater, storer or disposer of HW: No Underground injection activity: No On-site burner exemption: No Furnace exemption: No Used oil fuel burner: No No Used oil processor: User oil refiner: No Used oil fuel marketer to burner: No Used oil Specification marketer: No Used oil transfer facility: No Used oil transporter: No

Violation Status: No violations found

Direction Distance

Elevation Site Database(s) **EPA ID Number**

O91 FRONTIER FORD CUPA Listings S121470609

N/A

EDR ID Number

NE **3701 STEVENS CREEK BL** 1/8-1/4 SANTA CLARA, CA 95051

0.158 mi.

833 ft. Site 1 of 3 in cluster O

Relative: CUPA SANTA CLARA: Lower Name:

3701 STEVENS CREEK BL Address: Actual: City,State,Zip: SANTA CLARA, CA 95051 128 ft.

Region: SANTA CLARA

PE#: 2207

Program Description: GENERATES 25 TO <50 TONS/YR

Latitude: 37.323433 -121.965573 Longitude: Record ID: PR0312978 Facility ID: FA0212470

FRONTIER FORD

S106922670 **O92 ANDERSON BEHEL SWEEPS UST** N/A

NE 3701 STEVENS CREEK BLVD./4355 STEVENS CREEK BLVD.

1/8-1/4 SANTA CLARA, CA 95051

0.158 mi.

833 ft. Site 2 of 3 in cluster O

SWEEPS UST: Relative:

Lower ANDERSON BEHEL Name:

Address: 3701 STEVENS CREEK BLVD./4355 STEVENS CREEK BLVD. Actual:

City: SANTA CLARA 128 ft.

Status: Active Comp Number: 41840 Number:

Board Of Equalization: Not reported Referral Date: 10-17-90 Action Date: 10-17-90 Created Date: 10-17-90 Not reported Owner Tank Id: SWRCB Tank Id: Not reported Tank Status: Not reported Capacity: Not reported Active Date: Not reported Tank Use: Not reported STG: Not reported Content: Not reported Number Of Tanks: Not reported

Direction Distance

Elevation Site Database(s) EPA ID Number

O93 FFBH MOTORS LLC DBA FRONTIER FORD RCRA-SQG 1000322337
NE 3701 STEVENS CREEK BLVD LUST CAD981170822

NE 3701 STEVENS CREEK BLVD 1/8-1/4 SANTA CLARA, CA 95051

1/8-1/4 SANTA CLARA, CA 95051 UST 0.158 mi.

0.158 mi. AST 833 ft. Site 3 of 3 in cluster O CERS HAZ WASTE

Relative:
Lower
Actual:
128 ft.

SWEEPS UST
HIST UST
CA FID UST
CERS TANKS
FINDS

ECHO HAZNET CERS **EDR ID Number**

RCRA-SQG:

Date form received by agency: 2015-01-16 00:00:00.0

Facility name: FFBH MOTORS LLC DBA FRONTIER FORD

Facility address: 3701 STEVENS CREEK BLVD

SANTA CLARA, CA 95051

EPA ID: CAD981170822 Contact: RUSS ARONSON

Contact address: 3701 STEVENS CREEK BLVD

SANTA CLARA, CA 95051

Contact country: US

Contact telephone: 877-250-6044

Contact email: RARONSON@VTAIG.COM

EPA Region: 09

Classification: Small Small Quantity Generator

Description: Handler: generates more than 100 and less than 1000 kg of hazardous

waste during any calendar month and accumulates less than 6000 kg of hazardous waste at any time; or generates 100 kg or less of hazardous waste during any calendar month, and accumulates more than 1000 kg of

hazardous waste at any time

Owner/Operator Summary:

Owner/operator name: FFBH DEVELOPMENT INC
Owner/operator address: 3701 STEVENS CREEK BLVD
SANTA CLARA, CA 95051

Owner/operator country: US

Owner/operator telephone:
Owner/operator email:
Owner/operator fax:
Owner/operator extension:
Legal status:
Owner/Operator Type:

Not reported
Not reported
Private
Owner

Owner/Op start date: 2015-02-02 00:00:00.0

Owner/Op end date: Not reported

Owner/operator name: NOT REQUIRED Owner/operator address: NOT REQUIRED

NOT REQUIRED, ME 99999

Owner/operator country: Not reported
Owner/operator telephone: 415-555-1212
Owner/operator email: Not reported
Owner/operator fax: Not reported
Owner/operator extension: Not reported
Legal status: Private
Owner/Operator Type: Operator

Owner/Operator Type: Operator
Owner/Op start date: Not reported

Direction Distance

Elevation Site Database(s) EPA ID Number

FFBH MOTORS LLC DBA FRONTIER FORD (Continued)

1000322337

EDR ID Number

Owner/Op end date: Not reported

Owner/operator name: FFBH MOTORS LLC
Owner/operator address: Not reported

Not reported

Owner/operator country: US

Owner/operator telephone: Not reported Owner/operator email: Not reported Owner/operator fax: Not reported Owner/operator extension: Not reported Legal status: Private Owner/Operator Type: Operator

Owner/Op start date: 2015-02-02 00:00:00.0

Owner/Op end date: Not reported

Handler Activities Summary:

U.S. importer of hazardous waste: No Mixed waste (haz. and radioactive): No Recycler of hazardous waste: No Transporter of hazardous waste: No Treater, storer or disposer of HW: Nο Underground injection activity: No On-site burner exemption: No Furnace exemption: No Used oil fuel burner: No Used oil processor: No User oil refiner: No Used oil fuel marketer to burner: No Used oil Specification marketer: No Used oil transfer facility: No Used oil transporter: No

Historical Generators:

Date form received by agency: 1996-09-01 00:00:00.0
Site name: FRONTIER FORD
Classification: Large Quantity Generator

Date form received by agency: 1996-09-01 00:00:00.0
Site name: FRONTIER FORD
Classification: Small Quantity Generator

Date form received by agency: 1986-01-21 00:00:00.0
Site name: FRONTIER FORD
Classification: Large Quantity Generator

Hazardous Waste Summary:

Waste code: D001

Waste name: IGNITABLE WASTE

Violation Status: No violations found

LUST REG 2:

Region: 2
Facility Id: 43-0617
Facility Status: Case Closed

Direction Distance

Elevation Site Database(s) EPA ID Number

FFBH MOTORS LLC DBA FRONTIER FORD (Continued)

1000322337

EDR ID Number

Case Number: 43-0617
How Discovered: Tank Closure
Leak Cause: Structure Failure

Leak Source: Tank
Date Leak Confirmed: Not reported
Oversight Program: LUST

Prelim. Site Assesment Wokplan Submitted:
Preliminary Site Assesment Began:
Pollution Characterization Began:
Pollution Remediation Plan Submitted:
Date Remediation Action Underway:
Not reported

LUST:

Name: FRONTIER FORD

Address: 3701 STEVENS CREEK BLVD City, State, Zip: SANTA CLARA, CA 95050

Lead Agency: SAN FRANCISCO BAY RWQCB (REGION 2)

Case Type: LUST Cleanup Site

Geo Track: http://geotracker.waterboards.ca.gov/profile_report.asp?global_id=T0608500651

Global Id: T0608500651
Latitude: 37.324255
Longitude: -121.966008

Status: Completed - Case Closed

Status Date: 12/11/1995 Case Worker: UUU RB Case Number: 43-0617

Local Agency: SANTA CLARA COUNTY LOP

File Location:

Local Case Number:

Potential Media Affect:

Not reported

Not reported

Under Investigation

Potential Contaminants of Concern: Waste Oil / Motor / Hydraulic / Lubricating

Site History: Not reported

LUST:

Global Id: T0608500651

Contact Type: Regional Board Caseworker Contact Name: Regional Water Board

Organization Name: SAN FRANCISCO BAY RWQCB (REGION 2)

Address: 1515 CLAY ST SUITE 1400

City: OAKLAND
Email: Not reported
Phone Number: Not reported

Global Id: T0608500651

Contact Type: Local Agency Caseworker
Contact Name: UST CASE WORKER
Organization Name: SANTA CLARA COUNTY LOP
Address: 1555 Berger Drive, Suite 300

City: SAN JOSE
Email: Not reported
Phone Number: 4089183400

LUST:

 Global Id:
 T0608500651

 Action Type:
 Other

 Date:
 04/02/1985

Direction Distance

Elevation Site Database(s) EPA ID Number

FFBH MOTORS LLC DBA FRONTIER FORD (Continued)

1000322337

EDR ID Number

Action: Leak Stopped

Global Id: T0608500651
Action Type: Other
Date: 04/02/1985
Action: Leak Reported

 Global Id:
 T0608500651

 Action Type:
 ENFORCEMENT

 Date:
 12/11/1995

Action: Closure/No Further Action Letter - #43-0617

 Global Id:
 T0608500651

 Action Type:
 Other

 Date:
 04/02/1985

 Action:
 Leak Discovery

LUST:

Global Id: T0608500651

Status: Open - Case Begin Date

Status Date: 04/02/1985

Global Id: T0608500651

Status: Completed - Case Closed

Status Date: 12/11/1995

UST:

Name: FRONTIER FORD

Address: 3701 STEVENS CREEK BOULEVARD

City,State,Zip: SANTA CLARA, CA 95051

Facility ID: 43-010-300650
Permitting Agency: SANTA CLARA, CITY OF

Latitude: 37.3252626 Longitude: -121.9648586

Name: FRONTIER FORD

Address: 3701 STEVENS CREEK BLVD City, State, Zip: SANTA CLARA, CA 95051

Facility ID: 43-010-202058

Permitting Agency: Santa Clara City Fire Department

Latitude: 37.324261 Longitude: -121.966057

AST:

Name: FRONTIER FORD

Address: 3701 STEVENS CREEK BLVD

City/Zip: SANTA CLARA,95051

Certified Unified Program Agencies: Not reported
Owner: FFBH Motors LLC
Total Gallons: Not reported
CERSID: 10085674
Facility ID: 43-010-300650
Business Name: FRONTIER FORD
Phone: 408-241-1800
Fax: Not reported

Direction Distance

Elevation Site Database(s) EPA ID Number

FFBH MOTORS LLC DBA FRONTIER FORD (Continued)

1000322337

EDR ID Number

Mailing Address: 3701 Stevens Creek Blvd

Mailing Address City:Santa ClaraMailing Address State:CAMailing Address Zip Code:95051Operator Name:Russ AronsonOperator Phone:877-250-6044Owner Phone:877-250-6044

Owner Mail Address: 3701 Stevens Creek Blvd

Owner State: CA
Owner Zip Code: 95051
Owner Country: United States
Property Owner Name: Frontier Ford
Property Owner Phone: 408-241-1800

Property Owner Mailing Address: 3701 Stevens Creek Blvd

Property Owner City: Santa Clara
Property Owner Stat: CA
Property Owner Zip Code: 95051
Property Owner Country: United States
EPAID: CAD981170822

Name: FRONTIER FORD

Address: 3701 STEVENS CREEK BLVD

SANTA CLARA. City/Zip: Certified Unified Program Agencies: Santa Clara City Owner: Not reported Total Gallons: 1,820 CERSID: Not reported Facility ID: Not reported Business Name: Not reported Phone: Not reported Not reported Fax: Mailing Address: Not reported Mailing Address City: Not reported Mailing Address State: Not reported Mailing Address Zip Code: Not reported Operator Name: Not reported Operator Phone: Not reported Owner Phone: Not reported Owner Mail Address: Not reported Owner State: Not reported Not reported Owner Zip Code: Owner Country: Not reported Property Owner Name: Not reported Not reported Property Owner Phone:

Property Owner Priorie.

Property Owner Mailing Address:

Property Owner City:

Property Owner Stat:

Not reported

Property Owner Country: Not reported EPAID: Not reported

CERS HAZ WASTE:

Name: FRONTIER FORD

Address: 3701 STEVENS CREEK BLVD City,State,Zip: SANTA CLARA, CA 95051

 Site ID:
 393476

 CERS ID:
 10085674

Direction Distance

EDR ID Number Elevation Site Database(s) **EPA ID Number**

FFBH MOTORS LLC DBA FRONTIER FORD (Continued)

1000322337

CERS Description: Hazardous Waste Generator

SWEEPS UST:

Name: FRONTIER FORD

Address: 3701 STEVENS CREEK BLVD.

City: SANTA CLARA

Status: Active Comp Number: 91168 Number: Board Of Equalization: Not reported

Referral Date: 09-13-91 Action Date: 09-13-91 Created Date: 09-13-91 Owner Tank Id: STIP3

SWRCB Tank Id: 43-010-091168-000001

Tank Status: 500 Capacity: Active Date: 09-13-91 Tank Use: OIL STG: W

WASTE OIL Content:

Number Of Tanks:

HIST UST:

Name: FRONTIER FORD

Address: 3701 STEVENS CREEK BLVD City, State, Zip: SANTA CLARA, CA 95051

File Number: Not reported URL: Not reported Region: STATE Facility ID: 00000049384 Facility Type: Other

Other Type: CAR DEALERSHIP JAMES F. LANDES Contact Name: 408241180 Telephone: Owner Name: FRONTIER FORD

Owner Address: 3701 STEVENS CREEK BLVD. SANTA CLARA, CA 95051 Owner City, St, Zip:

Total Tanks: 0001

Tank Num: 001 Container Num:

Year Installed: Not reported Tank Capacity: 00000000 Tank Used for: **PRODUCT** Type of Fuel: Not reported Container Construction Thickness: Not reported Leak Detection: None

Tank Num: 001 Container Num:

Not reported Year Installed: Tank Capacity: 00000500 WASTE Tank Used for: Type of Fuel: WASTE OIL Container Construction Thickness: Not reported

Direction Distance

Elevation Site Database(s) **EPA ID Number**

None

FFBH MOTORS LLC DBA FRONTIER FORD (Continued)

1000322337

EDR ID Number

CA FID UST: Facility ID:

SIC Code:

Leak Detection:

43000767 Regulated By: **UTNKA** CAD981170 Regulated ID: Cortese Code: Not reported Not reported Facility Phone: 4082411800

Mail To: Not reported

Mailing Address: 3701 STEVENS CREEK BLVD.

Mailing Address 2: Not reported

Mailing City,St,Zip: SANTA CLARA 95051

Contact: Not reported Contact Phone: Not reported Not reported **DUNs Number:** NPDES Number: Not reported EPA ID: Not reported Comments: Not reported Status: Active

CERS TANKS:

Name: FRONTIER FORD

Address: 3701 STEVENS CREEK BLVD SANTA CLARA, CA 95051 City,State,Zip:

Site ID: 393476 CERS ID: 10085674

CERS Description: Underground Storage Tank

FRONTIER FORD Name:

Address: 3701 STEVENS CREEK BLVD City,State,Zip: SANTA CLARA, CA 95051

Site ID: 393476 CERS ID: 10085674

CERS Description: Aboveground Petroleum Storage

FINDS:

110002681367 Registry ID:

Environmental Interest/Information System

California Hazardous Waste Tracking System - Datamart (HWTS-DATAMART) provides California with information on hazardous waste shipments for generators, transporters, and treatment, storage, and disposal facilities.

RCRAInfo is a national information system that supports the Resource Conservation and Recovery Act (RCRA) program through the tracking of events and activities related to facilities that generate, transport, and treat, store, or dispose of hazardous waste. RCRAInfo allows RCRA program staff to track the notification, permit, compliance, and corrective action activities required under RCRA.

STATE MASTER

Direction Distance

EDR ID Number Elevation Site Database(s) **EPA ID Number**

FFBH MOTORS LLC DBA FRONTIER FORD (Continued)

1000322337

Click this hyperlink while viewing on your computer to access additional FINDS: detail in the EDR Site Report.

ECHO:

1000322337 Envid: Registry ID: 110002681367

DFR URL: http://echo.epa.gov/detailed-facility-report?fid=110002681367

HAZNET:

FFBH MOTORS LLC DBA FRONTIER FORD Name:

Address: 3701 STEVENS CREEK BLVD City,State,Zip: SANTA CLARA, CA 950510000

Year: 2017

GEPAID: CAD981170822 Contact: AGATHA GUAJARDO

Telephone: 4085576208 Mailing Name: Not reported

3701 STEVENS CREEK BLVD Mailing Address: Mailing City, St, Zip: SANTA CLARA, CA 950517335

Gen County: Santa Clara TSD EPA ID: CA0000084517 TSD County: Sacramento Tons: 1.155

CA Waste Code: 134-Aqueous solution with total organic residues less than 10 percent Method: H141-Storage, Bulking, And/Or Transfer Off Site--No Treatment/Reovery

(H010-H129) Or (H131-H135)

Facility County: Santa Clara

FFBH MOTORS LLC DBA FRONTIER FORD Name:

Address: 3701 STEVENS CREEK BLVD City,State,Zip: SANTA CLARA, CA 950510000

Year: 2017

GEPAID: CAD981170822 AGATHA GUAJARDO Contact:

Telephone: 4085576208 Mailing Name: Not reported

3701 STEVENS CREEK BLVD Mailing Address: Mailing City, St, Zip: SANTA CLARA, CA 950517335

Gen County: Santa Clara TSD EPA ID: CAT080013352 TSD County: Los Angeles Tons: 0.357

CA Waste Code: 343-Unspecified organic liquid mixture

H039-Other Recovery Of Reclamation For Reuse Including Acid Method:

Regeneration, Organics Recovery Ect

Facility County: Santa Clara

FFBH MOTORS LLC DBA FRONTIER FORD Name:

Address: 3701 STEVENS CREEK BLVD City,State,Zip: SANTA CLARA, CA 950510000

Year: 2017

GEPAID: CAD981170822 Contact: AGATHA GUAJARDO

4085576208 Telephone: Mailing Name: Not reported

Direction Distance

Elevation Site Database(s) EPA ID Number

FFBH MOTORS LLC DBA FRONTIER FORD (Continued)

1000322337

EDR ID Number

Mailing Address: 3701 STEVENS CREEK BLVD Mailing City, St, Zip: SANTA CLARA, CA 950517335

Gen County: Santa Clara
TSD EPA ID: CAT080013352
TSD County: Los Angeles
Tons: 11.11305

CA Waste Code: 223-Unspecified oil-containing waste

Method: H039-Other Recovery Of Reclamation For Reuse Including Acid

Regeneration, Organics Recovery Ect

Facility County: Santa Clara

Name: FFBH MOTORS LLC DBA FRONTIER FORD

Address: 3701 STEVENS CREEK BLVD City,State,Zip: SANTA CLARA, CA 950510000

Year: 2017

GEPAID: CAD981170822 Contact: AGATHA GUAJARDO

Telephone: 4085576208 Mailing Name: Not reported

Mailing Address: 3701 STEVENS CREEK BLVD Mailing City,St,Zip: SANTA CLARA, CA 950517335

Gen County: Santa Clara
TSD EPA ID: CAD097030993
TSD County: Los Angeles
Tons: 0.805

CA Waste Code: 352-Other organic solids

Method: H141-Storage, Bulking, And/Or Transfer Off Site--No Treatment/Reovery

(H010-H129) Or (H131-H135)

Facility County: Santa Clara

Name: FFBH MOTORS LLC DBA FRONTIER FORD

Address: 3701 STEVENS CREEK BLVD City,State,Zip: SANTA CLARA, CA 950510000

Year: 2016

GEPAID: CAD981170822
Contact: SEAN DUGAN
Telephone: 4085576208
Mailing Name: Not reported

Mailing Address: 3701 STEVENS CREEK BLVD Mailing City, St, Zip: SANTA CLARA, CA 950517335

Gen County: Santa Clara
TSD EPA ID: CAT080013352
TSD County: Los Angeles
Tons: 0.153

CA Waste Code: 343-Unspecified organic liquid mixture

Method: H039-Other Recovery Of Reclamation For Reuse Including Acid

Regeneration, Organics Recovery Ect

Facility County: Santa Clara

Click this hyperlink while viewing on your computer to access 141 additional CA_HAZNET: record(s) in the EDR Site Report.

CERS:

Name: FRONTIER FORD

Address: 3701 STEVENS CREEK BLVD City, State, Zip: SANTA CLARA, CA 95051

Site ID: 393476

Direction Distance

Elevation Site Database(s) EPA ID Number

FFBH MOTORS LLC DBA FRONTIER FORD (Continued)

1000322337

EDR ID Number

CERS ID: 10085674

CERS Description: Chemical Storage Facilities

Violations:

 Site ID:
 393476

 Site Name:
 Frontier Ford

 Violation Date:
 12-16-2015

Citation: 23 CCR 16 2715 - California Code of Regulations, Title 23, Chapter 16,

Section(s) 2715

Violation Description: Failure to comply with one or more of the designated operator monthly

inspection requirements: failed to inspect the monthly alarm history report; attach a copy of the alarm history; failed to inspect for the presence of liquid or debris in the spill container/spill bucket and under dispenser containment; failed to inspect the under dispenser containment to ensure that monitoring equipment is placed in the proper position; failure to inspect for liquid or debris in the

containment sump where an alarm occurred or for which there is no record of a service visit; or failure to check that all testing and

maintenance has been completed and documented.

Violation Notes: Returned to compliance on 02/25/2016.
Violation Division: Santa Clara City Fire Department

Violation Program: UST Violation Source: CERS

 Site ID:
 393476

 Site Name:
 Frontier Ford

 Violation Date:
 12-16-2015

Citation: 23 CCR 16 2712(i) - California Code of Regulations, Title 23, Chapter

16, Section(s) 2712(i)

Violation Description: Failure to maintain on site an approved monitoring plan.

Violation Notes: Returned to compliance on 02/25/2016.

Violation Division: Santa Clara City Fire Department

Violation Program: UST Violation Source: CERS

Site ID: 393476
Site Name: Frontier Ford
Violation Date: 01-29-2019

Citation: 23 CCR 16 2638(f), 2641(i) - California Code of Regulations, Title 23,

Chapter 16, Section(s) 2638(f), 2641(i)

Violation Description: Failure to properly affix tag/sticker on monitoring equipment being

certified, repaired, or replaced.

Violation Notes: Failure to conduct annual monitoring of UST tank. Due in Dec 2018.

Schedule annual testing to be witnessed by Fire Dept Cupa . Monitoring

system shall be operational at all time.

Violation Division: Santa Clara City Fire Department

Violation Program: UST Violation Source: CERS

 Site ID:
 393476

 Site Name:
 Frontier Ford

 Violation Date:
 12-29-2016

Citation: 22 CCR 15 66265.174 - California Code of Regulations, Title 22,

Chapter 15, Section(s) 66265.174

Violation Description: Failure to inspect weekly, areas where hazardous waste containers are

stored or transferred. The owner or operator shall look for leaking containers and for deterioration of containers and the containment

system caused by corrosion or other factors.

Map ID MAP FINDINGS
Direction

Direction

Elevation Site Database(s) EPA ID Number

FFBH MOTORS LLC DBA FRONTIER FORD (Continued)

1000322337

EDR ID Number

Violation Notes: Returned to compliance on 02/21/2017.
Violation Division: Santa Clara City Fire Department

Violation Program: HW
Violation Source: CERS

 Site ID:
 393476

 Site Name:
 Frontier Ford

 Violation Date:
 12-29-2016

Citation: HSC 6.5 25250.22 - California Health and Safety Code, Chapter 6.5,

Section(s) 25250.22

Violation Description: Failure to properly manage used oil and/or fuel filters in accordance

with the requirements.

Violation Notes: Returned to compliance on 02/21/2017.
Violation Division: Santa Clara City Fire Department

Violation Program: HW
Violation Source: CERS

 Site ID:
 393476

 Site Name:
 Frontier Ford

 Violation Date:
 12-13-2016

Citation: 23 CCR 16 2715(i) - California Code of Regulations, Title 23, Chapter

16, Section(s) 2715(i)

Violation Description: Failure to have a properly qualified service technician test leak

detection equipment as required every 12 months (vapor, pressure, hydrostatic (VPH) system, sensors, line-leak detectors (LLD),

automatic tank gauge (ATG), etc.).

Violation Notes: Returned to compliance on 12/29/2016. Failure to maintain a log of

daily inspections as condition of variance

Violation Division: Santa Clara City Fire Department

Violation Program: UST Violation Source: CERS

 Site ID:
 393476

 Site Name:
 Frontier Ford

 Violation Date:
 06-25-2019

Citation: 23 CCR 16 2715(f) - California Code of Regulations, Title 23, Chapter

16, Section(s) 2715(f)

Violation Description: Failure to have a properly qualified service technician test leak

detection equipment as required every 12 months (vapor, pressure, hydrostatic (VPH) system, sensors, line-leak detectors (LLD),

automatic tank gauge (ATG), etc.).

Violation Notes: Failure to conduct annual monitoring certification for leak detection

since March 2019 due date. Originally due in December 2017 however,

site was late and performed last test on March 2018.

Violation Division: Santa Clara City Fire Department

Violation Program: UST Violation Source: CERS

 Site ID:
 393476

 Site Name:
 Frontier Ford

 Violation Date:
 12-17-2014

Citation: HSC 6.75 25299.30-25299.34 - California Health and Safety Code,

Chapter 6.75, Section(s) 25299.30-25299.34

Violation Description: Failure to submit and maintain complete and current Certification of

Financial Responsibility or other mechanism of financial assurance.

Violation Notes: Returned to compliance on 01/07/2015. CFR from 5/14/14 was not signed

by a witness and must be submitted via CERS

Direction Distance

Elevation Site Database(s) EPA ID Number

FFBH MOTORS LLC DBA FRONTIER FORD (Continued)

1000322337

EDR ID Number

Violation Division: Santa Clara City Fire Department

Violation Program: UST Violation Source: CERS

 Site ID:
 393476

 Site Name:
 Frontier Ford

 Violation Date:
 03-08-2018

Citation: 23 CCR 16 2715(c) - California Code of Regulations, Title 23, Chapter

16, Section(s) 2715(c)

Violation Description: Failure to comply with one or more of the following designated

operator (DO) monthly inspection requirements: Be performed by an ICC certified DO. Inspect monthly alarm history report, check that alarms are documented and responded to appropriately, and attach a copy. Inspect for the presence of liquid/debris in spill containers. Inspect for the presence of liquid/debris in under dispenser containment (UDC) and ensure that the monitoring equipment is positioned correctly. Inspect for liquid or debris in containment sumps where an alarm occurred with no service visit. Check that all testing and maintenance has been completed and documented. Verify that all facility employees

have been trained in accordance with 23 CCR 2715(f)(2).

Violation Notes: No record of DO monthly inspections on site for 2017 and 2018

Violation Division: Santa Clara City Fire Department

Violation Program: UST Violation Source: CERS

Site ID: 393476
Site Name: Frontier Ford
Violation Date: 12-16-2015

Citation: 23 CCR 16 2715(a) - California Code of Regulations, Title 23, Chapter

16, Section(s) 2715(a)

Violation Description: The owner/operator has failed to designate an UST operator or to

inform the CUPA or any change in the designated UST operator(s) within

30 days after a change.

Violation Notes: Returned to compliance on 02/25/2016.
Violation Division: Santa Clara City Fire Department

Violation Program: UST Violation Source: CERS

Site ID: 393476
Site Name: Frontier Ford
Violation Date: 12-16-2015

Citation: 23 CCR 16 2636(f) - California Code of Regulations, Title 23, Chapter

16, Section(s) 2636(f)

Violation Description: Failure to continuously monitor the interstitial space of the tank,

piping and/or sumps sump such that the leak detection activates an

audible/visual alarm when a leak is detected.

Violation Notes: Returned to compliance on 02/25/2016.
Violation Division: Santa Clara City Fire Department

UST

Violation Source: CERS
Site ID: 393476

Violation Program:

 Site ID:
 393476

 Site Name:
 Frontier Ford

 Violation Date:
 12-17-2014

Citation: 23 CCR 16 2715(a) - California Code of Regulations, Title 23, Chapter

16, Section(s) 2715(a)

Violation Description: The owner/operator has failed to designate an UST operator or to

Direction Distance

EDR ID Number Elevation Site **EPA ID Number** Database(s)

FFBH MOTORS LLC DBA FRONTIER FORD (Continued)

1000322337

inform the CUPA or any change in the designated UST operator(s) within

30 days after a change.

Returned to compliance on 01/07/2015. Provide DO notification via Violation Notes:

CERS.

Violation Division: Santa Clara City Fire Department

Violation Program: UST Violation Source: **CERS**

393476 Site ID: Site Name: Frontier Ford 03-08-2018 Violation Date:

HSC 6.7 25284, 25286 - California Health and Safety Code, Chapter 6.7, Citation:

Section(s) 25284, 25286

Violation Description: Failure to submit a complete and accurate application for a permit to

operate a UST, or for renewal of the permit.

Violation Notes: The Piping section indicates suction, it must be ?none? as there is no

pipin.

Violation Division: Santa Clara City Fire Department

Violation Program: UST Violation Source: **CERS**

Site ID: 393476 Site Name: Frontier Ford Violation Date: 12-16-2015

Citation: 23 CCR 16 2638 - California Code of Regulations, Title 23, Chapter 16,

Section(s) 2638

Violation Description: Failure to test leak detection equipment as required every 12 months

> (VPH, sensor, LLD, ATG, etc.) and/or submit monitoring system certification to the CUPA within 30 days of completion of the test

Violation Notes: Returned to compliance on 02/25/2016. Santa Clara City Fire Department Violation Division:

Violation Program: UST Violation Source: **CERS**

Site ID: 393476 Site Name: Frontier Ford Violation Date: 03-08-2018

Citation: 23 CCR 16 2712(i) - California Code of Regulations, Title 23, Chapter

16, Section(s) 2712(i)

Violation Description: Failure to have current UST Monitoring Plan available on site.

Violation Notes: The monitoring plan section must have a plot plan where the monitoring

is performed. It has to have the location of sensors, probes, control

panel.

Santa Clara City Fire Department Violation Division:

UST Violation Program: Violation Source: **CERS**

Site ID: 393476 Site Name: Frontier Ford Violation Date: 01-25-2018

Citation: 23 CCR 16 2638(f), 2641(i) - California Code of Regulations, Title 23,

Chapter 16, Section(s) 2638(f), 2641(i)

Violation Description: Failure to properly affix tag/sticker on monitoring equipment being

certified, repaired, or replaced.

Violation Notes: The annual monitoring panel was not properly tagged.

Santa Clara City Fire Department Violation Division:

Violation Program: UST Map ID MAP FINDINGS
Direction

Distance

Elevation Site Database(s) EPA ID Number

FFBH MOTORS LLC DBA FRONTIER FORD (Continued)

1000322337

EDR ID Number

Violation Source: CERS

 Site ID:
 393476

 Site Name:
 Frontier Ford

 Violation Date:
 12-16-2015

Citation: 23 CCR 16 2712(b) - California Code of Regulations, Title 23, Chapter

16, Section(s) 2712(b)

Violation Description: Failure to maintain records of repairs, lining, and upgrades on site,

or off site if approved by the CUPA, for the life of the underground storage tank and/or failure to maintain written monitoring and maintenance records on site, or off site if approved by the CUPA, for a period of 3 years, 6 1/2 years for cathodic protection, and 5 years for written performance claims pertaining to release detection systems

and calibration and maintenance records for such systems.

Violation Notes: Returned to compliance on 02/25/2016.
Violation Division: Santa Clara City Fire Department

Violation Program: UST Violation Source: CERS

 Site ID:
 393476

 Site Name:
 Frontier Ford

 Violation Date:
 03-08-2018

Citation: HSC 6.7 25290.1(c),25290.2(c),25291(a)(2),2529.1(e) - California

Health and Safety Code, Chapter 6.7, Section(s) 25290.1(c),25290.2(c),25291(a)(2),2529.1(e)

Violation Description: Failure to maintain secondary containment (e.g., failure of secondary

containment testing).

Violation Notes: The last tamest was done in 2913. It must be done once every 3 years

Violation Division: Santa Clara City Fire Department

Violation Program: UST Violation Source: CERS

 Site ID:
 393476

 Site Name:
 Frontier Ford

 Violation Date:
 06-25-2019

Citation: 23 CCR 16 2712(b)(1)(F) - California Code of Regulations, Title 23,

Chapter 16, Section(s) 2712(b)(1)(F)

Violation Description: "Failure to conduct secondary containment testing, or one or more of

the following requirements: Perform the test of the secondary containment system upon installation, within six months of installation and every 36 months thereafter. Perform the test of a secondary containment component within 30 days of a repair or discontinuing vacuum, pressure or hydrostatic monitoring. Use a procedure that demonstrates the system works as well as at installation. Use applicable manufacturer guidelines, industry codes,

engineering standard, or professional engineer approval. Performed by a certified service technician. Maintain records of secondary

containment testing for 36 months."

Violation Notes: Provide lastest secondary test report on site. No record found.

Violation Division: Santa Clara City Fire Department

Violation Program: UST Violation Source: CERS

 Site ID:
 393476

 Site Name:
 Frontier Ford

 Violation Date:
 12-17-2014

Citation: 23 CCR 16 2712(i) - California Code of Regulations, Title 23, Chapter

Direction Distance

EDR ID Number Elevation **EPA ID Number** Site Database(s)

FFBH MOTORS LLC DBA FRONTIER FORD (Continued)

1000322337

16, Section(s) 2712(i)

Violation Description: Failure to maintain on site an approved monitoring plan.

Returned to compliance on 01/07/2015. Need to provide a UST system Violation Notes:

plot plan in CERS. Monitoring plan must be complete and accurate in

Santa Clara City Fire Department Violation Division:

Violation Program: UST Violation Source: **CERS**

Site ID: 393476 Frontier Ford Site Name: 03-08-2018 Violation Date:

Citation: 23 CCR 16 2638(f), 2641(i) - California Code of Regulations, Title 23,

Chapter 16, Section(s) 2638(f), 2641(i)

Violation Description: Failure to properly affix tag/sticker on monitoring equipment being

certified, repaired, or replaced.

This was past due. It must be done annually. Violation Notes:

Violation Division: Santa Clara City Fire Department

Violation Program: UST **CERS** Violation Source:

Site ID: 393476 Site Name: Frontier Ford Violation Date: 12-29-2016

Citation: 40 CFR 1 262.34(d)(5)(ii) - U.S. Code of Federal Regulations, Title

40, Chapter 1, Section(s) 262.34(d)(5)(ii)

Violation Description: Failure to post the following information next to the telephone: (A) The name and telephone number of the emergency coordinator; (B)

Location of fire extinguishers and spill control material, and, if present, fire alarm; and (C) The telephone number of the fire

department, unless the facility has a direct alarm.

Violation Notes: Returned to compliance on 02/21/2017. Santa Clara City Fire Department Violation Division:

Violation Program: HW **CERS** Violation Source:

393476 Site ID: Site Name: Frontier Ford Violation Date: 01-02-2019

23 CCR 16 2715(f) - California Code of Regulations, Title 23, Chapter Citation:

16, Section(s) 2715(f)

Violation Description: Failure to have a properly qualified service technician test leak

> detection equipment as required every 12 months (vapor, pressure, hydrostatic (VPH) system, sensors, line-leak detectors (LLD),

automatic tank gauge (ATG), etc.).

Violation Notes: Annual Monitoring System certification was due in December, 2018. This

is a repeat violation from the 2017 Annual Monitoring System Certification. Immediately schedule an Annual Monitoring System Certification and ensure that SCFD is given at least 48 hours notice.

Violation Division: Santa Clara City Fire Department

Violation Program: UST Violation Source: **CERS**

Site ID: 393476 Site Name: Frontier Ford Violation Date: 12-17-2014

Citation: HSC 6.7 25286(a) - California Health and Safety Code, Chapter 6.7, Map ID MAP FINDINGS
Direction

Distance EDR ID Number
Elevation Site EDR ID Number
Database(s) EPA ID Number

FFBH MOTORS LLC DBA FRONTIER FORD (Continued)

1000322337

Section(s) 25286(a)

Violation Description: Failure to submit an complete and accurate application for a permit to

operate an underground storage tank, or for renewal of the permit.

Violation Notes: Returned to compliance on 01/07/2015. Full and complete facility and

tank information needed in CERS

Violation Division: Santa Clara City Fire Department

Violation Program: UST Violation Source: CERS

Site ID: 393476
Site Name: Frontier Ford
Violation Date: 05-14-2014

Citation: HSC 6.75 25299.30-25299.34 - California Health and Safety Code,

Chapter 6.75, Section(s) 25299.30-25299.34

Violation Description: Failure to submit and maintain complete and current Certification of

Financial Responsibility or other mechanism of financial assurance.

Violation Notes: Returned to compliance on 05/14/2014.
Violation Division: Santa Clara City Fire Department

Violation Program: UST Violation Source: CERS

Site ID: 393476
Site Name: Frontier Ford
Violation Date: 03-08-2018

Citation: 23 CCR 16 2715(f)(2) - California Code of Regulations, Title 23,

Chapter 16, Section(s) 2715(f)(2)

Violation Description: Failure to have at least one facility employee present during

operating hours that has been trained in the proper operation and maintenance of the UST system by a designated operator (DO). No record of annual personnel training on site for 2017 and 2018

Violation Division: Santa Clara City Fire Department

Violation Program: UST Violation Source: CERS

Site ID: 393476
Site Name: Frontier Ford
Violation Date: 12-16-2015

Citation: HSC 6.75 25299.30-25299.34 - California Health and Safety Code,

Chapter 6.75, Section(s) 25299.30-25299.34

Violation Description: Failure to submit and maintain complete and current Certification of

Financial Responsibility or other mechanism of financial assurance.

Violation Notes: Returned to compliance on 02/25/2016.
Violation Division: Santa Clara City Fire Department

Violation Program: UST Violation Source: CERS

Evaluation:

Violation Notes:

Eval General Type: Compliance Evaluation Inspection

Eval Date: 03-08-2018

Violations Found: No

Eval Type: Routine done by local agency

Eval Notes: No violations observed during inspection Eval Division: Santa Clara City Fire Department

Eval Program: HMRRP Eval Source: CERS

Eval General Type: Compliance Evaluation Inspection

Direction Distance

Elevation Site Database(s) EPA ID Number

FFBH MOTORS LLC DBA FRONTIER FORD (Continued)

1000322337

EDR ID Number

Eval Date: 03-08-2018

Violations Found: No

Eval Type: Routine done by local agency

Eval Notes: No violations observed during inspection
Eval Division: Santa Clara City Fire Department

Eval Program: HW Eval Source: CERS

Eval General Type: Other/Unknown
Eval Date: 03-08-2018
Violations Found: Yes

Eval Type: Other, not routine, done by local agency

Eval Notes: Not reported

Eval Division: Santa Clara City Fire Department

Eval Program: UST Eval Source: CERS

Eval General Type: Compliance Evaluation Inspection

Eval Date: 05-14-2014

Violations Found: Yes

Eval Type: Routine done by local agency

Eval Notes: Not reported

Eval Division: Santa Clara City Fire Department

Eval Program: UST Eval Source: CERS

Eval General Type: Other/Unknown
Eval Date: 06-25-2019
Violations Found: Yes

Eval Type: Other, not routine, done by local agency

Eval Notes: Not reported

Eval Division: Santa Clara City Fire Department

Eval Program: UST Eval Source: CERS

Eval General Type: Compliance Evaluation Inspection

Eval Date: 12-13-2016 Violations Found: Yes

Eval Type: Routine done by local agency

Eval Notes: Not reported

Eval Division: Santa Clara City Fire Department

Eval Program: UST Eval Source: CERS

Eval General Type: Other/Unknown Eval Date: 12-16-2015

Violations Found: No

Eval Type: Other, not routine, done by local agency

Eval Notes: Not reported

Eval Division: Santa Clara City Fire Department

Eval Program: UST Eval Source: CERS

Eval General Type: Compliance Evaluation Inspection

Eval Date: 12-16-2015 Violations Found: Yes

Eval Type: Routine done by local agency

Map ID MAP FINDINGS
Direction

Distance

Elevation Site Database(s) EPA ID Number

FFBH MOTORS LLC DBA FRONTIER FORD (Continued)

1000322337

EDR ID Number

Eval Notes: Not reported

Eval Division: Santa Clara City Fire Department

Eval Program: UST Eval Source: CERS

Eval General Type: Compliance Evaluation Inspection

Eval Date: 12-17-2014 Violations Found: Yes

Eval Type: Routine done by local agency

Eval Notes: Not reported

Eval Division: Santa Clara City Fire Department

Eval Program: UST Eval Source: CERS

Eval General Type: Compliance Evaluation Inspection

Eval Date: 12-29-2016

Violations Found: No

Eval Type: Routine done by local agency

Eval Notes: Not reported

Eval Division: Santa Clara City Fire Department

Eval Program: APSA Eval Source: CERS

Eval General Type: Compliance Evaluation Inspection

Eval Date: 12-29-2016

Violations Found: No

Eval Type: Routine done by local agency

Eval Notes: Not reported

Eval Division: Santa Clara City Fire Department

Eval Program: HMRRP Eval Source: CERS

Eval General Type: Compliance Evaluation Inspection

Eval Date: 12-29-2016 Violations Found: Yes

Eval Type: Routine done by local agency

Eval Notes: Not reported

Eval Division: Santa Clara City Fire Department

Eval Program: HW
Eval Source: CERS

Eval General Type: Compliance Evaluation Inspection

Eval Date: 01-02-2019 Violations Found: Yes

Eval Type: Routine done by local agency

Eval Notes: Not reported

Eval Division: Santa Clara City Fire Department

Eval Program: UST Eval Source: CERS

Eval General Type: Compliance Evaluation Inspection

Eval Date: 01-25-2018 Violations Found: Yes

Eval Type: Routine done by local agency

Eval Notes: Not reported

Eval Division: Santa Clara City Fire Department

Eval Program: UST

Direction Distance

EDR ID Number Elevation Site Database(s) **EPA ID Number**

FFBH MOTORS LLC DBA FRONTIER FORD (Continued)

1000322337

CERS Eval Source:

Eval General Type: Other/Unknown Eval Date: 01-29-2019 Violations Found: Yes

Eval Type: Other, not routine, done by local agency

Eval Notes: Not reported

Santa Clara City Fire Department Eval Division:

Eval Program: UST Eval Source: **CERS**

Eval General Type: Other/Unknown 02-21-2017 Eval Date:

Violations Found: No

Eval Type: Other, not routine, done by local agency

Eval Notes: Not reported

Eval Division: Santa Clara City Fire Department

HMRRP Eval Program: Eval Source: **CERS**

Eval General Type: Other/Unknown Eval Date: 02-21-2017

Violations Found:

Eval Type: Other, not routine, done by local agency

Eval Notes: Not reported

Santa Clara City Fire Department **Eval Division:**

Eval Program: HW **Eval Source: CERS**

Coordinates:

Site ID: 393476 Facility Name: Frontier Ford Env Int Type Code: **APSA** Program ID: 10085674 Coord Name: Not reported Ref Point Type Desc: Unknown Latitude: 37.324257 Longitude: -121.966042

Affiliation:

Affiliation Type Desc: Legal Owner Entity Name: FFBH Motors LLC Entity Title: Not reported

Affiliation Address: 3701 Stevens Creek Blvd

Affiliation City: Santa Clara Affiliation State: CA **United States** Affiliation Country: Affiliation Zip: 95051 Affiliation Phone: (877) 250-6044

Affiliation Type Desc: **Document Preparer**

Entity Name: KPA, LLC Entity Title: Not reported Affiliation Address: Not reported Affiliation City: Not reported Affiliation State: Not reported Map ID MAP FINDINGS
Direction

Distance

Elevation Site Database(s) EPA ID Number

FFBH MOTORS LLC DBA FRONTIER FORD (Continued)

1000322337

EDR ID Number

Affiliation Country: Not reported
Affiliation Zip: Not reported
Affiliation Phone: Not reported

Affiliation Type Desc: Environmental Contact

Entity Name: Emir Pasic
Entity Title: Not reported

Affiliation Address: 3701 Stevens Creek Blvd

Affiliation City: Santa Clara

Affiliation State: CA

Affiliation Country: Not reported
Affiliation Zip: 95051
Affiliation Phone: Not reported

Affiliation Type Desc: Facility Mailing Address
Entity Name: Mailing Address
Entity Title: Not reported

Affiliation Address: 3701 Stevens Creek Blvd

Affiliation City: Santa Clara

Affiliation State: CA

Affiliation Country: Not reported Affiliation Zip: 95051
Affiliation Phone: Not reported

Parent Corporation Affiliation Type Desc: Entity Name: FRONTIER FORD Entity Title: Not reported Affiliation Address: Not reported Affiliation City: Not reported Affiliation State: Not reported Affiliation Country: Not reported Affiliation Zip: Not reported Affiliation Phone: Not reported

Affiliation Type Desc:

UST Tank Operator
Entity Name:
FRONTIER FORD
Entity Title:
Not reported

Affiliation Address: 3701 STEVENS CREEK BOULEVARD

Affiliation City: SANTA CLARA

Affiliation State: CA

Affiliation Country: United States
Affiliation Zip: 95051

Affiliation Phone: (408) 557-6330

Affiliation Type Desc: CUPA District

Entity Name: Santa Clara City Fire Dept

Entity Title: Not reported
Affiliation Address: 1675 Lincoln Street
Affiliation City: Santa Clara

Affiliation State: CA

Affiliation Country: Not reported
Affiliation Zip: 95050
Affiliation Phone: (408) 615-4970

Affiliation Type Desc: UST Property Owner Name

Entity Name: FRONTIER FORD Entity Title: Not reported

Direction Distance

Elevation Site Database(s) EPA ID Number

FFBH MOTORS LLC DBA FRONTIER FORD (Continued)

1000322337

EDR ID Number

Affiliation Address: 3701 STEVENS CREEK BOULEVARD

Affiliation City: SANTA CLARA

Affiliation State: CA

Affiliation Country: United States
Affiliation Zip: 95051

Affiliation Phone: (408) 557-6330

Affiliation Type Desc: Operator Entity Name: Mark Podesta **Entity Title:** Not reported Affiliation Address: Not reported Affiliation City: Not reported Affiliation State: Not reported Affiliation Country: Not reported Not reported Affiliation Zip: (877) 250-6044 Affiliation Phone:

Affiliation Type Desc: Property Owner
Entity Name: FRONTIER FORD
Entity Title: Not reported

Affiliation Address: 3701 Stevens Creek Blvd

Affiliation City: Santa Clara
Affiliation State: CA

Affiliation Country: United States
Affiliation Zip: 95051

Affiliation Phone: (408) 241-1800

Affiliation Type Desc: UST Permit Applicant

Entity Name: Brian Light Entity Title: Service Director Affiliation Address: Not reported Affiliation City: Not reported Affiliation State: Not reported Affiliation Country: Not reported Not reported Affiliation Zip: Affiliation Phone: (408) 557-6330

Affiliation Type Desc: UST Tank Owner
Entity Name: FRONTIER FORD
Entity Title: Not reported

Affiliation Address: 3701 STEVENS CREEK BOULEVARD

Affiliation City: SANTA CLARA

Affiliation State: CA

Affiliation Country: United States
Affiliation Zip: 95051

Affiliation Phone: (408) 557-6330

Name: FRONTIER FORD

Address: 3701 STEVENS CREEK BLVD City, State, Zip: SANTA CLARA, CA 95050

 Site ID:
 258168

 CERS ID:
 T0608500651

CERS Description: Leaking Underground Storage Tank Cleanup Site

Affiliation:

Affiliation Type Desc: Local Agency Caseworker

Entity Name: UST CASE WORKER - SANTA CLARA COUNTY LOP

Direction Distance

Elevation Site Database(s) EPA ID Number

FFBH MOTORS LLC DBA FRONTIER FORD (Continued)

1000322337

EDR ID Number

Entity Title: Not reported

Affiliation Address: 1555 Berger Drive, Suite 300

Affiliation City: SAN JOSE
Affiliation State: CA
Affiliation Country: Not reported
Affiliation Zip: Not reported
Affiliation Phone: 4089183400

Affiliation Type Desc: Regional Board Caseworker

Entity Name: Regional Water Board - SAN FRANCISCO BAY RWQCB (REGION 2)

Entity Title: Not reported

Affiliation Address: 1515 CLAY ST SUITE 1400

Affiliation City: OAKLAND
Affiliation State: CA
Affiliation Country: Not reported

Affiliation Country: Not reported
Affiliation Zip: Not reported
Affiliation Phone: Not reported

P94 ABL PROPERTIES, INC. VISTA DEL LAGO III

RCRA NonGen / NLR 1024757606

CAC002977446

NNW 2650 KEYSTONE AVENUE 1/8-1/4 SANTA CLARA, CA 95051

0.174 mi.

918 ft. Site 1 of 2 in cluster P

Relative: RCRA NonGen / NLR:

Lower Date form received by agency: 2018-08-24 00:00:00.0

Actual: Facility name: ABL PROPERTIES, INC. VISTA DEL LAGO III

131 ft. Facility address: 2650 KEYSTONE AVENUE

#10

SANTA CLARA, CA 95051

EPA ID: CAC002977446
Contact: LISA CHAVARRIA

Contact address: 2650 KEYSTONE AVENUE SANTA CLARA, CA 95051

Contact country: Not reported 408-267-2910

Contact email: SHACARRAHENDERSON@ALLIANCE-ENVIRO.COM

EPA Region: 09

Classification: Non-Generator

Description: Handler: Non-Generators do not presently generate hazardous waste

Owner/Operator Summary:

Owner/operator name: LISA CHAVARRIA

Owner/operator address: 2650 KEYSTONE AVENUE SANTA CLARA, CA 95051

Owner/operator country: Not reported Owner/operator telephone: 408-267-2910 Owner/operator email: Not reported Owner/operator fax: Not reported Owner/operator extension: Not reported Legal status: Other Owner/Operator Type: Operator Owner/Op start date: Not reported Owner/Op end date: Not reported

Owner/operator name: LISA CHAVARRIA

Direction Distance

EDR ID Number Elevation Site **EPA ID Number** Database(s)

ABL PROPERTIES, INC. VISTA DEL LAGO III (Continued)

1024757606

Owner/operator address: 2650 KEYSTONE AVENUE SANTA CLARA, CA 95051

Not reported

Owner/operator country: Owner/operator telephone: 408-267-2910 Owner/operator email: Not reported Owner/operator fax: Not reported Owner/operator extension: Not reported Legal status: Other Owner/Operator Type: Owner Owner/Op start date: Not reported Owner/Op end date: Not reported

Handler Activities Summary:

U.S. importer of hazardous waste: Mixed waste (haz. and radioactive): No Recycler of hazardous waste: No Transporter of hazardous waste: No Treater, storer or disposer of HW: No Underground injection activity: No On-site burner exemption: No Furnace exemption: Nο Used oil fuel burner: No Used oil processor: No User oil refiner: No Used oil fuel marketer to burner: No Used oil Specification marketer: No Used oil transfer facility: No Used oil transporter: No

Violation Status: No violations found

P95 **VISTA DEL LAGO** RCRA NonGen / NLR 1024874132 CAL000442787

NNW 2650 KEYSTONE AVE. 1/8-1/4 SANTA CLARA, CA 95051 0.174 mi.

Site 2 of 2 in cluster P 918 ft. Relative: RCRA NonGen / NLR:

Lower Date form received by agency: 2019-01-28 00:00:00.0 Facility name: VISTA DEL LAGO Actual: Facility address: 2650 KEYSTONE AVE. 131 ft.

SANTA CLARA, CA 95051

EPA ID: CAL000442787 792 MERIDIAN WAY Mailing address: SAN JOSE, CA 95126 Contact: ANNALISSA LEONIDO

Contact address: 792 MERIDIAN WAY SAN JOSE, CA 95126 Contact country: Not reported

Contact telephone: 408-871-8722

Contact email: ANNALISSA@ABLPROPERTIES.COM

EPA Region: 09

Classification: Non-Generator

Description: Handler: Non-Generators do not presently generate hazardous waste

Owner/Operator Summary:

Owner/operator name: ANNALISSA LEONIDO Owner/operator address: 792 MERIDIAN WAY

Direction Distance Elevation

EDR ID Number Site Database(s) **EPA ID Number**

VISTA DEL LAGO (Continued)

1024874132

SAN JOSE, CA 95126

Owner/operator country: Not reported Owner/operator telephone: 408-871-8722 Owner/operator email: Not reported Owner/operator fax: Not reported Owner/operator extension: Not reported Legal status: Other Owner/Operator Type: Operator Owner/Op start date: Not reported Owner/Op end date: Not reported

LAGO ASSOCIATES Owner/operator name: Owner/operator address: 792 MERIDIAN WAY

SAN JOSE, CA 95126

Owner/operator country: Not reported Owner/operator telephone: 408-871-8722 Owner/operator email: Not reported Owner/operator fax: Not reported Owner/operator extension: Not reported Legal status: Other Owner/Operator Type: Owner Owner/Op start date: Not reported Owner/Op end date: Not reported

Handler Activities Summary:

U.S. importer of hazardous waste: No Mixed waste (haz, and radioactive): No Recycler of hazardous waste: No Transporter of hazardous waste: Yes Treater, storer or disposer of HW: No Underground injection activity: No On-site burner exemption: No Furnace exemption: No Used oil fuel burner: No Used oil processor: No User oil refiner: No Used oil fuel marketer to burner: No Used oil Specification marketer: No Used oil transfer facility: No Used oil transporter: No

Violation Status: No violations found

N96 SAN JOSE CHEVROLET **3640 STEVENS CREEK BLVD East** 1/8-1/4 SAN JOSE, CA 95117

0.185 mi.

977 ft. Site 3 of 6 in cluster N

Relative: Lower Actual: 130 ft.

RCRA-SQG:

Date form received by agency: 2001-06-14 00:00:00.0 Facility name: SAN JOSE CHEVROLET Facility address: 3640 STEVENS CREEK BLVD

SAN JOSE, CA 95117

TC5909614.2s Page 282

1004677535

CAR000098582

RCRA-SQG

CERS TANKS FINDS

CUPA Listings

CERS HAZ WASTE

CPS-SLIC

ECHO

CERS

HAZNET

Direction Distance

Elevation Site Database(s) EPA ID Number

SAN JOSE CHEVROLET (Continued)

1004677535

EDR ID Number

EPA ID: CAR000098582

Mailing address: 3030 STEVENS CREEK BLVD

SAN JOSE, CA 95128

Contact: JIM CORDER

Contact address: 3030 STEVENS CREEK BLVD

SAN JOSE, CA 95128

Contact country: US

Contact telephone: 408-249-3131 Contact email: Not reported

EPA Region: 09

Classification: Small Small Quantity Generator

Description: Handler: generates more than 100 and less than 1000 kg of hazardous

waste during any calendar month and accumulates less than 6000 kg of hazardous waste at any time; or generates 100 kg or less of hazardous waste during any calendar month, and accumulates more than 1000 kg of

hazardous waste at any time

Owner/Operator Summary:

Owner/operator country:

Owner/operator name: REBECCA ROULETTE

Owner/operator address: 3030 STEVENS CREEK BLVD

SAN JOSE, CA 95128

Not reported

Owner/operator telephone: 408-249-3131 Owner/operator email: Not reported Owner/operator fax: Not reported Owner/operator extension: Not reported Legal status: Private Owner/Operator Type: Owner Owner/Op start date: Not reported Owner/Op end date: Not reported

Handler Activities Summary:

U.S. importer of hazardous waste: No Mixed waste (haz. and radioactive): No Recycler of hazardous waste: No Transporter of hazardous waste: No Treater, storer or disposer of HW: No Underground injection activity: No On-site burner exemption: No Furnace exemption: Nο Used oil fuel burner: No Used oil processor: No User oil refiner: No Used oil fuel marketer to burner: No Used oil Specification marketer: No Used oil transfer facility: No Used oil transporter: No

Hazardous Waste Summary:

Waste code: D001

. Waste name: IGNITABLE WASTE

Waste code: D002

Waste name: CORROSIVE WASTE

Distance Elevation

EPA ID Number Site Database(s)

SAN JOSE CHEVROLET (Continued)

1004677535

EDR ID Number

Violation Status: No violations found

CPS-SLIC:

MOMENTUM CHEVROLET Name: Address: 3640 STEVENS CREEK BLVD.

City, State, Zip: SAN JOSE, CA 95117

Region: STATE

Facility Status: Completed - Case Closed

Status Date: 03/22/2016 Global Id: T10000007754

Lead Agency: SANTA CLARA COUNTY LOP

Lead Agency Case Number: 07S1W15M01s 37.32238 Latitude: Longitude: -121.96508

Case Type: Cleanup Program Site

Case Worker: AC

Local Agency: SANTA CLARA COUNTY LOP

RB Case Number: Not reported

File Location: All Files are on GeoTracker or in the Local Agency Database

Potential Media Affected: Not reported

Site History:

Potential Contaminants of Concern: Acetone, Benzene, Diesel, Polynuclear aromatic hydrocarbons (PAHs) The site is bounded to the north by Stevens Creek Boulevard, to the east by San Tomas Expressway, to the south by residential properties, and to the west by Boynton Avenue. A strip mall is located northwest of the site at the intersection of Boynton Avenue and Stevens Creek Boulevard. In November 1986, a 7,500-gallon underground storage tank was reportedly removed from the southwest portion of the site (address referenced as 354 Boynton Avenue in available correspondence) under a permit issued by the San Jose Fire Department. Based on a figure included in the project files, the tank was located approximately 141 feet north of the sites southern

property line, and approximately 30 feet east of Boynton Avenue. Soil samples collected from beneath each end of the tank at a depth of approximately 13 feet below ground surface (bgs) reportedly contained concentrations of gasoline-range hydrocarbons below 1 milligram per kilogram (mg/kg). In June 2011, soil borings UST-1 and UST-2 were reportedly advanced on the north and south side of the former UST location to a depth of approximately 20 ft bgs. Groundwater was not encountered in either one of the borings. One soil sample was collected from each boring at a depth of between 18.5 and 19.5 ft bgs. Concentrations of benzene and toluene below 1 mg/kg were detected in the soil samples collected from the borings. In June 2014, three soil borings were advanced at the site to a maximum depth of 10 ft. bgs. Two soil borings, OWS-1 and OWS-2, were advanced on the south and north side, respectively, of the oil/water separator located adjacent to the exit of the car wash on the southern portion of the property. A third boring, SS-1, was advanced inside the service area of the main site building, near the southern wall adjacent to a parts washer where staining was noted on the floor. Elevated concentrations of Total Petroleum Hydrocarbons as Diesel (TPHd) and Motor Oil (TPHmo) were reported in samples collected from boring SS-1 at depths of 2 to 3 ft. bgs. Additionally, concentrations

at 2-3 ft. and 8-10 ft. bgs. In December 2015, an additional site characterization was completed. Four additional borings were advanced and a total of sixteen soil samples from borings SB-2 through SB-5 were submitted for laboratory analysis. The samples were collected at

of polycyclic aromatic hydrocarbons (PAHs) and volatile organic compounds (VOCs) were detected in samples collected from the boring

Direction
Distance

Elevation Site Database(s) EPA ID Number

SAN JOSE CHEVROLET (Continued)

1004677535

EDR ID Number

depths of 2 ft, 4 ft, 6 ft, and 8 ft bgs from each boring. With the exception of TPHmo detected at 20 mg/kg in the soil sample collected at 2 ft bgs from boring SB-4, concentrations of TPHg, TPHd, TPHmo, PAHs and VOCs were not detected in any of the analyzed soil samples above laboratory reporting limits.

Click here to access the California GeoTracker records for this facility:

CERS HAZ WASTE:

Name: MOMENTUM CHEVROLET
Address: 3640 STEVENS CREEK BL
City,State,Zip: SAN JOSE, CA 95117

 Site ID:
 397761

 CERS ID:
 10352245

CERS Description: Hazardous Waste Generator

CERS TANKS:

Name: MOMENTUM CHEVROLET
Address: 3640 STEVENS CREEK BL
City,State,Zip: SAN JOSE, CA 95117

 Site ID:
 397761

 CERS ID:
 10352245

CERS Description: Aboveground Petroleum Storage

FINDS:

Registry ID: 110012213489

Environmental Interest/Information System

RCRAInfo is a national information system that supports the Resource Conservation and Recovery Act (RCRA) program through the tracking of events and activities related to facilities that generate, transport, and treat, store, or dispose of hazardous waste. RCRAInfo allows RCRA program staff to track the notification, permit, compliance, and corrective action activities required under RCRA.

Click this hyperlink while viewing on your computer to access additional FINDS: detail in the EDR Site Report.

ECHO:

Envid: 1004677535 Registry ID: 110012213489

DFR URL: http://echo.epa.gov/detailed-facility-report?fid=110012213489

CUPA SANTA CLARA:

Name: MOMENTUM CHEVROLET
Address: 3640 STEVENS CREEK BL
City,State,Zip: SAN JOSE, CA 95117
Region: SANTA CLARA

PE#: 2501

Program Description: HAZARDOUS MATERIALS BUSINESS PLAN

 Latitude:
 37.322428

 Longitude:
 -121.965274

 Record ID:
 PR0396843

Direction Distance

Elevation Site Database(s) EPA ID Number

SAN JOSE CHEVROLET (Continued)

1004677535

EDR ID Number

Facility ID: FA0254384

Name: MOMENTUM CHEVROLET
Address: 3640 STEVENS CREEK BL
City,State,Zip: SAN JOSE, CA 95117
Region: SANTA CLARA

PE#: 2206

Program Description: GENERATES 5 TO <25 TONS/YR

 Latitude:
 37.322428

 Longitude:
 -121.965274

 Record ID:
 PR0372225

 Facility ID:
 FA0254384

Name: MOMENTUM CHEVROLET
Address: 3640 STEVENS CREEK BL
City,State,Zip: SAN JOSE, CA 95117
Region: SANTA CLARA

PE#: 2011

Program Description: APSA FACILITY-SPCC TEMPLATE (<10,000 GAL CAP)

 Latitude:
 37.323144

 Longitude:
 -121.965013

 Record ID:
 PR0402485

 Facility ID:
 FA0270358

Name: MOMENTUM CHEVROLET
Address: 3640 STEVENS CREEK BL
City,State,Zip: SAN JOSE, CA 95117
Region: SANTA CLARA

PE#: 2205

Program Description: GENERATES 100 KG YR TO <5 TONS/YR

 Latitude:
 37.323144

 Longitude:
 -121.965013

 Record ID:
 PR0402482

 Facility ID:
 FA0270358

Name: MOMENTUM CHEVROLET
Address: 3640 STEVENS CREEK BL
City,State,Zip: SAN JOSE, CA 95117
Region: SANTA CLARA

PE#: Not reported

Program Description: HMBP FACILITY, 7-9 CHEMICALS

 Latitude:
 37.323144

 Longitude:
 -121.965013

 Record ID:
 PR0402483

 Facility ID:
 FA0270358

HAZNET:

Name: SAN JOSE CHEVROLET
Address: 3640 STEVENS CREEK BLVD
City,State,Zip: SAN JOSE, CA 95117

Year: 2003

GEPAID: CAR000098582
Contact: Jim Corder
Telephone: 4082493131
Mailing Name: Not reported

Mailing Address: 3030 STEVENS CREEK BLVD

Mailing City, St, Zip: SAN JOSE, CA 95128

Direction Distance

Elevation Site Database(s) **EPA ID Number**

SAN JOSE CHEVROLET (Continued)

1004677535

EDR ID Number

Gen County: Santa Clara NVD980895338 TSD EPA ID:

TSD County: 99 Tons: 0.3

CA Waste Code: 352-Other organic solids T03-Treatment, Incineration Method:

Santa Clara Facility County:

Name: SAN JOSE CHEVROLET Address: 3640 STEVENS CREEK BLVD SAN JOSE, CA 95117 City,State,Zip:

2002 Year:

GEPAID: CAR000098582 Contact: Jim Corder Telephone: 4082493131 Mailing Name: Not reported

Mailing Address: 3030 STEVENS CREEK BLVD

Mailing City,St,Zip: SAN JOSE, CA 95128

Gen County: Santa Clara TSD EPA ID: CAD059494310 TSD County: Santa Clara

Tons: 0.25

CA Waste Code: 352-Other organic solids

Method:

Facility County: Santa Clara

SAN JOSE CHEVROLET Name: Address: 3640 STEVENS CREEK BLVD City, State, Zip: SAN JOSE, CA 95117

Year: 2002

GEPAID: CAR000098582 Contact: Jim Corder Telephone: 4082493131 Mailing Name: Not reported

Mailing Address: 3030 STEVENS CREEK BLVD

Mailing City, St, Zip: SAN JOSE, CA 95128

Gen County: Santa Clara TSD EPA ID: CAD059494310 TSD County: Santa Clara Tons: Not reported

CA Waste Code:

H01-Transfer Station Method:

Facility County: Santa Clara

CERS:

MOMENTUM CHEVROLET Name: Address: 3640 STEVENS CREEK BLVD.

City,State,Zip: SAN JOSE, CA 95117

358932 Site ID: CERS ID: T10000007754 CERS Description: Cleanup Program Site

Affiliation:

Affiliation Type Desc: Local Agency Caseworker

AARON COSTA - SANTA CLARA COUNTY LOP Entity Name:

Entity Title: Not reported

Affiliation Address: 1555 Berger Drive, Suite 300

Distance

Elevation Site Database(s) EPA ID Number

SAN JOSE CHEVROLET (Continued)

1004677535

EDR ID Number

Affiliation City: SAN JOSE
Affiliation State: CA
Affiliation Country: Not reported
Affiliation Zip: Not reported
Affiliation Phone: 4089181954

Affiliation Type Desc: Regional Board Caseworker

Entity Name: Regional Water Board - SAN FRANCISCO BAY RWQCB (REGION 2)

Entity Title: Not reported

Affiliation Address: 1515 CLAY ST SUITE 1400

Affiliation City: OAKLAND
Affiliation State: CA

Affiliation Country: Not reported
Affiliation Zip: Not reported
Affiliation Phone: Not reported

Name:MOMENTUM CHEVROLETAddress:3640 STEVENS CREEK BLCity,State,Zip:SAN JOSE, CA 95117

 Site ID:
 397761

 CERS ID:
 10352245

CERS Description: Chemical Storage Facilities

Violations:

Site ID: 397761

Site Name: Momentum Chevrolet

Violation Date: 09-26-2016

Citation: HSC 6.67 25270.4.5(a) - California Health and Safety Code, Chapter

6.67, Section(s) 25270.4.5(a)

Violation Description: "Failure to prepare an SPCC Plan which fulfills all basic requirements

that include: 1. The SPCC Plan must be prepared in accordance with good engineering practices. 2. Have full approval of management at a

level of authority to commit the necessary resources to fully implement the SPCC Plan. 3. Prepare the SPCC Plan in writing. 4. Follow the sequence of the SPCC rule or include a cross-reference. 5. If the SPCC Plan calls for additional procedures, methods, or equipment not yet fully operational, discuss the items in separate

paragraphs."

Violation Notes: Plan was provided to Momentum Chevrolet by consultant, Celly Services

Inc, but is being maintained only as a electronic copy without management signature. You may print, sign and maintain the plan in hard copy or print page 3, scan, and re-insert/attach electronically.

Violation Division: Santa Clara County Environmental Health

Violation Program: APSA Violation Source: CERS

Site ID: 397761

Site Name: Momentum Chevrolet

Violation Date: 09-26-2016

Citation: HSC 6.67 25270.4.5(a) - California Health and Safety Code, Chapter

6.67, Section(s) 25270.4.5(a)

Violation Description: Failure to comply with one or more of the following requirements: 1.

Have record of inspections and integrity tests signed by the appropriate supervisor or inspector. 2. Keep written procedures and records of inspections and integrity tests for at least three years.

3. Keep comparison records.

Violation Notes: Records of inspections are incomplete. Records provided indicate only

Distance Elevation

ance EDR ID Number ation Site Database(s) EPA ID Number

SAN JOSE CHEVROLET (Continued)

1004677535

weekly inspection between 7/20 and 8/31 and did not include the year of testing. The form provided was specific to hazardous waste, and did not address SPCC specific concerns or non-waste tanks. Additionally, the form does not address the testing of overfill and monitoring equipment. Additionally, integrety testing is not addressed specifically in the plan. This testing is periodically required above

all other inspections.

Violation Division: Santa Clara County Environmental Health

Violation Program: APSA Violation Source: CERS

Site ID: 397761

Site Name: Momentum Chevrolet

Violation Date: 09-26-2016

Citation: HSC 6.67 25270.4.5(a) - California Health and Safety Code, Chapter

6.67, Section(s) 25270.4.5(a)

Violation Description: Failure to include in the SPCC Plan: 1. A contact list and phone

numbers for the facility response coordinator, National Response Center, cleanup contractors with an agreement for response, and all Federal, State, and local agencies who must be contacted in case of a discharge 2. Information and procedures that would enable a person reporting an oil discharge to relate all information as described in 40 CFR 112.7(a)(4), unless facility submitted a Facility Response

Plan

Violation Notes: Spill reporting is not completely discussed in the referenced

paragraph 7.1 on pages 11-12. The information to be recorded is

attached in Appendix C.

Violation Division: Santa Clara County Environmental Health

Violation Program: APSA Violation Source: CERS

Site ID: 397761

Site Name: Momentum Chevrolet

Violation Date: 09-26-2016

Citation: HSC 6.67 25270.4.5(a) - California Health and Safety Code, Chapter

6.67, Section(s) 25270.4.5(a)

Violation Description: Failure to regularly test liquid level sensing devices to ensure

proper operation.

Violation Notes: Facility does not have documentation of any maintenance for

overfill/level sensing devices.

Violation Division: Santa Clara County Environmental Health

Violation Program: APSA Violation Source: CERS

Site ID: 397761

Site Name: Momentum Chevrolet

Violation Date: 09-26-2016

Citation: HSC 6.67 25270.4.5(a) - California Health and Safety Code, Chapter

6.67, Section(s) 25270.4.5(a)

Violation Description: Failure to address in the SPCC Plan the type of oil and storage

capacity for each fixed container, and either the type of oil and storage capacity for each mobile or portable container, or an estimate of the potential number of mobile or portable containers, the types of

oil, and anticipated storage capacities.

Violation Notes: The plan does not address storage of oil in the 220 gallon tank

located in the service area. Also, plan identifies the ATF tank as being 360 gallons. Plate on tank top identifies tank as 480 gallon

Distance EDR ID Number Elevation Site EDR ID Number Database(s) EPA ID Number

SAN JOSE CHEVROLET (Continued)

1004677535

capacity.

Violation Division: Santa Clara County Environmental Health

Violation Program: APSA Violation Source: CERS

Site ID: 397761

Site Name: Momentum Chevrolet

Violation Date: 09-26-2016

Citation: HSC 6.67 25270.4.5(a) - California Health and Safety Code, Chapter

6.67, Section(s) 25270.4.5(a)

Violation Description: "Failure to prepare an SPCC Plan which fulfills all basic requirements

that include: 1. The SPCC Plan must be prepared in accordance with good engineering practices. 2. Have full approval of management at a level of authority to commit the necessary resources to fully

implement the SPCC Plan. 3. Prepare the SPCC Plan in writing. 4. Follow the sequence of the SPCC rule or include a cross-reference. 5. If the SPCC Plan calls for additional procedures, methods, or equipment not yet fully operational, discuss the items in separate

paragraphs."

Violation Notes: the plan as provided includes a cross reference. The cross reference

has the following problems: 112.7(h)(1) refers to section 4.4 but the section is incomplete 112.7(e) refers to section spill control, not inspections 112.8(c)(3) references 5.1, but the pertinent information

is in 5.4

Violation Division: Santa Clara County Environmental Health

Violation Program: APSA Violation Source: CERS

Site ID: 397761

Site Name: Momentum Chevrolet

Violation Date: 09-26-2016

Citation: HSC 6.67 25270.4.5(a) - California Health and Safety Code, Chapter

6.67, Section(s) 25270.4.5(a)

Violation Description: Failure to include in the SPCC Plan a prediction of the direction,

rate of flow, and total quantity of oil that could be discharged for each type of major equipment failure where experience indicates a reasonable potential for equipment failure. The rate of flow is not

required on a Tier I qualified facility SPCC Plan. Provided spill failure analysis and prediction of

Violation Notes: Provided spill failure analysis and prediction of

direction/rate/quantities do not address releases from overhead delivery hoses in the service area and containment of releases to the

shop floor.

Violation Division: Santa Clara County Environmental Health

Violation Program: APSA Violation Source: CERS

Site ID: 397761

Site Name: Momentum Chevrolet

Violation Date: 09-26-2016

Citation: HSC 6.67 25270.4.5(a) - California Health and Safety Code, Chapter

6.67, Section(s) 25270.4.5(a)

Violation Description: Failure to include in the SPCC Plan: 1. A contact list and phone

numbers for the facility response coordinator, National Response Center, cleanup contractors with an agreement for response, and all Federal, State, and local agencies who must be contacted in case of a discharge 2. Information and procedures that would enable a person reporting an oil discharge to relate all information as described in

Distance

Elevation Site Database(s) EPA ID Number

SAN JOSE CHEVROLET (Continued)

1004677535

EDR ID Number

40 CFR 112.7(a)(4), unless facility submitted a Facility Response

Plan.

Violation Notes: County of Santa Clara, Dept of Environmental Health is not listed in

the emergency contact list. Please add DEH to list (408) 918-3400,

1555 Berger Drive 3rd floor, San Jose, CA 95125

Violation Division: Santa Clara County Environmental Health

Violation Program: APSA Violation Source: CERS

Evaluation:

Eval General Type: Compliance Evaluation Inspection

Eval Date: 09-26-2016

Violations Found: Yes

Eval Type: Routine done by local agency

Eval Notes: Site is a auto dealership with affiliated auto service areas. Oil

containers include tanks (120-480 gal) and 55 gallon drums. All tanks area UL listed double walled. Oil storage room is bermed for containment. All oil storage in this room with exception of one 220 gallon double walled tank marked for 5/W30 oil in the service area. Service area has drain running mid-line that is believed to flow to a oil water separator. This system is not discussed anywhere in the plan Training provided 8/15/16. records available demonstrated SPCC specific topics discussed with oil handlers. Plan identifies storage of 8x55 gallon containers. (as an approximation). Noted 11 x 55 gallon drums onsite. If this number starts to exceed 8 by any substantial amount, plan should be amended. Plan developed by Celly Services, dated June 27, 2015. NOTE: certifying PE has signed and dated the plan. Date on PE Certification is 6/27/2017. With revisions to plan.

please change to actual date [Truncated]

Eval Division: Santa Clara County Environmental Health

Eval Program: APSA Eval Source: CERS

Affiliation:

Affiliation Type Desc:

Entity Name:

Entity Title:

Affiliation Address:

Legal Owner

RMH III, INC

Not reported

2575 Auto Mall Pkwy

Affiliation City: Fairfield
Affiliation State: CA

Affiliation Country: United States
Affiliation Zip: 94533

Affiliation Phone: (707) 402-3100

Affiliation Type Desc: Operator

Entity Name: Rahim Hassanally **Entity Title:** Not reported Affiliation Address: Not reported Affiliation City: Not reported Affiliation State: Not reported Affiliation Country: Not reported Affiliation Zip: Not reported Affiliation Phone: (707) 402-3100

Affiliation Type Desc: Facility Mailing Address
Entity Name: Mailing Address

Direction Distance

Elevation Site Database(s) **EPA ID Number**

SAN JOSE CHEVROLET (Continued)

1004677535

EDR ID Number

Entity Title: Not reported Affiliation Address: 2575 Auto Mall Pkwy

Affiliation City: Fairfield Affiliation State: CA Not reported Affiliation Country: Affiliation Zip: 94533 Affiliation Phone: Not reported

Affiliation Type Desc: **CUPA** District

Entity Name: Santa Clara County Environmental Health

Entity Title: Not reported

Affiliation Address: 1555 Berger Drive, Suite 300

Affiliation City: San Jose Affiliation State: CA Affiliation Country: Not reported 95112-2716 Affiliation Zip: Affiliation Phone: (408) 918-3400

Affiliation Type Desc: **Document Preparer**

Chris Mamoulelis, Celly Services, Inc. **Entity Name:**

Entity Title: Not reported Affiliation Address: Not reported Affiliation City: Not reported Affiliation State: Not reported Affiliation Country: Not reported Affiliation Zip: Not reported Affiliation Phone: Not reported

Affiliation Type Desc: **Environmental Contact Entity Name:** David McMahon Entity Title: Not reported

Affiliation Address: 3640 STEVENS CREEK BL

Affiliation City: SAN JOSE

Affiliation State:

Affiliation Country: Not reported Affiliation Zip: 95117 Affiliation Phone: Not reported

Affiliation Type Desc: Identification Signer

Entity Name: Steve Price

Chief Compliance Officer Entity Title:

Affiliation Address: Not reported Affiliation City: Not reported Not reported Affiliation State: Affiliation Country: Not reported Affiliation Zip: Not reported Affiliation Phone: Not reported

Affiliation Type Desc: Parent Corporation Entity Name: Momentum Auto Group

Entity Title: Not reported Affiliation Address: Not reported Affiliation City: Not reported Affiliation State: Not reported Affiliation Country: Not reported Affiliation Zip: Not reported Affiliation Phone: Not reported

Direction Distance

Elevation Site **EPA ID Number** Database(s)

N97 RMH3 INC DBA MOMENTVM CHEVOLET RCRA NonGen / NLR 1024844577 CAL000397126

East 3640 STEVENS CREEK BLVD

0.185 mi.

1/8-1/4 SAN JOSE, CA 95117

977 ft. Site 4 of 6 in cluster N Relative: RCRA NonGen / NLR:

Lower Date form received by agency: 2014-05-29 00:00:00.0

RMH3 INC DBA MOMENTVM CHEVOLET Facility name: Actual:

Facility address: 3640 STEVENS CREEK BLVD 130 ft.

SAN JOSE, CA 95117

EPA ID: CAL000397126 KEN HOCTER Contact:

Contact address: 3640 STEVENS CREEK BLVD

SAN JOSE, CA 95117-0000

Contact country: Not reported Contact telephone: 408-249-3131

Contact email: KHOCTER@MOMENTUMAUTOGROUP.COM

EPA Region: 09

Classification: Non-Generator

Description: Handler: Non-Generators do not presently generate hazardous waste

Owner/Operator Summary:

KEN HOCTER Owner/operator name:

Owner/operator address: 3640 STEVENS CREEK BLVD

SAN JOSE, CA 95117

Owner/operator country: Not reported Owner/operator telephone: 408-249-3131 Owner/operator email: Not reported Owner/operator fax: Not reported Owner/operator extension: Not reported Legal status: Other Owner/Operator Type: Operator Owner/Op start date: Not reported Owner/Op end date: Not reported

Owner/operator name: RMH III, INC

Owner/operator address: 3640 STEVENS CREEK BLVD

SAN JOSE, CA 95117

Owner/operator country: Not reported Owner/operator telephone: 707-402-3100 Owner/operator email: Not reported Owner/operator fax: Not reported Owner/operator extension: Not reported Legal status: Other Owner/Operator Type: Owner Owner/Op start date: Not reported Owner/Op end date: Not reported

Handler Activities Summary:

U.S. importer of hazardous waste: No Mixed waste (haz. and radioactive): No Recycler of hazardous waste: No Transporter of hazardous waste: Yes Treater, storer or disposer of HW: No Underground injection activity: No On-site burner exemption: No Furnace exemption: No

EDR ID Number

Direction Distance

EDR ID Number Elevation Site Database(s) **EPA ID Number**

RMH3 INC DBA MOMENTVM CHEVOLET (Continued)

1024844577

HAZMAT

Used oil fuel burner: No Used oil processor: No User oil refiner: No Used oil fuel marketer to burner: No Used oil Specification marketer: No Used oil transfer facility: No Used oil transporter: No

No violations found Violation Status:

N98 **MOMENTUM CHEVROLET** AST S112912185 3640 STEVENS CREEK BL **East HAZNET** N/A

1/8-1/4 0.185 mi.

977 ft. Site 5 of 6 in cluster N

SAN JOSE, CA 95117

Relative: AST: Lower Name:

MOMENTUM CHEVROLET Address: 3640 STEVENS CREEK BL Actual:

SAN JOSE,95117 130 ft. City/Zip:

Certified Unified Program Agencies: Not reported RHM3 INC Owner: Total Gallons: Not reported CERSID: 10352245 Facility ID: Not reported

Business Name: Momentum Auto Group

Phone: 408-490-0007 Fax: 408-244-2749 Mailing Address: 2575 Auto Mall Pkwy

Mailing Address City: Fairfield Mailing Address State: CA Mailing Address Zip Code: 94533 Operator Name: Ole Wiffer Operator Phone: 707-402-3100 707-402-3100 Owner Phone: Owner Mail Address: 2575 Auto Mall Pkwy

Owner State: CA Owner Zip Code: 94533 Owner Country: **United States** Property Owner Name: Not reported Property Owner Phone: Not reported Property Owner Mailing Address: Not reported Property Owner City: Not reported Property Owner Stat: Not reported Not reported Property Owner Zip Code: **Property Owner Country:** Not reported

CAL000397126

HAZNET:

EPAID:

ARGONAUT HOLDINGS INC Name: Address: 3640 STEVENS CREEK SAN JOSE, CA 951270000 City,State,Zip:

Year: 2001

GEPAID: CAC002322585

Contact: DON KOCH/ PROJ MGR

Telephone: 9497523207 Mailing Name: Not reported

Mailing Address: 485 WEST MILWALKIE AVE

Direction Distance

Elevation Site Database(s) EPA ID Number

MOMENTUM CHEVROLET (Continued)

S112912185

EDR ID Number

Mailing City, St, Zip: DETROIT, MI 482020000

Gen County: Santa Clara
TSD EPA ID: CAD059494310
TSD County: Santa Clara
Tons: 0.14

CA Waste Code: 343-Unspecified organic liquid mixture

Method: D99-Disposal, Other

Facility County: Santa Clara

Name: ARGONAUT HOLDINGS INC Address: 3640 STEVENS CREEK City,State,Zip: SAN JOSE, CA 951270000

Year: 2001

GEPAID: CAC002322585

Contact: DON KOCH/ PROJ MGR

Telephone: 9497523207 Mailing Name: Not reported

Mailing Address: 485 WEST MILWALKIE AVE Mailing City, St, Zip: DETROIT, MI 482020000

Gen County: Santa Clara
TSD EPA ID: CAD059494310
TSD County: Santa Clara

Tons: 0.03

CA Waste Code: 232-Pesticides and other waste associated with pesticide production

Method: H01-Transfer Station

Facility County: Santa Clara

Name: ARGONAUT HOLDINGS INC Address: 3640 STEVENS CREEK City,State,Zip: SAN JOSE, CA 951270000

Year: 2000

GEPAID: CAC002322585

Contact: DON KOCH/ PROJ MGR

Telephone: 9497523207 Mailing Name: Not reported

Mailing Address: 485 WEST MILWALKIE AVE Mailing City, St, Zip: DETROIT, MI 482020000

Gen County: Santa Clara
TSD EPA ID: CAD050806850
TSD County: Los Angeles
Tons: 0.9174

CA Waste Code: 352-Other organic solids Method: H01-Transfer Station

Facility County: Santa Clara

Name: ARGONAUT HOLDINGS INC
Address: 3640 STEVENS CREEK
City, State, Zip: SAN JOSE, CA 951270000

Year: 2000

GEPAID: CAC002322585

Contact: DON KOCH/ PROJ MGR

Telephone: 9497523207 Mailing Name: Not reported

Mailing Address: 485 WEST MILWALKIE AVE Mailing City, St, Zip: DETROIT, MI 482020000

Gen County: Santa Clara
TSD EPA ID: CAD981382732

Direction Distance

Distance Elevation Site EDR ID Number

EDR ID Number

EPA ID Number

MOMENTUM CHEVROLET (Continued)

S112912185

TSD County: Alameda Tons: 143.276

CA Waste Code: 151-Asbestos containing waste

Method: D80-Disposal, Land Fill

Facility County: Santa Clara

SAN JOSE HAZMAT:

Name: MOMENTUM CHEVROLET Address: 3640 STEVENS CREEK BL City,State,Zip: SAN JOSE, CA 95117

Region: SAN JOSE File Num: 495462 Class: Auto Repair

Q99 IA 052813 JIFFY LUBE #1299 CUPA Listings S121474151
SW 403 SARATOGA AV N/A

SW 403 SARATOGA AV 1/8-1/4 SAN JOSE, CA 95129

0.198 mi.

1047 ft. Site 1 of 6 in cluster Q

Relative: CUPA SANTA CLARA:

HigherName:IA 052813 JIFFY LUBE #1299Actual:Address:403 SARATOGA AV145 ft.City,State,Zip:SAN JOSE, CA 95129

Region: SANTA CLARA

PE#: 2011

Program Description: APSA FACILITY-SPCC TEMPLATE (<10,000 GAL CAP)

 Latitude:
 37.32013

 Longitude:
 -121.972556

 Record ID:
 PR0399450

 Facility ID:
 FA0263566

Name: IA 052813 JIFFY LUBE #1299

Address: 403 SARATOGA AV
City,State,Zip: SAN JOSE, CA 95129
Region: SANTA CLARA
PE#: Not reported

Program Description: HMBP FACILITY, 7-9 CHEMICALS

 Latitude:
 37.32013

 Longitude:
 -121.972556

 Record ID:
 PR0397166

 Facility ID:
 FA0263566

Name: IA 052813 JIFFY LUBE #1299

Address: 403 SARATOGA AV
City,State,Zip: SAN JOSE, CA 95129
Region: SANTA CLARA

PE#: 2206

Program Description: GENERATES 5 TO <25 TONS/YR

 Latitude:
 37.32013

 Longitude:
 -121.972556

 Record ID:
 PR0388271

 Facility ID:
 FA0263566

Direction Distance

Distance Elevation Site EDR ID Number

EDR ID Number

EPA ID Number

Q100 JIFFY LUBE #1299 AST 1007678536

SW 403 SARATOGA AVE SWEEPS UST N/A

1/8-1/4 SAN JOSE, CA 95129 FINDS

Not reported

Not reported

0.198 mi.

1047 ft. Site 2 of 6 in cluster Q

Relative: AST:

 Higher
 Name:
 JIFFY LUBE #1299

 Actual:
 Address:
 403 SARATOGA AVE.

145 ft. City/Zip: SAN JOSE,

Certified Unified Program Agencies: Santa Clara County

Owner: JIFFY LUBE INTERNATIONAL, INC.

5,320 Total Gallons: CERSID: Not reported Facility ID: Not reported **Business Name:** Not reported Phone: Not reported Fax: Not reported Mailing Address: Not reported Mailing Address City: Not reported Mailing Address State: Not reported Mailing Address Zip Code: Not reported Operator Name: Not reported Operator Phone: Not reported Owner Phone: Not reported Owner Mail Address: Not reported Not reported Owner State: Not reported Owner Zip Code: Owner Country: Not reported Property Owner Name: Not reported Property Owner Phone: Not reported Property Owner Mailing Address: Not reported Property Owner City: Not reported Property Owner Stat: Not reported Property Owner Zip Code: Not reported

SWEEPS UST:

EPAID:

Property Owner Country:

Name: JIFFY LUBE #1299 Address: 403 SARATOGA AVE

SAN JOSE City: Not reported Status: Comp Number: 402980 Number: Not reported Board Of Equalization: Not reported Not reported Referral Date: Action Date: Not reported Created Date: Not reported Not reported Owner Tank Id:

SWRCB Tank Id: 43-060-402980-000001

Tank Status: Not reported
Capacity: 10000
Active Date: Not reported
Tank Use: M.V. FUEL
STG: PRODUCT
Content: REG UNLEADED

Number Of Tanks: 4

Direction Distance

Elevation Site Database(s) EPA ID Number

JIFFY LUBE #1299 (Continued)

1007678536

EDR ID Number

Name: JIFFY LUBE #1299 Address: 403 SARATOGA AVE

SAN JOSE City: Status: Not reported Comp Number: 402980 Not reported Number: Board Of Equalization: Not reported Referral Date: Not reported Action Date: Not reported Created Date: Not reported Owner Tank Id: Not reported

SWRCB Tank ld: 43-060-402980-000002

Tank Status: Not reported
Capacity: 10000
Active Date: Not reported
Tank Use: M.V. FUEL
STG: PRODUCT
Content: REG UNLEADED
Number Of Tanks: Not reported

Name: JIFFY LUBE #1299 Address: 403 SARATOGA AVE

City: SAN JOSE Status: Not reported 402980 Comp Number: Number: Not reported Board Of Equalization: Not reported Referral Date: Not reported Action Date: Not reported Created Date: Not reported Owner Tank Id: Not reported

SWRCB Tank Id: 43-060-402980-000003

Tank Status: Not reported
Capacity: 5000
Active Date: Not reported
Tank Use: M.V. FUEL
STG: PRODUCT
Content: LEADED
Number Of Tanks: Not reported

Name: JIFFY LUBE #1299 Address: 403 SARATOGA AVE

City: SAN JOSE Status: Not reported 402980 Comp Number: Number: Not reported Board Of Equalization: Not reported Referral Date: Not reported Action Date: Not reported Created Date: Not reported Not reported Owner Tank Id:

SWRCB Tank Id: 43-060-402980-000004

Tank Status: Not reported
Capacity: 1000
Active Date: Not reported
Tank Use: OIL
STG: WASTE

Direction Distance

EDR ID Number Elevation Site Database(s) **EPA ID Number**

JIFFY LUBE #1299 (Continued)

Content: Not reported Not reported Number Of Tanks:

FINDS:

110017964149 Registry ID:

Environmental Interest/Information System

UORS (California - Used Oil Recycling System). California Integrated Waste Management Board (CIWMB) helps communities establish and promote

convenient collection opportunities for used oil and used oil filters.

Click this hyperlink while viewing on your computer to access additional FINDS: detail in the EDR Site Report.

Q101 CHEVRON #9-4510 LUST S104541949

403 S SARATOGA AVE HIST LUST SW N/A 1/8-1/4 **SAN JOSE, CA 95113 HIST UST**

0.198 mi. 1047 ft.

Site 3 of 6 in cluster Q

LUST REG 2: Relative: Higher Region:

Facility Id: Not reported Actual: Facility Status: Case Closed 145 ft. 07S1W16J02f Case Number:

How Discovered: Not reported Not reported Leak Cause: Leak Source: Not reported Date Leak Confirmed: Not reported Oversight Program: LUST

2

Prelim. Site Assesment Wokplan Submitted: Not reported Preliminary Site Assesment Began: 12/29/1988 Pollution Characterization Began: 12/29/1988 Pollution Remediation Plan Submitted: Not reported Date Remediation Action Underway: Not reported Date Post Remedial Action Monitoring Began: Not reported

LUST SANTA CLARA:

Name: CHEVRON #9-4510 Address: 403 S SARATOGA AVE

SAN JOSE, CA City,State,Zip: SANTA CLARA Region: SCVWD ID: 07S1W16J02F Date Closed: 05/06/1992 EDR Link ID: 07S1W16J02F

LUST:

CHEVRON #9-4510 Name: Address: 403 S SARATOGA AVE City,State,Zip: SAN JOSE, CA 95113 Lead Agency: SANTA CLARA COUNTY LOP

Case Type: LUST Cleanup Site

Geo Track: http://geotracker.waterboards.ca.gov/profile_report.asp?global_id=T0608500384

Global Id: T0608500384 1007678536

CERS

Direction Distance

Elevation Site Database(s) EPA ID Number

CHEVRON #9-4510 (Continued)

S104541949

EDR ID Number

 Latitude:
 37.3198508148175

 Longitude:
 -121.973090171814

 Status:
 Completed - Case Closed

Status Date: 05/06/1992
Case Worker: UST
RB Case Number: Not reported

Local Agency: SANTA CLARA COUNTY LOP

File Location: All Files are on GeoTracker or in the Local Agency Database

Local Case Number: Not reported Potential Media Affect: Soil Potential Contaminants of Concern: Gasoline Site History: Not reported

LUST:

Global Id: T0608500384

Contact Type: Regional Board Caseworker
Contact Name: Regional Water Board

Organization Name: SAN FRANCISCO BAY RWQCB (REGION 2)

Address: 1515 CLAY ST SUITE 1400

City: OAKLAND
Email: Not reported
Phone Number: Not reported

Global Id: T0608500384

Contact Type: Local Agency Caseworker
Contact Name: UST CASE WORKER
Organization Name: SANTA CLARA COUNTY LOP
Address: 1555 Berger Drive, Suite 300

City: SAN JOSE

Email: Not reported Phone Number: 4089183400

LUST:

Global Id: T0608500384
Action Type: RESPONSE
Date: 01/16/1989

Action: Other Report / Document

 Global Id:
 T0608500384

 Action Type:
 Other

 Date:
 02/22/1989

 Action:
 Leak Reported

Global Id: T0608500384
Action Type: ENFORCEMENT
Date: 03/25/1992

Action: Notice of Responsibility - #39580

Global Id: T0608500384
Action Type: ENFORCEMENT
Date: 05/06/1992

Action: Closure/No Further Action Letter

LUST:

Global Id: T0608500384

Status: Open - Case Begin Date

Status Date: 12/29/1988

Direction Distance

EDR ID Number Elevation Site Database(s) **EPA ID Number**

CHEVRON #9-4510 (Continued)

S104541949

Global Id: T0608500384

Status: Open - Site Assessment

12/29/1988 Status Date:

T0608500384 Global Id:

Completed - Case Closed Status:

05/06/1992 Status Date:

HIST LUST SANTA CLARA:

Name: Chevron #9-4510 Address: 403 S Saratoga Ave

City: San Jose Region: SANTA CLARA

Region Code:

SCVWD ID: 07S1W16J02 Oversite Agency: SCVWD

Date Listed: 1991-03-21 00:00:00 Closed Date: 1992-05-06 00:00:00

HIST UST:

Name: 94510

Address: 403 S SARATOGA AVE City,State,Zip: **SAN JOSE, CA 95129**

0002D043 File Number:

URL: http://geotracker.waterboards.ca.gov/ustpdfs/pdf/0002D043.pdf

Region: Not reported Facility ID: Not reported Facility Type: Not reported Other Type: Not reported Not reported Contact Name: Telephone: Not reported Owner Name: Not reported Not reported Owner Address: Owner City,St,Zip: Not reported Total Tanks: Not reported

Not reported Tank Num: Not reported Container Num: Year Installed: Not reported Tank Capacity: Not reported Tank Used for: Not reported Not reported Type of Fuel: Not reported Container Construction Thickness: Leak Detection: Not reported

Click here for Geo Tracker PDF:

CERS:

Name: CHEVRON #9-4510 Address: 403 S SARATOGA AVE SAN JOSE, CA 95113 City,State,Zip:

Site ID: 247668 CERS ID: T0608500384

CERS Description: Leaking Underground Storage Tank Cleanup Site

Direction Distance

EDR ID Number Elevation Site Database(s) **EPA ID Number**

CHEVRON #9-4510 (Continued)

S104541949

Affiliation:

Affiliation Type Desc: Local Agency Caseworker

Entity Name: UST CASE WORKER - SANTA CLARA COUNTY LOP

Entity Title: Not reported

Affiliation Address: 1555 Berger Drive, Suite 300

Affiliation City: SAN JOSE

Affiliation State: CA

Affiliation Country: Not reported Affiliation Zip: Not reported Affiliation Phone: 4089183400

Affiliation Type Desc: Regional Board Caseworker

Entity Name: Regional Water Board - SAN FRANCISCO BAY RWQCB (REGION 2)

Entity Title: Not reported

Affiliation Address: 1515 CLAY ST SUITE 1400

Affiliation City: OAKLAND

Affiliation State: CA

Affiliation Country: Not reported Affiliation Zip: Not reported Affiliation Phone: Not reported

Q102 HIST CORTESE S102426869 **CHEVRON** SW **403 SARATOGA HAZMAT** N/A

1/8-1/4 **SAN JOSE, CA 94608**

0.198 mi.

Site 4 of 6 in cluster Q 1047 ft.

Relative: HIST CORTESE:

Higher edr_fname: CHEVRON edr fadd1: 403 SARATOGA Actual: City,State,Zip: SAN JOSE, CA 94608 145 ft.

CORTESE Region: Facility County Code: 43 Reg By: LTNKA Reg Id: 43-0327

SAN JOSE HAZMAT:

OUT OF BUSINESS Name: Address: 403 SARATOGA AV SAN JOSE, CA 95129-1326 City,State,Zip:

Date of Data: AS OF 02/07/2014 Region: SAN JOSE File Num: 402980 Class: Auto Repair

OUT OF BUSINESS Name: Address: 403 SARATOGA AV City,State,Zip: **SAN JOSE, CA 95129**

Region: SAN JOSE File Num: 402980 Class: Auto Repair

Direction Distance

Distance Elevation Site EDR ID Number

EDR ID Number

EPA ID Number

Q103 94510 HIST UST U001602986 SW 403 SARATOGA AVE N/A

SW 403 SARATOGA AVE 1/8-1/4 SAN JOSE, CA 95129

0.198 mi.

1047 ft. Site 5 of 6 in cluster Q

Relative: HIST UST:
Higher Name: 94510

Actual:Address:403 SARATOGA AVE145 ft.City,State,Zip:SAN JOSE, CA 95129

File Number: Not reported URL: Not reported Region: STATE Facility ID: 00000062636 Facility Type: Gas Station Other Type: Not reported KING,C J JR Contact Name: Telephone: 4082960780

Owner Name: CHEVRON U.S.A. INC.

Owner Address: 575 MARKET

Owner City, St, Zip: SAN FRANCISCO, CA 94105

Total Tanks: 0004

Tank Num: 001 Container Num: 1 Year Installed: 1967 00010000 Tank Capacity: **PRODUCT** Tank Used for: Type of Fuel: Not reported Container Construction Thickness: 0000250 Stock Inventor Leak Detection:

Tank Num: 002 Container Num: 2 Year Installed: 1967 Tank Capacity: 00005000 Tank Used for: **PRODUCT** Not reported Type of Fuel: Container Construction Thickness: 0000250 Leak Detection: Stock Inventor

003 Tank Num: Container Num: 3 Year Installed: 1967 Tank Capacity: 00010000 **PRODUCT** Tank Used for: Not reported Type of Fuel: Container Construction Thickness: 0000250 Leak Detection: Stock Inventor

Tank Num: 004 Container Num: 4 1967 Year Installed: Tank Capacity: 00001000 Tank Used for: WASTE Type of Fuel: Not reported Container Construction Thickness: 0000130 Leak Detection: Stock Inventor

Direction Distance

EDR ID Number Elevation Site Database(s) **EPA ID Number**

Q104 JIFFY LUBE #1299 **CUPA Listings** S121469895 SW

N/A

403 SARATOGA AV 1/8-1/4 **SAN JOSE, CA 95129**

0.198 mi.

1047 ft. Site 6 of 6 in cluster Q

Relative: CUPA SANTA CLARA: Higher

JIFFY LUBE #1299 Name: Address: 403 SARATOGA AV Actual: City,State,Zip: **SAN JOSE, CA 95129** 145 ft. Region: SANTA CLARA

> PE#: 2206

GENERATES 5 TO <25 TONS/YR Program Description:

Latitude: 37.32013 -121.972556 Longitude: Record ID: PR0317277 Facility ID: FA0209329

N105 **TEXACO** LUST U001602977

ENE 3690 STEVENS CREEK HIST UST N/A 1/8-1/4 SAN JOSE, CA 95117 **HIST CORTESE**

0.199 mi.

1051 ft. Site 6 of 6 in cluster N LUST SANTA CLARA: Relative: Lower TEXACO Name:

Address: 3690 STEVENS CREEK BLVD Actual:

SAN JOSE, CA City,State,Zip: 127 ft.

> Region: SANTA CLARA SCVWD ID: 07S1W15M01F Date Closed: Not reported EDR Link ID: 07S1W15M01F

HIST UST:

TEXACO Name:

Address: 3690 STEVENS CREEK BLVD & BOYN

City, State, Zip: SAN JOSE, CA 95128

File Number: Not reported URL: Not reported Region: STATE Facility ID: 00000016074 Facility Type: Gas Station Other Type: Not reported Contact Name: Not reported Telephone: 000000000 Owner Name: **TEXACO USA**

Owner Address: 3350 WILSHIRE BLVD. Owner City, St, Zip: LOS ANGELES, CA 90010

Total Tanks: 0003

Tank Num: 001 Container Num:

Not reported Year Installed: Tank Capacity: 00012000 **PRODUCT** Tank Used for: Type of Fuel: UNLEADED Container Construction Thickness: Not reported Leak Detection: Stock Inventor, 10

Direction Distance

Elevation Site Database(s) **EPA ID Number**

TEXACO (Continued) U001602977

Tank Num: 002 Container Num: 2

Not reported Year Installed: Tank Capacity: 00012000 Tank Used for: **PRODUCT** Type of Fuel: **UNLEADED** Container Construction Thickness: Not reported Leak Detection: Stock Inventor, 10

Tank Num: 003 Container Num: 3

Year Installed: Not reported 00012000 Tank Capacity: Tank Used for: **PRODUCT** Type of Fuel: REGULAR Container Construction Thickness: Not reported Leak Detection: Stock Inventor, 10

HIST CORTESE:

edr_fname: **TEXACO**

edr_fadd1: 3690 STEVENS CREEK City,State,Zip: SAN JOSE, CA 95117

Region: CORTESE Facility County Code: Reg By: **LTNKA** Reg Id: 43-1452

JOHN MICHAEL SOBRATO SINGLE MBR SOBRATO DEVELOPMEN 106 RCRA NonGen / NLR 1024776122 CAC002996057

SSW **470 SARATOGA AVE** 1/8-1/4 **SAN JOSE, CA 95129**

0.205 mi. 1080 ft.

Relative: RCRA NonGen / NLR:

Higher Date form received by agency: 2019-01-10 00:00:00.0

Facility name: JOHN MICHAEL SOBRATO SINGLE MBR SOBRATO DEVELOPMENT COMPANY #940, LLC Actual:

144 ft. Facility address: 470 SARATOGA AVE

> BLDG 479-102 SAN JOSE, CA 95129

CAC002996057 EPA ID:

Mailing address: 10600 N. DE ANZA BLVD. STE 2000

CUPERTINO, CA 95014

CARLOS ZAVALA Contact:

10600 N. DE ANZA BLVD. STE 2000 Contact address:

CUPERTINO, CA 95014

Contact country: Not reported 408-417-9293 Contact telephone:

Contact email: CLAUDIA.MIRANDA@ATIRESTORATION.COM

EPA Region: 09

Classification:

Description: Handler: Non-Generators do not presently generate hazardous waste

Owner/Operator Summary:

Owner/operator name: JOHN MICHAEL SOBRATO SINGLE MBR SOB

Owner/operator address: 10600 N. DE ANZA BLVD. STE 2000

CUPERTINO, CA 95014

Owner/operator country: Not reported **EDR ID Number**

Direction Distance

EDR ID Number Elevation Site **EPA ID Number** Database(s)

JOHN MICHAEL SOBRATO SINGLE MBR SOBRATO DEVELOPMENT COMPANY (Continued)

1024776122

Owner/operator telephone: 408-417-9293 Owner/operator email: Not reported Owner/operator fax: Not reported Owner/operator extension: Not reported Legal status: Other Owner/Operator Type: Owner Owner/Op start date: Not reported Owner/Op end date: Not reported

Owner/operator name: CARLOS ZAVALA

Owner/operator address: 10600 N. DE ANZA BLVD. STE 2000

CUPERTINO, CA 95014

Owner/operator country: Not reported Owner/operator telephone: 408-417-9293 Owner/operator email: Not reported Owner/operator fax: Not reported Not reported Owner/operator extension: Legal status: Other Owner/Operator Type: Operator Not reported Owner/Op start date: Owner/Op end date: Not reported

Handler Activities Summary:

U.S. importer of hazardous waste: No Mixed waste (haz. and radioactive): No Recycler of hazardous waste: No Transporter of hazardous waste: No Treater, storer or disposer of HW: No Underground injection activity: No On-site burner exemption: No Furnace exemption: No Used oil fuel burner: No Used oil processor: No User oil refiner: No Used oil fuel marketer to burner: No Used oil Specification marketer: No Used oil transfer facility: No Used oil transporter: No

No violations found Violation Status:

R107 STEVENS CREEK CHRYSLER JEEP DODGE **CERS HAZ WASTE** U001603008

4100 STEVENS CREEK BL West **HIST UST** N/A 1/8-1/4 **SAN JOSE, CA 95129 CERS TANKS** 0.213 mi. **CUPA Listings**

1126 ft. Site 1 of 11 in cluster R **HAZMAT CERS**

Relative:

Higher CERS HAZ WASTE:

STEVENS CREEK CHRYSLER JEEP DODGE Name: Actual: 140 ft.

Address: 4100 STEVENS CREEK BL City,State,Zip: SAN JOSE, CA 95129

Site ID: 71518 CERS ID: 10352698

Hazardous Waste Generator **CERS** Description:

HIST UST:

Name: SAN JOSE DATSUN

Direction Distance

EDR ID Number Elevation Site Database(s) **EPA ID Number**

STEVENS CREEK CHRYSLER JEEP DODGE (Continued)

U001603008

Address: 4100 STEVENS CREEK BLVD

City,State,Zip: **SAN JOSE, CA 95129**

File Number: 00020853

URL: http://geotracker.waterboards.ca.gov/ustpdfs/pdf/00020853.pdf

Region: STATE Facility ID: 00000008922 Facility Type: Other

Other Type: **AUTO DEALERSHIP** Contact Name: SAL MARGO Telephone: 4082476500

SAN JOSE DATSUN Owner Name:

4100 STEVENS CREEK BOULEVARD Owner Address:

SAN JOSE, CA 95129 Owner City, St, Zip:

Total Tanks: 0003

Tank Num: 001 Container Num: 1973 Year Installed: Tank Capacity: 00002000 **PRODUCT** Tank Used for: Type of Fuel: UNLEADED Container Construction Thickness: Not reported Leak Detection: None

002 Tank Num: Container Num: 2 Year Installed: 1973 Tank Capacity: 00000550 Tank Used for: WASTE Type of Fuel: WASTE OIL Container Construction Thickness: Not reported Leak Detection: None

Tank Num: 003 Container Num: 3

Year Installed: Not reported Tank Capacity: 00000550 Tank Used for: **PRODUCT** Type of Fuel: Not reported Container Construction Thickness: Not reported Leak Detection: None

Click here for Geo Tracker PDF:

CERS TANKS:

STEVENS CREEK CHRYSLER JEEP DODGE Name:

Address: 4100 STEVENS CREEK BL **SAN JOSE, CA 95129** City,State,Zip:

Site ID: 71518 CERS ID: 10352698

CERS Description: Aboveground Petroleum Storage

CUPA SANTA CLARA:

STEVENS CREEK CHRYSLER JEEP DODGE Name:

Address: 4100 STEVENS CREEK BL City,State,Zip: SAN JOSE, CA 95129

Direction Distance

Elevation Site Database(s) EPA ID Number

STEVENS CREEK CHRYSLER JEEP DODGE (Continued)

U001603008

EDR ID Number

Region: SANTA CLARA

PE#: 2011

Program Description: APSA FACILITY-SPCC TEMPLATE (<10,000 GAL CAP)

 Latitude:
 37.322991

 Longitude:
 -121.973678

 Record ID:
 PR0426191

 Facility ID:
 FA0261615

Name: STEVENS CREEK CHRYSLER JEEP DODGE

Address: 4100 STEVENS CREEK BL
City,State,Zip: SAN JOSE, CA 95129
Region: SANTA CLARA
PE#: Not reported

Program Description: HMBP FACILITY, 7-9 CHEMICALS

 Latitude:
 37.322991

 Longitude:
 -121.973678

 Record ID:
 PR0397124

 Facility ID:
 FA0261615

Name: STEVENS CREEK CHRYSLER JEEP DODGE

Address: 4100 STEVENS CREEK BL
City,State,Zip: SAN JOSE, CA 95129
Region: SANTA CLARA

PE#: 2206

Program Description: GENERATES 5 TO <25 TONS/YR

 Latitude:
 37.322991

 Longitude:
 -121.973678

 Record ID:
 PR0383656

 Facility ID:
 FA0261615

SAN JOSE HAZMAT:

Name: STEVENS CREEK CHRYSLER JEEF DODGE

Address: 4100 STEVENS CREEK BL 3 City,State,Zip: SAN JOSE, CA 95129

Region: SAN JOSE File Num: 400168

Class: Auto Wrecking/Misc Simple Facility

CERS:

Name: STEVENS CREEK CHRYSLER JEEP DODGE

Address: 4100 STEVENS CREEK BL City,State,Zip: SAN JOSE, CA 95129

Site ID: 71518 CERS ID: 10352698

CERS Description: Chemical Storage Facilities

Violations:

Site ID: 71518

Site Name: STEVENS CREEK CHRYSLER JEEP DODGE

Violation Date: 11-07-2016

Citation: HSC 6.5 25201 - California Health and Safety Code, Chapter 6.5,

Section(s) 25201

Violation Description: Failure to obtain a permit or grant of interim status after generator

has accumulated hazardous waste on-site for longer than 90 days.

Violation Notes: Returned to compliance on 12/26/2016. The last disposal record for

used coolant was 5/24/16. As a large quantity generator of hazardous

wastes, your accumulation time limit is 90 days.

Distance

Elevation Site Database(s) EPA ID Number

STEVENS CREEK CHRYSLER JEEP DODGE (Continued)

U001603008

EDR ID Number

Violation Division: Santa Clara County Environmental Health

Violation Program: HW
Violation Source: CERS

Site ID: 71518

Site Name: STEVENS CREEK CHRYSLER JEEP DODGE

Violation Date: 11-07-2016

Citation: 22 CCR 12 66262.34(f) - California Code of Regulations, Title 22,

Chapter 12, Section(s) 66262.34(f)

Violation Description: Failure to properly label hazardous waste accumulation containers and

portable tanks with the following requirements: "Hazardous Waste", name and address of the generator, physical and chemical

characteristics of the Hazardous Waste, and starting accumulation

date.

Violation Notes: Returned to compliance on 12/26/2016. The following containers in the

following areas were missing complete hazardous waste markings: Main Shop: 1 x 55 gallon drum of used oil 1 x 15 gallon waste coolant roller 4 x 3 gallon waste coolant fluid evacuators 10 x 15 gallon used

oil rollers 1 x 3 gallon used oil fluid evacuator 1 x 5 gallon container of used oil near the parts washer 1 x 55 gallon drum of paper filters 1 x 5 gallon container of oily debris Back Shop: 2 x 15 gallon used oil roller 1 x 15 gallon waste coolant roller Other Side of Back Shop: 3 x 15 gallon used oil roller 2 x 3 gallon used oil fluid evacuator Outdoor Storage Area: 1 x 15 waste coolant roller Wash

and Detail Area: 1 x 5 gallon container of used oil

Violation Division: Santa Clara County Environmental Health

Violation Program: HW
Violation Source: CERS

Site ID: 71518

Site Name: STEVENS CREEK CHRYSLER JEEP DODGE

Violation Date: 11-07-2016

Citation: HSC 6.67 25270.4.5(a) - California Health and Safety Code, Chapter

6.67, Section(s) 25270.4.5(a)

Violation Description: Failure to prepare and implement a Spill Prevention Control and

Countermeasure (SPCC) Plan.

Violation Notes: Returned to compliance on 12/26/2016. Facility was noted as having a

storage capacity of more than 1320 gallons for petroleum products

without having prepared a SPCC plan.

Violation Division: Santa Clara County Environmental Health

Violation Program: APSA Violation Source: CERS

Site ID: 71518

Site Name: STEVENS CREEK CHRYSLER JEEP DODGE

Violation Date: 11-07-2016

Citation: 22 CCR 11 66261.7 - California Code of Regulations, Title 22, Chapter

11, Section(s) 66261.7

Violation Description: Failure to manage empty containers greater than 5 gallons in capacity

that previously held a hazardous material/waste in accordance with 22 CCR 11 66261.7 including but not limited to the following: (e)(2)By reclaiming its scrap value onsite or shipping the container or inner

liner to a person who reclaims its scrap value; or (3) By

reconditioning or remanufacturing the container or inner liner onsite for subsequent reuse, or shipping the container or inner liner to a person who reconditions or remanufactures the container or inner liner; or (4) By shipping the container or inner liner to a supplier

Distance Elevation

on Site Database(s) EPA ID Number

STEVENS CREEK CHRYSLER JEEP DODGE (Continued)

U001603008

EDR ID Number

or to another intermediate collection location for accumulation prior to managing the container or inner liner pursuant to subsections (e)(2) or (e)(3) of this section; or (i) By shipping the container or inner liner back to the supplier for the purpose of being refilled. (f) A container or an inner liner removed from a container larger than five gallons in capacity which is managed pursuant to subsection (e) of this section shall be marked with the date it has been emptied and

shall be managed within one year of being emptied.

Violation Notes: Returned to compliance on 12/26/2016. Observed 1 x 5 gallon container

of blue tire dressing in the trash that still had pourable quantity of material present. Observed 1 x 1 gallon container of coolant that was not empty in the trash. Ensure that all containers under 5 gallons are

completely empty of free flowing liquids before disposal.

Violation Division: Santa Clara County Environmental Health

Violation Program: HW
Violation Source: CERS

Site ID: 71518

Site Name: STEVENS CREEK CHRYSLER JEEP DODGE

Violation Date: 11-07-2016

Citation: HSC 6.95 25505.1 - California Health and Safety Code, Chapter 6.95,

Section(s) 25505.1

Violation Description: Failure to notify property owner in writing that the business is

subject to the business plan program and has complied with its

provisions.

Violation Notes: Returned to compliance on 12/26/2016. Facility did not notify the

property owner that they are subject to HMBP requirements.

Violation Division: Santa Clara County Environmental Health

Violation Program: HMRRP
Violation Source: CERS

Site ID: 71518

Site Name: STEVENS CREEK CHRYSLER JEEP DODGE

Violation Date: 11-07-2016

Citation: 22 CCR 15 66265.16 - California Code of Regulations, Title 22, Chapter

15, Section(s) 66265.16

Violation Description: Failure to provide employees with hazardous waste training within the

first six months after the date of their employment or assignment to a facility, or to a new position at a facility and annually thereafter. Training records on current personnel shall be kept until closure of the facility and for former employees the record shall be kept for at least three years from the date the employee last worked at the

facility.

Violation Notes: Returned to compliance on 12/26/2016. Employee hazardous waste

training records were not available for review and are not being kept

as required.

Violation Division: Santa Clara County Environmental Health

Violation Program: HW
Violation Source: CERS

Site ID: 71518

Site Name: STEVENS CREEK CHRYSLER JEEP DODGE

Violation Date: 11-07-2016

Citation: HSC 6.95 25508.2 - California Health and Safety Code, Chapter 6.95,

Section(s) 25508.2

Violation Description: Failure to annually review and electronically certify that the

business plan is complete and accurate on or before the annual due

Distance **EDR ID Number** Elevation **EPA ID Number** Site Database(s)

STEVENS CREEK CHRYSLER JEEP DODGE (Continued)

U001603008

date.

Returned to compliance on 12/26/2016. Facility's last HMBP submittal Violation Notes:

was via hardcopy 6/19/12. You may submit a HMBP electronically at https:// frontcounter.sccgov.org/scc/frontcounter.html by completing the following sections: - Regulated Activities - Owner Operator ID -Chemical Inventory - Emergency Response and Training Plan - Facility Maps (template available by request) If you would like assistance with submitting you HMBP, you may contact either of our Hazardous Materials

Technicians, Michelle Santos at (408) 918-1981,

michelle.santos@cep.sccgov.org or Myra Reichardt at (408) 918-1984,

myra.reichardt@cep.sccgov.org.

Violation Division: Santa Clara County Environmental Health

Violation Program: **HMRRP** Violation Source: **CERS**

Site ID: 71518

Site Name: STEVENS CREEK CHRYSLER JEEP DODGE

Violation Date: 11-07-2016

Citation: 22 CCR 12 66262.40(a) - California Code of Regulations, Title 22,

Chapter 12, Section(s) 66262.40(a)

Violation Description: Failure to keep a copy of each properly signed manifest for at least

three years from the date the waste was accepted by the initial transporter. The manifest signed at the time the waste was accepted for transport shall be kept until receiving a signed copy from the

designated facility which received the waste.

Violation Notes: Returned to compliance on 12/26/2016. Manifests 013807473JJK,

013804164JJK were unavailable for review. Manifests 011825697JJK,

013075967JJK were missing the the TSDF signed copies

Violation Division: Santa Clara County Environmental Health

HWViolation Program: **CERS** Violation Source:

Site ID: 71518

Site Name: STEVENS CREEK CHRYSLER JEEP DODGE

11-07-2016 Violation Date:

Citation: 22 CCR 15 66265.53 - California Code of Regulations, Title 22, Chapter

15, Section(s) 66265.53

Violation Description: Failure to maintain a copy of the contingency plan and all its

> revisions at the facility and to submit a copy to all local police departments, fire departments, hospitals, and State and local

emergency response teams that may be called upon to provide emergency

Violation Notes: Returned to compliance on 12/26/2016. Contingency plan was unavailable

for review on site. HMBP Emergency plan was posted to CERS

Violation Division: Santa Clara County Environmental Health

Violation Program: HW Violation Source: **CERS**

Site ID: 71518

STEVENS CREEK CHRYSLER JEEP DODGE Site Name:

Violation Date: 11-07-2016

Citation: HSC 6.95 25505(a)(4) - California Health and Safety Code, Chapter

6.95, Section(s) 25505(a)(4)

Violation Description: Failure to provide initial and annual training to all employees in

> safety procedures in the event of a release or threatened release of a hazardous material or failure to document and maintain training

records for a minimum of three years.

Distance

Elevation Site Database(s) EPA ID Number

STEVENS CREEK CHRYSLER JEEP DODGE (Continued)

U001603008

EDR ID Number

Violation Notes: Returned to compliance on 12/26/2016. No annual training in safety

procedures has taken place. Ensure that annual training for employees covers all the content in the Hazardous Materials Business Plan and is

documented.

Violation Division: Santa Clara County Environmental Health

Violation Program: HMRRP
Violation Source: CERS

Site ID: 71518

Site Name: STEVENS CREEK CHRYSLER JEEP DODGE

Violation Date: 11-07-2016

Citation: HSC 6.5 25250.22 - California Health and Safety Code, Chapter 6.5,

Section(s) 25250.22

Violation Description: Failure to properly manage used oil and/or fuel filters in accordance

with the requirements.

Violation Notes: Returned to compliance on 12/26/2016. 1 x 55 gallon drum of used oil

filters was open

Violation Division: Santa Clara County Environmental Health

Violation Program: HW
Violation Source: CERS

Site ID: 71518

Site Name: STEVENS CREEK CHRYSLER JEEP DODGE

Violation Date: 11-07-2016

Citation: 40 CFR 1 265.173 - U.S. Code of Federal Regulations, Title 40, Chapter

1, Section(s) 265.173

Violation Description: Failure to meet the following container management requirements: (a) A

container holding hazardous waste must always be closed during storage, except when it is necessary to add or remove waste. (b) A container holding hazardous waste must not be opened, handled, or stored in a manner which may rupture the container or cause it to

leak.

Violation Notes: Returned to compliance on 12/26/2016. The following containers were

open during inspection: 1×55 gallon drum of used oil in the main shop 1×5 gallon container of oily debris in the main shop 1×5 gallon container of used oil in the wash and detail area

Violation Division: Santa Clara County Environmental Health

Violation Program: HW
Violation Source: CERS

Site ID: 71518

Site Name: STEVENS CREEK CHRYSLER JEEP DODGE

Violation Date: 11-07-2016

Citation: 22 CCR 15 66265.195(c) - California Code of Regulations, Title 22,

Chapter 15, Section(s) 66265.195(c)

Violation Description: Failure to conduct and document inspections of hazardous waste tank

systems each operating day and retain records of those inspections at

the facility

Violation Notes: Returned to compliance on 12/26/2016. Per Mr. Miller, tanks are

inspected weekly. Begin performing and documenting tank inspections

daily.

Violation Division: Santa Clara County Environmental Health

Violation Program: HW
Violation Source: CERS

Site ID: 71518

Site Name: STEVENS CREEK CHRYSLER JEEP DODGE

Violation Date:

Distance EDR ID Number Elevation Site EDR ID Number Database(s) EPA ID Number

STEVENS CREEK CHRYSLER JEEP DODGE (Continued)

Citation: 40 CFR 1 265.31 - U.S. Code of Federal Regulations, Title 40, Chapter

1, Section(s) 265.31

Violation Description: Failure to maintain and operate the facility to minimize the

possibility of a fire, explosion, or any unplanned sudden or

non-sudden release of hazardous waste or hazardous waste constituents to air, soil, or surface water which could threaten human health or

the environment.

11-07-2016

Violation Notes: Returned to compliance on 12/26/2016. Observed a saturated rag on the

pavement and used oil caked on the pavement outside the service building, near the used oil tank. Ensure that these areas are clean of used oil and free of liquids to prevent an unplanned release into the

environment.

Violation Division: Santa Clara County Environmental Health

Violation Program: HW
Violation Source: CERS

Site ID: 71518

Site Name: STEVENS CREEK CHRYSLER JEEP DODGE

Violation Date: 11-07-2016

Citation: 22 CCR 15 66265.16 - California Code of Regulations, Title 22, Chapter

15, Section(s) 66265.16

Violation Description: Failure to provide employees with hazardous waste training within the

first six months after the date of their employment or assignment to a facility, or to a new position at a facility and annually thereafter. Training records on current personnel shall be kept until closure of the facility and for former employees the record shall be kept for at least three years from the date the employee last worked at the

facility.

Violation Notes: Returned to compliance on 12/26/2016. Due to the number and nature of

the violations observed, hazardous waste training has not been

adequate.

Violation Division: Santa Clara County Environmental Health

Violation Program: HW
Violation Source: CERS

Site ID: 71518

Site Name: STEVENS CREEK CHRYSLER JEEP DODGE

Violation Date: 11-07-2016

Citation: HSC 6.95 25508(a)(1) - California Health and Safety Code, Chapter

6.95, Section(s) 25508(a)(1)

Violation Description: Failure to complete and electronically submit a site map with all

required content.

Violation Notes: Returned to compliance on 12/26/2016. The site map is missing the

following elements: - north arrow - storm drain locations - emergency

evacuation assembly areas - utility shut off locations

Violation Division: Santa Clara County Environmental Health

Violation Program: HMRRP
Violation Source: CERS

Site ID: 71518

Site Name: STEVENS CREEK CHRYSLER JEEP DODGE

Violation Date: 11-07-2016

Citation: 22 CCR 15 66265.194 - California Code of Regulations, Title 22,

Chapter 15, Section(s) 66265.194

Violation Description: Failure of the operator for placing wastes or treatment reagents in a

tank system that could cause the tank, its ancillary equipment, or

U001603008

Direction Distance Elevation

vation Site Database(s) EPA ID Number

STEVENS CREEK CHRYSLER JEEP DODGE (Continued)

U001603008

EDR ID Number

the secondary containment system to rupture, leak, corrode, or otherwise fail; and for not using appropriate controls and practices to prevent spills and overflows from tank or secondary containment systems. (Uncovered tanks shall be operated to ensure at least 60 centimeters (2 feet) of freeboard, unless the tank is equipped with a

containment structure).

Violation Notes: Returned to compliance on 12/26/2016. Used oil and waste coolant tanks

did not have overfill prevention controls.

Violation Division: Santa Clara County Environmental Health

Violation Program: HW
Violation Source: CERS

Site ID: 71518

Site Name: STEVENS CREEK CHRYSLER JEEP DODGE

Violation Date: 11-07-2016

Citation: 22 CCR 15 66265.192(a) - California Code of Regulations, Title 22,

Chapter 15, Section(s) 66265.192(a)

Violation Description: Failure to obtain and maintain a written assessment reviewed and

certified by an independent, qualified, professional engineer prior to placing the tank system in service. The written assessment shall state that, the new hazardous waste tank system has sufficient structural integrity, is acceptable for the transferring, storing and treating of hazardous waste, and that the tanks and containment system including the foundation, structural support, seams, connections, and pressure controls (if applicable) are suitably designed to meet the regulation.

Violation Notes: Returned to compliance on 12/26/2016. Tank assessments for the used oil and waste coolant tanks were unavailable for review. If tank

assessment can not be located, follow the corrective action below and

have the tank assessed.

Violation Division: Santa Clara County Environmental Health

Violation Program: HW
Violation Source: CERS

Evaluation:

Eval General Type: Compliance Evaluation Inspection

Eval Date: 12-01-2016

Violations Found: Yes

Eval Type: Routine done by local agency

Eval Notes: Inspection conducted by Mickey Pierce on 10/25/16. Facility is

template eligible. Template to be provided with copy of this email.

Eval Division: Santa Clara County Environmental Health

Eval Program: APSA Eval Source: CERS

Eval General Type: Compliance Evaluation Inspection

Eval Date: 12-01-2016 Violations Found: Yes

Eval Type: Routine done by local agency

Eval Notes: On site to conduct a routine hazardous materials business plan

inspection. Inspection began on 10/25/16 and concluded today. CERS ID: 10352689 Facility has the following reportable chemicals on site: 800 gallons used oil 350 gallons waste coolant 55 gallons waste fuel 220 gallons 5W30 350 gallons 5W20 220 gallons ATF 281 cubic feet oxygen 85

gallons specialty synthetic oil 200 gallons coolant Facility is correctly permitted at BP03 (9 reportable chemicals)

Eval Division: Santa Clara County Environmental Health

Eval Program: HMRRP

Distance

Elevation Site Database(s) EPA ID Number

STEVENS CREEK CHRYSLER JEEP DODGE (Continued)

U001603008

EDR ID Number

Eval Source: CERS

Eval General Type: Compliance Evaluation Inspection

Eval Date: 12-01-2016 Violations Found: Yes

Eval Type: Routine done by local agency

Eval Notes: On site to conduct a routine hazardous waste inspection. Inspection

began on 10/25/16 and concluded today. THe following areas were inspected: service bays, heavy equipment bay, tire area, wash bay, parts storage, and exterior storage tank areas. Observed the following wastes on site: 1 x 500 gallon tank of used oil 1 x 300 gallon tank of waste coolant 15 x 15 gallon used oil rollers 3 x 15 gallon waste coolant rollers 2 x 5 gallon containers of used oil 4 x 3 gallon waste coolant fluid evacuators 2 x 3 gallon used oil fluid evacuators 1 x 55 gallon drum of waste fuel 1 x 55 gallon drum of used oil filters 1 x 55 gallon drum of used oil 2 x 55 gallon drum of waste paper filters 1 x 55 gallon drum of waste absorbent pads 1 x 5 gallon container of oily debris 3 x 5 gallon containers of universal waste batteries Fire extinguishers have had annual maintenance Spill control is available on site Rags are managed by G&K Services Battery cores are managed

[Truncated]

Eval Division: Santa Clara County Environmental Health

Eval Program: HW
Eval Source: CERS

Affiliation:

Affiliation Type Desc: Environmental Contact
Entity Name: Doyle Buckmaster
Entity Title: Not reported

Affiliation Address: 4100 STEVENS CREEK BL

Affiliation City: SAN JOSE

Affiliation State: CA

Affiliation Country: Not reported
Affiliation Zip: 95129
Affiliation Phone: Not reported

Affiliation Type Desc: Parent Corporation

Entity Name: STEVENS CREEK CHRYSLER JEEP DODGE

Entity Titlle:

Affiliation Address:

Affiliation City:

Affiliation State:

Affiliation Country:

Affiliation Zip:

Affiliation Phone:

Not reported

Not reported

Not reported

Not reported

Not reported

Not reported

Affiliation Type Desc: CUPA District

Entity Name: Santa Clara County Environmental Health

Entity Title: Not reported

Affiliation Address: 1555 Berger Drive, Suite 300

Affiliation City: San Jose
Affiliation State: CA
Affiliation Country: Not reported

Affiliation Country: Not reported
Affiliation Zip: 95112-2716
Affiliation Phone: (408) 918-3400

Affiliation Type Desc: Document Preparer

Direction Distance

EDR ID Number Elevation Site Database(s) **EPA ID Number**

STEVENS CREEK CHRYSLER JEEP DODGE (Continued)

U001603008

Entity Name: KPA, LLC Entity Title: Not reported Affiliation Address: Not reported Affiliation City: Not reported Affiliation State: Not reported Affiliation Country: Not reported Affiliation Zip: Not reported Affiliation Phone: Not reported

Affiliation Type Desc: Legal Owner

Entity Name: MATTHEW ENTERPRISES INC

Entity Title: Not reported

Affiliation Address: 4100 STEVENS CREEK BL

Affiliation City: SAN JOSE

Affiliation State:

Affiliation Country: **United States** Affiliation Zip: 95129

Affiliation Phone: (408) 248-1800

Affiliation Type Desc: Facility Mailing Address

Entity Name: Mailing Address Entity Title: Not reported

4100 STEVENS CREEK BL Affiliation Address:

Affiliation City: SAN JOSE Affiliation State: CA

Affiliation Country: Not reported Affiliation Zip: 95129 Affiliation Phone: Not reported

Affiliation Type Desc: Identification Signer Entity Name: Chris Nickerson Entity Title: Fixed Ops Director Affiliation Address: Not reported Affiliation City: Not reported Not reported Affiliation State: Affiliation Country: Not reported Affiliation Zip: Not reported Affiliation Phone: Not reported

Affiliation Type Desc: Operator Chris Nickerson Entity Name: Entity Title: Not reported Affiliation Address: Not reported Not reported Affiliation City: Affiliation State: Not reported Affiliation Country: Not reported Affiliation Zip: Not reported (510) 750-2897 Affiliation Phone:

Direction Distance

EDR ID Number Elevation Site Database(s) **EPA ID Number**

R108 STEVENS CREEK CHRYSLER JEEP DODGE **CUPA Listings** S121472534 **HAZNET** N/A

West 4100 STEVENS CREEK BLVD

SAN JOSE, CA 95129

1/8-1/4 0.213 mi.

1126 ft. Site 2 of 11 in cluster R

Relative: CUPA SANTA CLARA: Higher Name:

CHRIS'S DODGE WORLD Address: 4100 STEVENS CREEK BL Actual: City,State,Zip: SAN JOSE, CA 95129 140 ft. Region: SANTA CLARA

> PE#: 2206

Program Description: GENERATES 5 TO <25 TONS/YR

Latitude: 37.322991 Longitude: -121.973678 Record ID: PR0371222 Facility ID: FA0254484

HAZNET:

Name: STEVENS CREEK CHRYSLER JEEP DODGE

Address: 4100 STEVENS CREEK BLVD City,State,Zip: SAN JOSE, CA 951291335

Year: 2017

GEPAID: CAL000314285 Contact: **CHRIS NICKERSON**

Telephone: 5107502897 Mailing Name: Not reported

711 SERRAMONTE BLVD Mailing Address: Mailing City, St, Zip: COLMA, CA 940143221

Gen County: Santa Clara CAD097030993 TSD EPA ID: TSD County: Los Angeles

Tons: 1.07

CA Waste Code: 352-Other organic solids

H141-Storage, Bulking, And/Or Transfer Off Site--No Treatment/Reovery Method:

(H010-H129) Or (H131-H135)

Facility County: Santa Clara

STEVENS CREEK CHRYSLER JEEP DODGE Name:

Address: 4100 STEVENS CREEK BLVD SAN JOSE, CA 951291335 City,State,Zip:

Year: 2017

GEPAID: CAL000314285 Contact: **CHRIS NICKERSON** Telephone: 5107502897 Mailing Name: Not reported

Mailing Address: 711 SERRAMONTE BLVD Mailing City, St, Zip: COLMA, CA 940143221

Gen County: Santa Clara TSD EPA ID: CAT080013352 TSD County: Los Angeles Tons: 1.496

CA Waste Code: 343-Unspecified organic liquid mixture

Method: H039-Other Recovery Of Reclamation For Reuse Including Acid

Regeneration, Organics Recovery Ect

Facility County: Santa Clara

Name: STEVENS CREEK CHRYSLER JEEP DODGE

4100 STEVENS CREEK BLVD Address:

Direction Distance

Elevation Site **EPA ID Number** Database(s)

STEVENS CREEK CHRYSLER JEEP DODGE (Continued)

S121472534

EDR ID Number

City, State, Zip: SAN JOSE, CA 951291335

2016 Year:

GEPAID: CAL000314285 Contact: **CHRIS NICKERSON** Telephone: 5107502897

Mailing Name: Not reported

4100 STEVENS CREEK BLVD Mailing Address: Mailing City,St,Zip: SAN JOSE, CA 951291335

Gen County: Santa Clara TSD EPA ID: CAD097030993 TSD County: Los Angeles

Tons: 0.32

CA Waste Code: 352-Other organic solids

Method: H141-Storage, Bulking, And/Or Transfer Off Site--No Treatment/Reovery

(H010-H129) Or (H131-H135)

Facility County: Santa Clara

STEVENS CREEK CHRYSLER JEEP DODGE Name:

Address: 4100 STEVENS CREEK BLVD SAN JOSE, CA 951291335 City,State,Zip:

2016 Year:

GEPAID: CAL000314285 Contact: CHRIS NICKERSON Telephone: 5107502897 Mailing Name: Not reported

Mailing Address: 4100 STEVENS CREEK BLVD SAN JOSE, CA 951291335 Mailing City, St, Zip:

Gen County: Santa Clara TSD EPA ID: CAT080013352 TSD County: Los Angeles Tons: 0.136

CA Waste Code: 343-Unspecified organic liquid mixture

H039-Other Recovery Of Reclamation For Reuse Including Acid Method:

Regeneration, Organics Recovery Ect

Santa Clara Facility County:

R109 STEVENS CREEK CHRYSLER JEEP DODGE 1024815607 RCRA NonGen / NLR CAL000314285

West 4100 STEVENS CREEK BLVD 1/8-1/4 **SAN JOSE, CA 95129**

0.213 mi.

1126 ft. Site 3 of 11 in cluster R Relative: RCRA NonGen / NLR:

Higher Date form received by agency: 2006-12-14 00:00:00.0

STEVENS CREEK CHRYSLER JEEP DODGE Facility name: Actual:

Facility address: 4100 STEVENS CREEK BLVD 140 ft. SAN JOSE, CA 95129-1335

EPA ID: CAL000314285

Mailing address: 711 SERRAMONTE BLVD

COLMA, CA 94014-3221 CHRIS NICKERSON

Contact: Contact address: 711 SERRAMONTE BLVD COLMA, CA 94014

Not reported

Contact country: Contact telephone: 510-750-2897

TEAMVWCHRIS@GMAIL.COM Contact email:

EPA Region: 09

Classification: Non-Generator

Distance Elevation

on Site Database(s) EPA ID Number

STEVENS CREEK CHRYSLER JEEP DODGE (Continued)

1024815607

EDR ID Number

Description: Handler: Non-Generators do not presently generate hazardous waste

Owner/Operator Summary:

Owner/operator name: MATHEW ENTERPRISE INC Owner/operator address: 4100 STEVENS CREEK BLVD

SAN JOSE, CA 95129

Owner/operator country: Not reported 408-248-1800 Owner/operator telephone: Owner/operator email: Not reported Owner/operator fax: Not reported Owner/operator extension: Not reported Other Legal status: Owner/Operator Type: Owner Owner/Op start date: Not reported Owner/Op end date: Not reported

Owner/operator name: CHRIS NICKERSON
Owner/operator address: 711 SERRAMONTE BLVD

COLMA, CA 94014

Owner/operator country: Not reported 510-750-2897 Owner/operator telephone: Owner/operator email: Not reported Owner/operator fax: Not reported Owner/operator extension: Not reported Legal status: Other Owner/Operator Type: Operator Not reported Owner/Op start date: Owner/Op end date: Not reported

Handler Activities Summary:

U.S. importer of hazardous waste: No Mixed waste (haz. and radioactive): No Recycler of hazardous waste: No Transporter of hazardous waste: Yes Treater, storer or disposer of HW: No Underground injection activity: No On-site burner exemption: No Furnace exemption: No Used oil fuel burner: No No Used oil processor: User oil refiner: No Used oil fuel marketer to burner: No Used oil Specification marketer: No Used oil transfer facility: No Used oil transporter: No

Violation Status: No violations found

Direction Distance

Distance Elevation Site EDR ID Number

EDR ID Number

EPA ID Number

S110 SAN TOMAS EXPRESS CAR WASH LUST U001601879
ENE 3657 STEVENS CREEK BLVD HIST LUST N/A

1/8-1/4 0.214 mi.

1129 ft. Site 1 of 5 in cluster S

Relative: LUST REG 2: Lower Region:

Actual: Facility Id: Not reported
127 ft. Facility Status: Case Closed
Case Number: 0751W15E01f
How Discovered: Not reported

SANTA CLARA, CA 95050

How Discovered: Not reported
Leak Cause: Not reported
Leak Source: Not reported
Date Leak Confirmed: Not reported
Oversight Program: LUST

Prelim. Site Assesment Wokplan Submitted:
Preliminary Site Assesment Began:
Pollution Characterization Began:
Pollution Remediation Plan Submitted:
Date Remediation Action Underway:
Not reported
Not reported
Not reported
Not reported
Not reported
Not reported

Region: 2

Facility Id: Not reported Facility Status: Case Closed 07S1W15E02f Case Number: How Discovered: Not reported Leak Cause: Not reported Leak Source: Not reported Date Leak Confirmed: Not reported Oversight Program: LUST

Prelim. Site Assesment Wokplan Submitted: Not reported Preliminary Site Assesment Began: 8/6/1997
Pollution Characterization Began: 9/5/2001
Pollution Remediation Plan Submitted: Not reported Date Remediation Action Underway: Not reported Date Post Remedial Action Monitoring Began: Not reported

HIST LUST SANTA CLARA:

Name: San Tomas Express Car Wash Address: 3657 Stevens Creek Blvd

City: Santa Clara Region: SANTA CLARA

Region Code: 2

SCVWD ID: 07S1W15E01 Oversite Agency: SCVWD

Date Listed: 1990-06-21 00:00:00 Closed Date: 1994-11-10 00:00:00

Name: Deuces Car Wash Address: 3657 Stevens Creek Blvd

City: Santa Clara Region: SANTA CLARA

Region Code: 2

SCVWD ID: 07S1W15E02 Oversite Agency: SCVWD

Date Listed: 1998-07-21 00:00:00 Closed Date: 2004-07-26 00:00:00 **HIST UST**

Direction Distance

Elevation Site Database(s) EPA ID Number

SAN TOMAS EXPRESS CAR WASH (Continued)

U001601879

EDR ID Number

HIST UST:

Name:SAN TOMAS EXPRESS WASHAddress:3657 STEVENS CREEK BLVDCity,State,Zip:SANTA CLARA, CA 95051

File Number: Not reported URL: Not reported Region: STATE Facility ID: 00000053038 Facility Type: Gas Station Other Type: Not reported Contact Name: R.L. CARLEY Telephone: 4082479650

Owner Name: RUSSELL L. CORLEY
Owner Address: 3657 STEVENS CK. BLVD.
Owner City,St,Zip: SANTA CLARA, CA 95051

Total Tanks: 0003

Tank Num: 001 Container Num: 1

Year Installed:

Tank Capacity:

O0010000

Tank Used for:

Type of Fuel:

Container Construction Thickness:

Leak Detection:

Not reported

UNLEADED

None

Tank Num: 002 Container Num: 2

Year Installed:
Tank Capacity:
O0010000
Tank Used for:
Type of Fuel:
Container Construction Thickness:
Leak Detection:
Not reported
None

Tank Num: 003 Container Num: 3

Year Installed:

Tank Capacity:

Tank Used for:

Type of Fuel:

Container Construction Thickness:

Not reported
00007000

PRODUCT
REGULAR
Not reported

Leak Detection: None

SAN TOMAS EXPRESS CAR WASH 3657 STEVENS CREEK BLVD.

1/8-1/4

S111

ENE

SANTA CLARA, CA 95051

0.214 mi.

1129 ft. Site 2 of 5 in cluster S

Relative: SWEEPS UST:

LowerName:SAN TOMAS EXPRESS CAR WASHActual:Address:3657 STEVENS CREEK BLVD.

127 ft. City: SANTA CLARA

Status: Active
Comp Number: 53038
Number: 2

S101625282

N/A

SWEEPS UST

CA FID UST

Direction Distance

Elevation Site Database(s) EPA ID Number

SAN TOMAS EXPRESS CAR WASH (Continued)

S101625282

EDR ID Number

Board Of Equalization: Not reported Referral Date: 12-31-90
Action Date: 12-31-90
Created Date: 12-31-90
Owner Tank Id: G5611-1

SWRCB Tank ld: 43-010-053038-000001

 Tank Status:
 A

 Capacity:
 10000

 Active Date:
 12-31-90

 Tank Use:
 M.V. FUEL

STG: P

Content: REG UNLEADED

Number Of Tanks: 3

Name: SAN TOMAS EXPRESS CAR WASH Address: 3657 STEVENS CREEK BLVD.

City: SANTA CLARA

Status: Active Comp Number: 53038 Number: 2

Board Of Equalization: Not reported Referral Date: 12-31-90
Action Date: 12-31-90
Created Date: 12-31-90
Owner Tank Id: G5611-2

SWRCB Tank Id: 43-010-053038-000002

Tank Status: A
Capacity: 10000
Active Date: 12-31-90
Tank Use: M.V. FUEL

STG: P

Content: REG UNLEADED Number Of Tanks: Not reported

Name: SAN TOMAS EXPRESS CAR WASH Address: 3657 STEVENS CREEK BLVD.

City: SANTA CLARA

Status: Active
Comp Number: 53038
Number: 2

Board Of Equalization: Not reported Referral Date: 12-31-90 Action Date: 12-31-90 Created Date: 12-31-90 Owner Tank Id: G5611-3

SWRCB Tank Id: 43-010-053038-000003

Tank Status: A Capacity: 6

 Capacity:
 6000

 Active Date:
 12-31-90

 Tank Use:
 M.V. FUEL

 STG:
 P

 Content:
 LEADED

 Number Of Tanks:
 Not reported

CA FID UST:

Facility ID: 43001241 Regulated By: UTNKA

Direction Distance

EDR ID Number Elevation Site Database(s) **EPA ID Number**

SAN TOMAS EXPRESS CAR WASH (Continued)

S101625282

CERS HAZ WASTE \$121747670

N/A

CERS

Regulated ID: Not reported Cortese Code: Not reported Not reported SIC Code: Facility Phone: 4082479650 Mail To: Not reported

3657 STEVENS CREEK BLVD. Mailing Address:

Mailing Address 2: Not reported

Mailing City,St,Zip: SANTA CLARA 95051

Not reported Contact: Contact Phone: Not reported **DUNs Number:** Not reported Not reported NPDES Number: EPA ID: Not reported Comments: Not reported Status: Active

S112 STEVENS CREEK AUTO CARE **ENE 3657 STEVENS CREEK BLVD**

1/8-1/4 SANTA CLARA, CA 95051 0.214 mi.

1129 ft. Site 3 of 5 in cluster S

CERS HAZ WASTE: Relative: Lower

STEVENS CREEK AUTO CARE Name: Address: 3657 STEVENS CREEK BLVD Actual: SANTA CLARA, CA 95051 City, State, Zip: 127 ft.

> Site ID: 157266 CERS ID: 10595659

Hazardous Waste Generator **CERS** Description:

CERS:

Name: STEVENS CREEK AUTO CARE 3657 STEVENS CREEK BLVD Address: SANTA CLARA, CA 95051 City,State,Zip:

Site ID: 157266 CERS ID: 10595659

CERS Description: Chemical Storage Facilities

Evaluation:

Eval General Type: Compliance Evaluation Inspection

Eval Date: 08-15-2014

Violations Found: No

Eval Type: Routine done by local agency

Eval Notes: Not reported

Eval Division: Santa Clara City Fire Department

Eval Program: **APSA CERS** Eval Source:

Eval General Type: Compliance Evaluation Inspection

08-15-2014 Eval Date:

Violations Found:

Eval Type: Routine done by local agency

Eval Notes: Not reported

Eval Division: Santa Clara City Fire Department

Eval Program: **HMRRP** Eval Source: **CERS**

Eval General Type: Compliance Evaluation Inspection

Direction Distance

Elevation Site Database(s) EPA ID Number

STEVENS CREEK AUTO CARE (Continued)

S121747670

EDR ID Number

Eval Date: 08-15-2014

Violations Found: No

Eval Type: Routine done by local agency

Eval Notes: Not reported

Eval Division: Santa Clara City Fire Department

Eval Program: HW
Eval Source: CERS

Coordinates:

Site ID: 157266

Facility Name: Stevens Creek Auto Care

Env Int Type Code: HWG
Program ID: 10595659
Coord Name: Not reported

Ref Point Type Desc: Center of a facility or station.

Latitude: 37.323990 Longitude: -121.964780

Affiliation:

Affiliation Type Desc:
Entity Name:
Entity Title:
Affiliation Address:
Affiliation City:
Affiliation State:
Affiliation Country:

Legal Owner
Ali Bayatoni
Not reported
San Jose
CA
United States

Affiliation Country: United States
Affiliation Zip: 95123
Affiliation Phone: (408) 507-2225

Affiliation Type Desc: CUPA District

Entity Name: Santa Clara City Fire Dept

Entity Title: Not reported
Affiliation Address: 1675 Lincoln Street
Affiliation City: Santa Clara

Affiliation State: CA

Affiliation Country: Not reported
Affiliation Zip: 95050
Affiliation Phone: (408) 615-4970

Affiliation Type Desc: Parent Corporation
Entity Name: Stevens Creek Auto Care

Entity Title: Not reported
Affiliation Address: Not reported
Affiliation City: Not reported
Affiliation State: Not reported
Affiliation Country: Not reported
Affiliation Zip: Not reported
Affiliation Phone: Not reported

Affiliation Type Desc: Identification Signer Entity Name: Ali Bayatoni

Entity Title: Vice President/Owner

Affiliation Address: Not reported Affiliation City: Not reported Affiliation State: Not reported Affiliation Country: Not reported

Direction Distance

Elevation Site Database(s) EPA ID Number

STEVENS CREEK AUTO CARE (Continued)

S121747670

EDR ID Number

Affiliation Zip: Not reported Affiliation Phone: Not reported

Affiliation Type Desc: Environmental Contact

Entity Name: Ali Bayatoni Entity Title: Not reported

Affiliation Address: 3657 Stevens Creek Blvd

Affiliation City: Santa Clara

Affiliation State: CA

Affiliation Country: Not reported
Affiliation Zip: 95051
Affiliation Phone: Not reported

S113 SAN TOMAS EXPRESS WASH
ENE 3657 STEVENS CK BLVD
HIST UST S118415089
N/A

1/8-1/4 SANTA CLARA, CA 95051

0.214 mi.

1129 ft. Site 4 of 5 in cluster S

Relative: HIST UST: Lower Name:

LowerName:SAN TOMAS EXPRESS WASHActual:Address:3657 STEVENS CK BLVD127 ft.City,State,Zip:SANTA CLARA, CA 95051

File Number: 00020831

URL: http://geotracker.waterboards.ca.gov/ustpdfs/pdf/00020831.pdf

Region: Not reported Facility ID: Not reported Facility Type: Not reported Other Type: Not reported Contact Name: Not reported Telephone: Not reported Owner Name: Not reported Owner Address: Not reported Owner City, St, Zip: Not reported Total Tanks: Not reported

Tank Num: Not reported Container Num: Not reported Year Installed: Not reported Tank Capacity: Not reported Tank Used for: Not reported Not reported Type of Fuel: Container Construction Thickness: Not reported Leak Detection: Not reported

Click here for Geo Tracker PDF:

Direction Distance

Distance Elevation Site EDR ID Number

EDR ID Number

EPA ID Number

S114 SAN TOMAS EXPRESS CAR WASH LUST S103655604
ENE 3657 STEVENS CREEK BLVD HIST CORTESE N/A

ENE 3657 STEVENS CREEK BLVD HIST CORTESE N/A 1/8-1/4 SANTA CLARA, CA 95050 CERS

0.214 mi.

1129 ft. Site 5 of 5 in cluster S
Relative: LUST SANTA CLARA:

Lower Name: SAN TOMAS EXPRESS CAR WASH

Actual: Address: 3657 STEVENS CREEK BLVD

127 ft. City,State,Zip: SANTA CLARA, CA Region: SANTA CLARA

Region: SANTA CLARA SCVWD ID: 07S1W15E01F Date Closed: 11/10/1994 EDR Link ID: 07S1W15E01F

Name: DEUCES CAR WASH
Address: 3657 STEVENS CREEK BLVD

City,State,Zip: SANTA CLARA, CA
Region: SANTA CLARA
SCVWD ID: 07S1W15E02F
Date Closed: 07/26/2004
EDR Link ID: 07S1W15E02F

LUST:

Name:DEUCES CAR WASHAddress:3657 STEVENS CREEK BLVDCity,State,Zip:SANTA CLARA, CA 95051Lead Agency:SANTA CLARA COUNTY LOP

Case Type: LUST Cleanup Site

Geo Track: http://geotracker.waterboards.ca.gov/profile_report.asp?global_id=T0608501193

Global Id: T0608501193 Latitude: 37.3233 Longitude: -121.963915

Status: Completed - Case Closed

Status Date: 07/26/2004
Case Worker: UST
RB Case Number: Not reported

Local Agency: SANTA CLARA COUNTY LOP

File Location: All Files are on GeoTracker or in the Local Agency Database

Local Case Number: Not reported

Potential Media Affect: Other Groundwater (uses other than drinking water)

Potential Contaminants of Concern: Gasoline Site History: Not reported

LUST:

Global Id: T0608501193

Contact Type: Regional Board Caseworker Contact Name: Regional Water Board

Organization Name: SAN FRANCISCO BAY RWQCB (REGION 2)

Address: 1515 CLAY ST SUITE 1400

City: OAKLAND
Email: Not reported
Phone Number: Not reported

Global Id: T0608501193

Contact Type: Local Agency Caseworker
Contact Name: UST CASE WORKER
Organization Name: SANTA CLARA COUNTY LOP
Address: 1555 Berger Drive, Suite 300

Direction Distance Elevation

tion Site Database(s) EPA ID Number

SAN TOMAS EXPRESS CAR WASH (Continued)

S103655604

EDR ID Number

City: SAN JOSE
Email: Not reported
Phone Number: 4089183400

LUST:

 Global Id:
 T0608501193

 Action Type:
 ENFORCEMENT

 Date:
 01/30/2003

Action: Staff Letter - #41123

Global Id: T0608501193
Action Type: RESPONSE
Date: 10/29/1997

Action: Tank Removal Report / UST Sampling Report

 Global Id:
 T0608501193

 Action Type:
 RESPONSE

 Date:
 01/01/1998

 Action:
 Correspondence

 Global Id:
 T0608501193

 Action Type:
 RESPONSE

 Date:
 09/15/2000

 Action:
 Other Workplan

Global Id: T0608501193
Action Type: RESPONSE
Date: 06/15/1999

Action: Other Report / Document

Global Id: T0608501193
Action Type: RESPONSE
Date: 05/01/2001

Action: Other Report / Document

Global Id: T0608501193
Action Type: RESPONSE
Date: 07/16/2004

Action: Well Destruction Report

 Global Id:
 T0608501193

 Action Type:
 RESPONSE

 Date:
 06/26/2002

Action: Monitoring Report - Quarterly

 Global Id:
 T0608501193

 Action Type:
 RESPONSE

 Date:
 06/03/2005

Action: Other Report / Document

 Global Id:
 T0608501193

 Action Type:
 RESPONSE

 Date:
 09/21/2000

Action: Soil and Water Investigation Workplan

Global Id: T0608501193 Action Type: RESPONSE

Direction Distance

EDR ID Number Elevation Site Database(s) **EPA ID Number**

SAN TOMAS EXPRESS CAR WASH (Continued)

S103655604

11/01/2000 Date:

Action: Preliminary Site Assessment Report

Global Id: T0608501193 Action Type: **RESPONSE** Date: 03/01/2002

Action: Soil and Water Investigation Workplan

Global Id: T0608501193 Action Type: **RESPONSE** Date: 09/07/2001

Action: Soil and Water Investigation Report

Global Id: T0608501193 Action Type: **RESPONSE** Date: 06/12/2002

Action: Soil and Water Investigation Report

Global Id: T0608501193 **RESPONSE** Action Type: Date: 07/30/2002

Action: Monitoring Report - Quarterly

Global Id: T0608501193 **RESPONSE** Action Type: Date: 10/30/2002

Action: Monitoring Report - Quarterly

T0608501193 Global Id: Action Type: **RESPONSE** 01/30/2003 Date:

Action: Monitoring Report - Quarterly

Global Id: T0608501193 **RESPONSE** Action Type: 06/03/2005 Date:

Action: Other Report / Document

T0608501193 Global Id: RESPONSE Action Type: Date: 12/18/2000

Action: Soil and Water Investigation Report

Global Id: T0608501193 **RESPONSE** Action Type: Date: 06/24/2002

Action: Well Installation Report

Global Id: T0608501193 Action Type: REMEDIATION 08/06/1997 Date: Action: Excavation

Global Id: T0608501193 Action Type: **ENFORCEMENT** Date: 02/14/2002

Action: Staff Letter - #22040

Direction Distance

EDR ID Number Elevation Site Database(s) **EPA ID Number**

SAN TOMAS EXPRESS CAR WASH (Continued)

S103655604

Global Id: T0608501193 **ENFORCEMENT** Action Type: Date: 06/03/2005 Action: Other Report

Global Id: T0608501193 Action Type: Other Date: 10/21/1997 Action: Leak Reported

T0608501193 Global Id: **RESPONSE** Action Type: Date: 04/30/2003

Action: Monitoring Report - Quarterly

Global Id: T0608501193 **ENFORCEMENT** Action Type: Date: 08/03/2000

Action: Staff Letter - #22033

Global Id: T0608501193 Action Type: **ENFORCEMENT** Date: 08/06/2000

Action: Staff Letter - #22031

Global Id: T0608501193 Action Type: **ENFORCEMENT** Date: 05/11/2001 Action: Staff Letter - #22038

Global Id: T0608501193 Action Type: **ENFORCEMENT** Date: 08/21/2001

Action: Warning Letter - #22037

Global Id: T0608501193 Action Type: **ENFORCEMENT** Date: 04/09/2002 Staff Letter - #38132 Action:

LUST:

Global Id: T0608501193

Status: Open - Case Begin Date

08/06/1997 Status Date:

Global Id: T0608501193

Status: Open - Site Assessment

Status Date: 08/06/1997

T0608501193 Global Id:

Status: Open - Site Assessment

09/05/2001 Status Date:

Global Id: T0608501193

Status: Completed - Case Closed

Status Date: 07/26/2004

Direction Distance

EDR ID Number Elevation Site Database(s) **EPA ID Number**

SAN TOMAS EXPRESS CAR WASH (Continued)

S103655604

Name: SAN TOMAS EXPRESS CAR WASH 3657 STEVENS CREEK BLVD Address: City,State,Zip: SANTA CLARA, CA 95050 Lead Agency: SANTA CLARA COUNTY LOP

Case Type: LUST Cleanup Site

Geo Track: http://geotracker.waterboards.ca.gov/profile_report.asp?global_id=T0608502294

Global Id: T0608502294 37.323943 Latitude: Longitude: -121.964792

Status: Completed - Case Closed

11/10/1994 Status Date: Case Worker: UST RB Case Number: Not reported

Local Agency: SANTA CLARA COUNTY LOP

File Location: All Files are on GeoTracker or in the Local Agency Database

Local Case Number: Not reported Potential Media Affect: Soil Potential Contaminants of Concern: Not reported Site History: Not reported

LUST:

Global Id: T0608502294

Contact Type: Regional Board Caseworker Contact Name: Regional Water Board

SAN FRANCISCO BAY RWQCB (REGION 2) Organization Name:

1515 CLAY ST SUITE 1400 Address:

OAKLAND City: Email: Not reported Phone Number: Not reported

Global Id: T0608502294

Contact Type: Local Agency Caseworker Contact Name: **UST CASE WORKER**

SANTA CLARA COUNTY LOP Organization Name: Address: 1555 Berger Drive, Suite 300

SAN JOSE City: Email: Not reported Phone Number: 4089183400

LUST:

Global Id: T0608502294 Action Type: **RESPONSE** Date: 02/02/1994

Action: Other Report / Document

Global Id: T0608502294 Action Type: Other 01/01/1989 Date: Action: Leak Reported

T0608502294 Global Id: Action Type: **ENFORCEMENT** Date: 11/10/1994

Closure/No Further Action Letter Action:

LUST:

T0608502294 Global Id:

Direction Distance

Elevation Site Database(s) EPA ID Number

SAN TOMAS EXPRESS CAR WASH (Continued)

S103655604

EDR ID Number

Status: Open - Case Begin Date

Status Date: 01/01/1989

Global Id: T0608502294

Status: Completed - Case Closed

Status Date: 11/10/1994

HIST CORTESE:

edr_fname: SAN TOMAS EXPRESS CAR WAS

edr_fadd1: 3657 STEVENS CREEK
City,State,Zip: SANTA CLARA, CA 95051

Region: CORTESE
Facility County Code: 43
Reg By: LTNKA
Reg Id: 43-1209

CERS:

Name: DEUCES CAR WASH
Address: 3657 STEVENS CREEK BLVD

City,State,Zip: SANTA CLARA, CA 95051

Site ID: 200712

CERS ID: T0608501193

CERS Description: Leaking Underground Storage Tank Cleanup Site

Affiliation:

Affiliation Type Desc: Regional Board Caseworker

Entity Name: Regional Water Board - SAN FRANCISCO BAY RWQCB (REGION 2)

Entity Title: Not reported

Affiliation Address: 1515 CLAY ST SUITE 1400

Affiliation City: OAKLAND
Affiliation State: CA

Affiliation Country: Not reported
Affiliation Zip: Not reported
Affiliation Phone: Not reported

Affiliation Type Desc: Local Agency Caseworker

Entity Name: UST CASE WORKER - SANTA CLARA COUNTY LOP

Entity Title: Not reported

Affiliation Address: 1555 Berger Drive, Suite 300

Affiliation City: SAN JOSE

Affiliation State: CA

Affiliation Country: Not reported Affiliation Zip: Not reported Affiliation Phone: 4089183400

Name: SAN TOMAS EXPRESS CAR WASH Address: 3657 STEVENS CREEK BLVD City,State,Zip: SANTA CLARA, CA 95050

 Site ID:
 258631

 CERS ID:
 T06085022

CERS Description: Leaking Underground Storage Tank Cleanup Site

Affiliation:

Affiliation Type Desc: Local Agency Caseworker

Entity Name: UST CASE WORKER - SANTA CLARA COUNTY LOP

Direction Distance

EDR ID Number Elevation Site Database(s) **EPA ID Number**

SAN TOMAS EXPRESS CAR WASH (Continued)

S103655604

S121787345

N/A

CERS

Entity Title: Not reported

Affiliation Address: 1555 Berger Drive, Suite 300

SAN JOSE Affiliation City: Affiliation State: CA Affiliation Country: Not reported Affiliation Zip: Not reported Affiliation Phone: 4089183400

Affiliation Type Desc: Regional Board Caseworker

Entity Name: Regional Water Board - SAN FRANCISCO BAY RWQCB (REGION 2)

Entity Title: Not reported

Affiliation Address: 1515 CLAY ST SUITE 1400

Affiliation City: OAKLAND Affiliation State: CA Affiliation Country: Not reported

Affiliation Zip: Not reported Affiliation Phone: Not reported

CERS HAZ WASTE

T115 **NORTHERN DENTAL CARE**

NNE **122 SARATOGA AVE** 1/8-1/4 SANTA CLARA, CA 95051

0.218 mi.

CERS HAZ WASTE:

1150 ft. Site 1 of 2 in cluster T

Relative:

Lower Name: NORTHERN DENTAL CARE

Address: 122 SARATOGA AVE Actual: City,State,Zip: SANTA CLARA, CA 95051 123 ft.

Site ID: 52634 CERS ID: 10132024

CERS Description: Hazardous Waste Generator

CERS:

Name: NORTHERN DENTAL CARE Address: 122 SARATOGA AVE SANTA CLARA, CA 95051 City, State, Zip:

52634 Site ID: CERS ID: 10132024

CERS Description: Chemical Storage Facilities

Evaluation:

Eval General Type: Compliance Evaluation Inspection

Eval Date: 06-16-2017 Violations Found: No

Eval Type: Routine done by local agency

No violations observed during inspection **Eval Notes:** Santa Clara City Fire Department **Eval Division:**

Eval Program: **HMRRP Eval Source: CERS**

Coordinates:

Site ID: 52634

Facility Name: Northern Dental Care

Env Int Type Code: **HWG** Program ID: 10132024 Coord Name: Not reported

Direction Distance

Elevation Site Database(s) EPA ID Number

NORTHERN DENTAL CARE (Continued)

S121787345

EDR ID Number

Ref Point Type Desc: Unknown
Latitude: 37.326157
Longitude: -121.968102

Affiliation:

Affiliation Type Desc: Legal Owner Entity Name: Leonard Feld Entity Title: Not reported Affiliation Address: Not reported Affiliation City: Not reported Affiliation State: Not reported Affiliation Country: **United States** Affiliation Zip: Not reported (408) 556-1333 Affiliation Phone:

Affiliation Type Desc: Operator

Entity Name: Leonard Feld DDS **Entity Title:** Not reported Affiliation Address: Not reported Affiliation City: Not reported Affiliation State: Not reported Affiliation Country: Not reported Affiliation Zip: Not reported Affiliation Phone: (408) 556-1333

Affiliation Type Desc: Identification Signer Entity Name: Rosanna Granados Entity Title: Office Manager Affiliation Address: Not reported Affiliation City: Not reported Affiliation State: Not reported Not reported Affiliation Country: Affiliation Zip: Not reported Affiliation Phone: Not reported

Affiliation Type Desc: Parent Corporation
Entity Name: Northern Dental Care

Entity Title: Not reported
Affiliation Address: Not reported
Affiliation City: Not reported
Affiliation State: Not reported
Affiliation Country: Not reported
Affiliation Zip: Not reported
Affiliation Phone: Not reported

Affiliation Type Desc: CUPA District

Entity Name: Santa Clara City Fire Dept

Entity Title: Not reported
Affiliation Address: 1675 Lincoln Street
Affiliation City: Santa Clara

Affiliation State: CA

Affiliation Country: Not reported Affiliation Zip: 95050

Affiliation Phone: (408) 615-4970

Affiliation Type Desc: Environmental Contact Entity Name: Rosanna Granados

Direction Distance

Distance Elevation Site EDR ID Number

EDR ID Number

EPA ID Number

NORTHERN DENTAL CARE (Continued)

S121787345

Entity Title:

Affiliation Address:

Affiliation City:

Affiliation State:

Affiliation Country:

Affiliation Zip:

Affiliation Phone:

Not reported

Not reported

Not reported

Not reported

T116 SOUTH BAY HEALTH CENTER CUPA Listings S121470309
NNE 122 SARATOGA AV N/A

NNE 122 SARATOGA AV 1/8-1/4 SANTA CLARA, CA 95051

0.218 mi.

1150 ft. Site 2 of 2 in cluster T

Relative: CUPA SANTA CLARA:

Lower Name: SOUTH BAY HEALTH CENTER

Actual: Address: 122 SARATOGA AV
123 ft. City,State,Zip: SANTA CLARA, CA 95051

Region: SANTA CLARA

PE#: 2205

Program Description: GENERATES 100 KG YR TO <5 TONS/YR

 Latitude:
 37.325867

 Longitude:
 -121.967857

 Record ID:
 PR0317886

 Facility ID:
 FA0211466

R117 PORSCHE OF STEVENS CREEK CERS HAZ WASTE S121788533
WNW 4155 STEVENS CREEK BLVD CERS N/A

WNW 4155 STEVENS CREEK BLVD 1/8-1/4 SANTA CLARA, CA 95051

0.223 mi.

1176 ft. Site 4 of 11 in cluster R

Relative: CERS HAZ WASTE:

HigherName:PORSCHE OF STEVENS CREEKActual:Address:4155 STEVENS CREEK BLVD139 ft.City,State,Zip:SANTA CLARA, CA 95051

Site ID: 58204 CERS ID: 10099570

CERS Description: Hazardous Waste Generator

CERS:

Name: PORSCHE OF STEVENS CREEK Address: 4155 STEVENS CREEK BLVD City, State, Zip: SANTA CLARA, CA 95051

 Site ID:
 58204

 CERS ID:
 10099570

CERS Description: Chemical Storage Facilities

Violations:

Site ID: 58204

Site Name: PORSCHE OF STEVENS CREEK

Violation Date: 11-25-2013

Citation: 22 CCR 12 66262.40(c) - California Code of Regulations, Title 22,

Chapter 12, Section(s) 66262.40(c)

Violation Description: Failure to determine if the waste generated is a hazardous waste and

Direction Distance

Elevation Site Database(s) **EPA ID Number**

PORSCHE OF STEVENS CREEK (Continued)

S121788533

EDR ID Number

to maintain analysis results for three years. Returned to compliance on 12/23/2013. Violation Notes: Santa Clara City Fire Department Violation Division:

Violation Program: HW Violation Source: **CERS**

Site ID: 58204

Site Name: PORSCHE OF STEVENS CREEK

Violation Date: 11-25-2013

Citation: 22 CCR 15 66265.16 - California Code of Regulations, Title 22, Chapter

15, Section(s) 66265.16

Violation Description: Failure to provide employees within the first six months after the

> date of their employment, or assignment to the facility, or to work unsupervised, or to a new position at a facility with hazardous waste training to ensure employees are competent in the following areas: hazardous waste management procedures (including contingency plan implementation) relevant to the positions in which they are employed, emergency response and emergency equipment, and procedures for using, inspecting, repairing, and replacing facility emergency and monitoring equipment. In addition, the owner/operator shall ensure facility

personnel take part in an annual review of the initial training and training records training records on current personnel shall be kept until closure of the facility. Training records on former employees shall be kept for at least three years from the date the employee last worked at the facility. The records shall include the following: the job title for each position at the facility related to hazardous waste management, and the name of the employee filling each job; a written job description for each position, duties of facility personnel

assigned to each position, and a written description of the type and amount of both introductory and continuing training that will be given to each person filling a position.

Violation Notes: Returned to compliance on 12/23/2013. Violation Division: Santa Clara City Fire Department

Violation Program: HW **CERS** Violation Source:

Evaluation:

Eval General Type: Compliance Evaluation Inspection

Eval Date: 11-25-2013

Violations Found: No

Eval Type: Routine done by local agency

Eval Notes: Not reported

Eval Division: Santa Clara City Fire Department

Eval Program: APSA Eval Source: **CERS**

Eval General Type: Compliance Evaluation Inspection

11-25-2013 Eval Date:

Violations Found: No

Eval Type: Routine done by local agency

Eval Notes: Not reported

Eval Division: Santa Clara City Fire Department

Eval Program: **HMRRP** Eval Source: CERS

Eval General Type: Compliance Evaluation Inspection

Eval Date: 11-25-2013

Direction Distance

Elevation Site Database(s) EPA ID Number

PORSCHE OF STEVENS CREEK (Continued)

S121788533

EDR ID Number

Violations Found: Yes

Eval Type: Routine done by local agency

Eval Notes: Not reported

Eval Division: Santa Clara City Fire Department

Eval Program: HW
Eval Source: CERS

Coordinates:

Site ID: 58204

Facility Name: PORSCHE OF STEVENS CREEK

Env Int Type Code: HWG
Program ID: 10099570
Coord Name: Not reported
Ref Point Type Desc: Unknown
Latitude: 37.323986
Longitude: -121.974494

Affiliation:

Affiliation Type Desc: Document Preparer

Entity Name: KPA LLC Entity Title: Not reported Affiliation Address: Not reported Affiliation City: Not reported Not reported Affiliation State: Affiliation Country: Not reported Affiliation Zip: Not reported Affiliation Phone: Not reported

Affiliation Type Desc: Environmental Contact Entity Name: MIKE SQUATRITTO

Entity Title: Not reported

Affiliation Address: 4155 Stevens Creek Blvd

Affiliation City: Santa Clara

Affiliation State: CA

Affiliation Country: Not reported Affiliation Zip: 95051
Affiliation Phone: Not reported

Affiliation Type Desc: Legal Owner

Entity Name: PENSKE AUTO GROUP, DBA PORSCHE OF STEVENS CREEK

Entity Title: Not reported

Affiliation Address: 4155 Stevens Creek Blvd
Affiliation City: Santa Clara

Affiliation City: Santa Cl Affiliation State: CA

Affiliation Country: United States

Affiliation Zip: 95051 Affiliation Phone: (408) 247-1655

Affiliation Type Desc: Operator

Entity Name: MIKE SQUATRITTO

Entity Title: Not reported
Affiliation Address: Not reported
Affiliation City: Not reported
Affiliation State: Not reported
Affiliation Country: Not reported
Affiliation Zip: Not reported

Direction Distance

Elevation Site Database(s) EPA ID Number

PORSCHE OF STEVENS CREEK (Continued)

S121788533

EDR ID Number

Affiliation Phone: (408) 247-1655

Affiliation Type Desc: CUPA District

Entity Name: Santa Clara City Fire Dept

Entity Title: Not reported
Affiliation Address: 1675 Lincoln Street
Affiliation City: Santa Clara

Affiliation State: CA

Affiliation Country: Not reported
Affiliation Zip: 95050
Affiliation Phone: (408) 615-4970

Affiliation Type Desc: Facility Mailing Address
Entity Name: Mailing Address
Entity Title: Not reported

Affiliation Address: 4155 Stevens Creek Blvd

Affiliation City: Santa Clara

Affiliation State: CA

Affiliation Country: Not reported
Affiliation Zip: 95051
Affiliation Phone: Not reported

Affiliation Type Desc: Identification Signer Entity Name: Mike Squatritto

Entity Title: Parts and Service Director

Affiliation Address:

Affiliation City:

Affiliation State:

Affiliation Country:

Affiliation Country:

Affiliation Zip:

Affiliation Phone:

Not reported

Not reported

Not reported

Not reported

Affiliation Type Desc: Parent Corporation

Entity Name: PENSKE AUTOMOTIVE GROUP

Entity Title: Not reported
Affiliation Address: Not reported
Affiliation City: Not reported
Affiliation State: Not reported
Affiliation Country: Not reported
Affiliation Zip: Not reported
Affiliation Phone: Not reported

R118 PORSCHE OF STEVENS CREEK
WNW 4155 STEVENS CREEK BLVD
1/8-1/4 SANTA CLARA, CA 95051

1/8-1/4 0.223 mi.

1176 ft. Site 5 of 11 in cluster R

Relative: RCRA-LQG:

Higher Date form received by agency: 2017-07-17 00:00:00.0

Actual: Facility name: PORSCHE OF STEVENS CREEK
139 ft. Facility address: 4155 STEVENS CREEK BLVD
SANTA CLARA, CA 95051

EPA ID: CAR000169557

Mailing address: W CAPITOL EXPRESSWAY AUTO MALL

SAN JOSE, CA 95136

Contact: MIKE SQUATRITTO

1009216566

CAR000169557

RCRA-LQG

Direction Distance Flevation

Elevation Site Database(s) EPA ID Number

PORSCHE OF STEVENS CREEK (Continued)

1009216566

EDR ID Number

Contact address: 4155 STEVENS CREEK BLVD

SANTA CLARA, CA 95051

Contact country: US

Contact telephone: 408-247-1655

Contact email: MSQUATRITTO@PENSKEAUTOMOTIVE.COM

EPA Region: 09

Classification: Large Quantity Generator

Description: Handler: generates 1,000 kg or more of hazardous waste during any

calendar month; or generates more than 1 kg of acutely hazardous waste during any calendar month; or generates more than 100 kg of any residue or contaminated soil, waste or other debris resulting from the cleanup of a spill, into or on any land or water, of acutely hazardous waste during any calendar month; or generates 1 kg or less of acutely hazardous waste during any calendar month, and accumulates more than 1 kg of acutely hazardous waste at any time; or generates 100 kg or less of any residue or contaminated soil, waste or other debris resulting from the cleanup of a spill, into or on any land or water, of acutely hazardous waste during any calendar month, and accumulates more than

100 kg of that material at any time

Owner/Operator Summary:

Owner/operator name: UAG STEVENS CREEK II DBA PORSC

Owner/operator address: 4155 STEVENS CREEK BLVD

SANTA CLARA, CA 95050

Owner/operator country: US

Owner/operator telephone: 480-247-1655
Owner/operator email: Not reported
Owner/operator fax: Not reported
Owner/operator extension: Not reported
Legal status: Private

Owner/Operator Type: Owner

Owner/Op start date: 2006-01-17 00:00:00.0

Owner/Op end date: Not reported

Owner/operator name: MIKE SQUATRITTO Owner/operator address: Not reported

Owner/operator country:

Owner/operator telephone:

Owner/operator email:

Owner/operator fax:

Owner/operator extension:

Not reported

Legal status: Private
Owner/Operator Type: Operator

Owner/Op start date: 2006-01-17 00:00:00.0

Owner/Op end date: Not reported

Handler Activities Summary:

U.S. importer of hazardous waste: No Mixed waste (haz. and radioactive): No Recycler of hazardous waste: No Transporter of hazardous waste: No Treater, storer or disposer of HW: No Underground injection activity: No On-site burner exemption: No Furnace exemption: No

Direction Distance

Elevation Site Database(s) EPA ID Number

PORSCHE OF STEVENS CREEK (Continued)

1009216566

EDR ID Number

Used oil fuel burner:
Used oil processor:
No
User oil refiner:
No
Used oil fuel marketer to burner:
No
Used oil Specification marketer:
No
Used oil transfer facility:
No
Used oil transporter:
No

Historical Generators:

Date form received by agency: 2005-12-08 00:00:00.0

Site name: UNITED AUTO GROUP STEVENS CREEK I

Classification: Small Quantity Generator

Hazardous Waste Summary:

. Waste code: 122

. Waste name: Alkaline solution without metals (pH > 12.5)

Waste code: 221

. Waste name: Waste oil and mixed oil

Waste code: D001

Waste name: IGNITABLE WASTE

. Waste code: D002

. Waste name: CORROSIVE WASTE

. Waste code: D004 . Waste name: ARSENIC

. Waste code: D006 . Waste name: CADMIUM

Waste code: D008
Waste name: LEAD
Waste code: D018
Waste name: BENZENE

Waste code: F008

. Waste name: PLATING BATH RESIDUES FROM THE BOTTOM OF PLATING BATHS FROM

ELECTROPLATING OPERATIONS IN WHICH CYANIDES ARE USED IN THE PROCESS.

Violation Status: No violations found

R119 PORSCHE OF STEVENS CREEK
WNW 4155 STEVENS CREEK BL

1/8-1/4 SAN JOSE, CA 95051 0.223 mi.

1176 ft. Site 6 of 11 in cluster R

Relative: HAZNET:

HigherName:UAG STEVENS CREEK IIActual:Address:4155 STEVENS CREEK BLVD139 ft.City,State,Zip:SANTA CLARA, CA 95051

Year: 2017

GEPAID: CAL000297821 Contact: MIKE SQUATRITTO S113138750

N/A

HAZNET

HAZMAT

Direction Distance

Elevation Site Database(s) EPA ID Number

PORSCHE OF STEVENS CREEK (Continued)

S113138750

EDR ID Number

Telephone: 4082471655 Mailing Name: Not reported

Mailing Address: 740 W CAPITOL EXPRESSWAY AUTO MALL

Mailing City, St, Zip: SAN JOSE, CA 951360000

Gen County: Santa Clara
TSD EPA ID: CAD059494310
TSD County: Santa Clara
Tons: 1.175

CA Waste Code: 223-Unspecified oil-containing waste

Method: H141-Storage, Bulking, And/Or Transfer Off Site--No Treatment/Reovery

(H010-H129) Or (H131-H135)

Facility County: Santa Clara

Name: UAG STEVENS CREEK II
Address: 4155 STEVENS CREEK BLVD
City,State,Zip: SANTA CLARA, CA 95051

Year: 2017

GEPAID: CAL000297821
Contact: MIKE SQUATRITTO
Telephone: 4082471655
Mailing Name: Not reported

Mailing Address: 740 W CAPITOL EXPRESSWAY AUTO MALL

Mailing City, St, Zip: SAN JOSE, CA 951360000

Gen County: Santa Clara
TSD EPA ID: CAD059494310
TSD County: Santa Clara
Tons: 0.575

CA Waste Code: 352-Other organic solids

Method: H141-Storage, Bulking, And/Or Transfer Off Site--No Treatment/Reovery

(H010-H129) Or (H131-H135)

Facility County: Santa Clara

Name: UAG STEVENS CREEK II
Address: 4155 STEVENS CREEK BLVD
City,State,Zip: SANTA CLARA, CA 95051

Year: 2017

GEPAID: CAL000297821
Contact: MIKE SQUATRITTO
Telephone: 4082471655
Mailing Name: Not reported

Mailing Address: 740 W CAPITOL EXPRESSWAY AUTO MALL

Mailing City, St, Zip: SAN JOSE, CA 951360000

Gen County: Santa Clara
TSD EPA ID: CAD059494310
TSD County: Santa Clara
Tons: 0.075

CA Waste Code: 343-Unspecified organic liquid mixture

Method: H141-Storage, Bulking, And/Or Transfer Off Site--No Treatment/Reovery

(H010-H129) Or (H131-H135)

Facility County: Santa Clara

Name: UAG STEVENS CREEK II
Address: 4155 STEVENS CREEK BLVD
City,State,Zip: SANTA CLARA, CA 95051

Year: 2017

GEPAID: CAL000297821
Contact: MIKE SQUATRITTO

Direction Distance

Elevation Site Database(s) EPA ID Number

PORSCHE OF STEVENS CREEK (Continued)

S113138750

EDR ID Number

Telephone: 4082471655 Mailing Name: Not reported

Mailing Address: 740 W CAPITOL EXPRESSWAY AUTO MALL

Mailing City, St, Zip: SAN JOSE, CA 951360000

Gen County: Santa Clara
TSD EPA ID: CAD059494310
TSD County: Santa Clara
Tons: 0.15

CA Waste Code: 213-Hydrocarbon solvents (benzene, hexane, Stoddard, Etc.)

Method: H141-Storage, Bulking, And/Or Transfer Off Site--No Treatment/Reovery

(H010-H129) Or (H131-H135)

Facility County: Santa Clara

Name: UAG STEVENS CREEK II
Address: 4155 STEVENS CREEK BLVD
City,State,Zip: SANTA CLARA, CA 95051

Year: 2016

GEPAID: CAL000297821
Contact: MIKE SQUATRITTO
Telephone: 4082471655
Mailing Name: Not reported

Mailing Address: 740 W CAPITOL EXPRESSWAY AUTO MALL

Mailing City, St, Zip: SAN JOSE, CA 951360000

Gen County: Santa Clara
TSD EPA ID: CAD059494310
TSD County: Santa Clara
Tons: 0.15

CA Waste Code: 352-Other organic solids

Method: H141-Storage, Bulking, And/Or Transfer Off Site--No Treatment/Reovery

(H010-H129) Or (H131-H135)

Facility County: Santa Clara

<u>Click this hyperlink</u> while viewing on your computer to access 16 additional CA_HAZNET: record(s) in the EDR Site Report.

SAN JOSE HAZMAT:

Name: PORSCHE OF STEVENS CREEK
Address: 4155 STEVENS CREEK BL
City,State,Zip: SAN JOSE, CA 95051
Region: SAN JOSE

Region: SAN JOSE File Num: 412208

Class: Misc. Complex firms and labs

R120 UAG STEVENS CREEK II RCRA NonGen / NLR 1024812038
WNW 4155 STEVENS CREEK BLVD CAL000297821

1/8-1/4 SANTA CLARA, CA 95051

0.223 mi.

1176 ft. Site 7 of 11 in cluster R

Relative: RCRA NonGen / NLR:

Higher Date form received by agency: 2005-08-23 00:00:00.0

Actual: Facility name: UAG STEVENS CREEK II

139 ft. Facility address: 4155 STEVENS CREEK BLVD

SANTA CLARA. CA 95051

EPA ID: CAL000297821

Mailing address: 740 W CAPITOL EXPRESSWAY AUTO MALL

SAN JOSE, CA 95136-0000

Direction Distance

Elevation Site Database(s) EPA ID Number

UAG STEVENS CREEK II (Continued)

1024812038

EDR ID Number

Contact: MIKE SQUATRITTO

Contact address: 4155 STEVENS CREEK BLVD

SANTA CLARA, CA 95051

Contact country: Not reported Contact telephone: 408-247-1655

Contact email: MSQUATRITTO@PENSKEAUTOMOTIVE.COM

EPA Region: 09

Classification: Non-Generator

Description: Handler: Non-Generators do not presently generate hazardous waste

Owner/Operator Summary:

Owner/operator name: UAG STEVENS CREEK II DBA PORSC

Owner/operator address: 4155 STEVENS CREEK BLVD SANTA CLARA, CA 95051

Owner/operator country:
Owner/operator telephone:
Owner/operator email:
Owner/operator fax:
Owner/operator extension:
Legal status:
Owner/Operator Type:

Not reported
Not reported
Other
Owner

Owner/Op start date: Not reported
Owner/Op end date: Not reported

Owner/operator name: MIKE SQUATRITTO

Owner/operator address: 4155 STEVENS CREEK BLVD SANTA CLARA, CA 95051

Not reported

Owner/operator country: Owner/operator telephone: 408-247-1655 Owner/operator email: Not reported Owner/operator fax: Not reported Owner/operator extension: Not reported Legal status: Other Owner/Operator Type: Operator Owner/Op start date: Not reported Owner/Op end date: Not reported

Handler Activities Summary:

U.S. importer of hazardous waste: No Mixed waste (haz. and radioactive): No Recycler of hazardous waste: No Transporter of hazardous waste: Yes Treater, storer or disposer of HW: No Underground injection activity: No On-site burner exemption: No Furnace exemption: No Used oil fuel burner: No Used oil processor: No User oil refiner: No Used oil fuel marketer to burner: No Used oil Specification marketer: No Used oil transfer facility: No Used oil transporter: No

Violation Status: No violations found

Direction Distance

EDR ID Number Elevation Site Database(s) **EPA ID Number**

R121 **CONTINENTAL \$1.75 CLEANERS CUPA Listings** S121473124 West N/A

4160 STEVENS CREEK BL

1/8-1/4 **SAN JOSE, CA 95129**

0.249 mi.

1317 ft. Site 8 of 11 in cluster R Relative: CUPA SANTA CLARA:

Higher **CONTINENTAL \$1.75 CLEANERS** Name:

4160 STEVENS CREEK BL Address: Actual: City,State,Zip: SAN JOSE, CA 95129 142 ft.

Region: SANTA CLARA

PE#: 2205

GENERATES 100 KG YR TO <5 TONS/YR Program Description:

Latitude: 37.323084 Longitude: -121.974842 Record ID: PR0377409 Facility ID: FA0257861

DRYCLEANERS R122 **CONTINENTAL CLEANERS** S106167558

4160 STEVENS CREEK BLVD West **EMI** N/A 1/8-1/4 **SAN JOSE, CA 95129 CERS**

0.249 mi.

1317 ft. Site 9 of 11 in cluster R

DRYCLEANERS: Relative:

Higher CONTINENTAL \$1.75 CLEANERS Name: Address: 4160 STEVENS CREEK BLVD Actual:

SAN JOSE, CA 95129 City, State, Zip: 142 ft.

EPA Id: CAL000278132

NAICS Code: 81232

NAICS Description: Drycleaning and Laundry Services (except Coin-Operated)

SIC Code: 7211

SIC Description: Power Laundries, Family and Commercial

01/13/2004 Create Date: Facility Active: No Inactive Date: 06/30/2007 Facility Addr2: Not reported JIM MAYFIELD Owner Name:

Owner Address: 4160 STEVENS CREEK

Owner Address 2: Not reported Owner Telephone: 4086159481

Contact Name: JIM MAYFIELD OWNER/GENERAL MGR

Contact Address: 4160 STEVENS CREEK BLVD

Contact Address 2: Not reported Contact Telephone: 4086159481 Mailing Name: Not reported

Mailing Address 1: 4160 STEVENS CREEK BLVD

Mailing Address 2: Not reported Mailing City: SAN JOSE Mailing State: CA Mailing Zip: 95129 Owner Fax: Not reported

Region Code:

EMI:

Name: CONTINENTAL CLEANERS Address: 4160 STEVENS CREEK BLVD

City,State,Zip: SAN JOSE, CA 95129

2008 Year:

Direction Distance

EDR ID Number Elevation Site Database(s) **EPA ID Number**

CONTINENTAL CLEANERS (Continued)

Particulate Matter Tons/Yr:

S106167558

County Code: 43 SF Air Basin: Facility ID: 16126 Air District Name: BA SIC Code: 7216

BAY AREA AQMD Air District Name: Community Health Air Pollution Info System: Not reported Consolidated Emission Reporting Rule: Not reported Total Organic Hydrocarbon Gases Tons/Yr: .323 Reactive Organic Gases Tons/Yr: .1292 Carbon Monoxide Emissions Tons/Yr: 0 NOX - Oxides of Nitrogen Tons/Yr: 0 SOX - Oxides of Sulphur Tons/Yr: 0

CONTINENTAL CLEANERS Name: 4160 STEVENS CREEK BLVD Address:

0

City, State, Zip: SAN JOSE, CA 95129

2010 Year: County Code: 43 Air Basin: SF Facility ID: 16126 Air District Name: ВА SIC Code: 7216

Part. Matter 10 Micrometers and Smllr Tons/Yr:0

Air District Name: **BAY AREA AQMD** Community Health Air Pollution Info System: Not reported Consolidated Emission Reporting Rule: Not reported

Total Organic Hydrocarbon Gases Tons/Yr: 0.32300000000000001 Reactive Organic Gases Tons/Yr: 0.12920000000000001

Carbon Monoxide Emissions Tons/Yr: 0 NOX - Oxides of Nitrogen Tons/Yr: 0 SOX - Oxides of Sulphur Tons/Yr: 0 Particulate Matter Tons/Yr: Part. Matter 10 Micrometers and Smllr Tons/Yr:0

CERS:

Name: **CONTINENTAL CLEANERS** 4160 STEVENS CREEK BLVD Address:

City,State,Zip: SAN JOSE, CA 95129

Site ID: 462200 CERS ID: 110054201822

CERS Description: US EPA Air Emission Inventory System (EIS)

R123 TOSCO 76 #4832

WNW 4185 STEVENS CREEK BLVD SANTA CLARA, CA 95051 1/4-1/2

0.256 mi.

1350 ft. Site 10 of 11 in cluster R

LUST REG 2: Relative: Higher Region: 2

Facility Id: Not reported Actual: Facility Status: Case Closed 140 ft.

Case Number: 07S1W16G03f How Discovered: Not reported Not reported Leak Cause:

S103723235

N/A

LUST

HIST LUST

Direction Distance

EDR ID Number Elevation Site Database(s) **EPA ID Number**

TOSCO 76 #4832 (Continued)

S103723235

S103991786

N/A

Leak Source: Not reported Not reported Date Leak Confirmed: Oversight Program: LUST

Prelim. Site Assesment Wokplan Submitted: Not reported Preliminary Site Assesment Began: 5/26/1998 Pollution Characterization Began: Not reported Pollution Remediation Plan Submitted: Not reported Date Remediation Action Underway: Not reported Date Post Remedial Action Monitoring Began: Not reported

HIST LUST SANTA CLARA:

Name: Tosco 76 #4832 4185 Stevens Creek Blvd Address:

City: Santa Clara Region: SANTA CLARA

Region Code:

SCVWD ID: 07S1W16G03 Oversite Agency: SCVWD

Date Listed: 1998-11-02 00:00:00 2003-11-07 00:00:00 Closed Date:

R124 **UNION OIL SS 4832** WNW 4185 STEVENS CREEK BLVD 1/4-1/2 SANTA CLARA, CA 95050

0.256 mi.

HAZNET HIST CORTESE CERS

LUST

HIST UST

1350 ft. Site 11 of 11 in cluster R

Relative: LUST SANTA CLARA:

Higher TOSCO 76 #4832 Name:

Address: 4185 STEVENS CREEK BLVD Actual:

City,State,Zip: SANTA CLARA, CA 140 ft.

Region: SANTA CLARA SCVWD ID: 07S1W16G03F Date Closed: 12/09/2008 EDR Link ID: 07S1W16G03F

LUST:

TOSCO 76 #4832 Name:

4185 STEVENS CREEK BOULEVARD Address:

City, State, Zip: SANTA CLARA, CA 95051 Lead Agency: SANTA CLARA COUNTY LOP

Case Type: **LUST Cleanup Site**

Geo Track: http://geotracker.waterboards.ca.gov/profile_report.asp?global_id=T0608502134

T0608502134 Global Id: Latitude: 37.3236833333334

-121.9749 Longitude:

Completed - Case Closed Status:

Status Date: 12/09/2008 Case Worker: Not reported RB Case Number: Not reported Local Agency: Not reported

All Files are on GeoTracker or in the Local Agency Database File Location:

Local Case Number: 07S1W16G03f

Potential Media Affect: Other Groundwater (uses other than drinking water)

Potential Contaminants of Concern: Gasoline Site History: Not reported

Direction Distance Elevation

ation Site Database(s) EPA ID Number

UNION OIL SS 4832 (Continued)

S103991786

EDR ID Number

LUST:

Global Id: T0608502134

Contact Type: Regional Board Caseworker
Contact Name: Regional Water Board

Organization Name: SAN FRANCISCO BAY RWQCB (REGION 2)

Address: 1515 CLAY ST SUITE 1400

City: OAKLAND
Email: Not reported
Phone Number: Not reported

LUST:

 Global Id:
 T0608502134

 Action Type:
 Other

 Date:
 09/14/1998

 Action:
 Leak Discovery

 Global Id:
 T0608502134

 Action Type:
 RESPONSE

 Date:
 11/20/2007

Action: Other Report / Document

 Global Id:
 T0608502134

 Action Type:
 RESPONSE

 Date:
 01/14/1999

 Action:
 Other Workplan

 Global Id:
 T0608502134

 Action Type:
 RESPONSE

 Date:
 01/01/1998

 Action:
 Correspondence

 Global Id:
 T0608502134

 Action Type:
 RESPONSE

 Date:
 10/01/2002

Action: Monitoring Report - Quarterly

 Global Id:
 T0608502134

 Action Type:
 RESPONSE

 Date:
 10/19/1998

Action: Unauthorized Release Form

 Global Id:
 T0608502134

 Action Type:
 RESPONSE

 Date:
 09/24/1999

Action: Soil and Water Investigation Report

 Global Id:
 T0608502134

 Action Type:
 RESPONSE

 Date:
 08/28/2003

Action: Well Destruction Report

Global Id: T0608502134
Action Type: RESPONSE
Date: 05/24/1999

Action: Preliminary Site Assessment Report

Direction Distance

EDR ID Number Elevation Site Database(s) **EPA ID Number**

UNION OIL SS 4832 (Continued)

S103991786

Global Id: T0608502134 RESPONSE Action Type: Date: 09/14/1998

Action: Tank Removal Report / UST Sampling Report

Global Id: T0608502134 **ENFORCEMENT** Action Type: Date: 11/09/1998

Action: Notice of Responsibility - #89811

Global Id: T0608502134 **ENFORCEMENT** Action Type: Date: 11/07/2003

Action: Closure/No Further Action Letter - #307011

Global Id: T0608502134 **ENFORCEMENT** Action Type: Date: 11/07/2007

Action: Notice of Responsibility - #70711

Global Id: T0608502134 Action Type: **ENFORCEMENT** Date: 02/29/2008

Action: Staff Letter - #809220

Global Id: T0608502134 Action Type: Other Date: 09/14/1998 Action: Leak Stopped

Global Id: T0608502134 Action Type: REMEDIATION Date: 06/01/1998 Action: Excavation

Global Id: T0608502134 Action Type: **ENFORCEMENT** Date: 11/28/2007

Staff Letter - #708211 Action:

T0608502134 Global Id: Action Type: Other Date: 10/19/1998 Leak Reported Action:

Global Id: T0608502134 Action Type: **RESPONSE** Date: 07/14/2008

Action: Preliminary Site Assessment Report

T0608502134 Global Id: Action Type: **ENFORCEMENT** 07/29/2008 Date:

Staff Letter - #809270 Action:

Global Id: T0608502134 Action Type: **ENFORCEMENT**

Direction Distance

EDR ID Number Elevation Site Database(s) **EPA ID Number**

UNION OIL SS 4832 (Continued)

S103991786

Date: 12/09/2008

Closure/No Further Action Letter Action:

Global Id: T0608502134 Action Type: **ENFORCEMENT** Date: 10/01/2002 Action: Other Report

Global Id: T0608502134 Action Type: **RESPONSE** Date: 02/25/2008

Action: Preliminary Site Assessment Workplan

Global Id: T0608502134 Action Type: Other 06/01/1998 Date: Action: Leak Began

LUST:

T0608502134 Global Id:

Status: Open - Case Begin Date

05/28/1998 Status Date:

Global Id: T0608502134

Open - Site Assessment Status:

05/28/1998 Status Date:

Global Id: T0608502134

Status: Completed - Case Closed

11/07/2003 Status Date:

Global Id: T0608502134 Open - Reopen Case Status:

11/06/2007 Status Date:

Global Id: T0608502134

Status: Open - Site Assessment

Status Date: 02/25/2008

Global Id: T0608502134

Status: Open - Site Assessment

Status Date: 02/29/2008

T0608502134 Global Id:

Completed - Case Closed Status:

12/09/2008 Status Date:

HIST UST:

UNION OIL SS 4832 Name:

Address: 4185 STEVENS CREEK BLVD City,State,Zip: SANTA CLARA, CA 95050

File Number: 00020A13

URL: http://geotracker.waterboards.ca.gov/ustpdfs/pdf/00020A13.pdf

Region: Not reported Facility ID: Not reported

Direction Distance

Elevation Site Database(s) EPA ID Number

UNION OIL SS 4832 (Continued)

S103991786

EDR ID Number

Facility Type: Not reported Not reported Other Type: Contact Name: Not reported Telephone: Not reported Owner Name: Not reported Owner Address: Not reported Owner City, St, Zip: Not reported Total Tanks: Not reported

Tank Num: Not reported Container Num: Not reported Year Installed: Not reported Tank Capacity: Not reported Tank Used for: Not reported Type of Fuel: Not reported Container Construction Thickness: Not reported Leak Detection: Not reported

Click here for Geo Tracker PDF:

HAZNET:

Name: DASHE PETROLEUM INC (STEVENS CREEK 76)

Address: 4185 STEVENS CREEK BLVD City,State,Zip: SANTA CLARA, CA 95051

Year: 2017

GEPAID: CAL000388796
Contact: DAVID POLANCO
Telephone: 9168788435
Mailing Name: Not reported
Mailing Address: 15559 UNION AVE
Mailing City,St,Zip: LOS GATOS, CA 95032

Gen County: Santa Clara
TSD EPA ID: CAD059494310
TSD County: Santa Clara

Tons: 0.231

CA Waste Code: 134-Aqueous solution with total organic residues less than 10 percent Method: H141-Storage, Bulking, And/Or Transfer Off Site--No Treatment/Reovery

(H010-H129) Or (H131-H135)

Facility County: Santa Clara

Name: DASHE PETROLEUM INC (STEVENS CREEK 76)

Address: 4185 STEVENS CREEK BLVD City,State,Zip: SANTA CLARA, CA 95051

Year: 2017

GEPAID: CAL000388796
Contact: DAVID POLANCO
Telephone: 9168788435
Mailing Name: Not reported
Mailing Address: 15559 UNION AVE
Mailing City,St,Zip: LOS GATOS, CA 95032

Gen County: Santa Clara
TSD EPA ID: NVT330010000

TSD County: 99 Tons: 0.0375

CA Waste Code: 352-Other organic solids

Method: H132-Landfill Or Surface Impoundment That Will Be Closed As Landfill(

To Include On-Site Treatment And/Or Stabilization)

Direction Distance

Distance Elevation Site EDR ID Number

EDR ID Number

EPA ID Number

UNION OIL SS 4832 (Continued)

S103991786

Facility County: Santa Clara

Name: DASHE PETROLEUM INC (STEVENS CREEK 76)

Address: 4185 STEVENS CREEK BLVD City,State,Zip: SANTA CLARA, CA 95051

Year: 2015

GEPAID: CAL000388796

Contact: DAVID M POLANCO JR.

Telephone: 9168788435 Mailing Name: Not reported

Mailing Address: 1704 ALMOND BLOSSOM LANE Mailing City, St, Zip: SAN JOSE, CA 951240000

Gen County: Santa Clara
TSD EPA ID: NVT330010000

TSD County: 99 Tons: 0.1

CA Waste Code: 352-Other organic solids

Method: H132-Landfill Or Surface Impoundment That Will Be Closed As Landfill(

To Include On-Site Treatment And/Or Stabilization)

Facility County: Santa Clara

HIST CORTESE:

edr_fname: TOSCO 76

edr_fadd1: 4185 STEVENS CREEK City,State,Zip: SANTA CLARA, CA 94005

Region: CORTESE
Facility County Code: 43
Reg By: LTNKA
Reg Id: 43-2322

CERS:

Name: TOSCO 76 #4832

Address: 4185 STEVENS CREEK BOULEVARD

City, State, Zip: SANTA CLARA, CA 95051

Site ID: 241946 CERS ID: 70608502134

CERS Description: Leaking Underground Storage Tank Cleanup Site

Affiliation:

Affiliation Type Desc: Regional Board Caseworker

Entity Name: Regional Water Board - SAN FRANCISCO BAY RWQCB (REGION 2)

Entity Title: Not reported

Affiliation Address: 1515 CLAY ST SUITE 1400

Affiliation City: OAKLAND
Affiliation State: CA

Affiliation Country: Not reported
Affiliation Zip: Not reported
Affiliation Phone: Not reported

Direction Distance

Distance Elevation Site EDR ID Number

EDR ID Number

EPA ID Number

U125 KWICK WAU MUFFLER CPS-SLIC S105085604
WSW 350 S. KILEY BLVD N/A

WSW 350 S. KILEY BLVD 1/4-1/2 SAN JOSE, CA 95129

0.262 mi.

1384 ft. Site 1 of 2 in cluster U

 Relative:
 CPS-SLIC:

 Higher
 Name:
 KWICK WAU MUFFLER

 Actual:
 Address:
 350 S. KILEY BLVD

 145 ft.
 City,State,Zip:
 SAN JOSE, CA 95129

 Region:
 STATE

 Facility Status:
 Open - Inactive

 Status Date:
 09/15/2015

 Global Id:
 SLT2O283174

Lead Agency: SAN FRANCISCO BAY RWQCB (REGION 2)

Lead Agency Case Number: Not reported 27.322019 Longitude: -121.974446

Case Type: Cleanup Program Site

Case Worker: UUU
Local Agency: Not reported
RB Case Number: 43S0962
File Location: Regional Board

Potential Media Affected: Soil

Potential Contaminants of Concern: Polychlorinated biphenyls (PCBs), Waste Oil / Motor / Hydraulic /

Lubricating

Site History: Not reported

Click here to access the California GeoTracker records for this facility:

 U126
 KWICK WAU MUFFLER
 CPS-SLIC
 \$106235296

 WSW
 350 S. KILEY BLVD
 CERS
 N/A

1/4-1/2 SAN JOSE, CA 95129

0.262 mi.

1384 ft. Site 2 of 2 in cluster U

Relative: SLIC REG 2: Higher Region:

Actual: Facility ID: SLT2O283174

145 ft. Facility Status: Leak being confirmed

Date Closed: Not reported Local Case #: Not reported How Discovered: Not reported Leak Cause: Not reported Leak Source: Not reported Date Confirmed: Not reported

Date Prelim Site Assmnt Workplan Submitted: Not reported Date Preliminary Site Assessment Began: Not reported Date Pollution Characterization Began: Not reported Date Remediation Plan Submitted: Not reported Date Remedial Action Underway: Not reported Date Post Remedial Action Monitoring Began: Not reported

CERS:

Name: KWICK WAU MUFFLER
Address: 350 S. KILEY BLVD
City,State,Zip: SAN JOSE, CA 95129

 Site ID:
 258374

 CERS ID:
 SLT2O283174

Direction Distance

EDR ID Number Elevation Site Database(s) **EPA ID Number**

KWICK WAU MUFFLER (Continued)

S106235296

CERS Description: Cleanup Program Site

Affiliation:

Affiliation Type Desc: Regional Board Caseworker

Entity Name: MADJID DELKASH - SAN FRANCISCO BAY RWQCB (REGION 2)

Entity Title: Not reported

Affiliation Address: 1515 CLAY ST SUITE 1400

Affiliation City: OAKLAND Affiliation State: CA

Affiliation Country: Not reported Affiliation Zip: Not reported Affiliation Phone: Not reported

V127 LUST S106610956 **SHELL 4198 STEVENS CREEK BLVD** West N/A

1/4-1/2 **SAN JOSE, CA 95129**

0.270 mi.

1427 ft. Site 1 of 5 in cluster V

LUST REG 2: Relative:

Higher Region: 2

Facility Id: Not reported Actual: Facility Status: Case Closed 141 ft. Case Number: 07S1W16F01f

How Discovered: Not reported Leak Cause: Not reported Leak Source: Not reported Date Leak Confirmed: Not reported

LUST Oversight Program:

Prelim. Site Assesment Wokplan Submitted: Not reported Preliminary Site Assesment Began: 7/23/1988 Pollution Characterization Began: Not reported Pollution Remediation Plan Submitted: Not reported Date Remediation Action Underway: Not reported Date Post Remedial Action Monitoring Began: Not reported

V128 S110060867 **SHELL** LUST

West **4198 STEVENS CREEK HIST CORTESE** N/A

1/4-1/2 **SAN JOSE, CA 95129**

0.270 mi.

1427 ft. Site 2 of 5 in cluster V LUST SANTA CLARA: Relative:

Higher Name: **SHELL** 4198 STEVENS CREEK BLVD

Address: Actual: 141 ft. City,State,Zip: SAN JOSE, CA

Region: SANTA CLARA SCVWD ID: 07S1W16F01F Date Closed: 02/26/1991 EDR Link ID: 07S1W16F01F

LUST:

Name:

Address: 4198 STEVENS CREEK BLVD City,State,Zip: SAN JOSE, CA 95129

CERS

Direction Distance

Elevation Site Database(s) EPA ID Number

SHELL (Continued) S110060867

Lead Agency: SANTA CLARA COUNTY LOP

Case Type: LUST Cleanup Site

Geo Track: http://geotracker.waterboards.ca.gov/profile_report.asp?global_id=T0608501296

 Global Id:
 T0608501296

 Latitude:
 37.3228711711605

 Longitude:
 -121.975214481354

 Status:
 Completed - Case Closed

Status Date: 02/26/1991
Case Worker: UST
RB Case Number: Not reported

Local Agency: SANTA CLARA COUNTY LOP

File Location: All Files are on GeoTracker or in the Local Agency Database

Local Case Number: Not reported
Potential Media Affect: Soil
Potential Contaminants of Concern: Gasoline
Site History: Not reported

LUST:

Global Id: T0608501296

Contact Type: Regional Board Caseworker Contact Name: Regional Water Board

Organization Name: SAN FRANCISCO BAY RWQCB (REGION 2)

Address: 1515 CLAY ST SUITE 1400

City: OAKLAND
Email: Not reported
Phone Number: Not reported

Global Id: T0608501296

Contact Type: Local Agency Caseworker
Contact Name: UST CASE WORKER

Organization Name: SANTA CLARA COUNTY LOP Address: 1555 Berger Drive, Suite 300

City: SAN JOSE
Email: Not reported
Phone Number: 4089183400

LUST:

 Global Id:
 T0608501296

 Action Type:
 RESPONSE

 Date:
 09/07/1988

Action: Other Report / Document

 Global Id:
 T0608501296

 Action Type:
 REMEDIATION

 Date:
 07/29/1988

 Action:
 Excavation

Global Id: T0608501296
Action Type: Other
Date: 07/29/1988
Action: Leak Reported

 Global Id:
 T0608501296

 Action Type:
 ENFORCEMENT

 Date:
 01/29/1991

Action: Notice of Responsibility - #39575

EDR ID Number

Direction Distance

EDR ID Number Elevation Site Database(s) **EPA ID Number**

SHELL (Continued) S110060867

LUST:

Global Id: T0608501296

Status: Open - Case Begin Date

Status Date: 07/23/1988

Global Id: T0608501296

Open - Site Assessment Status:

Status Date: 07/23/1988

Global Id: T0608501296

Completed - Case Closed Status:

02/26/1991 Status Date:

HIST CORTESE:

edr_fname: SHELL

edr fadd1: 4198 STEVENS CREEK City,State,Zip: **SAN JOSE, CA 95129**

CORTESE Region: Facility County Code: 43

Reg By: **LTNKA** Reg Id: 43-1318

CERS:

Name: SHELL

Address: 4198 STEVENS CREEK BLVD

City,State,Zip: SAN JOSE, CA 95129

Site ID: 230561 T0608501296 CERS ID:

CERS Description: Leaking Underground Storage Tank Cleanup Site

Affiliation:

Affiliation Type Desc: Local Agency Caseworker

UST CASE WORKER - SANTA CLARA COUNTY LOP Entity Name:

Entity Title: Not reported

Affiliation Address: 1555 Berger Drive, Suite 300

SAN JOSE Affiliation City:

Affiliation State: CA Affiliation Country: Not reported

Not reported Affiliation Zip: Affiliation Phone: 4089183400

Regional Board Caseworker Affiliation Type Desc:

Entity Name: Regional Water Board - SAN FRANCISCO BAY RWQCB (REGION 2)

Entity Title: Not reported

Affiliation Address: 1515 CLAY ST SUITE 1400

Affiliation City: OAKLAND Affiliation State: CA

Affiliation Country: Not reported Affiliation Zip: Not reported Affiliation Phone: Not reported

Direction Distance

EDR ID Number Elevation Site Database(s) **EPA ID Number**

V129 **SHELL** HIST LUST S106825014 N/A

West **4198 STEVENS CREEK BLVD** 1/4-1/2 SAN JOSE, CA

0.270 mi.

1427 ft. Site 3 of 5 in cluster V

HIST LUST SANTA CLARA: Relative: Higher Name: Shell

4198 Stevens Creek Blvd Address: Actual:

City: San Jose 141 ft.

SANTA CLARA Region:

Region Code:

SCVWD ID: 07S1W16F01 Oversite Agency: SCVWD

Date Listed: 1989-01-01 00:00:00 Closed Date: 1991-02-26 00:00:00

130 FRONTIER FORD HIST CORTESE S105026291

3701 STEVENS CREEK N/A

SAN JOSE, CA 1/4-1/2

0.273 mi. 1440 ft.

ENE

Relative: HIST CORTESE:

Lower FRONTIER FORD edr_fname: edr_fadd1: 3701 STEVENS CREEK Actual:

City,State,Zip: SAN JOSE, CA 127 ft. CORTESE Region:

Facility County Code: 43 Reg By: **LTNKA** 43-0617 Reg Id:

W131 S100932146 **CENTURY CHRYSLER PLYMOUTH** HIST LUST West **4202 STEVENS CREEK BLVD SWEEPS UST** N/A **SAN JOSE, CA 95129** 1/4-1/2 ЕМІ

0.306 mi.

1618 ft. Site 1 of 2 in cluster W

Relative: HIST LUST SANTA CLARA:

Higher Name: Century Chrysler Plymouth Address: 4202 Stevens Creek Blvd Actual:

145 ft. City: San Jose

Region: SANTA CLARA

Region Code:

SCVWD ID: 07S1W16K01 Oversite Agency: SFRWQCB

Date Listed: 1995-06-09 00:00:00 Closed Date: 1995-05-03 00:00:00

SWEEPS UST:

Name: CENTURY CHRYSLER PLYMOUTH Address: 4202 STEVENS CREEK BLVD

SAN JOSE City: Status: Active Comp Number: 402152 Number:

Board Of Equalization: Not reported Referral Date: 09-30-92

Direction Distance

EDR ID Number Elevation Site Database(s) **EPA ID Number**

CENTURY CHRYSLER PLYMOUTH (Continued)

S100932146

Action Date: 09-08-92 Created Date: 02-29-88 Owner Tank Id: Not reported

SWRCB Tank Id: 43-060-402152-000001

Tank Status: Α 1000 Capacity: Active Date: Not reported Tank Use: OIL STG: W

Content: Not reported

Number Of Tanks:

CENTURY CHRYSLER PLYMOUTH Name: Address: 4202 STEVENS CREEK BLVD

City: SAN JOSE Status: Active Comp Number: 402152 Number:

Board Of Equalization: Not reported 09-30-92 Referral Date: 09-08-92 Action Date: Created Date: 02-29-88 Owner Tank Id: Not reported

SWRCB Tank Id: 43-060-402152-000002

Tank Status:

Capacity: 500

Active Date: Not reported Tank Use: CHEMICAL

STG:

Not reported Content: Number Of Tanks: Not reported

Name: CENTURY CHRYSLER PLYMOUTH Address: 4202 STEVENS CREEK BLVD

SAN JOSE City: Status: Not reported Comp Number: 402152 Number: Not reported Board Of Equalization: Not reported Not reported Referral Date: Action Date: Not reported Created Date: Not reported Owner Tank Id: Not reported

43-060-402152-000003 SWRCB Tank Id:

Not reported Tank Status: 1000 Capacity: Active Date: Not reported M.V. FUEL Tank Use: **PRODUCT** STG: Content: **REG UNLEADED**

Number Of Tanks:

EMI:

CENTURY CHRYSLER PLYMOUTH Name: 4202 STEVENS CREEK BLVD Address:

City, State, Zip: SAN JOSE, CA

1990 Year:

MAP FINDINGS Map ID Direction

Distance

EDR ID Number Elevation Site Database(s) **EPA ID Number**

CENTURY CHRYSLER PLYMOUTH (Continued)

S100932146

County Code: 43 SF Air Basin: Facility ID: 3883 Air District Name: BA SIC Code: 5511

BAY AREA AQMD Air District Name: Community Health Air Pollution Info System: Not reported Consolidated Emission Reporting Rule: Not reported

Total Organic Hydrocarbon Gases Tons/Yr: 3 Reactive Organic Gases Tons/Yr: 3 Carbon Monoxide Emissions Tons/Yr: 0 NOX - Oxides of Nitrogen Tons/Yr: 0 SOX - Oxides of Sulphur Tons/Yr: 0 Particulate Matter Tons/Yr: 0 Part. Matter 10 Micrometers and Smllr Tons/Yr:0

CENTURY CHRYSLER PLYMOUTH Name: 4202 STEVENS CREEK BLVD Address:

City, State, Zip: SAN JOSE, CA

1993 Year: County Code: 43 Air Basin: SF Facility ID: 3883 Air District Name: ВА SIC Code: 5511

BAY AREA AQMD Air District Name: Community Health Air Pollution Info System: Not reported Consolidated Emission Reporting Rule: Not reported

Total Organic Hydrocarbon Gases Tons/Yr: 2 Reactive Organic Gases Tons/Yr: 2 Carbon Monoxide Emissions Tons/Yr: 0 NOX - Oxides of Nitrogen Tons/Yr: 0 SOX - Oxides of Sulphur Tons/Yr: 0 Particulate Matter Tons/Yr: Part. Matter 10 Micrometers and Smllr Tons/Yr:0

Name: CENTURY CHRYSLER PLYMOUTH Address: 4202 STEVENS CREEK BLVD

SAN JOSE, CA City, State, Zip:

Year: 1995 County Code: 43 Air Basin: SF Facility ID: 3883 Air District Name: BA SIC Code: 5511

BAY AREA AQMD Air District Name: Community Health Air Pollution Info System: Not reported Consolidated Emission Reporting Rule: Not reported

Total Organic Hydrocarbon Gases Tons/Yr: 3 Reactive Organic Gases Tons/Yr: 2 Carbon Monoxide Emissions Tons/Yr: 0 NOX - Oxides of Nitrogen Tons/Yr: 0 SOX - Oxides of Sulphur Tons/Yr: 0 Particulate Matter Tons/Yr: n Part. Matter 10 Micrometers and Smllr Tons/Yr:0

Name: CENTURY CHRYSLER PLYMOUTH

Direction Distance

1/4-1/2

EDR ID Number Elevation Site Database(s) **EPA ID Number**

CENTURY CHRYSLER PLYMOUTH (Continued)

S100932146

Address: 4202 STEVENS CREEK BLVD

SAN JOSE, CA City,State,Zip:

1996 Year: County Code: 43 Air Basin: SF Facility ID: 3883 Air District Name: BA SIC Code: 5511

BAY AREA AQMD Air District Name: Community Health Air Pollution Info System: Not reported Consolidated Emission Reporting Rule: Not reported

Total Organic Hydrocarbon Gases Tons/Yr: 3 Reactive Organic Gases Tons/Yr: 2 Carbon Monoxide Emissions Tons/Yr: 0 NOX - Oxides of Nitrogen Tons/Yr: 0 SOX - Oxides of Sulphur Tons/Yr: n Particulate Matter Tons/Yr: 0 Part. Matter 10 Micrometers and Smllr Tons/Yr:0

W132 STEVENS CREEK TOYOTA RCRA-SQG 1000422697 **4202 STEVENS CREEK BLVD** CAD981389422 West LUST

SAN JOSE, CA 95129 AST

CERS HAZ WASTE 0.306 mi. 1618 ft. Site 2 of 2 in cluster W **HIST UST**

CERS TANKS Relative: **FINDS** Higher **ECHO**

Actual: **CUPA Listings** 145 ft. HAZNET

HIST CORTESE HAZMAT CERS

RCRA-SQG:

Date form received by agency: 1996-06-24 00:00:00.0 Facility name: STEVENS CREEK TOYOTA Facility address: 4202 STEVENS CREEK BLVD

SAN JOSE, CA 95129 EPA ID: CAD981389422 RICHARD SPENCER Contact:

Contact address: 4202 STEVENS CREEK BLVD

SAN JOSE, CA 95129

Contact country: US

Contact telephone: 408-984-1234 Contact email: Not reported

EPA Region: 09

Small Small Quantity Generator Classification:

Handler: generates more than 100 and less than 1000 kg of hazardous Description:

waste during any calendar month and accumulates less than 6000 kg of hazardous waste at any time; or generates 100 kg or less of hazardous waste during any calendar month, and accumulates more than 1000 kg of

hazardous waste at any time

Owner/Operator Summary:

Owner/operator name: **ALLISON MOTORS**

Owner/operator address: 4250 STEVENS CREEK BLVD

SAN JOSE, CA 95129

Direction Distance Elevation

Site Database(s) EPA ID Number

STEVENS CREEK TOYOTA (Continued)

1000422697

EDR ID Number

Owner/operator country: Not reported 408-553-6300 Owner/operator telephone: Owner/operator email: Not reported Not reported Owner/operator fax: Owner/operator extension: Not reported Legal status: Private Owner Owner/Operator Type: Owner/Op start date: Not reported Owner/Op end date: Not reported

Owner/operator name: NOT REQUIRED Owner/operator address: NOT REQUIRED

NOT REQUIRED, ME 99999

Owner/operator country: Not reported Owner/operator telephone: 415-555-1212 Owner/operator email: Not reported Not reported Owner/operator fax: Owner/operator extension: Not reported Legal status: Private Owner/Operator Type: Operator Not reported Owner/Op start date: Owner/Op end date: Not reported

Handler Activities Summary:

U.S. importer of hazardous waste: No Mixed waste (haz. and radioactive): No Recycler of hazardous waste: No Transporter of hazardous waste: No Treater, storer or disposer of HW: No Underground injection activity: No On-site burner exemption: No Furnace exemption: No Used oil fuel burner: No Used oil processor: No User oil refiner: No Used oil fuel marketer to burner: No Used oil Specification marketer: No Used oil transfer facility: No Used oil transporter: No

Violation Status: No violations found

LUST REG 2:

Region: 2

Facility Id: 43-2039
Facility Status: Case Closed
Case Number: 07S1W16K01
How Discovered: Tank Closure
Leak Cause: UNK

Leak Source: Tank
Date Leak Confirmed: 3/28/1995
Oversight Program: LUST

Prelim. Site Assesment Wokplan Submitted:
Preliminary Site Assesment Began:
Pollution Characterization Began:
Pollution Remediation Plan Submitted:
Not reported
Not reported
Not reported
Not reported
Not reported

Direction Distance

Elevation Site Database(s) EPA ID Number

STEVENS CREEK TOYOTA (Continued)

1000422697

EDR ID Number

Date Post Remedial Action Monitoring Began: Not reported

LUST SANTA CLARA:

Name: CENTURY CHRYSLER PLYMOUTH Address: 4202 STEVENS CREEK BLVD

 City,State,Zip:
 SAN JOSE, CA

 Region:
 SANTA CLARA

 SCVWD ID:
 07S1W16K01F

 Date Closed:
 05/03/1995

 EDR Link ID:
 07S1W16K01F

LUST:

Name: CENTURY CRYSLER PLYMOUTH Address: 4202 STEVENS CREEK BLVD

City, State, Zip: SAN JOSE, CA 95129

Lead Agency: SAN FRANCISCO BAY RWQCB (REGION 2)

Case Type: LUST Cleanup Site

Geo Track: http://geotracker.waterboards.ca.gov/profile_report.asp?global_id=T0608501877

Global Id: T0608501877
Latitude: 37.323031
Longitude: -121.974634

Status: Completed - Case Closed

 Status Date:
 05/04/1995

 Case Worker:
 MEJ

 RB Case Number:
 43-2039

Local Agency: SANTA CLARA COUNTY LOP

File Location: Not reported Local Case Number: Not reported

Potential Media Affect: Soil

Potential Contaminants of Concern: Waste Oil / Motor / Hydraulic / Lubricating

Site History: Not reported

LUST:

Global Id: T0608501877

Contact Type: Regional Board Caseworker

Contact Name: MARK JOHNSON

Organization Name: SAN FRANCISCO BAY RWQCB (REGION 2)

Address: 1515 CLAY STREET, SUITE 1400

City: OAKLAND

Email: mjohnson@waterboards.ca.gov

Phone Number: Not reported

Global Id: T0608501877

Contact Type: Local Agency Caseworker

Contact Name: UST CASE WORKER

Organization Name: SANTA CLARA COUNTY LOP

Address: 1555 Berger Drive, Suite 300
City: SAN JOSE
Empile Not reported

Email: Not reported Phone Number: 4089183400

LUST:

 Global Id:
 T0608501877

 Action Type:
 Other

 Date:
 12/14/1994

 Action:
 Leak Discovery

Direction Distance

Elevation Site Database(s) EPA ID Number

STEVENS CREEK TOYOTA (Continued)

1000422697

EDR ID Number

 Global Id:
 T0608501877

 Action Type:
 Other

 Date:
 12/14/1994

 Action:
 Leak Stopped

 Global Id:
 T0608501877

 Action Type:
 ENFORCEMENT

 Date:
 05/03/1995

Action: Closure/No Further Action Letter

 Global Id:
 T0608501877

 Action Type:
 RESPONSE

 Date:
 01/27/1995

Action: Other Report / Document

 Global Id:
 T0608501877

 Action Type:
 Other

 Date:
 02/15/1995

 Action:
 Leak Reported

LUST:

Global Id: T0608501877

Status: Open - Case Begin Date

Status Date: 12/14/1994

Global Id: T0608501877

Status: Open - Site Assessment

Status Date: 03/28/1995

Global Id: T0608501877

Status: Completed - Case Closed

Status Date: 05/04/1995

AST:

Name: STEVENS CREEK TOYOTA SCION

Address: 4202 STEVENS CREEK BL

City/Zip: SAN JOSE,95129
Certified Unified Program Agencies: Not reported
Owner: HALREC INC
Total Gallons: Not reported
CERSID: 10352779
Facility ID: Not reported

Business Name: STEVENS CREEK TOYOTA SCION

Phone: 4089841234 Fax: Not reported

Mailing Address: 4202 STEVENS CREEK BL

Mailing Address City: SAN JOSE
Mailing Address State: CA
Mailing Address Zip Code: 95129

Operator Name: STEVEN CORNELIUS
Operator Phone: 408-984-1234
Owner Phone: 408-984-1234

Owner Mail Address: 4202 STEVENS CREEK BL

Owner State: CA
Owner Zip Code: 95129

Direction Distance

Elevation Site Database(s) EPA ID Number

STEVENS CREEK TOYOTA (Continued)

1000422697

EDR ID Number

Owner Country: United States Property Owner Name: Not reported Property Owner Phone: Not reported Property Owner Mailing Address: Not reported Property Owner City: Not reported Property Owner Stat: Not reported Property Owner Zip Code: Not reported Property Owner Country: Not reported EPAID: CAD981389422

CERS HAZ WASTE:

Name: STEVENS CREEK TOYOTA SCION

Address: 4202 STEVENS CREEK BL City,State,Zip: SAN JOSE, CA 95129

Site ID: 71524 CERS ID: 10352779

CERS Description: Hazardous Waste Generator

HIST UST:

Name: CENTURY CHRYSLER PLYMOUTH INC

Address: 4202 STEVENS CREEK BLVD

City, State, Zip: SAN JOSE, CA 95129

File Number: 0002CFAB

URL: http://geotracker.waterboards.ca.gov/ustpdfs/pdf/0002CFAB.pdf

Region: STATE
Facility ID: 00000021936
Facility Type: Other

Other Type: AUTO DEALERSHIP
Contact Name: JACK HALFORD
Telephone: 4082466102

Owner Name: CENTURY CHRYSLER PLYMOUTH, INC

Owner Address: 4202 STEVENS CREEK BLVD.

Owner City, St, Zip: SAN JOSE, CA 95129

Total Tanks: 0002

Tank Num: 001 Container Num: 1

Year Installed:

Tank Capacity:

O0000000

Tank Used for:

Type of Fuel:

Container Construction Thickness:

Leak Detection:

Not reported

WASTE

WASTE OIL

Not reported

None

Tank Num: 002 Container Num: 2

Year Installed:
Tank Capacity:
00000000
Tank Used for:
Not reported
Type of Fuel:
Container Construction Thickness:
Leak Detection:
Not reported
Not reported
Not reported

Click here for Geo Tracker PDF:

Direction Distance

Elevation Site Database(s) EPA ID Number

STEVENS CREEK TOYOTA (Continued)

1000422697

EDR ID Number

CERS TANKS:

Name: STEVENS CREEK TOYOTA SCION

Address: 4202 STEVENS CREEK BL City, State, Zip: SAN JOSE, CA 95129

Site ID: 71524 CERS ID: 10352779

CERS Description: Aboveground Petroleum Storage

FINDS:

Registry ID: 110009535226

Environmental Interest/Information System

California Hazardous Waste Tracking System - Datamart (HWTS-DATAMART) provides California with information on hazardous waste shipments for generators, transporters, and treatment, storage, and disposal facilities.

RCRAInfo is a national information system that supports the Resource Conservation and Recovery Act (RCRA) program through the tracking of events and activities related to facilities that generate, transport, and treat, store, or dispose of hazardous waste. RCRAInfo allows RCRA program staff to track the notification, permit, compliance, and corrective action activities required under RCRA.

STATE MASTER

<u>Click this hyperlink</u> while viewing on your computer to access additional FINDS: detail in the EDR Site Report.

ECHO:

Envid: 1000422697 Registry ID: 110009535226

DFR URL: http://echo.epa.gov/detailed-facility-report?fid=110009535226

CUPA SANTA CLARA:

Name: STEVENS CREEK TOYOTA SCION

Address: 4202 STEVENS CREEK BL City,State,Zip: SAN JOSE, CA 95129 Region: SANTA CLARA

PE#: 2011

Program Description: APSA FACILITY-SPCC TEMPLATE (<10,000 GAL CAP)

 Latitude:
 37.323014

 Longitude:
 -121.975811

 Record ID:
 PR0399393

 Facility ID:
 FA0240537

Name: STEVENS CREEK TOYOTA SCION Address: 4202 STEVENS CREEK BL

City,State,Zip: SAN JOSE, CA 95129 Region: SANTA CLARA

PE#: 2205

Program Description: GENERATES 100 KG YR TO <5 TONS/YR

Latitude: 37.323014

Direction Distance

EDR ID Number Elevation Site Database(s) **EPA ID Number**

STEVENS CREEK TOYOTA (Continued)

1000422697

Longitude: -121.975811 PR0350071 Record ID: Facility ID: FA0240537

Name: STEVENS CREEK TOYOTA SCION

Address: 4202 STEVENS CREEK BL City,State,Zip: SAN JOSE, CA 95129 Region: SANTA CLARA PE#: Not reported

Program Description: HMBP FACILITY, 4-6 CHEMICALS

Latitude: 37.323014 -121.975811 Longitude: Record ID: PR0396679 Facility ID: FA0240537

HAZNET:

HALREC INC DBA STEVENS CREEK TOYOTA Name:

Address: 4202 STEVENS CREEK BLVD City,State,Zip: SAN JOSE, CA 951290000

Year: 2017

GEPAID: CAD981389422 Contact: MIKE WILCOX Telephone: 4082604350 Mailing Name: Not reported Mailing Address: PO BOX 9099

Mailing City, St, Zip: SAN JOSE, CA 951570000

Gen County: Santa Clara TSD EPA ID: CAD059494310 TSD County: Santa Clara 2.225 Tons:

CA Waste Code: 223-Unspecified oil-containing waste

Method: H141-Storage, Bulking, And/Or Transfer Off Site--No Treatment/Reovery

(H010-H129) Or (H131-H135)

Facility County: Santa Clara

HALREC INC DBA STEVENS CREEK TOYOTA Name:

Address: 4202 STEVENS CREEK BLVD City, State, Zip: SAN JOSE, CA 951290000

Year: 2017

CAD981389422 GEPAID: MIKE WILCOX Contact: Telephone: 4082604350 Mailing Name: Not reported Mailing Address: PO BOX 9099

Mailing City, St, Zip: SAN JOSE, CA 951570000

Gen County: Santa Clara TSD EPA ID: CAD059494310 TSD County: Santa Clara Tons: 0.155

CA Waste Code: 213-Hydrocarbon solvents (benzene, hexane, Stoddard, Etc.)

Method: H141-Storage, Bulking, And/Or Transfer Off Site--No Treatment/Reovery

(H010-H129) Or (H131-H135)

Facility County: Santa Clara

HALREC INC DBA STEVENS CREEK TOYOTA Name:

Address: 4202 STEVENS CREEK BLVD City,State,Zip: SAN JOSE, CA 951290000

Direction Distance

Elevation Site Database(s) EPA ID Number

STEVENS CREEK TOYOTA (Continued)

1000422697

EDR ID Number

Year: 2017

GEPAID: CAD981389422
Contact: MIKE WILCOX
Telephone: 4082604350
Mailing Name: Not reported
Mailing Address: PO BOX 9099

Mailing City, St, Zip: SAN JOSE, CA 951570000

Gen County: Santa Clara
TSD EPA ID: AZR000003681

TSD County: 99
Tons: 0.3
CA Waste Code: 223-

Method: H039-Other Recovery Of Reclamation For Reuse Including Acid

Regeneration, Organics Recovery Ect

Facility County: Santa Clara

Name: HALREC INC DBA STEVENS CREEK TOYOTA

Address: 4202 STEVENS CREEK BLVD City,State,Zip: SAN JOSE, CA 951290000

Year: 2017

GEPAID: CAD981389422
Contact: MIKE WILCOX
Telephone: 4082604350
Mailing Name: Not reported
Mailing Address: PO BOX 9099

Mailing City, St, Zip: SAN JOSE, CA 951570000

Gen County: Santa Clara
TSD EPA ID: CA0000084517
TSD County: Sacramento
Tons: 0.4074

CA Waste Code: 134-Aqueous solution with total organic residues less than 10 percent Method: H141-Storage, Bulking, And/Or Transfer Off Site--No Treatment/Reovery

(H010-H129) Or (H131-H135)

Facility County: Santa Clara

Name: HALREC INC DBA STEVENS CREEK TOYOTA

Address: 4202 STEVENS CREEK BLVD City,State,Zip: SAN JOSE, CA 951290000

Year: 2017

GEPAID: CAD981389422
Contact: MIKE WILCOX
Telephone: 4082604350
Mailing Name: Not reported
Mailing Address: PO BOX 9099

Mailing City, St, Zip: SAN JOSE, CA 951570000

Gen County: Santa Clara
TSD EPA ID: CAD980887418
TSD County: Alameda
Tons: 0.10425

CA Waste Code: 133-Aqueous solution with total organic residues 10 percent or more
Method: H141-Storage, Bulking, And/Or Transfer Off Site--No Treatment/Reovery

(H010-H129) Or (H131-H135)

Facility County: Santa Clara

Click this hyperlink while viewing on your computer to access 115 additional CA_HAZNET: record(s) in the EDR Site Report.

Direction Distance

Elevation Site Database(s) EPA ID Number

STEVENS CREEK TOYOTA (Continued)

1000422697

EDR ID Number

HIST CORTESE:

edr_fname: CENTURY CRYSLER PLYMOUTH

edr_fadd1: 4202 STEVENS CREEK City,State,Zip: SAN JOSE, CA 95129

Region: CORTESE
Facility County Code: 43
Reg By: LTNKA
Reg Id: 43-2039

SAN JOSE HAZMAT:

Name: STEVENS CREEK TOYOTA SCION

Address: 4202 STEVENS CREEK BL City,State,Zip: SAN JOSE, CA 95129

Region: SAN JOSE File Num: 402152 Class: Auto Repair

CERS:

Name: STEVENS CREEK TOYOTA SCION

Address: 4202 STEVENS CREEK BL City,State,Zip: SAN JOSE, CA 95129

Site ID: 71524 CERS ID: 10352779

CERS Description: Chemical Storage Facilities

Violations:

Site ID: 71524

Site Name: STEVENS CREEK TOYOTA SCION

Violation Date: 09-22-2017

Citation: HSC 6.5 25250.7 - California Health and Safety Code, Chapter 6.5,

Section(s) 25250.7

Violation Description: Failure to prevent intentional contamination of used oil with other

hazardous waste other than minimal amounts of vehicle fuel.

Violation Notes: Used brake fluid is commingled with used oil and managed as ?used

oil.? Used oil cannot be contaminated with anything other than incidental amounts of vehicle fuel (e.g. engine blow-by). Either begin collecting and managing the used brake fluid as a separate hazardous waste stream or begin managing the used oil/used brake fluid

as fully-regulated hazardous waste.

Violation Division: Santa Clara County Environmental Health

Violation Program: HW
Violation Source: CERS

Site ID: 71524

Site Name: STEVENS CREEK TOYOTA SCION

Violation Date: 09-22-2017

Citation: 22 CCR 15 66265.192(h) - California Code of Regulations, Title 22,

Chapter 15, Section(s) 66265.192(h)

Violation Description: Failure of generator to obtain assessment or reassessment every five

(5) years or the remaining service life of the tank system, as stated in the engineer's assessment, whichever is less. This assessment applies to onground or aboveground tank systems containing only non-RCRA hazardous wastes generated onsite, or for a small quantity generator onground or aboveground tank systems containing RCRA

hazardous wastes generated onsite.

Violation Notes: The used oil tanks' five year tank system assessment expired on

Direction Distance Elevation

vation Site Database(s) EPA ID Number

STEVENS CREEK TOYOTA (Continued)

1000422697

EDR ID Number

10/19/2014. Hazardous waste tank system assessments must be conducted

every five years.

Violation Division: Santa Clara County Environmental Health

Violation Program: HW
Violation Source: CERS

Site ID: 71524

Site Name: STEVENS CREEK TOYOTA SCION

Violation Date: 09-22-2017

Citation: 40 CFR 1 265.33 - U.S. Code of Federal Regulations, Title 40, Chapter

1, Section(s) 265.33

Violation Description: Failure to test and maintain as necessary all facility communications

or alarm systems, fire protection equipment, spill control equipment, and decontamination equipment to assure its proper operation in time

of emergency.

Violation Notes: Service Bay: One emergency eye wash station is out of service and the

water supply has been cut off.

Violation Division: Santa Clara County Environmental Health

Violation Program: HW
Violation Source: CERS

Site ID: 71524

Site Name: STEVENS CREEK TOYOTA SCION

Violation Date: 09-22-2017

Citation: 40 CFR 1 265.31 - U.S. Code of Federal Regulations, Title 40, Chapter

1, Section(s) 265.31

Violation Description: Failure to maintain and operate the facility to minimize the

possibility of a fire, explosion, or any unplanned sudden or

non-sudden release of hazardous waste or hazardous waste constituents to air, soil, or surface water which could threaten human health or

the environment.

Violation Notes: Main Hazardous Waste Accumulation Area: Observed used oil spills and

used oil residue on the ground surrounding the used oil filter drums and underneath the used oil transfer pump. Used oil spray and staining was observed on the wall behind the used oil transfer pump and appears

to be caused by a leaking transfer hose and/or pipe elbow union running from the nozzle to the transfer pump.

Violation Division: Santa Clara County Environmental Health

Violation Program: HW
Violation Source: CERS

Site ID: 71524

Site Name: STEVENS CREEK TOYOTA SCION

Violation Date: 09-22-2017

Citation: 40 CFR 1 265.174 - U.S. Code of Federal Regulations, Title 40, Chapter

1, Section(s) 265.174

Violation Description: Failure to inspect hazardous waste storage areas at least weekly and

look for leaking and deteriorating containers.

Violation Notes: Weekly container area inspections are not being conducted as evidenced

by all hazardous waste drums being stored without lids, all used oil filter and waste gasoline labels being incompletely labeled, used oil accumulating in the secondary containment trays, used oil spills on the ground around the drums, and the completely obstructed aisle space

to half of the hazardous waste drums. While not required, it is strongly recommended that a weekly hazardous waste container area inspection log be used to remind the facility to conduct inspections.

Violation Division: Santa Clara County Environmental Health

Map ID MAP FINDINGS
Direction

Distance Flevation Site

Elevation Site Database(s) EPA ID Number

STEVENS CREEK TOYOTA (Continued)

1000422697

EDR ID Number

Violation Program: HW
Violation Source: CERS

Site ID: 71524

Site Name: STEVENS CREEK TOYOTA SCION

Violation Date: 09-19-2016

Citation: HSC 6.67 25270.4.5(a) - California Health and Safety Code, Chapter

6.67, Section(s) 25270.4.5(a)

Violation Description: Failure to regularly test liquid level sensing devices to ensure

proper operation.

Violation Notes: Records noting the routine annual inspection and testing of overfill

alaarm operation are not being maintained. This requirement will be addressed if annual inspection schedule and report is conducted and

recorded (Attachment B2 of plan).

Violation Division: Santa Clara County Environmental Health

Violation Program: APSA Violation Source: CERS

Site ID: 71524

Site Name: STEVENS CREEK TOYOTA SCION

Violation Date: 09-22-2017

Citation: 22 CCR 12 66262.11 - California Code of Regulations, Title 22, Chapter

12. Section(s) 66262.11

Violation Description: Failure to determine if wastes generated are hazardous waste by using

generator knowledge or applying testing method.

Violation Notes: 1) Brake lathes and metal shaving accumulation pans were observed

throughout the facility. Approximately 1/4 of the metal shavings were observed to be very fine and powdery. A hazardous waste determination must be conducted on the small metal fines. If determined to have a diameter of less than 100 microns, they must be collected and managed as hazardous waste, rather than be managed as scrap metal. 2) Used brake pads are currently disposed of as trash. Used brake pads may meet hazardous waste criteria (e.g. toxic for metal fine content). A hazardous waste determination must be conducted on the used brake pads. Provide documentation of the hazardous waste determinations to

HMCD for review.

Violation Division: Santa Clara County Environmental Health

Violation Program: HW
Violation Source: CERS

Site ID: 71524

Site Name: STEVENS CREEK TOYOTA SCION

Violation Date: 09-19-2016

Citation: HSC 6.67 25270.4.5(a) - California Health and Safety Code, Chapter

6.67, Section(s) 25270.4.5(a)

Violation Description: "Failure to prepare an SPCC Plan which fulfills all basic requirements

that include: 1. The SPCC Plan must be prepared in accordance with good engineering practices. 2. Have full approval of management at a level of authority to commit the necessary resources to fully implement the SPCC Plan. 3. Prepare the SPCC Plan in writing. 4.

Follow the sequence of the SPCC rule or include a cross-reference. 5. If the SPCC Plan calls for additional procedures, methods, or equipment not yet fully operational, discuss the items in separate

paragraphs."

Violation Notes: No signed copy of the plan was available. IGNORE CORRECTIVE ACTION

BELOW: PLEASE PRINT YOUR ELECTRONIC COPY OF THE PLAN, AND SIGN IT.

STORE PLAN COPY IN YOUR YELLOW KPA BOX.

Map ID MAP FINDINGS Direction

Distance Elevation

EPA ID Number Site Database(s)

STEVENS CREEK TOYOTA (Continued)

Violation Notes:

1000422697

EDR ID Number

Violation Division: Santa Clara County Environmental Health

Violation Program: **APSA CERS** Violation Source:

Site ID: 71524

STEVENS CREEK TOYOTA SCION Site Name:

Violation Date: 09-19-2016

Citation: HSC 6.67 25270.4.5(a) - California Health and Safety Code, Chapter

6.67, Section(s) 25270.4.5(a)

Violation Description: Failure to ensure that tanks are inspected and tested by an

> appropriately qualified person in accordance with industry standards. See A670, above. Plan calls for 5 year testing with first test to be

done within year of putting plan in place.

Violation Division: Santa Clara County Environmental Health

Violation Program: **APSA** Violation Source: **CERS**

Site ID: 71524

Site Name: STEVENS CREEK TOYOTA SCION

Violation Date: 09-19-2016

HSC 6.67 25270.4.5(a) - California Health and Safety Code, Chapter Citation:

6.67, Section(s) 25270.4.5(a)

Failure to provide the following training to all oil-handling Violation Description:

> personnel: 1. Operation and maintenance of equipment to prevent discharges. 2. Discharge procedure protocols. 3. Applicable pollution control laws, rules, and regulations. 4. General facility operations.

5. Contents of the SPCC Plan.

Violation Notes: Training for SPCC is indicated as being part of annual HMBP/HazMat

training. Info covered by that training does not specifically address

SPCC information.

Violation Division: Santa Clara County Environmental Health

Violation Program: APSA Violation Source: **CERS**

Site ID: 71524

STEVENS CREEK TOYOTA SCION Site Name:

Violation Date: 09-19-2016

Citation: HSC 6.67 25270.4.5(a) - California Health and Safety Code, Chapter

6.67, Section(s) 25270.4.5(a)

Violation Description: Failure to comply with one or more of the following requirements: 1.

Have record of inspections and integrity tests signed by the appropriate supervisor or inspector. 2. Keep written procedures and records of inspections and integrity tests for at least three years.

3. Keep comparison records.

Violation Notes: Records of routine monthly, routine annual and third part integrity

inspections are not maintained as stated in the plan.

Violation Division: Santa Clara County Environmental Health

Violation Program: **APSA** Violation Source: **CERS**

Site ID: 71524

Site Name: STEVENS CREEK TOYOTA SCION

Violation Date: 09-22-2017

22 CCR 15 66265.195(c) - California Code of Regulations, Title 22, Citation:

Chapter 15, Section(s) 66265.195(c)

Failure to conduct and document inspections of hazardous waste tank Violation Description:

systems each operating day and retain records of those inspections at

Map ID MAP FINDINGS
Direction

Distance Elevation Site EDR ID Number

Database(s) EPA ID Number

STEVENS CREEK TOYOTA (Continued)

1000422697

the facility.

Violation Notes: The used oil tanks are not being inspected daily and a record of

inspections is not being maintained. NOTE: For the transfer piping and hoses to not require secondary containment, they must be inspected for

leaks daily.

Violation Division: Santa Clara County Environmental Health

Violation Program: HW
Violation Source: CERS

Site ID: 71524

Site Name: STEVENS CREEK TOYOTA SCION

Violation Date: 09-22-2017

Citation: 40 CFR 1 265.173 - U.S. Code of Federal Regulations, Title 40, Chapter

1, Section(s) 265.173

Violation Description: Failure to meet the following container management requirements: (a) A

container holding hazardous waste must always be closed during storage, except when it is necessary to add or remove waste. (b) A container holding hazardous waste must not be opened, handled, or stored in a manner which may rupture the container or cause it to

leak.

Violation Notes: Observed the following containers without lids when hazardous waste

was not being added or removed: Small Hazardous Waste Accumulation Area: one 55 gallon drum of paper used oil filters; one 55 gallon drum of metal-encased used oil filters and used oil Main Hazardous Waste Accumulation Area: one pan of used coolant outside the fenced area; five 55 gallon drums of paper used oil filters; three 55 gallon drums

of metal-encased used oil filters and used oil

Violation Division: Santa Clara County Environmental Health

Violation Program: HW
Violation Source: CERS

Site ID: 71524

Site Name: STEVENS CREEK TOYOTA SCION

Violation Date: 09-22-2017

Citation: 22 CCR 12 66262.34(f) - California Code of Regulations, Title 22,

Chapter 12, Section(s) 66262.34(f)

Violation Description: Failure to properly label hazardous waste accumulation containers and

portable tanks with the following requirements: "Hazardous Waste",

waste containers: four pans used to accumulate paper used oil filters

name and address of the generator, physical and chemical characteristics of the Hazardous Waste, and starting accumulation

date.

Violation Notes: Service & Detail Bays: Observed the following un-labeled hazardous

throughout the day; two 15 gallon red used oil rollers; one 15 gallon black used oil roller; one pan used to accumulate metal and paper used oil filters throughout the day; one 15 gallon blue used oil roller; three 15 gallon red used oil rollers; one green pan of used coolant; one pan of metal and paper used oil filters Observed the following incompletely and/or incorrectly labeled hazardous waste containers: 5 gallon draining bucket missing contents, hazardous properties, and initial accumulation date (?empty daily?); three 15 gallon blue used oil rollers labeled only as hazardous waste and used oil; one blue

used oil roller missing generator name, address; one blue used; 15 gallon red used oil roller missing physical state and incorrectly labeled as ?waste oil? (used oil must be labeled as ?used oil?); one

15 gallon blue used oil [Truncated]

Violation Division: Santa Clara County Environmental Health

Map ID MAP FINDINGS Direction

Distance

Elevation Site **EPA ID Number** Database(s)

STEVENS CREEK TOYOTA (Continued)

1000422697

EDR ID Number

Violation Program: HW **CERS** Violation Source:

Site ID: 71524

Site Name: STEVENS CREEK TOYOTA SCION

Violation Date: 09-19-2016

Citation: HSC 6.67 25270.4.5(a) - California Health and Safety Code, Chapter

6.67, Section(s) 25270.4.5(a)

Failure to address in the SPCC Plan the type of oil and storage Violation Description:

> capacity for each fixed container, and either the type of oil and storage capacity for each mobile or portable container, or an estimate of the potential number of mobile or portable containers, the types of

oil, and anticipated storage capacities.

Violation Notes: Facility has added 2x55 gallon containers for storage of ATF, but has

not amended the plan to include these containers.

Santa Clara County Environmental Health Violation Division:

Violation Program: APSA **CERS** Violation Source:

Site ID: 71524

Site Name: STEVENS CREEK TOYOTA SCION

Violation Date: 09-22-2017

40 CFR 1 265.35 - U.S. Code of Federal Regulations, Title 40, Chapter Citation:

1, Section(s) 265.35

Violation Description: Failure to maintain aisle space to allow the unobstructed movement of

personnel, fire protection equipment, spill control equipment, and decontamination equipment to any area of facility operation in an

emergency, unless aisle space is not needed for any of these purposes. Violation Notes: Main Hazardous Waste Accumulation Area: - Access to half of the 55

> gallon used oil filter drums is completely blocked by out of service used oil rollers and other equipment - Access to the air compressor area, parts storage, and the farthest end of the used oil tank is

blocked by hazardous waste drums and equipment.

Violation Division: Santa Clara County Environmental Health

HW Violation Program: Violation Source: **CERS**

Evaluation:

Eval General Type: Compliance Evaluation Inspection

Eval Date: 09-19-2016 Violations Found: Yes

Eval Type: Routine done by local agency

Eval Notes: Auto dealership with affiliated repair and service facilities. Plan

has 8/2014 date with 12/2014 PE certification Inventory submitted via CERS 2/2016 with annual submittal noted in 2015, 2014 Plan onsite electrically, not in hard copy All tanks are double walled, drums stored on containment pallets. Hose reals and aboveground piping all

within the buildings.

Santa Clara County Environmental Health **Eval Division:**

Eval Program: **APSA Eval Source: CERS**

Eval General Type: Compliance Evaluation Inspection

10-16-2017 Eval Date:

Violations Found: No

Eval Type: Routine done by local agency

Eval Notes: Not reported

Direction Distance

Elevation Site Database(s) EPA ID Number

STEVENS CREEK TOYOTA (Continued)

1000422697

EDR ID Number

Eval Division: Santa Clara County Environmental Health

Eval Program: HMRRP Eval Source: CERS

Eval General Type: Compliance Evaluation Inspection

Eval Date: 10-16-2017 Violations Found: Yes

Eval Type: Routine done by local agency

Eval Notes: Not reported

Eval Division: Santa Clara County Environmental Health

Eval Program: HW
Eval Source: CERS

Affiliation:

Affiliation Type Desc: CUPA District

Entity Name: Santa Clara County Environmental Health

Entity Title: Not reported

Affiliation Address: 1555 Berger Drive, Suite 300

Affiliation City: San Jose Affiliation State: CA

Affiliation Country: Not reported
Affiliation Zip: 95112-2716
Affiliation Phone: (408) 918-3400

Affiliation Type Desc: Parent Corporation

Entity Name: STEVENS CREEK TOYOTA SCION

Entity Title: Not reported
Affiliation Address: Not reported
Affiliation City: Not reported
Affiliation State: Not reported
Affiliation Country: Not reported
Affiliation Zip: Not reported
Affiliation Phone: Not reported

Affiliation Type Desc: Facility Mailing Address
Entity Name: Mailing Address
Entity Title: Not reported

Affiliation Address: 4202 STEVENS CREEK BL

Affiliation City: SAN JOSE
Affiliation State: CA
Affiliation Country: Not reported

Affiliation Country: Not reported
Affiliation Zip: 95129
Affiliation Phone: Not reported

Affiliation Type Desc: Operator Entity Name: Steven Cornelius **Entity Title:** Not reported Affiliation Address: Not reported Not reported Affiliation City: Not reported Affiliation State: Not reported Affiliation Country: Affiliation Zip: Not reported Affiliation Phone: (408) 984-1234

Affiliation Type Desc: Document Preparer

Entity Name: KPA, LLC Entity Title: Not reported

Direction Distance

EDR ID Number Elevation Site Database(s) **EPA ID Number**

STEVENS CREEK TOYOTA (Continued)

1000422697

Affiliation Address: Not reported Not reported Affiliation City: Affiliation State: Not reported Affiliation Country: Not reported Affiliation Zip: Not reported Affiliation Phone: Not reported

Affiliation Type Desc: **Environmental Contact** Entity Name: **BARRY DILLON Entity Title:** Not reported

Affiliation Address: 4202 STEVENS CREEK BL

Affiliation City: SAN JOSE

Affiliation State: CA

Affiliation Country: Not reported Affiliation Zip: 95129 Affiliation Phone: Not reported

Identification Signer Affiliation Type Desc:

Entity Name: Neil Vitro Entity Title: service director Affiliation Address: Not reported Affiliation City: Not reported Not reported Affiliation State: Affiliation Country: Not reported Not reported Affiliation Zip: Affiliation Phone: Not reported

Affiliation Type Desc: Legal Owner HALREC INC **Entity Name:** Entity Title: Not reported

Affiliation Address: 4202 STEVENS CREEK BL

Affiliation City: SAN JOSE

Affiliation State: CA

United States Affiliation Country: 95129 Affiliation Zip:

Affiliation Phone: (408) 984-1234

CENTURY CRYSLER PLYMOUTH Name: 4202 STEVENS CREEK BLVD Address: SAN JOSE, CA 95129

City,State,Zip: Site ID: 228337

CERS ID: T0608501877

CERS Description: Leaking Underground Storage Tank Cleanup Site

Affiliation:

Affiliation Type Desc: Local Agency Caseworker

UST CASE WORKER - SANTA CLARA COUNTY LOP Entity Name:

Entity Title: Not reported

Affiliation Address: 1555 Berger Drive, Suite 300

Affiliation City: SAN JOSE

Affiliation State: CA

Affiliation Country: Not reported Affiliation Zip: Not reported Affiliation Phone: 4089183400

Affiliation Type Desc: Regional Board Caseworker

MARK JOHNSON - SAN FRANCISCO BAY RWQCB (REGION 2) **Entity Name:**

Direction Distance

Elevation Site Database(s) **EPA ID Number**

STEVENS CREEK TOYOTA (Continued)

1000422697

EDR ID Number

Entity Title: Not reported

1515 CLAY STREET, SUITE 1400 Affiliation Address:

Affiliation City: OAKLAND Affiliation State: CA

Affiliation Country: Not reported Not reported Affiliation Zip: Not reported Affiliation Phone:

SMYTHE EUROPEAN COLLISION CENTER RCRA-SQG

V133 1000407318 WNW **4201 STEVENS CREEK BLVD** LUST CAD981171408 1/4-1/2 SANTA CLARA, CA 95051 **HIST LUST**

0.309 mi. **HIST UST** 1633 ft. Site 4 of 5 in cluster V **FINDS**

ECHO Relative: **EMI** Higher **CERS**

Actual:

RCRA-SQG: 141 ft.

Date form received by agency: 2010-02-22 00:00:00.0

SMYTHE EUROPEAN COLLISION CENTER Facility name:

Facility address: 4201 STEVENS CREEK BLVD

SANTA CLARA, CA 95051

EPA ID: CAD981171408 Contact: SHAWN POIRIER

4201 STEVENS CREEK BLVD Contact address:

SANTA CLARA, CA 95051

Contact country: US

408-261-8244 Contact telephone:

Contact email: POIRIER@AUTONATION.COM

EPA Region:

Classification: Small Small Quantity Generator

Handler: generates more than 100 and less than 1000 kg of hazardous Description:

waste during any calendar month and accumulates less than 6000 kg of hazardous waste at any time; or generates 100 kg or less of hazardous waste during any calendar month, and accumulates more than 1000 kg of

hazardous waste at any time

Owner/Operator Summary:

SMYTHE EUROPEAN INC Owner/operator name:

Owner/operator address: Not reported Not reported

Not reported Owner/operator country: Owner/operator telephone: Not reported Owner/operator email: Not reported Owner/operator fax: Not reported Owner/operator extension: Not reported Legal status: Private

Owner/Operator Type: Operator

Owner/Op start date: 2009-03-25 00:00:00.0

Owner/Op end date: Not reported

SMYTHE LIMITED PARTNERSHIP Owner/operator name:

Owner/operator address: 1425 SANTA CRUZ AVE LOS GATOS, CA 95030

Owner/operator country: US

Owner/operator telephone: Not reported

Direction Distance

Elevation Site Database(s) EPA ID Number

SMYTHE EUROPEAN COLLISION CENTER (Continued)

1000407318

EDR ID Number

Owner/operator email: Not reported
Owner/operator fax: Not reported
Owner/operator extension: Not reported
Legal status: Private
Owner/Operator Type: Owner

Owner/Op start date: 2009-03-25 00:00:00.0

Owner/Op end date: Not reported

Handler Activities Summary:

U.S. importer of hazardous waste: No Mixed waste (haz. and radioactive): No Recycler of hazardous waste: Nο Transporter of hazardous waste: No Treater, storer or disposer of HW: No Underground injection activity: No On-site burner exemption: No Furnace exemption: No Used oil fuel burner: No Used oil processor: No User oil refiner: No Used oil fuel marketer to burner: Nο Used oil Specification marketer: No Used oil transfer facility: No Used oil transporter: No

Historical Generators:

Date form received by agency: 1998-07-30 00:00:00.0

Site name: STEVENS CREEK BUICK PONTIAC G M C

Classification: Small Quantity Generator

Date form received by agency: 1996-09-01 00:00:00.0

Site name: STEVENS CREEK BUICK PONTIAC G M C

Classification: Large Quantity Generator

Date form received by agency: 1991-06-14 00:00:00.0
Site name: SMYTHE BUICK, INC
Classification: Large Quantity Generator

Hazardous Waste Summary:

. Waste code: D001

. Waste name: IGNITABLE WASTE

. Waste code: F001

Waste name: THE FOLLOWING SPENT HALOGENATED SOLVENTS USED IN DEGREASING:

TETRACHLOROETHYLENE, TRICHLORETHYLENE, METHYLENE CHLORIDE, 1,1,1-TRICHLOROETHANE, CARBON TETRACHLORIDE AND CHLORINATED

FLUOROCARBONS; ALL SPENT SOLVENT MIXTURES/BLENDS USED IN DEGREASING CONTAINING, BEFORE USE, A TOTAL OF TEN PERCENT OR MORE (BY VOLUME) OF ONE OR MORE OF THE ABOVE HALOGENATED SOLVENTS OR THOSE SOLVENTS LISTED

IN F002, F004, AND F005; AND STILL BOTTOMS FROM THE RECOVERY OF THESE

SPENT SOLVENTS AND SPENT SOLVENT MIXTURES.

Waste code: F002

Waste name: THE FOLLOWING SPENT HALOGENATED SOLVENTS: TETRACHLOROETHYLENE,

METHYLENE CHLORIDE, TRICHLOROETHYLENE, 1,1,1-TRICHLOROETHANE,

Direction Distance Elevation

on Site Database(s) EPA ID Number

SMYTHE EUROPEAN COLLISION CENTER (Continued)

1000407318

EDR ID Number

CHLOROBENZENE, 1,1,2-TRICHLORO-1,2,2-TRIFLUOROETHANE, ORTHO-DICHLOROBENZENE, TRICHLOROFLUOROMETHANE, AND 1,1,2, TRICHLOROETHANE; ALL SPENT SOLVENT MIXTURES/BLENDS CONTAINING, BEFORE USE, A TOTAL OF TEN PERCENT OR MORE (BY VOLUME) OF ONE OR MORE OF THE ABOVE HALOGENATED SOLVENTS OR THOSE SOLVENTS LISTED IN F001, F004, AND F005; AND STILL BOTTOMS FROM THE RECOVERY OF THESE SPENT SOLVENTS AND SPENT SOLVENT MIXTURES.

Waste code: F003

Waste name: THE FOLLOWING SPENT NONHALOGENATED SOLVENTS: XYLENE, ACETONE, ETHYL

ACETATE, ETHYL BENZENE, ETHYL ETHER, METHYL ISOBUTYL KETONE, N-BUTYL ALCOHOL, CYCLOHEXANONE, AND METHANOL; ALL SPENT SOLVENT MIXTURES/BLENDS CONTAINING, BEFORE USE, ONLY THE ABOVE SPENT NONHALOGENATED SOLVENTS; AND ALL SPENT SOLVENT MIXTURES/BLENDS CONTAINING, BEFORE USE, ONE OR MORE OF THE ABOVE NONHALOGENATED SOLVENTS, AND A TOTAL OF TEN PERCENT OR MORE (BY VOLUME) OF ONE OR MORE OF THOSE SOLVENTS LISTED IN F001, F002, F004, AND F005; AND STILL BOTTOMS FROM THE RECOVERY OF THESE SPENT SOLVENTS AND SPENT SOLVENT

MIXTURES.

. Waste code: F005

. Waste name: THE FOLLOWING SPENT NONHALOGENATED SOLVENTS: TOLUENE, METHYL ETHYL

KETONE, CARBON DISULFIDE, ISOBUTANOL, PYRIDINE, BENZENE,

2-ETHOXYETHANOL, AND 2-NITROPROPANE; ALL SPENT SOLVENT MIXTURES/BLENDS CONTAINING, BEFORE USE, A TOTAL OF TEN PERCENT OR MORE (BY VOLUME) OF ONE OR MORE OF THE ABOVE NONHALOGENATED SOLVENTS OR THOSE SOLVENTS LISTED IN F001. F002. OR F004: AND STILL BOTTOMS FROM THE RECOVERY OF

THESE SPENT SOLVENTS AND SPENT SOLVENT MIXTURES.

Violation Status: No violations found

LUST REG 2:

Region: 2

Facility Id: Not reported Facility Status: Case Closed Case Number: 07S1W16G01f How Discovered: Not reported Leak Cause: Not reported Leak Source: Not reported Date Leak Confirmed: Not reported Oversight Program: LUST

Prelim. Site Assesment Wokplan Submitted: Not reported Preliminary Site Assesment Began: 8/1/1990 Pollution Characterization Began: 8/1/1990 Pollution Remediation Plan Submitted: Not reported Date Remediation Action Underway: Not reported Date Post Remedial Action Monitoring Began: Not reported

HIST LUST SANTA CLARA:

Name: Smythe Buick

Address: 4201 Stevens Creek Blvd

City: Santa Clara Region: SANTA CLARA

Region Code:

SCVWD ID: 07S1W16G01 Oversite Agency: SCVWD

Date Listed: 1990-11-21 00:00:00

Direction Distance

EDR ID Number Elevation Site Database(s) **EPA ID Number**

SMYTHE EUROPEAN COLLISION CENTER (Continued)

1000407318

Closed Date: 1992-06-24 00:00:00

HIST UST:

Name: SMYTHE BUICK

4201 STEVENS CREEK BLVD Address: SANTA CLARA, CA 95051 City, State, Zip:

File Number: 0002090F

URL: http://geotracker.waterboards.ca.gov/ustpdfs/pdf/0002090F.pdf

Region: STATE 00000044638 Facility ID: Facility Type: Other Other Type: **AUTO DEALER** Contact Name: **BILL SMYTHE** Telephone: 4089858730 Owner Name: SMYTHE BUICK

4201 STEVENS CREEK BLVD. Owner Address: Owner City, St, Zip: SANTA CLARA, CA 95051

Total Tanks: 0002

Tank Num: 001 001-GAS Container Num: Year Installed: Not reported Tank Capacity: 00010000 Tank Used for: **PRODUCT** UNLEADED Type of Fuel: Container Construction Thickness: Not reported Leak Detection: Visual, None

Tank Num: 002 Container Num: 002-OIL Year Installed: Not reported Tank Capacity: 00000500 Tank Used for: WASTE Type of Fuel: WASTE OIL Container Construction Thickness: Not reported Leak Detection: Visual, None

Click here for Geo Tracker PDF:

FINDS:

Registry ID: 110055669165

Environmental Interest/Information System

RCRAInfo is a national information system that supports the Resource Conservation and Recovery Act (RCRA) program through the tracking of events and activities related to facilities that generate, transport, and treat, store, or dispose of hazardous waste. RCRAInfo allows RCRA program staff to track the notification, permit, compliance, and corrective action activities required under RCRA.

STATE MASTER

Registry ID: 110057036407

Environmental Interest/Information System

Direction Distance

EDR ID Number Elevation Site Database(s) **EPA ID Number**

SMYTHE EUROPEAN COLLISION CENTER (Continued)

1000407318

STATE MASTER

Click this hyperlink while viewing on your computer to access additional FINDS: detail in the EDR Site Report.

ECHO:

1000407318 Envid: Registry ID: 110055669165

DFR URL: http://echo.epa.gov/detailed-facility-report?fid=110055669165

EMI:

Name: SMYTHE BUICK INC

4201 STEVENS CREEK BLVD Address: City, State, Zip: SANTA CLARA, CA 95051

1990 Year: County Code: 43 Air Basin: SF 3906 Facility ID: Air District Name: BA SIC Code: 5511

BAY AREA AQMD Air District Name: Community Health Air Pollution Info System: Not reported Consolidated Emission Reporting Rule: Not reported

Total Organic Hydrocarbon Gases Tons/Yr: 5 Reactive Organic Gases Tons/Yr: 3 Carbon Monoxide Emissions Tons/Yr: 0 NOX - Oxides of Nitrogen Tons/Yr: 0 SOX - Oxides of Sulphur Tons/Yr: 0 Particulate Matter Tons/Yr: 0 Part. Matter 10 Micrometers and Smllr Tons/Yr:0

Name: SMYTHE BUICK, INC 4201 STEVENS CREEK BLVD Address: SANTA CLARA, CA 95051 City,State,Zip:

Year: 1995 County Code: 43 SF Air Basin: Facility ID: 3906 Air District Name: ВА SIC Code: 5511

Air District Name: BAY AREA AQMD Community Health Air Pollution Info System: Not reported Consolidated Emission Reporting Rule: Not reported

Total Organic Hydrocarbon Gases Tons/Yr: 3 Reactive Organic Gases Tons/Yr: 3 Carbon Monoxide Emissions Tons/Yr: 0 NOX - Oxides of Nitrogen Tons/Yr: 0 SOX - Oxides of Sulphur Tons/Yr: 0 Particulate Matter Tons/Yr: 0 Part. Matter 10 Micrometers and Smllr Tons/Yr:0

Name: SMYTHE BUICK, INC Address: 4201 STEVENS CREEK BLVD

City, State, Zip: SANTA CLARA, CA 95051

Year: 1996

Direction Distance

EDR ID Number Elevation Site Database(s) **EPA ID Number**

SMYTHE EUROPEAN COLLISION CENTER (Continued)

1000407318

County Code: SF Air Basin: Facility ID: 3906 Air District Name: BA SIC Code: 5511

BAY AREA AQMD Air District Name: Not reported Community Health Air Pollution Info System: Consolidated Emission Reporting Rule: Not reported

Total Organic Hydrocarbon Gases Tons/Yr: 3 Reactive Organic Gases Tons/Yr: 3 0 Carbon Monoxide Emissions Tons/Yr: NOX - Oxides of Nitrogen Tons/Yr: 0 SOX - Oxides of Sulphur Tons/Yr: 0 Particulate Matter Tons/Yr: 0 Part. Matter 10 Micrometers and Smllr Tons/Yr:0

SMYTHE BUICK, INC Name:

4201 STEVENS CREEK BLVD Address: City, State, Zip: SANTA CLARA, CA 95051

Year: 1997 County Code: 43 Air Basin: SF Facility ID: 3906 Air District Name: ВА SIC Code: 5511

Air District Name: **BAY AREA AQMD** Community Health Air Pollution Info System: Not reported Consolidated Emission Reporting Rule: Not reported

Total Organic Hydrocarbon Gases Tons/Yr: Reactive Organic Gases Tons/Yr: 6 Carbon Monoxide Emissions Tons/Yr: 0 NOX - Oxides of Nitrogen Tons/Yr: 0 SOX - Oxides of Sulphur Tons/Yr: 0 Particulate Matter Tons/Yr: Part. Matter 10 Micrometers and Smllr Tons/Yr:0

Name: SMYTHE PROPERTIES, LLC Address: 4201 STEVENS CREEK BLVD City, State, Zip: SANTA CLARA, CA 95051

Year: 2007 County Code: 43 Air Basin: SF Facility ID: 19255 Air District Name: BA SIC Code: 7532

BAY AREA AQMD Air District Name: Community Health Air Pollution Info System: Not reported Consolidated Emission Reporting Rule: Not reported Total Organic Hydrocarbon Gases Tons/Yr: 1.564 Reactive Organic Gases Tons/Yr: 1.4061838

Carbon Monoxide Emissions Tons/Yr: 0 NOX - Oxides of Nitrogen Tons/Yr: 0 SOX - Oxides of Sulphur Tons/Yr: 0 Particulate Matter Tons/Yr: n Part. Matter 10 Micrometers and Smllr Tons/Yr:0

Name: SMYTHE PROPERTIES, LLC

Direction Distance

EDR ID Number Elevation Site Database(s) **EPA ID Number**

SMYTHE EUROPEAN COLLISION CENTER (Continued)

1000407318

Address: 4201 STEVENS CREEK BLVD SANTA CLARA, CA 95051 City,State,Zip: 2008 Year:

County Code: 43 Air Basin: SF Facility ID: 19255 Air District Name: BA SIC Code: 7532

BAY AREA AQMD Air District Name: Community Health Air Pollution Info System: Not reported Consolidated Emission Reporting Rule: Not reported Total Organic Hydrocarbon Gases Tons/Yr: 1.564 Reactive Organic Gases Tons/Yr: 1.4061838

Carbon Monoxide Emissions Tons/Yr: NOX - Oxides of Nitrogen Tons/Yr: 0 SOX - Oxides of Sulphur Tons/Yr: 0 Particulate Matter Tons/Yr: 0 Part. Matter 10 Micrometers and Smllr Tons/Yr:0

SMYTHE PROPERTIES, LLC Name: Address: 4201 STEVENS CREEK BLVD City, State, Zip: SANTA CLARA, CA 95051

2009 Year: County Code: 43 SF Air Basin: Facility ID: 19255 Air District Name: RΑ SIC Code: 7532

Air District Name: **BAY AREA AQMD** Community Health Air Pollution Info System: Not reported Not reported Consolidated Emission Reporting Rule:

Total Organic Hydrocarbon Gases Tons/Yr: 1.56400000000000001

Reactive Organic Gases Tons/Yr: 1.4061838

Carbon Monoxide Emissions Tons/Yr: 0 NOX - Oxides of Nitrogen Tons/Yr: 0 SOX - Oxides of Sulphur Tons/Yr: 0 Particulate Matter Tons/Yr: Part. Matter 10 Micrometers and Smllr Tons/Yr:0

SMYTHE PROPERTIES, LLC Name: Address: 4201 STEVENS CREEK BLVD SANTA CLARA, CA 95051 City, State, Zip:

Year: 2010 County Code: 43 SF Air Basin: 19255 Facility ID: Air District Name: BA SIC Code: 7532

Air District Name: BAY AREA AQMD Community Health Air Pollution Info System: Not reported Consolidated Emission Reporting Rule: Not reported

Total Organic Hydrocarbon Gases Tons/Yr: 1.2529999999999999

Reactive Organic Gases Tons/Yr: 1.0525068

Carbon Monoxide Emissions Tons/Yr: 0 NOX - Oxides of Nitrogen Tons/Yr: 0 SOX - Oxides of Sulphur Tons/Yr: 0 Particulate Matter Tons/Yr: 0

Direction Distance

Elevation Site Database(s) EPA ID Number

SMYTHE EUROPEAN COLLISION CENTER (Continued)

Part. Matter 10 Micrometers and Smllr Tons/Yr:0

Name:SMYTHE PROPERTIES, LLCAddress:4201 STEVENS CREEK BLVDCity,State,Zip:SANTA CLARA, CA 95051

 Year:
 2011

 County Code:
 43

 Air Basin:
 SF

 Facility ID:
 19255

 Air District Name:
 BA

 SIC Code:
 7532

Air District Name:

Community Health Air Pollution Info System:
Consolidated Emission Reporting Rule:
Total Organic Hydrocarbon Gases Tons/Yr:

Reactive Organic Gases Tons/Yr:

BAY AREA AQMD
Not reported
Not reported
1.253
1.0525068

Carbon Monoxide Emissions Tons/Yr: 0
NOX - Oxides of Nitrogen Tons/Yr: 0
SOX - Oxides of Sulphur Tons/Yr: 0
Particulate Matter Tons/Yr: 0
Part. Matter 10 Micrometers and Smllr Tons/Yr:0

Name:SMYTHE PROPERTIES, LLCAddress:4201 STEVENS CREEK BLVDCity,State,Zip:SANTA CLARA, CA 95051

 Year:
 2012

 County Code:
 43

 Air Basin:
 SF

 Facility ID:
 19255

 Air District Name:
 BA

 SIC Code:
 7532

Air District Name:

Community Health Air Pollution Info System:
Consolidated Emission Reporting Rule:
Not reported
Not reported
Not reported
1.253
Reactive Organic Gases Tons/Yr:
1.0525068

Carbon Monoxide Emissions Tons/Yr: 0
NOX - Oxides of Nitrogen Tons/Yr: 0
SOX - Oxides of Sulphur Tons/Yr: 0
Particulate Matter Tons/Yr: 0
Part. Matter 10 Micrometers and Smllr Tons/Yr:0

Name:SMYTHE PROPERTIES, LLCAddress:4201 STEVENS CREEK BLVDCity,State,Zip:SANTA CLARA, CA 95051

 Year:
 2013

 County Code:
 43

 Air Basin:
 SF

 Facility ID:
 19255

 Air District Name:
 BA

 SIC Code:
 7532

 Air District Name:
 BA

Air District Name:

Community Health Air Pollution Info System:
Consolidated Emission Reporting Rule:
Total Organic Hydrocarbon Gases Tons/Yr:

Not reported
Not reported
1.253
Reactive Organic Gases Tons/Yr:
1.0525068

Carbon Monoxide Emissions Tons/Yr: 0

EDR ID Number

1000407318

Direction Distance

Elevation Site Database(s) EPA ID Number

SMYTHE EUROPEAN COLLISION CENTER (Continued)

Part. Matter 10 Micrometers and Smllr Tons/Yr:0

NOX - Oxides of Nitrogen Tons/Yr:

SOX - Oxides of Sulphur Tons/Yr:

Particulate Matter Tons/Yr:

0

Name: SMYTHE PROPERTIES, LLC
Address: 4201 STEVENS CREEK BLVD
City, State, Zip: SANTA CLARA, CA 95051

 Year:
 2014

 County Code:
 43

 Air Basin:
 SF

 Facility ID:
 19255

 Air District Name:
 BA

 SIC Code:
 7532

Air District Name:

Community Health Air Pollution Info System:

Consolidated Emission Reporting Rule:

Total Organic Hydrocarbon Gases Tons/Yr:

BAY AREA AQMD

Not reported

1.252321464

Reactive Organic Gases Tons/Yr: 0
Carbon Monoxide Emissions Tons/Yr: 0
NOX - Oxides of Nitrogen Tons/Yr: 0
SOX - Oxides of Sulphur Tons/Yr: 0
Particulate Matter Tons/Yr: 0
Part. Matter 10 Micrometers and Smllr Tons/Yr:0

Name: SMYTHE PROPERTIES, LLC
Address: 4201 STEVENS CREEK BLVD
City,State,Zip: SANTA CLARA, CA 95051

 Year:
 2015

 County Code:
 43

 Air Basin:
 SF

 Facility ID:
 19255

 Air District Name:
 BA

 SIC Code:
 7532

Air District Name:

Community Health Air Pollution Info System:
Consolidated Emission Reporting Rule:
Total Organic Hydrocarbon Gases Tons/Yr:

Not reported
Not reported
1.252321486
1.197438456

Carbon Monoxide Emissions Tons/Yr: 0
NOX - Oxides of Nitrogen Tons/Yr: 0
SOX - Oxides of Sulphur Tons/Yr: 0
Particulate Matter Tons/Yr: 0
Part. Matter 10 Micrometers and Smllr Tons/Yr:0

Name:SMYTHE PROPERTIES, LLCAddress:4201 STEVENS CREEK BLVDCity, State, Zip:SANTA CLARA, CA 95051

 Year:
 2016

 County Code:
 43

 Air Basin:
 SF

 Facility ID:
 19255

 Air District Name:
 BA

 SIC Code:
 7532

Air District Name:

Community Health Air Pollution Info System:

Consolidated Emission Reporting Rule:

BAY AREA AQMD

Not reported

Not reported

EDR ID Number

1000407318

Direction Distance

EDR ID Number Elevation Site Database(s) **EPA ID Number**

SMYTHE EUROPEAN COLLISION CENTER (Continued)

1000407318

Total Organic Hydrocarbon Gases Tons/Yr: 1.252321464 Reactive Organic Gases Tons/Yr: 1.0517744679 Carbon Monoxide Emissions Tons/Yr: Not reported NOX - Oxides of Nitrogen Tons/Yr: Not reported SOX - Oxides of Sulphur Tons/Yr: Not reported Particulate Matter Tons/Yr: Not reported Part. Matter 10 Micrometers and Smllr Tons/Yr:Not reported

SMYTHE PROPERTIES, LLC Name: Address: 4201 STEVENS CREEK BLVD City,State,Zip: SANTA CLARA, CA 95051

Year: 2017 County Code: 43 Air Basin: SF Facility ID: 19255 Air District Name: BA SIC Code: 7532

Air District Name: **BAY AREA AQMD** Community Health Air Pollution Info System: Not reported Consolidated Emission Reporting Rule: Not reported 1.921885341 Total Organic Hydrocarbon Gases Tons/Yr: Reactive Organic Gases Tons/Yr: 1.4671326489 Carbon Monoxide Emissions Tons/Yr: Not reported NOX - Oxides of Nitrogen Tons/Yr: Not reported SOX - Oxides of Sulphur Tons/Yr: Not reported Particulate Matter Tons/Yr: Not reported Part. Matter 10 Micrometers and Smllr Tons/Yr:Not reported

CERS:

SMYTHE PROPERTIES, LLC Name: Address: 4201 STEVENS CREEK BLVD City,State,Zip: SANTA CLARA, CA 95051

Site ID: 494822

CERS ID: 110054321024

CERS Description: US EPA Air Emission Inventory System (EIS)

SMYTHE BUICK LUST S100945218 V134 WNW **4201 STEVENS CREEK HIST CORTESE** N/A 1/4-1/2 SANTA CLARA, CA 95051 **CERS**

0.309 mi.

1633 ft. Site 5 of 5 in cluster V LUST SANTA CLARA: Relative:

Higher Name: SMYTHE BUICK

Address: 4201 STEVENS CREEK BLVD Actual:

City,State,Zip: SANTA CLARA, CA 141 ft. Region: SANTA CLARA

SCVWD ID: 07S1W16G01F Date Closed: 06/24/1992 EDR Link ID: 07S1W16G01F

LUST:

SMYTHE BUICK Name:

Address: 4201 STEVENS CREEK BLVD SANTA CLARA, CA 95051 City,State,Zip: SANTA CLARA COUNTY LOP Lead Agency:

Case Type: LUST Cleanup Site

Direction Distance

Elevation Site Database(s) EPA ID Number

SMYTHE BUICK (Continued) S100945218

Geo Track: http://geotracker.waterboards.ca.gov/profile_report.asp?global_id=T0608501334

 Global Id:
 T0608501334

 Latitude:
 37.3234513387068

 Longitude:
 -121.975793838501

 Status:
 Completed - Case Closed

Status Date: 06/24/1992
Case Worker: UST
RB Case Number: Not reported

Local Agency: SANTA CLARA COUNTY LOP

File Location: All Files are on GeoTracker or in the Local Agency Database

Local Case Number: Not reported
Potential Media Affect: Soil
Potential Contaminants of Concern: Gasoline
Site History: Not reported

LUST:

Global Id: T0608501334

Contact Type: Regional Board Caseworker
Contact Name: Regional Water Board

Organization Name: SAN FRANCISCO BAY RWQCB (REGION 2)

Address: 1515 CLAY ST SUITE 1400

City: OAKLAND
Email: Not reported
Phone Number: Not reported

Global Id: T0608501334

Contact Type: Local Agency Caseworker
Contact Name: UST CASE WORKER
Organization Name: SANTA CLARA COUNTY LOP
Address: 1555 Berger Drive, Suite 300

Address: 1555 Berger [
City: SAN JOSE

Email: Not reported Phone Number: 4089183400

LUST:

 Global Id:
 T0608501334

 Action Type:
 RESPONSE

 Date:
 11/27/1990

Action: Other Report / Document

 Global Id:
 T0608501334

 Action Type:
 REMEDIATION

 Date:
 11/06/1990

 Action:
 Excavation

 Global Id:
 T0608501334

 Action Type:
 Other

 Date:
 11/06/1990

 Action:
 Leak Reported

 Global Id:
 T0608501334

 Action Type:
 ENFORCEMENT

 Date:
 05/06/1992

Action: Notice of Responsibility - #39577

Global Id: T0608501334
Action Type: ENFORCEMENT

EDR ID Number

Direction Distance

EDR ID Number Elevation Site Database(s) **EPA ID Number**

SMYTHE BUICK (Continued) S100945218

Date: 06/24/1992

Closure/No Further Action Letter Action:

LUST:

T0608501334 Global Id:

Open - Case Begin Date Status:

08/01/1990 Status Date:

Global Id: T0608501334

Status: Open - Site Assessment

08/01/1990 Status Date:

Global Id: T0608501334

Completed - Case Closed Status:

06/24/1992 Status Date:

HIST CORTESE:

SMYTHE BUICK edr_fname: edr_fadd1: 4201 STEVENS CREEK City,State,Zip: SANTA CLARA, CA 95051

Region: CORTESE Facility County Code: 43 **LTNKA** Reg By: Reg Id: 43-1357

CERS:

Name: SMYTHE BUICK

4201 STEVENS CREEK BLVD Address: City,State,Zip: SANTA CLARA, CA 95051

Site ID: 251675 CERS ID: T0608501334

CERS Description: Leaking Underground Storage Tank Cleanup Site

Affiliation:

Affiliation Type Desc: Local Agency Caseworker

UST CASE WORKER - SANTA CLARA COUNTY LOP **Entity Name:**

Entity Title: Not reported

Affiliation Address: 1555 Berger Drive, Suite 300

Affiliation City: SAN JOSE

Affiliation State: CA

Affiliation Country: Not reported Not reported Affiliation Zip: Affiliation Phone: 4089183400

Affiliation Type Desc: Regional Board Caseworker

Regional Water Board - SAN FRANCISCO BAY RWQCB (REGION 2) Entity Name:

Entity Title: Not reported

Affiliation Address: 1515 CLAY ST SUITE 1400

Affiliation City: OAKLAND Affiliation State: CA

Affiliation Country: Not reported Affiliation Zip: Not reported Affiliation Phone: Not reported

Direction Distance

Elevation Site **EPA ID Number** Database(s)

135 JOE KERLEY FORD LINCOLN MERCUR RCRA-LQG 1000121399 LUST CAD029293677

East 3566 STEVENS CREEK BLVD

SAN JOSE, CA 95117 1/4-1/2 0.333 mi.

1760 ft. Relative: Lower Actual: 132 ft. **HIST CORTESE**

RCRA-LQG:

Date form received by agency: 2008-06-27 00:00:00.0

Facility name: JOE KERLEY LINCOLN MERCURY Facility address: 3566 STEVENS CREEK BLVD SAN JOSE, CA 95117-1044

EPA ID: CAD029293677 Contact: KEN KERLEY Contact address: Not reported Not reported

Contact country: US

Contact telephone: 408-265-1211

Contact email: ACKKWK@SBCGLOBAL.NET

EPA Region:

Classification: Large Quantity Generator

Description: Handler: generates 1,000 kg or more of hazardous waste during any

calendar month; or generates more than 1 kg of acutely hazardous waste during any calendar month; or generates more than 100 kg of any residue or contaminated soil, waste or other debris resulting from the cleanup of a spill, into or on any land or water, of acutely hazardous waste during any calendar month; or generates 1 kg or less of acutely hazardous waste during any calendar month, and accumulates more than 1 kg of acutely hazardous waste at any time; or generates 100 kg or less of any residue or contaminated soil, waste or other debris resulting from the cleanup of a spill, into or on any land or water, of acutely hazardous waste during any calendar month, and accumulates more than

100 kg of that material at any time

Owner/Operator Summary:

KEN KERLEY Owner/operator name: Owner/operator address: Not reported Not reported

Owner/operator country:

Owner/operator telephone: Not reported Owner/operator email: Not reported Owner/operator fax: Not reported Owner/operator extension: Not reported Legal status: Private Owner/Operator Type: Operator

Owner/Op start date: 1963-06-01 00:00:00.0

Owner/Op end date: Not reported

Owner/operator name: NOT REQUIRED Owner/operator address: **NOT REQUIRED**

NOT REQUIRED, ME 99999

Owner/operator country: Not reported Owner/operator telephone: 415-555-1212 Owner/operator email: Not reported

EDR ID Number

HIST LUST

HIST UST FINDS

ECHO

CERS

HAZNET

EMI

SWEEPS UST

Direction Distance

Elevation Site Database(s) EPA ID Number

JOE KERLEY FORD LINCOLN MERCUR (Continued)

1000121399

EDR ID Number

Owner/operator fax:

Owner/operator extension:

Legal status:

Owner/Operator Type:

Owner/Op start date:

Owner/Op end date:

Not reported

Operator

Not reported

Not reported

Not reported

Owner/operator name: JOE KERLEY
Owner/operator address: NOT REQUIRED

NOT REQUIRED, ME 99999

Owner/operator country: Not reported Owner/operator telephone: 415-555-1212 Owner/operator email: Not reported Owner/operator fax: Not reported Owner/operator extension: Not reported Legal status: Private Owner/Operator Type: Owner Owner/Op start date: Not reported Owner/Op end date: Not reported

Owner/operator name: KEN KERLEY

Owner/operator address: 3566 STEVENS CREEK BLVD

SAN JOSE, CA 95117

Owner/operator country: US

Owner/operator telephone: Not reported Nor reported Legal status: Private

Owner/Operator Type: Owner

Owner/Op start date: 1963-06-01 00:00:00.0

Owner/Op end date: Not reported

Handler Activities Summary:

U.S. importer of hazardous waste: No Mixed waste (haz. and radioactive): No Recycler of hazardous waste: No Transporter of hazardous waste: No Treater, storer or disposer of HW: No Underground injection activity: No On-site burner exemption: No Furnace exemption: No Used oil fuel burner: No Used oil processor: No User oil refiner: No Used oil fuel marketer to burner: No Used oil Specification marketer: No Used oil transfer facility: No Used oil transporter: No

Historical Generators:

Date form received by agency: 1986-06-03 00:00:00.0

Site name: JOE KERLEY LINCOLN MERCURY

Classification: Small Quantity Generator

Direction Distance

EDR ID Number Elevation Site Database(s) **EPA ID Number**

JOE KERLEY FORD LINCOLN MERCUR (Continued)

1000121399

Hazardous Waste Summary:

Waste code: D001

Waste name: **IGNITABLE WASTE**

Waste code: D018 Waste name: **BENZENE**

Waste code: D039

Waste name: **TETRACHLOROETHYLENE**

Violation Status: No violations found

LUST REG 2:

Region:

Facility Id: Not reported

Facility Status: Pollution Characterization

07S1W15L02f Case Number: How Discovered: Not reported Leak Cause: Not reported Leak Source: Not reported Date Leak Confirmed: Not reported

Oversight Program: LUST

Prelim. Site Assesment Wokplan Submitted: Not reported Preliminary Site Assesment Began: 12/13/1993 Pollution Characterization Began: 1/6/1996 Pollution Remediation Plan Submitted: Not reported Date Remediation Action Underway: Not reported Date Post Remedial Action Monitoring Began: Not reported

LUST SANTA CLARA:

Name: JOE KERLEY LINCOLN MERCURY Address: 3566 STEVENS CREEK BLVD

City,State,Zip: SAN JOSE, CA SANTA CLARA Region: SCVWD ID: 07S1W15L02F Date Closed: 03/15/2007 EDR Link ID: 07S1W15L02F

LUST:

Name: JOE KERLEY LINCOLN MERCURY Address: 3566 STEVENS CREEK BOULEVARD

SAN JOSE, CA 95117 City,State,Zip: Lead Agency: SANTA CLARA COUNTY LOP

Case Type: LUST Cleanup Site

Geo Track: http://geotracker.waterboards.ca.gov/profile_report.asp?global_id=T0608509399

T0608509399 Global Id: Latitude: 37.32325 Longitude: -121.961882

Status: Completed - Case Closed

Status Date: 03/15/2007 Case Worker: Not reported RB Case Number: Not reported Local Agency: Not reported

All Files are on GeoTracker or in the Local Agency Database File Location:

Local Case Number: 07S1W15L02f

Direction Distance

Elevation Site Database(s) EPA ID Number

JOE KERLEY FORD LINCOLN MERCUR (Continued)

1000121399

EDR ID Number

Potential Media Affect: Other Groundwater (uses other than drinking water)

Potential Contaminants of Concern: Gasoline Site History: Not reported

LUST:

Global Id: T0608509399

Contact Type: Regional Board Caseworker
Contact Name: Regional Water Board

Organization Name: SAN FRANCISCO BAY RWQCB (REGION 2)

Address: 1515 CLAY ST SUITE 1400

City: OAKLAND
Email: Not reported
Phone Number: Not reported

LUST:

 Global Id:
 T0608509399

 Action Type:
 RESPONSE

 Date:
 07/25/2000

Action: Well Installation Report

 Global Id:
 T0608509399

 Action Type:
 RESPONSE

 Date:
 06/11/1996

 Action:
 Other Workplan

Global Id: T0608509399
Action Type: RESPONSE
Date: 12/05/1996

Action: Tank Removal Report / UST Sampling Report

Global Id: T0608509399
Action Type: RESPONSE
Date: 06/03/2005

Action: Other Report / Document

 Global Id:
 T0608509399

 Action Type:
 RESPONSE

 Date:
 02/09/1994

Action: Unauthorized Release Form

 Global Id:
 T0608509399

 Action Type:
 RESPONSE

 Date:
 01/01/1996

 Action:
 Correspondence

Global Id: T0608509399
Action Type: RESPONSE
Date: 10/23/2000

Action: Monitoring Report - Quarterly

 Global Id:
 T0608509399

 Action Type:
 RESPONSE

 Date:
 07/21/2005

Action: Other Report / Document

Global Id: T0608509399
Action Type: RESPONSE

Direction Distance

EDR ID Number Elevation Site Database(s) **EPA ID Number**

JOE KERLEY FORD LINCOLN MERCUR (Continued)

1000121399

Date: 05/10/2006

Other Report / Document Action:

Global Id: T0608509399 Action Type: **RESPONSE** 05/10/2004 Date:

Action: Other Report / Document

Global Id: T0608509399 Action Type: **RESPONSE** Date: 09/26/1996

Soil and Water Investigation Report Action:

Global Id: T0608509399 Action Type: **RESPONSE** Date: 04/29/2008

Action: Other Report / Document

Global Id: T0608509399 RESPONSE Action Type: Date: 05/30/2003

Other Report / Document Action:

Global Id: T0608509399 **RESPONSE** Action Type: 02/20/2007 Date:

Action: Well Destruction Report

T0608509399 Global Id: Action Type: **ENFORCEMENT** 01/12/1999 Date:

Action: Warning Letter - #22065

Global Id: T0608509399 **ENFORCEMENT** Action Type: Date: 12/05/2000 Action: Staff Letter - #22069

T0608509399 Global Id: **ENFORCEMENT** Action Type: Date: 06/18/2001

Action: Warning Letter - #22071

Global Id: T0608509399 Action Type: **ENFORCEMENT** Date: 10/01/2002

Action: Staff Letter - #38659

Global Id: T0608509399 Action Type: **ENFORCEMENT** Date: 06/11/2003 Action: Staff Letter - #41534

Global Id: T0608509399 Action Type: **ENFORCEMENT** Date: 10/30/2003

Action: Staff Letter - #42525

Direction Distance

Elevation Site Database(s) EPA ID Number

JOE KERLEY FORD LINCOLN MERCUR (Continued)

1000121399

EDR ID Number

 Global Id:
 T0608509399

 Action Type:
 ENFORCEMENT

 Date:
 12/19/2003

 Action:
 Staff Letter - #42782

 Global Id:
 T0608509399

 Action Type:
 ENFORCEMENT

 Date:
 08/09/2004

 Action:
 Staff Letter - #44571

 Global Id:
 T0608509399

 Action Type:
 ENFORCEMENT

 Date:
 09/20/2004

 Action:
 Staff Letter - #44739

Global Id: T0608509399
Action Type: ENFORCEMENT
Date: 03/28/1996

Action: Staff Letter - #22058

Global Id: T0608509399
Action Type: ENFORCEMENT
Date: 01/07/1997

Action: Staff Letter - #22063

Global Id: T0608509399
Action Type: ENFORCEMENT
Date: 03/22/2005

Action: Staff Letter - #502230

Global Id: T0608509399
Action Type: RESPONSE
Date: 08/05/2003

Action: Other Report / Document

 Global Id:
 T0608509399

 Action Type:
 RESPONSE

 Date:
 02/19/2003

Action: CAP/RAP - Feasibility Study Report

 Global Id:
 T0608509399

 Action Type:
 REMEDIATION

 Date:
 01/01/1993

 Action:
 Excavation

 Global Id:
 T0608509399

 Action Type:
 ENFORCEMENT

 Date:
 03/15/2007

Action: Closure/No Further Action Letter - #70513

 Global Id:
 T0608509399

 Action Type:
 ENFORCEMENT

 Date:
 04/15/1996

Action: Notice of Responsibility - #39572

Global Id: T0608509399
Action Type: RESPONSE

Direction Distance

Elevation Site Database(s) EPA ID Number

JOE KERLEY FORD LINCOLN MERCUR (Continued)

1000121399

EDR ID Number

Date: 04/30/1996

Action: Soil and Water Investigation Workplan

 Global Id:
 T0608509399

 Action Type:
 Other

 Date:
 01/01/1993

 Action:
 Leak Reported

 Global Id:
 T0608509399

 Action Type:
 RESPONSE

 Date:
 12/30/2004

Action: Other Report / Document

 Global Id:
 T0608509399

 Action Type:
 ENFORCEMENT

 Date:
 03/15/2007

Action: Closure/No Further Action Letter

 Global Id:
 T0608509399

 Action Type:
 ENFORCEMENT

 Date:
 06/03/2005

 Action:
 Other Report

 Global Id:
 T0608509399

 Action Type:
 RESPONSE

 Date:
 01/27/2003

Action: Soil and Water Investigation Report

Global Id: T0608509399
Action Type: RESPONSE
Date: 06/16/2006

Action: Interim Remedial Action Report

 Global Id:
 T0608509399

 Action Type:
 RESPONSE

 Date:
 04/15/1997

Action: Soil and Water Investigation Report

Global Id: T0608509399
Action Type: RESPONSE
Date: 12/02/2002

Action: Monitoring Report - Quarterly

Global Id: T0608509399
Action Type: RESPONSE
Date: 02/27/2004

Action: Soil and Water Investigation Report

 Global Id:
 T0608509399

 Action Type:
 RESPONSE

 Date:
 10/11/2004

Action: Soil and Water Investigation Workplan

 Global Id:
 T0608509399

 Action Type:
 RESPONSE

 Date:
 01/05/2004

Action: Soil and Water Investigation Workplan

Direction Distance

Elevation Site Database(s) EPA ID Number

JOE KERLEY FORD LINCOLN MERCUR (Continued)

1000121399

EDR ID Number

 Global Id:
 T0608509399

 Action Type:
 RESPONSE

 Date:
 06/28/2006

Action: Sensitive Receptor Survey Report

Global Id: T0608509399
Action Type: RESPONSE
Date: 10/06/2003

Action: Soil and Water Investigation Report

LUST:

Global Id: T0608509399

Status: Open - Case Begin Date

Status Date: 01/01/1993

Global Id: T0608509399

Status: Open - Site Assessment

Status Date: 12/13/1993

Global Id: T0608509399

Status: Open - Site Assessment

Status Date: 01/06/1996

Global Id: T0608509399

Status: Completed - Case Closed

Status Date: 03/15/2007

HIST LUST SANTA CLARA:

Name: Joe Kerley Lincoln Mercury Address: 3566 Stevens Creek Blvd

City: San Jose Region: SANTA CLARA

Region Code: 2

SCVWD ID: 07S1W15L02 Oversite Agency: SCCDEH

Date Listed: 1994-05-13 00:00:00

Closed Date: Not reported

SWEEPS UST:

Name: KERLEY, JOE LINCOLN MERCUR Address: 3566 STEVENS CREEK BLVD

City: SAN JOSE Status: Active Comp Number: 400166 Number: 9

Board Of Equalization: Not reported Referral Date: 09-30-92 Action Date: 09-08-92 Created Date: 02-29-88 Owner Tank Id: Not reported

SWRCB Tank ld: 43-060-400166-000001

Tank Status: A
Capacity: 550

Active Date: Not reported

Tank Use: OIL

Direction Distance

Elevation Site Database(s) EPA ID Number

JOE KERLEY FORD LINCOLN MERCUR (Continued)

1000121399

EDR ID Number

STG: W

Content: Not reported

Number Of Tanks: 2

Name: KERLEY, JOE LINCOLN MERCUR Address: 3566 STEVENS CREEK BLVD

City: SAN JOSE Status: Active Comp Number: 400166 Number: 9

Board Of Equalization: Not reported
Referral Date: 09-30-92
Action Date: 09-08-92
Created Date: 02-29-88
Owner Tank Id: Not reported

SWRCB Tank ld: 43-060-400166-000002

Tank Status: A
Capacity: 1000
Active Date: Not reported
Tank Use: M.V. FUEL

STG:

Content: REG UNLEADED Number Of Tanks: Not reported

HIST UST:

Name: JOE KERLEY LINCOLN-MERCURY INC

Address: 3566 STEVENS CREEK BLVD

City,State,Zip: SAN JOSE, CA 95117

 File Number:
 Not reported

 URL:
 Not reported

 Region:
 STATE

 Facility ID:
 00000011174

Facility Type: Other

Other Type: AUTO DEALERSHIP

Contact Name: JIM JENNINGS, SERVICE MGR.

Telephone: 4082418800

Owner Name: JOE KERLEYLINCOLN-MERCURY,INC.

Owner Address: 3566 STEVENS CREEK BLVD.

Owner City,St,Zip: SAN JOSE, CA 95117

Total Tanks: 0002

Tank Num: 001
Container Num: 1
Year Installed: 1963
Tank Capacity: 00000550
Tank Used for: WASTE
Type of Fuel: WASTE OIL
Container Construction Thickness: Not reported
Leak Detection: Visual

Tank Num: 002
Container Num: 2
Year Installed: 1963
Tank Capacity: 00000950
Tank Used for: PRODUCT
Type of Fuel: UNLEADED
Container Construction Thickness: Not reported

MAP FINDINGS Map ID Direction

Distance

EDR ID Number Elevation Site Database(s) **EPA ID Number**

JOE KERLEY FORD LINCOLN MERCUR (Continued)

1000121399

Leak Detection:

Stock Inventor

FINDS:

Registry ID: 110009529732

Environmental Interest/Information System

California Hazardous Waste Tracking System - Datamart (HWTS-DATAMART) provides California with information on hazardous waste shipments for generators, transporters, and treatment, storage, and disposal facilities.

RCRAInfo is a national information system that supports the Resource Conservation and Recovery Act (RCRA) program through the tracking of events and activities related to facilities that generate, transport, and treat, store, or dispose of hazardous waste. RCRAInfo allows RCRA program staff to track the notification, permit, compliance, and corrective action activities required under RCRA.

HAZARDOUS AIR POLLUTANT MAJOR

STATE MASTER

HAZARDOUS WASTE BIENNIAL REPORTER

Click this hyperlink while viewing on your computer to access additional FINDS: detail in the EDR Site Report.

ECHO:

Envid: 1000121399 Registry ID: 110009529732

DFR URL: http://echo.epa.gov/detailed-facility-report?fid=110009529732

EMI:

Name: JOE KERLEY FORD LINCOLN MERCUR

Address: 3566 STEVENS CREEK BLVD

SAN JOSE, CA 95117 City,State,Zip:

Year: 1990 County Code: 43 Air Basin: SF Facility ID: 3311 Air District Name: BA SIC Code: 7532

BAY AREA AQMD Air District Name: Community Health Air Pollution Info System: Not reported Consolidated Emission Reporting Rule: Not reported

Total Organic Hydrocarbon Gases Tons/Yr: 2 Reactive Organic Gases Tons/Yr: 2 Carbon Monoxide Emissions Tons/Yr: 0 NOX - Oxides of Nitrogen Tons/Yr: 0 SOX - Oxides of Sulphur Tons/Yr: 0 Particulate Matter Tons/Yr: Λ Part. Matter 10 Micrometers and Smllr Tons/Yr:0

JOE KERLEY FORD LINCOLN MERCUR Name:

Direction Distance

Elevation Site Database(s) EPA ID Number

JOE KERLEY FORD LINCOLN MERCUR (Continued)

1000121399

EDR ID Number

Address: 3566 STEVENS CREEK BLVD City, State, Zip: SAN JOSE, CA 95117

 Year:
 1993

 County Code:
 43

 Air Basin:
 SF

 Facility ID:
 3311

 Air District Name:
 BA

 SIC Code:
 7532

Air District Name:

Community Health Air Pollution Info System:

Consolidated Emission Reporting Rule:

BAY AREA AQMD

Not reported

Not reported

Total Organic Hydrocarbon Gases Tons/Yr: 1
Reactive Organic Gases Tons/Yr: 1
Carbon Monoxide Emissions Tons/Yr: 0
NOX - Oxides of Nitrogen Tons/Yr: 0
SOX - Oxides of Sulphur Tons/Yr: 0
Particulate Matter Tons/Yr: 0
Part. Matter 10 Micrometers and Smllr Tons/Yr:0

Name: JOE KERLEY FORD LINCOLN MERCUR

Address: 3566 STEVENS CREEK BLVD

City, State, Zip: SAN JOSE, CA 95117

 Year:
 1995

 County Code:
 43

 Air Basin:
 SF

 Facility ID:
 3311

 Air District Name:
 BA

 SIC Code:
 7532

Air District Name: BAY AREA AQMD
Community Health Air Pollution Info System: Not reported
Consolidated Emission Reporting Rule: Not reported

Total Organic Hydrocarbon Gases Tons/Yr: 5
Reactive Organic Gases Tons/Yr: 5
Carbon Monoxide Emissions Tons/Yr: 0
NOX - Oxides of Nitrogen Tons/Yr: 0
SOX - Oxides of Sulphur Tons/Yr: 0
Particulate Matter Tons/Yr: 0
Part. Matter 10 Micrometers and Smllr Tons/Yr:0

Name: JOE KERLEY FORD LINCOLN MERCUR

Address: 3566 STEVENS CREEK BLVD

City, State, Zip: SAN JOSE, CA 95117

 Year:
 1996

 County Code:
 43

 Air Basin:
 SF

 Facility ID:
 3311

 Air District Name:
 BA

 SIC Code:
 7532

Air District Name: BAY AREA AQMD
Community Health Air Pollution Info System: Not reported
Consolidated Emission Reporting Rule: Not reported

Total Organic Hydrocarbon Gases Tons/Yr: 5
Reactive Organic Gases Tons/Yr: 5
Carbon Monoxide Emissions Tons/Yr: 0
NOX - Oxides of Nitrogen Tons/Yr: 0
SOX - Oxides of Sulphur Tons/Yr: 0
Particulate Matter Tons/Yr: 0

Distance

Elevation Site Database(s) EPA ID Number

JOE KERLEY FORD LINCOLN MERCUR (Continued)

1000121399

EDR ID Number

Part. Matter 10 Micrometers and Smllr Tons/Yr:0

Name: JOE KERLEY FORD LINCOLN MERCUR

Address: 3566 STEVENS CREEK BLVD

City,State,Zip: SAN JOSE, CA 95117

 Year:
 1997

 County Code:
 43

 Air Basin:
 SF

 Facility ID:
 3311

 Air District Name:
 BA

 SIC Code:
 7532

Air District Name:

Community Health Air Pollution Info System:

Consolidated Emission Reporting Rule:

BAY AREA AQMD

Not reported

Not reported

Total Organic Hydrocarbon Gases Tons/Yr: 2
Reactive Organic Gases Tons/Yr: 2
Carbon Monoxide Emissions Tons/Yr: 0
NOX - Oxides of Nitrogen Tons/Yr: 0
SOX - Oxides of Sulphur Tons/Yr: 0
Particulate Matter Tons/Yr: 0
Part. Matter 10 Micrometers and Smllr Tons/Yr:0

Name: JOE KERLEY FORD LINCOLN MERCUR

Address: 3566 STEVENS CREEK BLVD

City, State, Zip: SAN JOSE, CA 95117

 Year:
 1998

 County Code:
 43

 Air Basin:
 SF

 Facility ID:
 3311

 Air District Name:
 BA

 SIC Code:
 7532

Air District Name:

Community Health Air Pollution Info System:

Consolidated Emission Reporting Rule:

BAY AREA AQMD

Not reported

Not reported

Total Organic Hydrocarbon Gases Tons/Yr: 2
Reactive Organic Gases Tons/Yr: 2
Carbon Monoxide Emissions Tons/Yr: 0
NOX - Oxides of Nitrogen Tons/Yr: 0
SOX - Oxides of Sulphur Tons/Yr: 0
Particulate Matter Tons/Yr: 0
Part. Matter 10 Micrometers and Smllr Tons/Yr:0

Name: JOE KERLEY FORD LINCOLN MERCUR

Address: 3566 STEVENS CREEK BLVD

City,State,Zip: SAN JOSE, CA 95117

 Year:
 1999

 County Code:
 43

 Air Basin:
 SF

 Facility ID:
 3311

 Air District Name:
 BA

 SIC Code:
 7532

Air District Name:

Community Health Air Pollution Info System:

Consolidated Emission Reporting Rule:

BAY AREA AQMD

Not reported

Not reported

Total Organic Hydrocarbon Gases Tons/Yr: 1
Reactive Organic Gases Tons/Yr: 1
Carbon Monoxide Emissions Tons/Yr: 0

Direction Distance

Elevation Site Database(s) EPA ID Number

JOE KERLEY FORD LINCOLN MERCUR (Continued)

1000121399

EDR ID Number

NOX - Oxides of Nitrogen Tons/Yr: 0
SOX - Oxides of Sulphur Tons/Yr: 0
Particulate Matter Tons/Yr: 0
Part. Matter 10 Micrometers and Smllr Tons/Yr:0

Name: JOE KERLEY FORD LINCOLN MERCUR

Address: 3566 STEVENS CREEK BLVD

City, State, Zip: SAN JOSE, CA 95117

 Year:
 2000

 County Code:
 43

 Air Basin:
 SF

 Facility ID:
 3311

 Air District Name:
 BA

 SIC Code:
 7532

Air District Name:

Community Health Air Pollution Info System:

Consolidated Emission Reporting Rule:

BAY AREA AQMD

Not reported

Not reported

Total Organic Hydrocarbon Gases Tons/Yr: 1
Reactive Organic Gases Tons/Yr: 1
Carbon Monoxide Emissions Tons/Yr: 0
NOX - Oxides of Nitrogen Tons/Yr: 0
SOX - Oxides of Sulphur Tons/Yr: 0
Particulate Matter Tons/Yr: 0
Part. Matter 10 Micrometers and Smllr Tons/Yr:0

Name: JOE KERLEY FORD LINCOLN MERCUR

Address: 3566 STEVENS CREEK BLVD

City,State,Zip: SAN JOSE, CA 95117

 Year:
 2001

 County Code:
 43

 Air Basin:
 SF

 Facility ID:
 3311

 Air District Name:
 BA

 SIC Code:
 7532

Air District Name:

Community Health Air Pollution Info System:

Consolidated Emission Reporting Rule:

Not reported

Not reported

Total Organic Hydrocarbon Gases Tons/Yr: 2
Reactive Organic Gases Tons/Yr: 2
Carbon Monoxide Emissions Tons/Yr: 0
NOX - Oxides of Nitrogen Tons/Yr: 0
SOX - Oxides of Sulphur Tons/Yr: 0
Particulate Matter Tons/Yr: 0
Part. Matter 10 Micrometers and Smllr Tons/Yr:0

Name: JOE KERLEY FORD LINCOLN MERCUR

Address: 3566 STEVENS CREEK BLVD

City, State, Zip: SAN JOSE, CA 95117

 Year:
 2002

 County Code:
 43

 Air Basin:
 SF

 Facility ID:
 3311

 Air District Name:
 BA

 SIC Code:
 5511

Air District Name:

Community Health Air Pollution Info System:

Consolidated Emission Reporting Rule:

BAY AREA AQMD

Not reported

Not reported

Direction Distance

EDR ID Number Elevation Site Database(s) **EPA ID Number**

JOE KERLEY FORD LINCOLN MERCUR (Continued)

1000121399

Total Organic Hydrocarbon Gases Tons/Yr: Reactive Organic Gases Tons/Yr: 2 Carbon Monoxide Emissions Tons/Yr: 0 NOX - Oxides of Nitrogen Tons/Yr: 0 SOX - Oxides of Sulphur Tons/Yr: 0 Particulate Matter Tons/Yr: Part. Matter 10 Micrometers and Smllr Tons/Yr:0

JOE KERLEY FORD LINCOLN MERCUR Name:

Address: 3566 STEVENS CREEK BLVD

SAN JOSE, CA 95117 City, State, Zip:

2003 Year: County Code: 43 Air Basin: SF Facility ID: 3311 Air District Name: RΑ SIC Code: 5511

BAY AREA AQMD Air District Name: Community Health Air Pollution Info System: Not reported Consolidated Emission Reporting Rule: Not reported

Total Organic Hydrocarbon Gases Tons/Yr: 2 Reactive Organic Gases Tons/Yr: 2 Carbon Monoxide Emissions Tons/Yr: 0 NOX - Oxides of Nitrogen Tons/Yr: 0 SOX - Oxides of Sulphur Tons/Yr: 0 Particulate Matter Tons/Yr: Λ Part. Matter 10 Micrometers and Smllr Tons/Yr:0

JOE KERLEY FORD LINCOLN MERCUR Name:

Address: 3566 STEVENS CREEK BLVD

City,State,Zip: SAN JOSE, CA 95117

Year: 2004 County Code: 43 Air Basin: SF Facility ID: 3311 Air District Name: RΑ SIC Code: 5511

Air District Name: **BAY AREA AQMD** Community Health Air Pollution Info System: Not reported Consolidated Emission Reporting Rule: Not reported Total Organic Hydrocarbon Gases Tons/Yr: 2.094 Reactive Organic Gases Tons/Yr: 1.9634017 Carbon Monoxide Emissions Tons/Yr: 0.004 NOX - Oxides of Nitrogen Tons/Yr: 0.016 SOX - Oxides of Sulphur Tons/Yr: 0 Particulate Matter Tons/Yr: 0 Part. Matter 10 Micrometers and Smllr Tons/Yr:0

JOE KERLEY FORD LINCOLN MERCUR Name:

Address: 3566 STEVENS CREEK BLVD

City,State,Zip: SAN JOSE, CA 95117

Year: 2005 County Code: 43 Air Basin: SF Facility ID: 3311 Air District Name: BA SIC Code: 5511

Direction Distance

EDR ID Number Elevation Site Database(s) **EPA ID Number**

JOE KERLEY FORD LINCOLN MERCUR (Continued)

1000121399

Air District Name: **BAY AREA AQMD** Community Health Air Pollution Info System: Not reported Consolidated Emission Reporting Rule: Not reported Total Organic Hydrocarbon Gases Tons/Yr: 2.132 Reactive Organic Gases Tons/Yr: 1.9973823 Carbon Monoxide Emissions Tons/Yr: .004 NOX - Oxides of Nitrogen Tons/Yr: .016 SOX - Oxides of Sulphur Tons/Yr: 0 Particulate Matter Tons/Yr: 0 Part. Matter 10 Micrometers and Smllr Tons/Yr:0

JOE KERLEY FORD LINCOLN MERCUR Name:

Address: 3566 STEVENS CREEK BLVD

City, State, Zip: SAN JOSE, CA 95117

Year: 2006 County Code: 43 SF Air Basin: Facility ID: 3311 Air District Name: BA SIC Code: 5511

Air District Name: BAY AREA AQMD Community Health Air Pollution Info System: Not reported Consolidated Emission Reporting Rule: Not reported Total Organic Hydrocarbon Gases Tons/Yr: 2.132 1.9973823 Reactive Organic Gases Tons/Yr: Carbon Monoxide Emissions Tons/Yr: .004 NOX - Oxides of Nitrogen Tons/Yr: .016 SOX - Oxides of Sulphur Tons/Yr: 0 Particulate Matter Tons/Yr: 0 Part. Matter 10 Micrometers and Smllr Tons/Yr:0

HAZNET:

Name: JOE KERLEY LINCOLN MERCURY 3566 STEVENS CREEK BLVD Address: SAN JOSE, CA 951170000 City,State,Zip:

Year: 2007

GEPAID: CAD029293677 Contact: NANCY PIERSON 4082418800 Telephone: Not reported Mailing Name:

Mailing Address: 3566 STEVENS CREEK BLVD Mailing City, St, Zip: SAN JOSE, CA 951171044

Gen County: Santa Clara TSD EPA ID: CAD059494310 TSD County: Santa Clara Tons:

CA Waste Code: 213-Hydrocarbon solvents (benzene, hexane, Stoddard, Etc.)

Method:

Santa Clara Facility County:

Name: JOE KERLEY LINCOLN MERCURY Address: 3566 STEVENS CREEK BLVD City,State,Zip: SAN JOSE, CA 951170000

2007 Year:

GEPAID: CAD029293677 Contact: NANCY PIERSON Telephone: 4082418800

Direction Distance

Elevation Site Database(s) EPA ID Number

JOE KERLEY FORD LINCOLN MERCUR (Continued)

1000121399

EDR ID Number

Mailing Name: Not reported

Mailing Address: 3566 STEVENS CREEK BLVD Mailing City, St, Zip: SAN JOSE, CA 951171044

Gen County: Santa Clara
TSD EPA ID: NVD980895338

TSD County: 99 Tons: 0.051

CA Waste Code: 343-Unspecified organic liquid mixture

Method: H141-Storage, Bulking, And/Or Transfer Off Site--No Treatment/Reovery

(H010-H129) Or (H131-H135)

Facility County: Santa Clara

Name: JOE KERLEY LINCOLN MERCURY
Address: 3566 STEVENS CREEK BLVD
City,State,Zip: SAN JOSE, CA 951170000

Year: 2007

GEPAID: CAD029293677
Contact: NANCY PIERSON
Telephone: 4082418800
Mailing Name: Not reported

Mailing Address: 3566 STEVENS CREEK BLVD Mailing City,St,Zip: SAN JOSE, CA 951171044

Gen County: Santa Clara
TSD EPA ID: NVD980895338

TSD County: 99

Tons: 0.2

CA Waste Code: 223-Unspecified oil-containing waste

Method: H141-Storage, Bulking, And/Or Transfer Off Site--No Treatment/Reovery

(H010-H129) Or (H131-H135)

Facility County: Santa Clara

Name: JOE KERLEY LINCOLN MERCURY Address: 3566 STEVENS CREEK BLVD City,State,Zip: SAN JOSE, CA 951170000

Year: 2007

GEPAID: CAD029293677
Contact: NANCY PIERSON
Telephone: 4082418800
Mailing Name: Not reported

Mailing Address: 3566 STEVENS CREEK BLVD Mailing City,St,Zip: SAN JOSE, CA 951171044

Gen County: Santa Clara
TSD EPA ID: NED981723513

TSD County: 99 Tons: 0.875

CA Waste Code: 221-Waste oil and mixed oil

Method: H040-Incineration--Thermal Destruction Other Than Use As A Fuel

Facility County: Santa Clara

Name: JOE KERLEY LINCOLN MERCURY
Address: 3566 STEVENS CREEK BLVD
City,State,Zip: SAN JOSE, CA 951170000

Year: 2007

GEPAID: CAD029293677
Contact: NANCY PIERSON
Telephone: 4082418800
Mailing Name: Not reported

Direction Distance

Elevation Site Database(s) EPA ID Number

JOE KERLEY FORD LINCOLN MERCUR (Continued)

1000121399

EDR ID Number

Mailing Address: 3566 STEVENS CREEK BLVD Mailing City,St,Zip: SAN JOSE, CA 951171044

Gen County: Santa Clara TSD EPA ID: CAD980675276

TSD County: Kern Tons: 5.32

CA Waste Code: 221-Waste oil and mixed oil

Method: H132-Landfill Or Surface Impoundment That Will Be Closed As Landfill(

To Include On-Site Treatment And/Or Stabilization)

Facility County: Santa Clara

Click this hyperlink while viewing on your computer to access 154 additional CA_HAZNET: record(s) in the EDR Site Report.

HIST CORTESE:

edr_fname: JOE KERLEY LINCOLN MERCUR

edr_fadd1: 3566 STEVENS CREEK City,State,Zip: SAN JOSE, CA 95117

Region: CORTESE
Facility County Code: 43
Reg By: LTNKA
Reg Id: 43-1993

CERS:

Name: JOE KERLEY FORD LINCOLN MERCUR

Address: 3566 STEVENS CREEK BLVD

City,State,Zip: SAN JOSE, CA 95117

 Site ID:
 474806

 CERS ID:
 110009529732

CERS Description: US EPA Air Emission Inventory System (EIS)

Affiliation:

Affiliation Type Desc: Regional Board Caseworker

Entity Name: ZSC SAN FRANCISCO BAY RWQCB REGN 2ND

Entity Title: Not reported

Affiliation Address: 1515 CLAY STREETNA SUITE 1400

Affiliation City:

Affiliation State:

Affiliation Country:

Affiliation Zip:

Affiliation Phone:

OAKLAND

Not reported

Not reported

Not reported

Affiliation Type Desc: Environmental Contact

Entity Name: KEN KERLEY Entity Title: Not reported Affiliation Address: Not reported Affiliation City: Not reported Affiliation State: Not reported Affiliation Country: Not reported Affiliation Zip: Not reported Affiliation Phone: Not reported

Name: JOE KERLEY LINCOLN MERCURY
Address: 3566 STEVENS CREEK BOULEVARD

City,State,Zip: SAN JOSE, CA 95117

Site ID: 236380

Direction Distance

Elevation Site Database(s) EPA ID Number

T0608509399

JOE KERLEY FORD LINCOLN MERCUR (Continued)

Leaking Underground Storage Tank Cleanup Site

Affiliation:

CERS ID:

CERS Description:

Affiliation Type Desc: Regional Board Caseworker

Entity Name: Regional Water Board - SAN FRANCISCO BAY RWQCB (REGION 2)

Entity Title: Not reported

Affiliation Address: 1515 CLAY ST SUITE 1400

Affiliation City: OAKLAND
Affiliation State: CA

Affiliation Country: Not reported
Affiliation Zip: Not reported
Affiliation Phone: Not reported

 136
 CLASSIC CLEANERS
 RCRA-SQG
 1004678455

 NNE
 220 SARATOGA AVE
 CPS-SLIC
 CAR000109322

 1/4-1/2
 SANTA CLARA, CA 95050
 CERS HAZ WASTE

 0.385 mi.
 FINDS

 2034 ft.
 ECHO

Relative: DRYCLEANERS EMI

HAZNET
Actual:
118 ft.

RCRA-SQG:

Date form received by agency: 2001-11-27 00:00:00.0
Facility name: CLASSIC CLEANERS
Facility address: 220 SARATOGA AVE
SANTA CLARA, CA 95050

EPA ID: CAR000109322

Mailing address: 11750 SORRENTO VALLEY RD

SAN DIEGO, CA 92121

Contact: VICTORIA MONACO

Contact address: 11750 SORRENTO VALLEY RD

SAN DIEGO, CA 92121

Contact country: US

Contact telephone: 858-481-7767 Contact email: Not reported

EPA Region: 09

Classification: Small Small Quantity Generator

Description: Handler: generates more than 100 and less than 1000 kg of hazardous

waste during any calendar month and accumulates less than 6000 kg of hazardous waste at any time; or generates 100 kg or less of hazardous waste during any calendar month, and accumulates more than 1000 kg of

hazardous waste at any time

Owner/Operator Summary:

Owner/operator name: PRUNERIDGE SHOPPING CTR L P
Owner/operator address: 11750 SORRENTO VALLEY RD

SAN DIEGO, CA 92121

Owner/operator country:
Owner/operator telephone:
Owner/operator email:
Owner/operator fax:
Owner/operator extension:
Legal status:
Owner/Operator Type:

Not reported
Not reported
Private
Owner
Owner

EDR ID Number

1000121399

Direction Distance

Elevation Site Database(s) EPA ID Number

CLASSIC CLEANERS (Continued)

1004678455

EDR ID Number

Owner/Op start date: Not reported Owner/Op end date: Not reported

Handler Activities Summary:

U.S. importer of hazardous waste: No Mixed waste (haz. and radioactive): No Recycler of hazardous waste: No Transporter of hazardous waste: No Treater, storer or disposer of HW: No Underground injection activity: No On-site burner exemption: No Furnace exemption: Nο Used oil fuel burner: No Used oil processor: No User oil refiner: No Used oil fuel marketer to burner: No Used oil Specification marketer: No Used oil transfer facility: No Used oil transporter: No

Hazardous Waste Summary:

Waste code: F002

Waste name: THE FOLLOWING SPENT HALOGENATED SOLVENTS: TETRACHLOROETHYLENE,

METHYLENE CHLORIDE, TRICHLOROETHYLENE, 1,1,1-TRICHLOROETHANE,

CHLOROBENZENE, 1,1,2-TRICHLORO-1,2,2-TRIFLUOROETHANE,

ORTHO-DICHLOROBENZENE, TRICHLOROFLUOROMETHANE, AND 1,1,2,

TRICHLOROETHANE; ALL SPENT SOLVENT MIXTURES/BLENDS CONTAINING, BEFORE USE, A TOTAL OF TEN PERCENT OR MORE (BY VOLUME) OF ONE OR MORE OF THE ABOVE HALOGENATED SOLVENTS OR THOSE SOLVENTS LISTED IN F001, F004, AND F005; AND STILL BOTTOMS FROM THE RECOVERY OF THESE SPENT SOLVENTS AND

SPENT SOLVENT MIXTURES.

Violation Status: No violations found

SLIC REG 2:

Region: 2

Facility ID: 43S0953

Facility Status: Pollution Characterization

Date Closed: Not reported Local Case #: Not reported How Discovered: Not reported Leak Cause: Not reported Leak Source: Not reported Date Confirmed: Not reported

Date Prelim Site Assmnt Workplan Submitted: Not reported Date Preliminary Site Assessment Began: Not reported Date Pollution Characterization Began: Not reported Date Remediation Plan Submitted: Not reported Date Remedial Action Underway: Not reported Date Post Remedial Action Monitoring Began: Not reported

CPS-SLIC:

Name: CLASSIC CLEANERS PRUNERIDGE SHOPPING CENTER

Address: 220 SARATOGA AVE
City,State,Zip: SANTA CLARA, CA 95050

Direction Distance

Elevation Site Database(s) EPA ID Number

CLASSIC CLEANERS (Continued)

1004678455

EDR ID Number

Region: STATE

Facility Status: Open - Verification Monitoring

 Status Date:
 09/30/2005

 Global Id:
 \$L608592510

Lead Agency: SAN FRANCISCO BAY RWQCB (REGION 2)

Lead Agency Case Number:

Latitude:

Longitude:

Case Type:

Not reported
37.3290480191206
-121.966373920441
Cleanup Program Site

Case Worker: MD

Local Agency: Not reported RB Case Number: 43S0953 File Location: Regional Board

Potential Media Affected: Other Groundwater (uses other than drinking water), Soil, Soil Vapor

Potential Contaminants of Concern: Tetrachloroethylene (PCE)

Site History: This site has a dry cleaner facility in one of the tenant spaces that

has had a release of tetrachloroethene (PCE), a solvent used in dry cleaning, to groundwater. In-situ bioremediation has been used to cleanup groundwater. There is a groundwater monitoring program

underway to evaluate the effectiveness of the cleanup.

Click here to access the California GeoTracker records for this facility:

CERS HAZ WASTE:

Name: CLASSIC CLEANERS
Address: 220 SARATOGA AVE
City,State,Zip: SANTA CLARA, CA 95050

Site ID: 20229 CERS ID: 10742911

CERS Description: Hazardous Waste Generator

FINDS:

Registry ID: 110001158773

Environmental Interest/Information System

California Hazardous Waste Tracking System - Datamart (HWTS-DATAMART) provides California with information on hazardous waste shipments for generators, transporters, and treatment, storage, and disposal facilities.

RCRAInfo is a national information system that supports the Resource Conservation and Recovery Act (RCRA) program through the tracking of events and activities related to facilities that generate, transport, and treat, store, or dispose of hazardous waste. RCRAInfo allows RCRA program staff to track the notification, permit, compliance, and corrective action activities required under RCRA.

HAZARDOUS AIR POLLUTANT MAJOR

STATE MASTER

Click this hyperlink while viewing on your computer to access additional FINDS: detail in the EDR Site Report.

Direction Distance

EDR ID Number Elevation Site Database(s) **EPA ID Number**

CLASSIC CLEANERS (Continued)

1004678455

ECHO:

1004678455 Envid: Registry ID: 110001158773

DFR URL: http://echo.epa.gov/detailed-facility-report?fid=110001158773

DRYCLEANERS:

CLASSIC CLEANERS Name: Address: 220 SARATOGA AVE

City,State,Zip: SANTA CLARA, CA 950500000

EPA Id: CAD077185254

NAICS Code: 81232

NAICS Description: Drycleaning and Laundry Services (except Coin-Operated)

SIC Code:

SIC Description: Power Laundries, Family and Commercial

Create Date: 04/10/1987 Facility Active: Nο 06/30/2001 Inactive Date: Facility Addr2: Not reported MARK & KEE SONG Owner Name: Owner Address: 220 SARATOGA AVE

Owner Address 2: Not reported Owner Telephone: 4082477877

Contact Name: MARK SONG/OWNER Contact Address: 220 SARATOGA AVE

Contact Address 2: Not reported Contact Telephone: 4082477877 Mailing Name: Not reported

Mailing Address 1: 220 SARATOGA AVE

Mailing Address 2: Not reported Mailing City: SANTA CLARA

Mailing State: CA

Mailing Zip: 950506629 Owner Fax: Not reported

Region Code:

Name: CLASSIC CLEANERS Address: 220 SARATOGA AVE

SANTA CLARA, CA 950506629 City, State, Zip:

EPA Id: CAL000311295

NAICS Code: 81232

NAICS Description: Drycleaning and Laundry Services (except Coin-Operated)

SIC Code:

SIC Description: Power Laundries, Family and Commercial

Create Date: 09/06/2006 Facility Active: No

Inactive Date: 06/30/2015 Facility Addr2: Not reported Owner Name: OK K LEE

220 SARATOGA AVE Owner Address:

Owner Address 2: Not reported Owner Telephone: 4082477877 **CHONG LEE** Contact Name:

Contact Address: 220 SARATOGA AVE

Contact Address 2: Not reported Contact Telephone: 4082477877 Mailing Name: Not reported

Direction Distance

EDR ID Number Elevation Site Database(s) **EPA ID Number**

CLASSIC CLEANERS (Continued)

1004678455

Mailing Address 1: 220 SARATOGA AVE Mailing Address 2: Not reported Mailing City: SANTA CLARA Mailing State: CA

Mailing Zip: 950506629 Owner Fax: 000000000

Region Code: 2

CLASSIC CLEANERS Name: Address: 220 SARATOGA AVE City,State,Zip: SANTA CLARA, CA 95050

EPA Id: CAR000109322

NAICS Code: 81232

NAICS Description: Drycleaning and Laundry Services (except Coin-Operated)

SIC Code:

SIC Description: Power Laundries, Family and Commercial

Create Date: 03/04/2003 Facility Active: No 01/08/2009 Inactive Date: Facility Addr2: Not reported

Owner Name: Pruneridge Shopping Ctr L P Owner Address: 11750 Sorrento Valley Rd

Owner Address 2: Not reported Owner Telephone: 8584817767

M SCHLUETER, DIR OF PROPERTY Contact Name:

Contact Address: 11750 Sorrento Valley Rd

Contact Address 2: Not reported Contact Telephone: 8584817767 Mailing Name: Not reported

11750 Sorrento Valley Rd Mailing Address 1:

Mailing Address 2: Not reported Mailing City: San Diego Mailing State: CA Mailing Zip: 921210000

Owner Fax: Not reported

Region Code:

EMI:

CLASSIC CLEANERS Name: Address: 220 SARATOGA AVENUE SANTA CLARA, CA City,State,Zip:

Year: 1987 County Code: 43 Air Basin: SF Facility ID: 812 Air District Name: BA SIC Code: 7216

BAY AREA AQMD Air District Name: Community Health Air Pollution Info System: Not reported Consolidated Emission Reporting Rule: Not reported

Total Organic Hydrocarbon Gases Tons/Yr: 2 Reactive Organic Gases Tons/Yr: 0 Carbon Monoxide Emissions Tons/Yr: 0 NOX - Oxides of Nitrogen Tons/Yr: 0 SOX - Oxides of Sulphur Tons/Yr: 0 Particulate Matter Tons/Yr: Part. Matter 10 Micrometers and Smllr Tons/Yr:0

Direction Distance

Elevation Site Database(s) EPA ID Number

CLASSIC CLEANERS (Continued)

1004678455

EDR ID Number

Name: CLASSIC CLEANERS
Address: 220 SARATOGA AVENUE
City,State,Zip: SANTA CLARA, CA

 Year:
 1990

 County Code:
 43

 Air Basin:
 SF

 Facility ID:
 8190

 Air District Name:
 BA

 SIC Code:
 7216

Air District Name: BAY AREA AQMD
Community Health Air Pollution Info System: Not reported
Consolidated Emission Reporting Rule: Not reported

Total Organic Hydrocarbon Gases Tons/Yr: 1
Reactive Organic Gases Tons/Yr: 0
Carbon Monoxide Emissions Tons/Yr: 0
NOX - Oxides of Nitrogen Tons/Yr: 0
SOX - Oxides of Sulphur Tons/Yr: 0
Particulate Matter Tons/Yr: 0
Part. Matter 10 Micrometers and Smllr Tons/Yr:0

Name: CLASSIC CLEANERS
Address: 220 SARATOGA AVENUE
City,State,Zip: SANTA CLARA, CA

 Year:
 1995

 County Code:
 43

 Air Basin:
 SF

 Facility ID:
 8190

 Air District Name:
 BA

 SIC Code:
 7216

Air District Name:

Community Health Air Pollution Info System:

Consolidated Emission Reporting Rule:

BAY AREA AQMD

Not reported

Not reported

Total Organic Hydrocarbon Gases Tons/Yr: 1
Reactive Organic Gases Tons/Yr: 0
Carbon Monoxide Emissions Tons/Yr: 0
NOX - Oxides of Nitrogen Tons/Yr: 0
SOX - Oxides of Sulphur Tons/Yr: 0
Particulate Matter Tons/Yr: 0
Part. Matter 10 Micrometers and Smllr Tons/Yr:0

Name:CLASSIC CLEANERSAddress:220 SARATOGA AVENUECity, State, Zip:SANTA CLARA, CA

 Year:
 1996

 County Code:
 43

 Air Basin:
 SF

 Facility ID:
 8190

 Air District Name:
 BA

 SIC Code:
 7216

Air District Name: BAY AREA AQMD
Community Health Air Pollution Info System: Not reported
Consolidated Emission Reporting Rule: Not reported

Total Organic Hydrocarbon Gases Tons/Yr: 1
Reactive Organic Gases Tons/Yr: 0
Carbon Monoxide Emissions Tons/Yr: 0
NOX - Oxides of Nitrogen Tons/Yr: 0
SOX - Oxides of Sulphur Tons/Yr: 0

Direction Distance

EDR ID Number Elevation Site Database(s) **EPA ID Number**

CLASSIC CLEANERS (Continued)

1004678455

Particulate Matter Tons/Yr: Part. Matter 10 Micrometers and Smllr Tons/Yr:0

CLASSIC CLEANERS Address: 220 SARATOGA AVENUE City, State, Zip: SANTA CLARA, CA

1997 Year: County Code: 43 Air Basin: SF Facility ID: 8190 Air District Name: BA SIC Code: 7216

BAY AREA AQMD Air District Name: Community Health Air Pollution Info System: Not reported Consolidated Emission Reporting Rule: Not reported

Total Organic Hydrocarbon Gases Tons/Yr: Reactive Organic Gases Tons/Yr: 0 Carbon Monoxide Emissions Tons/Yr: 0 NOX - Oxides of Nitrogen Tons/Yr: 0 0 SOX - Oxides of Sulphur Tons/Yr: Particulate Matter Tons/Yr: n Part. Matter 10 Micrometers and Smllr Tons/Yr:0

Name: **CLASSIC CLEANERS** Address: 220 SARATOGA AVENUE City,State,Zip: SANTA CLARA, CA

Year: 2005 County Code: 43 Air Basin: SF Facility ID: 8190 Air District Name: BA SIC Code: 7216

Air District Name: **BAY AREA AQMD** Community Health Air Pollution Info System: Not reported Consolidated Emission Reporting Rule: Not reported

Total Organic Hydrocarbon Gases Tons/Yr: 0 Reactive Organic Gases Tons/Yr: 0 Carbon Monoxide Emissions Tons/Yr: 0 NOX - Oxides of Nitrogen Tons/Yr: 0 0 SOX - Oxides of Sulphur Tons/Yr: Particulate Matter Tons/Yr: 0 Part. Matter 10 Micrometers and Smllr Tons/Yr:0

Name: **CLASSIC CLEANERS** Address: 220 SARATOGA AVENUE SANTA CLARA, CA 95050 City,State,Zip:

Year: 2014 County Code: 43 Air Basin: SF Facility ID: 8190 Air District Name: BA SIC Code: 7216

BAY AREA AQMD Air District Name: Community Health Air Pollution Info System: Not reported Consolidated Emission Reporting Rule: Not reported Total Organic Hydrocarbon Gases Tons/Yr: 0.319780874

Reactive Organic Gases Tons/Yr:

Direction Distance

EDR ID Number Elevation Site Database(s) **EPA ID Number**

CLASSIC CLEANERS (Continued)

1004678455

Carbon Monoxide Emissions Tons/Yr: 0 0 NOX - Oxides of Nitrogen Tons/Yr: SOX - Oxides of Sulphur Tons/Yr: 0 Particulate Matter Tons/Yr: Part. Matter 10 Micrometers and Smllr Tons/Yr:0

HAZNET:

CLASSIC CLEANERS Name: Address: 220 SARATOGA AVE City,State,Zip: SANTA CLARA, CA 95050

Year: 2005

GEPAID: CAR000109322

M SCHLUETER, DIR OF PROPERTY Contact:

Telephone: 8584817767 Mailing Name: Not reported

Mailing Address: 11750 Sorrento Valley Rd Mailing City,St,Zip: San Diego, CA 921210000

Gen County: Santa Clara TSD EPA ID: CAT000646117 TSD County: Kings

106.1928 Tons:

CA Waste Code: 611-Contaminated soil from site clean-up

Method: D80-Disposal, Land Fill

Facility County: Santa Clara

CLASSIC CLEANERS Name: 220 SARATOGA AVE Address: City,State,Zip: SANTA CLARA, CA 95050

Year: 2003

GEPAID: CAR000109322

Contact: M SCHLUETER, DIR OF PROPERTY

Telephone: 8584817767 Mailing Name: Not reported

Mailing Address: 11750 Sorrento Valley Rd Mailing City,St,Zip: San Diego, CA 921210000

Santa Clara Gen County: CAT000646117 TSD EPA ID:

TSD County: Kings 4.25 Tons: CA Waste Code:

D80-Disposal, Land Fill Method:

Facility County: Santa Clara

CLASSIC CLEANERS Name: 220 SARATOGA AVE Address: SANTA CLARA, CA 95050 City,State,Zip:

Year: 2003

GEPAID: CAR000109322

M SCHLUETER, DIR OF PROPERTY Contact:

Telephone: 8584817767 Mailing Name: Not reported

Mailing Address: 11750 Sorrento Valley Rd Mailing City, St, Zip: San Diego, CA 921210000

Gen County: Santa Clara CAT000646117 TSD EPA ID:

TSD County: Kings Tons: 1.05

Direction Distance

Elevation Site Database(s) EPA ID Number

CLASSIC CLEANERS (Continued)

1004678455

EDR ID Number

CA Waste Code: 134-Aqueous solution with total organic residues less than 10 percent

Method: T01-Treatment, Tank

Facility County: Santa Clara

Name: CLASSIC CLEANERS
Address: 220 SARATOGA AVE
City,State,Zip: SANTA CLARA, CA 95050

Year: 2001

GEPAID: CAR000109322

Contact: M SCHLUETER, DIR OF PROPERTY

Telephone: 8584817767 Mailing Name: Not reported

Mailing Address: 11750 Sorrento Valley Rd Mailing City, St, Zip: San Diego, CA 921210000

Gen County: Santa Clara
TSD EPA ID: CAD059494310
TSD County: Santa Clara
Tons: 1.75

CA Waste Code: -

Method: H01-Transfer Station

Facility County: Santa Clara

Name: CLASSIC CLEANERS Address: 220 SARATOGA AVE City,State,Zip: SANTA CLARA, CA 95050

Year: 2001

GEPAID: CAR000109322

Contact: M SCHLUETER, DIR OF PROPERTY

Telephone: 8584817767 Mailing Name: Not reported

Mailing Address: 11750 Sorrento Valley Rd Mailing City, St, Zip: San Diego, CA 921210000

Gen County: Santa Clara
TSD EPA ID: CAD059494310
TSD County: Santa Clara
Tons: 0.9174

CA Waste Code: -

Method: D99-Disposal, Other

Facility County: Santa Clara

<u>Click this hyperlink</u> while viewing on your computer to access additional CA_HAZNET: detail in the EDR Site Report.

CERS:

Name: CLASSIC CLEANERS
Address: 220 SARATOGA AVE
City,State,Zip: SANTA CLARA, CA 95050

 Site ID:
 20229

 CERS ID:
 10742911

CERS Description: Chemical Storage Facilities

Coordinates:

Site ID: 20229

Facility Name: Classic Cleaners Env Int Type Code: HMBP

Program ID: 10742911 Coord Name: Not reported

Direction Distance

EDR ID Number Elevation Site Database(s) **EPA ID Number**

CLASSIC CLEANERS (Continued)

1004678455

Ref Point Type Desc: Center of a facility or station.

37.328310 Latitude: Longitude: -121.966100

Affiliation:

Affiliation Type Desc: **CUPA District**

Entity Name: Santa Clara City Fire Dept

Entity Title: Not reported Affiliation Address: 1675 Lincoln Street

Affiliation City: Santa Clara

Affiliation State: CA

Affiliation Country: Not reported Affiliation Zip: 95050 (408) 615-4970 Affiliation Phone:

Affiliation Type Desc: Facility Mailing Address Entity Name: Mailing Address **Entity Title:** Not reported

Affiliation Address: 220 saratoga ave Affiliation City: Santa Clara

Affiliation State: CA

Affiliation Country: Not reported Affiliation Zip: 95050 Affiliation Phone: Not reported

Affiliation Type Desc: Legal Owner Entity Name: zhifeng zhang Entity Title: Not reported Affiliation Address: 220 saratoga ave Affiliation City: santa clara

Affiliation State: CA

Affiliation Country: **United States** Affiliation Zip: 95050

Affiliation Phone: (408) 247-7877

Affiliation Type Desc: Operator **Entity Name:** zhifeng zhang **Entity Title:** Not reported Affiliation Address: Not reported Affiliation City: Not reported Affiliation State: Not reported Affiliation Country: Not reported Affiliation Zip: Not reported (408) 247-7877 Affiliation Phone:

Affiliation Type Desc: **Document Preparer** Entity Name: zhifeng zhang Entity Title: Not reported Affiliation Address: Not reported Affiliation City: Not reported Not reported Affiliation State: Affiliation Country: Not reported Affiliation Zip: Not reported Affiliation Phone: Not reported

Affiliation Type Desc: Parent Corporation Classic Cleaners **Entity Name:**

Direction Distance

EDR ID Number Elevation Site Database(s) **EPA ID Number**

CLASSIC CLEANERS (Continued)

1004678455

Entity Title: Not reported Not reported Affiliation Address: Affiliation City: Not reported Affiliation State: Not reported Affiliation Country: Not reported Affiliation Zip: Not reported Affiliation Phone: Not reported

Affiliation Type Desc: **Environmental Contact**

Entity Name: zhifeng zhang Not reported Entity Title: Affiliation Address: 220 saratoga ave Affiliation City: santa clara

Affiliation State: CA

Affiliation Country: Not reported Affiliation Zip: 95050 Affiliation Phone: Not reported

Affiliation Type Desc: Identification Signer **Entity Name:** zhifeng zhang

Entity Title: owner Affiliation Address: Not reported Affiliation City: Not reported Affiliation State: Not reported Not reported Affiliation Country: Not reported Affiliation Zip: Affiliation Phone: Not reported

CLASSIC CLEANERS Name: Address: 220 SARATOGA AVENUE City,State,Zip: SANTA CLARA, CA 95050-6629

Site ID: 461085 CERS ID: 110001158773

CERS Description: US EPA Air Emission Inventory System (EIS)

Affiliation:

Affiliation Type Desc: **Environmental Contact Entity Name:** OK KYONG LEE

Entity Title: **ENVIRONMENTAL CONTACT**

Affiliation Address: 828 SCOTT BLVD Affiliation City: SANTACLARA

Affiliation State: CA

Affiliation Country: Not reported Affiliation Zip: Not reported Affiliation Phone: Not reported

Affiliation Type Desc: **Environmental Contact**

Entity Name: Toby Yi Entity Title: Manager Not reported Affiliation Address: Affiliation City: Not reported Affiliation State: Not reported Affiliation Country: Not reported Affiliation Zip: Not reported Affiliation Phone: Not reported

Affiliation Type Desc: Operator

Direction Distance

Elevation Site Database(s) **EPA ID Number**

CLASSIC CLEANERS (Continued)

1004678455

EDR ID Number

Entity Name: OK KYONG LEE Entity Title: **OPERATOR** Affiliation Address: 220 SARATOGA AVE

Affiliation City: SANTACLARA

Affiliation State: CA

Affiliation Country: Not reported Affiliation Zip: Not reported Affiliation Phone: Not reported

Affiliation Type Desc: Facility Owner Entity Name: Ok Kyong Lee Entity Title: Owner

Affiliation Address: 220 SARATOGA AVE

Affiliation City: **SANTACLARA**

Affiliation State:

Affiliation Country: Not reported Affiliation Zip: Not reported Affiliation Phone: Not reported

Affiliation Type Desc: **Environmental Contact Entity Name:** VICTORIA MONACO

Entity Title: Not reported

11750 SORRENTO VALLEY ROAD Affiliation Address:

Affiliation City: SANDIEGO

Affiliation State: CA Affiliation Country: Not reported

Affiliation Zip: Not reported Affiliation Phone: Not reported

CLASSIC CLEANERS PRUNERIDGE SHOPPING CENTER Name:

Address: 220 SARATOGA AVE City,State,Zip: SANTA CLARA, CA 95050

Site ID: 216812 SL608592510 CERS ID: CERS Description: Cleanup Program Site

Affiliation:

Affiliation Type Desc: Regional Board Caseworker

MADJID DELKASH - SAN FRANCISCO BAY RWQCB (REGION 2) Entity Name:

Entity Title: Not reported

Affiliation Address: 1515 CLAY ST SUITE 1400

Affiliation City: OAKLAND

Affiliation State:

Affiliation Country: Not reported Affiliation Zip: Not reported Affiliation Phone: Not reported

Direction Distance

EDR ID Number Elevation Site Database(s) **EPA ID Number**

137 ST CLAIRE CADILLAC LUST 1000173882 West **4343 STEVENS CREEK BLVD** HIST LUST CAD007968639

HIST UST 1/4-1/2 SANTA CLARA, CA 95051

0.397 mi. RCRA NonGen / NLR 2098 ft. **FINDS**

ECHO Relative: **EMI**

Higher **HIST CORTESE** Actual: **CERS** 143 ft.

LUST REG 2:

Region:

Facility Id: Not reported Facility Status: Case Closed Case Number: 07S1W16G02f How Discovered: Not reported Leak Cause: Not reported Leak Source: Not reported Date Leak Confirmed: Not reported Oversight Program: LUST

Prelim. Site Assesment Wokplan Submitted: Not reported Preliminary Site Assesment Began: 1/10/1990 Pollution Characterization Began: 11/30/1990 Pollution Remediation Plan Submitted: Not reported Date Remediation Action Underway: Not reported Date Post Remedial Action Monitoring Began: Not reported

LUST SANTA CLARA:

SAINT CLAIRE CADILLAC Name: Address: 4343 STEVENS CREEK BLVD

City,State,Zip: SANTA CLARA, CA Region: SANTA CLARA SCVWD ID: 07S1W16G02F Date Closed: 05/17/1996 EDR Link ID: 07S1W16G02F

LUST:

Name: SAINT CLAIRE CADILLAC Address: 4343 STEVENS CREEK BLVD City, State, Zip: SANTA CLARA, CA 95050 SANTA CLARA COUNTY LOP Lead Agency:

Case Type: LUST Cleanup Site

Geo Track: http://geotracker.waterboards.ca.gov/profile_report.asp?global_id=T0608501154

Global Id: T0608501154 37.323151 Latitude: -121.979199 Longitude:

Completed - Case Closed Status:

Status Date: 05/17/1996 Case Worker: UST RB Case Number: Not reported

Local Agency: SANTA CLARA COUNTY LOP

File Location: All Files are on GeoTracker or in the Local Agency Database

Local Case Number: Not reported Potential Media Affect: Soil Potential Contaminants of Concern: Gasoline Site History: Not reported

LUST:

T0608501154 Global Id:

Direction Distance

EDR ID Number Elevation Site Database(s) **EPA ID Number**

ST CLAIRE CADILLAC (Continued)

1000173882

Contact Type: Regional Board Caseworker Regional Water Board Contact Name:

Organization Name: SAN FRANCISCO BAY RWQCB (REGION 2)

Address: 1515 CLAY ST SUITE 1400

City: OAKLAND Email: Not reported Phone Number: Not reported

Global Id: T0608501154

Contact Type: Local Agency Caseworker UST CASE WORKER Contact Name: SANTA CLARA COUNTY LOP Organization Name: Address: 1555 Berger Drive, Suite 300

City: SAN JOSE Email: Not reported Phone Number: 4089183400

LUST:

Global Id: T0608501154 REMEDIATION Action Type: 01/05/1991 Date: Action: Excavation

Global Id: T0608501154 Action Type: Other 01/07/1991 Date: Action: Leak Reported

Global Id: T0608501154 **RESPONSE** Action Type: Date: 05/17/1996

Action: Other Report / Document

Global Id: T0608501154 **ENFORCEMENT** Action Type: Date: 05/17/1996

Action: Closure/No Further Action Letter

T0608501154 Global Id: Action Type: **ENFORCEMENT** 11/08/1991 Date:

Action: Notice of Responsibility - #39578

LUST:

Global Id: T0608501154

Status: Open - Case Begin Date

01/10/1990 Status Date:

Global Id: T0608501154

Status: Open - Site Assessment

Status Date: 01/10/1990

Global Id: T0608501154

Status: Open - Site Assessment

Status Date: 11/30/1990

Direction Distance

EDR ID Number Elevation Site Database(s) **EPA ID Number**

ST CLAIRE CADILLAC (Continued)

1000173882

Global Id: T0608501154

Completed - Case Closed Status:

05/17/1996 Status Date:

HIST LUST SANTA CLARA:

Saint Claire Cadillac Name: 4343 Stevens Creek Blvd Address:

City: Santa Clara Region: SANTA CLARA Region Code: 2 SCVWD ID: 07S1W16G02 Oversite Agency: SCVWD

1991-01-18 00:00:00 Date Listed: Closed Date: 1996-05-17 00:00:00

HIST UST:

ST CLAIRE MOTOR CO Name: 4343 STEVENS CREEK BLVD Address: City,State,Zip: SANTA CLARA, CA 95050

File Number: 0002092A

URL: http://geotracker.waterboards.ca.gov/ustpdfs/pdf/0002092A.pdf

Region: STATE Facility ID: 00000004173

Facility Type: Other

Other Type: **AUTO DEALERSHIP** Contact Name: FRANK WALT Telephone: 4082441000

ST. CLAIRE MOTOR CO. Owner Name: Owner Address: 4343 STEVENS CREEK BLVD Owner City, St, Zip: SANTA CLARA, CA 95050

Total Tanks: 0004

Tank Num: 001 Container Num: Year Installed: 1965 Tank Capacity: 00001000 **PRODUCT** Tank Used for: Type of Fuel: DIESEL Container Construction Thickness: Not reported Leak Detection: Stock Inventor

002 Tank Num: Container Num: 2 Year Installed: 1978 Tank Capacity: 00002000 **PRODUCT** Tank Used for: Type of Fuel: **UNLEADED** Container Construction Thickness: Not reported Leak Detection: Stock Inventor

Tank Num: 003 Container Num: 3 Year Installed: 1965 Tank Capacity: 00000500 Tank Used for: WASTE

Direction Distance

Elevation Site Database(s) EPA ID Number

ST CLAIRE CADILLAC (Continued)

1000173882

EDR ID Number

Type of Fuel: WASTE OIL
Container Construction Thickness: Not reported
Leak Detection: Visual

Tank Num: 004 Container Num: 4 1965 Year Installed: Tank Capacity: 00000500 Tank Used for: WASTE Type of Fuel: WASTE OIL Container Construction Thickness: Not reported Leak Detection: Visual

Click here for Geo Tracker PDF:

RCRA NonGen / NLR:

Date form received by agency: 2000-12-12 00:00:00.0

Facility name: ST CLAIRE MOTOR COMPANY Facility address: 4343 STEVENS CREEK BLVD

SANTA CLARA, CA 95050

EPA ID: CAD007968639 Mailing address: 3737 FIRST ST

LIVERMORE, CA 94551

Contact: DOUG SHANNON

Contact address: 3737 STEVEN CREEK BLVD

SANTA CLARA, CA 95051

Contact country: US

Contact telephone: 408-244-1000 Contact email: Not reported

EPA Region: 09

Classification: Non-Generator

Description: Handler: Non-Generators do not presently generate hazardous waste

Owner/Operator Summary:

Owner/operator name: NOT REQUIRED Owner/operator address: NOT REQUIRED

NOT REQUIRED, ME 99999

Owner/operator country: Not reported 415-555-1212 Owner/operator telephone: Owner/operator email: Not reported Owner/operator fax: Not reported Owner/operator extension: Not reported Legal status: Private Owner/Operator Type: Operator Owner/Op start date: Not reported Owner/Op end date: Not reported

Owner/operator name: LUCAS DEALERSHIP GROUP

Owner/operator address: NOT REQUIRED

NOT REQUIRED, ME 99999

Owner/operator country: Not reported
Owner/operator telephone: 415-555-1212
Owner/operator email: Not reported
Owner/operator fax: Not reported
Owner/operator extension: Not reported
Legal status: Private

Distance Elevation

Site Database(s) EPA ID Number

ST CLAIRE CADILLAC (Continued)

1000173882

EDR ID Number

Owner/Operator Type: Owner
Owner/Op start date: Not reported
Owner/Op end date: Not reported

Handler Activities Summary:

U.S. importer of hazardous waste: No Mixed waste (haz. and radioactive): No Recycler of hazardous waste: No Transporter of hazardous waste: No Treater, storer or disposer of HW: No Underground injection activity: No On-site burner exemption: Nο Furnace exemption: No Used oil fuel burner: No Used oil processor: No User oil refiner: No Used oil fuel marketer to burner: No Used oil Specification marketer: No Used oil transfer facility: No Used oil transporter: No

Historical Generators:

Date form received by agency: 1996-09-01 00:00:00.0

Site name: ST CLAIRE MOTOR COMPANY Classification: Large Quantity Generator

Violation Status: No violations found

FINDS:

Registry ID: 110009528225

Environmental Interest/Information System

RCRAInfo is a national information system that supports the Resource Conservation and Recovery Act (RCRA) program through the tracking of events and activities related to facilities that generate, transport, and treat, store, or dispose of hazardous waste. RCRAInfo allows RCRA program staff to track the notification, permit, compliance, and corrective action activities required under RCRA.

HAZARDOUS AIR POLLUTANT MAJOR

STATE MASTER

Registry ID: 110055686128

Environmental Interest/Information System

RCRAInfo is a national information system that supports the Resource Conservation and Recovery Act (RCRA) program through the tracking of events and activities related to facilities that generate, transport, and treat, store, or dispose of hazardous waste. RCRAInfo allows RCRA program staff to track the notification, permit, compliance, and corrective action activities required under RCRA.

STATE MASTER

Direction Distance

EDR ID Number Elevation Site Database(s) **EPA ID Number**

ST CLAIRE CADILLAC (Continued)

1000173882

Click this hyperlink while viewing on your computer to access additional FINDS: detail in the EDR Site Report.

ECHO:

Envid: 1000173882 Registry ID: 110055686128

DFR URL: http://echo.epa.gov/detailed-facility-report?fid=110055686128

Envid: 1000173882 110009528225 Registry ID:

DFR URL: http://echo.epa.gov/detailed-facility-report?fid=110009528225

EMI:

ST CLAIRE CADILLAC Name: Address: 4343 STEVENS CREEK BLVD City, State, Zip: SANTA CLARA, CA 95050

Year: 1990 County Code: 43 SF Air Basin: Facility ID: 4602 Air District Name: ВА SIC Code: 7532

BAY AREA AQMD Air District Name: Not reported Community Health Air Pollution Info System: Consolidated Emission Reporting Rule: Not reported

Total Organic Hydrocarbon Gases Tons/Yr: 3 Reactive Organic Gases Tons/Yr: 3 Carbon Monoxide Emissions Tons/Yr: 0 NOX - Oxides of Nitrogen Tons/Yr: 0 SOX - Oxides of Sulphur Tons/Yr: 0 Particulate Matter Tons/Yr: 0 Part. Matter 10 Micrometers and Smllr Tons/Yr:0

ST CLAIRE CADILLAC Name: Address: 4343 STEVENS CREEK BLVD City, State, Zip: SANTA CLARA, CA 95050

Year: 1995 County Code: 43 Air Basin: SF Facility ID: 4602 Air District Name: BA SIC Code: 7532

BAY AREA AQMD Air District Name: Community Health Air Pollution Info System: Not reported Consolidated Emission Reporting Rule: Not reported

Total Organic Hydrocarbon Gases Tons/Yr: 3 Reactive Organic Gases Tons/Yr: 3 0 Carbon Monoxide Emissions Tons/Yr: NOX - Oxides of Nitrogen Tons/Yr: 0 SOX - Oxides of Sulphur Tons/Yr: 0 Particulate Matter Tons/Yr: Part. Matter 10 Micrometers and Smllr Tons/Yr:0

Name: ST CLAIRE CADILLAC Address: 4343 STEVENS CREEK BLVD

Direction Distance

EDR ID Number Elevation Site Database(s) **EPA ID Number**

ST CLAIRE CADILLAC (Continued)

1000173882

City, State, Zip: SANTA CLARA, CA 95050

1996 Year: County Code: 43 Air Basin: SF Facility ID: 4602 Air District Name: BA SIC Code: 7532

BAY AREA AQMD Air District Name: Community Health Air Pollution Info System: Not reported Consolidated Emission Reporting Rule: Not reported

Total Organic Hydrocarbon Gases Tons/Yr: 3 Reactive Organic Gases Tons/Yr: 3 Carbon Monoxide Emissions Tons/Yr: 0 NOX - Oxides of Nitrogen Tons/Yr: 0 SOX - Oxides of Sulphur Tons/Yr: 0 Particulate Matter Tons/Yr: n Part. Matter 10 Micrometers and Smllr Tons/Yr:0

Name: ST CLAIRE CADILLAC 4343 STEVENS CREEK BLVD Address: City,State,Zip: SANTA CLARA, CA 95050

Year: 1997 County Code: 43 Air Basin: SF 4602 Facility ID: Air District Name: ВА SIC Code: 7532

Air District Name: **BAY AREA AQMD** Community Health Air Pollution Info System: Not reported Consolidated Emission Reporting Rule: Not reported

Total Organic Hydrocarbon Gases Tons/Yr: 3 Reactive Organic Gases Tons/Yr: 3 Carbon Monoxide Emissions Tons/Yr: 0 NOX - Oxides of Nitrogen Tons/Yr: 0 SOX - Oxides of Sulphur Tons/Yr: 0 Particulate Matter Tons/Yr: O Part. Matter 10 Micrometers and Smllr Tons/Yr:0

ST CLAIRE CADILLAC Name: 4343 STEVENS CREEK BLVD Address: City,State,Zip: SANTA CLARA, CA 95050

Year: 1998 County Code: 43 SF Air Basin: Facility ID: 4602 Air District Name: BA SIC Code: 7532

BAY AREA AQMD Air District Name: Community Health Air Pollution Info System: Not reported Consolidated Emission Reporting Rule: Not reported

Total Organic Hydrocarbon Gases Tons/Yr: 2 Reactive Organic Gases Tons/Yr: Carbon Monoxide Emissions Tons/Yr: 0 NOX - Oxides of Nitrogen Tons/Yr: 0 SOX - Oxides of Sulphur Tons/Yr: 0 Particulate Matter Tons/Yr: Part. Matter 10 Micrometers and Smllr Tons/Yr:0

Direction Distance

EDR ID Number Elevation Site Database(s) **EPA ID Number**

ST CLAIRE CADILLAC (Continued)

1000173882

ST CLAIRE CADILLAC Name: 4343 STEVENS CREEK BLVD Address: City,State,Zip: SANTA CLARA, CA 95050

Year: 1999 County Code: 43 Air Basin: SF 4602 Facility ID: Air District Name: ВА SIC Code: 7532

Air District Name: BAY AREA AQMD Not reported Community Health Air Pollution Info System: Consolidated Emission Reporting Rule: Not reported

Total Organic Hydrocarbon Gases Tons/Yr: 5 Reactive Organic Gases Tons/Yr: 5 Carbon Monoxide Emissions Tons/Yr: 0 NOX - Oxides of Nitrogen Tons/Yr: 0 SOX - Oxides of Sulphur Tons/Yr: 0 Particulate Matter Tons/Yr: 0 Part. Matter 10 Micrometers and Smllr Tons/Yr:0

Name: ST CLAIRE CADILLAC Address: 4343 STEVENS CREEK BLVD City, State, Zip: SANTA CLARA, CA 95050

Year: 2000 County Code: 43 Air Basin: SF Facility ID: 4602 Air District Name: BA SIC Code: 7532

BAY AREA AQMD Air District Name: Community Health Air Pollution Info System: Not reported Consolidated Emission Reporting Rule: Not reported

Total Organic Hydrocarbon Gases Tons/Yr: Reactive Organic Gases Tons/Yr: 5 Carbon Monoxide Emissions Tons/Yr: 0 NOX - Oxides of Nitrogen Tons/Yr: 0 SOX - Oxides of Sulphur Tons/Yr: 0 Particulate Matter Tons/Yr: Part. Matter 10 Micrometers and Smllr Tons/Yr:0

HIST CORTESE:

edr_fname: SAINT CLAIRE CADILLAC edr_fadd1: 4343 STEVENS CREEK SANTA CLARA, CA City, State, Zip:

Region: **CORTESE** Facility County Code: 43 Reg By: **LTNKA** 43-1164 Reg Id:

CERS:

SAINT CLAIRE CADILLAC Name: 4343 STEVENS CREEK BLVD Address: City, State, Zip: SANTA CLARA, CA 95050

Site ID: 225066 CERS ID: T0608501154

CERS Description: Leaking Underground Storage Tank Cleanup Site

Direction Distance

Elevation Site Database(s) EPA ID Number

ST CLAIRE CADILLAC (Continued)

1000173882

EDR ID Number

Affiliation:

Affiliation Type Desc: Local Agency Caseworker

Entity Name: UST CASE WORKER - SANTA CLARA COUNTY LOP

Entity Title: Not reported

Affiliation Address: 1555 Berger Drive, Suite 300

Affiliation City: SAN JOSE

Affiliation State: CA

Affiliation Country: Not reported Affiliation Zip: Not reported Affiliation Phone: 4089183400

Affiliation Type Desc: Regional Board Caseworker

Entity Name: Regional Water Board - SAN FRANCISCO BAY RWQCB (REGION 2)

Entity Title: Not reported

Affiliation Address: 1515 CLAY ST SUITE 1400

Affiliation City: OAKLAND

Affiliation State: CA

Affiliation Country: Not reported
Affiliation Zip: Not reported
Affiliation Phone: Not reported

Name: ST CLAIRE CADILLAC
Address: 4343 STEVENS CREEK BLVD
City,State,Zip: SANTA CLARA, CA 95051-6937

Site ID: 495887 CERS ID: 110009528225

CERS Description: US EPA Air Emission Inventory System (EIS)

Affiliation:

Affiliation Type Desc: Environmental Contact Entity Name: DOUG SHANNON Entity Title: Not reported

Affiliation Address: 3737 STEVEN CREEK BLVD

Affiliation City: SANTACLARA

Affiliation State: CA

Affiliation Country: Not reported
Affiliation Zip: Not reported
Affiliation Phone: Not reported

Affiliation Type Desc: Local Agency Caseworker

Entity Name: UST CASE WRKR SANTA CLARA CNTY LOP

Entity Title: Not reported

Affiliation Address: 1555 BERGER DRIVENA SUITE 300

Affiliation City: SANJOSE
Affiliation State: Not reported
Affiliation Country: Not reported
Affiliation Zip: Not reported
Affiliation Phone: Not reported

Affiliation Type Desc: Regional Board Caseworker

Entity Name: ZSC SAN FRANCISCO BAY RWQCB REGN 2ND

Entity Title: Not reported

Affiliation Address: 1515 CLAY STREETNA SUITE 1400

Affiliation City: OAKLAND
Affiliation State: Not reported
Affiliation Country: Not reported

Direction Distance

Distance EDR ID Number Elevation Site EDR ID Number Database(s) EPA ID Number

ST CLAIRE CADILLAC (Continued) 1000173882

Affiliation Zip: Not reported Affiliation Phone: Not reported

2

X138 ANDERSON-BEHEL LUST S104162763

West 4355 STEVENS CREEK BLVD HIST LUST N/A

1/4-1/2 SANTA CLARA, CA 95051 HIST CORTESE 0.454 mi. CERS

0.454 mi. 2396 ft. Site 1 of 2 in cluster X

Relative: LUST REG 2: Higher Region:

Actual: Facility Id: Not reported

144 ft. Facility Status: Case Closed
Case Number: 07S1W16F02f
How Discovered: Not reported

How Discovered: Not reported
Leak Cause: Not reported
Leak Source: Not reported
Date Leak Confirmed: Not reported
Oversight Program: LUST

Prelim. Site Assesment Wokplan Submitted:
Preliminary Site Assesment Began:
Pollution Characterization Began:
Not reported
Pollution Remediation Plan Submitted:
Not reported
Date Remediation Action Underway:
Not reported
Date Post Remedial Action Monitoring Began: Not reported

LUST SANTA CLARA:

Name: ANDERSON-BEHEL

Address: 4355 STEVENS CREEK BLVD

City,State,Zip: SANTA CLARA, CA
Region: SANTA CLARA
SCVWD ID: 07S1W16F02F
Date Closed: 03/04/1996
EDR Link ID: 07S1W16F02F

LUST:

Name: ANDERSON-BEHEL

Address: 4355 STEVENS CREEK BLVD
City,State,Zip: SANTA CLARA, CA 95051
Lead Agency: SANTA CLARA COUNTY LOP

Case Type: LUST Cleanup Site

Geo Track: http://geotracker.waterboards.ca.gov/profile_report.asp?global_id=T0608500142

Global Id: T0608500142 Latitude: 37.323149 Longitude: -121.979253

Status: Completed - Case Closed

Status Date: 03/04/1996
Case Worker: UST
RB Case Number: Not reported

Local Agency: SANTA CLARA COUNTY LOP

File Location: All Files are on GeoTracker or in the Local Agency Database

Local Case Number: Not reported

Potential Media Affect: Soil

Potential Contaminants of Concern: Waste Oil / Motor / Hydraulic / Lubricating

Site History: Not reported

MAP FINDINGS Map ID

Direction Distance

EDR ID Number Elevation Site Database(s) **EPA ID Number**

ANDERSON-BEHEL (Continued)

S104162763

LUST:

Global Id: T0608500142

Contact Type: Regional Board Caseworker Contact Name: Regional Water Board

SAN FRANCISCO BAY RWQCB (REGION 2) Organization Name:

1515 CLAY ST SUITE 1400 Address:

OAKLAND City: Email: Not reported Phone Number: Not reported

T0608500142 Global Id:

Contact Type: Local Agency Caseworker Contact Name: **UST CASE WORKER** SANTA CLARA COUNTY LOP Organization Name: Address: 1555 Berger Drive, Suite 300

SAN JOSE City: Email: Not reported Phone Number: 4089183400

LUST:

Global Id: T0608500142 Action Type: REMEDIATION Date: 09/27/1990 Action: Excavation

Global Id: T0608500142 Action Type: Other 01/01/1990 Date: Action: Leak Reported

Global Id: T0608500142 Action Type: **RESPONSE** Date: 03/04/1996

Other Report / Document Action:

Global Id: T0608500142 Action Type: **ENFORCEMENT** Date: 03/04/1996

Closure/No Further Action Letter Action:

Global Id: T0608500142 Action Type: **ENFORCEMENT** Date: 10/16/1995

Action: Notice of Responsibility - #39576

LUST:

Global Id: T0608500142

Open - Case Begin Date Status:

01/01/1990 Status Date:

T0608500142 Global Id:

Open - Site Assessment Status:

Status Date: 05/22/1990

Global Id: T0608500142

Completed - Case Closed Status:

MAP FINDINGS Map ID

Direction Distance

EDR ID Number Elevation Site Database(s) **EPA ID Number**

ANDERSON-BEHEL (Continued)

S104162763

Status Date: 03/04/1996

HIST LUST SANTA CLARA:

Name: Anderson-Behel

Address: 4355 Stevens Creek Blvd

Santa Clara City: SANTA CLARA Region: Region Code: SCVWD ID: 07S1W16F02 Oversite Agency: SCVWD

Date Listed: 1991-02-21 00:00:00 Closed Date: 1996-03-04 00:00:00

HIST CORTESE:

edr_fname: ANDERSON BEHEL 4355 STEVENS CREEK edr fadd1: City,State,Zip: SANTA CLARA, CA 95051

CORTESE Region: Facility County Code: 43 Reg By: **LTNKA** Reg Id: 43-0074

CERS:

Name: ANDERSON-BEHEL

Address: 4355 STEVENS CREEK BLVD City,State,Zip: SANTA CLARA, CA 95051

Site ID: 251213 CERS ID: T0608500142

CERS Description: Leaking Underground Storage Tank Cleanup Site

Affiliation:

Affiliation Type Desc: Local Agency Caseworker

UST CASE WORKER - SANTA CLARA COUNTY LOP Entity Name:

Entity Title: Not reported

Affiliation Address: 1555 Berger Drive, Suite 300

SAN JOSE Affiliation City: Affiliation State: CA Affiliation Country: Not reported

Not reported Affiliation Zip: Affiliation Phone: 4089183400

Regional Board Caseworker Affiliation Type Desc:

Entity Name: Regional Water Board - SAN FRANCISCO BAY RWQCB (REGION 2)

Entity Title: Not reported

Affiliation Address: 1515 CLAY ST SUITE 1400

Affiliation City: OAKLAND Affiliation State: CA

Affiliation Country: Not reported Affiliation Zip: Not reported Affiliation Phone: Not reported

Direction Distance

2424 ft.

129 ft.

Distance Elevation Site EDR ID Number

EDR ID Number

EPA ID Number

139 TEXACO LUST S102438583

East 3500 STEVENS CREEK BLVD HIST LUST N/A

1/4-1/2 SAN JOSE, CA 95117 CUPA Listings 0.459 mi.

Relative: LUST REG 2:

Lower Region: 2
Actual: Facility ld: Not reported

Facility Status: Case Closed
Case Number: 07S1W15L01f
How Discovered: Not reported
Leak Cause: Not reported
Leak Source: Not reported
Date Leak Confirmed: Not reported
Oversight Program: LUST

Prelim. Site Assesment Wokplan Submitted:
Preliminary Site Assesment Began:
Pollution Characterization Began:
Pollution Remediation Plan Submitted:
Date Remediation Action Underway:
Not reported
Date Post Remedial Action Monitoring Began: Not reported

LUST SANTA CLARA:

Name: TEXACO

Address: 3500 STEVENS CREEK BLVD

 City,State,Zip:
 SAN JOSE, CA

 Region:
 SANTA CLARA

 SCVWD ID:
 07S1W15L01F

 Date Closed:
 07/14/2000

 EDR Link ID:
 07S1W15L01F

LUST:

Name: TEXACO

Address: 3500 STEVENS CREEK BLVD
City,State,Zip: SAN JOSE, CA 95117
Lead Agency: SANTA CLARA COUNTY LOP

Case Type: LUST Cleanup Site

Geo Track: http://geotracker.waterboards.ca.gov/profile_report.asp?global_id=T0608524143

Global Id: T0608524143
Latitude: 37.322971
Longitude: -121.960114

Status: Completed - Case Closed

Status Date: 07/14/2000 Case Worker: UST

RB Case Number: Not reported
Local Agency: SANTA CLARA COUNTY LOP

File Location: All Files are on GeoTracker or in the Local Agency Database

Local Case Number: Not reported

Potential Media Affect: Other Groundwater (uses other than drinking water)

Potential Contaminants of Concern: Gasoline Site History: Not reported

LUST:

Global Id: T0608524143

Contact Type: Regional Board Caseworker
Contact Name: Regional Water Board

Organization Name: SAN FRANCISCO BAY RWQCB (REGION 2)

Address: 1515 CLAY ST SUITE 1400

CERS

Direction Distance Elevation

levation Site Database(s) EPA ID Number

TEXACO (Continued) S102438583

City: OAKLAND
Email: Not reported
Phone Number: Not reported

Global Id: T0608524143

Contact Type: Local Agency Caseworker
Contact Name: UST CASE WORKER
Organization Name: SANTA CLARA COUNTY LOP
Address: 1555 Berger Drive, Suite 300

City: SAN JOSE
Email: Not reported
Phone Number: 4089183400

LUST:

 Global Id:
 T0608524143

 Action Type:
 RESPONSE

 Date:
 09/15/1999

Action: Monitoring Report - Quarterly

 Global Id:
 T0608524143

 Action Type:
 Other

 Date:
 01/02/1986

 Action:
 Leak Reported

 Global Id:
 T0608524143

 Action Type:
 RESPONSE

 Date:
 01/21/1999

Action: Other Report / Document

Global Id: T0608524143
Action Type: ENFORCEMENT
Date: 10/13/1992

Action: Notice of Violation - #39571

 Global Id:
 T0608524143

 Action Type:
 ENFORCEMENT

 Date:
 08/01/1999

 Action:
 Staff Letter - #22055

Global Id: T0608524143
Action Type: ENFORCEMENT
Date: 07/14/2000

Action: Closure/No Further Action Letter

LUST:

Global Id: T0608524143

Status: Open - Case Begin Date

Status Date: 01/02/1986

Global Id: T0608524143

Status: Open - Site Assessment

Status Date: 12/05/1990

Global Id: T0608524143

Status: Open - Site Assessment

Status Date: 02/01/1994

Direction Distance

Elevation Site Database(s) EPA ID Number

TEXACO (Continued) S102438583

Global Id: T0608524143

Status: Completed - Case Closed

Status Date: 07/14/2000

HIST LUST SANTA CLARA:

Name: Texaco

Address: 3500 Stevens Creek Blvd

City: San Jose
Region: SANTA CLARA
Region Code: 2
SCVWD ID: 07S1W15L01

Oversite Agency: SCVWD
Date Listed: 1987-01-01 00:00:0

Date Listed: 1987-01-01 00:00:00 Closed Date: 2000-07-14 00:00:00

CUPA SANTA CLARA:

Name: 7-ELEVEN INC. STORE #25834
Address: 3500 STEVENS CREEK BL
City,State,Zip: SAN JOSE, CA 95117
Region: SANTA CLARA

PE#: Not reported

Program Description: HMBP FACILITY, 1-3 CHEMICALS

 Latitude:
 37.32294

 Longitude:
 -121.96014

 Record ID:
 PR0432304

 Facility ID:
 FA0288296

HIST CORTESE:

edr_fname: TEXACO

edr_fadd1: 3500 STEVENS CREEK City,State,Zip: SAN JOSE, CA 95117

Region: CORTESE Facility County Code: 43
Reg By: LTNKA

Reg Id: 43-1450

CERS:

Name: TEXACO

Address: 3500 STEVENS CREEK BLVD

City, State, Zip: SAN JOSE, CA 95117

Site ID: 189973 CERS ID: 70608524143

CERS Description: Leaking Underground Storage Tank Cleanup Site

Affiliation:

Affiliation Type Desc: Local Agency Caseworker

Entity Name: UST CASE WORKER - SANTA CLARA COUNTY LOP

Entity Title: Not reported

Affiliation Address: 1555 Berger Drive, Suite 300

Affiliation City: SAN JOSE Affiliation State: CA

Affiliation Country: Not reported Affiliation Zip: Not reported Affiliation Phone: 4089183400

Direction Distance

Distance Elevation Site EDR ID Number Database(s) EPA ID Number

TEXACO (Continued) S102438583

Affiliation Type Desc: Regional Board Caseworker

Entity Name: Regional Water Board - SAN FRANCISCO BAY RWQCB (REGION 2)

Entity Title: Not reported

Affiliation Address: 1515 CLAY ST SUITE 1400

Affiliation City: OAKLAND
Affiliation State: CA

Affiliation Country: Not reported Affiliation Zip: Not reported Affiliation Phone: Not reported

Y140 BP #11211 LUST S103992301

SW 590 SARATOGA AVE CERS HAZ WASTE N/A

1/4-1/2 SAN JOSE, CA 95129 CERS TANKS

0.461 mi.
2436 ft. Site 1 of 3 in cluster Y

Relative:

HAZMAT

CERS

Higher
Actual: LUST SANTA CLARA:

155 ft. Name: CONOCOPHILLIPS #11211

 Address:
 590 SARATOGA AVE

 City,State,Zip:
 SAN JOSE, CA

 Region:
 SANTA CLARA

 SCVWD ID:
 07S1W16Q04F

 Date Closed:
 02/09/2006

 EDR Link ID:
 07S1W16Q04F

Name: BP #11211

 Address:
 590 SARATOGA AVE

 City, State, Zip:
 SAN JOSE, CA

 Region:
 SANTA CLARA

 SCVWD ID:
 07S1W16Q02F

 Date Closed:
 08/01/2000

 EDR Link ID:
 07S1W16Q02F

LUST:

Name: CONOCOPHILLIPS #11211
Address: 590 SARATOGA AVENUE
City,State,Zip: SAN JOSE, CA 95129
Lead Agency: SANTA CLARA COUNTY LOP

Case Type: LUST Cleanup Site

Geo Track: http://geotracker.waterboards.ca.gov/profile_report.asp?global_id=T0608535386

Global Id: T0608535386

Latitude: 37.3161647917807

Longitude: -121.975386142731

Status: Completed - Case Closed

Status Date: 02/09/2006
Case Worker: Not reported
RB Case Number: Not reported
Local Agency: Not reported

File Location: All Files are on GeoTracker or in the Local Agency Database

Local Case Number: 07S1W16Q04f

Potential Media Affect: Aquifer used for drinking water supply

Potential Contaminants of Concern: Gasoline
Site History: Not reported

Distance

Elevation Site Database(s) EPA ID Number

BP #11211 (Continued) S103992301

LUST:

Global Id: T0608535386

Contact Type: Regional Board Caseworker
Contact Name: Regional Water Board

Organization Name: SAN FRANCISCO BAY RWQCB (REGION 2)

Address: 1515 CLAY ST SUITE 1400

City: OAKLAND
Email: Not reported
Phone Number: Not reported

LUST:

 Global Id:
 T0608535386

 Action Type:
 RESPONSE

 Date:
 03/17/2005

Action: Other Report / Document

 Global Id:
 T0608535386

 Action Type:
 RESPONSE

 Date:
 01/21/2005

Action: Other Report / Document

 Global Id:
 T0608535386

 Action Type:
 ENFORCEMENT

 Date:
 09/16/2003

Action: Notice of Responsibility - #42151

 Global Id:
 T0608535386

 Action Type:
 ENFORCEMENT

 Date:
 03/19/2004

Action: Staff Letter - #43426

Global Id: T0608535386
Action Type: ENFORCEMENT
Date: 05/05/2004

Action: Staff Letter - #43795

 Global Id:
 T0608535386

 Action Type:
 ENFORCEMENT

 Date:
 08/09/2004

 Action:
 Staff Letter - #44573

 Global Id:
 T0608535386

 Action Type:
 ENFORCEMENT

 Date:
 11/10/2005

 Action:
 Staff Letter

 Global Id:
 T0608535386

 Action Type:
 ENFORCEMENT

 Date:
 02/09/2006

Action: Closure/No Further Action Letter

Global Id: T0608535386
Action Type: RESPONSE
Date: 06/30/2004

Action: Other Report / Document

MAP FINDINGS Map ID

Direction Distance

EDR ID Number Elevation Site Database(s) **EPA ID Number**

BP #11211 (Continued) S103992301

Global Id: T0608535386 REMEDIATION Action Type: 06/10/2004 Date: Action: Not reported

Global Id: T0608535386 Action Type: Other Date: 07/31/2003 Action: Leak Reported

Global Id: T0608535386 **RESPONSE** Action Type: Date: 08/06/2004

Action: Soil and Water Investigation Report

Global Id: T0608535386 **RESPONSE** Action Type: 11/09/2004 Date:

Action: Monitoring Report - Quarterly

Global Id: T0608535386 **RESPONSE** Action Type: Date: 09/16/2003

Action: Other Report / Document

Global Id: T0608535386 Action Type: **RESPONSE** Date: 10/29/2004

Action: Other Report / Document

Global Id: T0608535386 Action Type: **RESPONSE** Date: 04/20/2005

Action: Other Report / Document

Global Id: T0608535386 Action Type: **RESPONSE** Date: 09/10/2003

Other Report / Document Action:

T0608535386 Global Id: Action Type: **RESPONSE** Date: 08/04/2004

Soil and Water Investigation Report Action:

Global Id: T0608535386 Action Type: **RESPONSE** Date: 01/06/2006

Action: Well Destruction Report

T0608535386 Global Id: Action Type: **RESPONSE** 04/23/2003 Date:

Action: Other Report / Document

Global Id: T0608535386 Action Type: **RESPONSE**

Direction Distance

Elevation Site Database(s) EPA ID Number

BP #11211 (Continued) S103992301

Date: 05/07/2004

Action: Soil and Water Investigation Workplan

Global Id: T0608535386
Action Type: RESPONSE
Date: 07/31/2003

Action: Soil and Water Investigation Report

 Global Id:
 T0608535386

 Action Type:
 RESPONSE

 Date:
 07/31/2003

Action: Unauthorized Release Form

Global Id: T0608535386
Action Type: RESPONSE
Date: 10/13/2004

Action: Monitoring Report - Quarterly

 Global Id:
 T0608535386

 Action Type:
 RESPONSE

 Date:
 06/30/2004

Action: Other Report / Document

 Global Id:
 T0608535386

 Action Type:
 RESPONSE

 Date:
 12/26/2002

 Action:
 Correspondence

 Global Id:
 T0608535386

 Action Type:
 RESPONSE

 Date:
 05/04/2005

Action: Monitoring Report - Quarterly

 Global Id:
 T0608535386

 Action Type:
 RESPONSE

 Date:
 03/19/2004

Action: Other Report / Document

Global Id: T0608535386
Action Type: RESPONSE
Date: 04/30/2004

Action: Other Report / Document

LUST:

Global Id: T0608535386

Status: Open - Case Begin Date

Status Date: 04/23/2003

Global Id: T0608535386

Status: Open - Site Assessment

Status Date: 04/23/2003

Global Id: T0608535386

Status: Open - Verification Monitoring

Status Date: 06/10/2004

Global Id: T0608535386

Direction Distance

Elevation Site Database(s) EPA ID Number

BP #11211 (Continued) \$103992301

Status: Completed - Case Closed

Status Date: 02/09/2006

Name: BP #11211

Address: 590 SARATOGA AVE
City,State,Zip: SAN JOSE, CA 95129
Lead Agency: SANTA CLARA COUNTY LOP

Case Type: LUST Cleanup Site

Geo Track: http://geotracker.waterboards.ca.gov/profile_report.asp?global_id=T0608502125

Global Id: T0608502125

Latitude: 37.3161306610931

Longitude: -121.97517156601

Status: Completed - Case Closed

Status Date: 08/01/2000
Case Worker: UST
RB Case Number: Not reported

Local Agency: SANTA CLARA COUNTY LOP

File Location: All Files are on GeoTracker or in the Local Agency Database

Local Case Number: Not reported
Potential Media Affect: Soil
Potential Contaminants of Concern: Diesel
Site History: Not reported

LUST:

Global Id: T0608502125

Contact Type: Regional Board Caseworker
Contact Name: Regional Water Board

Organization Name: SAN FRANCISCO BAY RWQCB (REGION 2)

Address: 1515 CLAY ST SUITE 1400

City: OAKLAND
Email: Not reported
Phone Number: Not reported

Global Id: T0608502125

Contact Type: Local Agency Caseworker
Contact Name: UST CASE WORKER
Organization Name: SANTA CLARA COUNTY LOP
Address: 1555 Berger Drive, Suite 300

City: SAN JOSE
Email: Not reported
Phone Number: 4089183400

LUST:

 Global Id:
 T0608502125

 Action Type:
 ENFORCEMENT

 Date:
 01/23/2003

Action: 13267 Requirement

 Global Id:
 T0608502125

 Action Type:
 ENFORCEMENT

 Date:
 05/14/2003

 Action:
 13367 Requirement

Action: 13267 Requirement

 Global Id:
 T0608502125

 Action Type:
 RESPONSE

 Date:
 07/31/2003

Direction Distance Elevation

Elevation Site Database(s) EPA ID Number

BP #11211 (Continued) S103992301

Action: Soil and Water Investigation Report

 Global Id:
 T0608502125

 Action Type:
 RESPONSE

 Date:
 08/13/2003

Action: Soil and Water Investigation Report

Global Id: T0608502125
Action Type: RESPONSE
Date: 04/25/2003

Action: Soil and Water Investigation Workplan

 Global Id:
 T0608502125

 Action Type:
 ENFORCEMENT

 Date:
 03/20/2003

 Action:
 13267 Requirement

 Global Id:
 T0608502125

 Action Type:
 ENFORCEMENT

 Date:
 12/26/2002

 Action:
 13267 Requirement

Global Id: T0608502125
Action Type: RESPONSE
Date: 06/17/2003

Action: Email Correspondence

 Global Id:
 T0608502125

 Action Type:
 RESPONSE

 Date:
 01/09/2003

 Action:
 Correspondence

 Global Id:
 T0608502125

 Action Type:
 RESPONSE

 Date:
 06/03/2005

Action: Other Report / Document

 Global Id:
 T0608502125

 Action Type:
 ENFORCEMENT

 Date:
 04/23/2003

Action: Email Correspondence

 Global Id:
 T0608502125

 Action Type:
 Other

 Date:
 07/08/1998

 Action:
 Leak Reported

Global Id: T0608502125
Action Type: ENFORCEMENT
Date: 09/24/1998

Action: Notice of Responsibility - #39585

LUST:

Global Id: T0608502125

Status: Open - Case Begin Date

Status Date: 10/11/1994

Direction Distance

Elevation Site Database(s) EPA ID Number

BP #11211 (Continued) \$103992301

Global Id: T0608502125

Status: Open - Site Assessment

Status Date: 10/11/1994

Global Id: T0608502125

Status: Completed - Case Closed

Status Date: 08/01/2000

CERS HAZ WASTE:

Name: SARATOGA AVENUE 76 Address: 590 SARATOGA AV City,State,Zip: SAN JOSE, CA 95129

Site ID: 65237 CERS ID: 10354285

CERS Description: Hazardous Waste Generator

CERS TANKS:

Name: SARATOGA AVENUE 76
Address: 590 SARATOGA AV
City,State,Zip: SAN JOSE, CA 95129

Site ID: 65237 CERS ID: 10354285

CERS Description: Underground Storage Tank

CUPA SANTA CLARA:

Name: SARATOGA AVENUE 76
Address: 590 SARATOGA AV
City,State,Zip: SAN JOSE, CA 95129
Region: SANTA CLARA

PE#: 2202

Program Description: GENERATES < 100 KG/YR

 Latitude:
 37.316237

 Longitude:
 -121.975426

 Record ID:
 PR0393334

 Facility ID:
 FA0266406

Name: SARATOGA AVENUE 76
Address: 590 SARATOGA AV
City,State,Zip: SAN JOSE, CA 95129
Region: SANTA CLARA
PE#: Not reported

Program Description: HMBP FACILITY, 1-3 CHEMICALS

 Latitude:
 37.316237

 Longitude:
 -121.975426

 Record ID:
 PR0398173

 Facility ID:
 FA0266406

Name: SARATOGA AVENUE 76
Address: 590 SARATOGA AV
City,State,Zip: SAN JOSE, CA 95129
Region: SANTA CLARA

PE#: 2399

Program Description: UNDERGROUND STORAGE TANK PROGRAM RECORD

Latitude: 37.316237 Longitude: -121.975426

Direction

Elevation Site Database(s) EPA ID Number

BP #11211 (Continued) \$103992301

Record ID: PR0398172
Facility ID: FA0266406

HIST CORTESE:

edr_fname: BP

edr_fadd1: 590 SARATOGA City,State,Zip: SAN JOSE, CA 95129

Region: CORTESE Facility County Code: 43

Reg By: LTNKA Reg Id: 43-2312

SAN JOSE HAZMAT:

Name: SARATOGA 76 Address: 590 SARATOGA AV City,State,Zip: SAN JOSE, CA 95129

Region: SAN JOSE File Num: 401874

Class: Gasoline Station

CERS:

Name: SARATOGA AVENUE 76 Address: 590 SARATOGA AV City,State,Zip: SAN JOSE, CA 95129

Site ID: 65237 CERS ID: 10354285

CERS Description: Chemical Storage Facilities

Violations:

Site ID: 65237

Site Name: SARATOGA AVENUE 76

Violation Date: 06-10-2015

Citation: 23 CCR 16 2636(f) - California Code of Regulations, Title 23, Chapter

16, Section(s) 2636(f)

Violation Description: Failure to continuously monitor the interstitial space of the tank,

piping and/or sumps sump such that the leak detection activates an

audible/visual alarm when a leak is detected.

Violation Notes: Returned to compliance on 07/08/2015. The 87 tank annular space sensor

was not functioning properly during testing. The UST service technician was replacing the sensor (like for like) at the end of the inspection. Within 30 days, provide test results showing the new line

leak detector functions properly.

Violation Division: Santa Clara County Environmental Health

Violation Program: UST Violation Source: CERS

Site ID: 65237

Site Name: SARATOGA AVENUE 76

Violation Date: 05-20-2016

Citation: 23 CCR 16 2636(f)(2) - California Code of Regulations, Title 23,

Chapter 16, Section(s) 2636(f)(2)

Violation Description: Failure of the pressurized piping to meet one or more of the following

requirements: monitored at least hourly with the capability of detecting a release of 3.0 gallons per hour, and will restrict the flow of product through the piping or trigger an alarm when a release

occurs.

Distance EDR ID Number Elevation Site EDR ID Number Database(s) EPA ID Number

BP #11211 (Continued) \$103992301

Violation Notes: Returned to compliance on 05/20/2016.

The

mechanical line leak detector (MLLD) for 87 product piping failed to detect a leak upon initial testing today. This MLLD was adjusted and retested. Following adjustment, the MLLD passed functional testing, triggering slow flow during dispensing. VIOLATION CORRECTED. NO

FURTHER ACTION REQUIRED FOR THIS VIOLATION.

Violation Division: Santa Clara County Environmental Health

Violation Program: UST Violation Source: CERS

Site ID: 65237

Site Name: SARATOGA AVENUE 76

Violation Date: 05-22-2017

Citation: HSC 6.7 25293 - California Health and Safety Code, Chapter 6.7,

Section(s) 25293

Violation Description: Failure to maintain UST records of monitoring, testing, repairing, and

closure in sufficient detail to enable the CUPA to determine whether

the UST systems are in compliance.

Violation Notes: Returned to compliance on 07/18/2017. Alarm history report and DUSTO

inspection report indicated that a 3/23/2017 L-11 89 annular space alarm occurred due to maintenance work that was performed on the system. Operator could not find any maintenance records associated with this work. It was not determined if the work on the system involved only test boot replacement and/or penetration fitting

replacement at the UDCs. No permit was found for repair work. Provide a copy of the paperwork in order to determine what type of maintenance

was performed.

Violation Division: Santa Clara County Environmental Health

Violation Program: UST Violation Source: CERS

Site ID: 65237

Site Name: SARATOGA AVENUE 76

Violation Date: 06-10-2015

Citation: 23 CCR 16 2715 - California Code of Regulations, Title 23, Chapter 16,

Section(s) 2715

Violation Description: The owner/operator has failed to comply with one or more of the

following: to maintain a copy of the designated operator monthly inspections for the last 12 months and/or maintain a list of trained employees on-site or off-site at a readily available location, if

approved by the CUPA.

Violation Notes: Returned to compliance on 07/08/2015. The Designated Operator monthly

inspection reports from July 2014-April 2015 were not available for review. The monthly inspection for May 2015 was performed and

documented today by Nik Zagarov, the new Designated Operator. Within 30 days, provide copies of the Designated Operator monthly inspection

reports for July 2014-April 2015.

Violation Division: Santa Clara County Environmental Health

Violation Program: UST Violation Source: CERS

Site ID: 65237

Site Name: SARATOGA AVENUE 76

Violation Date: 05-22-2017

Citation: 23 CCR 16 2637 - California Code of Regulations, Title 23, Chapter 16,

Distance **EDR ID Number** Elevation **EPA ID Number** Site Database(s)

BP #11211 (Continued) S103992301

Section(s) 2637

Violation Description: Failure to conduct secondary containment testing, or one or more of

> the following requirements: Perform the test within six months of installation and every 36 months thereafter. Use a procedure that demonstrates the system works as well as at installation. Use applicable manufacturer guidelines, industry codes, engineering standard, or professional engineer approval. Performed by a certified

service technician or a licensed tank tester.

Violation Notes: Returned to compliance on 07/18/2017. Secondary containment testing

> was performed on 5/20/2016 and 6/3/2016. The following secondary containment failures were observed and documented on your 6/3/2016 inspection report: 89 tank annular space, 87 piping, 89 piping, and 91 piping. No subsequent SB-989 Testing Documentation has been found since 6/3/2016. Ensure that troubleshooting has been performed, any required permits obtained with our office, repairs made, and testing

performed within 30 days.

Santa Clara County Environmental Health Violation Division:

Violation Program: UST Violation Source: **CERS**

Site ID: 65237

Site Name: **SARATOGA AVENUE 76**

Violation Date: 05-20-2014

Citation: HSC 6.75 25299.30-25299.34 - California Health and Safety Code,

Chapter 6.75, Section(s) 25299.30-25299.34

Violation Description: Failure to submit and maintain complete and current Certification of

Financial Responsibility or other mechanism of financial assurance.

Violation Notes: Returned to compliance on 07/08/2015. THE CFO LETTER CERTIFYING THE

ASSET REQUIREMENTS ARE MET IS NOT AVAILABLE. THIS SHALL BE SUBMITTED INTO THE CALIFORNIA ENVIRONMENTAL REPORTING SYSTEM (CERS), REPLACING

THE OUT OF DATE CFO LETTER THAT IS THERE NOW.

Violation Division: Santa Clara County Environmental Health

Violation Program: UST Violation Source: **CERS**

Site ID: 65237

SARATOGA AVENUE 76 Site Name:

Violation Date: 05-22-2018

Citation: 23 CCR 16 2641(h) - California Code of Regulations, Title 23, Chapter

16, Section(s) 2641(h)

Violation Description: Failure to have an approved UST Monitoring Plan.

Your UST Monitoring Plan submitted on 5/20/2018 is inaccurate. The Violation Notes:

tank annular sensor model numbers for the 89 and 91 fuel tanks should end in -407 instead of -409. Revise this information in your UST

monitoring plan and electronically re-submit on CERS.

Violation Division: Santa Clara County Environmental Health

Violation Program: UST Violation Source: **CERS**

Site ID: 65237

Site Name: **SARATOGA AVENUE 76**

Violation Date: 06-10-2015

23 CCR 16 2636(f)(2) - California Code of Regulations, Title 23, Citation:

Chapter 16, Section(s) 2636(f)(2)

Violation Description: Failure of the pressurized piping to meet one or more of the following

requirements: monitored at least hourly with the capability of detecting a release of 3.0 gallons per hour, and will restrict the

Distance EDR ID Number
Elevation Site EPA ID Number

BP #11211 (Continued) \$103992301

flow of product through the piping or trigger an alarm when a release

occurs.

Violation Notes: Returned to compliance on 07/08/2015. The 87 line leak detector failed

functional testing. The UST service technician made adjustments to the line leak detector and retested it. The line leak detector passed the

retest. No further action is required.

Violation Division: Santa Clara County Environmental Health

Violation Program: UST Violation Source: CERS

Site ID: 65237

Site Name: SARATOGA AVENUE 76

Violation Date: 05-20-2016

Citation: 22 CCR 12 66262.12 - California Code of Regulations, Title 22, Chapter

12, Section(s) 66262.12

Violation Description: Failure to obtain and/or maintain an Active EPA ID.

Violation Notes: Returned to compliance on 06/16/2016.

______Your current EPA ID number, CAL000348960, is inactive. Complete and submit

DTSC Form 1358 to the state (DTSC) to reactivate your EPA ID number.

(Form 1358 provided today).

Violation Division: Santa Clara County Environmental Health

Violation Program: HW
Violation Source: CERS

Site ID: 65237

Site Name: SARATOGA AVENUE 76

Violation Date: 05-20-2016

Citation: 23 CCR 16 2665 - California Code of Regulations, Title 23, Chapter 16,

Section(s) 2665

Violation Description: Failure to comply with one or more of the following: failure to

install a spill bucket, have a functional drain valve or other method for the removal of liquid from the spill bucket/spill container,

and/or be resistant to galvanic corrosion.

Violation Notes: Returned to compliance on 05/20/2016.

_____ The spill

container (aka spill bucket) for the 87 product tank failed the initial hydrostatic test today. Service Technicians determined that the drain valve was leaking into the tank. The drain valve was replaced and the spill bucket was retested. Following replacement of

the drain valve, the spill bucket passed hydrostatic testing.

VIOLATION CORRECTED. NO FURTHER ACTION REQUIRED FOR THIS VIOLATION.

Violation Division: Santa Clara County Environmental Health

Violation Program: UST Violation Source: CERS

Site ID: 65237

Site Name: SARATOGA AVENUE 76

Violation Date: 05-20-2016

Citation: 23 CCR 16 2641(a) - California Code of Regulations, Title 23, Chapter

16, Section(s) 2641(a)

Violation Description: Failure of sensor to be located in the proper position/location.

Violation Notes: Returned to compliance on 05/20/2016.

______ Upon

initial discovery on 5/20/2016, the sensor monitoring 89 product

Distance EDR ID Number Elevation Site EDR ID Number Database(s) EPA ID Number

BP #11211 (Continued) \$103992301

piping within the STP sump (sensor# L12, model# 794380-208) was tilted to an angle of approximately 45 degrees and was placed at a location away from the pipe opening and up near the top of the tank ridge (not at the lowest part of the sump). Service Technician, Robert Neimeyer, relocated this sensor to the low point in this sump adjacent to the pipe opening and positioned it in an upright, vertical position.

VIOLATION CORRECTED. NO FURTHER ACTION REQUIRED FOR THIS VIOLATION.

Violation Division: Santa Clara County Environmental Health

Violation Program: UST Violation Source: CERS

Site ID: 65237

Site Name: SARATOGA AVENUE 76

Violation Date: 06-10-2015

Citation: HSC 6.75 25299.30-25299.34 - California Health and Safety Code,

Chapter 6.75, Section(s) 25299.30-25299.34

Violation Description: Failure to submit and maintain complete and current Certification of

Financial Responsibility or other mechanism of financial assurance.

Returned to compliance on 07/08/2015. The CFO letter is missing par

Violation Notes: Returned to compliance on 07/08/2015. The CFO letter is missing part of the required wording that states the financial responsibility

covers \$5000.00 per occurrence. Update the CFO letter and resubmit via

the CERS website. A sample CFO letter was provided.

Violation Division: Santa Clara County Environmental Health

Violation Program: UST Violation Source: CERS

Site ID: 65237

Site Name: SARATOGA AVENUE 76

Violation Date: 06-10-2015

Citation: 23 CCR 16 2665 - California Code of Regulations, Title 23, Chapter 16,

Section(s) 2665

Violation Description: Failure to comply with one or more of the following: failure to

install a spill bucket, have a functional drain valve or other method for the removal of liquid from the spill bucket/spill container,

and/or be resistant to galvanic corrosion.

Violation Notes: Returned to compliance on 06/26/2015. The 91 spill bucket failed

testing. Within 30 days, submit a permit application to replace the

defective spill bucket.

Violation Division: Santa Clara County Environmental Health

Violation Program: UST Violation Source: CERS

Evaluation:

Eval General Type: Compliance Evaluation Inspection

Eval Date: 05-20-2014 Violations Found: Yes

Eval Type: Routine done by local agency

Eval Notes: ON SITE FOR 2014 UST MONITORING SYSTEM CERTIFICATION SANTOSH AGRAWAL,

SARATOGA AVENUE 76, VICE-PRESIDENT, ON SITE TO PROVIDE FACILITY ACCESS AND RECORDS REVIEW durga.agarwal@gmail.com ANEIL CHAND, Pinnacle Fuel Compliance, UST SERVICE TECH ON SITE TO CONDUCT UST MONITORING CERT. ICC #5119959-UT EXP. 6/16/2014 VEEDER-ROOT # A21873 EXP. 3/9/2016 VMI# 2307 EXP. 12/10/2015 NO UST INFORMATION IN CERS, ALL HARD COPY ON SITE AS IN 2013. RECEIVED 2013 UST SB-989 TEST REPORT, SCANNED, TO BE FILED IN E-DOCS. OK SYSTEM SET-UP AND ALARM HISTORY PROVIDED, DUSTO REPORTD REVIEWED, DUSTO, ANIEL CHAND, OK FINANCIAL RESPONSIBILITY, THE CFO

Distance EDR ID Number Elevation Site EDR ID Number Database(s) EPA ID Number

BP #11211 (Continued) S103992301

LETTER CERTIFYING THE ASSET REQUIREMENTS ARE MET IS NOT AVAILABLE. THIS SHALL BE SUBMITTED. SEE VIOLATION. VEEDER-ROOT PANEL WAS FOUND WITH POWER (GREEN) AND WARNING (YELLOW) LIGHTS NOT OPERATIONAL. UST SERVICE TECH REPLACED BULBS, OK BATTERY REPLACED, SPILL BUCKETS IN

SUMP, TEST START, MEASURED, 60 MINUTES, OK SESOR [Truncated]

Eval Division: Santa Clara County Environmental Health

Eval Program: UST Eval Source: CERS

Eval General Type: Compliance Evaluation Inspection

Eval Date: 05-20-2016

Violations Found: No

Eval Type: Routine done by local agency

Eval Notes: Routine Hazardous Materials Business Plan (HMBP) inspection performed

today. CERS ID# 10354285 A CERS submittal for HMBP reporting was made on 4/24/2016. Hazardous materials observed: -Unleaded gasoline (3 x

USTs, 32,000 gallons)

Eval Division: Santa Clara County Environmental Health

Eval Program: HMRRP Eval Source: CERS

Eval General Type: Other/Unknown Eval Date: 05-20-2016

Violations Found: No

Eval Type: Other, not routine, done by local agency

Eval Notes:

On site to observe Secondary Containment Testing (SB989) performed today by SUTS Superior Underground Tank Service, Inc. Technicians John Sutfin and Robert Neimeyer (For Mr. Neimeyer: ICC# 5248067-UT Exp. 9/3/17, Veeder Root (VR) #A28360 Level 4 Technician Exp. 12/6/17). The

9/3/17, Veeder Root (VR) #A28360 Level 4 Technician Exp. 12/6/17). The underground storage tank (UST) system is comprised of three (3) double walled fiberglass motor vehicle fuel tanks (One 12,000 gallon tank storing regular-87 unleaded gasoline, one 10,000 gallon tank storing midgrade-89 unleaded gasoline, and one 10,000 gallon tank storing premium-91 unleaded gasoline). Piping is double walled fiberglass. UST system has four (4) dispensers. Per information reported to CERS on 5/19/2016, all three tanks were installed on 1/1/1990. ***INCOMPLETE TEST (SEE COMMENTS BELOW)*** Components subject to SB989 testing are

as follows: -3 UST Annular spaces -3 STP Sumps -4 Under Dispenser Containment (UDC) pans -3 Product Piping Runs (secondary piping): *87

Product [Truncated]

Eval Division: Santa Clara County Environmental Health

Eval Program: UST Eval Source: CERS

Eval General Type: Compliance Evaluation Inspection

Eval Date: 05-20-2016

Violations Found: Yes

Eval Type: Routine done by local agency

Eval Notes: A Monitoring System Equipment Certification was performed today by

SUTS Superior Underground Tank Service, Inc. Technician Robert
Neimeyer (ICC# 5248067-UT Exp. 9/3/17, Veeder Root (VR) #A28360 Level
4 Technician Exp. 12/6/17, VMI MLLD #1770 Exp. 5/19/18, VMI LDT-890
Tester #1771 Exp. 5/19/18). The underground storage tank (UST) system
is comprised of three (3) double walled fiberglass motor vehicle fuel
tanks (One 12,000 gallon tank storing regular-87 unleaded gasoline,
one 10,000 gallon tank storing midgrade-89 unleaded gasoline, and one
10,000 gallon tank storing premium-91 unleaded gasoline). Piping is

Distance EDR ID Number
Elevation Site EPA ID Number

BP #11211 (Continued) \$103992301

double walled fiberglass. Per information reported to CERS on 5/19/2016, all three tanks were installed on 1/1/1990. Components tested today, 5/20/2016: -3 UST Annular space sensors (VR-409) -3 STP Sump sensors (VR-208); Positive Shutdown (PS) of pumps observed -4 Under Dispenser Containment (UDC) pan sensors (VR-321); PS -3

Mechanical Line Leak Detectors (MLLD; [Truncated]

Eval Division: Santa Clara County Environmental Health

Eval Program: UST Eval Source: CERS

Eval General Type: Compliance Evaluation Inspection

Eval Date: 05-20-2016 Violations Found: Yes

Eval Type: Routine done by local agency

Eval Notes: Routine Hazardous Waste Generator inspection performed today. EPA ID#

CAL000348960 (Inactive) *This business includes a gas station and smog test only center (no auto repair takes place on site). No hazardous waste was observed on site. No hazardous waste disposal documentation was observed. According to Mr. Agarwal, no waste shipments have occurred within the past three years. Wastes that may potentially be generated at this business include flammable solids, such as spent absorbent, flammable liquids, spent fuel filters, hoses and nozzles, and universal waste. One empty 20 gallon drum, labeled as Hazardous Waste "water and gasoline", is observed in the smog shop area. Mr. Agarwal stated that it is there in case it is needed. According to Mr.

Agarwal, fuel filters from dispensers are changed and managed by Island Equipment Company. *Note: At least four dispenser hoses appear to need replacement based on degradation. Manage these hoses as

hazardous waste [Truncated]

Eval Division: Santa Clara County Environmental Health

Eval Program: HW
Eval Source: CERS

Eval General Type: Compliance Evaluation Inspection

Eval Date: 05-22-2017 Violations Found: Yes

Eval Type: Routine done by local agency

Eval Notes: The annual monitoring certification was performed by Alex Leyva. All

of his required certifications were reviewed and were current. TLS-350 Monitoring Panel = " All Functions Normal" at the beginning and ending of the inspection. The system set-up and alarm history reports were reviewed and returned to the service technician. The following sensors provided audible and visual alarms when tested: 3 turbine sump sensors, 3 tank annular space sensors, 4 UDC sump sensors. The following sensors provided positive shut-down when tested: 3 turbine sump sensors, 4 UDC sump sensors, and (3 annular spaces) All three turbines shut down under conditions of "sensor-out" and "failsafe". All electronic leak sensors printed out "sensor-out" alarms when tested. 3 spill buckets passed their one hour lake test. 3 fill limiters were observed in position in the 3 drop tubes. The three existing overfill alarm sensors were not tested because of the use of

the fill [Truncated]

Eval Division: Santa Clara County Environmental Health

Eval Program: UST Eval Source: CERS

Eval General Type: Compliance Evaluation Inspection

Distance EDR ID Number Elevation Site EDR ID Number Database(s) EPA ID Number

BP #11211 (Continued) \$103992301

Eval Date: 05-22-2018 Violations Found: Yes

Eval Type: Routine done by local agency

Eval Notes: The annual monitoring certification was performed by Israel Santillan

and Jesse Rodriguez. All of their required certifications were

reviewed and were current. TLS-350 Monitoring Panel = "All Functions Normal" at the beginning and ending of the inspection. The system set-up and alarm history reports were reviewed and returned to the service technician. The following sensors provided audible and visual alarms when tested: 3 turbine sump sensors, 3 tank annular space sensors, 4 UDC sump sensors. The following sensors provided positive shut-down when tested: 3 turbine sump sensors, 4 UDC sump sensors, and

(3 annular spaces) All three turbines shut down under conditions of "sensor-out" and "failsafe". All electronic leak sensors printed out "sensor-out" alarms when tested. 3 spill buckets passed their one hour lake test. 3 fill limiters were observed in position in the 3 drop

tubes for overfill prevention. Turbine sumps and UDC sumps were dry

and were [Truncated]

Eval Division: Santa Clara County Environmental Health

Eval Program: UST Eval Source: CERS

Eval General Type: Other/Unknown
Eval Date: 06-03-2016

Violations Found:

Eval Type: Other, not routine, done by local agency

Eval Notes:

On site to observe continuation of Secondary Containment Testing (SB989) initiated on 5/20/2016. SB989 continuation testing was performed today by SUTS Superior Underground Tank Service, Inc.
Technicians John Sutfin and Robert Neimeyer (For Mr. Neimeyer: ICC# 5248067-UT Exp. 9/3/17, Veeder Root (VR) #A28360 Level 4 Technician Exp. 12/6/17). The underground storage tank (UST) system is comprised of three (3) double walled fiberglass motor vehicle fuel tanks (One

12,000 gallon tank storing regular-87 unleaded gasoline, one 10,000 gallon tank storing midgrade-89 unleaded gasoline, and one 10,000 gallon tank storing premium-91 unleaded gasoline). Piping is double walled fiberglass. UST system has four (4) dispensers. Per information reported to CERS on 5/19/2016, all three tanks were installed on

 $1/1/1990.\ ^{***} SB989\ CONTINUATION\ TEST\ (SEE\ COMMENTS\ BELOW)^{***}\ Observed$

testing of the following components while on site today: -3 UST

Annular spaces: 87 Tank (60 minute [Truncated] Santa Clara County Environmental Health

Eval Program: UST Eval Source: CERS

Eval Division:

Eval General Type: Compliance Evaluation Inspection

Eval Date: 06-10-2015

Violations Found: Yes

Eval Type: Routine done by local agency

Eval Notes: THIS INSPECTION BEGAN ON 5/29/2015 AND CONCLUDED TODAY. ONSITE TO

WITNESS UST MONITORING EQUIPMENT TESTING PERFORMED ON 5/29/2015 BY UST

SERVICE TECHNICIAN NIK ZAGOROV. MR. ZAGOROV HAS CURRENT ICC UST SERVICE TECHNICIAN CERTIFICATION (EXP. 05/30/2015), VEEDER ROOT SERVICE TECHNICIAN (EXP. 12/14/2016) AND VMI TESTER AND MECHANICAL (EXP. 03/18/2016). DURING FAIL SAFE TESTING TODAY THE SYSTEM SETUP AND

ALARM HISTORY FOR THE VEEDER ROOT MONITORING SYSTEM WAS LOST DUE TO AN OLD BATTERY. THE UST SERVICE TECHNICIAN REPLACED THE BATTERY AND

Distance EDR ID Number Elevation Site EDR ID Number Database(s) EPA ID Number

BP #11211 (Continued) \$103992301

RESTORED THE SETTINGS AND ALARM HISTORY FROM ARCHIVE. FACILITY HAS HIRED NIK ZAGAROV AS THE DESIGNATED OPERATOR STARTING ON 5/29/2015. SUBMIT THE UPDATED UST OWNER STATEMENT OF DESIGNATED OPERATOR VIA THE CERS WEBSITE WITHIN 30 DAYS. THE FOLLOWING UST MONITORING EQUIPMENT WAS TESTED AND FUNCTIONED PROPERLY: TWO TANK ANNULAR SPACE SENSORS, THREE STP SUMP SENSORS AND FOUR UDC SENSORS. SEE VIOLATION CITED ABOVE

FOR THE 87 TANK ANNULAR [Truncated]
Santa Clara County Environmental Health

Eval Program: UST Eval Source: CERS

Eval Division:

Eval General Type: Other/Unknown
Eval Date: 07-18-2017

Violations Found: No

Eval Type: Other, not routine, done by local agency

Eval Notes: A final construction inspection was performed to witness the integrity

testing of 3 product lines and 4 UDCs after replacement of penetration fittings in the four UDC sumps. Installation and testing was performed by Michal Kennard. All of his required ICC and manufacturer certifications were reviewed and were current. 3 product lines (87, 89,91) were tested at 5 psi for one hour. Pressure held constant for one hour. Gauges returned to 0 psi after the tests were completed. Test results = Pass. Four UDC sumps (dispensers 1/2, 3/4, 5/6, 7/8) were tested using the Caldwell accelerated test method for a period of 30 minutes each. Water levels inside the sumps did not drop. Test results = pass. OK to operate. Send copy of test results to our office

within 30 days.

Eval Division: Santa Clara County Environmental Health

Eval Program: UST Eval Source: CERS

Eval General Type: Other/Unknown
Eval Date: 07-18-2017
Violations Found: No

Eval Type: Other, not routine, done by local agency

Eval Notes: A follow-on SB-989 testing inspection was performed on this date to

witness the integrity testing of portions of the secondary containment that originally failed on 5/20/16. Failures observed on that date included the 3 secondary product pipes and the 89 tank annular space. Testing was performed by Michal Kennard. All of his required certifications were reviewed and were current. The 89 annular space was tested under 10 inches of vacuum for one hour. Negative gauge pressure held constant during the testing period. Gauge pressure returned to zero after the test period. Test result = pass. Three product piping runs (87, 89, 91) were tested at 5 psi for one hour. Gauges returned to zero after the testing period. Test results = pass.

days. NOTE: Because of your previous initial failures, your next SB-989 due date is during May 2019, not July 2020.

OK to operate. Send copy of testing results to our office within 30

Eval Division: Santa Clara County Environmental Health

Eval Program: UST Eval Source: CERS

Enforcement Action:

Site ID: 65237

Site Name: SARATOGA AVENUE 76
Site Address: 590 SARATOGA AV

Direction Distance

Elevation Site Database(s) EPA ID Number

BP #11211 (Continued) \$103992301

 Site City:
 SAN JOSE

 Site Zip:
 95129

 Enf Action Date:
 05-20-2014

Enf Action Type: Notice of Violation (Unified Program)

Enf Action Description: Notice of Violation Issued by the Inspector at the Time of Inspection

Enf Action Notes: Not reported

Enf Action Division: Santa Clara County Environmental Health

Enf Action Program: UST Enf Action Source: CERS

Site ID: 65237

Site Name: SARATOGA AVENUE 76
Site Address: 590 SARATOGA AV

 Site City:
 SAN JOSE

 Site Zip:
 95129

 Enf Action Date:
 06-10-2015

Enf Action Type: Notice of Violation (Unified Program)

Enf Action Description: Notice of Violation Issued by the Inspector at the Time of Inspection

Enf Action Notes: Not reported

Enf Action Division: Santa Clara County Environmental Health

Enf Action Program: UST Enf Action Source: CERS

Affiliation:

Affiliation Type Desc: UST Tank Operator Entity Name: AGARWAL CORP. Entity Title: Not reported

Affiliation Address: 590 Saratoga Avenue

Affiliation City: San Jose Affiliation State: CA

Affiliation Country: United States
Affiliation Zip: 95129

Affiliation Phone: (408) 253-8940

Affiliation Type Desc: Environmental Contact Entity Name: Environmental Contact Durga Agarwal

Entity Title: Durga Agaiwan

Affiliation Address: 19817 Oakhaven Drive

Affiliation City: Saratoga
Affiliation State: CA
Affiliation Country: Not reported
Affiliation Zip: 95070
Affiliation Phone: Not reported

Affiliation Type Desc: Legal Owner
Entity Name: AGARWAL CORP
Entity Title: Not reported

Affiliation Address: 19817 OAKHAVEN DR

Affiliation City: SARATOGA

Affiliation State: CA

Affiliation Country: United States
Affiliation Zip: 95070
Affiliation Phone: (408) 253-8940

Affiliation Type Desc: Property Owner

Entity Name: Burd Family Limited Partnership

Entity Title: Not reported

Distance

Elevation Site Database(s) EPA ID Number

BP #11211 (Continued) \$103992301

Affiliation Address: 4311 North 37th Road

Affiliation City: Arlington
Affiliation State: VA
Affiliation Country: United States
Affiliation Zip: 22207

Affiliation Phone: (202) 434-4673

Affiliation Type Desc: UST Property Owner Name
Entity Name: Burd Family Limited Partnership

Entity Title: Not reported

Affiliation Address: 4311 North 37th Road

Affiliation City: Arlington
Affiliation State: VA

Affiliation Country: United States
Affiliation Zip: 22207

Affiliation Phone: (202) 434-4673

Affiliation Type Desc: UST Tank Owner
Entity Name: AGARWAL CORP.
Entity Title: Not reported

Affiliation Address: 590 Saratoga Avenue

Affiliation City: San Jose Affiliation State: CA

Affiliation Country: United States
Affiliation Zip: 95129
Affiliation Phone: (408) 253-8940

Affiliation Type Desc: CUPA District

Entity Name: Santa Clara County Environmental Health

Entity Title: Not reported

Affiliation Address: 1555 Berger Drive, Suite 300

Affiliation City: San Jose
Affiliation State: CA
Affiliation Country: Not report

Affiliation Country: Not reported
Affiliation Zip: 95112-2716
Affiliation Phone: (408) 918-3400

Affiliation Type Desc: Facility Mailing Address

Entity Name: Mailing Address
Entity Title: Not reported

Affiliation Address: 590 Saratoga Avenue

Affiliation City: San Jose Affiliation State: CA

Affiliation Country: Not reported
Affiliation Zip: 95129
Affiliation Phone: Not reported

Document Preparer Affiliation Type Desc: Entity Name: Durga Agarwal Entity Title: Not reported Affiliation Address: Not reported Affiliation City: Not reported Affiliation State: Not reported Affiliation Country: Not reported Affiliation Zip: Not reported Affiliation Phone: Not reported

Direction Distance

Elevation Site Database(s) EPA ID Number

BP #11211 (Continued) \$103992301

Affiliation Type Desc: Identification Signer Raj Rani Agarwal **Entity Name:** Entity Title: President Affiliation Address: Not reported Affiliation City: Not reported Affiliation State: Not reported Affiliation Country: Not reported Affiliation Zip: Not reported Affiliation Phone: Not reported

Affiliation Type Desc: Operator

Entity Name: Saratoga Avenue 76 Entity Title: Not reported Affiliation Address: Not reported Affiliation City: Not reported Not reported Affiliation State: Affiliation Country: Not reported Affiliation Zip: Not reported Affiliation Phone: (408) 241-0407

Affiliation Type Desc: Parent Corporation
Entity Name: Saratoga Avenue 76

Entity Title:

Affiliation Address:

Affiliation City:

Affiliation State:

Affiliation Country:

Affiliation Country:

Affiliation Zip:

Affiliation Phone:

Not reported

Not reported

Not reported

UST Permit Applicant Affiliation Type Desc: Entity Name: Raj Rani Agarwal **Entity Title:** President Affiliation Address: Not reported Not reported Affiliation City: Affiliation State: Not reported Affiliation Country: Not reported Affiliation Zip: Not reported (408) 253-8940 Affiliation Phone:

Name: CONOCOPHILLIPS #11211
Address: 590 SARATOGA AVENUE
City,State,Zip: SAN JOSE, CA 95129
Site ID: 216473

CERS ID: 216473 T0608535386

CERS Description: Leaking Underground Storage Tank Cleanup Site

Affiliation:

Affiliation Type Desc: Regional Board Caseworker

Entity Name: Regional Water Board - SAN FRANCISCO BAY RWQCB (REGION 2)

Entity Title: Not reported

Affiliation Address: 1515 CLAY ST SUITE 1400

Affiliation City: OAKLAND
Affiliation State: CA

Affiliation Country: Not reported Affiliation Zip: Not reported Affiliation Phone: Not reported

MAP FINDINGS Map ID

Direction Distance

EDR ID Number Elevation Site Database(s) **EPA ID Number**

BP #11211 (Continued) S103992301

Name: BP #11211

590 SARATOGA AVE Address: SAN JOSE, CA 95129 City,State,Zip:

217816 Site ID: CERS ID: T0608502125

CERS Description: Leaking Underground Storage Tank Cleanup Site

Affiliation:

Regional Board Caseworker Affiliation Type Desc:

Entity Name: Regional Water Board - SAN FRANCISCO BAY RWQCB (REGION 2)

Entity Title: Not reported

Affiliation Address: 1515 CLAY ST SUITE 1400

Affiliation City: OAKLAND Affiliation State: CA

Affiliation Country: Not reported Affiliation Zip: Not reported Affiliation Phone: Not reported

Affiliation Type Desc: Local Agency Caseworker

Entity Name: UST CASE WORKER - SANTA CLARA COUNTY LOP

Entity Title: Not reported

1555 Berger Drive, Suite 300 Affiliation Address:

Affiliation City: SAN JOSE

Affiliation State: CA

Affiliation Country: Not reported Affiliation Zip: Not reported Affiliation Phone: 4089183400

Y141 **CONOCOPHILLIPS #11211** SW **590 SARATOGA AVE**

1/4-1/2 **SAN JOSE, CA 95129**

0.461 mi.

2436 ft. Site 2 of 3 in cluster Y

Relative: LUST REG 2: Higher Region:

Facility Id: Not reported Actual:

Facility Status: Preliminary site assessment underway 155 ft.

> Case Number: 07S1W16Q04f How Discovered: Not reported Leak Cause: Unknown Leak Source: Not reported Date Leak Confirmed: Not reported

Oversight Program: LUST

Prelim. Site Assesment Wokplan Submitted: Not reported Preliminary Site Assesment Began: 4/23/2003 Pollution Characterization Began: Not reported Pollution Remediation Plan Submitted: Not reported Date Remediation Action Underway: Not reported Date Post Remedial Action Monitoring Began: Not reported

HIST LUST SANTA CLARA:

ConocoPhillips #11211 Name: Address: 590 Saratoga Ave City: San Jose

SANTA CLARA Region:

Region Code: 2 LUST

HIST LUST

S106112781

N/A

Direction Distance

Distance Elevation Site EDR ID Number

EDR ID Number

EPA ID Number

CONOCOPHILLIPS #11211 (Continued)

S106112781

SCVWD ID: 07S1W16Q04 Oversite Agency: SCCDEH

Date Listed: 2003-09-10 00:00:00
Closed Date: Not reported

Y142 BP #11211 LUST S100931045

SW 590 SARATOGA AVE HIST LUST N/A

1/4-1/2 SAN JOSE, CA 95129

0.461 mi.

2436 ft. Site 3 of 3 in cluster Y

Relative: LUST REG 2: Higher Region:

Higher Region:
Actual: Facility Id:

Actual: Facility Id: Not reported
155 ft. Facility Status: Case Closed
Case Number: 07S1W16Q02f

How Discovered: Not reported Leak Cause: Not reported Leak Source: Not reported Date Leak Confirmed: Not reported Oversight Program: LUST

Prelim. Site Assesment Wokplan Submitted:
Preliminary Site Assesment Began:
Pollution Characterization Began:
Not reported
Pollution Remediation Plan Submitted:
Not reported
Date Remediation Action Underway:
Not reported
Date Post Remedial Action Monitoring Began: Not reported

HIST LUST SANTA CLARA:

Name: BP #11211 Address: 590 Saratoga Ave City: San Jose Region: SANTA CLARA

Region Code: 2

SCVWD ID: 07S1W16Q02 Oversite Agency: SCVWD

Date Listed: 1998-09-14 00:00:00 Closed Date: 2000-08-01 00:00:00

X143 FRONTIER INFINITI LUST S114458533
West 4355 STEPHENS CREEK BOULEVARD CERS N/A

1/4-1/2 SANTA CLARA, CA 95051

0.462 mi.

2441 ft. Site 2 of 2 in cluster X

Relative: LUST:
Higher Name: FRONTIER INFINITI

Actual: Address: 4355 STEPHENS CREEK BOULEVARD

143 ft. City, State, Zip: SANTA CLARA, CA 95051

Lead Agency: SAN FRANCISCO BAY RWQCB (REGION 2)

Case Type: LUST Cleanup Site

Geo Track: http://geotracker.waterboards.ca.gov/profile_report.asp?global_id=T10000005227

Global Id: T10000005227
Latitude: 37.323793
Longitude: -121.978794

Status: Completed - Case Closed

Direction Distance

Elevation Site Database(s) EPA ID Number

FRONTIER INFINITI (Continued)

S114458533

EDR ID Number

Status Date: 10/25/2013 Case Worker: UUU RB Case Number: 43-0074 Local Agency: Not reported File Location: Not reported Local Case Number: Not reported Not reported Potential Media Affect: Potential Contaminants of Concern: Not reported Site History: Not reported

LUST:

Global Id: T10000005227

Contact Type: Regional Board Caseworker
Contact Name: Regional Water Board

Organization Name: SAN FRANCISCO BAY RWQCB (REGION 2)

Address: 1515 CLAY ST SUITE 1400

City: OAKLAND
Email: Not reported
Phone Number: Not reported

LUST:

Global Id: T1000005227
Action Type: ENFORCEMENT
Date: 01/31/2003

Action: Closure/No Further Action Letter

 Global Id:
 T10000005227

 Action Type:
 RESPONSE

 Date:
 08/26/2002

Action: Other Report / Document

 Global Id:
 T10000005227

 Action Type:
 RESPONSE

 Date:
 08/26/2002

Action: Other Report / Document

LUST:

Global Id: T10000005227

Status: Open - Case Begin Date

Status Date: 08/26/2002

Global Id: T10000005227

Status: Completed - Case Closed

Status Date: 01/31/2003

Global Id: T10000005227

Status: Completed - Case Closed

Status Date: 10/25/2013

CERS:

Name: FRONTIER INFINITI

Address: 4355 STEPHENS CREEK BOULEVARD

City, State, Zip: SANTA CLARA, CA 95051

 Site ID:
 210143

 CERS ID:
 T10000005227

MAP FINDINGS Map ID

Direction Distance

EDR ID Number Elevation Site Database(s) **EPA ID Number**

FRONTIER INFINITI (Continued)

S114458533

CERS Description: Leaking Underground Storage Tank Cleanup Site

Affiliation:

Affiliation Type Desc: Regional Board Caseworker

Entity Name: Regional Water Board - SAN FRANCISCO BAY RWQCB (REGION 2)

Entity Title: Not reported

Affiliation Address: 1515 CLAY ST SUITE 1400

Affiliation City: OAKLAND Affiliation State: CA

Affiliation Country: Not reported Affiliation Zip: Not reported Affiliation Phone: Not reported

S105030433 Z144 **CHEVRON #9-7162** LUST NNE **275 SARATOGA AVE HIST LUST** N/A 1/4-1/2 LOS GATOS, CA 95030 **SWEEPS UST**

0.481 mi.

2540 ft. Site 1 of 3 in cluster Z

LUST REG 2: Relative: Lower Region:

Facility Id:

Not reported Actual: Facility Status:

Pollution Characterization 113 ft.

08S1W16N04f Case Number: How Discovered: Not reported Leak Cause: Not reported Leak Source: Not reported Date Leak Confirmed: Not reported LUST Oversight Program:

Prelim. Site Assesment Wokplan Submitted: Not reported Preliminary Site Assesment Began: 10/26/1988 Pollution Characterization Began: 1/24/1989 Pollution Remediation Plan Submitted: Not reported Date Remediation Action Underway: Not reported Date Post Remedial Action Monitoring Began: Not reported

HIST LUST SANTA CLARA:

Chevron #9-7162 Name: Address: 275 Saratoga Ave Los Gatos City: Region: SANTA CLARA

Region Code:

SCVWD ID: 08S1W16N04 Oversite Agency: SCVWD

Date Listed: 1989-01-01 00:00:00 2004-11-15 00:00:00 Closed Date:

SWEEPS UST:

Name: CHEVRON #7162 275 SARATOGA AVE Address:

LOS GATOS City: Status: Active Comp Number: 62964 Number:

Board Of Equalization: 44-031913 Referral Date: 08-20-93

Direction Distance

Elevation Site Database(s) EPA ID Number

CHEVRON #9-7162 (Continued)

Action Date: 03-11-94
Created Date: 02-29-88
Owner Tank Id: WC8545C

SWRCB Tank ld: 43-003-062964-000005

Tank Status: A
Capacity: 10000
Active Date: 09-15-93
Tank Use: M.V. FUEL

STG: P

Content: REG UNLEADED

Number Of Tanks: 4

Name: CHEVRON #7162 Address: 275 SARATOGA AVE

City: LOS GATOS Status: Active Comp Number: 62964 Number: 1

 Board Of Equalization:
 44-031913

 Referral Date:
 08-20-93

 Action Date:
 03-11-94

 Created Date:
 02-29-88

 Owner Tank Id:
 WC8545C

SWRCB Tank Id: 43-003-062964-000006

Tank Status:

 Capacity:
 10000

 Active Date:
 09-15-93

 Tank Use:
 M.V. FUEL

STG: P

Content: REG UNLEADED Number Of Tanks: Not reported

Name: CHEVRON #7162 Address: 275 SARATOGA AVE

City: LOS GATOS
Status: Active
Comp Number: 62964
Number: 1

 Board Of Equalization:
 44-031913

 Referral Date:
 08-20-93

 Action Date:
 03-11-94

 Created Date:
 02-29-88

 Owner Tank Id:
 WC8545C

SWRCB Tank ld: 43-003-062964-000007

Tank Status: A
Capacity: 10000
Active Date: 09-15-93
Tank Use: M.V. FUEL

STG: P

Content: PLUS UNLEADED Number Of Tanks: Not reported

Name: CHEVRON #7162
Address: 275 SARATOGA AVE
City: LOS GATOS

City: LOS GA Status: Active Comp Number: 62964 S105030433

Direction Distance Elevation

levation Site Database(s) EPA ID Number

CHEVRON #9-7162 (Continued)

Number:

 Board Of Equalization:
 44-031913

 Referral Date:
 08-20-93

 Action Date:
 03-11-94

 Created Date:
 02-29-88

 Owner Tank Id:
 WC8545C

SWRCB Tank ld: 43-003-062964-000008

Tank Status: A
Capacity: 1000
Active Date: 09-15-93
Tank Use: OIL
STG: W

Content: WASTE OIL Number Of Tanks: Not reported

Name: CHEVRON #7162 Address: 275 SARATOGA AVE

LOS GATOS City: Status: Not reported 62964 Comp Number: Number: Not reported 44-031913 Board Of Equalization: Referral Date: Not reported Action Date: Not reported Not reported Created Date: Owner Tank Id: Not reported

SWRCB Tank Id: 43-003-062964-000001

Tank Status: Not reported
Capacity: 10000
Active Date: Not reported
Tank Use: UNKNOWN
STG: PRODUCT
Content: Not reported

Number Of Tanks: 4

Name: CHEVRON #7162 Address: 275 SARATOGA AVE

City: LOS GATOS Status: Not reported Comp Number: 62964 Number: Not reported Board Of Equalization: 44-031913 Referral Date: Not reported Not reported Action Date: Not reported Created Date: Not reported Owner Tank Id:

SWRCB Tank Id: 43-003-062964-000002

Tank Status: Not reported Capacity: 6000
Active Date: Not reported

Tank Use: UNKNOWN STG: PRODUCT Content: Not reported Number Of Tanks: Not reported

Name: CHEVRON #7162 Address: 275 SARATOGA AVE S105030433

MAP FINDINGS Map ID

Direction Distance

EDR ID Number Elevation Site Database(s) **EPA ID Number**

CHEVRON #9-7162 (Continued)

S105030433

City: LOS GATOS Not reported Status: Comp Number: 62964 Number: Not reported Board Of Equalization: 44-031913 Referral Date: Not reported Not reported Action Date: Created Date: Not reported Owner Tank Id: Not reported

SWRCB Tank Id: 43-003-062964-000003

Tank Status: Not reported 10000 Capacity: Active Date: Not reported Tank Use: UNKNOWN **PRODUCT** STG: Content: Not reported Number Of Tanks: Not reported

Name: CHEVRON #7162 Address: 275 SARATOGA AVE

City: LOS GATOS Status: Not reported Comp Number: 62964 Number: Not reported Board Of Equalization: 44-031913 Referral Date: Not reported Action Date: Not reported Created Date: Not reported Owner Tank Id: Not reported

SWRCB Tank Id: 43-003-062964-000004 Tank Status: Not reported

Capacity: 1000 Active Date: Not reported Tank Use: UNKNOWN WASTE STG: Not reported Content: Number Of Tanks: Not reported

EXXON #7-3544

SW **601 SARATOGA AVE** 1/4-1/2 **SAN JOSE, CA 95129** 0.485 mi.

Relative: Higher Actual:

2560 ft.

145

LUST REG 2: 156 ft.

Region: 2

Facility Id: Not reported Facility Status: Case Closed Case Number: 07S1W16Q01f How Discovered: Not reported Leak Cause: Not reported Leak Source: Not reported Date Leak Confirmed: Not reported

Oversight Program: LUST

Prelim. Site Assesment Wokplan Submitted: Not reported

TC5909614.2s Page 455

S103881214

N/A

LUST

HIST LUST

HAZNET HIST CORTESE

HAZMAT

CERS

SWEEPS UST

CUPA Listings

Direction Distance

Elevation Site Database(s) EPA ID Number

EXXON #7-3544 (Continued) \$103881214

Preliminary Site Assesment Began: 3/23/1992
Pollution Characterization Began: 5/29/1992
Pollution Remediation Plan Submitted: Not reported
Date Remediation Action Underway: Not reported
Date Post Remedial Action Monitoring Began: Not reported

Region: 2

Facility Id: Not reported Facility Status: Case Closed Case Number: 07S1W16Q03f How Discovered: Not reported Leak Cause: Not reported Leak Source: Not reported Date Leak Confirmed: Not reported Oversight Program: LUST

Prelim. Site Assesment Wokplan Submitted: Not reported Preliminary Site Assesment Began: 8/20/1998
Pollution Characterization Began: Not reported Pollution Remediation Plan Submitted: Not reported Date Remediation Action Underway: Not reported Date Post Remedial Action Monitoring Began: Not reported

LUST SANTA CLARA:

Name: EXXON #7-3544
Address: 601 SARATOGA AVE
City,State,Zip: SAN JOSE, CA
Region: SANTA CLARA
SCVWD ID: 07S1W16Q01F
Date Closed: 08/31/1995
EDR Link ID: 07S1W16Q01F

 Name:
 EXXON #7-3544

 Address:
 601 SARATOGA AVE

 City,State,Zip:
 SAN JOSE, CA

 Region:
 SANTA CLARA

 SCVWD ID:
 07S1W16Q03F

 Date Closed:
 09/27/2000

 EDR Link ID:
 07S1W16Q03F

LUST:

Name: EXXON #7-3544
Address: 601 SARATOGA AVE
City,State,Zip: SAN JOSE, CA 95129
Lead Agency: SANTA CLARA COUNTY LOP

Case Type: LUST Cleanup Site

Geo Track: http://geotracker.waterboards.ca.gov/profile_report.asp?global_id=T0608502295

 Global Id:
 T0608502295

 Latitude:
 37.316286

 Longitude:
 -121.976217

Status: Completed - Case Closed

Status Date: 08/31/1995
Case Worker: UST
RB Case Number: Not reported

Local Agency: SANTA CLARA COUNTY LOP

File Location: All Files are on GeoTracker or in the Local Agency Database

Local Case Number: Not reported

Direction Distance

Elevation Site Database(s) EPA ID Number

EXXON #7-3544 (Continued) \$103881214

Potential Media Affect: Aquifer used for drinking water supply

Potential Contaminants of Concern: Gasoline Site History: Not reported

LUST:

Global Id: T0608502295

Contact Type: Regional Board Caseworker
Contact Name: Regional Water Board

Organization Name: SAN FRANCISCO BAY RWQCB (REGION 2)

Address: 1515 CLAY ST SUITE 1400

City: OAKLAND
Email: Not reported
Phone Number: Not reported

Global Id: T0608502295

Contact Type: Local Agency Caseworker
Contact Name: UST CASE WORKER
Organization Name: SANTA CLARA COUNTY LOP
Address: 1555 Berger Drive, Suite 300

City: SAN JOSE
Email: Not reported
Phone Number: 4089183400

LUST:

 Global Id:
 T0608502295

 Action Type:
 REMEDIATION

 Date:
 07/22/1991

 Action:
 Excavation

Global Id: T0608502295
Action Type: ENFORCEMENT
Date: 05/29/1992

Action: Notice of Responsibility - #39584

 Global Id:
 T0608502295

 Action Type:
 RESPONSE

 Date:
 08/18/1995

Action: Other Report / Document

 Global Id:
 T0608502295

 Action Type:
 Other

 Date:
 07/23/1991

 Action:
 Leak Reported

 Global Id:
 T0608502295

 Action Type:
 ENFORCEMENT

 Date:
 08/31/1995

Action: Closure/No Further Action Letter

 Global Id:
 T0608502295

 Action Type:
 RESPONSE

 Date:
 01/31/2000

Action: Monitoring Report - Quarterly

 Global Id:
 T0608502295

 Action Type:
 ENFORCEMENT

 Date:
 01/27/1999

Direction Distance

Elevation Site Database(s) EPA ID Number

EXXON #7-3544 (Continued) \$103881214

Action: Staff Letter - #21862

LUST:

Global Id: T0608502295

Status: Open - Case Begin Date

Status Date: 07/23/1991

Global Id: T0608502295

Status: Open - Site Assessment

Status Date: 03/23/1992

Global Id: T0608502295

Status: Open - Site Assessment

Status Date: 05/29/1992

Global Id: T0608502295

Status: Completed - Case Closed

Status Date: 08/31/1995

Name: EXXON #7-3544
Address: 601 SARATOGA AVE
City,State,Zip: SAN JOSE, CA 95129
Lead Agency: SANTA CLARA COUNTY LOP

Case Type: LUST Cleanup Site

Geo Track: http://geotracker.waterboards.ca.gov/profile_report.asp?global_id=T0608500898

 Global Id:
 T0608500898

 Latitude:
 37.3162330531093

 Longitude:
 -121.97639465332

 Status:
 Completed - Case Closed

Status Date: 09/27/2000

Case Worker: UST

RB Case Number: Not reported

Local Agency: SANTA CLARA COUNTY LOP

File Location: All Files are on GeoTracker or in the Local Agency Database

Local Case Number: Not reported

Potential Media Affect: Aquifer used for drinking water supply

Potential Contaminants of Concern: Gasoline Site History: Not reported

LUST:

Global Id: T0608500898

Contact Type: Regional Board Caseworker Contact Name: Regional Water Board

Organization Name: SAN FRANCISCO BAY RWQCB (REGION 2)

Address: 1515 CLAY ST SUITE 1400

City: OAKLAND
Email: Not reported
Phone Number: Not reported

Global Id: T0608500898

Contact Type: Local Agency Caseworker
Contact Name: UST CASE WORKER
Organization Name: SANTA CLARA COUNTY LOP
Address: 1555 Berger Drive, Suite 300

City: SAN JOSE Email: Not reported

Direction Distance

Elevation Site Database(s) EPA ID Number

EXXON #7-3544 (Continued) \$103881214

Phone Number: 4089183400

LUST:

Global Id: T0608500898
Action Type: RESPONSE
Date: 12/07/2010

Action: Other Report / Document

Global Id: T0608500898
Action Type: RESPONSE
Date: 02/01/1999

Action: Soil and Water Investigation Workplan

Global Id: T0608500898
Action Type: RESPONSE
Date: 10/30/1999

Action: Monitoring Report - Quarterly

Global Id: T0608500898
Action Type: RESPONSE
Date: 04/30/2000

Action: Monitoring Report - Quarterly

 Global Id:
 T0608500898

 Action Type:
 ENFORCEMENT

 Date:
 12/10/1998

Action: Staff Letter - #21864

 Global Id:
 T0608500898

 Action Type:
 Other

 Date:
 10/05/1998

 Action:
 Leak Reported

 Global Id:
 T0608500898

 Action Type:
 RESPONSE

 Date:
 03/23/2000

Action: Other Report / Document

 Global Id:
 T0608500898

 Action Type:
 RESPONSE

 Date:
 06/13/2013

 Action:
 Correspondence

Global Id: T0608500898
Action Type: RESPONSE
Date: 06/12/2013

Action: Other Report / Document

 Global Id:
 T0608500898

 Action Type:
 ENFORCEMENT

 Date:
 05/22/1999

 Action:
 Staff Letter - #21866

Global Id: T0608500898
Action Type: ENFORCEMENT
Date: 09/27/2000

Action: Closure/No Further Action Letter

EDR ID Number

Direction Distance

Elevation Site Database(s) EPA ID Number

EXXON #7-3544 (Continued)

S103881214

EDR ID Number

LUST:

Global Id: T0608500898

Status: Open - Case Begin Date

Status Date: 08/20/1998

Global Id: T0608500898

Status: Open - Site Assessment

Status Date: 08/20/1998

Global Id: T0608500898

Status: Completed - Case Closed

Status Date: 09/27/2000

HIST LUST SANTA CLARA:

Name: Exxon #7-3544 Address: 601 Saratoga Ave

City: San Jose
Region: SANTA CLARA
Region Code: 2
SCVWD ID: 07S1W16Q01

Oversite Agency: SCVWD

Date Listed: 1992-05-20 00:00:00 Closed Date: 1995-08-31 00:00:00

Name: Exxon #7-3544
Address: 601 Saratoga Ave
City: San Jose
Region: SANTA CLARA

Region Code: 2

SCVWD ID: 07S1W16Q03 Oversite Agency: SCVWD

Date Listed: 1998-11-02 00:00:00 Closed Date: 2000-09-27 00:00:00

SWEEPS UST:

Name: EXXON OF SARATOGA Address: 601 SARATOGA AVE

City: SAN JOSE Status: Active Comp Number: 401096 Number: 9

Board Of Equalization: Not reported Referral Date: 09-30-92 Action Date: 09-08-92 Created Date: 02-29-88 Owner Tank Id: Not reported

SWRCB Tank ld: 43-060-401096-000005

Tank Status: A
Capacity: 12000
Active Date: Not reported
Tank Use: M.V. FUEL

STG: P
Content: LEADED
Number Of Tanks: 4

MAP FINDINGS Map ID

Direction Distance

EDR ID Number Elevation Site Database(s) **EPA ID Number**

EXXON #7-3544 (Continued)

S103881214

EXXON OF SARATOGA Name: 601 SARATOGA AVE Address:

SAN JOSE City: Status: Active Comp Number: 401096 Number:

Board Of Equalization: Not reported 09-30-92 Referral Date: Action Date: 09-08-92 Created Date: 02-29-88 Owner Tank Id: Not reported

SWRCB Tank Id: 43-060-401096-000006

Tank Status: Α Capacity: 12000 Not reported Active Date: Tank Use: M.V. FUEL

STG:

REG UNLEADED Content: Number Of Tanks: Not reported

Name: **EXXON OF SARATOGA** 601 SARATOGA AVE Address:

City: SAN JOSE Status: Active Comp Number: 401096 Number: Board Of Equalization: Not reported

Referral Date: 09-30-92 09-08-92 Action Date: 02-29-88 Created Date: Not reported Owner Tank Id:

SWRCB Tank Id: 43-060-401096-000007

Tank Status: Capacity: 12000 Not reported Active Date: Tank Use: M.V. FUEL STG:

Content: **LEADED** Number Of Tanks: Not reported

EXXON OF SARATOGA Name: Address: 601 SARATOGA AVE

City: SAN JOSE Status: Active 401096 Comp Number: Number:

Board Of Equalization: Not reported 09-30-92 Referral Date: 09-08-92 Action Date: Created Date: 02-29-88 Owner Tank Id: Not reported

SWRCB Tank Id: 43-060-401096-000008

Tank Status: Capacity: 1000 Active Date: Not reported

Tank Use: OIL STG: W

Direction Distance

Elevation Site Database(s) EPA ID Number

EXXON #7-3544 (Continued)

S103881214

EDR ID Number

Content: Not reported Number Of Tanks: Not reported

Name: EXXON OF SARATOGA Address: 601 SARATOGA AVE

SAN JOSE City: Status: Not reported 401096 Comp Number: Number: Not reported Board Of Equalization: Not reported Not reported Referral Date: Action Date: Not reported Created Date: Not reported Owner Tank Id: Not reported

SWRCB Tank ld: 43-060-401096-000001

Tank Status: Not reported
Capacity: 10000
Active Date: Not reported
Tank Use: M.V. FUEL
STG: PRODUCT
Content: REG UNLEADED

Number Of Tanks: 4

Name: EXXON OF SARATOGA Address: 601 SARATOGA AVE

City: SAN JOSE Not reported Status: Comp Number: 401096 Number: Not reported Board Of Equalization: Not reported Referral Date: Not reported Action Date: Not reported Created Date: Not reported Owner Tank Id: Not reported

SWRCB Tank ld: 43-060-401096-000002

Tank Status: Not reported
Capacity: 6000
Active Date: Not reported
Tank Use: M.V. FUEL
STG: PRODUCT
Content: REG UNLEADED
Number Of Tanks: Not reported

Name: EXXON OF SARATOGA Address: 601 SARATOGA AVE

SAN JOSE City: Status: Not reported 401096 Comp Number: Number: Not reported Board Of Equalization: Not reported Not reported Referral Date: Action Date: Not reported Not reported Created Date: Owner Tank Id: Not reported

SWRCB Tank Id: 43-060-401096-000003

Tank Status: Not reported Capacity: 8000

Direction Distance

Elevation Site Database(s) EPA ID Number

EXXON #7-3544 (Continued)

S103881214

EDR ID Number

Active Date: Not reported Tank Use: M.V. FUEL STG: PRODUCT Content: LEADED Number Of Tanks: Not reported

Name: EXXON OF SARATOGA Address: 601 SARATOGA AVE

City: SAN JOSE Status: Not reported 401096 Comp Number: Number: Not reported Board Of Equalization: Not reported Referral Date: Not reported Not reported Action Date: Not reported Created Date: Not reported Owner Tank Id:

SWRCB Tank Id: 43-060-401096-000004

Tank Status: Not reported

Capacity: 550

Active Date: Not reported Tank Use: OIL STG: WASTE Content: Not reported Number Of Tanks: Not reported

CUPA SANTA CLARA:

Name: VALERO STATION #7544
Address: 601 SARATOGA AV
City,State,Zip: SAN JOSE, CA 95129
Region: SANTA CLARA

PE#: 2202

Program Description: GENERATES < 100 KG/YR

 Latitude:
 37.315971

 Longitude:
 -121.976017

 Record ID:
 PR0313082

 Facility ID:
 FA0210252

Name: VALERO STATION #7544
Address: 601 SARATOGA AV
City,State,Zip: SAN JOSE, CA 95129
Region: SANTA CLARA

PE#: 2399

Program Description: UNDERGROUND STORAGE TANK PROGRAM RECORD

 Latitude:
 37.315971

 Longitude:
 -121.976017

 Record ID:
 PR0397992

 Facility ID:
 FA0210252

Name: VALERO STATION #7544
Address: 601 SARATOGA AV
City,State,Zip: SAN JOSE, CA 95129
Region: SANTA CLARA
PE#: Not reported

Program Description: HMBP FACILITY, 1-3 CHEMICALS

Latitude: 37.315971 Longitude: -121.976017

Direction Distance

Elevation Site Database(s) EPA ID Number

EXXON #7-3544 (Continued)

S103881214

EDR ID Number

Record ID: PR0397750 Facility ID: FA0210252

Name: SARATOGA VALERO
Address: 601 SARATOGA AV
City,State,Zip: SAN JOSE, CA 95129
Region: SANTA CLARA

PE#: 2202

Program Description: GENERATES < 100 KG/YR

 Latitude:
 37.316286

 Longitude:
 -121.976217

 Record ID:
 PR0390663

 Facility ID:
 FA0264812

Name: SARATOGA VALERO
Address: 601 SARATOGA AV
City,State,Zip: SAN JOSE, CA 95129
Region: SANTA CLARA
PE#: Not reported

Program Description: HMBP FACILITY, 1-3 CHEMICALS

 Latitude:
 37.316286

 Longitude:
 -121.976217

 Record ID:
 PR0390665

 Facility ID:
 FA0264812

HAZNET:

Name: SARATOGA VALERO # 7544
Address: 601 SARATOGA AVE
City,State,Zip: SAN JOSE, CA 951291937

Year: 2017

GEPAID: CAL000191563
Contact: DICK KOLBERG
Telephone: 9253624570
Mailing Name: Not reported
Mailing Address: PO BOX 2050

Mailing City, St, Zip: DANVILLE, CA 945267050

Gen County: Santa Clara
TSD EPA ID: CAT080013352
TSD County: Los Angeles
Tons: 0.042

CA Waste Code: 134-Aqueous solution with total organic residues less than 10 percent Method: H039-Other Recovery Of Reclamation For Reuse Including Acid

Regeneration, Organics Recovery Ect

Facility County: Santa Clara

Name: SARATOGA VALERO # 7544 Address: 601 SARATOGA AVE City,State,Zip: SAN JOSE, CA 951291937

Year: 2011

GEPAID: CAL000191563
Contact: DICK KOLBERG
Telephone: 9253624570
Mailing Name: Not reported
Mailing Address: PO BOX 2050

Mailing City, St, Zip: DANVILLE, CA 945267050

Gen County: Santa Clara
TSD EPA ID: CAD982444481

Direction Distance

Elevation Site Database(s) EPA ID Number

EXXON #7-3544 (Continued)

S103881214

EDR ID Number

TSD County: San Bernardino

Tons: 0.42

CA Waste Code: 134-Aqueous solution with total organic residues less than 10 percent Method: H141-Storage, Bulking, And/Or Transfer Off Site--No Treatment/Reovery

(H010-H129) Or (H131-H135)

Facility County: Santa Clara

Name: SARATOGA VALERO # 7544 Address: 601 SARATOGA AVE City,State,Zip: SAN JOSE, CA 951291937

Year: 2009

GEPAID: CAL000191563
Contact: DICK KOLBERG
Telephone: 9253624570
Mailing Name: Not reported
Mailing Address: PO BOX 2050

Mailing City, St, Zip: DANVILLE, CA 945267050

Gen County: Santa Clara
TSD EPA ID: CAD009466392
TSD County: Contra Costa
Tons: 0.0375

CA Waste Code: 512-Other empty containers 30 gallons or more

Method: H129-Other Treatment

Facility County: Santa Clara

Name: SARATOGA VALERO # 7544
Address: 601 SARATOGA AVE
City,State,Zip: SAN JOSE, CA 951291937

Year: 2006

GEPAID: CAL000191563
Contact: DICK KOLBERG
Telephone: 9253624570
Mailing Name: Not reported
Mailing Address: PO BOX 2050

Mailing City, St, Zip: DANVILLE, CA 945267050

Gen County: Santa Clara
TSD EPA ID: CAD982444481
TSD County: San Bernardino

Tons: 0.315

CA Waste Code: 134-Aqueous solution with total organic residues less than 10 percent Method: H141-Storage, Bulking, And/Or Transfer Off Site--No Treatment/Reovery

(H010-H129) Or (H131-H135)

Facility County: Santa Clara

Name: SARATOGA VALERO # 7544 Address: 601 SARATOGA AVE City,State,Zip: SAN JOSE, CA 951291937

Year: 2006

GEPAID: CAL000191563
Contact: DICK KOLBERG
Telephone: 9253624570
Mailing Name: Not reported
Mailing Address: PO BOX 2050

Mailing City, St, Zip: DANVILLE, CA 945267050

Gen County: Santa Clara
TSD EPA ID: CAD982444481
TSD County: San Bernardino

Direction Distance

Elevation Site Database(s) EPA ID Number

EXXON #7-3544 (Continued)

S103881214

EDR ID Number

Tons: 0.019

CA Waste Code: 221-Waste oil and mixed oil

Method: H141-Storage, Bulking, And/Or Transfer Off Site--No Treatment/Reovery

(H010-H129) Or (H131-H135)

Facility County: Santa Clara

Click this hyperlink while viewing on your computer to access 4 additional CA_HAZNET: record(s) in the EDR Site Report.

HIST CORTESE:

edr_fname: EXXON

 edr_fadd1:
 601 SARATOGA

 City,State,Zip:
 SAN JOSE, CA

 Region:
 CORTESE

 Facility County Code:
 43

 Reg By:
 LTNKA

 Reg Id:
 43-0889

SAN JOSE HAZMAT:

Name: SARATOGA AUTO REPAIR LLC

Address: 601 SARATOGA AV City,State,Zip: SAN JOSE, CA 95129

Region: SAN JOSE File Num: 601776 Class: Auto Repair

Name: VALERO STATION #7544
Address: 601 SARATOGA AV
City,State,Zip: SAN JOSE, CA 95129

Region: SAN JOSE File Num: 401096

Class: Gasoline Station

CERS:

Name: EXXON #7-3544
Address: 601 SARATOGA AVE
City,State,Zip: SAN JOSE, CA 95129

 Site ID:
 191468

 CERS ID:
 T0608500898

CERS Description: Leaking Underground Storage Tank Cleanup Site

Affiliation:

Affiliation Type Desc: Local Agency Caseworker

Entity Name: UST CASE WORKER - SANTA CLARA COUNTY LOP

Entity Title: Not reported

Affiliation Address: 1555 Berger Drive, Suite 300

Affiliation City: SAN JOSE
Affiliation State: CA
Affiliation Country: Not reported

Affiliation Country: Not reported
Affiliation Zip: Not reported
Affiliation Phone: 4089183400

Affiliation Type Desc: Regional Board Caseworker

Entity Name: Regional Water Board - SAN FRANCISCO BAY RWQCB (REGION 2)

Entity Title: Not reported

Affiliation Address: 1515 CLAY ST SUITE 1400

Direction Distance

Elevation Site Database(s) EPA ID Number

EXXON #7-3544 (Continued) \$103881214

Affiliation City: OAKLAND
Affiliation State: CA

Affiliation Country: Not reported
Affiliation Zip: Not reported
Affiliation Phone: Not reported

 Name:
 EXXON #7-3544

 Address:
 601 SARATOGA AVE

 City,State,Zip:
 SAN JOSE, CA 95129

 Site ID:
 191468

 CERS ID:
 T0608502295

CERS Description: Leaking Underground Storage Tank Cleanup Site

Affiliation:

Affiliation Type Desc: Local Agency Caseworker

Entity Name: UST CASE WORKER - SANTA CLARA COUNTY LOP

Entity Title: Not reported

Affiliation Address: 1555 Berger Drive, Suite 300

Affiliation City: SAN JOSE Affiliation State: CA

Affiliation Country: Not reported
Affiliation Zip: Not reported
Affiliation Phone: 4089183400

Affiliation Type Desc: Regional Board Caseworker

Entity Name: Regional Water Board - SAN FRANCISCO BAY RWQCB (REGION 2)

Entity Title: Not reported

Affiliation Address: 1515 CLAY ST SUITE 1400

Affiliation City: OAKLAND

Affiliation State: CA
Affiliation Country: Not reported
Affiliation Zip: Not reported
Affiliation Phone: Not reported

Z146 UNOCAL #5815 LUST S103881206 NNE 298 SARATOGA AVE HIST LUST N/A 1/4-1/2 SANTA CLARA, CA 95050

1/4-1/2 0.496 mi.

2620 ft. Site 2 of 3 in cluster Z

Relative: LUST REG 2: Lower Region:

Actual: Facility Id: Not reported 113 ft. Facility Status: Case Closed

Case Number: 07S1W15D01f
How Discovered: Not reported
Leak Cause: Not reported
Leak Source: Not reported
Date Leak Confirmed: Not reported
Oversight Program: LUST

Prelim. Site Assesment Wokplan Submitted:
Preliminary Site Assesment Began:
Pollution Characterization Began:
Pollution Remediation Plan Submitted:
Date Remediation Action Underway:
Not reported
Date Post Remedial Action Monitoring Began: Not reported

EDR ID Number

Direction Distance

Distance Elevation Site EDR ID Number

EDR ID Number

EPA ID Number

UNOCAL #5815 (Continued)

S103881206

HIST LUST SANTA CLARA:

Name: Unocal #5815 Address: 298 Saratoga Ave City: Santa Clara Region: SANTA CLARA

Region Code: 2

SCVWD ID: 07S1W15D01 Oversite Agency: SCVWD

Date Listed: 1990-01-01 00:00:00 Closed Date: 2003-11-07 00:00:00

Z147 UNOCAL #5815 LUST S100235568
NNE 298 SARATOGA AVENUE HIST CORTESE N/A

NNE 298 SARATOGA AVENUE HIST CORTESE N/A

1/4-1/2 SANTA CLARA, CA 95050 CERS

0.496 mi.

2620 ft. Site 3 of 3 in cluster Z

Relative: LUST SANTA CLARA:

LowerName:UNOCAL #5815Actual:Address:298 SARATOGA AVE113 ft.City,State,Zip:SANTA CLARA, CARegion:SANTA CLARA

 Region:
 SANTA CLARA

 SCVWD ID:
 07S1W15D01F

 Date Closed:
 12/19/2008

 EDR Link ID:
 07S1W15D01F

LUST:

Name: UNOCAL #5815

Address: 298 SARATOGA AVENUE
City,State,Zip: SANTA CLARA, CA 95050
Lead Agency: SANTA CLARA COUNTY LOP

Case Type: LUST Cleanup Site

Geo Track: http://geotracker.waterboards.ca.gov/profile_report.asp?global_id=T0608501516

Global Id: T0608501516 Latitude: 37.329683 Longitude: -121.964897

Status: Completed - Case Closed

Status Date: 12/19/2008
Case Worker: Not reported
RB Case Number: 21-047
Local Agency: Not reported

File Location: All Files are on GeoTracker or in the Local Agency Database

Local Case Number: 07S1W15D01f

Potential Media Affect: Other Groundwater (uses other than drinking water)

Potential Contaminants of Concern: Gasoline
Site History: Not reported

LUST:

Global Id: T0608501516

Contact Type: Regional Board Caseworker Contact Name: Regional Water Board

Organization Name: SAN FRANCISCO BAY RWQCB (REGION 2)

Address: 1515 CLAY ST SUITE 1400

City: OAKLAND
Email: Not reported
Phone Number: Not reported

Direction Distance Elevation

vation Site Database(s) EPA ID Number

UNOCAL #5815 (Continued)

S100235568

EDR ID Number

LUST:

Global Id: T0608501516
Action Type: ENFORCEMENT
Date: 06/06/1991

Action: Notice of Responsibility - #39568

 Global Id:
 T0608501516

 Action Type:
 ENFORCEMENT

 Date:
 12/01/1995

Action: Staff Letter - #22015

 Global Id:
 T0608501516

 Action Type:
 ENFORCEMENT

 Date:
 11/07/2003

Action: Closure/No Further Action Letter

 Global Id:
 T0608501516

 Action Type:
 RESPONSE

 Date:
 08/02/2001

Action: Site Assessment Report

Global Id: T0608501516
Action Type: RESPONSE
Date: 04/28/1989

Action: Other Report / Document

Global Id: T0608501516
Action Type: RESPONSE
Date: 06/26/1989

Action: Soil and Water Investigation Report

Global Id: T0608501516
Action Type: RESPONSE
Date: 08/27/2003

Action: Well Destruction Report

 Global Id:
 T0608501516

 Action Type:
 RESPONSE

 Date:
 03/19/1993

Action: Tank Removal Report / UST Sampling Report

 Global Id:
 T0608501516

 Action Type:
 RESPONSE

 Date:
 07/07/2006

Action: Other Report / Document

Global Id: T0608501516
Action Type: RESPONSE
Date: 07/07/2008

Action: Preliminary Site Assessment Report

 Global Id:
 T0608501516

 Action Type:
 RESPONSE

 Date:
 04/07/1989

Action: Unauthorized Release Form

Global Id: T0608501516

Direction Distance Elevation

evation Site Database(s) EPA ID Number

UNOCAL #5815 (Continued)

S100235568

EDR ID Number

Action Type: RESPONSE Date: 04/28/1989

Action: Other Report / Document

 Global Id:
 T0608501516

 Action Type:
 RESPONSE

 Date:
 01/01/1991

 Action:
 Correspondence

 Global Id:
 T0608501516

 Action Type:
 RESPONSE

 Date:
 06/03/2005

Action: Other Report / Document

Global Id: T0608501516
Action Type: RESPONSE
Date: 11/22/1989

Action: Monitoring Report - Quarterly

 Global Id:
 T0608501516

 Action Type:
 RESPONSE

 Date:
 11/24/1998

Action: Other Report / Document

 Global Id:
 T0608501516

 Action Type:
 RESPONSE

 Date:
 09/07/1993

Action: Request for Closure

 Global Id:
 T0608501516

 Action Type:
 RESPONSE

 Date:
 04/28/1989

 Action:
 Other Workplan

 Global Id:
 T0608501516

 Action Type:
 ENFORCEMENT

 Date:
 02/21/2008

Action: Staff Letter - #801220

 Global Id:
 T0608501516

 Action Type:
 Other

 Date:
 04/04/1989

 Action:
 Leak Stopped

 Global Id:
 T0608501516

 Action Type:
 RESPONSE

 Date:
 10/01/1995

Action: Other Report / Document

 Global Id:
 T0608501516

 Action Type:
 REMEDIATION

 Date:
 04/04/1989

 Action:
 Excavation

 Global Id:
 T0608501516

 Action Type:
 ENFORCEMENT

 Date:
 11/27/2007

MAP FINDINGS Map ID

Direction Distance

EDR ID Number Elevation Site Database(s) **EPA ID Number**

UNOCAL #5815 (Continued)

S100235568

Action: Staff Letter - #707211

T0608501516 Global Id: Action Type: **ENFORCEMENT** Date: 11/06/2007

Notice of Responsibility - #706011 Action:

Global Id: T0608501516 Action Type: **ENFORCEMENT** Date: 06/03/2005 Action: Other Report

Global Id: T0608501516 Action Type: Other Date: 04/07/1989 Action: Leak Reported

T0608501516 Global Id: Action Type: **ENFORCEMENT** 09/29/2008 Date: Action: Staff Letter

Global Id: T0608501516 Action Type: **ENFORCEMENT** Date: 12/19/2008

Action: Closure/No Further Action Letter

Global Id: T0608501516 Action Type: **RESPONSE** Date: 02/28/2008

Preliminary Site Assessment Workplan Action:

Global Id: T0608501516 Action Type: **RESPONSE** 07/01/2008 Date:

Action: Preliminary Site Assessment Report

T0608501516 Global Id: Action Type: Other 04/04/1989 Date: Action: Leak Discovery

LUST:

Global Id: T0608501516

Status: Open - Case Begin Date

04/04/1989 Status Date:

Global Id: T0608501516

Open - Site Assessment Status:

04/28/1989 Status Date:

Global Id: T0608501516

Status: Open - Site Assessment

Status Date: 06/26/1989

Global Id: T0608501516

Completed - Case Closed Status:

Direction Distance

Elevation Site Database(s) EPA ID Number

UNOCAL #5815 (Continued)

Status Date: 11/07/2003

Global Id: T0608501516
Status: Open - Reopen Case

Status Date: 11/06/2007

Global Id: T0608501516

Status: Open - Site Assessment

Status Date: 07/09/2008

Global Id: T0608501516

Status: Completed - Case Closed

Status Date: 12/19/2008

HIST CORTESE:

edr_fname: UNOCAL
edr_fadd1: 298 SARATOGA
City,State,Zip: SANTA CLARA, CA

Region: CORTESE Facility County Code: 43
Reg By: LTNKA
Reg Id: 43-1554

CERS:

Name: UNOCAL #5815

Address: 298 SARATOGA AVENUE City,State,Zip: SANTA CLARA, CA 95050

Site ID: 216447 CERS ID: 70608501516

CERS Description: Leaking Underground Storage Tank Cleanup Site

Affiliation:

Affiliation Type Desc: Regional Board Caseworker

Entity Name: Regional Water Board - SAN FRANCISCO BAY RWQCB (REGION 2)

Entity Title: Not reported

Affiliation Address: 1515 CLAY ST SUITE 1400

Affiliation City: OAKLAND
Affiliation State: CA

Affiliation Country: Not reported Affiliation Zip: Not reported Affiliation Phone: Not reported

EDR ID Number

S100235568

Count: 0 records. ORPHAN SUMMARY

City EDR ID Site Name Site Address Zip Database(s)

NO SITES FOUND

To maintain currency of the following federal and state databases, EDR contacts the appropriate governmental agency on a monthly or quarterly basis, as required.

Number of Days to Update: Provides confirmation that EDR is reporting records that have been updated within 90 days from the date the government agency made the information available to the public.

STANDARD ENVIRONMENTAL RECORDS

Federal NPL site list

NPL: National Priority List

National Priorities List (Superfund). The NPL is a subset of CERCLIS and identifies over 1,200 sites for priority cleanup under the Superfund Program. NPL sites may encompass relatively large areas. As such, EDR provides polygon coverage for over 1,000 NPL site boundaries produced by EPA's Environmental Photographic Interpretation Center (EPIC) and regional EPA offices.

Date of Government Version: 10/25/2019 Source: EPA
Date Data Arrived at EDR: 11/07/2019 Telephone: N/A

Date Made Active in Reports: 11/20/2019 Last EDR Contact: 12/10/2019

Number of Days to Update: 13 Next Scheduled EDR Contact: 01/13/2020
Data Release Frequency: Quarterly

NPL Site Boundaries

Sources

EPA's Environmental Photographic Interpretation Center (EPIC)

Telephone: 202-564-7333

EPA Region 1 EPA Region 6

Telephone 617-918-1143 Telephone: 214-655-6659

EPA Region 3 EPA Region 7

Telephone 215-814-5418 Telephone: 913-551-7247

EPA Region 4 EPA Region 8

Telephone 404-562-8033 Telephone: 303-312-6774

EPA Region 5 EPA Region 9

Telephone 312-886-6686 Telephone: 415-947-4246

EPA Region 10

Telephone 206-553-8665

Proposed NPL: Proposed National Priority List Sites

A site that has been proposed for listing on the National Priorities List through the issuance of a proposed rule in the Federal Register. EPA then accepts public comments on the site, responds to the comments, and places on the NPL those sites that continue to meet the requirements for listing.

Date of Government Version: 10/25/2019 Source: EPA
Date Data Arrived at EDR: 11/07/2019 Telephone: N/A

Date Made Active in Reports: 11/20/2019

Number of Days to Update: 13

Last EDR Contact: 12/09/2019

Next Scheduled EDR Contact:

Next Scheduled EDR Contact: 01/13/2020 Data Release Frequency: Quarterly

NPL LIENS: Federal Superfund Liens

Federal Superfund Liens. Under the authority granted the USEPA by CERCLA of 1980, the USEPA has the authority to file liens against real property in order to recover remedial action expenditures or when the property owner received notification of potential liability. USEPA compiles a listing of filed notices of Superfund Liens.

Date of Government Version: 10/15/1991 Date Data Arrived at EDR: 02/02/1994 Date Made Active in Reports: 03/30/1994

Number of Days to Update: 56

Source: EPA

Telephone: 202-564-4267 Last EDR Contact: 08/15/2011

Next Scheduled EDR Contact: 11/28/2011 Data Release Frequency: No Update Planned

Federal Delisted NPL site list

Delisted NPL: National Priority List Deletions

The National Oil and Hazardous Substances Pollution Contingency Plan (NCP) establishes the criteria that the EPA uses to delete sites from the NPL. In accordance with 40 CFR 300.425.(e), sites may be deleted from the NPL where no further response is appropriate.

Date of Government Version: 10/25/2019 Date Data Arrived at EDR: 11/07/2019 Date Made Active in Reports: 11/20/2019

Number of Days to Update: 13

Source: EPA Telephone: N/A

Last EDR Contact: 12/10/2019

Next Scheduled EDR Contact: 01/13/2020 Data Release Frequency: Quarterly

Federal CERCLIS list

FEDERAL FACILITY: Federal Facility Site Information listing

A listing of National Priority List (NPL) and Base Realignment and Closure (BRAC) sites found in the Comprehensive Environmental Response, Compensation and Liability Information System (CERCLIS) Database where EPA Federal Facilities Restoration and Reuse Office is involved in cleanup activities.

Date of Government Version: 04/03/2019 Date Data Arrived at EDR: 04/05/2019 Date Made Active in Reports: 05/14/2019

Number of Days to Update: 39

Source: Environmental Protection Agency Telephone: 703-603-8704

Last EDR Contact: 10/04/2019

Next Scheduled EDR Contact: 01/13/2020 Data Release Frequency: Varies

SEMS: Superfund Enterprise Management System

SEMS (Superfund Enterprise Management System) tracks hazardous waste sites, potentially hazardous waste sites, and remedial activities performed in support of EPA's Superfund Program across the United States. The list was formerly know as CERCLIS, renamed to SEMS by the EPA in 2015. The list contains data on potentially hazardous waste sites that have been reported to the USEPA by states, municipalities, private companies and private persons, pursuant to Section 103 of the Comprehensive Environmental Response, Compensation, and Liability Act (CERCLA). This dataset also contains sites which are either proposed to or on the National Priorities List (NPL) and the sites which are in the screening and assessment phase for possible inclusion on the NPL.

Date of Government Version: 10/25/2019 Date Data Arrived at EDR: 11/07/2019 Date Made Active in Reports: 11/21/2019

Number of Days to Update: 14

Source: EPA Telephone: 800-424-9346

Last EDR Contact: 12/09/2019

Next Scheduled EDR Contact: 01/27/2020 Data Release Frequency: Quarterly

Federal CERCLIS NFRAP site list

SEMS-ARCHIVE: Superfund Enterprise Management System Archive

SEMS-ARCHIVE (Superfund Enterprise Management System Archive) tracks sites that have no further interest under the Federal Superfund Program based on available information. The list was formerly known as the CERCLIS-NFRAP, renamed to SEMS ARCHIVE by the EPA in 2015. EPA may perform a minimal level of assessment work at a site while it is archived if site conditions change and/or new information becomes available. Archived sites have been removed and archived from the inventory of SEMS sites. Archived status indicates that, to the best of EPA's knowledge, assessment at a site has been completed and that EPA has determined no further steps will be taken to list the site on the National Priorities List (NPL), unless information indicates this decision was not appropriate or other considerations require a recommendation for listing at a later time. The decision does not necessarily mean that there is no hazard associated with a given site; it only means that based upon available information, the location is not judged to be potential NPL site.

Date of Government Version: 10/25/2019
Date Data Arrived at EDR: 11/07/2019
Date Made Active in Reports: 11/21/2019

Number of Days to Update: 14

Source: EPA

Telephone: 800-424-9346 Last EDR Contact: 12/09/2019

Next Scheduled EDR Contact: 01/27/2020 Data Release Frequency: Quarterly

Federal RCRA CORRACTS facilities list

CORRACTS: Corrective Action Report

CORRACTS identifies hazardous waste handlers with RCRA corrective action activity.

Date of Government Version: 06/24/2019
Date Data Arrived at EDR: 06/26/2019
Date Made Active in Reports: 10/17/2019

Number of Days to Update: 113

Source: EPA

Telephone: 800-424-9346 Last EDR Contact: 12/16/2019

Next Scheduled EDR Contact: 04/06/2020 Data Release Frequency: Quarterly

Federal RCRA non-CORRACTS TSD facilities list

RCRA-TSDF: RCRA - Treatment, Storage and Disposal

RCRAInfo is EPA's comprehensive information system, providing access to data supporting the Resource Conservation and Recovery Act (RCRA) of 1976 and the Hazardous and Solid Waste Amendments (HSWA) of 1984. The database includes selective information on sites which generate, transport, store, treat and/or dispose of hazardous waste as defined by the Resource Conservation and Recovery Act (RCRA). Transporters are individuals or entities that move hazardous waste from the generator offsite to a facility that can recycle, treat, store, or dispose of the waste. TSDFs treat, store, or dispose of the waste.

Date of Government Version: 06/24/2019 Date Data Arrived at EDR: 06/26/2019 Date Made Active in Reports: 10/17/2019

Number of Days to Update: 113

Source: Environmental Protection Agency

Telephone: (415) 495-8895 Last EDR Contact: 12/16/2019

Next Scheduled EDR Contact: 04/06/2020 Data Release Frequency: Quarterly

Federal RCRA generators list

RCRA-LQG: RCRA - Large Quantity Generators

RCRAInfo is EPA's comprehensive information system, providing access to data supporting the Resource Conservation and Recovery Act (RCRA) of 1976 and the Hazardous and Solid Waste Amendments (HSWA) of 1984. The database includes selective information on sites which generate, transport, store, treat and/or dispose of hazardous waste as defined by the Resource Conservation and Recovery Act (RCRA). Large quantity generators (LQGs) generate over 1,000 kilograms (kg) of hazardous waste, or over 1 kg of acutely hazardous waste per month.

Date of Government Version: 06/24/2019
Date Data Arrived at EDR: 06/26/2019
Date Made Active in Reports: 10/17/2019

Number of Days to Update: 113

Source: Environmental Protection Agency

Telephone: (415) 495-8895 Last EDR Contact: 12/16/2019

Next Scheduled EDR Contact: 04/06/2020 Data Release Frequency: Quarterly

RCRA-SQG: RCRA - Small Quantity Generators

RCRAInfo is EPA's comprehensive information system, providing access to data supporting the Resource Conservation and Recovery Act (RCRA) of 1976 and the Hazardous and Solid Waste Amendments (HSWA) of 1984. The database includes selective information on sites which generate, transport, store, treat and/or dispose of hazardous waste as defined by the Resource Conservation and Recovery Act (RCRA). Small quantity generators (SQGs) generate between 100 kg and 1,000 kg of hazardous waste per month.

Date of Government Version: 06/24/2019 Date Data Arrived at EDR: 06/26/2019 Date Made Active in Reports: 10/17/2019

Number of Days to Update: 113

Source: Environmental Protection Agency

Telephone: (415) 495-8895 Last EDR Contact: 12/16/2019

Next Scheduled EDR Contact: 04/06/2020 Data Release Frequency: Quarterly

RCRA-VSQG: RCRA - Very Small Quantity Generators (Formerly Conditionally Exempt Small Quantity Generators)
RCRAInfo is EPA's comprehensive information system, providing access to data supporting the Resource Conservation
and Recovery Act (RCRA) of 1976 and the Hazardous and Solid Waste Amendments (HSWA) of 1984. The database
includes selective information on sites which generate, transport, store, treat and/or dispose of hazardous waste
as defined by the Resource Conservation and Recovery Act (RCRA). Very small quantity generators (VSQGs) generate
less than 100 kg of hazardous waste, or less than 1 kg of acutely hazardous waste per month.

Date of Government Version: 06/24/2019 Date Data Arrived at EDR: 06/26/2019 Date Made Active in Reports: 10/17/2019

Number of Days to Update: 113

Source: Environmental Protection Agency

Telephone: (415) 495-8895 Last EDR Contact: 12/16/2019

Next Scheduled EDR Contact: 04/06/2020 Data Release Frequency: Quarterly

Federal institutional controls / engineering controls registries

LUCIS: Land Use Control Information System

LUCIS contains records of land use control information pertaining to the former Navy Base Realignment and Closure properties.

Date of Government Version: 08/13/2019 Date Data Arrived at EDR: 08/20/2019 Date Made Active in Reports: 08/26/2019

Number of Days to Update: 6

Source: Department of the Navy Telephone: 843-820-7326 Last EDR Contact: 11/07/2019

Next Scheduled EDR Contact: 02/24/2020 Data Release Frequency: Varies

US ENG CONTROLS: Engineering Controls Sites List

A listing of sites with engineering controls in place. Engineering controls include various forms of caps, building foundations, liners, and treatment methods to create pathway elimination for regulated substances to enter environmental media or effect human health.

Date of Government Version: 08/19/2019 Date Data Arrived at EDR: 08/20/2019 Date Made Active in Reports: 08/26/2019

Number of Days to Update: 6

Source: Environmental Protection Agency

Telephone: 703-603-0695 Last EDR Contact: 11/22/2019

Next Scheduled EDR Contact: 03/09/2020 Data Release Frequency: Varies

US INST CONTROL: Sites with Institutional Controls

A listing of sites with institutional controls in place. Institutional controls include administrative measures, such as groundwater use restrictions, construction restrictions, property use restrictions, and post remediation care requirements intended to prevent exposure to contaminants remaining on site. Deed restrictions are generally required as part of the institutional controls.

Date of Government Version: 08/19/2019 Date Data Arrived at EDR: 08/20/2019 Date Made Active in Reports: 08/26/2019

Number of Days to Update: 6

Source: Environmental Protection Agency

Telephone: 703-603-0695 Last EDR Contact: 11/22/2019

Next Scheduled EDR Contact: 03/09/2020

Data Release Frequency: Varies

Federal ERNS list

ERNS: Emergency Response Notification System

Emergency Response Notification System. ERNS records and stores information on reported releases of oil and hazardous substances.

Date of Government Version: 09/09/2019 Date Data Arrived at EDR: 09/09/2019 Date Made Active in Reports: 09/23/2019

Number of Days to Update: 14

Source: National Response Center, United States Coast Guard

Telephone: 202-267-2180 Last EDR Contact: 09/09/2019

Next Scheduled EDR Contact: 01/06/2020 Data Release Frequency: Quarterly

State- and tribal - equivalent NPL

RESPONSE: State Response Sites

Identifies confirmed release sites where DTSC is involved in remediation, either in a lead or oversight capacity. These confirmed release sites are generally high-priority and high potential risk.

Date of Government Version: 07/29/2019
Date Data Arrived at EDR: 07/31/2019
Date Made Active in Reports: 10/08/2019

Number of Days to Update: 69

Source: Department of Toxic Substances Control

Telephone: 916-323-3400 Last EDR Contact: 10/29/2019

Next Scheduled EDR Contact: 02/10/2020 Data Release Frequency: Quarterly

State- and tribal - equivalent CERCLIS

ENVIROSTOR: EnviroStor Database

The Department of Toxic Substances Control's (DTSC's) Site Mitigation and Brownfields Reuse Program's (SMBRP's) EnviroStor database identifes sites that have known contamination or sites for which there may be reasons to investigate further. The database includes the following site types: Federal Superfund sites (National Priorities List (NPL)); State Response, including Military Facilities and State Superfund; Voluntary Cleanup; and School sites. EnviroStor provides similar information to the information that was available in CalSites, and provides additional site information, including, but not limited to, identification of formerly-contaminated properties that have been released for reuse, properties where environmental deed restrictions have been recorded to prevent inappropriate land uses, and risk characterization information that is used to assess potential impacts to public health and the environment at contaminated sites.

Date of Government Version: 07/29/2019 Date Data Arrived at EDR: 07/31/2019 Date Made Active in Reports: 10/08/2019

Number of Days to Update: 69

Source: Department of Toxic Substances Control

Telephone: 916-323-3400 Last EDR Contact: 10/29/2019

Next Scheduled EDR Contact: 02/10/2020 Data Release Frequency: Quarterly

State and tribal landfill and/or solid waste disposal site lists

SWF/LF (SWIS): Solid Waste Information System

Active, Closed and Inactive Landfills. SWF/LF records typically contain an inventory of solid waste disposal facilities or landfills. These may be active or inactive facilities or open dumps that failed to meet RCRA Section 4004 criteria for solid waste landfills or disposal sites.

Date of Government Version: 08/12/2019 Date Data Arrived at EDR: 08/13/2019 Date Made Active in Reports: 10/09/2019

Number of Days to Update: 57

Source: Department of Resources Recycling and Recovery

Telephone: 916-341-6320 Last EDR Contact: 11/12/2019

Next Scheduled EDR Contact: 02/24/2020 Data Release Frequency: Quarterly

State and tribal leaking storage tank lists

LUST: Leaking Underground Fuel Tank Report (GEOTRACKER)

Leaking Underground Storage Tank (LUST) Sites included in GeoTracker. GeoTracker is the Water Boards data management system for sites that impact, or have the potential to impact, water quality in California, with emphasis on groundwater.

Date of Government Version: 09/09/2019 Date Data Arrived at EDR: 09/09/2019 Date Made Active in Reports: 10/31/2019

Number of Days to Update: 52

Source: State Water Resources Control Board

Telephone: see region list Last EDR Contact: 12/10/2019

Next Scheduled EDR Contact: 03/23/2020 Data Release Frequency: Quarterly

LUST REG 9: Leaking Underground Storage Tank Report

Orange, Riverside, San Diego counties. For more current information, please refer to the State Water Resources Control Board's LUST database.

Date of Government Version: 03/01/2001 Date Data Arrived at EDR: 04/23/2001 Date Made Active in Reports: 05/21/2001

Number of Days to Update: 28

Source: California Regional Water Quality Control Board San Diego Region (9)

Telephone: 858-637-5595 Last EDR Contact: 09/26/2011

Next Scheduled EDR Contact: 01/09/2012 Data Release Frequency: No Update Planned

LUST REG 8: Leaking Underground Storage Tanks

California Regional Water Quality Control Board Santa Ana Region (8). For more current information, please refer to the State Water Resources Control Board's LUST database.

Date of Government Version: 02/14/2005 Date Data Arrived at EDR: 02/15/2005 Date Made Active in Reports: 03/28/2005

Number of Days to Update: 41

Source: California Regional Water Quality Control Board Santa Ana Region (8)

Telephone: 909-782-4496 Last EDR Contact: 08/15/2011

Next Scheduled EDR Contact: 11/28/2011 Data Release Frequency: No Update Planned

LUST REG 7: Leaking Underground Storage Tank Case Listing

Leaking Underground Storage Tank locations. Imperial, Riverside, San Diego, Santa Barbara counties.

Date of Government Version: 02/26/2004 Date Data Arrived at EDR: 02/26/2004 Date Made Active in Reports: 03/24/2004

Number of Days to Update: 27

Source: California Regional Water Quality Control Board Colorado River Basin Region (7)

Telephone: 760-776-8943 Last EDR Contact: 08/01/2011

Next Scheduled EDR Contact: 11/14/2011 Data Release Frequency: No Update Planned

LUST REG 5: Leaking Underground Storage Tank Database

Leaking Underground Storage Tank locations. Alameda, Alpine, Amador, Butte, Colusa, Contra Costa, Calveras, El Dorado, Fresno, Glenn, Kern, Kings, Lake, Lassen, Madera, Mariposa, Merced, Modoc, Napa, Nevada, Placer, Plumas, Sacramento, San Joaquin, Shasta, Solano, Stanislaus, Sutter, Tehama, Tulare, Tuolumne, Yolo, Yuba counties.

Date of Government Version: 07/01/2008 Date Data Arrived at EDR: 07/22/2008 Date Made Active in Reports: 07/31/2008

Number of Days to Update: 9

Source: California Regional Water Quality Control Board Central Valley Region (5)

Telephone: 916-464-4834 Last EDR Contact: 07/01/2011

Next Scheduled EDR Contact: 10/17/2011 Data Release Frequency: No Update Planned

LUST REG 4: Underground Storage Tank Leak List

Los Angeles, Ventura counties. For more current information, please refer to the State Water Resources Control Board's LUST database.

Date of Government Version: 09/07/2004 Date Data Arrived at EDR: 09/07/2004 Date Made Active in Reports: 10/12/2004

Number of Days to Update: 35

Source: California Regional Water Quality Control Board Los Angeles Region (4)

Telephone: 213-576-6710 Last EDR Contact: 09/06/2011

Next Scheduled EDR Contact: 12/19/2011 Data Release Frequency: No Update Planned

LUST REG 3: Leaking Underground Storage Tank Database

Leaking Underground Storage Tank locations. Monterey, San Benito, San Luis Obispo, Santa Barbara, Santa Cruz counties.

Date of Government Version: 05/19/2003 Date Data Arrived at EDR: 05/19/2003 Date Made Active in Reports: 06/02/2003

Number of Days to Update: 14

Source: California Regional Water Quality Control Board Central Coast Region (3)

Telephone: 805-542-4786 Last EDR Contact: 07/18/2011

Next Scheduled EDR Contact: 10/31/2011 Data Release Frequency: No Update Planned

LUST REG 2: Fuel Leak List

Leaking Underground Storage Tank locations. Alameda, Contra Costa, Marin, Napa, San Francisco, San Mateo, Santa Clara, Solano, Sonoma counties.

Date of Government Version: 09/30/2004 Date Data Arrived at EDR: 10/20/2004 Date Made Active in Reports: 11/19/2004

Number of Days to Update: 30

Source: California Regional Water Quality Control Board San Francisco Bay Region (2)

Telephone: 510-622-2433 Last EDR Contact: 09/19/2011

Next Scheduled EDR Contact: 01/02/2012 Data Release Frequency: No Update Planned

LUST REG 1: Active Toxic Site Investigation

Del Norte, Humboldt, Lake, Mendocino, Modoc, Siskiyou, Sonoma, Trinity counties. For more current information, please refer to the State Water Resources Control Board's LUST database.

Date of Government Version: 02/01/2001 Date Data Arrived at EDR: 02/28/2001 Date Made Active in Reports: 03/29/2001

Number of Days to Update: 29

Source: California Regional Water Quality Control Board North Coast (1)

Telephone: 707-570-3769 Last EDR Contact: 08/01/2011

Next Scheduled EDR Contact: 11/14/2011 Data Release Frequency: No Update Planned

LUST REG 6V: Leaking Underground Storage Tank Case Listing

Leaking Underground Storage Tank locations. Inyo, Kern, Los Angeles, Mono, San Bernardino counties.

Date of Government Version: 06/07/2005 Date Data Arrived at EDR: 06/07/2005 Date Made Active in Reports: 06/29/2005

Number of Days to Update: 22

Source: California Regional Water Quality Control Board Victorville Branch Office (6)

Telephone: 760-241-7365 Last EDR Contact: 09/12/2011

Next Scheduled EDR Contact: 12/26/2011 Data Release Frequency: No Update Planned

LUST REG 6L: Leaking Underground Storage Tank Case Listing

For more current information, please refer to the State Water Resources Control Board's LUST database.

Date of Government Version: 09/09/2003 Date Data Arrived at EDR: 09/10/2003 Date Made Active in Reports: 10/07/2003

Number of Days to Update: 27

Source: California Regional Water Quality Control Board Lahontan Region (6)

Telephone: 530-542-5572 Last EDR Contact: 09/12/2011

Next Scheduled EDR Contact: 12/26/2011 Data Release Frequency: No Update Planned

INDIAN LUST R9: Leaking Underground Storage Tanks on Indian Land LUSTs on Indian land in Arizona, California, New Mexico and Nevada

Date of Government Version: 04/08/2019
Date Data Arrived at EDR: 07/29/2019
Date Made Active in Reports: 10/17/2019

Number of Days to Update: 80

Source: Environmental Protection Agency

Telephone: 415-972-3372 Last EDR Contact: 12/04/2019

Next Scheduled EDR Contact: 02/03/2020 Data Release Frequency: Varies

INDIAN LUST R6: Leaking Underground Storage Tanks on Indian Land

LUSTs on Indian land in New Mexico and Oklahoma.

Date of Government Version: 05/01/2019 Date Data Arrived at EDR: 07/29/2019 Date Made Active in Reports: 10/17/2019

Number of Days to Update: 80

Source: EPA Region 6 Telephone: 214-665-6597 Last EDR Contact: 10/25/2019

Next Scheduled EDR Contact: 02/03/2020 Data Release Frequency: Varies

INDIAN LUST R10: Leaking Underground Storage Tanks on Indian Land LUSTs on Indian land in Alaska, Idaho, Oregon and Washington.

Date of Government Version: 04/16/2019 Date Data Arrived at EDR: 07/29/2019 Date Made Active in Reports: 10/17/2019

Number of Days to Update: 80

Source: EPA Region 10 Telephone: 206-553-2857 Last EDR Contact: 12/04/2019

Next Scheduled EDR Contact: 02/03/2020 Data Release Frequency: Varies

INDIAN LUST R7: Leaking Underground Storage Tanks on Indian Land

LUSTs on Indian land in Iowa, Kansas, and Nebraska

Date of Government Version: 07/02/2019 Date Data Arrived at EDR: 10/16/2019 Date Made Active in Reports: 10/24/2019

Number of Days to Update: 8

Source: EPA Region 7 Telephone: 913-551-7003 Last EDR Contact: 12/16/2020

Next Scheduled EDR Contact: 02/03/2020 Data Release Frequency: Varies

INDIAN LUST R4: Leaking Underground Storage Tanks on Indian Land LUSTs on Indian land in Florida, Mississippi and North Carolina.

Date of Government Version: 04/12/2019 Date Data Arrived at EDR: 07/29/2019 Date Made Active in Reports: 10/17/2019

Number of Days to Update: 80

Source: EPA Region 4 Telephone: 404-562-8677 Last EDR Contact: 12/03/2019

Next Scheduled EDR Contact: 02/03/2020 Data Release Frequency: Varies

INDIAN LUST R5: Leaking Underground Storage Tanks on Indian Land

Leaking underground storage tanks located on Indian Land in Michigan, Minnesota and Wisconsin.

Date of Government Version: 04/08/2019 Date Data Arrived at EDR: 07/30/2019 Date Made Active in Reports: 10/17/2019

Number of Days to Update: 79

Source: EPA, Region 5 Telephone: 312-886-7439 Last EDR Contact: 12/04/2019

Next Scheduled EDR Contact: 02/03/2020 Data Release Frequency: Varies

INDIAN LUST R8: Leaking Underground Storage Tanks on Indian Land

LUSTs on Indian land in Colorado, Montana, North Dakota, South Dakota, Utah and Wyoming.

Date of Government Version: 05/02/2019 Date Data Arrived at EDR: 10/22/2019 Date Made Active in Reports: 11/11/2019

Number of Days to Update: 20

Source: EPA Region 8 Telephone: 303-312-6271 Last EDR Contact: 12/04/2019

Next Scheduled EDR Contact: 02/03/2020 Data Release Frequency: Varies

INDIAN LUST R1: Leaking Underground Storage Tanks on Indian Land
A listing of leaking underground storage tank locations on Indian Land.

Date of Government Version: 04/11/2019 Date Data Arrived at EDR: 07/29/2019 Date Made Active in Reports: 10/17/2019

Number of Days to Update: 80

Source: EPA Region 1 Telephone: 617-918-1313 Last EDR Contact: 12/04/2019

Next Scheduled EDR Contact: 02/03/2020 Data Release Frequency: Varies

CPS-SLIC: Statewide SLIC Cases (GEOTRACKER)

Cleanup Program Sites (CPS; also known as Site Cleanups [SC] and formerly known as Spills, Leaks, Investigations, and Cleanups [SLIC] sites) included in GeoTracker. GeoTracker is the Water Boards data management system for sites that impact, or have the potential to impact, water quality in California, with emphasis on groundwater.

Date of Government Version: 09/09/2019 Date Data Arrived at EDR: 09/09/2019 Date Made Active in Reports: 11/06/2019

Number of Days to Update: 58

Source: State Water Resources Control Board Telephone: 866-480-1028

Last EDR Contact: 12/10/2019

Next Scheduled EDR Contact: 03/23/2020

Data Release Frequency: Varies

SLIC REG 1: Active Toxic Site Investigations

The SLIC (Spills, Leaks, Investigations and Cleanup) program is designed to protect and restore water quality

from spills, leaks, and similar discharges.

Date of Government Version: 04/03/2003 Date Data Arrived at EDR: 04/07/2003 Date Made Active in Reports: 04/25/2003

Number of Days to Update: 18

Source: California Regional Water Quality Control Board, North Coast Region (1)

Telephone: 707-576-2220 Last EDR Contact: 08/01/2011

Next Scheduled EDR Contact: 11/14/2011 Data Release Frequency: No Update Planned

SLIC REG 2: Spills, Leaks, Investigation & Cleanup Cost Recovery Listing

The SLIC (Spills, Leaks, Investigations and Cleanup) program is designed to protect and restore water quality

from spills, leaks, and similar discharges.

Date of Government Version: 09/30/2004 Date Data Arrived at EDR: 10/20/2004 Date Made Active in Reports: 11/19/2004

Number of Days to Update: 30

Source: Regional Water Quality Control Board San Francisco Bay Region (2)

Telephone: 510-286-0457 Last EDR Contact: 09/19/2011

Next Scheduled EDR Contact: 01/02/2012 Data Release Frequency: No Update Planned

SLIC REG 3: Spills, Leaks, Investigation & Cleanup Cost Recovery Listing

The SLIC (Spills, Leaks, Investigations and Cleanup) program is designed to protect and restore water quality

from spills, leaks, and similar discharges.

Date of Government Version: 05/18/2006 Date Data Arrived at EDR: 05/18/2006 Date Made Active in Reports: 06/15/2006

Number of Days to Update: 28

Source: California Regional Water Quality Control Board Central Coast Region (3)

Telephone: 805-549-3147 Last EDR Contact: 07/18/2011

Next Scheduled EDR Contact: 10/31/2011 Data Release Frequency: No Update Planned

SLIC REG 4: Spills, Leaks, Investigation & Cleanup Cost Recovery Listing

The SLIC (Spills, Leaks, Investigations and Cleanup) program is designed to protect and restore water quality

from spills, leaks, and similar discharges.

Date of Government Version: 11/17/2004 Date Data Arrived at EDR: 11/18/2004 Date Made Active in Reports: 01/04/2005

Number of Days to Update: 47

Source: Region Water Quality Control Board Los Angeles Region (4)

Telephone: 213-576-6600 Last EDR Contact: 07/01/2011

Next Scheduled EDR Contact: 10/17/2011 Data Release Frequency: No Update Planned

SLIC REG 5: Spills, Leaks, Investigation & Cleanup Cost Recovery Listing

The SLIC (Spills, Leaks, Investigations and Cleanup) program is designed to protect and restore water quality

from spills, leaks, and similar discharges.

Date of Government Version: 04/01/2005 Date Data Arrived at EDR: 04/05/2005 Date Made Active in Reports: 04/21/2005

Number of Days to Update: 16

Source: Regional Water Quality Control Board Central Valley Region (5)

Telephone: 916-464-3291 Last EDR Contact: 09/12/2011

Next Scheduled EDR Contact: 12/26/2011 Data Release Frequency: No Update Planned

SLIC REG 6V: Spills, Leaks, Investigation & Cleanup Cost Recovery Listing

The SLIC (Spills, Leaks, Investigations and Cleanup) program is designed to protect and restore water quality

from spills, leaks, and similar discharges.

Date of Government Version: 05/24/2005 Date Data Arrived at EDR: 05/25/2005 Date Made Active in Reports: 06/16/2005

Number of Days to Update: 22

Source: Regional Water Quality Control Board, Victorville Branch

Telephone: 619-241-6583 Last EDR Contact: 08/15/2011

Next Scheduled EDR Contact: 11/28/2011 Data Release Frequency: No Update Planned

SLIC REG 6L: SLIC Sites

The SLIC (Spills, Leaks, Investigations and Cleanup) program is designed to protect and restore water quality

from spills, leaks, and similar discharges.

Date of Government Version: 09/07/2004 Date Data Arrived at EDR: 09/07/2004 Date Made Active in Reports: 10/12/2004

Number of Days to Update: 35

Source: California Regional Water Quality Control Board, Lahontan Region

Telephone: 530-542-5574 Last EDR Contact: 08/15/2011

Next Scheduled EDR Contact: 11/28/2011 Data Release Frequency: No Update Planned

SLIC REG 7: SLIC List

The SLIC (Spills, Leaks, Investigations and Cleanup) program is designed to protect and restore water quality

from spills, leaks, and similar discharges.

Date of Government Version: 11/24/2004 Date Data Arrived at EDR: 11/29/2004 Date Made Active in Reports: 01/04/2005

Number of Days to Update: 36

Source: California Regional Quality Control Board, Colorado River Basin Region

Telephone: 760-346-7491 Last EDR Contact: 08/01/2011

Next Scheduled EDR Contact: 11/14/2011 Data Release Frequency: No Update Planned

SLIC REG 8: Spills, Leaks, Investigation & Cleanup Cost Recovery Listing

The SLIC (Spills, Leaks, Investigations and Cleanup) program is designed to protect and restore water quality

from spills, leaks, and similar discharges.

Date of Government Version: 04/03/2008 Date Data Arrived at EDR: 04/03/2008 Date Made Active in Reports: 04/14/2008

Number of Days to Update: 11

Source: California Region Water Quality Control Board Santa Ana Region (8)

Telephone: 951-782-3298 Last EDR Contact: 09/12/2011

Next Scheduled EDR Contact: 12/26/2011 Data Release Frequency: No Update Planned

SLIC REG 9: Spills, Leaks, Investigation & Cleanup Cost Recovery Listing

The SLIC (Spills, Leaks, Investigations and Cleanup) program is designed to protect and restore water quality

from spills, leaks, and similar discharges.

Date of Government Version: 09/10/2007 Date Data Arrived at EDR: 09/11/2007 Date Made Active in Reports: 09/28/2007

Number of Days to Update: 17

Source: California Regional Water Quality Control Board San Diego Region (9)

Telephone: 858-467-2980 Last EDR Contact: 08/08/2011

Next Scheduled EDR Contact: 11/21/2011 Data Release Frequency: No Update Planned

State and tribal registered storage tank lists

FEMA UST: Underground Storage Tank Listing

A listing of all FEMA owned underground storage tanks.

Date of Government Version: 08/27/2019 Date Data Arrived at EDR: 08/28/2019 Date Made Active in Reports: 11/11/2019

Number of Days to Update: 75

Source: FEMA

Telephone: 202-646-5797 Last EDR Contact: 10/11/2019

Next Scheduled EDR Contact: 01/20/2020 Data Release Frequency: Varies

UST: Active UST Facilities

Active UST facilities gathered from the local regulatory agencies

Date of Government Version: 09/09/2019 Date Data Arrived at EDR: 09/09/2019 Date Made Active in Reports: 10/31/2019

Number of Days to Update: 52

Source: SWRCB Telephone: 916-341-5851 Last EDR Contact: 12/10/2019

Next Scheduled EDR Contact: 03/23/2020 Data Release Frequency: Semi-Annually

UST CLOSURE: Proposed Closure of Underground Storage Tank (UST) Cases

UST cases that are being considered for closure by either the State Water Resources Control Board or the Executive Director have been posted for a 60-day public comment period. UST Case Closures being proposed for consideration by the State Water Resources Control Board. These are primarily UST cases that meet closure criteria under the decisional framework in State Water Board Resolution No. 92-49 and other Board orders. UST Case Closures proposed for consideration by the Executive Director pursuant to State Water Board Resolution No. 2012-0061. These are cases that meet the criteria of the Low-Threat UST Case Closure Policy. UST Case Closure Review Denials and Approved Orders.

Date of Government Version: 09/06/2019 Date Data Arrived at EDR: 09/09/2019 Date Made Active in Reports: 10/31/2019

Number of Days to Update: 52

Source: State Water Resources Control Board

Telephone: 916-327-7844 Last EDR Contact: 12/10/2019

Next Scheduled EDR Contact: 03/23/2020 Data Release Frequency: Varies

MILITARY UST SITES: Military UST Sites (GEOTRACKER)

Military ust sites

Date of Government Version: 09/09/2019 Date Data Arrived at EDR: 09/09/2019 Date Made Active in Reports: 11/01/2019

Number of Days to Update: 53

Source: State Water Resources Control Board

Telephone: 866-480-1028 Last EDR Contact: 12/10/2019

Next Scheduled EDR Contact: 03/23/2020 Data Release Frequency: Varies

AST: Aboveground Petroleum Storage Tank Facilities

A listing of aboveground storage tank petroleum storage tank locations.

Date of Government Version: 07/06/2016 Date Data Arrived at EDR: 07/12/2016 Date Made Active in Reports: 09/19/2016

Number of Days to Update: 69

Source: California Environmental Protection Agency

Telephone: 916-327-5092 Last EDR Contact: 12/11/2019

Next Scheduled EDR Contact: 03/30/2020 Data Release Frequency: Varies

INDIAN UST R9: Underground Storage Tanks on Indian Land

The Indian Underground Storage Tank (UST) database provides information about underground storage tanks on Indian land in EPA Region 9 (Arizona, California, Hawaii, Nevada, the Pacific Islands, and Tribal Nations).

Date of Government Version: 04/08/2019 Date Data Arrived at EDR: 07/29/2019 Date Made Active in Reports: 10/17/2019

Number of Days to Update: 80

Source: EPA Region 9 Telephone: 415-972-3368 Last EDR Contact: 12/04/2019

Next Scheduled EDR Contact: 02/03/2020 Data Release Frequency: Varies

INDIAN UST R8: Underground Storage Tanks on Indian Land

The Indian Underground Storage Tank (UST) database provides information about underground storage tanks on Indian land in EPA Region 8 (Colorado, Montana, North Dakota, South Dakota, Utah, Wyoming and 27 Tribal Nations).

Date of Government Version: 05/02/2019 Date Data Arrived at EDR: 10/22/2019 Date Made Active in Reports: 11/11/2019

Number of Days to Update: 20

Source: EPA Region 8 Telephone: 303-312-6137 Last EDR Contact: 12/04/2019

Next Scheduled EDR Contact: 02/03/2020 Data Release Frequency: Varies

INDIAN UST R6: Underground Storage Tanks on Indian Land

The Indian Underground Storage Tank (UST) database provides information about underground storage tanks on Indian land in EPA Region 6 (Louisiana, Arkansas, Oklahoma, New Mexico, Texas and 65 Tribes).

Date of Government Version: 05/01/2019 Date Data Arrived at EDR: 07/29/2019 Date Made Active in Reports: 10/17/2019

Number of Days to Update: 80

Source: EPA Region 6 Telephone: 214-665-7591 Last EDR Contact: 12/04/2019

Next Scheduled EDR Contact: 02/03/2020 Data Release Frequency: Varies

INDIAN UST R5: Underground Storage Tanks on Indian Land

The Indian Underground Storage Tank (UST) database provides information about underground storage tanks on Indian land in EPA Region 5 (Michigan, Minnesota and Wisconsin and Tribal Nations).

Date of Government Version: 04/08/2019 Date Data Arrived at EDR: 07/29/2019 Date Made Active in Reports: 10/17/2019

Number of Days to Update: 80

Source: EPA Region 5 Telephone: 312-886-6136 Last EDR Contact: 12/04/2019

Next Scheduled EDR Contact: 02/03/2020 Data Release Frequency: Varies

INDIAN UST R4: Underground Storage Tanks on Indian Land

The Indian Underground Storage Tank (UST) database provides information about underground storage tanks on Indian land in EPA Region 4 (Alabama, Florida, Georgia, Kentucky, Mississippi, North Carolina, South Carolina, Tennessee and Tribal Nations)

Date of Government Version: 04/12/2019 Date Data Arrived at EDR: 07/29/2019 Date Made Active in Reports: 10/17/2019

Number of Days to Update: 80

Source: EPA Region 4 Telephone: 404-562-9424 Last EDR Contact: 12/03/2019

Next Scheduled EDR Contact: 02/03/2020 Data Release Frequency: Varies

INDIAN UST R7: Underground Storage Tanks on Indian Land

The Indian Underground Storage Tank (UST) database provides information about underground storage tanks on Indian land in EPA Region 7 (Iowa, Kansas, Missouri, Nebraska, and 9 Tribal Nations).

Date of Government Version: 05/02/2019 Date Data Arrived at EDR: 07/29/2019 Date Made Active in Reports: 10/17/2019

Number of Days to Update: 80

Source: EPA Region 7 Telephone: 913-551-7003 Last EDR Contact: 12/04/2019

Next Scheduled EDR Contact: 02/03/2020 Data Release Frequency: Varies

INDIAN UST R1: Underground Storage Tanks on Indian Land

The Indian Underground Storage Tank (UST) database provides information about underground storage tanks on Indian land in EPA Region 1 (Connecticut, Maine, Massachusetts, New Hampshire, Rhode Island, Vermont and ten Tribal Nations).

Date of Government Version: 04/11/2019 Date Data Arrived at EDR: 07/30/2019 Date Made Active in Reports: 10/17/2019

Number of Days to Update: 79

Source: EPA, Region 1 Telephone: 617-918-1313 Last EDR Contact: 12/04/2019

Next Scheduled EDR Contact: 02/03/2020 Data Release Frequency: Varies

INDIAN UST R10: Underground Storage Tanks on Indian Land

The Indian Underground Storage Tank (UST) database provides information about underground storage tanks on Indian land in EPA Region 10 (Alaska, Idaho, Oregon, Washington, and Tribal Nations).

Date of Government Version: 04/16/2019 Date Data Arrived at EDR: 07/30/2019 Date Made Active in Reports: 10/17/2019

Number of Days to Update: 79

Source: EPA Region 10 Telephone: 206-553-2857 Last EDR Contact: 12/04/2019

Next Scheduled EDR Contact: 02/03/2020 Data Release Frequency: Varies

State and tribal voluntary cleanup sites

VCP: Voluntary Cleanup Program Properties

Contains low threat level properties with either confirmed or unconfirmed releases and the project proponents have request that DTSC oversee investigation and/or cleanup activities and have agreed to provide coverage for DTSC's costs.

Date of Government Version: 07/29/2019 Date Data Arrived at EDR: 07/31/2019 Date Made Active in Reports: 10/08/2019

Number of Days to Update: 69

Source: Department of Toxic Substances Control

Telephone: 916-323-3400 Last EDR Contact: 10/29/2019

Next Scheduled EDR Contact: 02/10/2020 Data Release Frequency: Quarterly

INDIAN VCP R1: Voluntary Cleanup Priority Listing

A listing of voluntary cleanup priority sites located on Indian Land located in Region 1.

Date of Government Version: 07/27/2015 Date Data Arrived at EDR: 09/29/2015 Date Made Active in Reports: 02/18/2016

Number of Days to Update: 142

Source: EPA, Region 1 Telephone: 617-918-1102 Last EDR Contact: 12/17/2019

Next Scheduled EDR Contact: 04/06/2020 Data Release Frequency: Varies

INDIAN VCP R7: Voluntary Cleanup Priority Lisitng

A listing of voluntary cleanup priority sites located on Indian Land located in Region 7.

Date of Government Version: 03/20/2008 Date Data Arrived at EDR: 04/22/2008 Date Made Active in Reports: 05/19/2008

Number of Days to Update: 27

Source: EPA, Region 7 Telephone: 913-551-7365 Last EDR Contact: 04/20/2009

Next Scheduled EDR Contact: 07/20/2009 Data Release Frequency: Varies

State and tribal Brownfields sites

BROWNFIELDS: Considered Brownfieds Sites Listing

A listing of sites the SWRCB considers to be Brownfields since these are sites have come to them through the MOA Process.

Date of Government Version: 09/23/2019 Date Data Arrived at EDR: 09/24/2019 Date Made Active in Reports: 11/06/2019

Number of Days to Update: 43

Source: State Water Resources Control Board

Telephone: 916-323-7905 Last EDR Contact: 09/24/2019

Next Scheduled EDR Contact: 01/06/2020 Data Release Frequency: Quarterly

ADDITIONAL ENVIRONMENTAL RECORDS

Local Brownfield lists

US BROWNFIELDS: A Listing of Brownfields Sites

Brownfields are real property, the expansion, redevelopment, or reuse of which may be complicated by the presence or potential presence of a hazardous substance, pollutant, or contaminant. Cleaning up and reinvesting in these properties takes development pressures off of undeveloped, open land, and both improves and protects the environment. Assessment, Cleanup and Redevelopment Exchange System (ACRES) stores information reported by EPA Brownfields grant recipients on brownfields properties assessed or cleaned up with grant funding as well as information on Targeted Brownfields Assessments performed by EPA Regions. A listing of ACRES Brownfield sites is obtained from Cleanups in My Community. Cleanups in My Community provides information on Brownfields properties for which information is reported back to EPA, as well as areas served by Brownfields grant programs.

Date of Government Version: 06/03/2019 Date Data Arrived at EDR: 06/04/2019 Date Made Active in Reports: 08/26/2019

Number of Days to Update: 83

Source: Environmental Protection Agency

Telephone: 202-566-2777 Last EDR Contact: 12/16/2019

Next Scheduled EDR Contact: 03/30/2020 Data Release Frequency: Semi-Annually

Local Lists of Landfill / Solid Waste Disposal Sites

WMUDS/SWAT: Waste Management Unit Database

Waste Management Unit Database System. WMUDS is used by the State Water Resources Control Board staff and the Regional Water Quality Control Boards for program tracking and inventory of waste management units. WMUDS is composed of the following databases: Facility Information, Scheduled Inspections Information, Waste Management Unit Information, SWAT Program Information, SWAT Report Summary Information, SWAT Report Summary Data, Chapter 15 (formerly Subchapter 15) Information, Chapter 15 Monitoring Parameters, TPCA Program Information, RCRA Program Information, Closure Information, and Interested Parties Information.

Date of Government Version: 04/01/2000 Date Data Arrived at EDR: 04/10/2000 Date Made Active in Reports: 05/10/2000

Number of Days to Update: 30

Source: State Water Resources Control Board

Telephone: 916-227-4448 Last EDR Contact: 10/25/2019

Next Scheduled EDR Contact: 02/10/2020 Data Release Frequency: No Update Planned

SWRCY: Recycler Database

A listing of recycling facilities in California.

Date of Government Version: 09/09/2019 Date Data Arrived at EDR: 09/09/2019 Date Made Active in Reports: 11/07/2019

Number of Days to Update: 59

Source: Department of Conservation

Telephone: 916-323-3836 Last EDR Contact: 12/10/2019

Next Scheduled EDR Contact: 03/23/2020 Data Release Frequency: Quarterly

HAULERS: Registered Waste Tire Haulers Listing A listing of registered waste tire haulers.

Date of Government Version: 03/26/2019 Date Data Arrived at EDR: 03/27/2019 Date Made Active in Reports: 04/30/2019

Number of Days to Update: 34

Source: Integrated Waste Management Board

Telephone: 916-341-6422 Last EDR Contact: 11/07/2019

Next Scheduled EDR Contact: 02/24/2020 Data Release Frequency: Varies

INDIAN ODI: Report on the Status of Open Dumps on Indian Lands

Location of open dumps on Indian land.

Date of Government Version: 12/31/1998 Date Data Arrived at EDR: 12/03/2007 Date Made Active in Reports: 01/24/2008

Number of Days to Update: 52

Source: Environmental Protection Agency

Telephone: 703-308-8245 Last EDR Contact: 10/28/2019

Next Scheduled EDR Contact: 02/10/2020 Data Release Frequency: Varies

DEBRIS REGION 9: Torres Martinez Reservation Illegal Dump Site Locations

A listing of illegal dump sites location on the Torres Martinez Indian Reservation located in eastern Riverside County and northern Imperial County, California.

Date of Government Version: 01/12/2009 Date Data Arrived at EDR: 05/07/2009 Date Made Active in Reports: 09/21/2009

Number of Days to Update: 137

Source: EPA, Region 9 Telephone: 415-947-4219 Last EDR Contact: 10/17/2019

Next Scheduled EDR Contact: 02/03/2020 Data Release Frequency: No Update Planned

ODI: Open Dump Inventory

An open dump is defined as a disposal facility that does not comply with one or more of the Part 257 or Part 258 Subtitle D Criteria.

Date of Government Version: 06/30/1985 Date Data Arrived at EDR: 08/09/2004 Date Made Active in Reports: 09/17/2004

Number of Days to Update: 39

Source: Environmental Protection Agency

Telephone: 800-424-9346 Last EDR Contact: 06/09/2004 Next Scheduled EDR Contact: N/A

Data Release Frequency: No Update Planned

IHS OPEN DUMPS: Open Dumps on Indian Land

A listing of all open dumps located on Indian Land in the United States.

Date of Government Version: 04/01/2014 Date Data Arrived at EDR: 08/06/2014 Date Made Active in Reports: 01/29/2015

Number of Days to Update: 176

Source: Department of Health & Human Serivces, Indian Health Service

Telephone: 301-443-1452 Last EDR Contact: 11/01/2019

Next Scheduled EDR Contact: 02/10/2020

Data Release Frequency: Varies

Local Lists of Hazardous waste / Contaminated Sites

US HIST CDL: National Clandestine Laboratory Register

A listing of clandestine drug lab locations that have been removed from the DEAs National Clandestine Laboratory Register.

Date of Government Version: 06/11/2019 Date Data Arrived at EDR: 06/13/2019 Date Made Active in Reports: 09/03/2019

Number of Days to Update: 82

Source: Drug Enforcement Administration

Telephone: 202-307-1000 Last EDR Contact: 11/20/2019

Next Scheduled EDR Contact: 03/09/2020 Data Release Frequency: No Update Planned

HIST CAL-SITES: Calsites Database

The Calsites database contains potential or confirmed hazardous substance release properties. In 1996, California EPA reevaluated and significantly reduced the number of sites in the Calsites database. No longer updated by the state agency. It has been replaced by ENVIROSTOR.

Date of Government Version: 08/08/2005 Date Data Arrived at EDR: 08/03/2006 Date Made Active in Reports: 08/24/2006

Number of Days to Update: 21

Source: Department of Toxic Substance Control

Telephone: 916-323-3400 Last EDR Contact: 02/23/2009

Next Scheduled EDR Contact: 05/25/2009 Data Release Frequency: No Update Planned

SCH: School Property Evaluation Program

This category contains proposed and existing school sites that are being evaluated by DTSC for possible hazardous materials contamination. In some cases, these properties may be listed in the CalSites category depending on the level of threat to public health and safety or the environment they pose.

Date of Government Version: 07/29/2019 Date Data Arrived at EDR: 07/31/2019 Date Made Active in Reports: 10/08/2019

Number of Days to Update: 69

Source: Department of Toxic Substances Control

Telephone: 916-323-3400 Last EDR Contact: 10/29/2019

Next Scheduled EDR Contact: 02/10/2020 Data Release Frequency: Quarterly

CDL: Clandestine Drug Labs

A listing of drug lab locations. Listing of a location in this database does not indicate that any illegal drug lab materials were or were not present there, and does not constitute a determination that the location either requires or does not require additional cleanup work.

Date of Government Version: 06/30/2018 Date Data Arrived at EDR: 07/16/2019 Date Made Active in Reports: 09/24/2019

Number of Days to Update: 70

Source: Department of Toxic Substances Control

Telephone: 916-255-6504 Last EDR Contact: 09/24/2019

Next Scheduled EDR Contact: 01/20/2020 Data Release Frequency: Varies

TOXIC PITS: Toxic Pits Cleanup Act Sites

Toxic PITS Cleanup Act Sites. TOXIC PITS identifies sites suspected of containing hazardous substances where cleanup has not yet been completed.

Date of Government Version: 07/01/1995 Date Data Arrived at EDR: 08/30/1995 Date Made Active in Reports: 09/26/1995

Number of Days to Update: 27

Source: State Water Resources Control Board

Telephone: 916-227-4364 Last EDR Contact: 01/26/2009

Next Scheduled EDR Contact: 04/27/2009 Data Release Frequency: No Update Planned

CERS HAZ WASTE: CERS HAZ WASTE

List of sites in the California Environmental Protection Agency (CalEPA) Regulated Site Portal which fall under the Hazardous Chemical Management, Hazardous Waste Onsite Treatment, Household Hazardous Waste Collection, Hazardous Waste Generator, and RCRA LQ HW Generator programs.

Date of Government Version: 08/14/2019 Date Data Arrived at EDR: 08/14/2019 Date Made Active in Reports: 08/21/2019

Number of Days to Update: 7

Source: CalEPA

Telephone: 916-323-2514 Last EDR Contact: 10/22/2019

Next Scheduled EDR Contact: 02/03/2020 Data Release Frequency: Quarterly

US CDL: Clandestine Drug Labs

A listing of clandestine drug lab locations. The U.S. Department of Justice ("the Department") provides this web site as a public service. It contains addresses of some locations where law enforcement agencies reported they found chemicals or other items that indicated the presence of either clandestine drug laboratories or dumpsites. In most cases, the source of the entries is not the Department, and the Department has not verified the entry and does not guarantee its accuracy. Members of the public must verify the accuracy of all entries by, for example, contacting local law enforcement and local health departments.

Date of Government Version: 06/11/2019 Date Data Arrived at EDR: 06/13/2019 Date Made Active in Reports: 09/03/2019

Number of Days to Update: 82

Source: Drug Enforcement Administration Telephone: 202-307-1000

Last EDR Contact: 11/20/2019

Next Scheduled EDR Contact: 03/09/2020 Data Release Frequency: Quarterly

PFAS: PFAS Contamination Site Location Listing

A listing of PFAS contaminated sites included in the GeoTracker database.

Date of Government Version: 09/09/2019 Date Data Arrived at EDR: 09/09/2019 Date Made Active in Reports: 11/05/2019

Number of Days to Update: 57

Source: State Water Resources Control Board

Telephone: 866-480-1028 Last EDR Contact: 12/10/2019

Next Scheduled EDR Contact: 03/23/2020

Data Release Frequency: Varies

Local Lists of Registered Storage Tanks

SWEEPS UST: SWEEPS UST Listing

Statewide Environmental Evaluation and Planning System. This underground storage tank listing was updated and maintained by a company contacted by the SWRCB in the early 1990's. The listing is no longer updated or maintained. The local agency is the contact for more information on a site on the SWEEPS list.

Date of Government Version: 06/01/1994 Date Data Arrived at EDR: 07/07/2005 Date Made Active in Reports: 08/11/2005

Number of Days to Update: 35

Source: State Water Resources Control Board

Telephone: N/A

Last EDR Contact: 06/03/2005 Next Scheduled EDR Contact: N/A

Data Release Frequency: No Update Planned

UST MENDOCINO: Mendocino County UST Database

A listing of underground storage tank locations in Mendocino County.

Date of Government Version: 08/20/2019 Date Data Arrived at EDR: 09/09/2019 Date Made Active in Reports: 10/31/2019

Number of Days to Update: 52

Source: Department of Public Health

Telephone: 707-463-4466 Last EDR Contact: 11/20/2019

Next Scheduled EDR Contact: 03/09/2020 Data Release Frequency: Annually

HIST UST: Hazardous Substance Storage Container Database

The Hazardous Substance Storage Container Database is a historical listing of UST sites. Refer to local/county source for current data.

Date of Government Version: 10/15/1990 Date Data Arrived at EDR: 01/25/1991 Date Made Active in Reports: 02/12/1991

Number of Days to Update: 18

Source: State Water Resources Control Board

Telephone: 916-341-5851 Last EDR Contact: 07/26/2001 Next Scheduled EDR Contact: N/A

Data Release Frequency: No Update Planned

SAN FRANCISCO AST: Aboveground Storage Tank Site Listing

Aboveground storage tank sites

Date of Government Version: 08/01/2019 Date Data Arrived at EDR: 08/02/2019 Date Made Active in Reports: 10/11/2019

Number of Days to Update: 70

Source: San Francisco County Department of Public Health

Telephone: 415-252-3896 Last EDR Contact: 10/31/2019

Next Scheduled EDR Contact: 02/17/2020 Data Release Frequency: Varies

CA FID UST: Facility Inventory Database

The Facility Inventory Database (FID) contains a historical listing of active and inactive underground storage tank locations from the State Water Resource Control Board. Refer to local/county source for current data.

Date of Government Version: 10/31/1994 Date Data Arrived at EDR: 09/05/1995 Date Made Active in Reports: 09/29/1995

Number of Days to Update: 24

Source: California Environmental Protection Agency

Telephone: 916-341-5851 Last EDR Contact: 12/28/1998 Next Scheduled EDR Contact: N/A

Data Release Frequency: No Update Planned

CERS TANKS: California Environmental Reporting System (CERS) Tanks

List of sites in the California Environmental Protection Agency (CalEPA) Regulated Site Portal which fall under the Aboveground Petroleum Storage and Underground Storage Tank regulatory programs.

Date of Government Version: 08/14/2019 Date Data Arrived at EDR: 08/14/2019 Date Made Active in Reports: 08/21/2019

Number of Days to Update: 7

Source: California Environmental Protection Agency

Telephone: 916-323-2514 Last EDR Contact: 10/22/2019

Next Scheduled EDR Contact: 02/03/2020 Data Release Frequency: Quarterly

Local Land Records

LIENS: Environmental Liens Listing

A listing of property locations with environmental liens for California where DTSC is a lien holder.

Date of Government Version: 08/29/2019 Date Data Arrived at EDR: 08/30/2019 Date Made Active in Reports: 10/29/2019

Number of Days to Update: 60

Source: Department of Toxic Substances Control

Telephone: 916-323-3400 Last EDR Contact: 12/02/2019

Next Scheduled EDR Contact: 03/16/2020

Data Release Frequency: Varies

LIENS 2: CERCLA Lien Information

A Federal CERCLA ('Superfund') lien can exist by operation of law at any site or property at which EPA has spent Superfund monies. These monies are spent to investigate and address releases and threatened releases of contamination. CERCLIS provides information as to the identity of these sites and properties.

Date of Government Version: 10/25/2019 Date Data Arrived at EDR: 11/07/2019 Date Made Active in Reports: 11/20/2019

Number of Days to Update: 13

Source: Environmental Protection Agency

Telephone: 202-564-6023 Last EDR Contact: 12/10/2019

Next Scheduled EDR Contact: 01/13/2020 Data Release Frequency: Semi-Annually

DEED: Deed Restriction Listing

Site Mitigation and Brownfields Reuse Program Facility Sites with Deed Restrictions & Hazardous Waste Management Program Facility Sites with Deed / Land Use Restriction. The DTSC Site Mitigation and Brownfields Reuse Program (SMBRP) list includes sites cleaned up under the program's oversight and generally does not include current or former hazardous waste facilities that required a hazardous waste facility permit. The list represents deed restrictions that are active. Some sites have multiple deed restrictions. The DTSC Hazardous Waste Management Program (HWMP) has developed a list of current or former hazardous waste facilities that have a recorded land use restriction at the local county recorder's office. The land use restrictions on this list were required by the DTSC HWMP as a result of the presence of hazardous substances that remain on site after the facility (or part of the facility) has been closed or cleaned up. The types of land use restriction include deed notice, deed restriction, or a land use restriction that binds current and future owners.

Date of Government Version: 09/03/2019 Date Data Arrived at EDR: 09/04/2019 Date Made Active in Reports: 11/05/2019

Number of Days to Update: 62

Source: DTSC and SWRCB Telephone: 916-323-3400 Last EDR Contact: 12/04/2019

Next Scheduled EDR Contact: 03/16/2020 Data Release Frequency: Semi-Annually

Records of Emergency Release Reports

HMIRS: Hazardous Materials Information Reporting System

Hazardous Materials Incident Report System. HMIRS contains hazardous material spill incidents reported to DOT.

Date of Government Version: 06/24/2019 Date Data Arrived at EDR: 06/26/2019 Date Made Active in Reports: 09/23/2019

Number of Days to Update: 89

Source: U.S. Department of Transportation

Telephone: 202-366-4555 Last EDR Contact: 12/06/2019

Next Scheduled EDR Contact: 01/06/2020 Data Release Frequency: Quarterly

CHMIRS: California Hazardous Material Incident Report System

California Hazardous Material Incident Reporting System. CHMIRS contains information on reported hazardous material incidents (accidental releases or spills).

Date of Government Version: 05/15/2019 Date Data Arrived at EDR: 06/24/2019 Date Made Active in Reports: 08/21/2019

Number of Days to Update: 58

Source: Office of Emergency Services

Telephone: 916-845-8400 Last EDR Contact: 10/25/2019

Next Scheduled EDR Contact: 02/03/2020 Data Release Frequency: Semi-Annually

LDS: Land Disposal Sites Listing (GEOTRACKER)

Land Disposal sites (Landfills) included in GeoTracker. GeoTracker is the Water Boards data management system for sites that impact, or have the potential to impact, water quality in California, with emphasis on groundwater.

Date of Government Version: 09/09/2019 Date Data Arrived at EDR: 09/09/2019 Date Made Active in Reports: 11/05/2019

Number of Days to Update: 57

Source: State Water Qualilty Control Board

Telephone: 866-480-1028 Last EDR Contact: 12/10/2019

Next Scheduled EDR Contact: 03/23/2020 Data Release Frequency: Quarterly

MCS: Military Cleanup Sites Listing (GEOTRACKER)

Military sites (consisting of: Military UST sites; Military Privatized sites; and Military Cleanup sites [formerly known as DoD non UST]) included in GeoTracker. GeoTracker is the Water Boards data management system for sites that impact, or have the potential to impact, water quality in California, with emphasis on groundwater.

Date of Government Version: 09/09/2019 Date Data Arrived at EDR: 09/09/2019 Date Made Active in Reports: 11/05/2019

Number of Days to Update: 57

Source: State Water Resources Control Board

Telephone: 866-480-1028 Last EDR Contact: 12/10/2019

Next Scheduled EDR Contact: 03/23/2020 Data Release Frequency: Quarterly

SPILLS 90: SPILLS90 data from FirstSearch

Spills 90 includes those spill and release records available exclusively from FirstSearch databases. Typically, they may include chemical, oil and/or hazardous substance spills recorded after 1990. Duplicate records that are already included in EDR incident and release records are not included in Spills 90.

Date of Government Version: 06/06/2012 Date Data Arrived at EDR: 01/03/2013 Date Made Active in Reports: 02/22/2013

Number of Days to Update: 50

Source: FirstSearch Telephone: N/A

Last EDR Contact: 01/03/2013 Next Scheduled EDR Contact: N/A

Data Release Frequency: No Update Planned

Other Ascertainable Records

RCRA NonGen / NLR: RCRA - Non Generators / No Longer Regulated

RCRAInfo is EPA's comprehensive information system, providing access to data supporting the Resource Conservation and Recovery Act (RCRA) of 1976 and the Hazardous and Solid Waste Amendments (HSWA) of 1984. The database includes selective information on sites which generate, transport, store, treat and/or dispose of hazardous waste as defined by the Resource Conservation and Recovery Act (RCRA). Non-Generators do not presently generate hazardous waste.

Date of Government Version: 06/24/2019 Date Data Arrived at EDR: 06/26/2019 Date Made Active in Reports: 10/17/2019

Number of Days to Update: 113

Source: Environmental Protection Agency

Telephone: (415) 495-8895 Last EDR Contact: 12/16/2019

Next Scheduled EDR Contact: 04/06/2020 Data Release Frequency: Quarterly

FUDS: Formerly Used Defense Sites

The listing includes locations of Formerly Used Defense Sites properties where the US Army Corps of Engineers is actively working or will take necessary cleanup actions.

Date of Government Version: 05/15/2019 Date Data Arrived at EDR: 05/21/2019 Date Made Active in Reports: 08/08/2019

Number of Days to Update: 79

Source: U.S. Army Corps of Engineers

Telephone: 202-528-4285 Last EDR Contact: 11/19/2019

Next Scheduled EDR Contact: 03/02/2020 Data Release Frequency: Varies

DOD: Department of Defense Sites

This data set consists of federally owned or administered lands, administered by the Department of Defense, that have any area equal to or greater than 640 acres of the United States, Puerto Rico, and the U.S. Virgin Islands.

Date of Government Version: 12/31/2005 Date Data Arrived at EDR: 11/10/2006 Date Made Active in Reports: 01/11/2007

Number of Days to Update: 62

Source: USGS

Telephone: 888-275-8747 Last EDR Contact: 10/11/2019

Next Scheduled EDR Contact: 01/20/2020 Data Release Frequency: Semi-Annually

FEDLAND: Federal and Indian Lands

Federally and Indian administrated lands of the United States. Lands included are administrated by: Army Corps of Engineers, Bureau of Reclamation, National Wild and Scenic River, National Wildlife Refuge, Public Domain Land, Wilderness, Wilderness Study Area, Wildlife Management Area, Bureau of Indian Affairs, Bureau of Land Management, Department of Justice, Forest Service, Fish and Wildlife Service, National Park Service.

Date of Government Version: 04/02/2018 Date Data Arrived at EDR: 04/11/2018 Date Made Active in Reports: 11/06/2019

Number of Days to Update: 574

Source: U.S. Geological Survey Telephone: 888-275-8747 Last EDR Contact: 10/07/2019

Next Scheduled EDR Contact: 01/20/2020

Data Release Frequency: N/A

SCRD DRYCLEANERS: State Coalition for Remediation of Drycleaners Listing

The State Coalition for Remediation of Drycleaners was established in 1998, with support from the U.S. EPA Office of Superfund Remediation and Technology Innovation. It is comprised of representatives of states with established drycleaner remediation programs. Currently the member states are Alabama, Connecticut, Florida, Illinois, Kansas, Minnesota, Missouri, North Carolina, Oregon, South Carolina, Tennessee, Texas, and Wisconsin.

Date of Government Version: 01/01/2017 Date Data Arrived at EDR: 02/03/2017 Date Made Active in Reports: 04/07/2017

Number of Days to Update: 63

Source: Environmental Protection Agency

Telephone: 615-532-8599 Last EDR Contact: 12/02/2019

Next Scheduled EDR Contact: 02/24/2020 Data Release Frequency: Varies

US FIN ASSUR: Financial Assurance Information

All owners and operators of facilities that treat, store, or dispose of hazardous waste are required to provide proof that they will have sufficient funds to pay for the clean up, closure, and post-closure care of their facilities.

Date of Government Version: 06/24/2019 Date Data Arrived at EDR: 06/26/2019 Date Made Active in Reports: 09/23/2019

Number of Days to Update: 89

Source: Environmental Protection Agency

Telephone: 202-566-1917 Last EDR Contact: 09/24/2019

Next Scheduled EDR Contact: 01/06/2020 Data Release Frequency: Quarterly

EPA WATCH LIST: EPA WATCH LIST

EPA maintains a "Watch List" to facilitate dialogue between EPA, state and local environmental agencies on enforcement matters relating to facilities with alleged violations identified as either significant or high priority. Being on the Watch List does not mean that the facility has actually violated the law only that an investigation by EPA or a state or local environmental agency has led those organizations to allege that an unproven violation has in fact occurred. Being on the Watch List does not represent a higher level of concern regarding the alleged violations that were detected, but instead indicates cases requiring additional dialogue between EPA, state and local agencies - primarily because of the length of time the alleged violation has gone unaddressed or unresolved.

Date of Government Version: 08/30/2013 Date Data Arrived at EDR: 03/21/2014 Date Made Active in Reports: 06/17/2014

Number of Days to Update: 88

Source: Environmental Protection Agency

Telephone: 617-520-3000 Last EDR Contact: 10/31/2019

Next Scheduled EDR Contact: 02/17/2020 Data Release Frequency: Quarterly

2020 COR ACTION: 2020 Corrective Action Program List

The EPA has set ambitious goals for the RCRA Corrective Action program by creating the 2020 Corrective Action Universe. This RCRA cleanup baseline includes facilities expected to need corrective action. The 2020 universe contains a wide variety of sites. Some properties are heavily contaminated while others were contaminated but have since been cleaned up. Still others have not been fully investigated yet, and may require little or no remediation. Inclusion in the 2020 Universe does not necessarily imply failure on the part of a facility to meet its RCRA obligations.

Date of Government Version: 09/30/2017 Date Data Arrived at EDR: 05/08/2018 Date Made Active in Reports: 07/20/2018

Number of Days to Update: 73

Source: Environmental Protection Agency

Telephone: 703-308-4044 Last EDR Contact: 11/08/2019

Next Scheduled EDR Contact: 02/17/2020 Data Release Frequency: Varies

TSCA: Toxic Substances Control Act

Toxic Substances Control Act. TSCA identifies manufacturers and importers of chemical substances included on the TSCA Chemical Substance Inventory list. It includes data on the production volume of these substances by plant site.

Date of Government Version: 12/31/2016 Date Data Arrived at EDR: 06/21/2017 Date Made Active in Reports: 01/05/2018

Number of Days to Update: 198

Source: EPA

Telephone: 202-260-5521 Last EDR Contact: 09/19/2019

Next Scheduled EDR Contact: 12/30/2019 Data Release Frequency: Every 4 Years

TRIS: Toxic Chemical Release Inventory System

Toxic Release Inventory System. TRIS identifies facilities which release toxic chemicals to the air, water and land in reportable quantities under SARA Title III Section 313.

Date of Government Version: 12/31/2017
Date Data Arrived at EDR: 11/16/2018
Date Made Active in Reports: 11/21/2019

Number of Days to Update: 370

Source: EPA

Telephone: 202-566-0250 Last EDR Contact: 11/22/2019

Next Scheduled EDR Contact: 03/02/2020 Data Release Frequency: Annually

SSTS: Section 7 Tracking Systems

Section 7 of the Federal Insecticide, Fungicide and Rodenticide Act, as amended (92 Stat. 829) requires all registered pesticide-producing establishments to submit a report to the Environmental Protection Agency by March 1st each year. Each establishment must report the types and amounts of pesticides, active ingredients and devices being produced, and those having been produced and sold or distributed in the past year.

Date of Government Version: 09/30/2018 Date Data Arrived at EDR: 04/24/2019 Date Made Active in Reports: 08/08/2019

Number of Days to Update: 106

Source: EPA Telephone: 202-564-4203

Last EDR Contact: 10/23/2019

Next Scheduled EDR Contact: 02/03/2020 Data Release Frequency: Annually

ROD: Records Of Decision

Record of Decision. ROD documents mandate a permanent remedy at an NPL (Superfund) site containing technical and health information to aid in the cleanup.

Date of Government Version: 10/25/2019 Date Data Arrived at EDR: 11/07/2019 Date Made Active in Reports: 11/20/2019

Number of Days to Update: 13

Source: EPA

Telephone: 703-416-0223 Last EDR Contact: 12/09/2019

Next Scheduled EDR Contact: 03/16/2020 Data Release Frequency: Annually

RMP: Risk Management Plans

When Congress passed the Clean Air Act Amendments of 1990, it required EPA to publish regulations and guidance for chemical accident prevention at facilities using extremely hazardous substances. The Risk Management Program Rule (RMP Rule) was written to implement Section 112(r) of these amendments. The rule, which built upon existing industry codes and standards, requires companies of all sizes that use certain flammable and toxic substances to develop a Risk Management Program, which includes a(n): Hazard assessment that details the potential effects of an accidental release, an accident history of the last five years, and an evaluation of worst-case and alternative accidental releases; Prevention program that includes safety precautions and maintenance, monitoring, and employee training measures; and Emergency response program that spells out emergency health care, employee training measures and procedures for informing the public and response agencies (e.g the fire department) should an accident occur.

Date of Government Version: 04/25/2019 Date Data Arrived at EDR: 05/02/2019 Date Made Active in Reports: 05/23/2019

Number of Days to Update: 21

Source: Environmental Protection Agency

Telephone: 202-564-8600 Last EDR Contact: 10/21/2019

Next Scheduled EDR Contact: 02/03/2020 Data Release Frequency: Varies

RAATS: RCRA Administrative Action Tracking System

RCRA Administration Action Tracking System. RAATS contains records based on enforcement actions issued under RCRA pertaining to major violators and includes administrative and civil actions brought by the EPA. For administration actions after September 30, 1995, data entry in the RAATS database was discontinued. EPA will retain a copy of the database for historical records. It was necessary to terminate RAATS because a decrease in agency resources made it impossible to continue to update the information contained in the database.

Date of Government Version: 04/17/1995 Date Data Arrived at EDR: 07/03/1995 Date Made Active in Reports: 08/07/1995

Number of Days to Update: 35

Source: EPA

Telephone: 202-564-4104 Last EDR Contact: 06/02/2008

Next Scheduled EDR Contact: 09/01/2008 Data Release Frequency: No Update Planned

PRP: Potentially Responsible Parties

A listing of verified Potentially Responsible Parties

Date of Government Version: 10/25/2019 Date Data Arrived at EDR: 11/07/2019 Date Made Active in Reports: 11/21/2019

Number of Days to Update: 14

Source: EPA

Telephone: 202-564-6023 Last EDR Contact: 12/09/2019

Next Scheduled EDR Contact: 02/17/2020 Data Release Frequency: Quarterly

PADS: PCB Activity Database System

PCB Activity Database. PADS Identifies generators, transporters, commercial storers and/or brokers and disposers of PCB's who are required to notify the EPA of such activities.

Date of Government Version: 03/20/2019 Date Data Arrived at EDR: 04/10/2019 Date Made Active in Reports: 05/14/2019

Number of Days to Update: 34

Source: EPA

Telephone: 202-566-0500 Last EDR Contact: 10/11/2019

Next Scheduled EDR Contact: 01/20/2020 Data Release Frequency: Annually

ICIS: Integrated Compliance Information System

The Integrated Compliance Information System (ICIS) supports the information needs of the national enforcement and compliance program as well as the unique needs of the National Pollutant Discharge Elimination System (NPDES) program.

Date of Government Version: 11/18/2016 Date Data Arrived at EDR: 11/23/2016 Date Made Active in Reports: 02/10/2017

Number of Days to Update: 79

Source: Environmental Protection Agency

Telephone: 202-564-2501 Last EDR Contact: 10/07/2019

Next Scheduled EDR Contact: 01/20/2020 Data Release Frequency: Quarterly

FTTS: FIFRA/ TSCA Tracking System - FIFRA (Federal Insecticide, Fungicide, & Rodenticide Act)/TSCA (Toxic Substances Control Act)

FTTS tracks administrative cases and pesticide enforcement actions and compliance activities related to FIFRA, TSCA and EPCRA (Emergency Planning and Community Right-to-Know Act). To maintain currency, EDR contacts the Agency on a quarterly basis.

Date of Government Version: 04/09/2009 Date Data Arrived at EDR: 04/16/2009 Date Made Active in Reports: 05/11/2009

Number of Days to Update: 25

Source: EPA/Office of Prevention, Pesticides and Toxic Substances

Telephone: 202-566-1667 Last EDR Contact: 08/18/2017

Next Scheduled EDR Contact: 12/04/2017 Data Release Frequency: No Update Planned

FTTS INSP: FIFRA/ TSCA Tracking System - FIFRA (Federal Insecticide, Fungicide, & Rodenticide Act)/TSCA (Toxic Substances Control Act) A listing of FIFRA/TSCA Tracking System (FTTS) inspections and enforcements.

Date of Government Version: 04/09/2009 Date Data Arrived at EDR: 04/16/2009 Date Made Active in Reports: 05/11/2009

Number of Days to Update: 25

Source: EPA

Telephone: 202-566-1667 Last EDR Contact: 08/18/2017

Next Scheduled EDR Contact: 12/04/2017 Data Release Frequency: No Update Planned

MLTS: Material Licensing Tracking System

MLTS is maintained by the Nuclear Regulatory Commission and contains a list of approximately 8,100 sites which possess or use radioactive materials and which are subject to NRC licensing requirements. To maintain currency, EDR contacts the Agency on a quarterly basis.

Date of Government Version: 06/20/2019 Date Data Arrived at EDR: 06/20/2019 Date Made Active in Reports: 08/08/2019

Number of Days to Update: 49

Source: Nuclear Regulatory Commission Telephone: 301-415-7169

Last EDR Contact: 10/25/2019

Next Scheduled EDR Contact: 02/03/2020 Data Release Frequency: Quarterly

COAL ASH DOE: Steam-Electric Plant Operation Data
A listing of power plants that store ash in surface ponds.

Date of Government Version: 12/31/2005 Date Data Arrived at EDR: 08/07/2009 Date Made Active in Reports: 10/22/2009

Number of Days to Update: 76

Source: Department of Energy Telephone: 202-586-8719 Last EDR Contact: 12/04/2019

Next Scheduled EDR Contact: 03/16/2020 Data Release Frequency: Varies

COAL ASH EPA: Coal Combustion Residues Surface Impoundments List

A listing of coal combustion residues surface impoundments with high hazard potential ratings.

Date of Government Version: 01/12/2017 Date Data Arrived at EDR: 03/05/2019 Date Made Active in Reports: 11/11/2019

Number of Days to Update: 251

Source: Environmental Protection Agency

Telephone: N/A

Last EDR Contact: 11/25/2019

Next Scheduled EDR Contact: 03/16/2020 Data Release Frequency: Varies

PCB TRANSFORMER: PCB Transformer Registration Database

The database of PCB transformer registrations that includes all PCB registration submittals.

Date of Government Version: 05/24/2017 Date Data Arrived at EDR: 11/30/2017 Date Made Active in Reports: 12/15/2017

Number of Days to Update: 15

Source: Environmental Protection Agency

Telephone: 202-566-0517 Last EDR Contact: 11/06/2019

Next Scheduled EDR Contact: 02/17/2020

Data Release Frequency: Varies

RADINFO: Radiation Information Database

The Radiation Information Database (RADINFO) contains information about facilities that are regulated by U.S. Environmental Protection Agency (EPA) regulations for radiation and radioactivity.

Date of Government Version: 07/01/2019 Date Data Arrived at EDR: 07/01/2019 Date Made Active in Reports: 09/23/2019

Number of Days to Update: 84

Source: Environmental Protection Agency

Telephone: 202-343-9775 Last EDR Contact: 11/12/2019

Next Scheduled EDR Contact: 01/13/2020 Data Release Frequency: Quarterly

HIST FTTS: FIFRA/TSCA Tracking System Administrative Case Listing

A complete administrative case listing from the FIFRA/TSCA Tracking System (FTTS) for all ten EPA regions. The information was obtained from the National Compliance Database (NCDB). NCDB supports the implementation of FIFRA (Federal Insecticide, Fungicide, and Rodenticide Act) and TSCA (Toxic Substances Control Act). Some EPA regions are now closing out records. Because of that, and the fact that some EPA regions are not providing EPA Headquarters with updated records, it was decided to create a HIST FTTS database. It included records that may not be included in the newer FTTS database updates. This database is no longer updated.

Date of Government Version: 10/19/2006 Date Data Arrived at EDR: 03/01/2007 Date Made Active in Reports: 04/10/2007

Number of Days to Update: 40

Source: Environmental Protection Agency

Telephone: 202-564-2501 Last EDR Contact: 12/17/2007

Next Scheduled EDR Contact: 03/17/2008

Data Release Frequency: No Update Planned

HIST FTTS INSP: FIFRA/TSCA Tracking System Inspection & Enforcement Case Listing

A complete inspection and enforcement case listing from the FIFRA/TSCA Tracking System (FTTS) for all ten EPA regions. The information was obtained from the National Compliance Database (NCDB). NCDB supports the implementation of FIFRA (Federal Insecticide, Fungicide, and Rodenticide Act) and TSCA (Toxic Substances Control Act). Some EPA regions are now closing out records. Because of that, and the fact that some EPA regions are not providing EPA Headquarters with updated records, it was decided to create a HIST FTTS database. It included records that may not be included in the newer FTTS database updates. This database is no longer updated.

Date of Government Version: 10/19/2006 Date Data Arrived at EDR: 03/01/2007 Date Made Active in Reports: 04/10/2007

Number of Days to Update: 40

Source: Environmental Protection Agency

Telephone: 202-564-2501 Last EDR Contact: 12/17/2008

Next Scheduled EDR Contact: 03/17/2008 Data Release Frequency: No Update Planned

DOT OPS: Incident and Accident Data

Department of Transporation, Office of Pipeline Safety Incident and Accident data.

Date of Government Version: 07/01/2019 Date Data Arrived at EDR: 07/31/2019 Date Made Active in Reports: 10/24/2019

Number of Days to Update: 85

Source: Department of Transporation, Office of Pipeline Safety

Telephone: 202-366-4595 Last EDR Contact: 10/29/2019

Next Scheduled EDR Contact: 02/10/2020 Data Release Frequency: Quarterly

CONSENT: Superfund (CERCLA) Consent Decrees

Major legal settlements that establish responsibility and standards for cleanup at NPL (Superfund) sites. Released periodically by United States District Courts after settlement by parties to litigation matters.

Date of Government Version: 06/30/2019 Date Data Arrived at EDR: 07/16/2019 Date Made Active in Reports: 10/02/2019

Number of Days to Update: 78

Source: Department of Justice, Consent Decree Library

Telephone: Varies

Last EDR Contact: 10/02/2019

Next Scheduled EDR Contact: 01/20/2020

Data Release Frequency: Varies

BRS: Biennial Reporting System

The Biennial Reporting System is a national system administered by the EPA that collects data on the generation and management of hazardous waste. BRS captures detailed data from two groups: Large Quantity Generators (LQG) and Treatment, Storage, and Disposal Facilities.

Date of Government Version: 12/31/2015 Date Data Arrived at EDR: 02/22/2017 Date Made Active in Reports: 09/28/2017

Number of Days to Update: 218

Source: EPA/NTIS Telephone: 800-424-9346 Last EDR Contact: 12/16/2019

Next Scheduled EDR Contact: 04/06/2020 Data Release Frequency: Biennially

INDIAN RESERV: Indian Reservations

This map layer portrays Indian administered lands of the United States that have any area equal to or greater than 640 acres.

Date of Government Version: 12/31/2014 Date Data Arrived at EDR: 07/14/2015 Date Made Active in Reports: 01/10/2017

Number of Days to Update: 546

Source: USGS

Telephone: 202-208-3710 Last EDR Contact: 10/06/2019

Next Scheduled EDR Contact: 01/19/2020 Data Release Frequency: Semi-Annually

FUSRAP: Formerly Utilized Sites Remedial Action Program

DOE established the Formerly Utilized Sites Remedial Action Program (FUSRAP) in 1974 to remediate sites where radioactive contamination remained from Manhattan Project and early U.S. Atomic Energy Commission (AEC) operations.

Date of Government Version: 08/08/2017 Date Data Arrived at EDR: 09/11/2018 Date Made Active in Reports: 09/14/2018

Number of Days to Update: 3

Source: Department of Energy Telephone: 202-586-3559 Last EDR Contact: 11/04/2019

Next Scheduled EDR Contact: 02/17/2020 Data Release Frequency: Varies

UMTRA: Uranium Mill Tailings Sites

Uranium ore was mined by private companies for federal government use in national defense programs. When the mills shut down, large piles of the sand-like material (mill tailings) remain after uranium has been extracted from the ore. Levels of human exposure to radioactive materials from the piles are low; however, in some cases tailings were used as construction materials before the potential health hazards of the tailings were recognized.

Date of Government Version: 08/01/2019 Date Data Arrived at EDR: 08/21/2019 Date Made Active in Reports: 11/11/2019

Number of Days to Update: 82

Source: Department of Energy Telephone: 505-845-0011 Last EDR Contact: 11/15/2019

Next Scheduled EDR Contact: 03/02/2020 Data Release Frequency: Varies

LEAD SMELTER 1: Lead Smelter Sites

A listing of former lead smelter site locations.

Date of Government Version: 10/25/2019 Date Data Arrived at EDR: 11/07/2019 Date Made Active in Reports: 11/20/2019

Number of Days to Update: 13

Source: Environmental Protection Agency

Telephone: 703-603-8787 Last EDR Contact: 12/09/2019

Next Scheduled EDR Contact: 01/13/2020 Data Release Frequency: Varies

LEAD SMELTER 2: Lead Smelter Sites

A list of several hundred sites in the U.S. where secondary lead smelting was done from 1931and 1964. These sites

may pose a threat to public health through ingestion or inhalation of contaminated soil or dust

Date of Government Version: 04/05/2001 Date Data Arrived at EDR: 10/27/2010 Date Made Active in Reports: 12/02/2010

Number of Days to Update: 36

Source: American Journal of Public Health Telephone: 703-305-6451

Last EDR Contact: 12/02/2009 Next Scheduled EDR Contact: N/A

Data Release Frequency: No Update Planned

US AIRS (AFS): Aerometric Information Retrieval System Facility Subsystem (AFS)

The database is a sub-system of Aerometric Information Retrieval System (AIRS). AFS contains compliance data on air pollution point sources regulated by the U.S. EPA and/or state and local air regulatory agencies. This information comes from source reports by various stationary sources of air pollution, such as electric power plants, steel mills, factories, and universities, and provides information about the air pollutants they produce. Action, air program, air program pollutant, and general level plant data. It is used to track emissions and compliance data from industrial plants.

Date of Government Version: 10/12/2016 Date Data Arrived at EDR: 10/26/2016 Date Made Active in Reports: 02/03/2017

Number of Days to Update: 100

Source: EPA

Telephone: 202-564-2496 Last EDR Contact: 09/26/2017

Next Scheduled EDR Contact: 01/08/2018 Data Release Frequency: Annually

US AIRS MINOR: Air Facility System Data A listing of minor source facilities.

Date of Government Version: 10/12/2016 Date Data Arrived at EDR: 10/26/2016 Date Made Active in Reports: 02/03/2017

Number of Days to Update: 100

Source: EPA

Telephone: 202-564-2496 Last EDR Contact: 09/26/2017

Next Scheduled EDR Contact: 01/08/2018 Data Release Frequency: Annually

US MINES: Mines Master Index File

Contains all mine identification numbers issued for mines active or opened since 1971. The data also includes violation information.

Date of Government Version: 08/01/2019 Date Data Arrived at EDR: 08/27/2019 Date Made Active in Reports: 11/11/2019

Number of Days to Update: 76

Source: Department of Labor, Mine Safety and Health Administration

Telephone: 303-231-5959 Last EDR Contact: 08/27/2019

Next Scheduled EDR Contact: 12/09/2019 Data Release Frequency: Semi-Annually

MINES VIOLATIONS: MSHA Violation Assessment Data

Mines violation and assessment information. Department of Labor, Mine Safety & Health Administration.

Date of Government Version: 09/17/2019 Date Data Arrived at EDR: 09/18/2019 Date Made Active in Reports: 12/03/2019

Number of Days to Update: 76

Source: DOL, Mine Safety & Health Admi

Telephone: 202-693-9424 Last EDR Contact: 12/02/2019

Next Scheduled EDR Contact: 03/16/2020 Data Release Frequency: Quarterly

US MINES 2: Ferrous and Nonferrous Metal Mines Database Listing

This map layer includes ferrous (ferrous metal mines are facilities that extract ferrous metals, such as iron ore or molybdenum) and nonferrous (Nonferrous metal mines are facilities that extract nonferrous metals, such as gold, silver, copper, zinc, and lead) metal mines in the United States.

Date of Government Version: 12/05/2005 Date Data Arrived at EDR: 02/29/2008 Date Made Active in Reports: 04/18/2008

Number of Days to Update: 49

Source: USGS Telephone: 703-648-7709 Last EDR Contact: 11/22/2019

Next Scheduled EDR Contact: 03/09/2020 Data Release Frequency: Varies

US MINES 3: Active Mines & Mineral Plants Database Listing

Active Mines and Mineral Processing Plant operations for commodities monitored by the Minerals Information Team of the USGS.

Date of Government Version: 04/14/2011 Date Data Arrived at EDR: 06/08/2011 Date Made Active in Reports: 09/13/2011

Number of Days to Update: 97

Source: USGS

Telephone: 703-648-7709 Last EDR Contact: 11/22/2019

Next Scheduled EDR Contact: 03/09/2020 Data Release Frequency: Varies

ABANDONED MINES: Abandoned Mines

An inventory of land and water impacted by past mining (primarily coal mining) is maintained by OSMRE to provide information needed to implement the Surface Mining Control and Reclamation Act of 1977 (SMCRA). The inventory contains information on the location, type, and extent of AML impacts, as well as, information on the cost associated with the reclamation of those problems. The inventory is based upon field surveys by State, Tribal, and OSMRE program officials. It is dynamic to the extent that it is modified as new problems are identified and existing problems are reclaimed.

Date of Government Version: 09/10/2019 Date Data Arrived at EDR: 09/10/2019 Date Made Active in Reports: 10/17/2019

Number of Days to Update: 37

Source: Department of Interior Telephone: 202-208-2609 Last EDR Contact: 12/04/2019

Next Scheduled EDR Contact: 03/23/2020 Data Release Frequency: Quarterly

FINDS: Facility Index System/Facility Registry System

Facility Index System. FINDS contains both facility information and 'pointers' to other sources that contain more detail. EDR includes the following FINDS databases in this report: PCS (Permit Compliance System), AIRS (Aerometric Information Retrieval System), DOCKET (Enforcement Docket used to manage and track information on civil judicial enforcement cases for all environmental statutes), FURS (Federal Underground Injection Control), C-DOCKET (Criminal Docket System used to track criminal enforcement actions for all environmental statutes), FFIS (Federal Facilities Information System), STATE (State Environmental Laws and Statutes), and PADS (PCB Activity Data System).

Date of Government Version: 08/12/2019 Date Data Arrived at EDR: 09/04/2019 Date Made Active in Reports: 12/03/2019

Number of Days to Update: 90

Source: EPA

Telephone: (415) 947-8000 Last EDR Contact: 12/04/2019

Next Scheduled EDR Contact: 03/16/2020 Data Release Frequency: Quarterly

ECHO: Enforcement & Compliance History Information

ECHO provides integrated compliance and enforcement information for about 800,000 regulated facilities nationwide.

Date of Government Version: 07/06/2019 Date Data Arrived at EDR: 07/09/2019 Date Made Active in Reports: 10/02/2019

Number of Days to Update: 85

Source: Environmental Protection Agency

Telephone: 202-564-2280 Last EDR Contact: 10/08/2019

Next Scheduled EDR Contact: 01/20/2020 Data Release Frequency: Quarterly

UXO: Unexploded Ordnance Sites

A listing of unexploded ordnance site locations

Date of Government Version: 12/31/2017 Date Data Arrived at EDR: 01/17/2019 Date Made Active in Reports: 04/01/2019

Number of Days to Update: 74

Source: Department of Defense Telephone: 703-704-1564 Last EDR Contact: 10/10/2019

Next Scheduled EDR Contact: 01/27/2020 Data Release Frequency: Varies

DOCKET HWC: Hazardous Waste Compliance Docket Listing

A complete list of the Federal Agency Hazardous Waste Compliance Docket Facilities.

Date of Government Version: 05/31/2018 Date Data Arrived at EDR: 07/26/2018 Date Made Active in Reports: 10/05/2018

Number of Days to Update: 71

Source: Environmental Protection Agency

Telephone: 202-564-0527 Last EDR Contact: 11/20/2019

Next Scheduled EDR Contact: 03/09/2020 Data Release Frequency: Varies

FUELS PROGRAM: EPA Fuels Program Registered Listing

This listing includes facilities that are registered under the Part 80 (Code of Federal Regulations) EPA Fuels

Programs. All companies now are required to submit new and updated registrations.

Date of Government Version: 08/19/2019 Date Data Arrived at EDR: 08/20/2019 Date Made Active in Reports: 11/11/2019

Number of Days to Update: 83

Source: EPA

Telephone: 800-385-6164 Last EDR Contact: 11/19/2019

Next Scheduled EDR Contact: 03/02/2020 Data Release Frequency: Quarterly

CA BOND EXP. PLAN: Bond Expenditure Plan

Department of Health Services developed a site-specific expenditure plan as the basis for an appropriation of

Hazardous Substance Cleanup Bond Act funds. It is not updated.

Date of Government Version: 01/01/1989 Date Data Arrived at EDR: 07/27/1994 Date Made Active in Reports: 08/02/1994

Number of Days to Update: 6

Source: Department of Health Services

Telephone: 916-255-2118 Last EDR Contact: 05/31/1994 Next Scheduled EDR Contact: N/A

Data Release Frequency: No Update Planned

CORTESE: "Cortese" Hazardous Waste & Substances Sites List

The sites for the list are designated by the State Water Resource Control Board (LUST), the Integrated Waste

Board (SWF/LS), and the Department of Toxic Substances Control (Cal-Sites).

Date of Government Version: 09/23/2019 Date Data Arrived at EDR: 09/24/2019 Date Made Active in Reports: 11/06/2019

Number of Days to Update: 43

Source: CAL EPA/Office of Emergency Information

Telephone: 916-323-3400 Last EDR Contact: 09/24/2019

Next Scheduled EDR Contact: 01/06/2020 Data Release Frequency: Quarterly

CUPA SAN FRANCISCO CO: CUPA Facility Listing

Cupa facilities

Date of Government Version: 10/31/2019 Date Data Arrived at EDR: 11/01/2019 Date Made Active in Reports: 12/11/2019

Number of Days to Update: 40

Source: San Francisco County Department of Environmental Health

Telephone: 415-252-3896 Last EDR Contact: 10/31/2019

Next Scheduled EDR Contact: 02/17/2020 Data Release Frequency: Varies

CUPA LIVERMORE-PLEASANTON: CUPA Facility Listing

list of facilities associated with the various CUPA programs in Livermore-Pleasanton

Date of Government Version: 05/01/2019 Date Data Arrived at EDR: 05/14/2019 Date Made Active in Reports: 07/17/2019

Number of Days to Update: 64

Source: Livermore-Pleasanton Fire Department

Telephone: 925-454-2361 Last EDR Contact: 11/14/2019

Next Scheduled EDR Contact: 02/24/2020 Data Release Frequency: Varies

DRYCLEAN SOUTH COAST: South Coast Air Quality Management District Drycleaner Listing

A listing of dry cleaners in the South Coast Air Quality Management District

Date of Government Version: 09/27/2019 Date Data Arrived at EDR: 10/01/2019 Date Made Active in Reports: 11/07/2019

Number of Days to Update: 37

Source: South Coast Air Quality Management District

Telephone: 909-396-3211 Last EDR Contact: 11/20/2019

Next Scheduled EDR Contact: 03/09/2020 Data Release Frequency: Varies

DRYCLEAN AVAQMD: Antelope Valley Air Quality Management District Drycleaner Listing

A listing of dry cleaners in the Antelope Valley Air Quality Management District.

Date of Government Version: 08/28/2019 Date Data Arrived at EDR: 08/30/2019 Date Made Active in Reports: 10/29/2019

Number of Days to Update: 60

Source: Antelope Valley Air Quality Management District

Telephone: 661-723-8070 Last EDR Contact: 12/02/2019

Next Scheduled EDR Contact: 03/16/2020

Data Release Frequency: Varies

DRYCLEANERS: Cleaner Facilities

A list of drycleaner related facilities that have EPA ID numbers. These are facilities with certain SIC codes: power laundries, family and commercial; garment pressing and cleaner's agents; linen supply; coin-operated laundries and cleaning; drycleaning plants, except rugs; carpet and upholster cleaning; industrial launderers; laundry and garment services.

Date of Government Version: 09/06/2019 Date Data Arrived at EDR: 10/11/2019 Date Made Active in Reports: 12/12/2019

Number of Days to Update: 62

Source: Department of Toxic Substance Control

Telephone: 916-327-4498 Last EDR Contact: 12/02/2019

Next Scheduled EDR Contact: 03/16/2020 Data Release Frequency: Annually

EMI: Emissions Inventory Data

Toxics and criteria pollutant emissions data collected by the ARB and local air pollution agencies.

Date of Government Version: 12/31/2017 Date Data Arrived at EDR: 06/24/2019 Date Made Active in Reports: 08/22/2019

Number of Days to Update: 59

Source: California Air Resources Board

Telephone: 916-322-2990 Last EDR Contact: 09/18/2019

Next Scheduled EDR Contact: 12/30/2019 Data Release Frequency: Varies

ENF: Enforcement Action Listing

A listing of Water Board Enforcement Actions. Formal is everything except Oral/Verbal Communication, Notice of Violation, Expedited Payment Letter, and Staff Enforcement Letter.

Date of Government Version: 07/19/2019 Date Data Arrived at EDR: 07/22/2019 Date Made Active in Reports: 09/26/2019

Number of Days to Update: 66

Source: State Water Resoruces Control Board

Telephone: 916-445-9379 Last EDR Contact: 10/30/2019

Next Scheduled EDR Contact: 02/02/2020

Data Release Frequency: Varies

Financial Assurance 1: Financial Assurance Information Listing

Financial Assurance information

Date of Government Version: 07/19/2019 Date Data Arrived at EDR: 07/23/2019 Date Made Active in Reports: 09/30/2019

Number of Days to Update: 69

Source: Department of Toxic Substances Control

Telephone: 916-255-3628 Last EDR Contact: 10/17/2019

Next Scheduled EDR Contact: 02/03/2020 Data Release Frequency: Varies

Financial Assurance 2: Financial Assurance Information Listing

A listing of financial assurance information for solid waste facilities. Financial assurance is intended to ensure that resources are available to pay for the cost of closure, post-closure care, and corrective measures if the owner or operator of a regulated facility is unable or unwilling to pay.

Date of Government Version: 08/16/2019 Date Data Arrived at EDR: 08/20/2019 Date Made Active in Reports: 10/18/2019

Number of Days to Update: 59

Source: California Integrated Waste Management Board

Telephone: 916-341-6066 Last EDR Contact: 11/07/2019

Next Scheduled EDR Contact: 02/24/2020 Data Release Frequency: Varies

HAZNET: Facility and Manifest Data

Facility and Manifest Data. The data is extracted from the copies of hazardous waste manifests received each year by the DTSC. The annual volume of manifests is typically 700,000 - 1,000,000 annually, representing approximately 350,000 - 500,000 shipments. Data are from the manifests submitted without correction, and therefore many contain some invalid values for data elements such as generator ID, TSD ID, waste category, and disposal method. This database begins with calendar year 1993.

Date of Government Version: 12/31/2017 Date Data Arrived at EDR: 05/29/2019 Date Made Active in Reports: 07/22/2019

Number of Days to Update: 54

Source: California Environmental Protection Agency

Telephone: 916-255-1136 Last EDR Contact: 10/11/2019

Next Scheduled EDR Contact: 01/20/2020 Data Release Frequency: Annually

ICE: ICE

Contains data pertaining to the Permitted Facilities with Inspections / Enforcements sites tracked in Envirostor.

Date of Government Version: 08/19/2019 Date Data Arrived at EDR: 08/20/2019 Date Made Active in Reports: 10/18/2019

Number of Days to Update: 59

Source: Department of Toxic Subsances Control

Telephone: 877-786-9427 Last EDR Contact: 11/19/2019

Next Scheduled EDR Contact: 03/02/2020 Data Release Frequency: Quarterly

HIST CORTESE: Hazardous Waste & Substance Site List

The sites for the list are designated by the State Water Resource Control Board [LUST], the Integrated Waste Board [SWF/LS], and the Department of Toxic Substances Control [CALSITES]. This listing is no longer updated by the state agency.

Date of Government Version: 04/01/2001 Date Data Arrived at EDR: 01/22/2009 Date Made Active in Reports: 04/08/2009

Number of Days to Update: 76

Source: Department of Toxic Substances Control

Telephone: 916-323-3400 Last EDR Contact: 01/22/2009 Next Scheduled EDR Contact: N/A

Data Release Frequency: No Update Planned

HWP: EnviroStor Permitted Facilities Listing

Detailed information on permitted hazardous waste facilities and corrective action ("cleanups") tracked in EnviroStor.

Date of Government Version: 08/19/2019 Date Data Arrived at EDR: 08/20/2019 Date Made Active in Reports: 10/18/2019

Number of Days to Update: 59

Source: Department of Toxic Substances Control

Telephone: 916-323-3400 Last EDR Contact: 11/19/2019

Next Scheduled EDR Contact: 03/02/2020 Data Release Frequency: Quarterly

HWT: Registered Hazardous Waste Transporter Database

A listing of hazardous waste transporters. In California, unless specifically exempted, it is unlawful for any person to transport hazardous wastes unless the person holds a valid registration issued by DTSC. A hazardous waste transporter registration is valid for one year and is assigned a unique registration number.

Date of Government Version: 10/07/2019 Date Data Arrived at EDR: 10/08/2019 Date Made Active in Reports: 11/07/2019

Number of Days to Update: 30

Source: Department of Toxic Substances Control

Telephone: 916-440-7145 Last EDR Contact: 10/08/2019

Next Scheduled EDR Contact: 01/20/2020 Data Release Frequency: Quarterly

MINES: Mines Site Location Listing

A listing of mine site locations from the Office of Mine Reclamation.

Date of Government Version: 09/09/2019 Date Data Arrived at EDR: 09/09/2019 Date Made Active in Reports: 11/05/2019

Number of Days to Update: 57

Source: Department of Conservation Telephone: 916-322-1080

Last EDR Contact: 12/10/2019

Next Scheduled EDR Contact: 03/23/2020 Data Release Frequency: Quarterly

MWMP: Medical Waste Management Program Listing

The Medical Waste Management Program (MWMP) ensures the proper handling and disposal of medical waste by permitting and inspecting medical waste Offsite Treatment Facilities (PDF) and Transfer Stations (PDF) throughout the

state. MWMP also oversees all Medical Waste Transporters.

Date of Government Version: 07/19/2019 Date Data Arrived at EDR: 09/04/2019 Date Made Active in Reports: 11/05/2019

Number of Days to Update: 62

Source: Department of Public Health

Telephone: 916-558-1784 Last EDR Contact: 12/04/2019

Next Scheduled EDR Contact: 03/16/2020

Data Release Frequency: Varies

NPDES: NPDES Permits Listing

A listing of NPDES permits, including stormwater.

Date of Government Version: 08/12/2019 Date Data Arrived at EDR: 08/13/2019 Date Made Active in Reports: 10/16/2019

Number of Days to Update: 64

Source: State Water Resources Control Board

Telephone: 916-445-9379 Last EDR Contact: 11/12/2019

Next Scheduled EDR Contact: 02/24/2020 Data Release Frequency: Quarterly

PEST LIC: Pesticide Regulation Licenses Listing

A listing of licenses and certificates issued by the Department of Pesticide Regulation. The DPR issues licenses and/or certificates to: Persons and businesses that apply or sell pesticides; Pest control dealers and brokers; Persons who advise on agricultural pesticide applications.

Date of Government Version: 09/03/2019 Date Data Arrived at EDR: 09/04/2019 Date Made Active in Reports: 11/05/2019

Number of Days to Update: 62

Source: Department of Pesticide Regulation

Telephone: 916-445-4038 Last EDR Contact: 12/04/2019

Next Scheduled EDR Contact: 03/16/2020 Data Release Frequency: Quarterly

PROC: Certified Processors Database A listing of certified processors.

> Date of Government Version: 09/09/2019 Date Data Arrived at EDR: 09/09/2019 Date Made Active in Reports: 11/05/2019

Number of Days to Update: 57

Source: Department of Conservation

Telephone: 916-323-3836 Last EDR Contact: 12/10/2019

Next Scheduled EDR Contact: 03/23/2020 Data Release Frequency: Quarterly

NOTIFY 65: Proposition 65 Records

Listings of all Proposition 65 incidents reported to counties by the State Water Resources Control Board and the Regional Water Quality Control Board. This database is no longer updated by the reporting agency.

Date of Government Version: 09/16/2019 Date Data Arrived at EDR: 09/18/2019 Date Made Active in Reports: 11/06/2019

Number of Days to Update: 49

Source: State Water Resources Control Board

Telephone: 916-445-3846 Last EDR Contact: 12/11/2019

Next Scheduled EDR Contact: 03/30/2020 Data Release Frequency: No Update Planned

UIC: UIC Listing

A listing of wells identified as underground injection wells, in the California Oil and Gas Wells database.

Date of Government Version: 08/20/2019 Date Data Arrived at EDR: 08/20/2019 Date Made Active in Reports: 11/18/2019

Number of Days to Update: 90

Source: Deaprtment of Conservation

Telephone: 916-445-2408 Last EDR Contact: 12/10/2019

Next Scheduled EDR Contact: 03/23/2020 Data Release Frequency: Varies

UIC GEO: Underground Injection Control Sites (GEOTRACKER)

Underground control injection sites

Date of Government Version: 09/09/2019 Date Data Arrived at EDR: 09/09/2019 Date Made Active in Reports: 11/01/2019

Number of Days to Update: 53

Source: State Water Resource Control Board

Telephone: 866-480-1028 Last EDR Contact: 12/10/2019

Next Scheduled EDR Contact: 03/23/2020

Data Release Frequency: Varies

WASTEWATER PITS: Oil Wastewater Pits Listing

Water officials discovered that oil producers have been dumping chemical-laden wastewater into hundreds of unlined pits that are operating without proper permits. Inspections completed by the Central Valley Regional Water Quality Control Board revealed the existence of previously unidentified waste sites. The water boards review found that more than one-third of the region's active disposal pits are operating without permission.

Date of Government Version: 05/08/2018 Date Data Arrived at EDR: 07/11/2018 Date Made Active in Reports: 09/13/2018

Number of Days to Update: 64

Source: RWQCB, Central Valley Region

Telephone: 559-445-5577 Last EDR Contact: 10/11/2019

Next Scheduled EDR Contact: 01/20/2020

Data Release Frequency: Varies

WDS: Waste Discharge System

Sites which have been issued waste discharge requirements.

Date of Government Version: 06/19/2007 Date Data Arrived at EDR: 06/20/2007 Date Made Active in Reports: 06/29/2007

Number of Days to Update: 9

Source: State Water Resources Control Board

Telephone: 916-341-5227 Last EDR Contact: 11/14/2019

Next Scheduled EDR Contact: 03/02/2020 Data Release Frequency: No Update Planned

WIP: Well Investigation Program Case List

Well Investigation Program case in the San Gabriel and San Fernando Valley area.

Date of Government Version: 07/03/2009 Date Data Arrived at EDR: 07/21/2009 Date Made Active in Reports: 08/03/2009

Number of Days to Update: 13

Source: Los Angeles Water Quality Control Board

Telephone: 213-576-6726 Last EDR Contact: 12/17/2019

Next Scheduled EDR Contact: 04/06/2020 Data Release Frequency: No Update Planned

MILITARY PRIV SITES: Military Privatized Sites (GEOTRACKER)

Military privatized sites

Date of Government Version: 09/09/2019 Date Data Arrived at EDR: 09/09/2019 Date Made Active in Reports: 11/01/2019

Number of Days to Update: 53

Source: State Water Resources Control Board

Telephone: 866-480-1028 Last EDR Contact: 12/10/2019

Next Scheduled EDR Contact: 03/23/2020

Data Release Frequency: Varies

PROJECT: Project Sites (GEOTRACKER)

Projects sites

Date of Government Version: 09/09/2019 Date Data Arrived at EDR: 09/09/2019 Date Made Active in Reports: 11/01/2019

Number of Days to Update: 53

Source: State Water Resources Control Board

Telephone: 866-480-1028 Last EDR Contact: 12/10/2019

Next Scheduled EDR Contact: 03/23/2020 Data Release Frequency: Varies

WDR: Waste Discharge Requirements Listing

In general, the Waste Discharge Requirements (WDRs) Program (sometimes also referred to as the "Non Chapter 15 (Non 15) Program") regulates point discharges that are exempt pursuant to Subsection 20090 of Title 27 and not subject to the Federal Water Pollution Control Act. Exemptions from Title 27 may be granted for nine categories of discharges (e.g., sewage, wastewater, etc.) that meet, and continue to meet, the preconditions listed for each specific exemption. The scope of the WDRs Program also includes the discharge of wastes classified as inert, pursuant to section 20230 of Title 27.

Date of Government Version: 09/09/2019 Date Data Arrived at EDR: 09/09/2019 Date Made Active in Reports: 11/06/2019

Number of Days to Update: 58

Source: State Water Resources Control Board

Telephone: 916-341-5810 Last EDR Contact: 12/10/2019

Next Scheduled EDR Contact: 03/23/2020 Data Release Frequency: Quarterly

CIWQS: California Integrated Water Quality System

The California Integrated Water Quality System (CIWQS) is a computer system used by the State and Regional Water Quality Control Boards to track information about places of environmental interest, manage permits and other orders, track inspections, and manage violations and enforcement activities.

Date of Government Version: 09/03/2019 Date Data Arrived at EDR: 09/04/2019 Date Made Active in Reports: 11/05/2019

Number of Days to Update: 62

Source: State Water Resources Control Board

Telephone: 866-794-4977 Last EDR Contact: 12/04/2019

Next Scheduled EDR Contact: 03/16/2020

Data Release Frequency: Varies

CERS: CalEPA Regulated Site Portal Data

The CalEPA Regulated Site Portal database combines data about environmentally regulated sites and facilities in California into a single database. It combines data from a variety of state and federal databases, and provides an overview of regulated activities across the spectrum of environmental programs for any given location in California. These activities include hazardous materials and waste, state and federal cleanups, impacted ground and surface waters, and toxic materials

Date of Government Version: 08/14/2019 Date Data Arrived at EDR: 08/14/2019 Date Made Active in Reports: 08/21/2019

Number of Days to Update: 7

Source: California Environmental Protection Agency

Telephone: 916-323-2514 Last EDR Contact: 10/22/2019

Next Scheduled EDR Contact: 02/03/2020 Data Release Frequency: Varies

NON-CASE INFO: Non-Case Information Sites (GEOTRACKER)

Non-Case Information sites

Date of Government Version: 09/09/2019 Date Data Arrived at EDR: 09/09/2019 Date Made Active in Reports: 11/01/2019

Number of Days to Update: 53

Source: State Water Resources Control Board

Telephone: 866-480-1028 Last EDR Contact: 12/10/2019

Next Scheduled EDR Contact: 03/23/2020 Data Release Frequency: Varies

OTHER OIL GAS: Other Oil & Gas Projects Sites (GEOTRACKER)

Other Oil & Gas Projects sites

Date of Government Version: 09/09/2019 Date Data Arrived at EDR: 09/09/2019 Date Made Active in Reports: 11/01/2019

Number of Days to Update: 53

Source: State Water Resources Control Board

Telephone: 866-480-1028 Last EDR Contact: 12/10/2019

Next Scheduled EDR Contact: 03/23/2020

Data Release Frequency: Varies

PROD WATER PONDS: Produced Water Ponds Sites (GEOTRACKER)

Produced water ponds sites

Date of Government Version: 09/09/2019 Date Data Arrived at EDR: 09/09/2019 Date Made Active in Reports: 11/01/2019

Number of Days to Update: 53

Source: State Water Resources Control Board

Telephone: 866-480-1028 Last EDR Contact: 12/10/2019

Next Scheduled EDR Contact: 03/23/2020 Data Release Frequency: Varies

SAMPLING POINT: Sampling Point? Public Sites (GEOTRACKER)

Sampling point - public sites

Date of Government Version: 09/09/2019 Date Data Arrived at EDR: 09/09/2019 Date Made Active in Reports: 11/01/2019

Number of Days to Update: 53

Source: State Water Resources Control Board

Telephone: 866-480-1028 Last EDR Contact: 12/10/2019

Next Scheduled EDR Contact: 03/23/2020

Data Release Frequency: Varies

WELL STIM PROJ: Well Stimulation Project (GEOTRACKER)

Includes areas of groundwater monitoring plans, a depiction of the monitoring network, and the facilities, boundaries, and subsurface characteristics of the oilfield and the features (oil and gas wells, produced water ponds, UIC

wells, water supply wells, etc?) being monitored

Date of Government Version: 09/09/2019 Date Data Arrived at EDR: 09/09/2019 Date Made Active in Reports: 11/01/2019

Number of Days to Update: 53

Source: State Water Resources Control Board

Telephone: 866-480-1028 Last EDR Contact: 12/10/2019

Next Scheduled EDR Contact: 03/23/2020

Data Release Frequency: Varies

MINES MRDS: Mineral Resources Data System

Mineral Resources Data System

Date of Government Version: 04/06/2018 Date Data Arrived at EDR: 10/21/2019 Date Made Active in Reports: 10/24/2019

Number of Days to Update: 3

Source: USGS

Telephone: 703-648-6533 Last EDR Contact: 11/22/2019

Next Scheduled EDR Contact: 03/09/2020 Data Release Frequency: Varies

EDR HIGH RISK HISTORICAL RECORDS

EDR Exclusive Records

EDR MGP: EDR Proprietary Manufactured Gas Plants

The EDR Proprietary Manufactured Gas Plant Database includes records of coal gas plants (manufactured gas plants) compiled by EDR's researchers. Manufactured gas sites were used in the United States from the 1800's to 1950's to produce a gas that could be distributed and used as fuel. These plants used whale oil, rosin, coal, or a mixture of coal, oil, and water that also produced a significant amount of waste. Many of the byproducts of the gas production, such as coal tar (oily waste containing volatile and non-volatile chemicals), sludges, oils and other compounds are potentially hazardous to human health and the environment. The byproduct from this process was frequently disposed of directly at the plant site and can remain or spread slowly, serving as a continuous source of soil and groundwater contamination.

Date of Government Version: N/A Date Data Arrived at EDR: N/A Date Made Active in Reports: N/A

Number of Days to Update: N/A

Source: EDR, Inc. Telephone: N/A Last EDR Contact: N/A

Next Scheduled EDR Contact: N/A

Data Release Frequency: No Update Planned

EDR Hist Auto: EDR Exclusive Historical Auto Stations

EDR has searched selected national collections of business directories and has collected listings of potential gas station/filling station/service station sites that were available to EDR researchers. EDR's review was limited to those categories of sources that might, in EDR's opinion, include gas station/filling station/service station establishments. The categories reviewed included, but were not limited to gas, gas station, gasoline station, filling station, auto, automobile repair, auto service station, service station, etc. This database falls within a category of information EDR classifies as "High Risk Historical Records", or HRHR. EDR's HRHR effort presents unique and sometimes proprietary data about past sites and operations that typically create environmental concerns, but may not show up in current government records searches.

Date of Government Version: N/A Date Data Arrived at EDR: N/A Date Made Active in Reports: N/A Number of Days to Update: N/A

Source: EDR, Inc. Telephone: N/A Last EDR Contact: N/A

Next Scheduled EDR Contact: N/A Data Release Frequency: Varies

EDR Hist Cleaner: EDR Exclusive Historical Cleaners

EDR has searched selected national collections of business directories and has collected listings of potential dry cleaner sites that were available to EDR researchers. EDR's review was limited to those categories of sources that might, in EDR's opinion, include dry cleaning establishments. The categories reviewed included, but were not limited to dry cleaners, cleaners, laundry, laundromat, cleaning/laundry, wash & dry etc. This database falls within a category of information EDR classifies as "High Risk Historical Records", or HRHR. EDR's HRHR effort presents unique and sometimes proprietary data about past sites and operations that typically create environmental concerns, but may not show up in current government records searches.

Date of Government Version: N/A Source: EDR, Inc. Date Data Arrived at EDR: N/A Telephone: N/A Last EDR Contact: N/A Date Made Active in Reports: N/A

Number of Days to Update: N/A Next Scheduled EDR Contact: N/A Data Release Frequency: Varies

EDR RECOVERED GOVERNMENT ARCHIVES

Exclusive Recovered Govt. Archives

RGA LF: Recovered Government Archive Solid Waste Facilities List

The EDR Recovered Government Archive Landfill database provides a list of landfills derived from historical databases and includes many records that no longer appear in current government lists. Compiled from Records formerly available from the Department of Resources Recycling and Recovery in California.

Date of Government Version: N/A Date Data Arrived at EDR: 07/01/2013 Date Made Active in Reports: 01/13/2014 Number of Days to Update: 196

Source: Department of Resources Recycling and Recovery Telephone: N/A

Last EDR Contact: 06/01/2012 Next Scheduled EDR Contact: N/A Data Release Frequency: Varies

RGA LUST: Recovered Government Archive Leaking Underground Storage Tank

The EDR Recovered Government Archive Leaking Underground Storage Tank database provides a list of LUST incidents derived from historical databases and includes many records that no longer appear in current government lists. Compiled from Records formerly available from the State Water Resources Control Board in California.

Date of Government Version: N/A Date Data Arrived at EDR: 07/01/2013 Date Made Active in Reports: 12/30/2013 Number of Days to Update: 182

Source: State Water Resources Control Board

Telephone: N/A

Last EDR Contact: 06/01/2012 Next Scheduled EDR Contact: N/A Data Release Frequency: Varies

COUNTY RECORDS

ALAMEDA COUNTY:

CS ALAMEDA: Contaminated Sites

A listing of contaminated sites overseen by the Toxic Release Program (oil and groundwater contamination from chemical releases and spills) and the Leaking Underground Storage Tank Program (soil and ground water contamination from leaking petroleum USTs).

Date of Government Version: 01/09/2019 Date Data Arrived at EDR: 01/11/2019 Date Made Active in Reports: 03/05/2019 Number of Days to Update: 53

Source: Alameda County Environmental Health Services

Telephone: 510-567-6700 Last EDR Contact: 10/02/2019

Next Scheduled EDR Contact: 01/20/2020 Data Release Frequency: Semi-Annually

UST ALAMEDA: Underground Tanks

Underground storage tank sites located in Alameda county.

Date of Government Version: 10/02/2019 Date Data Arrived at EDR: 10/03/2019 Date Made Active in Reports: 11/06/2019

Number of Days to Update: 34

Source: Alameda County Environmental Health Services

Telephone: 510-567-6700 Last EDR Contact: 10/02/2019

Next Scheduled EDR Contact: 04/24/2047 Data Release Frequency: Semi-Annually

AMADOR COUNTY:

CUPA AMADOR: CUPA Facility List

Cupa Facility List

Date of Government Version: 09/06/2019 Date Data Arrived at EDR: 09/10/2019 Date Made Active in Reports: 10/31/2019

Number of Days to Update: 51

Source: Amador County Environmental Health

Telephone: 209-223-6439 Last EDR Contact: 12/02/2019

Next Scheduled EDR Contact: 03/16/2020

Data Release Frequency: Varies

BUTTE COUNTY:

CUPA BUTTE: CUPA Facility Listing

Cupa facility list.

Date of Government Version: 04/21/2017 Date Data Arrived at EDR: 04/25/2017 Date Made Active in Reports: 08/09/2017

Number of Days to Update: 106

Source: Public Health Department Telephone: 530-538-7149 Last EDR Contact: 10/02/2019

Next Scheduled EDR Contact: 01/20/2020 Data Release Frequency: No Update Planned

CALVERAS COUNTY:

CUPA CALVERAS: CUPA Facility Listing

Cupa Facility Listing

Date of Government Version: 08/05/2019 Date Data Arrived at EDR: 08/07/2019 Date Made Active in Reports: 10/09/2019

Number of Days to Update: 63

Source: Calveras County Environmental Health

Telephone: 209-754-6399 Last EDR Contact: 12/03/2019

Next Scheduled EDR Contact: 04/06/2020 Data Release Frequency: Quarterly

COLUSA COUNTY:

CUPA COLUSA: CUPA Facility List

Cupa facility list.

Date of Government Version: 08/14/2019 Date Data Arrived at EDR: 08/20/2019 Date Made Active in Reports: 10/18/2019

Number of Days to Update: 59

Source: Health & Human Services Telephone: 530-458-0396 Last EDR Contact: 10/31/2019

Next Scheduled EDR Contact: 02/17/2020 Data Release Frequency: Semi-Annually

CONTRA COSTA COUNTY:

SL CONTRA COSTA: Site List

List includes sites from the underground tank, hazardous waste generator and business plan/2185 programs.

Date of Government Version: 08/20/2019 Date Data Arrived at EDR: 08/23/2019 Date Made Active in Reports: 10/22/2019

Number of Days to Update: 60

Source: Contra Costa Health Services Department

Telephone: 925-646-2286 Last EDR Contact: 10/28/2019

Next Scheduled EDR Contact: 02/10/2020 Data Release Frequency: Semi-Annually

DEL NORTE COUNTY:

CUPA DEL NORTE: CUPA Facility List

Cupa Facility list

Date of Government Version: 10/11/2019 Date Data Arrived at EDR: 10/29/2019 Date Made Active in Reports: 12/11/2019

Number of Days to Update: 43

Source: Del Norte County Environmental Health Division

Telephone: 707-465-0426 Last EDR Contact: 10/25/2019

Next Scheduled EDR Contact: 02/10/2020

Data Release Frequency: Varies

EL DORADO COUNTY:

CUPA EL DORADO: CUPA Facility List

CUPA facility list.

Date of Government Version: 09/06/2019 Date Data Arrived at EDR: 09/12/2019 Date Made Active in Reports: 10/31/2019

Number of Days to Update: 49

Source: El Dorado County Environmental Management Department

Telephone: 530-621-6623 Last EDR Contact: 10/28/2019

Next Scheduled EDR Contact: 02/10/2020

Data Release Frequency: Varies

FRESNO COUNTY:

CUPA FRESNO: CUPA Resources List

Certified Unified Program Agency. CUPA's are responsible for implementing a unified hazardous materials and hazardous waste management regulatory program. The agency provides oversight of businesses that deal with hazardous materials, operate underground storage tanks or aboveground storage tanks.

Date of Government Version: 10/08/2019 Date Data Arrived at EDR: 10/10/2019 Date Made Active in Reports: 12/11/2019

Number of Days to Update: 62

Source: Dept. of Community Health Telephone: 559-445-3271 Last EDR Contact: 10/09/2019

Next Scheduled EDR Contact: 01/13/2020 Data Release Frequency: Semi-Annually

GLENN COUNTY:

CUPA GLENN: CUPA Facility List

Cupa facility list

Date of Government Version: 01/22/2018 Date Data Arrived at EDR: 01/24/2018 Date Made Active in Reports: 03/14/2018

Number of Days to Update: 49

Source: Glenn County Air Pollution Control District

Telephone: 830-934-6500 Last EDR Contact: 10/17/2019

Next Scheduled EDR Contact: 02/03/2020 Data Release Frequency: No Update Planned

HUMBOLDT COUNTY:

CUPA HUMBOLDT: CUPA Facility List

CUPA facility list.

Date of Government Version: 07/08/2019 Date Data Arrived at EDR: 07/10/2019 Date Made Active in Reports: 09/20/2019

Number of Days to Update: 72

Source: Humboldt County Environmental Health

Telephone: N/A

Last EDR Contact: 10/30/2019

Next Scheduled EDR Contact: 03/02/2020 Data Release Frequency: Semi-Annually

IMPERIAL COUNTY:

CUPA IMPERIAL: CUPA Facility List

Cupa facility list.

Date of Government Version: 07/19/2019 Date Data Arrived at EDR: 07/23/2019 Date Made Active in Reports: 09/26/2019

Number of Days to Update: 65

Source: San Diego Border Field Office

Telephone: 760-339-2777 Last EDR Contact: 10/17/2019

Next Scheduled EDR Contact: 02/03/2020

Data Release Frequency: Varies

INYO COUNTY:

CUPA INYO: CUPA Facility List

Cupa facility list.

Date of Government Version: 04/02/2018 Date Data Arrived at EDR: 04/03/2018 Date Made Active in Reports: 06/14/2018

Number of Days to Update: 72

Source: Inyo County Environmental Health Services

Telephone: 760-878-0238 Last EDR Contact: 11/14/2019

Next Scheduled EDR Contact: 06/04/2018

Data Release Frequency: Varies

KERN COUNTY:

UST KERN: Underground Storage Tank Sites & Tank Listing

Kern County Sites and Tanks Listing.

Date of Government Version: 08/01/2019 Date Data Arrived at EDR: 08/06/2019 Date Made Active in Reports: 10/08/2019

Number of Days to Update: 63

Source: Kern County Environment Health Services Department

Telephone: 661-862-8700 Last EDR Contact: 10/31/2019

Next Scheduled EDR Contact: 02/17/2020 Data Release Frequency: Quarterly

KINGS COUNTY:

CUPA KINGS: CUPA Facility List

A listing of sites included in the county's Certified Unified Program Agency database. California's Secretary for Environmental Protection established the unified hazardous materials and hazardous waste regulatory program as required by chapter 6.11 of the California Health and Safety Code. The Unified Program consolidates the administration, permits, inspections, and enforcement activities.

Date of Government Version: 08/14/2019 Date Data Arrived at EDR: 08/20/2019 Date Made Active in Reports: 10/18/2019

Number of Days to Update: 59

Source: Kings County Department of Public Health

Telephone: 559-584-1411 Last EDR Contact: 11/25/2019

Next Scheduled EDR Contact: 03/02/2020

Data Release Frequency: Varies

LAKE COUNTY:

CUPA LAKE: CUPA Facility List

Cupa facility list

Date of Government Version: 08/16/2019 Date Data Arrived at EDR: 08/20/2019 Date Made Active in Reports: 10/18/2019

Number of Days to Update: 59

Source: Lake County Environmental Health

Telephone: 707-263-1164 Last EDR Contact: 10/15/2019

Next Scheduled EDR Contact: 01/27/2020 Data Release Frequency: Varies

LASSEN COUNTY:

CUPA LASSEN: CUPA Facility List

Cupa facility list

Date of Government Version: 07/22/2019 Date Data Arrived at EDR: 07/23/2019 Date Made Active in Reports: 09/26/2019

Number of Days to Update: 65

Source: Lassen County Environmental Health

Telephone: 530-251-8528 Last EDR Contact: 10/17/2019

Next Scheduled EDR Contact: 02/03/2020

Data Release Frequency: Varies

LOS ANGELES COUNTY:

AOCONCERN: Key Areas of Concerns in Los Angeles County

San Gabriel Valley areas where VOC contamination is at or above the MCL as designated by region 9 EPA office. Date of Government Version: 3/30/2009 Exide Site area is a cleanup plan of lead-impacted soil surrounding the former

Exide Facility as designated by the DTSC. Date of Government Version: 7/17/2017

Date of Government Version: 03/30/2009 Date Data Arrived at EDR: 03/31/2009 Date Made Active in Reports: 10/23/2009

Number of Days to Update: 206

Source: N/A Telephone: N/A

Last EDR Contact: 12/11/2019

Next Scheduled EDR Contact: 03/30/2020 Data Release Frequency: No Update Planned

HMS LOS ANGELES: HMS: Street Number List

Industrial Waste and Underground Storage Tank Sites.

Date of Government Version: 09/26/2019 Date Data Arrived at EDR: 10/04/2019 Date Made Active in Reports: 11/07/2019

Number of Days to Update: 34

Source: Department of Public Works

Telephone: 626-458-3517 Last EDR Contact: 10/02/2019

Next Scheduled EDR Contact: 01/20/2020 Data Release Frequency: Semi-Annually

LF LOS ANGELES: List of Solid Waste Facilities Solid Waste Facilities in Los Angeles County.

> Date of Government Version: 10/15/2019 Date Data Arrived at EDR: 10/16/2019 Date Made Active in Reports: 12/12/2019

Number of Days to Update: 57

Source: La County Department of Public Works

Telephone: 818-458-5185 Last EDR Contact: 10/16/2019

Next Scheduled EDR Contact: 01/27/2020 Data Release Frequency: Varies

LF LOS ANGELES CITY: City of Los Angeles Landfills

Landfills owned and maintained by the City of Los Angeles.

Date of Government Version: 01/01/2019 Date Data Arrived at EDR: 01/15/2019 Date Made Active in Reports: 03/07/2019

Number of Days to Update: 51

Source: Engineering & Construction Division

Telephone: 213-473-7869 Last EDR Contact: 10/09/2019

Next Scheduled EDR Contact: 01/27/2020

Data Release Frequency: Varies

LOS ANGELES AST: Active & Inactive AST Inventory

A listing of active & inactive above ground petroleum storage tank site locations, located in the City of Los Angeles.

Date of Government Version: 06/01/2019 Date Data Arrived at EDR: 06/25/2019 Date Made Active in Reports: 08/22/2019

Number of Days to Update: 58

Source: Los Angeles Fire Department

Telephone: 213-978-3800 Last EDR Contact: 09/27/2019

Next Scheduled EDR Contact: 01/06/2020 Data Release Frequency: Varies

LOS ANGELES CO LF METHANE: Methane Producing Landfills

This data was created on April 30, 2012 to represent known disposal sites in Los Angeles County that may produce and emanate methane gas. The shapefile contains disposal sites within Los Angeles County that once accepted degradable refuse material. Information used to create this data was extracted from a landfill survey performed by County Engineers (Major Waste System Map, 1973) as well as historical records from CalRecycle, Regional Water Quality Control Board, and Los Angeles County Department of Public Health

Date of Government Version: 04/30/2012 Date Data Arrived at EDR: 04/17/2019 Date Made Active in Reports: 05/29/2019

Number of Days to Update: 42

Source: Los Angeles County Department of Public Works

Telephone: 626-458-6973 Last EDR Contact: 10/18/2019

Next Scheduled EDR Contact: 01/27/2020 Data Release Frequency: No Update Planned

LOS ANGELES HM: Active & Inactive Hazardous Materials Inventory

A listing of active & inactive hazardous materials facility locations, located in the City of Los Angeles.

Date of Government Version: 06/01/2019 Date Data Arrived at EDR: 06/25/2019 Date Made Active in Reports: 08/22/2019

Number of Days to Update: 58

Source: Los Angeles Fire Department

Telephone: 213-978-3800 Last EDR Contact: 09/27/2019

Next Scheduled EDR Contact: 01/06/2020

Data Release Frequency: Varies

LOS ANGELES UST: Active & Inactive UST Inventory

A listing of active & inactive underground storage tank site locations and underground storage tank historical sites, located in the City of Los Angeles.

Date of Government Version: 06/01/2019 Date Data Arrived at EDR: 06/25/2019 Date Made Active in Reports: 08/22/2019

Number of Days to Update: 58

Source: Los Angeles Fire Department

Telephone: 213-978-3800 Last EDR Contact: 09/27/2019

Next Scheduled EDR Contact: 01/06/2020

Data Release Frequency: Varies

SITE MIT LOS ANGELES: Site Mitigation List

Industrial sites that have had some sort of spill or complaint.

Date of Government Version: 07/15/2019 Date Data Arrived at EDR: 07/17/2019 Date Made Active in Reports: 08/05/2019

Number of Days to Update: 19

Source: Community Health Services

Telephone: 323-890-7806 Last EDR Contact: 10/29/2019

Next Scheduled EDR Contact: 01/27/2020 Data Release Frequency: Annually

UST EL SEGUNDO: City of El Segundo Underground Storage Tank

Underground storage tank sites located in El Segundo city.

Date of Government Version: 01/21/2017 Date Data Arrived at EDR: 04/19/2017 Date Made Active in Reports: 05/10/2017

Number of Days to Update: 21

Source: City of El Segundo Fire Department

Telephone: 310-524-2236 Last EDR Contact: 10/09/2019

Next Scheduled EDR Contact: 01/27/2020 Data Release Frequency: No Update Planned

UST LONG BEACH: City of Long Beach Underground Storage Tank
Underground storage tank sites located in the city of Long Beach.

Date of Government Version: 04/22/2019 Date Data Arrived at EDR: 04/23/2019 Date Made Active in Reports: 06/27/2019

Number of Days to Update: 65

Source: City of Long Beach Fire Department

Telephone: 562-570-2563 Last EDR Contact: 10/17/2019

Next Scheduled EDR Contact: 02/03/2020 Data Release Frequency: Varies

UST TORRANCE: City of Torrance Underground Storage Tank
Underground storage tank sites located in the city of Torrance.

Date of Government Version: 06/27/2019 Date Data Arrived at EDR: 07/30/2019 Date Made Active in Reports: 10/02/2019

Number of Days to Update: 64

Source: City of Torrance Fire Department

Telephone: 310-618-2973 Last EDR Contact: 10/17/2019

Next Scheduled EDR Contact: 02/03/2020 Data Release Frequency: Semi-Annually

MADERA COUNTY:

CUPA MADERA: CUPA Facility List

A listing of sites included in the county's Certified Unified Program Agency database. California's Secretary for Environmental Protection established the unified hazardous materials and hazardous waste regulatory program as required by chapter 6.11 of the California Health and Safety Code. The Unified Program consolidates the administration, permits, inspections, and enforcement activities.

Date of Government Version: 08/22/2019 Date Data Arrived at EDR: 08/26/2019 Date Made Active in Reports: 10/29/2019

Number of Days to Update: 64

Source: Madera County Environmental Health

Telephone: 559-675-7823 Last EDR Contact: 11/14/2019

Next Scheduled EDR Contact: 03/02/2020

Data Release Frequency: Varies

MARIN COUNTY:

UST MARIN: Underground Storage Tank Sites Currently permitted USTs in Marin County.

> Date of Government Version: 09/26/2018 Date Data Arrived at EDR: 10/04/2018 Date Made Active in Reports: 11/02/2018

Number of Days to Update: 29

Source: Public Works Department Waste Management

Telephone: 415-473-6647 Last EDR Contact: 09/25/2019

Next Scheduled EDR Contact: 01/13/2020 Data Release Frequency: Semi-Annually

MERCED COUNTY:

CUPA MERCED: CUPA Facility List CUPA facility list.

Date of Government Version: 05/29/2019 Date Data Arrived at EDR: 05/30/2019 Date Made Active in Reports: 07/22/2019

Number of Days to Update: 53

Source: Merced County Environmental Health

Telephone: 209-381-1094 Last EDR Contact: 11/14/2019

Next Scheduled EDR Contact: 03/02/2020

Data Release Frequency: Varies

MONO COUNTY:

CUPA MONO: CUPA Facility List CUPA Facility List

> Date of Government Version: 08/21/2019 Date Data Arrived at EDR: 09/03/2019 Date Made Active in Reports: 10/31/2019

Number of Days to Update: 58

Source: Mono County Health Department

Telephone: 760-932-5580 Last EDR Contact: 11/20/2019

Next Scheduled EDR Contact: 03/09/2020 Data Release Frequency: Varies

MONTEREY COUNTY:

CUPA MONTEREY: CUPA Facility Listing

CUPA Program listing from the Environmental Health Division.

Date of Government Version: 07/25/2019 Date Data Arrived at EDR: 07/30/2019 Date Made Active in Reports: 09/30/2019

Number of Days to Update: 62

Source: Monterey County Health Department

Telephone: 831-796-1297 Last EDR Contact: 09/30/2019

Next Scheduled EDR Contact: 01/13/2020

Data Release Frequency: Varies

NAPA COUNTY:

LUST NAPA: Sites With Reported Contamination

A listing of leaking underground storage tank sites located in Napa county.

Date of Government Version: 01/09/2017 Date Data Arrived at EDR: 01/11/2017 Date Made Active in Reports: 03/02/2017

Number of Days to Update: 50

Source: Napa County Department of Environmental Management

Telephone: 707-253-4269 Last EDR Contact: 11/20/2019

Next Scheduled EDR Contact: 03/09/2020 Data Release Frequency: No Update Planned

UST NAPA: Closed and Operating Underground Storage Tank Sites Underground storage tank sites located in Napa county.

Date of Government Version: 09/05/2019

Date Of Government Version: 09/05/2019
Date Data Arrived at EDR: 09/09/2019
Date Made Active in Reports: 10/31/2019

Number of Days to Update: 52

Source: Napa County Department of Environmental Management

Telephone: 707-253-4269 Last EDR Contact: 11/20/2019

Next Scheduled EDR Contact: 03/09/2020 Data Release Frequency: No Update Planned

NEVADA COUNTY:

CUPA NEVADA: CUPA Facility List CUPA facility list.

Date of Government Version: 10/30/2019 Date Data Arrived at EDR: 10/30/2019 Date Made Active in Reports: 12/11/2019

Number of Days to Update: 42

Source: Community Development Agency

Telephone: 530-265-1467 Last EDR Contact: 10/25/2019

Next Scheduled EDR Contact: 02/10/2020 Data Release Frequency: Varies

ORANGE COUNTY:

IND SITE ORANGE: List of Industrial Site Cleanups

Petroleum and non-petroleum spills.

Date of Government Version: 07/10/2019 Date Data Arrived at EDR: 08/07/2019 Date Made Active in Reports: 10/09/2019

Number of Days to Update: 63

Source: Health Care Agency Telephone: 714-834-3446 Last EDR Contact: 11/04/2019

Next Scheduled EDR Contact: 02/17/2020 Data Release Frequency: Annually

LUST ORANGE: List of Underground Storage Tank Cleanups Orange County Underground Storage Tank Cleanups (LUST).

Date of Government Version: 07/10/2019 Date Data Arrived at EDR: 08/09/2019 Date Made Active in Reports: 10/09/2019

Number of Days to Update: 61

Source: Health Care Agency Telephone: 714-834-3446 Last EDR Contact: 11/04/2019

Next Scheduled EDR Contact: 02/17/2020 Data Release Frequency: Quarterly

UST ORANGE: List of Underground Storage Tank Facilities
Orange County Underground Storage Tank Facilities (UST).

Date of Government Version: 07/10/2019 Date Data Arrived at EDR: 08/06/2019 Date Made Active in Reports: 10/09/2019

Number of Days to Update: 64

Source: Health Care Agency Telephone: 714-834-3446 Last EDR Contact: 11/05/2019

Next Scheduled EDR Contact: 02/17/2020 Data Release Frequency: Quarterly

PLACER COUNTY:

MS PLACER: Master List of Facilities

List includes aboveground tanks, underground tanks and cleanup sites.

Date of Government Version: 09/03/2019 Date Data Arrived at EDR: 09/05/2019 Date Made Active in Reports: 11/05/2019

Number of Days to Update: 61

Source: Placer County Health and Human Services

Telephone: 530-745-2363 Last EDR Contact: 12/02/2019

Next Scheduled EDR Contact: 03/16/2020 Data Release Frequency: Semi-Annually

PLUMAS COUNTY:

CUPA PLUMAS: CUPA Facility List

Plumas County CUPA Program facilities.

Date of Government Version: 03/31/2019 Date Data Arrived at EDR: 04/23/2019 Date Made Active in Reports: 06/26/2019

Number of Days to Update: 64

Source: Plumas County Environmental Health

Telephone: 530-283-6355 Last EDR Contact: 10/17/2019

Next Scheduled EDR Contact: 02/03/2020

Data Release Frequency: Varies

RIVERSIDE COUNTY:

LUST RIVERSIDE: Listing of Underground Tank Cleanup Sites

Riverside County Underground Storage Tank Cleanup Sites (LUST).

Date of Government Version: 10/17/2019 Date Data Arrived at EDR: 10/22/2019 Date Made Active in Reports: 12/13/2019

Number of Days to Update: 52

Source: Department of Environmental Health

Telephone: 951-358-5055 Last EDR Contact: 12/16/2019

Next Scheduled EDR Contact: 03/30/2020 Data Release Frequency: Quarterly

UST RIVERSIDE: Underground Storage Tank Tank List

Underground storage tank sites located in Riverside county.

Date of Government Version: 07/10/2019 Date Data Arrived at EDR: 07/11/2019 Date Made Active in Reports: 09/23/2019

Number of Days to Update: 74

Source: Department of Environmental Health

Telephone: 951-358-5055 Last EDR Contact: 12/16/2019

Next Scheduled EDR Contact: 03/30/2020 Data Release Frequency: Quarterly

SACRAMENTO COUNTY:

CS SACRAMENTO: Toxic Site Clean-Up List

List of sites where unauthorized releases of potentially hazardous materials have occurred.

Date of Government Version: 08/06/2019 Date Data Arrived at EDR: 10/01/2019 Date Made Active in Reports: 11/07/2019

Number of Days to Update: 37

Source: Sacramento County Environmental Management

Telephone: 916-875-8406 Last EDR Contact: 10/01/2019

Next Scheduled EDR Contact: 01/13/2020 Data Release Frequency: Quarterly

ML SACRAMENTO: Master Hazardous Materials Facility List

Any business that has hazardous materials on site - hazardous material storage sites, underground storage tanks, waste generators.

Date of Government Version: 08/07/2019 Date Data Arrived at EDR: 10/01/2019 Date Made Active in Reports: 11/08/2019

Number of Days to Update: 38

Source: Sacramento County Environmental Management

Telephone: 916-875-8406 Last EDR Contact: 10/01/2019

Next Scheduled EDR Contact: 01/13/2020 Data Release Frequency: Quarterly

SAN BENITO COUNTY:

CUPA SAN BENITO: CUPA Facility List

Cupa facility list

Date of Government Version: 07/16/2019 Date Data Arrived at EDR: 07/16/2019 Date Made Active in Reports: 09/24/2019

Number of Days to Update: 70

Source: San Benito County Environmental Health

Telephone: N/A

Last EDR Contact: 11/14/2019

Next Scheduled EDR Contact: 02/17/2020

Data Release Frequency: Varies

SAN BERNARDINO COUNTY:

PERMITS SAN BERNARDINO: Hazardous Material Permits

This listing includes underground storage tanks, medical waste handlers/generators, hazardous materials handlers, hazardous waste generators, and waste oil generators/handlers.

Date of Government Version: 08/29/2019 Date Data Arrived at EDR: 08/30/2019 Date Made Active in Reports: 10/29/2019

Number of Days to Update: 60

Source: San Bernardino County Fire Department Hazardous Materials Division

Telephone: 909-387-3041 Last EDR Contact: 11/04/2019

Next Scheduled EDR Contact: 02/17/2020 Data Release Frequency: Quarterly

SAN DIEGO COUNTY:

HMMD SAN DIEGO: Hazardous Materials Management Division Database

The database includes: HE58 - This report contains the business name, site address, business phone number, establishment 'H' permit number, type of permit, and the business status. HE17 - In addition to providing the same information provided in the HE58 listing, HE17 provides inspection dates, violations received by the establishment, hazardous waste generated, the quantity, method of storage, treatment/disposal of waste and the hauler, and information on underground storage tanks. Unauthorized Release List - Includes a summary of environmental contamination cases in San Diego County (underground tank cases, non-tank cases, groundwater contamination, and soil contamination are included.)

Date of Government Version: 09/03/2019 Date Data Arrived at EDR: 09/04/2019 Date Made Active in Reports: 11/05/2019

Number of Days to Update: 62

Source: Hazardous Materials Management Division

Telephone: 619-338-2268 Last EDR Contact: 12/04/2019

Next Scheduled EDR Contact: 03/16/2020 Data Release Frequency: Quarterly

LF SAN DIEGO: Solid Waste Facilities
San Diego County Solid Waste Facilities.

Date of Government Version: 04/18/2018 Date Data Arrived at EDR: 04/24/2018 Date Made Active in Reports: 06/19/2018

Number of Days to Update: 56

Source: Department of Health Services

Telephone: 619-338-2209 Last EDR Contact: 10/31/2019

Next Scheduled EDR Contact: 02/03/2020 Data Release Frequency: Varies

SAN DIEGO CO LOP: Local Oversight Program Listing

A listing of all LOP release sites that are or were under the County of San Diego's jurisdiction. Included are closed or transferred cases, open cases, and cases that did not have a case type indicated. The cases without a case type are mostly complaints; however, some of them could be LOP cases.

Date of Government Version: 10/16/2019 Date Data Arrived at EDR: 10/22/2019 Date Made Active in Reports: 12/13/2019

Number of Days to Update: 52

Source: Department of Environmental Health

Telephone: 858-505-6874 Last EDR Contact: 10/17/2019

Next Scheduled EDR Contact: 02/03/2020 Data Release Frequency: Varies

SAN DIEGO CO SAM: Environmental Case Listing

The listing contains all underground tank release cases and projects pertaining to properties contaminated with hazardous substances that are actively under review by the Site Assessment and Mitigation Program.

Date of Government Version: 03/23/2010 Date Data Arrived at EDR: 06/15/2010 Date Made Active in Reports: 07/09/2010

Number of Days to Update: 24

Source: San Diego County Department of Environmental Health

Telephone: 619-338-2371 Last EDR Contact: 11/25/2019

Next Scheduled EDR Contact: 03/16/2020 Data Release Frequency: No Update Planned

SAN FRANCISCO COUNTY:

LUST SAN FRANCISCO: Local Oversite Facilities

A listing of leaking underground storage tank sites located in San Francisco county.

Date of Government Version: 09/19/2008 Date Data Arrived at EDR: 09/19/2008 Date Made Active in Reports: 09/29/2008

Number of Days to Update: 10

Source: Department Of Public Health San Francisco County

Telephone: 415-252-3920 Last EDR Contact: 10/31/2019

Next Scheduled EDR Contact: 02/17/2020 Data Release Frequency: No Update Planned

UST SAN FRANCISCO: Underground Storage Tank Information

Underground storage tank sites located in San Francisco county.

Date of Government Version: 08/01/2019 Date Data Arrived at EDR: 08/02/2019 Date Made Active in Reports: 10/08/2019

Number of Days to Update: 67

Source: Department of Public Health Telephone: 415-252-3920 Last EDR Contact: 10/31/2019

Next Scheduled EDR Contact: 02/17/2020 Data Release Frequency: Quarterly

SAN JOAQUIN COUNTY:

UST SAN JOAQUIN: San Joaquin Co. UST

A listing of underground storage tank locations in San Joaquin county.

Date of Government Version: 06/22/2018 Date Data Arrived at EDR: 06/26/2018 Date Made Active in Reports: 07/11/2018

Number of Days to Update: 15

Source: Environmental Health Department

Telephone: N/A

Last EDR Contact: 12/11/2019

Next Scheduled EDR Contact: 03/30/2020 Data Release Frequency: Semi-Annually

SAN LUIS OBISPO COUNTY:

CUPA SAN LUIS OBISPO: CUPA Facility List Cupa Facility List.

> Date of Government Version: 08/14/2019 Date Data Arrived at EDR: 08/20/2019 Date Made Active in Reports: 10/18/2019

Number of Days to Update: 59

Source: San Luis Obispo County Public Health Department

Telephone: 805-781-5596 Last EDR Contact: 12/11/2019

Next Scheduled EDR Contact: 03/02/2020 Data Release Frequency: Varies

SAN MATEO COUNTY:

BI SAN MATEO: Business Inventory

List includes Hazardous Materials Business Plan, hazardous waste generators, and underground storage tanks.

Date of Government Version: 09/03/2019 Date Data Arrived at EDR: 09/09/2019 Date Made Active in Reports: 11/05/2019

Number of Days to Update: 57

Source: San Mateo County Environmental Health Services Division

Telephone: 650-363-1921 Last EDR Contact: 12/10/2019

Next Scheduled EDR Contact: 03/23/2020 Data Release Frequency: Annually

LUST SAN MATEO: Fuel Leak List

A listing of leaking underground storage tank sites located in San Mateo county.

Date of Government Version: 03/29/2019 Date Data Arrived at EDR: 03/29/2019 Date Made Active in Reports: 05/29/2019

Number of Days to Update: 61

Source: San Mateo County Environmental Health Services Division

Telephone: 650-363-1921 Last EDR Contact: 12/05/2019

Next Scheduled EDR Contact: 03/23/2020 Data Release Frequency: Semi-Annually

SANTA BARBARA COUNTY:

CUPA SANTA BARBARA: CUPA Facility Listing

CUPA Program Listing from the Environmental Health Services division.

Date of Government Version: 09/08/2011 Date Data Arrived at EDR: 09/09/2011 Date Made Active in Reports: 10/07/2011

Number of Days to Update: 28

Source: Santa Barbara County Public Health Department

Telephone: 805-686-8167 Last EDR Contact: 11/14/2019

Next Scheduled EDR Contact: 03/02/2020 Data Release Frequency: No Update Planned

SANTA CLARA COUNTY:

CUPA SANTA CLARA: Cupa Facility List

Cupa facility list

Date of Government Version: 08/14/2019 Date Data Arrived at EDR: 08/20/2019 Date Made Active in Reports: 10/18/2019

Number of Days to Update: 59

Source: Department of Environmental Health

Telephone: 408-918-1973 Last EDR Contact: 11/14/2019

Next Scheduled EDR Contact: 03/02/2020 Data Release Frequency: Varies

HIST LUST SANTA CLARA: HIST LUST - Fuel Leak Site Activity Report

A listing of open and closed leaking underground storage tanks. This listing is no longer updated by the county.

Leaking underground storage tanks are now handled by the Department of Environmental Health.

Date of Government Version: 03/29/2005 Date Data Arrived at EDR: 03/30/2005 Date Made Active in Reports: 04/21/2005

Number of Days to Update: 22

Source: Santa Clara Valley Water District

Telephone: 408-265-2600 Last EDR Contact: 03/23/2009

Next Scheduled EDR Contact: 06/22/2009 Data Release Frequency: No Update Planned

LUST SANTA CLARA: LOP Listing

A listing of leaking underground storage tanks located in Santa Clara county.

Date of Government Version: 03/03/2014 Date Data Arrived at EDR: 03/05/2014 Date Made Active in Reports: 03/18/2014

Number of Days to Update: 13

Source: Department of Environmental Health

Telephone: 408-918-3417 Last EDR Contact: 11/20/2019

Next Scheduled EDR Contact: 03/09/2020 Data Release Frequency: No Update Planned

SAN JOSE HAZMAT: Hazardous Material Facilities

Hazardous material facilities, including underground storage tank sites.

Date of Government Version: 07/30/2019 Date Data Arrived at EDR: 08/02/2019 Date Made Active in Reports: 10/08/2019

Number of Days to Update: 67

Source: City of San Jose Fire Department

Telephone: 408-535-7694 Last EDR Contact: 10/31/2019

Next Scheduled EDR Contact: 02/17/2020 Data Release Frequency: Annually

SANTA CRUZ COUNTY:

CUPA SANTA CRUZ: CUPA Facility List

CUPA facility listing.

Date of Government Version: 01/21/2017 Date Data Arrived at EDR: 02/22/2017 Date Made Active in Reports: 05/23/2017

Number of Days to Update: 90

Source: Santa Cruz County Environmental Health

Telephone: 831-464-2761 Last EDR Contact: 11/14/2019

Next Scheduled EDR Contact: 03/02/2020

Data Release Frequency: Varies

SHASTA COUNTY:

CUPA SHASTA: CUPA Facility List

Cupa Facility List.

Date of Government Version: 06/15/2017 Date Data Arrived at EDR: 06/19/2017 Date Made Active in Reports: 08/09/2017

Number of Days to Update: 51

Source: Shasta County Department of Resource Management

Telephone: 530-225-5789 Last EDR Contact: 11/14/2019

Next Scheduled EDR Contact: 03/02/2020

Data Release Frequency: Varies

SOLANO COUNTY:

LUST SOLANO: Leaking Underground Storage Tanks

A listing of leaking underground storage tank sites located in Solano county.

Date of Government Version: 06/04/2019 Date Data Arrived at EDR: 06/06/2019 Date Made Active in Reports: 08/13/2019

Number of Days to Update: 68

Source: Solano County Department of Environmental Management

Telephone: 707-784-6770 Last EDR Contact: 11/25/2019

Next Scheduled EDR Contact: 03/16/2020 Data Release Frequency: Quarterly

UST SOLANO: Underground Storage Tanks

Underground storage tank sites located in Solano county.

Date of Government Version: 08/28/2019 Date Data Arrived at EDR: 08/30/2019 Date Made Active in Reports: 10/29/2019

Number of Days to Update: 60

Source: Solano County Department of Environmental Management

Telephone: 707-784-6770 Last EDR Contact: 12/02/2019

Next Scheduled EDR Contact: 03/16/2020 Data Release Frequency: Quarterly

SONOMA COUNTY:

CUPA SONOMA: Cupa Facility List

Cupa Facility list

Date of Government Version: 06/18/2019 Date Data Arrived at EDR: 06/25/2019 Date Made Active in Reports: 07/24/2019

Number of Days to Update: 29

Source: County of Sonoma Fire & Emergency Services Department

Telephone: 707-565-1174 Last EDR Contact: 12/17/2019

Next Scheduled EDR Contact: 04/06/2020

Data Release Frequency: Varies

LUST SONOMA: Leaking Underground Storage Tank Sites

A listing of leaking underground storage tank sites located in Sonoma county.

Date of Government Version: 10/01/2019 Date Data Arrived at EDR: 10/02/2019 Date Made Active in Reports: 11/07/2019

Number of Days to Update: 36

Source: Department of Health Services

Telephone: 707-565-6565 Last EDR Contact: 12/17/2019

Next Scheduled EDR Contact: 04/06/2020 Data Release Frequency: Quarterly

STANISLAUS COUNTY:

CUPA STANISLAUS: CUPA Facility List

Cupa facility list

Date of Government Version: 07/18/2019 Date Data Arrived at EDR: 07/18/2019 Date Made Active in Reports: 09/26/2019

Number of Days to Update: 70

Source: Stanislaus County Department of Ennvironmental Protection

Telephone: 209-525-6751 Last EDR Contact: 10/28/2019

Next Scheduled EDR Contact: 01/27/2020 Data Release Frequency: Varies

SUTTER COUNTY:

UST SUTTER: Underground Storage Tanks

Underground storage tank sites located in Sutter county.

Date of Government Version: 08/29/2019 Date Data Arrived at EDR: 09/03/2019 Date Made Active in Reports: 11/06/2019

Number of Days to Update: 64

Source: Sutter County Environmental Health Services

Telephone: 530-822-7500 Last EDR Contact: 12/02/2019

Next Scheduled EDR Contact: 03/16/2020 Data Release Frequency: Semi-Annually

TEHAMA COUNTY:

CUPA TEHAMA: CUPA Facility List

Cupa facilities

Date of Government Version: 05/20/2019 Date Data Arrived at EDR: 05/21/2019 Date Made Active in Reports: 07/18/2019

Number of Days to Update: 58

Source: Tehama County Department of Environmental Health

Telephone: 530-527-8020 Last EDR Contact: 11/14/2019

Next Scheduled EDR Contact: 02/17/2020

Data Release Frequency: Varies

TRINITY COUNTY:

CUPA TRINITY: CUPA Facility List

Cupa facility list

Date of Government Version: 07/19/2019 Date Data Arrived at EDR: 07/23/2019 Date Made Active in Reports: 09/26/2019

Number of Days to Update: 65

Source: Department of Toxic Substances Control

Telephone: 760-352-0381 Last EDR Contact: 10/17/2019

Next Scheduled EDR Contact: 02/03/2020

Data Release Frequency: Varies

TULARE COUNTY:

CUPA TULARE: CUPA Facility List Cupa program facilities

> Date of Government Version: 08/12/2019 Date Data Arrived at EDR: 08/14/2019 Date Made Active in Reports: 10/17/2019

Number of Days to Update: 64

Source: Tulare County Environmental Health Services Division

Telephone: 559-624-7400 Last EDR Contact: 11/04/2019

Next Scheduled EDR Contact: 02/17/2020

Data Release Frequency: Varies

TUOLUMNE COUNTY:

CUPA TUOLUMNE: CUPA Facility List

Cupa facility list

Date of Government Version: 04/23/2018 Date Data Arrived at EDR: 04/25/2018 Date Made Active in Reports: 06/25/2018

Number of Days to Update: 61

Source: Divison of Environmental Health

Telephone: 209-533-5633 Last EDR Contact: 10/17/2019

Next Scheduled EDR Contact: 02/03/2020

Data Release Frequency: Varies

VENTURA COUNTY:

BWT VENTURA: Business Plan, Hazardous Waste Producers, and Operating Underground Tanks

The BWT list indicates by site address whether the Environmental Health Division has Business Plan (B), Waste Producer (W), and/or Underground Tank (T) information.

Date of Government Version: 05/29/2019 Date Data Arrived at EDR: 07/29/2019 Date Made Active in Reports: 09/30/2019

Number of Days to Update: 63

Source: Ventura County Environmental Health Division

Telephone: 805-654-2813 Last EDR Contact: 10/21/2019

Next Scheduled EDR Contact: 02/03/2020 Data Release Frequency: Quarterly

LF VENTURA: Inventory of Illegal Abandoned and Inactive Sites

Ventura County Inventory of Closed, Illegal Abandoned, and Inactive Sites.

Date of Government Version: 12/01/2011 Date Data Arrived at EDR: 12/01/2011 Date Made Active in Reports: 01/19/2012

Number of Days to Update: 49

Source: Environmental Health Division Telephone: 805-654-2813 Last EDR Contact: 09/25/2019

Next Scheduled EDR Contact: 01/13/2020 Data Release Frequency: No Update Planned

LUST VENTURA: Listing of Underground Tank Cleanup Sites

Ventura County Underground Storage Tank Cleanup Sites (LUST).

Date of Government Version: 05/29/2008 Date Data Arrived at EDR: 06/24/2008 Date Made Active in Reports: 07/31/2008

Number of Days to Update: 37

Source: Environmental Health Division

Telephone: 805-654-2813 Last EDR Contact: 11/07/2019

Next Scheduled EDR Contact: 02/24/2020 Data Release Frequency: No Update Planned

MED WASTE VENTURA: Medical Waste Program List

To protect public health and safety and the environment from potential exposure to disease causing agents, the Environmental Health Division Medical Waste Program regulates the generation, handling, storage, treatment and disposal of medical waste throughout the County.

Date of Government Version: 09/26/2019 Date Data Arrived at EDR: 10/23/2019 Date Made Active in Reports: 12/13/2019

Number of Days to Update: 51

Source: Ventura County Resource Management Agency

Telephone: 805-654-2813 Last EDR Contact: 10/21/2019

Next Scheduled EDR Contact: 02/03/2020 Data Release Frequency: Quarterly

UST VENTURA: Underground Tank Closed Sites List

Ventura County Operating Underground Storage Tank Sites (UST)/Underground Tank Closed Sites List.

Date of Government Version: 07/26/2019 Date Data Arrived at EDR: 09/09/2019 Date Made Active in Reports: 10/31/2019

Number of Days to Update: 52

Source: Environmental Health Division

Telephone: 805-654-2813 Last EDR Contact: 12/10/2019

Next Scheduled EDR Contact: 03/23/2020 Data Release Frequency: Quarterly

YOLO COUNTY:

UST YOLO: Underground Storage Tank Comprehensive Facility Report Underground storage tank sites located in Yolo county.

Date of Government Version: 09/25/2019 Date Data Arrived at EDR: 10/01/2019 Date Made Active in Reports: 10/31/2019

Number of Days to Update: 30

Source: Yolo County Department of Health

Telephone: 530-666-8646 Last EDR Contact: 09/25/2019

Next Scheduled EDR Contact: 01/13/2020 Data Release Frequency: Annually

YUBA COUNTY:

CUPA YUBA: CUPA Facility List CUPA facility listing for Yuba County.

> Date of Government Version: 07/26/2019 Date Data Arrived at EDR: 07/31/2019 Date Made Active in Reports: 10/08/2019

Number of Days to Update: 69

Source: Yuba County Environmental Health Department

Telephone: 530-749-7523 Last EDR Contact: 10/25/2019

Next Scheduled EDR Contact: 02/10/2020

Data Release Frequency: Varies

OTHER DATABASE(S)

Depending on the geographic area covered by this report, the data provided in these specialty databases may or may not be complete. For example, the existence of wetlands information data in a specific report does not mean that all wetlands in the area covered by the report are included. Moreover, the absence of any reported wetlands information does not necessarily mean that wetlands do not exist in the area covered by the report.

CT MANIFEST: Hazardous Waste Manifest Data

Facility and manifest data. Manifest is a document that lists and tracks hazardous waste from the generator through transporters to a tsd facility.

Date of Government Version: 05/14/2019 Date Data Arrived at EDR: 05/14/2019 Date Made Active in Reports: 08/05/2019

Number of Days to Update: 83

Source: Department of Energy & Environmental Protection

Telephone: 860-424-3375 Last EDR Contact: 11/11/2019

Next Scheduled EDR Contact: 02/24/2020 Data Release Frequency: No Update Planned

NJ MANIFEST: Manifest Information

Hazardous waste manifest information.

Date of Government Version: 12/31/2018 Date Data Arrived at EDR: 04/10/2019 Date Made Active in Reports: 05/16/2019

Number of Days to Update: 36

Source: Department of Environmental Protection

Telephone: N/A

Last EDR Contact: 10/02/2019

Next Scheduled EDR Contact: 01/20/2020 Data Release Frequency: Annually

NY MANIFEST: Facility and Manifest Data

Manifest is a document that lists and tracks hazardous waste from the generator through transporters to a TSD facility.

racility

Date of Government Version: 01/01/2019 Date Data Arrived at EDR: 05/01/2019 Date Made Active in Reports: 06/21/2019

Number of Days to Update: 51

Source: Department of Environmental Conservation

Telephone: 518-402-8651 Last EDR Contact: 10/29/2019

Next Scheduled EDR Contact: 02/10/2020 Data Release Frequency: Quarterly

PA MANIFEST: Manifest Information

Hazardous waste manifest information.

Date of Government Version: 06/30/2018 Date Data Arrived at EDR: 07/19/2019 Date Made Active in Reports: 09/10/2019

Number of Days to Update: 53

Source: Department of Environmental Protection

Telephone: 717-783-8990 Last EDR Contact: 10/09/2019

Next Scheduled EDR Contact: 12/07/2020 Data Release Frequency: Annually

RI MANIFEST: Manifest information

Hazardous waste manifest information

Date of Government Version: 12/31/2018 Date Data Arrived at EDR: 10/02/2019 Date Made Active in Reports: 12/10/2019

Number of Days to Update: 69

Source: Department of Environmental Management

Telephone: 401-222-2797 Last EDR Contact: 11/14/2019

Next Scheduled EDR Contact: 03/02/2020 Data Release Frequency: Annually

WI MANIFEST: Manifest Information

Hazardous waste manifest information.

Date of Government Version: 05/31/2018 Date Data Arrived at EDR: 06/19/2019 Date Made Active in Reports: 09/03/2019

Number of Days to Update: 76

Source: Department of Natural Resources

Telephone: N/A

Last EDR Contact: 12/06/2019

Next Scheduled EDR Contact: 03/23/2020 Data Release Frequency: Annually

Oil/Gas Pipelines

Source: Endeavor Business Media

Petroleum Bundle (Crude Oil, Refined Products, Petrochemicals, Gas Liquids (LPG/NGL), and Specialty Gases (Miscellaneous)) N = Natural Gas Bundle (Natural Gas, Gas Liquids (LPG/NGL), and Specialty Gases (Miscellaneous)). This map includes information copyrighted by Endeavor Business Media. This information is provided on a best effort basis and Endeavor Business Media does not guarantee its accuracy nor warrant its fitness for any particular purpose. Such information has been reprinted with the permission of Endeavor Business Media.

Electric Power Transmission Line Data

Source: Endeavor Business Media

This map includes information copyrighted by Endeavor Business Media. This information is provided on a best effort basis and Endeavor Business Media does not guarantee its accuracy nor warrant its fitness for any particular purpose. Such information has been reprinted with the permission of Endeavor Business Media.

Sensitive Receptors: There are individuals deemed sensitive receptors due to their fragile immune systems and special sensitivity to environmental discharges. These sensitive receptors typically include the elderly, the sick, and children. While the location of all sensitive receptors cannot be determined, EDR indicates those buildings and facilities - schools, daycares, hospitals, medical centers, and nursing homes - where individuals who are sensitive receptors are likely to be located.

AHA Hospitals:

Source: American Hospital Association, Inc.

Telephone: 312-280-5991

The database includes a listing of hospitals based on the American Hospital Association's annual survey of hospitals.

Medical Centers: Provider of Services Listing

Source: Centers for Medicare & Medicaid Services

Telephone: 410-786-3000

A listing of hospitals with Medicare provider number, produced by Centers of Medicare & Medicaid Services,

a federal agency within the U.S. Department of Health and Human Services.

Nursing Homes

Source: National Institutes of Health

Telephone: 301-594-6248

Information on Medicare and Medicaid certified nursing homes in the United States.

Public Schools

Source: National Center for Education Statistics

Telephone: 202-502-7300

The National Center for Education Statistics' primary database on elementary

and secondary public education in the United States. It is a comprehensive, annual, national statistical database of all public elementary and secondary schools and school districts, which contains data that are comparable across all states.

Private Schools

Source: National Center for Education Statistics

Telephone: 202-502-7300

The National Center for Education Statistics' primary database on private school locations in the United States.

Daycare Centers: Licensed Facilities
Source: Department of Social Services

Telephone: 916-657-4041

Flood Zone Data: This data was obtained from the Federal Emergency Management Agency (FEMA). It depicts 100-year and 500-year flood zones as defined by FEMA. It includes the National Flood Hazard Layer (NFHL) which incorporates Flood Insurance Rate Map (FIRM) data and Q3 data from FEMA in areas not covered by NFHL.

Source: FEMA

Telephone: 877-336-2627

Date of Government Version: 2003, 2015

NWI: National Wetlands Inventory. This data, available in select counties across the country, was obtained by EDR in 2002, 2005 and 2010 from the U.S. Fish and Wildlife Service.

State Wetlands Data: Wetland Inventory
Source: Department of Fish and Wildlife

Telephone: 916-445-0411

Current USGS 7.5 Minute Topographic Map Source: U.S. Geological Survey

STREET AND ADDRESS INFORMATION

© 2015 TomTom North America, Inc. All rights reserved. This material is proprietary and the subject of copyright protection and other intellectual property rights owned by or licensed to Tele Atlas North America, Inc. The use of this material is subject to the terms of a license agreement. You will be held liable for any unauthorized copying or disclosure of this material.

GEOCHECK®-PHYSICAL SETTING SOURCE ADDENDUM

TARGET PROPERTY ADDRESS

GARDEN CITY PROJECT STEVENS CREEK BOULEVARD SAN JOSE, CA 95117

TARGET PROPERTY COORDINATES

Latitude (North): 37.322364 - 37° 19' 20.51" Longitude (West): 121.969376 - 121° 58' 9.75"

Universal Tranverse Mercator: Zone 10 UTM X (Meters): 591315.9 UTM Y (Meters): 4130928.2

Elevation: 136 ft. above sea level

USGS TOPOGRAPHIC MAP

Target Property Map: 5640416 SAN JOSE WEST, CA

Version Date: 2012

EDR's GeoCheck Physical Setting Source Addendum is provided to assist the environmental professional in forming an opinion about the impact of potential contaminant migration.

Assessment of the impact of contaminant migration generally has two principle investigative components:

- 1. Groundwater flow direction, and
- 2. Groundwater flow velocity.

Groundwater flow direction may be impacted by surface topography, hydrology, hydrogeology, characteristics of the soil, and nearby wells. Groundwater flow velocity is generally impacted by the nature of the geologic strata.

GROUNDWATER FLOW DIRECTION INFORMATION

Groundwater flow direction for a particular site is best determined by a qualified environmental professional using site-specific well data. If such data is not reasonably ascertainable, it may be necessary to rely on other sources of information, such as surface topographic information, hydrologic information, hydrogeologic data collected on nearby properties, and regional groundwater flow information (from deep aquifers).

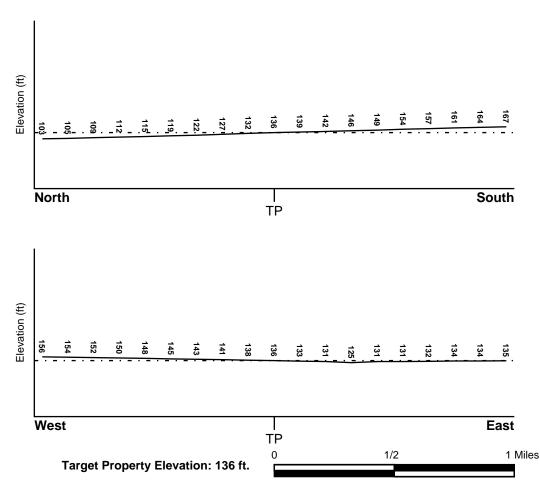
TOPOGRAPHIC INFORMATION

Surface topography may be indicative of the direction of surficial groundwater flow. This information can be used to assist the environmental professional in forming an opinion about the impact of nearby contaminated properties or, should contamination exist on the target property, what downgradient sites might be impacted.

TARGET PROPERTY TOPOGRAPHY

General Topographic Gradient: General NE

SURROUNDING TOPOGRAPHY: ELEVATION PROFILES



Source: Topography has been determined from the USGS 7.5' Digital Elevation Model and should be evaluated on a relative (not an absolute) basis. Relative elevation information between sites of close proximity should be field verified.

HYDROLOGIC INFORMATION

Surface water can act as a hydrologic barrier to groundwater flow. Such hydrologic information can be used to assist the environmental professional in forming an opinion about the impact of nearby contaminated properties or, should contamination exist on the target property, what downgradient sites might be impacted.

Refer to the Physical Setting Source Map following this summary for hydrologic information (major waterways and bodies of water).

FEMA FLOOD ZONE

Flood Plain Panel at Target Property FEMA Source Type

06085C0228H FEMA FIRM Flood data

Additional Panels in search area: FEMA Source Type

06085C0229HFEMA FIRM Flood data06085C0236HFEMA FIRM Flood data06085C0237HFEMA FIRM Flood data

NATIONAL WETLAND INVENTORY

NWI Quad at Target Property Data Coverage

SAN JOSE WEST YES - refer to the Overview Map and Detail Map

HYDROGEOLOGIC INFORMATION

Hydrogeologic information obtained by installation of wells on a specific site can often be an indicator of groundwater flow direction in the immediate area. Such hydrogeologic information can be used to assist the environmental professional in forming an opinion about the impact of nearby contaminated properties or, should contamination exist on the target property, what downgradient sites might be impacted.

Site-Specific Hydrogeological Data*:

Search Radius: 1.25 miles Status: Not found

AQUIFLOW®

Search Radius: 1.000 Mile.

EDR has developed the AQUIFLOW Information System to provide data on the general direction of groundwater flow at specific points. EDR has reviewed reports submitted by environmental professionals to regulatory authorities at select sites and has extracted the date of the report, groundwater flow direction as determined hydrogeologically, and the depth to water table.

LOCATION GENERAL DIRECTION

MAP ID FROM TP GROUNDWATER FLOW

Not Reported

GROUNDWATER FLOW VELOCITY INFORMATION

Groundwater flow velocity information for a particular site is best determined by a qualified environmental professional using site specific geologic and soil strata data. If such data are not reasonably ascertainable, it may be necessary to rely on other sources of information, including geologic age identification, rock stratigraphic unit and soil characteristics data collected on nearby properties and regional soil information. In general, contaminant plumes move more quickly through sandy-gravelly types of soils than silty-clayey types of soils.

GEOLOGIC INFORMATION IN GENERAL AREA OF TARGET PROPERTY

Geologic information can be used by the environmental professional in forming an opinion about the relative speed at which contaminant migration may be occurring.

ROCK STRATIGRAPHIC UNIT

Soil Surface Texture:

GEOLOGIC AGE IDENTIFICATION

Era: Cenozoic Category: Stratifed Sequence

System: Quaternary Series: Quaternary

Code: Q (decoded above as Era, System & Series)

Geologic Age and Rock Stratigraphic Unit Source: P.G. Schruben, R.E. Arndt and W.J. Bawiec, Geology of the Conterminous U.S. at 1:2,500,000 Scale - a digital representation of the 1974 P.B. King and H.M. Beikman Map, USGS Digital Data Series DDS - 11 (1994).

DOMINANT SOIL COMPOSITION IN GENERAL AREA OF TARGET PROPERTY

The U.S. Department of Agriculture's (USDA) Soil Conservation Service (SCS) leads the National Cooperative Soil Survey (NCSS) and is responsible for collecting, storing, maintaining and distributing soil survey information for privately owned lands in the United States. A soil map in a soil survey is a representation of soil patterns in a landscape. Soil maps for STATSGO are compiled by generalizing more detailed (SSURGO) soil survey maps. The following information is based on Soil Conservation Service STATSGO data.

Soil Component Name: BOTELLA

Hydrologic Group: Class B - Moderate infiltration rates. Deep and moderately deep,

moderately well and well drained soils with moderately coarse

textures.

clay loam

Soil Drainage Class: Not reported

Hydric Status: Soil does not meet the requirements for a hydric soil.

Corrosion Potential - Uncoated Steel: MODERATE

Depth to Bedrock Min: > 60 inches

Depth to Bedrock Max: > 60 inches

Soil Layer Information							
Layer	Boundary			Classification			
	Upper	Lower	Soil Texture Class	AASHTO Group	Unified Soil	Permeability Rate (in/hr)	Soil Reaction (pH)
1	0 inches	9 inches	clay loam	Silt-Clay Materials (more than 35 pct. passing No. 200), Clayey Soils.	FINE-GRAINED SOILS, Silts and Clays (liquid limit less than 50%), Lean Clay	Max: 0.60 Min: 0.20	Max: 7.30 Min: 5.60
2	9 inches	41 inches	silty clay loam	Silt-Clay Materials (more than 35 pct. passing No. 200), Clayey Soils.	FINE-GRAINED SOILS, Silts and Clays (liquid limit less than 50%), Lean Clay	Max: 0.60 Min: 0.20	Max: 7.80 Min: 5.60
3	41 inches	76 inches	sandy clay loam	Silt-Clay Materials (more than 35 pct. passing No. 200), Clayey Soils.	COARSE-GRAINED SOILS, Sands, Sands with fines, Clayey sand.	Max: 0.60 Min: 0.20	Max: 7.80 Min: 5.60

OTHER SOIL TYPES IN AREA

Based on Soil Conservation Service STATSGO data, the following additional subordinant soil types may appear within the general area of target property.

Soil Surface Textures: No Other Soil Types

Surficial Soil Types: No Other Soil Types

Shallow Soil Types: No Other Soil Types

Deeper Soil Types: No Other Soil Types

LOCAL / REGIONAL WATER AGENCY RECORDS

EDR Local/Regional Water Agency records provide water well information to assist the environmental professional in assessing sources that may impact ground water flow direction, and in forming an opinion about the impact of contaminant migration on nearby drinking water wells.

WELL SEARCH DISTANCE INFORMATION

DATABASE SEARCH DISTANCE (miles)

Federal USGS 1.000

Federal FRDS PWS Nearest PWS within 1 mile

State Database 1.000

GEOCHECK® - PHYSICAL SETTING SOURCE SUMMARY

LOCATION

FEDERAL USGS WELL INFORMATION

MAP ID	WELL ID	LOCATION FROM TP
B18	USGS40000182100	1/2 - 1 Mile SSE
B19	USGS40000182094	1/2 - 1 Mile SSE
B21	USGS40000182093	1/2 - 1 Mile SSE
C23	USGS40000182087	1/2 - 1 Mile SSE
C24	USGS40000182083	1/2 - 1 Mile SSE
C25	USGS40000182082	1/2 - 1 Mile SSE
D26	USGS40000182075	1/2 - 1 Mile SSE
D27	USGS40000182080	1/2 - 1 Mile SSE
D28	USGS40000182072	1/2 - 1 Mile SSE
D29	USGS40000182071	1/2 - 1 Mile SSE
E30	USGS40000182070	1/2 - 1 Mile SSE
E31	USGS40000182064	1/2 - 1 Mile SSE
E32	USGS40000182063	1/2 - 1 Mile SSE
E33	USGS40000182056	1/2 - 1 Mile SSE
34	USGS40000182057	1/2 - 1 Mile SSE

FEDERAL FRDS PUBLIC WATER SUPPLY SYSTEM INFORMATION

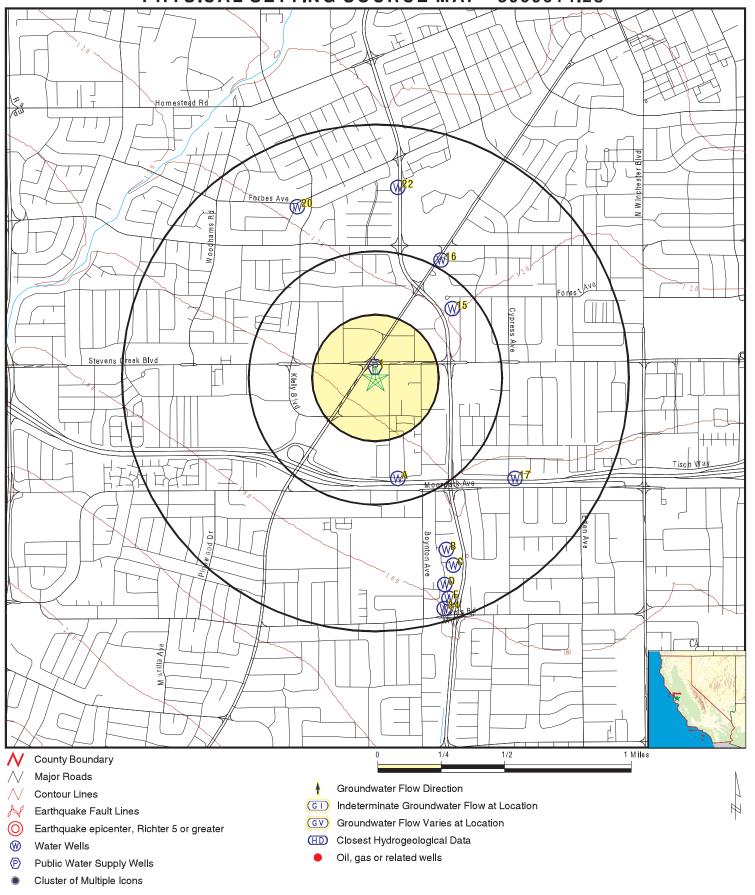
MAP ID	WELL ID	LOCATION FROM TP
1	CA0600011	0 - 1/8 Mile North

Note: PWS System location is not always the same as well location.

STATE DATABASE WELL INFORMATION

MAP ID	WELL ID	FROM TP
A2	7776	1/4 - 1/2 Mile SSE
A3	7777	1/4 - 1/2 Mile SSE
A4	7781	1/4 - 1/2 Mile SSE
A5	7775	1/4 - 1/2 Mile SSE
A6	7768	1/4 - 1/2 Mile SSE
A7	7769	1/4 - 1/2 Mile SSE
A8	7765	1/4 - 1/2 Mile SSE
A9	7766	1/4 - 1/2 Mile SSE
A10	7770	1/4 - 1/2 Mile SSE
A11	7773	1/4 - 1/2 Mile SSE
A12	7774	1/4 - 1/2 Mile SSE
A13	7771	1/4 - 1/2 Mile SSE
A14	7772	1/4 - 1/2 Mile SSE
15	7756	1/4 - 1/2 Mile NE
16	7755	1/2 - 1 Mile NNE
17	7767	1/2 - 1 Mile SE
20	7737	1/2 - 1 Mile NNW
22	6910	1/2 - 1 Mile North

PHYSICAL SETTING SOURCE MAP - 5909614.2s



SITE NAME: Garden City Project
ADDRESS: Stevens Creek Boulevard
San Jose CA 95117
LAT/LONG: 37.322364 / 121.969376

CLIENT: TRC CONTACT: Glenn Young

INQUIRY#: 5909614.2s

DATE: December 18, 2019 12:49 pm

Map ID Direction Distance

Elevation Database EDR ID Number

FRDS PWS CA0600011 North

0 - 1/8 Mile Lower

> Epa region: 09 State:

CA0600011 DEL ORO WATER CO.-WALNUT RANCH Pwsid: Pwsname:

Contactzip:

Cityserved: Not Reported Stateserved: 06011 Zipserved: Not Reported Fipscounty: Status: Active Retpopsrvd: 182 Pwssvcconn: 78 Psource longname: Groundwater Pwstype: **CWS** Owner: Local_Govt

FORTINO, ROBERT FORTINO, ROBERT Contact: Contactorgname: **DRAWER 5172** Contactphone: 530-894-1100 Contactaddress1: Contactaddress2: Not Reported Contactcity: CHICO 95927

Contactstate: CA Pwsactivitycode: Α

Pwsid: CA0600011 Facid: 4608

Facname: WELL 01 - TREATED **XCLD**

Factype: Treatment_plant Facactivitycode:

Trtobjective: disinfection Trtprocess: hypochlorination, post

Factypecode: ΤP

CA0600011 4609 Pwsid: Facid:

WELL 02 - TREATED XCLD Facname:

Factype: Treatment_plant Facactivitycode:

hypochlorination, post Trtobjective: disinfection Trtprocess:

Factypecode: ΤP

PWS ID: PWS name: CA0600011 WALNUT RANCH WATER COMPANY

Not Reported Care of: Address: Not Reported

City: YUBA CITY State: CA

WALNUT RANCH WATER COMPANY Zip: 95993 Owner:

Source code: Ground water Population:

PWS ID: System Owner/Responsible Party CA0600011 PWS type:

PWS name: WALNUT RANCH CO PWS address: Not Reported PWS city: **MERIDIAN** PWS state: CA

Not Reported PWS zip: 95957 County: DISINFECTION Ground water Treatment Objective: Source:

HYPOCHLORINATION, POST Process: Population: 231

PWS ID: CA0600011 Activity status: Active Date system activated: 7706 Date system deactivated: Not Reported

Retail population: 00000050

WALNUT RANCH WATER COMPANY System name:

WALNUT RANCH CO 1 MI SO ON WESCOTT System address: System address:

System city: **COLUSA** System state: CA

System zip: 95932

Population served: Under 101 Persons Treatment: Untreated

Latitude: 371923 Longitude: 1215806

1021002 Violation id: Orig code: S State: CA Violation Year: 2010 Contamination code: 1005 Contamination Name: Arsenic Violation code: 02 Violation name: MCL, Average Rule code: 332 Rule name: Arsenic Violation measur: 0.011 Unit of measure: MG/L

State mcl: 0.01 Cmp bdt: 04/01/2010

Cmp edt: 06/30/2010

1021003 S Violation id: Orig code: Violation Year: 2010 State: CA Contamination code: 1005 Contamination Name: Arsenic MCL, Average Violation code: 02 Violation name: Rule code: 332 Rule name: Arsenic 0.014 Unit of measure: MG/L Violation measur: 07/01/2010 State mcl: 0.01 Cmp bdt:

Cmp edt: 09/30/2010

Violation id: 1121004 Orig code: S State: Violation Year: 2011 CA Contamination code: 1005 Contamination Name: Arsenic Violation code: 02 Violation name: MCL, Average Rule code: 332 Rule name: Arsenic 0.013 Violation measur: Unit of measure: MG/L 07/01/2011 State mcl: 0.01 Cmp bdt:

Cmp edt: 09/30/2011

System Name: WALNUT RANCH WATER COMPANY

Violation Type:23Contaminant:3100Compliance Begin:1995-08-01Compliance End:1995-08-31Violation ID:9502001Enforcement Date:Not Reported

Enforcement Action: Not Reported

Violation ID: 1021002 Orig Code: S

Enforcement FY: 2010 Enforcement Action: 07/15/2010

Enforcement Detail: St AO (w/o penalty) issued

Enforcement Category: Formal

Violation ID: 1021003 Orig Code: S

Enforcemnt FY: 2010 Enforcement Action: 07/15/2010

Enforcement Detail: St AO (w/o penalty) issued

Enforcement Category: Formal

Violation ID: 1121004 Orig Code: S

Enforcement FY: 2010 Enforcement Action: 07/15/2010

Enforcement Detail: St AO (w/o penalty) issued

Enforcement Category: Formal

A2 SSE CA WELLS 7776

1/4 - 1/2 Mile Higher

Seq: 7776 Prim sta c: 07S/01W-22E13 M

 Frds no:
 4310011134
 County:
 43

 District:
 05
 User id:
 HEN

 System no:
 4310011
 Water type:
 G

Source nam: WILLIAMS WELL 11 Station ty: WELL/AMBNT/MUN/INTAKE/SUPPLY

 Latitude:
 371900.0
 Longitude:
 1215800.0

 Precision:
 4
 Status:
 AR

Comment 1:Not ReportedComment 2:Not ReportedComment 3:Not ReportedComment 4:Not ReportedComment 5:Not ReportedComment 6:Not Reported

Comment 7: Not Reported

System no: 4310011 System nam: San Jose Water Company Hqname: Not Reported Address: 1221 S. Bascom Avenue

City: San Jose State: CA

 Zip:
 95128
 Zip ext:
 Not Reported

 Pop serv:
 944000
 Connection:
 206890

Area serve: SAN JOSE VICINITY

Sample date: 18-JAN-18 Finding: 24.
Chemical: SODIUM Report units: MG/L

Chemical: SODIUM Report units: MG/

Sample date: 18-JAN-18 Finding: 12.

Chemical: AGGRSSIVE INDEX (CORROSIVITY) Report units: Not Reported

Dlr: 0.

Sample date: 18-JAN-18 Finding: 0.99
Chamical: TURRIDITY LARORATORY Population NTLL

Chemical: TURBIDITY, LABORATORY Report units: NTU DIr: 0.1

Sample date: 18-JAN-18 Finding: 700.

Chemical: SPECIFIC CONDUCTANCE Report units: US DIr: 0.

Sample date: 18-JAN-18 Finding: 7.37

Chemical: PH, LABORATORY Report units: Not Reported DIr: 0.

Sample date: 18-JAN-18 Finding: 230.

Chemical: ALKALINITY (TOTAL) AS CACO3 Report units: MG/L

Dir: 0.

Sample date: 18-JAN-18 Finding: 280.
Chemical: BICARBONATE ALKALINITY Report units: MG/L

Dir: 0.

Sample date: 18-JAN-18 Finding: 3.9

Chemical: NITRATE (AS N) Report units: MG/L DIr: 0.4

Sample date: 18-JAN-18 Finding: 303.

Chemical: HARDNESS (TOTAL) AS CACO3 Report units: MG/L DIr: 0.

Sample date: 18-JAN-18 Finding: 75.
Chemical: CALCIUM Report units: MG/L

DIr: 0.

Sample date: 18-JAN-18 Finding: 28.
Chemical: MAGNESIUM Report units: MG/L

Dir: 0.

Sample date: 18-JAN-18 Finding: 4.

Chemical: NITRATE + NITRITE (AS N) Report units: MG/L
DIr: 0.4

Sample date: 18-JAN-18 Finding: 1.4

Chemical: POTASSIUM Report units: MG/L DIr: 0.

Sample date: 18-JAN-18 Finding: 53.

Chemical: CHLORIDE Report units: MG/L DIr: 0.

Sample date: 18-JAN-18 Finding: 48.

Chemical: Dlr:	SULFATE 0.5	Report units:	MG/L
Sample date: Chemical: Dlr:	18-JAN-18 FLUORIDE (F) (NATURAL-SOURCE) 0.1	Finding: Report units:	0.12 MG/L
Sample date: Chemical: DIr:	18-JAN-18 BARIUM 100.	Finding: Report units:	110. UG/L
Sample date: Chemical: DIr:	18-JAN-18 IRON 100.	Finding: Report units:	140. UG/L
Sample date: Chemical: DIr:	18-JAN-18 TOTAL DISSOLVED SOLIDS 0.	Finding: Report units:	480. MG/L
Sample date: Chemical: DIr:	18-JAN-18 CARBON DIOXIDE 0.	Finding: Report units:	4.5 UG/L
Sample date: Chemical: DIr:	09-JAN-17 NITRATE (AS N) 0.4	Finding: Report units:	3.1 MG/L
Sample date: Chemical: DIr:	24-FEB-16 NITRATE (AS N) 0.4	Finding: Report units:	2.8 MG/L
Sample date: Chemical: DIr:	03-JUN-15 SPECIFIC CONDUCTANCE 0.	Finding: Report units:	580. US
Sample date: Chemical: DIr:	03-JUN-15 PH, LABORATORY 0.	Finding: Report units:	7.64 Not Reported
Sample date: Chemical: DIr:	03-JUN-15 ALKALINITY (TOTAL) AS CACO3 0.	Finding: Report units:	200. MG/L
Sample date: Chemical: DIr:	03-JUN-15 BICARBONATE ALKALINITY 0.	Finding: Report units:	240. MG/L
Sample date: Chemical: Dlr:	03-JUN-15 HARDNESS (TOTAL) AS CACO3 0.	Finding: Report units:	246. MG/L
Sample date: Chemical: Dlr:	03-JUN-15 CALCIUM 0.	Finding: Report units:	55. MG/L
Sample date: Chemical: DIr:	03-JUN-15 MAGNESIUM 0.	Finding: Report units:	27. MG/L
Sample date: Chemical: DIr:	03-JUN-15 SODIUM 0.	Finding: Report units:	20. MG/L

Sample date: Chemical: Dlr:	03-JUN-15 POTASSIUM 0.	Finding: Report units:	1.2 MG/L
Sample date: Chemical: Dlr:	03-JUN-15 CHLORIDE 0.	Finding: Report units:	43. MG/L
Sample date: Chemical: Dlr:	03-JUN-15 SULFATE 0.5	Finding: Report units:	39. MG/L
Sample date: Chemical: Dlr:	03-JUN-15 FLUORIDE (F) (NATURAL-SOURCE) 0.1	Finding: Report units:	0.14 MG/L
Sample date: Chemical: Dlr:	03-JUN-15 CHROMIUM, HEXAVALENT 1.	Finding: Report units:	1.7 UG/L
Sample date: Chemical: Dlr:	03-JUN-15 TOTAL DISSOLVED SOLIDS 0.	Finding: Report units:	430. MG/L
Sample date: Chemical: Dlr:	03-JUN-15 CARBON DIOXIDE 0.	Finding: Report units:	8500. UG/L
Sample date: Chemical: Dlr:	03-JUN-15 TURBIDITY, LABORATORY 0.1	Finding: Report units:	0.17 NTU
Sample date: Chemical: Dlr:	03-JUN-15 AGGRSSIVE INDEX (CORROSIVITY) 0.	Finding: Report units:	12.06 Not Reported
Sample date: Chemical: Dlr:	03-JUN-15 NITRATE + NITRITE (AS N) 0.4	Finding: Report units:	3100. MG/L
Sample date: Chemical: Dlr:	03-JUN-15 GROSS ALPHA COUNTING ERROR 0.	Finding: Report units:	1.1 PCI/L
Sample date: Chemical: Dlr:	03-JUN-15 GROSS ALPHA MDA95 0.	Finding: Report units:	1.2 PCI/L
Sample date: Chemical: Dlr:	23-JAN-13 CHROMIUM, HEXAVALENT 1.	Finding: Report units:	1.8 UG/L
Sample date: Chemical: Dlr:	12-JUN-12 NITRATE + NITRITE (AS N) 0.4	Finding: Report units:	12000. MG/L
Sample date: Chemical: Dlr:	07-JUN-12 MAGNESIUM 0.	Finding: Report units:	27. MG/L
Sample date: Chemical:	07-JUN-12 SODIUM	Finding: Report units:	23. MG/L

DIr: 0.

Sample date: 07-JUN-12 Finding: 1.2 Chemical: POTASSIUM Report units: MG/L

Dlr: 0.

Sample date: 07-JUN-12 Finding: 39. Chemical: CHLORIDE Report units: MG/L

Dlr: 0.

Sample date: 07-JUN-12 Finding: 39. Chemical: SULFATE Report units: MG/L

DIr: 0.5

Sample date: 07-JUN-12 Finding: 0.19

Chemical: FLUORIDE (F) (NATURAL-SOURCE) Report units: MG/L DIr: 0.1

Sample date: 07-JUN-12 Finding: 200. Chemical: IRON Report units: UG/L DIr: 100.

Sample date: 07-JUN-12 Finding: 86.

Chemical: ALUMINUM Report units: UG/L DIr: 50.

Sample date: 07-JUN-12 Finding: 390.

Chemical: TOTAL DISSOLVED SOLIDS Report units: MG/L DIr: 0.

Sample date: 07-JUN-12 Finding: 18000.

Chemical: CARBON DIOXIDE Report units: UG/L

DIr: 0.

Sample date: 07-JUN-12 Finding: 0.65 Chemical: TURBIDITY, LABORATORY Report units: NTU

Dir: 0.1

Sample date: 07-JUN-12 Finding: 11.9
Chemical: AGGRSSIVE INDEX (CORROSIVITY) Report units: Not Reported

Dlr: 0.

Sample date: 07-JUN-12 Finding: 62.
Chemical: CALCIUM Report units: MG/L
DIr: 0.

Sample date: 07-JUN-12 Finding: 267.

Chemical: HARDNESS (TOTAL) AS CACO3 Report units: MG/L DIr: 0.

Sample date: 07-JUN-12 Finding: 240.

Chemical: BICARBONATE ALKALINITY Report units: MG/L DIr: 0.

Sample date: 07-JUN-12 Finding: 200.

Chemical: ALKALINITY (TOTAL) AS CACO3 Report units: MG/L DIr: 0.

Sample date: 07-JUN-12 Finding: 580.

Chemical: SPECIFIC CONDUCTANCE Report units: US DIr: 0.

Sample date: 07-JUN-12 Finding: 7.35

Chemical: PH, LABORATORY Report units: Not Reported DIr: 0.

A3 SSE CA WELLS 7777

1/4 - 1/2 Mile Higher

Seq: 7777 Prim sta c: 07S/01W-22E14 M

 Frds no:
 4310011133
 County:
 43

 District:
 05
 User id:
 HEN

 System no:
 4310011
 Water type:
 G

Source nam: WILLIAMS WELL 10 Station ty: WELL/AMBNT/MUN/INTAKE/SUPPLY

 Latitude:
 371900.0
 Longitude:
 1215800.0

 Precision:
 4
 Status:
 AR

 Comment 1:
 Not Reported
 Comment 2:
 Not Reported

Comment 1: Not Reported Comment 2: Not Reported Comment 3: Not Reported Comment 4: Not Reported Comment 5: Not Reported Comment 6: Not Reported

Comment 7: Not Reported

Comment 7: Not Reported

System no: 4310011 System nam: San Jose Water Company Hqname: Not Reported Address: 1221 S. Bascom Avenue

City: San Jose State: CA

 Zip:
 95128
 Zip ext:
 Not Reported

 Pop serv:
 944000
 Connection:
 206890

Area serve: SAN JOSE VICINITY

Sample date: 18-JAN-18 Finding: 3.8 Chemical: NITRATE (AS N) Report units: MG/L

DIr: 0.4

Sample date: 08-FEB-17 Finding: 7.48

Chemical: PH, LABORATORY Report units: Not Reported

DIr: 0.

Sample date: 08-FEB-17 Finding: 1.33

Chemical: GROSS ALPHA MDA95 Report units: PCI/L

DIr: 0.

Sample date: 08-FEB-17 Finding: 1.32

Chemical: GROSS ALPHA COUNTING ERROR Report units: PCI/L

DII. 0.

Sample date: 08-FEB-17 Finding: 3.8

Chemical: NITRATE + NITRITE (AS N) Report units: MG/L

Dlr: 0.4

Sample date: 08-FEB-17 Finding: 12.07

Chemical: AGGRSSIVE INDEX (CORROSIVITY) Report units: Not Reported

Dlr: 0.

0.1

DIr:

Sample date: 08-FEB-17 Finding: 0.41

Chemical: TURBIDITY, LABORATORY Report units: NTU

Sample date: 08-FEB-17 Finding: 15.
Chemical: CARBON DIOXIDE Report units: UG/L

Dir: 0.

Sample date: 08-FEB-17 Finding: 390.

Chemical: Dlr:	TOTAL DISSOLVED SOLIDS 0.	Report units:	MG/L
Sample date: Chemical: Dlr:	08-FEB-17 IRON 100.	Finding: Report units:	250. UG/L
Sample date: Chemical: Dlr:	08-FEB-17 BARIUM 100.	Finding: Report units:	110. UG/L
Sample date: Chemical: Dlr:	08-FEB-17 FLUORIDE (F) (NATURAL-SOURCE) 0.1	Finding: Report units:	0.15 MG/L
Sample date: Chemical: Dlr:	08-FEB-17 SULFATE 0.5	Finding: Report units:	47. MG/L
Sample date: Chemical: Dlr:	08-FEB-17 CHLORIDE 0.	Finding: Report units:	50. MG/L
Sample date: Chemical: Dlr:	08-FEB-17 POTASSIUM 0.	Finding: Report units:	1.3 MG/L
Sample date: Chemical: Dlr:	08-FEB-17 SODIUM 0.	Finding: Report units:	23. MG/L
Sample date: Chemical: Dlr:	08-FEB-17 MAGNESIUM 0.	Finding: Report units:	30. MG/L
Sample date: Chemical: Dlr:	08-FEB-17 CALCIUM 0.	Finding: Report units:	73. MG/L
Sample date: Chemical: Dlr:	08-FEB-17 HARDNESS (TOTAL) AS CACO3 0.	Finding: Report units:	305. MG/L
Sample date: Chemical: Dlr:	08-FEB-17 NITRATE (AS N) 0.4	Finding: Report units:	3.8 MG/L
Sample date: Chemical: Dlr:	08-FEB-17 COLOR 0.	Finding: Report units:	7. UNITS
Sample date: Chemical: Dlr:	08-FEB-17 SPECIFIC CONDUCTANCE 0.	Finding: Report units:	600. US
Sample date: Chemical: Dlr:	08-FEB-17 ALKALINITY (TOTAL) AS CACO3 0.	Finding: Report units:	220. MG/L
Sample date: Chemical: Dlr:	08-FEB-17 BICARBONATE ALKALINITY 0.	Finding: Report units:	260. MG/L

Sample date: 24-FEB-16 Finding: 3.1 Chemical: NITRATE (AS N) Report units: MG/L DIr: Sample date: 08-JUL-14 Finding: 32. **CHLORIDE** MG/L Chemical: Report units: DIr: Finding: Sample date: 08-JUL-14 560. SPECIFIC CONDUCTANCE Chemical: Report units: US DIr: Sample date: 08-JUL-14 Finding: 7.36 Chemical: PH, LABORATORY Report units: Not Reported DIr: 08-JUL-14 Sample date: Finding: 3000. NITRATE + NITRITE (AS N) Report units: MG/L Chemical: DIr: 0.4 Sample date: 08-JUL-14 11.71 Finding: Chemical: AGGRSSIVE INDEX (CORROSIVITY) Report units: Not Reported Dlr: 08-JUL-14 Finding: Sample date: 17000. Chemical: **CARBON DIOXIDE** Report units: UG/L DIr: Sample date: 08-JUL-14 Finding: 360. Chemical: TOTAL DISSOLVED SOLIDS Report units: MG/L DIr: 08-JUL-14 Sample date: Finding: 34. SULFATE Report units: Chemical: MG/L DIr: 0.5 Sample date: 08-JUL-14 Finding: 1.1 **POTASSIUM** Chemical: Report units: MG/L DIr: 0. Sample date: 08-JUL-14 Finding: 22. Chemical: SODIUM Report units: MG/L Dlr: 0. Sample date: 08-JUL-14 Finding: 26. Chemical: MAGNESIUM Report units: MG/L DIr: 08-JUL-14 Sample date: Finding: 51. Chemical: **CALCIUM** Report units: MG/L DIr: 0. Sample date: 08-JUL-14 Finding: 233. Chemical: HARDNESS (TOTAL) AS CACO3 Report units: MG/L 08-JUL-14 Sample date: Finding: 210. **BICARBONATE ALKALINITY** Chemical: Report units: MG/L Sample date: 08-JUL-14 Finding: 180.

ALKALINITY (TOTAL) AS CACO3

Chemical:

MG/L

Report units:

Dlr: 0.

Sample date: 23-JAN-13 Finding: 1.4 CHROMIUM, HEXAVALENT UG/L Chemical: Report units:

DIr:

SSE **CA WELLS** 7781

1/4 - 1/2 Mile Higher

> Seq: 7781 Prim sta c: 07S/01W-23R01 M

4310011100 Frds no: County: 43 05 District: User id: HEN System no: 4310011 Water type: G

THREE MILE WELL 01 WELL/AMBNT/MUN/INTAKE/SUPPLY Source nam: Station ty:

371900.0 Longitude: 1215800.0 Latitude: Status: Precision: ΑU

Comment 1: Not Reported Comment 2: Not Reported Comment 3: Not Reported Comment 4: Not Reported Comment 5: Not Reported Comment 6: Not Reported

Comment 7: Not Reported

System no: 4310011 System nam: San Jose Water Company Hqname: Not Reported Address: 1221 S. Bascom Avenue

City: San Jose State: CA

95128 Not Reported Zip: Zip ext: Pop serv: 944000 Connection: 206890

SAN JOSE VICINITY Area serve:

Sample date: 06-OCT-14 Finding: 110. Chemical: **IRON** Report units: UG/L

Dlr: 100.

Sample date: 06-OCT-14 Finding: 3.1 Chemical: NITRATE (AS NO3) Report units: MG/L

DIr:

Sample date: 27-MAY-14 Finding: 240.

Chemical: **IRON** Report units: UG/L DIr: 100.

07-OCT-13 Sample date: Finding: 3.2

Chemical: NITRATE (AS NO3) Report units: MG/L DIr:

Finding: Sample date: 08-MAY-13 330.

IRON Chemical: Report units: UG/L DIr: 100.

Sample date: 16-JAN-13 Finding: 1.2

CHROMIUM, HEXAVALENT Chemical: Report units: UG/L DIr:

17-OCT-12 Sample date: Finding: 160.

Chemical: **BICARBONATE ALKALINITY** Report units: MG/L DIr:

Sample date: 17-OCT-12 Finding: 690.

Report units: Chemical: NITRATE + NITRITE (AS N) MG/L

DIr: 0.4

0.

Sample date: Chemical: Dlr:	17-OCT-12 AGGRSSIVE INDEX (CORROSIVITY) 0.	Finding: Report units:	11.67 Not Reported
Sample date: Chemical: Dlr:	17-OCT-12 TURBIDITY, LABORATORY 0.1	Finding: Report units:	1. NTU
Sample date: Chemical: Dlr:	17-OCT-12 CARBON DIOXIDE 0.	Finding: Report units:	10000. UG/L
Sample date: Chemical: Dlr:	17-OCT-12 NITRATE (AS NO3) 2.	Finding: Report units:	3.1 MG/L
Sample date: Chemical: Dlr:	17-OCT-12 TOTAL DISSOLVED SOLIDS 0.	Finding: Report units:	300. MG/L
Sample date: Chemical: Dlr:	17-OCT-12 1,1,1-TRICHLOROETHANE 0.5	Finding: Report units:	0.63 UG/L
Sample date: Chemical: Dlr:	17-OCT-12 IRON 100.	Finding: Report units:	280. UG/L
Sample date: Chemical: Dlr:	17-OCT-12 FLUORIDE (F) (NATURAL-SOURCE) 0.1	Finding: Report units:	0.15 MG/L
Sample date: Chemical: Dlr:	17-OCT-12 SULFATE 0.5	Finding: Report units:	40. MG/L
Sample date: Chemical: Dlr:	17-OCT-12 CHLORIDE 0.	Finding: Report units:	36. MG/L
Sample date: Chemical: Dlr:	17-OCT-12 POTASSIUM 0.	Finding: Report units:	1.2 MG/L
Sample date: Chemical: Dlr:	17-OCT-12 SODIUM 0.	Finding: Report units:	18. MG/L
Sample date: Chemical: Dlr:	17-OCT-12 MAGNESIUM 0.	Finding: Report units:	15. MG/L
Sample date: Chemical: Dlr:	17-OCT-12 CALCIUM 0.	Finding: Report units:	55. MG/L
Sample date: Chemical: Dlr:	17-OCT-12 HARDNESS (TOTAL) AS CACO3 0.	Finding: Report units:	201. MG/L
Sample date: Chemical:	17-OCT-12 ALKALINITY (TOTAL) AS CACO3	Finding: Report units:	130. MG/L

Finding:

Report units:

7.41

Not Reported

DIr: 0.

Sample date: 17-OCT-12 Chemical: PH, LABORATORY

Dir: 0.

···. 0.

Sample date: 17-OCT-12 Finding: 450.
Chemical: SPECIFIC CONDUCTANCE Report units: US

Dlr: 0.

Sample date: 16-AUG-12 Finding: 7.2

Chemical: PH, LABORATORY Report units: Not Reported

Dlr: 0.

Sample date: 16-AUG-12 Finding: 18. Chemical: SODIUM Report units: MG/L

DIr: 0.

Sample date: 16-AUG-12 Finding: 160.

Chemical: BICARBONATE ALKALINITY Report units: MG/L

DIr: 0

Sample date: 16-AUG-12 Finding: 16.
Chemical: MAGNESIUM Report units: MG/L

Dir: 0.

511. 0.

Sample date: 16-AUG-12 Finding: 193.

Chemical: HARDNESS (TOTAL) AS CACO3 Report units: MG/L

DIr: 0.

Sample date: 16-AUG-12 Finding: 51. Chemical: CALCIUM Report units: MG/L

Dlr: 0.

Sample date: 16-AUG-12 Finding: 450.

Chemical: SPECIFIC CONDUCTANCE Report units: US

Dlr: 0.

Sample date: 16-AUG-12 Finding: 640.

Chemical: NITRATE + NITRITE (AS N) Report units: MG/L DIr: 0.4

Sample date: 16-AUG-12 Finding: 11.43
Chemical: AGGRSSIVE INDEX (CORROSIVITY) Report units: Not Reported

Dir: 0.

Sample date: 16-AUG-12 Finding: 0.42

Chemical: TURBIDITY, LABORATORY Report units: NTU

Dir: 0.1

Sample date: 16-AUG-12 Finding: 15000.

Chemical: CARBON DIOXIDE Report units: UG/L

DIr: 0.

Sample date: 16-AUG-12 Finding: 2.8

Chemical: NITRATE (AS NO3) Report units: MG/L DIr: 2.

Sample date: 16-AUG-12 Finding: 320.

Chemical: TOTAL DISSOLVED SOLIDS Report units: MG/L

Dlr: 0.

Finding:

Chemical: **IRON** Report units: UG/L DIr: 100. 16-AUG-12 Sample date: Finding: 0.16 FLUORIDE (F) (NATURAL-SOURCE) Chemical: Report units: MG/L DIr: 0.1 Sample date: 16-AUG-12 Finding: 41. Chemical: SULFATE Report units: MG/L DIr: 0.5 Sample date: 16-AUG-12 Finding: 39. Chemical: **CHLORIDE** Report units: MG/L DIr:

16-AUG-12

Sample date: 16-AUG-12 Finding: 1.3 Chemical: POTASSIUM Report units: MG/L

Dlr: 0.

Sample date:

Sample date: 16-AUG-12 Finding: 130. Chemical: ALKALINITY (TOTAL) AS CACO3 Report units: MG/L

Dir: 0.

A5 SSE CA WELLS 7775 1/4 - 1/2 Mile

Higher

7775 Prim sta c: 07S/01W-22E12 M Seq: Frds no: 4310011135 County: 43 HEN District: 05 User id: 4310011 Water type: System no: G Source nam: WILLIAMS WELL 12 Station ty: WELL/AMBNT/MUN/INTAKE/SUPPLY Latitude: 371900.0 Longitude: 1215800.0 Precision: 4 Status: AR Comment 1: Not Reported Comment 2: Not Reported

Comment 1: Not Reported Comment 2: Not Reported Comment 3: Not Reported Comment 4: Not Reported Comment 5: Not Reported Comment 6: Not Reported Comment 7: Not Reported Comment 8: Not Reported Comment 9: Not Reported Commen

System no: 4310011 System nam: San Jose Water Company Hqname: Not Reported Address: 1221 S. Bascom Avenue

City: San Jose State: CA

 Zip:
 95128
 Zip ext:
 Not Reported

 Pop serv:
 944000
 Connection:
 206890

Area serve: SAN JOSE VICINITY

Sample date: 25-JAN-18 Finding: 1.9 Chemical: NITRATE (AS N) Report units: MG/L

Dlr: 0.4

Sample date: 11-DEC-17 Finding: 1.7
Chemical: NITRATE (AS N) Report units: MG/L

Dlr: 0.4

Sample date: 24-FEB-16 Finding: 11.47

Chemical: AGGRSSIVE INDEX (CORROSIVITY) Report units: Not Reported

Dir: 0.

Sample date: 24-FEB-16 Finding: 15.

370.

CARBON DIOXIDE UG/L Chemical: Report units:

DIr:

24-FEB-16 Sample date: Finding: 2.1 NITRATE + NITRITE (AS N) Chemical: Report units: MG/L

DIr:

24-FEB-16 Sample date: Finding: 510. SPECIFIC CONDUCTANCE Report units: US

Chemical: DIr:

Sample date: 24-FEB-16 Finding: 7.3

Chemical: PH, LABORATORY Report units: Not Reported

DIr: 0.

Sample date: 24-FEB-16 Finding: 150.

Chemical: ALKALINITY (TOTAL) AS CACO3 Report units: MG/L

DIr: 0.

Sample date: 24-FEB-16 Finding: 180.

Chemical: **BICARBONATE ALKALINITY** Report units: MG/L

DIr:

24-FEB-16 Sample date: Finding: 350.

TOTAL DISSOLVED SOLIDS Chemical: Report units: MG/L

DIr:

Sample date: 24-FEB-16 0.14 Finding: Chemical: FLUORIDE (F) (NATURAL-SOURCE) Report units: MG/L

DIr:

Sample date: 24-FEB-16 Finding: 44. Chemical: SULFATE Report units: MG/L

Dlr: 0.5

24-FEB-16 Sample date: Finding: 41.

CHLORIDE Chemical: Report units: MG/L DIr: 0.

Sample date: 24-FEB-16 Finding: 17.

Chemical: SODIUM Report units: MG/L DIr: 0.

24-FEB-16 Sample date: Finding: 20.

Chemical: **MAGNESIUM** Report units: MG/L

DIr:

Sample date: 24-FEB-16 Finding: 39. MG/L

CALCIUM Report units: Chemical: DIr:

24-FEB-16 Sample date: Finding: 181.

HARDNESS (TOTAL) AS CACO3 Chemical: Report units: MG/L DIr:

24-FEB-16 Sample date: Finding: 2.1

Chemical: Report units: NITRATE (AS N) MG/L DIr: 0.4

Sample date: 08-JUL-15 Finding: 9.8

Chemical: NITRATE (AS NO3) Report units: MG/L

DIr:

Sample date: Chemical: Dlr:	03-DEC-14 GROSS ALPHA COUNTING ERROR 0.	Finding: Report units:	1.2 PCI/L
Sample date: Chemical: Dlr:	03-DEC-14 GROSS ALPHA MDA95 0.	Finding: Report units:	1. PCI/L
Sample date: Chemical: Dlr:	03-DEC-14 NITRATE (AS NO3) 2.	Finding: Report units:	8. MG/L
Sample date: Chemical: Dlr:	13-NOV-14 GROSS ALPHA COUNTING ERROR 0.	Finding: Report units:	1.45 PCI/L
Sample date: Chemical: Dlr:	13-NOV-14 SPECIFIC CONDUCTANCE 0.	Finding: Report units:	500. US
Sample date: Chemical: Dlr:	13-NOV-14 GROSS ALPHA MDA95 0.	Finding: Report units:	1.7 PCI/L
Sample date: Chemical: Dlr:	14-OCT-14 NITRATE (AS NO3) 2.	Finding: Report units:	8.2 MG/L
Sample date: Chemical: Dlr:	14-OCT-14 GROSS ALPHA MDA95 0.	Finding: Report units:	1.2 PCI/L
Sample date: Chemical: Dlr:	14-OCT-14 GROSS ALPHA COUNTING ERROR 0.	Finding: Report units:	1.2 PCI/L
Sample date: Chemical: Dlr:	05-NOV-13 NITRATE (AS NO3) 2.	Finding: Report units:	7.8 MG/L
Sample date: Chemical: Dlr:	05-NOV-13 TOTAL DISSOLVED SOLIDS 0.	Finding: Report units:	340. MG/L
Sample date: Chemical: Dlr:	05-NOV-13 SULFATE 0.5	Finding: Report units:	43. MG/L
Sample date: Chemical: Dlr:	05-NOV-13 POTASSIUM 0.	Finding: Report units:	1.1 MG/L
Sample date: Chemical: Dlr:	05-NOV-13 SODIUM 0.	Finding: Report units:	18. MG/L
Sample date: Chemical: Dlr:	05-NOV-13 MAGNESIUM 0.	Finding: Report units:	24. MG/L
Sample date: Chemical:	05-NOV-13 CALCIUM	Finding: Report units:	50. MG/L

DIr: 0.

Sample date: 05-NOV-13 Finding: 225. Chemical: HARDNESS (TOTAL) AS CACO3 Report units: MG/L

Dlr: 0.

Sample date: 05-NOV-13 Finding: 190. Chemical: BICARBONATE ALKALINITY Report units: MG/L

Dlr: 0.

Sample date: 05-NOV-13 Finding: 150. Chemical: ALKALINITY (TOTAL) AS CACO3 Report units: MG/L

Dlr: 0.

Sample date: 05-NOV-13 Finding: 7.26

Chemical: PH, LABORATORY Report units: Not Reported

Olr: C

Sample date: 05-NOV-13 Finding: 350. Chemical: SPECIFIC CONDUCTANCE Report units: US

Chemical: SPECIFIC CONDUCTANCE Report units: US
DIr: 0.

Sample date: 05-NOV-13 Finding: 18000.

Chemical: CARBON DIOXIDE Report units: UG/L

DIr: 0.

Sample date: 05-NOV-13 Finding: 0.2

Chemical: TURBIDITY, LABORATORY Report units: NTU

Dlr: 0.1

Sample date: 05-NOV-13 Finding: 11.54

Chemical: AGGRSSIVE INDEX (CORROSIVITY) Report units: Not Reported

Dlr: 0

Sample date: 05-NOV-13 Finding: 1800.

Chemical: NITRATE + NITRITE (AS N) Report units: MG/L

DIr: 0.4

Sample date: 05-NOV-13 Finding: 40.
Chemical: CHLORIDE Report units: MG/L

Dlr: 0.

Sample date: 23-JAN-13 Finding: 1.8

Chemical: CHROMIUM, HEXAVALENT Report units: UG/L DIr: 1.

Sample date: 10-MAY-12 Finding: 8.6

Sample date: 10-MAY-12 Finding: 8.6
Chemical: NITRATE (AS NO3) Report units: MG/L

Dlr: 2.

Higher

A6 SSE CA WELLS 7768 1/4 - 1/2 Mile

Seq: 7768 Prim sta c: 07S/01W-22E04 M

 Frds no:
 4310011128
 County:
 43

 District:
 05
 User id:
 HEN

 System no:
 4310011
 Water type:
 G

Source nam: WILLIAMS WELL 05 Station ty: WELL/AMBNT/MUN/INTAKE/SUPPLY

Latitude: 371900.0 Longitude: 1215800.0

Precision: 4 Status: AR

Comment 1: Not Reported Comment 2: Not Reported Comment 3: Not Reported Comment 4: Not Reported Comment 5: Not Reported Comment 6: Not Reported

System no: 4310011 System nam: San Jose Water Company Hqname: Not Reported Address: 1221 S. Bascom Avenue

City: San Jose State: CA

Zip:95128Zip ext:Not ReportedPop serv:944000Connection:206890Area serve:SAN JOSE VICINITY

Not Reported

Comment 7:

Sample date: 25-JAN-18 Finding: 28. Chemical: MAGNESIUM Report units: MG/L

Dir: 0.

Sample date: 25-JAN-18 Finding: 11.74

Chemical: AGGRSSIVE INDEX (CORROSIVITY) Report units: Not Reported DIr: 0.

Sample date: 25-JAN-18 Finding: 0.58 Chemical: TURBIDITY, LABORATORY Report units: NTU

Dir: 0.1

Sample date: 25-JAN-18 Finding: 21.
Chemical: CARBON DIOXIDE Report units: UG/L

Chemical: CARBON DIOXIDE Report units: UG/L DIr: 0.

Sample date: 25-JAN-18 Finding: 660.

Chemical: SPECIFIC CONDUCTANCE Report units: US DIr: 0.

Sample date: 25-JAN-18 Finding: 7.21

Chemical: PH, LABORATORY Report units: Not Reported

Dir: 0.

Sample date: 25-JAN-18 Finding: 200. Chemical: ALKALINITY (TOTAL) AS CACO3 Report units: MG/L

Dir: 0.

Sample date: 25-JAN-18 Finding: 240.

Chemical: BICARBONATE ALKALINITY Report units: MG/L

 Sample date:
 25-JAN-18
 Finding:
 4.5

 Chemical:
 NITRATE (AS N)
 Report units:
 MG/L

Dir: 0.4 Report units: MG/L

Sample date: 25-JAN-18 Finding: 287.

Chemical: HARDNESS (TOTAL) AS CACO3 Report units: MG/L DIr: 0.

Sample date: 25-JAN-18 Finding: 69.
Chemical: CALCIUM Report units: MG/L

Dir: 0.

Sample date: 25-JAN-18 Finding: 4.5

Chemical: NITRATE + NITRITE (AS N) Report units: MG/I

Chemical: NITRATE + NITRITE (AS N) Report units: MG/L DIr: 0.4

Sample date: 25-JAN-18 Finding: 21.

Chemical: Dlr:	SODIUM 0.	Report units:	MG/L
Sample date: Chemical: Dlr:	25-JAN-18 POTASSIUM 0.	Finding: Report units:	1.2 MG/L
Sample date: Chemical: Dlr:	25-JAN-18 CHLORIDE 0.	Finding: Report units:	60. MG/L
Sample date: Chemical: Dlr:	25-JAN-18 SULFATE 0.5	Finding: Report units:	44. MG/L
Sample date: Chemical: Dlr:	25-JAN-18 FLUORIDE (F) (NATURAL-SOURCE) 0.1	Finding: Report units:	0.11 MG/L
Sample date: Chemical: Dlr:	25-JAN-18 BARIUM 100.	Finding: Report units:	110. UG/L
Sample date: Chemical: Dlr:	25-JAN-18 TOTAL DISSOLVED SOLIDS 0.	Finding: Report units:	430. MG/L
Sample date: Chemical: Dlr:	09-JAN-17 IRON 100.	Finding: Report units:	58. UG/L
Sample date: Chemical: Dlr:	09-JAN-17 NITRATE (AS N) 0.4	Finding: Report units:	4.7 MG/L
Sample date: Chemical: Dlr:	24-FEB-16 NITRATE (AS N) 0.4	Finding: Report units:	3.8 MG/L
Sample date: Chemical: Dlr:	24-FEB-16 SPECIFIC CONDUCTANCE 0.	Finding: Report units:	610. US
Sample date: Chemical: Dlr:	14-MAY-15 SPECIFIC CONDUCTANCE 0.	Finding: Report units:	570. US
Sample date: Chemical: Dlr:	14-MAY-15 PH, LABORATORY 0.	Finding: Report units:	7.15 Not Reported
Sample date: Chemical: Dlr:	14-MAY-15 ALKALINITY (TOTAL) AS CACO3 0.	Finding: Report units:	160. MG/L
Sample date: Chemical: Dlr:	14-MAY-15 BICARBONATE ALKALINITY 0.	Finding: Report units:	200. MG/L
Sample date: Chemical: Dlr:	14-MAY-15 HARDNESS (TOTAL) AS CACO3 0.	Finding: Report units:	261. MG/L

Sample date: Chemical: Dlr:	14-MAY-15 CALCIUM 0.	Finding: Report units:	61. MG/L
Sample date: Chemical: Dlr:	14-MAY-15 MAGNESIUM 0.	Finding: Report units:	26. MG/L
Sample date: Chemical: Dlr:	14-MAY-15 SODIUM 0.	Finding: Report units:	21. MG/L
Sample date: Chemical: Dlr:	14-MAY-15 POTASSIUM 0.	Finding: Report units:	1.2 MG/L
Sample date: Chemical: Dlr:	14-MAY-15 CHLORIDE 0.	Finding: Report units:	48. MG/L
Sample date: Chemical: Dlr:	14-MAY-15 SULFATE 0.5	Finding: Report units:	44. MG/L
Sample date: Chemical: Dlr:	14-MAY-15 FLUORIDE (F) (NATURAL-SOURCE) 0.1	Finding: Report units:	0.14 MG/L
Sample date: Chemical: Dlr:	14-MAY-15 CHROMIUM, HEXAVALENT 1.	Finding: Report units:	1.2 UG/L
Sample date: Chemical: Dlr:	14-MAY-15 TOTAL DISSOLVED SOLIDS 0.	Finding: Report units:	450. MG/L
Sample date: Chemical: Dlr:	14-MAY-15 CARBON DIOXIDE 0.	Finding: Report units:	20000. UG/L
Sample date: Chemical: Dlr:	14-MAY-15 TURBIDITY, LABORATORY 0.1	Finding: Report units:	0.24 NTU
Sample date: Chemical: Dlr:	14-MAY-15 AGGRSSIVE INDEX (CORROSIVITY) 0.	Finding: Report units:	11.55 Not Reported
Sample date: Chemical: DIr:	14-MAY-15 NITRATE + NITRITE (AS N) 0.4	Finding: Report units:	3400. MG/L
Sample date: Chemical: Dlr:	10-JUL-13 CHROMIUM, HEXAVALENT 1.	Finding: Report units:	1.3 UG/L
Sample date: Chemical: Dlr:	09-JUL-13 SPECIFIC CONDUCTANCE 0.	Finding: Report units:	530. US
Sample date: Chemical:	15-MAY-13 IRON	Finding: Report units:	460. UG/L

Dlr: 100.

Sample date: 15-MAY-13 Finding: 0.36 Chemical: GROSS ALPHA COUNTING ERROR Report units: PCI/L

Dlr: 0.

Sample date: 15-MAY-13 Finding: 1.1
Chemical: GROSS ALPHA MDA95 Report units: PCI/L

Dlr: 0.

Sample date: 02-OCT-12 Finding: 120. Chemical: IRON Report units: UG/L

Dlr: 100.

Sample date: 10-JUL-12 Finding: 160. Chemical: IRON Report units: UG/L

Dir: 100.

Sample date: 10-MAY-12 Finding: 310. Chemical: IRON Report units: UG/L

Chemical: IRON
DIr: 100.

Sample date: 10-MAY-12 Finding: 56. Chemical: ALUMINUM Report units: UG/L

Dlr: 50.

Sample date: 10-MAY-12 Finding: 450.

Chemical: TOTAL DISSOLVED SOLIDS Report units: MG/L

DIr: 0

Sample date: 10-MAY-12 Finding: 22.
Chemical: NITRATE (AS NO3) Report units: MG/L

Dlr: 2.

Sample date: 10-MAY-12 Finding: 50000. Chemical: CARBON DIOXIDE Report units: UG/L

Chemical: CARBON DIOXIDE Report units: DIr: 0.

Sample date: 10-MAY-12 Finding: 1.1
Chemical: TURBIDITY, LABORATORY Report units: NTU

Dir: 0.1

Sample date: 10-MAY-12 Finding: 11.53

Chemical: AGGRSSIVE INDEX (CORROSIVITY) Report units: Not Reported DIr: 0.

Sample date: 10-MAY-12 Finding: 0.14

Chemical: FLUORIDE (F) (NATURAL-SOURCE) Report units: MG/L DIr: 0.1

Sample date: 10-MAY-12 Finding: 44.

Chemical: SULFATE Report units: MG/L DIr: 0.5

Sample date: 10-MAY-12 Finding: 54.

Chemical: CHLORIDE Report units: MG/L DIr: 0.

Sample date: 10-MAY-12 Finding: 1.3
Chemical: POTASSIUM Report units: MG/L

Dir: 0.

Sample date: 10-MAY-12 Finding: 20. Chemical: SODIUM Report units: MG/L

Dlr: 0.

Sample date: 10-MAY-12 Finding: 32. Chemical: MAGNESIUM Report units: MG/L

Dlr: 0.

Sample date: 10-MAY-12 Finding: 81.
Chemical: CALCIUM Report units: MG/L

Dlr: 0.

Sample date: 10-MAY-12 Finding: 335.

Chemical: HARDNESS (TOTAL) AS CACO3 Report units: MG/L

DIr: 0.

Sample date: 10-MAY-12 Finding: 260.

Chemical: BICARBONATE ALKALINITY Report units: MG/L

Dlr: 0.

Sample date: 10-MAY-12 Finding: 210.

Chemical: ALKALINITY (TOTAL) AS CACO3 Report units: MG/L

DIr:

Sample date: 10-MAY-12 Finding: 660.

Chemical: SPECIFIC CONDUCTANCE Report units: US

DIr: 0

Sample date: 10-MAY-12 Finding: 6.9

Chemical: PH, LABORATORY Report units: Not Reported

DIr: 0

A7 SSE CA WELLS 7769 1/4 - 1/2 Mile

 Higher
 Seq:
 7769
 Prim sta c:
 07S/01W-22E05 M

 Frds no:
 4310011130
 County:
 43

 District:
 05
 User id:
 HEN

 System no:
 4310011
 Water type:
 G

Source nam: WILLIAMS WELL 07 Station ty: WELL/AMBNT/MUN/INTAKE/SUPPLY

Latitude: 371900.0 Longitude: 1215800.0

Precision: 4 Status: AR

Comment 1: Not Reported Comment 2: Not Reported Comment 3: Not Reported Comment 4: Not Reported Comment 5: Not Reported Comment 6: Not Reported

Comment 7: Not Reported

System no: 4310011 System nam: San Jose Water Company Hqname: Not Reported Address: 1221 S. Bascom Avenue

City: San Jose State: CA

 Zip:
 95128
 Zip ext:
 Not Reported

 Pop serv:
 944000
 Connection:
 206890

Pop serv: 944000 Connection: 206890
Area serve: SAN JOSE VICINITY

Sample date: 25-JAN-18 Finding: 21. Chemical: SODIUM Report units: MG/L

Dir: 0.

Sample date: 25-JAN-18 Finding: 11.84

AGGRSSIVE INDEX (CORROSIVITY) Chemical: Report units: Not Reported DIr: 25-JAN-18 Sample date: Finding: 0.23 TURBIDITY, LABORATORY Chemical: Report units: NTU DIr: Sample date: 25-JAN-18 Finding: 570. SPECIFIC CONDUCTANCE Chemical: Report units: US DIr: Sample date: 25-JAN-18 Finding: 7.49 Chemical: PH, LABORATORY Report units: Not Reported DIr: Sample date: 25-JAN-18 Finding: 170. ALKALINITY (TOTAL) AS CACO3 Chemical: Report units: MG/L DIr: 0. Sample date: 25-JAN-18 Finding: 210. Chemical: **BICARBONATE ALKALINITY** Report units: MG/L DIr: Sample date: 25-JAN-18 Finding: 4.4 Chemical: NITRATE (AS N) Report units: MG/L DIr: 0.4 Sample date: 25-JAN-18 249. Finding: Chemical: HARDNESS (TOTAL) AS CACO3 Report units: MG/L DIr: Sample date: 25-JAN-18 Finding: 53. CALCIUM Chemical: Report units: MG/L Dlr: 0. 25-JAN-18 Sample date: Finding: 28. **MAGNESIUM** Chemical: Report units: MG/L DIr: 0. Sample date: 25-JAN-18 Finding: 4.4 Chemical: NITRATE + NITRITE (AS N) Report units: MG/L DIr: 0.4 25-JAN-18 Sample date: Finding: 1.2 Chemical: **POTASSIUM** Report units: MG/L DIr: Finding: Sample date: 25-JAN-18 49. **CHLORIDE** Report units: Chemical: MG/L DIr: Sample date: 25-JAN-18 Finding: 36. Chemical: **SULFATE** Report units: MG/L DIr: 0.5 Sample date: 25-JAN-18 Finding: 0.12 Chemical: FLUORIDE (F) (NATURAL-SOURCE) Report units: MG/L DIr: 0.1 Sample date: 25-JAN-18 Finding: 51. Report units: Chemical: **ALUMINUM** UG/L DIr: 50.

Sample date: Chemical: Dlr:	25-JAN-18 TOTAL DISSOLVED SOLIDS 0.	Finding: Report units:	400. MG/L
Sample date: Chemical: Dlr:	25-JAN-18 CARBON DIOXIDE 0.	Finding: Report units:	11. UG/L
Sample date: Chemical: Dlr:	09-JAN-17 NITRATE (AS N) 0.4	Finding: Report units:	4.3 MG/L
Sample date: Chemical: Dlr:	24-FEB-16 NITRATE (AS N) 0.4	Finding: Report units:	4.6 MG/L
Sample date: Chemical: Dlr:	14-MAY-15 SPECIFIC CONDUCTANCE 0.	Finding: Report units:	520. US
Sample date: Chemical: Dlr:	14-MAY-15 PH, LABORATORY 0.	Finding: Report units:	7.63 Not Reported
Sample date: Chemical: Dlr:	14-MAY-15 ALKALINITY (TOTAL) AS CACO3 0.	Finding: Report units:	170. MG/L
Sample date: Chemical: Dlr:	14-MAY-15 BICARBONATE ALKALINITY 0.	Finding: Report units:	210. MG/L
Sample date: Chemical: Dlr:	14-MAY-15 HARDNESS (TOTAL) AS CACO3 0.	Finding: Report units:	230. MG/L
Sample date: Chemical: Dlr:	14-MAY-15 CALCIUM 0.	Finding: Report units:	48. MG/L
Sample date: Chemical: Dlr:	14-MAY-15 MAGNESIUM 0.	Finding: Report units:	27. MG/L
Sample date: Chemical: Dlr:	14-MAY-15 SODIUM 0.	Finding: Report units:	21. MG/L
Sample date: Chemical: Dlr:	14-MAY-15 POTASSIUM 0.	Finding: Report units:	1.1 MG/L
Sample date: Chemical: Dlr:	14-MAY-15 CHLORIDE 0.	Finding: Report units:	38. MG/L
Sample date: Chemical: Dlr:	14-MAY-15 SULFATE 0.5	Finding: Report units:	29. MG/L
Sample date: Chemical:	14-MAY-15 FLUORIDE (F) (NATURAL-SOURCE)	Finding: Report units:	0.15 MG/L

Dlr: 0.1

Sample date: 14-MAY-15 Finding: 1.4 CHROMIUM, HEXAVALENT UG/L Chemical: Report units:

DIr:

Sample date: 14-MAY-15 Finding: 330. Chemical: TOTAL DISSOLVED SOLIDS Report units: MG/L

DIr:

14-MAY-15 8000. Sample date: Finding: Chemical: **CARBON DIOXIDE** Report units: UG/L

DIr:

Sample date: 14-MAY-15 Finding: 0.31

TURBIDITY, LABORATORY Chemical: Report units: NTU DIr: 0.1

Sample date: 14-MAY-15 Finding: 11.98

AGGRSSIVE INDEX (CORROSIVITY) Chemical: Report units: Not Reported

DIr:

14-MAY-15 Sample date: Finding: 2700.

Chemical: NITRATE + NITRITE (AS N) Report units: MG/L

DIr: 0.4

05-FEB-14 970. Sample date: Finding:

SPECIFIC CONDUCTANCE Chemical: Report units: US

DIr:

Sample date: 03-OCT-13 Finding: 225.

Chemical: HARDNESS (TOTAL) AS CACO3 Report units: MG/L

DIr:

Sample date: 03-OCT-13 Finding: 49. MG/L

Chemical: **CALCIUM** Report units: DIr: 0.

03-OCT-13 Finding: Sample date: 25.

Chemical: MAGNESIUM Report units: MG/L

DIr: 0.

03-OCT-13 Sample date: 19. Finding: SODIUM Report units: MG/L Chemical:

DIr: 0.

Sample date: 03-OCT-13 Finding: 1.1

Chemical: **POTASSIUM** Report units: MG/L DIr: 0.

Sample date: 03-OCT-13 Finding: 35.

Chemical: CHLORIDE Report units: MG/L DIr:

Sample date: 03-OCT-13 Finding: 29.

Chemical: SULFATE Report units: MG/L DIr: 0.5

Sample date: 03-OCT-13 Finding: 350.

IRON Report units: Chemical: UG/L 100. DIr:

03-OCT-13 330. Sample date: Finding: Chemical: TOTAL DISSOLVED SOLIDS Report units: MG/L DIr: Sample date: 03-OCT-13 Finding: 25000. **CARBON DIOXIDE** Chemical: Report units: UG/L DIr: Sample date: 03-OCT-13 Finding: 0.62 Chemical: TURBIDITY, LABORATORY Report units: NTU DIr: 0.1 Sample date: 03-OCT-13 Finding: 11.48 Chemical: AGGRSSIVE INDEX (CORROSIVITY) Report units: Not Reported DIr: Sample date: 03-OCT-13 Finding: 0.53 **GROSS ALPHA COUNTING ERROR** PCI/L Chemical: Report units: DIr: Sample date: 03-OCT-13 Finding: 1.8 Chemical: **GROSS ALPHA MDA95** Report units: PCI/L DIr: Sample date: 03-OCT-13 230. Finding: Chemical: **BICARBONATE ALKALINITY** Report units: MG/L DIr: Sample date: 03-OCT-13 Finding: 180. Chemical: ALKALINITY (TOTAL) AS CACO3 Report units: MG/L DIr: 03-OCT-13 Sample date: Finding: 7.13 PH, LABORATORY Report units: Chemical: Not Reported DIr: Sample date: 03-OCT-13 510. Finding: SPECIFIC CONDUCTANCE Chemical: Report units: US DIr: 0. Sample date: 03-OCT-13 Finding: 0.15 FLUORIDE (F) (NATURAL-SOURCE) Chemical: Report units: MG/L DIr: 0.1 Sample date: 16-MAY-12 Finding: 21. Chemical: NITRATE (AS NO3) Report units: MG/L DIr: Finding: Sample date: 01-FEB-12 20. Chemical: NITRATE (AS NO3) Report units: MG/L DIr:

A8 SSE CA WELLS 7765 1/4 - 1/2 Mile

Higher

 Seq:
 7765
 Prim sta c:
 07S/01W-22E01 M

 Frds no:
 4310011125
 County:
 43

 Fras no:
 4310011125
 County:
 43

 District:
 05
 User id:
 HEN

 System no:
 4310011
 Water type:
 G

WILLIAMS WELL 02 WELL/AMBNT/MUN/INTAKE/SUPPLY Source nam: Station ty:

Latitude: 371900.0 Longitude: 1215800.0 Precision: Status: AR

Not Reported Comment 2: Not Reported Comment 1: Not Reported Comment 4: Not Reported Comment 3: Not Reported Comment 5: Comment 6: Not Reported

Comment 7: Not Reported

System no: 4310011 System nam: San Jose Water Company Not Reported Address: Hqname: 1221 S. Bascom Avenue

San Jose City: State: CA

Zip: 95128 Zip ext: Not Reported Pop serv: 944000 Connection: 206890

SAN JOSE VICINITY Area serve:

610. Sample date: 25-JAN-18 Finding: SPECIFIC CONDUCTANCE Chemical: Report units: US

DIr: 0.

Sample date: 25-JAN-18 Finding: 0.383

Chemical: RADIUM 228 MDA95 Report units: PCI/L DIr:

25-JAN-18 Sample date: 7.45

Finding: Chemical: PH, LABORATORY Report units: Not Reported

DIr:

Sample date: 25-JAN-18 Finding: 180.

Chemical: ALKALINITY (TOTAL) AS CACO3 Report units: MG/L DIr:

Sample date: 25-JAN-18 Finding: 210. **BICARBONATE ALKALINITY** Chemical: Report units: MG/L

DIr: 0.

Sample date: 25-JAN-18 Finding: 4. Chemical: NITRATE (AS N) Report units: MG/L

DIr:

0.4

Sample date: 25-JAN-18 Finding: 254. Chemical: HARDNESS (TOTAL) AS CACO3 Report units: MG/L

DIr:

25-JAN-18 Sample date: Finding: 58.

Chemical: **CALCIUM** Report units: MG/L DIr:

Sample date: Finding: 25-JAN-18 26.

MAGNESIUM Chemical: Report units: MG/L DIr:

25-JAN-18 Sample date: Finding: 19. SODIUM Chemical: MG/L

Report units: DIr:

Sample date: 25-JAN-18 Finding: 1.2 Chemical: **POTASSIUM**

Report units: MG/L DIr: 0.

Sample date: 25-JAN-18 Finding: 57.

Report units: Chemical: **CHLORIDE** MG/L DIr: 0.

Sample date: Chemical: Dlr:	25-JAN-18 SULFATE 0.5	Finding: Report units:	43. MG/L
Sample date: Chemical: Dlr:	25-JAN-18 FLUORIDE (F) (NATURAL-SOURCE) 0.1	Finding: Report units:	0.11 MG/L
Sample date: Chemical: Dlr:	25-JAN-18 IRON 100.	Finding: Report units:	330. UG/L
Sample date: Chemical: Dlr:	25-JAN-18 ALUMINUM 50.	Finding: Report units:	65. UG/L
Sample date: Chemical: Dlr:	25-JAN-18 TOTAL DISSOLVED SOLIDS 0.	Finding: Report units:	380. MG/L
Sample date: Chemical: Dlr:	25-JAN-18 CARBON DIOXIDE 0.	Finding: Report units:	13. UG/L
Sample date: Chemical: Dlr:	25-JAN-18 TURBIDITY, LABORATORY 0.1	Finding: Report units:	0.98 NTU
Sample date: Chemical: Dlr:	25-JAN-18 AGGRSSIVE INDEX (CORROSIVITY) 0.	Finding: Report units:	11.86 Not Reported
Sample date: Chemical: Dlr:	25-JAN-18 NITRATE + NITRITE (AS N) 0.4	Finding: Report units:	4. MG/L
Sample date: Chemical: Dlr:	25-JAN-18 GROSS ALPHA COUNTING ERROR 0.	Finding: Report units:	0.969 PCI/L
Sample date: Chemical: Dlr:	25-JAN-18 RADIUM 226 COUNTING ERROR 0.	Finding: Report units:	7.6e-002 PCI/L
Sample date: Chemical: Dlr:	25-JAN-18 RADIUM 228 COUNTING ERROR 0.	Finding: Report units:	0.597 PCI/L
Sample date: Chemical: Dlr:	25-JAN-18 GROSS ALPHA MDA95 0.	Finding: Report units:	1.15 PCI/L
Sample date: Chemical: Dlr:	25-JAN-18 RADIUM 226 MDA95 0.	Finding: Report units:	0.304 PCI/L
Sample date: Chemical: Dlr:	04-FEB-16 NITRATE (AS N) 0.4	Finding: Report units:	3.7 MG/L
Sample date: Chemical:	11-MAR-15 SPECIFIC CONDUCTANCE	Finding: Report units:	500. US

Dlr: 0.

Sample date: 11-MAR-15 Finding: Chemical: PH, LABORATORY Report units:

DIr: 0.

Sample date: 11-MAR-15

Finding: 160. Chemical: ALKALINITY (TOTAL) AS CACO3 Report units: MG/L

DIr:

200. Sample date: 11-MAR-15 Finding: Chemical: **BICARBONATE ALKALINITY** Report units: MG/L

DIr:

DIr:

Sample date: 11-MAR-15 237. Finding:

HARDNESS (TOTAL) AS CACO3 Chemical: Report units: MG/L DIr:

11-MAR-15 Sample date: Finding: 52.

CALCIUM Chemical: Report units: MG/L DIr:

Sample date: 11-MAR-15 Finding: 26.

Report units: Chemical: **MAGNESIUM** MG/L DIr:

11-MAR-15 20. Sample date: Finding:

Chemical: **SODIUM** Report units: MG/L DIr:

Sample date: 11-MAR-15 Finding: 1.2

Chemical: **POTASSIUM** Report units: MG/L DIr: 0.

Sample date: 11-MAR-15 Finding: 46.

Chemical: CHLORIDE Report units: MG/L DIr: 0.

11-MAR-15 Finding: Sample date: 40.

Chemical: **SULFATE** Report units: MG/L DIr: 0.5

Sample date: 0.16 11-MAR-15 Finding:

FLUORIDE (F) (NATURAL-SOURCE) Report units: Chemical: MG/L DIr: 0.1

Sample date: 11-MAR-15 Finding: 1.4

Chemical: CHROMIUM, HEXAVALENT Report units: UG/L DIr:

Sample date: 11-MAR-15 360. Finding: Chemical: TOTAL DISSOLVED SOLIDS Report units: MG/L

Sample date: 11-MAR-15 Finding: 16000.

CARBON DIOXIDE Chemical: Report units: UG/L DIr: 0.

Sample date: 11-MAR-15 Finding: 0.17

TURBIDITY, LABORATORY Chemical: Report units: NTU DIr: 0.1

7.31

Not Reported

Sample date: Chemical: Dlr:	11-MAR-15 AGGRSSIVE INDEX (CORROSIVITY) 0.	Finding: Report units:	11.64 Not Reported
Sample date: Chemical: Dlr:	11-MAR-15 NITRATE + NITRITE (AS N) 0.4	Finding: Report units:	3200. MG/L
Sample date: Chemical: Dlr:	05-FEB-14 GROSS ALPHA MDA95 0.	Finding: Report units:	2. PCI/L
Sample date: Chemical: Dlr:	05-FEB-14 GROSS ALPHA COUNTING ERROR 0.	Finding: Report units:	0.7 PCI/L
Sample date: Chemical: Dlr:	01-FEB-12 POTASSIUM 0.	Finding: Report units:	1.3 MG/L
Sample date: Chemical: Dlr:	01-FEB-12 CHLORIDE 0.	Finding: Report units:	49. MG/L
Sample date: Chemical: Dlr:	01-FEB-12 SULFATE 0.5	Finding: Report units:	41. MG/L
Sample date: Chemical: Dlr:	01-FEB-12 FLUORIDE (F) (NATURAL-SOURCE) 0.1	Finding: Report units:	0.13 MG/L
Sample date: Chemical: Dlr:	01-FEB-12 TOTAL DISSOLVED SOLIDS 0.	Finding: Report units:	380. MG/L
Sample date: Chemical: Dlr:	01-FEB-12 CARBON DIOXIDE 0.	Finding: Report units:	85000. UG/L
Sample date: Chemical: Dlr:	01-FEB-12 TURBIDITY, LABORATORY 0.1	Finding: Report units:	0.16 NTU
Sample date: Chemical: Dlr:	01-FEB-12 AGGRSSIVE INDEX (CORROSIVITY) 0.	Finding: Report units:	11.14 Not Reported
Sample date: Chemical: Dlr:	01-FEB-12 NITRATE + NITRITE (AS N) 0.4	Finding: Report units:	3700. MG/L
Sample date: Chemical: Dlr:	01-FEB-12 SPECIFIC CONDUCTANCE 0.	Finding: Report units:	511. US
Sample date: Chemical: Dlr:	01-FEB-12 SODIUM 0.	Finding: Report units:	21. MG/L
Sample date: Chemical:	01-FEB-12 MAGNESIUM	Finding: Report units:	30. MG/L

Dlr: 0.

Sample date: 01-FEB-12 Finding: 65.
Chemical: CALCIUM Report units: MG/L

Dlr: 0.

Sample date: 01-FEB-12 Finding: 287. Chemical: HARDNESS (TOTAL) AS CACO3 Report units: MG/L

DIr: 0.

Sample date: 01-FEB-12 Finding: 210.

Chemical: BICARBONATE ALKALINITY Report units: MG/L

DIr: 0.

Sample date: 01-FEB-12 Finding: 170.

Chemical: ALKALINITY (TOTAL) AS CACO3 Report units: MG/L

DIr: 0.

Sample date: 01-FEB-12 Finding: 590.

Chemical: SPECIFIC CONDUCTANCE Report units: US DIr: 0.

Sample date: 01-FEB-12 Finding: 6.7

Chemical: PH, LABORATORY Report units: Not Reported

Dlr: 0.

A9
SSE
CA WELLS 7766
1/4 - 1/2 Mile

1/4 - 1/2 Mile Higher

 Seq:
 7766
 Prim sta c:
 07S/01W-22E02 M

 Frds no:
 4310011126
 County:
 43

 District:
 05
 User id:
 HEN

 System no:
 4310011
 Water type:
 G

Source nam: WILLIAMS WELL 03 Station ty: WELL/AMBNT/MUN/INTAKE/SUPPLY

Latitude: 371900.0 Longitude: 1215800.0

Precision: 4 Status: AR

Comment 1: Not Reported Comment 2: Not Reported

Comment 3: Not Reported Comment 4: Not Reported

Comment 5: Not Reported Comment 6: Not Reported Comment 7: Not Reported

System no: 4310011 System nam: San Jose Water Company Hqname: Not Reported Address: 1221 S. Bascom Avenue

City: San Jose State: CA

 Zip:
 95128
 Zip ext:
 Not Reported

 Pop serv:
 944000
 Connection:
 206890

Area serve: SAN JOSE VICINITY

Sample date: 18-JAN-18 Finding: 680. Chemical: SPECIFIC CONDUCTANCE Report units: US

Dir: 0.

Sample date: 18-JAN-18 Finding: 11.7

Chemical: AGGRSSIVE INDEX (CORROSIVITY) Report units: Not Reported

Dir: 0.

Sample date: 18-JAN-18 Finding: 0.29

Chemical: TURBIDITY, LABORATORY Report units: NTU

DIr: 0.1

Sample date: Chemical: DIr:	18-JAN-18 CARBON DIOXIDE 0.	Finding: Report units:	5. UG/L
Sample date: Chemical: Dlr:	18-JAN-18 TOTAL DISSOLVED SOLIDS 0.	Finding: Report units:	400. MG/L
Sample date: Chemical: Dlr:	18-JAN-18 BARIUM 100.	Finding: Report units:	110. UG/L
Sample date: Chemical: Dlr:	18-JAN-18 SULFATE 0.5	Finding: Report units:	44. MG/L
Sample date: Chemical: Dlr:	18-JAN-18 CHLORIDE 0.	Finding: Report units:	59. MG/L
Sample date: Chemical: Dlr:	18-JAN-18 POTASSIUM 0.	Finding: Report units:	1.4 MG/L
Sample date: Chemical: Dlr:	18-JAN-18 SODIUM 0.	Finding: Report units:	23. MG/L
Sample date: Chemical: Dlr:	18-JAN-18 MAGNESIUM 0.	Finding: Report units:	26. MG/L
Sample date: Chemical: Dlr:	18-JAN-18 CALCIUM 0.	Finding: Report units:	72. MG/L
Sample date: Chemical: Dlr:	18-JAN-18 HARDNESS (TOTAL) AS CACO3 0.	Finding: Report units:	287. MG/L
Sample date: Chemical: Dlr:	18-JAN-18 NITRATE (AS N) 0.4	Finding: Report units:	5. MG/L
Sample date: Chemical: Dlr:	18-JAN-18 BICARBONATE ALKALINITY 0.	Finding: Report units:	250. MG/L
Sample date: Chemical: Dlr:	18-JAN-18 ALKALINITY (TOTAL) AS CACO3 0.	Finding: Report units:	200. MG/L
Sample date: Chemical: Dlr:	18-JAN-18 PH, LABORATORY 0.	Finding: Report units:	7.13 Not Reported
Sample date: Chemical: Dlr:	18-JAN-18 NITRATE + NITRITE (AS N) 0.4	Finding: Report units:	5. MG/L
Sample date: Chemical:	15-DEC-17 RADIUM 228 MDA95	Finding: Report units:	0.86 PCI/L

Dlr:

Sample date:

Sample date:

Sample date:

Chemical:

Chemical:

Chemical:

DIr:

DIr:

DIr:

04-NOV-15

20-OCT-15

20-OCT-15

0.

SPECIFIC CONDUCTANCE

SPECIFIC CONDUCTANCE

0. Sample date: 15-DEC-17 Finding: 0.38 PCI/L Chemical: RADIUM 226 MDA95 Report units: DIr: 0. Sample date: 15-DEC-17 Finding: 0.15 Chemical: **GROSS ALPHA MDA95** Report units: PCI/L DIr: 0.32 Sample date: 15-DEC-17 Finding: Chemical: GROSS ALPHA COUNTING ERROR Report units: PCI/L DIr: Sample date: 07-DEC-17 Finding: 5. Chemical: NITRATE (AS N) Report units: MG/L DIr: 0.4 05-JUL-17 Sample date: Finding: 5. Chemical: NITRATE (AS N) Report units: MG/L DIr: 0.4 26-APR-17 Sample date: Finding: 4.9 Chemical: NITRATE (AS N) Report units: MG/L DIr: 0.4 10-JAN-17 Sample date: Finding: 5.3 Chemical: NITRATE (AS N) Report units: MG/L DIr: 0.4 Sample date: 13-DEC-16 Finding: 5. Chemical: NITRATE (AS N) Report units: MG/L DIr: 0.4 Sample date: 14-JUL-16 Finding: 4.5 Chemical: NITRATE (AS N) Report units: MG/L DIr: 0.4 27-JUN-16 Finding: Sample date: 5.2 NITRATE (AS N) Chemical: Report units: MG/L DIr: 0.4 Sample date: 24-FEB-16 Finding: 5.2 Report units: MG/L Chemical: NITRATE (AS N) DIr: 0.4 Sample date: 10-DEC-15 Finding: 22. Chemical: NITRATE (AS NO3) Report units: MG/L DIr: 2.

> PH, LABORATORY Report units: Not Reported 0.

Finding:

Finding:

Finding:

Report units:

Report units:

640.

US

640.

US

6.76

Sample date: Chemical: Dlr:	20-OCT-15 ALKALINITY (TOTAL) AS CACO3 0.	Finding: Report units:	200. MG/L
Sample date: Chemical: Dlr:	20-OCT-15 BICARBONATE ALKALINITY 0.	Finding: Report units:	250. MG/L
Sample date: Chemical: Dlr:	20-OCT-15 NITRATE (AS N) 0.4	Finding: Report units:	5. MG/L
Sample date: Chemical: Dlr:	20-OCT-15 HARDNESS (TOTAL) AS CACO3 0.	Finding: Report units:	310. MG/L
Sample date: Chemical: Dlr:	20-OCT-15 CALCIUM 0.	Finding: Report units:	75. MG/L
Sample date: Chemical: Dlr:	20-OCT-15 MAGNESIUM 0.	Finding: Report units:	30. MG/L
Sample date: Chemical: Dlr:	20-OCT-15 SODIUM 0.	Finding: Report units:	67. MG/L
Sample date: Chemical: Dlr:	20-OCT-15 POTASSIUM 0.	Finding: Report units:	1.6 MG/L
Sample date: Chemical: Dlr:	20-OCT-15 CHLORIDE 0.	Finding: Report units:	55. MG/L
Sample date: Chemical: Dlr:	20-OCT-15 SULFATE 0.5	Finding: Report units:	43. MG/L
Sample date: Chemical: Dlr:	20-OCT-15 FLUORIDE (F) (NATURAL-SOURCE) 0.1	Finding: Report units:	0.12 MG/L
Sample date: Chemical: Dlr:	20-OCT-15 CHROMIUM, HEXAVALENT 1.	Finding: Report units:	1.1 UG/L
Sample date: Chemical: Dlr:	20-OCT-15 TOTAL DISSOLVED SOLIDS 0.	Finding: Report units:	430. MG/L
Sample date: Chemical: Dlr:	20-OCT-15 CARBON DIOXIDE 0.	Finding: Report units:	90. UG/L
Sample date: Chemical: Dlr:	20-OCT-15 TURBIDITY, LABORATORY 0.1	Finding: Report units:	0.28 NTU
Sample date: Chemical:	20-OCT-15 AGGRSSIVE INDEX (CORROSIVITY)	Finding: Report units:	11.34 Not Reported

Dlr: 0.

Sample date: 20-OCT-15 Finding: 5.
Chemical: NITRATE + NITRITE (AS N) Report units: MG/L

Dlr: 0.4

Sample date: 03-SEP-15 Finding: 21.
Chemical: NITRATE (AS NO3) Report units: MG/L

Dlr: 2.

Sample date: 03-JUN-15 Finding: 22. Chemical: NITRATE (AS NO3) Report units: MG/L

Dlr: 2.

Sample date: 11-MAR-15 Finding: 21. Chemical: NITRATE (AS NO3) Report units: MG/L

Dlr: 2.

Sample date: 30-OCT-14 Finding: 20. Chemical: NITRATE (AS NO3) Report units: MG/L

Dir: 2.

Sample date: 04-SEP-14 Finding: 20.

Chemical: NITRATE (AS NO3) Report units: MG/L DIr: 2.

Sample date: 09-JUN-14 Finding: 21. Chemical: NITRATE (AS NO3) Report units: MG/L

Dlr: 2.

Sample date: 11-MAR-14 Finding: 22.

Chemical: NITRATE (AS NO3) Report units: MG/L DIr: 2.

Sample date: 05-NOV-13 Finding: 23.
Chemical: NITRATE (AS NO3) Report units: MG/L

Dir: 2. Report units: MG/L

Sample date: 06-JUN-13 Finding: 24.

Chemical: NITRATE (AS NO3) Report units: MG/L DIr: 2.

Sample date: 14-MAR-13 Finding: 25.

Chemical: NITRATE (AS NO3) Report units: MG/L DIr: 2.

Sample date: 08-NOV-12 Finding: 710.

Chemical: SPECIFIC CONDUCTANCE Report units: US DIr: 0.

Sample date: 08-NOV-12 Finding: 0.79

Chemical: GROSS ALPHA COUNTING ERROR Report units: PCI/L DIr: 0.

Sample date: 08-NOV-12 Finding: 1.5

Chemical: GROSS ALPHA MDA95 Report units: PCI/L DIr: 0.

Sample date: 08-NOV-12 Finding: 24.

Chemical: NITRATE (AS NO3) Report units: MG/L DIr: 2.

Sample date: Chemical: Dlr:	02-OCT-12 NITRATE (AS NO3) 2.	Finding: Report units:	22. MG/L
Sample date: Chemical: Dlr:	02-OCT-12 TURBIDITY, LABORATORY 0.1	Finding: Report units:	0.11 NTU
Sample date: Chemical: Dlr:	02-OCT-12 AGGRSSIVE INDEX (CORROSIVITY) 0.	Finding: Report units:	11.71 Not Reported
Sample date: Chemical: Dlr:	02-OCT-12 NITRATE + NITRITE (AS N) 0.4	Finding: Report units:	5000. MG/L
Sample date: Chemical: Dlr:	02-OCT-12 TOTAL DISSOLVED SOLIDS 0.	Finding: Report units:	420. MG/L
Sample date: Chemical: Dlr:	02-OCT-12 FLUORIDE (F) (NATURAL-SOURCE) 0.1	Finding: Report units:	0.13 MG/L
Sample date: Chemical: Dlr:	02-OCT-12 SULFATE 0.5	Finding: Report units:	4. MG/L
Sample date: Chemical: Dlr:	02-OCT-12 CHLORIDE 0.	Finding: Report units:	50. MG/L
Sample date: Chemical: Dlr:	02-OCT-12 POTASSIUM 0.	Finding: Report units:	1.3 MG/L
Sample date: Chemical: Dlr:	02-OCT-12 SODIUM 0.	Finding: Report units:	23. MG/L
Sample date: Chemical: Dlr:	02-OCT-12 MAGNESIUM 0.	Finding: Report units:	30. MG/L
Sample date: Chemical: Dlr:	02-OCT-12 CALCIUM 0.	Finding: Report units:	77. MG/L
Sample date: Chemical: Dlr:	02-OCT-12 HARDNESS (TOTAL) AS CACO3 0.	Finding: Report units:	316. MG/L
Sample date: Chemical: Dlr:	02-OCT-12 BICARBONATE ALKALINITY 0.	Finding: Report units:	260. MG/L
Sample date: Chemical: Dlr:	02-OCT-12 ALKALINITY (TOTAL) AS CACO3 0.	Finding: Report units:	220. MG/L
Sample date: Chemical:	02-OCT-12 PH, LABORATORY	Finding: Report units:	7.1 Not Reported

DIr: 0.

Sample date: 02-OCT-12 Finding: 680. Chemical: SPECIFIC CONDUCTANCE Report units: US

Dlr: 0.

Sample date: 02-OCT-12 Finding: 35000. Chemical: CARBON DIOXIDE Report units: UG/L

Dlr: 0.

Sample date: 12-JUN-12 Finding: 24. Chemical: NITRATE (AS NO3) Report units: MG/L

Dlr: 2.

Sample date: 01-FEB-12 Finding: 24. Chemical: NITRATE (AS NO3) Report units: MG/L

Dlr: 2.

SSE CA WELLS 7770
1/4 - 1/2 Mile
Higher

 Seq:
 7770
 Prim sta c:
 07S/01W-22E06 M

 Frds no:
 4310011131
 County:
 43

 District:
 05
 User id:
 HEN

 System no:
 4310011
 Water type:
 G

Source nam: WILLIAMS WELL 08 - STANDBY Station ty: WELL/AMBNT/MUN/INTAKE/SUPPLY

 Latitude:
 371900.0
 Longitude:
 1215800.0

 Precision:
 8
 Status:
 SR

Comment 1: Not Reported Comment 2: Not Reported Comment 3: Not Reported Comment 4: Not Reported Comment 5: Not Reported Comment 6: Not Reported Comment 7: Not Reported Comment 8: Not Reported Comment 9: Not Reported Commen

System no: 4310011 System nam: San Jose Water Company Hqname: Not Reported Address: 1221 S. Bascom Avenue

 City:
 San Jose
 State:
 CA

 Zip:
 95128
 Zip ext:
 Not Reported

 Pop serv:
 944000
 Connection:
 206890

Area serve: SAN JOSE VICINITY

Sample date: 18-JAN-18 Finding: 4.6
Chemical: NITRATE (AS N) Report units: MG/L

Dlr: 0.4

Sample date: 27-DEC-17 Finding: 4.5 Chemical: NITRATE (AS N) Report units: MG/L

DIr: 0.4

Sample date: 20-JUL-17 Finding: 4.3 Chemical: NITRATE (AS N) Report units: MG/L

DIr: 0.4

Sample date: 04-FEB-16 Finding: 400.

Chemical: TOTAL DISSOLVED SOLIDS Report units: MG/L DIr: 0.

Sample date: 04-FEB-16 Finding: 1.2

Chemical: CHROMIUM, HEXAVALENT Report units: UG/L

Dlr: 1.

Sample date: Chemical: Dlr:	04-FEB-16 FLUORIDE (F) (NATURAL-SOURCE) 0.1	Finding: Report units:	0.14 MG/L
Sample date: Chemical: Dlr:	04-FEB-16 SULFATE 0.5	Finding: Report units:	42. MG/L
Sample date: Chemical: Dlr:	04-FEB-16 CHLORIDE 0.	Finding: Report units:	51. MG/L
Sample date: Chemical: Dlr:	04-FEB-16 POTASSIUM 0.	Finding: Report units:	1.3 MG/L
Sample date: Chemical: Dlr:	04-FEB-16 SODIUM 0.	Finding: Report units:	20. MG/L
Sample date: Chemical: Dlr:	04-FEB-16 MAGNESIUM 0.	Finding: Report units:	26. MG/L
Sample date: Chemical: Dlr:	04-FEB-16 CARBON DIOXIDE 0.	Finding: Report units:	25. UG/L
Sample date: Chemical: Dlr:	04-FEB-16 TURBIDITY, LABORATORY 0.1	Finding: Report units:	0.14 NTU
Sample date: Chemical: Dlr:	04-FEB-16 AGGRSSIVE INDEX (CORROSIVITY) 0.	Finding: Report units:	11.67 Not Reported
Sample date: Chemical: Dlr:	04-FEB-16 NITRATE + NITRITE (AS N) 0.4	Finding: Report units:	4.5 MG/L
Sample date: Chemical: Dlr:	04-FEB-16 HARDNESS (TOTAL) AS CACO3 0.	Finding: Report units:	258. MG/L
Sample date: Chemical: Dlr:	04-FEB-16 CALCIUM 0.	Finding: Report units:	61. MG/L
Sample date: Chemical: Dlr:	04-FEB-16 NITRATE (AS N) 0.4	Finding: Report units:	4.5 MG/L
Sample date: Chemical: Dlr:	04-FEB-16 BICARBONATE ALKALINITY 0.	Finding: Report units:	230. MG/L
Sample date: Chemical: Dlr:	04-FEB-16 ALKALINITY (TOTAL) AS CACO3 0.	Finding: Report units:	190. MG/L
Sample date: Chemical:	04-FEB-16 PH, LABORATORY	Finding: Report units:	7.21 Not Reported

Dlr: 0.

Sample date: 04-FEB-16 Finding: 590. Chemical: SPECIFIC CONDUCTANCE Report units: US

Dlr: 0.

Sample date: 10-DEC-15 Finding: 21. Chemical: NITRATE (AS NO3) Report units: MG/L

Dlr: 2.

Sample date: 03-DEC-14 Finding: 20. Chemical: NITRATE (AS NO3) Report units: MG/L

Dlr: 2.

Sample date: 07-AUG-14 Finding: 21. Chemical: NITRATE (AS NO3) Report units: MG/L

Dlr: 2.

Sample date: 09-APR-14 Finding: 20. Chemical: NITRATE (AS NO3) Report units: MG/L

Dir: 2.

Dii. Z.

Sample date: 09-DEC-13 Finding: 1.4

Chemical: GROSS ALPHA MDA95 Report units: PCI/L DIr: 0.

Sample date: 09-DEC-13 Finding: 0.4

Chemical: GROSS ALPHA COUNTING ERROR Report units: PCI/L DIr: 0.

Sample date: 09-DEC-13 Finding: 20. Chemical: NITRATE (AS NO3) Report units: MG/L

Dlr: 2.

Sample date: 03-OCT-13 Finding: 560. Chemical: SPECIFIC CONDUCTANCE Report units: US

Chemical: SPECIFIC CONDUCTANCE Report units: US
DIr: 0.

Sample date: 01-AUG-13 Finding: 20. Chemical: NITRATE (AS NO3) Report units: MG/L

Dir: 2. Report units: MG/L

Sample date: 12-JUN-13 Finding: 1.

Chemical: GROSS ALPHA MDA95 Report units: PCI/L DIr: 0.

Sample date: 12-JUN-13 Finding: 0.33
Chemical: GROSS ALPHA COUNTING ERROR Report units: PCI/L

Chemical: GROSS ALPHA COUNTING ERROR Report units: PCI/L DIr: 0.

Sample date: 12-JUN-13 Finding: 4900.
Chemical: NITRATE + NITRITE (AS N) Report units: MG/L

Chemical: NITRATE + NITRITE (AS N) Report units: MG/L
DIr: 0.4

Sample date: 12-JUN-13 Finding: 11.47

Chamical: AGCPSSIVE INDEX (CORPOSIVITY) Pagent units: Not Pagen

Chemical: AGGRSSIVE INDEX (CORROSIVITY) Report units: Not Reported DIr: 0.

Sample date: 12-JUN-13 Finding: 0.13
Chemical: TURRIDITY LABORATORY Report units: NTU

Chemical: TURBIDITY, LABORATORY Report units: NTU DIr: 0.1

Sample date: Chemical: Dlr:	12-JUN-13 CARBON DIOXIDE 0.	Finding: Report units:	34000. UG/L
Sample date: Chemical: Dlr:	12-JUN-13 NITRATE (AS NO3) 2.	Finding: Report units:	22. MG/L
Sample date: Chemical: Dlr:	12-JUN-13 TOTAL DISSOLVED SOLIDS 0.	Finding: Report units:	370. MG/L
Sample date: Chemical: Dlr:	12-JUN-13 SULFATE 0.5	Finding: Report units:	41. MG/L
Sample date: Chemical: Dlr:	12-JUN-13 CHLORIDE 0.	Finding: Report units:	49. MG/L
Sample date: Chemical: Dlr:	12-JUN-13 POTASSIUM 0.	Finding: Report units:	1.1 MG/L
Sample date: Chemical: Dlr:	12-JUN-13 SODIUM 0.	Finding: Report units:	22. MG/L
Sample date: Chemical: Dlr:	12-JUN-13 MAGNESIUM 0.	Finding: Report units:	25. MG/L
Sample date: Chemical: Dlr:	12-JUN-13 CALCIUM 0.	Finding: Report units:	61. MG/L
Sample date: Chemical: Dlr:	12-JUN-13 HARDNESS (TOTAL) AS CACO3 0.	Finding: Report units:	256. MG/L
Sample date: Chemical: Dlr:	12-JUN-13 PH, LABORATORY 0.	Finding: Report units:	7.02 Not Reported
Sample date: Chemical: Dlr:	12-JUN-13 ALKALINITY (TOTAL) AS CACO3 0.	Finding: Report units:	180. MG/L
Sample date: Chemical: Dlr:	12-JUN-13 BICARBONATE ALKALINITY 0.	Finding: Report units:	230. MG/L
Sample date: Chemical: Dlr:	12-JUN-13 SPECIFIC CONDUCTANCE 0.	Finding: Report units:	580. US
Sample date: Chemical: Dlr:	07-MAY-13 SPECIFIC CONDUCTANCE 0.	Finding: Report units:	460. US
Sample date: Chemical:	07-MAY-13 GROSS ALPHA COUNTING ERROR	Finding: Report units:	0.54 PCI/L

Dlr: 0.

Sample date: 07-MAY-13 Finding: 1.6 **GROSS ALPHA MDA95** PCI/L Chemical: Report units:

DIr:

Sample date: 04-APR-13 Finding: 23. Chemical: NITRATE (AS NO3) Report units: MG/L

DIr:

Sample date: 09-JAN-12 Finding: 23. Chemical: NITRATE (AS NO3) Report units: MG/L

DIr:

CA WELLS 7773 1/4 - 1/2 Mile

Higher

7773 Prim sta c: 07S/01W-22E10 M Seq:

Frds no: 4310011137 County: 43 District: 05 User id: HEN System no: 4310011 Water type:

WILLIAMS WELL 14 WELL/AMBNT/MUN/INTAKE/SUPPLY Source nam: Station ty:

Latitude: 371900.0 Longitude: 1215800.0

Precision: Status: AR

Not Reported Comment 2: Not Reported Comment 1: Comment 3: Not Reported Comment 4: Not Reported Not Reported Not Reported Comment 5: Comment 6:

Comment 7: Not Reported

4310011 San Jose Water Company System no: System nam: Hqname: Not Reported Address: 1221 S. Bascom Avenue

City: San Jose State: CA

Zip: 95128 Zip ext: Not Reported Pop serv: 944000 Connection: 206890

SAN JOSE VICINITY Area serve:

Sample date: 18-JAN-18 Finding: 59. Chemical: **ALUMINUM** Report units: UG/L

DIr: 50.

18-JAN-18 Sample date: Finding: 320. Chemical: TOTAL DISSOLVED SOLIDS Report units: MG/L

DIr:

Finding: Sample date: 18-JAN-18 4.5 **CARBON DIOXIDE** Chemical: Report units: UG/L

DIr:

Sample date: 18-JAN-18 Finding: 0.61 TURBIDITY, LABORATORY Chemical: Report units: NTU

DIr:

Sample date: 18-JAN-18 Finding: 11.48

Chemical: AGGRSSIVE INDEX (CORROSIVITY) Report units: Not Reported

DIr:

Sample date: 18-JAN-18 Finding: 2.4 Report units: Chemical: NITRATE + NITRITE (AS N) MG/L

DIr: 0.4

Sample date: Chemical: Dlr:	18-JAN-18 SPECIFIC CONDUCTANCE 0.	Finding: Report units:	500. US
Sample date: Chemical: Dlr:	18-JAN-18 PH, LABORATORY 0.	Finding: Report units:	7.28 Not Reported
Sample date: Chemical: Dlr:	18-JAN-18 ALKALINITY (TOTAL) AS CACO3 0.	Finding: Report units:	140. MG/L
Sample date: Chemical: Dlr:	18-JAN-18 BICARBONATE ALKALINITY 0.	Finding: Report units:	170. MG/L
Sample date: Chemical: Dlr:	18-JAN-18 NITRATE (AS N) 0.4	Finding: Report units:	2.4 MG/L
Sample date: Chemical: Dlr:	18-JAN-18 HARDNESS (TOTAL) AS CACO3 0.	Finding: Report units:	205. MG/L
Sample date: Chemical: Dlr:	18-JAN-18 CALCIUM 0.	Finding: Report units:	45. MG/L
Sample date: Chemical: Dlr:	18-JAN-18 MAGNESIUM 0.	Finding: Report units:	22. MG/L
Sample date: Chemical: Dlr:	18-JAN-18 SODIUM 0.	Finding: Report units:	18. MG/L
Sample date: Chemical: Dlr:	18-JAN-18 POTASSIUM 0.	Finding: Report units:	1.2 MG/L
Sample date: Chemical: Dlr:	18-JAN-18 CHLORIDE 0.	Finding: Report units:	46. MG/L
Sample date: Chemical: Dlr:	18-JAN-18 SULFATE 0.5	Finding: Report units:	43. MG/L
Sample date: Chemical: Dlr:	18-JAN-18 FLUORIDE (F) (NATURAL-SOURCE) 0.1	Finding: Report units:	0.11 MG/L
Sample date: Chemical: Dlr:	30-NOV-17 GROSS ALPHA MDA95 0.	Finding: Report units:	1.08 PCI/L
Sample date: Chemical: Dlr:	30-NOV-17 GROSS ALPHA COUNTING ERROR 0.	Finding: Report units:	0.733 PCI/L
Sample date: Chemical:	09-JAN-17 NITRATE (AS N)	Finding: Report units:	2.4 MG/L

Dlr: 0.4 Sample date: 24-FEB-16 Finding: 1.8 CHROMIUM, HEXAVALENT Chemical: Report units: UG/L DIr: 1. Sample date: 24-FEB-16 Finding: 0.14 Chemical: FLUORIDE (F) (NATURAL-SOURCE) Report units: MG/L DIr: 0.1 24-FEB-16 Sample date: Finding: 41. Chemical: **CHLORIDE** Report units: MG/L DIr: 24-FEB-16 Sample date: 16. Finding: SODIUM Chemical: Report units: MG/L DIr: 24-FEB-16 Sample date: Finding: 20. Chemical: **MAGNESIUM** Report units: MG/L DIr: 24-FEB-16 Sample date: Finding: 37. Report units: Chemical: **CALCIUM** MG/L DIr: 0. 24-FEB-16 Sample date: Finding: 174. Chemical: HARDNESS (TOTAL) AS CACO3 Report units: MG/L DIr: Sample date: 24-FEB-16 Finding: 1.9 Chemical: NITRATE (AS N) Report units: MG/L DIr: 0.4 Sample date: 24-FEB-16 Finding: 160. **BICARBONATE ALKALINITY** Chemical: Report units: MG/L DIr: 0. Finding: Sample date: 24-FEB-16 140. Chemical: ALKALINITY (TOTAL) AS CACO3 Report units: MG/L DIr: 7.42 Sample date: 24-FEB-16 Finding: PH, LABORATORY Report units: Not Reported Chemical: DIr: 24-FEB-16 Sample date: Finding: 500. SPECIFIC CONDUCTANCE Chemical: Report units: US DIr: Sample date: 24-FEB-16 330. Finding: Chemical: TOTAL DISSOLVED SOLIDS Report units: MG/L DIr: Sample date: 24-FEB-16 Finding: 10. **CARBON DIOXIDE** Chemical: Report units: UG/L

DIr:

DIr:

Sample date:

Chemical:

0.

0.

24-FEB-16

AGGRSSIVE INDEX (CORROSIVITY)

Not Reported

11.51

Finding:

Report units:

Sample date:	24-FEB-16	Finding:	1.9
Chemical: Dir:	NITRATE + NITRITE (AS N) 0.4	Report units:	MG/L
Sample date: Chemical: Dlr:	24-FEB-16 SULFATE 0.5	Finding: Report units:	41. MG/L
Sample date: Chemical: Dlr:	07-OCT-15 SPECIFIC CONDUCTANCE 0.	Finding: Report units:	490. US
Sample date: Chemical: Dlr:	07-OCT-15 NITRATE (AS NO3) 2.	Finding: Report units:	9.9 MG/L
Sample date: Chemical: Dlr:	12-JAN-15 NITRATE (AS NO3) 2.	Finding: Report units:	5.6 MG/L
Sample date: Chemical: Dlr:	03-DEC-14 NITRATE (AS NO3) 2.	Finding: Report units:	9.2 MG/L
Sample date: Chemical: Dlr:	16-JUL-14 CHROMIUM, HEXAVALENT 1.	Finding: Report units:	1.8 UG/L
Sample date: Chemical: Dlr:	18-SEP-12 NITRATE + NITRITE (AS N) 0.4	Finding: Report units:	3100. MG/L
Sample date: Chemical: DIr:	18-SEP-12 AGGRSSIVE INDEX (CORROSIVITY) 0.	Finding: Report units:	11.15 Not Reported
Sample date: Chemical:	18-SEP-12 CARBON DIOXIDE	Finding: Report units:	60000. UG/L
DIr:	0.	•	
DIr: Sample date: Chemical: DIr:	0. 18-SEP-12 TOTAL DISSOLVED SOLIDS 0.	Finding: Report units:	390. MG/L
Sample date: Chemical:	18-SEP-12 TOTAL DISSOLVED SOLIDS	Finding:	
Sample date: Chemical: Dlr: Sample date: Chemical:	18-SEP-12 TOTAL DISSOLVED SOLIDS 0. 18-SEP-12 FLUORIDE (F) (NATURAL-SOURCE)	Finding: Report units: Finding:	MG/L 0.14
Sample date: Chemical: DIr: Sample date: Chemical: DIr: Sample date: Chemical:	18-SEP-12 TOTAL DISSOLVED SOLIDS 0. 18-SEP-12 FLUORIDE (F) (NATURAL-SOURCE) 0.1 18-SEP-12 CHLORIDE	Finding: Report units: Finding: Report units: Finding:	MG/L 0.14 MG/L 45.
Sample date: Chemical: Dlr: Sample date: Chemical: Dlr: Sample date: Chemical: Dlr: Sample date: Chemical: Dlr:	18-SEP-12 TOTAL DISSOLVED SOLIDS 0. 18-SEP-12 FLUORIDE (F) (NATURAL-SOURCE) 0.1 18-SEP-12 CHLORIDE 0. 18-SEP-12 POTASSIUM	Finding: Report units: Finding: Report units: Finding: Report units: Finding: Finding:	MG/L 0.14 MG/L 45. MG/L

Dlr: 0.

18-SEP-12 Sample date: Finding: 53. Chemical: **CALCIUM** Report units: MG/L

Dlr: 0.

Sample date: 18-SEP-12 Finding: 242. MG/L

Chemical: HARDNESS (TOTAL) AS CACO3 Report units:

DIr:

Sample date: 18-SEP-12 Finding: 210. Chemical: **BICARBONATE ALKALINITY** MG/L

Report units:

DIr:

Sample date: 18-SEP-12 170. Finding:

ALKALINITY (TOTAL) AS CACO3 Chemical: Report units: MG/L DIr:

18-SEP-12 Sample date: Finding: 6.8

Chemical: PH, LABORATORY Report units: Not Reported

DIr:

18-SEP-12 Finding: Sample date: 540.

SPECIFIC CONDUCTANCE Chemical: Report units: US

DIr:

18-SEP-12 Sample date: Finding: 0.55

Chemical: GROSS ALPHA COUNTING ERROR Report units: PCI/L

DIr:

Sample date: 18-SEP-12 Finding: 0.91

Chemical: **GROSS ALPHA MDA95** Report units: PCI/L

DIr:

Sample date: 18-SEP-12 Finding: 41.

Chemical: **SULFATE** Report units: MG/L DIr: 0.5

SSE CA WELLS 7774

1/4 - 1/2 Mile Higher

> 7774 Prim sta c: 07S/01W-22E11 M Seq:

Frds no: 4310011136 County: District: 05 User id: HEN 4310011 Water type: System no: G

WILLIAMS WELL 13 WELL/AMBNT/MUN/INTAKE/SUPPLY Source nam: Station ty:

Latitude: 371900.0 Longitude: 1215800.0 Precision: Status: AR

Not Reported Not Reported Comment 1: Comment 2: Comment 3: Not Reported Comment 4: Not Reported Not Reported Comment 6: Not Reported Comment 5:

Comment 7: Not Reported

System no: 4310011 System nam: San Jose Water Company Hqname: Not Reported Address: 1221 S. Bascom Avenue

City: San Jose State: CA

Zip: 95128 Zip ext: Not Reported 944000 206890 Pop serv: Connection:

Area serve: SAN JOSE VICINITY

Sample date: Chemical: Dlr:	07-FEB-18 NITRATE (AS N) 0.4	Finding: Report units:	3.7 MG/L
Sample date: Chemical: Dlr:	29-JUN-17 CARBON DIOXIDE 0.	Finding: Report units:	18. UG/L
Sample date: Chemical: Dlr:	29-JUN-17 TOTAL DISSOLVED SOLIDS 0.	Finding: Report units:	370. MG/L
Sample date: Chemical: Dlr:	29-JUN-17 ALUMINUM 50.	Finding: Report units:	53. UG/L
Sample date: Chemical: Dlr:	29-JUN-17 IRON 100.	Finding: Report units:	170. UG/L
Sample date: Chemical: Dlr:	29-JUN-17 CHROMIUM, HEXAVALENT 1.	Finding: Report units:	1.1 UG/L
Sample date: Chemical: Dlr:	29-JUN-17 SULFATE 0.5	Finding: Report units:	41. MG/L
Sample date: Chemical: Dlr:	29-JUN-17 CHLORIDE 0.	Finding: Report units:	49. MG/L
Sample date: Chemical: Dlr:	29-JUN-17 POTASSIUM 0.	Finding: Report units:	1.3 MG/L
Sample date: Chemical: Dlr:	29-JUN-17 SODIUM 0.	Finding: Report units:	21. MG/L
Sample date: Chemical: Dlr:	29-JUN-17 MAGNESIUM 0.	Finding: Report units:	27. MG/L
Sample date: Chemical: Dlr:	29-JUN-17 CALCIUM 0.	Finding: Report units:	55. MG/L
Sample date: Chemical: Dlr:	29-JUN-17 HARDNESS (TOTAL) AS CACO3 0.	Finding: Report units:	250. MG/L
Sample date: Chemical: Dlr:	29-JUN-17 NITRATE (AS N) 0.4	Finding: Report units:	3.7 MG/L
Sample date: Chemical: Dlr:	29-JUN-17 BICARBONATE ALKALINITY 0.	Finding: Report units:	210. MG/L
Sample date: Chemical:	29-JUN-17 ALKALINITY (TOTAL) AS CACO3	Finding: Report units:	180. MG/L

Finding:

Report units:

7.38

Not Reported

Dlr: 0.

29-JUN-17 Sample date: Chemical: PH, LABORATORY

DIr: 0.

Sample date: 29-JUN-17 Finding: 580. Chemical: SPECIFIC CONDUCTANCE Report units: US

DIr:

0.57 Sample date: 29-JUN-17 Finding: Chemical: TURBIDITY, LABORATORY Report units: NTU

DIr: 0.1

Sample date: 29-JUN-17 11.76 Finding:

AGGRSSIVE INDEX (CORROSIVITY) Chemical: Report units: Not Reported

DIr:

29-JUN-17 Sample date: Finding: 3.7 NITRATE + NITRITE (AS N) Chemical: Report units: MG/L

DIr:

0.4

07-JAN-16 Sample date: Finding: 500.

SPECIFIC CONDUCTANCE Chemical: Report units: US

DIr:

07-JAN-16 Sample date: Finding: 3.1 NITRATE (AS N) Chemical: Report units: MG/L

0.4

DIr:

Sample date: 02-DEC-15 Finding: 110. Report units: UG/L

Chemical: **IRON** DIr: 100.

Sample date: 16-JUL-14 Finding: 1.6

CHROMIUM, HEXAVALENT Chemical: Report units: UG/L

DIr:

Finding: Sample date: 08-JAN-14 2900. Chemical: MG/L

NITRATE + NITRITE (AS N) Report units: DIr: 0.4

Sample date: 08-JAN-14

11.49 Finding: AGGRSSIVE INDEX (CORROSIVITY) Report units: Chemical: Not Reported

DIr:

Sample date: 08-JAN-14 Finding: 0.66

Chemical: TURBIDITY, LABORATORY Report units: NTU DIr: 0.1

Sample date: 08-JAN-14 26000. Finding:

Chemical: **CARBON DIOXIDE** Report units: UG/L DIr:

Sample date: 08-JAN-14 Finding: 270.

TOTAL DISSOLVED SOLIDS Chemical: Report units: MG/L DIr: 0.

Sample date: 08-JAN-14 Finding: 450. **IRON** Chemical: UG/L

Report units: 100. DIr:

Sample date: Chemical: Dlr:	08-JAN-14 SULFATE 0.5	Finding: Report units:	39. MG/L
Sample date: Chemical: Dlr:	08-JAN-14 CHLORIDE 0.	Finding: Report units:	41. MG/L
Sample date: Chemical: Dlr:	08-JAN-14 POTASSIUM 0.	Finding: Report units:	1.2 MG/L
Sample date: Chemical: Dlr:	08-JAN-14 SODIUM 0.	Finding: Report units:	21. MG/L
Sample date: Chemical: Dlr:	08-JAN-14 MAGNESIUM 0.	Finding: Report units:	26. MG/L
Sample date: Chemical: Dlr:	08-JAN-14 CALCIUM 0.	Finding: Report units:	53. MG/L
Sample date: Chemical: Dlr:	08-JAN-14 HARDNESS (TOTAL) AS CACO3 0.	Finding: Report units:	238. MG/L
Sample date: Chemical: Dlr:	08-JAN-14 BICARBONATE ALKALINITY 0.	Finding: Report units:	190. MG/L
Sample date: Chemical: Dlr:	08-JAN-14 ALKALINITY (TOTAL) AS CACO3 0.	Finding: Report units:	160. MG/L
Sample date: Chemical: Dlr:	08-JAN-14 PH, LABORATORY 0.	Finding: Report units:	7.18 Not Reported
Sample date: Chemical: Dlr:	08-JAN-14 SPECIFIC CONDUCTANCE 0.	Finding: Report units:	520. US
Sample date: Chemical: Dlr:	08-JAN-14 GROSS ALPHA COUNTING ERROR 0.	Finding: Report units:	0.7 PCI/L
Sample date: Chemical: Dlr:	08-JAN-14 GROSS ALPHA MDA95 0.	Finding: Report units:	2.4 PCI/L

A13
SSE
CA WELLS 7771
1/4 - 1/2 Mile
Higher

 Seq:
 7771
 Prim sta c:
 07S/01W-22E08 M

 Frds no:
 4310011139
 County:
 43

 District:
 05
 User id:
 HEN

 System no:
 4310011
 Water type:
 G

Source nam: WILLIAMS WELL 16 Station ty: WELL/AMBNT/MUN/INTAKE/SUPPLY

 Latitude:
 371900.0
 Longitude:
 1215800.0

 Precision:
 4
 Status:
 AR

Comment 1: Not Reported Comment 2: Not Reported Comment 3: Not Reported Comment 4: Not Reported Comment 5: Not Reported Comment 6: Not Reported

Comment 7: Not Reported

System no: 4310011 System nam: San Jose Water Company Hqname: Not Reported Address: 1221 S. Bascom Avenue

City: San Jose State: CA

 Zip:
 95128
 Zip ext:
 Not Reported

 Pop serv:
 944000
 Connection:
 206890

Area serve: SAN JOSE VICINITY

Sample date: 23-JAN-13 Finding: 1.5 Chemical: CHROMIUM, HEXAVALENT Report units: UG/L

Dlr: 1.

Δ14

SSE 1/4 - 1/2 Mile Higher

Seq: 7772 Prim sta c: 07S/01W-22E09 M

 Frds no:
 4310011138
 County:
 43

 District:
 05
 User id:
 HEN

 System no:
 4310011
 Water type:
 G

Source nam: WILLIAMS WELL 15 Station ty: WELL/AMBNT/MUN/INTAKE/SUPPLY

 Latitude:
 371900.0
 Longitude:
 1215800.0

 Precision:
 4
 Status:
 AR

Comment 1: Not Reported Comment 2: Not Reported Comment 3: Not Reported Comment 4: Not Reported Comment 5: Not Reported Comment 6: Not Reported

Comment 7: Not Reported

System no: 4310011 System nam: San Jose Water Company Hqname: Not Reported Address: 1221 S. Bascom Avenue

City: San Jose State: CA

 Zip:
 95128
 Zip ext:
 Not Reported

 Pop serv:
 944000
 Connection:
 206890

Area serve: SAN JOSE VICINITY

Sample date: 30-JAN-18 Finding: 1.5 Chemical: NITRATE (AS N) Report units: MG/L

Dlr: 0.4

Sample date: 02-FEB-17 Finding: 2.5 Chemical: CARBON DIOXIDE Report units: UG/L

Dlr: 0.

Sample date: 02-FEB-17 Finding: 0.15

Chemical: LANGELIER INDEX AT SOURCE TEMP. Report units: Not Reported

Olr: 0.

Sample date: 02-FEB-17 Finding: 290. Chemical: TOTAL DISSOLVED SOLIDS Report units: MG/L

Dir: 0

Sample date: 02-FEB-17 Finding: 160. Chemical: IRON Report units: UG/L

CA WELLS

7772

Dlr: 100.

Sample date: 02-FEB-17 Finding: 0.15
Chemical: FLUORIDE (F) (NATURAL-SOURCE) Report units: MG/L

Dlr: 0.1

Sample date: 02-FEB-17 Finding: 45.
Chemical: SULFATE Report units: MG/L

Dlr: 0.5

Sample date: 02-FEB-17 Finding: 43.
Chemical: CHLORIDE Report units: MG/L

Dlr: 0.

Sample date: 02-FEB-17 Finding: 18.
Chemical: SODIUM Report units: MG/L

Chemical: SODIUM Report units: MG DIr: 0.

Sample date: 02-FEB-17 Finding: 22.

Chemical: MAGNESIUM Report units: MG/L DIr: 0.

Sample date: 02-FEB-17 Finding: 40.

Chemical: CALCIUM Report units: MG/L DIr: 0.

Sample date: 02-FEB-17 Finding: 189.

Chemical: HARDNESS (TOTAL) AS CACO3 Report units: MG/L DIr: 0.

Sample date: 02-FEB-17 Finding: 1.2

Chemical: NITRATE (AS N) Report units: MG/L DIr: 0.4

Sample date: 02-FEB-17 Finding: 150.

Chemical: BICARBONATE ALKALINITY Report units: MG/L DIr: 0.

Sample date: 02-FEB-17 Finding: 120.

Chemical: ALKALINITY (TOTAL) AS CACO3 Report units: MG/L DIr: 0.

Sample date: 02-FEB-17 Finding: 7.98

Chamical: PH LABORATORY Benefit units: Not Reported

Chemical: PH, LABORATORY Report units: Not Reported
DIr: 0.

Sample date: 02-FEB-17 Finding: 410.

Chemical: SPECIFIC CONDUCTANCE Report units: US DIr: 0.

Sample date: 02-FEB-17 Finding: 14.

Chemical: COLOR Report units: UNITS
DIr: 0.

Sample date: 02-FEB-17 Finding: 1.5

Chemical: TURBIDITY, LABORATORY Report units: NTU DIr: 0.1

Sample date: 02-FEB-17 Finding: 12.07

Chemical: AGGRSSIVE INDEX (CORROSIVITY) Report units: Not Reported DIr: 0.

Sample date: Chemical: Dlr:	02-FEB-17 NITRATE + NITRITE (AS N) 0.4	Finding: Report units:	1.2 MG/L
Sample date: Chemical: Dlr:	13-JUN-16 CHROMIUM, HEXAVALENT 1.	Finding: Report units:	1.8 UG/L
Sample date: Chemical: Dlr:	01-MAR-16 NITRATE (AS N) 0.4	Finding: Report units:	1.2 MG/L
Sample date: Chemical: Dlr:	23-NOV-15 NITRATE (AS NO3) 2.	Finding: Report units:	6.2 MG/L
Sample date: Chemical: Dlr:	04-NOV-15 GROSS ALPHA MDA95 0.	Finding: Report units:	1.9 PCI/L
Sample date: Chemical: Dlr:	04-NOV-15 GROSS ALPHA COUNTING ERROR 0.	Finding: Report units:	2.3 PCI/L
Sample date: Chemical: Dlr:	04-NOV-15 GROSS ALPHA 3.	Finding: Report units:	5.1 PCI/L
Sample date: Chemical: Dlr:	07-OCT-15 GROSS ALPHA COUNTING ERROR 0.	Finding: Report units:	1.7 PCI/L
Sample date: Chemical: Dlr:	07-OCT-15 GROSS ALPHA MDA95 0.	Finding: Report units:	1.9 PCI/L
Sample date: Chemical: Dlr:	02-APR-15 GROSS ALPHA MDA95 0.	Finding: Report units:	1.5 PCI/L
Sample date: Chemical: Dlr:	02-APR-15 GROSS ALPHA COUNTING ERROR 0.	Finding: Report units:	1.4 PCI/L
Sample date: Chemical: Dlr:	23-FEB-15 GROSS ALPHA COUNTING ERROR 0.	Finding: Report units:	1.1 PCI/L
Sample date: Chemical: Dlr:	23-FEB-15 GROSS ALPHA MDA95 0.	Finding: Report units:	1.1 PCI/L
Sample date: Chemical: Dlr:	03-DEC-14 TOTAL DISSOLVED SOLIDS 0.	Finding: Report units:	360. MG/L
Sample date: Chemical: Dlr:	03-DEC-14 FLUORIDE (F) (NATURAL-SOURCE) 0.1	Finding: Report units:	0.15 MG/L
Sample date: Chemical:	03-DEC-14 SULFATE	Finding: Report units:	41. MG/L

DIr: 0.5

Sample date: 03-DEC-14 Finding: 36. Chemical: CHLORIDE Report units: MG/L

Dlr: 0.

Sample date: 03-DEC-14 Finding: 20. Chemical: SODIUM Report units: MG/L

Dlr: 0.

Sample date: 03-DEC-14 Finding: 22. Chemical: MAGNESIUM Report units: MG/L

Dlr: 0.

Sample date: 03-DEC-14 Finding: 42.
Chemical: CALCIUM Report units: MG/L

DIr:

Sample date: 03-DEC-14 Finding: 195.

Chemical: HARDNESS (TOTAL) AS CACO3 Report units: MG/L DIr: 0.

Sample date: 03-DEC-14 Finding: 160.

Chemical: BICARBONATE ALKALINITY Report units: MG/L DIr: 0.

Sample date: 03-DEC-14 Finding: 130.

Chemical: ALKALINITY (TOTAL) AS CACO3 Report units: MG/L

Dir: 0.

Sample date: 03-DEC-14 Finding: 6.72

Chemical: PH, LABORATORY Report units: Not Reported DIr: 0.

Sample date: 03-DEC-14 Finding: 460. Chemical: SPECIFIC CONDUCTANCE Report units: US

Dir: 0.

Sample date: 03-DEC-14 Finding: 5.6 Chemical: NITRATE (AS NO3) Report units: MG/L

Dir: 2.

Sample date: 03-DEC-14 Finding: 50000.
Chemical: CARBON DIOXIDE Report units: UG/L

Chemical: CARBON DIOXIDE Report units: UG/L
DIr: 0.

Sample date: 03-DEC-14 Finding: 0.11
Chamical: TURRIDITY LARGRATORY Properturity: NTLL

Chemical: TURBIDITY, LABORATORY Report units: NTU DIr: 0.1

Sample date: 03-DEC-14 Finding: 10.86

Chemical: AGGRSSIVE INDEX (CORROSIVITY) Report units: Not Reported

Dir: 0.

Sample date: 03-DEC-14 Finding: 1400.

Chemical: NITRATE + NITRITE (AS N) Report units: MG/L

Dlr: 0.4

Sample date: 03-DEC-14 Finding: 1.1
Chemical: POTASSILIM Report units: MG/I

Chemical: POTASSIUM Report units: MG/L DIr: 0.

Sample date: 14-OCT-14 Finding: 5.9 Chemical: NITRATE (AS NO3) Report units: MG/L

Dlr: 2.

Sample date: 09-DEC-13 Finding: 5.7 Chemical: NITRATE (AS NO3) Report units: MG/L

Dlr: 2.

Sample date: 24-OCT-13 Finding: 4.7
Chemical: NITRATE (AS NO3) Report units: MG/L

Dlr: 2.

Sample date: 23-JAN-13 Finding: 1.6
Chemical: CHROMIUM, HEXAVALENT Report units: UG/L

Chemical: CHROMIUM, HEXAVALENT Repor

Sample date: 18-SEP-12 Finding: 7.4

Chemical: NITRATE (AS NO3) Report units: MG/L

Dlr: 2.

Lower

15 NE CA WELLS 7756 1/4 - 1/2 Mile

Seq: 7756

 Frds no:
 4310012011
 County:
 43

 District:
 05
 User id:
 HEN

 System no:
 4310012
 Water type:
 G

Source nam: WELL 10 Station ty: WELL/AMBNT/MUN/INTAKE/SUPPLY

Prim sta c:

Latitude: 371935.0 Longitude: 1215746.0

Precision: 5 Status: AU

Comment 1: Not Reported Comment 2: Not Reported Comment 3: Not Reported Comment 4: Not Reported Comment 5: Not Reported Comment 6: Not Reported

Comment 7: Not Reported

System no: 4310012 System nam: City Of Santa Clara
Hqname: Not Reported Address: 1500 WARBURTON AVE

City: SANTA CLARA State: CA

 Zip:
 95050
 Zip ext:
 Not Reported

 Pop serv:
 94925
 Connection:
 23702

Area serve: SANTA CLARA CITY

Sample date: 16-AUG-17 Finding: 2.1

Chemical: CHROMIUM, HEXAVALENT Report units: UG/L

Sample date: 16-AUG-17 Finding: 440.

Chemical: TOTAL DISSOLVED SOLIDS Report units: MG/L

Dir: 0.

Sample date: 16-AUG-17 Finding: 0.15

Chemical: FLUORIDE (F) (NATURAL-SOURCE) Report units: MG/L DIr: 0.1

Sample date: 16-AUG-17 Finding: 47.

Chemical: SULFATE Report units: MG/L DIr: 0.5

Sample date: 16-AUG-17 Finding: 50.

07S/01W-15E01 M

Chemical: CHLORIDE Report units: MG/L

Dlr: 0.

Sample date: 16-AUG-17 Finding: 1.1 Chemical: POTASSIUM Report units: MG/L

DIr: 0

Sample date: 16-AUG-17 Finding: 24. Chemical: SODIUM Report units: MG/L

Dlr: 0.

Sample date: 16-AUG-17 Finding: 32.
Chemical: MAGNESIUM Report units: MG/L

Dlr: 0.

Sample date: 16-AUG-17 Finding: 72. Chemical: CALCIUM Report units: MG/L

DIr: 0.

Sample date: 16-AUG-17 Finding: 310.

Chemical: HARDNESS (TOTAL) AS CACO3 Report units: MG/L DIr: 0.

Sample date: 16-AUG-17 Finding: 4. Chemical: NITRATE (AS N) Report units: MG/L

DIr: 0.4

Sample date: 16-AUG-17 Finding: 270.

Chemical: BICARBONATE ALKALINITY Report units: MG/L

Dlr: 0.

DIr:

Sample date: 16-AUG-17 Finding: 220. Chemical: ALKALINITY (TOTAL) AS CACO3 Report units: MG/L

Dir: 0.

Sample date: 16-AUG-17 Finding: 7.7

Chemical: PH, LABORATORY Report units: Not Reported

DIr: 0.

Sample date: 16-AUG-17 Finding: 700.
Chemical: SPECIFIC CONDUCTANCE Report units: US

Sample date: 16-AUG-17 Finding: 110.
Chemical: BARIUM Report units: UG/L

Dir: 100.

Sample date: 16-AUG-17 Finding: 0.94

Chemical: LANGELIER INDEX @ 60 C Report units: Not Reported

Dir: 0.

Sample date: 16-AUG-17 Finding: 4.

Chemical: NITRATE + NITRITE (AS N) Report units: MG/L DIr: 0.4

Sample date: 16-AUG-17 Finding: 12.

Chemical: AGGRSSIVE INDEX (CORROSIVITY) Report units: Not Reported

Dir: 0.

 Sample date:
 22-AUG-16
 Finding:
 4.5

 Chemical:
 NITRATE (AS N)
 Report units:
 MG/L

Chemical: NITRATE (AS N) Report units: MG/L
DIr: 0.4

Finding:

Finding:

Finding:

Finding:

Report units:

Report units:

Report units:

03-AUG-15

27-AUG-14

27-AUG-14

27-AUG-14

HARDNESS (TOTAL) AS CACO3

BICARBONATE ALKALINITY

CALCIUM

Sample date:

Sample date:

Sample date:

Chemical:

Chemical:

Chemical:

Sample date:

Chemical: NITRATE (AS NO3) Report units: MG/L DIr: Sample date: 27-AUG-14 Finding: 12. AGGRSSIVE INDEX (CORROSIVITY) Chemical: Report units: Not Reported DIr: Finding: Sample date: 27-AUG-14 7.5e-002 Chemical: TURBIDITY, LABORATORY Report units: NTU DIr: 0.1 Sample date: 27-AUG-14 Finding: 20. Chemical: NITRATE (AS NO3) Report units: MG/L DIr: 27-AUG-14 Sample date: Finding: 1.1 LANGELIER INDEX @ 60 C Chemical: Report units: Not Reported DIr: Sample date: 27-AUG-14 450. Finding: Chemical: TOTAL DISSOLVED SOLIDS Report units: MG/L Dlr: Finding: Sample date: 27-AUG-14 120. Chemical: **BARIUM** Report units: UG/L DIr: 100. Sample date: 27-AUG-14 Finding: 0.15 Chemical: FLUORIDE (F) (NATURAL-SOURCE) Report units: MG/L DIr: 27-AUG-14 48. Sample date: Finding: SULFATE Report units: Chemical: MG/L DIr: 0.5 Sample date: 27-AUG-14 Finding: 48. Chemical: CHLORIDE Report units: MG/L DIr: 0. Sample date: 27-AUG-14 Finding: 1.3 Chemical: **POTASSIUM** Report units: MG/L DIr: 0. Sample date: 27-AUG-14 Finding: 25. Chemical: **SODIUM** Report units: MG/L DIr: 27-AUG-14 Sample date: 34. Finding: Chemical: MAGNESIUM Report units: MG/L DIr:

74.

MG/L

320.

MG/L

240.

MG/L

20.

Dlr: 0.

Sample date: 27-AUG-14

Finding: 200. ALKALINITY (TOTAL) AS CACO3 Chemical: Report units: MG/L

DIr: 0.

Sample date: 27-AUG-14 Finding: 7.8

Chemical: PH, LABORATORY Report units: Not Reported

DIr:

27-AUG-14 720. Sample date: Finding:

Chemical: SPECIFIC CONDUCTANCE Report units: US

DIr:

Sample date: 27-AUG-14 4600. Finding:

Chemical: NITRATE + NITRITE (AS N) Report units: MG/L

DIr: 0.4

27-FEB-14 Sample date: Finding: 24.

Chemical: NITRATE (AS NO3) Report units: MG/L

DIr:

14-FEB-12 Sample date: Finding: 22.

Report units: MG/L Chemical: NITRATE (AS NO3)

DIr:

Lower

Sample date:

16 NNE **CA WELLS** 7755 1/2 - 1 Mile

07S/01W-15D01 M 7755 Seq: Prim sta c:

Frds no: 4310012006 County: 43 District: 05 User id: HEN System no: 4310012 Water type:

WELL/AMBNT/MUN/INTAKE/SUPPLY Station ty: Source nam: WELL 06

Finding:

371945.0 1215749.0 Latitude: Longitude: Precision: 5 Status: ΑU Comment 2: Comment 1: Not Reported Not Reported Comment 3: Not Reported Comment 4: Not Reported

Not Reported Not Reported Comment 5: Comment 6: Not Reported Comment 7:

System no: 4310012 System nam: City Of Santa Clara Hqname: Not Reported Address: 1500 WARBURTON AVE

City: SANTA CLARA State: CA

Not Reported Zip: 95050 Zip ext: Pop serv: 94925 Connection: 23702

Area serve: SANTA CLARA CITY

Finding: 15-AUG-12 Sample date: 28.

Chemical: NITRATE (AS NO3) Report units: MG/L DIr:

Chemical: Report units: NITRATE (AS NO3) MG/L

DIr: 2.

14-FEB-12

28.

Map ID Direction Distance Elevation Database EDR ID Number 17 **CA WELLS** 7767 1/2 - 1 Mile Higher Seq: 7767 Prim sta c: 07S/01W-22E03 M Frds no: 4310011127 County: 43 District: User id: HEN 05 4310011 System no: Water type: G Source nam: WILLIAMS WELL 04 Station ty: WELL/AMBNT/MUN/INTAKE Latitude: 371900.0 Longitude: 1215730.0 Precision: Status: AR 4 Comment 1: Not Reported Comment 2: Not Reported Not Reported Not Reported Comment 3: Comment 4: Comment 5: Not Reported Comment 6: Not Reported Not Reported Comment 7: System no: 4310011 System nam: San Jose Water Company Hqname: Not Reported Address: 1221 S. Bascom Avenue City: San Jose State: CA Zip: 95128 Zip ext: Not Reported 944000 206890 Pop serv: Connection: Area serve: SAN JOSE VICINITY 07-FEB-18 Sample date: Finding: 190. Chemical: **IRON** Report units: UG/L DIr: 100. Sample date: 07-FEB-18 Finding: 4.5 Chemical: NITRATE (AS N) Report units: MG/L DIr: 0.4

Sample date: 19-DEC-17 Finding: 0.18 Chemical: **GROSS ALPHA MDA95** Report units: PCI/L DIr: 0. 19-DEC-17 Sample date: Finding: 0.47 Chemical: RADIUM 226 MDA95 Report units: PCI/L DIr: 0. Sample date: 19-DEC-17 Finding: 4.6 Report units: Chemical: NITRATE (AS N) MG/L DIr: 0.4 Sample date: 19-DEC-17 Finding: 0.32 Chemical: GROSS ALPHA COUNTING ERROR Report units: PCI/L DIr: Sample date: 19-DEC-17 Finding: 390. Chemical: **IRON** Report units: UG/L DIr: 100. Sample date: 19-DEC-17 Finding: 0.82 Chemical: RADIUM 228 MDA95 Report units: PCI/L DIr: 0.

Finding:

Report units:

Sample date:

Chemical:

DIr:

14-AUG-17

1.

BROMODICHLOROMETHANE (THM)

5.15

UG/L

Sample date: Chemical: Dlr:	14-AUG-17 BROMOFORM (THM) 1.	Finding: Report units:	5.43 UG/L
Sample date: Chemical: Dlr:	14-AUG-17 DIBROMOCHLOROMETHANE (THM) 1.	Finding: Report units:	7.92 UG/L
Sample date: Chemical: Dlr:	14-AUG-17 CHLOROFORM (THM) 1.	Finding: Report units:	2.74 UG/L
Sample date: Chemical: Dlr:	14-AUG-17 DICHLOROACETIC ACID (DCAA) 1.	Finding: Report units:	2.7 UG/L
Sample date: Chemical: Dlr:	14-AUG-17 MONOBROMOACETIC ACID (MBAA) 1.	Finding: Report units:	1.7 UG/L
Sample date: Chemical: Dlr:	14-AUG-17 HALOACETIC ACIDS (5) (HAA5) 0.	Finding: Report units:	4.4 UG/L
Sample date: Chemical: Dlr:	14-AUG-17 TOTAL TRIHALOMETHANES 0.	Finding: Report units:	21.24 UG/L
Sample date: Chemical: Dlr:	14-OCT-14 IRON 100.	Finding: Report units:	220. UG/L
Sample date: Chemical: Dlr:	16-SEP-14 IRON 100.	Finding: Report units:	390. UG/L
Sample date: Chemical: Dlr:	21-JUL-14 NITRATE (AS NO3) 2.	Finding: Report units:	21. MG/L
Sample date: Chemical: Dlr:	01-MAY-14 IRON 100.	Finding: Report units:	120. UG/L
Sample date: Chemical: Dlr:	11-FEB-14 IRON 100.	Finding: Report units:	120. UG/L
Sample date: Chemical: Dlr:	05-NOV-13 IRON 100.	Finding: Report units:	1100. UG/L
Sample date: Chemical: Dlr:	09-JUL-13 NITRATE (AS NO3) 2.	Finding: Report units:	22. MG/L
Sample date: Chemical: Dlr:	07-MAY-13 IRON 100.	Finding: Report units:	300. UG/L
Sample date: Chemical:	08-FEB-13 IRON	Finding: Report units:	370. UG/L

DIr: 100.

Sample date: 08-NOV-12 Finding: 200. Chemical: IRON Report units: UG/L

Dlr: 100.

Sample date: 18-SEP-12 Finding: 210. Chemical: IRON Report units: UG/L

DIr: 100.

Sample date: 10-JUL-12 Finding: 21. Chemical: NITRATE (AS NO3) Report units: MG/L

Dlr: 2.

Sample date: 10-JUL-12 Finding: 380.

Chemical: TOTAL DISSOLVED SOLIDS Report units: MG/L DIr: 0.

Sample date: 10-JUL-12 Finding: 230. Chemical: IRON Report units: UG/L

Chemical: IRON Report units: UG/L DIr: 100.

Sample date: 10-JUL-12 Finding: 41.
Chemical: SULFATE Report units: MG/L

Dir: 0.5

Sample date: 10-JUL-12 Finding: 47.

Chemical: CHLORIDE Report units: MG/L DIr: 0.

Sample date: 10-JUL-12 Finding: 1.2

Chemical: POTASSIUM Report units: MG/L DIr: 0.

Sample date: 10-JUL-12 Finding: 21.

Chemical: SODIUM Report units: MG/L DIr: 0.

Sample date: 10-JUL-12 Finding: 25.

Chemical: MAGNESIUM Report units: MG/L DIr: 0.

Sample date: 10-JUL-12 Finding: 67.

Chemical: CALCIUM Report units: MG/L DIr: 0.

Sample date: 10-JUL-12 Finding: 270.
Chemical: HARDNESS (TOTAL) AS CACO3 Report units: MG/L

Chemical: HARDNESS (TOTAL) AS CACO3 Report units: MG/L DIr: 0.

Sample date: 10-JUL-12 Finding: 260.

Chemical: BICARRONATE ALKALINITY Report units: MG/I

Chemical: BICARBONATE ALKALINITY Report units: MG/L DIr: 0.

Sample date: 10-JUL-12 Finding: 210.

Chemical: ALKALINITY (TOTAL) AS CACO3 Report units: MG/L
DIr: 0.

Sample date: 10-JUL-12 Finding: 7.04
Chemical: PH, LABORATORY Report units: Not Reported

Dir: 0.

Sample date: 10-JUL-12 Finding: 660. Chemical: SPECIFIC CONDUCTANCE Report units: US

Dlr: 0.

Sample date: 10-JUL-12 Finding: 40000. Chemical: CARBON DIOXIDE Report units: UG/L

DIr: 0.

Sample date: 10-JUL-12 Finding: 1.4
Chemical: TURBIDITY, LABORATORY Report units: NTU

Dlr: 0.1

Sample date: 10-JUL-12 Finding: 11.59

Chemical: AGGRSSIVE INDEX (CORROSIVITY) Report units: Not Reported

DIr: 0.

Sample date: 10-JUL-12 Finding: 4800.

Chemical: NITRATE + NITRITE (AS N) Report units: MG/L

Dlr: 0.4

B18
SSE FED USGS USGS40000182100
1/2 - 1 Mile

Higher

Organization ID: USGS-CA

Organization Name: USGS California Water Science Center

Monitor Location: USGS California Water Science Center

007S001W22E013M Type: Well

Description: Not Reported HUC: Not Reported Drainage Area: Not Reported Drainage Area: Not Reported Drainage Area Units: Not Reported Contrib Drainage Area: Not Reported Contrib Drainage Area Units: Not Reported

Aquifer: California Coastal Basin aquifers

Formation Type: Not Reported Aquifer Type: Not Reported

Construction Date: Not Reported Well Depth: 795

Well Depth Units: ft Well Hole Depth: Not Reported

Well Hole Depth Units: Not Reported

B19 SSE FED USGS USGS40000182094

1/2 - 1 Mile Higher

Organization ID: USGS-CA

Organization Name: USGS California Water Science Center

Monitor Location: 007S001W22E014M Type: Well

Description:Not ReportedHUC:Not ReportedDrainage Area:Not ReportedDrainage Area Units:Not ReportedContrib Drainage Area:Not ReportedContrib Drainage Area Units:Not Reported

Aquifer: California Coastal Basin aquifers

Formation Type: Not Reported Aquifer Type: Not Reported

Construction Date: Not Reported Well Depth: 796
Well Depth Units: ft Well Hole Depth: 800
Well Hole Depth Units: ft

Мар	ID
Direc	ction
Dista	nce
- L	- 4!

evation			Database EDR ID Number
W - 1 Mile wer			CA WELLS 7737
Seq:	7737	Prim sta c:	07S/01W-09Q01 M
Frds no:	4310012025	County:	43
		•	-
District:	05	User id:	HEN
System no:	4310012	Water type:	G
Source nam:	WELL 23	Station ty:	WELL/AMBNT/MUN/INTAKE/SUPI
Latitude:	371956.0	Longitude:	1215826.0
Precision:	8	Status:	AU
Comment 1:	Not Reported	Comment 2:	Not Reported
Comment 3:	Not Reported	Comment 4:	Not Reported
Comment 5:	Not Reported	Comment 6:	Not Reported
Comment 7:	Not Reported		
System no:	4310012	System nam:	City Of Santa Clara
Hqname:	Not Reported	Address:	1500 WARBURTON AVE
City:	SANTA CLARA	State:	CA
Zip:	95050	Zip ext:	Not Reported
Pop serv:	94925	Connection:	23702
Area serve:	SANTA CLARA CITY		
Sample date:	14-AUG-17	Finding:	2.5
Chemical:	NITRATE (AS N)	Report units:	MG/L
DIr:	0.4		
Sample date:	14-AUG-17	Finding:	2.3
Chemical:	CHROMIUM, HEXAVALENT	Report units:	UG/L
Olr:	1.		
Sample date:	17-AUG-16	Finding:	0.18
Chemical: Dlr:	FLUORIDE (F) (NATURAL-SOURCE) 0.1	Report units:	MG/L
Sample date:	17-AUG-16	Finding:	43.
Chemical:	SULFATE	Report units:	MG/L
DIr:	0.5	rioport armor	
Sample date:	17-AUG-16	Finding:	54.
Chemical:	CHLORIDE	Report units:	MG/L
Dlr:	0.	•	
Sample date:	17-AUG-16	Finding:	1.2
Chemical:	POTASSIUM	Report units:	MG/L
DIr:	0.		
Sample date:	17-AUG-16	Finding:	24.
Chemical:	SODIUM	Report units:	MG/L
Dlr:	0.		
Sample date:	17-AUG-16	Finding:	18.
Chemical: Dlr:	MAGNESIUM 0.	Report units:	MG/L
Sample date:	17-AUG-16	Finding:	77.
	17-7400-10	rinuing.	11.
Chemical:	CALCIUM	Report units:	MG/L

17-AUG-16 270. Sample date: Finding: Chemical: HARDNESS (TOTAL) AS CACO3 Report units: MG/L DIr: Sample date: 17-AUG-16 Finding: 2.8 Chemical: NITRATE (AS N) Report units: MG/L DIr: 0.4 Sample date: 17-AUG-16 220. Finding: **BICARBONATE ALKALINITY** Chemical: Report units: MG/L DIr: Sample date: 17-AUG-16 Finding: 180. ALKALINITY (TOTAL) AS CACO3 Chemical: Report units: MG/L DIr: Sample date: 17-AUG-16 Finding: PH, LABORATORY Chemical: Report units: Not Reported DIr: Sample date: 17-AUG-16 620. Finding: Chemical: SPECIFIC CONDUCTANCE Report units: US DIr: Sample date: 17-AUG-16 390. Finding: Chemical: TOTAL DISSOLVED SOLIDS Report units: MG/L DIr: Sample date: 17-AUG-16 Finding: 13. AGGRSSIVE INDEX (CORROSIVITY) Chemical: Report units: Not Reported DIr: 17-AUG-16 Sample date: Finding: 1.3 LANGELIER INDEX @ 60 C Report units: Chemical: Not Reported DIr: 17-AUG-16 Sample date: Finding: 2.8 Chemical: NITRATE + NITRITE (AS N) Report units: MG/L DIr: 0.4 Sample date: 21-NOV-14 Finding: 2.1 CHROMIUM, HEXAVALENT Chemical: Report units: UG/L DIr: 1. Sample date: Finding: 12. Chemical: AGGRSSIVE INDEX (CORROSIVITY) Report units: Not Reported DIr: Sample date: 13-AUG-13 Finding: 1.1 Chemical: TURBIDITY, LABORATORY Report units: NTU DIr: 0.1 Sample date: 13-AUG-13 Finding: 6600. Chemical: **CARBON DIOXIDE** Report units: UG/L 13-AUG-13 0.88 Sample date: Finding: LANGELIER INDEX @ 60 C Chemical: Report units: Not Reported 0. Sample date: 13-AUG-13 350. Finding:

TOTAL DISSOLVED SOLIDS

Chemical:

MG/L

Report units:

Dlr: 0.

Sample date: 13-AUG-13 Finding: 0.18 FLUORIDE (F) (NATURAL-SOURCE) Chemical: Report units: MG/L

DIr: 0.1

Sample date: 13-AUG-13 Finding: 41. Chemical: **SULFATE** Report units: MG/L

DIr: 0.5

13-AUG-13 Sample date: Finding: 51. Chemical: **CHLORIDE** Report units: MG/L

DIr:

Sample date: 13-AUG-13 Finding: 1.3 **POTASSIUM** Chemical: Report units: MG/L

13-AUG-13 Sample date: Finding: 24. SODIUM Chemical: Report units: MG/L

DIr:

13-AUG-13 Finding: Sample date: 18. **MAGNESIUM** Chemical: Report units: MG/L

DIr:

13-AUG-13 Sample date: Finding: 74.

Report units:

Chemical: **CALCIUM**

DIr:

Sample date: 13-AUG-13 Finding: 260. Report units: MG/L

Chemical: HARDNESS (TOTAL) AS CACO3

DIr:

Sample date: 13-AUG-13 Finding: 200. Chemical: **BICARBONATE ALKALINITY** Report units: MG/L

DIr:

Sample date: 13-AUG-13 Finding: 160.

Chemical: ALKALINITY (TOTAL) AS CACO3 Report units: MG/L

DIr:

Sample date: 13-AUG-13 Finding: 7.7 PH, LABORATORY Chemical: Report units: Not Reported

DIr:

0.4

Sample date: 13-AUG-13 Finding: 600.

SPECIFIC CONDUCTANCE Chemical: Report units: US

DIr:

Sample date: 13-AUG-13 2800. Finding:

Chemical: NITRATE + NITRITE (AS N) Report units: MG/L

B21 FED USGS USGS40000182093 SSE

1/2 - 1 Mile Higher

DIr:

Organization ID: **USGS-CA**

Organization Name: USGS California Water Science Center MG/L

007S001W22E012M Well Monitor Location: Type:

Description: Not Reported HUC: Not Reported Drainage Area: Not Reported Drainage Area Units: Not Reported Contrib Drainage Area: Contrib Drainage Area Unts: Not Reported Not Reported

Aquifer: California Coastal Basin aquifers

Formation Type: Not Reported Aquifer Type: Not Reported

Construction Date: 19610630 Well Depth: 795 Well Depth Units: ft Well Hole Depth: 800 Well Hole Depth Units: ft

22 North **CA WELLS** 6910 1/2 - 1 Mile

Lower

6910 Prim sta c: 06S/02W-35M01 M Seq:

4310014006 Frds no: County: 43 District: 05 User id: HEN 4310014 Water type: System no: G

Source nam: LOSSE 01 Station ty: WELL/AMBNT/MUN/INTAKE/SUPPLY

372000.0 Latitude: Longitude: 1215800.0 Precision: 5 Status: ΑU

Comment 1: Not Reported Comment 2: Not Reported Comment 3: Not Reported Comment 4: Not Reported Comment 5: Not Reported Comment 6: Not Reported

Not Reported Comment 7:

City Of Sunnyvale System no: 4310014 System nam: Hgname: Not Reported Address: P.O. BOX 3707

City: SUNNYVALE State: CA

Not Reported Zip: 94086 Zip ext: Connection: 120000 27673 Pop serv:

Area serve: SUNNYVALE CITY

04-NOV-14 2.2 Sample date: Finding: CHROMIUM, HEXAVALENT Chemical: Report units: UG/L

DIr: 1.

Sample date: 14-MAY-14 Finding: 1.16

Report units: Chemical: **GROSS ALPHA MDA95** PCI/L

DIr: 0.

Sample date: 14-MAY-14 0.191 Finding: PCI/L

Chemical: **GROSS ALPHA COUNTING ERROR** Report units: DIr:

Sample date: 05-MAR-14 250. Finding:

Chemical: HARDNESS (TOTAL) AS CACO3 Report units: MG/L

DIr:

Sample date: 05-MAR-14 Finding: 71. Chemical: **CALCIUM** Report units: MG/L

05-MAR-14 Sample date: Finding: 17.

Chemical: **MAGNESIUM** Report units: MG/L

Sample date: 05-MAR-14 Finding: 27. Report units: Chemical: **SODIUM** MG/L

Dlr: 0.

Sample date: 05-MAR-14 Finding: 28. **CHLORIDE** Chemical: Report units: MG/L

DIr: 0.

Sample date: 05-MAR-14 Finding: 35. Chemical: **SULFATE** Report units: MG/L

DIr: 0.5

Sample date: 05-MAR-14 Finding: 0.13 Chemical: FLUORIDE (F) (NATURAL-SOURCE) Report units: MG/L

DIr: 0.1

Sample date: 05-MAR-14 110. Finding: **BARIUM** Chemical: Report units: UG/L

100.

05-MAR-14 Sample date: Finding: 84. Chemical: **ALUMINUM** Report units: UG/L

DIr: 50.

05-MAR-14 Finding: Sample date: 350.

TOTAL DISSOLVED SOLIDS Chemical: Report units: MG/L

DIr:

05-MAR-14 0.77 Sample date: Finding:

LANGELIER INDEX @ 60 C Chemical: Report units: Not Reported

DIr:

Sample date: 05-MAR-14 Finding: 0.23

TURBIDITY, LABORATORY Chemical: Report units: NTU

DIr: 0.1

Sample date: 05-MAR-14 Finding: 13.

AGGRSSIVE INDEX (CORROSIVITY) Chemical: Report units: Not Reported

DIr:

Finding: 280. Sample date: 05-MAR-14

BICARBONATE ALKALINITY Chemical: Report units: MG/L

DIr: 0.

Sample date: 05-MAR-14 230. Finding: MG/L

ALKALINITY (TOTAL) AS CACO3 Chemical: Report units:

DIr:

Sample date: 05-MAR-14 Finding: 580. SPECIFIC CONDUCTANCE Chemical: Report units: US

DIr:

Sample date: 05-MAR-14 Finding: 8.1

Chemical: PH, LABORATORY Report units: Not Reported

DIr: 0.

C23 SSE **FED USGS** USGS40000182087

1/2 - 1 Mile Higher

> Organization ID: **USGS-CA**

Organization Name: USGS California Water Science Center

Monitor Location: 007S001W22E008M Type: Well

Description: Not Reported HUC: Not Reported Drainage Area: Not Reported Drainage Area: Not Reported Drainage Area Units: Not Reported Contrib Drainage Area: Not Reported Contrib Drainage Area Units: Not Reported Not Reported

Aquifer: California Coastal Basin aquifers

Formation Type: Not Reported Aquifer Type: Not Reported

Construction Date: Not Reported Well Depth: 847

Well Depth Units: ft Well Hole Depth: Not Reported

Well Hole Depth Units: Not Reported

C24
SSE FED USGS USGS40000182083
1/2 - 1 Mile

1/2 - 1 Mile Higher

Organization ID: USGS-CA

Organization Name: USGS California Water Science Center

Monitor Location: USGS California Water Science Center

007S001W22F001M Type: Well

Description: Not Reported HUC: Not Reported Drainage Area: Not Reported Drainage Area: Not Reported Drainage Area Units: Not Reported Contrib Drainage Area: Not Reported Contrib Drainage Area Units: Not Reported

Aquifer: California Coastal Basin aquifers

Formation Type: Not Reported Aquifer Type: Not Reported

Construction Date: Not Reported Well Depth: 797

Well Depth Units: ft Well Hole Depth: Not Reported

Well Hole Depth Units: Not Reported

C25 SSE FED USGS USGS40000182082

1/2 - 1 Mile Higher

Organization ID: USGS-CA

Organization Name: USGS California Water Science Center

Monitor Location: USGS California Water Science Center

007S001W22E009M Type: Well

Description: Not Reported HUC: Not Reported Drainage Area: Not Reported Drainage Area: Not Reported Drainage Area: Not Reported Drainage Area Units: Not Reported Contrib Drainage Area: Not Reported Contrib Drainage Area Units: Not Reported

Aquifer: California Coastal Basin aquifers

Formation Type: Not Reported Aquifer Type: Not Reported Construction Date: Not Reported Well Depth: Not Reported Well Depth Units: Not Reported Well Hole Depth: Not Reported

Well Hole Depth Units: Not Reported

D26 SSE FED USGS USGS40000182075

1/2 - 1 Mile Higher

Organization ID: USGS-CA

Organization Name: USGS California Water Science Center

Monitor Location: 007S001W22E005M Type: Well

Description:Not ReportedHUC:Not ReportedDrainage Area:Not ReportedDrainage Area Units:Not ReportedContrib Drainage Area:Not ReportedContrib Drainage Area Units:Not Reported

Aquifer: California Coastal Basin aquifers

Formation Type: Not Reported Aquifer Type: Not Reported

Construction Date: Not Reported Well Depth: 800

Well Depth Units: Well Hole Depth: Not Reported

Well Hole Depth Units: Not Reported

D27 FED USGS USGS40000182080 SSE

Contrib Drainage Area Unts:

Not Reported

1/2 - 1 Mile Higher

> Organization ID: **USGS-CA**

Organization Name: USGS California Water Science Center Monitor Location: 007S001W22E010M Well Type:

Description: Not Reported HUC: Not Reported Drainage Area: Not Reported Drainage Area Units: Not Reported

Contrib Drainage Area: Not Reported Aquifer: California Coastal Basin aquifers

Formation Type: Not Reported Aquifer Type: Not Reported

Construction Date: Not Reported Well Depth: 795

Well Depth Units: Well Hole Depth: Not Reported

Well Hole Depth Units: Not Reported

FED USGS USGS40000182072

SSE 1/2 - 1 Mile Higher

1/2 - 1 Mile

Organization ID: **USGS-CA**

USGS California Water Science Center Organization Name:

Monitor Location: 007S001W22E006M Well Type:

Description: Not Reported HUC: Not Reported Drainage Area: Not Reported **Drainage Area Units:** Not Reported Contrib Drainage Area: Not Reported Contrib Drainage Area Unts: Not Reported

Aquifer: California Coastal Basin aquifers

Formation Type: Not Reported Aquifer Type: Not Reported

Construction Date: Not Reported Well Depth: 745 Well Depth Units: Well Hole Depth: Not Reported

Well Hole Depth Units: Not Reported

D29 FED USGS USGS40000182071 SSE

Higher Organization ID: **USGS-CA**

Organization Name: USGS California Water Science Center Monitor Location: 007S001W22E011M

Well Type: HUC: Description: Not Reported Not Reported Drainage Area: Not Reported **Drainage Area Units:** Not Reported Contrib Drainage Area: Not Reported Contrib Drainage Area Unts: Not Reported

Aquifer: California Coastal Basin aquifers

Formation Type: Not Reported Aquifer Type: Not Reported

Construction Date: 19610711 Well Depth: 815 Well Depth Units: ft Well Hole Depth: 855

Well Hole Depth Units: ft

Map ID Direction Distance

Elevation Database EDR ID Number

SSE

E30

FED USGS USGS40000182070

1/2 - 1 Mile Higher

> Organization ID: **USGS-CA**

Organization Name: USGS California Water Science Center

007S001W22F002M Monitor Location: Well Type:

Description: Not Reported HUC: Not Reported Drainage Area: Not Reported Drainage Area Units: Not Reported Contrib Drainage Area: Not Reported Contrib Drainage Area Unts: Not Reported

Aquifer: California Coastal Basin aquifers

Formation Type: Not Reported Not Reported Aquifer Type:

Construction Date: Well Depth: Not Reported 752

Well Depth Units: Well Hole Depth: Not Reported

Well Hole Depth Units: Not Reported

FED USGS USGS40000182064 SSE 1/2 - 1 Mile

Higher

USGS-CA Organization ID:

Organization Name: USGS California Water Science Center Monitor Location: 007S001W22E003M Type: Well

Description: Not Reported HUC: Not Reported Drainage Area: Not Reported **Drainage Area Units:** Not Reported Contrib Drainage Area: Not Reported Contrib Drainage Area Unts: Not Reported

California Coastal Basin aquifers Aquifer:

Formation Type: Not Reported Aquifer Type: Not Reported

Construction Date: 19560831 Well Depth: 770 Well Depth Units: ft Well Hole Depth: 770

Well Hole Depth Units: ft

FED USGS USGS40000182063 SSE

1/2 - 1 Mile Higher

> Organization ID: **USGS-CA**

Organization Name: USGS California Water Science Center Monitor Location: 007S001W22E004M Well Type:

Description: Not Reported HUC: Not Reported Drainage Area: Not Reported **Drainage Area Units:** Not Reported Contrib Drainage Area: Not Reported Contrib Drainage Area Unts: Not Reported

Aquifer:

Formation Type: Not Reported Aquifer Type: Not Reported

Construction Date: Not Reported Well Depth: 770

California Coastal Basin aquifers

Well Depth Units: Well Hole Depth: Not Reported

Well Hole Depth Units: Not Reported

Map ID Direction Distance

Elevation Database EDR ID Number

E33 SSE 1/2 - 1 Mile **FED USGS** USGS40000182056

Higher

Organization ID: **USGS-CA**

USGS California Water Science Center Organization Name: Monitor Location: 007S001W22E001M Type:

Well HUC: Not Reported Description: Not Reported Drainage Area: Not Reported Drainage Area Units: Not Reported Contrib Drainage Area: Not Reported Contrib Drainage Area Unts: Not Reported

Aquifer: California Coastal Basin aquifers

Aquifer Type: Formation Type: Not Reported Not Reported

Construction Date: Well Depth: Not Reported 732

Well Hole Depth: Well Depth Units: Not Reported

Well Hole Depth Units: Not Reported

SSE **FED USGS** USGS40000182057

1/2 - 1 Mile Higher

> USGS-CA Organization ID:

USGS California Water Science Center Organization Name: Monitor Location: 007S001W22E002M Type: Well

Description: HUC: Not Reported Not Reported Drainage Area: Not Reported Drainage Area Units: Not Reported Contrib Drainage Area: Not Reported Contrib Drainage Area Unts: Not Reported

California Coastal Basin aquifers Aquifer:

Formation Type: Not Reported Not Reported Aquifer Type:

Construction Date: 19540920 Well Depth: 568 Well Depth Units: Well Hole Depth: ft 568

Well Hole Depth Units: ft

AREA RADON INFORMATION

State Database: CA Radon

Radon Test Results

Zipcode	Num Tests	> 4 pCi/L
		
95117	24	1

Federal EPA Radon Zone for SANTA CLARA County: 2

Note: Zone 1 indoor average level > 4 pCi/L.

: Zone 2 indoor average level >= 2 pCi/L and <= 4 pCi/L.

: Zone 3 indoor average level < 2 pCi/L.

Federal Area Radon Information for Zip Code: 95117

Number of sites tested: 3

Area	Average Activity	% <4 pCi/L	% 4-20 pCi/L	% >20 pCi/L
Living Area - 1st Floor	0.667 pCi/L	100%	0%	0%
Living Area - 2nd Floor	2.100 pCi/L	100%	0%	0%
Basement	Not Reported	Not Reported	Not Reported	Not Reported

PHYSICAL SETTING SOURCE RECORDS SEARCHED

TOPOGRAPHIC INFORMATION

USGS 7.5' Digital Elevation Model (DEM)

Source: United States Geologic Survey

EDR acquired the USGS 7.5' Digital Elevation Model in 2002 and updated it in 2006. The 7.5 minute DEM corresponds to the USGS 1:24,000- and 1:25,000-scale topographic quadrangle maps. The DEM provides elevation data with consistent elevation units and projection.

Current USGS 7.5 Minute Topographic Map Source: U.S. Geological Survey

HYDROLOGIC INFORMATION

Flood Zone Data: This data was obtained from the Federal Emergency Management Agency (FEMA). It depicts 100-year and 500-year flood zones as defined by FEMA. It includes the National Flood Hazard Layer (NFHL) which incorporates Flood Insurance Rate Map (FIRM) data and Q3 data from FEMA in areas not covered by NFHL.

Source: FEMA

Telephone: 877-336-2627

Date of Government Version: 2003, 2015

NWI: National Wetlands Inventory. This data, available in select counties across the country, was obtained by EDR in 2002, 2005 and 2010 from the U.S. Fish and Wildlife Service.

State Wetlands Data: Wetland Inventory Source: Department of Fish and Wildlife

Telephone: 916-445-0411

HYDROGEOLOGIC INFORMATION

AQUIFLOW^R Information System

Source: EDR proprietary database of groundwater flow information

EDR has developed the AQUIFLOW Information System (AIS) to provide data on the general direction of groundwater flow at specific points. EDR has reviewed reports submitted to regulatory authorities at select sites and has extracted the date of the report, hydrogeologically determined groundwater flow direction and depth to water table information.

GEOLOGIC INFORMATION

Geologic Age and Rock Stratigraphic Unit

Source: P.G. Schruben, R.E. Arndt and W.J. Bawiec, Geology of the Conterminous U.S. at 1:2,500,000 Scale - A digital representation of the 1974 P.B. King and H.M. Beikman Map, USGS Digital Data Series DDS - 11 (1994).

STATSGO: State Soil Geographic Database

Source: Department of Agriculture, Natural Resources Conservation Service (NRCS)

The U.S. Department of Agriculture's (USDA) Natural Resources Conservation Service (NRCS) leads the national Conservation Soil Survey (NCSS) and is responsible for collecting, storing, maintaining and distributing soil survey information for privately owned lands in the United States. A soil map in a soil survey is a representation of soil patterns in a landscape. Soil maps for STATSGO are compiled by generalizing more detailed (SSURGO) soil survey maps.

SSURGO: Soil Survey Geographic Database

Source: Department of Agriculture, Natural Resources Conservation Service (NRCS)

Telephone: 800-672-5559

SSURGO is the most detailed level of mapping done by the Natural Resources Conservation Service, mapping scales generally range from 1:12,000 to 1:63,360. Field mapping methods using national standards are used to construct the soil maps in the Soil Survey Geographic (SSURGO) database. SSURGO digitizing duplicates the original soil survey maps. This level of mapping is designed for use by landowners, townships and county natural resource planning and management.

PHYSICAL SETTING SOURCE RECORDS SEARCHED

LOCAL / REGIONAL WATER AGENCY RECORDS

FEDERAL WATER WELLS

PWS: Public Water Systems

Source: EPA/Office of Drinking Water

Telephone: 202-564-3750

Public Water System data from the Federal Reporting Data System. A PWS is any water system which provides water to at least 25 people for at least 60 days annually. PWSs provide water from wells, rivers and other sources.

PWS ENF: Public Water Systems Violation and Enforcement Data

Source: EPA/Office of Drinking Water

Telephone: 202-564-3750

Violation and Enforcement data for Public Water Systems from the Safe Drinking Water Information System (SDWIS) after August 1995. Prior to August 1995, the data came from the Federal Reporting Data System (FRDS).

USGS Water Wells: USGS National Water Inventory System (NWIS)

This database contains descriptive information on sites where the USGS collects or has collected data on surface water and/or groundwater. The groundwater data includes information on wells, springs, and other sources of groundwater.

STATE RECORDS

Water Well Database

Source: Department of Water Resources

Telephone: 916-651-9648

California Drinking Water Quality Database Source: Department of Public Health

Telephone: 916-324-2319

The database includes all drinking water compliance and special studies monitoring for the state of California since 1984. It consists of over 3,200,000 individual analyses along with well and water system information.

OTHER STATE DATABASE INFORMATION

California Oil and Gas Well Locations Source: Department of Conservation

Telephone: 916-323-1779

Oil and Gas well locations in the state.

California Earthquake Fault Lines

Source: California Division of Mines and Geology

The fault lines displayed on EDR's Topographic map are digitized quaternary fault lines prepared in 1975 by the United State Geological Survey. Additional information (also from 1975) regarding activity at specific fault lines comes from California's Preliminary Fault Activity Map prepared by the California Division of Mines and Geology.

RADON

State Database: CA Radon

Source: Department of Public Health

Telephone: 916-210-8558 Radon Database for California

Area Radon Information

Source: USGS

Telephone: 703-356-4020

The National Radon Database has been developed by the U.S. Environmental Protection Agency

(USEPA) and is a compilation of the EPA/State Residential Radon Survey and the National Residential Radon Survey. The study covers the years 1986 - 1992. Where necessary data has been supplemented by information collected at

private sources such as universities and research institutions.

PHYSICAL SETTING SOURCE RECORDS SEARCHED

EPA Radon Zones Source: EPA

Telephone: 703-356-4020

Sections 307 & 309 of IRAA directed EPA to list and identify areas of U.S. with the potential for elevated indoor

radon levels.

OTHER

Airport Landing Facilities: Private and public use landing facilities

Source: Federal Aviation Administration, 800-457-6656

Epicenters: World earthquake epicenters, Richter 5 or greater

Source: Department of Commerce, National Oceanic and Atmospheric Administration

California Earthquake Fault Lines: The fault lines displayed on EDR's Topographic map are digitized quaternary fault lines, prepared in 1975 by the United State Geological Survey. Additional information (also from 1975) regarding activity at specific fault lines comes from California's Preliminary Fault Activity Map prepared by the California Division of Mines and Geology.

STREET AND ADDRESS INFORMATION

© 2015 TomTom North America, Inc. All rights reserved. This material is proprietary and the subject of copyright protection and other intellectual property rights owned by or licensed to Tele Atlas North America, Inc. The use of this material is subject to the terms of a license agreement. You will be held liable for any unauthorized copying or disclosure of this material.



Appendix B: User Questionnaire(s)

PHASE I ENVIRONMENTAL SITE ASSESSMENT USER QUESTIONNAIRE

Pursuant to the American Society for Testing and Materials E 1527-13 Standard Practice for Environmental Site Assessments: Phase I Environmental Site Assessment Process (ASTM E 1527-13), in order to qualify for one of the Landowner Liability Protections (LLPs) offered by the Small Business Liability Relief and Brownfields Revitalization Act of 2001 (the "Brownfields Amendments"), the User must conduct the following inquiries required by 40 CFR 312.25, 312.28, 312.29, 312.30, and 312.31. These inquiries must also be conducted by EPA Brownfield Assessment and Characterization grantees. The User should provide the following information to the environmental professional. Failure to conduct these inquiries could result in a determination that "all appropriate inquiries" is not complete.

The "User" is defined in the ASTM E 1527-13 standard as the party seeking to use Practice E 1527 to complete an environmental site assessment of the Site. A User may include, without limitation, a potential purchaser of property, a potential tenant of property, an owner of property, a lender, or a property manager.

Thank you for taking the time to complete this questionnaire. If you have any questions, please call Glenn Young at 510.500.5574 or gyoung@trccompanies.com

	Date:	Dec 18,	2019
User N	ame:Tom Ryan		
Compa	Cypress Acquisitions, LLC		
Addres	ss:8144 Walnut Hill Lane, suite 1200		
12	Dallas, Texas 75231		
Teleph	one No.: 214.561.6007		
	Address: tom.ryan@cypressequities.com		
Signatu	Site Name & Address: Southwest Corner of Stevens		
	Creek Parkway and Saratoga Avenue, San Jose		
	California		
	e of ASTM Phase I (potential purchase, potential sale, re-finance, update the environmental ease termination or initiation, etc.)	condition	of the
(1.)	Environmental cleanup liens that are filed or recorded against the Site (40 CFR 312.25) Did a search of recorded land title records (or judicial records where appropriate, see Note 1 below) identify any environmental liens filed or recorded against the Site under federal, tribal, state or local law?	Yes	No No
	NOTE 1 — In certain jurisdictions, federal, tribal, state, or local statutes, or regulations specify that environmental liens and AULs be filed in judicial records rather than in land title records. In such cases judicial records must be searched for environmental liens and AULs.		تحر

	filed or recorded against the Site (40 CFR 312.26(a)(1)(v) and (vi)) Did a search of recorded land title records (or judicial records where appropriate, see Note 1 above) identify any AULs, such as engineering controls, land use restrictions or institutional controls that are in place at the Site and/or have been filed or recorded against the Site under federal, tribal, state or local law?	Yes	No.
(3.)	Specialized knowledge or experience of the person seeking to qualify for the Landowner Liability Protection (LLP) (40 CFR 312.28) Do you have any specialized knowledge or experience related to the property or nearby properties? For example, are you involved in the same line of business as the current or former occupants of the property or an adjoining property so that you would have specialized knowledge of the chemicals and processes used by this type of business?	Yes	No No
(4.)	Relationship of the purchase price to the fair market value of the Site property (40 CFR 312.29) Does the purchase price being paid for the Site property reasonably reflect the fair market value of the property? If you conclude that there is a difference, have you considered whether the lower purchase price is because contamination is known or believed to be present at the property?	Yes	No 🗀
(5.)	Commonly known or reasonably ascertainable information regarding the Site property (40 CFR 312.30) Are you aware of commonly known or reasonably ascertainable information about the Site that would help the environmental professional to identify conditions indicative of releases or threatened releases? For example, (a.) Can you provide any information regarding the past uses of the Site? (b.) Can you provide any information regarding specific chemicals that are present or once were present at the Site? (c.) Can you provide any information regarding spills or other chemical releases that have occurred at the Site? (d.) Can you provide any information regarding any environmental cleanups that have occurred at the Site?	Yes	No.

(6.)	The degree of obviousness of the presence or likely presence of contamination at the S and the ability to detect the contamination by appropriate investigation (40 CFR 312 Based on your knowledge and experience related to the Site are there any obvious indicator that point to the presence or likely presence of releases at the Site?	Yes Yes	No
(7.)	Proceedings Involving the Site Are you aware of: (1) any pending, threatened, or past litigation relevant to hazardous substances or petroleum products in, on, or from the Site; (2) any pending, threatened, or paradministrative proceedings relevant to hazardous substances or petroleum products in, on of from the Site; and (3) any notices from any governmental entity regarding any possible violation of environmental laws or possible liability relating to hazardous substances or petroleum products at the Site?		No Ä
(8.)	Questions Regarding Helpful Documents Are you aware of the presence of any of the documents listed below and, if so, whether cop	oies	
	can and will be provided to TRC within reasonable time and cost constraints?	Yes	No
	- Environment site assessment reports		
	Environment compliance audit reports		P
	 Environmental permits (e.g., solid waste disposal permits; hazardous waste disposal permits; wastewater permits; National Pollutant Discharge Elimination System [NPDE permits; or underground injection permits) 	es]	×
	- Registrations for underground and aboveground storage tanks		\boxtimes
	Registrations for underground injection systems		×
	- Material Safety Data Sheets (MSDSs)		
	- Community Right-To-Know plan(s)		X
	 Safety plans; preparedness and prevention plans; spill prevention, countermeasure, and control plans; etc., 		×
	- Reports regarding hydrogeologic conditions at the Site and surrounding area		\square
	Notices or other correspondence from any government agency regarding current or previous violations of environmental laws with respect to the Site or relating to environmental liens encumbering the Site property		×
	- Hazardous waste generator notices or reports		X
	- Geotechnical studies	Ø	
	Risk assessments		abla
	Recorded AULs.		X



Appendix C:Historical Research Documentation

Garden City Project

Stevens Creek Boulevard San Jose, CA 95117

Inquiry Number: 5909614.11

December 18, 2019

The EDR Aerial Photo Decade Package



EDR Aerial Photo Decade Package

12/18/19

Site Name: Client Name:

Garden City Project TRC

Stevens Creek Boulevard 505 Sansome Street Suite 1600 San Jose, CA 95117 San Francisco, CA 94111

EDR Inquiry # 5909614.11 Contact: Glenn Young



Environmental Data Resources, Inc. (EDR) Aerial Photo Decade Package is a screening tool designed to assist environmental professionals in evaluating potential liability on a target property resulting from past activities. EDR's professional researchers provide digitally reproduced historical aerial photographs, and when available, provide one photo per decade.

Search Results:

<u>Year</u>	<u>Scale</u>	<u>Details</u>	Source
2016	1"=500'	Flight Year: 2016	USDA/NAIP
2012	1"=500'	Flight Year: 2012	USDA/NAIP
2009	1"=500'	Flight Year: 2009	USDA/NAIP
2006	1"=500'	Flight Year: 2006	USDA/NAIP
1998	1"=500'	Flight Date: September 06, 1998	USDA
1993	1"=500'	Acquisition Date: June 14, 1993	USGS/DOQQ
1982	1"=500'	Flight Date: July 05, 1982	USDA
1974	1"=500'	Flight Date: July 12, 1974	USGS
1968	1"=500'	Flight Date: June 14, 1968	USGS
1963	1"=500'	Flight Date: June 23, 1963	EDR Proprietary Aerial Viewpoint
1956	1"=500'	Flight Date: June 09, 1956	USDA
1950	1"=500'	Flight Date: April 01, 1950	USDA
1948	1"=500'	Flight Date: September 26, 1948	USDA
1939	1"=500'	Flight Date: July 31, 1939	USDA

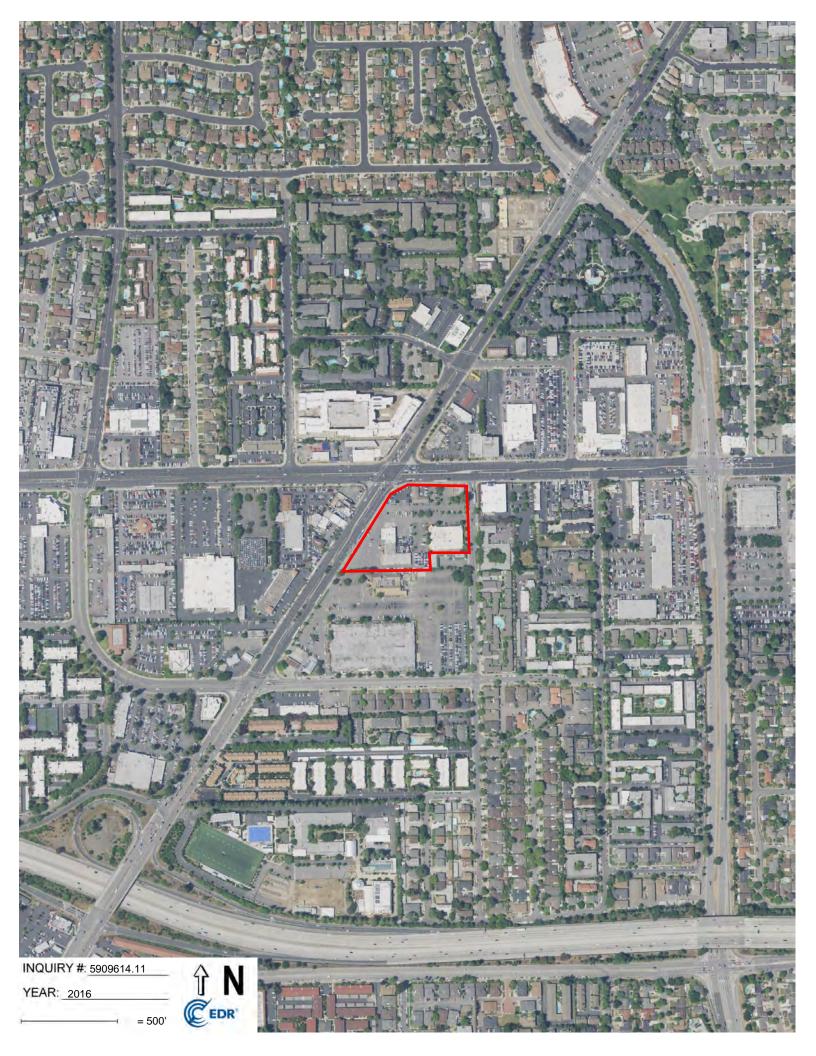
When delivered electronically by EDR, the aerial photo images included with this report are for ONE TIME USE ONLY. Further reproduction of these aerial photo images is prohibited without permission from EDR. For more information contact your EDR Account Executive.

Disclaimer - Copyright and Trademark Notice

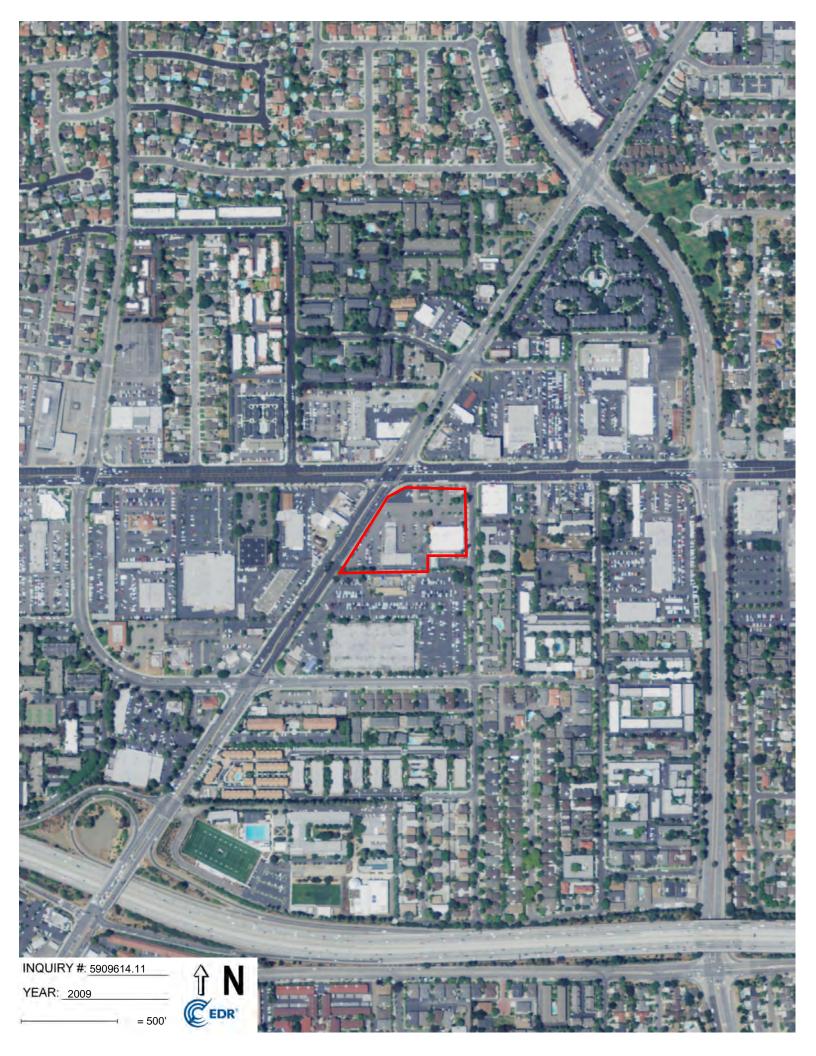
This Report contains certain information obtained from a variety of public and other sources reasonably available to Environmental Data Resources, Inc. It cannot be concluded from this Report that coverage information for the target and surrounding properties does not exist from other sources. NO WARRANTY EXPRESSED OR IMPLIED, IS MADE WHATSOEVER IN CONNECTION WITH THIS REPORT. ENVIRONMENTAL DATA RESOURCES, INC. SPECIFICALLY DISCLAIMS THE MAKING OF ANY SUCH WARRANTIES, INCLUDING WITHOUT LIMITATION, MERCHANTABILITY OR FITNESS FOR A PARTICULAR USE OR PURPOSE. ALL RISK IS ASSUMED BY THE USER. IN NO EVENT SHALL ENVIRONMENTAL DATA RESOURCES, INC. BE LIABLE TO ANYONE, WHETHER ARISING OUT OF ERRORS OR OMISSIONS, NEGLIGENCE, ACCIDENT OR ANY OTHER CAUSE, FOR ANY LOSS OF DAMAGE, INCLUDING, WITHOUT LIMITATION, SPECIAL, INCIDENTAL, CONSEQUENTIAL, OR EXEMPLARY DAMAGES. ANY LIABILITY ON THE PART OF ENVIRONMENTAL DATA RESOURCES, INC. IS STRICTLY LIMITED TO A REFUND OF THE AMOUNT PAID FOR THIS REPORT. Purchaser accepts this Report "AS IS". Any analyses, estimates, ratings, environmental risk levels or risk codes provided in this Report are provided for illustrative purposes only, and are not intended to provide, nor should they be interpreted as providing any facts regarding, or prediction or forecast of, any environmental risk for any property. Only a Phase I Environmental Site Assessment performed by an environmental professional can provide information regarding the environmental risk for any property. Additionally, the information provided in this Report is not to be construed as legal advice.

Copyright 2019 by Environmental Data Resources, Inc. All rights reserved. Reproduction in any media or format, in whole or in part, of any report or map of Environmental Data Resources, Inc., or its affiliates, is prohibited without prior written permission.

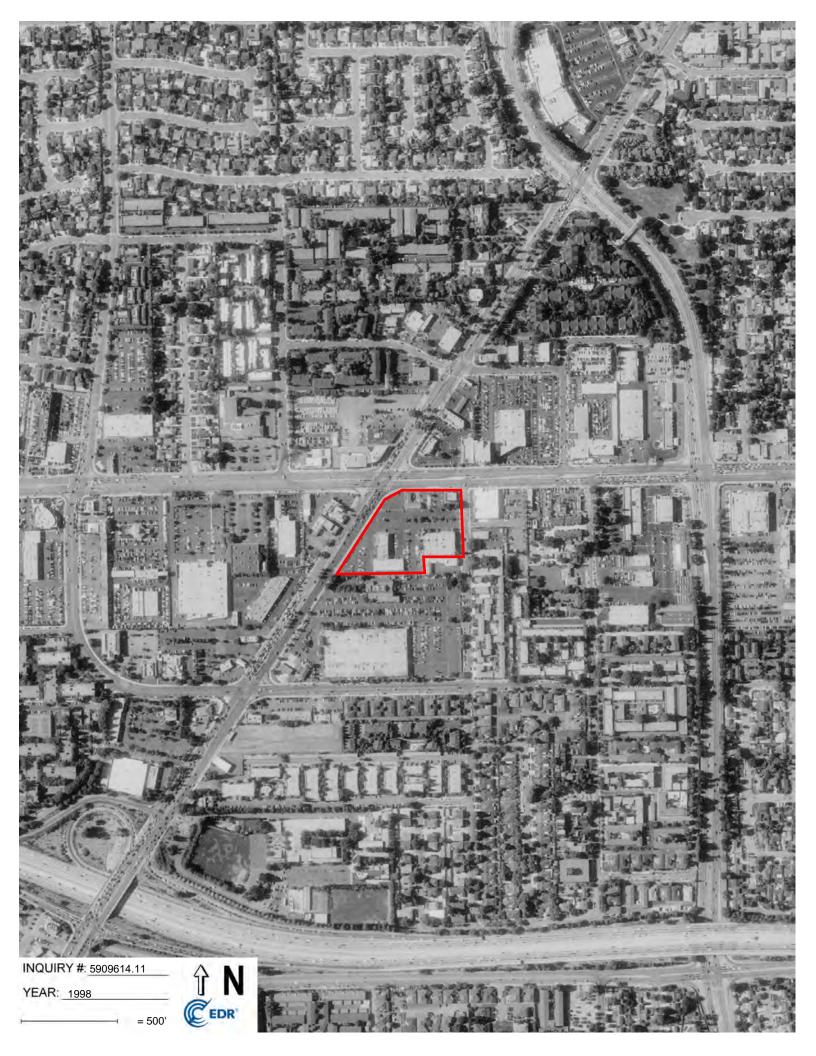
EDR and its logos (including Sanborn and Sanborn Map) are trademarks of Environmental Data Resources, Inc. or its affiliates. All other trademarks used herein are the property of their respective owners.

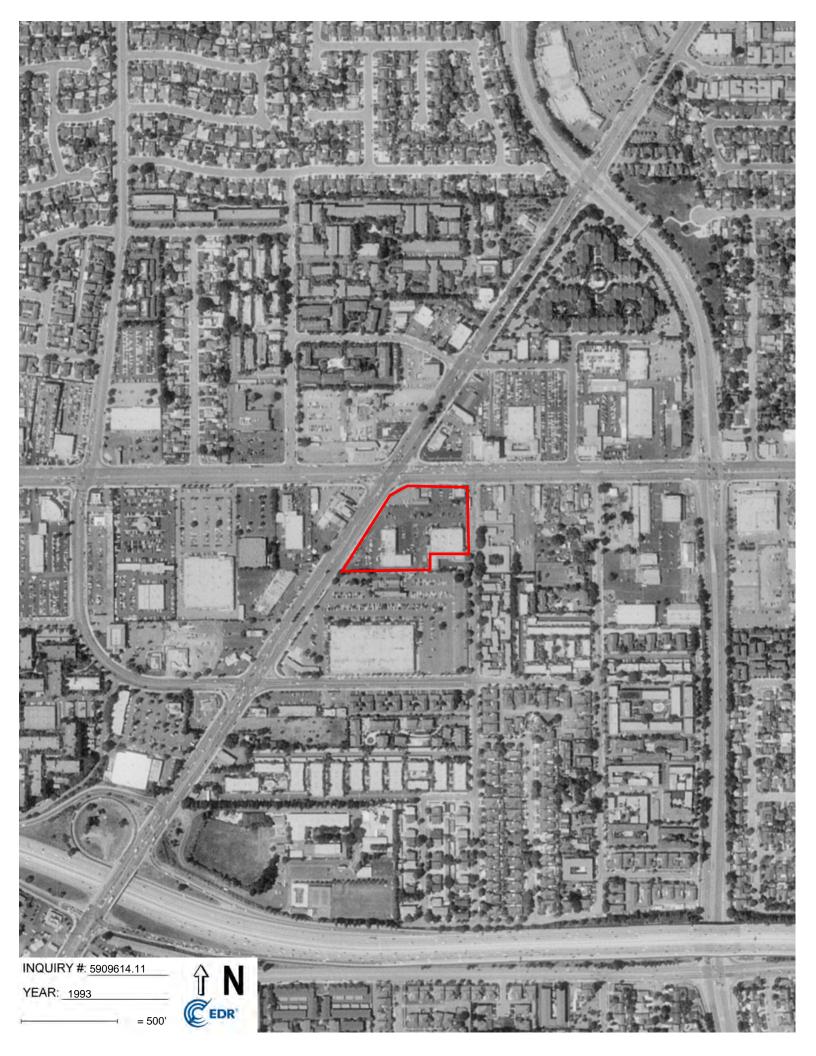










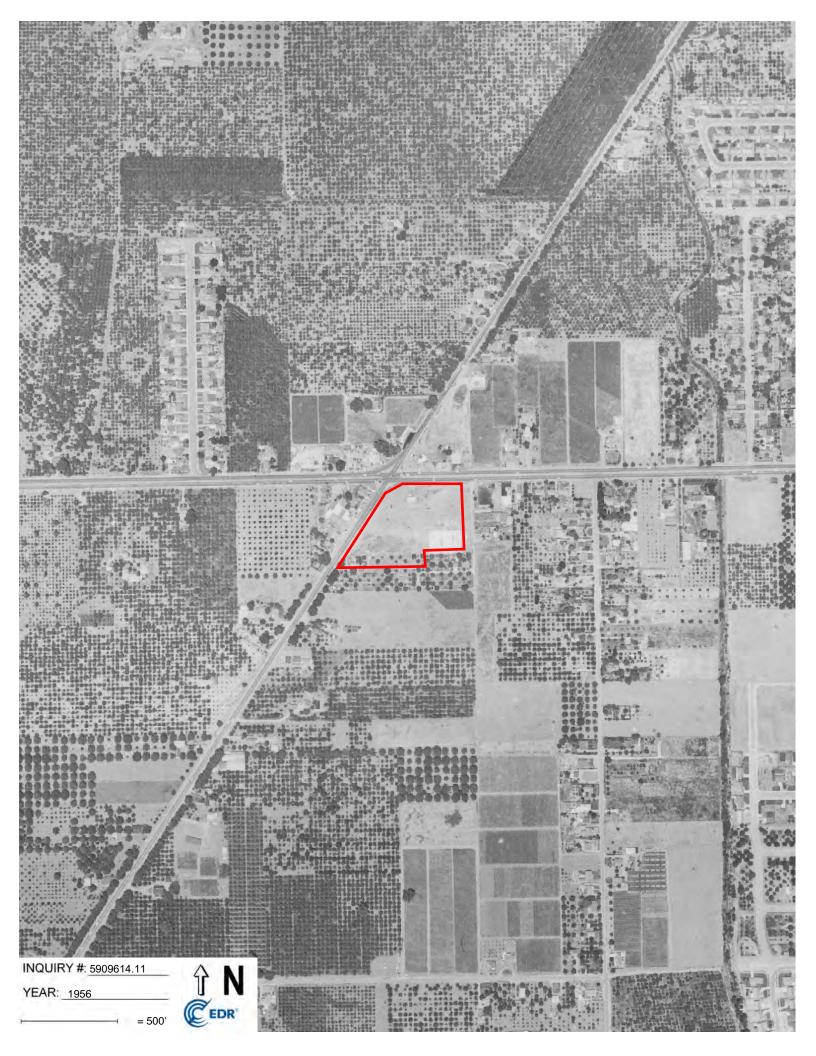



















Garden City Project Stevens Creek Boulevard San Jose, CA 95117

Inquiry Number: 5909614.4

December 18, 2019

EDR Historical Topo Map Report

with QuadMatch™



EDR Historical Topo Map Report

12/18/19

Site Name: Client Name:

Garden City Project TRC

Stevens Creek Boulevard 505 Sansome Street Suite 1600 San Jose, CA 95117 San Francisco, CA 94111

EDR Inquiry # 5909614.4 Contact: Glenn Young



EDR Topographic Map Library has been searched by EDR and maps covering the target property location as provided by TRC were identified for the years listed below. EDR's Historical Topo Map Report is designed to assist professionals in evaluating potential liability on a target property resulting from past activities. EDRs Historical Topo Map Report includes a search of a collection of public and private color historical topographic maps, dating back to the late 1800s.

Search Results:		Coordinates:	
P.O.#	321751	Latitude:	37.322364 37° 19' 21" North
Project:	Garden City Project	Longitude:	-121.969376 -121° 58' 10" West
-	• •	UTM Zone:	Zone 10 North
		UTM X Meters:	591313.61
		UTM Y Meters:	4131132.19
		Elevation:	135.65' above sea level

Maps Provided:

2012 1889 1980 1973 1968 1961 1953 1899

Disclaimer - Copyright and Trademark Notice

This Report contains certain information obtained from a variety of public and other sources reasonably available to Environmental Data Resources, Inc. It cannot be concluded from this Report that coverage information for the target and surrounding properties does not exist from other sources. NO WARRANTY EXPRESSED OR IMPLIED, IS MADE WHATSOEVER IN CONNECTION WITH THIS REPORT. ENVIRONMENTAL DATA RESOURCES, INC. SPECIFICALLY DISCLAIMS THE MAKING OF ANY SUCH WARRANTIES, INCLUDING WITHOUT LIMITATION, MERCHANTABILITY OR FITNESS FOR A PARTICULAR USE OR PURPOSE. ALL RISK IS ASSUMED BY THE USER. IN NO EVENT SHALL ENVIRONMENTAL DATA RESOURCES, INC. BE LIABLE TO ANYONE, WHETHER ARISING OUT OF ERRORS OR OMISSIONS, NEGLIGENCE, ACCIDENT OR ANY OTHER CAUSE, FOR ANY LOSS OF DAMAGE, INCLUDING, WITHOUT LIMITATION, SPECIAL, INCIDENTAL, CONSEQUENTIAL, OR EXEMPLARY DAMAGES. ANY LIABILITY ON THE PART OF ENVIRONMENTAL DATA RESOURCES, INC. IS STRICTLY LIMITED TO A REFUND OF THE AMOUNT PAID FOR THIS REPORT. Purchaser accepts this Report "AS IS". Any analyses, estimates, ratings, environmental risk levels or risk codes provided in this Report are provided for illustrative purposes only, and are not intended to provide, nor should they be interpreted as providing any facts regarding, or prediction or forecast of, any environmental risk for any property. Only a Phase I Environmental Site Assessment performed by an environmental professional can provide information regarding the environmental risk for any property. Additionally, the information provided in this Report is not to be construed as legal advice.

Copyright 2019 by Environmental Data Resources, Inc. All rights reserved. Reproduction in any media or format, in whole or in part, of any report or map of Environmental Data Resources, Inc., or its affiliates, is prohibited without prior written permission.

EDR and its logos (including Sanborn and Sanborn Map) are trademarks of Environmental Data Resources, Inc. or its affiliates. All other trademarks used herein are the property of their respective owners.

Topo Sheet Key

This EDR Topo Map Report is based upon the following USGS topographic map sheets.

2012 Source Sheets



San Jose West 2012 7.5-minute, 24000

1980 Source Sheets



San Jose West 1980 7.5-minute, 24000 Aerial Photo Revised 1979

1973 Source Sheets



San Jose West 1973 7.5-minute, 24000 Aerial Photo Revised 1973

1968 Source Sheets



San Jose West 1968 7.5-minute, 24000 Aerial Photo Revised 1968

Topo Sheet Key

This EDR Topo Map Report is based upon the following USGS topographic map sheets.

1961 Source Sheets



San Jose West 1961 7.5-minute, 24000 Aerial Photo Revised 1960

1953 Source Sheets



San Jose West 1953 7.5-minute, 24000 Aerial Photo Revised 1948

1899 Source Sheets



San Jose 1899 15-minute, 62500

1897 Source Sheets




San Jose 1897 15-minute, 62500

Topo Sheet Key

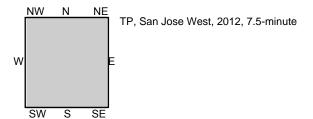
This EDR Topo Map Report is based upon the following USGS topographic map sheets.

1889 Source Sheets



San Jose 1889 15-minute, 62500

This report includes information from the following map sheet(s).



SITE NAME: Garden City Project

0.5

ADDRESS: Stevens Creek Boulevard San Jose, CA 95117

CLIENT: TRC

0.25

0 Miles



1.5

1

NW TP, San Jose West, 1980, 7.5-minute W SW S

This report includes information from the

following map sheet(s).

SITE NAME: Garden City Project ADDRESS:

0.5

Stevens Creek Boulevard San Jose, CA 95117

TRC CLIENT:

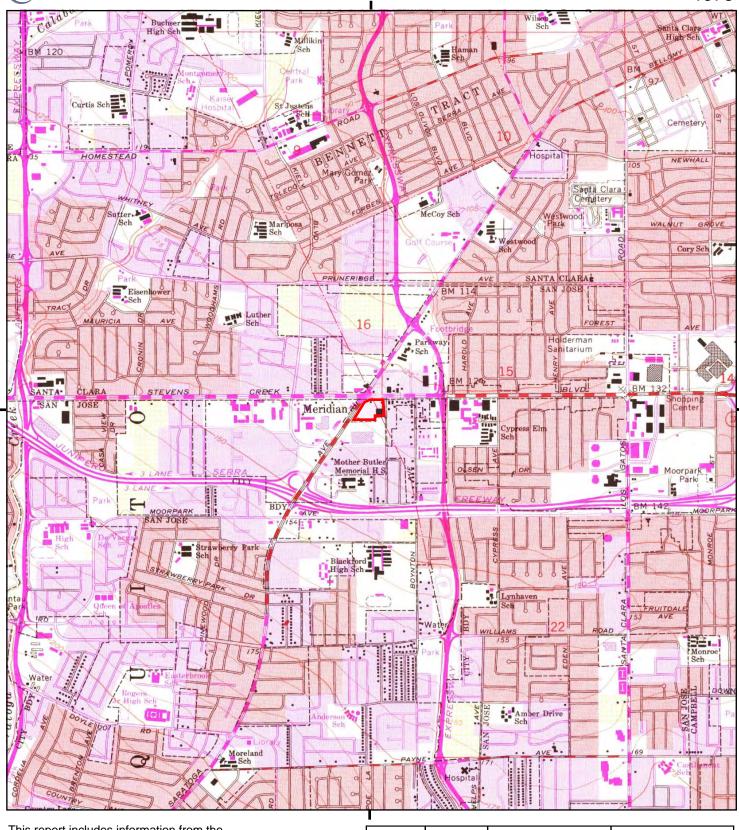
0.25

0 Miles

1.5

page 7

1



This report includes information from the following map sheet(s).

SW

S

SE

NW N NE TP, San Jose West, 1973, 7.5-minute

SITE NAME: Garden City Project

0.5

ADDRESS: Stevens Creek Boulevard

San Jose, CA 95117

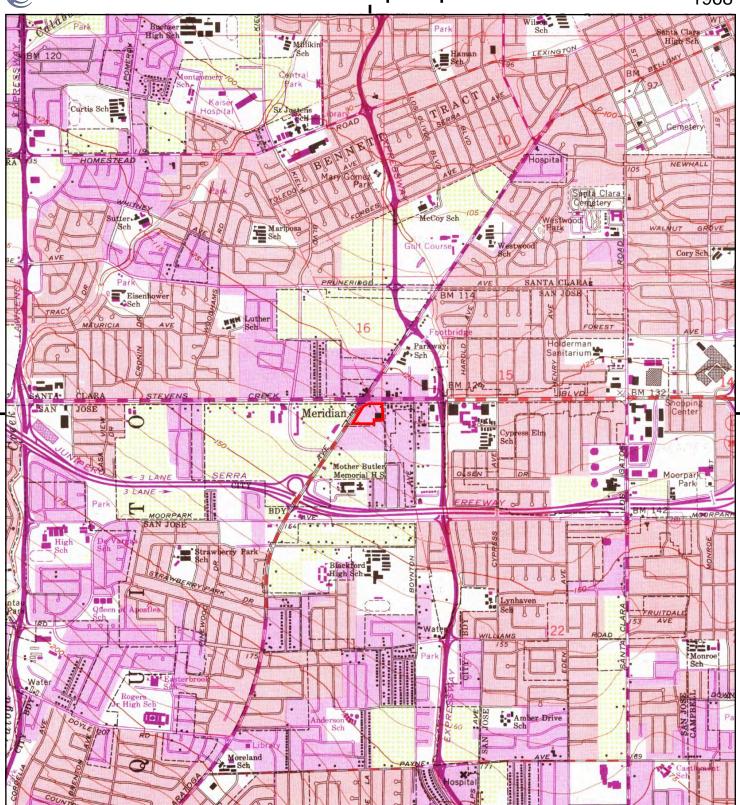
CLIENT: TRC

0.25

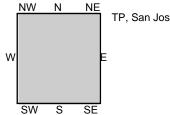
0 Miles

1

1.5



This report includes information from the following map sheet(s).



TP, San Jose West, 1968, 7.5-minute

SITE NAME: Garden City Project
ADDRESS: Stevens Creek Boulevard

0.5

San Jose, CA 95117

CLIENT: TRC

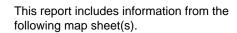
0.25

0 Miles



1


1.5



SW

S

SE



Moreland Sch

0 Miles 0.25 0.5 1 1.5

SITE NAME: Garden City Project
ADDRESS: Stevens Creek Boulevard

San Jose, CA 95117

CLIENT: TRC



TRC

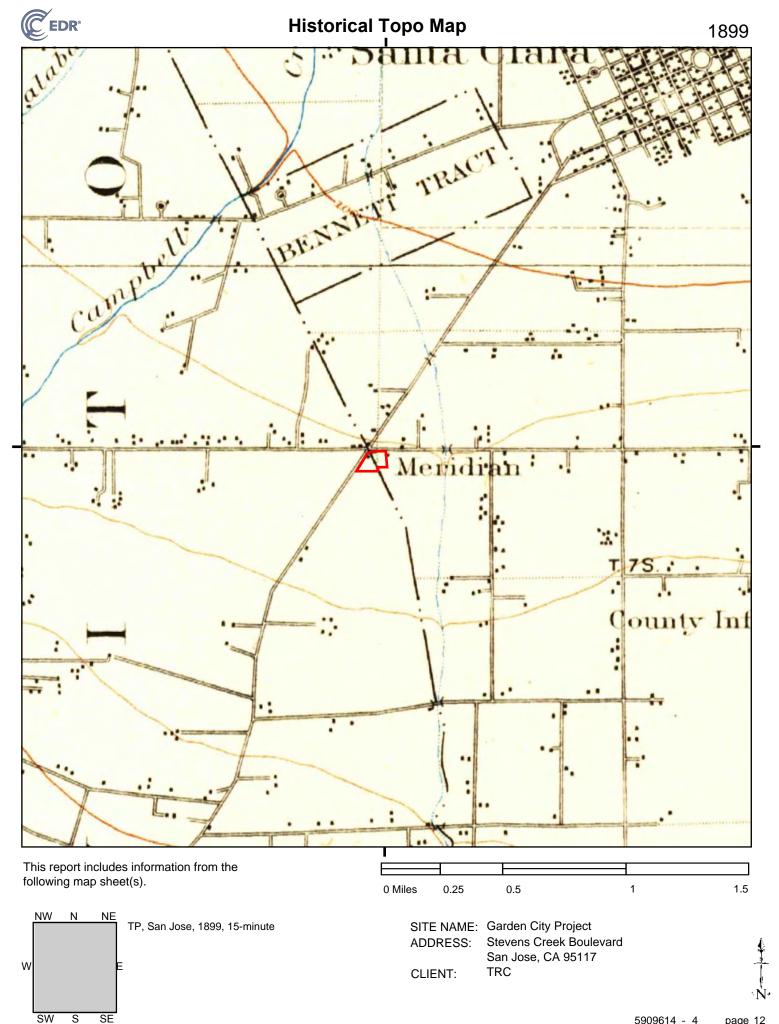
CLIENT:

W

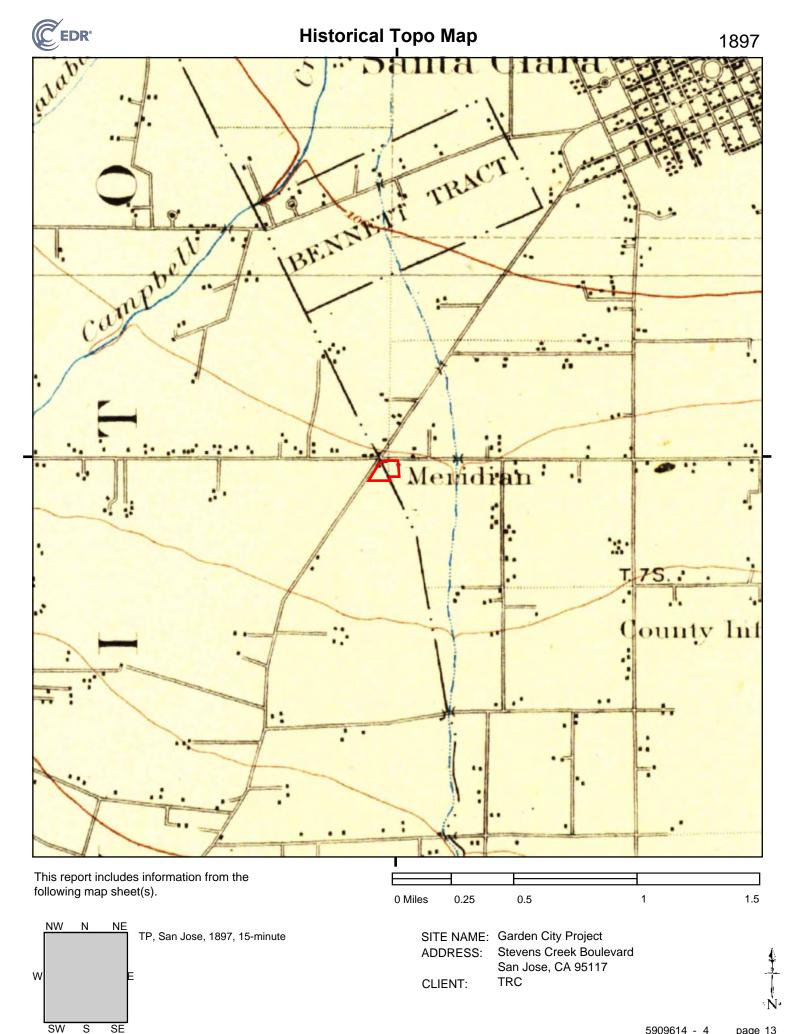
SW

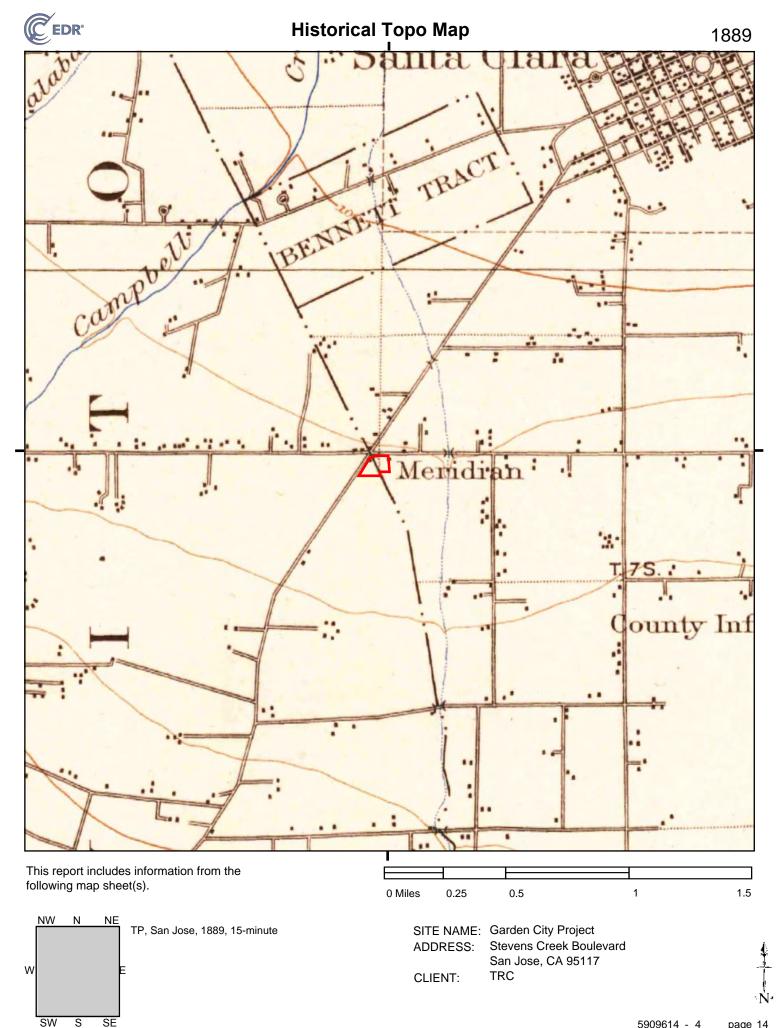
S

SE



S





Garden City Project Stevens Creek Boulevard San Jose, CA 95117

Inquiry Number: 5909614.3

December 18, 2019

Certified Sanborn® Map Report



6 Armstrong Road, 4th floor Shelton, CT 06484 Toll Free: 800.352.0050 www.edrnet.com

Certified Sanborn® Map Report

12/18/19

Site Name: Client Name:

Garden City Project TRC

Stevens Creek Boulevard 505 Sansome Street Suite 1600 San Jose. CA 95117 San Francisco. CA 94111

San Jose, CA 95117 San Francisco, CA 941 EDR Inquiry # 5909614.3 Contact: Glenn Young

EDR

The Sanborn Library has been searched by EDR and maps covering the target property location as provided by TRC were identified for the years listed below. The Sanborn Library is the largest, most complete collection of fire insurance maps. The collection includes maps from Sanborn, Bromley, Perris & Browne, Hopkins, Barlow, and others. Only Environmental Data Resources Inc. (EDR) is authorized to grant rights for commercial reproduction of maps by the Sanborn Library LLC, the copyright holder for the collection. Results can be authenticated by visiting www.edrnet.com/sanborn.

The Sanborn Library is continually enhanced with newly identified map archives. This report accesses all maps in the collection as of the day this report was generated.

Certified Sanborn Results:

Certification # 047D-472F-A4B9

PO# 321751

Project Garden City Project

Maps Provided:

1966

1961



Sanborn® Library search results

Certification #: 047D-472F-A4B9

The Sanborn Library includes more than 1.2 million fire insurance maps from Sanborn, Bromley, Perris & Browne, Hopkins, Barlow and others which track historical property usage in approximately 12,000 American cities and towns. Collections searched:

✓ Library of Congress

University Publications of America

EDR Private Collection

The Sanborn Library LLC Since 1866™

Limited Permission To Make Copies

TRC (the client) is permitted to make up to FIVE photocopies of this Sanborn Map transmittal and each fire insurance map accompanying this report solely for the limited use of its customer. No one other than the client is authorized to make copies. Upon request made directly to an EDR Account Executive, the client may be permitted to make a limited number of additional photocopies. This permission is conditioned upon compliance by the client, its customer and their agents with EDR's copyright policy; a copy of which is available upon request.

Disclaimer - Copyright and Trademark Notice

This Report contains certain information obtained from a variety of public and other sources reasonably available to Environmental Data Resources, Inc. It cannot be concluded from this Report that coverage information for the target and surrounding properties does not exist from other sources. NO WARRANTY EXPRESSED OR IMPLIED, IS MADE WHATSOEVER IN CONNECTION WITH THIS REPORT. ENVIRONMENTAL DATA RESOURCES, INC. SPECIFICALLY DISCLAIMS THE MAKING OF ANY SUCH WARRANTIES, INCLUDING WITHOUT LIMITATION, MERCHANTABILITY OR FITNESS FOR A PARTICULAR USE OR PURPOSE. ALL RISK IS ASSUMED BY THE USER. IN NO EVENT SHALL ENVIRONMENTAL DATA RESOURCES, INC. BE LIABLE TO ANYONE, WHETHER ARISING OUT OF ERRORS OR OMISSIONS, NEGLIGENCE, ACCIDENT OR ANY OTHER CAUSE, FOR ANY LOSS OF DAMAGE, INCLUDING, WITHOUT LIMITATION, SPECIAL, INCIDENTAL, CONSEQUENTIAL, OR EXEMPLARY DAMAGES. ANY LIABILITY ON THE PART OF ENVIRONMENTAL DATA RESOURCES, INC. IS STRICTLY LIMITED TO A REFUND OF THE AMOUNT PAID FOR THIS REPORT. Purchaser accepts this Report "AS IS". Any analyses, estimates, ratings, environmental risk levels or risk codes provided in this Report are provided for illustrative purposes only, and are not intended to provide, nor should they be interpreted as providing any facts regarding, or prediction or forecast of, any environmental risk for any property. Only a Phase I Environmental Site Assessment performed by an environmental professional can provide information regarding the environmental risk for any property. Additionally, the information provided in this Report is not to be construed as legal advice.

Copyright 2019 by Environmental Data Resources, Inc. All rights reserved. Reproduction in any media or format, in whole or in part, of any report or map of Environmental Data Resources, Inc., or its affiliates, is prohibited without prior written permission.

EDR and its logos (including Sanborn and Sanborn Map) are trademarks of Environmental Data Resources, Inc. or its affiliates. All other trademarks used herein are the property of their respective owners.

page 2

Sanborn Sheet Key

This Certified Sanborn Map Report is based upon the following Sanborn Fire Insurance map sheets.



1966 Source Sheets



Volume 3, Sheet 250 1966

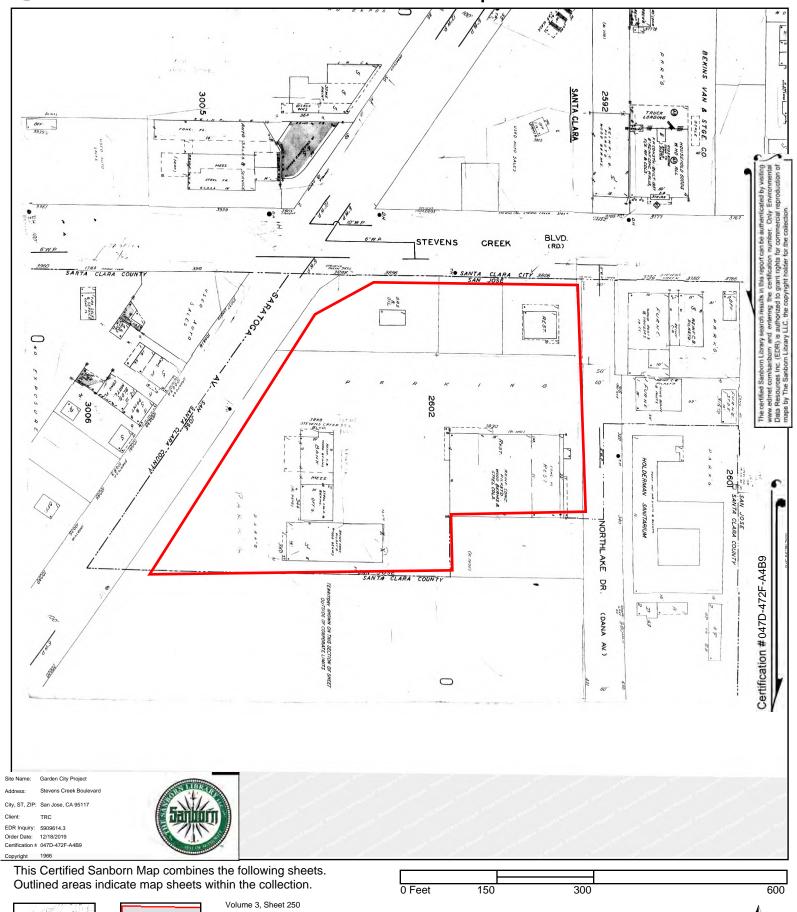
1961 Source Sheets



Volume 3, Sheet 250 1961









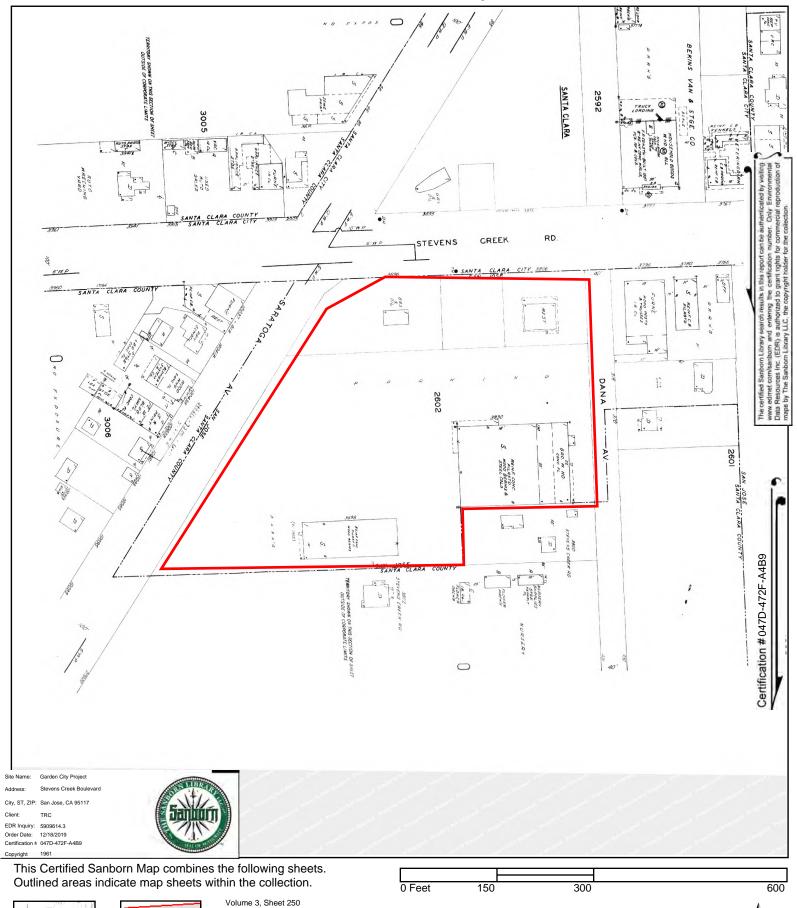
250







250



5909614 - 3

page 5

Garden City Project

Stevens Creek Boulevard San Jose, CA 95117

Inquiry Number: 5909614.6

December 18, 2019

The EDR Property Tax Map Report



EDR Property Tax Map Report

Environmental Data Resources, Inc.'s EDR Property Tax Map Report is designed to assist environmental professionals in evaluating potential environmental conditions on a target property by understanding property boundaries and other characteristics. The report includes a search of available property tax maps, which include information on boundaries for the target property and neighboring properties, addresses, parcel identification numbers, as well as other data typically used in property location and identification.

NO COVERAGE

Thank you for your business.

Please contact EDR at 1-800-352-0050 with any questions or comments.

Disclaimer - Copyright and Trademark Notice

This Report contains certain information obtained from a variety of public and other sources reasonably available to Environmental Data Resources, Inc. It cannot be concluded from this Report that coverage information for the target and surrounding properties does not exist from other sources. NO WARRANTY EXPRESSED OR IMPLIED, IS MADE WHATSOEVER IN CONNECTION WITH THIS REPORT. ENVIRONMENTAL DATA RESOURCES, INC. SPECIFICALLY DISCLAIMS THE MAKING OF ANY SUCH WARRANTIES, INCLUDING WITHOUT LIMITATION, MERCHANTABILITY OR FITNESS FOR A PARTICULAR USE OR PURPOSE. ALL RISK IS ASSUMED BY THE USER. IN NO EVENT SHALL ENVIRONMENTAL DATA RESOURCES, INC. BE LIABLE TO ANYONE, WHETHER ARISING OUT OF ERRORS OR OMISSIONS, NEGLIGENCE, ACCIDENT OR ANY OTHER CAUSE, FOR ANY LOSS OR DAMAGE, INCLUDING, WITHOUT LIMITATION, SPECIAL, INCIDENTAL, CONSEQUENTIAL, OR EXEMPLARY DAMAGES. ANY LIABILITY ON THE PART OF ENVIRONMENTAL DATA RESOURCES, INC. IS STRICTLY LIMITED TO A REFUND OF THE AMOUNT PAID FOR THIS REPORT. Purchaser accepts this Report "AS IS". Any analyses, estimates, ratings, environmental risk levels or risk codes provided in this Report are provided for illustrative purposes only, and are not intended to provide, nor should they be interpreted as providing any facts regarding, or prediction orforecast of, any environmental risk for any property. Only a Phase I Environmental Site Assessment performed by an environmental professional can provide information regarding the environmental risk for any property. Additionally, the information provided in this Report is not to be construed as legal advice.

Copyright 2017 by Environmental Data Resources, Inc. All rights reserved. Reproduction in any media or format, in whole or in part, of any report or map of Environmental Data Resources, Inc. or its affiliates is prohibited without prior written permission.

EDR and its logos (including Sanborn and Sanborn Map) are trademarks of Environmental Data Resources, Inc. or its affiliates. All other trademarks used herein are the property of their respective owners.

Garden City Project

Stevens Creek Boulevard San Jose, CA 95117

Inquiry Number: 5909614.5

December 18, 2019

The EDR-City Directory Abstract



TABLE OF CONTENTS

SECTION

Executive Summary

Findings

City Directory Images

Thank you for your business.Please contact EDR at 1-800-352-0050 with any questions or comments.

Disclaimer - Copyright and Trademark Notice

This Report contains certain information obtained from a variety of public and other sources reasonably available to Environmental Data Resources, Inc. It cannot be concluded from this Report that coverage information for the target and surrounding properties does not exist from other sources. NO WARRANTY EXPRESSED OR IMPLIED, IS MADE WHATSOEVER IN CONNECTION WITH THIS REPORT. ENVIRONMENTAL DATA RESOURCES, INC. SPECIFICALLY DISCLAIMS THE MAKING OF ANY SUCH WARRANTIES, INCLUDING WITHOUT LIMITATION, MERCHANTABILITY OR FITNESS FOR A PARTICULAR USE OR PURPOSE. ALL RISK IS ASSUMED BY THE USER. IN NO EVENT SHALL ENVIRONMENTAL DATA RESOURCES, INC. BE LIABLE TO ANYONE, WHETHER ARISING OUT OF ERRORS OR OMISSIONS, NEGLIGENCE, ACCIDENT OR ANY OTHER CAUSE, FOR ANY LOSS OR DAMAGE, INCLUDING. WITHOUT LIMITATION, SPECIAL, INCIDENTAL, CONSEQUENTIAL, OR EXEMPLARY DAMAGES. ANY LIABILITY ON THE PART OF ENVIRONMENTAL DATA RESOURCES, INC. IS STRICTLY LIMITED TO A REFUND OF THE AMOUNT PAID FOR THIS REPORT. Purchaser accepts this Report "AS IS". Any analyses, estimates, ratings, environmental risk levels or risk codes provided in this Report are provided for illustrative purposes only, and are not intended to provide, nor should they be interpreted as providing any facts regarding, or prediction orforecast of, any environmental risk for any property. Only a Phase I Environmental Site Assessment performed by an environmental professional can provide information regarding the environmental risk for any property. Additionally, the information provided in this Report is not to be construed as legal advice.

Copyright 2017 by Environmental Data Resources, Inc. All rights reserved. Reproduction in any media or format, in whole or in part, of any report or map of Environmental Data Resources, Inc. or its affiliates is prohibited without prior written permission.

EDR and its logos (including Sanborn and Sanborn Map) are trademarks of Environmental Data Resources, Inc. or its affiliates. All other trademarks used herein are the property of their respective owners.

EXECUTIVE SUMMARY

DESCRIPTION

Environmental Data Resources, Inc.'s (EDR) City Directory Abstract is a screening tool designed to assist environmental professionals in evaluating potential liability on a target property resulting from past activities. EDR's City Directory Abstract includes a search and abstract of available city directory data. For each address, the directory lists the name of the corresponding occupant at five year intervals.

Business directories including city, cross reference and telephone directories were reviewed, if available, at approximately five year intervals for the years spanning 1922 through 2014. This report compiles information gathered in this review by geocoding the latitude and longitude of properties identified and gathering information about properties within 660 feet of the target property.

A summary of the information obtained is provided in the text of this report.

RECORD SOURCES

EDR's Digital Archive combines historical directory listings from sources such as Cole Information and Dun & Bradstreet. These standard sources of property information complement and enhance each other to provide a more comprehensive report.

EDR is licensed to reproduce certain City Directory works by the copyright holders of those works. The purchaser of this EDR City Directory Report may include it in report(s) delivered to a customer. Reproduction of City Directories without permission of the publisher or licensed vendor may be a violation of copyright.



RESEARCH SUMMARY

The following research sources were consulted in the preparation of this report. An "X" indicates where information was identified in the source and provided in this report.

<u>Year</u>	<u>Source</u>	<u>TP</u>	<u>Adjoining</u>	Text Abstract	Source Image
2014	EDR Digital Archive	-	Χ	X	-
2010	EDR Digital Archive	-	X	X	-
2006	Haines Company, Inc.	-	X	X	-
2001	Haines Company, Inc.	-	X	X	-
2000	Haines & Company	-	X	X	-
1996	Pacific Bell	-	X	X	-
1991	PACIFIC BELL WHITE PAGES	-	X	X	-
1986	Pacific Bell	-	X	X	-
1985	Pacific Bell	-	X	X	-
1982	Pacific Telephone	-	X	X	-
1980	Pacific Telephone	-	X	X	-
1978	R. L. Polk & Co.	-	X	X	-

EXECUTIVE SUMMARY

<u>Year</u>	Source	<u>TP</u>	<u>Adjoining</u>	Text Abstract	Source Image
1975	Pacific Telephone	-	X	X	-
1974	R. L. Polk Co.	-	X	X	-
1970	Pacific Telephone	-	X	Χ	-
	R. L. Polk & Co.	-	X	X	-
1968	R. L. Polk Co.	-	-	-	-
1966	R. L. Polk & Co.	-	X	X	-
1965	R. L. Polk Co.	-	-	-	-
1964	R. L. Polk Co.	-	-	-	-
1963	Pacific Telephone	-	X	X	-
1962	R. L. Polk & Co.	-	-	-	-
1960	R. L. Polk Co.	-	X	X	-
1957	Pacific Telephone	-	X	X	-
	R. L. Polk Co.	-	X	X	-
1955	R. L. Polk Co.	-	X	X	-
1950	R. L. Polk Co.	-	X	X	-
1946	R. L. Polk Co.	-	-	-	-
1945	R. L. Polk Co.	-	-	-	-
1942	R.L. Polk	-	-	-	-
1940	R. L. Polk Co.	-	-	-	-
1936	R. L. Polk Co.	-	-	-	-
1935	R. L. Polk Co.	-	-	-	-
1931	R. L. Polk Co.	-	-	-	-
1930	R. L. Polk Co. of California	-	-	-	-
1926	R. L. Polk Co.	-	-	-	-
1925	R. L. Polk Co.	-	-	-	-
1922	R. L. Polk Co.	-	-	-	-

TARGET PROPERTY INFORMATION

ADDRESS

Stevens Creek Boulevard San Jose, CA 95117

FINDINGS DETAIL

Target Property research detail.

ADJOINING PROPERTY DETAIL

The following Adjoining Property addresses were researched for this report. Detailed findings are provided for each address.

`Saratoga Av & Massol Los Gatos

16 `Saratoga Av & Massol Los Gatos

<u>Year</u> <u>Uses</u> <u>Source</u>

1991 Chevron Stations PACIFIC BELL WHITE PAGES

N SARATOGA AVE

36 N SARATOGA AVE

<u>Year</u> <u>Uses</u> <u>Source</u>

1963 ALPINE GLASS CO Pacific Telephone

Hogue Emmitt Alpine Gls Co

Young Robt Dorn Alpine Gls Co

Pacific Telephone

Pacific Telephone

NORTHAKE DR

380 NORTHAKE DR

<u>Year</u> <u>Uses</u> <u>Source</u>

1980 Laws David Pacific Telephone

NORTHLAKE DR

300 NORTHLAKE DR

<u>Year</u> <u>Uses</u> <u>Source</u>

1991 LA BELLE LEON PACIFIC BELL WHITE PAGES
La Belle Leon PACIFIC BELL WHITE PAGES

1980 Telahun Fassil Pacific Telephone

320 NORTHLAKE DR

<u>Year</u> <u>Uses</u> <u>Source</u>

2000 NAKASHIMA S Haines & Company

Northlake Dr

340 Northlake Dr

<u>Year</u> <u>Uses</u> <u>Source</u>

2014 SSC SAN JOSE OPERATING CO LP EDR Digital Archive

<u>Year</u> <u>Uses</u> <u>Source</u>

2010 SSC SAN JOSE OPERATING CO LP EDR Digital Archive

NORTHLAKE DR

340 NORTHLAKE DR

<u>Year</u>	<u>Uses</u>	Source
2006	HABENICHTThomas	Haines Company, Inc.
	GRIMES Luis	Haines Company, Inc.
	CENTER	Haines Company, Inc.
	COURTYARD CARE	Haines Company, Inc.
	BJELETICH Angle	Haines Company, Inc.
2000	OAKLEY Marylan J i	Haines & Company
	COURTYARD CARE CENTER	Haines & Company
	ENGLAND Brunise i	Haines & Company
	HOMIS Doug A	Haines & Company
	LANDRY Judi	Haines & Company
1996	COURTYARD CARE CENTER	Pacific Bell
1991	Meadowbrool Neurologic Care Center	PACIFIC BELL WHITE PAGES
	MEADOR JIM & MARY	PACIFIC BELL WHITE PAGES
1985	NORTHLAKE CONVALESCENT HOSPITAL	Pacific Bell
	YOUMANS CONVALESCENT HOSPITALS INC	Pacific Bell
	LOS ALTO SANITARIUM	Pacific Bell
1975	Northlake Convalescent Hoep 296 546 C	Pacific Telephone
	NORTHLAKE CONVALESCENT HOSPITAL	Pacific Telephone
	CRACKNELL MARGARET	Pacific Telephone
1970	Northlake Convalescent	R. L. Polk & Co.
1966	HOLDERMAN SANITARIUM INC	R. L. Polk & Co.
1963	Abernathy Wm	Pacific Telephone
	Bowles Jessie	Pacific Telephone
	Holderman Sanitarium	Pacific Telephone
	Kantz Elizabeth Mrs	Pacific Telephone

Northlake Dr

345 Northlake Dr

<u>Year</u>	<u>Uses</u>	<u>Source</u>
2014	ISLAMIC COMMUNITY OF BAY AREA	EDR Digital Archive

<u>Year</u>	<u>Uses</u>	<u>Source</u>
-------------	-------------	---------------

2010 STRICTLY STYLES BY D MARA EDR Digital Archive

NORTHLAKE DR

345 NORTHLAKE DR

<u>Year</u>	<u>Uses</u>	<u>Source</u>
2006	CHONGSHEN	Haines Company, Inc.
2000	SCHIRO Robert	Haines & Company
1991	TBSProductions	PACIFIC BELL WHITE PAGES
	TBS PRODUCTIONS	PACIFIC BELL WHITE PAGES
1986	TBS Productions	Pacific Bell
1985	TBS PRODUCTIONS	Pacific Bell

347 NORTHLAKE DR

<u>Year</u>	<u>Uses</u>	<u>Source</u>
2000	AVON TRAINING CENTER	Haines & Company
1996	AVON TRAINING CENTER	Pacific Bell

349 NORTHLAKE DR

<u>Year</u>	<u>Uses</u>	<u>Source</u>
2000	UNITD PHONE LINES INC I	Haines & Company

351 NORTHLAKE DR

<u>Year</u>	<u>Uses</u>	Source
1991	Geary Thomas C & Associates	PACIFIC BELL WHITE PAGES
	GEARY THOMAS C & ASSOCIATES	PACIFIC BELL WHITE PAGES

357 NORTHLAKE DR

<u>Year</u>	<u>Uses</u>	<u>Source</u>
2006	STRICTLY STYLES	Haines Company, Inc.
	STYLES BY SHARON	Haines Company, Inc.
	DOUGLAS	Haines Company, Inc.
2000	LAJOIE BEAUTY SALON I	Haines & Company
1996	LA JOIE BEAUTY SALON	Pacific Bell

Northlake Dr

359 Northlake Dr

<u>Year</u>	<u>Uses</u>	<u>Source</u>
2010	DEVELOPMENTAL DISABILITES SERV	EDR Digital Archive

NORTHLAKE DR

359 NORTHLAKE DR

<u>Year</u>	<u>Uses</u>	<u>Source</u>
2006	DEVELOPMNTL	Haines Company, Inc.
	AREA VII DVLPMNTL	Haines Company, Inc.
	DSBLTS BRD	Haines Company, Inc.
	DSBLTS ARA BRD	Haines Company, Inc.
2000	DEVELOPMNTL DISABILITIES BRD	Haines & Company
	AREA 7 DEVLP DISABIUTIES BRD	Haines & Company
	CA ST DEVLP DISABILITES BOARD i	Haines & Company
1991	ROLLIS CHIROPRACTIC OFFICE	PACIFIC BELL WHITE PAGES
	ROLLIS CHARLES MDR DC	PACIFIC BELL WHITE PAGES
	Rollis Charles MDr DC	PACIFIC BELL WHITE PAGES
	ROLLIS CHIROPRACTIC OFFICE	PACIFIC BELL WHITE PAGES
1986	Roltis Charles DC	Pacific Bell
	Rollis Chartes M Dr DC	Pacific Bell
	Rollis Chiropractic Office	Pacific Bell
	Rollis Chiropractic Office	Pacific Bell

Northlake Dr

380 Northlake Dr

<u>Year</u>	<u>Uses</u>	<u>Source</u>
2014	MAX MASTER GENERAL TRADING LLC	EDR Digital Archive
	INTELLECTSOFT LLC	EDR Digital Archive
	KERBY CONSTRUCTIVE ENGRG LLC	EDR Digital Archive
	AL - AMIR GROUP LLC	EDR Digital Archive
	KK SALES	EDR Digital Archive
	ZEWOLDE YETBOREK	EDR Digital Archive
	NORTHLAKE AMBSSADOR APARTMENTS	EDR Digital Archive
2010	NORTHLAKE AMBSSADOR APARTMENTS	EDR Digital Archive
	SHAFAGHI ALI A	EDR Digital Archive
	ALL ABOUT TRAVEL SERVICE	EDR Digital Archive
	ZEWOLDE YETBOREK	EDR Digital Archive
	KK SALES	EDR Digital Archive
	GULF PEARL GLOBAL INC	EDR Digital Archive
	AMERICAN POWER GENERATION INC	EDR Digital Archive
	INTELLECTSOFT LLC	EDR Digital Archive

<u>Year</u> <u>Uses</u> <u>Source</u>

2010 MINORITY ADVOCACY EDR Digital Archive

NORTHLAKE DR

380 NORTHLAKE DR

<u>Year</u>	<u>Uses</u>	<u>Source</u>
2006	NORTHLAKE APTS	Haines Company, Inc.
	ABDEKLMALEK	Haines Company, Inc.
	Wasaa	Haines Company, Inc.
	ADABEBE Abraham	Haines Company, Inc.
	ALEMU Liku	Haines Company, Inc.
	ALLEN Donavan	Haines Company, Inc.
	ASFHAMesfun	Haines Company, Inc.
	BERHANE Yirgalem	Haines Company, Inc.
	BRADLEY Jennifer	Haines Company, Inc.
	DASTJERDI Hoj I	Haines Company, Inc.
	ELDIN Howard	Haines Company, Inc.
	ELDIN Howard	Haines Company, Inc.
	GHILEAsmerom	Haines Company, Inc.
	A GONZALES Martin	Haines Company, Inc.
	KUMARR	Haines Company, Inc.
	KUMART	Haines Company, Inc.
	LUEVANOS Rosa	Haines Company, Inc.
	MOHAMMED Zeyneya	Haines Company, Inc.
	NAKAGAWA Ryan T	Haines Company, Inc.
	NICULAE Mardan	Haines Company, Inc.
	NORTHLAKE	Haines Company, Inc.
	OGGI Anil	Haines Company, Inc.
	SEARS Teresa	Haines Company, Inc.
	SHAMOON Ramen N	Haines Company, Inc.
	SPIRIDON Constantlin	Haines Company, Inc.
	SWEDEN Nabil	Haines Company, Inc.
	TEKELEMARIAM	Haines Company, Inc.
	Elizabeth	Haines Company, Inc.
	TEKLE Elias	Haines Company, Inc.
	TEKLE 1 Irhas	Haines Company, Inc.
	TOON Terrence	Haines Company, Inc.
	TRANHai	Haines Company, Inc.
	VAi TH Joseph	Haines Company, Inc.

<u>Year</u>	<u>Uses</u>	<u>Source</u>
2006	WOSSENE	Haines Company, Inc.
	Alemtsehay	Haines Company, Inc.
2000	NORTHLAKE APTS	Haines & Company
	ABERA Hirut	Haines & Company
	ADEBEBE Abraham	Haines & Company
	ADEFRIS Tadesse	Haines & Company
	ALLABACH Larry P	Haines & Company
	BRADLEY Jennifer	Haines & Company
	DAMTE Daniel	Haines & Company
	DEANE Ron	Haines & Company
	EMBAIE Ezra	Haines & Company
	GIRMA Elias	Haines & Company
	KULAKOV M	Haines & Company
	KURA Ermyas	Haines & Company
	LEE Kwang H	Haines & Company
	MENGESHA Wondessen E	Haines & Company
	SARGIS Laura	Haines & Company
	STRELECKY Jos R Mrs	Haines & Company
	TEKLE Tirhas	Haines & Company
	TEMANU Solomon G	Haines & Company
	TOMAN Jennifer	Haines & Company
	TRAN Hal	Haines & Company
	VAITH Joseph	Haines & Company
1996	4 Napihaa Lester	Pacific Bell
	14 Towler Richard	Pacific Bell
	16 Kulakov M	Pacific Bell
	17 Chin Sky T	Pacific Bell
	18 Strelecky Jos R Mrs	Pacific Bell
	27 Tran Hai	Pacific Bell
	30 Abera Hirut	Pacific Bell
	35 Kassai Beruk	Pacific Bell
	39 Lee Kwang H	Pacific Bell
	40 Bradley Jennifer	Pacific Bell
	44 Thomas Mitsue	Pacific Bell
	49 Choe Kyong Hwan	Pacific Bell
	52 Tekle Tirhas	Pacific Bell
	54 Adefris Tadesse	Pacific Bell
	56 Vaith Joseph	Pacific Bell

<u>Year</u>	<u>Uses</u>	Source
1996	12 B Warren Christopher	Pacific Bell
	12 B Warren Christopher	Pacific Bell
1991	Belai A	PACIFIC BELL WHITE PAGES
	Cooper Nigel W	PACIFIC BELL WHITE PAGES
	Corcoran Evelyn	PACIFIC BELL WHITE PAGES
	Eshete Genet	PACIFIC BELL WHITE PAGES
	Ghile Mulugeta	PACIFIC BELL WHITE PAGES
	Harnlasiri Veeravoot	PACIFIC BELL WHITE PAGES
	Herring Costomio	PACIFIC BELL WHITE PAGES
	Hughes Lee	PACIFIC BELL WHITE PAGES
	Johnson Christine	PACIFIC BELL WHITE PAGES
	S Johnson Christine	PACIFIC BELL WHITE PAGES
	Kem Jeffrey J	PACIFIC BELL WHITE PAGES
	King Mary J	PACIFIC BELL WHITE PAGES
	Le Blanc Greg S	PACIFIC BELL WHITE PAGES
	Northlake Ambassador Apartments	PACIFIC BELL WHITE PAGES
	Paulson Brian	PACIFIC BELL WHITE PAGES
	Sr Mdhar Srhiivasan	PACIFIC BELL WHITE PAGES
	Teman Mitchell	PACIFIC BELL WHITE PAGES
	Thornton Kay	PACIFIC BELL WHITE PAGES
	Towlr Richard	PACIFIC BELL WHITE PAGES
	BELAI A	PACIFIC BELL WHITE PAGES
	COOPER NIGEL W	PACIFIC BELL WHITE PAGES
	CORCORAN EVELYN	PACIFIC BELL WHITE PAGES
	ESHETE GENET	PACIFIC BELL WHITE PAGES
	GHILE MULUGETA	PACIFIC BELL WHITE PAGES
	HARNLASIRI VEERAVOOT	PACIFIC BELL WHITE PAGES
	HERRING COSTOMIO	PACIFIC BELL WHITE PAGES
	HUGHES LEE	PACIFIC BELL WHITE PAGES
	JOHNSON CHRISTINE	PACIFIC BELL WHITE PAGES
	KEM JEFFREY J	PACIFIC BELL WHITE PAGES
	KING MARY J	PACIFIC BELL WHITE PAGES
	LE BLANC GREG S	PACIFIC BELL WHITE PAGES
	NORTHLAKE AMBASSADOR APARTMENTS	PACIFIC BELL WHITE PAGES
	PAULSON BRIAN	PACIFIC BELL WHITE PAGES
	SR MDHAR SRHIIVASAN	PACIFIC BELL WHITE PAGES
	TEMAN MITCHELL	PACIFIC BELL WHITE PAGES
	THORNTON KAY	PACIFIC BELL WHITE PAGES

<u>Year</u>	<u>Uses</u>	Source
1991	TOWLR RICHARD	PACIFIC BELL WHITE PAGES
1986	Alemayehu Tedla M	Pacific Bell
	Asti Gale J	Pacific Bell
	Bednarcyk W J	Pacific Bell
	Boyd Louise J	Pacific Bell
	Chung Too Yun	Pacific Bell
	Cimina Louis F	Pacific Bell
	Clarke Thos	Pacific Bell
	Cochrell Cary	Pacific Bell
	Crane J	Pacific Bell
	Hadden Elsie B	Pacific Bell
	Herring Costomio	Pacific Bell
	Issaco Sargon	Pacific Bell
	Krick CO	Pacific Bell
	La Belle Angela & Kristle	Pacific Bell
	La Belle Leon	Pacific Bell
	Lagassie R L	Pacific Bell
	Medina Jesus	Pacific Bell
	Nigh Edwin LSr	Pacific Bell
	Reed M	Pacific Bell
	Tehrani Mostafa	Pacific Bell
	Yaccarine Mike	Pacific Bell
1985	ADAME RAY	Pacific Bell
	ALEMAYEHU TEDLA M	Pacific Bell
	ASTI GALE J	Pacific Bell
	BEDNARCYK WJ	Pacific Bell
	BUSSEY DENLSE	Pacific Bell
	CADWALLADER C W	Pacific Bell
	CHIODO PETER	Pacific Bell
	CIMINA LOUIS F	Pacific Bell
	CLARKE THOS	Pacific Bell
	HADDEN ELSIE B	Pacific Bell
	HERRING COSTOMIO	Pacific Bell
	ISSACO SARGON	Pacific Bell
	KRICK C O	Pacific Bell
	LA BELLE ANGELA & KRISTIE	Pacific Bell
	LA BELLE LEON	Pacific Bell
	LAGASSIE R L	Pacific Bell

<u>Year</u>	<u>Uses</u>	<u>Source</u>
1985	MEDINA JESUS	Pacific Bell
	MOCK NIMITZ	Pacific Bell
	NORTHLAKE AMBASSADOR APTS	Pacific Bell
	POWELL INGRID	Pacific Bell
	REED M	Pacific Bell
	TEHRANI MOSTAFA	Pacific Bell
1980	Alenayehu Tedla M	Pacific Telephone
	All America Roofing	Pacific Telephone
	Amlong Gregory A	Pacific Telephone
	Arroyo Antoinette	Pacific Telephone
	Bassett RL	Pacific Telephone
	Behrad Homer	Pacific Telephone
	Cantrell BC	Pacific Telephone
	Chiodo Peter	Pacific Telephone
	Czimber Jolanda	Pacific Telephone
	H Michael Yilma	Pacific Telephone
	Hadden Elsie B	Pacific Telephone
	Hobart Richard J	Pacific Telephone
	Holmes Ross A Mr & Mrs	Pacific Telephone
	Issaco Sargon	Pacific Telephone
	Kerwin Jenny	Pacific Telephone
	Krick CO	Pacific Telephone
	Leon Guerrero Everett K	Pacific Telephone
	Loon Guerrero Frank	Pacific Telephone
	Northlalue Ambassador Apts	Pacific Telephone
	Nunes E	Pacific Telephone
	Prince David	Pacific Telephone
	Smith R O	Pacific Telephone
	Tersigni Stove A	Pacific Telephone
	Thurston Connie J	Pacific Telephone
	Yassin Mohammed	Pacific Telephone
1975	Northlake Ambassador Apartments	Pacific Telephone
	Vacant	Pacific Telephone
	Allen C	Pacific Telephone
	Eisenbarth T	Pacific Telephone
	Taylor Monte E	Pacific Telephone
	Kennedy H	Pacific Telephone
	Osborne B	Pacific Telephone

<u>Year</u>	<u>Uses</u>	<u>Source</u>
1975	Coldiron M	Pacific Telephone
	Czimbeu Jolanda	Pacific Telephone
	Fekete Josef	Pacific Telephone
	Heslin Wm J	Pacific Telephone
	Gutherie Rose	Pacific Telephone
	Bakke A E	Pacific Telephone
	Brady J	Pacific Telephone
	Crump B	Pacific Telephone
	Stoker E	Pacific Telephone
	Endicott W	Pacific Telephone
	Brewer Joyce	Pacific Telephone
	Vacant	Pacific Telephone
	Vacant	Pacific Telephone
	Hohenstaufen R	Pacific Telephone
	Akridge Dwayne	Pacific Telephone
	Brian Mary	Pacific Telephone
	Brooks Jean	Pacific Telephone
	Nichols N	Pacific Telephone
	Vasquea T	Pacific Telephone
	Wenzell M	Pacific Telephone
	Cecchin P J	Pacific Telephone
	Elesky V	Pacific Telephone
	Vacant	Pacific Telephone
	Varda P	Pacific Telephone
	Gaines S	Pacific Telephone
	Griffith John II	Pacific Telephone
	Reinhardt Paula	Pacific Telephone
	Molde Joan	Pacific Telephone
	Vacant	Pacific Telephone
	Hayes Robt A	Pacific Telephone
	Fenton Cliff	Pacific Telephone
	Gymer R	Pacific Telephone
	De Hoyos Eatela	Pacific Telephone
	Vacant	Pacific Telephone
	Vacant	Pacific Telephone
	Huff D	Pacific Telephone
	Valentine Diane	Pacific Telephone
	Usim Mae	Pacific Telephone

<u>Year</u>	<u>Uses</u>	Source
1975	Brown P	Pacific Telephone
	Calvin J M	Pacific Telephone
	Jackson Bernice Mrs	Pacific Telephone
	Freitas S	Pacific Telephone
	Weaton K	Pacific Telephone
	Pellacore Irene E	Pacific Telephone
	Hack Ellen G	Pacific Telephone
	Pampalone Anthony L Jr	Pacific Telephone
	Vacant	Pacific Telephone
	Tiwell Donna	Pacific Telephone
	Vacant	Pacific Telephone
	Saveskie L	Pacific Telephone
	Hogue Milford	Pacific Telephone
	Guerrero Frank L	Pacific Telephone
	Milliyarza Burn	Pacific Telephone
	Flowers Geo	Pacific Telephone
	ALLEN JOHN H	Pacific Telephone
	BAGAAS GARY	Pacific Telephone
	CALNON J M	Pacific Telephone
	CECCHIN PETER	Pacific Telephone
	CRZIMBER JOLANDA	Pacific Telephone
	GRIFFIN L M	Pacific Telephone
	GRIGGS P	Pacific Telephone
	HART STEVE	Pacific Telephone
	HAYES ROBERT A	Pacific Telephone
	HIGHT ROBERT L	Pacific Telephone
	HOGUE MILFORD R	Pacific Telephone
	HONG I T	Pacific Telephone
	MC FARLAND CAROL	Pacific Telephone
	NORTHIAKE AMBASSADOR APTS	Pacific Telephone
	PAMPALONE ANTHONY L JR	Pacific Telephone
	STOKES ALAN	Pacific Telephone
	SUIT RONALD	Pacific Telephone
	TERWILLIGER SUZAN	Pacific Telephone
	USIM MAE	Pacific Telephone
	VARELA M	Pacific Telephone
	VERDEAL JOHN P	Pacific Telephone
1970	Northlake Ambassador Apartments	R. L. Polk & Co.

<u>Year</u>	<u>Uses</u>	Source
1970	Connaly J A	R. L. Polk & Co.
	Freyslaben Geo	R. L. Polk & Co.
	Job Kenneth	R. L. Polk & Co.
	Vacant	R. L. Polk & Co.
	Pogoda Edwin	R. L. Polk & Co.
	Fernandez Lani	R. L. Polk & Co.
	Pennaluna M	R. L. Polk & Co.
	Dempsey Christopher	R. L. Polk & Co.
	Poertner Kay	R. L. Polk & Co.
	Sparger Julia	R. L. Polk & Co.
	Reynolds David A	R. L. Polk & Co.
	Cohen Robt	R. L. Polk & Co.
	Heslin Wm J	R. L. Polk & Co.
	Vacant	R. L. Polk & Co.
	Llewellyn Louis R	R. L. Polk & Co.
	Valenzuela Joe	R. L. Polk & Co.
	Vacant	R. L. Polk & Co.
	Vacant	R. L. Polk & Co.
	Patterson Clifton J	R. L. Polk & Co.
	Templeton David F	R. L. Polk & Co.
	Stoval June Mrs	R. L. Polk & Co.
	Haselton Norman	R. L. Polk & Co.
	Crawford Clifton	R. L. Polk & Co.
	Wolfe Teresa	R. L. Polk & Co.
	25 Kretchun Thos M	R. L. Polk & Co.
1966	NORTHLAKE AMBASSADOR APARTMENTS	R. L. Polk & Co.
	MATTHEWS RICHD D	R. L. Polk & Co.
	BLAIR BOB E	R. L. Polk & Co.
	GLAUSER WALTER	R. L. Polk & Co.
	JOHNSON BABBETTA MRS	R. L. Polk & Co.
	POGODA EDWIN	R. L. Polk & Co.
	FERGUSON BETTY	R. L. Polk & Co.
	VACANT	R. L. Polk & Co.
	HUCKABAY ARTH L	R. L. Polk & Co.
	KENDALL SHERMAN	R. L. Polk & Co.
	MINNIS JAMES	R. L. Polk & Co.
	WILLIAMS DARRELL	R. L. Polk & Co.
	SNYDER RICHD	R. L. Polk & Co.

<u>Year</u>	<u>Uses</u>	<u>Source</u>
1966	CONROY MICHL	R. L. Polk & Co.
	ORMONDE ROSEMARY E MRS	R. L. Polk & Co.
	VACANT	R. L. Polk & Co.
	NELSON NORMAN	R. L. Polk & Co.
	VACANT APT	R. L. Polk & Co.
	WERNER MANFRED	R. L. Polk & Co.
	VACANT APT	R. L. Polk & Co.
	WAGNER MARCO MRS	R. L. Polk & Co.
	VACANT	R. L. Polk & Co.
	WALSH ROBT R	R. L. Polk & Co.
	VAN IDERSTINE ROBT	R. L. Polk & Co.
	SHAW JOHN R	R. L. Polk & Co.
	PARSONS WM F	R. L. Polk & Co.
	BERNER GERALD	R. L. Polk & Co.
	VACANT	R. L. Polk & Co.
	SCHLACK ROBT O	R. L. Polk & Co.
	MARCOLINI RICHD	R. L. Polk & Co.
	STRAWTHER MARLENE MRS	R. L. Polk & Co.
	VACANT	R. L. Polk & Co.
	WEBB RICHD M	R. L. Polk & Co.
	BIRK ERNEST T	R. L. Polk & Co.
	MINARD GLENN	R. L. Polk & Co.
	REUSCH HERBERT	R. L. Polk & Co.
	ORR CLYDE W	R. L. Polk & Co.
	FARNSWORTH KEITH W	R. L. Polk & Co.
	WHITMER EDNA	R. L. Polk & Co.
	DHUYWETTER JUDY	R. L. Polk & Co.
	MARTIN GEO E	R. L. Polk & Co.
	VACANT	R. L. Polk & Co.
	USIM MAE	R. L. Polk & Co.
	DUNLAP DENNI IS E	R. L. Polk & Co.
	MALFANTI ROBT	R. L. Polk & Co.
	CAVATAIO PAT W	R. L. Polk & Co.
	DEAN ARTH	R. L. Polk & Co.
	BERENY GERARD S	R. L. Polk & Co.
	PELLACORE IRENE E	R. L. Polk & Co.
	HACK ELLEN G	R. L. Polk & Co.
	BAKER VINCENT	R. L. Polk & Co.

<u>Year</u>	<u>Uses</u>	<u>Source</u>
1966	LEWKOWITZ GED	R. L. Polk & Co.
	GEORGE CARL	R. L. Polk & Co.
	BUSH KEITH	R. L. Polk & Co.
	HIGGINS THOS	R. L. Polk & Co.
	AUGUSTINE GORDON	R. L. Polk & Co.
	THORNHILL RUSSELL	R. L. Polk & Co.
	RICHTER WM	R. L. Polk & Co.
	VEGLIO JOHN	R. L. Polk & Co.

381 NORTHLAKE DR

<u>Year</u> <u>Uses</u> <u>Source</u>

1980 Garcia Jose Pacific Telephone

Navarratte Letha Pacific Telephone

NORTHRIDGE DR

305 NORTHRIDGE DR

<u>Year</u> <u>Uses</u> <u>Source</u>

1980 Weaver Larry Pacific Telephone

320 NORTHRIDGE DR

<u>Year</u> <u>Uses</u> <u>Source</u>

1980 Dwyer Richard E Pacific Telephone

370 NORTHRIDGE DR

<u>Year</u>	<u>Uses</u>	<u>Source</u>
1991	New Craig	PACIFIC BELL WHITE PAGES
1985	New Craig	Pacific Bell
1980	New Cra Ig	Pacific Telephone

NORTLILAKE DR

380 NORTLILAKE DR

<u>Year</u> <u>Uses</u> <u>Source</u>

1975 FEK TEE JOSEF Pacific Telephone

S SARATOGA AVE

1 S SARATOGA AVE

<u>Year</u> <u>Uses</u> <u>Source</u>

1980 Thayer Ralph E Pacific Telephone

<u>Year</u> <u>Uses</u> <u>Source</u>

1980 Mc Rae Thos Pacific Telephone

3 S SARATOGA AVE

<u>Year</u> <u>Uses</u> <u>Source</u>

1991 Bogner Larry S PACIFIC BELL WHITE PAGES

4 S SARATOGA AVE

<u>Year</u> <u>Uses</u> <u>Source</u>

1980 Jerge Larry F OD S Pacific Telephone

350 S SARATOGA AVE

<u>Year</u> <u>Uses</u> <u>Source</u>

1963 BLUE CHIP REDEMPTION STORE Pacific Telephone

360 S SARATOGA AVE

<u>Year</u> <u>Uses</u> <u>Source</u>

1991 Garden City The PACIFIC BELL WHITE PAGES

1985 GARDEN CITY THE Pacific Bell

Saratoga

1 Saratoga

<u>Year</u> <u>Uses</u> <u>Source</u>

1991 Adult Education Programs PACIFIC BELL WHITE PAGES

14 Saratoga

<u>Year</u> <u>Uses</u> <u>Source</u>

1991 DRAIN PACIFIC BELL WHITE PAGES

Saratoga & Moorpark Avn

34 Saratoga & Moorpark Avn

YearUsesSource1986Thirty One Baskin Robbins Ice CreamPacific Bell

Stores

SARATOGA AV 1

348 SARATOGA AV 1

<u>Year</u> <u>Uses</u> <u>Source</u>

1980 DUDLEY DENNIS ins agt Pacific Telephone

SARATOGA AV L0

303 SARATOGA AV LO

<u>Year</u> <u>Uses</u> **Source** 1986 Pacific Bell Burmester Ellen insagt

SARATOGA AV LAS GATOS

325 SARATOGA AV LAS GATOS

<u>Year</u> <u>Uses</u> <u>Source</u>

1991 Cornish & Carey Real Estate PACIFIC BELL WHITE PAGES

SARATOGA AV LOS GATES

319 SARATOGA AV LOS GATES

Source <u>Year</u> <u>Uses</u> 1986 Pacific Bell Aurora Center

321 SARATOGA AV LOS GATES

Source <u>Year</u> <u>Uses</u> 1986 Pacific Bell Coyte Drs Brian & Karen chirprctr

SARATOGA AV LOS GATNS

333 SARATOGA AV LOS GATNS

Source <u>Year</u> <u>Uses</u> Pacific Bell 1986 **CENTURY** Pacific Bell Los Gates Office

SARATOGA AV SCLARA

345 SARATOGA AV SCLARA

<u>Year</u> <u>Uses</u> <u>Source</u> 1980

Associated Building Industry Of Northern Pacific Telephone

CalifSouthern

SARATOGA AVE

1 SARATOGA AVE

<u>Year</u> <u>Uses</u> <u>Source</u>

1980 Pacific Telephone Peck Willys 1975 IMMANUEL CHILDREN S CENTER Pacific Telephone

> Page 19 5909614-5

<u>Year</u>	<u>Uses</u>	<u>Source</u>
1975	BITTNER HUBERT B	Pacific Telephone
1974	National Postal Service	R. L. Polk Co.
	N Klein Walter N	R. L. Polk Co.
1950	127 ABreithaupt	R. L. Polk Co.
	Ployd	R. L. Polk Co.

2 SARATOGA AVE

<u>Year</u>	<u>Uses</u>	<u>Source</u>
1974	a Bright Sharon R	R. L. Polk Co.
	b N Mc Carroll Claire D	R. L. Polk Co.
	c N Conner Leslie R	R. L. Polk Co.
	d Ernest Louis	R. L. Polk Co.
	e Kneier Dennis B	R. L. Polk Co.
	Venezia Stanley S	R. L. Polk Co.
	g N Kennedy Geo W	R. L. Polk Co.
	h Palmer B I	R. L. Polk Co.
	j Ash Gail	R. L. Polk Co.
	k Johnson Walter	R. L. Polk Co.
	f Hillner Anthony M	R. L. Polk Co.

3 SARATOGA AVE

<u>Year</u>	<u>Uses</u>	<u>Source</u>
1980	Strole John M S	Pacific Telephone
1974	g Stoessel Doris	R. L. Polk Co.
	h Vacant	R. L. Polk Co.
	j N Vertner Victor	R. L. Polk Co.
	k N Norton Bruce	R. L. Polk Co.
	la Sunmnerwood Apts Rental Ofc	R. L. Polk Co.
	N Grazan Leo	R. L. Polk Co.
	a N Alvarez Dolores M	R. L. Polk Co.
	f Hyman Dorothy	R. L. Polk Co.
	b N Mc Donald Robt	R. L. Polk Co.
	c N Camps James	R. L. Polk Co.
	d Woodfin Donald	R. L. Polk Co.
	e N Moll Marjorie L	R. L. Polk Co.

4 SARATOGA AVE

<u>Year</u>	<u>Uses</u>	<u>Source</u>
2001	LAW OFFICES TOBYSJOYCOOKIES	Haines Company, Inc.

<u>Year</u>	<u>Uses</u>	<u>Source</u>
2001	STARKEY CYNTHIA	Haines Company, Inc.
1991	Smith John A	PACIFIC BELL WHITE PAGES
	Seltzer Louis L	PACIFIC BELL WHITE PAGES
	Koch Way	PACIFIC BELL WHITE PAGES
	Folley Cecil	PACIFIC BELL WHITE PAGES
	Wooley Susan K	PACIFIC BELL WHITE PAGES
1980	Winston Tire Company	Pacific Telephone
1974	N Pasiuta Alexandr	R. L. Polk Co.
	k Spiker Dewey	R. L. Polk Co.
	j Buttenhoff Michl F	R. L. Polk Co.
	h N Schettler Dani J	R. L. Polk Co.
	g N Dixon David L	R. L. Polk Co.
	f N Sparkman Elsie	R. L. Polk Co.
	e N Mc Guire Emily	R. L. Polk Co.
	d N Dankert Paul	R. L. Polk Co.
	c Cervo Gail	R. L. Polk Co.
	b Givens Emmitt	R. L. Polk Co.
	a N Brokaw Timothy	R. L. Polk Co.
1957	Deremno Earnest i S	R. L. Polk Co.

5 SARATOGA AVE

<u>Year</u>	<u>Uses</u>	<u>Source</u>
2006	STORABLES	Haines Company, Inc.
	STYLES FOR LESS	Haines Company, Inc.
	SUSHIBOAT	Haines Company, Inc.
	Rest AURANT	Haines Company, Inc.
	TOLEDO DESIGN	Haines Company, Inc.
	CENTER	Haines Company, Inc.
	TOVA YARON DAY	Haines Company, Inc.
	SPA&SALON	Haines Company, Inc.
	TUXEDO	Haines Company, Inc.
	WEARHOUSE	Haines Company, Inc.
	WESTGATE BEAUTY	Haines Company, Inc.
	WESTGATE	Haines Company, Inc.
	COMICS&CARDS	Haines Company, Inc.
	WESTGATE MALL	Haines Company, Inc.
	ADMIN	Haines Company, Inc.
	WESTGATE MALL	Haines Company, Inc.
2001	SARATGAKUMON	Haines Company, Inc.

<u>Year</u>	<u>Uses</u>	<u>Source</u>
2001	CENTER VI ERHUS MICHAEL D	Haines Company, Inc.
	WARRINERHARWOOD	Haines Company, Inc.
	9 UNNSonta MUSCOLOAP	Haines Company, Inc.
1975	UNITED CALIFORNIA BANK BANKING OFFICES ALMADEN-BLOSSOM HILL OFR	Pacific Telephone
1974	N Schnieder L	R. L. Polk Co.
	a Nelson Robt G Jr	R. L. Polk Co.
	b Vacant Sc N Mc Vinnie Trina L	R. L. Polk Co.
	E Vacant	R. L. Polk Co.
	F N Wells Judy	R. L. Polk Co.
	g N Kendrick Thomas P	R. L. Polk Co.
	h N Takahashi Wayne	R. L. Polk Co.
	j Young Geo	R. L. Polk Co.
	k N Young Barbara J	R. L. Polk Co.

6 SARATOGA AVE

1980 Mayse John Pacific Telep	hone
1974 a N Malmberg Donald A R. L. Polk C	0.
b Vacant R. L. Polk C	0.
c Hoke Bob R. L. Polk C	0.
N Mc Gory M R. L. Polk C	0.
e Schleth Don R. L. Polk C	0.
f N Wells Wm R. L. Polk C	0.
g Bottom Terry R. L. Polk C	0.
h Tonkel Marcia E R. L. Polk C	0.
j N Suess Sandra K R. L. Polk C	0.
k N Sommers Wm R. L. Polk C	0.
d Giglio Lenore R. L. Polk C	0.
Fedeli Nicholas C Jr iwyr R. L. Polk C	0.
Hales Robt E lwyr R. L. Polk C	0.

7 SARATOGA AVE

<u>Year</u>	<u>Uses</u>	<u>Source</u>
1974	Contempo Realty	R. L. Polk Co.
	N Waughtal Sheryl	R. L. Polk Co.
	Sb Day Marion J Construction Co	R. L. Polk Co.
	Sa American Air Filter	R. L. Polk Co.
	a N Schmidt Sylvia M	R. L. Polk Co.

<u>Year</u>	<u>Uses</u>	<u>Source</u>
1974	b N Rosa Philip	R. L. Polk Co.
	c N Thuman Anna	R. L. Polk Co.
	d N Yamasaki Linda	R. L. Polk Co.
	e N Jacques Nanette	R. L. Polk Co.
	f Craig N Richd	R. L. Polk Co.
	g Moore Michl	R. L. Polk Co.
	h N Pine Kenneth	R. L. Polk Co.
	SARATOGA AV SO Contd	R. L. Polk Co.
	j N Mac Donald Robin	R. L. Polk Co.
	k N Van Pappen Egbert	R. L. Polk Co.

8 SARATOGA AVE

<u>Year</u>	<u>Uses</u>	Source
1991	OTIB HP R A	PACIFIC BELL WHITE PAGES
	Holdsworth W G	PACIFIC BELL WHITE PAGES
	Oestreich Chris	PACIFIC BELL WHITE PAGES
	Otib Hp r a	PACIFIC BELL WHITE PAGES
1980	San Jose Stevens Creek	Pacific Telephone
	CALIF STATE AUTO ASSN District Ollices	Pacific Telephone
1975	HAUT & HOLLAND REALTORS	Pacific Telephone
1974	a N Warn Peter	R. L. Polk Co.
	b High Malcolm	R. L. Polk Co.
	c N Mahowald Robt M	R. L. Polk Co.
	d N Rogers John B	R. L. Polk Co.
	e N Baker Frank K Jr	R. L. Polk Co.
	f Graham Hugh R	R. L. Polk Co.
	g N Roberts Gary	R. L. Polk Co.
	h N Johnson Paul C	R. L. Polk Co.
	j Armstrong Grant C	R. L. Polk Co.
	k Cotton Charles S	R. L. Polk Co.
	N Thompson Norm	R. L. Polk Co.

9 SARATOGA AVE

<u>Year</u>	<u>Uses</u>	<u>Source</u>
2001	SACREDHEART	Haines Company, Inc.
	DS PIERCEMICHAELCDC	Haines Company, Inc.
	PUZINTHOMAS WDDS	Haines Company, Inc.
	SCLAR FAMILY	Haines Company, Inc.

<u>Year</u>	<u>Uses</u>	<u>Source</u>
2001	CHIROPRACTIC	Haines Company, Inc.
	CHURCH	Haines Company, Inc.
1980	Paganelli Frank J S	Pacific Telephone
1974	a Capparella Richd D	R. L. Polk Co.
	b Vacant	R. L. Polk Co.
	c N Ehrlich Judith	R. L. Polk Co.
	d Vacant	R. L. Polk Co.
	e Drosc Jean M	R. L. Polk Co.
	f Vacant	R. L. Polk Co.
	G N Horenstein Robt	R. L. Polk Co.
	h Vacant	R. L. Polk Co.
	j Olson Earl	R. L. Polk Co.
	k Ricci Silvana	R. L. Polk Co.

04 SARATOGA AVE

YearUsesSource1975POLANSKY GEORGE A BPacific Telephone

08 SARATOGA AVE

YearUsesSource1975BELL JIM BPacific Telephone

10 SARATOGA AVE

<u>Year</u>	<u>Uses</u>	<u>Source</u>
1991	Abutaleb Ahmed	PACIFIC BELL WHITE PAGES
1986	Lempert Dennis Alan	Pacific Bell
1974	c N Mehringer Lawrence	R. L. Polk Co.
	l Od N Kennelly Verna W 0e Groom Douglas C	R. L. Polk Co.
	f N Testor Donald K	R. L. Polk Co.
	g N Mc Neil Margie	R. L. Polk Co.
	i Ch No Return	R. L. Polk Co.
	N Schneider Maureen I Oj Popkey Ross	R. L. Polk Co.
	K Vacant	R. L. Polk Co.
	STREET CONTINUED	R. L. Polk Co.
	Ramona & Associates geni contr	R. L. Polk Co.
1970	f Vacant apts I Of Thru 10h	R. L. Polk & Co.

11 SARATOGA AVE

<u>Year</u>	<u>Uses</u>	<u>Source</u>
1991	Schiele Roy L	PACIFIC BELL WHITE PAGES
1975	HENDERSON CONSTRUCTION CO	Pacific Telephone
1974	Ness Computer Applications Corp electronic equip	R. L. Polk Co.
	Jerbic Steph J	R. L. Polk Co.
1970	Aerospace Systems Of Santa Clara field serv	R. L. Polk & Co.
	JERBIC STEPH J	R. L. Polk & Co.
	JERBIC STEPH J	Pacific Telephone

12 SARATOGA AVE

<u>Year</u>	<u>Uses</u>	<u>Source</u>
1975	HELLER STIART	Pacific Telephone
1974	e N Horan Stephen	R. L. Polk Co.
	a N Olthoff Donald	R. L. Polk Co.
	c N Hunter Vem	R. L. Polk Co.
	D Vacant	R. L. Polk Co.
	Sears Dorothy J Mrs	R. L. Polk Co.
	F N Shaw Lois	R. L. Polk Co.
	g N Turley S	R. L. Polk Co.
	j N Pulliam Dianne	R. L. Polk Co.
	k N Behn Carolyn	R. L. Polk Co.
1970	SEARS DOROTHY J MRS	R. L. Polk & Co.
	SEARS DOROTHY J MRS	Pacific Telephone
	Kesselman Leonard N lwyr	R. L. Polk & Co.
	a Vacant apts 12a Thru	R. L. Polk & Co.

13 SARATOGA AVE

<u>Year</u>	<u>Uses</u>	<u>Source</u>
1974	a N Lagel Charles E	R. L. Polk Co.
	b Mc Kenzie Pamela	R. L. Polk Co.
	c N Riehl Connie	R. L. Polk Co.
	e N Overbaugh J C	R. L. Polk Co.
	f Ivers Edw J	R. L. Polk Co.
	Chase Neil K	R. L. Polk Co.
	h Mroz Edw N	R. L. Polk Co.
	k Stenger James E	R. L. Polk Co.
	k N Delgado Joyce	R. L. Polk Co.
	g Bove Sandra	R. L. Polk Co.

<u>Year</u>	<u>Uses</u>	<u>Source</u>
1970	CHASE NEIL K	R. L. Polk & Co.
	CHASE NEIL K	Pacific Telephone

14 SARATOGA AVE

<u>Year</u>	<u>Uses</u>	<u>Source</u>
1980	Beau J	Pacific Telephone
	Kalkis Ken	Pacific Telephone
1974	a N Essad Robt	R. L. Polk Co.
	Jarman Carl E public acct	R. L. Polk Co.
	N Hardy Norman M	R. L. Polk Co.
	b N Thomson Janet	R. L. Polk Co.
	c N Addison Frank H	R. L. Polk Co.
	d Bertelman Rolf K	R. L. Polk Co.
	E N Sykes Greg	R. L. Polk Co.
	f N Riparbelbi James G N Osofsky Raymond	R. L. Polk Co.
	h N Mavidelle Wess	R. L. Polk Co.
	j N Pederson Gilbert	R. L. Polk Co.
	k Iglesias Salange	R. L. Polk Co.
1970	HULL T GORDON	R. L. Polk & Co.
	HULL T GORDON	Pacific Telephone

15 SARATOGA AVE

<u>Year</u>	<u>Uses</u>	<u>Source</u>
1986	Riey Tim S	Pacific Bell
1980	Hoffmann Mark S	Pacific Telephone
1975	MESSENGER ANNE	Pacific Telephone
	SARATOGA LANE S	Pacific Telephone
1974	Meta Systems Inc computer programmers	R. L. Polk Co.
	a Hood Thomas F	R. L. Polk Co.
	N Fry Alfred	R. L. Polk Co.
	c N Uersch Andy F	R. L. Polk Co.
	Ird N Gutierrez Barbara	R. L. Polk Co.
	e N Maida Helen C	R. L. Polk Co.
	f N High Dennis	R. L. Polk Co.
	g Cangiano Salvatore	R. L. Polk Co.
	h Thurnton Wm	R. L. Polk Co.
	j N Waf 3ace Roy	R. L. Polk Co.
	Sk N Bandov Mirako	R. L. Polk Co.

<u>Year</u>	<u>Uses</u>	<u>Source</u>
1974	Dutton Frances Mrs	R. L. Polk Co.
1970	Meta Systems Inc computer programmers	R. L. Polk & Co.
	a Vacant apts 15a Thru 15d	R. L. Polk & Co.
	e Lisczz Diane	R. L. Polk & Co.
	f Vacant	R. L. Polk & Co.
	g Speed Celeste	R. L. Polk & Co.
	h Dorrington Diane	R. L. Polk & Co.
	DUTTAN ALBERT H	R. L. Polk & Co.
	DUTTAN ALBERT H	Pacific Telephone

16 SARATOGA AVE

<u>Year</u>	<u>Uses</u>	<u>Source</u>
1980	Lovelady Jas R B	Pacific Telephone
1974	Williams Theo P	R. L. Polk Co.
	h N Huff Don	R. L. Polk Co.
	k Vacant	R. L. Polk Co.
	North American Life & Casualty Co life & health ins	R. L. Polk Co.
	a Post Anthony	R. L. Polk Co.
	b Smith Bernice Mrs	R. L. Polk Co.
	c N Huth Jack	R. L. Polk Co.
	d Johnsen Clark H	R. L. Polk Co.
	e Newman Gordon T	R. L. Polk Co.
	f Hartman Donald	R. L. Polk Co.
	g N Keller Candy	R. L. Polk Co.
1970	a Vacant apts 16a 16d	R. L. Polk & Co.
	e Newman Gordon T	R. L. Polk & Co.
	f Vacant	R. L. Polk & Co.
	g Ranweiler Thos	R. L. Polk & Co.
	h Adrian Phyllis	R. L. Polk & Co.
	k Perkins Lyzabeth	R. L. Polk & Co.
	WILLIAMS THEO P	R. L. Polk & Co.
	WILLIAMS THEO P	Pacific Telephone

17 SARATOGA AVE

<u>Year</u>	<u>Uses</u>	<u>Source</u>
1974	Nellis R V	R. L. Polk Co.
	b Mc Cormnack Francis J	R. L. Polk Co.
	c N Isola Jack	R. L. Polk Co.

<u>Year</u>	<u>Uses</u>	<u>Source</u>
1974	d N Ferrandini Antonio	R. L. Polk Co.
	e Bowman Anna L	R. L. Polk Co.
	f N Johnson Jeffrey D	R. L. Polk Co.
	g N Conover Raymond	R. L. Polk Co.
	h N Akins David M	R. L. Polk Co.
	j Barrett Patric	R. L. Polk Co.
	k N Farnsworth Danl	R. L. Polk Co.
	a N Kemoff Paul	R. L. Polk Co.
1970	NELLIS R V	Pacific Telephone
	NELLIS R V	R. L. Polk & Co.
	a Vacant apts 17a 17c	R. L. Polk & Co.
	d Cleric Karen	R. L. Polk & Co.
	e Vacant	R. L. Polk & Co.
	f Vacant	R. L. Polk & Co.
	g Cerletti Michl	R. L. Polk & Co.
	h Vacant	R. L. Polk & Co.
	Vacant	R. L. Polk & Co.
	j Roach Richd	R. L. Polk & Co.
	k Vacant	R. L. Polk & Co.

18 SARATOGA AVE

<u>Year</u>	<u>Uses</u>	<u>Source</u>
1991	Parara Lawrence N	PACIFIC BELL WHITE PAGES
1986	Sturges Craig H Geriand Surges & Co irs	Pacific Bell
	Suzulid W e I Sy Cnc DDS periodntst	Pacific Bell
1982	Warren Paul Ine	Pacific Telephone
1980	Montgomery Wiley P B	Pacific Telephone
1975	MAPLE LEAF BARBER SHOP LI	Pacific Telephone
1974	Martin Edwin	R. L. Polk Co.
	Snelling & Sne Uing emp agcy	R. L. Polk Co.
	a Trainor Patricia A	R. L. Polk Co.
	b N Pearson Pamela	R. L. Polk Co.
	c Wehde James	R. L. Polk Co.
	d Barnes Wm J	R. L. Polk Co.
	e N Steward Glenn	R. L. Polk Co.
	f N Dougherty Martin	R. L. Polk Co.
	g Weir Stanley M	R. L. Polk Co.
	h N Haessler E H	R. L. Polk Co.
	j N Grenning Danl	R. L. Polk Co.

<u>Year</u>	<u>Uses</u>	<u>Source</u>
1974	k N Tompkins Roger	R. L. Polk Co.
1970	b Curry Joy	R. L. Polk & Co.
	c Wehde James	R. L. Polk & Co.
	d Vacant	R. L. Polk & Co.
	e Petty Marc	R. L. Polk & Co.
	f Simon Mel	R. L. Polk & Co.
	g Fashbender Norm	R. L. Polk & Co.
	h Vacant	R. L. Polk & Co.
	j Mercer John	R. L. Polk & Co.
	k Ganyard Bricker M	R. L. Polk & Co.
	Xerox Data Systems sis ofc	R. L. Polk & Co.
	MARTIN JENE	R. L. Polk & Co.
	MARTIN JENE	Pacific Telephone
	a Tarpley Horton	R. L. Polk & Co.

19 SARATOGA AVE

<u>Year</u>	<u>Uses</u>	<u>Source</u>
1974	a Caillat Kenneth F	R. L. Polk Co.
	b N OLooney Kathy	R. L. Polk Co.
	c N Barr Victor	R. L. Polk Co.
	d Licnemann Geo S	R. L. Polk Co.
	e N Kusomoto Ida	R. L. Polk Co.
	f N Ellner Ken	R. L. Polk Co.
	g N Howard Juanita	R. L. Polk Co.
	h N Renna Gaye F	R. L. Polk Co.
	j Pettibone Christopher	R. L. Polk Co.
	k N Sojda Steven	R. L. Polk Co.
1970	b Vacant apts 19b 19d	R. L. Polk & Co.
	a Stocker Martha Mrs	R. L. Polk & Co.
	e Krause Harry	R. L. Polk & Co.
	f Vacant	R. L. Polk & Co.
	g No Return	R. L. Polk & Co.
	h Cushman Robt	R. L. Polk & Co.
	j Vacant	R. L. Polk & Co.
	k Krings Ross	R. L. Polk & Co.
1957	WALCOTT DELBERT L	Pacific Telephone

20 SARATOGA AVE

<u>Year</u>	<u>Uses</u>	<u>Source</u>
1980	Delarios J L	Pacific Telephone
	Forscher Luisa L	Pacific Telephone
1974	a Hibler Robt F	R. L. Polk Co.
	b Heath Kenneth E	R. L. Polk Co.
	c N Bollas Barry S	R. L. Polk Co.
	d Carter Paul G	R. L. Polk Co.
	e N Brusaschetti Carlo	R. L. Polk Co.
	f Vacant	R. L. Polk Co.
	g N Pirani Christina	R. L. Polk Co.
	h N Hosking Rick	R. L. Polk Co.
1970	a Hibler Robt F	R. L. Polk & Co.
	b Heath Kenneth E	R. L. Polk & Co.
	c Whippo Richd	R. L. Polk & Co.
	d Vacant apt 20d Thru 20fl	R. L. Polk & Co.
	g Dunn Helen Mrs	R. L. Polk & Co.
	h Gingeresky Harry	R. L. Polk & Co.

21 SARATOGA AVE

<u>Year</u>	<u>Uses</u>	<u>Source</u>
2000	CENTURY DRIVING SCHOOL	Haines & Company
1978	SARATOGA AV EPAM Contd	R. L. Polk & Co.
1975	CENTURY	Pacific Telephone
	CENTURY	Pacific Telephone
1974	Lagerstrom Walter S	R. L. Polk Co.
	N Utt Christopher	R. L. Polk Co.
	N Seaver David	R. L. Polk Co.
	a N Garcia Jess	R. L. Polk Co.
	b Goldman Harold I	R. L. Polk Co.
	c N Buckman Larry	R. L. Polk Co.
	d Conom Tom	R. L. Polk Co.
	e N Cole Phy Uis	R. L. Polk Co.
	f N Kronemeyer Robt	R. L. Polk Co.
	g N Rosendin Blanche	R. L. Polk Co.
	h Kane James R	R. L. Polk Co.
	j N Perkins Maurice	R. L. Polk Co.
	k N Galanopoulos Joannis	R. L. Polk Co.
1970	LAGERSTRONI WALTER S	R. L. Polk & Co.
	LAGERSTRONI WALTER S	Pacific Telephone

<u>Year</u>	<u>Uses</u>	<u>Source</u>
1970	b Goldman Harold I	R. L. Polk & Co.
	c Bailey Richd H	R. L. Polk & Co.
	d Vacant apts 21d 21j	R. L. Polk & Co.
	k Kemberle Richd	R. L. Polk & Co.
	a Halpin Michl	R. L. Polk & Co.

22 SARATOGA AVE

<u>Year</u>	<u>Uses</u>	<u>Source</u>
1974	Fink & Bartholow iwyrs	R. L. Polk Co.
	a No Return	R. L. Polk Co.
	b N Marcelino Ty	R. L. Polk Co.
	c Speed Celeste	R. L. Polk Co.
	d Elder Thos L	R. L. Polk Co.
	e N Marsalli Jerry	R. L. Polk Co.
	f N Lucas Seth	R. L. Polk Co.
	g No Return	R. L. Polk Co.
	h N Tallent Melba T	R. L. Polk Co.
	j Keith Robt J	R. L. Polk Co.
	k N Bridgman Richd	R. L. Polk Co.
	Brown Margt Mrs	R. L. Polk Co.
1970	c Vacant	R. L. Polk & Co.
	e Bozzo Albert	R. L. Polk & Co.
	g Kenney Wayne	R. L. Polk & Co.
	j Vacant	R. L. Polk & Co.
	k Painchaud Julie Mrs	R. L. Polk & Co.
	BROWN THEO G MRS	R. L. Polk & Co.
	BROWN THEO G MRS	Pacific Telephone
	a Penney Lynda	R. L. Polk & Co.
	Fink & Bartholow lwyrs	R. L. Polk & Co.

23 SARATOGA AVE

<u>Year</u>	<u>Uses</u>	<u>Source</u>
1974	Pearson Raymond W	R. L. Polk Co.
	Southwestern Life Insurance Co	R. L. Polk Co.
	a Ramos Edw	R. L. Polk Co.
	b Colins Olive R	R. L. Polk Co.
	c N Stouffer Ken	R. L. Polk Co.
	d N Dizon Francisco	R. L. Polk Co.
	e Botsford Ralph	R. L. Polk Co.

<u>Year</u>	<u>Uses</u>	<u>Source</u>
1974	f Letto John H	R. L. Polk Co.
	g No Return	R. L. Polk Co.
	h Bates Robt J Jr	R. L. Polk Co.
	k N Vasudeva Anil	R. L. Polk Co.
1970	PEARSON RAYMOND W	R. L. Polk & Co.
	PEARSON RAYMOND W	Pacific Telephone
	a Kuhns Debra	R. L. Polk & Co.
	f Letto John	R. L. Polk & Co.
	g Fujii Hayami	R. L. Polk & Co.
	h Kelley Wm E	R. L. Polk & Co.
	k Hopkins James	R. L. Polk & Co.
	Southwestern Life Insurance Co	R. L. Polk & Co.

24 SARATOGA AVE

<u>Year</u>	<u>Uses</u>	<u>Source</u>
1974	Cass Winton E	R. L. Polk Co.
	Vacant	R. L. Polk Co.
	a N Fuentes Ralph	R. L. Polk Co.
	b Osborn Edw C	R. L. Polk Co.
	c N Coen Roger S	R. L. Polk Co.
	d Pope Robt W	R. L. Polk Co.
	e N Scuffos Harry	R. L. Polk Co.
	f N Whiteaide Philip	R. L. Polk Co.
	g N Coggins Lind	R. L. Polk Co.
	h Desandre E Joseph	R. L. Polk Co.
	j N Hylton Duane	R. L. Polk Co.
	k Daly John J	R. L. Polk Co.
1970	VACANT	R. L. Polk & Co.
	VACANT	Pacific Telephone
	a Vacant	R. L. Polk & Co.
	b Vacant	R. L. Polk & Co.
	c Smith Linda	R. L. Polk & Co.
	d Vacant	R. L. Polk & Co.
	e Miller Glenn	R. L. Polk & Co.
	f Vacant	R. L. Polk & Co.
	g Me Coy Thos A II	R. L. Polk & Co.
	h Ograin Martha	R. L. Polk & Co.
	j Vacant	R. L. Polk & Co.
	k Daly John J	R. L. Polk & Co.

<u>Year</u>	<u>Uses</u>	<u>Source</u>
1970	Vacant	R. L. Polk & Co.

25 SARATOGA AVE

<u>Year</u>	<u>Uses</u>	<u>Source</u>
1980	Rendon Daniel S	Pacific Telephone
1974	a N Mickelsen Steve	R. L. Polk Co.
	b N Murphy C Raoul	R. L. Polk Co.
	c N Mac Donald Danni	R. L. Polk Co.
	d N Vernal Paul	R. L. Polk Co.
	e N Nisley Barbar	R. L. Polk Co.
	f N Ballenger Michi	R. L. Polk Co.
	g N OFarriell Edwin	R. L. Polk Co.
	h Pritchard Robt J	R. L. Polk Co.
	j Sti Uman James Jr	R. L. Polk Co.
	k N Zeller Valerie	R. L. Polk Co.
	N Dunbar James C	R. L. Polk Co.
1970	a Kurtz James R	R. L. Polk & Co.
	b Vacant	R. L. Polk & Co.
	c Vacant	R. L. Polk & Co.
	d Strong Warren J	R. L. Polk & Co.
	f Wise Louis	R. L. Polk & Co.
	g Staton Jerry	R. L. Polk & Co.
	k Sorenson Julia	R. L. Polk & Co.
	WARREN JESSIE C	R. L. Polk & Co.
	WARREN JESSIE C	Pacific Telephone

26 SARATOGA AVE

<u>Year</u>	<u>Uses</u>	<u>Source</u>
1974	Worley Theodore C acct	R. L. Polk Co.
	a N Do Uar Philip	R. L. Polk Co.
	b N Passalacqua James	R. L. Polk Co.
	c N Rickman Margt E	R. L. Polk Co.
	d N Mc Kinley Mo Uy	R. L. Polk Co.
	e Kado Timothy	R. L. Polk Co.
	f N Danmn C T	R. L. Polk Co.
	g Wheelock Alice M Mrs	R. L. Polk Co.
	h N Dan Margherita N	R. L. Polk Co.
	Seipel Henrietta Mris	R. L. Polk Co.
	k N Motta David	R. L. Polk Co.

<u>Year</u>	<u>Uses</u>	<u>Source</u>
1974	j N Fuentes Dand	R. L. Polk Co.
1970	Worley Farman & Co acct	R. L. Polk & Co.
	a Kilian Constance	R. L. Polk & Co.
	b Vacant	R. L. Polk & Co.
	c Geary Patk	R. L. Polk & Co.
	d Mannino Cath	R. L. Polk & Co.
	e Warnshuis Greg N	R. L. Polk & Co.
	f Gibbs Roy	R. L. Polk & Co.
	g Wheelock Alice M Mrs	R. L. Polk & Co.
	h Vacant	R. L. Polk & Co.
	j Vacant	R. L. Polk & Co.
	k Brown Kenneth	R. L. Polk & Co.
	SEIPEL HENRIETTA MRS	R. L. Polk & Co.
	SEIPEL HENRIETTA MRS	Pacific Telephone

27 SARATOGA AVE

_		
<u>Year</u>	<u>Uses</u>	<u>Source</u>
1974	May Graham T	R. L. Polk Co.
	a N Garcia Steve	R. L. Polk Co.
	b N Warren Stanley	R. L. Polk Co.
	c No Return	R. L. Polk Co.
	d N Fong Manuel	R. L. Polk Co.
	e N Spaur Rex	R. L. Polk Co.
	f N Mc Keany Lyle	R. L. Polk Co.
	g N Sera Franklin	R. L. Polk Co.
	h N Bonsal Joel D	R. L. Polk Co.
	j N Liebelt Wolfgang	R. L. Polk Co.
	k N Gazin Michl H	R. L. Polk Co.
1970	MAY GRAHAM T	R. L. Polk & Co.
	MAY GRAHAM T	Pacific Telephone
	d Phillips Steven	R. L. Polk & Co.
	e Atlas Max	R. L. Polk & Co.
	f Cox Walter	R. L. Polk & Co.
	g Cadwallader Alicia	R. L. Polk & Co.
	SARATOGA AV SC Contd	R. L. Polk & Co.
	h Maiola Wm	R. L. Polk & Co.
	j Hunter David	R. L. Polk & Co.
	a Vacant apts 27a 27c	R. L. Polk & Co.

28 SARATOGA AVE

<u>Year</u>	<u>Uses</u>	<u>Source</u>
1974	k N Kuz nich Peter Jr	R. L. Polk Co.
	Somers Raymond H	R. L. Polk Co.
	Apollo Home Care cleaning products	R. L. Polk Co.
	STREET CONTINUED	R. L. Polk Co.
	a N Helphrey Dennis	R. L. Polk Co.
	b Smith Dana W	R. L. Polk Co.
	c N Wyatt C	R. L. Polk Co.
	d N Mulholand Christeen	R. L. Polk Co.
	e N Vittoe Joseph	R. L. Polk Co.
	ft N Farasat Jacques	R. L. Polk Co.
	g N Chamlee Sarah	R. L. Polk Co.
	h N Gon salves Ronald	R. L. Polk Co.
	j Machaner Lind	R. L. Polk Co.
1970	SOMERS RAYMOND H	R. L. Polk & Co.
	SOMERS RAYMOND H	Pacific Telephone
	Interland Development Corp bldg contr	R. L. Polk & Co.
	a Mills Donald	R. L. Polk & Co.
	c No Return	R. L. Polk & Co.
	e Bergeron Richd	R. L. Polk & Co.
	g Lott Gerald	R. L. Polk & Co.

29 SARATOGA AVE

<u>Year</u>	<u>Uses</u>	<u>Source</u>
1974	a N Johnson Dennis C	R. L. Polk Co.
	b N Engren Russell C N Katz Jerry	R. L. Polk Co.
	k Jenkins Martin C	R. L. Polk Co.
	e N Dudley Dennis	R. L. Polk Co.
	f Elgin Wayne	R. L. Polk Co.
	g N Merritt Graham	R. L. Polk Co.
	h N Gamer Clifford	R. L. Polk Co.
	j N Petrie Wm	R. L. Polk Co.
	d Haniach Gerhard	R. L. Polk Co.
1970	a Vacant apts 29a 29d	R. L. Polk & Co.
	e Bales Raymond	R. L. Polk & Co.
	f Vacant apts 29f 29j	R. L. Polk & Co.
	k Jenkins Martin	R. L. Polk & Co.

30 SARATOGA AVE

<u>Year</u>	<u>Uses</u>	<u>Source</u>
1974	j Blair Lance	R. L. Polk Co.
	h Clendenin Albert T	R. L. Polk Co.
	g Vacant	R. L. Polk Co.
	f Montague Dorothy	R. L. Polk Co.
	k N Cleek Carolyn	R. L. Polk Co.
	a N Hamilton May I	R. L. Polk Co.
	b N Harrison Harold	R. L. Polk Co.
	c Lombardo Anthony	R. L. Polk Co.
	d Wittkopp Walter R	R. L. Polk Co.
	e N Uyenishi Dorothy	R. L. Polk Co.
1970	j Risling Anne Mrs	R. L. Polk & Co.
	k Me Garah Alva B	R. L. Polk & Co.
	a Polk Theresa	R. L. Polk & Co.
	b Vacant	R. L. Polk & Co.
	c Lombardo Anthony	R. L. Polk & Co.
	d Wayland Michele	R. L. Polk & Co.
	d Sunnell Linda K	R. L. Polk & Co.
	e Masters Thos P	R. L. Polk & Co.
	f Montague Dorothy	R. L. Polk & Co.
	g Kitagawa Kath	R. L. Polk & Co.

31 SARATOGA AVE

<u>Year</u>	<u>Uses</u>	<u>Source</u>
1980	Galeb VL M	Pacific Telephone
1974	N Butlin Jerry	R. L. Polk Co.
	N Ducas Wm J	R. L. Polk Co.
	Nater Charles	R. L. Polk Co.
1970	ME INERNEY MARJORIE MRS	Pacific Telephone
	ME INERNEY MARJORIE MRS	R. L. Polk & Co.
	a Vacant apts 31a 31d	R. L. Polk & Co.

32 SARATOGA AVE

<u>Year</u>	<u>Uses</u>	<u>Source</u>
1974	k Sidener Richd	R. L. Polk Co.
	h N Butler Diane	R. L. Polk Co.
	g Schroeder Howard	R. L. Polk Co.
	f Lockwood Robt J	R. L. Polk Co.
	e Mc Carty Mischele M	R. L. Polk Co.

<u>Year</u>	<u>Uses</u>	<u>Source</u>
1974	d N Renstield Kenneth	R. L. Polk Co.
	c Gillespie Gin	R. L. Polk Co.
	b N Krelachmer Lois	R. L. Polk Co.
	a N Frank Virginia M	R. L. Polk Co.
	Murphy Edith Mrs	R. L. Polk Co.
	j Vacant	R. L. Polk Co.
1970	h Vacant	R. L. Polk & Co.
	a Vacant apts 32a 32f A	R. L. Polk & Co.
	MURPHY RAY	Pacific Telephone
	MURPHY RAY	R. L. Polk & Co.

33 SARATOGA AVE

<u>Year</u>	<u>Uses</u>	<u>Source</u>
1974	c Pryor Ann R	R. L. Polk Co.
	b N Egan Blanche A	R. L. Polk Co.
	d N Cole Betty C	R. L. Polk Co.
	e Lyon Lucille	R. L. Polk Co.
	t N Bustamante A M	R. L. Polk Co.
	g N Drew Charles H N Kish Alan	R. L. Polk Co.
	SARATOGA AV SO Contd	R. L. Polk Co.
	j N Gibaon	R. L. Polk Co.
	k Kennelly Olve Mrs	R. L. Polk Co.
	Abington Robt B	R. L. Polk Co.
	a Costella Steven	R. L. Polk Co.
1970	a Simpkins Le Roy C	R. L. Polk & Co.
	ABINGTON ROBT B	Pacific Telephone
	ABINGTON ROBT B	R. L. Polk & Co.
	b Vacant	R. L. Polk & Co.
	c Pryor Ann R	R. L. Polk & Co.
	d Vacant	R. L. Polk & Co.
	e Nesse Paul	R. L. Polk & Co.
	f Vacant	R. L. Polk & Co.
	g Vacant	R. L. Polk & Co.
	k Kennelly Olive Mrs	R. L. Polk & Co.

34 SARATOGA AVE

<u>Year</u>	<u>Uses</u>	<u>Source</u>
1974	Mc Kenzie Ruth H Mrs	R. L. Polk Co.
	k N Herbach Mark	R. L. Polk Co.

<u>Year</u>	<u>Uses</u>	<u>Source</u>
1974	Foster Tiah A phys	R. L. Polk Co.
	a N Ordonez John	R. L. Polk Co.
	b Givens Howard	R. L. Polk Co.
	c N Crick Steve	R. L. Polk Co.
	d N Rasmuasen Christopher	R. L. Polk Co.
	e Adams Robt J Jr	R. L. Polk Co.
	f Ward Geo W	R. L. Polk Co.
	f Vacant	R. L. Polk Co.
	g Kratz Reiner	R. L. Polk Co.
	h N Hagen Lind	R. L. Polk Co.
	Ellis Jane	R. L. Polk Co.
1970	OHREN RICHD E	R. L. Polk & Co.
	OHREN RICHD E	Pacific Telephone
	a Vacant apts 34a 34f A	R. L. Polk & Co.
	g Carrerow Jeanne Mrs	R. L. Polk & Co.
	h Vacant apts 34h 341	R. L. Polk & Co.

35 SARATOGA AVE

<u>Year</u>	<u>Uses</u>	<u>Source</u>
1980	Magill F E S	Pacific Telephone
1974	k N Sinclair Walter J	R. L. Polk Co.
	h N Dunbar Roger F	R. L. Polk Co.
	g Bermoud Roger W	R. L. Polk Co.
	e N Meisner Greg F N Clearwater Ronald	R. L. Polk Co.
	D N Seltzer Louis	R. L. Polk Co.
	c Mc Manus Colin	R. L. Polk Co.
	b Rowe Stephen	R. L. Polk Co.
	a N Murphy Agnes	R. L. Polk Co.
	j N Hickman Louis W	R. L. Polk Co.
1970	h Vacant apts 35h 35j	R. L. Polk & Co.
	g Roszell James D	R. L. Polk & Co.
	a Vacant apts 35a 35f	R. L. Polk & Co.

Saratoga Ave

36 Saratoga Ave

<u>Year</u>	<u>Uses</u>	<u>Source</u>
2014	VALLEY BUSINESS MANAGEMENT	EDR Digital Archive
2010	VALLEY BUSINESS MANAGEMENT	EDR Digital Archive

SARATOGA AVE

36 SARATOGA AVE

<u>Year</u>	<u>Uses</u>	<u>Source</u>
2001	BORDERL 4 NE	Haines Company, Inc.
1996	BORDERLINE	Pacific Bell
1991	Bookcase The	PACIFIC BELL WHITE PAGES
1986	Bookcase The	Pacific Bell
1985	BOOKCASE THE	Pacific Bell
1980	Bookcase The	Pacific Telephone
1974	Jackson Edgar	R. L. Polk Co.
	f Anderson John F	R. L. Polk Co.
	g N s Lee Allan	R. L. Polk Co.
	h Yoshikawa Kim	R. L. Polk Co.
	j Alberson Hugh T	R. L. Polk Co.
	k N Quick Mike	R. L. Polk Co.
	e Demaria John	R. L. Polk Co.
	d N Mitchell Jerry	R. L. Polk Co.
	c N Van Gelder Raymond Jr	R. L. Polk Co.
	b N Vadelund Gerhard L	R. L. Polk Co.
	a Bohlen Barbara	R. L. Polk Co.
	Venture Out In American Inc recreation vechicles	R. L. Polk Co.
	Alpine Glass Co	R. L. Polk Co.
1970	a Vacant apts 36a 361	R. L. Polk & Co.
	Alpine Glass Co	R. L. Polk & Co.
	JACKSON EDGAR	R. L. Polk & Co.
	JACKSON EDGAR	Pacific Telephone

37 SARATOGA AVE

<u>Year</u>	<u>Uses</u>	<u>Source</u>
1974	a N Wertzenberger John J Jr	R. L. Polk Co.
	b N Hal Craig	R. L. Polk Co.
	c N Patriarca Michi	R. L. Polk Co.
	H N Broekema Richd Jr	R. L. Polk Co.
	e Eley Winifred	R. L. Polk Co.
	f N Rivers Clyde	R. L. Polk Co.
	g N Hayashi Hisatak	R. L. Polk Co.
	d N Peter Barbara M	R. L. Polk Co.
1970	a Vacant apt 37a 37h	R. L. Polk & Co.

38 SARATOGA AVE

<u>Year</u>	<u>Uses</u>	<u>Source</u>
1974	Ponsford Charles L	R. L. Polk Co.
	Associated Psychologist Of Santa Clara	R. L. Polk Co.
	a Mc Celland Harriet A	R. L. Polk Co.
	b N Hubert Louann	R. L. Polk Co.
	c N Dunn John T	R. L. Polk Co.
	d N Collins Brien	R. L. Polk Co.
	E N Siegel Irving	R. L. Polk Co.
	f N Leake Jane	R. L. Polk Co.
	g N Gingg Judy	R. L. Polk Co.
	h N Chapman Betty	R. L. Polk Co.
	j N Ekstrom C Jonelle	R. L. Polk Co.
	k N Kuzrian Lucille M	R. L. Polk Co.
1970	PONSFORD CHARLES L	R. L. Polk & Co.
	REAR JOHNSTON DOROTHE	R. L. Polk & Co.
	PONSFORD CHARLES L	Pacific Telephone
	REAR JOHNSTON DOROTHE	Pacific Telephone
	a Vacant apt 38a 381	R. L. Polk & Co.

40 SARATOGA AVE

<u>Year</u>	<u>Uses</u>	<u>Source</u>
1980	Jacobs Jas S	Pacific Telephone
1975	DEASY ROBT F U	Pacific Telephone
	NORTON JAMES S	Pacific Telephone
1974	f N Manning Forrest	R. L. Polk Co.
	g Sullivan Mary	R. L. Polk Co.
	b Huetter Beamar	R. L. Polk Co.
	h Martin Albert R	R. L. Polk Co.
	j Spano Salvatore R	R. L. Polk Co.
	c No Return	R. L. Polk Co.
	d N Caldwell Douglas L	R. L. Polk Co.
	e N Owen Victor H III	R. L. Polk Co.
	a Sledge Robt E	R. L. Polk Co.
	K N Roberts Mary G L N Westphal Ron	R. L. Polk Co.
1970	g Kimbrell Melvin	R. L. Polk & Co.

42 SARATOGA AVE

<u>Year</u>	<u>Uses</u>	<u>Source</u>
1974	Cal Western States Life Ins	R. L. Polk Co.

44 SARATOGA AVE

<u>Year</u>	<u>Uses</u>	<u>Source</u>
2001	PECKSleven	Haines Company, Inc.
1985	HOWARD THOS	Pacific Bell
1980	Kinney G W W	Pacific Telephone
	Folletti Robt	Pacific Telephone
	Faletta Thomas	Pacific Telephone
	Elliott D	Pacific Telephone
1974	Vacant	R. L. Polk Co.

Saratoga Ave

46 Saratoga Ave

<u>Year</u>	<u>Uses</u>	<u>Source</u>
2014	FOUR GUYS INCORPORATED	EDR Digital Archive
	TINKERS DAMN	EDR Digital Archive
2010	FOUR GUYS INCORPORATED	EDR Digital Archive
	TINKERS DAMN	EDR Digital Archive

SARATOGA AVE

46 SARATOGA AVE

<u>Year</u>	<u>Uses</u>	<u>Source</u>
2001	TINKERSDAMN	Haines Company, Inc.
	ATINKERS DAMN	Haines Company, Inc.
1996	A TINKERS DAMN	Pacific Bell
1991	A Tinkers Damn	PACIFIC BELL WHITE PAGES
1986	A Tinkers Damn	Pacific Bell
1985	TINKERS DAMN A	Pacific Bell
	A TINKERS DAMN	Pacific Bell
1980	ATinkers Damn	Pacific Telephone
	Tinkers Damn A	Pacific Telephone
1975	A TINKERS DAMN	Pacific Telephone
1974	A Tinkers Damn cocktail lounge	R. L. Polk Co.
1970	A Tinkers Damn cocktail lounge	R. L. Polk & Co.

008 SARATOGA AVE

<u>Year</u>	<u>Uses</u>	<u>Source</u>
1975	SHERMAN ROBT JR	Pacific Telephone

010 SARATOGA AVE

<u>Year</u> <u>Uses</u> <u>Source</u>

1975 GERALD LOUIS F JR Pacific Telephone

014 SARATOGA AVE

<u>Year</u> <u>Uses</u> <u>Source</u>

1975 MEDNICK ROXANNE Pacific Telephone

030 SARATOGA AVE

<u>Year</u> <u>Uses</u> <u>Source</u>

1975 TUCKER CHRISTOPHER Pacific Telephone

040 SARATOGA AVE

<u>Year</u> <u>Uses</u> <u>Source</u>

1975 SLEGOWSKI WALT Pacific Telephone

Saratoga Ave

315 Saratoga Ave

<u>Year</u> <u>Uses</u> <u>Source</u>

2014 PACIFIC BEDROOMS EDR Digital Archive
2010 PACIFIC BEDROOMS EDR Digital Archive

SARATOGA AVE

315 SARATOGA AVE

<u>Year</u> <u>Uses</u> <u>Source</u>

2000 BA NESJoan Haines & Company 1975 Carpet World Inc Pacific Telephone

319 SARATOGA AVE

YearUsesSource1986Suite LgPacific Bell

320 SARATOGA AVE

<u>Year</u> <u>Uses</u> <u>Source</u>

1980 California Land Title Co Pacific Telephone

325 SARATOGA AVE

<u>Year</u> <u>Uses</u> <u>Source</u>

2006 PACWATERBED Haines Company, Inc.
PAC SLEEP CENTER Haines Company, Inc.

<u>Year</u>	<u>Uses</u>	<u>Source</u>
2000	OSALOMONRena	Haines & Company
1996	PACIFIC WATERBED CO	Pacific Bell
1991	Yin Yang Waterbed Co	PACIFIC BELL WHITE PAGES
	PACIFIC WATERBED CO	PACIFIC BELL WHITE PAGES
1986	Yin Yang Waterbed Co	Pacific Bell
	PACIFIC WATERBED CO	Pacific Bell
1985	YIN YANG WATERBED CO	Pacific Bell
	PACIFIC WATERBED CO	Pacific Bell
1980	Saratoga	Pacific Telephone
	PACIFIC GAS & ELECTRIC COMPANY	Pacific Telephone
	Los Gatos	Pacific Telephone
	PACIFIC GAS & ELECTRIC COMPANY	Pacific Telephone
1975	Carpet City	Pacific Telephone

326 SARATOGA AVE

<u>Year</u>	<u>Uses</u>	<u>Source</u>
1980	CONTEMPO REALTY INC	Pacific Telephone

328 SARATOGA AVE

<u>Year</u>	<u>Uses</u>	Source
1980	Van Vleck Realtors	Pacific Telephone

Saratoga Ave

335 Saratoga Ave

<u>Year</u>	<u>Uses</u>	<u>Source</u>
2014	MANOUCHEHRIZAD ZIBA DDS	EDR Digital Archive
	BEAUTIFUL SMILE DENTAL	EDR Digital Archive
2010	BEAUTIFUL SMILE DENTAL	EDR Digital Archive
	HANNIBAL SALOMON	EDR Digital Archive
	ZAUTICA	EDR Digital Archive

SARATOGA AVE

335 SARATOGA AVE

<u>Year</u>	<u>Uses</u>	<u>Source</u>
2000	HIGH THAI RESTAURANT	Haines & Company
1996	HIGH THAI RESTAURANT	Pacific Bell
1985	SABATIRTIL S	Pacific Bell

340 SARATOGA AVE

<u>Year</u> <u>Uses</u> <u>Source</u>

1975 Boudreau Enterprises Pacific Telephone

342 SARATOGA AVE

<u>Year</u> <u>Uses</u> <u>Source</u>

1970 Coin & Stamp Mart R. L. Polk & Co.

Saratoga Ave

344 Saratoga Ave

<u>Year</u> <u>Uses</u> <u>Source</u>

2014 PARIS EYEBROW DESIGN EDR Digital Archive

SARATOGA AVE

344 SARATOGA AVE

<u>Year</u>	<u>Uses</u>	<u>Source</u>
1975	Vacant	Pacific Telephone
1970	Lawyers Title Insurance Corp	R. L. Polk & Co.
1966	BRENTWOOD MORTGAGE CORP INVESTMENT BANKERS	R. L. Polk & Co.

Saratoga Ave

345 Saratoga Ave

<u>Year</u>	<u>Uses</u>	<u>Source</u>
2014	SALAS GROUP INC	EDR Digital Archive
	BLUE DOT MOTORS	EDR Digital Archive
	Z CARZ AUTO CENTER	EDR Digital Archive
	STEADFAST MOTORS	EDR Digital Archive
2010	STEADFAST MOTORS	EDR Digital Archive
	Z CARZ AUTO CENTER	EDR Digital Archive
	SALAS GROUP INC	EDR Digital Archive
	SALAS GROUP	EDR Digital Archive

SARATOGA AVE

345 SARATOGA AVE

<u>Year</u>	<u>Uses</u>	<u>Source</u>
2006	SALAS GROUP	Haines Company, Inc.
	SALAS GROUP	Haines Company, Inc.

<u>Year</u>	<u>Uses</u>	<u>Source</u>
2000	A 11 BENZ	Haines & Company
1996	REAR A 1 BENZ	Pacific Bell
	A SILICON VALLEY AUTO EXCLUSIVELY VOLVO	Pacific Bell
1991	Car Store The	PACIFIC BELL WHITE PAGES
1986	California Motors	Pacific Bell
	JTSales	Pacific Bell
1985	AUTO SARATOGA	Pacific Bell
	J T SALES	Pacific Bell

346 SARATOGA AVE

<u>Year</u>	<u>Uses</u>	<u>Source</u>
2006	LEEMAY	Haines Company, Inc.
	ALLSTATE INS CO	Haines Company, Inc.
2000	ALLSTATEINSSALES	Haines & Company
	LEE MAY	Haines & Company
	MAINSTREETACINC	Haines & Company
1975	Vacant	Pacific Telephone
1970	Mutual Service Insurance Co	R. L. Polk & Co.

348 SARATOGA AVE

<u>Year</u>	<u>Uses</u>	<u>Source</u>
2000	DUDLEYDENNIS	Haines & Company
	STATE FARM INS AGNT	Haines & Company
1996	DUDLEY DENNIS	Pacific Bell
1991	Corner Of Camden & Branham	PACIFIC BELL WHITE PAGES
	State Farm Insurance Cos Contd Agent Offices Contd San Jose Contd	PACIFIC BELL WHITE PAGES
1986	DUDLEY DENNIS ins agt	Pacific Bell
	State Farm Insurance Cos	Pacific Bell
1985	STATE FARNT LNSTIRANCN COS	Pacific Bell
	STATE FARNT LNSTIRANCN COS	Pacific Bell
	DUDLEY DENNIS INS AGT T	Pacific Bell
	FRENCH BOB INSAGT	Pacific Bell
1980	French Bob ins agt	Pacific Telephone
	Boudreau Elmer S	Pacific Telephone
	State Farm Insurance Cos Con Vd Agent Offices Contd San Jose	Pacific Telephone
	State Farm Insurance Cos Con Vd Agent Offices Contd San Jose	Pacific Telephone
1975	Boudreau Bookkeeping & Tax Service	Pacific Telephone

<u>Year</u>	<u>Uses</u>	<u>Source</u>
1975	Cochran Gene M & Co bkpg serv	Pacific Telephone
	State Farm Insurance Co	Pacific Telephone
1970	Boudreau Bookkeeping & Tax Service	R. L. Polk & Co.
	State Farm Insurance Co	R. L. Polk & Co.

Saratoga Ave

350 Saratoga Ave

<u>Year</u>	<u>Uses</u>	<u>Source</u>
2014	PARAMOUNT TUMBLING & ACRO	EDR Digital Archive
2010	STATECO INC	EDR Digital Archive
	PARAMOUNT TUMBLING & ACRO	EDR Digital Archive

SARATOGA AVE

350 SARATOGA AVE

<u>Year</u>	<u>Uses</u>	<u>Source</u>
2000	STATECOINS SERVICE	Haines & Company
1996	STATECO INSURANCE SERVICES	Pacific Bell
1991	White And Myattsee Berman L Associates Insurance Services Incorporated	PACIFIC BELL WHITE PAGES
	White Johnny	PACIFIC BELL WHITE PAGES
	STATECO BERMAN ASSOCIATES INSURANCESERVICES	PACIFIC BELL WHITE PAGES
	La Crbix Rotrt Insurance	PACIFIC BELL WHITE PAGES
	Insurance Replacement Services	PACIFIC BELL WHITE PAGES
1986	Stateco insurance Agencies	Pacific Bell
	FARMERS INSURANCE GROUP Contd Agents Contd Santa Clara	Pacific Bell
	Main Ofc	Pacific Bell
1985	STATECO INSURANCE AGENCIES	Pacific Bell
	FARMERS INSURANCE GROUP BRANCH CLAIMS OFFICE	Pacific Bell
1975	Center	Pacific Telephone
	First National Bank Auto Lease	Pacific Telephone
1970	Blue Chip Stamp Redemption Center	R. L. Polk & Co.

Saratoga Ave

360 Saratoga Ave

<u>Year</u>	<u>Uses</u>	<u>Source</u>
2014	ROCK BAR	EDR Digital Archive
	NYC FOOD & BEVERAGE LLC	EDR Digital Archive
2010	IMPERIUM SEC SPECIALISTS LLC	EDR Digital Archive
	GFJ ENTERPRICES	EDR Digital Archive
	GARDEN CITY INC	EDR Digital Archive

SARATOGA AVE

360 SARATOGA AVE

<u>Year</u>	<u>Uses</u>	<u>Source</u>
1991	GARDEN CITY THE	PACIFIC BELL WHITE PAGES
1986	GARDEN CITY THE restrnt	Pacific Bell
	GARDEN CITY THE CRDRM	Pacific Bell
	GARDEN CITY THE crdrm	Pacific Bell
	GARDEN CITY THE crdrm	Pacific Bell
1985	GARDEN CITY THERESTRNT	Pacific Bell
	GARDELN CITY THE CRD SO	Pacific Bell
1980	Garden City The restmt	Pacific Telephone
	GARDEN CITY THE crd rm	Pacific Telephone

370 SARATOGA AVE

<u>Year</u>	<u>Uses</u>	<u>Source</u>
1991	CABARET	PACIFIC BELL WHITE PAGES
1986	CABARET	Pacific Bell
1985	CABARET	Pacific Bell
1980	CABARET	Pacific Telephone

2109 SARATOGA AVE

<u>Year</u>	<u>Uses</u>	<u>Source</u>
1975	Z 203Hopkins B	Pacific Telephone
	Harwich Greg	Pacific Telephone
	Z 205Mc Intosh Neil	Pacific Telephone
	Z 206 Moulton Kenneth L	Pacific Telephone
	Z 207 Vacant	Pacific Telephone
	Z 208 Castle J	Pacific Telephone
	Z 209Smith Lennea	Pacific Telephone

<u>Year</u>	<u>Uses</u>	<u>Source</u>
1975	Z 301Jurow Ivan	Pacific Telephone
	Z 302 Cameron Dan I B	Pacific Telephone
	Z 303Lopez Steve	Pacific Telephone
	Z 304Nelson R T	Pacific Telephone
	Z 305 Wempe Ruth	Pacific Telephone
	Z 306 Hallmark Richd G	Pacific Telephone
	Z 307Resch Debbie	Pacific Telephone
	Z 308James Richd D	Pacific Telephone
	Z 309Yamamoto Victor	Pacific Telephone
	Z 202 Sumner Robt P	Pacific Telephone
	Z 201 Tidwell J	Pacific Telephone
	Z 204 Lyden E	Pacific Telephone

3560 SARATOGA AVE

<u>Year</u>	<u>Uses</u>	<u>Source</u>
2006	STATECO	Haines Company, Inc.
	INSURANCE	Haines Company, Inc.
	SERVICES	Haines Company, Inc.

7458 SARATOGA AVE

<u>Year</u>	<u>Uses</u>	<u>Source</u>
1975	Lohr Turgen Development Ofc	Pacific Telephone

10320 SARATOGA AVE

<u> Year</u>	<u>Uses</u>	<u>Source</u>
1970	Cockerham Clyde E	R. L. Polk & Co.

10345 SARATOGA AVE

<u>Year</u>	<u>Uses</u>	<u>Source</u>
1970	Hirai S	R. L. Polk & Co.

10375 SARATOGA AVE

<u> Year</u>	<u>Uses</u>	Source
1970	Iriss Flowers	R. L. Polk & Co.

10710 SARATOGA AVE

<u>Year</u>	<u>Uses</u>	<u>Source</u>
1970	Hansen Mary Mrs	R. L. Polk & Co.

10810 SARATOGA AVE

<u>Year</u> <u>Uses</u> <u>Source</u>

1970 Vacant R. L. Polk & Co.

10830 SARATOGA AVE

<u>Year</u> <u>Uses</u> <u>Source</u>

1970 Seifert Minnie Mrs R. L. Polk & Co. Schiestl Henry J R. L. Polk & Co.

10918 SARATOGA AVE

<u>Year</u> <u>Uses</u> <u>Source</u>

1975 Vacant Pacific Telephone
 1970 Sunzeri Anthony G R. L. Polk & Co.

10976 SARATOGA AVE

<u>Year</u> <u>Uses</u> <u>Source</u>

1975 Neilson Al Pacific Telephone
 1970 No Return R. L. Polk & Co.

10977 SARATOGA AVE

<u>Year</u> <u>Uses</u> <u>Source</u>

1970 Rose Glass Co R. L. Polk & Co.

11030 SARATOGA AVE

<u>Year</u> <u>Uses</u> <u>Source</u>

1970 Naves Texaco Service R. L. Polk & Co.

11050 SARATOGA AVE

<u>Year</u> <u>Uses</u> <u>Source</u>

1970 Wilhelm A Interiors int dec R. L. Polk & Co.

11060 SARATOGA AVE

<u>Year</u> <u>Uses</u> <u>Source</u>

1970 La Donna Beauty Salon R. L. Polk & Co.

11070 SARATOGA AVE

<u>Year</u> <u>Uses</u> <u>Source</u>

1970 Vacant R. L. Polk & Co.

11110 SARATOGA AVE

<u>Year</u> <u>Uses</u> <u>Source</u>

1970 Burger Pit restr R. L. Polk & Co.

11150 SARATOGA AVE

<u>Year</u> <u>Uses</u> <u>Source</u>

1970 Dicks Super Market R. L. Polk & Co.

11270 SARATOGA AVE

<u>Year</u> <u>Uses</u> <u>Source</u>

1970 Maple Leaf Wash & Dry launderette R. L. Polk & Co.

11516 SARATOGA AVE

<u>Year</u> <u>Uses</u> <u>Source</u>

1970 Vacant R. L. Polk & Co.

11518 SARATOGA AVE

<u>Year</u> <u>Uses</u> <u>Source</u>

1970 Vacant R. L. Polk & Co.

11520 SARATOGA AVE

<u>Year</u> <u>Uses</u> <u>Source</u>

1970 Vacant R. L. Polk & Co.

11522 SARATOGA AVE

<u>Year</u> <u>Uses</u> <u>Source</u>

1970 Vacant R. L. Polk & Co.

11528 SARATOGA AVE

<u>Year</u> <u>Uses</u> <u>Source</u>

1970 Vacant R. L. Polk & Co.

11530 SARATOGA AVE

<u>Year</u> <u>Uses</u> <u>Source</u>

1970 Vacant R. L. Polk & Co.

11534 SARATOGA AVE

<u>Year</u> <u>Uses</u> <u>Source</u>

1970 Vacant R. L. Polk & Co.

11538 SARATOGA AVE

<u>Year</u> <u>Uses</u> <u>Source</u>

1970 Vacant R. L. Polk & Co.

11540 SARATOGA AVE

<u>Year</u> <u>Uses</u> <u>Source</u>

1970 Vacunt R. L. Polk & Co.

11600 SARATOGA AVE

<u>Year</u> <u>Uses</u> <u>Source</u>

1970 Cochren Charles S R. L. Polk & Co.

11610 SARATOGA AVE

<u>Year</u> <u>Uses</u> <u>Source</u>

1970 Blackstone Hollis D R. L. Polk & Co.

11620 SARATOGA AVE

<u>Year</u> <u>Uses</u> <u>Source</u>

1970 Maggi Frank R R. L. Polk & Co.

11630 SARATOGA AVE

<u>Year</u> <u>Uses</u> <u>Source</u>

1970 Dobanham Nate C R. L. Polk & Co.

11640 SARATOGA AVE

<u>Year</u> <u>Uses</u> <u>Source</u>

1970 Casey Edw R. L. Polk & Co.

11650 SARATOGA AVE

<u>Year</u> <u>Uses</u> <u>Source</u>

1970 Vacant R. L. Polk & Co.

11660 SARATOGA AVE

Year Uses Source

1970 Vacant R. L. Polk & Co.

SARATOGA AVE S

1 SARATOGA AVE S

<u>Year</u> <u>Uses</u> <u>Source</u>

1975 MARSH ELISHA S Pacific Telephone

342 SARATOGA AVE S

<u>Year</u> <u>Uses</u> <u>Source</u>

1966 MONEY MINT NUMISMATION R. L. Polk & Co.

345 SARATOGA AVE S

YearUsesSource1986Tsukushi Ken Physical Therapy IncPacific Bell1966VACANTR. L. Polk & Co.

348 SARATOGA AVE S

YearUsesSource1966STATE FARM INSURANCE INSR. L. Polk & Co.WADDELL & REED INC UNDWRTRSR. L. Polk & Co.

350 SARATOGA AVE S

YearUsesSource1966BLUE CHIP STAMP REDEMPTION
CENTERR. L. Polk & Co.

SARATOSA AVE

348 SARATOSA AVE

YearUsesSource1991DUDLEY DENNIS ins agtPACIFIC BELL WHITE PAGES

STEVENS CREEK BLVD

3710 STEVENS CREEK BLVD

<u>Year</u>	<u>Uses</u>	<u>Source</u>
2006	GOLDENWEST	Haines Company, Inc.
	MOTORS	Haines Company, Inc.
	HOUSE OF IMPORTS	Haines Company, Inc.
1996	BAY EXPRESS	Pacific Bell
1991	FRONTIER RENT A CAR	PACIFIC BELL WHITE PAGES
	Frontier Rent A Car	PACIFIC BELL WHITE PAGES
	FRONTIER RENT-A-CAR	PACIFIC BELL WHITE PAGES
	PAUL S AUTO SALES	PACIFIC BELL WHITE PAGES
	Pauls Auto Sales	PACIFIC BELL WHITE PAGES
1985	PAUL S AUTO SALES	Pacific Bell
1980	K & H Auto Sales	Pacific Telephone
1975	ST CLAIRE PARAGON CAR LEASING	Pacific Telephone
	SOUTHWEST LEASING CORP	Pacific Telephone
	PARAGON ST CLAIRE CAR LEASING	Pacific Telephone
	OXFORD LEASE AUTO PLAN INC	Pacific Telephone
	Town & Country Motors	Pacific Telephone
1970	Camper Town Inc campers sis & serv	R. L. Polk & Co.
	Motorama autos	R. L. Polk & Co.

Stevens Creek Blvd

3732 Stevens Creek Blvd

<u>Year</u>	<u>Uses</u>	<u>Source</u>
2014	LOBITO INC	EDR Digital Archive
	LEWIS PREOWNED ADVANTAGE	EDR Digital Archive
	AUTOTRACK INC	EDR Digital Archive
	LEWIS AUTOMOTIVE FAMILY	EDR Digital Archive
2010	LEWIS AUTOMOTIVE FAMILY	EDR Digital Archive
	AHMADI EDDIE	EDR Digital Archive
	G & N GOLDEN INC	EDR Digital Archive
	LOBITO INC	EDR Digital Archive

STEVENS CREEK BLVD

3732 STEVENS CREEK BLVD

<u>Year</u>	<u>Uses</u>	<u>Source</u>
2006	GTIMPORTS	Haines Company, Inc.
1996	GOLDEN WEST MOTORS	Pacific Bell
	SOUTH BAY IMPORTS	Pacific Bell
1991	Stevens Creek Lamborghini	PACIFIC BELL WHITE PAGES
	STEVENS CREEK LAMBORGHINI	PACIFIC BELL WHITE PAGES
	STEVENS CREEK LOTUS	PACIFIC BELL WHITE PAGES
1986	STEVENS CREEK EUROPEAN	Pacific Bell
	STEVENS CREEK EUROPEAN	Pacific Bell
	BMW Audi Wholesale	Pacific Bell
1985	STEVENS CREEK EUROPEAN BMW- AUDI-WHOLESALE	Pacific Bell
1975	SIMPSON MOTORS	Pacific Telephone
	Nelsons Trailer Sales camper als	Pacific Telephone
1957	HERSHEY DALE R	Pacific Telephone
	SINK SAM! B	Pacific Telephone

3735 STEVENS CREEK BLVD

<u>Year</u>	<u>Uses</u>	<u>Source</u>
1970	Aldos Bottle Shop liquors	R. L. Polk & Co.

Stevens Creek Blvd

3738 Stevens Creek Blvd

<u>Year</u>	<u>Uses</u>	<u>Source</u>
2014	PRIVE MOTORS	EDR Digital Archive
	STEVENS CREEK PREOWNED	EDR Digital Archive

STEVENS CREEK BLVD

3738 STEVENS CREEK BLVD

<u>Year</u>	<u>Uses</u>	<u>Source</u>
1996	PHILLI PS MOTORSM	Pacific Bell
1975	Simpson Motors used	Pacific Telephone
1970	Vacant	R. L. Polk & Co.

3741 STEVENS CREEK BLVD

<u>Year</u>	<u>Uses</u>	<u>Source</u>
1975	NATIONAL TV	Pacific Telephone
1970	National Radio & Television sis & reprs	R. L. Polk & Co.

Stevens Creek Blvd

3744 Stevens Creek Blvd

<u>Year</u>	<u>Uses</u>	<u>Source</u>
2014	SLAVICH JEFF	EDR Digital Archive
2010	TIRES UNLIMITED SILICON VALLEY	EDR Digital Archive

STEVENS CREEK BLVD

3744 STEVENS CREEK BLVD

<u>Year</u>	<u>Uses</u>	<u>Source</u>
2006	JUSTTIRES	Haines Company, Inc.
1996	DISCOUNT TIRE CENTERS I	Pacific Bell
1991	San Jose	PACIFIC BELL WHITE PAGES
	Discount Tire Centers	PACIFIC BELL WHITE PAGES
	DISCOUNT TIRE CENTERS	PACIFIC BELL WHITE PAGES
1985	CHUCK S TIRE SERVICE	Pacific Bell
1975	Bay Area Tire Inc	Pacific Telephone
	BAY AREA TIRE INC	Pacific Telephone
1970	Bay Area Tire Inc	R. L. Polk & Co.
1957	GREVSTAD A P R	Pacific Telephone

3745 STEVENS CREEK BLVD

<u>Year</u> <u>Uses</u> <u>Source</u>

1975 A-1 VACUUM & SEWING Pacific Telephone

3749 STEVENS CREEK BLVD

<u>Year</u> <u>Uses</u> <u>Source</u>

1963 Amer Beauty Coiffures Pacific Telephone
Wigs Galore Pacific Telephone

The American Beauty Pacific Telephone

3751 STEVENS CREEK BLVD

<u>Year</u> <u>Uses</u> <u>Source</u>

1957 MORRILL A B Pacific Telephone

3752 STEVENS CREEK BLVD

<u>Year</u> <u>Uses</u> <u>Source</u>

1957 STALTERI GERMAINE MRS Pacific Telephone

3758 STEVENS CREEK BLVD

<u>Year</u> <u>Uses</u> **Source** 1991 PACIFIC BELL WHITE PAGES Jims Family Restaurant PACIFIC BELL WHITE PAGES JIM S FAMILY RESTAURANT Pacific Bell 1985 JIM S FAMILY RESTAURANT 1975 **COLONIAL STEAK HOUSE** Pacific Telephone Pacific Telephone Theodores Steak House THEODORE S STEAK HOUSE Pacific Telephone R. L. Polk & Co. 1970 Colonial Steak House

3766 STEVENS CREEK BLVD

<u>Year</u>	<u>Uses</u>	<u>Source</u>
1991	NEWORLD FITNESS INC	PACIFIC BELL WHITE PAGES
	Neworld Fitness Inc	PACIFIC BELL WHITE PAGES
1986	Bay Area Fitness	Pacific Bell
1985	BAY AREA FITNESS	Pacific Bell
1975	NAUTICAL ENVIRONMENTS	Pacific Telephone
	Nautical Environments waterbed als	Pacific Telephone
1970	Critt Co Trophies	R. L. Polk & Co.
1957	SUN VALLEY REALTY	Pacific Telephone

3767 STEVENS CREEK BLVD

<u>Year</u>	<u>Uses</u>	<u>Source</u>
1957	DEVINE KENNETH D ANIMAL CLINIC THE	Pacific Telephone
	ANIMAL CLINIC THE	Pacific Telephone
	HESS WM ANML CINIC THE	Pacific Telephone

Stevens Creek Blvd

3777 Stevens Creek Blvd

<u>Year</u>	<u>Uses</u>	<u>Source</u>
2014	ART SHU INC	EDR Digital Archive
	LAM & ASSOCIATES APPRAISALS	EDR Digital Archive
	CENTRAL COMPUTERS INC	EDR Digital Archive
	RISING TIME INTERNATIONAL	EDR Digital Archive
	VMK DESIGN GROUP	EDR Digital Archive
	BGAI	EDR Digital Archive
	ALEARN	EDR Digital Archive
	SAN MATEO MALL LLC	EDR Digital Archive
	AVALANI PLACE LLC	EDR Digital Archive
	HALVORSON MODEL MANAGEMENT	EDR Digital Archive
	SILICON VALLEY ACUPUNCTURE	EDR Digital Archive
	DI LORENZO DONNA	EDR Digital Archive
	CENTRAL PROPERTIES	EDR Digital Archive
2010	ONE SHOT RE & MRTG INC	EDR Digital Archive
	SILICON VALLEY ACUPUNCTURE	EDR Digital Archive
	CENTRAL PROPERTIES	EDR Digital Archive
	DI LORENZO DONNA	EDR Digital Archive
	RISING TIME INTERNATIONAL	EDR Digital Archive
	MCFERON INSURANCE SERVICES	EDR Digital Archive
	MAGGLE BUSINESS CORPORATION	EDR Digital Archive
	AVALANI PLACE LLC	EDR Digital Archive
	CINEDOR PICTURES	EDR Digital Archive
	QIN & CO INC	EDR Digital Archive
	SONIC TRAINING	EDR Digital Archive
	FALAFEL SOFTWARE	EDR Digital Archive
	PRIVE MOTORS	EDR Digital Archive
	ADDIS AUTOS	EDR Digital Archive
	JIAO HEALTHCARE INC	EDR Digital Archive
	LONG HEALTH INC	EDR Digital Archive

<u>Year</u>	<u>Uses</u>	<u>Source</u>
2010	GLOBAL IMPORTS	EDR Digital Archive
	ASPEN NETWORKS INC	EDR Digital Archive
	LIBERTY TAX SETVICE	EDR Digital Archive
	OPEN COUNTRY INC	EDR Digital Archive
	FORTE CONNECTIONS INC	EDR Digital Archive
	CENTRAL COMPUTERS INC	EDR Digital Archive
	VMK DESIGN GROUP	EDR Digital Archive
	BGAI	EDR Digital Archive
	LAM & ASSOCIATES APPRAISALS	EDR Digital Archive
	ART SHU INC	EDR Digital Archive
	ECOMMERCE PATH CO INC	EDR Digital Archive

STEVENS CREEK BLVD

3777 STEVENS CREEK BLVD

<u>Year</u>	<u>Uses</u>	Source
2001	TELESYNERGY	Haines Company, Inc.
	OMNISECURECOM	Haines Company, Inc.
	LINUXCONSULTING	Haines Company, Inc.
	EMVIX	Haines Company, Inc.
	AEIHERWORKS	Haines Company, Inc.
	A PLUS FLASH	Haines Company, Inc.
	YEUNGSaulun YOKOGAWADIGITAL	Haines Company, Inc.
1996	320 CAPELLA MICROSYSTEMS INC	Pacific Bell
	320 CAPELLA MICROSYSTEMS INC	Pacific Bell
	AETHERWORKS	Pacific Bell
	CENTRAL COMPUTER SYSTEMS INC	Pacific Bell
1991	Santana Drewitz Yank & Preston attys	PACIFIC BELL WHITE PAGES
	KATZEN SIMON ATTY	PACIFIC BELL WHITE PAGES
	MAC MORRIS JOHN ATTY	PACIFIC BELL WHITE PAGES
	SANTANA DREWITZ YANK & PRESTON ATTYS	PACIFIC BELL WHITE PAGES
	UECKER TIMOTHY ATTY	PACIFIC BELL WHITE PAGES
	CALIFORNIA	PACIFIC BELL WHITE PAGES
	For Members Only	PACIFIC BELL WHITE PAGES
	CALIFORNIA	PACIFIC BELL WHITE PAGES
	Claims Service Only	PACIFIC BELL WHITE PAGES
	Duc Jules Construction	PACIFIC BELL WHITE PAGES
	CALIFORN IA S TATE	PACIFIC BELL WHITE PAGES

<u>Year</u>	<u>Uses</u>	<u>Source</u>
1991	CLAIMS SERVICE ONLY	PACIFIC BELL WHITE PAGES
	CLARIDGE GROUP PERSONNEL SERVICES THE	PACIFIC BELL WHITE PAGES
	DUBER SECURITY INC	PACIFIC BELL WHITE PAGES
	DUC JULES CONSTRUCTION	PACIFIC BELL WHITE PAGES
1985	BEKINS MOVING & STORAGE	Pacific Bell
1982	BEKINS MOVING & STORAGE	Pacific Telephone
	San Jose Office	Pacific Telephone
	BEKINS MOVING & STORAGE	Pacific Telephone
1975	Bekins Moving & Storage	Pacific Telephone
	BEACON MOVING & STORAGE SEE BEKLNS MOVING & STORAGE	Pacific Telephone
	BEKINS MOVING & STORAGE	Pacific Telephone
1970	Bekins Moving & Storage	R. L. Polk & Co.
1963	Beacon Van & Storage Co	Pacific Telephone
	Bekins Van & Storage Co	Pacific Telephone

Stevens Creek Blvd

3780 Stevens Creek Blvd

<u>Year</u>	<u>Uses</u>	<u>Source</u>
2014	PEP BOYS MANNY MOE JACK OF CAL	EDR Digital Archive
2010	PEP BOYS MANNY MOE JACK OF CAL	EDR Digital Archive

STEVENS CREEK BLVD

3780 STEVENS CREEK BLVD

<u>Year</u>	<u>Uses</u>	<u>Source</u>
2006	SUPERCENTERS	Haines Company, Inc.
	AUTOMTV	Haines Company, Inc.
	PEP BOYS	Haines Company, Inc.
1996	PEP BOYS AUTOMOTIVE SUPERCENTERS	Pacific Bell
1991	KRAGEN AUTO WORKS	PACIFIC BELL WHITE PAGES
	KRAGE N AUTO W ORKS	PACIFIC BELL WHITE PAGES
1986	KRAGEN AUTO PARTS	Pacific Bell
1985	KRAGEN AUTO SUPPLY	Pacific Bell
1980	KRAGEN AUTO SUPPLY	Pacific Telephone
1975	Kragen Auto Supply	Pacific Telephone
1970	Kragen Auto Supply	R. L. Polk & Co.

Stevens Creek Blvd

3785 Stevens Creek Blvd

<u>Year</u>	<u>Uses</u>	<u>Source</u>
2014	SLEEP TRAIN INC	EDR Digital Archive
2010	SLEEP TRAIN INC	EDR Digital Archive

STEVENS CREEK BLVD

3785 STEVENS CREEK BLVD

<u>Year</u>	<u>Uses</u>	<u>Source</u>
2001	MUSIC BLOCKBUSTER	Haines Company, Inc.
	WHEREHOUSE	Haines Company, Inc.
1996	BLOCKBUSTER MUSIC	Pacific Bell
1991	MUSIC PLUS STORE	PACIFIC BELL WHITE PAGES
	Music Plus Store	PACIFIC BELL WHITE PAGES
1986	GRAND AUTO	Pacific Bell
	STORES prts & supis	Pacific Bell
	GRAND AUTO	Pacific Bell
	Santa Clara	Pacific Bell
	GRAND AUTO	Pacific Bell
1985	GRAND AUTO STORES PRTS & SUPIS SUNNYVALE	Pacific Bell
1982	Santa Clara	Pacific Telephone
	GRAND AUTO STORES	Pacific Telephone
1975	GRAND AUTO STORES PRTS & SUPLS	Pacific Telephone

Stevens Creek Blvd

3787 Stevens Creek Blvd

<u>Year</u>	<u>Uses</u>	<u>Source</u>
2014	Q NAILS	EDR Digital Archive
	LIM & MYUNG INVESTMENT INC	EDR Digital Archive
	COFFEE FACTORY INC	EDR Digital Archive
	ALASIA INC	EDR Digital Archive
	YUMI YOGURT I	EDR Digital Archive
2010	YUMI YOGURT I	EDR Digital Archive
	ALASIA INC	EDR Digital Archive
	COFFEE FACTORY INC	EDR Digital Archive
	LIM & MYUNG INVESTMENT INC	EDR Digital Archive
	Q NAILS	EDR Digital Archive

STEVENS CREEK BLVD

3787 STEVENS CREEK BLVD

<u>Year</u>	<u>Uses</u>	<u>Source</u>
2001	DRYCLEAN 4 U	Haines Company, Inc.
	YUMI YOGURT	Haines Company, Inc.
	CELLULAR	Haines Company, Inc.
	CELLULAR ONE	Haines Company, Inc.
	AUTHORIZED DEALER COFFEE FACTORY	Haines Company, Inc.
1996	101 DRYCLEAN 4 U	Pacific Bell
	102 YUMIYOGURT	Pacific Bell
	103 CELLULAR CONNECTION INC	Pacific Bell
	104 COFFEE FACTORY	Pacific Bell
1991	Dryclean USA	PACIFIC BELL WHITE PAGES
	AUTO PHILE THE	PACIFIC BELL WHITE PAGES
	FOTO MASTER	PACIFIC BELL WHITE PAGES
	DRYCLEAN-US A	PACIFIC BELL WHITE PAGES
	AUTO-PHILE THE	PACIFIC BELL WHITE PAGES

3791 STEVENS CREEK BLVD

<u>Year</u>	<u>Uses</u>	<u>Source</u>
1975	PACIFIC STEREO	Pacific Telephone

3796 STEVENS CREEK BLVD

<u>Year</u>	<u>Uses</u>	<u>Source</u>
1991	BE RRY BOB PIAN O ORGAN W ORLD	PACIFIC BELL WHITE PAGES
	BERRY BOB PIANO ORGAN WORLD	PACIFIC BELL WHITE PAGES
1986	BERRY BOB PIANO ORGAN WORLD	Pacific Bell
1980	BERRY BOB PIANO ORGAN WORLD	Pacific Telephone
	A 88 Piano Tuning & Repair	Pacific Telephone
1975	TOP FURNITURE CO	Pacific Telephone
	Top Furniture Co Inc	Pacific Telephone
1970	Top Furniture Co Inc	R. L. Polk & Co.
1963	Top Furniture Co	Pacific Telephone
1957	HOME FURNITURE CO	Pacific Telephone

3800 STEVENS CREEK BLVD

<u>Year</u>	<u>Uses</u>	<u>Source</u>
1957	PETERSON ISAAC	Pacific Telephone

3805 STEVENS CREEK BLVD

<u>Year</u> <u>Uses</u> <u>Source</u>

1957 LOUIS AUTO SALES Pacific Telephone

Stevens Creek Blvd

3806 Stevens Creek Blvd

<u>Year</u>	<u>Uses</u>	<u>Source</u>
2014	FAST AUTO & PAYDAY LOANS INC	EDR Digital Archive
2010	FAST AUTO & PAYDAY LOANS INC	EDR Digital Archive

STEVENS CREEK BLVD

3806 STEVENS CREEK BLVD

<u>Year</u>	<u>Uses</u>	<u>Source</u>
2006	SERVICE RENT A	Haines Company, Inc.
	CAR INC	Haines Company, Inc.
1991	NETRO PHILLIP G	PACIFIC BELL WHITE PAGES
	VALCOM COMPUTER CENTER	PACIFIC BELL WHITE PAGES
	Valcom Computer Center	PACIFIC BELL WHITE PAGES
	Netro Phillip G	PACIFIC BELL WHITE PAGES
	Netsys	PACIFIC BELL WHITE PAGES
1986	COMPU GUYS	Pacific Bell
	Santa Clara	Pacific Bell
	HOME SAVINGS OF AMERICA	Pacific Bell
1985	COMPU GUYS	Pacific Bell
	HOME SAVINGS OF AMERICA	Pacific Bell
1980	All Star Leasing	Pacific Telephone
	All Star Rent A Car	Pacific Telephone
1975	Castle Mountain	Pacific Telephone
	CASTLE MOUNTAIN LEASE INC	Pacific Telephone
1970	Burger Ville restr	R. L. Polk & Co.

3815 STEVENS CREEK BLVD

<u>Year</u>	<u>Uses</u>	<u>Source</u>
1957	GROWER S EXCHANGE PRODUCE	Pacific Telephone

3825 STEVENS CREEK BLVD

<u>Year</u>	<u>Uses</u>	<u>Source</u>
1963	Fairway Motors	Pacific Telephone

Stevens Creek Blvd

3828 Stevens Creek Blvd

<u>Year</u> <u>Uses</u>	<u>Source</u>
-------------------------	---------------

2014 RADIOSHACK EDR Digital Archive

STEVENS CREEK BLVD

3828 STEVENS CREEK BLVD

<u>Year</u>	<u>Uses</u>	<u>Source</u>
2006	RAD 11 SHACK	Haines Company, Inc.
1996	RADIOSHACK A DIVISION OF TANDY CORP	Pacific Bell

Stevens Creek Blvd

3830 Stevens Creek Blvd

<u>Year</u>	<u>Uses</u>	<u>Source</u>
2014	SUPER BUFFET AT SAN JOSE INC	EDR Digital Archive
	SJ KING BUFFET INC	EDR Digital Archive
2010	SUPER BUFFET AT SANJSE INC	EDR Digital Archive
	SJ KING BUFFET INC	EDR Digital Archive

STEVENS CREEK BLVD

3830 STEVENS CREEK BLVD

<u>Year</u>	<u>Uses</u>	<u>Source</u>
2006	SUPER BUFFET AT	Haines Company, Inc.
	SANJSEINC	Haines Company, Inc.
1991	SQUEEZERS PIZZA FACTORY	PACIFIC BELL WHITE PAGES
	Mc Duffs Super Stores	PACIFIC BELL WHITE PAGES
	Squeezers	PACIFIC BELL WHITE PAGES
	Squeezers Pizza Factory	PACIFIC BELL WHITE PAGES
	MC DUFFS SUPER STORES	PACIFIC BELL WHITE PAGES
	SQUEEZERS	PACIFIC BELL WHITE PAGES
1986	Squeezers	Pacific Bell
	Squeezers Parties & Banquets	Pacific Bell
1980	COURTESY CHEVROLET	Pacific Telephone
1975	Reubens Plankhouse restr	Pacific Telephone
	REUBEN S PLANK HOUSE	Pacific Telephone
	PLANKHOUSE THE	Pacific Telephone

<u>Year</u>	<u>Uses</u>	<u>Source</u>
1975	FAR WEST SERVICES	Pacific Telephone
1970	Smorgas International restr	R. L. Polk & Co.
1963	BIG ALS GAS HOUSE OF SAN JOSE	Pacific Telephone
	GOURMET BAZAAR ENTERPRISES	Pacific Telephone
1957	ALL AMER MARKET	Pacific Telephone

3851 STEVENS CREEK BLVD

<u>Year</u>	<u>Uses</u>	<u>Source</u>
2001	BUDOETRENTA	Haines Company, Inc.
	X SARATOGAAV	Haines Company, Inc.
	TRUCK	Haines Company, Inc.

3875 STEVENS CREEK BLVD

<u>Year</u>	<u>Uses</u>	<u>Source</u>
1957	NORCO NURSERIES	Pacific Telephone

Stevens Creek Blvd

3888 Stevens Creek Blvd

<u>Year</u>	<u>Uses</u>	<u>Source</u>
2014	BANK OF WEST	EDR Digital Archive
	BANK OF WEST	EDR Digital Archive
2010	BANK OF WEST	EDR Digital Archive

STEVENS CREEK BLVD

3888 STEVENS CREEK BLVD

<u>Year</u>	<u>Uses</u>	<u>Source</u>
2006	BANKOFTHEWEST	Haines Company, Inc.
1996	BANK OF THE WEST	Pacific Bell
1991	BANKING OFFICES (CONTD)	PACIFIC BELL WHITE PAGES
	Stevens Creek Saratoga Office	PACIFIC BELL WHITE PAGES
	Banking Offices Contd San Jose Contd	PACIFIC BELL WHITE PAGES
1985	BANK OF THE WEST ADMINISTRATIVE DEPARTMENTS	Pacific Bell
1975	First National Bk Of San Jose The	Pacific Telephone
	FIRST-WILLOW OFFICE	Pacific Telephone
	West S J Ofc	Pacific Telephone
1970	First National Bank Of San Jose West	R. L. Polk & Co.
	Sj Ofc	R. L. Polk & Co.

Stevens Creek Blvd

3895 Stevens Creek Blvd

<u>Year</u>	<u>Uses</u>	<u>Source</u>
2014	MC DONALDS 10845 SANTA CLARA	EDR Digital Archive
2010	IYAMA CORPORATION	EDR Digital Archive

STEVENS CREEK BLVD

3895 STEVENS CREEK BLVD

GES
•

Stevens Creek Blvd

3896 Stevens Creek Blvd

<u>Year</u>	<u>Uses</u>	<u>Source</u>
2014	FORMULA ONE MOTORS INC	EDR Digital Archive
	HI VIEW ENTERPRISES INC	EDR Digital Archive
	Z AUTO SOUND	EDR Digital Archive
	AMS CAR STEREO INC	EDR Digital Archive
2010	AMS CAR STEREO INC	EDR Digital Archive
	HI VIEW ENTERPRISES INC	EDR Digital Archive
	Z AUTO SOUND	EDR Digital Archive
	THRIFTY CAR SALES SANTA CLARA	EDR Digital Archive
	SILICON VALLEY AUTO SALES INC	EDR Digital Archive
	EXPRESS RENT A CAR	EDR Digital Archive

STEVENS CREEK BLVD

3896 STEVENS CREEK BLVD

<u>Year</u>	<u>Uses</u>	<u>Source</u>
1996	STEREO HABITAT	Pacific Bell
1991	San Jose	PACIFIC BELL WHITE PAGES
	Hertz Used Car Sales Locations	PACIFIC BELL WHITE PAGES

<u>Year</u>	<u>Uses</u>	<u>Source</u>
1991	Hertz Rent A Car	PACIFIC BELL WHITE PAGES
	City Headquarters San Jose International Airprt	PACIFIC BELL WHITE PAGES
	Hertz Rent A Car	PACIFIC BELL WHITE PAGES
	San Jase	PACIFIC BELL WHITE PAGES
	Hertz Used Car Sales & Rentals	PACIFIC BELL WHITE PAGES
	HERTZ RENT A CAR	PACIFIC BELL WHITE PAGES
	HERTZ RENT A CAR	PACIFIC BELL WHITE PAGES
1985	HERTZ USED CAR SALES	Pacific Bell
1980	Hertz Used Car Sales	Pacific Telephone
1975	Pan American Motors used car sales	Pacific Telephone
1970	Nelsons Phillips 66 Service	R. L. Polk & Co.
1963	Zaknich A J serv stn	Pacific Telephone

3905 STEVENS CREEK BLVD

<u>Year</u>	<u>Uses</u>	<u>Source</u>
1963	Andys Place	Pacific Telephone
1957	HELEN S PLACE	Pacific Telephone
	PAMPALONE JOS HELEN S PLACE	Pacific Telephone

Stevens Creek Blvd

3910 Stevens Creek Blvd

<u>Year</u>	<u>Uses</u>	<u>Source</u>
2014	AMS CAR STEREO INC	EDR Digital Archive
2010	AMS CAR STEREO INC	EDR Digital Archive

STEVENS CREEK BLVD

3910 STEVENS CREEK BLVD

<u>Year</u>	<u>Uses</u>	<u>Source</u>
2006	CAR STEREO	Haines Company, Inc.
	COMPANY	Haines Company, Inc.
1996	CAR STEREO WAREHOUSE	Pacific Bell
1991	COMPANZ THE	PACIFIC BELL WHITE PAGES
	THE CAR STEREO COMPANY	PACIFIC BELL WHITE PAGES
	COMPANY THE	PACIFIC BELL WHITE PAGES
1986	COMPANY THE	Pacific Bell
	The Car Stereo Company	Pacific Bell
1985	CAR STEREO COMPANY THE	Pacific Bell

<u>Year</u>	<u>Uses</u>	<u>Source</u>
1985	THE CAR STEREO COMPANY	Pacific Bell
1980	Car Stereo Company	Pacific Telephone
1975	MOZART S MODERN CLASSIC AUTOMOBILES	Pacific Telephone
	Truck Center Sales	Pacific Telephone
1970	Varner Ward Leasing Co real eat	R. L. Polk & Co.
	Varner Ward Inc auto leasing	R. L. Polk & Co.

Stevens Creek Blvd

3911 Stevens Creek Blvd

<u>Year</u>	<u>Uses</u>	<u>Source</u>
2014	STEADFAST MOTORS LLC	EDR Digital Archive
	AIR CNNECTIONS PAGING CELLULAR	EDR Digital Archive
	HAVIJ INC	EDR Digital Archive
	ELSALON HAIRSTYLING	EDR Digital Archive
	CALIFORNIA AUTO	EDR Digital Archive
	DIVA OF LAJOLLA	EDR Digital Archive
	STANSBERRY STEVEN MBA CPA	EDR Digital Archive
	L C BUSINESS SYSTEMS	EDR Digital Archive
2010	LEONEX SYSTEMS INC	EDR Digital Archive
	READMORE SERVICES	EDR Digital Archive
	STANSBERRY STEVEN MBA CPA	EDR Digital Archive
	LUXURY FOR LESS	EDR Digital Archive
	CALIFORNIA AUTO	EDR Digital Archive
	BLUE DOT MOTORS INC	EDR Digital Archive
	LETS GET PERSONAL	EDR Digital Archive
	ELSALON HAIRSTYLING	EDR Digital Archive
	NEW WORLD INTERNATIONAL	EDR Digital Archive
	HAVIJ INC	EDR Digital Archive
	AIR CNNECTIONS PAGING CELLULAR	EDR Digital Archive
	DIVA OF LAJOLLA	EDR Digital Archive
	RZR MOTOR SPORT	EDR Digital Archive
	STEADFAST MOTORS LLC	EDR Digital Archive

STEVENS CREEK BLVD

3911 STEVENS CREEK BLVD

<u>Year</u>	<u>Uses</u>	<u>Source</u>
2001	BAYFAIRAUTO	Haines Company, Inc.

<u>Year</u>	<u>Uses</u>	<u>Source</u>
2001	STEREO BEEPERCITY	Haines Company, Inc.
	C AL RENTALS	Haines Company, Inc.
1996	101 BEEPER CITY	Pacific Bell
1991	BON GIORN O PHIUP DIAMND WH ILS IR	PACIFIC BELL WHITE PAGES
	CENTER POINT GROUP INC	PACIFIC BELL WHITE PAGES
	CENTERPOINT GROUP INC	PACIFIC BELL WHITE PAGES
	CIVITAF CORPORATION	PACIFIC BELL WHITE PAGES
	Center Point Group Inc	PACIFIC BELL WHITE PAGES
	Civitaf Corporation	PACIFIC BELL WHITE PAGES
1986	Johnson Randal Dr chirprctr	Pacific Bell
	Stateco insurance Agencies	Pacific Bell
	Claims Processing Center	Pacific Bell
	Stateco insurance Agencies	Pacific Bell
	Health Services	Pacific Bell
1985	STATECO INSURANCE AGENCIES	Pacific Bell
	STATECO INSURANCE AGENCIES	Pacific Bell
1975	STATE-ANZAC INSURANCE	Pacific Telephone
	STATEEO INSURANCE AGENCIES	Pacific Telephone
	VOLUNTEER STATE LIFE INSURANCE CO THE	Pacific Telephone
1970	Krysler Building Master Placement Agency b	R. L. Polk & Co.
	Vacant c	R. L. Polk & Co.
	Benevest Inc financial consultant	R. L. Polk & Co.
	Vacant h	R. L. Polk & Co.
3913 STE	VENS CREEK BLVD	
<u>Year</u>	<u>Uses</u>	<u>Source</u>

39

<u>Year</u>	<u>Uses</u>	<u>Source</u>
1957	LO S SALVAG & SUPPLY	Pacific Telephone
	ACME RUG & UPHOLSTERY CLEANERS	Pacific Telephone

3915 STEVENS CREEK BLVD

<u>Year</u>	<u>Uses</u>	<u>Source</u>
1957	AUTO-MART SALES	Pacific Telephone
3920 STI	EVENS CREEK BLVD	
<u>Year</u>	<u>Uses</u>	<u>Source</u>

1980 Car Store The Pacific Telephone 1975 Pacific Telephone California Imports

Page 67 5909614-5

Stevens Creek Blvd

3939 Stevens Creek Blvd

<u>Year</u>	<u>Uses</u>	<u>Source</u>
2014	STARVING MUSICIAN INCORPORATED	EDR Digital Archive
2010	AUTO FIRST FINANCIAL CORP	EDR Digital Archive
	SILICON VLY HMMER SANTA CLARA	EDR Digital Archive
	THRIFTY CAR SALES	EDR Digital Archive

STEVENS CREEK BLVD

3939 STEVENS CREEK BLVD

<u>Year</u>	<u>Uses</u>	<u>Source</u>
1996	OMID ORIENTAL RUGS	Pacific Bell
1991	CAMINO AUTO SERVICE CENTER	PACIFIC BELL WHITE PAGES
1986	CAMINO CAMPER	Pacific Bell
1985	CAMINO CAMPER	Pacific Bell
1975	CENTURY CHRYSLER PLYMOUTH INC	Pacific Telephone
	CENTAUR LEASING SANTA CLARA 24610	Pacific Telephone
	CENTURY CHRYSLER PLYMOUTH INC	Pacific Telephone
1970	Chrysler Plymouth Used Car Lot Stevens Creek Leasing autos	R. L. Polk & Co.
	Stevens Creek Chrysler Plymouth new car sis	R. L. Polk & Co.
1963	STEVENS CREEK CHRYSLER PLYMOUTH	Pacific Telephone

3940 STEVENS CREEK BLVD

<u>Year</u>	<u>Uses</u>	<u>Source</u>
2006	TIRE OUTLET	Haines Company, Inc.
	STORES	Haines Company, Inc.
1996	TIRE OUTLET STORES	Pacific Bell
1991	TIRE OUTLET STORES	PACIFIC BELL WHITE PAGES
	TIRE OUTLE T S TORE S	PACIFIC BELL WHITE PAGES
1986	Tire Outlet Stores	Pacific Bell
1985	TIRE OUTLET STORES	Pacific Bell
1980	TIRE OUTLET STORES	Pacific Telephone
1975	Tire Outlet Stores	Pacific Telephone
	TIRE OUTLET STORES	Pacific Telephone

Stevens Creek Blvd

3941 Stevens Creek Blvd

<u>Year</u> <u>Uses</u> <u>Source</u>

2010 BINGO INC EDR Digital Archive

STEVENS CREEK BLVD

3941 STEVENS CREEK BLVD

<u>Year</u> <u>Uses</u> <u>Source</u>

2001 MAGICTOUCHCAR Haines Company, Inc.

1996 C MAGIC TOUCH CAR WASH Pacific Bell

3980 STEVENS CREEK BLVD

<u>Year</u> <u>Uses</u> <u>Source</u>

2006 CONTAJNERSTORE Haines Company, Inc.

DESIGNWITH IN Haines Company, Inc.

THECONTAINER Haines Company, Inc.

REACH Haines Company, Inc.

STORE Haines Company, Inc.

3998 STEVENS CREEK BLVD

<u>Year</u> <u>Uses</u> <u>Source</u>

1970 Kemps Shell Service gas sta R. L. Polk & Co.

17164 STEVENS CREEK BLVD

<u>Year</u> <u>Uses</u> <u>Source</u>

1970 Tire Outlet Stores R. L. Polk & Co.

17374 STEVENS CREEK BLVD

<u>Year</u> <u>Uses</u> <u>Source</u>

1970 Maridon Louis R. L. Polk & Co.

17580 STEVENS CREEK BLVD

<u>Year</u> <u>Uses</u> <u>Source</u>

1970 Lopina Anthony R. L. Polk & Co.

17630 STEVENS CREEK BLVD

<u>Year Uses</u> <u>Source</u>

1970 Rear Rhea Harry R. L. Polk & Co.

Me Swain J V R. L. Polk & Co.

17650 STEVENS CREEK BLVD

<u>Year</u> <u>Uses</u> <u>Source</u>

1970 Little Lulus Flowers florists R. L. Polk & Co.

17820 STEVENS CREEK BLVD

<u>Year</u> <u>Uses</u> <u>Source</u>

1970 Vacant R. L. Polk & Co.

17980 STEVENS CREEK BLVD

<u>Year</u> <u>Uses</u> <u>Source</u>

1970 Zarevich Ivan R. L. Polk & Co.

STEVENS CREEK RD

3710 STEVENS CREEK RD

<u>Year</u>	<u>Uses</u>	<u>Source</u>
1986	Pauls Auto Sales	Pacific Bell
1966	SYKES BOB DODGE AUTOS	R. L. Polk & Co.

3730 STEVENS CREEK RD

<u>Year</u>	<u>Uses</u>	<u>Source</u>
1960	Wolco Serv Sta gas sta	R. L. Polk Co.

3732 STEVENS CREEK RD

<u>Year</u>	<u>Uses</u>	<u>Source</u>
1991	Stevens Creek Lotus	PACIFIC BELL WHITE PAGES
1963	Newell Earl W	Pacific Telephone
1960	Vacant	R. L. Polk Co.
1957	Hershey Dale R	R. L. Polk Co.
	Sink Samr B	R. L. Polk Co.
1955	Thomas Charlie J	R. L. Polk Co.

3738 STEVENS CREEK RD

<u>Year</u>	<u>Uses</u>	<u>Source</u>
1966	PEZZAGLIA JACK C REALTOR	R. L. Polk & Co.
1963	Byerline W M	Pacific Telephone
1960	Trader Wm J	R. L. Polk Co.
1957	Trader W J	R. L. Polk Co.

3741 STEVENS CREEK RD

<u>Year</u>	<u>Uses</u>	<u>Source</u>
1966	NATIONAL TV & RADIO	R. L. Polk & Co.

<u>Year</u>	<u>Uses</u>	<u>Source</u>
1963	NATIONAL T V	Pacific Telephone
1960	Natl TV Serv No 2 reprs	R. L. Polk Co.

3743 STEVENS CREEK RD

<u>Year</u>	<u>Uses</u>	<u>Source</u>
1966	VACANT	R. L. Polk & Co.
1963	Als Hi Quality Hair Cuts	Pacific Telephone
1960	Als High Quality Hair Cuts	R. L. Polk Co.

3744 STEVENS CREEK RD

<u>Year</u>	<u>Uses</u>	<u>Source</u>
1986	CHUCKS TIRE SERVICE	Pacific Bell
1966	NATIONWIDE SAFTI BRAKE CENTERS	R. L. Polk & Co.
1963	Grevstad A P	Pacific Telephone
1960	Grevstad Arthuer P	R. L. Polk Co.
1957	Grevstad A P r	R. L. Polk Co.

3745 STEVENS CREEK RD

<u>Year</u>	<u>Uses</u>	<u>Source</u>
1966	VACANT	R. L. Polk & Co.
1960	Santa Clara Mtge Co loans	R. L. Polk Co.
	Mason Mc Duffie Co real est	R. L. Polk Co.
	Betenbaugh Jordon Ins Agcy	R. L. Polk Co.

3747 STEVENS CREEK RD

<u>Year</u>	<u>Uses</u>	<u>Source</u>
1963	Renella Naish ins	Pacific Telephone
	SAHTA CLARA MORTGAGE CO	Pacific Telephone
	Machado Robert C Insurance	Pacific Telephone
	Machado Robt C Machado Robt C Ins	Pacific Telephone
	Jordan Tom M Santa Clara Mtge Co	Pacific Telephone

3749 STEVENS CREEK RD

<u>Year</u>	<u>Uses</u>	<u>Source</u>
1966	LA MEREKS BEAUTY SALON	R. L. Polk & Co.
1960	Due Jules Real Est	R. L. Polk Co.
	D & G Constn Co genl contr	R. L. Polk Co.

3751 STEVENS CREEK RD

<u>Year</u>	<u>Uses</u>	<u>Source</u>
1966	VACANT	R. L. Polk & Co.
1963	Red Shack Maple Shop	Pacific Telephone
1960	Vacant	R. L. Polk Co.
1957	Morrill A B	R. L. Polk Co.

3752 STEVENS CREEK RD

<u>Year</u>	<u>Uses</u>	<u>Source</u>
1963	Pappys Pancake House	Pacific Telephone
1960	Newell Earl W	R. L. Polk Co.
1957	Stalteri Germaine Mrs 1:i	R. L. Polk Co.

3758 STEVENS CREEK RD

<u>Year</u>	<u>Uses</u>	<u>Source</u>
1986	Jims Family Restaurant	Pacific Bell
1966	COLONIAL STEAK HOUSE RESTR	R. L. Polk & Co.

3766 STEVENS CREEK RD

<u>Year</u>	<u>Uses</u>	<u>Source</u>
1966	GUARANTEED HOMES OF SAN JOSE INC CONTR	R. L. Polk & Co.
1963	GUARANTEE HOMES OF SAN JOSE	Pacific Telephone
1960	King Homes Inc	R. L. Polk Co.
1957	Sun Vaifley Realty	R. L. Polk Co.

3767 STEVENS CREEK RD

<u>Year</u>	<u>Uses</u>	<u>Source</u>
1963	Hilton Harold A Anml Clnic The	Pacific Telephone
	Animal Clinic The	Pacific Telephone
1960	Animal Clinic The	R. L. Polk Co.
1957	Devine Kenneth D Animal Clinic The	R. L. Polk Co.
	Animal Clinic The	R. L. Polk Co.
	Hess Wm Anml Clnic The	R. L. Polk Co.

3777 STEVENS CREEK RD

<u>Year</u>	<u>Uses</u>	<u>Source</u>
1991	Mac Morris John atty	PACIFIC BELL WHITE PAGES
	Katzen Simon atty	PACIFIC BELL WHITE PAGES
	Duber Security Inc	PACIFIC BELL WHITE PAGES
	Claridge Group Personnel Services The	PACIFIC BELL WHITE PAGES

<u>Year</u>	<u>Uses</u>	<u>Source</u>
1980	BEKINS MOVING & STORAGE	Pacific Telephone
	Beacon Moving & Storage See Bekins Moving & Storage	Pacific Telephone
	Santa Clara Office	Pacific Telephone
1975	BEKINS MOVING & STORAGE	Pacific Telephone
	San Jose Office	Pacific Telephone
1966	BEKINS VAN & STORAGE CO	R. L. Polk & Co.
1960	Bekins Van & Stge Co	R. L. Polk Co.

3780 STEVENS CREEK RD

<u>Year</u>	<u>Uses</u>	<u>Source</u>
1966	KRAGEN AUTO SUPPLY	R. L. Polk & Co.
1963	Kragen Auto Supply	Pacific Telephone
1960	Kragen Auto Sup No	R. L. Polk Co.

3785 STEVENS CREEK RD

<u>Year</u>	<u>Uses</u>	<u>Source</u>
1980	Grand Auto Stores prts & supts	Pacific Telephone
1966	GRAND AUTO STORES PARTS	R. L. Polk & Co.
1963	Grand Auto Stores parts & suppls	Pacific Telephone

3787 STEVENS CREEK RD

<u>Year</u>	<u>Uses</u>	<u>Source</u>
1991	Foto Master	PACIFIC BELL WHITE PAGES

3796 STEVENS CREEK RD

<u>Year</u>	<u>Uses</u>	<u>Source</u>
1966	TOP FURNITURE CO INC	R. L. Polk & Co.
1960	Top Furn Co Inc	R. L. Polk Co.
1957	Home Furniture Co	R. L. Polk Co.

3800 STEVENS CREEK RD

<u>Year</u>	<u>Uses</u>	<u>Source</u>
1957	Peterson Isaac	R. L. Polk Co.

3805 STEVENS CREEK RD

<u>Year</u>	<u>Uses</u>	<u>Source</u>
1957	Louis Auto Sales	R. L. Polk Co.

3806 STEVENS CREEK RD

<u>Year</u>	<u>Uses</u>	<u>Source</u>
1966	BURGER VILLE RESTR	R. L. Polk & Co.
1960	Burger Bar	R. L. Polk Co.

3815 STEVENS CREEK RD

<u>Year</u>	<u>Uses</u>	<u>Source</u>
1960	Growers Exchange fruit	R. L. Polk Co.
1957	Growers Exchange Produce	R. L. Polk Co.

3825 STEVENS CREEK RD

<u>Year</u>	<u>Uses</u>	<u>Source</u>
1966	FAIRWAY MOTORS USED CARS	R. L. Polk & Co.

3830 STEVENS CREEK RD

<u>Year</u>	<u>Uses</u>	<u>Source</u>
1980	PLANKHOUSE THE	Pacific Telephone
1966	SMORGAS INTERNATIONAL RESTR	R. L. Polk & Co.
1960	All Am Mkt No 3 gro	R. L. Polk Co.

3838 STEVENS CREEK RD

<u>Year</u>	<u>Uses</u>	<u>Source</u>
1980	COURTESY CHEVROLET	Pacific Telephone

3839 STEVENS CREEK RD

<u>Year</u>	<u>Uses</u>	<u>Source</u>
1963	Midas Muffler Shops	Pacific Telephone

3875 STEVENS CREEK RD

<u>Year</u>	<u>Uses</u>	<u>Source</u>
1960	Norco Nurseries	R. L. Polk Co.
1957	Norco Nurseries	R. L. Polk Co.

3888 STEVENS CREEK RD

<u>Year</u>	<u>Uses</u>	<u>Source</u>
1986	Stevens Creek Saratoga Office	Pacific Bell
	Bascom San Carlos Office	Pacific Bell
1966	FIRST NATIONAL BANK OF SAN JOSE WEST SJ OFC	R. L. Polk & Co.

3895 STEVENS CREEK RD

<u>Year</u>	<u>Uses</u>	<u>Source</u>
1991	Mc Donalds Restaurant	PACIFIC BELL WHITE PAGES
1963	Goff Harold F Harolds Richfield Serv	Pacific Telephone
	Harolds Richfield Service	Pacific Telephone
1960	Day & Nite Richfield Serv gas sta	R. L. Polk Co.

3896 STEVENS CREEK RD

<u>Year</u>	<u>Uses</u>	<u>Source</u>
1986	Hertz Used Car Sales	Pacific Bell
1985	Used Car Sales	Pacific Bell
	Hertz Rent A Car	Pacific Bell
1982	Hertz Used Car Sales	Pacific Telephone
1980	Hertz Buy A Car Used Car Sales	Pacific Telephone
1966	ZAKNICKS FLYING A SERVICE	R. L. Polk & Co.
1960	Zaknich Anthony J	R. L. Polk Co.

3905 STEVENS CREEK RD

<u>Year</u>	<u>Uses</u>	<u>Source</u>
1960	Andys Place tavern	R. L. Polk Co.
1957	Pampalone Jos Helens Place : I	R. L. Polk Co.
	Pamrpalone R r	R. L. Polk Co.

3911 STEVENS CREEK RD

<u>Year</u>	<u>Uses</u>	<u>Source</u>
1991	BONGIORNO PHIUP diamnd wh Ils Ir	PACIFIC BELL WHITE PAGES
	Centerpoint Group Inc	PACIFIC BELL WHITE PAGES

3913 STEVENS CREEK RD

<u>Year</u>	<u>Uses</u>	<u>Source</u>
1960	Leos Furniture Co	R. L. Polk Co.
	Acme Rug & Upholstery Cln	R. L. Polk Co.
1957	Leos Salvage & Supply	R. L. Polk Co.
	Acme Rug & Upholstery Cleaners	R. L. Polk Co.

3915 STEVENS CREEK RD

<u>Year</u>	<u>Uses</u>	<u>Source</u>
1957	Auto Mart Sales	R. L. Polk Co.

3939 STEVENS CREEK RD

<u>Year</u> <u>Uses</u> <u>Source</u>

1991 Camino Auto Service Center PACIFIC BELL WHITE PAGES

LCAMINO CAMPER PACIFIC BELL WHITE PAGES

1966 STEVENS CREEK CHRYSLER R. L. Polk & Co.

PLYMOUTH AUTO DLRS

STEVENS CRELS BLVD

3732 STEVENS CRELS BLVD

<u>Year Uses</u> <u>Source</u>

1980 Burgess Motor Car Pacific Telephone

STEVNS CREEK BLVD

3777 STEVNS CREEK BLVD

<u>Year</u> <u>Uses</u> <u>Source</u>

1980 BEKINS MOVING & STORAGE Pacific Telephone

W SARATOGA AVE

8 W SARATOGA AVE

<u>Year</u> <u>Uses</u> <u>Source</u>

1980 Moore Virgil D Pacific Telephone

ADJOINING PROPERTY: ADDRESSES NOT IDENTIFIED IN RESEARCH SOURCE

The following Adjoining Property addresses were researched for this report, and the addresses were not identified in research source.

Address Researched	Address Not Identified in Research Source
008 SARATOGA AVE	2014, 2010, 2006, 2001, 2000, 1996, 1991, 1986, 1985, 1982, 1980, 1978, 1974, 1970, 1968, 1966, 1965, 1964, 1963, 1962, 1960, 1957, 1955, 1950, 1946, 1945, 1942, 1940, 1936, 1935, 1931, 1930, 1926, 1925, 1922
010 SARATOGA AVE	2014, 2010, 2006, 2001, 2000, 1996, 1991, 1986, 1985, 1982, 1980, 1978, 1974, 1970, 1968, 1966, 1965, 1964, 1963, 1962, 1960, 1957, 1955, 1950, 1946, 1945, 1942, 1940, 1936, 1935, 1931, 1930, 1926, 1925, 1922
014 SARATOGA AVE	2014, 2010, 2006, 2001, 2000, 1996, 1991, 1986, 1985, 1982, 1980, 1978, 1974, 1970, 1968, 1966, 1965, 1964, 1963, 1962, 1960, 1957, 1955, 1950, 1946, 1945, 1942, 1940, 1936, 1935, 1931, 1930, 1926, 1925, 1922
030 SARATOGA AVE	2014, 2010, 2006, 2001, 2000, 1996, 1991, 1986, 1985, 1982, 1980, 1978, 1974, 1970, 1968, 1966, 1965, 1964, 1963, 1962, 1960, 1957, 1955, 1950, 1946, 1945, 1942, 1940, 1936, 1935, 1931, 1930, 1926, 1925, 1922
04 SARATOGA AVE	2014, 2010, 2006, 2001, 2000, 1996, 1991, 1986, 1985, 1982, 1980, 1978, 1974, 1970, 1968, 1966, 1965, 1964, 1963, 1962, 1960, 1957, 1955, 1950, 1946, 1945, 1942, 1940, 1936, 1935, 1931, 1930, 1926, 1925, 1922
040 SARATOGA AVE	2014, 2010, 2006, 2001, 2000, 1996, 1991, 1986, 1985, 1982, 1980, 1978, 1974, 1970, 1968, 1966, 1965, 1964, 1963, 1962, 1960, 1957, 1955, 1950, 1946, 1945, 1942, 1940, 1936, 1935, 1931, 1930, 1926, 1925, 1922
08 SARATOGA AVE	2014, 2010, 2006, 2001, 2000, 1996, 1991, 1986, 1985, 1982, 1980, 1978, 1974, 1970, 1968, 1966, 1965, 1964, 1963, 1962, 1960, 1957, 1955, 1950, 1946, 1945, 1942, 1940, 1936, 1935, 1931, 1930, 1926, 1925, 1922
1 S SARATOGA AVE	2014, 2010, 2006, 2001, 2000, 1996, 1991, 1986, 1985, 1982, 1978, 1975, 1974, 1970, 1968, 1966, 1965, 1964, 1963, 1962, 1960, 1957, 1955, 1950, 1946, 1945, 1942, 1940, 1936, 1935, 1931, 1930, 1926, 1925, 1922
1 Saratoga	2014, 2010, 2006, 2001, 2000, 1996, 1986, 1985, 1982, 1980, 1978, 1975, 1974, 1970, 1968, 1966, 1965, 1964, 1963, 1962, 1960, 1957, 1955, 1950, 1946, 1945, 1942, 1940, 1936, 1935, 1931, 1930, 1926, 1925, 1922
1 SARATOGA AVE	2014, 2010, 2006, 2001, 2000, 1996, 1991, 1986, 1985, 1982, 1978, 1970, 1968, 1966, 1965, 1964, 1963, 1962, 1960, 1957, 1955, 1946, 1945, 1942, 1940, 1936, 1935, 1931, 1930, 1926, 1925, 1922
1 SARATOGA AVE S	2014, 2010, 2006, 2001, 2000, 1996, 1991, 1986, 1985, 1982, 1980, 1978, 1974, 1970, 1968, 1966, 1965, 1964, 1963, 1962, 1960, 1957, 1955, 1950, 1946, 1945, 1942, 1940, 1936, 1935, 1931, 1930, 1926, 1925, 1922
10 SARATOGA AVE	2014, 2010, 2006, 2001, 2000, 1996, 1985, 1982, 1980, 1978, 1975, 1968, 1966, 1965, 1964, 1963, 1962, 1960, 1957, 1955, 1950, 1946, 1945, 1942, 1940, 1936, 1935, 1931, 1930, 1926, 1925, 1922
10320 SARATOGA AVE	2014, 2010, 2006, 2001, 2000, 1996, 1991, 1986, 1985, 1982, 1980, 1978, 1975, 1974, 1968, 1966, 1965, 1964, 1963, 1962, 1960, 1957, 1955, 1950, 1946, 1945, 1942, 1940, 1936, 1935, 1931, 1930, 1926, 1925, 1922
10345 SARATOGA AVE	2014, 2010, 2006, 2001, 2000, 1996, 1991, 1986, 1985, 1982, 1980, 1978, 1975, 1974, 1968, 1966, 1965, 1964, 1963, 1962, 1960, 1957, 1955, 1950, 1946, 1945, 1942, 1940, 1936, 1935, 1931, 1930, 1926, 1925, 1922
10375 SARATOGA AVE	2014, 2010, 2006, 2001, 2000, 1996, 1991, 1986, 1985, 1982, 1980, 1978, 1975, 1974, 1968, 1966, 1965, 1964, 1963, 1962, 1960, 1957, 1955, 1950, 1946, 1945, 1942, 1940, 1936, 1935, 1931, 1930, 1926, 1925, 1922

Address Researched	Address Not Identified in Research Source
10710 SARATOGA AVE	2014, 2010, 2006, 2001, 2000, 1996, 1991, 1986, 1985, 1982, 1980, 1978, 1975, 1974, 1968, 1966, 1965, 1964, 1963, 1962, 1960, 1957, 1955, 1950, 1946, 1945, 1942, 1940, 1936, 1935, 1931, 1930, 1926, 1925, 1922
10810 SARATOGA AVE	2014, 2010, 2006, 2001, 2000, 1996, 1991, 1986, 1985, 1982, 1980, 1978, 1975, 1974, 1968, 1966, 1965, 1964, 1963, 1962, 1960, 1957, 1955, 1950, 1946, 1945, 1942, 1940, 1936, 1935, 1931, 1930, 1926, 1925, 1922
10830 SARATOGA AVE	2014, 2010, 2006, 2001, 2000, 1996, 1991, 1986, 1985, 1982, 1980, 1978, 1975, 1974, 1968, 1966, 1965, 1964, 1963, 1962, 1960, 1957, 1955, 1950, 1946, 1945, 1942, 1940, 1936, 1935, 1931, 1930, 1926, 1925, 1922
10918 SARATOGA AVE	2014, 2010, 2006, 2001, 2000, 1996, 1991, 1986, 1985, 1982, 1980, 1978, 1974, 1968, 1966, 1965, 1964, 1963, 1962, 1960, 1957, 1955, 1950, 1946, 1945, 1942, 1940, 1936, 1935, 1931, 1930, 1926, 1925, 1922
10976 SARATOGA AVE	2014, 2010, 2006, 2001, 2000, 1996, 1991, 1986, 1985, 1982, 1980, 1978, 1974, 1968, 1966, 1965, 1964, 1963, 1962, 1960, 1957, 1955, 1950, 1946, 1945, 1942, 1940, 1936, 1935, 1931, 1930, 1926, 1925, 1922
10977 SARATOGA AVE	2014, 2010, 2006, 2001, 2000, 1996, 1991, 1986, 1985, 1982, 1980, 1978, 1975, 1974, 1968, 1966, 1965, 1964, 1963, 1962, 1960, 1957, 1955, 1950, 1946, 1945, 1942, 1940, 1936, 1935, 1931, 1930, 1926, 1925, 1922
11 SARATOGA AVE	2014, 2010, 2006, 2001, 2000, 1996, 1986, 1985, 1982, 1980, 1978, 1968, 1966, 1965, 1964, 1963, 1962, 1960, 1957, 1955, 1950, 1946, 1945, 1942, 1940, 1936, 1935, 1931, 1930, 1926, 1925, 1922
11030 SARATOGA AVE	2014, 2010, 2006, 2001, 2000, 1996, 1991, 1986, 1985, 1982, 1980, 1978, 1975, 1974, 1968, 1966, 1965, 1964, 1963, 1962, 1960, 1957, 1955, 1950, 1946, 1945, 1942, 1940, 1936, 1935, 1931, 1930, 1926, 1925, 1922
11050 SARATOGA AVE	2014, 2010, 2006, 2001, 2000, 1996, 1991, 1986, 1985, 1982, 1980, 1978, 1975, 1974, 1968, 1966, 1965, 1964, 1963, 1962, 1960, 1957, 1955, 1950, 1946, 1945, 1942, 1940, 1936, 1935, 1931, 1930, 1926, 1925, 1922
11060 SARATOGA AVE	2014, 2010, 2006, 2001, 2000, 1996, 1991, 1986, 1985, 1982, 1980, 1978, 1975, 1974, 1968, 1966, 1965, 1964, 1963, 1962, 1960, 1957, 1955, 1950, 1946, 1945, 1942, 1940, 1936, 1935, 1931, 1930, 1926, 1925, 1922
11070 SARATOGA AVE	2014, 2010, 2006, 2001, 2000, 1996, 1991, 1986, 1985, 1982, 1980, 1978, 1975, 1974, 1968, 1966, 1965, 1964, 1963, 1962, 1960, 1957, 1955, 1950, 1946, 1945, 1942, 1940, 1936, 1935, 1931, 1930, 1926, 1925, 1922
11110 SARATOGA AVE	2014, 2010, 2006, 2001, 2000, 1996, 1991, 1986, 1985, 1982, 1980, 1978, 1975, 1974, 1968, 1966, 1965, 1964, 1963, 1962, 1960, 1957, 1955, 1950, 1946, 1945, 1942, 1940, 1936, 1935, 1931, 1930, 1926, 1925, 1922
11150 SARATOGA AVE	2014, 2010, 2006, 2001, 2000, 1996, 1991, 1986, 1985, 1982, 1980, 1978, 1975, 1974, 1968, 1966, 1965, 1964, 1963, 1962, 1960, 1957, 1955, 1950, 1946, 1945, 1942, 1940, 1936, 1935, 1931, 1930, 1926, 1925, 1922
11270 SARATOGA AVE	2014, 2010, 2006, 2001, 2000, 1996, 1991, 1986, 1985, 1982, 1980, 1978, 1975, 1974, 1968, 1966, 1965, 1964, 1963, 1962, 1960, 1957, 1955, 1950, 1946, 1945, 1942, 1940, 1936, 1935, 1931, 1930, 1926, 1925, 1922
11516 SARATOGA AVE	2014, 2010, 2006, 2001, 2000, 1996, 1991, 1986, 1985, 1982, 1980, 1978, 1975, 1974, 1968, 1966, 1965, 1964, 1963, 1962, 1960, 1957, 1955, 1950, 1946, 1945, 1942, 1940, 1936, 1935, 1931, 1930, 1926, 1925, 1922
11518 SARATOGA AVE	2014, 2010, 2006, 2001, 2000, 1996, 1991, 1986, 1985, 1982, 1980, 1978, 1975, 1974, 1968, 1966, 1965, 1964, 1963, 1962, 1960, 1957, 1955, 1950, 1946, 1945, 1942, 1940, 1936, 1935, 1931, 1930, 1926, 1925, 1922
11520 SARATOGA AVE	2014, 2010, 2006, 2001, 2000, 1996, 1991, 1986, 1985, 1982, 1980, 1978, 1975, 1974, 1968, 1966, 1965, 1964, 1963, 1962, 1960, 1957, 1955, 1950, 1946, 1945, 1942, 1940, 1936, 1935, 1931, 1930, 1926, 1925, 1922

Address Researched	Address Not Identified in Research Source
11522 SARATOGA AVE	2014, 2010, 2006, 2001, 2000, 1996, 1991, 1986, 1985, 1982, 1980, 1978, 1975, 1974, 1968, 1966, 1965, 1964, 1963, 1962, 1960, 1957, 1955, 1950, 1946, 1945, 1942, 1940, 1936, 1935, 1931, 1930, 1926, 1925, 1922
11528 SARATOGA AVE	2014, 2010, 2006, 2001, 2000, 1996, 1991, 1986, 1985, 1982, 1980, 1978, 1975, 1974, 1968, 1966, 1965, 1964, 1963, 1962, 1960, 1957, 1955, 1950, 1946, 1945, 1942, 1940, 1936, 1935, 1931, 1930, 1926, 1925, 1922
11530 SARATOGA AVE	2014, 2010, 2006, 2001, 2000, 1996, 1991, 1986, 1985, 1982, 1980, 1978, 1975, 1974, 1968, 1966, 1965, 1964, 1963, 1962, 1960, 1957, 1955, 1950, 1946, 1945, 1942, 1940, 1936, 1935, 1931, 1930, 1926, 1925, 1922
11534 SARATOGA AVE	2014, 2010, 2006, 2001, 2000, 1996, 1991, 1986, 1985, 1982, 1980, 1978, 1975, 1974, 1968, 1966, 1965, 1964, 1963, 1962, 1960, 1957, 1955, 1950, 1946, 1945, 1942, 1940, 1936, 1935, 1931, 1930, 1926, 1925, 1922
11538 SARATOGA AVE	2014, 2010, 2006, 2001, 2000, 1996, 1991, 1986, 1985, 1982, 1980, 1978, 1975, 1974, 1968, 1966, 1965, 1964, 1963, 1962, 1960, 1957, 1955, 1950, 1946, 1945, 1942, 1940, 1936, 1935, 1931, 1930, 1926, 1925, 1922
11540 SARATOGA AVE	2014, 2010, 2006, 2001, 2000, 1996, 1991, 1986, 1985, 1982, 1980, 1978, 1975, 1974, 1968, 1966, 1965, 1964, 1963, 1962, 1960, 1957, 1955, 1950, 1946, 1945, 1942, 1940, 1936, 1935, 1931, 1930, 1926, 1925, 1922
11600 SARATOGA AVE	2014, 2010, 2006, 2001, 2000, 1996, 1991, 1986, 1985, 1982, 1980, 1978, 1975, 1974, 1968, 1966, 1965, 1964, 1963, 1962, 1960, 1957, 1955, 1950, 1946, 1945, 1942, 1940, 1936, 1935, 1931, 1930, 1926, 1925, 1922
11610 SARATOGA AVE	2014, 2010, 2006, 2001, 2000, 1996, 1991, 1986, 1985, 1982, 1980, 1978, 1975, 1974, 1968, 1966, 1965, 1964, 1963, 1962, 1960, 1957, 1955, 1950, 1946, 1945, 1942, 1940, 1936, 1935, 1931, 1930, 1926, 1925, 1922
11620 SARATOGA AVE	2014, 2010, 2006, 2001, 2000, 1996, 1991, 1986, 1985, 1982, 1980, 1978, 1975, 1974, 1968, 1966, 1965, 1964, 1963, 1962, 1960, 1957, 1955, 1950, 1946, 1945, 1942, 1940, 1936, 1935, 1931, 1930, 1926, 1925, 1922
11630 SARATOGA AVE	2014, 2010, 2006, 2001, 2000, 1996, 1991, 1986, 1985, 1982, 1980, 1978, 1975, 1974, 1968, 1966, 1965, 1964, 1963, 1962, 1960, 1957, 1955, 1950, 1946, 1945, 1942, 1940, 1936, 1935, 1931, 1930, 1926, 1925, 1922
11640 SARATOGA AVE	2014, 2010, 2006, 2001, 2000, 1996, 1991, 1986, 1985, 1982, 1980, 1978, 1975, 1974, 1968, 1966, 1965, 1964, 1963, 1962, 1960, 1957, 1955, 1950, 1946, 1945, 1942, 1940, 1936, 1935, 1931, 1930, 1926, 1925, 1922
11650 SARATOGA AVE	2014, 2010, 2006, 2001, 2000, 1996, 1991, 1986, 1985, 1982, 1980, 1978, 1975, 1974, 1968, 1966, 1965, 1964, 1963, 1962, 1960, 1957, 1955, 1950, 1946, 1945, 1942, 1940, 1936, 1935, 1931, 1930, 1926, 1925, 1922
11660 SARATOGA AVE	2014, 2010, 2006, 2001, 2000, 1996, 1991, 1986, 1985, 1982, 1980, 1978, 1975, 1974, 1968, 1966, 1965, 1964, 1963, 1962, 1960, 1957, 1955, 1950, 1946, 1945, 1942, 1940, 1936, 1935, 1931, 1930, 1926, 1925, 1922
12 SARATOGA AVE	2014, 2010, 2006, 2001, 2000, 1996, 1991, 1986, 1985, 1982, 1980, 1978, 1968, 1966, 1965, 1964, 1963, 1962, 1960, 1957, 1955, 1950, 1946, 1945, 1942, 1940, 1936, 1935, 1931, 1930, 1926, 1925, 1922
13 SARATOGA AVE	2014, 2010, 2006, 2001, 2000, 1996, 1991, 1986, 1985, 1982, 1980, 1978, 1975, 1968, 1966, 1965, 1964, 1963, 1962, 1960, 1957, 1955, 1950, 1946, 1945, 1942, 1940, 1936, 1935, 1931, 1930, 1926, 1925, 1922
14 Saratoga	2014, 2010, 2006, 2001, 2000, 1996, 1986, 1985, 1982, 1980, 1978, 1975, 1974, 1970, 1968, 1966, 1965, 1964, 1963, 1962, 1960, 1957, 1955, 1950, 1946, 1945, 1942, 1940, 1936, 1935, 1931, 1930, 1926, 1925, 1922
14 SARATOGA AVE	2014, 2010, 2006, 2001, 2000, 1996, 1991, 1986, 1985, 1982, 1978, 1975, 1968, 1966, 1965, 1964, 1963, 1962, 1960, 1957, 1955, 1950, 1946, 1945, 1942, 1940, 1936, 1935, 1931, 1930, 1926, 1925, 1922

Address Researched	Address Not Identified in Research Source
15 SARATOGA AVE	2014, 2010, 2006, 2001, 2000, 1996, 1991, 1985, 1982, 1978, 1968, 1966, 1965, 1964, 1963, 1962, 1960, 1957, 1955, 1950, 1946, 1945, 1942, 1940, 1936, 1935, 1931, 1930, 1926, 1925, 1922
16 ` Saratoga Av & Massol Los Gatos	2014, 2010, 2006, 2001, 2000, 1996, 1986, 1985, 1982, 1980, 1978, 1975, 1974, 1970, 1968, 1966, 1965, 1964, 1963, 1962, 1960, 1957, 1955, 1950, 1946, 1945, 1942, 1940, 1936, 1935, 1931, 1930, 1926, 1925, 1922
16 SARATOGA AVE	2014, 2010, 2006, 2001, 2000, 1996, 1991, 1986, 1985, 1982, 1978, 1975, 1968, 1966, 1965, 1964, 1963, 1962, 1960, 1957, 1955, 1950, 1946, 1945, 1942, 1940, 1936, 1935, 1931, 1930, 1926, 1925, 1922
17 SARATOGA AVE	2014, 2010, 2006, 2001, 2000, 1996, 1991, 1986, 1985, 1982, 1980, 1978, 1975, 1968, 1966, 1965, 1964, 1963, 1962, 1960, 1957, 1955, 1950, 1946, 1945, 1942, 1940, 1936, 1935, 1931, 1930, 1926, 1925, 1922
17164 STEVENS CREEK BLVD	2014, 2010, 2006, 2001, 2000, 1996, 1991, 1986, 1985, 1982, 1980, 1978, 1975, 1974, 1968, 1966, 1965, 1964, 1963, 1962, 1960, 1957, 1955, 1950, 1946, 1945, 1942, 1940, 1936, 1935, 1931, 1930, 1926, 1925, 1922
17374 STEVENS CREEK BLVD	2014, 2010, 2006, 2001, 2000, 1996, 1991, 1986, 1985, 1982, 1980, 1978, 1975, 1974, 1968, 1966, 1965, 1964, 1963, 1962, 1960, 1957, 1955, 1950, 1946, 1945, 1942, 1940, 1936, 1935, 1931, 1930, 1926, 1925, 1922
17580 STEVENS CREEK BLVD	2014, 2010, 2006, 2001, 2000, 1996, 1991, 1986, 1985, 1982, 1980, 1978, 1975, 1974, 1968, 1966, 1965, 1964, 1963, 1962, 1960, 1957, 1955, 1950, 1946, 1945, 1942, 1940, 1936, 1935, 1931, 1930, 1926, 1925, 1922
17630 STEVENS CREEK BLVD	2014, 2010, 2006, 2001, 2000, 1996, 1991, 1986, 1985, 1982, 1980, 1978, 1975, 1974, 1968, 1966, 1965, 1964, 1963, 1962, 1960, 1957, 1955, 1950, 1946, 1945, 1942, 1940, 1936, 1935, 1931, 1930, 1926, 1925, 1922
17650 STEVENS CREEK BLVD	2014, 2010, 2006, 2001, 2000, 1996, 1991, 1986, 1985, 1982, 1980, 1978, 1975, 1974, 1968, 1966, 1965, 1964, 1963, 1962, 1960, 1957, 1955, 1950, 1946, 1945, 1942, 1940, 1936, 1935, 1931, 1930, 1926, 1925, 1922
17820 STEVENS CREEK BLVD	2014, 2010, 2006, 2001, 2000, 1996, 1991, 1986, 1985, 1982, 1980, 1978, 1975, 1974, 1968, 1966, 1965, 1964, 1963, 1962, 1960, 1957, 1955, 1950, 1946, 1945, 1942, 1940, 1936, 1935, 1931, 1930, 1926, 1925, 1922
17980 STEVENS CREEK BLVD	2014, 2010, 2006, 2001, 2000, 1996, 1991, 1986, 1985, 1982, 1980, 1978, 1975, 1974, 1968, 1966, 1965, 1964, 1963, 1962, 1960, 1957, 1955, 1950, 1946, 1945, 1942, 1940, 1936, 1935, 1931, 1930, 1926, 1925, 1922
18 SARATOGA AVE	2014, 2010, 2006, 2001, 2000, 1996, 1985, 1978, 1968, 1966, 1965, 1964, 1963, 1962, 1960, 1957, 1955, 1950, 1946, 1945, 1942, 1940, 1936, 1935, 1931, 1930, 1926, 1925, 1922
19 SARATOGA AVE	2014, 2010, 2006, 2001, 2000, 1996, 1991, 1986, 1985, 1982, 1980, 1978, 1975, 1968, 1966, 1965, 1964, 1963, 1962, 1960, 1955, 1950, 1946, 1945, 1942, 1940, 1936, 1935, 1931, 1930, 1926, 1925, 1922
2 SARATOGA AVE	2014, 2010, 2006, 2001, 2000, 1996, 1991, 1986, 1985, 1982, 1980, 1978, 1975, 1970, 1968, 1966, 1965, 1964, 1963, 1962, 1960, 1957, 1955, 1950, 1946, 1945, 1942, 1940, 1936, 1935, 1931, 1930, 1926, 1925, 1922
20 SARATOGA AVE	2014, 2010, 2006, 2001, 2000, 1996, 1991, 1986, 1985, 1982, 1978, 1975, 1968, 1966, 1965, 1964, 1963, 1962, 1960, 1957, 1955, 1950, 1946, 1945, 1942, 1940, 1936, 1935, 1931, 1930, 1926, 1925, 1922
21 SARATOGA AVE	2014, 2010, 2006, 2001, 1996, 1991, 1986, 1985, 1982, 1980, 1968, 1965, 1964, 1963, 1962, 1960, 1957, 1955, 1950, 1946, 1945, 1942, 1940, 1936, 1935, 1931, 1930, 1926, 1925, 1922
2109 SARATOGA AVE	2014, 2010, 2006, 2001, 2000, 1996, 1991, 1986, 1985, 1982, 1980, 1978, 1974, 1970, 1968, 1966, 1965, 1964, 1963, 1962, 1960, 1957, 1955, 1950, 1946, 1945, 1942, 1940, 1936, 1935, 1931, 1930, 1926, 1925, 1922

Address Researched	Address Not Identified in Research Source
22 SARATOGA AVE	2014, 2010, 2006, 2001, 2000, 1996, 1991, 1986, 1985, 1982, 1980, 1978, 1975, 1968, 1966, 1965, 1964, 1963, 1962, 1960, 1957, 1955, 1950, 1946, 1945, 1942, 1940, 1936, 1935, 1931, 1930, 1926, 1925, 1922
23 SARATOGA AVE	2014, 2010, 2006, 2001, 2000, 1996, 1991, 1986, 1985, 1982, 1980, 1978, 1975, 1968, 1966, 1965, 1964, 1963, 1962, 1960, 1957, 1955, 1950, 1946, 1945, 1942, 1940, 1936, 1935, 1931, 1930, 1926, 1925, 1922
24 SARATOGA AVE	2014, 2010, 2006, 2001, 2000, 1996, 1991, 1986, 1985, 1982, 1980, 1978, 1975, 1968, 1966, 1965, 1964, 1963, 1962, 1960, 1957, 1955, 1950, 1946, 1945, 1942, 1940, 1936, 1935, 1931, 1930, 1926, 1925, 1922
25 SARATOGA AVE	2014, 2010, 2006, 2001, 2000, 1996, 1991, 1986, 1985, 1982, 1978, 1975, 1968, 1966, 1965, 1964, 1963, 1962, 1960, 1957, 1955, 1950, 1946, 1945, 1942, 1940, 1936, 1935, 1931, 1930, 1926, 1925, 1922
26 SARATOGA AVE	2014, 2010, 2006, 2001, 2000, 1996, 1991, 1986, 1985, 1982, 1980, 1978, 1975, 1968, 1966, 1965, 1964, 1963, 1962, 1960, 1957, 1955, 1950, 1946, 1945, 1942, 1940, 1936, 1935, 1931, 1930, 1926, 1925, 1922
27 SARATOGA AVE	2014, 2010, 2006, 2001, 2000, 1996, 1991, 1986, 1985, 1982, 1980, 1978, 1975, 1968, 1966, 1965, 1964, 1963, 1962, 1960, 1957, 1955, 1950, 1946, 1945, 1942, 1940, 1936, 1935, 1931, 1930, 1926, 1925, 1922
28 SARATOGA AVE	2014, 2010, 2006, 2001, 2000, 1996, 1991, 1986, 1985, 1982, 1980, 1978, 1975, 1968, 1966, 1965, 1964, 1963, 1962, 1960, 1957, 1955, 1950, 1946, 1945, 1942, 1940, 1936, 1935, 1931, 1930, 1926, 1925, 1922
29 SARATOGA AVE	2014, 2010, 2006, 2001, 2000, 1996, 1991, 1986, 1985, 1982, 1980, 1978, 1975, 1968, 1966, 1965, 1964, 1963, 1962, 1960, 1957, 1955, 1950, 1946, 1945, 1942, 1940, 1936, 1935, 1931, 1930, 1926, 1925, 1922
3 S SARATOGA AVE	2014, 2010, 2006, 2001, 2000, 1996, 1986, 1985, 1982, 1980, 1978, 1975, 1974, 1970, 1968, 1966, 1965, 1964, 1963, 1962, 1960, 1957, 1955, 1950, 1946, 1945, 1942, 1940, 1936, 1935, 1931, 1930, 1926, 1925, 1922
3 SARATOGA AVE	2014, 2010, 2006, 2001, 2000, 1996, 1991, 1986, 1985, 1982, 1978, 1975, 1970, 1968, 1966, 1965, 1964, 1963, 1962, 1960, 1957, 1955, 1950, 1946, 1945, 1942, 1940, 1936, 1935, 1931, 1930, 1926, 1925, 1922
30 SARATOGA AVE	2014, 2010, 2006, 2001, 2000, 1996, 1991, 1986, 1985, 1982, 1980, 1978, 1975, 1968, 1966, 1965, 1964, 1963, 1962, 1960, 1957, 1955, 1950, 1946, 1945, 1942, 1940, 1936, 1935, 1931, 1930, 1926, 1925, 1922
300 NORTHLAKE DR	2014, 2010, 2006, 2001, 2000, 1996, 1986, 1985, 1982, 1978, 1975, 1974, 1970, 1968, 1966, 1965, 1964, 1963, 1962, 1960, 1957, 1955, 1950, 1946, 1945, 1942, 1940, 1936, 1935, 1931, 1930, 1926, 1925, 1922
303 SARATOGA AV L0	2014, 2010, 2006, 2001, 2000, 1996, 1991, 1985, 1982, 1980, 1978, 1975, 1974, 1970, 1968, 1966, 1965, 1964, 1963, 1962, 1960, 1957, 1955, 1950, 1946, 1945, 1942, 1940, 1936, 1935, 1931, 1930, 1926, 1925, 1922
305 NORTHRIDGE DR	2014, 2010, 2006, 2001, 2000, 1996, 1991, 1986, 1985, 1982, 1978, 1975, 1974, 1970, 1968, 1966, 1965, 1964, 1963, 1962, 1960, 1957, 1955, 1950, 1946, 1945, 1942, 1940, 1936, 1935, 1931, 1930, 1926, 1925, 1922
31 SARATOGA AVE	2014, 2010, 2006, 2001, 2000, 1996, 1991, 1986, 1985, 1982, 1978, 1975, 1968, 1966, 1965, 1964, 1963, 1962, 1960, 1957, 1955, 1950, 1946, 1945, 1942, 1940, 1936, 1935, 1931, 1930, 1926, 1925, 1922
315 SARATOGA AVE	2014, 2010, 2006, 2001, 1996, 1991, 1986, 1985, 1982, 1980, 1978, 1974, 1970, 1968, 1966, 1965, 1964, 1963, 1962, 1960, 1957, 1955, 1950, 1946, 1945, 1942, 1940, 1936, 1935, 1931, 1930, 1926, 1925, 1922
315 Saratoga Ave	2006, 2001, 2000, 1996, 1991, 1986, 1985, 1982, 1980, 1978, 1975, 1974, 1970, 1968, 1966, 1965, 1964, 1963, 1962, 1960, 1957, 1955, 1950, 1946, 1945, 1942, 1940, 1936, 1935, 1931, 1930, 1926, 1925, 1922

Address Researched	Address Not Identified in Research Source
319 SARATOGA AV LOS GATES	2014, 2010, 2006, 2001, 2000, 1996, 1991, 1985, 1982, 1980, 1978, 1975, 1974, 1970, 1968, 1966, 1965, 1964, 1963, 1962, 1960, 1957, 1955, 1950, 1946, 1945, 1942, 1940, 1936, 1935, 1931, 1930, 1926, 1925, 1922
319 SARATOGA AVE	2014, 2010, 2006, 2001, 2000, 1996, 1991, 1985, 1982, 1980, 1978, 1975, 1974, 1970, 1968, 1966, 1965, 1964, 1963, 1962, 1960, 1957, 1955, 1950, 1946, 1945, 1942, 1940, 1936, 1935, 1931, 1930, 1926, 1925, 1922
32 SARATOGA AVE	2014, 2010, 2006, 2001, 2000, 1996, 1991, 1986, 1985, 1982, 1980, 1978, 1975, 1968, 1966, 1965, 1964, 1963, 1962, 1960, 1957, 1955, 1950, 1946, 1945, 1942, 1940, 1936, 1935, 1931, 1930, 1926, 1925, 1922
320 NORTHLAKE DR	2014, 2010, 2006, 2001, 1996, 1991, 1986, 1985, 1982, 1980, 1978, 1975, 1974, 1970, 1968, 1966, 1965, 1964, 1963, 1962, 1960, 1957, 1955, 1950, 1946, 1945, 1942, 1940, 1936, 1935, 1931, 1930, 1926, 1925, 1922
320 NORTHRIDGE DR	2014, 2010, 2006, 2001, 2000, 1996, 1991, 1986, 1985, 1982, 1978, 1975, 1974, 1970, 1968, 1966, 1965, 1964, 1963, 1962, 1960, 1957, 1955, 1950, 1946, 1945, 1942, 1940, 1936, 1935, 1931, 1930, 1926, 1925, 1922
320 SARATOGA AVE	2014, 2010, 2006, 2001, 2000, 1996, 1991, 1986, 1985, 1982, 1978, 1975, 1974, 1970, 1968, 1966, 1965, 1964, 1963, 1962, 1960, 1957, 1955, 1950, 1946, 1945, 1942, 1940, 1936, 1935, 1931, 1930, 1926, 1925, 1922
321 SARATOGA AV LOS GATES	2014, 2010, 2006, 2001, 2000, 1996, 1991, 1985, 1982, 1980, 1978, 1975, 1974, 1970, 1968, 1966, 1965, 1964, 1963, 1962, 1960, 1957, 1955, 1950, 1946, 1945, 1942, 1940, 1936, 1935, 1931, 1930, 1926, 1925, 1922
325 SARATOGA AV LAS GATOS	2014, 2010, 2006, 2001, 2000, 1996, 1986, 1985, 1982, 1980, 1978, 1975, 1974, 1970, 1968, 1966, 1965, 1964, 1963, 1962, 1960, 1957, 1955, 1950, 1946, 1945, 1942, 1940, 1936, 1935, 1931, 1930, 1926, 1925, 1922
325 SARATOGA AVE	2014, 2010, 2001, 1982, 1978, 1974, 1970, 1968, 1966, 1965, 1964, 1963, 1962, 1960, 1957, 1955, 1950, 1946, 1945, 1942, 1940, 1936, 1935, 1931, 1930, 1926, 1925, 1922
326 SARATOGA AVE	2014, 2010, 2006, 2001, 2000, 1996, 1991, 1986, 1985, 1982, 1978, 1975, 1974, 1970, 1968, 1966, 1965, 1964, 1963, 1962, 1960, 1957, 1955, 1950, 1946, 1945, 1942, 1940, 1936, 1935, 1931, 1930, 1926, 1925, 1922
328 SARATOGA AVE	2014, 2010, 2006, 2001, 2000, 1996, 1991, 1986, 1985, 1982, 1978, 1975, 1974, 1970, 1968, 1966, 1965, 1964, 1963, 1962, 1960, 1957, 1955, 1950, 1946, 1945, 1942, 1940, 1936, 1935, 1931, 1930, 1926, 1925, 1922
33 SARATOGA AVE	2014, 2010, 2006, 2001, 2000, 1996, 1991, 1986, 1985, 1982, 1980, 1978, 1975, 1968, 1966, 1965, 1964, 1963, 1962, 1960, 1957, 1955, 1950, 1946, 1945, 1942, 1940, 1936, 1935, 1931, 1930, 1926, 1925, 1922
333 SARATOGA AV LOS GATNS	2014, 2010, 2006, 2001, 2000, 1996, 1991, 1985, 1982, 1980, 1978, 1975, 1974, 1970, 1968, 1966, 1965, 1964, 1963, 1962, 1960, 1957, 1955, 1950, 1946, 1945, 1942, 1940, 1936, 1935, 1931, 1930, 1926, 1925, 1922
335 SARATOGA AVE	2014, 2010, 2006, 2001, 1991, 1986, 1982, 1980, 1978, 1975, 1974, 1970, 1968, 1966, 1965, 1964, 1963, 1962, 1960, 1957, 1955, 1950, 1946, 1945, 1942, 1940, 1936, 1935, 1931, 1930, 1926, 1925, 1922
335 Saratoga Ave	2006, 2001, 2000, 1996, 1991, 1986, 1985, 1982, 1980, 1978, 1975, 1974, 1970, 1968, 1966, 1965, 1964, 1963, 1962, 1960, 1957, 1955, 1950, 1946, 1945, 1942, 1940, 1936, 1935, 1931, 1930, 1926, 1922
34 Saratoga & Moorpark Avn	2014, 2010, 2006, 2001, 2000, 1996, 1991, 1985, 1982, 1980, 1978, 1975, 1974, 1970, 1968, 1966, 1965, 1964, 1963, 1962, 1960, 1957, 1955, 1950, 1946, 1945, 1942, 1940, 1936, 1935, 1931, 1930, 1926, 1925, 1922
34 SARATOGA AVE	2014, 2010, 2006, 2001, 2000, 1996, 1991, 1986, 1985, 1982, 1980, 1978, 1975, 1968, 1966, 1965, 1964, 1963, 1962, 1960, 1957, 1955, 1950, 1946, 1945, 1942, 1940, 1936, 1935, 1931, 1930, 1926, 1925, 1922

Address Researched	Address Not Identified in Research Source
340 NORTHLAKE DR	2014, 2010, 2001, 1986, 1982, 1980, 1978, 1974, 1968, 1965, 1964, 1962, 1960, 1957, 1955, 1950, 1946, 1945, 1942, 1940, 1936, 1935, 1931, 1930, 1926, 1925, 1922
340 Northlake Dr	2006, 2001, 2000, 1996, 1991, 1986, 1985, 1982, 1980, 1978, 1975, 1974, 1970, 1968, 1966, 1965, 1964, 1963, 1962, 1960, 1957, 1955, 1950, 1946, 1945, 1942, 1940, 1936, 1935, 1931, 1930, 1926, 1925, 1922
340 SARATOGA AVE	2014, 2010, 2006, 2001, 2000, 1996, 1991, 1986, 1985, 1982, 1980, 1978, 1974, 1970, 1968, 1966, 1965, 1964, 1963, 1962, 1960, 1957, 1955, 1950, 1946, 1945, 1942, 1940, 1936, 1935, 1931, 1930, 1926, 1925, 1922
342 SARATOGA AVE	2014, 2010, 2006, 2001, 2000, 1996, 1991, 1986, 1985, 1982, 1980, 1978, 1975, 1974, 1968, 1966, 1965, 1964, 1963, 1962, 1960, 1957, 1955, 1950, 1946, 1945, 1942, 1940, 1936, 1935, 1931, 1930, 1926, 1925, 1922
342 SARATOGA AVE S	2014, 2010, 2006, 2001, 2000, 1996, 1991, 1986, 1985, 1982, 1980, 1978, 1975, 1974, 1970, 1968, 1965, 1964, 1963, 1962, 1960, 1957, 1955, 1950, 1946, 1945, 1942, 1940, 1936, 1935, 1931, 1930, 1926, 1925, 1922
344 SARATOGA AVE	2014, 2010, 2006, 2001, 2000, 1996, 1991, 1986, 1985, 1982, 1980, 1978, 1974, 1968, 1965, 1964, 1963, 1962, 1960, 1957, 1955, 1950, 1946, 1945, 1942, 1940, 1936, 1935, 1931, 1930, 1926, 1925, 1922
344 Saratoga Ave	2010, 2006, 2001, 2000, 1996, 1991, 1986, 1985, 1982, 1980, 1978, 1975, 1974, 1970, 1968, 1966, 1965, 1964, 1963, 1962, 1960, 1957, 1955, 1950, 1946, 1945, 1942, 1940, 1936, 1935, 1931, 1930, 1926, 1925, 1922
345 Northlake Dr	2006, 2001, 2000, 1996, 1991, 1986, 1985, 1982, 1980, 1978, 1975, 1974, 1970, 1968, 1966, 1965, 1964, 1963, 1962, 1960, 1957, 1955, 1950, 1946, 1945, 1942, 1940, 1936, 1935, 1931, 1930, 1926, 1925, 1922
345 NORTHLAKE DR	2014, 2010, 2001, 1996, 1982, 1980, 1978, 1975, 1974, 1970, 1968, 1966, 1965, 1964, 1963, 1962, 1960, 1957, 1955, 1950, 1946, 1945, 1942, 1940, 1936, 1935, 1931, 1930, 1926, 1925, 1922
345 SARATOGA AV SCLARA	2014, 2010, 2006, 2001, 2000, 1996, 1991, 1986, 1985, 1982, 1978, 1975, 1974, 1970, 1968, 1966, 1965, 1964, 1963, 1962, 1960, 1957, 1955, 1950, 1946, 1945, 1942, 1940, 1936, 1935, 1931, 1930, 1926, 1925, 1922
345 SARATOGA AVE	2014, 2010, 2001, 1982, 1980, 1978, 1975, 1974, 1970, 1968, 1966, 1965, 1964, 1963, 1962, 1960, 1957, 1955, 1950, 1946, 1945, 1942, 1940, 1936, 1935, 1931, 1930, 1926, 1925, 1922
345 Saratoga Ave	2006, 2001, 2000, 1996, 1991, 1986, 1985, 1982, 1980, 1978, 1975, 1974, 1970, 1968, 1966, 1965, 1964, 1963, 1962, 1960, 1957, 1955, 1950, 1946, 1945, 1942, 1940, 1936, 1935, 1931, 1930, 1926, 1925, 1922
345 SARATOGA AVE S	2014, 2010, 2006, 2001, 2000, 1996, 1991, 1985, 1982, 1980, 1978, 1975, 1974, 1970, 1968, 1965, 1964, 1963, 1962, 1960, 1957, 1955, 1950, 1946, 1945, 1942, 1940, 1936, 1935, 1931, 1930, 1926, 1925, 1922
346 SARATOGA AVE	2014, 2010, 2001, 1996, 1991, 1986, 1985, 1982, 1980, 1978, 1974, 1968, 1966, 1965, 1964, 1963, 1962, 1960, 1957, 1955, 1950, 1946, 1945, 1942, 1940, 1936, 1935, 1931, 1930, 1926, 1925, 1922
347 NORTHLAKE DR	2014, 2010, 2006, 2001, 1991, 1986, 1985, 1982, 1980, 1978, 1975, 1974, 1970, 1968, 1966, 1965, 1964, 1963, 1962, 1960, 1957, 1955, 1950, 1946, 1945, 1942, 1940, 1936, 1935, 1931, 1930, 1926, 1925, 1922
348 SARATOGA AV 1	2014, 2010, 2006, 2001, 2000, 1996, 1991, 1986, 1985, 1982, 1978, 1975, 1974, 1970, 1968, 1966, 1965, 1964, 1963, 1962, 1960, 1957, 1955, 1950, 1946, 1945, 1942, 1940, 1936, 1935, 1931, 1930, 1926, 1925, 1922
348 SARATOGA AVE	2014, 2010, 2006, 2001, 1982, 1978, 1974, 1968, 1966, 1965, 1964, 1963, 1962, 1960, 1957, 1955, 1950, 1946, 1945, 1942, 1940, 1936, 1935, 1931, 1930, 1926, 1925, 1922

Address Researched	Address Not Identified in Research Source
348 SARATOGA AVE S	2014, 2010, 2006, 2001, 2000, 1996, 1991, 1986, 1985, 1982, 1980, 1978, 1975, 1974, 1970, 1968, 1965, 1964, 1963, 1962, 1960, 1957, 1955, 1950, 1946, 1945, 1942, 1940, 1936, 1935, 1931, 1930, 1926, 1925, 1922
348 SARATOSA AVE	2014, 2010, 2006, 2001, 2000, 1996, 1986, 1985, 1982, 1980, 1978, 1975, 1974, 1970, 1968, 1966, 1965, 1964, 1963, 1962, 1960, 1957, 1955, 1950, 1946, 1945, 1942, 1940, 1936, 1935, 1931, 1930, 1926, 1925, 1922
349 NORTHLAKE DR	2014, 2010, 2006, 2001, 1996, 1991, 1986, 1985, 1982, 1980, 1978, 1975, 1974, 1970, 1968, 1966, 1965, 1964, 1963, 1962, 1960, 1957, 1955, 1950, 1946, 1945, 1942, 1940, 1936, 1935, 1931, 1930, 1926, 1925, 1922
35 SARATOGA AVE	2014, 2010, 2006, 2001, 2000, 1996, 1991, 1986, 1985, 1982, 1978, 1975, 1968, 1966, 1965, 1964, 1963, 1962, 1960, 1957, 1955, 1950, 1946, 1945, 1942, 1940, 1936, 1935, 1931, 1930, 1926, 1925, 1922
350 S SARATOGA AVE	2014, 2010, 2006, 2001, 2000, 1996, 1991, 1986, 1985, 1982, 1980, 1978, 1975, 1974, 1970, 1968, 1966, 1965, 1964, 1962, 1960, 1957, 1955, 1950, 1946, 1945, 1942, 1940, 1936, 1935, 1931, 1930, 1926, 1925, 1922
350 Saratoga Ave	2006, 2001, 2000, 1996, 1991, 1986, 1985, 1982, 1980, 1978, 1975, 1974, 1970, 1968, 1966, 1965, 1964, 1963, 1962, 1960, 1957, 1955, 1950, 1946, 1945, 1942, 1940, 1936, 1935, 1931, 1930, 1926, 1925, 1922
350 SARATOGA AVE	2014, 2010, 2006, 2001, 1982, 1980, 1978, 1974, 1968, 1966, 1965, 1964, 1963, 1962, 1960, 1957, 1955, 1950, 1946, 1945, 1942, 1940, 1936, 1935, 1931, 1930, 1926, 1925, 1922
350 SARATOGA AVE S	2014, 2010, 2006, 2001, 2000, 1996, 1991, 1986, 1985, 1982, 1980, 1978, 1975, 1974, 1970, 1968, 1965, 1964, 1963, 1962, 1960, 1957, 1955, 1950, 1946, 1945, 1942, 1940, 1936, 1935, 1931, 1930, 1926, 1925, 1922
351 NORTHLAKE DR	2014, 2010, 2006, 2001, 2000, 1996, 1986, 1985, 1982, 1980, 1978, 1975, 1974, 1970, 1968, 1966, 1965, 1964, 1963, 1962, 1960, 1957, 1955, 1950, 1946, 1945, 1942, 1940, 1936, 1935, 1931, 1930, 1926, 1925, 1922
3560 SARATOGA AVE	2014, 2010, 2001, 2000, 1996, 1991, 1986, 1985, 1982, 1980, 1978, 1975, 1974, 1970, 1968, 1966, 1965, 1964, 1963, 1962, 1960, 1957, 1955, 1950, 1946, 1945, 1942, 1940, 1936, 1935, 1931, 1930, 1926, 1925, 1922
357 NORTHLAKE DR	2014, 2010, 2001, 1991, 1986, 1985, 1982, 1980, 1978, 1975, 1974, 1970, 1968, 1966, 1965, 1964, 1963, 1962, 1960, 1957, 1955, 1950, 1946, 1945, 1942, 1940, 1936, 1935, 1931, 1930, 1926, 1925, 1922
359 NORTHLAKE DR	2014, 2010, 2001, 1996, 1985, 1982, 1980, 1978, 1975, 1974, 1970, 1968, 1966, 1965, 1964, 1963, 1962, 1960, 1957, 1955, 1950, 1946, 1945, 1942, 1940, 1936, 1935, 1931, 1930, 1926, 1925, 1922
359 Northlake Dr	2014, 2006, 2001, 2000, 1996, 1991, 1986, 1985, 1982, 1980, 1978, 1975, 1974, 1970, 1968, 1966, 1965, 1964, 1963, 1962, 1960, 1957, 1955, 1950, 1946, 1945, 1942, 1940, 1936, 1935, 1931, 1930, 1926, 1925, 1922
36 N SARATOGA AVE	2014, 2010, 2006, 2001, 2000, 1996, 1991, 1986, 1985, 1982, 1980, 1978, 1975, 1974, 1970, 1968, 1966, 1965, 1964, 1962, 1960, 1957, 1955, 1950, 1946, 1945, 1942, 1940, 1936, 1935, 1931, 1930, 1926, 1925, 1922
36 SARATOGA AVE	2014, 2010, 2006, 2000, 1982, 1978, 1975, 1968, 1966, 1965, 1964, 1963, 1962, 1960, 1957, 1955, 1950, 1946, 1945, 1942, 1940, 1936, 1935, 1931, 1930, 1926, 1925, 1922
36 Saratoga Ave	2006, 2001, 2000, 1996, 1991, 1986, 1985, 1982, 1980, 1978, 1975, 1974, 1970, 1968, 1966, 1965, 1964, 1963, 1962, 1960, 1957, 1955, 1950, 1946, 1945, 1942, 1940, 1936, 1935, 1931, 1930, 1926, 1925, 1922
360 S SARATOGA AVE	2014, 2010, 2006, 2001, 2000, 1996, 1986, 1982, 1980, 1978, 1975, 1974, 1970, 1968, 1966, 1965, 1964, 1963, 1962, 1960, 1957, 1955, 1950, 1946, 1945, 1942, 1940, 1936, 1935, 1931, 1930, 1926, 1925, 1922

Address Researched	Address Not Identified in Research Source
360 SARATOGA AVE	2014, 2010, 2006, 2001, 2000, 1996, 1982, 1978, 1975, 1974, 1970, 1968, 1966, 1965, 1964, 1963, 1962, 1960, 1957, 1955, 1950, 1946, 1945, 1942, 1940, 1936, 1935, 1931, 1930, 1926, 1925, 1922
360 Saratoga Ave	2006, 2001, 2000, 1996, 1991, 1986, 1985, 1982, 1980, 1978, 1975, 1974, 1970, 1968, 1966, 1965, 1964, 1963, 1962, 1960, 1957, 1955, 1950, 1946, 1945, 1942, 1940, 1936, 1935, 1931, 1930, 1926, 1925, 1922
37 SARATOGA AVE	2014, 2010, 2006, 2001, 2000, 1996, 1991, 1986, 1985, 1982, 1980, 1978, 1975, 1968, 1966, 1965, 1964, 1963, 1962, 1960, 1957, 1955, 1950, 1946, 1945, 1942, 1940, 1936, 1935, 1931, 1930, 1926, 1925, 1922
370 NORTHRIDGE DR	2014, 2010, 2006, 2001, 2000, 1996, 1986, 1982, 1978, 1975, 1974, 1970, 1968, 1966, 1965, 1964, 1963, 1962, 1960, 1957, 1955, 1950, 1946, 1945, 1942, 1940, 1936, 1935, 1931, 1930, 1926, 1925, 1922
370 SARATOGA AVE	2014, 2010, 2006, 2001, 2000, 1996, 1982, 1978, 1975, 1974, 1970, 1968, 1966, 1965, 1964, 1963, 1962, 1960, 1957, 1955, 1950, 1946, 1945, 1942, 1940, 1936, 1935, 1931, 1930, 1926, 1925, 1922
3710 STEVENS CREEK BLVD	2014, 2010, 2001, 2000, 1986, 1982, 1978, 1974, 1968, 1966, 1965, 1964, 1963, 1962, 1960, 1957, 1955, 1950, 1946, 1945, 1942, 1940, 1936, 1935, 1931, 1930, 1926, 1925, 1922
3710 STEVENS CREEK RD	2014, 2010, 2006, 2001, 2000, 1996, 1991, 1985, 1982, 1980, 1978, 1975, 1974, 1970, 1968, 1965, 1964, 1963, 1962, 1960, 1957, 1955, 1950, 1946, 1945, 1942, 1940, 1936, 1935, 1931, 1930, 1926, 1925, 1922
3730 STEVENS CREEK RD	2014, 2010, 2006, 2001, 2000, 1996, 1991, 1986, 1985, 1982, 1980, 1978, 1975, 1974, 1970, 1968, 1966, 1965, 1964, 1963, 1962, 1957, 1955, 1950, 1946, 1945, 1942, 1940, 1936, 1935, 1931, 1930, 1926, 1925, 1922
3732 STEVENS CREEK BLVD	2014, 2010, 2001, 2000, 1982, 1980, 1978, 1974, 1970, 1968, 1966, 1965, 1964, 1963, 1962, 1960, 1955, 1950, 1946, 1945, 1942, 1940, 1936, 1935, 1931, 1930, 1926, 1925, 1922
3732 Stevens Creek Blvd	2006, 2001, 2000, 1996, 1991, 1986, 1985, 1982, 1980, 1978, 1975, 1974, 1970, 1968, 1966, 1965, 1964, 1963, 1962, 1960, 1957, 1955, 1950, 1946, 1945, 1942, 1940, 1936, 1935, 1931, 1930, 1926, 1925, 1922
3732 STEVENS CREEK RD	2014, 2010, 2006, 2001, 2000, 1996, 1986, 1985, 1982, 1980, 1978, 1975, 1974, 1970, 1968, 1966, 1965, 1964, 1962, 1950, 1946, 1945, 1942, 1940, 1936, 1935, 1931, 1930, 1926, 1925, 1922
3732 STEVENS CRELS BLVD	2014, 2010, 2006, 2001, 2000, 1996, 1991, 1986, 1985, 1982, 1978, 1975, 1974, 1970, 1968, 1966, 1965, 1964, 1963, 1962, 1960, 1957, 1955, 1950, 1946, 1945, 1942, 1940, 1936, 1935, 1931, 1930, 1926, 1925, 1922
3735 STEVENS CREEK BLVD	2014, 2010, 2006, 2001, 2000, 1996, 1991, 1986, 1985, 1982, 1980, 1978, 1975, 1974, 1968, 1966, 1965, 1964, 1963, 1962, 1960, 1957, 1955, 1950, 1946, 1945, 1942, 1940, 1936, 1935, 1931, 1930, 1926, 1925, 1922
3738 STEVENS CREEK BLVD	2014, 2010, 2006, 2001, 2000, 1991, 1986, 1985, 1982, 1980, 1978, 1974, 1968, 1966, 1965, 1964, 1963, 1962, 1960, 1957, 1955, 1950, 1946, 1945, 1942, 1940, 1936, 1935, 1931, 1930, 1926, 1925, 1922
3738 Stevens Creek Blvd	2010, 2006, 2001, 2000, 1996, 1991, 1986, 1985, 1982, 1980, 1978, 1975, 1974, 1970, 1968, 1966, 1965, 1964, 1963, 1962, 1960, 1957, 1955, 1950, 1946, 1945, 1942, 1940, 1936, 1935, 1931, 1930, 1926, 1925, 1922
3738 STEVENS CREEK RD	2014, 2010, 2006, 2001, 2000, 1996, 1991, 1986, 1985, 1982, 1980, 1978, 1975, 1974, 1970, 1968, 1965, 1964, 1962, 1955, 1950, 1946, 1945, 1942, 1940, 1936, 1935, 1931, 1930, 1926, 1925, 1922
3741 STEVENS CREEK BLVD	2014, 2010, 2006, 2001, 2000, 1996, 1991, 1986, 1985, 1982, 1980, 1978, 1974, 1968, 1966, 1965, 1964, 1963, 1962, 1960, 1957, 1955, 1950, 1946, 1945, 1942, 1940, 1936, 1935, 1931, 1930, 1926, 1925, 1922

Address Researched	Address Not Identified in Research Source
3741 STEVENS CREEK RD	2014, 2010, 2006, 2001, 2000, 1996, 1991, 1986, 1985, 1982, 1980, 1978, 1975, 1974, 1970, 1968, 1965, 1964, 1962, 1957, 1955, 1950, 1946, 1945, 1942, 1940, 1936, 1935, 1931, 1930, 1926, 1925, 1922
3743 STEVENS CREEK RD	2014, 2010, 2006, 2001, 2000, 1996, 1991, 1986, 1985, 1982, 1980, 1978, 1975, 1974, 1970, 1968, 1965, 1964, 1962, 1957, 1955, 1950, 1946, 1945, 1942, 1940, 1936, 1935, 1931, 1930, 1926, 1925, 1922
3744 STEVENS CREEK BLVD	2014, 2010, 2001, 2000, 1986, 1982, 1980, 1978, 1974, 1968, 1966, 1965, 1964, 1963, 1962, 1960, 1955, 1950, 1946, 1945, 1942, 1940, 1936, 1935, 1931, 1930, 1926, 1925, 1922
3744 Stevens Creek Blvd	2006, 2001, 2000, 1996, 1991, 1986, 1985, 1982, 1980, 1978, 1975, 1974, 1970, 1968, 1966, 1965, 1964, 1963, 1962, 1960, 1957, 1955, 1950, 1946, 1945, 1942, 1940, 1936, 1935, 1931, 1930, 1926, 1925, 1922
3744 STEVENS CREEK RD	2014, 2010, 2006, 2001, 2000, 1996, 1991, 1985, 1982, 1980, 1978, 1975, 1974, 1970, 1968, 1965, 1964, 1962, 1955, 1950, 1946, 1945, 1942, 1940, 1936, 1935, 1931, 1930, 1926, 1925, 1922
3745 STEVENS CREEK BLVD	2014, 2010, 2006, 2001, 2000, 1996, 1991, 1986, 1985, 1982, 1980, 1978, 1974, 1970, 1968, 1966, 1965, 1964, 1963, 1962, 1960, 1957, 1955, 1950, 1946, 1945, 1942, 1940, 1936, 1935, 1931, 1930, 1926, 1925, 1922
3745 STEVENS CREEK RD	2014, 2010, 2006, 2001, 2000, 1996, 1991, 1986, 1985, 1982, 1980, 1978, 1975, 1974, 1970, 1968, 1965, 1964, 1963, 1962, 1957, 1955, 1950, 1946, 1945, 1942, 1940, 1936, 1935, 1931, 1930, 1926, 1925, 1922
3747 STEVENS CREEK RD	2014, 2010, 2006, 2001, 2000, 1996, 1991, 1986, 1985, 1982, 1980, 1978, 1975, 1974, 1970, 1968, 1966, 1965, 1964, 1962, 1960, 1957, 1955, 1950, 1946, 1945, 1942, 1940, 1936, 1935, 1931, 1930, 1926, 1925, 1922
3749 STEVENS CREEK BLVD	2014, 2010, 2006, 2001, 2000, 1996, 1991, 1986, 1985, 1982, 1980, 1978, 1975, 1974, 1970, 1968, 1966, 1965, 1964, 1962, 1960, 1957, 1955, 1950, 1946, 1945, 1942, 1940, 1936, 1935, 1931, 1930, 1926, 1925, 1922
3749 STEVENS CREEK RD	2014, 2010, 2006, 2001, 2000, 1996, 1991, 1986, 1985, 1982, 1980, 1978, 1975, 1974, 1970, 1968, 1965, 1964, 1963, 1962, 1957, 1955, 1950, 1946, 1945, 1942, 1940, 1936, 1935, 1931, 1930, 1926, 1925, 1922
3751 STEVENS CREEK BLVD	2014, 2010, 2006, 2001, 2000, 1996, 1991, 1986, 1985, 1982, 1980, 1978, 1975, 1974, 1970, 1968, 1966, 1965, 1964, 1963, 1962, 1960, 1955, 1950, 1946, 1945, 1942, 1940, 1936, 1935, 1931, 1930, 1926, 1925, 1922
3751 STEVENS CREEK RD	2014, 2010, 2006, 2001, 2000, 1996, 1991, 1986, 1985, 1982, 1980, 1978, 1975, 1974, 1970, 1968, 1965, 1964, 1962, 1955, 1950, 1946, 1945, 1942, 1940, 1936, 1935, 1931, 1930, 1926, 1925, 1922
3752 STEVENS CREEK BLVD	2014, 2010, 2006, 2001, 2000, 1996, 1991, 1986, 1985, 1982, 1980, 1978, 1975, 1974, 1970, 1968, 1966, 1965, 1964, 1963, 1962, 1960, 1955, 1950, 1946, 1945, 1942, 1940, 1936, 1935, 1931, 1930, 1926, 1925, 1922
3752 STEVENS CREEK RD	2014, 2010, 2006, 2001, 2000, 1996, 1991, 1986, 1985, 1982, 1980, 1978, 1975, 1974, 1970, 1968, 1966, 1965, 1964, 1962, 1955, 1950, 1946, 1945, 1942, 1940, 1936, 1935, 1931, 1930, 1926, 1925, 1922
3758 STEVENS CREEK BLVD	2014, 2010, 2006, 2001, 2000, 1996, 1986, 1982, 1980, 1978, 1974, 1968, 1966, 1965, 1964, 1963, 1962, 1960, 1957, 1955, 1950, 1946, 1945, 1942, 1940, 1936, 1935, 1931, 1930, 1926, 1925, 1922
3758 STEVENS CREEK RD	2014, 2010, 2006, 2001, 2000, 1996, 1991, 1985, 1982, 1980, 1978, 1975, 1974, 1970, 1968, 1965, 1964, 1963, 1962, 1960, 1957, 1955, 1950, 1946, 1945, 1942, 1940, 1936, 1935, 1931, 1930, 1926, 1925, 1922
3766 STEVENS CREEK BLVD	2014, 2010, 2006, 2001, 2000, 1996, 1982, 1980, 1978, 1974, 1968, 1966, 1965, 1964, 1963, 1962, 1960, 1955, 1950, 1946, 1945, 1942, 1940, 1936, 1935, 1931, 1930, 1926, 1925, 1922

Address Researched	Address Not Identified in Research Source
3766 STEVENS CREEK RD	2014, 2010, 2006, 2001, 2000, 1996, 1991, 1986, 1985, 1982, 1980, 1978, 1975, 1974, 1970, 1968, 1965, 1964, 1962, 1955, 1950, 1946, 1945, 1942, 1940, 1936, 1935, 1931, 1930, 1926, 1925, 1922
3767 STEVENS CREEK BLVD	2014, 2010, 2006, 2001, 2000, 1996, 1991, 1986, 1985, 1982, 1980, 1978, 1975, 1974, 1970, 1968, 1966, 1965, 1964, 1963, 1962, 1960, 1955, 1950, 1946, 1945, 1942, 1940, 1936, 1935, 1931, 1930, 1926, 1925, 1922
3767 STEVENS CREEK RD	2014, 2010, 2006, 2001, 2000, 1996, 1991, 1986, 1985, 1982, 1980, 1978, 1975, 1974, 1970, 1968, 1966, 1965, 1964, 1962, 1955, 1950, 1946, 1945, 1942, 1940, 1936, 1935, 1931, 1930, 1926, 1925, 1922
3777 STEVENS CREEK BLVD	2014, 2010, 2006, 2000, 1986, 1980, 1978, 1974, 1968, 1966, 1965, 1964, 1962, 1960, 1957, 1955, 1950, 1946, 1945, 1942, 1940, 1936, 1935, 1931, 1930, 1926, 1925, 1922
3777 Stevens Creek Blvd	2006, 2001, 2000, 1996, 1991, 1986, 1985, 1982, 1980, 1978, 1975, 1974, 1970, 1968, 1966, 1965, 1964, 1963, 1962, 1960, 1957, 1955, 1950, 1946, 1945, 1942, 1940, 1936, 1935, 1931, 1930, 1926, 1925, 1922
3777 STEVENS CREEK RD	2014, 2010, 2006, 2001, 2000, 1996, 1986, 1985, 1982, 1978, 1974, 1970, 1968, 1965, 1964, 1963, 1962, 1957, 1955, 1950, 1946, 1945, 1942, 1940, 1936, 1935, 1931, 1930, 1926, 1925, 1922
3777 STEVNS CREEK BLVD	2014, 2010, 2006, 2001, 2000, 1996, 1991, 1986, 1985, 1982, 1978, 1975, 1974, 1970, 1968, 1966, 1965, 1964, 1963, 1962, 1960, 1957, 1955, 1950, 1946, 1945, 1942, 1940, 1936, 1935, 1931, 1930, 1926, 1925, 1922
3780 STEVENS CREEK BLVD	2014, 2010, 2001, 2000, 1982, 1978, 1974, 1968, 1966, 1965, 1964, 1963, 1962, 1960, 1957, 1955, 1950, 1946, 1945, 1942, 1940, 1936, 1935, 1931, 1930, 1926, 1925, 1922
3780 Stevens Creek Blvd	2006, 2001, 2000, 1996, 1991, 1986, 1985, 1982, 1980, 1978, 1975, 1974, 1970, 1968, 1966, 1965, 1964, 1963, 1962, 1960, 1957, 1955, 1950, 1946, 1945, 1942, 1940, 1936, 1935, 1931, 1930, 1926, 1925, 1922
3780 STEVENS CREEK RD	2014, 2010, 2006, 2001, 2000, 1996, 1991, 1986, 1985, 1982, 1980, 1978, 1975, 1974, 1970, 1968, 1965, 1964, 1962, 1957, 1955, 1950, 1946, 1945, 1942, 1940, 1936, 1935, 1931, 1930, 1926, 1925, 1922
3785 STEVENS CREEK BLVD	2014, 2010, 2006, 2000, 1980, 1978, 1974, 1970, 1968, 1966, 1965, 1964, 1963, 1962, 1960, 1957, 1955, 1950, 1946, 1945, 1942, 1940, 1936, 1935, 1931, 1930, 1926, 1925, 1922
3785 Stevens Creek Blvd	2006, 2001, 2000, 1996, 1991, 1986, 1985, 1982, 1980, 1978, 1975, 1974, 1970, 1968, 1966, 1965, 1964, 1963, 1962, 1960, 1957, 1955, 1950, 1946, 1945, 1942, 1940, 1936, 1935, 1931, 1930, 1926, 1925, 1922
3785 STEVENS CREEK RD	2014, 2010, 2006, 2001, 2000, 1996, 1991, 1986, 1985, 1982, 1978, 1975, 1974, 1970, 1968, 1965, 1964, 1962, 1960, 1957, 1955, 1950, 1946, 1945, 1942, 1940, 1936, 1935, 1931, 1930, 1926, 1925, 1922
3787 STEVENS CREEK BLVD	2014, 2010, 2006, 2000, 1986, 1985, 1982, 1980, 1978, 1975, 1974, 1970, 1968, 1966, 1965, 1964, 1963, 1962, 1960, 1957, 1955, 1950, 1946, 1945, 1942, 1940, 1936, 1935, 1931, 1930, 1926, 1925, 1922
3787 Stevens Creek Blvd	2006, 2001, 2000, 1996, 1991, 1986, 1985, 1982, 1980, 1978, 1975, 1974, 1970, 1968, 1966, 1965, 1964, 1963, 1962, 1960, 1957, 1955, 1950, 1946, 1945, 1942, 1940, 1936, 1935, 1931, 1930, 1926, 1925, 1922
3787 STEVENS CREEK RD	2014, 2010, 2006, 2001, 2000, 1996, 1986, 1985, 1982, 1980, 1978, 1975, 1974, 1970, 1968, 1966, 1965, 1964, 1963, 1962, 1960, 1957, 1955, 1950, 1946, 1945, 1942, 1940, 1936, 1935, 1931, 1930, 1926, 1925, 1922
3791 STEVENS CREEK BLVD	2014, 2010, 2006, 2001, 2000, 1996, 1991, 1986, 1985, 1982, 1980, 1978, 1974, 1970, 1968, 1966, 1965, 1964, 1963, 1962, 1960, 1957, 1955, 1950, 1946, 1945, 1942, 1940, 1936, 1935, 1931, 1930, 1926, 1925, 1922

Address Researched	Address Not Identified in Research Source
3796 STEVENS CREEK BLVD	2014, 2010, 2006, 2001, 2000, 1996, 1985, 1982, 1978, 1974, 1968, 1966, 1965, 1964, 1962, 1960, 1955, 1950, 1946, 1945, 1942, 1940, 1936, 1935, 1931, 1930, 1926, 1925, 1922
3796 STEVENS CREEK RD	2014, 2010, 2006, 2001, 2000, 1996, 1991, 1986, 1985, 1982, 1980, 1978, 1975, 1974, 1970, 1968, 1965, 1964, 1963, 1962, 1955, 1950, 1946, 1945, 1942, 1940, 1936, 1935, 1931, 1930, 1926, 1925, 1922
38 SARATOGA AVE	2014, 2010, 2006, 2001, 2000, 1996, 1991, 1986, 1985, 1982, 1980, 1978, 1975, 1968, 1966, 1965, 1964, 1963, 1962, 1960, 1957, 1955, 1950, 1946, 1945, 1942, 1940, 1936, 1935, 1931, 1930, 1926, 1925, 1922
380 NORTHAKE DR	2014, 2010, 2006, 2001, 2000, 1996, 1991, 1986, 1985, 1982, 1978, 1975, 1974, 1970, 1968, 1966, 1965, 1964, 1963, 1962, 1960, 1957, 1955, 1950, 1946, 1945, 1942, 1940, 1936, 1935, 1931, 1930, 1926, 1925, 1922
380 NORTHLAKE DR	2014, 2010, 2001, 1982, 1978, 1974, 1968, 1965, 1964, 1963, 1962, 1960, 1957, 1955, 1950, 1946, 1945, 1942, 1940, 1936, 1935, 1931, 1930, 1926, 1925, 1922
380 Northlake Dr	2006, 2001, 2000, 1996, 1991, 1986, 1985, 1982, 1980, 1978, 1975, 1974, 1970, 1968, 1966, 1965, 1964, 1963, 1962, 1960, 1957, 1955, 1950, 1946, 1945, 1942, 1940, 1936, 1935, 1931, 1930, 1926, 1925, 1922
380 NORTLILAKE DR	2014, 2010, 2006, 2001, 2000, 1996, 1991, 1986, 1985, 1982, 1980, 1978, 1974, 1970, 1968, 1966, 1965, 1964, 1963, 1962, 1960, 1957, 1955, 1950, 1946, 1945, 1942, 1940, 1936, 1935, 1931, 1930, 1926, 1925, 1922
3800 STEVENS CREEK BLVD	2014, 2010, 2006, 2001, 2000, 1996, 1991, 1986, 1985, 1982, 1980, 1978, 1975, 1974, 1970, 1968, 1966, 1965, 1964, 1963, 1962, 1960, 1955, 1950, 1946, 1945, 1942, 1940, 1936, 1935, 1931, 1930, 1926, 1925, 1922
3800 STEVENS CREEK RD	2014, 2010, 2006, 2001, 2000, 1996, 1991, 1986, 1985, 1982, 1980, 1978, 1975, 1974, 1970, 1968, 1966, 1965, 1964, 1963, 1962, 1960, 1955, 1950, 1946, 1945, 1942, 1940, 1936, 1935, 1931, 1930, 1926, 1925, 1922
3805 STEVENS CREEK BLVD	2014, 2010, 2006, 2001, 2000, 1996, 1991, 1986, 1985, 1982, 1980, 1978, 1975, 1974, 1970, 1968, 1966, 1965, 1964, 1963, 1962, 1960, 1955, 1950, 1946, 1945, 1942, 1940, 1936, 1935, 1931, 1930, 1926, 1925, 1922
3805 STEVENS CREEK RD	2014, 2010, 2006, 2001, 2000, 1996, 1991, 1986, 1985, 1982, 1980, 1978, 1975, 1974, 1970, 1968, 1966, 1965, 1964, 1963, 1962, 1960, 1955, 1950, 1946, 1945, 1942, 1940, 1936, 1935, 1931, 1930, 1926, 1925, 1922
3806 STEVENS CREEK BLVD	2014, 2010, 2001, 2000, 1996, 1982, 1978, 1974, 1968, 1966, 1965, 1964, 1963, 1962, 1960, 1957, 1955, 1950, 1946, 1945, 1942, 1940, 1936, 1935, 1931, 1930, 1926, 1925, 1922
3806 Stevens Creek Blvd	2006, 2001, 2000, 1996, 1991, 1986, 1985, 1982, 1980, 1978, 1975, 1974, 1970, 1968, 1966, 1965, 1964, 1963, 1962, 1960, 1957, 1955, 1950, 1946, 1945, 1942, 1940, 1936, 1935, 1931, 1930, 1926, 1925, 1922
3806 STEVENS CREEK RD	2014, 2010, 2006, 2001, 2000, 1996, 1991, 1986, 1985, 1982, 1980, 1978, 1975, 1974, 1970, 1968, 1965, 1964, 1963, 1962, 1957, 1955, 1950, 1946, 1945, 1942, 1940, 1936, 1935, 1931, 1930, 1926, 1925, 1922
381 NORTHLAKE DR	2014, 2010, 2006, 2001, 2000, 1996, 1991, 1986, 1985, 1982, 1978, 1975, 1974, 1970, 1968, 1966, 1965, 1964, 1963, 1962, 1960, 1957, 1955, 1950, 1946, 1945, 1942, 1940, 1936, 1935, 1931, 1930, 1926, 1925, 1922
3815 STEVENS CREEK BLVD	2014, 2010, 2006, 2001, 2000, 1996, 1991, 1986, 1985, 1982, 1980, 1978, 1975, 1974, 1970, 1968, 1966, 1965, 1964, 1963, 1962, 1960, 1955, 1950, 1946, 1945, 1942, 1940, 1936, 1935, 1931, 1930, 1926, 1925, 1922
3815 STEVENS CREEK RD	2014, 2010, 2006, 2001, 2000, 1996, 1991, 1986, 1985, 1982, 1980, 1978, 1975, 1974, 1970, 1968, 1966, 1965, 1964, 1963, 1962, 1955, 1950, 1946, 1945, 1942, 1940, 1936, 1935, 1931, 1930, 1926, 1925, 1922

Address Researched	Address Not Identified in Research Source
3825 STEVENS CREEK BLVD	2014, 2010, 2006, 2001, 2000, 1996, 1991, 1986, 1985, 1982, 1980, 1978, 1975, 1974, 1970, 1968, 1966, 1965, 1964, 1962, 1960, 1957, 1955, 1950, 1946, 1945, 1942, 1940, 1936, 1935, 1931, 1930, 1926, 1925, 1922
3825 STEVENS CREEK RD	2014, 2010, 2006, 2001, 2000, 1996, 1991, 1986, 1985, 1982, 1980, 1978, 1975, 1974, 1970, 1968, 1965, 1964, 1963, 1962, 1960, 1957, 1955, 1950, 1946, 1945, 1942, 1940, 1936, 1935, 1931, 1930, 1926, 1925, 1922
3828 STEVENS CREEK BLVD	2014, 2010, 2001, 2000, 1991, 1986, 1985, 1982, 1980, 1978, 1975, 1974, 1970, 1968, 1966, 1965, 1964, 1963, 1962, 1960, 1957, 1955, 1950, 1946, 1945, 1942, 1940, 1936, 1935, 1931, 1930, 1926, 1925, 1922
3828 Stevens Creek Blvd	2010, 2006, 2001, 2000, 1996, 1991, 1986, 1985, 1982, 1980, 1978, 1975, 1974, 1970, 1968, 1966, 1965, 1964, 1963, 1962, 1960, 1957, 1955, 1950, 1946, 1945, 1942, 1940, 1936, 1935, 1931, 1930, 1926, 1925, 1922
3830 Stevens Creek Blvd	2006, 2001, 2000, 1996, 1991, 1986, 1985, 1982, 1980, 1978, 1975, 1974, 1970, 1968, 1966, 1965, 1964, 1963, 1962, 1960, 1957, 1955, 1950, 1946, 1945, 1942, 1940, 1936, 1935, 1931, 1930, 1926, 1925, 1922
3830 STEVENS CREEK BLVD	2014, 2010, 2001, 2000, 1996, 1985, 1982, 1978, 1974, 1968, 1966, 1965, 1964, 1962, 1960, 1955, 1950, 1946, 1945, 1942, 1940, 1936, 1935, 1931, 1930, 1926, 1925, 1922
3830 STEVENS CREEK RD	2014, 2010, 2006, 2001, 2000, 1996, 1991, 1986, 1985, 1982, 1978, 1975, 1974, 1970, 1968, 1965, 1964, 1963, 1962, 1957, 1955, 1950, 1946, 1945, 1942, 1940, 1936, 1935, 1931, 1930, 1926, 1925, 1922
3838 STEVENS CREEK RD	2014, 2010, 2006, 2001, 2000, 1996, 1991, 1986, 1985, 1982, 1978, 1975, 1974, 1970, 1968, 1966, 1965, 1964, 1963, 1962, 1960, 1957, 1955, 1950, 1946, 1945, 1942, 1940, 1936, 1935, 1931, 1930, 1926, 1925, 1922
3839 STEVENS CREEK RD	2014, 2010, 2006, 2001, 2000, 1996, 1991, 1986, 1985, 1982, 1980, 1978, 1975, 1974, 1970, 1968, 1966, 1965, 1964, 1962, 1960, 1957, 1955, 1950, 1946, 1945, 1942, 1940, 1936, 1935, 1931, 1930, 1926, 1925, 1922
3851 STEVENS CREEK BLVD	2014, 2010, 2006, 2000, 1996, 1991, 1986, 1985, 1982, 1980, 1978, 1975, 1974, 1970, 1968, 1966, 1965, 1964, 1963, 1962, 1960, 1957, 1955, 1950, 1946, 1945, 1942, 1940, 1936, 1935, 1931, 1930, 1926, 1925, 1922
3875 STEVENS CREEK BLVD	2014, 2010, 2006, 2001, 2000, 1996, 1991, 1986, 1985, 1982, 1980, 1978, 1975, 1974, 1970, 1968, 1966, 1965, 1964, 1963, 1962, 1960, 1955, 1950, 1946, 1945, 1942, 1940, 1936, 1935, 1931, 1930, 1926, 1925, 1922
3875 STEVENS CREEK RD	2014, 2010, 2006, 2001, 2000, 1996, 1991, 1986, 1985, 1982, 1980, 1978, 1975, 1974, 1970, 1968, 1966, 1965, 1964, 1963, 1962, 1955, 1950, 1946, 1945, 1942, 1940, 1936, 1935, 1931, 1930, 1926, 1925, 1922
3888 STEVENS CREEK BLVD	2014, 2010, 2001, 2000, 1986, 1982, 1980, 1978, 1974, 1968, 1966, 1965, 1964, 1963, 1962, 1960, 1957, 1955, 1950, 1946, 1945, 1942, 1940, 1936, 1935, 1931, 1930, 1926, 1925, 1922
3888 Stevens Creek Blvd	2006, 2001, 2000, 1996, 1991, 1986, 1985, 1982, 1980, 1978, 1975, 1974, 1970, 1968, 1966, 1965, 1964, 1963, 1962, 1960, 1957, 1955, 1950, 1946, 1945, 1942, 1940, 1936, 1935, 1931, 1930, 1926, 1925, 1922
3888 STEVENS CREEK RD	2014, 2010, 2006, 2001, 2000, 1996, 1991, 1985, 1982, 1980, 1978, 1975, 1974, 1970, 1968, 1965, 1964, 1963, 1962, 1960, 1957, 1955, 1950, 1946, 1945, 1942, 1940, 1936, 1935, 1931, 1930, 1926, 1925, 1922
3895 STEVENS CREEK BLVD	2014, 2010, 2006, 2000, 1986, 1982, 1980, 1978, 1974, 1970, 1968, 1966, 1965, 1964, 1963, 1962, 1960, 1955, 1950, 1946, 1945, 1942, 1940, 1936, 1935, 1931, 1930, 1926, 1925, 1922
3895 Stevens Creek Blvd	2006, 2001, 2000, 1996, 1991, 1986, 1985, 1982, 1980, 1978, 1975, 1974, 1970, 1968, 1966, 1965, 1964, 1963, 1962, 1960, 1957, 1955, 1950, 1946, 1945, 1942, 1940, 1936, 1935, 1931, 1930, 1926, 1925, 1922

Address Researched	Address Not Identified in Research Source
3895 STEVENS CREEK RD	2014, 2010, 2006, 2001, 2000, 1996, 1986, 1985, 1982, 1980, 1978, 1975, 1974, 1970, 1968, 1966, 1965, 1964, 1962, 1957, 1955, 1950, 1946, 1945, 1942, 1940, 1936, 1935, 1931, 1930, 1926, 1925, 1922
3896 STEVENS CREEK BLVD	2014, 2010, 2006, 2001, 2000, 1986, 1982, 1978, 1974, 1968, 1966, 1965, 1964, 1962, 1960, 1957, 1955, 1950, 1946, 1945, 1942, 1940, 1936, 1935, 1931, 1930, 1926, 1925, 1922
3896 Stevens Creek Blvd	2006, 2001, 2000, 1996, 1991, 1986, 1985, 1982, 1980, 1978, 1975, 1974, 1970, 1968, 1966, 1965, 1964, 1963, 1962, 1960, 1957, 1955, 1950, 1946, 1945, 1942, 1940, 1936, 1935, 1931, 1930, 1926, 1925, 1922
3896 STEVENS CREEK RD	2014, 2010, 2006, 2001, 2000, 1996, 1991, 1978, 1975, 1974, 1970, 1968, 1965, 1964, 1963, 1962, 1957, 1955, 1950, 1946, 1945, 1942, 1940, 1936, 1935, 1931, 1930, 1926, 1925, 1922
3905 STEVENS CREEK BLVD	2014, 2010, 2006, 2001, 2000, 1996, 1991, 1986, 1985, 1982, 1980, 1978, 1975, 1974, 1970, 1968, 1966, 1965, 1964, 1962, 1960, 1955, 1950, 1946, 1945, 1942, 1940, 1936, 1935, 1931, 1930, 1926, 1925, 1922
3905 STEVENS CREEK RD	2014, 2010, 2006, 2001, 2000, 1996, 1991, 1986, 1985, 1982, 1980, 1978, 1975, 1974, 1970, 1968, 1966, 1965, 1964, 1963, 1962, 1955, 1950, 1946, 1945, 1942, 1940, 1936, 1935, 1931, 1930, 1926, 1925, 1922
3910 STEVENS CREEK BLVD	2014, 2010, 2001, 2000, 1982, 1978, 1974, 1968, 1966, 1965, 1964, 1963, 1962, 1960, 1957, 1955, 1950, 1946, 1945, 1942, 1940, 1936, 1935, 1931, 1930, 1926, 1925, 1922
3910 Stevens Creek Blvd	2006, 2001, 2000, 1996, 1991, 1986, 1985, 1982, 1980, 1978, 1975, 1974, 1970, 1968, 1966, 1965, 1964, 1963, 1962, 1960, 1957, 1955, 1950, 1946, 1945, 1942, 1940, 1936, 1935, 1931, 1930, 1926, 1925, 1922
3911 Stevens Creek Blvd	2006, 2001, 2000, 1996, 1991, 1986, 1985, 1982, 1980, 1978, 1975, 1974, 1970, 1968, 1966, 1965, 1964, 1963, 1962, 1960, 1957, 1955, 1950, 1946, 1945, 1942, 1940, 1936, 1935, 1931, 1930, 1926, 1925, 1922
3911 STEVENS CREEK BLVD	2014, 2010, 2006, 2000, 1982, 1980, 1978, 1974, 1968, 1966, 1965, 1964, 1963, 1962, 1960, 1957, 1955, 1950, 1946, 1945, 1942, 1940, 1936, 1935, 1931, 1930, 1926, 1925, 1922
3911 STEVENS CREEK RD	2014, 2010, 2006, 2001, 2000, 1996, 1986, 1985, 1982, 1980, 1978, 1975, 1974, 1970, 1968, 1966, 1965, 1964, 1963, 1962, 1960, 1957, 1955, 1950, 1946, 1945, 1942, 1940, 1936, 1935, 1931, 1930, 1926, 1925, 1922
3913 STEVENS CREEK BLVD	2014, 2010, 2006, 2001, 2000, 1996, 1991, 1986, 1985, 1982, 1980, 1978, 1975, 1974, 1970, 1968, 1966, 1965, 1964, 1963, 1962, 1960, 1955, 1950, 1946, 1945, 1942, 1940, 1936, 1935, 1931, 1930, 1926, 1925, 1922
3913 STEVENS CREEK RD	2014, 2010, 2006, 2001, 2000, 1996, 1991, 1986, 1985, 1982, 1980, 1978, 1975, 1974, 1970, 1968, 1966, 1965, 1964, 1963, 1962, 1955, 1950, 1946, 1945, 1942, 1940, 1936, 1935, 1931, 1930, 1926, 1925, 1922
3915 STEVENS CREEK BLVD	2014, 2010, 2006, 2001, 2000, 1996, 1991, 1986, 1985, 1982, 1980, 1978, 1975, 1974, 1970, 1968, 1966, 1965, 1964, 1963, 1962, 1960, 1955, 1950, 1946, 1945, 1942, 1940, 1936, 1935, 1931, 1930, 1926, 1925, 1922
3915 STEVENS CREEK RD	2014, 2010, 2006, 2001, 2000, 1996, 1991, 1986, 1985, 1982, 1980, 1978, 1975, 1974, 1970, 1968, 1966, 1965, 1964, 1963, 1962, 1960, 1955, 1950, 1946, 1945, 1942, 1940, 1936, 1935, 1931, 1930, 1926, 1925, 1922
3920 STEVENS CREEK BLVD	2014, 2010, 2006, 2001, 2000, 1996, 1991, 1986, 1985, 1982, 1978, 1974, 1970, 1968, 1966, 1965, 1964, 1963, 1962, 1960, 1957, 1955, 1950, 1946, 1945, 1942, 1940, 1936, 1935, 1931, 1930, 1926, 1925, 1922
3939 STEVENS CREEK BLVD	2014, 2010, 2006, 2001, 2000, 1982, 1980, 1978, 1974, 1968, 1966, 1965, 1964, 1962, 1960, 1957, 1955, 1950, 1946, 1945, 1942, 1940, 1936, 1935, 1931, 1930, 1926, 1925, 1922

Address Researched	Address Not Identified in Research Source
3939 Stevens Creek Blvd	2006, 2001, 2000, 1996, 1991, 1986, 1985, 1982, 1980, 1978, 1975, 1974, 1970, 1968, 1966, 1965, 1964, 1963, 1962, 1960, 1957, 1955, 1950, 1946, 1945, 1942, 1940, 1936, 1935, 1931, 1930, 1926, 1925, 1922
3939 STEVENS CREEK RD	2014, 2010, 2006, 2001, 2000, 1996, 1986, 1985, 1982, 1980, 1978, 1975, 1974, 1970, 1968, 1965, 1964, 1963, 1962, 1960, 1957, 1955, 1950, 1946, 1945, 1942, 1940, 1936, 1935, 1931, 1930, 1926, 1925, 1922
3940 STEVENS CREEK BLVD	2014, 2010, 2001, 2000, 1982, 1978, 1974, 1970, 1968, 1966, 1965, 1964, 1963, 1962, 1960, 1957, 1955, 1950, 1946, 1945, 1942, 1940, 1936, 1935, 1931, 1930, 1926, 1925, 1922
3941 STEVENS CREEK BLVD	2014, 2010, 2006, 2000, 1991, 1986, 1985, 1982, 1980, 1978, 1975, 1974, 1970, 1968, 1966, 1965, 1964, 1963, 1962, 1960, 1957, 1955, 1950, 1946, 1945, 1942, 1940, 1936, 1935, 1931, 1930, 1926, 1925, 1922
3941 Stevens Creek Blvd	2014, 2006, 2001, 2000, 1996, 1991, 1986, 1985, 1982, 1980, 1978, 1975, 1974, 1970, 1968, 1966, 1965, 1964, 1963, 1962, 1960, 1957, 1955, 1950, 1946, 1945, 1942, 1940, 1936, 1935, 1931, 1930, 1926, 1925, 1922
3980 STEVENS CREEK BLVD	2014, 2010, 2001, 2000, 1996, 1991, 1986, 1985, 1982, 1980, 1978, 1975, 1974, 1970, 1968, 1966, 1965, 1964, 1963, 1962, 1960, 1957, 1955, 1950, 1946, 1945, 1942, 1940, 1936, 1935, 1931, 1930, 1926, 1925, 1922
3998 STEVENS CREEK BLVD	2014, 2010, 2006, 2001, 2000, 1996, 1991, 1986, 1985, 1982, 1980, 1978, 1975, 1974, 1968, 1966, 1965, 1964, 1963, 1962, 1960, 1957, 1955, 1950, 1946, 1945, 1942, 1940, 1936, 1935, 1931, 1930, 1926, 1925, 1922
4 S SARATOGA AVE	2014, 2010, 2006, 2001, 2000, 1996, 1991, 1986, 1985, 1982, 1978, 1975, 1974, 1970, 1968, 1966, 1965, 1964, 1963, 1962, 1960, 1957, 1955, 1950, 1946, 1945, 1942, 1940, 1936, 1935, 1931, 1930, 1926, 1925, 1922
4 SARATOGA AVE	2014, 2010, 2006, 2000, 1996, 1986, 1985, 1982, 1978, 1975, 1970, 1968, 1966, 1965, 1964, 1963, 1962, 1960, 1955, 1950, 1946, 1945, 1942, 1940, 1936, 1935, 1931, 1930, 1926, 1925, 1922
40 SARATOGA AVE	2014, 2010, 2006, 2001, 2000, 1996, 1991, 1986, 1985, 1982, 1978, 1968, 1966, 1965, 1964, 1963, 1962, 1960, 1957, 1955, 1950, 1946, 1945, 1942, 1940, 1936, 1935, 1931, 1930, 1926, 1925, 1922
42 SARATOGA AVE	2014, 2010, 2006, 2001, 2000, 1996, 1991, 1986, 1985, 1982, 1980, 1978, 1975, 1970, 1968, 1966, 1965, 1964, 1963, 1962, 1960, 1957, 1955, 1950, 1946, 1945, 1942, 1940, 1936, 1935, 1931, 1930, 1926, 1925, 1922
44 SARATOGA AVE	2014, 2010, 2006, 2000, 1996, 1991, 1986, 1982, 1978, 1975, 1970, 1968, 1966, 1965, 1964, 1963, 1962, 1960, 1957, 1955, 1950, 1946, 1945, 1942, 1940, 1936, 1935, 1931, 1930, 1926, 1925, 1922
46 SARATOGA AVE	2014, 2010, 2006, 2000, 1982, 1978, 1968, 1966, 1965, 1964, 1963, 1962, 1960, 1957, 1955, 1950, 1946, 1945, 1942, 1940, 1936, 1935, 1931, 1930, 1926, 1925, 1922
46 Saratoga Ave	2006, 2001, 2000, 1996, 1991, 1986, 1985, 1982, 1980, 1978, 1975, 1974, 1970, 1968, 1966, 1965, 1964, 1963, 1962, 1960, 1957, 1955, 1950, 1946, 1945, 1942, 1940, 1936, 1935, 1931, 1930, 1926, 1925, 1922
5 SARATOGA AVE	2014, 2010, 2000, 1996, 1991, 1986, 1985, 1982, 1980, 1978, 1970, 1968, 1966, 1965, 1964, 1963, 1962, 1960, 1957, 1955, 1950, 1946, 1945, 1942, 1940, 1936, 1935, 1931, 1930, 1926, 1925, 1922
6 SARATOGA AVE	2014, 2010, 2006, 2001, 2000, 1996, 1991, 1986, 1985, 1982, 1978, 1975, 1970, 1968, 1966, 1965, 1964, 1963, 1962, 1960, 1957, 1955, 1950, 1946, 1945, 1942, 1940, 1936, 1935, 1931, 1930, 1926, 1925, 1922
7 SARATOGA AVE	2014, 2010, 2006, 2001, 2000, 1996, 1991, 1986, 1985, 1982, 1980, 1978, 1975, 1970, 1968, 1966, 1965, 1964, 1963, 1962, 1960, 1957, 1955, 1950, 1946, 1945, 1942, 1940, 1936, 1935, 1931, 1930, 1926, 1925, 1922

Address Researched	Address Not Identified in Research Source
7458 SARATOGA AVE	2014, 2010, 2006, 2001, 2000, 1996, 1991, 1986, 1985, 1982, 1980, 1978, 1974, 1970, 1968, 1966, 1965, 1964, 1963, 1962, 1960, 1957, 1955, 1950, 1946, 1945, 1942, 1940, 1936, 1935, 1931, 1930, 1926, 1925, 1922
8 SARATOGA AVE	2014, 2010, 2006, 2001, 2000, 1996, 1986, 1985, 1982, 1978, 1970, 1968, 1966, 1965, 1964, 1963, 1962, 1960, 1957, 1955, 1950, 1946, 1945, 1942, 1940, 1936, 1935, 1931, 1930, 1926, 1925, 1922
8 W SARATOGA AVE	2014, 2010, 2006, 2001, 2000, 1996, 1991, 1986, 1985, 1982, 1978, 1975, 1974, 1970, 1968, 1966, 1965, 1964, 1963, 1962, 1960, 1957, 1955, 1950, 1946, 1945, 1942, 1940, 1936, 1935, 1931, 1930, 1926, 1925, 1922
9 SARATOGA AVE	2014, 2010, 2006, 2000, 1996, 1991, 1986, 1985, 1982, 1978, 1975, 1970, 1968, 1966, 1965, 1964, 1963, 1962, 1960, 1957, 1955, 1950, 1946, 1945, 1942, 1940, 1936, 1935, 1931, 1930, 1926, 1925, 1922

TARGET PROPERTY: ADDRESS NOT IDENTIFIED IN RESEARCH SOURCE

The following Target Property addresses were researched for this report, and the addresses were not identified in the research source.

Address Researched

Address Not Identified in Research Source

Stevens Creek Boulevard

2014, 2010, 2006, 2001, 2000, 1996, 1991, 1986, 1985, 1982, 1980, 1978, 1975, 1974, 1970, 1968, 1966, 1965, 1964, 1963, 1962, 1960, 1957, 1955, 1950, 1946, 1945, 1942, 1940, 1936, 1935, 1931, 1930, 1926, 1925, 1922

Garden City Project

Stevens Creek Boulevard San Jose, CA 95117

Inquiry Number: 5909614.8 December 18, 2019

EDR Building Permit Report

Target Property and Adjoining Properties



TABLE OF CONTENTS

SECTION

About This Report
Executive Summary
Findings
Glossary

Thank you for your business.Please contact EDR at 1-800-352-0050 with any questions or comments.

Disclaimer - Copyright and Trademark Notice

This Report contains certain information obtained from a variety of public and other sources reasonably available to Environmental Data Resources, Inc. It cannot be concluded from this Report that coverage information for the target and surrounding properties does not exist from other sources. NO WARRANTY EXPRESSED OR IMPLIED, IS MADE WHATSOEVER IN CONNECTION WITH THIS REPORT. ENVIRONMENTAL DATA RESOURCES, INC. SPECIFICALLY DISCLAIMS THE MAKING OF ANY SUCH WARRANTIES, INCLUDING WITHOUT LIMITATION, MERCHANTABILITY OR FITNESS FOR A PARTICULAR USE OR PURPOSE. ALL RISK IS ASSUMED BY THE USER. IN NO EVENT SHALL ENVIRONMENTAL DATA RESOURCES, INC. BE LIABLE TO ANYONE, WHETHER ARISING OUT OF ERRORS OR OMISSIONS, NEGLIGENCE, ACCIDENT OR ANY OTHER CAUSE, FOR ANY LOSS OR DAMAGE, INCLUDING. WITHOUT LIMITATION, SPECIAL, INCIDENTAL, CONSEQUENTIAL, OR EXEMPLARY DAMAGES. ANY LIABILITY ON THE PART OF ENVIRONMENTAL DATA RESOURCES, INC. IS STRICTLY LIMITED TO A REFUND OF THE AMOUNT PAID FOR THIS REPORT. Purchaser accepts this Report "AS IS". Any analyses, estimates, ratings, environmental risk levels or risk codes provided in this Report are provided for illustrative purposes only, and are not intended to provide, nor should they be interpreted as providing any facts regarding, or prediction orforecast of, any environmental risk for any property. Only a Phase I Environmental Site Assessment performed by an environmental professional can provide information regarding the environmental risk for any property. Additionally, the information provided in this Report is not to be construed as legal advice.

Copyright 2017 by Environmental Data Resources, Inc. All rights reserved. Reproduction in any media or format, in whole or in part, of any report or map of Environmental Data Resources, Inc. or its affiliates is prohibited without prior written permission.

EDR and its logos (including Sanborn and Sanborn Map) are trademarks of Environmental Data Resources, Inc. or its affiliates. All other trademarks used herein are the property of their respective owners.

EDR BUILDING PERMIT REPORT

About This Report

The EDR Building Permit Report provides a practical and efficient method to search building department records for indications of environmental conditions. Generated via a search of municipal building permit records gathered from more than 1,600 cities nationwide, this report will assist you in meeting the search requirements of EPA's Standards and Practices for All Appropriate Inquiries (40 CFR Part 312), the ASTM Standard Practice for Environmental Site Assessments (E 1527-13), or custom requirements developed for the evaluation of environmental risk associated with a parcel of real estate.

Building permit data can be used to identify current and/or former operations and structures/features of environmental concern. The data can provide information on a target property and adjoining properties such as the presence of underground storage tanks, pump islands, sumps, drywells, etc., as well as information regarding water, sewer, natural gas, electrical connection dates, and current/former septic tanks.

ASTM and EPA Requirements

ASTM E 1527-13 lists building department records as a "standard historical source," as detailed in § 8.3.4.7: "Building Department Records - The term building department records means those records of the local government in which the property is located indicating permission of the local government to construct, alter, or demolish improvements on the property." ASTM also states that "Uses in the area surrounding the property shall be identified in the report, but this task is required only to the extent that this information is revealed in the course of researching the property itself."

EPA's Standards and Practices for All Appropriate Inquires (AAI) states: "§312.24: Reviews of historical sources of information. (a) Historical documents and records must be reviewed for the purposes of achieving the objectives and performance factors of §312.20(e) and (f). Historical documents and records may include, but are not limited to, aerial photographs, fire insurance maps, building department records, chain of title documents, and land use records."

Methodology

EDR has developed the EDR Building Permit Report through our partnership with BuildFax, the nation's largest repository of building department records. BuildFax collects, updates, and manages building department records from local municipal governments. The database now includes 30 million permits, on more than 10 million properties across 1,600 cities in the United States.

The EDR Building Permit Report comprises local municipal building permit records, gathered directly from local jurisdictions, including both target property and adjoining properties. Years of coverage vary by municipality. Data reported includes (where available): date of permit, permit type, permit number, status, valuation, contractor company, contractor name, and description.

Incoming permit data is checked at seven stages in a regimented quality control process, from initial data source interview, to data preparation, through final auditing. To ensure the building department is accurate, each of the seven quality control stages contains, on average, 15 additional quality checks, resulting in a process of approximately 105 quality control "touch points."

For more information about the EDR Building Permit Report, please contact your EDR Account Executive at (800) 352-0050.





EXECUTIVE SUMMARY: SEARCH DOCUMENTATION

A search of building department records was conducted by Environmental Data Resources, Inc (EDR) on behalf of TRC on Dec 18, 2019.

TARGET PROPERTY

Stevens Creek Boulevard San Jose, CA 95117

SEARCH METHODS

EDR searches available lists for both the Target Property and Surrounding Properties.

RESEARCH SUMMARY

Building permits identified: YES

The following research sources were consulted in the preparation of this report. An "X" indicates where information was identified in the source and provided in this report.

San Jose

<u>Year</u>	Source	<u>TP</u>	<u>Adjoining</u>
2019	City of San Jose, Department of Planning, Building and		Χ
2018	City of San Jose, Department of Planning, Building and		Х
2017	City of San Jose, Department of Planning, Building and		Χ
2016	City of San Jose, Department of Planning, Building and		Х
2015	City of San Jose, Department of Planning, Building and		Χ
2014	City of San Jose, Department of Planning, Building and		X
2013	City of San Jose, Department of Planning, Building and		Χ
2012	City of San Jose, Department of Planning, Building and		X
2011	City of San Jose, Department of Planning, Building and		Χ
2010	City of San Jose, Department of Planning, Building and		X
2009	City of San Jose, Department of Planning, Building and		Χ
2008	City of San Jose, Department of Planning, Building and		X
2007	City of San Jose, Department of Planning, Building and		Χ
2006	City of San Jose, Department of Planning, Building and		X
2005	City of San Jose, Department of Planning, Building and		X
2004	City of San Jose, Department of Planning, Building and		X
2003	City of San Jose, Department of Planning, Building and		X
2002	City of San Jose, Department of Planning, Building and		X
2001	City of San Jose, Department of Planning, Building and		Χ
2000	City of San Jose, Department of Planning, Building and		
1999	City of San Jose, Department of Planning, Building and		
1998	City of San Jose, Department of Planning, Building and		
1997	City of San Jose, Department of Planning, Building and		
1996	City of San Jose, Department of Planning, Building and		
1995	City of San Jose, Department of Planning, Building and		
1994	City of San Jose, Department of Planning, Building and		
1993	City of San Jose, Department of Planning, Building and		
1992	City of San Jose, Department of Planning, Building and		

EXECUTIVE SUMMARY: SEARCH DOCUMENTATION

<u>Year</u>	Source	<u>TP</u>	<u>Adjoining</u>
1991	City of San Jose, Department of Planning, Building and		
1990	City of San Jose, Department of Planning, Building and		
1989	City of San Jose, Department of Planning, Building and		
1988	City of San Jose, Department of Planning, Building and		
1987	City of San Jose, Department of Planning, Building and		
1986	City of San Jose, Department of Planning, Building and		
1985	City of San Jose, Department of Planning, Building and		
1984	City of San Jose, Department of Planning, Building and		
1983	City of San Jose, Department of Planning, Building and		
1982	City of San Jose, Department of Planning, Building and		
1981	City of San Jose, Department of Planning, Building and		
1980	City of San Jose, Department of Planning, Building and		
1979	City of San Jose, Department of Planning, Building and		
1978	City of San Jose, Department of Planning, Building and		
1977	City of San Jose, Department of Planning, Building and		
1976	City of San Jose, Department of Planning, Building and		
1975	City of San Jose, Department of Planning, Building and		
1974	City of San Jose, Department of Planning, Building and		
1973	City of San Jose, Department of Planning, Building and		
1972	City of San Jose, Department of Planning, Building and		
1971	City of San Jose, Department of Planning, Building and		
1970	City of San Jose, Department of Planning, Building and		
1969	City of San Jose, Department of Planning, Building and		
1968	City of San Jose, Department of Planning, Building and		
1967	City of San Jose, Department of Planning, Building and		
1966	City of San Jose, Department of Planning, Building and		
1965	City of San Jose, Department of Planning, Building and		
1964	City of San Jose, Department of Planning, Building and		
1963	City of San Jose, Department of Planning, Building and		
1962	City of San Jose, Department of Planning, Building and		
1961	City of San Jose, Department of Planning, Building and		
1960	City of San Jose, Department of Planning, Building and		
1959	City of San Jose, Department of Planning, Building and		
1958	City of San Jose, Department of Planning, Building and		
1957	City of San Jose, Department of Planning, Building and		
1956	City of San Jose, Department of Planning, Building and		
1955	City of San Jose, Department of Planning, Building and		
1954	City of San Jose, Department of Planning, Building and		
1953	City of San Jose, Department of Planning, Building and		
1952	City of San Jose, Department of Planning, Building and		
1951	City of San Jose, Department of Planning, Building and		
1950	City of San Jose, Department of Planning, Building and		
1949	City of San Jose, Department of Planning, Building and		
1948	City of San Jose, Department of Planning, Building and		
1947	City of San Jose, Department of Planning, Building and		

EXECUTIVE SUMMARY: SEARCH DOCUMENTATION

<u>Year</u>	<u>Source</u>	<u>TP</u>	<u>Adjoining</u>
1946	City of San Jose, Department of Planning, Building and		
1945	City of San Jose, Department of Planning, Building and		
1944	City of San Jose, Department of Planning, Building and		
1943	City of San Jose, Department of Planning, Building and		
1942	City of San Jose, Department of Planning, Building and		
1941	City of San Jose, Department of Planning, Building and		
1940	City of San Jose, Department of Planning, Building and		
1939	City of San Jose, Department of Planning, Building and		
1938	City of San Jose, Department of Planning, Building and		
1937	City of San Jose, Department of Planning, Building and		
1936	City of San Jose, Department of Planning, Building and		
1935	City of San Jose, Department of Planning, Building and		
1934	City of San Jose, Department of Planning, Building and		
1933	City of San Jose, Department of Planning, Building and		
1932	City of San Jose, Department of Planning, Building and		
1931	City of San Jose, Department of Planning, Building and		
1930	City of San Jose, Department of Planning, Building and		
1929	City of San Jose, Department of Planning, Building and		
1928	City of San Jose, Department of Planning, Building and		
1927	City of San Jose, Department of Planning, Building and		

Santa Clara

<u>Year</u>	<u>Source</u>	<u>TP</u>	<u>Adjoining</u>
2019	City of Santa Clara, Building Inspection Division		Χ
2018	City of Santa Clara, Building Inspection Division		X
2017	City of Santa Clara, Building Inspection Division		X
2016	City of Santa Clara, Building Inspection Division		X
2015	City of Santa Clara, Building Inspection Division		X
2014	City of Santa Clara, Building Inspection Division		X
2013	City of Santa Clara, Building Inspection Division		
2012	City of Santa Clara, Building Inspection Division		X
2011	City of Santa Clara, Building Inspection Division		X
2010	City of Santa Clara, Building Inspection Division		X
2009	City of Santa Clara, Building Inspection Division		X
2008	City of Santa Clara, Building Inspection Division		X
2007	City of Santa Clara, Building Inspection Division		X
2006	City of Santa Clara, Building Inspection Division		X
2005	City of Santa Clara, Building Inspection Division		X
2004	City of Santa Clara, Building Inspection Division		X
2003	City of Santa Clara, Building Inspection Division		X
2002	City of Santa Clara, Building Inspection Division		X
2001	City of Santa Clara, Building Inspection Division		X
2000	City of Santa Clara, Building Inspection Division		X
1999	City of Santa Clara, Building Inspection Division		

EXECUTIVE SUMMARY: SEARCH DOCUMENTATION

<u>Year</u>	Source	<u>TP</u>	<u>Adjoining</u>
1998	City of Santa Clara, Building Inspection Division		
1997	City of Santa Clara, Building Inspection Division		
1996	City of Santa Clara, Building Inspection Division		
1995	City of Santa Clara, Building Inspection Division		
1994	City of Santa Clara, Building Inspection Division		
1993	City of Santa Clara, Building Inspection Division		Х
1992	City of Santa Clara, Building Inspection Division		
1991	City of Santa Clara, Building Inspection Division		
1990	City of Santa Clara, Building Inspection Division		
1989	City of Santa Clara, Building Inspection Division		
1988	City of Santa Clara, Building Inspection Division		
1987	City of Santa Clara, Building Inspection Division		
1986	City of Santa Clara, Building Inspection Division		
1985	City of Santa Clara, Building Inspection Division		
1984	City of Santa Clara, Building Inspection Division		
1983	City of Santa Clara, Building Inspection Division		
1982	City of Santa Clara, Building Inspection Division		
1981	City of Santa Clara, Building Inspection Division		
1980	City of Santa Clara, Building Inspection Division		
1979	City of Santa Clara, Building Inspection Division		
1978	City of Santa Clara, Building Inspection Division		
1977	City of Santa Clara, Building Inspection Division		
1976	City of Santa Clara, Building Inspection Division		
1975	City of Santa Clara, Building Inspection Division		
1974	City of Santa Clara, Building Inspection Division		
1973	City of Santa Clara, Building Inspection Division		
1972	City of Santa Clara, Building Inspection Division		
1971	City of Santa Clara, Building Inspection Division		
1970	City of Santa Clara, Building Inspection Division		
1969	City of Santa Clara, Building Inspection Division		
1968	City of Santa Clara, Building Inspection Division		
1967	City of Santa Clara, Building Inspection Division		
1966	City of Santa Clara, Building Inspection Division		
1965	City of Santa Clara, Building Inspection Division		
1964	City of Santa Clara, Building Inspection Division		
1963	City of Santa Clara, Building Inspection Division		
1962	City of Santa Clara, Building Inspection Division		
1961	City of Santa Clara, Building Inspection Division		
1960	City of Santa Clara, Building Inspection Division		
1959	City of Santa Clara, Building Inspection Division		
1958	City of Santa Clara, Building Inspection Division		
1957	City of Santa Clara, Building Inspection Division		
1956	City of Santa Clara, Building Inspection Division		

Name: JurisdictionName

Years: Years Source: Source Phone: Phone

BUILDING DEPARTMENT RECORDS SEARCHED

Name: San Jose Years: 1927-2019

Source: City of San Jose, Department of Planning, Building and Code Enforcement, SAN JOSE, CA

Phone: (408) 535-3555

Name: Santa Clara Years: 1956-2019

Source: City of Santa Clara, Building Inspection Division, SANTA CLARA, CA

Phone: (408) 615-2200

Name: Livermore Years: 1988-2019

Source: City of Livermore, Community Devlopment, Building Department, LIVERMORE, CA

Phone: (925) 960-4410

Name: Milpitas Years: 1986-2019

Source: City of Milpitas, Building and Safety Department, Milpitas, CA

Phone: (408) 586-3240

Name: Redding Years: 1926-2019

Source: City of Redding, Development Services, Building Division, REDDING, CA

Phone: 530-225-4014

Name: Santa Clara County Unincorporated Area

Years: 1960-2018

Source: Santa Clara County, Development Services Office, MORGAN HILL, CA

Phone: (408) 299-5700

TARGET PROPERTY FINDINGS

TARGET PROPERTY DETAIL

Stevens Creek Boulevard San Jose, CA 95117

No Permits Found

ADJOINING PROPERTY DETAIL

The following Adjoining Property addresses were researched for this report. Detailed findings are provided for each address.

BOYNTON AVE

321 BOYNTON AVE

Date: 8/21/2015

Permit Type:

Description: RE-ROOF FROM COMP TO COMP Townhouse

Permit Description:

Work Class: ReRoof

Proposed Use: Multiple Attached Dwellings Townhouse

Permit Number: 2015-030622-000-00-MF

Status: Finaled Valuation: \$25,830.00

Contractor Company:

Contractor Name: NEIGHBORS ROOFING & GUTTERS

Date: 6/8/2007

Permit Type:

Description: [P 100%] R&R WATER HEATER IN GARAGE.

Permit Description: Multiple Attached Dwellings

Work Class: Sub-Trades Only

Proposed Use: Condo

Permit Number: 2007-018497-000-00-MF

Status: Expired Valuation: \$0.00

Contractor Company:

Contractor Name: NONE

323 BOYNTON AVE

Date: 8/21/2015

Permit Type:

Description: RE-ROOF FROM COMP TO COMP Townhouse

Permit Description:

Work Class: ReRoof

Proposed Use: Multiple Attached Dwellings Townhouse

Permit Number: 2015-030625-000-00-MF

Status: Finaled Valuation: \$25,830.00

Contractor Company:

Contractor Name: NEIGHBORS ROOFING & GUTTERS

JOY LN

3726 JOY LN

Date: 3/10/2005

Permit Type:

Description: 2 NEW ATTACHED TOWNHOUSES (BUILDING C) HABITABLE: 3,500 SF / ATTCHED

GARAGE: 892 SF

Permit Description: Multiple Attached Dwellings

Work Class: New Construction Proposed Use: Townhouse

Permit Number: 2004-116536-000-00-MF

Status: Finaled Valuation: \$236,250.00

Contractor Company:

Contractor Name: ALPHA PROPERTY DEVELOPMENT

NORTHLAKE DR

340 NORTHLAKE DR

Date: 7/19/2005

Permit Type: Description:

Permit Description:

Work Class: Sub-Trades Only
Proposed Use: Recreation Building
Permit Number: 2005-034528-000-00-Cl

Status:

Valuation: \$0.00

Contractor Company: Contractor Name:

345 NORTHLAKE DR

Date: 3/15/2016

Permit Type: Commercial/Industrial

Description: PERMIT TO FINAL PERMIT # 11-008246. BUILDING FINAL ONLY REQUIRED. SCOPE

INCLUDES: CONVERT (E) OFFICE TO A RELIGIOUS CENTER..INTERIOR IMPROVEMENTS TO AN (E) BUILDING. WAS LAUNDRYMAT & OFFICES

IMPROVEMENTS CONSIST OF REWORKING (E) SPACE TO INCLUDE A PRAYER HALL, KITCHEN & CAFETERIA, CLEANSING ROOM, MEETING AREA, ACTIVITY ROOM, NEW BATHROOM AND REMODEL (E) BATHROOMS. Church PERMIT TO

FINAL

Permit Description: Building

Work Class: Tenant Improvement

Proposed Use: Church

Permit Number: 2016-108696-000-00-CI

Status: Finaled Valuation: \$229,125.00

Contractor Company: Contractor Name:

Date: 6/3/2011

Permit Type:

Description: MECHANICAL PERMIT FOR: CONVERSION OF (E) OFFICE TO A CHURCH AND

ROOF TOP MECHANICAL UNITS Church

Permit Description:

Work Class: Tenant Improvement

Proposed Use: Commercial/Industrial Church
Permit Number: 2011-017782-000-00-CI

Status: Finaled Valuation: \$0.00

Contractor Company:

Contractor Name: MIRSAD BESLAGIC|MB CONSTRUCTION

Date: 2/16/2011

Permit Type:

Description: CONVERT (E) OFFICE TO A RELIGIOUS CENTER..INTERIOR IMPROVEMENTS TO

AN (E) BUILDING. WAS LAUNDRYMAT & OFFICES IMPROVEMENTS CONSIST OF REWORKING (E) SPACE TO INCLUDE A PRAYER HALL, KITCHEN & CAFETERIA, CLEANSING ROOM, MEETING AREA, ACTIVITY ROOM, NEW BATHROOM AND

REMODEL (EX) BATHROOMS. Church

Permit Description:

Work Class: Tenant Improvement

Proposed Use: Commercial/Industrial Church
Permit Number: 2011-008246-000-00-CI
Status: Under Inspection

Valuation: \$201,419.00

Contractor Company:

Contractor Name: MIRSAD BESLAGIC|MB CONSTRUCTION

Date: 3/1/2010

Permit Type:

Description: FIRE DAMAGE: DEMO LAUNDRYMAT INTERIOR AND BURNED ROOF.REPAIR

ROOF AND WINDOWS AT UNITS 345, 347 AT EAST END ANDREBUILD AS OPEN MEETING RMS/OFFICES.TOTAL UNITS 345, 347 & 349 AS PER FIRE REPORT. OCCUPANCY PERMITS NEEDED FOR FUTURE TENANTS. SEE BP # 11-008246 FOR

TI Office

Permit Description:

Work Class: Additions/Alterations

Proposed Use: Commercial/Industrial Office
Permit Number: 2010-006546-000-00-CI

Status: Finaled Valuation: \$180,000.00

Contractor Company:

Contractor Name: NONE

Date: 4/1/2009

Permit Type:

Description: ELECTRICAL SERVICE SURVEY. ELECTRIC METER TO RESTORE POWER TO

TENANT & RESTROOM & STORGE RM, 355, 357 & 361 NORTHLAKE DR.

Permit Description: Commercial/Industrial

Work Class: Sub-Trades Only

Proposed Use: Office

Permit Number: 2009-012127-000-00-CI

Status: Expired Valuation: \$0.00

Contractor Company:

Contractor Name: NONE

Date: 3/30/2009

Permit Type: Description:

Permit Description:

Work Class: Fire Proposed Use: Survey

Permit Number: 2009-011873-000-00-IR

Status:

Valuation: \$0.00

Contractor Company:

Contractor Name: NONE

357 NORTHLAKE DR

Date: 4/25/2005

Permit Type:

Description: INSTALL 4 HAIR WASH BASINS.

Permit Description: Commercial/Industrial

Work Class: Sub-Trades Only

Proposed Use: Retail

Permit Number: 2005-024064-000-00-CI

Status: Expired Valuation: \$0.00

Contractor Company:

Contractor Name: W & F CONSTRUCTION

Date: 3/29/2005

Permit Type:

Description: UPGRADE ELECTRICAL RECEPTICLES.

Permit Description: Commercial/Industrial
Work Class: Sub-Trades Only

Proposed Use: Undefined

Permit Number: 2005-009430-000-00-CI

Status: Finaled Valuation: \$0.00

Contractor Company:

Contractor Name: W & F CONSTRUCTION

380 NORTHLAKE DR

Date: 4/23/2019

Permit Type: Multiple Attached Dwellings

Description: 1) KITCHEN UPGRADE 80 SQ FT: R/R SINK, STOVE, HOOD, AND DISHWASHER IN

SAME LOCATION. ADD ASSOCIATED ELECTRICAL AS NEEDED PER CODE.2) BATHROOM UPGRADE 30 SQ FT: R/R SINK AND TUB/SHOWER IN SAME LOCATION. ASSOCIATED ELECTRICAL AS NEEDED PER CODE Apartment

KITCHEN & BATHROOM REMODELS

Permit Description: Electrical Plumbing Mechanical

Work Class: Additions/Alterations

Proposed Use: Apartment

Permit Number: 2019-115676-000-00-MF

Status: Under Inspection

Valuation: \$0.00

Contractor Company: Contractor Name:

Date: 2/1/2019

Permit Type: Multiple Attached Dwellings

Description: SCOPE OF WORK: 1) MINOR KITCHEN REMODEL - R/R EXISTING EXHAUST FAN -

R/R EXISTING PLUMBING - ELECTRICAL UPGRADES 2) MINOR BATHROOM REMODELS (2) - R/R EXISTING PLUMBING LIKE FOR LIKE - R/R EXISTING LIGHTING FIXTURE Apt/Condo/Townhouse MINOR KITCHEN REMODEL - UNIT 40

Permit Description: Electrical Plumbing Mechanical

Work Class: Additions/Alterations
Proposed Use: Apt/Condo/Townhouse
Permit Number: 2019-104288-000-00-MF

Status: Under Inspection

Valuation: \$0.00

Contractor Company:

Contractor Name: SIMANCAS CONSTRUCTION

Date: 8/10/2018

Permit Type: Multiple Attached Dwellings

Description: SCOPE OF WORK: 1) MINOR KITCHEN REMODEL - R/R EXISTING EXHAUST FAN -

R/R EXISTING PLUMBING - ELECTRICAL UPGRADES 2) MINOR BATHROOM REMODELS (2) - R/R EXISTING PLUMBING LIKE FOR LIKE - R/R EXISTING LIGHTING FIXTURE - INSTALL NEW EXHAUST FAN IN EACH BATHROOM

Apartment MINOR KITCH & BATH (2)

Permit Description: Electrical Plumbing Mechanical

Work Class: Additions/Alterations

Proposed Use: Apartment

Permit Number: 2018-129955-000-00-MF

Status: Finaled Valuation: \$0.00

Contractor Company: Contractor Name:

Date: 6/4/2018

Permit Type: Multiple Attached Dwellings

Description: INSTALL (4) BACKFLOW DEVICES FOR (4) METERS Apartment BACKLOW

DEVICES

Permit Description: Plumbing
Work Class: Sub Trades

Work Class: Sub-Trades Only Proposed Use: Apartment

Permit Number: 2018-120471-000-00-MF

Status: Under Inspection

Valuation: \$0.00

Contractor Company:

Contractor Name: AQUATEK PLUMBING INC

Date: 1/23/2018

Permit Type: Multiple Attached Dwellings

Description: SCOPE OF WORK FOR UNIT 3MINOR KITCHEN REMODEL TO REMOVE AND

REPLACE CABINETS, SINK, APPLIANCES, HOOD, PLUMBING FIXTURES, ELECTRICAL AND LIGHTING FIXTURES, OUTLETS/SWITCHES ALL IN SAME

LOCATION Apartment KITCHEN REMODEL

Permit Description: Electrical Plumbing Mechanical

Work Class: Additions/Alterations

Proposed Use: Apartment

Permit Number: 2018-102857-000-00-MF

Status: Finaled Valuation: \$0.00

Contractor Company:

Contractor Name: SIMANCAS CONSTRUCTION

Date: 11/2/2017

Permit Type:

Description: PROPERTY LINE CLEANOUT Apartment

Permit Description:

Work Class: Sub-Trades Only

Proposed Use: Multiple Attached Dwellings Apartment

Permit Number: 2017-041928-000-00-MF

Status: Finaled Valuation: \$0.00

Contractor Company: Contractor Name:

Date: 3/2/2017

Permit Type: Multiple Attached Dwellings

Description: SCOPE OF WORK:REPAIR FIRE DAMAGE TO EXSITING CARPORT 648 SQ FT1)

REPLACE BEAMS AND RAFTERS, AS NEEDED AND AS NOTED ON PLAN. 2)
REBUILD 24 FEET OF WALL.3) REPLACE\ REPAIR ELECTRICAL AS NEEDED.4)
ALL REPAIRS LIKE-FOR-LIKE REPLACEMENT.ELECTRICAL WIRINGLIGHT

FIXTURES Apt/Condo/Townhouse CARPORT

Permit Description: Building Electrical
Work Class: Additions/Alterations
Proposed Use: Apt/Condo/Townhouse
Permit Number: 2017-008169-000-00-MF

Status: Finaled Valuation: \$24,050.00

Contractor Company:

Contractor Name: ROBERTS CONSTRUCTION

Date: 1/13/2017

Permit Type:

Description: Survey APT CARPORT FIRE

Permit Description: **Building** Work Class: Fire

Proposed Use:

Permit Number: 2017-002630-000-00-IR

Status:

Valuation: \$0.00

Contractor Company:

Contractor Name: SIMANCAS CONSTRUCTION JOSE SIMANCAS

Date: 8/5/2016

Permit Type: Multiple Attached Dwellings

Description: R&R FURNACE SAME LOCATION AND ADD A/C UNIT Apt/Condo/Townhouse

FURNACE & A/C

Permit Description: Electrical Mechanical
Work Class: Sub-Trades Only
Proposed Use: Apt/Condo/Townhouse
Permit Number: 2016-128672-000-00-MF

Status: Finaled Valuation: \$0.00

Contractor Company: Contractor Name:

Date: 6/13/2016

Permit Type: Multiple Attached Dwellings

Description: FOR APARTMENT UNIT # 37, MINOR BATHROOMO REMODEL1) R/R SHOWER/TUB,

TOILET, SINK, AND EXAHUST FAN IN SAME LOCATIONS** NO ELECTRICAL WORK,

NO CHANGE TO WALL OR WINDOWS ** Apartment MINOR BATH - UNIT # 37

Permit Description: Plumbing Mechanical Work Class: Additions/Alterations

Proposed Use: Apartment

Permit Number: 2016-121470-000-00-MF

Status: Finaled Valuation: \$0.00

Contractor Company:

Contractor Name: SIMANCAS CONSTRUCTION

Date: 1/7/2016

Permit Type:

Description: Apartment

Permit Description:

Work Class: Sub-Trades Only

Proposed Use: Multiple Attached Dwellings Apartment

Permit Number: 2016-100673-000-00-MF

Status: Finaled Valuation: \$0.00

Contractor Company: Contractor Name:

Date: 12/9/2015

Permit Type:

Description: Apartment

Permit Description:

Work Class: Sub-Trades Only

Proposed Use: Multiple Attached Dwellings Apartment

Permit Number: 2015-104144-000-00-MF

Status: Finaled Valuation: \$0.00

Contractor Company: Contractor Name:

Date: 12/4/2015

Permit Type:

Description: Apartment

Permit Description:

Work Class: Sub-Trades Only

Proposed Use: Multiple Attached Dwellings Apartment

Permit Number: 2015-103550-000-00-MF

Status: Finaled Valuation: \$0.00

Contractor Company:

Contractor Name: ALLIED AIRE SERVICE

Date: 12/1/2015

Permit Type:

Description: SCOPE OF WORK:1) "LEGALIZE" CEILING FANS INSTALLED IN BLDG 1APTS #1,

#2, #3, #4, #5, #6, #7 & #8APTS #1 - 1 IN DINING ROOM & 1 IN MASTER BDRMAPTS #2 - 1 IN DINING ROOM APTS #3 - 1 IN DINING ROOM & 1 IN MASTER BDRMAPTS #4 - 1 IN DINING ROOM& 1 IN EACH OF 2 BDRMSAPTS #5 - 1 IN DINING ROOM & 1 IN EACH OF 2 BDRMSAPTS #6 - 1 IN DINING ROOM, 1 IN MASTER BEDROOM APTS #7 - 1 IN DINING ROOM & 1 IN MASTER BDRMAPTS #8 - 1 IN DINING ROOM & 1 IN

MASTER BDRM Apartment

Permit Description:

Work Class: Sub-Trades Only

Proposed Use: Multiple Attached Dwellings Apartment

Permit Number: 2015-103018-000-00-MF

Status: Finaled Valuation: \$0.00

Contractor Company:

Contractor Name: SUMMIT CONSTRUCTION

Date: 12/1/2015

Permit Type:

Description: SCOPE OF WORK:1) "LEGALIZE" CEILING FANS INSTALLED IN BLDG 2APTS #9 - 1

IN DINING ROOM & 1 IN MASTER BDRMAPTS #10 - 1 IN DINING ROOM APTS #11 - 1 IN DINING ROOM & 1 EACH OF 2 BDRMS APTS #12A - 1 IN DINING ROOM & 1 IN MASTER BDRMAPTS #12B - 1 IN DINING ROOMAPTS 14 - 1 IN DINING ROOM & 1 IN

MASTER BDRM Apartment

Permit Description:

Work Class: Sub-Trades Only

Proposed Use: Multiple Attached Dwellings Apartment

Permit Number: 2015-103027-000-00-MF

Status: Finaled Valuation: \$0.00

Contractor Company:

Contractor Name: SUMMIT CONSTRUCTION

Date: 12/1/2015

Permit Type:

Description: SCOPE OF WORK:1) "LEGALIZE" CEILING FANS INSTALLED IN BLDG 4APTS #21 -

1 IN MASTER BDRMAPTS #22 - 1 IN EA OF 2 BDRMS Apartment

Permit Description:

Work Class: Sub-Trades Only

Proposed Use: Multiple Attached Dwellings Apartment

Permit Number: 2015-103039-000-00-MF

Status: Finaled Valuation: \$0.00

Contractor Company:

Contractor Name: SUMMIT CONSTRUCTION

Date: 12/1/2015

Permit Type:

Description: SCOPE OF WORK:1) "LEGALIZE" CEILING FANS INSTALLED IN BLDG 6APTS #25 -

1 IN DINING ROOM APTS #26 - 1 IN DINING ROOM APTS #27 - 3 TOTAL (1 IN DINING

ROOM & 1 IN EACH BEDROOM) Apartment

Permit Description:

Work Class: Sub-Trades Only

Proposed Use: Multiple Attached Dwellings Apartment

Permit Number: 2015-103041-000-00-MF

Status: Expired Valuation: \$0.00

Contractor Company:

Contractor Name: SUMMIT CONSTRUCTION

Date: 12/1/2015

Permit Type:

Description: SCOPE OF WORK:1) "LEGALIZE" CEILING FANS INSTALLED IN BLDG 5APTS #23 -

1 IN DINING ROOMAPTS #24 - 1 IN DINING ROOM Apartment

Permit Description:

Work Class: Sub-Trades Only

Proposed Use: Multiple Attached Dwellings Apartment

Permit Number: 2015-103043-000-00-MF

Status: Finaled Valuation: \$0.00

Contractor Company:

Contractor Name: SUMMIT CONSTRUCTION

Date: 12/1/2015

Permit Type:

Description: SCOPE OF WORK:1) "LEGALIZE" CEILING FANS INSTALLED IN BLDG 3APTS #15 -

1 IN DINING ROOM & 1 IN EA OF 2 BDRMSAPTS #16 - 1 IN DINING ROOM APTS #17 - 1 IN DINING ROOM APTS #18 - 1 IN DINING ROOM & 1 IN MASTER BDRMAPTS #19 - 1 IN DINING ROOM & 1 IN MASTER BDRMAPTS #20 - 1 IN DINING ROOM & 1

IN MASTER BDRM Apartment

Permit Description:

Work Class: Sub-Trades Only

Proposed Use: Multiple Attached Dwellings Apartment

Permit Number: 2015-103033-000-00-MF

Status: Finaled Valuation: \$0.00

Contractor Company:

Contractor Name: SUMMIT CONSTRUCTION

Date: 12/1/2015

Permit Type:

Description: SCOPE OF WORK:1) "LEGALIZE" CEILING FANS INSTALLED IN BLDG 7APTS #28 -

3 TOTAL (1 IN TWO SEPARATE BEDROOMS & DINING ROOM) APTS #29 - 1 IN DINING ROOM APTS #30 - 1 IN DINING ROOM APTS #31 - 1 IN DINING ROOMAPTS #32 - 4 TOTAL (1 IN EACH BEDROOM & DINING ROOM) APTS #33 - 1 IN DINING ROOM APTS #34 - 1 IN DINING ROOM, 1 IN MASTER BEDROOM APTS #35 - 4

TOTAL (1 IN EACH BEDROOM & DINING ROOM) Apartment

Permit Description:

Work Class: Sub-Trades Only

Proposed Use: Multiple Attached Dwellings Apartment

Permit Number: 2015-103037-000-00-MF

Status: Finaled Valuation: \$0.00

Contractor Company:

Contractor Name: SUMMIT CONSTRUCTION

Date: 12/1/2015

Permit Type:

Description: SCOPE OF WORK:1) "LEGALIZE" CEILING FANS INSTALLED IN BLDG 8APTS #36 -

4 TOTAL (1 IN 3 BEDROOMS & DINING ROOM APTS #37 - 2 TOTAL (1 IN EACH BEDROOM) APTS #38 - 1 IN DINING ROOM APTS #39 - 1 IN DINING ROOM, 1 IN MASTER BEDROOM APTS #40 - 1 IN DINING ROOM, 1 IN MASTER BEDROOM APTS #41 - 1 IN DINING ROOM, 1 IN MASTER BEDROOM

APTS #43 - 1 IN DINING ROOM, 1 IN MASTER BEDROOM Apartment

Permit Description:

Work Class: Sub-Trades Only

Proposed Use: Multiple Attached Dwellings Apartment

Permit Number: 2015-103035-000-00-MF

Status: Finaled Valuation: \$0.00

Contractor Company:

Contractor Name: SUMMIT CONSTRUCTION

Date: 12/1/2015

Permit Type:

Description: SCOPE OF WORK:1) "LEGALIZE" CEILING FANS INSTALLED IN BLDG 11APTS #56

- 1 IN MASTER BEDROOM, #58 - 1 IN MASTER BEDROOM Apartment

Permit Description:

Work Class: Sub-Trades Only

Proposed Use: Multiple Attached Dwellings Apartment

Permit Number: 2015-103029-000-00-MF

Status: Finaled Valuation: \$0.00

Contractor Company:

Contractor Name: SUMMIT CONSTRUCTION

Date: 12/1/2015

Permit Type:

Description: SCOPE OF WORK:1) "LEGALIZE" CEILING FANS INSTALLED IN BLDG 10 APTS #52

- 1 IN DINING ROOM, #53 - 1 IN DINING ROOM & 1 IN MASTER BEDROOM, #54 - 3 TOTAL (EACH BEDROOM & DINING ROOM), #55 - 1 IN DINING ROOM, 1 IN MASTER

BEDROOM Apartment

Permit Description:

Work Class: Sub-Trades Only

Proposed Use: Multiple Attached Dwellings Apartment

Permit Number: 2015-103032-000-00-MF

Status: Finaled Valuation: \$0.00

Contractor Company:

Contractor Name: SUMMIT CONSTRUCTION

Date: 12/1/2015

Permit Type:

Description: SCOPE OF WORK:1) "LEGALIZE" CEILING FANS INSTALLED IN BLDG 13APTS #60

- 3 TOTAL (2 BEDROOMS, DINING ROOM) Apartment

Permit Description:

Work Class: Sub-Trades Only

Proposed Use: Multiple Attached Dwellings Apartment

Permit Number: 2015-103024-000-00-MF

Status: Finaled Valuation: \$0.00

Contractor Company:

Contractor Name: SUMMIT CONSTRUCTION

Date: 12/1/2015

Permit Type:

Description: SCOPE OF WORK:1) "LEGALIZE" CEILING FANS INSTALLED IN BLDG 12APTS #59

- 1 IN MASTER BEDROOM Apartment

Permit Description:

Work Class: Sub-Trades Only

Proposed Use: Multiple Attached Dwellings Apartment

Permit Number: 2015-103026-000-00-MF

Status: Finaled Valuation: \$0.00

Contractor Company:

Contractor Name: SUMMIT CONSTRUCTION

Date: 12/1/2015

Permit Type:

Description: SCOPE OF WORK:1) "LEGALIZE" CEILING FANS INSTALLED IN BLDG 9APTS #45,

#46, #47, #50, #51 - 1 IN EACH MASTER BEDROOM ONLY Apartment

Permit Description:

Work Class: Sub-Trades Only

Proposed Use: Multiple Attached Dwellings Apartment

Permit Number: 2015-103034-000-00-MF

Status: Finaled Valuation: \$0.00

Contractor Company:

Contractor Name: SUMMIT CONSTRUCTION

Date: 9/28/2015

Permit Type:

Description: Apartment

Permit Description:

Work Class: Sub-Trades Only

Proposed Use: Multiple Attached Dwellings Apartment

Permit Number: 2015-035069-000-00-MF

Status: Finaled Valuation: \$0.00

Contractor Company: Contractor Name:

Date: 5/15/2015

Permit Type:

Description: 648 SQ FT CARPORT REBUILD DUE TO FIRE DAMAGE Apt/Condo/Townhouse

Permit Description:

Work Class: Additions/Alterations

Proposed Use: Multiple Attached Dwellings Apt/Condo/Townhouse

Permit Number: 2015-018223-000-00-MF

Status: Finaled Valuation: \$15,930.00

Contractor Company:

Contractor Name: NONE

Date: 3/19/2015

Permit Type:

Description: Apartment

Permit Description:

Work Class: Sub-Trades Only

Proposed Use: Multiple Attached Dwellings Apartment

Permit Number: 2015-010783-000-00-MF

Status: Finaled Valuation: \$0.00

Contractor Company: Contractor Name:

Date: 2/6/2015

Permit Type:

Description: Apartment

Permit Description:

Work Class: Sub-Trades Only

Proposed Use: Multiple Attached Dwellings Apartment

Permit Number: 2015-005705-000-00-MF

Status: Finaled Valuation: \$0.00

Contractor Company: Contractor Name:

Date: 2/2/2015

Permit Type:

Description: Survey

Permit Description:

Work Class: Fire

Proposed Use:

Permit Number: 2015-004892-000-00-IR

Status:

Valuation: \$0.00

Contractor Company:

Contractor Name: NONE

Date: 1/14/2014

Permit Type:

Description: Apartment

Permit Description:

Work Class: Sub-Trades Only

Proposed Use: Multiple Attached Dwellings Apartment

Permit Number: 2014-002462-000-00-MF

Status: Finaled Valuation: \$0.00

Contractor Company: Contractor Name:

Date: 3/21/2011

Permit Type:

Description: Apartment

Permit Description:

Work Class: Sub-Trades Only

Proposed Use: Multiple Attached Dwellings Apartment

Permit Number: 2011-010734-000-00-MF

Status: Finaled Valuation: \$0.00

Contractor Company:

Contractor Name: PACIFIC PLUMBING/SEWER SVC|2138 O'TOOLE AV

Date: 2/14/2011

Permit Type:

Description: Apartment

Permit Description:

Work Class: Sub-Trades Only

Proposed Use: Multiple Attached Dwellings Apartment

Permit Number: 2011-008000-000-00-MF

Status: Finaled Valuation: \$0.00

Contractor Company:

Contractor Name: PACIFIC PLUMBING/SEWER SVC|2138 O'TOOLE AV

Date: 11/3/2010

Permit Type:

Description: 1) ADDITION OF ONE IN WALL A/C UNIT

Permit Description: Multiple Attached Dwellings

Work Class: Additions/Alterations
Proposed Use: Apt/Condo/Townhouse
Permit Number: 2010-028587-000-00-MF

Status: Finaled Valuation: \$778.00

Contractor Company: Contractor Name:

Date: 4/6/2010

Permit Type: Description:

Permit Description: Multiple Attached Dwellings

Work Class: Sub-Trades Only Proposed Use: Apartment

Permit Number: 2010-009401-000-00-MF

Status: Finaled Valuation: \$0.00

Contractor Company: Contractor Name:

Date: 6/5/2007

Permit Type:

Description: CODE CASE FOR 38 INSTALLATION OF APPROX 4 X 4 SQ FT AREA PORTABLE AC

UNITS IN BEARING WALLS THROUGH OUT THIRTEEN 2 STORY APARTMENT

BUILDING COMPLEX. THIS PERMIT FOR BUILDING 11ONLY, UNIT 58

Permit Description: Multiple Attached Dwellings

Work Class: Additions/Alterations

Proposed Use: Apartment

Permit Number: 2007-016922-000-00-MF

Status: Finaled Valuation: \$860.00

Contractor Company: Contractor Name:

Date: 6/5/2007

Permit Type:

Description: CODE CASE FOR 38 INSTALLATION OF APPROX 4 X 4 SQ FT AREA PORTABLE AC

UNITS IN BEARING WALLS THROUGH OUT THIRTEEN 2 STORY APARTMENT

BUILDING COMPLEX. THIS PERMIT FOR BUILDING 13 ONLY, UNIT 60

Permit Description: Multiple Attached Dwellings

Work Class: Additions/Alterations

Proposed Use: Apartment

Permit Number: 2007-016924-000-00-MF

Status: Finaled Valuation: \$860.00

Contractor Company: Contractor Name:

Date: 6/5/2007

Permit Type:

Description: CODE CASE FOR 38 INSTALLATION OF APPROX 4 X 4 SQ FT AREA PORTABLE AC

UNITS IN BEARING WALLS THROUGH OUT THIRTEEN 2 STORY APARTMENT BUILDING COMPLEX. THIS PERMIT FOR BUILDING 1 ONLY, UNITS 4,5,6,7,8,

Permit Description: Multiple Attached Dwellings

Work Class: Additions/Alterations

Proposed Use: Apartment

Permit Number: 2007-016841-000-00-MF

Status: Finaled Valuation: \$4,300.00

Contractor Company: Contractor Name:

Date: 6/5/2007

Permit Type:

Description: CODE CASE FOR 38 INSTALLATION OF APPROX 4 X 4 SQ FT AREA PORTABLE AC

UNITS IN BEARING WALLS THROUGH OUT THIRTEEN 2 STORY APARTMENT BUILDING COMPLEX. THIS PERMIT FOR BUILDING 4 ONLY, UNITS 21,22

Permit Description: Multiple Attached Dwellings

Work Class: Additions/Alterations

Proposed Use: Apartment

Permit Number: 2007-016882-000-00-MF

Status: Finaled Valuation: \$1,720.00

Contractor Company: Contractor Name:

Date: 6/5/2007

Permit Type:

Description: CODE CASE FOR 38 INSTALLATION OF APPROX 4 X 4 SQ FT AREA PORTABLE AC

UNITS IN BEARING WALLS THROUGH OUT THIRTEEN 2 STORY APARTMENT BUILDING COMPLEX . THIS PERMIT FOR BUILDING 5 ONLY, UNITS 23, 24

Permit Description: Multiple Attached Dwellings

Work Class: Additions/Alterations

Proposed Use: Apartment

Permit Number: 2007-016884-000-00-MF

Status: Finaled Valuation: \$1,720.00

Contractor Company: Contractor Name:

Date: 6/5/2007

Permit Type:

Description: CODE CASE FOR 38 INSTALLATION OF APPROX 4 X 4 SQ FT AREA PORTABLE AC

UNITS IN BEARING WALLS THROUGH OUT THIRTEEN 2 STORY APARTMENT BUILDING COMPLEX. THIS PERMIT FOR BUILDING 6 ONLY, UNITS 25, 26, 27

Permit Description: Multiple Attached Dwellings

Work Class: Additions/Alterations

Proposed Use: Apartment

Permit Number: 2007-016888-000-00-MF

Status: Finaled Valuation: \$2,580.00

Contractor Company: Contractor Name:

Date: 6/5/2007

Permit Type:

Description: CODE CASE FOR 38 INSTALLATION OF APPROX 4 X 4 SQ FT AREA PORTABLE AC

UNITS IN BEARING WALLS THROUGH OUT THIRTEEN 2 STORY APARTMENT BUILDING COMPLEX. THIS PERMIT FOR BUILDING 7 ONLY, UNITS 32,33,34,35

Permit Description: Multiple Attached Dwellings

Work Class: Additions/Alterations

Proposed Use: Apartment

Permit Number: 2007-016903-000-00-MF

Status: Finaled Valuation: \$3,440.00

Contractor Company: Contractor Name:

Date: 6/5/2007

Permit Type:

Description: CODE CASE FOR 38 INSTALLATION OF APPROX 4 X 4 SQ FT AREA PORTABLE AC

UNITS IN BEARING WALLS THROUGH OUT THIRTEEN 2 STORY APARTMENT BUILDING COMPLEX. THIS PERMIT IS FOR BUILDING 2 ONLY; UNITS 12A, 12B &

14

Permit Description: Multiple Attached Dwellings

Work Class: Additions/Alterations

Proposed Use: Apartment

Permit Number: 2007-016874-000-00-MF

Status: Finaled Valuation: \$2.580.00

Contractor Company: Contractor Name:

Date: 6/5/2007

Permit Type:

Description: CODE CASE FOR 38 INSTALLATION OF APPROX 4 X 4 SQ FT AREA PORTABLE AC

UNITS IN BEARING WALLS THROUGH OUT THIRTEEN 2 STORY APARTMENT BUILDING COMPLEX; THIS PERMIT FOR BUILDING 10 ONLY, UNITS 52.53,54 & (2)

NEW AC UNITS TO UNIT #55.

Permit Description: Multiple Attached Dwellings

Work Class: Additions/Alterations

Proposed Use: Apartment

Permit Number: 2007-016919-000-00-MF

Status: Finaled Valuation: \$4,300.00

Contractor Company: Contractor Name:

Date: 6/5/2007

Permit Type:

Description: CODE CASE FOR 38 INSTALLATION OF APPROX 4 X 4 SQ FT PORTABLE AREA AC

UNITS IN BEARING WALLS THROUGH OUT THIRTEEN 2 STORY APARTMENT BUILDING COMPLEX. THIS PERMIT FOR BUILDING 3 ONLY, UNITS 18, 19, 20

Permit Description: Multiple Attached Dwellings

Work Class: Additions/Alterations

Proposed Use: Apartment

Permit Number: 2007-016878-000-00-MF

Status: Finaled Valuation: \$2,580.00

Contractor Company: Contractor Name:

Date: 6/5/2007

Permit Type:

Description: CODE CASE FOR 38 INSTALLATION OF APPROX 4 X 4 SQ FT AREA PORTABLE AC

UNITS IN BEARING WALLS THROUGH OUT THIRTEEN 2 STORY APARTMENT BUILDING COMPLEX; THIS PERMIT FOR BUILDING 8 ONLY, UNITS 37,41,42,43 &

UNIT # 40 (1 NEW AC UNIT ONLY)

Permit Description: Multiple Attached Dwellings

Work Class: Additions/Alterations

Proposed Use: Apartment

Permit Number: 2007-016917-000-00-MF

Status: Finaled Valuation: \$4,300.00

Contractor Company: Contractor Name:

Date: 6/5/2007

Permit Type:

Description: CODE CASE FOR 38 INSTALLATION OF APPROX 4 X 4 SQ FT AREA PORTABLE AC

UNITS IN BEARING WALLS THROUGH OUT THIRTEEN 2 STORY APARTMENT BUILDING COMPLEX. THIS PERMIT FOR BUILDING 9 ONLY, UNITS 48,49,50,51

Permit Description: Multiple Attached Dwellings

Work Class: Additions/Alterations

Proposed Use: Apartment

Permit Number: 2007-016918-000-00-MF

Status: Finaled Valuation: \$3,440.00

Contractor Company: Contractor Name:

Date: 6/7/2006

Permit Type: Description:

Permit Description:

Work Class: Code Investigation
Proposed Use: Non-Voluntary

Permit Number: 2006-017065-000-00-IR

Status:

Valuation: \$0.00

Contractor Company:

Contractor Name: NONE

Date: 5/14/2003

Permit Type:

Description: (P 100%) H20 HTR REPLACEMENT

Permit Description: Multiple Attached Dwellings

Work Class: Sub-Trades Only Proposed Use: Apartment

Permit Number: 2003-110512-000-00-MF

Status: Finaled Valuation: \$0.00

Contractor Company:

Contractor Name: OLLIG ENTERPRISES INC

SARATOGA AVE

315 SARATOGA AVE

Date: 12/22/2016

Permit Type: Commercial/Industrial

Description: DEMO WAREHOUSE STRUCTURE 2,730 SQ FTCAP GAS LINE AND SEWER LINE

Warehouse/Storage DEMO

Permit Description: Building Plumbing

Work Class: Demolition

Proposed Use: Warehouse/Storage
Permit Number: 2016-146237-000-00-CI

Status: Expired Valuation: \$0.00

Contractor Company:

Contractor Name: NONE

Date: 12/14/2012

Permit Type:

Description: RE-ROOF FROM BUILT-UP TO TPO SINGLE PLY Retail

Permit Description:

Work Class: ReRoof

Proposed Use: Commercial/Industrial Retail
Permit Number: 2012-036674-000-00-CI

Status: Expired Valuation: \$18,600.00

Contractor Company:

Contractor Name: BARTH ROOFING

335 SARATOGA AVE

Date: 8/12/2009

Permit Type:

Description: OCCUPANCY PERMIT (OFFICE) This suite #10 has been permitted in 2006 and

finaled for speculative space. Permitted for use as B officw w/ incidental storage/

gallery operated by property owner Hedi One Inc)

Permit Description: Commercial/Industrial
Work Class: Tenant Improvement

Proposed Use: Office

Permit Number: 2009-028998-000-00-CI

Status: Finaled Valuation: \$0.00

Contractor Company:

Contractor Name: NONE

Date: 11/28/2006

Permit Type:

Description: 855 SQ. FT. VACANT SPACE DOING THE INT. ALT. FOR A SPEC.SPACE. THE WORK

INCLUDE TO ADD A NEW H/C BATH ROOM AND A NEW T-BAR CEILING .

Permit Description: Commercial/Industrial
Work Class: Tenant Improvement

Proposed Use: Office

Permit Number: 2006-034494-000-00-CI

Status: Finaled Valuation: \$15,600.00

Contractor Company:

Contractor Name: AL PARSA & ASSOCIATES

Date: 7/17/2006

Permit Type:

Description: Remove existing facia at east side of building. Provide new openings a south and

east exterior walls. Provide new entrances and storefront window systems at new openings. Change exterior utility space into garden area. Demolish all existing

interior walls. Construct new demising wall. This is not for occupancy,

Permit Description: Commercial/Industrial
Work Class: Additions/Alterations
Proposed Use: Medical/Dental Clinic
Permit Number: 2006-018413-000-00-Cl

Status: Finaled Valuation: \$38.133.00

Contractor Company:

Contractor Name: NONE

Date: 6/26/2006

Permit Type:

Description: TI FOR NEW 1445 SQ.FT. DENTAL OFFICE-- (BUILDING WAS DEMISED INTO 2

SPEC SPACES UNDER SEPARATE PERMIT # 06-016196). ADD PARTITION WALLS FOR (4) EXAM ROOMS AND NEW BATHROOM. NEW CEILING WORK. NEEDS

OCCUPANCY.

Permit Description: Commercial/Industrial
Work Class: Tenant Improvement
Proposed Use: Medical/Dental Clinic
Permit Number: 2006-019107-000-00-CI

Status: Finaled Valuation: \$71,924.00

Contractor Company:

Contractor Name: NONE

Date: 10/21/2002

Permit Type:

Description: MOUNT TWO ELECTRIC ILLUMINATED CHANNEL LETTER SIGNS TO EXTERIOR

OF COMMERCIAL BUILDING. (EACH LETTER WEIGHTS APPROX 5 LBS). SIGNS,

TO READS, "ZAUTICA THE ART OF ENTERTAINMENT"...

Permit Description: Commercial/Industrial
Work Class: Tenant Improvement

Proposed Use: Assembly

Permit Number: 2002-056710-000-00-CI

Status: Finaled Valuation: \$7,750.00

Contractor Company:

Contractor Name: NORTHWEST SIGNS JEFF FRANK

Date: 1/16/2002

Permit Type:

Description: REMODEL RESTAURANT INTO NIGHT CLUB, MECHNICAL./DUCT/HVAC.

Permit Description: Commercial/Industrial
Work Class: Tenant Improvement

Proposed Use: Assembly

Permit Number: 2002-020817-000-00-CI

Status: Finaled Valuation: \$0.00

Contractor Company:

Contractor Name: HANNIBAL SALMON

Date: 12/6/2001

Permit Type:

Description: ELECTRIC FOR CHANGE OF USE FROM RESTAURANT TO NIGHTCLUB. AREA OF

WORK IS 2366 SQ. FT.

Permit Description: Commercial/Industrial
Work Class: Tenant Improvement

Proposed Use: Assembly

Permit Number: 2001-446588-000-00-CI

Status: Finaled Valuation: \$0.00

Contractor Company:

Contractor Name: NONE

Date: 12/6/2001

Permit Type:

Description: ELECTRIC FOR SITE WORK TO INCLUDE 4 LIGHT POLES

Permit Description: Commercial/Industrial

Work Class: Site Work Proposed Use: Assembly

Permit Number: 2001-446598-000-00-CI

Status: Finaled Valuation: \$0.00

Contractor Company:

Contractor Name: NONE

Date: 11/20/2001

Permit Type:

Description: PLUMBING FOR ENTIRE INTERIOR REMODEL, REMOVE & REPLACE WATER

SERVICE & SEWER LINE. AREA OF WORK IS 2366 SF.

Permit Description: Commercial/Industrial
Work Class: Tenant Improvement

Proposed Use: Assembly

Permit Number: 2001-446838-000-00-CI

Status: Finaled Valuation: \$0.00

Contractor Company:

Contractor Name: BURR PLUMBING & PUMPING INC ERIC BURR

Date: 10/30/2001

Permit Type:

Description: CHANGE OF USE FROM RESTAURANT TO NIGHT CLUB, AND ADD STEEL

FRAMING FOR NEW LARGE EXTERIOR SIGN.

Permit Description: Commercial/Industrial
Work Class: Tenant Improvement

Proposed Use: Assembly

Permit Number: 2001-445143-000-00-CI

Status: Finaled Valuation: \$198,380.00

Contractor Company:

Contractor Name: NONE

339 SARATOGA AVE

Date: 2/24/2010

Permit Type:

Description: CERTIFICATE OF OCCUPANCY FOR 2ND FLOOR OFFICE USE ONLY NEEDS GAS

METER RELEASE

Permit Description: Commercial/Industrial
Work Class: Tenant Improvement

Proposed Use: Office

Permit Number: 2010-006213-000-00-CI

Status: Finaled Valuation: \$0.00

Contractor Company:

Contractor Name: NONE

Date: 10/17/2008

Permit Type:

Description: PLUMBING ON SITE ONLY FOR NEW 4,525 SQ FT MIXED USE WARM SHELL

BUILDING.

Permit Description: Commercial/Industrial

Work Class: Site Work
Proposed Use: Mixed Use

Permit Number: 2007-033932-000-00-CI

Status: Finaled Valuation: \$0.00

Contractor Company:

Contractor Name: GF CONSTRUCTION

Date: 10/17/2008

Permit Type:

Description: CONSTRUCT NEW 4,525 SQ FT OFFICE/RETAIL BUILDING. 1ST FLOOR TO

CONTAIN 2319 SQ FT RETAIL SHELL SPACE. 2ND FLOOR TO CONTAIN 2206 SQ FT

OFFICE SPEC SPACE. NO METER RELEASES, NO C OF O TO BE ISSUED.

Permit Description: Commercial/Industrial

Work Class: New Construction

Proposed Use: Mixed Use

Permit Number: 2008-053085-000-00-CI

Status: Finaled Valuation: \$473,036.00

Contractor Company:

Contractor Name: GF CONSTRUCTION

36 SARATOGA AVE

Date: 5/29/2014
Permit Type: BLD

Description: Demo a 12000 sq ft commercial building

Permit Description: BUILDING PERMIT

Work Class: Proposed Use:

Permit Number: BLD2014-35116

Status: Finaled Valuation: \$0.00

Contractor Company:

Contractor Name: CEFALU PARTNERS LP

Date: 4/10/2014
Permit Type: BLD

Description: Sewer Cap for lateral on Saratoga Ave

Permit Description: BUILDING PERMIT

Work Class: Proposed Use:

Permit Number: BLD2014-34675

Status: Finaled Valuation: \$0.00

Contractor Company:

Contractor Name: PROMETHUS REAL ESTATE GROUP

Date: 6/30/2003 Permit Type: BLD

Description: Build new booths and remodel restroom to H/C accessibility. /

CRN2003-01449----MF=2

Permit Description: BUILDING PERMIT

Work Class: Proposed Use:

Permit Number: BLD2003-05771

Status: Finaled Valuation: \$0.00

Contractor Company:

Contractor Name: CEFALU PARTNERS LP

Date: 4/4/2003 Permit Type: PRJ

Description: Obtain Building, Electrical & Demo permits, plus Special

Inspections, for interior walls built, demolished, and electrical

outlets, switches and lighting

Permit Description: PROJECT

Work Class: Proposed Use:

Permit Number: PRJ2003-02299

Status: Active Valuation: \$0.00

Contractor Company: Contractor Name:

Date:

Permit Type: Description:

Permit Description: Work Class: Proposed Use: Permit Number:

Status:

Valuation: \$0.00 Contractor Company: Contractor Name:

360 SARATOGA AVE

Date: 2/4/2008

Permit Type:

Description: INSTALL (17) POWER POLES FROM CEILING TO CARD TABLES

Permit Description: Commercial/Industrial

Work Class: Sub-Trades Only

Proposed Use: Assembly

Permit Number: 2008-004705-000-00-CI

Status: Expired Valuation: \$0.00

Contractor Company:

Contractor Name: NONE

Date: 10/22/2007

Permit Type: Description:

Permit Description:

Work Class: Code Investigation
Proposed Use: Voluntary, Non-Voluntary
Permit Number: 2007-036097-000-00-IR

Status:

Valuation: \$0.00

Contractor Company:

Contractor Name: NONE

Date: 10/12/2007

Permit Type:

Description: ADD TWO 120 VOLT 20 AMP CIRCUITS

Permit Description: Commercial/Industrial

Work Class: Sub-Trades Only

Proposed Use: Assembly

Permit Number: 2007-034949-000-00-CI

Status: Expired Valuation: \$0.00

Contractor Company:

Contractor Name: NONE

Date: 8/31/2006

Permit Type:

Description: KITCHEN FLOOR REPAIR. AREA OF WORK 1,046 SQ FT. REMOVE AND REPLACE

FIXTURES AND APPLIANCES

Permit Description: Commercial/Industrial
Work Class: Tenant Improvement

Proposed Use: Assembly

Permit Number: 2006-025970-000-00-CI

Status: Expired Valuation: \$278,960.00

Contractor Company:

Contractor Name: WARDA CONSTRUCTION

Date: 3/12/2003

Permit Type:

Description: DEMOLISH EXISTING ENCLOSURE WALLS FOR REAR SERVICE YARD TO CREATE

SERVICE YARD EXPANSION WITH NEW MATCHING WALLS AT EXISTING CASINO CARD CLUB. RELOCATE EXISTING CHILLERS, GENERATORS, AND A TRASH COMPACTOR WITHIN SERVICE YARD. EXCAVATE EXISTING SERVICE YARD CONCRETE SLAB AND REPLACE WITH NEW CONCRETE SLAB. INSTALL NEW

GENERATORS, NEW CHILLERS.

Permit Description: Commercial/Industrial

Work Class: Site Work Proposed Use: Assembly

Permit Number: 2003-105366-000-00-CI

Status: Finaled Valuation: \$344,909.00

Contractor Company:

Contractor Name: HALLMARK CONSTRUCTION INC THOMAS ELI

Date: 6/20/2002

Permit Type:

Description: TEMPORARILY RELOCATE 2 EXISTING CHILLERS WHILE CONCRETE PAD OF

SERVICE YARD EXPANSION WORK IS BEING DONE.

Permit Description: Commercial/Industrial

Work Class: Sub-Trades Only

Proposed Use: Assembly

Permit Number: 2002-046485-000-00-CI

Status: Expired Valuation: \$0.00

Contractor Company:

Contractor Name: AIR CONDITIONING SYSTEMS

46 SARATOGA AVE

Date: 11/2/2011
Permit Type: BLD

Description: Repair sewer line under foundation. (Camera ok per JGEN) (No

work with footing or stem wall) (B2 occ per 1991 permit)

Permit Description: BUILDING PERMIT

Work Class: Proposed Use:

Permit Number: BLD2011-26958

Status: Finaled Valuation: \$0.00

Contractor Company:

Contractor Name: CEFALU PARTNERS LP

Date: 11/2/2011
Permit Type: PRJ

Description: Breaking up concrete foundation to repair broken sewer line

inside building.

"Tinkers Dam". No current permits on file.

Permit Description: PROJECT

Work Class: Proposed Use:

Permit Number: PRJ2011-06976

Status: Active Valuation: \$0.00

Contractor Company: Contractor Name:

50 SARATOGA AVE

Date: 4/18/2017
Permit Type: BLD

Description: Construct 1 (n) monument sign- 7' high, install 1 (n) blade sign attached to building,

and 1 (n) sign mounted on low wall.

Permit Description: BUILDING PERMIT

Work Class: Proposed Use:

Permit Number: BLD2017-46473

Status: FNL Valuation: \$0.00

Contractor Company:

Contractor Name: DEACON CORP

Date: 4/18/2017
Permit Type: PRJ

Description: Architectural review for new site signage (2 monument sigs, 1

blade sign, and on-site directional signage) consistent with PD

zoning approval

Permit Description: PROJECT

Work Class: Proposed Use:

Permit Number: PRJ2017-11798

Status: Approved, Ready to Issue

Valuation: \$0.00

Contractor Company: Contractor Name:

Date: 4/17/2017
Permit Type: FIR

Description: Modification to existing ERRCS; Update frequencies to latest requirement; New

ERRCS sign at front entrance of the lobby

Permit Description: FIRE PERMIT

Work Class: Proposed Use:

Permit Number: FIR2017-00455

Status: FNL Valuation: \$0.00

Contractor Company: Contractor Name:

Date: 12/1/2016
Permit Type: FIR

Description: TCO for phase #9.

Permit Description: FIRE PERMIT

Work Class: Proposed Use:

Permit Number: FIR2016-01468

Status: FNL Valuation: \$0.00

Contractor Company: Contractor Name:

Date: 8/24/2015
Permit Type: BLD

Description: Install 20 solar pool collectors on apt bld rooftop, inc solar

pump and fixtures.

Permit Description: BUILDING PERMIT

Work Class: Proposed Use:

Permit Number: BLD2015-39711 Status: Application Received

Valuation: \$0.00

Contractor Company:

Contractor Name: CEFALU PARTNERS LP

Date: 8/24/2015
Permit Type: BLD

Description: Install 20 solar pool collectors on apt bld roof, also, install pool

pump and electrical.

Permit Description: BUILDING PERMIT

Work Class: Proposed Use:

Permit Number: BLD2015-39712

Status: Active Valuation: \$0.00

Contractor Company:

Contractor Name: MARINER MECHANICAL DBA ADROIT SOLAR

Date: 2/24/2015
Permit Type: BLD

Description: New in-ground 1045 Sq Ft swim pool and 70 Sq Ft spa for new

apartment complex, (n) pool equipment in (e) equipment room

Permit Description: BUILDING PERMIT

Work Class: Proposed Use:

Permit Number: BLD2015-37742

Status: Active Valuation: \$0.00

Contractor Company:

Contractor Name: EAGLE POOLS

Date: 4/3/2014
Permit Type: FIR

Description: Construct new 222 unit apartment development (R-2, A

Occupancy).

Permit Description: FIRE PERMIT

Work Class: Proposed Use:

Permit Number: FIR2014-00267

Status: Permit Expiration Letter Sent

Valuation: \$0.00

Contractor Company: Contractor Name:

54 SARATOGA AVE

Date: 4/5/2017 Permit Type: FIR

Description: Proposing to install panic button at MPOE/FACP room that releases fobbed

stairwell P2 doors, when activated. Install FOB at Apartment Stair # 2 at access to

roof deck only. Tie in stair P2 locks into fire alarm system.

Permit Description: FIRE PERMIT

Work Class: Proposed Use:

Permit Number: FIR2017-00422

Status: FNL Valuation: \$0.00

Contractor Company: Contractor Name:

Date: 6/1/2016
Permit Type: FIR

Description: AMMR - Request to use alternative method to preclude Thermal

Runaway

Permit Description: FIRE PERMIT

Work Class: Proposed Use:

Permit Number: FIR2016-00660

Status: Finaled Valuation: \$0.00

Contractor Company: Contractor Name:

Date: 6/1/2016
Permit Type: FIR

Description: AMMR - Continuous ventilation at SEPSS Room

Permit Description: FIRE PERMIT

Work Class: Proposed Use:

Permit Number: FIR2016-00662

Status: Finaled Valuation: \$0.00

Contractor Company: Contractor Name:

Date: 5/25/2016
Permit Type: FIR

Description: Stationary Storage Battery System (Sep SS)

Permit Description: FIRE PERMIT

Work Class: Proposed Use:

Permit Number: FIR2016-00636

Status: Finaled Valuation: \$0.00

Contractor Company: Contractor Name:

Date: 1/29/2015 Permit Type: FIR

Description: Install (N) NFPA 13 Sprinkler System/Class I Manual Wet

Standpipe System (Combined System, 1,097 heads) -

Associated Fire Pump/Apartment Sprinkler/Standpipe Permit:

FIR2015-80

Permit Description: FIRE PERMIT

Work Class: Proposed Use:

Contractor Name:

Permit Number: FIR2015-00081

Status: Active Valuation: \$0.00 Contractor Company:

Date: 8/18/2014
Permit Type: BLD

Description: Install 2 power poles with 1 200 amp service each.

Permit Description: BUILDING PERMIT

Work Class: Proposed Use:

Permit Number: BLD2014-35966

Status: Finaled Valuation: \$0.00

Contractor Company:

Contractor Name: POWER POLE SERVICES

Date: 7/1/2014
Permit Type: FIR

Description: Closure - remove (2) underground hydraulic hoists.

Permit Description: FIRE PERMIT

Work Class: Proposed Use:

Permit Number: FIR2014-00557

Status: Active Valuation: \$0.00

Contractor Company: Contractor Name:

Date: 3/17/2014
Permit Type: FIR

Description: Construct NEW 5 Story Parking Garage for apartment project.

Permit Description: FIRE PERMIT

Work Class: Proposed Use:

Permit Number: FIR2014-00198

Status: Permit Expiration Letter Sent

Valuation: \$0.00

Contractor Company: Contractor Name:

Date: 3/13/2014
Permit Type: BLD

Description: 3RD PARTY PLAN CHECK ~ Construct NEW 5 Story Parking

Garage for apartment project (NEW C of O)

Permit Description: BUILDING PERMIT

Work Class: Proposed Use:

Permit Number: BLD2014-34429

Status: Active Valuation: \$0.00

Contractor Company:

Contractor Name: CEFALU PARTNERS LP

66 SARATOGA AVE

Date: 5/29/2014
Permit Type: PRJ

Description: Sewer Cap for lateral on Saratoga Ave

Permit Description: PROJECT

Work Class: Proposed Use:

Contractor Name:

Permit Number: PRJ2014-09078

Status: Active Valuation: \$0.00 Contractor Company:

Date: 4/1/2014
Permit Type: PRJ

Description: GPA #76 from Community Mixed Use to High Density

Residential & Rezone from CT to PD to construct a four-story

222 unit multi-family residential development with wrap parking

structure w/ 375 on-site parking spaces in conjunction w/ demo

of (e) commercial building (CEQ2013-01157)

Permit Description: PROJECT

Work Class: Proposed Use:

Permit Number: PRJ2014-08944

Status: Approved, Ready to Issue

Valuation: \$0.00

Contractor Company: Contractor Name:

STEVENS CREEK BLVD

3744 STEVENS CREEK BLVD

Date: 10/19/2011

Permit Type:

Description: Retail

Permit Description:

Work Class: ReRoof

Proposed Use: Commercial/Industrial Retail 2011-033844-000-00-CI Permit Number:

Status: Finaled Valuation: \$27,528.00

Contractor Company:

Contractor Name: EL CAMINO ROOFING CO INC

3780 STEVENS CREEK BLVD

Date: 2/12/2014

Permit Type:

INSTALLATION OF (4) WALL-MOUNTED INTERNALLY ILLUMINATED (LED) CHANNEL LETTER SIGN "PEP-BOYS" Retail Description:

Permit Description:

Work Class: Sub-Trades Only

Proposed Use: Commercial/Industrial Retail 2014-005952-000-00-CI Permit Number:

Status: Finaled \$0.00 Valuation:

Contractor Company:

Contractor Name: **LOREN INDUSTRIES**

> Page 53 5909614-8

Date: 4/9/2008

Permit Type:

Description: REROOF FROM SINGLE PLY TPO TO SINGLE PLY TPO

Permit Description: Commercial/Industrial

Work Class: ReRoof Proposed Use: Retail

Permit Number: 2008-013836-000-00-CI

Status: Finaled Valuation: \$162,918.00

Contractor Company:

Contractor Name: CLARK'S QUALITY ROOFING

Date: 10/24/2006

Permit Type:

Description: ABOVE GROUND INSTALLATION OF 250 GAL. LUBE OIL TANK INSIDE THE

BUILDING

Permit Description: Commercial/Industrial
Work Class: Tenant Improvement
Proposed Use: Service Station

Permit Number: 2006-029132-000-00-CI

Status: Expired Valuation: \$8,000.00

Contractor Company:

Contractor Name: AIR AND LUBE SYSTEMS INC SAMUEL GUESS

3785 STEVENS CREEK BLVD

Date: 8/29/2019
Permit Type: BLD

Description: Interior TI - Installing partial 8'-10" high display walls for kitchen counters and

cabinets at show room. No structural modification to the existing building systems.

Existing mechanical system, t-bar ceiling and lighting system are to remain

unchanged.

Permit Description: BUILDING PERMIT

Work Class: Proposed Use:

Permit Number: BLD2019-55911

Status: ACT Valuation: \$0.00

Contractor Company: Contractor Name:

Date: 5/11/2017
Permit Type: BLD

Description: Permit Extension 11/2/17//Install 2 (N) illuminated Wall Signs . Remove 2 (e) wall

signs

Permit Description: BUILDING PERMIT

Work Class: Proposed Use:

Permit Number: BLD2017-46737

Status: FNL Valuation: \$0.00

Contractor Company:

Contractor Name: AINOR SIGNS,INC

Date: 11/5/2004
Permit Type: BLD

Description: Install (2) wall signs west side 1.5' x 32.5', "SLEEP TRAIN

MATTRESS CENTER" & south side 1.5' x 14.5', "SLEEP

TRAIN"

Permit Description: BUILDING PERMIT

Work Class: Proposed Use:

Permit Number: BLD2004-03922

Status: Finaled Valuation: \$0.00

Contractor Company:

Contractor Name: PRO-AD

Date: 11/5/2004
Permit Type: PRJ

Description: 2 wall signs - Sleep Train Mattress Center

Permit Description: PROJECT

Work Class: Proposed Use:

Permit Number: PRJ2004-01612 Status: Application Received

Valuation: \$0.00

Contractor Company: Contractor Name:

Date: 9/2/2004
Permit Type: BLD

Description: MINOR TENANT IMPROVEMENT // TO INCLUDE MINOR

ELECTRICAL AND MECHANICAL FOR NEW "SLEEP

TRAIN"---MF

Permit Description: BUILDING PERMIT

Work Class: Proposed Use:

Permit Number: BLD2004-03323

Status: Finaled Valuation: \$0.00

Contractor Company:

Contractor Name: TENANT IMPROVEMENT CONSTRUCTION

Date: 10/24/2002 Permit Type: BLD

Description: ADD ELEC FOR(2) WALL SIGNS (CHANNEL LETTERS)

"FUTON CENTER / SLEEPCARE"

Permit Description: BUILDING PERMIT

Work Class: Proposed Use:

Permit Number: BLD2002-03586

Status: Expired Valuation: \$0.00

Contractor Company:

Contractor Name: SAM'S NEON & ELECTRICAL

Date: 10/4/2000 Permit Type: BLD

Description: RENEWED EXPIRED BLD2000-13888 / ADD ELEC FOR (2)

WALL SIGNS (CHANNEL LETTERS)

Permit Description: BUILDING PERMIT

Work Class: Proposed Use:

Permit Number: BLD2000-13888

Status: Expired Valuation: \$0.00

Contractor Company:

Contractor Name: SAM'S NEON & ELECTRICAL

Date:

Permit Type: Description:

Permit Description: Work Class: Proposed Use: Permit Number:

Status:

Valuation: \$0.00

Contractor Company: Contractor Name:

Date:

Permit Type: BLD

Description:

Permit Description: BUILDING PERMIT

Work Class: Proposed Use:

Permit Number: BLD1988-079001

Status: REC Valuation: \$0.00

Date:

Permit Type: BLD

Description:

Permit Description: BUILDING PERMIT

Work Class: Proposed Use:

Permit Number: BLD1989-080055

Status: REC Valuation: \$0.00

Contractor Company: Contractor Name:

Date:

Permit Type: BLD

Description:

Permit Description: BUILDING PERMIT

Work Class: Proposed Use:

Permit Number: BLD1989-080064

Status: REC Valuation: \$0.00

Contractor Company: Contractor Name:

Date:

Permit Type: BLD

Description:

Permit Description: BUILDING PERMIT

Work Class: Proposed Use:

Permit Number: BLD1989-080236

Status: REC Valuation: \$0.00

3787 STEVENS CREEK BLVD

Date: 7/10/2019
Permit Type: BLD

Description: REMOVE 3 (e) wall- mounted canopies & install 1 LED- illumnated wall sign at the

front.

Permit Description: BUILDING PERMIT

Work Class: Proposed Use:

Permit Number: BLD2019-55385

Status: ACT Valuation: \$0.00

Contractor Company: Contractor Name:

Date: 3/1/2018 Permit Type: BLD

Description: Restroom modifications to meet current ADA standards and modifications to

existing cashier counter to meet current ADA standards "Coffee Factory"

Permit Description: BUILDING PERMIT

Work Class: Proposed Use:

Permit Number: BLD2018-49964

Status: FNL Valuation: \$0.00

Contractor Company:

Contractor Name: DIAMOND CONSTRUCTION & BLDG MNT

Date: 8/23/2017
Permit Type: BLD

Description: Voluntary barrier removal of (e) accessible parking and related exterior accessible

pedestrian routes at "Stevens Creek Plaza"

Permit Description: BUILDING PERMIT

Work Class:

Proposed Use:

Permit Number: BLD2017-47883

Status: FNL Valuation: \$0.00

Contractor Company:

Contractor Name: PACIFIC SURFACING INC

Date: 10/17/2008
Permit Type: BLD

Description: Re-Roof commercial building. Tear off 1 layer built-up cap sheet

/ (N) plywood / (N) cap sheet cool roof.

Permit Description: BUILDING PERMIT

Work Class: Proposed Use:

Permit Number: BLD2008-18506

Status: Finaled Valuation: \$0.00

Contractor Company:

Contractor Name: STATEWIDE ROOFING, INC

Date: 6/5/2006 Permit Type: BLD

Description: Seismic anchoring and add minor electrical for new dry cleaning

machine / MF=1

Permit Description: BUILDING PERMIT

Work Class: Proposed Use:

Permit Number: BLD2006-09873

Status: Finaled Valuation: \$0.00

Contractor Company:

Contractor Name: GOLDEN STATE EQUIPMENT

Date: 6/5/2006 Permit Type: FIR

Description: Replace Perc dry cleaning machine with new hydrocarbon

machine using Green Earth Solution

Permit Description: FIRE PERMIT

Work Class: Proposed Use:

Permit Number: FIR2006-00425

Status: Finaled Valuation: \$0.00

Contractor Company: Contractor Name:

Date: 4/2/2004
Permit Type: BLD

Description: ADD ELEC FOR SIGN - SIGN READS: ANGEL'S NAILS

Permit Description: BUILDING PERMIT

Work Class: Proposed Use:

Permit Number: BLD2004-01759

Status: Finaled Valuation: \$0.00

Contractor Company:

Contractor Name: DIGITAL SIGNS

Date: 4/2/2004
Permit Type: PRJ

Description: Architectural review for new tenant wall sign for "Angel's nails"

at 10' x 18" on a 23' bldg frontage. (complies w/Master Sign

program)

Permit Description: PROJECT

Work Class: Proposed Use:

Permit Number: PRJ2004-01158
Status: Application Received

Valuation: \$0.00

Contractor Company: Contractor Name:

Date: 11/1/2000 Permit Type: BLD

Description: RE NEW EXPIRED PERMIT BLD2000-14274 INSTALL

REPLACEMENT SIGNS

Permit Description: BUILDING PERMIT

Work Class: Proposed Use:

Permit Number: BLD2000-14274

Status: Finaled Valuation: \$0.00

Contractor Company:

Contractor Name: STEVENS CREEK PLAZA LLC

Date:

Permit Type: Description:

Permit Description: Work Class: Proposed Use: Permit Number:

Status:

Valuation: \$0.00

Contractor Company: Contractor Name:

Date:

Permit Type: BLD

Description:

Permit Description: BUILDING PERMIT

Work Class: Proposed Use:

Permit Number: BLD1988-079067

Status: REC Valuation: \$0.00

Date:

Permit Type: BLD

Description:

Permit Description: BUILDING PERMIT

Work Class: Proposed Use:

Permit Number: BLD1988-079534

Status: REC Valuation: \$0.00

Contractor Company: Contractor Name:

Date:

Permit Type: BLD

Description:

Permit Description: BUILDING PERMIT

Work Class: Proposed Use:

Permit Number: BLD1988-079619

Status: REC Valuation: \$0.00

Contractor Company: Contractor Name:

Date:

Permit Type: BLD

Description:

Permit Description: BUILDING PERMIT

Work Class: Proposed Use:

Permit Number: BLD1989-080276

Status: REC Valuation: \$0.00

Date:

Permit Type: BLD

Description:

Permit Description: BUILDING PERMIT

Work Class: Proposed Use:

Permit Number: BLD1988-079618

Status: REC Valuation: \$0.00

Contractor Company: Contractor Name:

Date:

Permit Type: BLD

Description:

Permit Description: BUILDING PERMIT

Work Class: Proposed Use:

Permit Number: BLD1989-080329

Status: REC Valuation: \$0.00

Contractor Company: Contractor Name:

Date:

Permit Type: BLD

Description:

Permit Description: BUILDING PERMIT

Work Class: Proposed Use:

Permit Number: BLD1988-079620

Status: REC Valuation: \$0.00

Date:

Permit Type: BLD

Description:

Permit Description: BUILDING PERMIT

Work Class: Proposed Use:

Permit Number: BLD1989-080063

Status: REC Valuation: \$0.00

Contractor Company: Contractor Name:

Date:

Permit Type: BLD

Description:

Permit Description: BUILDING PERMIT

Work Class: Proposed Use:

Permit Number: BLD1989-080075

Status: REC Valuation: \$0.00

Contractor Company: Contractor Name:

Date:

Permit Type: BLD

Description:

Permit Description: BUILDING PERMIT

Work Class: Proposed Use:

Permit Number: BLD1989-080196

Status: REC Valuation: \$0.00

Date:

Permit Type: BLD

Description:

Permit Description: BUILDING PERMIT

Work Class: Proposed Use:

Permit Number: BLD1989-080267

Status: REC Valuation: \$0.00

Contractor Company: Contractor Name:

Date:

Permit Type: BLD

Description:

Permit Description: BUILDING PERMIT

Work Class: Proposed Use:

Permit Number: BLD1989-080275

Status: REC Valuation: \$0.00

Contractor Company: Contractor Name:

3806 STEVENS CREEK BLVD

Date: 6/3/2016

Permit Type: Commercial/Industrial

Description: Office

Permit Description: **Plumbing**Work Class: Sub-Trades Only

Proposed Use: Office

Permit Number: 2016-120204-000-00-CI

Status: Finaled Valuation: \$0.00

Contractor Company:

Contractor Name: ROOTER HERO PLUMBING

3830 STEVENS CREEK BLVD

Date: 12/29/2009

Permit Type: Description:

Permit Description: Commercial/Industrial

Work Class: Sub-Trades Only
Proposed Use: Recreation Building
Permit Number: 2009-043509-000-00-Cl

Status: Expired Valuation: \$0.00

Contractor Company: Contractor Name:

Date: 6/11/2007

Permit Type:

Description: REPAIR OF EXISTING 800 AMP SWITCH, IN SAME LOCATION.

Permit Description: Commercial/Industrial

Work Class: Sub-Trades Only

Proposed Use: Restaurant

Permit Number: 2007-018561-000-00-CI

Status: Finaled Valuation: \$0.00

Contractor Company:

Contractor Name: NONE

Date: 4/23/2004

Permit Type:

Description: INSTALLATION OF NEW SIGN. 144" WIDE X 30" HIGH X 7" DEEP. TOTAL WEIGHT

78 LBS.

Permit Description: Commercial/Industrial
Work Class: Tenant Improvement

Proposed Use: Restaurant

Permit Number: 2004-109827-000-00-CI

Status: Finaled Valuation: \$2,753.00

Contractor Company:

Contractor Name: NONE

Date: 8/19/2003

Permit Type:

Description: 11,100 SF. TENANT IMPROVEMENT FOR A NEW RESTUARANT.

Permit Description: Commercial/Industrial
Work Class: Tenant Improvement

Proposed Use: Restaurant

Permit Number: 2003-119839-000-00-CI

Status: Finaled Valuation: \$266,227.00

Contractor Company:

Contractor Name: NONE

Date: 5/29/2003

Permit Type:

Description: INTERIOR ALTERATION / DEMO. TO AN EXISTING VACANT RESTAURANT FOR THE

PURPOSES OF CREATING A VACANT SPECULATIVE SPACE FOR A NEW FUTURE

RESTAURANT.

Permit Description: Commercial/Industrial
Work Class: Tenant Improvement

Proposed Use: Restaurant

Permit Number: 2003-111460-000-00-CI

Status: Finaled Valuation: \$8,000.00

Contractor Company:

Contractor Name: NONE

3888 STEVENS CREEK BLVD

Date: 11/21/2013

Permit Type:

Description: OVERLAY (E) BUILTUP CAPSHEET (MAIN BUILDING) AND BUILTUP GRAVEL

(CANOPY) ROOF WITH PVC SINGLE PLY COOL ROOF ON COMMERCIAL BUILDING

Bank

Permit Description:

Work Class: ReRoof

Proposed Use: Commercial/Industrial Bank
Permit Number: 2013-131053-000-00-CI

Status: Finaled Valuation: \$46,128.00

Contractor Company:

Contractor Name: EXCEL ROOFING SERVICE

Date: 4/5/2012

Permit Type:

Description: INSTALLATION OF TWO ILLUMINATED CHANNEL LETTER SIGN WEIGHING LESS

THAN 4 LS EACH LETTER; "BANK OF THE WEST". REFACE EXISTING ILLUMINATED MONUMENT SIGN. 1 NEW NON- ILLUNINATED DRIVE THRU CLEARANCE SIGN WEIGH ING LESS THAN 5 LBS , REFACE EXISTING

ILLUMINTED ATM SIGN Bank

Permit Description:

Work Class: Sub-Trades Only

Proposed Use: Commercial/Industrial Bank
Permit Number: 2012-010465-000-00-CI

Status: Expired Valuation: \$0.00

Contractor Company: Contractor Name:

3895 STEVENS CREEK BLVD

Date: 3/25/2019
Permit Type: BLD

Description: COMM T/I- Add roof at trash enclosure, r/r ground- mounted menu board, re-stripe

parking lot, exterior wall modification, (n) exterior canopies, & trellis, interior alteration of restrooms, point of service, (n) lighting, floor, wall & ceiling finishes.

Include associated M-E-P work.

Permit Description: BUILDING PERMIT

Work Class: Proposed Use:

Permit Number: BLD2019-54143

Status: REC Valuation: \$0.00

Contractor Company: Contractor Name:

Date: 3/25/2019
Permit Type: FIR

Description: BLDG - Fire Fees Paid - COMM T/I- Add roof at trash enclosure, r/r ground- mounted

menu board, re-tripe parking lot, exterior wall modification, (n) exterior canopies, & trellis, interior alteration of restrooms, point of service, (n) lighting, floor, wall &

ceiling finishes. Include associated M-E-P work.

Permit Description: FIRE PERMIT

Work Class: Proposed Use:

Permit Number: FIR2019-00404

Status: REC Valuation: \$0.00

Contractor Company: Contractor Name:

Date: 3/7/2019
Permit Type: FIR

Description: PCC - Fire Fees Paid - Use Permit: Site modification to change single lane to side

by side drive-thru; includes tenant improvements.

Permit Description: FIRE PERMIT

Work Class: Proposed Use:

Permit Number: FIR2019-00326

Status: REC Valuation: \$0.00

Contractor Company: Contractor Name:

Date: 12/5/2018
Permit Type: BLD

Description: Install (5) Illuminated wall signs, (3) Non-Illuminated Building Directional signs. (1)

Clearence arm Sign to include a cement footing. (2) Menu Arm and sign For

"McDonalds"

Permit Description: BUILDING PERMIT

Work Class: Proposed Use:

Permit Number: BLD2018-53106

Status: REC Valuation: \$0.00

Contractor Company: Contractor Name:

Date: 7/24/2012
Permit Type: BLD

Description: INSTALL SIGNS - (2) BUILDING SIGNS, SIGNS READ,

MCDONALDS / (3) (N) ARCH SIGNS / (2) (N) "ORDER HERE"

CANOPYS / RELOCATE PRE CELL BOARD / (1) (N)

CLEARANCE POLE / (U/G ELECTRIC - BLD2012-28531 - TI

PERMIT)

Permit Description: BUILDING PERMIT

Work Class: Proposed Use:

Permit Number: BLD2012-29239
Status: Cancelled
Valuation: \$0.00

Contractor Company:

Contractor Name: SUPERIOR ELECTRICAL ADVERTISING

Date: 5/7/2012 Permit Type: FIR

Description: Interior & exterior remodel of (E) restaurant (Occ. A-2 - 2010

CBC).

Permit Description: FIRE PERMIT

Work Class: Proposed Use:

Permit Number: FIR2012-00349

Status:

Valuation: \$0.00 Contractor Company: Contractor Name:

Date: 5/4/2012
Permit Type: BLD

Description: **3RD PARTY REVIEW** 27sq ft addition for (N) order window.

Interior & exterior remodel to (E) "McDONALDS" to include

restroom upgrade. New CO.

Permit Description: BUILDING PERMIT

Work Class: Proposed Use:

Permit Number: BLD2012-28531 Status: Application Expired

Valuation: \$0.00

Contractor Company:

Contractor Name: SDG

Date: 5/4/2012 Permit Type: PRJ

Description: Architectural Review of changes to McDonald's restaurant

building, site parking and landscaping. Project includes a

proposed extension to an existing drive-thru lane.

Permit Description: PROJECT

Work Class: Proposed Use:

Permit Number: PRJ2012-07363

Status: Approved, Ready to Issue

Valuation: \$0.00

Contractor Company: Contractor Name:

Date: 3/6/2009 Permit Type: FIR

Description: Upgrade (3) hood & duct systems to be UL300 compliant.

Permit Description: FIRE PERMIT

Work Class: Proposed Use:

Permit Number: FIR2009-00122

Status: Finaled Valuation: \$0.00

Contractor Company: Contractor Name:

Date: 11/19/2008

Permit Type: FIR

Description: INTERIOR REMODELING (E) MC DONALDS RESTAURANT /

CUSTOMER SERVICE / DRIVE THROUGH WINDOW AREA -

OLD OCC= A-3

Permit Description: FIRE PERMIT

Work Class: Proposed Use:

Permit Number: FIR2008-00808

Status: Finaled Valuation: \$0.00

Contractor Company: Contractor Name:

Date: 11/19/2008 Permit Type: PRJ

Description: INTERIOR REMODELING (E) MC DONALDS RESTAURANT /

CUSTOMER SERVICE / DRIVE THROUGH WINDOW AREA -

OLD OCC= A-3

Permit Description: PROJECT

Work Class: Proposed Use:

Permit Number: PRJ2008-04835 Status: Application Received

Valuation: \$0.00

Contractor Company: Contractor Name:

Date: 11/14/2008
Permit Type: BLD

Description: INTERIOR REMODELING (E) MC DONALDS RESTAURANT /

CUSTOMER SERVICE / DRIVE THROUGH WINDOW AREA -

OLD OCC= A-3 / MF

Permit Description: BUILDING PERMIT

Work Class: Proposed Use:

Permit Number: BLD2008-18737

Status: Finaled Valuation: \$0.00

Contractor Company:

Contractor Name: WEST COAST CONSTRUCTION SERVICES

Date: 2/22/2007 Permit Type: BLD

Description: BUILD (N) CANOPY (RAINCOVER) FOR DRIVE THRU

SPEAKER POST / (1) (N) CLEARANCE POLE (Removed all

electrical from permit on 11/06/07) MF=3 $\,$

Permit Description: BUILDING PERMIT

Work Class: Proposed Use:

Permit Number: BLD2007-12397

Status: Finaled Valuation: \$0.00

Contractor Company:

Contractor Name: SUPERIOR ELECTRIC ADVERTISING

\Box	ata	
$\boldsymbol{\nu}$	aıc	

Permit Type: Description:

Permit Description:

Work Class: Proposed Use: Permit Number:

Status:

Valuation: \$0.00 Contractor Company: Contractor Name:

Date:

Permit Type: BLD

Description:

Permit Description: BUILDING PERMIT

Work Class: Proposed Use:

Permit Number: BLD1988-079613

Status: REC Valuation: \$0.00

Contractor Company: Contractor Name:

3896 STEVENS CREEK BLVD

Date: 6/21/2005

Permit Type:

Description: BUILDING AND PLUMBING FOR EXPANSION/ADDITION INTO EXISTING CARPORT

SPACE(499 SQFT) TO MAKE INTO CONDITIONED SPACE. REMODEL OF SALES OFFICE TO INCLUDE REMOVAL OF THREE BAY DOORS & REPLACE WITH WINDOWS., CONVERT TWO EXISTING RESTROOMS TO ADA COMPLIANCE. INTERIOR NON-BEARING WALLS, NEW DROP CEILING. ADDITION OF FORCED AIR UNIT IN CEILING SPACE ABOVE BATHROOM. ALL WORK PER STAMPED

APPROVED PLANS AND CURRENT CODES.

Permit Description: Commercial/Industrial Work Class: Additions/Alterations

Proposed Use: Mixed Use

Permit Number: 2005-030961-000-00-CI

Status: Expired Valuation: \$179,945.00

Contractor Company:

Contractor Name: SCHEID CONSTRUCTION Doug Scheid

3911 STEVENS CREEK BLVD

Date: 2/27/2017
Permit Type: BLD

Description: Install 3 (n) awnings above doorways. 3/14/2017 Extension of Parapet on the roof of

building.

Permit Description: BUILDING PERMIT

Work Class: Proposed Use:

Permit Number: BLD2017-45974

Status: ACT Valuation: \$0.00

Contractor Company:

Contractor Name: HAMIDEH AHMEDIEH

Date: 2/27/2017
Permit Type: PRJ

Description: Architectural review of exterior facade changfes to an existing

commercial building

Permit Description: PROJECT

Work Class: Proposed Use:

Permit Number: PRJ2017-11683

Status: Approved, Ready to Issue

Valuation: \$0.00

Contractor Company: Contractor Name:

Date: 2/18/2010
Permit Type: BLD

Description: *CRN2005-01249* RE - RENEW EXPIRED BLD2010-21777 //

RENEW EXPIRED PERMIT - BLD2001-11377 / 2ND FLR

SUITE LAYOUT TO UPDATE CITY RECORDS - SUITES

CREATED WITHOUT PERMITS / CHANGE SUITE 203 OCC -

FROM A-3 TO B / (N) C OF O's / Repair Elec & Mech for

Rooftop Equipment (Ref. CRN 2005-01249 / SER2001-01056),

also minor door and wall alterations / SCOPE OF WORK

DOWNSIZED FROM ORIGINAL PERMIT

Permit Description: BUILDING PERMIT

Work Class: Proposed Use:

Permit Number: BLD2010-21777

Status: Active Valuation: \$0.00

Contractor Company:

Contractor Name: CHRISTOPHER VIRAY

Date: 2/10/2005 Permit Type: PRJ

Description: Suite 207 has no inspections of co

Permit Description: PROJECT

Work Class: Proposed Use:

Permit Number: PRJ2005-01776

Status: Finaled Valuation: \$0.00

Contractor Company: Contractor Name:

Date: 7/8/2003 Permit Type: BLD

Description: Add (n) doorway and establish new suite number / c of o

Permit Description: BUILDING PERMIT

Work Class: Proposed Use:

Permit Number: BLD2003-05853 Status: Application Expired

Valuation: \$0.00

Contractor Company:

Contractor Name: ALBERT GOLUKHOV

Date: 7/8/2003 Permit Type: BLD

Description: Revise c of o and change suite number

Permit Description: BUILDING PERMIT

Work Class: Proposed Use:

Permit Number: BLD2003-05855 Status: Application Expired

Valuation: \$0.00

Contractor Company:

Contractor Name: ALBERT GOLUKHOV

Date: 7/8/2003 Permit Type: BLD

Description: Add (n) doorway and establish suite number / c of o

Permit Description: BUILDING PERMIT

Work Class: Proposed Use:

Permit Number: BLD2003-05856
Status: Application Expired

Valuation: \$0.00

Contractor Company:

Contractor Name: ALBERT GOLUKHOV

Date: 7/8/2003 Permit Type: PRJ

Description: Owner converting second floor to three units

Permit Description: PROJECT

Work Class: Proposed Use:

Permit Number: PRJ2003-02474

Status: Finaled Valuation: \$0.00

Contractor Company: Contractor Name:

Date: 5/4/2001 Permit Type: BLD

Description: BLD2010-21777 RENEWS THIS EXPIRED PERMIT

CRN2005-01249 RENEW / RENEW EXPIRED PERMIT -

BLD2001-11377 / 2ND FLR SUITE LAYOUT TO UPDATE CITY

RECORDS / (N) C OF O / Repair Elec & Mech for Rooftop

Equipment (Ref. CRN 2005-01249 / SER2001-01056), also

minor door and wall alterations, new parapet screen wall, new

sliding gate at bottom garage. // MF=4

Permit Description: BUILDING PERMIT

Work Class: Proposed Use:

Permit Number: BLD2001-11377

Status: Expired Valuation: \$0.00

Contractor Company:

Contractor Name: CHRISTOPHER VIRAY

Date: **7/15/1993**Permit Type: **BLD**

Description: DEMO INTERIOR NON-BEARING PARTITIONS; OCC B-2

Permit Description: BUILDING PERMIT

Work Class: Proposed Use:

Permit Number: BLD2011-26264

Status: Finaled Valuation: \$0.00

Contractor Company:

Contractor Name: C.G. CONSTRUCTION

Date:

Permit Type: Description:

Permit Description: Work Class: Proposed Use:

Permit Number:

Status:

Valuation: \$0.00 Contractor Company: Contractor Name:

3939 STEVENS CREEK BLVD

Date: 11/3/2015 Permit Type: BLD

Description: Install (n) underground secondary service w/ (n) meter/main on

outside of building and replace (e) 600 amp 120/208v main

switchboard inside building w/ (n) 600 amp distribution board -

Reference BLD2014-34429 & BLD2014-34589 for joint trench

Permit Description: BUILDING PERMIT

Work Class: Proposed Use:

Permit Number: BLD2015-40574

Status: Active Valuation: \$0.00

Contractor Company:

Contractor Name: VELLUTUNI CORP DBA ROYAL ELECTRIC

Date: 11/17/2008
Permit Type: BLD

Description: Install (N) cabinet sign replacement on exisitng pole sign

"Thrifty"

Permit Description: BUILDING PERMIT

Work Class: Proposed Use:

Permit Number: BLD2008-18740

Status: Finaled Valuation: \$0.00

Contractor Company:

Contractor Name: GOLDEN GATE SIGN CO

Date: 7/31/2008 Permit Type: PRJ

Description: Use Permit to allow outdoor display, storage and sales activity

for an auto dealership on an existing nonconforming commercial

property, with related variances for substandard on-site parking,

substandard awning sign setback from street, and substandard

open landscaped area

Permit Description: PROJECT

Work Class: Proposed Use:

Permit Number: PRJ2008-04569 Status: Application Received

Valuation: \$0.00

Contractor Company: Contractor Name:

Date: 5/18/2005 Permit Type: BLD

Description: Add Elec for Tent Event May 20th - 22

Permit Description: BUILDING PERMIT

Work Class: Proposed Use:

Permit Number: BLD2005-06288

Status: Finaled Valuation: \$0.00

Contractor Company:

Contractor Name: BIG TOP PROMOTIONS

Date: 5/18/2005 Permit Type: PRJ

Description: Parking lot sale May 20-22, 2005 with 40' x 40' tent

Permit Description: PROJECT

Work Class: Proposed Use:

Permit Number: PRJ2005-01993 Status: Application Received

Valuation: \$0.00

Contractor Company: Contractor Name:

Date: 5/6/2005 Permit Type: FIR

Description: 1 40 X 40 CANOPY

INSPECTION 5/18/05 W/PATTON AT 3:00

Permit Description: FIRE PERMIT

Work Class: Proposed Use:

Permit Number: FIR2005-00290

Status: Finaled Valuation: \$0.00

Contractor Company: Contractor Name:

Date: 4/15/2003 Permit Type: BLD

Description: MINOR DEMO - ALTER INTERIOR FOR (E) SALES SHOW

ROOM - AWNING - EXTERIOR LIGHT FIXTURES - HUMMER

DEALERSHIP----MF

Permit Description: BUILDING PERMIT

Work Class: Proposed Use:

Permit Number: BLD2003-05117

Status: Finaled Valuation: \$0.00

Contractor Company:

Contractor Name: LOS GATOS AUTO MALL

Date: 4/15/2003 Permit Type: PRJ

Description: Use permit required. Permit required for electrical and interior

partitions; sitework; exterior signage. Violation of Sec. 205,

301.1 and 309.1

Permit Description: PROJECT

Work Class: Proposed Use:

Permit Number: PRJ2003-02317

Status: Active Valuation: \$0.00

Contractor Company: Contractor Name:

Date: 2/14/2001
Permit Type: BLD

Description: add elec for special event/ fire2001-144/ pln2001-02009

Permit Description: BUILDING PERMIT

Work Class: Proposed Use:

Permit Number: BLD2001-10452

Status: Finaled Valuation: \$0.00

Contractor Company:

Contractor Name: STUART RENTAL COMPANY

Date: 2/7/2001
Permit Type: FIR

Description: ONE 40 X 40 TENT

EVENT DATE: 2-15-01

Permit Description: FIRE PERMIT

Work Class: Proposed Use:

Permit Number: FIR2001-00144

Status: Finaled Valuation: \$0.00

Contractor Company: Contractor Name:

Date:

Permit Type: Description:

Permit Description: Work Class: Proposed Use: Permit Number:

Status:

Valuation: \$0.00

Contractor Company: Contractor Name:

3940 STEVENS CREEK BLVD

Date: 5/12/2008

Permit Type:

Description: THIS PERMIT IS ISSUED TO INSTALL ONE SET OF NEW CHANNEL ILLUMINATED

WALL SIGN LOCATED IN THE FRONT OF THE BUILDING READING "SMART" WITH

THE PLANNING APPROVAL # AD08-621.

Permit Description: Commercial/Industrial
Work Class: Tenant Improvement

Proposed Use: Retail

Permit Number: 2008-018745-000-00-CI

Status: Finaled Valuation: \$0.00

Contractor Company: Contractor Name:

Date: 10/6/2004

Permit Type:

Description: REMOVE ORIGINAL SIGN AND REPLACE WITH NEW SIGN ON EXISTING POLE

FRAME

Permit Description: Commercial/Industrial
Work Class: Tenant Improvement

Proposed Use: Retail

Permit Number: 2004-126009-000-00-CI

Status: Expired Valuation: \$17,758.00

Contractor Company:

Contractor Name: FLUORESCO LIGHTING & SIGNS

Date: 2/4/2002

Permit Type:

Description: INSTALL BACKFLOW PREVENTER FOR IRRIGATION

Permit Description: Commercial/Industrial

Work Class: Sub-Trades Only

Proposed Use: Retail

Permit Number: 2002-035467-000-00-CI

Status: Finaled Valuation: \$0.00

Contractor Company: Contractor Name:

Date: 11/1/2001

Permit Type:

Description: TWO PACKAGE UNITS ON ROOF - INTERIOR DUCTING - EXHAUST FAN FOR

RESTROOMS

Permit Description: Commercial/Industrial

Work Class: Sub-Trades Only

Proposed Use: Retail

Permit Number: 2001-445442-000-00-CI

Status: Finaled Valuation: \$0.00

Contractor Company:

Contractor Name: SAN JOSE CONSTRUCTION CO INC STAN STYCZYNSKI & THERMAL MECHANICAL

VINCE TRILLO

Date: 10/16/2001

Permit Type:

Description: UNDERGROUND PLUMBING UTILITIES STORM, SEWER, & WATER

Permit Description: Commercial/Industrial

Work Class: Site Work Proposed Use: Retail

Permit Number: 2001-444298-000-00-CI

Status: Finaled Valuation: \$0.00

Contractor Company:

Contractor Name: SAN JOSE CONSTRUCTION CO INC STAN STYCZYNSKI & BLACKWELL

TRENCHING

Date: 9/20/2001

Permit Type:

Description: ELECTRICAL PERMIT FOR NEW SALES BUILDING

Permit Description: Commercial/Industrial
Work Class: New Construction

Proposed Use: Retail

Permit Number: 2001-442405-000-00-CI

Status: Finaled Valuation: \$0.00

Contractor Company:

Contractor Name: NONE

Date: 9/12/2001

Permit Type:

Description: ELECTRICAL FOR UNDERGROUND RACEWAYS ONLY. APPLYING FOR

ELECTRICAL PERMIT THRU EXPRESS PLAN CHECK.

Permit Description: Commercial/Industrial
Work Class: Site Work Building

Proposed Use: Retail

Permit Number: 2001-441867-000-00-CI

Status: Finaled Valuation: \$0.00

Contractor Company:

Contractor Name: SAN JOSE CONSTRUCTION CO INC STAN STYCZYNSKI & WB ELECTRIC INC

Date: 8/15/2001

Permit Type:

Description: BUILD NEW 3,375 SF AUTO SALES BUILDING. PLUMBING PERMIT ONLY. FOR SAN

JOSE BRITISH MOTORS BLDG. AOW=3,375

Permit Description: Commercial/Industrial

Work Class: New Construction

Proposed Use: Retail

Permit Number: 2001-439987-000-00-CI

Status: Finaled Valuation: \$0.00

Contractor Company:

Contractor Name: SAN JOSE CONSTRUCTION CO INC STAN STYCZYNSKI & KDS PLUMBING INC

MIKE VILLANUEVA

Date: 8/2/2001

Permit Type:

Description: BUILD NEW 3,375 SF AUTO SALES BUILDING. PERMIT INCLUDES ROOF TOP A/C

UNITS FOR STRUCTURAL PURPOSES ONLY. P/M/E WILL BE SUBMITTED LATER

AS DESIGN BUILT.

Permit Description: Commercial/Industrial

Work Class: New Construction

Proposed Use: Retail

Permit Number: 2001-439234-000-00-CI

Status: Finaled Valuation: \$475,748.00

Contractor Company:

Contractor Name: SAN JOSE CONSTRUCTION CO INC STAN STYCZYNSKI

Date: 5/2/2001

Permit Type:

Description: DEMO OF (E) TIRE SHOP

Permit Description: Commercial/Industrial

Work Class: Demolition

Proposed Use:

Permit Number: 2001-055428-000-00-CI

Status: Permit(s) Issued

Valuation: \$0.00

Contractor Company:

Contractor Name: JOSE ZUNIGA

STEVENS CREEK BLVD # U110

3941 STEVENS CREEK BLVD # U110

Date: 4/26/2018
Permit Type: FIR

Description: PCC - Fire Fees Paid - COMMENTS DUE 5/1/18. Use Permit to allow auto sales and

outdoor display

Permit Description: FIRE PERMIT

Work Class: Proposed Use:

Permit Number: FIR2018-00456

Status: REC Valuation: \$0.00

Contractor Company: Contractor Name:

Date: 11/1/2017 Permit Type: FIR

Description: PCC - Fire Fee Paid - (Comments Due: 11/17/17 - PCC Date:

11/21/17)

Use Permit to allow auto sales and outdoor display

Permit Description: FIRE PERMIT

Work Class: Proposed Use:

Permit Number: FIR2017-01359

Status: Finaled Valuation: \$0.00

Contractor Company: Contractor Name:

Date: 11/1/2017 Permit Type: PRJ

Description: Use Permit to allow auto sales and outdoor display

Permit Description: PROJECT

Work Class: Proposed Use:

Permit Number: PRJ2017-12339
Status: Application Received

Valuation: \$0.00

Contractor Company: Contractor Name:

Date: 12/19/2014
Permit Type: BLD

Description: CRN2014-01251 ~ Downsize (e) space to include int and ext

modification of the lobby area of carwash for a new tenant-Diva

of La Jolla / New C of O and suite numbers 110/120

---1/13/15-remove unpermitted sink in breakrm .//MF=4

Permit Description: BUILDING PERMIT

Work Class: Proposed Use:

Permit Number: BLD2014-37176

Status: Finaled Valuation: \$0.00

Contractor Company:

Contractor Name: NETWORK CONSTRUCTION

Date: 12/16/2014
Permit Type: PRJ

Description:

Permit Description: PROJECT

Work Class: Proposed Use:

Permit Number: PRJ2014-09562

Status: Active Valuation: \$0.00

Contractor Company: Contractor Name:

Date: 5/21/2003 Permit Type: **BLD** Description:

Build (n) 20 ft. high pole sign " Magic Touch 100% Hand Car

Wash " (non-illuminated)----MF

Permit Description: **BUILDING PERMIT**

Work Class: Proposed Use:

Permit Number: BLD2003-05386

Finaled Status: Valuation: \$0.00

Contractor Company:

Contractor Name: ALEX TO

Date: 5/21/2003 Permit Type: PRJ

Description: Architectural review of a proposed 20-foot tall pole sign

PROJECT Permit Description:

Work Class:

Proposed Use:

PRJ2003-02389 Permit Number: Status: Application Received

Valuation: \$0.00

Contractor Company: Contractor Name:

Date:

Permit Type: Description:

Permit Description: Work Class: Proposed Use: Permit Number:

Status:

\$0.00 Valuation:

Contractor Company: Contractor Name:

GLOSSARY

General Building Department concepts

- ICC: The International Code Council. The governing body for the building/development codes used by all jurisdictions who've adopted the ICC guidelines. MOST of the US has done this. Canada, Mexico, and other countries use ICC codes books and guides as well. There are a few states who have added guidelines to the ICC codes to better fit their needs. For example, California has added seismic retrofit requirements for most commercial structures.
- Building Department (Permitting Authority, Building Codes, Inspections Department, Building and Inspections): This is the department in a jurisdiction where an owner or contractor goes to obtain permits and inspections for building, tearing down, remodeling, adding to, re-roofing, moving or otherwise making changes to any structure, Residential or Commercial.
- Jurisdiction: This is the geographic area representing the properties over which a Permitting Authority has responsibility.
- GC: General Contractor. Usually the primary contractor hired for any Residential or Commercial construction work.
- **Sub:** Subordinate contracting companies or subcontractors. Usually a "trades" contractor working for the GC. These contractors generally have an area of expertise in which they are licensed like Plumbing, Electrical, Heating and Air systems, Gas Systems, Pools etc. (called "trades").
- Journeymen: Sub contractors who have their own personal licenses in one or more trades and work for different contracting companies, wherever they are needed or there is work.
- HVAC (Mechanical, Heating & Air companies): HVAC = Heating, Ventilation, and Air Conditioning.
- ELEC (Electrical, TempPole, TPole, TPower, Temporary Power, Panel, AMP Change, Power Release): Electrical permits can be pulled for many reasons. The most common reason is to increase the AMPs of power in an electrical power panel. This requires a permit in almost every jurisdiction. Other commons reason for Electrical permits is to insert a temporary power pole at a new construction site. Construction requires electricity, and in a new development, power has yet to be run to the lot. The temporary power pole is usually the very first permit pulled for new development. The power is released to the home owner when construction is complete and this sometimes takes the form of a Power Release permit or inspection.
- "Pull" a permit: To obtain and pay for a building permit.
- CBO: Chief Building Official
- Planning Department: The department in the development process where the building /structural plans are reviewed for their completeness and compliance with building codes
- Zoning Department: The department in the development process where the site plans are reviewed for their compliance with the regulations associated with the zoning district in which they are situated.
- Zoning District: A pre-determined geographic boundary within a jurisdiction where certain types of structures are permitted / prohibited. Examples are Residential structure, Commercial/Retail structures, Industrial/Manufacturing structures etc. Each zoning district has regulations associated with it like the sizes of the lots, the density of the structures on the lots, the number of parking spaces required for certain types of structures on the lots etc.
- PIN (TMS, GIS ID, Parcel#): Property Identification Number and Tax Map System number.
- State Card (Business license): A license card issued to a contractor to conduct business.
- Building Inspector (Inspector): The inspector is a building department employee that inspects building construction for compliance to codes.
- **C.O.:** Certificate of Occupancy. This is the end of the construction process and designates that the owners now have permission to occupy a structure after its building is complete. Sometimes also referred to as a Certificate of Compliance.

GLOSSARY

Permit Content Definitions

- Permit Number: The alphanumerical designation assigned to a permit for tracking within the building department system. Sometimes the permit number gives clues to its role, e.g. a "PL" prefix may designate a plumbing permit.
- Description: A field on the permit form that allows the building department to give a brief description of the work being done. More often than not, this is the most important field for EP's to find clues to the prior use(s) of the property.
- Permit Type: Generally a brief designation of the type of job being done. For example BLDG-RES, BLDG-COM, ELEC, MECH etc.

Sample Building Permit Data

Date: Nov 09, 2000 Permit Type: Bldg -

New Permit Number: 101000000405 Status: Valuation: \$1,000,000.00 Contractor Company: OWNER-BUILDER

Contractor Name:

Description: New one store retail (SAV-ON) with drive-thru pharmacy. Certificate of Occupancy.

GARDEN CITY PROJECT STEVENS CREEK BOULEVARD SAN JOSE, CA 95129

Inquiry Number: 5909614.7S DECEMBER 26, 2019

EDR Environmental Lien and AUL Search



The EDR Environmental Lien Search Report provides results from a search of available current land title records for environmental cleanup liens and other activity and use limitations, such as engineering controls and institutional controls.

A network of professional, trained researchers, following established procedures, uses client supplied address information to:

- search for parcel information and/or legal description;
- search for ownership information;
- research official land title documents recorded at jurisdictional agencies such as recorders' offices, registries of deeds, county clerks' offices, etc.;
- access a copy of the deed;
- search for environmental encumbering instrument(s) associated with the deed;
- provide a copy of any environmental encumbrance(s) based upon a review of key words in the instrument(s) (title, parties involved, and description); and
- provide a copy of the deed or cite documents reviewed.

Thank you for your business.

Please contact EDR at 1-800-352-0050 with any questions or comments.

Disclaimer - Copyright and Trademark Notice

This report was prepared for the use of Environmental Data Resources, Inc., and AFX Research, LLC. (AFX) exclusively. This report is neither a guarantee of title, a commitment to insure, or a policy of title insurance. **NO WARRANTY, EXPRESSED OR IMPLIED, IS MADE WHATSOEVER IN CONNECTION WTH THIS REPORT**. Environmental Data Resources, Inc. (EDR) and AFX exclusively specifically disclaim the making of any such warranties, including without limitation, merchantability or fitness for a particular use or purpose. The information contained in this report is retrieved as it is recorded from the various agencies that make it available. The total liability is limited to the fee paid for this report.

Copyright 2016 by Environmental Data Resources, Inc. All rights reserved. Reproduction in any media or format, in whole or in part, of any report or map of Environmental Data Resources, Inc., or its affiliates, is prohibited without prior written permission.

EDR and its logos are trademarks of Environmental Data Resources, Inc. or its affiliates. All other trademarks used herein are the property of their respective owners.

TARGET PROPERTY INFORMATION

ADDRESS

GARDEN CITY PROJECT STEVENS CREEK BOULEVARD SAN JOSE, CA 95129

RESEARCH SOURCE

Source 1: SANTA CLARA COUNTY RECORDER'S OFFICE

Source 2: CALIFORNIA ENVIRONMENTAL PROTECTION AGENCY

Source 3: UNITED STATES ENVIRONMENTAL PROTECTION AGENCY

PROPERTY INFORMATION

Deed 1

Type of Deed: QUIT CLAIM DEED

Title is vested in: EDENVALE INVT, CO, ANN RUBINO FAMILY PTR, RUBINO TRUST, JDING STEVENS

CREEK PROP., LLC, ALICIA AND PATRICK CURCI, THE CURCI RESIDUARY TR. AND THE

CURCI FAMILY TRUST

Title received from: PROMETHEUS REAL ESTATE GROUP, INC

Date Executed: 10/25/2017
Date Recorded: 11/08/2017

Book: NA
Page: NA
Volume: NA

Instrument#: 23796943

Docket: NA

Land Record Comments: NA

NA

Legal Description: LOT C

Miscellaneous Comments:

Current Owner: EDENVALE INVT, CO, ANN RUBINO FAMILY PTR, RUBINO TRUST, JDING STEVENS

CREEK PROP., LLC, ALICIA AND PATRICK CURCI, THE CURCI RESIDUARY TR. AND THE

CURCI FAMILY TRUST

Property Identifiers: 303-25-012

Comments: NA

ENVIRONMENTAL LIEN

Environmental Lien:	Found	Not Found	X
If Found:			
1st Party:	NA		
2 nd Party:	NA		
Dated:	NA		
Recorded:	NA		
Book:	NA		
Page:	NA		
Docket:	NA		
Volume:	NA		
Instrument #:	NA		
Comments:	NA		
Miscellaneous:	NA		

OTHER ACTIVITY AND USE LIMITATIONS (AULS)

Not Found X Found Other AUL's: If Found: 1st Party: NA 2nd Party: NA NA Dated: Recorded: NA Book: NA Page: NA Docket: NA Volume: NA Instrument #: NA Comments: NA

NA

Miscellaneous:

MISCELLANEOUS

Type of Instrument: NONE IDENTIFIED

First Party:
Second Party:
Date Executed:
Date Recorded:
Instrument #:
Book:
Page:

Comments:

DEED EXHIBIT

This document was electronically submitted to Santa Clara County for recording

23796943

Regina Alcomendras

Santa Clara County - Clerk-Recorder 11/08/2017 09:58 AM

Titles: 1 Pages: 9

Fees: \$69.00 Tax: \$0.00 Total: \$69.00

First American Title Company NCS-759939-1-SC

RECORDING REQUESTED BY AND WHEN RECORDED RETURN TO:

Joseph P. Rubino Ann Rubino Family Partnership Rubino & Rubino Trust PO Box 5908 San Jose, California 95150

SPACE ABOVE THIS LINE FOR RECORDER'S USE

QUITCLAIM DEED

FOR VALUABLE CONSIDERATION, receipt and sufficiency of which is hereby acknowledged, Prometheus Real Estate Group, Inc., a California corporation ("Grantor"), does hereby REMISE, RELEASE AND FOREVER QUITCLAIM to Edenvale Investment Co., Inc., a California corporation, Ann Rubino Family Partnership, Rubino Trust, Jding Stevens Creek Properties, LLC, a California Limited Liability Company, Alicia Curci, Patrick Curci, The Curci Residuary Trust, and The Curci Family Trust, Alicia Curci, Patrick Curci and JuliAnne Bider, each as Co-Trustees, the real property located in the City of Mountain View, County of Santa Clara, State of California, described on Exhibit A attached hereto.

This Quitclaim Deed is being recorded to eliminate any interest the Grantor has in and to the real property by virtue of that certain Memorandum of Option recorded December 22, 2015, as Instrument No. 23178845, Official Records of Santa Clara County, California.

[SIGNATURE PAGE FOLLOWS]

Dated: 10 25 17

GRANTOR:

PROMETHEUS REAL ESTATE GROUP, INC., a California corporation

Name:

Rick Jacobsen

Chief Financial Officer

A notary public or other officer completing this certificate verifies only the identity of the individual who signed the document to which this certificate is attached, and not the truthfulness, accuracy, or validity of that document.

STATE OF CALIFORNIA	}		
COUNTY OF	} S.S.		
On Oct 25,207 be appeared satisfactory evidence to be the acknowledged to me that he/by his/her/their signature(s) of	e person(s) whose nar she/they executed the	me(s) is/are subscribed to same in his/her/their aut	the within instrument and horized capacity(ies), and that
person(s) acted, executed the	instrument.		
I certify under PENALTY O paragraph is true and correct		e laws of the State of Ca	lifornia that the foregoing
WITNESS my hand and offi Signature	cial seal.	Pangulis	(Seal)
Signature _	ANNE G COMM. NOTARY PUB	PANOWICZ # 2128140 IEC • CALIFORNIA TEO COUNTY	(Gear)

EXHIBIT A TO QUITCLAIM DEED Legal Description

Exhibit "A - Part 1 of 3"

Legal Description

Real property in the City of San Jose, County of Santa Clara, State of California, described as follows:

PARCEL ONE:

COMMENCING AT THE NORTHEASTERLY CORNER OF LOT NO. 14, AS THE SAME IS SHOWN UPON THE MAP OF "SUBDIVISION OF THE FRANCIS SMITH TRACT", RECORDED IN BOOK "I" OF MAPS, AT PAGE 31, SANTA CLARA COUNTY RECORDS, SAID POINT BEING ON THE CENTER LINE OF NORTH LAKE DRIVE (FORMERLY DANA AVENUE);

THENCE SOUTH 89 DEGREES 41' 30" W. AND ALONG THE NORTHERLY LINE OF LOT NO. 14 AT A DISTANCE OF 317.50 FEET TO THE TRUE POINT OF BEGINNING;

THENCE CONTINUING ALONG THE NORTHERLY LINE OF SAID LOT NO. 14, S 89 DEGREES 41' 30" W. A DISTANCE OF 394.89 FEET TO THE CENTER LINE OF SARATOGA AVENUE;

THENCE NORTH 33 DEGREES 59' 46" E. AND ALONG THE CENTER LINE OF SARATOGA AVENUE A DISTANCE OF 519.33 FEET TO THE CENTER LINE OF STEVENS CREEK BOULEVARD;

THENCE NORTH 89 DEGREES 41' 30" E. AND ALONG THE CENTER LINE OF STEVENS CREEK BOULEVARD A DISTANCE OF 419.64 FEET TO THE POINT OF INTERSECTION OF THE CENTER LINE OF STEVENS CREEK BOULEVARD WITH THE CENTER LINE OF NORTH LAKE DRIVE;

THENCE SOUTH 00 DEGREES 19' 00" E. AND ALONG THE CENTER LINE OF THE NORTH LAKE DRIVE A DISTANCE OF 30.00 FEET;

THENCE SOUTH 89 DEGREES 41' 30" W. AND PARALLEL WITH THE CENTER LINE OF STEVENS CREEK BOULEVARD A DISTANCE OF 379.59 FEET TO THE SOUTHEASTERLY LINE OF SARATOGA AVENUE (100 FEET WIDE);

THENCE SOUTH 33 DEGREES 59' 46" W AND ALONG THE SOUTHEASTERLY LINE OF SARATOGA AVENUE (100 FEET WIDE) A DISTANCE OF 175.53 FEET;

THENCE NORTH 89 DEGREES 41' 26" EAST A DISTANCE OF 161.05 FEET;

THENCE SOUTH 00 DEGREES 18' 52" E. A DISTANCE OF 254.00 FEET TO THE POINT OF BEGINNING; AND BEING A PORTION OF THE LANDS FORMERLY OF F. W. BLACKMAR, AS SHOWN UPON THE MAP OF "SUBDIVISION OF THE FRANCIS SMITH TRACT", HEREINABOVE REFERRED TO.

PARCEL TWO:

PORTION OF LOT 14, AS SHOWN UPON THAT CERTAIN MAP ENTITLED "MAP OF FRANCIS SMITH TRACT SUB.", WHICH MAP WAS FILED FOR RECORD IN THE OFFICE OF THE RECORDER OF THE COUNTY OF SANTA CLARA, STATE OF CALIFORNIA, ON JUNE 20, 1896, IN BOOK I OF MAPS, AT PAGE 31, AND MORE PARTICULARLY DESCRIBED AS FOLLOWS:

BEGINNING AT A POINT IN THE CENTER LINE OF SARATOGA AVENUE AT THE NORTHWESTERLY CORNER OF LOT 14, AS SAID AVENUE AND LOT ARE SHOWN UPON THE MAP ABOVE REFERRED TO; RUNNING THENCE NORTH 89 DEGREES 41' EAST ALONG THE NORTHERLY LINE OF SAID LOT 14, A DISTANCE OF 487.14 FEET TO THE NORTHWESTERLY CORNER OF THAT CERTAIN PARCEL OF LAND DESCRIBED IN THE DEED FROM T. HARVEY PENCE, JR., ET UX, TO JACOB F. MILLER, ET UX, DATED OCTOBER 9, 1946, RECORDED OCTOBER 10, 1946, IN BOOK 1386, OFFICIAL RECORDS, PAGE 236, SANTA CLARA COUNTY RECORDS; RUNNING THENCE SOUTH 0 DEGREE 19' EAST ALONG THE WESTERLY LINE OF THE LAND SO DESCRIBED IN THE DEED TO SAID MILLER, 94.34 FEET, MORE OR LESS, TO THE SOUTHWESTERLY CORNER THEREOF ON THE SOUTHERLY LINE OF THAT CERTAIN PARCEL OF LAND DESCRIBED IN THE DEED FROM H. WALTERS, ET UX, TO T. HARVEY PENCE, JR., ET UX, DATED MAY 22, 1936, RECORDED MAY 22, 1936, IN BOOK 774 OFFICIAL RECORDS, PAGE 170, SANTA CLARA COUNTY RECORDS; RUNNING THENCE SOUTH 89 DEGREES 39' WEST ALONG SAID LAST NAMED LINE 551.77 FEET TO THE SAID CENTER LINE OF SARATOGA AVENUE; RUNNING THENCE NORTH 33 DEGREES 58' EAST ALONG THE SAID CENTER LINE OF SARATOGA AVENUE, 114.75 FEET TO THE POINT OF BEGINNING. (SITUATE AT THE CORNER OF STEVENS CREEK BOULEVARD AND SARATOGA ROAD).

APN: 303-25-013 and 303-25-013

Exhibit "A - Part 2 of 3"

Legal Description

Real property in the City of San Jose, County of Santa Clara, State of California, described as follows:

PARCEL ONE:

BEGINNING AT THE NORTHEASTERLY CORNER OF LOT NO. 14 AS SAME IS SHOWN UPON THE MAP OF "SUBDIVISION OF THE FRANCIS SMITH TRACT" RECORDED IN BOOK "I" OF MAPS AT PAGE 31, SANTA CLARA COUNTY RECORDS, SAID POINT BEING ON THE CENTER LINE OF NORTH LAKE DRIVE (FORMERLY DANA AVENUE):

THENCE S 89° 41′ 30" W AND ALONG THE NORTHERLY LINE OF SAID LOT NO. 14 A DISTANCE OF 317.50 FEET;

THENCE N 00° 18' 52" W A DISTANCE OF 254.00 FEET;

THENCE N 89° 41' 26" E A DISTANCE OF 88.35 FEET;

THENCE N 00° 18′ 00" W A DISTANCE OF 115.00 FEET TO THE SOUTHERLY LINE OF STEVENS CREEK BOULEVARD (120 FEET WIDE);

THENCE N 89° 41′ 30" E AND ALONG THE SAID SOUTHERLY LINE OF STEVENS CREEK BOULEVARD A DISTANCE OF 99.11 FEET;

THENCE S 00° 19′ 00" E AND PARALLEL WITH THE CENTER LINE OF NORTH LAKE DRIVE A DISTANCE OF 110.00 FEET;

THENCE N 89° 41′ 30" E AND PARALLEL WITH THE CENTER LINE OF STEVENS CREEK BOULEVARD A DISTANCE OF 130.00 FEET TO THE CENTER LINE OF NORTH LAKE DRIVE;

THENCE S 00° 19′ 00" E AND ALONG THE CENTER LINE OF NORTH LAKE DRIVE A DISTANCE 259.00 FEET TO THE POINT OF BEGINNING; AND BEING A PORTION OF THE LANDS FORMERLY OF F. W. BLACKMAR AS SHOWN UPON THE MAP OF "SUBDIVISION OF THE FRANCIS SMITH TRACT," HEREINABOVE REFERRED TO.

PARCEL ONE-A:

A RIGHT OF WAY APPURTENANT TO PARCEL ONE ABOVE DESCRIBED, FOR THE PURPOSE OF INGRESS AND EGRESS OVER A STRIP OF LAND 10.00 FEET WIDE, THE NORTHERLY LINE OF WHICH IS MORE PARTICULARLY DESCRIBED AS FOLLOWS:

BEGINNING AT A POINT IN THE CENTER LINE OF DANA AVENUE, AT THE NORTHEASTERLY CORNER OF THAT CERTAIN PARCEL OF LAND DESCRIBED IN THE DEED FROM T. HARVEY PENCE, JR., ET UX, TO JACOB F. MILLER, ET UX, DATED OCTOBER 9, 1946, AND RECORDED OCTOBER 10, 1946, IN BOOK 1386 OFFICIAL RECORDS, PAGE 236, SANTA CLARA COUNTY RECORDS, RUNNING THENCE SOUTH 89° 39' WEST ALONG THE NORTHERLY LINE OF THE LAND SO DESCRIBED IN THE DEED TO SAID MILLER, 225.00 FEET TO THE NORTHWESTERLY CORNER THEREON AND THE TERMINUS OF SAID EASEMENT, AND BEING A PORTION OF LOT 14, AS SHOWN UPON THAT CERTAIN MAP ENTITLED, "MAP OF FRANCIS SMITH TRACT SUB.," WHICH MAP WAS FILED FOR RECORD IN THE OFFICE OF THE RECORDER OF THE COUNTY OF SANTA CLARA, STATE OF CALIFORNIA, JUNE 20, 1896, IN BOOK I OF MAPS, AT PAGE 31, AS GRANTED IN THE DEED FROM RAY D. HARTMAN AND JOSEPHINE HARTMAN, HIS WIFE, TO JAMES A. MOREING AND JUDITH W. MOREING, HIS WIFE, AS TENANTS IN COMMON, DATED JANUARY 17, 1958, AND RECORDED APRIL 16, 1958, IN BOOK 4053 OFFICIAL RECORDS, PAGE 413, AND AS GRANTED IN THE DEED FROM JAMES A. MOREING AND JUDITH MOREING, HIS WIFE, AS TENANTS IN COMMON TO JAMES A. MOREING AND JUDITH W. MOREING, HIS WIFE, AS THEIR COMMUNITY PROPERTY, DATED MAY 20, 1958, AND RECORDED MAY 22, 1958, IN BOOK 4079 OFFICIAL RECORDS, PAGE 548.

PARCEL TWO:

COMMENCING AT THE POINT OF INTERSECTION OF THE CENTERLINE OF DANA AVENUE WITH THE CENTERLINE OF STEVENS CREEK ROAD, AS SAID AVENUE, ROAD AND CENTERLINE INTERSECTION ARE SHOWN UPON THAT CERTAIN MAP ENTITLED, "MAP OF FRANCIS SMITH TRACT SUB.," WHICH MAP WAS FILED FOR RECORD IN THE OFFICE OF THE RECORDER OF THE COUNTY OF SANTA CLARA, ON JUNE 20, 1896, IN BOOK "I" OF MAPS, AT PAGE 31: THENCE SOUTH 0° 19' 00" EAST ALONG SAID CENTERLINE OF DANA AVENUE 60.00 FEET; THENCE SOUTH 89° 42' 00" WEST ALONG A LINE PARALLEL WITH AND DISTANT SOUTHERLY 60.00 FEET, MEASURED AT RIGHT ANGLES, FROM SAID CENTERLINE OF STEVENS CREEK ROAD, 228.95 FEET TO THE NORTHEASTERLY CORNER OF THE LAND CONVEYED TO THE COUNTY OF SANTA CLARA BY DEED RECORDED AUGUST 16, 1965, IN BOOK 7069 OF OFFICIAL RECORDS, AT PAGE 572, SANTA CLARA COUNTY RECORDS; THENCE SOUTH 0° 18' 00" EAST. ALONG THE BOUNDARY OF SAID LAND CONVEYED TO THE COUNTY OF SANTA CLARA AND AT RIGHT ANGLES, 15.00 FEET TO A POINT ON A LINE PARALLEL WITH AND DISTANT SOUTHERLY 75.00 FEET, MEASURED AT RIGHT ANGLES, FROM SAID CENTERLINE OF STEVENS CREEK ROAD, SAID POINT ALSO BEING THE TRUE POINT OF BEGINNING; THENCE CONTINUING ALONG SAID BOUNDARY OF THE LAND CONVEYED TO THE COUNTY OF SANTA CLARA, SOUTH 89° 42' 00" WEST, 95.32 FEET, AND WESTERLY AND SOUTHWESTERLY ALONG A CURVE TO THE LEFT WITH A RADIUS OF 140.00 FEET, THROUGH A CENTRAL ANGLE OF 55° 41' 00" AN ARC DISTANCE OF 136.06 FEET, AND SOUTH 34° 01' 00" WEST, TANGENT TO SAID CURVE, 47.13 FEET, THENCE NORTH 89° 42' 00" EAST PARALLEL WITH SAID CENTERLINE OF STEVENS CREEK ROAD, 237.52 FEET; THENCE NORTH 0° 18' 00" WEST, AT RIGHT ANGLES, 100.00 FEET TO THE TRUE POINT OF BEGINNING.

APN: 303-25-022 and 303-25-023

Exhibit "A - Part 3 of 3 "

Legal Description

Real property in the City of San Jose, County of Santa Clara, State of California, described as follows:

BEGINNING AT THE POINT OF INTERSECTION OF THE CENTER LINE OF NORTHLAKE DRIVE, FORMERLY DANA AVENUE (40.00 FEET IN WIDTH) AS SAID AVENUE IS SHOWN UPON THE "MAP OF FRANCIS SMITH TRACT SUB." FILED JUNE 20, 1896 IN BOOK I OF MAPS, PAGE 31 IN THE OFFICE OF THE SANTA CLARA COUNTY RECORDER, WITH THE EASTERLY PROLONGATION OF THE SOUTHERLY LINE OF STEVENS CREEK ROAD, AS SAID SOUTHERLY LINE WAS ESTABLISHED IN THE DEED FROM SOUTHERN PACIFIC COMPANY, A CORPORATION, TO COUNTY OF SANTA CLARA, DATED APRIL 05, 1937, AND RECORDED DECEMBER 07, 1937, IN BOOK 857 OF OFFICIAL RECORDS, PAGE 48, SANTA CLARA COUNTY RECORDS; THENCE FROM SAID POINT OF BEGINNING SOUTH 0° 19' EAST ALONG SAID CENTER LINE OF DANA AVENUE, 100.00 FEET; THENCE SOUTH 89° 41' WEST AND PARALLEL WITH SAID SOUTHERLY LINE OF STEVENS CREEK ROAD AND ITS EASTERLY PROLONGATION 130.00 FEET; TO A POINT ON SAID SOUTHERLY LINE OF STEVENS CREEK ROAD, THENCE NORTH 89° 41' EAST ALONG SAID SOUTHERLY LINE OF STEVENS CREEK ROAD AND ITS EASTERLY PROLONGATION, 130.00 FEET TO THE POINT OF BEGINNING.

APN: 303-25-016

GARDEN CITY PROJECT STEVENS CREEK BOULEVARD SAN JOSE, CA 95129

Inquiry Number: 5909614.7S DECEMBER 26, 2019

EDR Environmental Lien and AUL Search



The EDR Environmental Lien Search Report provides results from a search of available current land title records for environmental cleanup liens and other activity and use limitations, such as engineering controls and institutional controls.

A network of professional, trained researchers, following established procedures, uses client supplied address information to:

- search for parcel information and/or legal description;
- search for ownership information;
- research official land title documents recorded at jurisdictional agencies such as recorders' offices, registries of deeds, county clerks' offices, etc.;
- access a copy of the deed;
- search for environmental encumbering instrument(s) associated with the deed;
- provide a copy of any environmental encumbrance(s) based upon a review of key words in the instrument(s) (title, parties involved, and description); and
- provide a copy of the deed or cite documents reviewed.

Thank you for your business.

Please contact EDR at 1-800-352-0050 with any questions or comments.

Disclaimer - Copyright and Trademark Notice

This report was prepared for the use of Environmental Data Resources, Inc., and AFX Research, LLC. (AFX) exclusively. This report is neither a guarantee of title, a commitment to insure, or a policy of title insurance. **NO WARRANTY, EXPRESSED OR IMPLIED, IS MADE WHATSOEVER IN CONNECTION WTH THIS REPORT**. Environmental Data Resources, Inc. (EDR) and AFX exclusively specifically disclaim the making of any such warranties, including without limitation, merchantability or fitness for a particular use or purpose. The information contained in this report is retrieved as it is recorded from the various agencies that make it available. The total liability is limited to the fee paid for this report.

Copyright 2016 by Environmental Data Resources, Inc. All rights reserved. Reproduction in any media or format, in whole or in part, of any report or map of Environmental Data Resources, Inc., or its affiliates, is prohibited without prior written permission.

EDR and its logos are trademarks of Environmental Data Resources, Inc. or its affiliates. All other trademarks used herein are the property of their respective owners.

TARGET PROPERTY INFORMATION

ADDRESS

GARDEN CITY PROJECT STEVENS CREEK BOULEVARD SAN JOSE, CA 95129

RESEARCH SOURCE

Source 1: SANTA CLARA COUNTY RECORDER'S OFFICE

Source 2: CALIFORNIA ENVIRONMENTAL PROTECTION AGENCY

Source 3: UNITED STATES ENVIRONMENTAL PROTECTION AGENCY

PROPERTY INFORMATION

Deed 1

Type of Deed: QUIT CLAIM DEED

Title is vested in: EDENVALE INV CO., ANN RUBINO FAMILY PTR, RUBINO TR, JDING STEVENS CREEK

PROP, ALICIA AND PATRICK CURCI, THE CURCI RESIDUARY TRUST, THE CURCI FAMILY

TRUST

Title received from: PROMETHEUS REAL ESTATE GROUP, INC.

Date Executed: 10/25/2017 Date Recorded: 11/08/2017

Book: NA
Page: NA
Volume: NA

Instrument#: 23796943

Docket: NA
Land Record Comments: NA
Miscellaneous Comments: NA

Legal Description: LOT A

Current Owner: EDENVALE INV CO., ANN RUBINO FAMILY PTR, RUBINO TR, JDING STEVENS CREEK

PROP, ALICIA AND PATRICK CURCI, THE CURCI RESIDUARY TRUST, THE CURCI FAMILY

TRUST

Property Identifiers: 303-25-013

Comments: NA

ENVIRONMENTAL LIEN

Environmental Lien:	Found	Not Found	X
If Found:			
1st Party:	NA		
2 nd Party:	NA		
Dated:	NA		
Recorded:	NA		
Book:	NA		
Page:	NA		
Docket:	NA		
Volume:	NA		
Instrument #:	NA		
Comments:	NA		
Miscellaneous:	NA		

OTHER ACTIVITY AND USE LIMITATIONS (AULS)

Not Found X Found Other AUL's: If Found: 1st Party: NA 2nd Party: NA NA Dated: Recorded: NA Book: NA Page: NA Docket: NA Volume: NA Instrument #: NA Comments: NA

NA

Miscellaneous:

MISCELLANEOUS

Type of Instrument: NONE IDENTIFIED

First Party:
Second Party:
Date Executed:
Date Recorded:
Instrument #:
Book:
Page:

Comments:

DEED EXHIBIT

This document was electronically submitted to Santa Clara County for recording

23796943

Regina Alcomendras

Santa Clara County - Clerk-Recorder 11/08/2017 09:58 AM

Titles: 1 Pages: 9

Fees: \$69.00 Tax: \$0.00 Total: \$69.00

First American Title Company NCS-759939-1-SC

RECORDING REQUESTED BY AND WHEN RECORDED RETURN TO:

Joseph P. Rubino Ann Rubino Family Partnership Rubino & Rubino Trust PO Box 5908 San Jose, California 95150

SPACE ABOVE THIS LINE FOR RECORDER'S USE

QUITCLAIM DEED

FOR VALUABLE CONSIDERATION, receipt and sufficiency of which is hereby acknowledged, Prometheus Real Estate Group, Inc., a California corporation ("Grantor"), does hereby REMISE, RELEASE AND FOREVER QUITCLAIM to Edenvale Investment Co., Inc., a California corporation, Ann Rubino Family Partnership, Rubino Trust, Jding Stevens Creek Properties, LLC, a California Limited Liability Company, Alicia Curci, Patrick Curci, The Curci Residuary Trust, and The Curci Family Trust, Alicia Curci, Patrick Curci and JuliAnne Bider, each as Co-Trustees, the real property located in the City of Mountain View, County of Santa Clara, State of California, described on Exhibit A attached hereto.

This Quitclaim Deed is being recorded to eliminate any interest the Grantor has in and to the real property by virtue of that certain Memorandum of Option recorded December 22, 2015, as Instrument No. 23178845, Official Records of Santa Clara County, California.

[SIGNATURE PAGE FOLLOWS]

Dated: 10 25 17

GRANTOR:

PROMETHEUS REAL ESTATE GROUP, INC., a California corporation

Name:

Rick Jacobsen

Chief Financial Officer

A notary public or other officer completing this certificate verifies only the identity of the individual who signed the document to which this certificate is attached, and not the truthfulness, accuracy, or validity of that document.

STATE OF CALIFORNIA	}		
COUNTY OF	} S.S.		
On Oct 25,207 be appeared satisfactory evidence to be the acknowledged to me that he/by his/her/their signature(s) of	e person(s) whose nar she/they executed the	me(s) is/are subscribed to same in his/her/their aut	the within instrument and horized capacity(ies), and that
person(s) acted, executed the	instrument.		
I certify under PENALTY O paragraph is true and correct		e laws of the State of Ca	lifornia that the foregoing
WITNESS my hand and offi Signature	cial seal.	Pangulis	(Seal)
Signature _	ANNE G COMM. NOTARY PUB	PANOWICZ # 2128140 IEC • CALIFORNIA TEO COUNTY	(Gear)

EXHIBIT A TO QUITCLAIM DEED Legal Description

Exhibit "A - Part 1 of 3"

Legal Description

Real property in the City of San Jose, County of Santa Clara, State of California, described as follows:

PARCEL ONE:

COMMENCING AT THE NORTHEASTERLY CORNER OF LOT NO. 14, AS THE SAME IS SHOWN UPON THE MAP OF "SUBDIVISION OF THE FRANCIS SMITH TRACT", RECORDED IN BOOK "I" OF MAPS, AT PAGE 31, SANTA CLARA COUNTY RECORDS, SAID POINT BEING ON THE CENTER LINE OF NORTH LAKE DRIVE (FORMERLY DANA AVENUE);

THENCE SOUTH 89 DEGREES 41' 30" W. AND ALONG THE NORTHERLY LINE OF LOT NO. 14 AT A DISTANCE OF 317.50 FEET TO THE TRUE POINT OF BEGINNING;

THENCE CONTINUING ALONG THE NORTHERLY LINE OF SAID LOT NO. 14, S 89 DEGREES 41' 30" W. A DISTANCE OF 394.89 FEET TO THE CENTER LINE OF SARATOGA AVENUE;

THENCE NORTH 33 DEGREES 59' 46" E. AND ALONG THE CENTER LINE OF SARATOGA AVENUE A DISTANCE OF 519.33 FEET TO THE CENTER LINE OF STEVENS CREEK BOULEVARD;

THENCE NORTH 89 DEGREES 41' 30" E. AND ALONG THE CENTER LINE OF STEVENS CREEK BOULEVARD A DISTANCE OF 419.64 FEET TO THE POINT OF INTERSECTION OF THE CENTER LINE OF STEVENS CREEK BOULEVARD WITH THE CENTER LINE OF NORTH LAKE DRIVE;

THENCE SOUTH 00 DEGREES 19' 00" E. AND ALONG THE CENTER LINE OF THE NORTH LAKE DRIVE A DISTANCE OF 30.00 FEET;

THENCE SOUTH 89 DEGREES 41' 30" W. AND PARALLEL WITH THE CENTER LINE OF STEVENS CREEK BOULEVARD A DISTANCE OF 379.59 FEET TO THE SOUTHEASTERLY LINE OF SARATOGA AVENUE (100 FEET WIDE);

THENCE SOUTH 33 DEGREES 59' 46" W AND ALONG THE SOUTHEASTERLY LINE OF SARATOGA AVENUE (100 FEET WIDE) A DISTANCE OF 175.53 FEET;

THENCE NORTH 89 DEGREES 41' 26" EAST A DISTANCE OF 161.05 FEET;

THENCE SOUTH 00 DEGREES 18' 52" E. A DISTANCE OF 254.00 FEET TO THE POINT OF BEGINNING; AND BEING A PORTION OF THE LANDS FORMERLY OF F. W. BLACKMAR, AS SHOWN UPON THE MAP OF "SUBDIVISION OF THE FRANCIS SMITH TRACT", HEREINABOVE REFERRED TO.

PARCEL TWO:

PORTION OF LOT 14, AS SHOWN UPON THAT CERTAIN MAP ENTITLED "MAP OF FRANCIS SMITH TRACT SUB.", WHICH MAP WAS FILED FOR RECORD IN THE OFFICE OF THE RECORDER OF THE COUNTY OF SANTA CLARA, STATE OF CALIFORNIA, ON JUNE 20, 1896, IN BOOK I OF MAPS, AT PAGE 31, AND MORE PARTICULARLY DESCRIBED AS FOLLOWS:

BEGINNING AT A POINT IN THE CENTER LINE OF SARATOGA AVENUE AT THE NORTHWESTERLY CORNER OF LOT 14, AS SAID AVENUE AND LOT ARE SHOWN UPON THE MAP ABOVE REFERRED TO; RUNNING THENCE NORTH 89 DEGREES 41' EAST ALONG THE NORTHERLY LINE OF SAID LOT 14, A DISTANCE OF 487.14 FEET TO THE NORTHWESTERLY CORNER OF THAT CERTAIN PARCEL OF LAND DESCRIBED IN THE DEED FROM T. HARVEY PENCE, JR., ET UX, TO JACOB F. MILLER, ET UX, DATED OCTOBER 9, 1946, RECORDED OCTOBER 10, 1946, IN BOOK 1386, OFFICIAL RECORDS, PAGE 236, SANTA CLARA COUNTY RECORDS; RUNNING THENCE SOUTH 0 DEGREE 19' EAST ALONG THE WESTERLY LINE OF THE LAND SO DESCRIBED IN THE DEED TO SAID MILLER, 94.34 FEET, MORE OR LESS, TO THE SOUTHWESTERLY CORNER THEREOF ON THE SOUTHERLY LINE OF THAT CERTAIN PARCEL OF LAND DESCRIBED IN THE DEED FROM H. WALTERS, ET UX, TO T. HARVEY PENCE, JR., ET UX, DATED MAY 22, 1936, RECORDED MAY 22, 1936, IN BOOK 774 OFFICIAL RECORDS, PAGE 170, SANTA CLARA COUNTY RECORDS; RUNNING THENCE SOUTH 89 DEGREES 39' WEST ALONG SAID LAST NAMED LINE 551.77 FEET TO THE SAID CENTER LINE OF SARATOGA AVENUE; RUNNING THENCE NORTH 33 DEGREES 58' EAST ALONG THE SAID CENTER LINE OF SARATOGA AVENUE, 114.75 FEET TO THE POINT OF BEGINNING. (SITUATE AT THE CORNER OF STEVENS CREEK BOULEVARD AND SARATOGA ROAD).

APN: 303-25-013 and 303-25-013

Exhibit "A - Part 2 of 3"

Legal Description

Real property in the City of San Jose, County of Santa Clara, State of California, described as follows:

PARCEL ONE:

BEGINNING AT THE NORTHEASTERLY CORNER OF LOT NO. 14 AS SAME IS SHOWN UPON THE MAP OF "SUBDIVISION OF THE FRANCIS SMITH TRACT" RECORDED IN BOOK "I" OF MAPS AT PAGE 31, SANTA CLARA COUNTY RECORDS, SAID POINT BEING ON THE CENTER LINE OF NORTH LAKE DRIVE (FORMERLY DANA AVENUE):

THENCE S 89° 41′ 30" W AND ALONG THE NORTHERLY LINE OF SAID LOT NO. 14 A DISTANCE OF 317.50 FEET;

THENCE N 00° 18' 52" W A DISTANCE OF 254.00 FEET;

THENCE N 89° 41' 26" E A DISTANCE OF 88.35 FEET;

THENCE N 00° 18′ 00" W A DISTANCE OF 115.00 FEET TO THE SOUTHERLY LINE OF STEVENS CREEK BOULEVARD (120 FEET WIDE);

THENCE N 89° 41′ 30" E AND ALONG THE SAID SOUTHERLY LINE OF STEVENS CREEK BOULEVARD A DISTANCE OF 99.11 FEET;

THENCE S 00° 19′ 00" E AND PARALLEL WITH THE CENTER LINE OF NORTH LAKE DRIVE A DISTANCE OF 110.00 FEET;

THENCE N 89° 41′ 30" E AND PARALLEL WITH THE CENTER LINE OF STEVENS CREEK BOULEVARD A DISTANCE OF 130.00 FEET TO THE CENTER LINE OF NORTH LAKE DRIVE;

THENCE S 00° 19′ 00" E AND ALONG THE CENTER LINE OF NORTH LAKE DRIVE A DISTANCE 259.00 FEET TO THE POINT OF BEGINNING; AND BEING A PORTION OF THE LANDS FORMERLY OF F. W. BLACKMAR AS SHOWN UPON THE MAP OF "SUBDIVISION OF THE FRANCIS SMITH TRACT," HEREINABOVE REFERRED TO.

PARCEL ONE-A:

A RIGHT OF WAY APPURTENANT TO PARCEL ONE ABOVE DESCRIBED, FOR THE PURPOSE OF INGRESS AND EGRESS OVER A STRIP OF LAND 10.00 FEET WIDE, THE NORTHERLY LINE OF WHICH IS MORE PARTICULARLY DESCRIBED AS FOLLOWS:

BEGINNING AT A POINT IN THE CENTER LINE OF DANA AVENUE, AT THE NORTHEASTERLY CORNER OF THAT CERTAIN PARCEL OF LAND DESCRIBED IN THE DEED FROM T. HARVEY PENCE, JR., ET UX, TO JACOB F. MILLER, ET UX, DATED OCTOBER 9, 1946, AND RECORDED OCTOBER 10, 1946, IN BOOK 1386 OFFICIAL RECORDS, PAGE 236, SANTA CLARA COUNTY RECORDS, RUNNING THENCE SOUTH 89° 39' WEST ALONG THE NORTHERLY LINE OF THE LAND SO DESCRIBED IN THE DEED TO SAID MILLER, 225.00 FEET TO THE NORTHWESTERLY CORNER THEREON AND THE TERMINUS OF SAID EASEMENT, AND BEING A PORTION OF LOT 14, AS SHOWN UPON THAT CERTAIN MAP ENTITLED, "MAP OF FRANCIS SMITH TRACT SUB.," WHICH MAP WAS FILED FOR RECORD IN THE OFFICE OF THE RECORDER OF THE COUNTY OF SANTA CLARA, STATE OF CALIFORNIA, JUNE 20, 1896, IN BOOK I OF MAPS, AT PAGE 31, AS GRANTED IN THE DEED FROM RAY D. HARTMAN AND JOSEPHINE HARTMAN, HIS WIFE, TO JAMES A. MOREING AND JUDITH W. MOREING, HIS WIFE, AS TENANTS IN COMMON, DATED JANUARY 17, 1958, AND RECORDED APRIL 16, 1958, IN BOOK 4053 OFFICIAL RECORDS, PAGE 413, AND AS GRANTED IN THE DEED FROM JAMES A. MOREING AND JUDITH MOREING, HIS WIFE, AS TENANTS IN COMMON TO JAMES A. MOREING AND JUDITH W. MOREING, HIS WIFE, AS THEIR COMMUNITY PROPERTY, DATED MAY 20, 1958, AND RECORDED MAY 22, 1958, IN BOOK 4079 OFFICIAL RECORDS, PAGE 548.

PARCEL TWO:

COMMENCING AT THE POINT OF INTERSECTION OF THE CENTERLINE OF DANA AVENUE WITH THE CENTERLINE OF STEVENS CREEK ROAD, AS SAID AVENUE, ROAD AND CENTERLINE INTERSECTION ARE SHOWN UPON THAT CERTAIN MAP ENTITLED, "MAP OF FRANCIS SMITH TRACT SUB.," WHICH MAP WAS FILED FOR RECORD IN THE OFFICE OF THE RECORDER OF THE COUNTY OF SANTA CLARA, ON JUNE 20, 1896, IN BOOK "I" OF MAPS, AT PAGE 31: THENCE SOUTH 0° 19' 00" EAST ALONG SAID CENTERLINE OF DANA AVENUE 60.00 FEET; THENCE SOUTH 89° 42' 00" WEST ALONG A LINE PARALLEL WITH AND DISTANT SOUTHERLY 60.00 FEET, MEASURED AT RIGHT ANGLES, FROM SAID CENTERLINE OF STEVENS CREEK ROAD, 228.95 FEET TO THE NORTHEASTERLY CORNER OF THE LAND CONVEYED TO THE COUNTY OF SANTA CLARA BY DEED RECORDED AUGUST 16, 1965, IN BOOK 7069 OF OFFICIAL RECORDS, AT PAGE 572, SANTA CLARA COUNTY RECORDS; THENCE SOUTH 0° 18' 00" EAST. ALONG THE BOUNDARY OF SAID LAND CONVEYED TO THE COUNTY OF SANTA CLARA AND AT RIGHT ANGLES, 15.00 FEET TO A POINT ON A LINE PARALLEL WITH AND DISTANT SOUTHERLY 75.00 FEET, MEASURED AT RIGHT ANGLES, FROM SAID CENTERLINE OF STEVENS CREEK ROAD, SAID POINT ALSO BEING THE TRUE POINT OF BEGINNING; THENCE CONTINUING ALONG SAID BOUNDARY OF THE LAND CONVEYED TO THE COUNTY OF SANTA CLARA, SOUTH 89° 42' 00" WEST, 95.32 FEET, AND WESTERLY AND SOUTHWESTERLY ALONG A CURVE TO THE LEFT WITH A RADIUS OF 140.00 FEET, THROUGH A CENTRAL ANGLE OF 55° 41' 00" AN ARC DISTANCE OF 136.06 FEET, AND SOUTH 34° 01' 00" WEST, TANGENT TO SAID CURVE, 47.13 FEET, THENCE NORTH 89° 42' 00" EAST PARALLEL WITH SAID CENTERLINE OF STEVENS CREEK ROAD, 237.52 FEET; THENCE NORTH 0° 18' 00" WEST, AT RIGHT ANGLES, 100.00 FEET TO THE TRUE POINT OF BEGINNING.

APN: 303-25-022 and 303-25-023

Exhibit "A - Part 3 of 3 "

Legal Description

Real property in the City of San Jose, County of Santa Clara, State of California, described as follows:

BEGINNING AT THE POINT OF INTERSECTION OF THE CENTER LINE OF NORTHLAKE DRIVE, FORMERLY DANA AVENUE (40.00 FEET IN WIDTH) AS SAID AVENUE IS SHOWN UPON THE "MAP OF FRANCIS SMITH TRACT SUB." FILED JUNE 20, 1896 IN BOOK I OF MAPS, PAGE 31 IN THE OFFICE OF THE SANTA CLARA COUNTY RECORDER, WITH THE EASTERLY PROLONGATION OF THE SOUTHERLY LINE OF STEVENS CREEK ROAD, AS SAID SOUTHERLY LINE WAS ESTABLISHED IN THE DEED FROM SOUTHERN PACIFIC COMPANY, A CORPORATION, TO COUNTY OF SANTA CLARA, DATED APRIL 05, 1937, AND RECORDED DECEMBER 07, 1937, IN BOOK 857 OF OFFICIAL RECORDS, PAGE 48, SANTA CLARA COUNTY RECORDS; THENCE FROM SAID POINT OF BEGINNING SOUTH 0° 19' EAST ALONG SAID CENTER LINE OF DANA AVENUE, 100.00 FEET; THENCE SOUTH 89° 41' WEST AND PARALLEL WITH SAID SOUTHERLY LINE OF STEVENS CREEK ROAD AND ITS EASTERLY PROLONGATION 130.00 FEET; TO A POINT ON SAID SOUTHERLY LINE OF STEVENS CREEK ROAD, THENCE NORTH 89° 41' EAST ALONG SAID SOUTHERLY LINE OF STEVENS CREEK ROAD AND ITS EASTERLY PROLONGATION, 130.00 FEET TO THE POINT OF BEGINNING.

APN: 303-25-016

GARDEN CITY PROJECT STEVENS CREEK BOULEVARD SAN JOSE, CA 95117

Inquiry Number: 5909614.7S DECEMBER 26, 2019

EDR Environmental Lien and AUL Search



The EDR Environmental Lien Search Report provides results from a search of available current land title records for environmental cleanup liens and other activity and use limitations, such as engineering controls and institutional controls.

A network of professional, trained researchers, following established procedures, uses client supplied address information to:

- search for parcel information and/or legal description;
- search for ownership information;
- research official land title documents recorded at jurisdictional agencies such as recorders' offices, registries of deeds, county clerks' offices, etc.;
- access a copy of the deed;
- search for environmental encumbering instrument(s) associated with the deed;
- provide a copy of any environmental encumbrance(s) based upon a review of key words in the instrument(s) (title, parties involved, and description); and
- provide a copy of the deed or cite documents reviewed.

Thank you for your business.

Please contact EDR at 1-800-352-0050 with any questions or comments.

Disclaimer - Copyright and Trademark Notice

This report was prepared for the use of Environmental Data Resources, Inc., and AFX Research, LLC. (AFX) exclusively. This report is neither a guarantee of title, a commitment to insure, or a policy of title insurance. **NO WARRANTY, EXPRESSED OR IMPLIED, IS MADE WHATSOEVER IN CONNECTION WTH THIS REPORT**. Environmental Data Resources, Inc. (EDR) and AFX exclusively specifically disclaim the making of any such warranties, including without limitation, merchantability or fitness for a particular use or purpose. The information contained in this report is retrieved as it is recorded from the various agencies that make it available. The total liability is limited to the fee paid for this report.

Copyright 2016 by Environmental Data Resources, Inc. All rights reserved. Reproduction in any media or format, in whole or in part, of any report or map of Environmental Data Resources, Inc., or its affiliates, is prohibited without prior written permission.

EDR and its logos are trademarks of Environmental Data Resources, Inc. or its affiliates. All other trademarks used herein are the property of their respective owners.

TARGET PROPERTY INFORMATION

ADDRESS

GARDEN CITY PROJECT STEVENS CREEK BOULEVARD SAN JOSE, CA 95117

RESEARCH SOURCE

Source 1: SANTA CLARA COUNTY RECORDER'S OFFICE

Source 2: CALIFORNIA ENVIRONMENTAL PROTECTION AGENCY

Source 3: UNITED STATES ENVIRONMENTAL PROTECTION AGENCY

PROPERTY INFORMATION

Deed 1

Type of Deed: QUIT CLAIM DEED

Title is vested in: EDENVALE INV CO, ANN RUBINO FAMILY PTR, RUBINO TRUST, JDING STEVENS CREES

PROP, ALICIA AND PATRICK CURCI, THE CURCI RESIDUARY TRUST, AND THE CURCI

FAMILY TRUST

Title received from: PROMETHEUS REAL ESTATE GROUP, INC

Date Executed: 10/25/2017

Date Recorded: 11/08/2017

Book: NA
Page: NA
Volume: NA

Instrument#: 23796943

Docket: NA

Land Record Comments: NA

Miscellaneous Comments: NA

Legal Description: AS RECORDED IN THE DEED ATTACHED.

Current Owner: EDENVALE INV CO, ANN RUBINO FAMILY PTR, RUBINO TRUST, JDING STEVENS CREES

PROP, ALICIA AND PATRICK CURCI, THE CURCI RESIDUARY TRUST, AND THE CURCI

FAMILY TRUST

Property Identifiers: 303-25-016

Comments: NA

ENVIRONMENTAL LIEN

Environmental Lien:	Found	Not Found	X
If Found:			
1st Party:	NA		
2 nd Party:	NA		
Dated:	NA		
Recorded:	NA		
Book:	NA		
Page:	NA		
Docket:	NA		
Volume:	NA		
Instrument #:	NA		
Comments:	NA		
Miscellaneous:	NA		

OTHER ACTIVITY AND USE LIMITATIONS (AULS)

Not Found X Found Other AUL's: If Found: 1st Party: NA 2nd Party: NA NA Dated: Recorded: NA Book: NA Page: NA Docket: NA Volume: NA Instrument #: NA Comments: NA

NA

Miscellaneous:

MISCELLANEOUS

Type of Instrument: NONE IDENTIFIED

First Party:
Second Party:
Date Executed:
Date Recorded:
Instrument #:
Book:
Page:

Comments:

DEED EXHIBIT

This document was electronically submitted to Santa Clara County for recording

23796943

Regina Alcomendras

Santa Clara County - Clerk-Recorder 11/08/2017 09:58 AM

Titles: 1 Pages: 9

Fees: \$69.00 Tax: \$0.00 Total: \$69.00

First American Title Company NCS-759939-1-SC

RECORDING REQUESTED BY AND WHEN RECORDED RETURN TO:

Joseph P. Rubino Ann Rubino Family Partnership Rubino & Rubino Trust PO Box 5908 San Jose, California 95150

SPACE ABOVE THIS LINE FOR RECORDER'S USE

QUITCLAIM DEED

FOR VALUABLE CONSIDERATION, receipt and sufficiency of which is hereby acknowledged, Prometheus Real Estate Group, Inc., a California corporation ("Grantor"), does hereby REMISE, RELEASE AND FOREVER QUITCLAIM to Edenvale Investment Co., Inc., a California corporation, Ann Rubino Family Partnership, Rubino Trust, Jding Stevens Creek Properties, LLC, a California Limited Liability Company, Alicia Curci, Patrick Curci, The Curci Residuary Trust, and The Curci Family Trust, Alicia Curci, Patrick Curci and JuliAnne Bider, each as Co-Trustees, the real property located in the City of Mountain View, County of Santa Clara, State of California, described on Exhibit A attached hereto.

This Quitclaim Deed is being recorded to eliminate any interest the Grantor has in and to the real property by virtue of that certain Memorandum of Option recorded December 22, 2015, as Instrument No. 23178845, Official Records of Santa Clara County, California.

[SIGNATURE PAGE FOLLOWS]

Dated: 10 25 17

GRANTOR:

PROMETHEUS REAL ESTATE GROUP, INC., a California corporation

Name:

Rick Jacobsen

Chief Financial Officer

A notary public or other officer completing this certificate verifies only the identity of the individual who signed the document to which this certificate is attached, and not the truthfulness, accuracy, or validity of that document.

STATE OF CALIFORNIA	}		
COUNTY OF	} S.S.		
On Oct 25,207 be appeared satisfactory evidence to be the acknowledged to me that he/by his/her/their signature(s) of	e person(s) whose nar she/they executed the	me(s) is/are subscribed to same in his/her/their aut	the within instrument and horized capacity(ies), and that
person(s) acted, executed the	instrument.		
I certify under PENALTY O paragraph is true and correct		e laws of the State of Ca	lifornia that the foregoing
WITNESS my hand and offi Signature	cial seal.	Pangulis	(Seal)
Signature _	ANNE G COMM. NOTARY PUB	PANOWICZ # 2128140 IEC • CALIFORNIA TEO COUNTY	(Gear)

EXHIBIT A TO QUITCLAIM DEED Legal Description

Exhibit "A - Part 1 of 3"

Legal Description

Real property in the City of San Jose, County of Santa Clara, State of California, described as follows:

PARCEL ONE:

COMMENCING AT THE NORTHEASTERLY CORNER OF LOT NO. 14, AS THE SAME IS SHOWN UPON THE MAP OF "SUBDIVISION OF THE FRANCIS SMITH TRACT", RECORDED IN BOOK "I" OF MAPS, AT PAGE 31, SANTA CLARA COUNTY RECORDS, SAID POINT BEING ON THE CENTER LINE OF NORTH LAKE DRIVE (FORMERLY DANA AVENUE);

THENCE SOUTH 89 DEGREES 41' 30" W. AND ALONG THE NORTHERLY LINE OF LOT NO. 14 AT A DISTANCE OF 317.50 FEET TO THE TRUE POINT OF BEGINNING;

THENCE CONTINUING ALONG THE NORTHERLY LINE OF SAID LOT NO. 14, S 89 DEGREES 41' 30" W. A DISTANCE OF 394.89 FEET TO THE CENTER LINE OF SARATOGA AVENUE;

THENCE NORTH 33 DEGREES 59' 46" E. AND ALONG THE CENTER LINE OF SARATOGA AVENUE A DISTANCE OF 519.33 FEET TO THE CENTER LINE OF STEVENS CREEK BOULEVARD;

THENCE NORTH 89 DEGREES 41' 30" E. AND ALONG THE CENTER LINE OF STEVENS CREEK BOULEVARD A DISTANCE OF 419.64 FEET TO THE POINT OF INTERSECTION OF THE CENTER LINE OF STEVENS CREEK BOULEVARD WITH THE CENTER LINE OF NORTH LAKE DRIVE;

THENCE SOUTH 00 DEGREES 19' 00" E. AND ALONG THE CENTER LINE OF THE NORTH LAKE DRIVE A DISTANCE OF 30.00 FEET;

THENCE SOUTH 89 DEGREES 41' 30" W. AND PARALLEL WITH THE CENTER LINE OF STEVENS CREEK BOULEVARD A DISTANCE OF 379.59 FEET TO THE SOUTHEASTERLY LINE OF SARATOGA AVENUE (100 FEET WIDE);

THENCE SOUTH 33 DEGREES 59' 46" W AND ALONG THE SOUTHEASTERLY LINE OF SARATOGA AVENUE (100 FEET WIDE) A DISTANCE OF 175.53 FEET;

THENCE NORTH 89 DEGREES 41' 26" EAST A DISTANCE OF 161.05 FEET;

THENCE SOUTH 00 DEGREES 18' 52" E. A DISTANCE OF 254.00 FEET TO THE POINT OF BEGINNING; AND BEING A PORTION OF THE LANDS FORMERLY OF F. W. BLACKMAR, AS SHOWN UPON THE MAP OF "SUBDIVISION OF THE FRANCIS SMITH TRACT", HEREINABOVE REFERRED TO.

PARCEL TWO:

PORTION OF LOT 14, AS SHOWN UPON THAT CERTAIN MAP ENTITLED "MAP OF FRANCIS SMITH TRACT SUB.", WHICH MAP WAS FILED FOR RECORD IN THE OFFICE OF THE RECORDER OF THE COUNTY OF SANTA CLARA, STATE OF CALIFORNIA, ON JUNE 20, 1896, IN BOOK I OF MAPS, AT PAGE 31, AND MORE PARTICULARLY DESCRIBED AS FOLLOWS:

BEGINNING AT A POINT IN THE CENTER LINE OF SARATOGA AVENUE AT THE NORTHWESTERLY CORNER OF LOT 14, AS SAID AVENUE AND LOT ARE SHOWN UPON THE MAP ABOVE REFERRED TO; RUNNING THENCE NORTH 89 DEGREES 41' EAST ALONG THE NORTHERLY LINE OF SAID LOT 14, A DISTANCE OF 487.14 FEET TO THE NORTHWESTERLY CORNER OF THAT CERTAIN PARCEL OF LAND DESCRIBED IN THE DEED FROM T. HARVEY PENCE, JR., ET UX, TO JACOB F. MILLER, ET UX, DATED OCTOBER 9, 1946, RECORDED OCTOBER 10, 1946, IN BOOK 1386, OFFICIAL RECORDS, PAGE 236, SANTA CLARA COUNTY RECORDS; RUNNING THENCE SOUTH 0 DEGREE 19' EAST ALONG THE WESTERLY LINE OF THE LAND SO DESCRIBED IN THE DEED TO SAID MILLER, 94.34 FEET, MORE OR LESS, TO THE SOUTHWESTERLY CORNER THEREOF ON THE SOUTHERLY LINE OF THAT CERTAIN PARCEL OF LAND DESCRIBED IN THE DEED FROM H. WALTERS, ET UX, TO T. HARVEY PENCE, JR., ET UX, DATED MAY 22, 1936, RECORDED MAY 22, 1936, IN BOOK 774 OFFICIAL RECORDS, PAGE 170, SANTA CLARA COUNTY RECORDS; RUNNING THENCE SOUTH 89 DEGREES 39' WEST ALONG SAID LAST NAMED LINE 551.77 FEET TO THE SAID CENTER LINE OF SARATOGA AVENUE; RUNNING THENCE NORTH 33 DEGREES 58' EAST ALONG THE SAID CENTER LINE OF SARATOGA AVENUE, 114.75 FEET TO THE POINT OF BEGINNING. (SITUATE AT THE CORNER OF STEVENS CREEK BOULEVARD AND SARATOGA ROAD).

APN: 303-25-013 and 303-25-013

Exhibit "A - Part 2 of 3"

Legal Description

Real property in the City of San Jose, County of Santa Clara, State of California, described as follows:

PARCEL ONE:

BEGINNING AT THE NORTHEASTERLY CORNER OF LOT NO. 14 AS SAME IS SHOWN UPON THE MAP OF "SUBDIVISION OF THE FRANCIS SMITH TRACT" RECORDED IN BOOK "I" OF MAPS AT PAGE 31, SANTA CLARA COUNTY RECORDS, SAID POINT BEING ON THE CENTER LINE OF NORTH LAKE DRIVE (FORMERLY DANA AVENUE):

THENCE S 89° 41′ 30" W AND ALONG THE NORTHERLY LINE OF SAID LOT NO. 14 A DISTANCE OF 317.50 FEET;

THENCE N 00° 18' 52" W A DISTANCE OF 254.00 FEET;

THENCE N 89° 41' 26" E A DISTANCE OF 88.35 FEET;

THENCE N 00° 18′ 00" W A DISTANCE OF 115.00 FEET TO THE SOUTHERLY LINE OF STEVENS CREEK BOULEVARD (120 FEET WIDE);

THENCE N 89° 41′ 30" E AND ALONG THE SAID SOUTHERLY LINE OF STEVENS CREEK BOULEVARD A DISTANCE OF 99.11 FEET;

THENCE S 00° 19′ 00" E AND PARALLEL WITH THE CENTER LINE OF NORTH LAKE DRIVE A DISTANCE OF 110.00 FEET;

THENCE N 89° 41′ 30" E AND PARALLEL WITH THE CENTER LINE OF STEVENS CREEK BOULEVARD A DISTANCE OF 130.00 FEET TO THE CENTER LINE OF NORTH LAKE DRIVE;

THENCE S 00° 19′ 00" E AND ALONG THE CENTER LINE OF NORTH LAKE DRIVE A DISTANCE 259.00 FEET TO THE POINT OF BEGINNING; AND BEING A PORTION OF THE LANDS FORMERLY OF F. W. BLACKMAR AS SHOWN UPON THE MAP OF "SUBDIVISION OF THE FRANCIS SMITH TRACT," HEREINABOVE REFERRED TO.

PARCEL ONE-A:

A RIGHT OF WAY APPURTENANT TO PARCEL ONE ABOVE DESCRIBED, FOR THE PURPOSE OF INGRESS AND EGRESS OVER A STRIP OF LAND 10.00 FEET WIDE, THE NORTHERLY LINE OF WHICH IS MORE PARTICULARLY DESCRIBED AS FOLLOWS:

BEGINNING AT A POINT IN THE CENTER LINE OF DANA AVENUE, AT THE NORTHEASTERLY CORNER OF THAT CERTAIN PARCEL OF LAND DESCRIBED IN THE DEED FROM T. HARVEY PENCE, JR., ET UX, TO JACOB F. MILLER, ET UX, DATED OCTOBER 9, 1946, AND RECORDED OCTOBER 10, 1946, IN BOOK 1386 OFFICIAL RECORDS, PAGE 236, SANTA CLARA COUNTY RECORDS, RUNNING THENCE SOUTH 89° 39' WEST ALONG THE NORTHERLY LINE OF THE LAND SO DESCRIBED IN THE DEED TO SAID MILLER, 225.00 FEET TO THE NORTHWESTERLY CORNER THEREON AND THE TERMINUS OF SAID EASEMENT, AND BEING A PORTION OF LOT 14, AS SHOWN UPON THAT CERTAIN MAP ENTITLED, "MAP OF FRANCIS SMITH TRACT SUB.," WHICH MAP WAS FILED FOR RECORD IN THE OFFICE OF THE RECORDER OF THE COUNTY OF SANTA CLARA, STATE OF CALIFORNIA, JUNE 20, 1896, IN BOOK I OF MAPS, AT PAGE 31, AS GRANTED IN THE DEED FROM RAY D. HARTMAN AND JOSEPHINE HARTMAN, HIS WIFE, TO JAMES A. MOREING AND JUDITH W. MOREING, HIS WIFE, AS TENANTS IN COMMON, DATED JANUARY 17, 1958, AND RECORDED APRIL 16, 1958, IN BOOK 4053 OFFICIAL RECORDS, PAGE 413, AND AS GRANTED IN THE DEED FROM JAMES A. MOREING AND JUDITH MOREING, HIS WIFE, AS TENANTS IN COMMON TO JAMES A. MOREING AND JUDITH W. MOREING, HIS WIFE, AS THEIR COMMUNITY PROPERTY, DATED MAY 20, 1958, AND RECORDED MAY 22, 1958, IN BOOK 4079 OFFICIAL RECORDS, PAGE 548.

PARCEL TWO:

COMMENCING AT THE POINT OF INTERSECTION OF THE CENTERLINE OF DANA AVENUE WITH THE CENTERLINE OF STEVENS CREEK ROAD, AS SAID AVENUE, ROAD AND CENTERLINE INTERSECTION ARE SHOWN UPON THAT CERTAIN MAP ENTITLED, "MAP OF FRANCIS SMITH TRACT SUB.," WHICH MAP WAS FILED FOR RECORD IN THE OFFICE OF THE RECORDER OF THE COUNTY OF SANTA CLARA, ON JUNE 20, 1896, IN BOOK "I" OF MAPS, AT PAGE 31: THENCE SOUTH 0° 19' 00" EAST ALONG SAID CENTERLINE OF DANA AVENUE 60.00 FEET; THENCE SOUTH 89° 42' 00" WEST ALONG A LINE PARALLEL WITH AND DISTANT SOUTHERLY 60.00 FEET, MEASURED AT RIGHT ANGLES, FROM SAID CENTERLINE OF STEVENS CREEK ROAD, 228.95 FEET TO THE NORTHEASTERLY CORNER OF THE LAND CONVEYED TO THE COUNTY OF SANTA CLARA BY DEED RECORDED AUGUST 16, 1965, IN BOOK 7069 OF OFFICIAL RECORDS, AT PAGE 572, SANTA CLARA COUNTY RECORDS; THENCE SOUTH 0° 18' 00" EAST. ALONG THE BOUNDARY OF SAID LAND CONVEYED TO THE COUNTY OF SANTA CLARA AND AT RIGHT ANGLES, 15.00 FEET TO A POINT ON A LINE PARALLEL WITH AND DISTANT SOUTHERLY 75.00 FEET, MEASURED AT RIGHT ANGLES, FROM SAID CENTERLINE OF STEVENS CREEK ROAD, SAID POINT ALSO BEING THE TRUE POINT OF BEGINNING; THENCE CONTINUING ALONG SAID BOUNDARY OF THE LAND CONVEYED TO THE COUNTY OF SANTA CLARA, SOUTH 89° 42' 00" WEST, 95.32 FEET, AND WESTERLY AND SOUTHWESTERLY ALONG A CURVE TO THE LEFT WITH A RADIUS OF 140.00 FEET, THROUGH A CENTRAL ANGLE OF 55° 41' 00" AN ARC DISTANCE OF 136.06 FEET, AND SOUTH 34° 01' 00" WEST, TANGENT TO SAID CURVE, 47.13 FEET, THENCE NORTH 89° 42' 00" EAST PARALLEL WITH SAID CENTERLINE OF STEVENS CREEK ROAD, 237.52 FEET; THENCE NORTH 0° 18' 00" WEST, AT RIGHT ANGLES, 100.00 FEET TO THE TRUE POINT OF BEGINNING.

APN: 303-25-022 and 303-25-023

Exhibit "A - Part 3 of 3 "

Legal Description

Real property in the City of San Jose, County of Santa Clara, State of California, described as follows:

BEGINNING AT THE POINT OF INTERSECTION OF THE CENTER LINE OF NORTHLAKE DRIVE, FORMERLY DANA AVENUE (40.00 FEET IN WIDTH) AS SAID AVENUE IS SHOWN UPON THE "MAP OF FRANCIS SMITH TRACT SUB." FILED JUNE 20, 1896 IN BOOK I OF MAPS, PAGE 31 IN THE OFFICE OF THE SANTA CLARA COUNTY RECORDER, WITH THE EASTERLY PROLONGATION OF THE SOUTHERLY LINE OF STEVENS CREEK ROAD, AS SAID SOUTHERLY LINE WAS ESTABLISHED IN THE DEED FROM SOUTHERN PACIFIC COMPANY, A CORPORATION, TO COUNTY OF SANTA CLARA, DATED APRIL 05, 1937, AND RECORDED DECEMBER 07, 1937, IN BOOK 857 OF OFFICIAL RECORDS, PAGE 48, SANTA CLARA COUNTY RECORDS; THENCE FROM SAID POINT OF BEGINNING SOUTH 0° 19' EAST ALONG SAID CENTER LINE OF DANA AVENUE, 100.00 FEET; THENCE SOUTH 89° 41' WEST AND PARALLEL WITH SAID SOUTHERLY LINE OF STEVENS CREEK ROAD AND ITS EASTERLY PROLONGATION 130.00 FEET; TO A POINT ON SAID SOUTHERLY LINE OF STEVENS CREEK ROAD, THENCE NORTH 89° 41' EAST ALONG SAID SOUTHERLY LINE OF STEVENS CREEK ROAD AND ITS EASTERLY PROLONGATION, 130.00 FEET TO THE POINT OF BEGINNING.

APN: 303-25-016

GARDEN CITY PROJECT STEVENS CREEK BOULEVARD SAN JOSE, CA 95117

Inquiry Number: 5909614.7S DECEMBER 26, 2019

EDR Environmental Lien and AUL Search



The EDR Environmental Lien Search Report provides results from a search of available current land title records for environmental cleanup liens and other activity and use limitations, such as engineering controls and institutional controls.

A network of professional, trained researchers, following established procedures, uses client supplied address information to:

- search for parcel information and/or legal description;
- search for ownership information;
- research official land title documents recorded at jurisdictional agencies such as recorders' offices, registries of deeds, county clerks' offices, etc.;
- access a copy of the deed;
- search for environmental encumbering instrument(s) associated with the deed;
- provide a copy of any environmental encumbrance(s) based upon a review of key words in the instrument(s) (title, parties involved, and description); and
- provide a copy of the deed or cite documents reviewed.

Thank you for your business.

Please contact EDR at 1-800-352-0050 with any questions or comments.

Disclaimer - Copyright and Trademark Notice

This report was prepared for the use of Environmental Data Resources, Inc., and AFX Research, LLC. (AFX) exclusively. This report is neither a guarantee of title, a commitment to insure, or a policy of title insurance. **NO WARRANTY, EXPRESSED OR IMPLIED, IS MADE WHATSOEVER IN CONNECTION WTH THIS REPORT**. Environmental Data Resources, Inc. (EDR) and AFX exclusively specifically disclaim the making of any such warranties, including without limitation, merchantability or fitness for a particular use or purpose. The information contained in this report is retrieved as it is recorded from the various agencies that make it available. The total liability is limited to the fee paid for this report.

Copyright 2016 by Environmental Data Resources, Inc. All rights reserved. Reproduction in any media or format, in whole or in part, of any report or map of Environmental Data Resources, Inc., or its affiliates, is prohibited without prior written permission.

EDR and its logos are trademarks of Environmental Data Resources, Inc. or its affiliates. All other trademarks used herein are the property of their respective owners.

TARGET PROPERTY INFORMATION

ADDRESS

GARDEN CITY PROJECT STEVENS CREEK BOULEVARD SAN JOSE, CA 95117

RESEARCH SOURCE

Source 1: SANTA CLARA COUNTY RECORDER'S OFFICE

Source 2: CALIFORNIA ENVIRONMENTAL PROTECTION AGENCY

Source 3: UNITED STATES ENVIRONMENTAL PROTECTION AGENCY

PROPERTY INFORMATION

Deed 1

Type of Deed: QUIT CLAIM DEED

Title is vested in: EDENVALE INV CO, ANN RUBINO FAMILY PTR, RUBINO TRUST, JDING STEVENS CREEK

PROPERTIES, ALICIA AND PATRICK CURCI, THE CURCI RESIDUARY TRUST, AND THE

CURCI FAMILY TRUST

Title received from: PROMETHEUS REAL ESTATE GROUP

Date Executed: 10/25/2017
Date Recorded: 11/08/2017

Book: NA
Page: NA
Volume: NA

Instrument#: 23796943
Docket: NA

Land Record Comments: NA
Miscellaneous Comments: NA

Legal Description: LOT B

Current Owner: EDENVALE INV CO, ANN RUBINO FAMILY PTR, RUBINO TRUST, JDING STEVENS CREEK

PROPERTIES, ALICIA AND PATRICK CURCI, THE CURCI RESIDUARY TRUST, AND THE

CURCI FAMILY TRUST

Property Identifiers: 303-25-022

Comments: NA

ENVIRONMENTAL LIEN

Environmental Lien:	Found	Not Found	X
If Found:			
1st Party:	NA		
2 nd Party:	NA		
Dated:	NA		
Recorded:	NA		
Book:	NA		
Page:	NA		
Docket:	NA		
Volume:	NA		
Instrument #:	NA		
Comments:	NA		
Miscellaneous:	NA		

OTHER ACTIVITY AND USE LIMITATIONS (AULS)

NA

Other AUL's: Found Not Found X

If Found:

2nd Party: NA NA Dated: Recorded: NA Book: NA Page: NA Docket: NA Volume: NA Instrument #: NA Comments: NA Miscellaneous: NA

1st Party:

MISCELLANEOUS

Type of Instrument: NONE IDENTIFIED

First Party:
Second Party:
Date Executed:
Date Recorded:
Instrument #:
Book:
Page:

Comments:

DEED EXHIBIT

This document was electronically submitted to Santa Clara County for recording

23796943

Regina Alcomendras

Santa Clara County - Clerk-Recorder 11/08/2017 09:58 AM

Titles: 1 Pages: 9

Fees: \$69.00 Tax: \$0.00 Total: \$69.00

First American Title Company NCS-759939-1-SC

RECORDING REQUESTED BY AND WHEN RECORDED RETURN TO:

Joseph P. Rubino Ann Rubino Family Partnership Rubino & Rubino Trust PO Box 5908 San Jose, California 95150

SPACE ABOVE THIS LINE FOR RECORDER'S USE

QUITCLAIM DEED

FOR VALUABLE CONSIDERATION, receipt and sufficiency of which is hereby acknowledged, Prometheus Real Estate Group, Inc., a California corporation ("Grantor"), does hereby REMISE, RELEASE AND FOREVER QUITCLAIM to Edenvale Investment Co., Inc., a California corporation, Ann Rubino Family Partnership, Rubino Trust, Jding Stevens Creek Properties, LLC, a California Limited Liability Company, Alicia Curci, Patrick Curci, The Curci Residuary Trust, and The Curci Family Trust, Alicia Curci, Patrick Curci and JuliAnne Bider, each as Co-Trustees, the real property located in the City of Mountain View, County of Santa Clara, State of California, described on Exhibit A attached hereto.

This Quitclaim Deed is being recorded to eliminate any interest the Grantor has in and to the real property by virtue of that certain Memorandum of Option recorded December 22, 2015, as Instrument No. 23178845, Official Records of Santa Clara County, California.

[SIGNATURE PAGE FOLLOWS]

Dated: 10 25 17

GRANTOR:

PROMETHEUS REAL ESTATE GROUP, INC., a California corporation

Name:

Rick Jacobsen

Chief Financial Officer

A notary public or other officer completing this certificate verifies only the identity of the individual who signed the document to which this certificate is attached, and not the truthfulness, accuracy, or validity of that document.

STATE OF CALIFORNIA	. }		
COUNTY OF	} S.S.		
satisfactory evidence to be	the person(s) whose name/she/they executed the s	ne(s) is/are subscribed same in his/her/their a	personally proved to me on the basis of to the within instrument and uthorized capacity(ies), and that upon behalf of which the
person(s) acted, executed t	he instrument.		
I certify under PENALTY paragraph is true and corre		e laws of the State of C	California that the foregoing
WITNESS my hand and of	\cap \cap	PAQUIS	(Seal)
·	ANNE G. COMM. NOTARY PUBL	PANOWICZ # 2128140 \$ IEO COUNTY \$ IEO COUNTY)

EXHIBIT A TO QUITCLAIM DEED Legal Description

Exhibit "A - Part 1 of 3"

Legal Description

Real property in the City of San Jose, County of Santa Clara, State of California, described as follows:

PARCEL ONE:

COMMENCING AT THE NORTHEASTERLY CORNER OF LOT NO. 14, AS THE SAME IS SHOWN UPON THE MAP OF "SUBDIVISION OF THE FRANCIS SMITH TRACT", RECORDED IN BOOK "I" OF MAPS, AT PAGE 31, SANTA CLARA COUNTY RECORDS, SAID POINT BEING ON THE CENTER LINE OF NORTH LAKE DRIVE (FORMERLY DANA AVENUE);

THENCE SOUTH 89 DEGREES 41' 30" W. AND ALONG THE NORTHERLY LINE OF LOT NO. 14 AT A DISTANCE OF 317.50 FEET TO THE TRUE POINT OF BEGINNING;

THENCE CONTINUING ALONG THE NORTHERLY LINE OF SAID LOT NO. 14, S 89 DEGREES 41' 30" W. A DISTANCE OF 394.89 FEET TO THE CENTER LINE OF SARATOGA AVENUE;

THENCE NORTH 33 DEGREES 59' 46" E. AND ALONG THE CENTER LINE OF SARATOGA AVENUE A DISTANCE OF 519.33 FEET TO THE CENTER LINE OF STEVENS CREEK BOULEVARD;

THENCE NORTH 89 DEGREES 41' 30" E. AND ALONG THE CENTER LINE OF STEVENS CREEK BOULEVARD A DISTANCE OF 419.64 FEET TO THE POINT OF INTERSECTION OF THE CENTER LINE OF STEVENS CREEK BOULEVARD WITH THE CENTER LINE OF NORTH LAKE DRIVE;

THENCE SOUTH 00 DEGREES 19' 00" E. AND ALONG THE CENTER LINE OF THE NORTH LAKE DRIVE A DISTANCE OF 30.00 FEET;

THENCE SOUTH 89 DEGREES 41' 30" W. AND PARALLEL WITH THE CENTER LINE OF STEVENS CREEK BOULEVARD A DISTANCE OF 379.59 FEET TO THE SOUTHEASTERLY LINE OF SARATOGA AVENUE (100 FEET WIDE);

THENCE SOUTH 33 DEGREES 59' 46" W AND ALONG THE SOUTHEASTERLY LINE OF SARATOGA AVENUE (100 FEET WIDE) A DISTANCE OF 175.53 FEET;

THENCE NORTH 89 DEGREES 41' 26" EAST A DISTANCE OF 161.05 FEET;

THENCE SOUTH 00 DEGREES 18' 52" E. A DISTANCE OF 254.00 FEET TO THE POINT OF BEGINNING; AND BEING A PORTION OF THE LANDS FORMERLY OF F. W. BLACKMAR, AS SHOWN UPON THE MAP OF "SUBDIVISION OF THE FRANCIS SMITH TRACT", HEREINABOVE REFERRED TO.

PARCEL TWO:

PORTION OF LOT 14, AS SHOWN UPON THAT CERTAIN MAP ENTITLED "MAP OF FRANCIS SMITH TRACT SUB.", WHICH MAP WAS FILED FOR RECORD IN THE OFFICE OF THE RECORDER OF THE COUNTY OF SANTA CLARA, STATE OF CALIFORNIA, ON JUNE 20, 1896, IN BOOK I OF MAPS, AT PAGE 31, AND MORE PARTICULARLY DESCRIBED AS FOLLOWS:

BEGINNING AT A POINT IN THE CENTER LINE OF SARATOGA AVENUE AT THE NORTHWESTERLY CORNER OF LOT 14, AS SAID AVENUE AND LOT ARE SHOWN UPON THE MAP ABOVE REFERRED TO; RUNNING THENCE NORTH 89 DEGREES 41' EAST ALONG THE NORTHERLY LINE OF SAID LOT 14, A DISTANCE OF 487.14 FEET TO THE NORTHWESTERLY CORNER OF THAT CERTAIN PARCEL OF LAND DESCRIBED IN THE DEED FROM T. HARVEY PENCE, JR., ET UX, TO JACOB F. MILLER, ET UX, DATED OCTOBER 9, 1946, RECORDED OCTOBER 10, 1946, IN BOOK 1386, OFFICIAL RECORDS, PAGE 236, SANTA CLARA COUNTY RECORDS; RUNNING THENCE SOUTH 0 DEGREE 19' EAST ALONG THE WESTERLY LINE OF THE LAND SO DESCRIBED IN THE DEED TO SAID MILLER, 94.34 FEET, MORE OR LESS, TO THE SOUTHWESTERLY CORNER THEREOF ON THE SOUTHERLY LINE OF THAT CERTAIN PARCEL OF LAND DESCRIBED IN THE DEED FROM H. WALTERS, ET UX, TO T. HARVEY PENCE, JR., ET UX, DATED MAY 22, 1936, RECORDED MAY 22, 1936, IN BOOK 774 OFFICIAL RECORDS, PAGE 170, SANTA CLARA COUNTY RECORDS; RUNNING THENCE SOUTH 89 DEGREES 39' WEST ALONG SAID LAST NAMED LINE 551.77 FEET TO THE SAID CENTER LINE OF SARATOGA AVENUE; RUNNING THENCE NORTH 33 DEGREES 58' EAST ALONG THE SAID CENTER LINE OF SARATOGA AVENUE, 114.75 FEET TO THE POINT OF BEGINNING. (SITUATE AT THE CORNER OF STEVENS CREEK BOULEVARD AND SARATOGA ROAD).

APN: 303-25-013 and 303-25-013

Exhibit "A - Part 2 of 3"

Legal Description

Real property in the City of San Jose, County of Santa Clara, State of California, described as follows:

PARCEL ONE:

BEGINNING AT THE NORTHEASTERLY CORNER OF LOT NO. 14 AS SAME IS SHOWN UPON THE MAP OF "SUBDIVISION OF THE FRANCIS SMITH TRACT" RECORDED IN BOOK "I" OF MAPS AT PAGE 31, SANTA CLARA COUNTY RECORDS, SAID POINT BEING ON THE CENTER LINE OF NORTH LAKE DRIVE (FORMERLY DANA AVENUE):

THENCE S 89° 41′ 30" W AND ALONG THE NORTHERLY LINE OF SAID LOT NO. 14 A DISTANCE OF 317.50 FEET;

THENCE N 00° 18' 52" W A DISTANCE OF 254.00 FEET;

THENCE N 89° 41' 26" E A DISTANCE OF 88.35 FEET;

THENCE N 00° 18′ 00" W A DISTANCE OF 115.00 FEET TO THE SOUTHERLY LINE OF STEVENS CREEK BOULEVARD (120 FEET WIDE);

THENCE N 89° 41′ 30" E AND ALONG THE SAID SOUTHERLY LINE OF STEVENS CREEK BOULEVARD A DISTANCE OF 99.11 FEET;

THENCE S 00° 19′ 00" E AND PARALLEL WITH THE CENTER LINE OF NORTH LAKE DRIVE A DISTANCE OF 110.00 FEET;

THENCE N 89° 41′ 30" E AND PARALLEL WITH THE CENTER LINE OF STEVENS CREEK BOULEVARD A DISTANCE OF 130.00 FEET TO THE CENTER LINE OF NORTH LAKE DRIVE;

THENCE S 00° 19′ 00" E AND ALONG THE CENTER LINE OF NORTH LAKE DRIVE A DISTANCE 259.00 FEET TO THE POINT OF BEGINNING; AND BEING A PORTION OF THE LANDS FORMERLY OF F. W. BLACKMAR AS SHOWN UPON THE MAP OF "SUBDIVISION OF THE FRANCIS SMITH TRACT," HEREINABOVE REFERRED TO.

PARCEL ONE-A:

A RIGHT OF WAY APPURTENANT TO PARCEL ONE ABOVE DESCRIBED, FOR THE PURPOSE OF INGRESS AND EGRESS OVER A STRIP OF LAND 10.00 FEET WIDE, THE NORTHERLY LINE OF WHICH IS MORE PARTICULARLY DESCRIBED AS FOLLOWS:

BEGINNING AT A POINT IN THE CENTER LINE OF DANA AVENUE, AT THE NORTHEASTERLY CORNER OF THAT CERTAIN PARCEL OF LAND DESCRIBED IN THE DEED FROM T. HARVEY PENCE, JR., ET UX, TO JACOB F. MILLER, ET UX, DATED OCTOBER 9, 1946, AND RECORDED OCTOBER 10, 1946, IN BOOK 1386 OFFICIAL RECORDS, PAGE 236, SANTA CLARA COUNTY RECORDS, RUNNING THENCE SOUTH 89° 39' WEST ALONG THE NORTHERLY LINE OF THE LAND SO DESCRIBED IN THE DEED TO SAID MILLER, 225.00 FEET TO THE NORTHWESTERLY CORNER THEREON AND THE TERMINUS OF SAID EASEMENT, AND BEING A PORTION OF LOT 14, AS SHOWN UPON THAT CERTAIN MAP ENTITLED, "MAP OF FRANCIS SMITH TRACT SUB.," WHICH MAP WAS FILED FOR RECORD IN THE OFFICE OF THE RECORDER OF THE COUNTY OF SANTA CLARA, STATE OF CALIFORNIA, JUNE 20, 1896, IN BOOK I OF MAPS, AT PAGE 31, AS GRANTED IN THE DEED FROM RAY D. HARTMAN AND JOSEPHINE HARTMAN, HIS WIFE, TO JAMES A. MOREING AND JUDITH W. MOREING, HIS WIFE, AS TENANTS IN COMMON, DATED JANUARY 17, 1958, AND RECORDED APRIL 16, 1958, IN BOOK 4053 OFFICIAL RECORDS, PAGE 413, AND AS GRANTED IN THE DEED FROM JAMES A. MOREING AND JUDITH MOREING, HIS WIFE, AS TENANTS IN COMMON TO JAMES A. MOREING AND JUDITH W. MOREING, HIS WIFE, AS THEIR COMMUNITY PROPERTY, DATED MAY 20, 1958, AND RECORDED MAY 22, 1958, IN BOOK 4079 OFFICIAL RECORDS, PAGE 548.

PARCEL TWO:

COMMENCING AT THE POINT OF INTERSECTION OF THE CENTERLINE OF DANA AVENUE WITH THE CENTERLINE OF STEVENS CREEK ROAD, AS SAID AVENUE, ROAD AND CENTERLINE INTERSECTION ARE SHOWN UPON THAT CERTAIN MAP ENTITLED, "MAP OF FRANCIS SMITH TRACT SUB.," WHICH MAP WAS FILED FOR RECORD IN THE OFFICE OF THE RECORDER OF THE COUNTY OF SANTA CLARA, ON JUNE 20, 1896, IN BOOK "I" OF MAPS, AT PAGE 31: THENCE SOUTH 0° 19' 00" EAST ALONG SAID CENTERLINE OF DANA AVENUE 60.00 FEET; THENCE SOUTH 89° 42' 00" WEST ALONG A LINE PARALLEL WITH AND DISTANT SOUTHERLY 60.00 FEET, MEASURED AT RIGHT ANGLES, FROM SAID CENTERLINE OF STEVENS CREEK ROAD, 228.95 FEET TO THE NORTHEASTERLY CORNER OF THE LAND CONVEYED TO THE COUNTY OF SANTA CLARA BY DEED RECORDED AUGUST 16, 1965, IN BOOK 7069 OF OFFICIAL RECORDS, AT PAGE 572, SANTA CLARA COUNTY RECORDS; THENCE SOUTH 0° 18' 00" EAST. ALONG THE BOUNDARY OF SAID LAND CONVEYED TO THE COUNTY OF SANTA CLARA AND AT RIGHT ANGLES, 15.00 FEET TO A POINT ON A LINE PARALLEL WITH AND DISTANT SOUTHERLY 75.00 FEET, MEASURED AT RIGHT ANGLES, FROM SAID CENTERLINE OF STEVENS CREEK ROAD, SAID POINT ALSO BEING THE TRUE POINT OF BEGINNING; THENCE CONTINUING ALONG SAID BOUNDARY OF THE LAND CONVEYED TO THE COUNTY OF SANTA CLARA, SOUTH 89° 42' 00" WEST, 95.32 FEET, AND WESTERLY AND SOUTHWESTERLY ALONG A CURVE TO THE LEFT WITH A RADIUS OF 140.00 FEET, THROUGH A CENTRAL ANGLE OF 55° 41' 00" AN ARC DISTANCE OF 136.06 FEET, AND SOUTH 34° 01' 00" WEST, TANGENT TO SAID CURVE, 47.13 FEET, THENCE NORTH 89° 42' 00" EAST PARALLEL WITH SAID CENTERLINE OF STEVENS CREEK ROAD, 237.52 FEET; THENCE NORTH 0° 18' 00" WEST, AT RIGHT ANGLES, 100.00 FEET TO THE TRUE POINT OF BEGINNING.

APN: 303-25-022 and 303-25-023

Exhibit "A - Part 3 of 3 "

Legal Description

Real property in the City of San Jose, County of Santa Clara, State of California, described as follows:

BEGINNING AT THE POINT OF INTERSECTION OF THE CENTER LINE OF NORTHLAKE DRIVE, FORMERLY DANA AVENUE (40.00 FEET IN WIDTH) AS SAID AVENUE IS SHOWN UPON THE "MAP OF FRANCIS SMITH TRACT SUB." FILED JUNE 20, 1896 IN BOOK I OF MAPS, PAGE 31 IN THE OFFICE OF THE SANTA CLARA COUNTY RECORDER, WITH THE EASTERLY PROLONGATION OF THE SOUTHERLY LINE OF STEVENS CREEK ROAD, AS SAID SOUTHERLY LINE WAS ESTABLISHED IN THE DEED FROM SOUTHERN PACIFIC COMPANY, A CORPORATION, TO COUNTY OF SANTA CLARA, DATED APRIL 05, 1937, AND RECORDED DECEMBER 07, 1937, IN BOOK 857 OF OFFICIAL RECORDS, PAGE 48, SANTA CLARA COUNTY RECORDS; THENCE FROM SAID POINT OF BEGINNING SOUTH 0° 19' EAST ALONG SAID CENTER LINE OF DANA AVENUE, 100.00 FEET; THENCE SOUTH 89° 41' WEST AND PARALLEL WITH SAID SOUTHERLY LINE OF STEVENS CREEK ROAD AND ITS EASTERLY PROLONGATION 130.00 FEET; TO A POINT ON SAID SOUTHERLY LINE OF STEVENS CREEK ROAD, THENCE NORTH 89° 41' EAST ALONG SAID SOUTHERLY LINE OF STEVENS CREEK ROAD AND ITS EASTERLY PROLONGATION, 130.00 FEET TO THE POINT OF BEGINNING.

APN: 303-25-016

GARDEN CITY PROJECT STEVENS CREEK BOULEVARD SAN JOSE, CA 95117

Inquiry Number: 5909614.7S DECEMBER 26, 2019

EDR Environmental Lien and AUL Search



The EDR Environmental Lien Search Report provides results from a search of available current land title records for environmental cleanup liens and other activity and use limitations, such as engineering controls and institutional controls.

A network of professional, trained researchers, following established procedures, uses client supplied address information to:

- search for parcel information and/or legal description;
- search for ownership information;
- research official land title documents recorded at jurisdictional agencies such as recorders' offices, registries of deeds, county clerks' offices, etc.;
- access a copy of the deed;
- search for environmental encumbering instrument(s) associated with the deed;
- provide a copy of any environmental encumbrance(s) based upon a review of key words in the instrument(s) (title, parties involved, and description); and
- provide a copy of the deed or cite documents reviewed.

Thank you for your business.

Please contact EDR at 1-800-352-0050 with any questions or comments.

Disclaimer - Copyright and Trademark Notice

This report was prepared for the use of Environmental Data Resources, Inc., and AFX Research, LLC. (AFX) exclusively. This report is neither a guarantee of title, a commitment to insure, or a policy of title insurance. **NO WARRANTY, EXPRESSED OR IMPLIED, IS MADE WHATSOEVER IN CONNECTION WTH THIS REPORT**. Environmental Data Resources, Inc. (EDR) and AFX exclusively specifically disclaim the making of any such warranties, including without limitation, merchantability or fitness for a particular use or purpose. The information contained in this report is retrieved as it is recorded from the various agencies that make it available. The total liability is limited to the fee paid for this report.

Copyright 2016 by Environmental Data Resources, Inc. All rights reserved. Reproduction in any media or format, in whole or in part, of any report or map of Environmental Data Resources, Inc., or its affiliates, is prohibited without prior written permission.

EDR and its logos are trademarks of Environmental Data Resources, Inc. or its affiliates. All other trademarks used herein are the property of their respective owners.

TARGET PROPERTY INFORMATION

ADDRESS

GARDEN CITY PROJECT STEVENS CREEK BOULEVARD SAN JOSE, CA 95117

RESEARCH SOURCE

Source 1: SANTA CLARA COUNTY RECORDER'S OFFICE

Source 2: CALIFORNIA ENVIRONMENTAL PROTECTION AGENCY

Source 3: UNITED STATES ENVIRONMENTAL PROTECTION AGENCY

PROPERTY INFORMATION

Deed 1

Type of Deed: QUIT CLAIM DEED

Title is vested in: EDENVALE INV CO, ANN RUBINO FAMILY PTR, RUBINO TRUST, JDING STEVENS CREEK

PROP, ALICIA AND PATRICK CURCI, THE CURCI RESIDUARY TRUST AND THE CURCI

FAMILY TRUST

Title received from: PROMETHEUS REAL ESTATE GROUP

Date Executed: 10/25/2017
Date Recorded: 11/08/2017

Book: NA
Page: NA
Volume: NA

Instrument#: 23796943

Docket: NA

Land Record Comments: NA

Miscellaneous Comments: NA

Legal Description: MAP B1 853

Current Owner: EDENVALE INV CO, ANN RUBINO FAMILY PTR, RUBINO TRUST, JDING STEVENS CREEK

PROP, ALICIA AND PATRICK CURCI, THE CURCI RESIDUARY TRUST AND THE CURCI

FAMILY TRUST

Property Identifiers: 303-25-023

Comments: NA

ENVIRONMENTAL LIEN

Environmental Lien:	Found	Not Found	X
If Found:			
1st Party:	NA		
2 nd Party:	NA		
Dated:	NA		
Recorded:	NA		
Book:	NA		
Page:	NA		
Docket:	NA		
Volume:	NA		
Instrument #:	NA		
Comments:	NA		
Miscellaneous:	NA		

OTHER ACTIVITY AND USE LIMITATIONS (AULS)

Not Found X Found Other AUL's: If Found: 1st Party: NA 2nd Party: NA NA Dated: Recorded: NA Book: NA Page: NA Docket: NA Volume: NA Instrument #: NA Comments: NA

NA

Miscellaneous:

MISCELLANEOUS

Type of Instrument: NONE IDENTIFIED

First Party:
Second Party:
Date Executed:
Date Recorded:
Instrument #:
Book:
Page:

Comments:

DEED EXHIBIT

This document was electronically submitted to Santa Clara County for recording

23796943

Regina Alcomendras

Santa Clara County - Clerk-Recorder 11/08/2017 09:58 AM

Titles: 1 Pages: 9

Fees: \$69.00 Tax: \$0.00 Total: \$69.00

First American Title Company NCS-759939-1-SC

RECORDING REQUESTED BY AND WHEN RECORDED RETURN TO:

Joseph P. Rubino Ann Rubino Family Partnership Rubino & Rubino Trust PO Box 5908 San Jose, California 95150

SPACE ABOVE THIS LINE FOR RECORDER'S USE

QUITCLAIM DEED

FOR VALUABLE CONSIDERATION, receipt and sufficiency of which is hereby acknowledged, Prometheus Real Estate Group, Inc., a California corporation ("Grantor"), does hereby REMISE, RELEASE AND FOREVER QUITCLAIM to Edenvale Investment Co., Inc., a California corporation, Ann Rubino Family Partnership, Rubino Trust, Jding Stevens Creek Properties, LLC, a California Limited Liability Company, Alicia Curci, Patrick Curci, The Curci Residuary Trust, and The Curci Family Trust, Alicia Curci, Patrick Curci and JuliAnne Bider, each as Co-Trustees, the real property located in the City of Mountain View, County of Santa Clara, State of California, described on Exhibit A attached hereto.

This Quitclaim Deed is being recorded to eliminate any interest the Grantor has in and to the real property by virtue of that certain Memorandum of Option recorded December 22, 2015, as Instrument No. 23178845, Official Records of Santa Clara County, California.

[SIGNATURE PAGE FOLLOWS]

Dated: 10 25 17

GRANTOR:

PROMETHEUS REAL ESTATE GROUP, INC., a California corporation

Name:

Rick Jacobsen

Chief Financial Officer

A notary public or other officer completing this certificate verifies only the identity of the individual who signed the document to which this certificate is attached, and not the truthfulness, accuracy, or validity of that document.

STATE OF CALIFORNIA	. }		
COUNTY OF	} S.S.		
satisfactory evidence to be	the person(s) whose name/she/they executed the s	ne(s) is/are subscribed same in his/her/their a	personally proved to me on the basis of to the within instrument and uthorized capacity(ies), and that upon behalf of which the
person(s) acted, executed t	he instrument.		
I certify under PENALTY paragraph is true and corre		e laws of the State of C	California that the foregoing
WITNESS my hand and of	\cap \cap	PAQUIS	(Seal)
·	ANNE G. COMM. NOTARY PUBL	PANOWICZ # 2128140 \$ IEO COUNTY \$ IEO COUNTY)

EXHIBIT A TO QUITCLAIM DEED Legal Description

Exhibit "A - Part 1 of 3"

Legal Description

Real property in the City of San Jose, County of Santa Clara, State of California, described as follows:

PARCEL ONE:

COMMENCING AT THE NORTHEASTERLY CORNER OF LOT NO. 14, AS THE SAME IS SHOWN UPON THE MAP OF "SUBDIVISION OF THE FRANCIS SMITH TRACT", RECORDED IN BOOK "I" OF MAPS, AT PAGE 31, SANTA CLARA COUNTY RECORDS, SAID POINT BEING ON THE CENTER LINE OF NORTH LAKE DRIVE (FORMERLY DANA AVENUE);

THENCE SOUTH 89 DEGREES 41' 30" W. AND ALONG THE NORTHERLY LINE OF LOT NO. 14 AT A DISTANCE OF 317.50 FEET TO THE TRUE POINT OF BEGINNING;

THENCE CONTINUING ALONG THE NORTHERLY LINE OF SAID LOT NO. 14, S 89 DEGREES 41' 30" W. A DISTANCE OF 394.89 FEET TO THE CENTER LINE OF SARATOGA AVENUE;

THENCE NORTH 33 DEGREES 59' 46" E. AND ALONG THE CENTER LINE OF SARATOGA AVENUE A DISTANCE OF 519.33 FEET TO THE CENTER LINE OF STEVENS CREEK BOULEVARD;

THENCE NORTH 89 DEGREES 41' 30" E. AND ALONG THE CENTER LINE OF STEVENS CREEK BOULEVARD A DISTANCE OF 419.64 FEET TO THE POINT OF INTERSECTION OF THE CENTER LINE OF STEVENS CREEK BOULEVARD WITH THE CENTER LINE OF NORTH LAKE DRIVE;

THENCE SOUTH 00 DEGREES 19' 00" E. AND ALONG THE CENTER LINE OF THE NORTH LAKE DRIVE A DISTANCE OF 30.00 FEET;

THENCE SOUTH 89 DEGREES 41' 30" W. AND PARALLEL WITH THE CENTER LINE OF STEVENS CREEK BOULEVARD A DISTANCE OF 379.59 FEET TO THE SOUTHEASTERLY LINE OF SARATOGA AVENUE (100 FEET WIDE);

THENCE SOUTH 33 DEGREES 59' 46" W AND ALONG THE SOUTHEASTERLY LINE OF SARATOGA AVENUE (100 FEET WIDE) A DISTANCE OF 175.53 FEET;

THENCE NORTH 89 DEGREES 41' 26" EAST A DISTANCE OF 161.05 FEET;

THENCE SOUTH 00 DEGREES 18' 52" E. A DISTANCE OF 254.00 FEET TO THE POINT OF BEGINNING; AND BEING A PORTION OF THE LANDS FORMERLY OF F. W. BLACKMAR, AS SHOWN UPON THE MAP OF "SUBDIVISION OF THE FRANCIS SMITH TRACT", HEREINABOVE REFERRED TO.

PARCEL TWO:

PORTION OF LOT 14, AS SHOWN UPON THAT CERTAIN MAP ENTITLED "MAP OF FRANCIS SMITH TRACT SUB.", WHICH MAP WAS FILED FOR RECORD IN THE OFFICE OF THE RECORDER OF THE COUNTY OF SANTA CLARA, STATE OF CALIFORNIA, ON JUNE 20, 1896, IN BOOK I OF MAPS, AT PAGE 31, AND MORE PARTICULARLY DESCRIBED AS FOLLOWS:

BEGINNING AT A POINT IN THE CENTER LINE OF SARATOGA AVENUE AT THE NORTHWESTERLY CORNER OF LOT 14, AS SAID AVENUE AND LOT ARE SHOWN UPON THE MAP ABOVE REFERRED TO; RUNNING THENCE NORTH 89 DEGREES 41' EAST ALONG THE NORTHERLY LINE OF SAID LOT 14, A DISTANCE OF 487.14 FEET TO THE NORTHWESTERLY CORNER OF THAT CERTAIN PARCEL OF LAND DESCRIBED IN THE DEED FROM T. HARVEY PENCE, JR., ET UX, TO JACOB F. MILLER, ET UX, DATED OCTOBER 9, 1946, RECORDED OCTOBER 10, 1946, IN BOOK 1386, OFFICIAL RECORDS, PAGE 236, SANTA CLARA COUNTY RECORDS; RUNNING THENCE SOUTH 0 DEGREE 19' EAST ALONG THE WESTERLY LINE OF THE LAND SO DESCRIBED IN THE DEED TO SAID MILLER, 94.34 FEET, MORE OR LESS, TO THE SOUTHWESTERLY CORNER THEREOF ON THE SOUTHERLY LINE OF THAT CERTAIN PARCEL OF LAND DESCRIBED IN THE DEED FROM H. WALTERS, ET UX, TO T. HARVEY PENCE, JR., ET UX, DATED MAY 22, 1936, RECORDED MAY 22, 1936, IN BOOK 774 OFFICIAL RECORDS, PAGE 170, SANTA CLARA COUNTY RECORDS; RUNNING THENCE SOUTH 89 DEGREES 39' WEST ALONG SAID LAST NAMED LINE 551.77 FEET TO THE SAID CENTER LINE OF SARATOGA AVENUE; RUNNING THENCE NORTH 33 DEGREES 58' EAST ALONG THE SAID CENTER LINE OF SARATOGA AVENUE, 114.75 FEET TO THE POINT OF BEGINNING. (SITUATE AT THE CORNER OF STEVENS CREEK BOULEVARD AND SARATOGA ROAD).

APN: 303-25-013 and 303-25-013

Exhibit "A - Part 2 of 3"

Legal Description

Real property in the City of San Jose, County of Santa Clara, State of California, described as follows:

PARCEL ONE:

BEGINNING AT THE NORTHEASTERLY CORNER OF LOT NO. 14 AS SAME IS SHOWN UPON THE MAP OF "SUBDIVISION OF THE FRANCIS SMITH TRACT" RECORDED IN BOOK "I" OF MAPS AT PAGE 31, SANTA CLARA COUNTY RECORDS, SAID POINT BEING ON THE CENTER LINE OF NORTH LAKE DRIVE (FORMERLY DANA AVENUE):

THENCE S 89° 41′ 30" W AND ALONG THE NORTHERLY LINE OF SAID LOT NO. 14 A DISTANCE OF 317.50 FEET;

THENCE N 00° 18' 52" W A DISTANCE OF 254.00 FEET;

THENCE N 89° 41' 26" E A DISTANCE OF 88.35 FEET;

THENCE N 00° 18′ 00" W A DISTANCE OF 115.00 FEET TO THE SOUTHERLY LINE OF STEVENS CREEK BOULEVARD (120 FEET WIDE);

THENCE N 89° 41′ 30" E AND ALONG THE SAID SOUTHERLY LINE OF STEVENS CREEK BOULEVARD A DISTANCE OF 99.11 FEET;

THENCE S 00° 19′ 00" E AND PARALLEL WITH THE CENTER LINE OF NORTH LAKE DRIVE A DISTANCE OF 110.00 FEET;

THENCE N 89° 41′ 30" E AND PARALLEL WITH THE CENTER LINE OF STEVENS CREEK BOULEVARD A DISTANCE OF 130.00 FEET TO THE CENTER LINE OF NORTH LAKE DRIVE;

THENCE S 00° 19′ 00" E AND ALONG THE CENTER LINE OF NORTH LAKE DRIVE A DISTANCE 259.00 FEET TO THE POINT OF BEGINNING; AND BEING A PORTION OF THE LANDS FORMERLY OF F. W. BLACKMAR AS SHOWN UPON THE MAP OF "SUBDIVISION OF THE FRANCIS SMITH TRACT," HEREINABOVE REFERRED TO.

PARCEL ONE-A:

A RIGHT OF WAY APPURTENANT TO PARCEL ONE ABOVE DESCRIBED, FOR THE PURPOSE OF INGRESS AND EGRESS OVER A STRIP OF LAND 10.00 FEET WIDE, THE NORTHERLY LINE OF WHICH IS MORE PARTICULARLY DESCRIBED AS FOLLOWS:

BEGINNING AT A POINT IN THE CENTER LINE OF DANA AVENUE, AT THE NORTHEASTERLY CORNER OF THAT CERTAIN PARCEL OF LAND DESCRIBED IN THE DEED FROM T. HARVEY PENCE, JR., ET UX, TO JACOB F. MILLER, ET UX, DATED OCTOBER 9, 1946, AND RECORDED OCTOBER 10, 1946, IN BOOK 1386 OFFICIAL RECORDS, PAGE 236, SANTA CLARA COUNTY RECORDS, RUNNING THENCE SOUTH 89° 39' WEST ALONG THE NORTHERLY LINE OF THE LAND SO DESCRIBED IN THE DEED TO SAID MILLER, 225.00 FEET TO THE NORTHWESTERLY CORNER THEREON AND THE TERMINUS OF SAID EASEMENT, AND BEING A PORTION OF LOT 14, AS SHOWN UPON THAT CERTAIN MAP ENTITLED, "MAP OF FRANCIS SMITH TRACT SUB.," WHICH MAP WAS FILED FOR RECORD IN THE OFFICE OF THE RECORDER OF THE COUNTY OF SANTA CLARA, STATE OF CALIFORNIA, JUNE 20, 1896, IN BOOK I OF MAPS, AT PAGE 31, AS GRANTED IN THE DEED FROM RAY D. HARTMAN AND JOSEPHINE HARTMAN, HIS WIFE, TO JAMES A. MOREING AND JUDITH W. MOREING, HIS WIFE, AS TENANTS IN COMMON, DATED JANUARY 17, 1958, AND RECORDED APRIL 16, 1958, IN BOOK 4053 OFFICIAL RECORDS, PAGE 413, AND AS GRANTED IN THE DEED FROM JAMES A. MOREING AND JUDITH MOREING, HIS WIFE, AS TENANTS IN COMMON TO JAMES A. MOREING AND JUDITH W. MOREING, HIS WIFE, AS THEIR COMMUNITY PROPERTY, DATED MAY 20, 1958, AND RECORDED MAY 22, 1958, IN BOOK 4079 OFFICIAL RECORDS, PAGE 548.

PARCEL TWO:

COMMENCING AT THE POINT OF INTERSECTION OF THE CENTERLINE OF DANA AVENUE WITH THE CENTERLINE OF STEVENS CREEK ROAD, AS SAID AVENUE, ROAD AND CENTERLINE INTERSECTION ARE SHOWN UPON THAT CERTAIN MAP ENTITLED, "MAP OF FRANCIS SMITH TRACT SUB.," WHICH MAP WAS FILED FOR RECORD IN THE OFFICE OF THE RECORDER OF THE COUNTY OF SANTA CLARA, ON JUNE 20, 1896, IN BOOK "I" OF MAPS, AT PAGE 31: THENCE SOUTH 0° 19' 00" EAST ALONG SAID CENTERLINE OF DANA AVENUE 60.00 FEET; THENCE SOUTH 89° 42' 00" WEST ALONG A LINE PARALLEL WITH AND DISTANT SOUTHERLY 60.00 FEET, MEASURED AT RIGHT ANGLES, FROM SAID CENTERLINE OF STEVENS CREEK ROAD, 228.95 FEET TO THE NORTHEASTERLY CORNER OF THE LAND CONVEYED TO THE COUNTY OF SANTA CLARA BY DEED RECORDED AUGUST 16, 1965, IN BOOK 7069 OF OFFICIAL RECORDS, AT PAGE 572, SANTA CLARA COUNTY RECORDS; THENCE SOUTH 0° 18' 00" EAST. ALONG THE BOUNDARY OF SAID LAND CONVEYED TO THE COUNTY OF SANTA CLARA AND AT RIGHT ANGLES, 15.00 FEET TO A POINT ON A LINE PARALLEL WITH AND DISTANT SOUTHERLY 75.00 FEET, MEASURED AT RIGHT ANGLES, FROM SAID CENTERLINE OF STEVENS CREEK ROAD, SAID POINT ALSO BEING THE TRUE POINT OF BEGINNING; THENCE CONTINUING ALONG SAID BOUNDARY OF THE LAND CONVEYED TO THE COUNTY OF SANTA CLARA, SOUTH 89° 42' 00" WEST, 95.32 FEET, AND WESTERLY AND SOUTHWESTERLY ALONG A CURVE TO THE LEFT WITH A RADIUS OF 140.00 FEET, THROUGH A CENTRAL ANGLE OF 55° 41' 00" AN ARC DISTANCE OF 136.06 FEET, AND SOUTH 34° 01' 00" WEST, TANGENT TO SAID CURVE, 47.13 FEET, THENCE NORTH 89° 42' 00" EAST PARALLEL WITH SAID CENTERLINE OF STEVENS CREEK ROAD, 237.52 FEET; THENCE NORTH 0° 18' 00" WEST, AT RIGHT ANGLES, 100.00 FEET TO THE TRUE POINT OF BEGINNING.

APN: 303-25-022 and 303-25-023

Exhibit "A - Part 3 of 3 "

Legal Description

Real property in the City of San Jose, County of Santa Clara, State of California, described as follows:

BEGINNING AT THE POINT OF INTERSECTION OF THE CENTER LINE OF NORTHLAKE DRIVE, FORMERLY DANA AVENUE (40.00 FEET IN WIDTH) AS SAID AVENUE IS SHOWN UPON THE "MAP OF FRANCIS SMITH TRACT SUB." FILED JUNE 20, 1896 IN BOOK I OF MAPS, PAGE 31 IN THE OFFICE OF THE SANTA CLARA COUNTY RECORDER, WITH THE EASTERLY PROLONGATION OF THE SOUTHERLY LINE OF STEVENS CREEK ROAD, AS SAID SOUTHERLY LINE WAS ESTABLISHED IN THE DEED FROM SOUTHERN PACIFIC COMPANY, A CORPORATION, TO COUNTY OF SANTA CLARA, DATED APRIL 05, 1937, AND RECORDED DECEMBER 07, 1937, IN BOOK 857 OF OFFICIAL RECORDS, PAGE 48, SANTA CLARA COUNTY RECORDS; THENCE FROM SAID POINT OF BEGINNING SOUTH 0° 19' EAST ALONG SAID CENTER LINE OF DANA AVENUE, 100.00 FEET; THENCE SOUTH 89° 41' WEST AND PARALLEL WITH SAID SOUTHERLY LINE OF STEVENS CREEK ROAD AND ITS EASTERLY PROLONGATION 130.00 FEET; TO A POINT ON SAID SOUTHERLY LINE OF STEVENS CREEK ROAD, THENCE NORTH 89° 41' EAST ALONG SAID SOUTHERLY LINE OF STEVENS CREEK ROAD AND ITS EASTERLY PROLONGATION, 130.00 FEET TO THE POINT OF BEGINNING.

APN: 303-25-016



Appendix D: Photograph Logs

PHASE I ENVIRONMENTAL ASSESSMENT Appendix D1 – Site Photograph Log Garden City Shopping Center San Jose, California 95117



Photo #1: Formula One Motors/former gasoline station location



Photo #2: Parking lot onsite. View to northwest.



Photo #3: Fenced car storage area, gymnastics studio, and parking lot onsite.

View to the southwest.



Photo #4: Abandoned shopping carts and drum containing soil cuttings



Photo #5: Restaurant and Australian gift shop



Photo #6: Pad-mounted transformer on southeastern corner of Site



PHASE I ENVIRONMENTAL ASSESSMENT Appendix D1 – Site Photograph Log Garden City Shopping Center San Jose, California 95117



Photo #7: Goodwill donation center (formerly Rockbar Theater, EDR # B4) adjoining Site to south (brown building with peaked rooves in foreground); pole-mounted transformer on southern border of Site (background)



Photo #8: Music school on northeastern corner of Site



Photo #9: Alleyway on southern border of Site between restaurant building onsite and Islamic center adjoining Site to south. View looking east.



PHASE I ENVIRONMENTAL ASSESSMENT Appendix D2 – Adjoining Properties Photograph Log Garden City Shopping Center San Jose, California 95117



Photo #1: Music store under construction to northwest of Site across Stevens Creek Boulevard and Saratoga Avenue



Photo #2: Shopping center to the north of the Site across Stevens Creek Boulevard



Photo #3: Auto service facilities at Pep Boys adjoining Site across/east of Northlake Drive



Photo #4: Northlake Drive and Pep Boys auto parts shop/service center adjoining Site on eastern side



Photo #5: Portion of Garden City Shopping Center to the south of the Site



PHASE I ENVIRONMENTAL ASSESSMENT Appendix D3 – Surrounding Properties Photograph Log Garden City Shopping Center San Jose, California 95117



Photo #1: Chevron station, located at 404 Saratoga Avenue to south of Site



Photo #2: Arco station, located at 401 Saratoga Avenue to south of Site



Photo #3: Kiely Park Cleaners, located at 445 S. Kiely Boulevard to south of Site





Appendix E: Other Reference Information

BUSINESS ADDR

3896 Stevens Creek Blvd.

NOTICE DATE

6-5-78

CITY OF SAN JOSE

FIRE PREVENTION PERMIT

CLASSIFICATION .

VARIANCE

EXPIRATION DATE . ---- 6-5-79

PERMIT FEE

. \$45.00

OWNER DBA MAIL ADDR CITY-STATE Anthony J. Curci FINANCIAL PLAZA NO.2 3896 Stevens Creek Blvd. San Jose, CA 95129

No. C 17917

POST CONSPICUOUSLY AT PLACE OF BUSINESS

Pursuant to San Jose Municipal Code and conditioned upon payment of the required fee, the person, firm or corporation named is hereby granted a permit for period indicated.

NOT GOOD UNLESS VALIDATED

NONTRANSFERABLE

ORIGINAL

FORM 240 - 121

5-5-78-1800-000338 TL A

000 045.00

the state of

PLEASE PRINT OR TYPE

SAN JOSE FIRE DEPARTMENT — BUREAU OF FIRE PREVENTION

APPLICATION FOR VARIANCE OR WAIVER

C-17917

Reg. No. 1800

	OR WAIVER	Date 6-5-78
	Name of Applicant ANTHONY J. CURCI SAN JOSE, CA. 9512	Zip Code
	FINANCIAL PLAZA NO. Z	Phone 241-8970
The state of the s	3896 STEVENS CREEK BLVD.	
	Signature of Applicant Outhory J. Curri	Phone 241-8970
	In accordance with the Provisions of Article III, Chapter 1, San Jose Municipal Coo Application is made for the following Variance or Waiver.	de
	Reason for Variance or Waiver request:	
	TEMPORARY ABANDONMENT OF TAN	
	This VARIANCE IS good for one years	only.
	TANKS WILL Then have To be either put	back
Į	IN SERVICE, @ Filled with concrete sturny on 3	Removed
	1. All piping to be capped	
	2. Filler tube caps to be padlocked	
	3. Applicant will see that tanks are con with water	apletely filled
	Fee Approved Disapproved Date Fire Marshall Control of the Control	6

EON I	FULLER'	S ExCAVATING & GRADIK			Unvo
P.O. BOX 659		ALIFORNIA 95150 fory, call + has July	en		
In assount e	with To	ni Curci pich up ch	Leh Pale	7-21	7-18
Add		09 Central oue. Sy	1 95	128	
JOB LOC		natoga + Stevens Creek of	J. Prea	se pay from	this Involve
DATE	P. O. NO.	DESCRIPTION		HRS.	AMOUNT
·····		Service Staling	\}		
W. C.				Toy Stanform	
				1	
		· · · · · · · · · · · · · · · · · · ·	(1 / Y	
9/20/10	Contract		6 7 3	4	
1/24/18	(Myson)	John plyoned	X	V -	
	Tax	agreement per contr	CO V		
				V	
*. · .					15
			Fill	•	

(MUPUSAL and CUN (IACT	
Date	10 28
- Imi P	
12.0 P. + 0.0	P
130/ Central ove Jony	DR, 95128
Dear Sir:	· · · · · · · · · · · · · · · · · · ·
propose to furnish all materials and perform all labor necessary to comple	e the following:
Kenove & 10 thousand under	ground onh
+ Hand off, Bockfill took hale	+ Compost
any see Tonko before remains,	et Frie
Marshall approval & Permit	
LE tiget pumps water from tenho to	fore removal
by The faut hole area with C.C.	0 00
for Whi stanton slept 18/18 Glinish Ch	4 7-25-70
All of the above work to be completed in a substantial and workmanlike manner a	cording to standard prac-
tices for the sum of Alventlen Hundred - D	llars (\$ 1700,00)
Tob Site Stevens Creek & Saratogo	
- Jevens Clen + sorologe	are of.
	as the work progresses
그는 그는 그 그는 그는 그를 들었다. 御見 나이는 경상 나이는 그는 그는 그는 그는 그를 다 하는 🛷 내용이 그 사람은 결합하다.	k completed. The entire
amount of contract to be paid within	days after completion.
Any alteration or deviation from the above specifications involving extra cost of material executed upon written orders for same, and will become an extra charge over the sum of the sum o	rial or labor will only be entioned in this contract.
All agreements must be made in writing.	
PD Box 650 - If Respectfully submitted	20%
Address 10-100 0070 By	
Phone 65-2629 License No. 65	7117
ACCEPTANCE	
You are hereby authorized to furnish all materials and labor required to complete t	e work mentioned in the
above proposal, for which Laga # 2 agree to pay the amount me	tioned in said proposal,
and according to the terms thereof.	
ACCEPTED Cathony & Curce	
Date 4041. 13 19 78	
NOTICE TO DWYTR 190	
Contractors are required by law to be licensed and regulated by the Contractors' Mate tions concerning a contractor may be referred to the registrar of the board whose address in	
Contractors' State License Board, 1020 N Street, Sacramento, California 95814	
"Under the Mechanics' Lien Law, any contractor, subcon- tractor, laborer, materialman or other person who helps to the county where the property is	
improve your property and is not paid for his labor, services a contractor's payment bond be or material, has a right to enforce his claim against your bond shall be in an amount not	recorded in such office. Said
property. of the contract price and shall, it for the performance of the contract.	addition to any conditions
"Under the law, you may protect yourself against such payment in full of the claims of	a persons furnishing labor.
claims by filing, before commencing such work or improve- ment, an original contract for the work of improvement or a said contract.	or the work described in



JOHN K. GERHARD Fire Chief

CITY OF SAN JOSE, CALIFORNIA

SAN JOSE FIRE DEPARTMENT 476 PARK AVENUE SAN JOSE, CA 95110 (408) 277-4444

November 7, 1977

Edenvale Investment Company Mr. Anthony J. Curci 1307 Central Avenue San Jose, California 95128

Gentlemen:

Abandonment of Underground Flammable Liquids Storage Tanks

3896 Stevens Creek Boulevard

FINAL NOTICE: A citation will be issued if not complied with.

An inspection of the referenced property on 11-4-77 has disclosed obvious abandonment and violations of San Jose Municipal Code, Section 3101.1.

I am enclosing a copy of the San Jose Code requirements and a modification application for service station abandonment. Please comply with these requirements within thirty (30) days.

If any demolition, dismantling, moving, removal addition to, or alterations, or repair of any structure, or reoccupancy of the premises is to be accomplished, or if any excavation of earth is to be performed, appropriate permits must be obtained before commencement of any such work.

Your cooperation in the above matter would be appreciated. If there are any questions concerning the requirements, please feel free to contact our office at (408) 277-4656.

Very truly yours,

A. Montez, Assistant Fire Chief

Bureau of Fire Prevention

James LaMar, Captain

Bureau of Fire Prevention

AM:L:t Enclosure do mor estados tino to deste.

1-4-78 Mr. Tomanallo will talk to black the. and leptured time of somewall performed a successful point is taken out, Bagard of 15, 1978 the an

LANDE ON



All Chemical Disposal Inc.

Contractor's License #599864

941 Berryessa Road, Silite D • San Jose, CA 95133 Tel: 408453-1660 • Fax: 408-453-3087

July 21, 1992

Anthony Curci Plaza 2 1307 Central Avenue San Jose, CA 95128

> RE: Proposal No. 92-330

Dear Mr. Curci,

All Chemical Disposal, Inc. is pleased to submit this proposal for your review and approval. This proposal is for the removal and disposal of one underground storage The proposed project site is located at 3806 Stevens Creek Boulevard, San Jose, California. The 500 gallon underground tank contained waste oil.

SCOPE OF WORK

The scope of work is based on information provide by the client and/or collected during a site visit. The tank pumping stations, and piping will be excavated, properly manifested and disposed of in accordance with all applicable regulatory requirements.

In order to properly inert the tank less than one inch of product should remain in each tank. In the event fluid remains in the tank the client can authorize All Chemical Disposal, Inc. to coordinate product removal. Any costs associated with product removal will be negotiated prior to commencement.

<u>Permits</u> - The client is responsible for obtaining all required permits from the appropriate agencies. A Chemical Disposal, Inc. will coordinate the site inspection requirements.

In order to minimize the size of the excavation for each tank, All Chemical Disposal, Inc. recommends each tank be identified for orientation. The costs associated for this service are not included in this proposal.

EPA Tdentification Number - The Department of Health Services (DOHS), requires that the owner/client call the DOHS office at (916) 324-1781 in order to obtain an EPA Generator's Identification Number designed specifically for one-time underground størage tank removal. Ybur EPA Identification Number may be obtained through the DOHS office Monday through Friday, from 8:00 a.m to 12:00 p.m., and 1:00 p.m. to 5:00 p.m.



Responsibility and Damage to Underground Services - Prior to excavation, All Chemical Disposal, Inc. will arrange for public utilities to be identified through Underground Service Alert. Any private utilities located within the area of excavation should be identified by Plaza 2. Damage to underground services not identified by Plaza 2 shall be the responsibility of Plaza 2 and will be repaired on a time and materials basis; billed to Plaza 2.

Tank Removal and Disposal - The tank will be exposed using a backhoe. In order to properly inert the tank prior to removal, the tank must contain less than one inch of product. Final product removal is included in this proposal. The tank will then be inerted with carbon dioxide using dry ice. Prior to tank removal, a combustible gas meter (Gastech) will be used to verify the concentration of organic vapors is less than 10% of the Lower Explosive Limit for the product previously stored in the tank.

Once the tank has met requirements and passes inspection from local agency, All Chemical Disposal, Inc. will load the tank for disposal on a registered waste hauling vehicle and provide shipping documents to client. A certificate of destruction will be sent to client with a signed-off manifest within 30 days of shipment.

After removal, the tank will be triple rinsed, the rinseate treated and the tank cut up for recycling at a designated TSDF permitted facility.

Sampling and Analysis - Collect one soil samples directly beneath existing tank, in native soil, using the backhoe. Samples will be collected in clean brass tubes, ends wrapped with aluminum foil, plastic end capped and finally wrapped with suitable tape to prevent the escape of volatiles. The samples will be labeled and documented on a formal chain-of-custody record, placed on ice and sent to a state certified laboratory. The samples will be analyzed for waste oil.

In the event ground water is encountered, one grab sample of the ground water will be collected in a clean volatile organic analysis bottle, placed on ice and transported to a state certified laboratory accompanied by a chain-of-custody record for analysis.

Plaza 2 July 21, 1992

Page Three

Analysis of the samples (soil and/or ground water) takes approximately five working days. The client will be contacted upon receipt of the analytical results.

In the event the analytical results identify contamination is present, All Chemical Disposal, Inc. will provide a cost quotation for the related investigation. We are qualified to perform contaminated soil removal and subsurface soil and ground water investigations.

<u>Backfill</u> - Will begin immediately if site conditions indicate no sign of visual contamination. Backfill will consist of clean import material to replace the void created by the removal of the tank. Backfill will continue until original grade is achieved.

If any sign of contamination is present, the excavation will be left open and lighted barricades with caution tape will be placed around the perimeter until samples confirm disposition of soils.

All Chemical Disposal, Inc. will resurface if requested.

Report - A final report summarizing soil sampling procedures and hard copy analytical results will be provided to the client with recommendations, if any.

COMPENSATION

Compensation for the removal and disposal of the underground tank is estimated to be \$5,250. The services included are listed below.

Operations
Obtain appropriate permits/Coordinate site impection
Prepare shipping documents
Excavate, load, transport and dispose of tanks,
pump stations and piping
Collection and analysis of samples
Provide all required equipment, labor and materials
Backfill to grade
Resurface to match original surface.
Final report if requested

In the event a change in the scope of work is negotiated, a corresponding change in the project cost shall be negotiated. All Chemical Disposal, Inc. will invoice as

Plaza 2 July 21, 1992

Page Four

each stage of the project is completed. All invoices offer a 1% discount for payment within 10 days of invoice receipt and are due net (30) days upon credit approval. All Chemical Disposal, Inc. reserves the right to add 1 1/2% finance charge per month for past blances due over 30 days.

A company purchase order must be received before work will be scheduled.

The pricing in this proposal will be good for 30 days from proposal date.

All Chemical Disposal, Inc. appreciates your confidence in our abilities. If you have any questions or if we can be of further service, please do not hesitate to confact me.

Sincerely,

ALL CHEMICAL DISPOSAL, INC.

AARON PHILLIPS

ACCOUNTS MANAGER

AP/ksc

Accepted Cathy 1. Cu

Dated 2-16-43

Office Use Only

Date Received	Date Reviewed	Haz wat Log #
Check #	Date Permit Issued	Reviewed By
Amount	Permit #	Issued By
CR#	Inspect. Completed	Proj Comp.
		il -

BUREAU OF FIRE PREVENTION
City of San Jose - Hazardous Materials Prograt
Four North Second Street, Suite 1100
San Jose, CA 95113-1305
(408) 277-4659

Underground Tank* Closure Plan

*Tank: For the purpose of this document "tank" shall include inderground or below grade tanks, piping, associated equipment, sumps, vaults, and other underground or below grade storage facilities.

If this Underground Tank Closure Plan does not involve the removal of underground tanks, then please refer to San Jose Municipal Code 17.68.670 for permanent closure of Hazardous Materials Storage facilities requirements.

٦.	Facility Name: Plaza # 2			
	Site Address: 3896 Stevens Creek Blv	d. Zip:	9.	128
	Contact Person: Anthony Curei		1	
2.	Tank Closure Contractor: All Chem Dispos		-	
	Address: 941-D Berryessa Road City:		3	
	Contact Person: <u>Dave Escover</u>		1	
3.	Consultant (If any):			
	Address:City_		1	ip:
	Contact Person:			
4.	Sampling services to be provided by:	•		11
	Address: same	Phone No:	(40)453–1660
5.	Laboratory: Chromalab, Inc.			
	Address: 2239 Omega Road # 1	Phone No:	(51) 831–1788
	DOHS Hazardous Waste Certificate No.	1094	.,	
6.	Tank Hauler: All Chemical Disposal,	Inc.		
	Address: 941-D Berryessa Road	Phone No: (408)	4	3–1660
	Hazardous Waste Hauler ID#: 2914			
	(Call Phone No. (916) 323-6043 if neede	· · ·		
7.	Destination of Tank(s) Erickson,	Inc.		
	Destination must be an approved site.			
	(Call Phone No. (916) 324-1807 if neede	d)		
	Continued o	m nage 2		

Underground Tank* Closure Plan Page 2 (Con't.)

8.	Undergri (Call U	ound Service Alert (1 SA Phone No. (800) 64	JSA) No.: 12-2444 if ne	46682 Peded)			
9.	`	formation	:	,,,,,,,,,,,,,,,,,,,,,,,,,,,,,,,,,,,,,,,			
		<u>Size</u>		Materials	Previously	/ Stored	in Tank
	Tank 1	500 Gallon			Waste Oil		
	Tank 2	1000 Gallon			Oil Watter	Sump	•
	Tank 3	60 Gallon			Oil Water	Sump	
	-	60 Gallon			Oil Water	Sump	
	Tank 5						
	tanks, the local declar correct material	a plot plan on a septreets to the facility and the location of sation of sations and sations are sationally affect the above ls Program.	ty, the build the tanks and es in the imperjury that nowledge. If information, David Esc. Applicant's	dings immed piping to mediate protection the aforem f there is a limit of the cover/Fresh	diately adjoined in the house of the house o	jacent to i. Indic the tank informati which w lazardous	the ates. on is ould
Sta	tement o	f Ownership - Must be	e completed bentative.	by the owne	er or his a	authorize	d
I a	m (check	•					
-	The own	·					
X	The aut	horized representation		ner of the 95128 Zip]	located a San Jose	
		and approve this Tar r piping described in		lan to remo	ove/clase 1	the stora	ge
	id Escov Name	er/ Fred Murarito	Ju	M Sygna	culton ature	<u></u>	· ·
FOR 7/8		K/1-2 (240-122A)		/ .			•



STATE OF CALIFORNIA STATE WATER RESOURCES CONTROL BOARD





COMPLETE THIS FORM F	OR EACH FACILITY/SITE	
MARK ONLY 1 NEW PERMIT 3 RENEWAL PERMIT ONE ITEM 2 INTERIM PERMIT 4 AMENDED PERMIT	5 CHANGE OF INFORMATION X	7 PERMANENTLY CLOSED SITE
1. FACILITY/SITE INFORMATION & ADDRESS - (MUST BE COMPLE	(TED)	
DBA OR FACILITY NAME	NAME OF OPERATOR	
Plaza 2	Anthony Curci NEAREST CROSS STREET	PARCEL # (OPTIONAL)
3896 Stevens Creek Blvd.	Saratoga Ave.	
CITY NAME San Jose	STATE ZIP CODE CA 95128	SITE PHONE # WITH AREA CODE (408) 241—8970
✓ BOX TO INDICATE CORPORATION INDIVIDUAL X PARTNERSHIP U	OCAL-AGENCY COUNTY-AGENCY STRICTS	STATE-AGENCY FEDERAL-AGENCY
TYPE OF BUSINESS 1 GAS STATION 2 DISTRIBUTOR 3 FARM 4 PROCESSOR 5 OTHER	FINDIAN # OF TANKS AT SITE RESERVATION OF TRUST LANDS 4	E.P.A. L.D. (optional) CAC 000 799 376
EMERGENCY CONTACT PERSON (PRIMARY)	EMERGENCY CONTACT PERS	DN (SECONDARY) - optional
DAYS: NAME (LAST, FIRST) PHONE # WITH AREA CODE	DAYS: NAME (LAST, FIRST)	(408) 453 1660
Curci Anthony (408) 241–8970 NIGHTS: NAME (LAST, FIRST) PHONE # WITH AREA CODE	Escover, David	(408) 453 ±1660 =
Curci, Anthony (408) 241–8970	Fscover David	(408NE #453AFE660E
II. PROPERTY OWNER INFORMATION - (MUST BE COMPLETED)	CARE OF ADDRESS INFORMATION	
Plaza 2		
MAILING OR STREET ADDRESS		LOCAL-AGENCY STATE-AGENCY COUNTY-AGENCY FEDERAL-AGENCY
1307 Central Ave	STATE ZIP CODE	PHONE # WITH AREA CODE
San Jose	CA 95128	(408)
III. TANK OWNER INFORMATION - (MUST BE COMPLETED)		4.
NAME OF OWNER	CARE OF ADDRESS INFORMATION	
Plaza 2	✓ box to Indicate Individual	The state of the s
MAILING OF STREET ADDRESS 1307 Central Ave	CORPORATION NO PARTNERSHIP	LOCAL-AGENCY STATE-AGENCY COUNTY-AGENCY FEDERAL-AGENCY
CITY NAME	STATE ZIP CODE	PHONE # WITH AREA CODE
San Jose	CA 95128	(408)
IV. BOARD OF EQUALIZATION UST STORAGE FEE ACCOUNT NUTY (TK) HQ 44-		
V. PETROLEUM UST FINANCIAL RESPONSIBILITY - (MUST BE CO		
A have be leading with	2 GUARANTEE	T''
	ion and billing will be sent to the tank owner	unless box t or It is checked.
CHECK ONE SOX INDICATING WHICH ABOVE ADDRESS SHOULD BE USED FOR LEGAL NO	TIFICATIONS AND BILLING:	L
THIS FORM HAS BEEN COMPLETED UNDER PENALTY OF PERJURY,		TRUE AND CORRECT
Ar Taking S (Majaran San San San San San San San San San S	esident, All Chem	2 – 18 – 93
LOCAL AGENCY USE ONLY		
COUNTY# JURISDICTION	FACIL	EY#
LOCATION CODE - OPTIONAL CENSUS TRACT # - OPTIONAL	SUPVISOR - DISTRICT CODE - OPTIONAL	
THIS FORM MUST BE ACCOMPANIED BY AT LEAST (1) OR MORE PERMIT APP	LICATION - FORM B, UNLESS THIS IS A	CHANGE OF SITE INFORMATION ONLY.



STATE OF CALIFORNA STATE WATER RESOURCES CONTROL BOARD UNDERGROUND STORAGE TANK PERMIT APPLICATION - FORM B



COMPLETE A SEPARATE FORM FOR EACH TANK SYSTEM.

MARK UNLY	HANGE OF INFORMATION EMPORARY TANK CLOSURE	7 PERMANENTLY CLOSED ON SITE 8 TANK REMOVED
DBA OR FACILITY NAME WHERE TANK IS INSTALLED:		
I. TANK DESCRIPTION COMPLETE ALL ITEMS - SPECIFY IF UNKNOWN		
A. OWNER'S TANK I.D.# Unknown B. MANU	FACTURED BY:	Unknown
C. DATE INSTALLED (MOIDAY/YEAR) UNKNOWN D. TANK	CAPACITY IN GALLONS:	500
IL TANK CONTENTS IF A-1 IS MARKED, COMPLETE ITEM C.		
A. 1 MOTOR VEHICLE FUEL 4 OIL B. 1 PRODUCT 1 PRODUCT	16 PREMIUM UNLEADED	3 DIESEL B AVIATION GAS 4 GASAHOL 7 METHANOL 5 JET FUEL
		99. OTHER (DESCRIBE IN ITEM D. BELOW) C. A. S. #:
III. TANK CONSTRUCTION MARK ONE ITEM ONLY IN BOXES A, B, AND C, AND ALL THAT A		
A. TYPE OF 1 DOUBLE WALL 3 SINGLE WALL WITH EXTERIOR LIN SYSTEM 2 SINGLE WALL 4 SECONDARY CONTAINMENT (VAU		VN .
SAME STEEL E STEEL	BERGLASS 4 STEEL	AD W/FIBERGLASS REINFORCED PLASTIC
MATERIAL SCINCRETE	<u> </u>	THANOL COMPATIBLE W/FRP
(Filling) Salvoyate	NKNOWN 99 OTHER	
C INTERIOR	POXY LINING 4 PHENOS	C LINING
C. INTERIOR 5 GLASS LINING 6 UNLINED \$ 95 L LINING WATERIAL COMPATIBLE WITH 100% METHANOL? YES		
		ASS REINFORCED PLASTIC
D. CORROSION	NKNOWN 99 OTHE	
	INC ADDI MADI C	
IV. PIPING INFORMATION CIRCLE A IF ABOVE GROUND OR U IF UNDERGROUND, BOTT A. SYSTEM TYPE A U 1 SUCTION A U 2 PRESSURE A U 3		HER
	LINED TRENCH A 95 U	REHTO EE U A NWONNU
D MATERIAL AND A U 1 BARE STEEL A U 2 STAINLESS STEEL A U 3	POLYVINYL CHLORIDE (PVC) A U	4 FIBERGLASS PIPE
CORROSION A U 5 ALUMINUM A U 8 CONCRETE A U 7	STEEL W COATING A U	8 100% METHANOL COMPATIBLE W/FRP 99 OTHER
PROTECTION A TOTAL TOTAL TOTAL TOTAL TRUTKINGS TO	STING 3 NTERSTITIAL	99 OTHER none
D. LEAK DETECTION	MONITORING	U.S.
V, TANK LEAK DETECTION	T A ALTOMATIC TANK CALL	ING 5 GROUND WATER MONITORING
1 VISUAL CHECK 2 INVENTORY RECONCILIATION 3 VAPOR MONITORING 5 TANK TESTING 7 INTERSTITIAL MONITORING 3 1 NONE	4 AUTOMATIC TANK GAU	99 OTHER
VI. TANK CLOSURE INFORMATION 1. ESTIMATED DATE LAST USED (MO/DAYYR) 2. ESTIMATED QUANTITY OF OR PROTECTION OF THE PROT	3, WAS TAN	FILLED WITH YES X NO
1, ESTIMATED DATE DIST USED (MODDATTH) SUBSTANCE REMAINING	GALLONS INER	MATERIAL?
THIS FORM HAS BEEN COMPLETED UNDER PENALTY, OF PERJURY, AND T	TO THE BEST OF MY KNO	VLEDGE, IS TRUE AND CORRECT
APPLICANTS NAME Fred Mupratto Law David Escover	ualit	3/3/93
LOCAL AGENCY USE ONLY THE STATE LD. NUMBER IS COMPOSED OF THE FOUR	NUMBERS BELOW	
COUNTY# JURISDICTION#	FACILITY #	TANK#
STATE I.D.#		
PERMIT NUMBER PERMIT APPROVED BY/DATE	PERMIT EXPIR	TION DATE
		TO A CLASSICAL CHIED

FORM B (9-90)

THIS FORM MUST BE ACCOMPANIED BY A PERMIT APPLICATION - FORM A, UNLESS A CURRENT FORM A HAS BEEN FILED

STATE OF CALIFORNIA STATE WATER RESOURCES CONTROL SOARD UNDERGROUND STORAGE TANK PERMIT APPLICATION - FORM B



	COMPLETE A SEPARATE FOI	HM FOR EACH TANK SYS	TEML		3.70.0
MARK ONLY 1 NEW PERMIT ONE ITEM 2 INTERIM PERMIT	3 RENEWAL PERMIT 4 AMENDED PERMIT	5 CHANGE OF IN		7 PERMANENTLY C	
DBA OR FACILITY NAME WHERE TANK IS INSTALLE	D: Plaza 2 As	sociates			
I. TANK DESCRIPTION COMPLETE ALL ITEMS	- SPECIFY IF UNKNOWN	<u> </u>			
A. OWNER'S TANK I. D. # Unknown		B. MANUFACTURED BY	:	Unknown	
C. DATE INSTALLED (MO/DAY/YEAR) UNKNOWN		D. TANK CAPACITY IN	GALLONS:	800	
II. TANK CONTENTS IF A-1 IS MARKED, COMPLE	TETTEMC.				
3 CHEMICAL PRODUCT 95	EMPTY 1 PR UNKNOWN X 2 W/	ODUCT 16 PR	GULAR LEADED EMIUM LEADED	A GASAHOI 💳	AVIATION GAS METHANOL TTEM D. BELOW)
D. IF (A.1) IS NOT MARKED, ENTER NAME OF SUBSTAI	NCE STORED Oil Wat	er Mixture		C. A., S. # :	
	DNLY IN BOXES A, B, AND C, AND)		
A. TYPE OF 1 DOUBLE WALL SYSTEM 2 SINGLE WALL	3 SINGLE WALL WITH E		95 UNK		
B. TANK 1 BARE STEEL MATERIAL X 5 CONCRETE (Primary Tank) 9 BRONZE	2 STAINLESS STEEL 6 POLYVINYL CHLORIDE 10 GALVANIZED STEEL	3 FIBERGLASS 7 ALUMINUM 95 UNKNOWN	=	CLAD W/FIBERGLASS REINFI METHANOL COMPATIBLE W/FI R	
C. INTERIOR 1 RUBBER LINED 1 S GLASS LINING 1 S LINING MATERIAL COMPATIBLE	2 ALKYD LINING 3 6 UNLINED WITH 100% METHANOL?	3 EPOXY LINING 95 UNKNOWN YES NO	4 PHEN	LIC LINING R	
D. CORROSION 1 POLYETHYLENE WRAP PROTECTION 5 CATHODIC PROTECTION 5	2 COATING 91 NONE	3 VBNYL WRAP 55 UNKNÓWN	4 FIBER	ilass reinforceo plastic R	;
IV. PIPING INFORMATION CIRCLE A IF ABO	VEGROUND OR U IF UNDERGR	OUND, BOTH IF APPLICABLE			
A. SYSTEM TYPE A U 1 SUCTION	A U 2 PRESSURE	A D 3 GRAVITY	A U 99	THER	
B. CONSTRUCTION A U 1 SINGLE WALL	A U 2 DOUBLE WALL	A U 3 LINEO TRENCH		NKNOMN Y 89	OTHER
C. MATERIAL AND CORROSION PROTECTION A U 9 GALVANIZED STEEL A U 9 GALVANIZED STEEL	A U 2 STAINLESS STEEL A U 6 CONCRETE A U 10 CATHODIC PROTEC	~ G	NG A	4 FISERGLASS PIPE 8 100% METHANOL COMI 99: OTHER	
D. LEAK DETECTION 1 AUTOMATIC LINE LEAK	DETECTOR 2 LINE TIC	HTNESS TESTING	3 INTERSTITIAL MONITORING	Se OTHER TOOL	ie
V. TANK LEAK DETECTION					
1 VISUAL CHECK 2 INVENTORY RECO	<u> </u>	IONITORING 4 AUTO	MATIC TANK GAI NOWN	GING 6 GROUND WATE 99 OTHER	ER MONITORING
VI. TANK CLOSURE INFORMATION					
1. ESTIMATEO DATE LAST USED (MO/DAYYR) UTIKTIOWITI	2. ESTIMATED QUANTITY OF SUBSTANCE REMAINING		3. WAS TA	KFILLED WITH YES X	(NO _
L. COLLAGORION MODELLA	R PENALTY OF PERJUR WURASI TO ESCOVET NUMBER IS COMPOSED OF T	e mual	·f	WLEDGE, IS THUE AND	CORRECT
STATE I.D.# COUN	TY# JURISDICTION#	FACILITY#		TANK#	
PERMIT NUMBER	PERMIT APPROVED BY/DATE		PERMIT EXPIR	TION DATE	

FORM B (9-90) THIS FORM MUST BE ACCOMPANIED BY A PERMIT APPLICATION - FORM A, UNLESS A CURRENT FORM A HAS BEEN FILED.

ORIGINAL 240-187A (REV. 1/87) PERMIT(S) BILLING DATE **BUSINESS ADDR** CITY-STATE MAIL ADOR DBA/CONTR **EXPIRATION DATE** OWNER TOTAL FEE 9/5/93 . 3896 Stevens Creek Blvd. \$440.00 -All Chem Disposal 941-D Berryessa Road Underground Tank Closure (2) San Jose, CA 95133 Plaza #2 \$250.00 95,00 CITY OF SAN JOSE THIS IS A FIRE DEPT, PERMIT ONLY. Inspection Permit Plan Review This #C48642 replaces #C48636 (Corrected) #151030593 - Permit #C48636 Fees were collected on 3/5/93 NON TRANSFERABLE and conditioned upon payment of the Pursuant to San Jose Municipal Code permit for period indicated. poration named is hereby granted a equired tee, the person, firm or cor-AT PLACE OF BUSINESS POST CONSPICUOUSLY

APR 0 5 1993

HazMat	Ιωσ	No.:	1271	Permit	No.:	C48642	Plan	Check	NO.	:
tidatide.	nag	140	<u>+/</u>	TE GT WIT C	140	CHONAR	-c rom	CITACI	TAO.	•

San Jose Hazardous Materials Program
4 North Second St., Suite 1100
San Jose, CA 95113-1305

HAZARDOUS MATERIAL PLAN CHECK

Date: <u>April 2, 1993</u>		
Installation/Removal Location: Facility Name: Plan Date:	3896 Stevens Creek Bl Plaza #2 03/05/93	vđ.
Installation/Removal Contractor:	***************************************	ank removal (2)
X Plan is appro	oved as submitted. oved with the following oproved for the reason	
1. All piping must be exposed t	for inspection by inst	ector prior to

- 1. All piping must be exposed for inspection by inspector prior to removal of associated tank. All piping must be removed from the ground and disposed as hazardous waste at the time of tank removal.
- 2. If applicable, follow the Santa Clara Valley Water District's "Backfill of Deep Excavation Guidelines".
- 3. Soil samples shall be analyzed for the constituents listed under waste oil as identified in the Tri-Regional Board's Staff Recommendations.
- 4. Soil sample results are due within 30 days of sampling. Please submit three (3) copies of results to the San Jose Fire Department's Hazardous Materials Division.
- 5. A copy of the Plan Check and permit must be on site and displayed when requested.
- 6. Contact the Inspector listed below at least 48 hours prior to the removal to schedule an appointment.

HazMat Log No.: 1271 Permit No.: C48642 Plan Check No.:

San Jose Hazardous Materials Program
4 North Second St., Suite 1100
San Jose, CA 95113-1305

HAZARDOUS MATERIAL PLAN CHECK (page 2)

If you have any glestions regarding this project, please contact Inspector for the following state (408) 277-4659.

VALERIAN CATUNAO

Hazardous Materials Inspector will accompany Certificate of Occupancy Inspector:

NO

YE\$

VC:vmc

PLANCHEK/CATUNAO - (1/91)



BAY AREA AIR QUALITY MANAGEMENT DISTRICT

939 ELLIS STREET SAN FRANCISCO, CALIFORNIA 94109 (415) 771-6000 REGULATION 8, RULE 40

Aeration of Contaminated Soil and
Removal of Underground Storage Tanks

X NOTIFICATION FORM
Removal or Replacement of Tanks
Excavation of Contaminated Soil

Sin	TE INFORMATION	*
SITE ADDRESS 3896 STEVENS CR	eck blyd	
CITY, STATE SAN JOSE CA		P 95128
OWNER NAME ANTHONY CUR	c.I	
SPECIFIC LOCATION OF PROJECT_NORTH EN	9ST CORNER C	f Buildus
TANK REMOVAL	CONTAMINATED SOILE	CAVATION
SCHEDULED STARTUP DATE 2-26-93	SCHEDULED STARTUP DATE	
VAPORS REMOVED BY:	STOCKPILES WILL BE COVERED? YES	NO
[] WATER WASH	ALTERNATIVE METHOD OF AERATION	(DESCRIBE BELOW):
[X] VAPOR FREEING (CO ²)		,
[] VENTICATION	(MAY REQUIRE	PERMIT)
CONTRA	ACTOR INFORMATION	
NAMEALL CHEMICAL DISPOSAL		
NAME HIT CITCAL COL VISPOSAC	SUITED DAVID	ESCOVER
ADDRESS 941 BERRYCSSA ROAD		660
CITY, STATE, ZIP SAN JOSE C	A 95133	
	TANT INFORMATION (IF APPLICABLE)	
NAME	CONTACT	
	PHONE (and the second s
CITY, STATE, ZIP		
FOR OFFICE USE ONLY		
DATE RECEIVED FAX	BY	
DATE POSTMARKED 2/25/43 CC: INSPECTOR NO. 551/564	By Bla (init.)	
	(init.)	40
CC: INSPECTOR NO. 551/564	DATE 3/3/93	BY
UPDATE: CONTACT NAME	DATE	(init.) BY
BAAQMD N #	DATA ENTRY 3/3/93	(init.)

т брр	olifornia—Environmental Protection Agency wored OMB No. 2050-0039 (Expires 9:30-94) nt or type Com designed for use on elite (12-pit	ch) typowrito r.	See Instructions	on back of page 6		Department of Toxic Substances Co Sacramento, California
1	UNIFORM HAZARDOUS WASTE MANIFEST	1. Generator's US EPA	1	ifest Document No.	2. Page 1	Information in the shaded areas is not required by Federal law.
	3. Generator's Name and Mailing Address	JUAUUUU	1771194	4 ,		
	Plaza 2		DE4 20			
	1307 Central Ave, S					
i	4. Generator's Phane (408 241-8	770 Att	tn: Anthony Cu	rci		
1	5. Transporter 1 Company Name	6. U	5 EPA ID Number			
	All Chemical Dispos	a1, Inc. $ Q $	ALD 98249	2 3 9 9	Andrew Car South	
1	7. Transporter 2 Company Name		S EPA ID Number			
ļ		1.1				
İ	9: Designated Facility Name and Site Address	10. U	S EPA ID Number			
	Erickson, Inc. 255 Parr Blvd.					
Ì	Richmond, CA 94801	h la	10 10 10 19 14 16 16	3 9 2		
	11. US DOT Description (including Proper Ship			12. Containers	13. Total Quantity	14. Unit Wt/Vol
+	a Waste Empty Storage			No. Type	Godinny	
						P
	Non-RCRA Hazardous	Waste Solid		Oal T P	0500	
Ī	b ₋					
Į		•				
	C.					
ļ						
	d .					
-						
			an and the second s			
-						
-						
		and the second of the second o	<u> </u>		<u> </u>	and the second s
١	15. Special Handling Instructions and Addition		on Always we	ear hardhats w	hen work	ing around
	Keep away from sour U.S.T.'s 24 Hr. Cor	stact Name 1//	WY CURCI	& Phone 468	271	~8 <i>970</i>
	Site Address: 3896	Stevens Creek	Blvd. San Jos	se, CA Project	#34654	
	IA GENERATOR'S CERTIFICATION I have	y declare that the contents	of the consignment are fully	and accurately described a	ove by proper s	hipping name and are classified,
	packed, marked, and labeled, and are in	•			1	
	If I am a large quantity generator, I cer economically practicable and that I have	enterned the provinceble me	ethod of freatment, storage.	ar disposal currently avoid	DIE TO IME WAREN	minimizes the bresent duri torone
	threat to human health and the environment waste management method that is available	ent;OR, if Iam a small q	uantity generator, I have m	ade a good faith effort to	minimize my wa	ste generation and select the best
	Printed/Typed Name 1260 PLA 2	(A to 1	Signature	, ot		Month Day Ye
7	Jany J. Civici		Joseph J.	luce	1	06061
	17. Transporters Acknowledgement of Receip	Mis.	Signature 7		1	Month Day Ye
	(For All Chemical Dispo			2		00069
	18. Transporter 2 Acknowledgement of Receip Printed/Typed Name	et of Materials	Signature		1	Month Day Ye
i	renired/typed ridine					
•	19. Discrepancy Indication Space			-		
			The second second			
C i						
L	20. Facility Owner or Operator Certification of	of receipt of hazardous mat		est except as noted in Item	P .	Month Day Ye
T .	Printed/Typed Name		Signature SAn	•		0,510,6193
	WIVID BIN		PUE DIV		1 -	
		DO NO	OT WRITE BELOW	INIS LINE.		

San Jose Fire Department Four North Second Street Suite 1100

RECORD OF INSPECTION

TELEPHONE (408) 277-

		1	
FS	НМ	ILE	PR
		X	

File Number				
THE WALKS JAS	PAGE 1 OF Z			
Bus. Acct. No.	Bus. Start Date			
Sign H	124			

240-14 (REV. 7/91)

CALLE	San Jose,	CA 95113-1305	FS HM	X PR			AFFECT OF THE	M17.
	Street Number	Dir.	Street Name	Туре		Map Page	X Y Str	a. No. Cnty.
	3896	Control of	STEVENS CREE	K BLU	10	T Very To	· 如中 · · · · · · · · · · · · · · · · · ·	Plan Check No.
NEORMATION	Business Name					Business Pho	one	Plan Check No.
	FLAZA #			1-1, 4 1 14		Area Code	Emergency Phone Number	r
	Business Owners 1	Name (Last, First)	27-1602	51 256 B W	No TSI A TOP	A COUNTY	AND STATE OF	tion 4
BILLING		and the second	Physia Manua	Water and the	Туре	Area Code	Emergency Phone Numbe	
NFORMATION F NO	Street Number	Dir.	Street Name		.,,,,,,,,,,,,,,,,,,,,,,,,,,,,,,,,,,,,,,	103.11	Soll and the	
B/ACCT			State	7	ip Code			
NO.	City		State		p obse			
	LIBC NEPA	SIC Bldgs.	Mgt. Cmpix. Yr. Cons	st. Stories So	. Ft. Gr. Fir.	-1	FS LAST INSP.	DATE HM
BUILDING	UBC NFPA	SIC Biogs.	Migt. Gripix. 11. com					
NFORMATION	Sprnk. Stndpip	e 5 Yr. Test Date	Alarm 5 Yr. Test Date	Spec. Sys.	Assmbly. O.L.	ining	FS PERMIT EXP.	DATE HM
	Sprine. Suidpip	3 11. 163. 54.0						
	UG Tanks Tan	k Type Monitor AG	Tanks Toxic Ges Fl	am. Gas Gas M	fon. HMOC	HMMP	FS INSP/GEO	17.75
HAZ MAT	1 1 1 1 1 1 1 1 1 1 1 1 1 1 1 1 1 1 1 1	(\$54年76 日 主	4 3 1 1 1 1 2 1 4 1	ALER BURN BUT THE	- 1	37(93)	of the vot paths of the	27. 958
INFORMATION		spection	Completion Date	Employee/Co				
	5/6/93		. 18	007	8 8	5.1		
	7	SAFETY HAZARDS AND/OR PER	MITS REQUIRED:				in a idelations of	
		A Mark and Incompation of voter promise	MITS REQUIRED: see has disclosed that the following the California Code of Regulations.	permits are required and the California Health and	I/or that corrections are re Safety Code, or the San J	ose Municipal Code	ing violations of	
	the following provision	ins of little 19, little 24 or little 25 or	the Camorna Code of Regulations,					
	CODE SECTION	P/V		DESCRIPTION			APPR.	DATE
		☐ SERVICE	FIRE EXTINGUISHER	PROVIDE	NONCOMBUSTIBL	E TRASH CON	TAINER	
		□ NO EXTEN	NSION CORDS IN PLACE (OF PERMANENT	WIRING PROVID	E FIRE EXTING	UISHER	-
			OTHER VIOLATIONS AS	NOTED BELOW:	PC # 12	2/	-,	1
		W.O. 17	NK T	1 12	HAZ WASTE	NIN/FE-T	# 923447	91
CONT	RACTOR . AL	L CHEM DISPUSA	1	121		_		+
			CUMPE					
				5 5	TEVEN : (PE	EE ELUD		+
	TIME: 10	56						
	LEL Z	= 56		-H	- 11- Fu.		- w/+ 1= 1	1607
	02 4	F 2 1 6			TANK EXCA	THITCH FIL	LED W/ FINE -	
		TANK KEMI	VED TOT 11:10		EPOWN :	SHIUB.		
	+	THE		,	70 11	518157-14	O ON ESTO	T CF
UN	DERLYING 3	HAD A PED	DASH TINT - POSSI	ELY			DESTINED	
		T FROM INNK.			NORTH HAL			T
	IL BONSIST		, SOIL AND BOOK				POURACUT RE	EMAINING
	NO. SUL S	4	ED_AT_11.25		DODE IS	= TANK	POTTOWN	
-	SAMPLE	A OL DWOER IN	WATH PACE OF TH	AK. SPORTOR	ONE HOLE O	SA RYRE	STATUS: Z	HUL UM
HM	MP: DATE	REC'D:	DATE A	PPROVED:	TANK	PERIVIT	MAIUS.	E ^{SO} N
- 1			2 1 1 1 1 1 1 1 1 1 1 1 1 1 1 1 1 1 1 1	Section 1				SUP. APP
RE	PRINT THIS INFO							
111000			TE INTERVALS WITH	1 HOUR MIN	IMUM FOR INI	TIAL INSPE	CTION.	
FT - 17-387-7	03 20 F B - 7 S		O TH	71	- [3892]	10-1 W. W.		
CLASS		4 5 6 8	9 Tt TIME	4	to kind		NO FEE	
SOLID	<i>ii</i> : 6		1407	-/		TO SEE DIS	945- VALUE	
LIQUID		De Sai Sai	DATE	16/93		Sales and	0.20	
GAS		STATES LINE	200 7	ne l		OT REST FIRE	- COCUPAL	UT CORV
TOTAL	3 60 5	100	OCC.	VE-	1 2 2 2	- 4 8 1	OCCUPA	AT COPT
ORD	DER TO COMPLY:		and the second second second	tions immediately us	on receipt of this notice		1	1
As	such conditions are o	contrary to law, you are hereby	required to correct said condi	he conducted on or	after	days.	11.	4
An	inspection to determ	ine whether or not you have	complied with this notice will	CITATION to be issue	ed for the penalties or	1000	such violations.	
Fa	illure to comply with the	ne roregoing order by the date	of reinspection may cause a	C IAIION IO DE 1950	V	1/1	11///	1
X	1770		X. VALERIAN	CATUNAD	XIM	a Officer (Pienet	rel and -	240-14
Oc	ccupant		Inspecting Officer (Print Na	me, Assignment)	Inspectin	g Officer (Signatu	110)	(REV. 7/9

San Jose Fire Department Four North Second Street Suite 1100 San Jose, CA 9511,3-1305

RECORD OF INSPECTION

SUPPLEMENT
FS HM (B) PR

File	Number
, 34.25	ryabrar

PAGE 2 OF

Employee No. 00181

~	A Contract of the Contract of			
Street Number	Dir.	Street Name	Type	Bijliding Unit
3896	****	STEVENS CA	EEK	
NOTICE OF FIRE AND SA				
You are hereby notified that an				

owing violations of

CODE SECTION	P/V	WATE OIL TANK -	~	DESCRIF	TION				APPR	DAT
	7	ALL FIFING BY	0 ZC	semicolo	, ANO D	il-oser	05 MAZ	earco.		
	X	REMOCIE FILL PIPE	- <i>E</i> >T	ENEINS	unwer	Suicom	1: 10	LE		
	1	FILLE of BKG.	17 66	contra	t. TZ		<u> </u>			
		Car William								
		SOUL CAMCLE CO	LUCET	er Fran	TO UNCE	in the	-100	(F		
		ECONOTE FILE. B	11 W	50 1 25 M	CRE NI	15 FF (X1)	<u> </u>	" "	_	
	ļ	WATER AND COM	Fuel :	-F11	LID NET	Price	70 4	<u> </u>		a
		LEAKING.							:	*
		SOIL LAMPLE LEL						•		
		Spil. 6001513760. 1	FD	Jet Fr	حريرتهما المرقيع	9 1- 11kg	ac est a	113-1		
	}	SURMIT 2 COFIE FIRE DEFORTM	S EF	Sin A	WANTER	t preside	70			
		FEE DEFORTM	6: <i>~U</i>	<u> </u>	<u> </u>	<u> </u>	 			:
		LAFENDINK IN AN	16-75-5	DELINY	FROM	(1.71:E)	دنية ب	WZĘ _		
		PRINTOSAL IN FILIP	و معادرتو المعا	PORT FO	je cucijo	me cf (AR. JETT	:1 ? _		
	ļ		"		(
]						.			
	 									
	<u> </u>					. 4 4000	1			
									ļ	
	-					,	1			
	1					51W-300-2				
			TIME				100		NO FEE	
			DATE							
				Service and the						
			OCC. INIT.		15.50		Page 19	10.74		
		w. you are hereby required to correc	1. 1. 1. 1. 1. 1. 1. 1. 1. 1. 1. 1. 1. 1		A Comment of the Comm	7 6 6 6 6 6 6 6 6 6 6 6 6 6 6 6 6 6 6 6				
Proceedings of the Control of the Co	COMP A SON A SEC	r not you have complied with this no order before the date of such rainsp	# 2 Sec. 15 11	受力 かんか マー・・・・・・・・・・・・・・・・・・・・・・・・・・・・・・・・・・・・	Control of the Contro		law for auch	r violations.		
1960 A	inger Zug					9. 12. 63. 63. 63. 63. 63. 63. 63. 63. 63. 63	AND AND SEAL OF ASSISTANCE	CUPAÑT (OPY:	
学数为 进化。	Contraction of the Contraction o	31/32	si kusa 1865-an		, og gjærde. Hertografie					
Occupant		hspecting Office		<i>€,7u(+₁)</i> ame, Assignme	nt)	Aspecting	Officer (Sig	all L	(
	40 - Y - Y		rest of the contract	35x40 1 1 1 1 1 1 1		en in a service de la company	**************************************	240-14sun	n (RFV 11/89) }



All Chemical Disposal Inc.

945 Berryessa Road, Suite C-4 le San Jose, CA 95133

Tel: 408-453-1660 • Fax: 408-453-3087

CHAIN OF CUSTODY

5day TAT Mafrix: Soil SAMPLE SAMPLE DATE/TIME LOCATION **METHOD** ID FOR INFO WASTCOIL CONSTITUS TPH G JAN JUSE 5-693 NATIVE SOIC 0-1 11:30 From SCUM) COCY PBE 5-6-93 706 SAUJOR \mathcal{L} 12:00

CONTROL	NUMBER: 73921	
PROJECT	NUMBER: 34654	
SAMPLE (COLLECTOR: DAW	

COURTER: Monde 1435

DATE:_	576	-5	3
DATE:_	٧-	6-9	2

DATE:

Total Cont.

Environmental Laboratory (1094)

5 DAYS TURNAROUND

May 12, 1993

ChromaLab File No.: 0593061

Submission #:

9305000080

ALL CHEM DISPOSAL, INC.

(revised)

Attn: Dave

RE: Two soil samples for Oil & Grease analysis

SAN JOSE Project Name: Project Number: 34654

Date Sampled: May 6, 1993

Date Submitted: May 6, 1993

Date Analyzed: May 11, 1993

RESULTS:

Oil & Grease Sample (mg/Kg) I.D.

I1 01 N.D. N.D.

BLANK DETECTION LIMIT METHOD OF ANALYSIS N.D. 50

STD METHOD 5520 E & F

ChromaLab, Inc.

Carolyn M. House

Analyst

Eric Tam

Laboratory Director

CC

Environmental Laboratory (1094)

5 DAYS TURNAROUND

May 14, 1993

ChromaLab File No.: 0593061 Submission #: 9305000080

ALL CHEM DISPOSAL, INC.

(revised)

Attn: Dave

RE: Two soil samples for Diesel analysis

Project Name: SAN JOSE Project Number: 34654

Date Sampled: May 6, 1993
Date Extracted: May 12, 1993

Date Submitted: May 6, 1993 Date Analyzed: May 12, 1993

RESULTS:

Sample I.D. Diesel (mg/Kg)

0-1 I-1 N.D. N.D.

BLANK N.D.
SPIKE RECOVERY 89%
DUP SPIKE RECOVERY 91%
DETECTION LIMIT 1.0
METHOD OF ANALYSIS 3550/8015

ChromaLab, Inc.

Yiu Tam

Analytical Chemist

Eric Tam

Laboratory Director

Environmental Laboratory (1094)

5 DAYS TURNAROUND

May 13, 1993

ChromaLab File No.: 0593061 Submission #: | 9305000080

(Revised)

ALL CHEM DISPOSAL, INC.

Attn: Dave

Two soil samples for Gasoline and BTEX analysis RE:

Project Name: SAN JOSE Project Number: 34654

Date Sampled: May 6, 1993 Date Analyzed: May 7, 1993

Date Submitted: May 6, 1993

RESULTS:

Sample I.D.	Gasoline (mq/Kq)	Benzene (µg/Kg)	Toluene (µg/Kg)	Ethyl Benzene (µg/Kg)	Total Xylenes (µg/Kg)
O-1 I-1	N.D.	N.D.	N.D. N.D.	N.D.	N.D.
BLANK SPIKE RECOVERY DUP SPIKE RECOVERY DETECTION LIMIT METHOD OF ANALYSIS	N.D. 102% 1.0 5030/8015	N.D. 95% 102% 5.0 8020	N.D. 100% 87% 5.0 8020	N.D. 89% 91% 9.0 \$020	N.D. 88% 91% 5.0 8020

ChromaLab, Inc.

Billy #hach

Analytical Chemist

Eric Tam

Laboratory Director

CC

May 14, 1993

Environmental Laboratory (1094)

5 DAYS TURNAROUND

0593061

ChromaLab File #

(Revised)

ALL CHEM DISPOSAL, INC.	Attn: Dave	
Date Sampled: May 6, 1993 Date Submitted: May 6, 1993 Date of Analysis: May 13, 1993	Project No: 3465 Method of Analys Matrix: Soil Reporting_Det Li	is: EPA 8240 mit: 5.0 μg/Kg
Sample I.D.: I-1	Dilution Factor:	None
Compound	μα/Kα Sp	ike Recovery
CHLOROMETHANE	N.D.	
VINYL CHLORIDE	N.D.	
BROMOETHANE	N.D.	
CHLOROETHANE	N.D.	·
TRICHLOROFLUOROMETHANE	N.D.	
1,1-DICHLOROETHENE	N.D.	94% 90%
METHYLENE CHLORIDE	N.D.	
1,2-DICHLOROETHENE (TOTAL)	N.D.	
1,1-DICHLOROETHANE	N.D.	
CHLOROFORM	N.D.	
1,1,1-TRICHLOROETHANE	N.D.	
CARBON TETRACHLORIDE	N.D.	
BENZENE	N.D.	
1,2-DICHLOROETHANE	N.D.	
TRICHLOROETHENE	N.D.	85% 91%
1,2-DICHLOROPROPANE	N.D.	
BROMODICHLOROMETHANE	N.D.	
2-CHLOROETHYLVINYLETHER	N.D.	
TRANS-1, 3-DICHLOROPROPENE	N.D.	
TOLUENE	N.D.	
CIS-1,3-DICHLOROPROPENE	N.D.	
1,1,2-TRICHLOROETHANE	N.D.	
TETRACHLOROETHENE	N.D.	107% 100%
DIBROMOCHLOROMETHANE	N.D.	
DIDKOMOCUPOKOMETUWAE	N D	

ChromaLab, Inc.

CHLOROBENZENE

TOTAL XYLENES

1,1,2,2-TETRACHLOROETHANE

1,3-DICHLOROBENZENE

1,4-DICHLOROBENZENE 1,2-DICHLOROBENZENE

METHYL ETHYL KETONE

METHYL ISOBUTYL KETONE

ETHYLBENZENE

BROMOFORM

ACETONE

David Wintergrass Analytical Chemist Eric Tam Laboratory Director

106%

N.D.

N.D.

N.D.

N.D.

N.D. N.D.

N.D. N.D.

N.D.

N.D.

N.D.

Environmental Laboratory (1094)

5 DAYS TURNAROUND

May 14, 1993

ALL CHEM DISPOSAL, INC.

Project Name: SAN JOSE Date Sampled: May 6, 1993 Date Submitted: May 6, 1993 Date of Analysis: May 13, 1993

Sample I.D.: 0-1

ChromaLab File #

(Revised)

(Revised

Project No: 34654

Method of Analysis: EPA 8240

Matrix: Soil

Reporting Det Limit: 5.0 μ g/Kg

0593061

Dilution Factor: None

Compound	μg/Kg Sp:	ke Recovery
CHLOROMETHANE	N.D.	
VINYL CHLORIDE	N.D.	
BROMOETHANE	N.D.	
CHLOROETHANE	N.D.	
TRICHLOROFLUOROMETHANE	N.D.	
1,1-DICHLOROETHENE	N.D.	94% 90%
METHYLENE CHLORIDE	N.D.	
1,2-DICHLOROETHENE (TOTAL)	N.D.	
1,1-DICHLOROETHANE	N.D.	
CHLOROFORM	N.D.	
1,1,1-TRICHLOROETHANE	N.D.	
CARBON TETRACHLORIDE	N.D.	
BENZENE	N.D.	
1,2-DICHLOROETHANE	N.D.	
TRICHLOROETHENE	N.D.	85% 91%
1,2-DICHLOROPROPANE	N.D.	
BROMODICHLOROMETHANE	N.D.	
2-CHLOROETHYLVINYLETHER	N.D.	
TRANS-1,3-DICHLOROPROPENE	N.D.	
TOLUENE	N.D.	
CIS-1,3-DICHLOROPROPENE	N.D.	
1,1,2-TRICHLOROETHANE	N.D.	
TETRACHLOROETHENE	N.D.	107% 100%
DIBROMOCHLOROMETHANE	N.D.	
CHLOROBENZENE	N.D.	
ETHYLBENZENE	N.D.	
BROMOFORM	N.D.	
1,1,2,2-TETRACHLOROETHANE	N.D.	103% 106%
1,3-DICHLOROBENZENE	N.D.	
1,4-DICHLOROBENZENE	N.D.	
1,2-DICHLOROBENZENE	N.D.	
TOTAL XYLENES	N.D.	
ACETONE	N.D.	
METHYL ETHYL KETONE	N.D.	
METHYL ISOBUTYL KETONE	N.D.	
		

ChromaLab, Inc.

David Wintergrass Analytical Chemist Eric Tam

Laboratory Director

Environmental Laboratory (1094)

5 DAYS TURNAROUND

May 13, 1993

ChromaLab File No.: Submission #:

0593061 9305000080

ALL CHEM DISPOSAL, INC.

(Revised)

Attn: Dave

Two soil samples for LUFT (5) Metals analysis RE:

SAN JOSE Project Name: Project Number: 34654

Date Sampled: May 6, 1993

Date Submitted: May 6, 1993

Date Analyzed: May 11, 1993

RESULTS:

Sample	Cadmium	Chromium	Lead	Nickel	Zinc
I.D.	(mg/Kg)	(mg/Kg)	(mg/Kg)	(ng/Kg)	(mg/Kg)
0-1	N.D.	22	11	27	62
I-1		36	15	48	45
BLANK	N.D.	N.D.	N.D.	1.D.	N.D.
DETECTION LIMIT	0.05	0.50	0.50	0.50	0.50
METHOD OF	3050/	3050/	3050/	3050/	3050/
ANALYSIS	6010	6010	6010	6010	6010

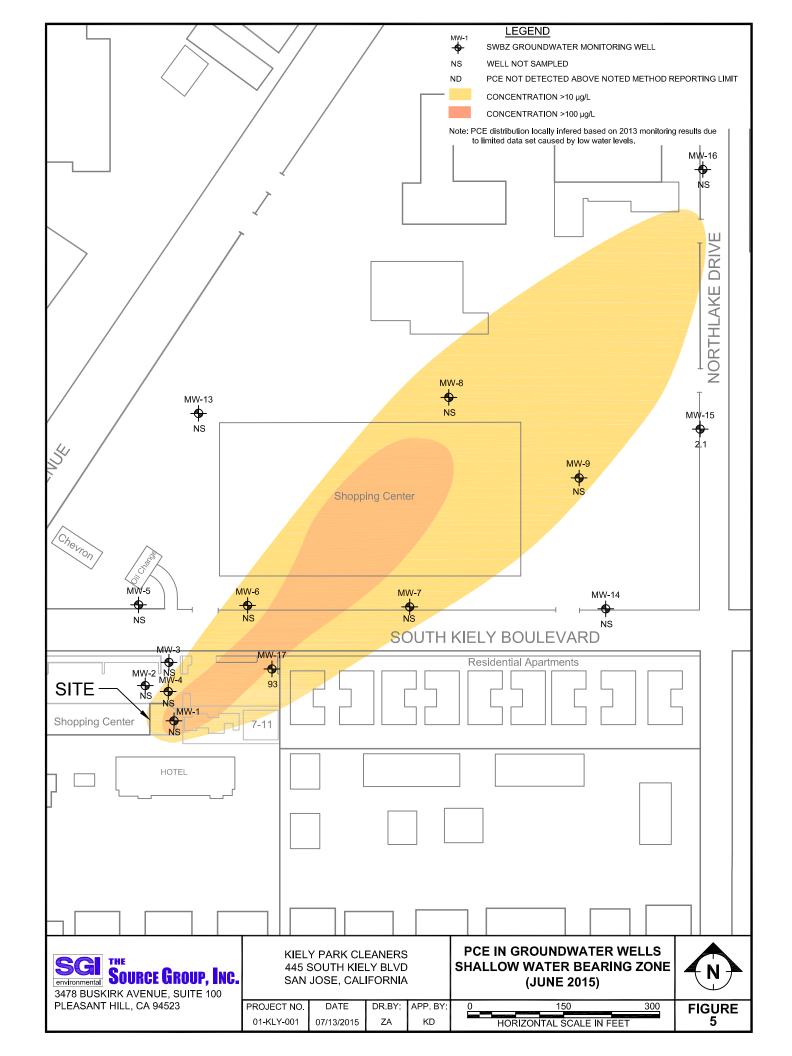
ChromaLab, Inc.

Réfaat A. Mankarious Inorganic Supervisor Eric Tam

Laboratory Director

CC

(408) 453-1660 Z ANTHONY CURCI 3896 STEVENS CREEK BOUL EVARD SAN JOSE, CA 95128 STEVENS CREEK BOULEVARD DAVE ESCOYER, CONTRACTOR LICENSE 599864 SAN JOSE, CA 95133 PROJECT 34654 02/23/93 FORMER FLEL ISLANDS. NO UNDERGROUND STORAGE TANKS CANOPY AREA 941 BERRYESSA ROAD, SUITE D 1000 GALLON VAULT \$50 GALLON WASTE OIL TANK BO GALLON SUMP/GREASE TRAP, UNDERGROUND PIPING TO THE VAULT 'n 80 GALLON SUMPYGREASE TRAP. UNDERGROUND PIPING TO THE VAULT SARATOGA Š ALL CHEMICAL DISPOSAL, INC.





Appendix F: TRC Staff and Environmental Professional Qualifications/Resumes



Glenn S. Young, PG, LEED AP

EDUCATION

M.S., Environmental Engineering, Purdue University, 1980

B.S., Environmental Engineering, Purdue University, 1974

PROFESSIONAL REGISTRATIONS/CERTIFICATIONS

Professional Geologist, California #6406

AREAS OF EXPERTISE

Mr. Glenn S. Young, PG, LEED AP, has program management and technical experience in the following general areas:

- Environmental Site Assessments, Phase I & Phase II
- Remedial Investigations and Site Characterization
- Vapor Intrusion and Soil Vapor Characterization
- Soil and Groundwater Remediation
- Brownfield Redevelopment
- Risk-Based Site Closures

REPRESENTATIVE EXPERIENCE

Mr. Young has over 25 years environmental consulting experience focusing on geologic and hydrogeologic characterization, risk management, and remediation for public, private, and governmental sector clients. He has a history of providing safe, timely, and fiscally responsible consulting services for contaminated soil, soil-vapor, and groundwater sites as well as geology, hydrology, hazardous materials, and water quality analyses for CEQA documents.

Mr. Young has managed a full range of environmental consulting projects, including large and small multi-disciplinary projects, planning, estimating, contract procurement, construction management, public outreach, and the negotiations with both clients, regulatory, and various resource agencies. Projects typically involve Brownfield redevelopment, infrastructure support, facility improvement and/or closures, firing ranges, dry cleaners, UST sites, park lands, and wetland restoration. Mr. Young has also served as Program Manager for several high profile As-Needed environmental consultation projects, including contracts for SFDPW, SFPUC, and Oakland Public Works. Recent peer review services have required significant strategic and timely discussion with a variety of stakeholders, responsible parties, resource agencies (Coastal Commission, USDFW, NOAA, CDFG, USCOE), as well as State and local regulators (DTSC and RWQCB).

The following are example projects for Mr. Young.



San Francisco As-Needed Risk Management Services, SFDPW, California.

As Program Manager for several "on-call" contract with the City of San Francisco Department of Public Works, Mr. Young has managed hazardous materials investigations for water distribution, roadway improvement, library, school, park, and redevelopment projects. He was instrumental in negotiating the cleanup approach with DTSC and successfully managed the Remedial Action at the former Sharp Park Rifle Range Project in Pacifica. Other projects completed on behalf of the SFDPW include, the Octavia Boulevard Improvement Project; hydrogeologic and water quality investigation at the Upper Islais Valley and the Westside Basin for SFPUC's Groundwater Protection Division; stormwater program consultation, habitat restoration, and UST investigations and closure for a dozen SFFD stations. Recent investigations include Maher characterizations for the Civic Center Plaza and proposed Office of the Chief Medical Examiner.

Georgia Pacific Mill Site, Fort Bragg, California

Peer review services to the City of Fort Bragg regarding the hazardous materials investigation, remedial, risk assessment, remediation, and redevelopment activities at the former Mill Site. This property is approximately 25 percent of the total land currently incorporated within the City of Fort Bragg. Mr. Young is also participating in regular stakeholder meetings as well as community workshops designed to inform the general public of findings and answer questions regarding the chemicals detected at the site and assist with certain CEQA studies and determinations.

Oakland As-Needed Environmental Services, Oakland, California.

Conducted the comprehensive records review, site investigation, and risk assessment of this former open pit mercury mining operation. City and neighborhood groups were preparing to build a tot-lot within the City park when they discovered the historical mercury mine operations. Mr. Young fast-tracked the investigation by coordinating with the USGS, DTSC, and San Mateo County to confirm that residual mercury impacts in soil, sediment, and ambient air posed no significant risk to the community. Investigation included air monitoring for volatile mercury at the tot-lot and proposed ball fields as well as participation in public meetings.

Stulsaft Park Mercury Mine, Redwood City, California.

Conducted the comprehensive records review, site investigation, and risk assessment of this former open pit mercury mining operation. City and neighborhood groups were preparing to build a tot-lot within the City park when they discovered the historical mercury mine operations. Mr. Young fast-tracked the investigation by coordinating with the USGS, DTSC, and San Mateo County to confirm that residual mercury impacts in soil, sediment, and ambient air posed no significant risk to the community. Investigation included air monitoring for volatile mercury at the tot-lot and proposed ball fields as well as participation in public meetings.



SPECIALIZED TRAINING

- 40-hour Safety Training Course (29 CFR 1910.120)
- 8-hour Hazardous Materials Supervisory Course
- Bay Area Training Trust (BATT) dormant



Appendix G: Environmental Professional Statement



DEFINITION OF ENVIRONMENTAL PROFESSIONAL AND RELEVANT EXPERIENCE THERETO PURSUANT TO 40 CFR 312

- (1) a person who possesses sufficient specific education, training, and experience necessary to exercise professional judgment to develop opinions and conclusions regarding conditions indicative of releases or threatened releases (see §312.1[c]) on, at, in, or to a property, sufficient to meet the objectives and performance factors in §312.20(e) and (f).
- (2) Such a person must: (i) hold a current Professional Engineer's or Professional Geologist's license or registration from a state, tribe, or U.S. territory (or the Commonwealth of Puerto Rico) and have the equivalent of 3 years of full-time relevant experience; or (ii) be licensed or certified by the federal government, a state, tribe, or U.S. territory (or the Commonwealth of Puerto Rico) to perform environmental inquiries as defined in §312.21 and have the equivalent of 3 years of full-time relevant experience; or (iii) have a Baccalaureate or higher degree from an accredited institution of higher education in a discipline of engineering or science and the equivalent of 5 years of full-time relevant experience; or (iv) have the equivalent of 10 years of full-time relevant experience.
- (3) An environmental professional should remain current in his or her field through participation in continuing education or other activities.
- (4) The definition of environmental professional provided above does not preempt state professional licensing or registration requirements such as those for a professional geologist, engineer, or site remediation professional. Before commencing work, a person should determine the applicability of state professional licensing or registration laws to the activities to be undertaken as part of the inquiry identified in §312.21(b).
- (5) A person who does not qualify as an environmental professional under the foregoing definition may assist in the conduct of all appropriate inquiries in accordance with this part if such person is under the supervision or responsible charge of a person meeting the definition of an environmental professional provided above when conducting such activities.

Relevant experience, as used in the definition of environmental professional in this section, means: participation in the performance of all appropriate inquiries investigations, environmental site assessments, or other site investigations that may include environmental analyses, investigations, and remediation which involve the understanding of surface and subsurface environmental conditions and the processes used to evaluate these conditions and for which professional judgment was used to develop opinions regarding conditions indicative of releases or threatened releases (see §312.1[c]) to the Site. TRC personnel resume(s) are included in **Appendix F**.

I declare that, to the best of my professional knowledge and belief, I meet the definition of environmental professional as defined in §312.10 of 40 CFR 312.

I have the specific qualifications based on education, training, and experience to assess a property of the nature, history, and setting of the subject property. I have developed and performed the all appropriate inquiries in conformance with the standards and practices set forth in 40 CFR Part 312.

Signature of			
Environmental	0 - 00		
Professional:	AL SI	Date: _1	1/3/2020
•	<i>D</i> 5		