# NEGATIVE CULTURAL RESOURCES SURVEY REPORT

for the

MONSERATE WINERY PROJECT, SAN DIEGO COUNTY, CALIFORNIA (PDS2018-MUP-74-16W1)

Lead Agency:

County of San Diego Planning & Development Services Contact: Donna Beddow 5510 Overland Ave, Suite 110 San Diego, California 92123

Prepared by:

Angela Pham, M.A, RPA and Micah J. Hale, Ph.D., RPA

**DUDEK** 

605 Third Street Encinitas, California 92024

Prepared for:

9755 Clairemont Mesa Boulevard, Suite 100 San Diego, California 92124

**MAY 2018** 

**REVISED APRIL 2019** 

**ENV. LOG NO. PDS 2018-ER-18-02-003** 



#### NATIONAL ARCHAEOLOGICAL DATA BASE INFORMATION

**Authors:** Angela Pham, M.A, RPA and Micah J. Hale, Ph.D., RPA

Firm: Dudek

**Client/Project Proponent:** RBF Consulting

**Report Date:** May 2018; Revised April 2019

Report Title: Negative Cultural Resources Survey Report for the Monserate

Winery Project, San Diego County, California (PDS2018-MUP-74-

16W1)

**Type of Study:** Cultural Resources Inventory


New Sites: None

**Updated Sites:** None

**USGS Quad:** Bansall 7.5-minute

**Acreage:** Approximately 0.89 acres

**Key Words:** Negative pedestrian survey; San Diego County, Fallbrook



### **DUDEK**

MAIN OFFICE 605 THIRD STREET ENCINITAS, CALIFORNIA 92024 T 760.942.5147 T 800.450.1818 F 760.632.0164

April 23, 2018

Steve Wragg RBF Consulting 9755 Clairemont Mesa Boulevard, Suite 100 San Diego, California 92124

> RE: Monserate Winery Project; Cultural Resources Survey Report - Negative Findings

Please be advised that a cultural resource survey has been conducted on the above referenced project. It has been determined that there are no cultural resources present within the project Area of Potential Effect (APE). The project has been plotted on the attached USGS 7.5 minute topographical map for your reference (Figure 1; Figure 2).

#### **PROJECT LOCATION**

County: San Diego

USGS 7.5' Quad: Bonsall, California,

Township: 9S & 10S, Range: 3W, Sections 3, 4, 33, and 34

**Address:** N/A

**Assessor Parcel Number(s)**: APN 107-240-16; 107-240-17, 107-240-51; 124-182-01; 124-

182-02; 124-330-04; 124-330-14; 124-330-15; 124-330-20

**UTM:** 481,589 mE/ 3,690,209 mN – (Northern location; NAD 83, Zone

11).

**Elevation:** Approximately 307 to 413 amsl.

Owner and Address: RBF Consulting

9755 Clairemont Mesa Boulevard, Suite 100

San Diego, California 92124

**Survey Type:** Intensive Pedestrian

**Date of Survey:** 3/23/2018 **Field Crew:** Micah Hale

**Native American Monitor:** Clint Linton (Red Tail Environmental)

#### PROJECT DESCRIPTION

The proposed Monserate Winery Project (project) site is located in the community of Fallbrook, California in northwestern San Diego County. The project site formerly supported the 18-hole Fallbrook Country Club and Golf Course. The golf course was originally constructed in the 1960's. All greens and fairways, along with all supporting structures, have since been removed (or demolished) prior to the proposed project initiation. The site lies approximately 1.5 miles north of State Route 76 (SR 76) and approximately 1.5 miles west of Interstate 15 (I-15).

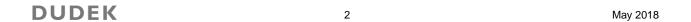
The project applicant is requesting County approval of a Major Use Permit modification to authorize a functioning winery with event areas on the subject site. The proposed buildings would total approximately 39,000 square feet (s.f.) (approximately 0.89 acres).

The main facility would include a large tasting room and several outdoor patios for use in serving wine tasting guests and members and to support accessory events held at the property.

Proposed Venue 1 would be located just to the southwest of the tasting room/restaurant building and would consist of the indoor production area (approximately 3,600 s.f.) with wine making facilities, bottle storage room, barrel room, crushing rooms, and a covered outdoor patio for ingress/egress and initial processing activities, as well as several offices, a break room, a laboratory, storage areas, and restroom. Separate bridal/groom suites (approximately 3,200 s.f.), each with lockers, restrooms, grooming areas, and patios for the bride and groom and their guests are also proposed. A central courtyard would separate the bridal/groom suites from the wine making facilities. A pavilion is also proposed adjacent to the courtyard for hosting of weddings or other events. Several additional offices, including two sales offices, and a lobby/reception area would also be accommodated within this structure.

Venue 2 would be located to the west side of the onsite drainage, west of the main facilities, and would consist of an approximately 3,400-square foot barn for holding events. A separate building is proposed just to the west of the barn that would offer restrooms, storage and other supporting uses. An open grassy area is proposed to the north of Venue 2 that could potentially be used for hosting periodic special events such as an art show or car show (e.g., combined with wine tasting events).

Venue 3 would be located to the northwest of the tasting room building and would offer bride/groom suits similar to those proposed for Venue 1. Separate bride and groom suites, each with a changing/grooming area, lockers, restrooms, janitor storage, and a patio are proposed for this venue. Additional restrooms would serve event guests. A central courtyard would separate the



bride/groom facilities and would serve to host scheduled events. A second building would adjoin the bride/groom suites to the south, along with the restrooms, for the hosting of events.

#### SURVEY DESCRIPTION

The intensive pedestrian field survey was conducted using standard archaeological procedures and techniques. The entire 116 acre project APE was surveyed. Ground visibility was good (75-90%) with little to no vegetation within the APE. The site is relatively flat, sloping gently from northwest to southeast. No artifacts, features or built environment resources were identified during the pedestrian field survey.

#### RECORDS SEARCH

With permission from the South Coastal Information Center (SCIC), Dudek conducted an in-house records search of SCIC data for the Project APE and a one mile radius buffer around the project. The records search identified thirty-six (36) previous studies that have been performed in the records search area. Of the thirty-six (36) previous studies, two (2) studies have covered a portion of the project APE (Caltrans 2001 and Michael Brandman Associates 2006). The records search did not identify previously recorded cultural resources that intersect the project APE; however, fifteen (15) cultural resources were identified within the one mile radius buffer. The fifteen (15) resources consist of two (2) prehistoric habitation sites, two (2) milling sites, three (3) prehistoric isolates, one (1) single family residence, and the Live Oak Park and eight (8) associated historic age structures (stone and mortar picnic tables, stairs, canals, and planters). No historic addresses are located within the project APE.

#### NATIVE AMERICAN CONSULTATION

Dudek requested NAHC search of its Sacred Lands File on April 20, 2018, for the Project APE. The NAHC results, received April 23, 2018, reported that no Native American cultural resources are located within the project APE or the surrounding one mile search buffer (Appendix A). The NAHC provided a contact list of Native American representatives for tribes that are traditionally affiliated with the project APE. Letters with a map and description of the planned Project were subsequently sent to these individuals and organizations on April 23, 2018, (Appendix A). Viejas responded on April 30, 2018 indicating that the area generally has cultural significance for the Kumeyaay and directed us to contact San Pasqual. Agua Caliente responded on April 30, 2018 by email that the project is not in their traditional use area. Pechanga responded on May 14, 2018, indicating that the area is within their ancestral territory and is interested in participating in the project. San Luis Rey Band of Mission Indians responded on May 29, 2018, indicating that the Tribe has information concerning Tribal Cultural Resources within the Project APE and

recommends the presence of a Luiseno Native American monitor during all ground disturbing activities. Any responses that are received hereafter will be forwarded to the County.

#### SUMMARY

This letter has provided the results of a cultural resources survey conducted for the Monserate Winery Project. The records search did not identify any previously recorded cultural resources that intersect the project APE. Based on the pedestrian survey and records search results no cultural resources will be impacted by the proposed project. No archaeological or Native monitoring is recommended for the project.

Should you have any questions relating to this report and its findings please contact me.

Respectfully Submitted,

Micah J. Hale, Ph.D., RPA

Archaeologist/Cultural Resource Practice Manager

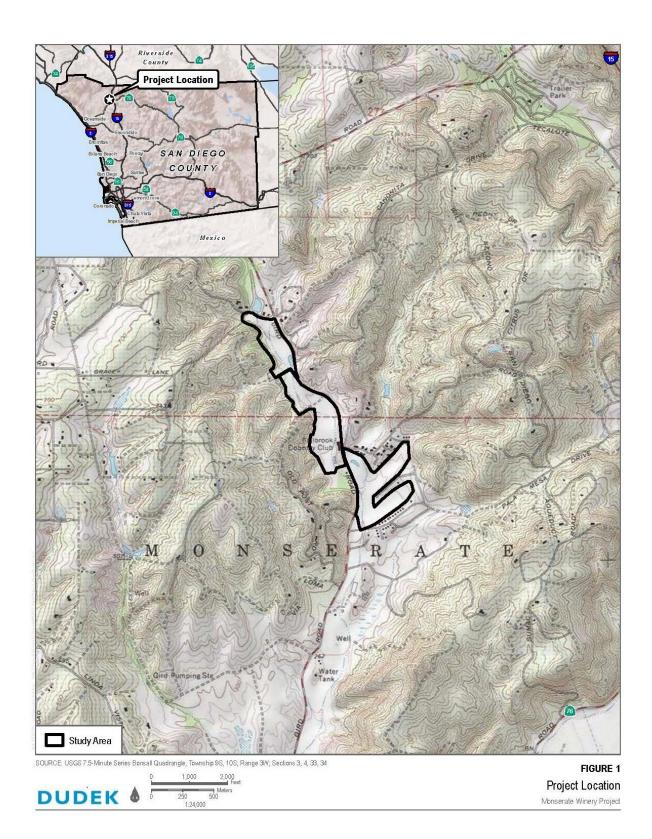
**DUDEK** 

cc: Angela Pham, Dudek

Att: Figure 1. Regional Map

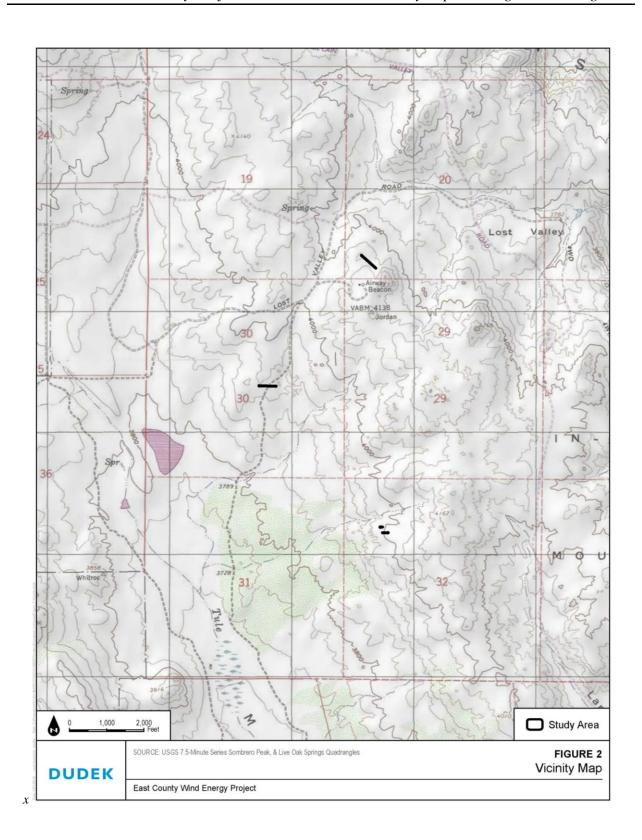
Figure 2. USGS Topographic Map

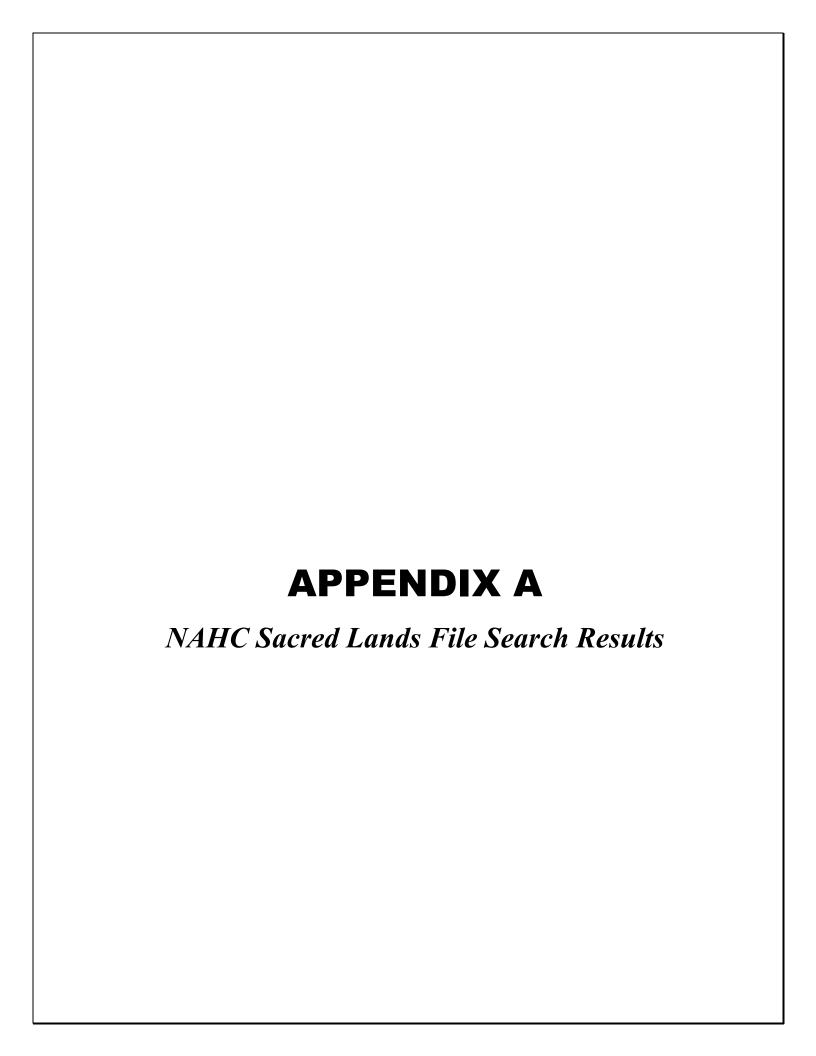
Appendix A: NAHC Sacred Lands File Search Results Appendix B: SCIC Records Search Confirmation RE:





RE:





**DUDEK** 

MAIN OFFICE 605 THIRD STREET ENCINITAS, CALIFORNIA 92024 T 760.942.5147 T 800.450.1818 F 760.632.0164

April 20, 2018

NAHC Staff Associate Government Program Analyst Native American Heritage Commission

Subject: NAHC Sacred Lands File Records Search Request for the Monserate Winery Project, San Diego County, California

Dear NAHC Staff,

The Monserate Winery Project is being proposed in the community of Fallbrook, San Diego County, California. The project applicant is requesting County approval of a Major Use Permit modification to authorize a functioning winery with event areas on the subject site. The proposed buildings would total approximately 116 acres. This area falls within the following PLSS area: Township 9S/ Range 3W - Sections 2,3,4,5,9,10,11,27,28,29,32,33,34, and 35; Bonsall, CA 1:24,000 USGS maps (Figure 1).

Dudek is requesting a NAHC search for any sacred sites or other Native American cultural resources that may fall within the proposed project location or a surrounding one-mile buffer. Please provide a Contact List with all Native American tribal representatives that may have traditional interests in this parcel or the surrounding search area. The results of this search can be faxed to 760-632-0164.

If you have any questions relating to this investigation, please contact me directly by email or phone.

Regards,

Angela Pham, M.A., RPA

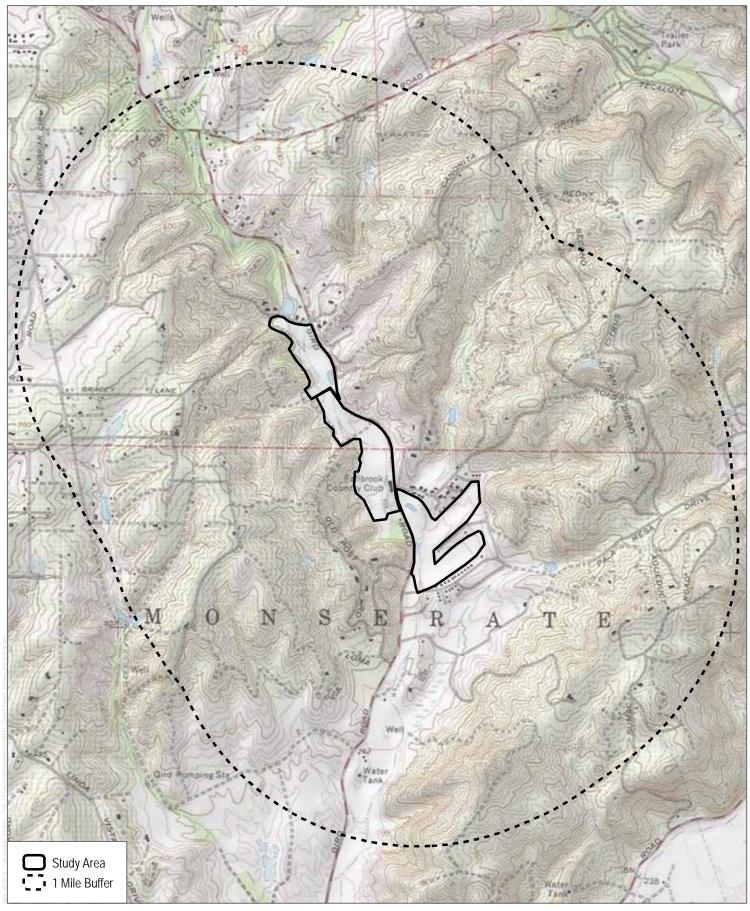
Archaeologist **DUDEK** 

Phone: (760) 942-3814 Cell: (760) 274-3056

Email: apham@dudek.com

**Attachments:** 

Figure 1. SLF Records Search Request Map



SOURCE: USGS 7.5-Minute Series Bonsall Quadrangle(s)
Township 9S, 10S; Range 3W; Sections 2, 3, 4, 5, 9, 10, 11, 27, 28, 29, 32, 33, 34, 35





FIGURE 1
Records Search Map
Monserate Winery Project

Agua Caliente Band of Cahuilla Indians

Jeff Grubbe, Chairperson 5401 Dinah Shore Drive Palm Springs, CA, 92264

Cahuilla Luiseno

Phone: (760) 699 - 6800 Fax: (760) 699-6919

Agua Caliente Band of Cahuilla Indians

Patricia Garcia-Plotkin, Director

5401 Dinah Shore Drive Cahuilla Palm Springs, CA, 92264 Luiseno Phone: (760) 699 - 6907

Fax: (760) 699-6924

ACBCI-THPO@aguacaliente.net

Barona Group of the Capitan Grande

Edwin Romero, Chairperson

1095 Barona Road Kumeyaay Lakeside, CA, 92040

Phone: (619) 443 - 6612 Fax: (619) 443-0681 cloyd@barona-nsn.gov

Campo Band of Mission Indians

Ralph Goff, Chairperson

36190 Church Road, Suite 1 Kumeyaay

Campo, CA, 91906 Phone: (619) 478 - 9046 Fax: (619) 478-5818 rgoff@campo-nsn.gov

Ewijaapaayp Tribal Office

Robert Pinto, Chairperson

4054 Willows Road Kumeyaay

Alpine, CA, 91901 Phone: (619) 445 - 6315

Fax: (619) 445-9126

wmicklin@leaningrock.net

Ewiiaapaayp Tribal Office

Michael Garcia, Vice Chairperson

4054 Willows Road Kumeyaay

Alpine, CA, 91901

Phone: (619) 445 - 6315 Fax: (619) 445-9126

michaelg@leaningrock.net

lipay Nation of Santa Ysabel

Clint Linton, Director of Cultural

Kumeyaay

Kumeyaay

Kumeyaay

Kumeyaay

Luiseno

Resources P.O. Box 507

Santa Ysabel, CA, 92070

Phone: (760) 803 - 5694 cjlinton73@aol.com

lipay Nation of Santa Ysabel

Virgil Perez, Chairperson

P.O. Box 130

Santa Ysabel, CA, 92070 Phone: (760) 765 - 0845

Fax: (760) 765-0320

Inaja Band of Mission Indians

Rebecca Osuna, Chairperson

2005 S. Escondido Blvd. Escondido, CA, 92025

Phone: (760) 737 - 7628 Fax: (760) 747-8568

Jamul Indian Village

Erica Pinto, Chairperson

P.O. Box 612

Jamul, CA, 91935

Phone: (619) 669 - 4785

Fax: (619) 669-4817 mohusky@jiv-nsn.gov

Kwaaymii Laguna Band of Mission Indians

Carmen Lucas,

P.O. Box 775 Kumeyaay

Pine Valley, CA, 91962 Phone: (619) 709 - 4207

La Jolla Band of Luiseno Indians

Thomas Rodriguez, Chairperson

22000 Highway 76

Pauma Valley, CA, 92061

Phone: (760) 742 - 3771

This list is current only as of the date of this document. Distribution of this list does not relieve any person of statutory responsibility as defined in Section 7050.5 of the Health and Safety Code, Section 5097.94 of the Public Resource Section 5097.98 of the Public Resources Code.

This list is only applicable for contacting local Native Americans with regard to cultural resources assessment for the proposed Monserate Winery Project, San Diego County.

#### La Posta Band of Mission Indians

Javaughn Miller, Tribal Administrator 8 Crestwood Road Boulevard, CA, 91905

Kumeyaay

Phone: (619) 478 - 2113 Fax: (619) 478-2125 jmiller@LPtribe.net

#### La Posta Band of Mission Indians

Gwendolyn Parada, Chairperson

8 Crestwood Road Kumeyaay Boulevard, CA, 91905

Phone: (619) 478 - 2113 Fax: (619) 478-2125 LP13boots@aol.com

#### Manzanita Band of Kumeyaay Nation

Angela Elliott Santos, Chairperson

P.Ö. Box 1302 Kumeyaay Boulevard, CA, 91905

Phone: (619) 766 - 4930 Fax: (619) 766-4957

#### Mesa Grande Band of Mission Indians

Mario Morales, Cultural Resources Representative

PMB 366 35008 Pala Temecula Kumeyaay

Rd.

Pala, CA, 92059

Phone: (760) 622 - 1336

#### Mesa Grande Band of Mission Indians

Virgil Oyos, Chairperson P.O Box 270

Santa Ysabel, CA, 92070 Phone: (760) 782 - 3818

Fax: (760) 782-9092 mesagrandeband@msn.com

Kumeyaay

#### Pala Band of Mission Indians

Shasta Gaughen, Tribal Historic

Preservation Officer

PMB 50, 35008 Pala Temecula

Cupeno

Luiseno

Luiseno

Luiseno

Luiseno

Rd.

Pala, CA, 92059

Phone: (760) 891 - 3515 Fax: (760) 742-3189 sgaughen@palatribe.com

## Pauma Band of Luiseno Indians - Pauma & Yuima Reservation

Temet Aguilar, Chairperson

P.O. Box 369

Pauma Valley, CA, 92061

Phone: (760) 742 - 1289 Fax: (760) 742-3422 bennaecalac@aol.com

#### Pechanga Band of Mission Indians

Mark Macarro, Chairperson

P.O. Box 1477

Temecula, CA, 92593 Phone: (951) 770 - 6000 Fax: (951) 695-1778

epreston@pechanga-nsn.gov

#### Pechanga Band of Mission Indians

Paul Macarro, Cultural Resources

Coordinator

P.O. Box 1477 Luiseno

Temecula, CA, 92593 Phone: (951) 770 - 6306 Fax: (951) 506-9491

## pmacarro@pechanga-nsn.gov

Rincon Band of Mission Indians

Jim McPherson, Tribal Historic

Preservation Officer

1 West Tribal Road

Valley Center, CA, 92082 Phone: (760) 749 - 1051

Phone: (760) 749 - 1051 Fax: (760) 749-5144 vwhipple@rincontribe.org

This list is current only as of the date of this document. Distribution of this list does not relieve any person of statutory responsibility as defined in Section 7050.5 of the Health and Safety Code, Section 5097.94 of the Public Resource Section 5097.98 of the Public Resource Code.

This list is only applicable for contacting local Native Americans with regard to cultural resources assessment for the proposed Monserate Winery Project, San Diego County.

#### Rincon Band of Mission Indians

Bo Mazzetti, Chairperson

1 West Tribal Road

Luiseno

Valley Center, CA, 92082 Phone: (760) 749 - 1051 Fax: (760) 749-5144

bomazzetti@aol.com

#### San Luis Rey Band of Mission Indians

San Luis Rey, Tribal Council

1889 Sunset Drive

Luiseno

Vista, CA, 92081

Phone: (760) 724 - 8505 Fax: (760) 724-2172

cjmojado@slrmissionindians.org

#### San Luis Rey Band of Mission Indians

1889 Sunset Drive

Luiseno

Kumeyaay

Vista, CA, 92081

Phone: (760) 724 - 8505 Fax: (760) 724-2172

cjmojado@slrmissionindians.org

#### San Pasqual Band of Mission Indians

John Flores, Environmental

Coordinator

P. O. Box 365 Kumeyaay

Valley Center, CA, 92082 Phone: (760) 749 - 3200 Fax: (760) 749-3876

johnf@sanpasqualtribe.org

#### San Pasqual Band of Mission Indians

Allen E. Lawson, Chairperson

P.O. Box 365

Valley Center, CA, 92082

Phone: (760) 749 - 3200 Fax: (760) 749-3876

allenl@sanpasqualtribe.org

### Soboba Band of Luiseno

Indians

Scott Cozart, Chairperson

P. O. Box 487 San Jacinto, CA, 92583

Phone: (951) 654 - 2765 Fax: (951) 654-4198

jontiveros@soboba-nsn.gov

### Soboba Band of Luiseno

Indians

Joseph Ontiveros, Cultural Resource Department

P.O. BOX 487 San Jacinto, CA, 92581

Phone: (951) 663 - 5279 Fax: (951) 654-4198

jontiveros@soboba-nsn.gov

### Soboba Band of Luiseno

Indians

Carrie Garcia, Cultural Resources

Manager

P. O. Box 487 Cahuilla San Jacinto, CA, 92583 Luiseno

Phone: (951) 654 - 2765 Fax: (951) 654-4198 carrieg@soboba-nsn.gov

## Sycuan Band of the Kumeyaay Nation

Cody J. Martinez, Chairperson

1 Kwaaypaay Court

El Cajon, CA, 92019

Phone: (619) 445 - 2613

Fax: (619) 445-1927 ssilva@sycuan-nsn.gov

## Sycuan Band of the Kumeyaay Nation

Lisa Haws, Cultural Resources

Manager

1 Kwaaypaay Court

El Cajon, CA, 92019 Phone: (619) 312 - 1935

Phone: (619) 312 - 1935 lhaws@sycuan-nsn.gov Kumeyaay

Kumeyaay

Cahuilla

Luiseno

Cahuilla

Luiseno

This list is current only as of the date of this document. Distribution of this list does not relieve any person of statutory responsibility as defined in Section 7050.5 of the Health and Safety Code, Section 5097.94 of the Public Resource Section 5097.98 of the Public Resource Code.

This list is only applicable for contacting local Native Americans with regard to cultural resources assessment for the proposed Monserate Winery Project, San Diego County.

#### Viejas Band of Kumeyaay Indians

Robert Welch, Chairperson 1 Viejas Grade Road Alpine, CA, 91901 Phone: (619) 445 - 3810

Fax: (619) 445-5337

Kumeyaay

#### Viejas Band of Kumeyaay Indians

jhagen@viejas-nsn.gov

Julie Hagen, 1 Viejas Grade Road Alpine, CA, 91901 Phone: (619) 445 - 3810 Fax: (619) 445-5337

jhagen@viejas-nsn.gov

Kumeyaay

This list is current only as of the date of this document. Distribution of this list does not relieve any person of statutory responsibility as defined in Section 7050.5 of the Health and Safety Code, Section 5097.94 of the Public Resource Section 5097.98 of the Public Resource Code.

This list is only applicable for contacting local Native Americans with regard to cultural resources assessment for the proposed Monserate Winery Project, San Diego County.

PROJ-2018-04/23/2018 09:59 AM 4 of 4 002218



April 23, 2018

Mr. Temet Aguilar, Chairperson Pauma & Yuima Reservation P.O. Box 369 Pauma Valley, CA 92061

Subject: Information Request for the Monserate Winery Project, Fallbrook, San Diego County, California

Dear Mr. Aguilar,

The Monserate Winery Project is being proposed in Fresno County, California. Planned work will be located from north of West Jeffrey Avenue and east of South Lake Avenue. This area falls within the following PLSS area: Township 18S/ Range 17E - Section 9; Westside and Harris Ranch, CA 1:24,000 USGS maps (Figure 1).

As part of the cultural resources study prepared for the proposed project, Dudek contacted the California Native American Heritage Commission (NAHC) to request a Sacred Lands File (SLF) search and a list of Native American individuals and/or tribal organizations who may have knowledge of cultural resources in or near the proposed project area. The NAHC emailed a response on April 23, 2018, which stated that the SLF search did not identify the presence of Native American cultural resources in the immediate project area.

The NAHC recommended that we contact you regarding your knowledge of the presence of cultural resources that may be impacted by this project. If you have any knowledge of cultural resources that may exist within or near the proposed project area, please contact me directly at (760) 479-4855 or at <a href="mailto:apham@dudek.com">apham@dudek.com</a> within 30 days of receipt of this letter.

Page 2

Respectfully,

Angela Pham, M.A., RPA

Archaeologist

**DUDEK** 

Phone: (760) 479-4855 Email:apham@dudek.com





April 23, 2018

Mr. Scott Cozart, Chairperson Soboba Band of Luiseno Indians P.O. Box 487 San Jacinto, CA 92583

Subject: Information Request for the Monserate Winery Project, Fallbrook, San Diego County, California

Dear Mr. Cozart,

The Monserate Winery Project is being proposed in Fresno County, California. Planned work will be located from north of West Jeffrey Avenue and east of South Lake Avenue. This area falls within the following PLSS area: Township 18S/ Range 17E - Section 9; Westside and Harris Ranch, CA 1:24,000 USGS maps (Figure 1).

As part of the cultural resources study prepared for the proposed project, Dudek contacted the California Native American Heritage Commission (NAHC) to request a Sacred Lands File (SLF) search and a list of Native American individuals and/or tribal organizations who may have knowledge of cultural resources in or near the proposed project area. The NAHC emailed a response on April 23, 2018, which stated that the SLF search did not identify the presence of Native American cultural resources in the immediate project area.

The NAHC recommended that we contact you regarding your knowledge of the presence of cultural resources that may be impacted by this project. If you have any knowledge of cultural resources that may exist within or near the proposed project area, please contact me directly at (760) 479-4855 or at apham@dudek.com within 30 days of receipt of this letter.

Page 2

Respectfully,

Angela Pham, M.A., RPA

Archaeologist

**DUDEK** 

Phone: (760) 479-4855 Email:apham@dudek.com





April 23, 2018

Mr. John Flores, Environmental Coordinator San Pasqual Band of Indians P.O. Box 365 Valley Center, CA 92082

Subject: Information Request for the Monserate Winery Project, Fallbrook, San Diego County, California

Dear Mr. Flores,

The Monserate Winery Project is being proposed in Fresno County, California. Planned work will be located from north of West Jeffrey Avenue and east of South Lake Avenue. This area falls within the following PLSS area: Township 18S/ Range 17E - Section 9; Westside and Harris Ranch, CA 1:24,000 USGS maps (Figure 1).

As part of the cultural resources study prepared for the proposed project, Dudek contacted the California Native American Heritage Commission (NAHC) to request a Sacred Lands File (SLF) search and a list of Native American individuals and/or tribal organizations who may have knowledge of cultural resources in or near the proposed project area. The NAHC emailed a response on April 23, 2018, which stated that the SLF search did not identify the presence of Native American cultural resources in the immediate project area.

The NAHC recommended that we contact you regarding your knowledge of the presence of cultural resources that may be impacted by this project. If you have any knowledge of cultural resources that may exist within or near the proposed project area, please contact me directly at (760) 479-4855 or at apham@dudek.com within 30 days of receipt of this letter.

Page 2

Respectfully,

Angela Pham, M.A., RPA

Archaeologist

**DUDEK** 

Phone: (760) 479-4855 Email:apham@dudek.com





April 23, 2018

Ms. Patricia Garcia, Tribal Historic Preservation Officer Agua Caliente Band of Cahuilla Indians 5401 Dinah Shore Drive Palm Springs, CA 92262

Subject: Information Request for the Monserate Winery Project, Fallbrook, San Diego County, California

Dear Ms. Garcia,

The Monserate Winery Project is being proposed in Fresno County, California. Planned work will be located from north of West Jeffrey Avenue and east of South Lake Avenue. This area falls within the following PLSS area: Township 18S/ Range 17E - Section 9; Westside and Harris Ranch, CA 1:24,000 USGS maps (Figure 1).

As part of the cultural resources study prepared for the proposed project, Dudek contacted the California Native American Heritage Commission (NAHC) to request a Sacred Lands File (SLF) search and a list of Native American individuals and/or tribal organizations who may have knowledge of cultural resources in or near the proposed project area. The NAHC emailed a response on April 23, 2018, which stated that the SLF search did not identify the presence of Native American cultural resources in the immediate project area.

The NAHC recommended that we contact you regarding your knowledge of the presence of cultural resources that may be impacted by this project. If you have any knowledge of cultural resources that may exist within or near the proposed project area, please contact me directly at (760) 479-4855 or at apham@dudek.com within 30 days of receipt of this letter.

Page 2

Respectfully,

Angela Pham, M.A., RPA

Archaeologist

**DUDEK** 

Phone: (760) 479-4855 Email:apham@dudek.com





April 23, 2018

Mr. Michael Garcia, Vice Chairperson Ewiiaapaayp Tribal Office 4054 Willows Road Alpine, CA 91901

Subject: Information Request for the Monserate Winery Project, Fallbrook, San Diego County, California

Dear Mr. Garcia,

The Monserate Winery Project is being proposed in Fresno County, California. Planned work will be located from north of West Jeffrey Avenue and east of South Lake Avenue. This area falls within the following PLSS area: Township 18S/ Range 17E - Section 9; Westside and Harris Ranch, CA 1:24,000 USGS maps (Figure 1).

As part of the cultural resources study prepared for the proposed project, Dudek contacted the California Native American Heritage Commission (NAHC) to request a Sacred Lands File (SLF) search and a list of Native American individuals and/or tribal organizations who may have knowledge of cultural resources in or near the proposed project area. The NAHC emailed a response on April 23, 2018, which stated that the SLF search did not identify the presence of Native American cultural resources in the immediate project area.

The NAHC recommended that we contact you regarding your knowledge of the presence of cultural resources that may be impacted by this project. If you have any knowledge of cultural resources that may exist within or near the proposed project area, please contact me directly at (760) 479-4855 or at apham@dudek.com within 30 days of receipt of this letter.

Page 2

Respectfully,

Angela Pham, M.A., RPA

Archaeologist

**DUDEK** 

Phone: (760) 479-4855 Email:apham@dudek.com





April 23, 2018

Ms. Carrie Garcia, Cultural Resources Manager Soboba Band of Luiseno Indians P.O. Box 487 San Jacinto, CA 92581

Subject: Information Request for the Monserate Winery Project, Fallbrook, San Diego County, California

Dear Ms. Garcia,

The Monserate Winery Project is being proposed in Fresno County, California. Planned work will be located from north of West Jeffrey Avenue and east of South Lake Avenue. This area falls within the following PLSS area: Township 18S/ Range 17E - Section 9; Westside and Harris Ranch, CA 1:24,000 USGS maps (Figure 1).

As part of the cultural resources study prepared for the proposed project, Dudek contacted the California Native American Heritage Commission (NAHC) to request a Sacred Lands File (SLF) search and a list of Native American individuals and/or tribal organizations who may have knowledge of cultural resources in or near the proposed project area. The NAHC emailed a response on April 23, 2018, which stated that the SLF search did not identify the presence of Native American cultural resources in the immediate project area.

The NAHC recommended that we contact you regarding your knowledge of the presence of cultural resources that may be impacted by this project. If you have any knowledge of cultural resources that may exist within or near the proposed project area, please contact me directly at (760) 479-4855 or at apham@dudek.com within 30 days of receipt of this letter.

Page 2

Respectfully,

Angela Pham, M.A., RPA

Archaeologist

**DUDEK** 

Phone: (760) 479-4855 Email:apham@dudek.com





April 23, 2018

Ms. Shasta Gaughen, Tribal Historic Preservation Officer Pala Band of Mission Indians 35008 Pala Temecula Rd. Pala, CA 92059

Subject: Information Request for the Monserate Winery Project, Fallbrook, San Diego County, California

Dear Ms. Gaughen,

The Monserate Winery Project is being proposed in Fresno County, California. Planned work will be located from north of West Jeffrey Avenue and east of South Lake Avenue. This area falls within the following PLSS area: Township 18S/ Range 17E - Section 9; Westside and Harris Ranch, CA 1:24,000 USGS maps (Figure 1).

As part of the cultural resources study prepared for the proposed project, Dudek contacted the California Native American Heritage Commission (NAHC) to request a Sacred Lands File (SLF) search and a list of Native American individuals and/or tribal organizations who may have knowledge of cultural resources in or near the proposed project area. The NAHC emailed a response on April 23, 2018, which stated that the SLF search did not identify the presence of Native American cultural resources in the immediate project area.

The NAHC recommended that we contact you regarding your knowledge of the presence of cultural resources that may be impacted by this project. If you have any knowledge of cultural resources that may exist within or near the proposed project area, please contact me directly at (760) 479-4855 or at apham@dudek.com within 30 days of receipt of this letter.

Page 2

Respectfully,

Angela Pham, M.A., RPA

Archaeologist

**DUDEK** 

Phone: (760) 479-4855 Email:apham@dudek.com





April 23, 2018

Mr. Ralph Goff, Chairperson Campo Band of Mission Indians 36190 Church Road, Suite 1 Campo, CA 91906

Subject: Information Request for the Monserate Winery Project, Fallbrook, San Diego County, California

Dear Mr. Goff,

The Monserate Winery Project is being proposed in Fresno County, California. Planned work will be located from north of West Jeffrey Avenue and east of South Lake Avenue. This area falls within the following PLSS area: Township 18S/ Range 17E - Section 9; Westside and Harris Ranch, CA 1:24,000 USGS maps (Figure 1).

As part of the cultural resources study prepared for the proposed project, Dudek contacted the California Native American Heritage Commission (NAHC) to request a Sacred Lands File (SLF) search and a list of Native American individuals and/or tribal organizations who may have knowledge of cultural resources in or near the proposed project area. The NAHC emailed a response on April 23, 2018, which stated that the SLF search did not identify the presence of Native American cultural resources in the immediate project area.

The NAHC recommended that we contact you regarding your knowledge of the presence of cultural resources that may be impacted by this project. If you have any knowledge of cultural resources that may exist within or near the proposed project area, please contact me directly at (760) 479-4855 or at apham@dudek.com within 30 days of receipt of this letter.

Page 2

Respectfully,

Angela Pham, M.A., RPA

Archaeologist

**DUDEK** 

Phone: (760) 479-4855 Email:apham@dudek.com





April 23, 2018

Mr. Jeff Grubbe, Chairperson Agua Caliente Band of Cahuilla Indians 5401 Dinah Shore Drive Palm Springs, CA 92262

Subject: Information Request for the Monserate Winery Project, Fallbrook, San Diego County, California

Dear Mr. Grubbe,

The Monserate Winery Project is being proposed in Fresno County, California. Planned work will be located from north of West Jeffrey Avenue and east of South Lake Avenue. This area falls within the following PLSS area: Township 18S/ Range 17E - Section 9; Westside and Harris Ranch, CA 1:24,000 USGS maps (Figure 1).

As part of the cultural resources study prepared for the proposed project, Dudek contacted the California Native American Heritage Commission (NAHC) to request a Sacred Lands File (SLF) search and a list of Native American individuals and/or tribal organizations who may have knowledge of cultural resources in or near the proposed project area. The NAHC emailed a response on April 23, 2018, which stated that the SLF search did not identify the presence of Native American cultural resources in the immediate project area.

The NAHC recommended that we contact you regarding your knowledge of the presence of cultural resources that may be impacted by this project. If you have any knowledge of cultural resources that may exist within or near the proposed project area, please contact me directly at (760) 479-4855 or at apham@dudek.com within 30 days of receipt of this letter.

Page 2

Respectfully,

Angela Pham, M.A., RPA

Archaeologist

**DUDEK** 

Phone: (760) 479-4855 Email:apham@dudek.com





April 23, 2018

Ms. Julie Hagen, Cultural Resources Viejas Band of Kumeyaay Indians P.O. Box 908 Alpine, CA 91903

Subject: Information Request for the Monserate Winery Project, Fallbrook, San Diego County, California

Dear Ms. Hagen,

The Monserate Winery Project is being proposed in Fresno County, California. Planned work will be located from north of West Jeffrey Avenue and east of South Lake Avenue. This area falls within the following PLSS area: Township 18S/ Range 17E - Section 9; Westside and Harris Ranch, CA 1:24,000 USGS maps (Figure 1).

As part of the cultural resources study prepared for the proposed project, Dudek contacted the California Native American Heritage Commission (NAHC) to request a Sacred Lands File (SLF) search and a list of Native American individuals and/or tribal organizations who may have knowledge of cultural resources in or near the proposed project area. The NAHC emailed a response on April 23, 2018, which stated that the SLF search did not identify the presence of Native American cultural resources in the immediate project area.

The NAHC recommended that we contact you regarding your knowledge of the presence of cultural resources that may be impacted by this project. If you have any knowledge of cultural resources that may exist within or near the proposed project area, please contact me directly at (760) 479-4855 or at apham@dudek.com within 30 days of receipt of this letter.

Page 2

Respectfully,

Angela Pham, M.A., RPA

Archaeologist

**DUDEK** 

Phone: (760) 479-4855 Email:apham@dudek.com





April 23, 2018

Ms. Lisa Haws, Cultural Resource Manager Sycuan Band of the Kumeyaay Nation 1 Kwaaypaay Court El Cajon, CA 92019

Subject: Information Request for the Monserate Winery Project, Fallbrook, San Diego County, California

Dear Ms. Haws,

The Monserate Winery Project is being proposed in Fresno County, California. Planned work will be located from north of West Jeffrey Avenue and east of South Lake Avenue. This area falls within the following PLSS area: Township 18S/ Range 17E - Section 9; Westside and Harris Ranch, CA 1:24,000 USGS maps (Figure 1).

As part of the cultural resources study prepared for the proposed project, Dudek contacted the California Native American Heritage Commission (NAHC) to request a Sacred Lands File (SLF) search and a list of Native American individuals and/or tribal organizations who may have knowledge of cultural resources in or near the proposed project area. The NAHC emailed a response on April 23, 2018, which stated that the SLF search did not identify the presence of Native American cultural resources in the immediate project area.

The NAHC recommended that we contact you regarding your knowledge of the presence of cultural resources that may be impacted by this project. If you have any knowledge of cultural resources that may exist within or near the proposed project area, please contact me directly at (760) 479-4855 or at apham@dudek.com within 30 days of receipt of this letter.

Page 2

Respectfully,

Angela Pham, M.A., RPA

Archaeologist

**DUDEK** 

Phone: (760) 479-4855 Email:apham@dudek.com





April 23, 2018

Mr. Allen E. Lawson, Chairperson San Pasqual Band of Mission Indians P.O. Box 365 Valley Center, CA 92082

Subject: Information Request for the Monserate Winery Project, Fallbrook, San Diego County, California

Dear Mr. Lawson,

The Monserate Winery Project is being proposed in Fresno County, California. Planned work will be located from north of West Jeffrey Avenue and east of South Lake Avenue. This area falls within the following PLSS area: Township 18S/ Range 17E - Section 9; Westside and Harris Ranch, CA 1:24,000 USGS maps (Figure 1).

As part of the cultural resources study prepared for the proposed project, Dudek contacted the California Native American Heritage Commission (NAHC) to request a Sacred Lands File (SLF) search and a list of Native American individuals and/or tribal organizations who may have knowledge of cultural resources in or near the proposed project area. The NAHC emailed a response on April 23, 2018, which stated that the SLF search did not identify the presence of Native American cultural resources in the immediate project area.

The NAHC recommended that we contact you regarding your knowledge of the presence of cultural resources that may be impacted by this project. If you have any knowledge of cultural resources that may exist within or near the proposed project area, please contact me directly at (760) 479-4855 or at apham@dudek.com within 30 days of receipt of this letter.

Page 2

Respectfully,

Angela Pham, M.A., RPA

Archaeologist

**DUDEK** 

Phone: (760) 479-4855 Email:apham@dudek.com





April 23, 2018

Ms. Carmen Lucas, Kwaaymii Laguna Band of Mission Indians P.O. Box 775 Pine Valley, CA 91962

Subject: Information Request for the Monserate Winery Project, Fallbrook, San Diego County, California

Dear Ms. Lucas,

The Monserate Winery Project is being proposed in Fresno County, California. Planned work will be located from north of West Jeffrey Avenue and east of South Lake Avenue. This area falls within the following PLSS area: Township 18S/ Range 17E - Section 9; Westside and Harris Ranch, CA 1:24,000 USGS maps (Figure 1).

As part of the cultural resources study prepared for the proposed project, Dudek contacted the California Native American Heritage Commission (NAHC) to request a Sacred Lands File (SLF) search and a list of Native American individuals and/or tribal organizations who may have knowledge of cultural resources in or near the proposed project area. The NAHC emailed a response on April 23, 2018, which stated that the SLF search did not identify the presence of Native American cultural resources in the immediate project area.

The NAHC recommended that we contact you regarding your knowledge of the presence of cultural resources that may be impacted by this project. If you have any knowledge of cultural resources that may exist within or near the proposed project area, please contact me directly at (760) 479-4855 or at apham@dudek.com within 30 days of receipt of this letter.

Page 2

Respectfully,

Angela Pham, M.A., RPA

Archaeologist

**DUDEK** 

Phone: (760) 479-4855 Email:apham@dudek.com





April 23, 2018

Mr. Mark Macarro, Chairperson Pechanga Band of Mission Indians P.O. Box 1477 Temecula, CA 92593

Subject: Information Request for the Monserate Winery Project, Fallbrook, San Diego County, California

Dear Mr. Macarro,

The Monserate Winery Project is being proposed in Fresno County, California. Planned work will be located from north of West Jeffrey Avenue and east of South Lake Avenue. This area falls within the following PLSS area: Township 18S/ Range 17E - Section 9; Westside and Harris Ranch, CA 1:24,000 USGS maps (Figure 1).

As part of the cultural resources study prepared for the proposed project, Dudek contacted the California Native American Heritage Commission (NAHC) to request a Sacred Lands File (SLF) search and a list of Native American individuals and/or tribal organizations who may have knowledge of cultural resources in or near the proposed project area. The NAHC emailed a response on April 23, 2018, which stated that the SLF search did not identify the presence of Native American cultural resources in the immediate project area.

The NAHC recommended that we contact you regarding your knowledge of the presence of cultural resources that may be impacted by this project. If you have any knowledge of cultural resources that may exist within or near the proposed project area, please contact me directly at (760) 479-4855 or at apham@dudek.com within 30 days of receipt of this letter.

Page 2

Respectfully,

Angela Pham, M.A., RPA

Archaeologist

**DUDEK** 

Phone: (760) 479-4855 Email:apham@dudek.com





April 23, 2018

Mr. Paul Macarro, Cultural Resources Manager Pechanga Band of Mission Indians P.O. Box 1477 Temecula, CA 92593

Subject: Information Request for the Monserate Winery Project, Fallbrook, San Diego County, California

Dear Mr. Macarro,

The Monserate Winery Project is being proposed in Fresno County, California. Planned work will be located from north of West Jeffrey Avenue and east of South Lake Avenue. This area falls within the following PLSS area: Township 18S/ Range 17E - Section 9; Westside and Harris Ranch, CA 1:24,000 USGS maps (Figure 1).

As part of the cultural resources study prepared for the proposed project, Dudek contacted the California Native American Heritage Commission (NAHC) to request a Sacred Lands File (SLF) search and a list of Native American individuals and/or tribal organizations who may have knowledge of cultural resources in or near the proposed project area. The NAHC emailed a response on April 23, 2018, which stated that the SLF search did not identify the presence of Native American cultural resources in the immediate project area.

The NAHC recommended that we contact you regarding your knowledge of the presence of cultural resources that may be impacted by this project. If you have any knowledge of cultural resources that may exist within or near the proposed project area, please contact me directly at (760) 479-4855 or at apham@dudek.com within 30 days of receipt of this letter.

Page 2

Respectfully,

Angela Pham, M.A., RPA

Archaeologist

**DUDEK** 

Phone: (760) 479-4855 Email:apham@dudek.com





April 23, 2018

Mr. Cody Martinez, Chairperson Sycuan Band of the Kumeyaay Nation 1 Kwaaypaay Court El Cajon, CA 92019

Subject: Information Request for the Monserate Winery Project, Fallbrook, San Diego County, California

Dear Mr. Martinez,

The Monserate Winery Project is being proposed in Fresno County, California. Planned work will be located from north of West Jeffrey Avenue and east of South Lake Avenue. This area falls within the following PLSS area: Township 18S/ Range 17E - Section 9; Westside and Harris Ranch, CA 1:24,000 USGS maps (Figure 1).

As part of the cultural resources study prepared for the proposed project, Dudek contacted the California Native American Heritage Commission (NAHC) to request a Sacred Lands File (SLF) search and a list of Native American individuals and/or tribal organizations who may have knowledge of cultural resources in or near the proposed project area. The NAHC emailed a response on April 23, 2018, which stated that the SLF search did not identify the presence of Native American cultural resources in the immediate project area.

The NAHC recommended that we contact you regarding your knowledge of the presence of cultural resources that may be impacted by this project. If you have any knowledge of cultural resources that may exist within or near the proposed project area, please contact me directly at (760) 479-4855 or at apham@dudek.com within 30 days of receipt of this letter.

Page 2

Respectfully,

Angela Pham, M.A., RPA

Archaeologist

**DUDEK** 

Phone: (760) 479-4855 Email:apham@dudek.com





April 23, 2018

Mr. Bo Mazzetti, Tribal Chairman Rincon Band of Mission Indians 1 W. Tribal Road Valley Center, CA 92082

Subject: Information Request for the Monserate Winery Project, Fallbrook, San Diego County, California

Dear Mr. Mazzetti,

The Monserate Winery Project is being proposed in Fresno County, California. Planned work will be located from north of West Jeffrey Avenue and east of South Lake Avenue. This area falls within the following PLSS area: Township 18S/ Range 17E - Section 9; Westside and Harris Ranch, CA 1:24,000 USGS maps (Figure 1).

As part of the cultural resources study prepared for the proposed project, Dudek contacted the California Native American Heritage Commission (NAHC) to request a Sacred Lands File (SLF) search and a list of Native American individuals and/or tribal organizations who may have knowledge of cultural resources in or near the proposed project area. The NAHC emailed a response on April 23, 2018, which stated that the SLF search did not identify the presence of Native American cultural resources in the immediate project area.

The NAHC recommended that we contact you regarding your knowledge of the presence of cultural resources that may be impacted by this project. If you have any knowledge of cultural resources that may exist within or near the proposed project area, please contact me directly at (760) 479-4855 or at apham@dudek.com within 30 days of receipt of this letter.

Page 2

Respectfully,

Angela Pham, M.A., RPA

Archaeologist

**DUDEK** 

Phone: (760) 479-4855 Email:apham@dudek.com





April 23, 2018

Mr. Jim McPherson, Tribal Historic Pres. Officer Rincon Band of Mission Indians 1 W. Tribal Road Valley Center, CA 92082

Subject: Information Request for the Monserate Winery Project, Fallbrook, San Diego County, California

Dear Mr. McPherson,

The Monserate Winery Project is being proposed in Fresno County, California. Planned work will be located from north of West Jeffrey Avenue and east of South Lake Avenue. This area falls within the following PLSS area: Township 18S/ Range 17E - Section 9; Westside and Harris Ranch, CA 1:24,000 USGS maps (Figure 1).

As part of the cultural resources study prepared for the proposed project, Dudek contacted the California Native American Heritage Commission (NAHC) to request a Sacred Lands File (SLF) search and a list of Native American individuals and/or tribal organizations who may have knowledge of cultural resources in or near the proposed project area. The NAHC emailed a response on April 23, 2018, which stated that the SLF search did not identify the presence of Native American cultural resources in the immediate project area.

The NAHC recommended that we contact you regarding your knowledge of the presence of cultural resources that may be impacted by this project. If you have any knowledge of cultural resources that may exist within or near the proposed project area, please contact me directly at (760) 479-4855 or at apham@dudek.com within 30 days of receipt of this letter.

Page 2

Respectfully,

Angela Pham, M.A., RPA

Archaeologist

**DUDEK** 

Phone: (760) 479-4855 Email:apham@dudek.com





April 23, 2018

Ms. Javaughn Miller, La Posta Band of Mission Indians 8 Crestwood Rd. Boulevard, CA 91905

Subject: Information Request for the Monserate Winery Project, Fallbrook, San Diego County, California

Dear Ms. Miller,

The Monserate Winery Project is being proposed in Fresno County, California. Planned work will be located from north of West Jeffrey Avenue and east of South Lake Avenue. This area falls within the following PLSS area: Township 18S/ Range 17E - Section 9; Westside and Harris Ranch, CA 1:24,000 USGS maps (Figure 1).

As part of the cultural resources study prepared for the proposed project, Dudek contacted the California Native American Heritage Commission (NAHC) to request a Sacred Lands File (SLF) search and a list of Native American individuals and/or tribal organizations who may have knowledge of cultural resources in or near the proposed project area. The NAHC emailed a response on April 23, 2018, which stated that the SLF search did not identify the presence of Native American cultural resources in the immediate project area.

The NAHC recommended that we contact you regarding your knowledge of the presence of cultural resources that may be impacted by this project. If you have any knowledge of cultural resources that may exist within or near the proposed project area, please contact me directly at (760) 479-4855 or at apham@dudek.com within 30 days of receipt of this letter.

Page 2

Respectfully,

Angela Pham, M.A., RPA

Archaeologist

**DUDEK** 

Phone: (760) 479-4855 Email:apham@dudek.com





April 23, 2018

Mr. Mario Morales, Cultural Resources Rep Mesa Grande Band of Mission Indians 35008 Pala Temecula Rd. #366 Pala, CA 92059

Subject: Information Request for the Monserate Winery Project, Fallbrook, San Diego County, California

Dear Mr. Morales,

The Monserate Winery Project is being proposed in Fresno County, California. Planned work will be located from north of West Jeffrey Avenue and east of South Lake Avenue. This area falls within the following PLSS area: Township 18S/ Range 17E - Section 9; Westside and Harris Ranch, CA 1:24,000 USGS maps (Figure 1).

As part of the cultural resources study prepared for the proposed project, Dudek contacted the California Native American Heritage Commission (NAHC) to request a Sacred Lands File (SLF) search and a list of Native American individuals and/or tribal organizations who may have knowledge of cultural resources in or near the proposed project area. The NAHC emailed a response on April 23, 2018, which stated that the SLF search did not identify the presence of Native American cultural resources in the immediate project area.

The NAHC recommended that we contact you regarding your knowledge of the presence of cultural resources that may be impacted by this project. If you have any knowledge of cultural resources that may exist within or near the proposed project area, please contact me directly at (760) 479-4855 or at apham@dudek.com within 30 days of receipt of this letter.

Page 2

Respectfully,

Angela Pham, M.A., RPA

Archaeologist

**DUDEK** 

Phone: (760) 479-4855 Email:apham@dudek.com





April 23, 2018

Mr. Joseph Ontiveros, Cultural Resource Department Soboba Band of Luiseno Indians P.O. Box 487 San Jacinto, CA 92581

Subject: Information Request for the Monserate Winery Project, Fallbrook, San Diego County, California

Dear Mr. Ontiveros,

The Monserate Winery Project is being proposed in Fresno County, California. Planned work will be located from north of West Jeffrey Avenue and east of South Lake Avenue. This area falls within the following PLSS area: Township 18S/ Range 17E - Section 9; Westside and Harris Ranch, CA 1:24,000 USGS maps (Figure 1).

As part of the cultural resources study prepared for the proposed project, Dudek contacted the California Native American Heritage Commission (NAHC) to request a Sacred Lands File (SLF) search and a list of Native American individuals and/or tribal organizations who may have knowledge of cultural resources in or near the proposed project area. The NAHC emailed a response on April 23, 2018, which stated that the SLF search did not identify the presence of Native American cultural resources in the immediate project area.

The NAHC recommended that we contact you regarding your knowledge of the presence of cultural resources that may be impacted by this project. If you have any knowledge of cultural resources that may exist within or near the proposed project area, please contact me directly at (760) 479-4855 or at apham@dudek.com within 30 days of receipt of this letter.

Page 2

Respectfully,

Angela Pham, M.A., RPA

Archaeologist

**DUDEK** 

Phone: (760) 479-4855 Email:apham@dudek.com





April 23, 2018

Ms. Rebecca Osuna, Chairman Inaja Band of Mission Indians 2005 S. Escondido Blvd. Escondido, CA 92025

Subject: Information Request for the Monserate Winery Project, Fallbrook, San Diego County, California

Dear Ms. Osuna,

The Monserate Winery Project is being proposed in Fresno County, California. Planned work will be located from north of West Jeffrey Avenue and east of South Lake Avenue. This area falls within the following PLSS area: Township 18S/ Range 17E - Section 9; Westside and Harris Ranch, CA 1:24,000 USGS maps (Figure 1).

As part of the cultural resources study prepared for the proposed project, Dudek contacted the California Native American Heritage Commission (NAHC) to request a Sacred Lands File (SLF) search and a list of Native American individuals and/or tribal organizations who may have knowledge of cultural resources in or near the proposed project area. The NAHC emailed a response on April 23, 2018, which stated that the SLF search did not identify the presence of Native American cultural resources in the immediate project area.

The NAHC recommended that we contact you regarding your knowledge of the presence of cultural resources that may be impacted by this project. If you have any knowledge of cultural resources that may exist within or near the proposed project area, please contact me directly at (760) 479-4855 or at apham@dudek.com within 30 days of receipt of this letter.

Page 2

Respectfully,

Angela Pham, M.A., RPA

Archaeologist

**DUDEK** 

Phone: (760) 479-4855 Email:apham@dudek.com





April 23, 2018

Mr. Virgil Oyos, Chairperson Mesa Grande Band of Mission Indians P.O. Box 270 Santa Ysabel, CA 92070

Subject: Information Request for the Monserate Winery Project, Fallbrook, San Diego County, California

Dear Mr. Oyos,

The Monserate Winery Project is being proposed in Fresno County, California. Planned work will be located from north of West Jeffrey Avenue and east of South Lake Avenue. This area falls within the following PLSS area: Township 18S/ Range 17E - Section 9; Westside and Harris Ranch, CA 1:24,000 USGS maps (Figure 1).

As part of the cultural resources study prepared for the proposed project, Dudek contacted the California Native American Heritage Commission (NAHC) to request a Sacred Lands File (SLF) search and a list of Native American individuals and/or tribal organizations who may have knowledge of cultural resources in or near the proposed project area. The NAHC emailed a response on April 23, 2018, which stated that the SLF search did not identify the presence of Native American cultural resources in the immediate project area.

The NAHC recommended that we contact you regarding your knowledge of the presence of cultural resources that may be impacted by this project. If you have any knowledge of cultural resources that may exist within or near the proposed project area, please contact me directly at (760) 479-4855 or at apham@dudek.com within 30 days of receipt of this letter.

Page 2

Respectfully,

Angela Pham, M.A., RPA

Archaeologist

**DUDEK** 

Phone: (760) 479-4855 Email:apham@dudek.com





April 23, 2018

Ms. Gwendolyn Parada, Chairperson La Posta Band of Mission Indians 8 Crestwood Rd. Boulevard, CA 91905

Subject: Information Request for the Monserate Winery Project, Fallbrook, San Diego County, California

Dear Ms. Parada,

The Monserate Winery Project is being proposed in Fresno County, California. Planned work will be located from north of West Jeffrey Avenue and east of South Lake Avenue. This area falls within the following PLSS area: Township 18S/ Range 17E - Section 9; Westside and Harris Ranch, CA 1:24,000 USGS maps (Figure 1).

As part of the cultural resources study prepared for the proposed project, Dudek contacted the California Native American Heritage Commission (NAHC) to request a Sacred Lands File (SLF) search and a list of Native American individuals and/or tribal organizations who may have knowledge of cultural resources in or near the proposed project area. The NAHC emailed a response on April 23, 2018, which stated that the SLF search did not identify the presence of Native American cultural resources in the immediate project area.

The NAHC recommended that we contact you regarding your knowledge of the presence of cultural resources that may be impacted by this project. If you have any knowledge of cultural resources that may exist within or near the proposed project area, please contact me directly at (760) 479-4855 or at apham@dudek.com within 30 days of receipt of this letter.

Page 2

Respectfully,

Angela Pham, M.A., RPA

Archaeologist

**DUDEK** 

Phone: (760) 479-4855 Email:apham@dudek.com





April 23, 2018

Mr. Virgil Perez, Chairperson Iipay Nation of Santa Ysabel P.O. Box 130 Santa Ysabel, CA 92070

Subject: Information Request for the Monserate Winery Project, Fallbrook, San Diego County, California

Dear Mr. Perez,

The Monserate Winery Project is being proposed in Fresno County, California. Planned work will be located from north of West Jeffrey Avenue and east of South Lake Avenue. This area falls within the following PLSS area: Township 18S/ Range 17E - Section 9; Westside and Harris Ranch, CA 1:24,000 USGS maps (Figure 1).

As part of the cultural resources study prepared for the proposed project, Dudek contacted the California Native American Heritage Commission (NAHC) to request a Sacred Lands File (SLF) search and a list of Native American individuals and/or tribal organizations who may have knowledge of cultural resources in or near the proposed project area. The NAHC emailed a response on April 23, 2018, which stated that the SLF search did not identify the presence of Native American cultural resources in the immediate project area.

The NAHC recommended that we contact you regarding your knowledge of the presence of cultural resources that may be impacted by this project. If you have any knowledge of cultural resources that may exist within or near the proposed project area, please contact me directly at (760) 479-4855 or at apham@dudek.com within 30 days of receipt of this letter.

Page 2

Respectfully,

Angela Pham, M.A., RPA

Archaeologist

**DUDEK** 

Phone: (760) 479-4855 Email:apham@dudek.com





April 23, 2018

Ms. Erica Pinto, Chairperson Jamul Indian Village P.O. Box 612 Jamul, CA 91935

Subject: Information Request for the Monserate Winery Project, Fallbrook, San Diego County, California

Dear Ms. Pinto,

The Monserate Winery Project is being proposed in Fresno County, California. Planned work will be located from north of West Jeffrey Avenue and east of South Lake Avenue. This area falls within the following PLSS area: Township 18S/ Range 17E - Section 9; Westside and Harris Ranch, CA 1:24,000 USGS maps (Figure 1).

As part of the cultural resources study prepared for the proposed project, Dudek contacted the California Native American Heritage Commission (NAHC) to request a Sacred Lands File (SLF) search and a list of Native American individuals and/or tribal organizations who may have knowledge of cultural resources in or near the proposed project area. The NAHC emailed a response on April 23, 2018, which stated that the SLF search did not identify the presence of Native American cultural resources in the immediate project area.

The NAHC recommended that we contact you regarding your knowledge of the presence of cultural resources that may be impacted by this project. If you have any knowledge of cultural resources that may exist within or near the proposed project area, please contact me directly at (760) 479-4855 or at <a href="mailto:apham@dudek.com">apham@dudek.com</a> within 30 days of receipt of this letter.

Page 2

Respectfully,

Angela Pham, M.A., RPA

Archaeologist

**DUDEK** 

Phone: (760) 479-4855 Email:apham@dudek.com





April 23, 2018

Mr. Robert Pinto, Sr., Chairperson Ewiaapaayp Tribal Office 4054 Willow Rd. Alpine, CA 91901

Subject: Information Request for the Monserate Winery Project, Fallbrook, San Diego County, California

Dear Mr. Pinto, Sr.,

The Monserate Winery Project is being proposed in Fresno County, California. Planned work will be located from north of West Jeffrey Avenue and east of South Lake Avenue. This area falls within the following PLSS area: Township 18S/ Range 17E - Section 9; Westside and Harris Ranch, CA 1:24,000 USGS maps (Figure 1).

As part of the cultural resources study prepared for the proposed project, Dudek contacted the California Native American Heritage Commission (NAHC) to request a Sacred Lands File (SLF) search and a list of Native American individuals and/or tribal organizations who may have knowledge of cultural resources in or near the proposed project area. The NAHC emailed a response on April 23, 2018, which stated that the SLF search did not identify the presence of Native American cultural resources in the immediate project area.

The NAHC recommended that we contact you regarding your knowledge of the presence of cultural resources that may be impacted by this project. If you have any knowledge of cultural resources that may exist within or near the proposed project area, please contact me directly at (760) 479-4855 or at apham@dudek.com within 30 days of receipt of this letter.

Page 2

Respectfully,

Angela Pham, M.A., RPA

Archaeologist

**DUDEK** 

Phone: (760) 479-4855 Email:apham@dudek.com





April 23, 2018

Mr. Thomas Rodrigues, Chairperson La Jolla Band of Mission Indians 22000 Highway 76 Pauma Valley, CA 92061

Subject: Information Request for the Monserate Winery Project, Fallbrook, San Diego County, California

Dear Mr. Rodrigues,

The Monserate Winery Project is being proposed in Fresno County, California. Planned work will be located from north of West Jeffrey Avenue and east of South Lake Avenue. This area falls within the following PLSS area: Township 18S/ Range 17E - Section 9; Westside and Harris Ranch, CA 1:24,000 USGS maps (Figure 1).

As part of the cultural resources study prepared for the proposed project, Dudek contacted the California Native American Heritage Commission (NAHC) to request a Sacred Lands File (SLF) search and a list of Native American individuals and/or tribal organizations who may have knowledge of cultural resources in or near the proposed project area. The NAHC emailed a response on April 23, 2018, which stated that the SLF search did not identify the presence of Native American cultural resources in the immediate project area.

The NAHC recommended that we contact you regarding your knowledge of the presence of cultural resources that may be impacted by this project. If you have any knowledge of cultural resources that may exist within or near the proposed project area, please contact me directly at (760) 479-4855 or at apham@dudek.com within 30 days of receipt of this letter.

Page 2

Respectfully,

Angela Pham, M.A., RPA

Archaeologist

**DUDEK** 

Phone: (760) 479-4855 Email:apham@dudek.com





April 23, 2018

Mr. Edwin (Thorpe) Romero, Chairperson Barona Group of the Capitan Grande 1095 Barona Road Lakeside, CA 92040

Subject: Information Request for the Monserate Winery Project, Fallbrook, San Diego County, California

Dear Mr. Romero,

The Monserate Winery Project is being proposed in Fresno County, California. Planned work will be located from north of West Jeffrey Avenue and east of South Lake Avenue. This area falls within the following PLSS area: Township 18S/ Range 17E - Section 9; Westside and Harris Ranch, CA 1:24,000 USGS maps (Figure 1).

As part of the cultural resources study prepared for the proposed project, Dudek contacted the California Native American Heritage Commission (NAHC) to request a Sacred Lands File (SLF) search and a list of Native American individuals and/or tribal organizations who may have knowledge of cultural resources in or near the proposed project area. The NAHC emailed a response on April 23, 2018, which stated that the SLF search did not identify the presence of Native American cultural resources in the immediate project area.

The NAHC recommended that we contact you regarding your knowledge of the presence of cultural resources that may be impacted by this project. If you have any knowledge of cultural resources that may exist within or near the proposed project area, please contact me directly at (760) 479-4855 or at apham@dudek.com within 30 days of receipt of this letter.

Page 2

Respectfully,

Angela Pham, M.A., RPA

Archaeologist

**DUDEK** 

Phone: (760) 479-4855 Email:apham@dudek.com





April 23, 2018

Ms. Angela Elliott Santos, Chairperson Manzanita Band of Kumeyaay Nation P.O. Box 1302 Boulevard, CA 91905

Subject: Information Request for the Monserate Winery Project, Fallbrook, San Diego County, California

Dear Ms. Santos,

The Monserate Winery Project is being proposed in Fresno County, California. Planned work will be located from north of West Jeffrey Avenue and east of South Lake Avenue. This area falls within the following PLSS area: Township 18S/ Range 17E - Section 9; Westside and Harris Ranch, CA 1:24,000 USGS maps (Figure 1).

As part of the cultural resources study prepared for the proposed project, Dudek contacted the California Native American Heritage Commission (NAHC) to request a Sacred Lands File (SLF) search and a list of Native American individuals and/or tribal organizations who may have knowledge of cultural resources in or near the proposed project area. The NAHC emailed a response on April 23, 2018, which stated that the SLF search did not identify the presence of Native American cultural resources in the immediate project area.

The NAHC recommended that we contact you regarding your knowledge of the presence of cultural resources that may be impacted by this project. If you have any knowledge of cultural resources that may exist within or near the proposed project area, please contact me directly at (760) 479-4855 or at apham@dudek.com within 30 days of receipt of this letter.

Page 2

Respectfully,

Angela Pham, M.A., RPA

Archaeologist

**DUDEK** 

Phone: (760) 479-4855 Email:apham@dudek.com





April 23, 2018

Mr. Robert Welch, Sr., Chairperson Viejas Band of Kumeyaay Indians 1 Viejas Grade Rd. Alpine, CA 91901

Subject: Information Request for the Monserate Winery Project, Fallbrook, San Diego County, California

Dear Mr. Welch, Sr.,

The Monserate Winery Project is being proposed in Fresno County, California. Planned work will be located from north of West Jeffrey Avenue and east of South Lake Avenue. This area falls within the following PLSS area: Township 18S/ Range 17E - Section 9; Westside and Harris Ranch, CA 1:24,000 USGS maps (Figure 1).

As part of the cultural resources study prepared for the proposed project, Dudek contacted the California Native American Heritage Commission (NAHC) to request a Sacred Lands File (SLF) search and a list of Native American individuals and/or tribal organizations who may have knowledge of cultural resources in or near the proposed project area. The NAHC emailed a response on April 23, 2018, which stated that the SLF search did not identify the presence of Native American cultural resources in the immediate project area.

The NAHC recommended that we contact you regarding your knowledge of the presence of cultural resources that may be impacted by this project. If you have any knowledge of cultural resources that may exist within or near the proposed project area, please contact me directly at (760) 479-4855 or at apham@dudek.com within 30 days of receipt of this letter.

Page 2

Respectfully,

Angela Pham, M.A., RPA

Archaeologist

**DUDEK** 

Phone: (760) 479-4855 Email:apham@dudek.com





April 23, 2018

Cultural Department , San Luis Rey Band of Mission Indians 1889 Sunset Dr. Vista, CA 92081

Subject: Information Request for the Monserate Winery Project, Fallbrook, San Diego County, California

Dear Cultural Department,

The Monserate Winery Project is being proposed in Fresno County, California. Planned work will be located from north of West Jeffrey Avenue and east of South Lake Avenue. This area falls within the following PLSS area: Township 18S/ Range 17E - Section 9; Westside and Harris Ranch, CA 1:24,000 USGS maps (Figure 1).

As part of the cultural resources study prepared for the proposed project, Dudek contacted the California Native American Heritage Commission (NAHC) to request a Sacred Lands File (SLF) search and a list of Native American individuals and/or tribal organizations who may have knowledge of cultural resources in or near the proposed project area. The NAHC emailed a response on April 23, 2018, which stated that the SLF search did not identify the presence of Native American cultural resources in the immediate project area.

The NAHC recommended that we contact you regarding your knowledge of the presence of cultural resources that may be impacted by this project. If you have any knowledge of cultural resources that may exist within or near the proposed project area, please contact me directly at (760) 479-4855 or at apham@dudek.com within 30 days of receipt of this letter.

Page 2

Respectfully,

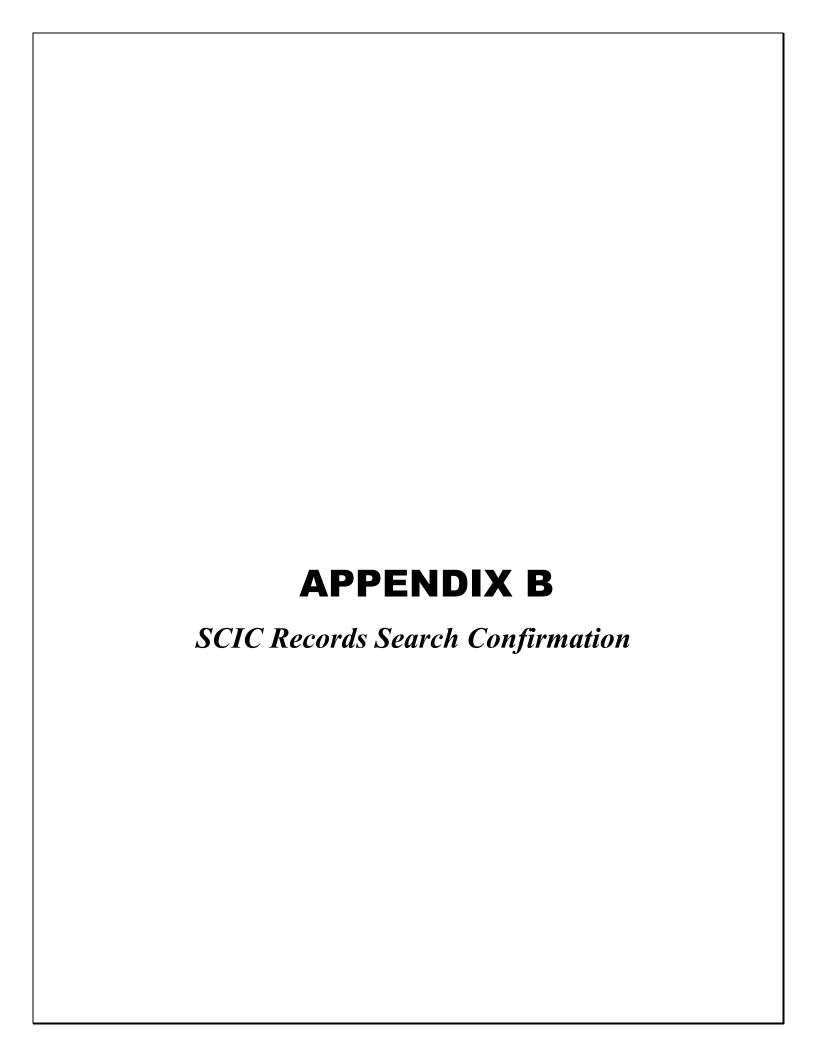
Angela Pham, M.A., RPA

Archaeologist

**DUDEK** 

Phone: (760) 479-4855 Email:apham@dudek.com







MAIN OFFICE 605 THIRD STREET ENCINITAS, CALIFORNIA 92024 T 760.942.5147 T 800.450.1818 F 760.632.0164

# CALIFORNIA HISTORICAL RESOURCES INFORMATION SYSTEM RECORDS SEARCH

# Performed by Dudek with Permission from SCIC

**Company Representative:** 

Date Processed: 3/22/2018

**Project Identification: Monserate Winery Project** 

Search Radius: one-mile

Historical Resources: YES

Trinomial and Primary site maps have been reviewed. All sites within the project boundaries and the specified radius of the project area have been plotted. Copies of the site record forms have been included for all recorded sites.

### **Previous Survey Report Boundaries:**

YES

Project boundary maps have been reviewed. National Archaeological Database (NADB) citations for reports within the project boundaries and within the specified radius of the project area have been included.

### Historic Addresses: YES

A map and database of historic properties (formerly Geofinder) has been included.

# Historic Maps: YES

The historic maps on file at the South Coastal Information Center have been reviewed, and copies have been included.

Summary of CHRIS IC Records Search Elements			
RUSH:	No		
Spatial Features:	50		
PDFs:	Yes		
PDF Pages:	100		

Dudek has retained a subscription to data held at the South Coastal Information Center (SCIC) for San Diego County. As part of this subscription, Dudek is approved to perform records searches for this area.

