
# Appendix E

Hazards and Hazardous Materials



# 3917 Long Beach Boulevard EIR

## Hazardous Materials Technical Study

prepared for

#### **Long Beach Development Services**

411 West Ocean Boulevard Long Beach, California, 90802 Christopher Ira Koontz, AICP

prepared by

### Rincon Consultants, Inc.

250 East 1<sup>st</sup> Street, Suite 1400 Los Angeles, California 90012

February 2020





February 19, 2020 Project 19-08656

Christopher Ira Koontz, AICP Planning Bureau Manager Long Beach Development Services 411 West Ocean Blvd., 3rd Floor Long Beach, California 90802

Subject:

**Hazardous Materials Technical Study** 

3917 Long Beach Boulevard Long Beach, California

Dear Mr. Koontz:

This report presents the findings of a Hazardous Materials Technical Study completed by Rincon Consultants, Inc. for the property located at 3917 Long Beach Boulevard in Long Beach, California (subject property). This technical study was performed in accordance with our revised proposal dated October 18, 2019. The accompanying report presents our findings and provides an opinion as to the presence of Environmental Conditions with the potential to impact the proposed project.

Thank you for selecting Rincon for this project. If you have any questions, or if we can be of any future assistance, please contact us.

Sincerely,

Rincon Consultants, Inc.

Meghan Hearne

Environmental Scientist/Project Manager

Walt Hamann, PG, CEG, CHG

Vice President, Environmental Services

CERTIFIED
ENGINEERING
GEOLOGIST
OF CALIFORNIA

No. EG 1635

Rincon Consultants, Inc. 250 East 1st Street, Suite 1400 Los Angeles, California 90012

213 788 4842 OFFICE AND FAX
info@rinconconsultants.com
www.rinconconsultants.com

## **Table of Contents**

1	Introduction				
	1.1	Purpose			
	1.2	Scope of Services			
	1.3	Significant Assumptions, Limitations, Deviations, Exceptions, Special Terms, and Conditions	2		
	1.4	Project Description	2		
	1.5	Site Description	2		
2	Records Review				
	2.1	Physical Setting Sources	4		
	2.2	Standard Environmental Record Sources	4		
	2.3	Additional Environmental Record Sources	8		
	2.4	Asbestos, Lead, and Mold Investigations	9		
	2.5	Review of State of California Division of Oil, Gas, and Geothermal Resources Records	11		
	2.6	Review of National Pipeline Mapping System Records	11		
	2.7	Review of California Statewide PFAS Investigation	11		
	2.8	Known or Suspect Contaminated Release Sites with Potential Vapor Migration	12		
	2.9	Historical Use Information on the Property and the Adjoining Properties	12		
3	Interviews				
	3.1	Interview with Site Manager	16		
	3.2	Interviews with Occupants	16		
	3.3	Interviews with Local Government Officials	16		
	3.4	Interviews with Others	16		
4	Site Reconnaissance				
	4.1	Methodology and Limiting Conditions	17		
	4.2	Current Use of the Property and Adjacent Properties	17		
	4.3	Past Use of the Property and Adjacent Properties	17		
	4.4	Current or Past Uses in the Surrounding Areas	17		
	4.5	Geologic, Hydrogeologic, Hydrologic, and Topographic Conditions	17		
	4.6	General Description of Structures	18		
	4.7	Roads	18		
	4.8	Potable Water Supply	18		
	4.9	Sewage Disposal System	18		
	4.10	Interior and/or Exterior Observations	18		
5	Findi	ngs and Oninions	20		

## Long Beach Development Services 3917 Long Beach Boulevard EIR

6	Conclusions and Recommendations				
7	7 References				
Tab	les				
Table	e 1 EDR Listing Summary of Select Sites Within One-Eighth Mile of the Subject Property	6			
Table	2 Summary of Hazardous Material Findings	20			
Figu	ıres				
Figur	re 1 Vicinity Map				
Figur	re 2 Site Map				
Figur	re 3 Adjacent Land Use Map				

## **Appendices**

Figures 4 -5

Appendix A Asbestos, Lead, and Fungal Investigation Reports

Regulatory Records Search Appendix B

Site Photographs

Appendix C Historical Research Documentation

## 1 Introduction

It is our understanding that the proposed project involves demolition of the onsite, city-owned Fire Station No. 9 located at 3917 Long Beach Boulevard in Long Beach, California (subject property, Figures 1 and 2). The project will also include the installation of a temporary/modular structure that would operate onsite for approximately five years.

The following sections present our findings and provide our opinion as to the presence of Environmental Conditions with the potential to impact the project.

## 1.1 Purpose

The City of Long Beach Development Services has requested this Hazardous Materials Technical Study (Study) and will use the information for the purposes of evaluating the subject property for redevelopment. The purpose of this Study is to provide a preliminary evaluation of the potential for environmental effects from hazardous materials and hazardous wastes for the project as a result of past or current activities in the area. Our report documents properties of potential environmental concern within the project area and vicinity, which have or may have been impacted by hazardous materials or wastes and identifies environmental concerns that have the potential to impact the demolition or construction of the proposed project.

## 1.2 Scope of Services

The scope of services conducted during this Study is outlined below:

- Performed a reconnaissance of the subject property to identify obvious indicators of the existence of hazardous materials.
- Observed adjacent or nearby properties from public thoroughfares in an attempt to see if such properties are likely to use, store, generate, or dispose of hazardous materials.
- Obtained and reviewed an environmental records database search to obtain information about the potential for hazardous materials to exist at the subject property or at properties located in the vicinity of the subject property.
- Reviewed online files for the subject property and immediately adjacent properties as identified in the database report, as applicable.
- Reviewed the current United States Geological Survey (USGS) topographic map to obtain information about the subject property and regional topography and uses of the subject property and surrounding sites.
- Reviewed additional pertinent record sources (e.g., California Division of Oil, Gas, and Geothermal Resources records, online databases of hazardous substance release sites), as necessary, to identify the presence of Recognized Environmental Conditions (RECs) at the subject property.
- Reviewed the California Regional Water Quality Control Board (RWQCB) 2019 statewide polyfluoroalkyl substances (PFAS) Investigation online Public Map Viewer regarding current PFAS orders at any facilities located in the vicinity of the subject property.

#### 3917 Long Beach Boulevard EIR

 Reviewed reasonably ascertainable historical resources (e.g., aerial photographs, topographic maps, city directories) to assess the historical land use of the subject property and adjacent properties.

# 1.3 Significant Assumptions, Limitations, Deviations, Exceptions, Special Terms, and Conditions

This work is intended to adhere to good commercial, customary, and generally accepted environmental investigation practices for similar investigations conducted at this time and in this geographic area. No guarantee or warranties, expressed or implied, are provided. The findings and opinions conveyed in this report are based on findings derived from a site reconnaissance, review of an environmental database report and specified regulatory records and historical sources. This report is not intended as a comprehensive site characterization and should not be construed as such. Standard data sources relied upon during the completion of these types of reports may vary with regard to accuracy and completeness. Although Rincon believes the data sources are reasonably reliable, Rincon cannot and does not guarantee the authenticity or reliability of the data sources it has used. Additionally, pursuant to our contract, the data sources reviewed included only those that are practically reviewable without the need for extraordinary research.

Rincon has not found evidence that hazardous materials or petroleum products exist at the subject property at levels likely to warrant mitigation. However, lead, asbestos, and mold investigations have previously been conducted onsite and both lead based paint and mold is known to be or have been present in the building. Copies of the reports were provided to Rincon and are included in Appendix A.

Rincon does not under any circumstances warrant or guarantee that not finding evidence of hazardous materials or petroleum products means that hazardous materials or petroleum products do not exist on the subject property. Additional research, including surface or subsurface sampling and analysis, can reduce Client's risks, but no techniques commonly employed can eliminate these risks altogether.

## 1.4 Project Description

It is our understanding that the proposed project involves demolition of the onsite, city-owned Fire Station No. 9. The station appears to be eligible for designation as a Long Beach Historic Landmark but has been closed due to mold in the building.

The project also involves installation of a temporary/modular structure that would operate on-site for approximately five years while a larger permanent replacement structure is built offsite. The location of the replacement structure has not yet been identified and is not a part of this project.

## 1.5 Site Description

#### Location

The project site is located at 3917 Long Beach Boulevard in the City of Long Beach and is identified as Assessor Parcel Number (APN) 7139-013-900 (Figures 2 and 3). The site is owned by the City of Long Beach and encompasses approximately 5,800 square-feet, or 0.13-acre. The site is bound by Long Beach Boulevard on the east and North Virginia Road to the west and is regionally accessible

from Long Beach Freeway (Interstate 710, or I-710) and San Diego Freeway (Interstate 405, or I-405). The site was developed in 1938 as Fire Station No. 9, which is two-and-a-half stories in height and an irregular rectangle structure. Figure 1 shows the location of the project site in the region. **Error! Reference source not found.** Figures 2 and 3 show the subject property in its neighborhood context.

#### **Current Land Use Designation and Zoning**

The project site is designated as Major Commercial Corridor by the City's General Plan and zoned CCA (Community Automobile-Oriented District). Uses permitted in the CCA District include retail and service uses for an entire community. The property was constructed in 1938 as the second Fire Station No. 9, as the first had been demolished as a result of an earthquake in 1933.

#### **Subject Property and Vicinity General Characteristics**

The site is located on the triangular block bounded by East Marshall Place on the north, Long Beach Boulevard on the east, and North Virginia Road to the west. Surrounding land uses consist of commercial buildings to the north, east, and south, and single- and multi-family residences to the north, east, south, and west. Oakwood Academy private school is located approximately 750 feet southeast of the site along Long Beach Boulevard.

## 2 Records Review

## 2.1 Physical Setting Sources

#### Topography

The current USGS topographic map for the Long Beach Quadrangle (1981), the subject property is situated at an elevation of approximately 110 feet above mean sea level. The site is located on a terrace and local topography is generally flat.

#### Geology and Hydrogeology

According to the California Geological Survey (CGS), *California Geomorphic Provinces, Note 36*<sup>1</sup>, the subject property is located within the Peninsular Ranges Geomorphic Province. The Peninsular Ranges are a series of ranges separated by northwest trending valleys, subparallel to faults branching from the San Andreas Fault. The trend of topography is similar to the Coast Ranges, but the geology is more similar to the Sierra Nevada, with granitic rock intruding the older metamorphic rocks. The Peninsular Ranges extend into lower California and are bounded on the east by the Colorado Desert. The Los Angeles Basin and the island group (Santa Catalina, Santa Barbara, and the distinctly terraced San Clemente and San Nicolas islands), together with the surrounding continental shelf (cut by deep submarine fault troughs), are included in this province.

#### Site Geology

According to the California Division of Mines and Geology, Geologic Map of California: Long Beach sheet (1962), the subject property is underlain by Quaternary non-marine terrace deposits (Qt).

### Regional Groundwater Occurrence and Quality

The subject property is located within the Coastal Plain of Los Angeles County groundwater basin.

During the preparation of this Study, we reviewed the California State Water Resources Control Board's (SWRCB's) online GeoTracker database to determine groundwater flow direction in the vicinity of the subject property. According to the *Underground Storage Tank Low Risk Closure Review Form* for the Unocal #2033 (Former) located at 4155 Long Beach Boulevard, Long Beach, depth to water ranged from 34.28 feet below ground surface (bgs) to 45.35 feet bgs. Flow direction was reported as to the south. This site is located roughly 1,500 feet to the north of the subject property.

## 2.2 Standard Environmental Record Sources

Environmental Data Resources, Inc. (EDR) was contracted to provide a database search of public lists of sites that generate, store, treat or dispose of hazardous materials or sites for which a release or incident has occurred. The EDR search was conducted for the subject property and included data from surrounding sites within specified radii of the property. A copy of the EDR report is included as

<sup>1</sup> https://www.conservation.ca.gov/cgs/Documents/Publications/Note 36.pdf

Appendix B. As shown on the attached EDR report, federal, state and county lists were reviewed as part of the research effort. Please refer to Appendix B for a complete listing of sites reported by EDR and a description of the databases reviewed.

The Map Findings Summary, included in the EDR report, provides a summary of the databases searched, the number of reported facilities within the search radii, and whether the facility is located onsite or adjacent to the subject property. The following information is based on our review of the Map Findings Summary and the information contained in the EDR report.

#### **Subject Property**

The subject property was listed on the following databases (as defined in Appendix B page 26):

 1x Fire Station #9 – 3917 Long Beach Boulevard: Hazardous Materials (HAZNET) and Underground Storage Tank (UST)

Regulatory agency files reviewed for the subject property are discussed in the Additional Environmental Record Sources section of this report.

#### Offsite Properties

Offsite properties listed by EDR fall under two general categories of databases: those reporting unauthorized releases of hazardous substances (e.g., Leaking Underground Storage Tank [LUST], National Priority List [a.k.a. Superfund sites], and corrective action facilities), and databases of businesses permitted to use hazardous materials or generate hazardous wastes, for which an unauthorized release has not been reported to a regulatory agency.

Rincon reviewed the EDR Radius Map and select detailed listings to evaluate their potential to impact the subject property, based on the following factors:

- Reported distance of the facility from the subject property
- The nature of the database on which the facility is listed, and/or whether the facility was listed on a database reporting unauthorized releases of hazardous materials, petroleum products, or hazardous wastes
- Reported case type (e.g., soil only, failed underground storage tank [UST] test only)
- Reported substance released (e.g., chlorinated solvents, gasoline, metals)
- Reported regulatory agency status (e.g., case closed, "no further action")
- Location of the facility with respect to the reported groundwater flow direction (discussed in the Geology and Hydrogeology section of this report)

Facilities/properties that were interpreted by Rincon to be of potential environmental concern to the subject property, based on one or more of the factors listed above, are summarized in Table 1. Contamination migration pathways in soil, groundwater, and soil vapor were considered in our analysis of offsite properties of potential environmental concern.

#### **Orphan Listings**

EDR reported 13 orphan or unmapped site listings, which EDR is unable to plot due to insufficient address information. Based on Rincon's review of the limited address information, these listings are not expected to impact the subject property.

Table 1 EDR Listing Summary of Select Sites Within One-Eighth Mile of the Subject Property

Site Name	EDR Site ID	Site Address	Distance from Subject Property	Database Reference	Comments
Subject Property					
1x Fire Station #9	A1, A2	3917 Long Beach Boulevard	Subject Property	HAZNET	HAZENT – Generator of hydrocarbon solvents (benzene, hexane, Stoddard, etc.)
				UST	No other details provided by EDR.
Adjacent Notable Properties					
De Wachter Caroline Mrs.	A3	3931 Long Beach Boulevard	Roughly 100 feet to the north	EDR Hist Cleaner	Clothes Presser and Dyers - 1948
Los Cerritos Cleaners	A7	3937 Long Beach Boulevard	Roughly 100 feet to the north	EDR Hist Cleaner	Cleaners and Dyers - 1963
Frederick Marshall/ Donovan Edwards Ricketts	A4	3925 Long Beach Boulevard	Adjacent to the north	RCRA NonGen/NLR	Facility does not currently generate hazardous waste; No violations noted.
Laughter Service/ McClellan S J	A5, A6, A8	3901 Long Beach Boulevard/3900 Virginia Road	Roughly 150 feet to the south	EDR Hist Auto	Listed as a gasoline service station from 1944 through 1957.
				UST	No other details provided by EDR.
				EDR Hist Auto	Listed as a gasoline service station in 1939.
Ross Nathan MD Inc. DBA/The Hand & Wrist Center/Laser Skin Care Center	A9, A10	3918 Long Beach Boulevard #100	Adjacent to the east, across Long Beach Boulevard	RCRA NonGen/NLR	Facility does not currently generate hazardous waste; is a historical generator of hazardous materials.
				FINDS	No pertinent information provided.
				ECHO	No pertinent information provided.

Site Name	EDR Site ID	Site Address	Distance from Subject Property	Database Reference	Comments
Nearby Release Sites					
Desert Petroleum #210/Gasco Service Station #210/Parks Texaco	A11, A12, A13, A14, A15, A16	3910 Long Beach Boulevard	Roughly 175 feet to the south-southeast	LUST (GeoTracker)	Release of gasoline to groundwater; case closed in 1996.
Service Station/Blockbuster Video/Parks Texaco Service				HIST CORTESE	No pertinent information provided.
Stations				CERS	Indicates site was listed as a LUST Cleanup Site.
				SWEEPS UST	Indicates that facility was associated with 7 fuel USTs ranging from 10,000-20,000 gallons.
				HIST UST	Indicates that facility is associated with seven former USTs; closure date not reported.
				CA FID UST	No pertinent information provided.
				EDR Hist Auto	Listed as a gasoline service station from 1952 through 1979
				UST	No other details provided by EDR.
Mobil	B19	3991 Long Beach Boulevard	Roughly 300 feet to the north-northeast	LUST (GeoTracker)	Reported release of aviation oil to soil; case closed in 2009.
				HIST CORTESE	No pertinent information provided.
				CERS	Indicates site was listed as a LUST Cleanup Site.

<sup>\*</sup>Bold listings indicate a release database

Regulatory agency information reviewed for the listings in the table above are summarized in the Additional Environmental Record Sources section of this report.

#### 2.3 Additional Environmental Record Sources

#### **Cortese Listings**

According to the DTSC EnviroStor online database and the California Environmental Protection Agency (CalEPA) Hazardous Waste and Substance site "Cortese" list, there are no Federal Superfund sites located within one half mile of the subject property.

#### **Review of Agency Files**

As a follow-up to the database search, Rincon reviewed regulatory information for facilities within the specified search radii that were interpreted to have the potential to impact the subject property, based on one or more factors previously discussed (e.g., distance, open case status, upgradient location, soil vapor migration).

The following is a summary of our review of regulatory information obtained from review of online sources (e.g., SWRCB GeoTracker database, Department of Toxic Substances Control [DTSC] EnviroStor database, local fire department). No in-person regulatory file reviews were conducted.

#### **Subject Property**

The subject property was listed on the following regulatory databases searched by EDR:

- 1x Fire Station #9 3917 Long Beach Boulevard. The subject property was listed in the HAZNET and UST databases searched by EDR. The HAZNET listing indicates that the fire station is a generator of hydrocarbon solvents (benzene, hexane, Stoddard, Etc.) in 1988. Additional information regarding the capacity and contents of the UST were not reported by EDR. Plot plans for the subject property which were issued on December 17, 1937 indicate that a 550-gallon gasoline UST was located on the northwest corner (backside) of the fire station building. A request for UST records was submitted to Ms. Victoria Chavez with the City of Long Beach Health and Human Services Department on October 31, 2019. On November 19, 2019 Ms. Chavez responded that UST files for the site are not available at the Health and Human Services Department and that Rincon should contact Ms. Carmen Piro at the Long Beach Fire Prevention Bureau. On November 20, 2019 Rincon spoke with Ms. Piro who reported the following information regarding the historical UST over the phone:
  - A historical, 550-gallon UST was installed in 1938
  - The tank was slurried in-place in 1988
  - At the time of tank closure, no sampling was conducted

Because it is reported that the tank was abandoned in place and sampling was not conducted, an abandoned in-place UST may remain onsite and a release of petroleum product may have occurred onsite.

### **Adjacent Notable Properties**

Five adjacent or notable properties were listed in databases searched by EDR. None of the adjacent or notable sites were listed on release databases. However, two sites were reported as EDR Historical Cleaners (Hist Cleaner) and one site was listed as a historical gasoline service station as follows:

- Hist Cleaners 3931 Long Beach Boulevard (1948) (roughly 115 feet to the north of the subject property)
- Hist Cleaner 3937 Long Beach Boulevard (1963) (roughly 150 feet to the north of the subject property)
- Hist Auto (1939, 1944, 1948, 1952, 1955, 1957) 3901 Long Beach Boulevard/3900 Virginia Road (roughly 130 feet to the south of the subject property)

Although the cleaners and historical gasoline service stations are not listed in release databases searched by EDR, both types of facilities are generally associated with the use of hazardous materials such as chlorinated solvents and hydrocarbons.

#### **Nearby Release Sites**

Two nearby release sites were reported by EDR as follows:

- Desert Petroleum #210/Gasco Service Station #210/Parks Texaco Service Station/Blockbuster Video/Parks Texaco Service Stations 3910 Long Beach Boulevard. This site is located roughly 175 feet south-southeast of the subject property. According to EDR and GeoTracker, the former gasoline station is associated with a closed unauthorized release case. The cleanup status is listed as "Completed case closed as of 3/19/1996." The contaminant of concern was reported as gasoline and the media affected was reported as "other groundwater (uses other than drinking water." Case closure documentation was not available for review through GeoTracker. To obtain a copy of the case closure summary and No Further Action letter, Rincon emailed the City of Long Beach caseworker on November 1, 2019 and a response has not yet been received. However, based on the distance of the former release (roughly 175 feet) and the downgradient location of the release site with respect to the subject property, the former Desert Petroleum gasoline station release is not expected to have impacted the subject property.
- Mobil 3991 Long Beach Boulevard 3991 Long Beach Boulevard. This site is located roughly 300 feet north-northeast of the subject property. According to EDR and GeoTracker, the former gasoline station is associated with a closed unauthorized release case. The cleanup status is listed as "Completed case closed as of 4/3/2009." The contaminant of concern was reported as "aviation" and the media affected was reported as "soil." Case closure documentation was not available for review through GeoTracker. To obtain a copy of the case closure summary and No Further Action letter, Rincon emailed the City of Long Beach caseworker on November 1, 2019 and a response has not yet been received. However, based on the distance of the former release (roughly 300 feet) and the soil-only nature of the case, the former Mobil release is not expected to have impacted the subject property.

## 2.4 Asbestos, Lead, and Mold Investigations

In 2001, fire station staff had begun reporting water intrusion in the building, including areas where clothing washing machines are located, drain areas and the vehicle bay. A survey in November 2001and subsequent follow-up fungal survey in December 2001 noted detectable moisture content in the laundry room. The moisture content in the laundry room was registering above 40, when readings above 20 are considered wet. The report recommended several abatement measures to decrease moisture at the project site.

In 2003 an industrial hygiene report was prepared concerning the conditions of the project site and building to investigate reports of fainting/passing out (syncope) and other health related concerns.

#### 3917 Long Beach Boulevard EIR

Although no specific environmental factors were identified to alert the City Safety officer and Occupational Health Officer/Physician (testing authorities) to links regarding the health concerns, the concerns were addressed through ductwork cleaning in the existing building. In early 2008, an Environmental Quality with Evaluation Report was prepared for the project site. The report noted water intrusion and water damage.

In early 2015, an Asbestos, Lead, and Microbiological Survey Findings report was prepared to document a hot water pipe leak in the building. The report noted a few locations where water intrusion was apparent, but the investigation did not find evidence of lead or asbestos. It was noted in a survey of fire department crew members that the station showed visible water damage in the roof, stairwells, kitchen, and gym portions of the building. In fall 2017, an Indoor Air Quality Investigation was prepared for the site. The investigation did not result in finding contaminants at concentrations that would pose increased exposure potential or cause any measurable health risks to occupants of the building. A separate fungal investigation and deep cleaning protocol report was prepared later in the fall of 2017. This report found evidence of mold/fungal spores throughout the testing area, which included the kitchen ceiling, hallways, the kitchen ceiling, attic side, and the exercise room. In addition to these areas, the borescope also determined that there was an area of visible suspect fungal growth present inside of the north wall of room three, on the second floor of the station (determined by the borescope investigation). The report recommended fungal remediation and a deep cleaning to remove thick layers of dust in the building.

Additional asbestos and lead testing were performed in the winter of 2017. The environmental consulting company, Health Science Associates (HSA), collected two bulk paint chips samples from the building. The sample collected from the Kitchen consisted of ceiling paint and the sample collected in the Exercise Room was from a wall. The results indicated that the paint on the Kitchen ceiling was lead-based paint (LBP). HSA recommended that all contractors performing lead related work at this location must be trained, at minimum, in lead safe work practices and perform their work pursuant to all appropriate regulations. LBP project work should be monitored under the direction of a Certified Industrial Hygienist (CIH) who is also a Certified Lead Project Designer. HSA collected eight suspect asbestos samples. None of the plaster or drywall materials sampled were determined to contain asbestos containing materials (ACM).

Additionally, HSA indicated that due to the age of the structure, hidden or unknown suspect ACM, LBP, or other hazardous materials may be uncovered during renovation/maintenance activities. Therefore, all contractors working on the project should be informed of policies with regard to notifying the appropriate building owner/management personnel if previously unidentified suspect hazardous materials are discovered during the project.

Spore sampling was conducted in January 2018 and the sampling results reported fungal spores located throughout the building. The surface and air samples collected in the kitchen and exercise room containments met HSAs post-fungal remediation criterion. However, room three failed the post-fungal remediation criterion and required additional cleaning.

A follow-up report in summer 2018 found that there were three areas that were measured which showed an elevated moisture level using the Tramex moisture meter. These areas were the first-floor bathroom, captain's office, second-floor first bedroom, third bedroom, and bathroom. The report concluded that the findings may have been false positives and recommended follow-up with a different meter which penetrates inside the wood or plaster for confirmation. In fall 2018, a follow-up quarterly report found the elevated moisture levels to be false positive for the three areas reported above and generally more dirt/grime than other areas in the exercise room on top of the vending machine, file cabinet, sills, and TV; the Captains Office, first-floor bathroom, the kitchen,

garage, and the second floor TV room and bedrooms. More surface cleaning was recommended in these rooms.

In January 2019, another follow-up report concluded that the general cleanliness was not impressive. When inspecting horizontal surfaces "whiteglove test," certain areas stood out as having more dirt/grime then others: the exercise room, top of the vending machine and sills, the main hallway picture frames, the captains' office, and the second-floor, the first bedroom and the third bedroom. Additional surface cleaning was recommended in these areas. There were also two areas that were measured which showed visible water leakage, the first-floor sleeping quarters in the third bedroom and the second-floor sleeping quarters in first bedroom. The report noted there were serious leaks where water was observed dripping inside. Blistering paint areas around the windows were noted and particulate matter count levels indoors were elevated as compared to outdoors. The first-floor bathroom and shower room were elevated for larger particles. Inspection of the crawl space revealed the south wall footing was leaking rainwater and as a result, the soil was moist outside. The bottom shelf of the first-floor bathroom supply cabinet wood was deteriorated and was one of the locations showing false positives for elevated levels of moisture. The summer 2019 quarterly report detected fungal/mold spores in one of three samples in the third bedroom.

# 2.5 Review of State of California Division of Oil, Gas, and Geothermal Resources Records

A review of the Department of Conservation, Division of Oil, Gas, and Geothermal Resources (DOGGR) Online Mapping System<sup>2</sup> indicates that there are no production wells located on or within ¼ mile of the subject property. The nearest oil field is mapped approximately 800 feet to the southwest of the subject property.

## 2.6 Review of National Pipeline Mapping System Records

A review of the National Pipeline Mapping System (NPMS) online Public Map Viewer<sup>3</sup> indicates that there are no hazardous material (liquid) pipelines located on or adjacent to the subject property.

## 2.7 Review of California Statewide PFAS Investigation

Earlier in 2019, the SWRCB sent assessment requirements to property owners of sites that may be potential sources of PFAS. These sites currently include select landfills, airports, and chrome plating facilities. According to the SWRCB, "PFAS are a large group of human-made substances that do not occur naturally in the environment and are resistant to heat, water, and oil." (SWRCB, 2019).

Our November 20, 2019 review of the California 2019 Statewide PFAS Investigation online Public Map Viewer<sup>4</sup> indicates that there are no current chrome plating, airport, or landfill PFAS orders at any facilities located within one half mile of the subject property.

<sup>&</sup>lt;sup>2</sup> https://maps.conservation.ca.gov/doggr/wellfinder/

<sup>&</sup>lt;sup>3</sup> https://www.npms.phmsa.dot.gov/PublicViewer/

<sup>&</sup>lt;sup>4</sup> https://gispublic.waterboards.ca.gov/portal/apps/webappviewer/index.html?id=4feba1766c224dc99eadea06ef3bd019

## 2.8 Known or Suspect Contaminated Release Sites with Potential Vapor Migration

The EDR report was reviewed to identify nearby known or suspect contaminated sites that have the potential for contaminated vapor originating from the nearby site to be migrating beneath the subject property. Based on the ASTM E 2600-15, Standard Guide for Vapor Encroachment Screening on Property Involved in Real Estate Transactions, the following minimum search distances were initially used to determine if contaminated soil vapors from a nearby known or suspect contaminated site have the potential to be migrating beneath the subject property:

- 1/10 mile (528 feet) for petroleum hydrocarbons
- 1/3 mile (1,760 feet) for other contaminants of concern (COCs)

If upgradient known or suspect contaminated sites are located within the above referenced distances from the subject property, online resources are reviewed to determine the extent of the contaminated plume at those sites. The following describes search distances for contaminated plumes of petroleum hydrocarbons (30 feet from the subject property) and other Contaminants of Concern (COCs) (100 feet from the subject property). Per ASTM E 2600-15, vapors associated with impacted soil or groundwater present within these distances have the potential to migrate beneath the subject property.

#### **Petroleum Hydrocarbons**

The subject property is associated with a 550-gallon UST that has been reported by the Fire Prevention Bureau as being abandoned in-place by slurry. The Fire Prevention Bureau also reported that no confirmation soil samples were collected in the vicinity of the UST at the time of closure. Based on this information, there is the potential for hydrocarbon-impacted soil and soil vapor to be present onsite.

#### Other COCs

Based on our review of the EDR report, there are no upgradient known or suspect sites contaminated with other COCs within 1,760 feet of the subject property. Therefore, per ASTM E 2600-15, as this distance exceeds the 100-foot distance considered the critical distance wherein such migration may pose a threat to the subject property, there are no potential threats to the subject property posed by the potential migration of other COC vapors from listed sites.

# 2.9 Historical Use Information on the Property and the Adjoining Properties

The historical records reviewed for this Study included aerial photographs, topographic maps, historical fire insurance maps (Sanborns), and city directories as detailed in the following sections. Copies of the historical resources reviewed are included in Appendix C.

#### **Review of Aerial Photographs**

Aerial photographs from EDR's aerial photograph collection were obtained. In addition, a current aerial from Google Earth was reviewed. The aerial photographs were reviewed on November 1, 2019.

#### Review of Historical Topographic Maps

Historical topographic maps from EDR's map collection were obtained. The historical topographic maps were reviewed on November 1, 2019.

#### **Review of City Directory Listings**

EDR was contracted to provide copies of city directory listings for the subject property. The city directory listings were reviewed on November 1, 2019.

#### **Review of Fire Insurance Maps**

EDR was contracted to provide copies of fire insurance maps (Sanborns) for the subject property. The maps were reviewed on November 1, 2019.

#### Review of City of Long Beach Building Permit Records

Since the subject property has historically been occupied by the existing onsite fire station, building permit records were not reviewed.

#### Other Historical Sources

Based on the historical information obtained, no additional historical sources were reviewed.

#### **Summary of Historical Uses**

Subject Property

Based on our review of the documents listed above, it appears that the subject property was previously developed with the following:

- 1896, 1899, 1902 (Topographic Map [TM]): Undeveloped
- 1923 (Sanborn Map [SM]): Undeveloped
- 1928 (Aerial Photograph [AP]): Undeveloped; vacant parcel
- 1938 (Historical Resource Evaluation Report 3917 Long Beach Boulevard, 2019): The existing fire station building was constructed.
- 1947 (AP): Developed with a structure
- 1950 (SM): Occupied by Long Beach Fire Department Engine Co. No. 9
- 1963 (SM): Similar to 1950 SM
- 1953, 1963, 1972, 1977, 1981, 1989, 1994, 2002, 2005, 2009, 2012, and 2016 (APs): The subject property remains unchanged and has been historically developed with the Long Beach Fire Department Engine Co. No. 9 since 1938.

City directories indicate that the subject property was occupied by the fire stations in 1939, 1944, 1952, 1957, 1963, and 1969.

#### Long Beach Development Services

#### 3917 Long Beach Boulevard EIR

#### Northern Adjacent Properties

Based on our review of the documents listed above, it appears that the northern adjacent property was developed with the following:

- 1896, 1899, 1902 (TM): Undeveloped
- 1923 (SM): Undeveloped
- 1928 (AP): Undeveloped; vacant parcel
- 1947 (AP): Developed with a structure
- 1950 (SM): Occupied by one structure with multiple stores
- 1963 (SM): Similar to 1950 SM
- 1953, 1963, 1972, 1977, 1981, 1989, 1994, 2002, 2005, 2009, 2012, and 2016 (APs): The northern adjacent property generally remains unchanged and has been historically occupied by a commercial structure.

#### Eastern Adjacent Properties

Based on our review of the documents listed above, it appears that the eastern adjacent property on the other side of Long Beach Boulevard was developed with the following:

- 1896, 1899, 1902 (TM): Undeveloped
- 1923 (SM): Undeveloped
- 1928 (AP): Undeveloped; vacant parcel
- 1947, 1953 (AP): Mostly vacant parcel occupied by a small structure
- 1950 (SM): Mostly vacant parcel occupied by a small restaurant fronting Long Beach Boulevard; gas and oils station to the southeast on the corner of Long Beach Boulevard and East Roosevelt Road
- 1963 (SM): Similar to 1950 SM
- 1963, 1972, 1977, 1981, 1989, 1994 (APs): The eastern adjacent property generally remains unchanged and occupied by a structure and paved parking areas.
- 2002 (AP): Vacant
- 2005 (AP): Under construction
- 2009, 2012, 2016 (AP): Occupied by a new commercial building

#### Southern Adjacent Properties

Based on our review of the documents listed above, it appears that the southern adjacent property was developed with the following:

- 1896, 1899, 1902 (TM): Undeveloped
- 1923 (SM): Vacant, followed by a gas & oil station
- 1928 (AP): Possibly vacant
- 1947 (AP): Vacant parcel, followed by a gasoline station
- 1950 (SM): Vacant parcel, followed by a gasoline station on the corner of Long Beach Boulevard and East Roosevelt Road
- 1953 (AP): Vacant parcel, followed by a gasoline station on the corner of Long Beach Boulevard and East Roosevelt Road

- 1963 (SM): A commercial structure has been built, the gasoline station has been replaced by a commercial structure
- 1963 (AP): Similar to 1963 SM
- 1972, 1977, 1981, 1989, 1994, 2002, 2005, 2009, 2012 (APs): The southern adjacent property generally remains unchanged and occupied by commercial structures.

#### Western Adjacent Properties

Based on our review of the documents listed above, it appears that the western adjacent property on the other side of Virginia Road was developed with the following:

- 1896, 1899, 1902 (TM): Undeveloped
- 1923 (SM): Occupied by a dwelling
- 1928, 1947 (AP): Occupied by a dwelling
- 1950 (SM): Similar to the 1923 SM
- 1953 (AP): Occupied by a dwelling
- 1963 (SM): Similar to the 1950 SM
- 1963 (AP): Similar to 1963 SM
- 1972, 1977, 1981, 1989, 1994, 2002, 2005, 2009, 2012 (APs): Redeveloped as an apartment complex

#### Gaps in Historical Sources

Several gaps of greater than five years were identified in the historical records reviewed, from 1902 to 1924, 1928 to 1942, 1953 to 1963, 1964 to 1972, 1981 to 1989, and 1994 to 2002. These gaps are considered insignificant because the subject property use appears to be similar prior to and following the gaps.

## 3 Interviews

Rincon performed interviews regarding the subject property and surrounding areas. The purpose of the interviews was to discuss current and historical conditions and to obtain information indicating the presence of recognized environmental conditions in connection with the subject property.

## 3.1 Interview with Site Manager

A site manager was not identified by the City.

## 3.2 Interviews with Occupants

The fire station building has been vacated due to the mold; therefore, no occupants were interviewed as part of this Study.

### 3.3 Interviews with Local Government Officials

A request for UST records was submitted to Ms. Victoria Chavez with the City of Long Beach Health and Human Services Department on October 31, 2019. On November 19, 2019 Ms. Chavez responded that UST files for the site are not available at the Health and Human Services Department and that Rincon should contact Ms. Carmen Piro at the Long Beach Fire Prevention Bureau. On November 20, 2019 Rincon spoke with Ms. Piro who reported that a 550-gallon UST was installed in 1938 and that the tank was slurried in-place (abandoned) in 1988. She reported that confirmation soil samples were not collected during the tank abandonment activities and that she is unable to produce case closure documentation/records.

## 3.4 Interviews with Others

Rincon did not attempt to interview neighboring property owners or others as part of this Study.

## 4 Site Reconnaissance

Rincon performed a reconnaissance of the subject property on November 20, 2019 accompanied by Maryanne Cronin, Planner with the City of Long Beach, and the Fire Department Battalion Chief. The purpose of the reconnaissance was to observe existing subject property conditions and to obtain information indicating the presence of recognized environmental conditions in connection with the property.

## 4.1 Methodology and Limiting Conditions

The site reconnaissance was conducted by:

- 1. Observing the subject property from public thoroughfares,
- 2. Observing the adjacent properties from public thoroughfares,
- 3. Observing the interior of the onsite structure,
- 4. Observing the exterior of the structure,
- 5. Backtracking to correlate exterior features with interior features, as necessary, and
- 6. Observing the subject property from driveways, paved roads, and walking paths.

# 4.2 Current Use of the Property and Adjacent Properties

The subject property is currently occupied by a City of Long Beach Fire Department engine building. Adjacent properties are occupied by commercial and residential land use.

## 4.3 Past Use of the Property and Adjacent Properties

Based on our site reconnaissance, past uses at the subject property and adjacent properties are not readily apparent.

## 4.4 Current or Past Uses in the Surrounding Areas

The subject property is surrounded by residential and commercial land uses as detailed in the Site Description section of this report. Past uses of the surrounding area are not readily apparent based on the site reconnaissance.

# 4.5 Geologic, Hydrogeologic, Hydrologic, and Topographic Conditions

Geologic, hydrogeologic, hydrologic, and topographic information are as previously stated in the Physical Settings Section of this report.

## 4.6 General Description of Structures

The subject property is described in the Site Description section of this report.

#### 4.7 Roads

The site is located on the triangular block bounded by East Marshall Place on the north, Long Beach Boulevard on the east, and North Virginia Road to the west.

## 4.8 Potable Water Supply

The City of Long Beach supplies potable water to the subject property.

## 4.9 Sewage Disposal System

The City of Long Beach provides sewer service to the subject property.

### 4.10 Interior and/or Exterior Observations

## Hazardous Substances and Petroleum Products in Connection with Identified Uses

Hazardous substances and petroleum products were not observed onsite.

#### Storage Tanks

Based on the original building plans, a 550-gallon gasoline UST was located on the northeast corner of the fire station building; however, no indications that a tank is present onsite were noted during the November 2019 site reconnaissance.

#### **Odors**

During the site reconnaissance, Rincon did not identify any strong, pungent, or noxious odors.

#### **Pools of Liquid**

During the site reconnaissance, no pools of liquid were observed.

#### Drums

During the site reconnaissance, industrial drums were not observed onsite.

## Hazardous Substances and Petroleum Products Containers Not in Connection with Identified Uses

Hazardous substances or petroleum products not in connection with identified uses were not observed at the subject property.

#### **Unidentified Substance Containers**

No unidentified substance containers or unidentified containers that might contain hazardous substances were observed during the site reconnaissance.

#### Indications of Polychlorinated Biphenyls (PCBs)

The fire station building is currently unoccupied and there were no indications of PCBs or transformers operating onsite.

#### Other Conditions of Concern

During the site reconnaissance, Rincon did not note any of the following:

- Pits, ponds, and lagoons
- Stained soil or stained pavement
- Stressed vegetation
- Solid waste/debris
- Wastewater
- Wells
- Septic systems/effluent disposal system
- Mold

## 5 Findings and Opinions

Based on the research conducted as part of this assessment, three hazardous material findings that may affect demolition and/or grading/construction of the project have been identified. The locations of these hazards are summarized in Table 2. If additional assessment is warranted, the necessary recommendations are identified below and described in the following section.

Table 2 Summary of Hazardous Material Findings

Environmental Concern/Opinion	Demolition and Grading/ Construction Impacts	Location	Recommendations
An abandoned in place UST may remain present onsite and a release of petroleum product may have occurred onsite. Based on the lack of soil or groundwater sampling during abandonment in place and unavailable tank closure documentation for the site, the former use of an onsite fuel UST may have impacted the subject property.	An onsite UST may be encountered during demolition and grading/construction activities. If encountered, UST permitting, and removal of the UST will impact demolition and construction of the project. Additionally, if soil and/or groundwater are impacted, a health risk could exist for site workers during demolition, UST removal, and grading/construction.	Northwest corner of the current onsite structure	R-1
Based on our understanding of the site history, mold was present in the existing fire station building.	The HSA mold report says that the mold has been abated, however, if mold is still present onsite, a health risk could exist for site workers during demolition of the fire station.	Kitchen, exercise room, and room #3 on the second floor	R-2
Lead was identified in some onsite building materials and ACM were not identified onsite. Although ACM were not found, due to the age of the structure, hidden or unknown suspect ACM, LBP, or other hazardous materials may be uncovered during demolition activities.	Since lead is present, and asbestos may be present onsite, a health risk could exist for site workers during demolition of the fire station.	Kitchen ceiling paint/ exercise room wall paint	R-2

## 6 Conclusions and Recommendations

Rincon has performed a Hazardous Materials Technical Study for the property located at 3917 Long Beach Boulevard in Long Beach, California. This assessment has revealed evidence of three Environmental Conditions with the potential to impact demolition and/or grading/construction of the project. To evaluate the potential project impact associated with the hazardous material findings identified above, we recommend the following:

- R-1 Regarding the onsite UST, closure documentation was not provided by the City of Long Beach Fire Protection Bureau, nor was there any information available as to whether a new UST was installed during the 1988 historical tank closure event. Therefore, Rincon recommends potholing in the vicinity of the former UST. If there is a UST present onsite, then the tank should be permitted for installation (if required by the City) and for removal. Any UST found onsite should be removed under regulatory oversight and sidewall and bottom soil matrix confirmation samples should be collected to evaluate onsite impacts associated with the UST.
- R-2 Based on the previous detections of mold, known lead impacts, and possible asbestos building materials present in the building materials, all contractors performing mold, lead, and asbestos related work at this location must be trained, at minimum, in mold, lead, and asbestos-safe work practices and perform their work pursuant to all appropriate regulations. Additionally, the materials should be handled by workers with the appropriate certifications.

## 7 References

The following materials were used in preparation of this Hazardous Materials Technical Study:

#### **Aerial Photographs**

Photos provided by Environmental Data Resources, Inc. (EDR) on October 22, 2019.

#### **City Directory Listings**

Listings provided by EDR on October 22, 2019.

#### **Environmental Database**

EDR report dated October 22, 2019.

#### Geology

California Geologic Survey (CGS), *California Geomorphic Provinces Note 36*, December 2002. Accessed October 2019.

California Division of Mines and Geology, Geologic Map of California: Long Beach sheet. 1962.

#### Groundwater

California Department of Water Resources (DWR), *California's Groundwater Bulletin 118*, 2003, http://www.water.ca.gov/groundwater/bulletin118/publications.cfm. Accessed October 2019;

#### **Historical Topographic Maps**

Maps provided by EDR on October 22, 2019.

#### Oil and Gas Records

State of California, Division of Oil, Gas, and Geothermal Resources (DOGGR) website: http://www.consrv.ca.gov/DOG/index.html. Accessed October 2019.

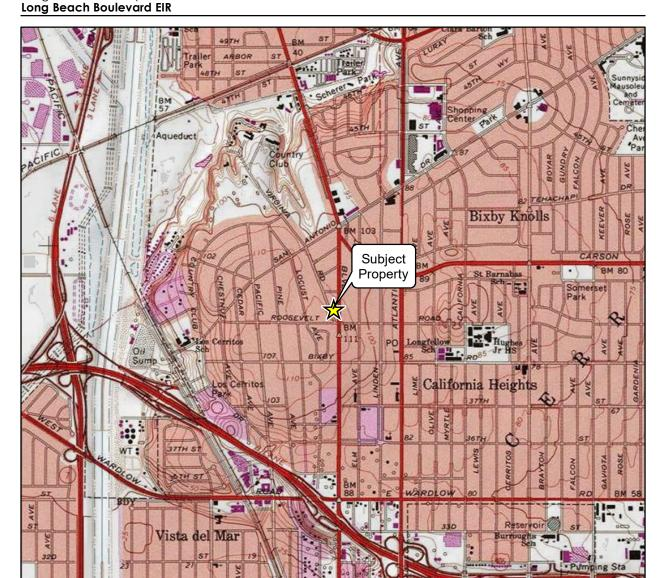
#### **Pipelines**

National Pipeline Mapping System (NPMS) Public Map Viewer: https://www.npms.phmsa.dot.gov/PublicViewer/. Accessed October 2019.


#### Other

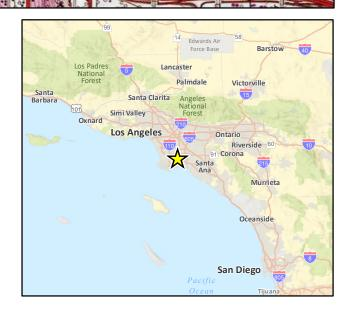
GPA, 2019. *Historical Resource Evaluation Report*, 3917 Long Beach Boulevard, Long Beach, California, dated September 2019.





Imagery provided by National Geographic Society, Esri and its licensors © 2019. The topographic representation depicted in this map may not portray all of the features currently found in the vicinity today and/or features depicted in this map may have changed since the original topographic map was assembled.





Vicinity Map




Imagery provided by Microsoft Bing and its licensors © 2019.



Imagery provided by Microsoft Bing and its licensors © 2019.



**Photograph 1.** View of the west side of the subject property, facing east from Virginia Road.



**Photograph 2.** View of the inside of the fire station garage area.



**Photograph 3.** View of the alley to the north of the subject property, facing east.



**Photograph 4.** View of a vacated bedroom inside of the fire station building.



**Photograph 5.** View of the vehicle exhaust vent on the exterior (north side) of the subject property.



**Photograph 6.** View of the alley located adjacent to the south of the subject property, facing east.



#### Long Beach Boulevard EIR



**Photograph 7.** View of the southwest of the fire station building, facing east.



**Photograph 8.** View of the northside of the fire station building, facing southeast.



**Photograph 9.** View of the northwestern corner of the fire station building and approximate location of the slurried in-place historical 550-gallon waste oil UST.

## Appendix A

Asbestos, Lead, and Fungal Investigation Reports



## Appendix B

Regulatory Records Search

**3917 Long Beach Boulevard** 3917 Long Beach Boulevard Long Beach, CA 90807

Inquiry Number: 05839332.2r

October 22, 2019

# The EDR Radius Map™ Report with GeoCheck®



6 Armstrong Road, 4th floor Shelton, CT 06484 Toll Free: 800.352.0050 www.edrnet.com

# **TABLE OF CONTENTS**

SECTION	PAGE
Executive Summary.	ES1
Overview Map	<b>2</b>
Detail Map	<b> 3</b>
Map Findings Summary	4
Map Findings.	
Orphan Summary.	96
Government Records Searched/Data Currency Tracking	GR-1
GEOCHECK ADDENDUM	
Physical Setting Source Addendum	<b>A-1</b>
Physical Setting Source Summary	A-2
Physical Setting Source Map	A-19
Physical Setting Source Map Findings.	A-20
Physical Setting Source Records Searched	PSGR-1

**Thank you for your business.** Please contact EDR at 1-800-352-0050 with any questions or comments.

### **Disclaimer - Copyright and Trademark Notice**

This Report contains certain information obtained from a variety of public and other sources reasonably available to Environmental Data Resources, Inc. It cannot be concluded from this Report that coverage information for the target and surrounding properties does not exist from other sources. NO WARRANTY EXPRESSED OR IMPLIED, IS MADE WHATSOEVER IN CONNECTION WITH THIS REPORT. ENVIRONMENTAL DATA RESOURCES, INC. SPECIFICALLY DISCLAIMS THE MAKING OF ANY SUCH WARRANTIES, INCLUDING WITHOUT LIMITATION, MERCHANTABILITY OR FITNESS FOR A PARTICULAR USE OR PURPOSE. ALL RISK IS ASSUMED BY THE USER. IN NO EVENT SHALL ENVIRONMENTAL DATA RESOURCES, INC. BE LIABLE TO ANYONE, WHETHER ARISING OUT OF ERRORS OR OMISSIONS, NEGLIGENCE, ACCIDENT OR ANY OTHER CAUSE, FOR ANY LOSS OF DAMAGE, INCLUDING, WITHOUT LIMITATION, SPECIAL, INCIDENTAL, CONSEQUENTIAL, OR EXEMPLARY DAMAGES. ANY LIABILITY ON THE PART OF ENVIRONMENTAL DATA RESOURCES, INC. IS STRICTLY LIMITED TO A REFUND OF THE AMOUNT PAID FOR THIS REPORT. Purchaser accepts this Report "AS IS". Any analyses, estimates, ratings, environmental risk levels or risk codes provided in this Report are provided for illustrative purposes only, and are not intended to provide, nor should they be interpreted as providing any facts regarding, or prediction or forecast of, any environmental risk for any property. Only a Phase I Environmental Site Assessment performed by an environmental professional can provide information regarding the environmental risk for any property. Additionally, the information provided in this Report is not to be construed as legal advice.

Copyright 2019 by Environmental Data Resources, Inc. All rights reserved. Reproduction in any media or format, in whole or in part, of any report or map of Environmental Data Resources, Inc., or its affiliates, is prohibited without prior written permission.

EDR and its logos (including Sanborn and Sanborn Map) are trademarks of Environmental Data Resources, Inc. or its affiliates. All other trademarks used herein are the property of their respective owners.

A search of available environmental records was conducted by Environmental Data Resources, Inc (EDR). The report was designed to assist parties seeking to meet the search requirements of EPA's Standards and Practices for All Appropriate Inquiries (40 CFR Part 312), the ASTM Standard Practice for Environmental Site Assessments (E 1527-13), the ASTM Standard Practice for Environmental Site Assessments for Forestland or Rural Property (E 2247-16), the ASTM Standard Practice for Limited Environmental Due Diligence: Transaction Screen Process (E 1528-14) or custom requirements developed for the evaluation of environmental risk associated with a parcel of real estate.

### TARGET PROPERTY INFORMATION

#### **ADDRESS**

3917 LONG BEACH BOULEVARD LONG BEACH, CA 90807

### **COORDINATES**

Latitude (North): 33.8296960 - 33° 49' 46.90" Longitude (West): 118.1896520 - 118° 11' 22.74"

Universal Tranverse Mercator: Zone 11 UTM X (Meters): 389914.0 UTM Y (Meters): 3743715.8

Elevation: 111 ft. above sea level

### USGS TOPOGRAPHIC MAP ASSOCIATED WITH TARGET PROPERTY

Target Property Map: 5652670 LONG BEACH, CA

Version Date: 2012

# AERIAL PHOTOGRAPHY IN THIS REPORT

Portions of Photo from: 20140513 Source: USDA

### MAPPED SITES SUMMARY

Target Property Address: 3917 LONG BEACH BOULEVARD LONG BEACH, CA 90807

Click on Map ID to see full detail.

MAP ID	SITE NAME	ADDRESS		RELATIVE LEVATION	DIST (ft. & mi.) DIRECTION
A1	1X FIRE STATION #9	3917 LONG BEACH BLVD	HAZNET		TP
A2	FIRE STATION 9	3917 LONG BEACH BLVD	UST		TP
A3	DE WACHTER CAROLINE	3931 LONG BEACH BL	EDR Hist Cleaner	Higher	40, 0.008, SE
A4	FREDERICK MARSHALL A	3925 LONG BEACH BOUL	RCRA NonGen / NLR	Higher	75, 0.014, SE
A5	LAUGHTER SERVICE	3901 LONG BEACH BL	EDR Hist Auto	Higher	143, 0.027, SSE
A6		3901 LONG BEACH BLVD	UST	Higher	143, 0.027, SSE
A7	LOS CERRITOS CLEANER	3937 LONG BEACH BL	EDR Hist Cleaner	Lower	160, 0.030, North
A8	MCCLELLAN S J	3900 VIRGINIA RD	EDR Hist Auto	Higher	174, 0.033, South
A9	ROSS NATHAN MD INC D	3918 LONG BEACH BLVD	RCRA NonGen / NLR	Lower	178, 0.034, East
A10	LASER SKIN CARE CENT	3918 LONG BEACH BLVD	RCRA NonGen / NLR, FINDS, ECHO	Lower	178, 0.034, East
A11	DESERT PETROLEUM #21	3910 LONG BEACH BLVD	LUST, HIST CORTESE, CERS	Higher	179, 0.034, SSE
A12	GASCO SERVICE STATIO	3910 LONG BEACH BLVD	SWEEPS UST, CA FID UST	Higher	179, 0.034, SSE
A13	PARKS TEXACO SERVICE	3910 LONG BEACH AV	EDR Hist Auto	Higher	179, 0.034, SSE
A14	BLOCKBUSTER VIDEO	3910 LONG BEACH BLVD	UST	Higher	179, 0.034, SSE
A15	GASCO SERVICE STATIO	3910 LONG BEACH BLVD	HIST UST	Higher	179, 0.034, SSE
A16	PARKS TEXACO SERVICE	325 E ROOSEVELT RD	EDR Hist Auto	Higher	216, 0.041, South
A17		3900 LONG BEACH BLVD	UST	Lower	227, 0.043, SE
B18	HEALTHCARE PARTNERS	3932 LONG BEACH BLVD	RCRA NonGen / NLR	Lower	243, 0.046, NE
B19	MOBIL	3991 LONG BEACH	LUST, HIST CORTESE, CERS	Lower	283, 0.054, NNE
B20	EXXON SERVICE STATIO	3995 N LONG BEACH BL	HIST UST	Lower	302, 0.057, NNE
C21	ROBINSON J WV	3860 LONG BEACH BL	EDR Hist Auto	Higher	364, 0.069, SSE
C22		3860 LONG BEACH BLVD	UST	Higher	364, 0.069, SSE
23	CRUCHLEY E F INC	40 LA LINDA DR	EDR Hist Auto	Higher	617, 0.117, SW
24	DUNN FAMILY CHIROPRA	4028 LONG BEACH BLVD	CERS HAZ WASTE	Lower	765, 0.145, NNE
25	DOUGLAS CENTER	440 E CARSON ST STE	UST	Lower	999, 0.189, NE
26	OIL OPERATORS, INC.	N OF 405 & E OF 710/	SEMS-ARCHIVE	Higher	1083, 0.205, SSW
27	SPECTRUM CHEMICAL CO	360 E CARSON ST - 3	RCRA NonGen / NLR, FINDS, ECHO	Lower	1084, 0.205, NNE
D28		3768 LONG BEACH BLVD	UST	Lower	1168, 0.221, South
29	JOYCE & CHRISTOPHER	251 EAST CLAIBORNE P	RCRA NonGen / NLR	Lower	1188, 0.225, North
30		4140 LONG BEACH BLVD	UST	Lower	1244, 0.236, North
31		3855 ATLANTIC AVE	UST	Lower	1266, 0.240, ESE
D32		3750 LONG BEACH BLVD	UST	Lower	1279, 0.242, South
33	PRIVATE RESIDENCE	3805 LINDEN AVE	UST	Lower	1290, 0.244, SE
E34	TOSCO S.S. #0908	4085 ATLANTIC AVE	LUST, CERS	Lower	1369, 0.259, ENE
E35	TOSCO S.S. #0908	4085 ATLANTIC AVE	LUST, HIST CORTESE	Lower	1369, 0.259, ENE
F36	UNOCAL #2033 (FORMER	4155 LONG BEACH BLVD	LUST, CERS	Lower	1552, 0.294, North
F37	UNOCAL #2033 (FORMER	4155 LONG BEACH	HIST CORTESE	Lower	1552, 0.294, North
G38	GRAND PRIX CAR WASH	3700 LONG BEACH BLVD	RCRA-SQG, LUST, UST, SWEEPS UST, HIST UST, CA FII	D Lower	1870, 0.354, South
G39	GRAND PRIX CAR WASH	3700 LONG BEACH	LUST, HIST CORTESE, CERS	Lower	1870, 0.354, South

# MAPPED SITES SUMMARY

Target Property Address: 3917 LONG BEACH BOULEVARD LONG BEACH, CA 90807

Click on Map ID to see full detail.

MAP ID	SITE NAME	ADDRESS	DATABASE ACRONYMS	RELATIVE ELEVATION	DIST (ft. & mi.) DIRECTION
H40	DOD - LBNS BLDG. 401	ADDITION	CPS-SLIC	Lower	1947, 0.369, ESE
H41	DOD-LBNSY BLDG. 104		CPS-SLIC	Lower	1947, 0.369, ESE
H42	LONG BEACH NAVSTA/HO		CPS-SLIC	Lower	1947, 0.369, ESE
H43	DOD - LBNSY DRYDOCK		CPS-SLIC	Lower	1947, 0.369, ESE
H44	DOD-LBNSY CATCH BASI		CPS-SLIC	Lower	1947, 0.369, ESE
H45	DOD-LBNSY BLDG. 210		CPS-SLIC	Lower	1947, 0.369, ESE
H46	DOD-LBNSY BLDG. 132		CPS-SLIC	Lower	1947, 0.369, ESE
H47	DOD-LBNSY BLDG. 129		CPS-SLIC	Lower	1947, 0.369, ESE
H48	DOD-LBNSY BLDG. 128		CPS-SLIC	Lower	1947, 0.369, ESE
H49	TRW PUMP FACILITY		CPS-SLIC	Lower	1947, 0.369, ESE
H50	DOD-LBNSY BLDG. 121		CPS-SLIC	Lower	1947, 0.369, ESE
51	LONG BEACH INDUSTRIA	3701 PACIFIC PLACE	ENVIROSTOR, VCP	Lower	3596, 0.681, WSW
52	TEXACO	3402 ATLANTIC AVE	LUST, AST, CERS HAZ WASTE, CERS TANKS, Cortese,	Lower	4071, 0.771, SSE
53	OIL OPERATORS INC	714 WEST BAKER STREE	ENVIROSTOR	Lower	4748, 0.899, WSW

### TARGET PROPERTY SEARCH RESULTS

The target property was identified in the following records. For more information on this property see page 9 of the attached EDR Radius Map report:

Site	Database(s)	EPA ID
1X FIRE STATION #9 3917 LONG BEACH BLVD LONG BEACH, CA 90806	HAZNET GEPAID: CAC000063093	N/A
FIRE STATION 9 3917 LONG BEACH BLVD LONG BEACH, CA	UST Database: LONG BEACH UST, Date of Gov	N/A ernment Version: 04/22/2019

# **DATABASES WITH NO MAPPED SITES**

No mapped sites were found in EDR's search of available ("reasonably ascertainable ") government records either on the target property or within the search radius around the target property for the following databases:

### STANDARD ENVIRONMENTAL RECORDS

Federal NPL site list	
NPL Proposed NPL NPL LIENS	Proposed National Priority List Sites
Federal Delisted NPL site lis	st
Delisted NPL	National Priority List Deletions
Federal CERCLIS list	
	Federal Facility Site Information listing Superfund Enterprise Management System
Federal RCRA CORRACTS 1	acilities list
CORRACTS	. Corrective Action Report
Federal RCRA non-CORRAC	CTS TSD facilities list
RCRA-TSDF	RCRA - Treatment, Storage and Disposal
Federal RCRA generators lis	st
J	RCRA - Large Quantity Generators
NONA-LQG	Nona - Large Quartity Generators

RCRA-SQG..... RCRA - Small Quantity Generators

RCRA-VSQG......RCRA - Very Small Quantity Generators (Formerly Conditionally Exempt Small Quantity

Generators)

Federal institutional controls / engineering controls registries

LUCIS......Land Use Control Information System US ENG CONTROLS......Engineering Controls Sites List US INST CONTROL......Sites with Institutional Controls

Federal ERNS list

ERNS..... Emergency Response Notification System

State- and tribal - equivalent NPL

RESPONSE...... State Response Sites

State and tribal landfill and/or solid waste disposal site lists

SWF/LF..... Solid Waste Information System

State and tribal leaking storage tank lists

INDIAN LUST..... Leaking Underground Storage Tanks on Indian Land

State and tribal registered storage tank lists

FEMA UST...... Underground Storage Tank Listing

AST...... Aboveground Petroleum Storage Tank Facilities INDIAN UST...... Underground Storage Tanks on Indian Land

State and tribal voluntary cleanup sites

INDIAN VCP...... Voluntary Cleanup Priority Listing VCP...... Voluntary Cleanup Program Properties

State and tribal Brownfields sites

BROWNFIELDS..... Considered Brownfieds Sites Listing

ADDITIONAL ENVIRONMENTAL RECORDS

Local Brownfield lists

US BROWNFIELDS..... A Listing of Brownfields Sites

Local Lists of Landfill / Solid Waste Disposal Sites

WMUDS/SWAT\_\_\_\_\_ Waste Management Unit Database

SWRCY...... Recycler Database

HAULERS...... Registered Waste Tire Haulers Listing

INDIAN ODI\_\_\_\_\_\_ Report on the Status of Open Dumps on Indian Lands DEBRIS REGION 9\_\_\_\_\_ Torres Martinez Reservation Illegal Dump Site Locations

### Local Lists of Hazardous waste / Contaminated Sites

US HIST CDL..... Delisted National Clandestine Laboratory Register AOCONCERN...... Key Areas of Concerns in Los Angeles County

HIST Cal-Sites Database

SCH..... School Property Evaluation Program

### Local Lists of Registered Storage Tanks

CERS TANKS...... California Environmental Reporting System (CERS) Tanks

#### Local Land Records

LIENS...... Environmental Liens Listing
LIENS 2...... CERCLA Lien Information
DEED...... Deed Restriction Listing

### Records of Emergency Release Reports

HMIRS...... Hazardous Materials Information Reporting System CHMIRS..... California Hazardous Material Incident Report System

LDS......Land Disposal Sites Listing
MCS.....Military Cleanup Sites Listing
SPILLS 90.....SPILLS 90 data from FirstSearch

### Other Ascertainable Records

FUDS...... Formerly Used Defense Sites DOD...... Department of Defense Sites

SCRD DRYCLEANERS...... State Coalition for Remediation of Drycleaners Listing

US FIN ASSUR..... Financial Assurance Information

EPA WATCH LIST..... EPA WATCH LIST

TSCA..... Toxic Substances Control Act

TRIS...... Toxic Chemical Release Inventory System

RAATS......RCRA Administrative Action Tracking System

ICIS...... Integrated Compliance Information System

Act)/TSCA (Toxic Substances Control Act)

COAL ASH EPA...... Coal Combustion Residues Surface Impoundments List

PCB TRANSFORMER...... PCB Transformer Registration Database

RADINFO...... Radiation Information Database

HIST FTTS..... FIFRA/TSCA Tracking System Administrative Case Listing

DOT OPS..... Incident and Accident Data

CONSENT..... Superfund (CERCLA) Consent Decrees

INDIAN RESERV..... Indian Reservations

FUSRAP..... Formerly Utilized Sites Remedial Action Program

UMTRA..... Uranium Mill Tailings Sites

LEAD SMELTERS..... Lead Smelter Sites

US AIRS...... Aerometric Information Retrieval System Facility Subsystem

US MINES..... Mines Master Index File

ABANDONED MINES..... Abandoned Mines

FINDS Facility Index System/Facility Registry System DOCKET HWC..... Hazardous Waste Compliance Docket Listing ECHO..... Enforcement & Compliance History Information

UXO...... Unexploded Ordnance Sites

FUELS PROGRAM..... EPA Fuels Program Registered Listing CA BOND EXP. PLAN...... Bond Expenditure Plan

Cortese "Cortese" Hazardous Waste & Substances Sites List CUPA Listings CUPA Resources List

DRYCLEANERS..... Cleaner Facilities EMI\_\_\_\_\_ Emissions Inventory Data ENF..... Enforcement Action Listing

Financial Assurance Information Listing

ICE.....ICE

LOS ANGELES CO. HMS.... HMS: Street Number List

HWP..... EnviroStor Permitted Facilities Listing

HWT...... Registered Hazardous Waste Transporter Database

MINES..... Mines Site Location Listing

MWMP..... Medical Waste Management Program Listing

NPDES Permits Listing

PEST LIC..... Pesticide Regulation Licenses Listing

PROC..... Certified Processors Database

LA Co. Site Mitigation..... Site Mitigation List

UIC Listing

WDS..... Waste Discharge System

WIP..... Well Investigation Program Case List MILITARY PRIV SITES...... MILITARY PRIV SITES (GEOTRACKER)

PROJECT.....PROJECT (GEOTRACKER)

WDR...... Waste Discharge Requirements Listing CIWQS ..... California Integrated Water Quality System

CERS..... CERS

NON-CASE INFO...... NON-CASE INFO (GEOTRACKER) OTHER OIL GAS..... OTHER OIL & GAS (GEOTRACKER) PROD WATER PONDS...... PROD WATER PONDS (GEOTRACKER) SAMPLING POINT SAMPLING POINT (GEOTRACKER)
WELL STIM PROJ Well Stimulation Project (GEOTRACKER)

LOS ANGELES CO LF METHAMEThane Producing Landfills

### **EDR HIGH RISK HISTORICAL RECORDS**

### **EDR Exclusive Records**

EDR MGP..... EDR Proprietary Manufactured Gas Plants

### **EDR RECOVERED GOVERNMENT ARCHIVES**

### Exclusive Recovered Govt. Archives

RGA LF	Recovered Government Archive Solid Waste Facilities List
RGA LUST	Recovered Government Archive Leaking Underground Storage Tank

### **SURROUNDING SITES: SEARCH RESULTS**

Surrounding sites were identified in the following databases.

Elevations have been determined from the USGS Digital Elevation Model and should be evaluated on a relative (not an absolute) basis. Relative elevation information between sites of close proximity should be field verified. Sites with an elevation equal to or higher than the target property have been differentiated below from sites with an elevation lower than the target property.

Page numbers and map identification numbers refer to the EDR Radius Map report where detailed data on individual sites can be reviewed.

Sites listed in **bold italics** are in multiple databases.

Unmappable (orphan) sites are not considered in the foregoing analysis.

#### STANDARD ENVIRONMENTAL RECORDS

#### Federal CERCLIS NFRAP site list

SEMS-ARCHIVE: SEMS-ARCHIVE (Superfund Enterprise Management System Archive) tracks sites that have no further interest under the Federal Superfund Program based on available information. The list was formerly known as the CERCLIS-NFRAP, renamed to SEMS ARCHIVE by the EPA in 2015. EPA may perform a minimal level of assessment work at a site while it is archived if site conditions change and/or new information becomes available. Archived sites have been removed and archived from the inventory of SEMS sites. Archived status indicates that, to the best of EPA's knowledge, assessment at a site has been completed and that EPA has determined no further steps will be taken to list the site on the National Priorities List (NPL), unless information indicates this decision was not appropriate or other considerations require a recommendation for listing at a later time. The decision does not necessarily mean that there is no hazard associated with a given site; it only means that based upon available information, the location is not judged to be potential NPL site.

A review of the SEMS-ARCHIVE list, as provided by EDR, and dated 07/19/2019 has revealed that there is 1 SEMS-ARCHIVE site within approximately 0.5 miles of the target property.

Equal/Higher Elevation	Address	Direction / Distance	Map ID	Page
OIL OPERATORS, INC. Site ID: 0900005 EPA Id: CAD983566399	N OF 405 & E OF 710/	SSW 1/8 - 1/4 (0.205 mi.)	26	33

### State- and tribal - equivalent CERCLIS

ENVIROSTOR: The Department of Toxic Substances Control's (DTSC's) Site Mitigation and Brownfields Reuse Program's (SMBRP's) EnviroStor database identifies sites that have known contamination or sites for which there may be reasons to investigate further. The database includes the following site types: Federal Superfund sites (National Priorities List (NPL)); State Response, including Military Facilities and State Superfund; Voluntary Cleanup; and School sites. EnviroStor provides similar information to the information that was available in CalSites, and provides additional site information, including, but not limited to, identification of formerly-contaminated properties that have been released for reuse, properties where environmental deed restrictions have been recorded to prevent inappropriate land uses, and risk characterization information that is used to assess potential impacts to public health and the environment at contaminated sites.

A review of the ENVIROSTOR list, as provided by EDR, and dated 07/29/2019 has revealed that there are 2 ENVIROSTOR sites within approximately 1 mile of the target property.

Lower Elevation	Address	Direction / Distance	Map ID	Page
LONG BEACH INDUSTRIA Status: Active Facility Id: 70000161	3701 PACIFIC PLACE	WSW 1/2 - 1 (0.681 mi.)	51	72
OIL OPERATORS INC Status: Refer: RWQCB Facility Id: 19290011	714 WEST BAKER STREE	WSW 1/2 - 1 (0.899 mi.)	53	94

### State and tribal leaking storage tank lists

LUST: Leaking Underground Storage Tank (LUST) Sites included in GeoTracker. GeoTracker is the Water Boards data management system for sites that impact, or have the potential to impact, water quality in California, with emphasis on groundwater.

A review of the LUST list, as provided by EDR, has revealed that there are 7 LUST sites within approximately 0.5 miles of the target property.

Equal/Higher Elevation	Address	<b>Direction / Distance</b>	Map ID	Page
DESERT PETROLEUM #21	3910 LONG BEACH BLVD	SSE 0 - 1/8 (0.034 mi.)	A11	16
Database: LUST REG 4, Date of G				
Database: LUST, Date of Governm	ent Version: 06/10/2019			
Status: Completed - Case Closed				
Facility Id: 908070143				
Status: Case Closed				
Global Id: T0603701863				
Global ID: T0603701863				
Lower Elevation	Address	Direction / Distance	Map ID	Page

MOBIL

3991 LONG BEACH

Database: LUST REG 4, Date of Government Version: 09/07/2004

Database: LUST, Date of Government Version: 06/10/2019

Status: Completed - Case Closed

Facility Id: 908070225 Status: Leak being confirmed B19

26

NNE 0 - 1/8 (0.054 mi.)

Global Id: T0603701870 Global ID: T0603701870				
TOSCO S.S. #0908  Database: LUST REG 4, Date of Governmer Facility Id: 908070270  Status: Leak being confirmed Global ID: T0603701875	<b>4085 ATLANTIC AVE</b> nent Version: 09/07/2004	ENE 1/4 - 1/2 (0.259 mi.)	E34	39
TOSCO S.S. #0908  Database: LUST, Date of Government Ver Status: Completed - Case Closed Global Id: T0603701875	<b>4085 ATLANTIC AVE</b> rsion: 06/10/2019	ENE 1/4 - 1/2 (0.259 mi.)	E35	41
UNOCAL #2033 (FORMER  Database: LUST REG 4, Date of Government Ver Status: Completed - Case Closed Facility Id: 908070207 Status: Remedial action (cleanup) Underwer Global Id: T0603701869 Global ID: T0603701869	sion: 06/10/2019	N 1/4 - 1/2 (0.294 mi.)	F36	42
GRAND PRIX CAR WASH  Database: LUST REG 4, Date of Governmer Facility Id: 908070089  Status: Case Closed Global ID: T0603701859	3700 LONG BEACH BLVD eent Version: 09/07/2004	S 1/4 - 1/2 (0.354 mi.)	G38	51
GRAND PRIX CAR WASH  Database: LUST, Date of Government Ver Status: Completed - Case Closed Global Id: T0603701859	<b>3700 LONG BEACH</b> rsion: 06/10/2019	S 1/4 - 1/2 (0.354 mi.)	G39	57

CPS-SLIC: Cleanup Program Sites (CPS; also known as Site Cleanups [SC] and formerly known as Spills, Leaks, Investigations, and Cleanups [SLIC] sites) included in GeoTracker. GeoTracker is the Water Boards data management system for sites that impact, or have the potential to impact, water quality in California, with emphasis on groundwater.

A review of the CPS-SLIC list, as provided by EDR, has revealed that there are 11 CPS-SLIC sites within approximately 0.5 miles of the target property.

Lower Elevation	Address	Direction / Distance	Map ID	Page
DOD - LBNS BLDG. 401 Database: SLIC REG 4, Date of Control Database: CPS-SLIC, Date of Gon Facility Status: Completed - Case Facility Status: No further action Global Id: SLT43157155	overnment Version: 06/10/2019 e Closed	ESE 1/4 - 1/2 (0.369 mi.)	H40	59
DOD-LBNSY BLDG. 104 Database: CPS-SLIC, Date of Go Facility Status: Completed - Case Global Id: SLT43179177		ESE 1/4 - 1/2 (0.369 mi.)	H41	60
LONG BEACH NAVSTA/HO Database: CPS-SLIC, Date of Go	overnment Version: 06/10/2019	ESE 1/4 - 1/2 (0.369 mi.)	H42	60

Facility Status: Completed - Case Closed Global Id: SLT43156154			
DOD - LBNSY DRYDOCK Database: CPS-SLIC, Date of Government Version: 06/10/2019 Facility Status: Completed - Case Closed Global Id: SLT43180178	ESE 1/4 - 1/2 (0.369 mi.)	H43	61
DOD-LBNSY CATCH BASI Database: CPS-SLIC, Date of Government Version: 06/10/2019 Facility Status: Completed - Case Closed Global Id: SLT43175173	ESE 1/4 - 1/2 (0.369 mi.)	H44	61
DOD-LBNSY BLDG. 210 Database: CPS-SLIC, Date of Government Version: 06/10/2019 Facility Status: Completed - Case Closed Global Id: SLT43166164 Global Id: SLT43167165	ESE 1/4 - 1/2 (0.369 mi.)	H45	62
DOD-LBNSY BLDG. 132 Database: CPS-SLIC, Date of Government Version: 06/10/2019 Facility Status: Completed - Case Closed Global Id: SLT43172170 Global Id: SLT43168166	ESE 1/4 - 1/2 (0.369 mi.)	H46	63
DOD-LBNSY BLDG. 129 Database: CPS-SLIC, Date of Government Version: 06/10/2019 Facility Status: Completed - Case Closed Global Id: SLT43174172	ESE 1/4 - 1/2 (0.369 mi.)	H47	64
DOD-LBNSY BLDG. 128 Database: CPS-SLIC, Date of Government Version: 06/10/2019 Facility Status: Completed - Case Closed Global Id: SLT43177175 Global Id: SLT43173171 Global Id: SLT43178176	ESE 1/4 - 1/2 (0.369 mi.)	H48	64
TRW PUMP FACILITY Database: SLIC REG 4, Date of Government Version: 11/17/2004 Database: CPS-SLIC, Date of Government Version: 06/10/2019 Facility Status: Completed - Case Closed Facility Status: No further action required Global Id: SLT4303634	ESE 1/4 - 1/2 (0.369 mi.)	H49	65
DOD-LBNSY BLDG. 121 Database: SLIC REG 4, Date of Government Version: 11/17/2004 Database: CPS-SLIC, Date of Government Version: 06/10/2019 Facility Status: Completed - Case Closed Facility Status: No further action required Global Id: SLT43159157 Global Id: SLT43162160 Global Id: SLT43171169 Global Id: SLT43170168 Global Id: SLT43163161 *Additional key fields are available in the Map Findings section	ESE 1/4 - 1/2 (0.369 mi.)	H50	66

### State and tribal registered storage tank lists

UST: The Underground Storage Tank database contains registered USTs. USTs are regulated under Subtitle I of the Resource Conservation and Recovery Act (RCRA). The data come from the State Water Resources Control Board's Hazardous Substance Storage Container Database.

A review of the UST list, as provided by EDR, has revealed that there are 10 UST sites within approximately 0.25 miles of the target property.

Equal/Higher Elevation	Address	<b>Direction / Distance</b>	Map ID	Page
Not reported Database: LONG BEACH UST, Da	3901 LONG BEACH BLVD te of Government Version: 04/22/2019	SSE 0 - 1/8 (0.027 mi.)	A6	11
BLOCKBUSTER VIDEO Database: LONG BEACH UST, Da	3910 LONG BEACH BLVD te of Government Version: 04/22/2019	SSE 0 - 1/8 (0.034 mi.)	A14	22
Not reported Database: LONG BEACH UST, Da	3860 LONG BEACH BLVD te of Government Version: 04/22/2019	SSE 0 - 1/8 (0.069 mi.)	C22	30
Lower Elevation	Address	Direction / Distance	Map ID	Page
Not reported Database: LONG BEACH UST, Da	3900 LONG BEACH BLVD te of Government Version: 04/22/2019	SE 0 - 1/8 (0.043 mi.)	A17	25
DOUGLAS CENTER Database: UST, Date of Governme Facility Id: 19-060-007227	440 E CARSON ST STE ent Version: 06/10/2019	NE 1/8 - 1/4 (0.189 mi.)	25	33
Not reported Database: LONG BEACH UST, Da	3768 LONG BEACH BLVD te of Government Version: 04/22/2019	S 1/8 - 1/4 (0.221 mi.)	D28	36
Not reported Database: LONG BEACH UST, Da	4140 LONG BEACH BLVD te of Government Version: 04/22/2019	N 1/8 - 1/4 (0.236 mi.)	30	38
Not reported Database: LONG BEACH UST, Da	3855 ATLANTIC AVE te of Government Version: 04/22/2019	ESE 1/8 - 1/4 (0.240 mi.)	31	38
Not reported Database: LONG BEACH UST, Da	3750 LONG BEACH BLVD te of Government Version: 04/22/2019	S 1/8 - 1/4 (0.242 mi.)	D32	38
PRIVATE RESIDENCE Database: LONG BEACH UST, Da	3805 LINDEN AVE te of Government Version: 04/22/2019	SE 1/8 - 1/4 (0.244 mi.)	33	39

### ADDITIONAL ENVIRONMENTAL RECORDS

### Local Lists of Hazardous waste / Contaminated Sites

CERS HAZ WASTE: List of sites in the California Environmental Protection Agency (CalEPA) Regulated Site Portal which fall under the Hazardous Chemical Management, Hazardous Waste Onsite Treatment, Household Hazardous Waste Collection, Hazardous Waste Generator, and RCRA LQ HW Generator programs.

A review of the CERS HAZ WASTE list, as provided by EDR, and dated 08/14/2019 has revealed that there is 1 CERS HAZ WASTE site within approximately 0.25 miles of the target property.

Lower Elevation	Address	Direction / Distance	Map ID	Page
DUNN FAMILY CHIROPRA	4028 LONG BEACH BLVD	NNE 1/8 - 1/4 (0.145 mi.)	24	31

### Local Lists of Registered Storage Tanks

SWEEPS UST: Statewide Environmental Evaluation and Planning System. This underground storage tank listing was updated and maintained by a company contacted by the SWRCB in the early 1990's. The listing is no longer updated or maintained. The local agency is the contact for more information on a site on the SWEEPS list.

A review of the SWEEPS UST list, as provided by EDR, and dated 06/01/1994 has revealed that there is 1 SWEEPS UST site within approximately 0.25 miles of the target property.

Equal/Higher Elevation	Address	Direction / Distance Map II		Page
GASCO SERVICE STATIO	3910 LONG BEACH BLVD	SSE 0 - 1/8 (0.034 mi.)	A12	19
Status: A				
Tank Status: A				
Comp Number: 4857				

HIST UST: Historical UST Registered Database.

A review of the HIST UST list, as provided by EDR, and dated 10/15/1990 has revealed that there are 2 HIST UST sites within approximately 0.25 miles of the target property.

Equal/Higher Elevation	Address	<b>Direction / Distance</b>	Map ID	Page	
GASCO SERVICE STATIO Facility Id: 00000004857	3910 LONG BEACH BLVD	SSE 0 - 1/8 (0.034 mi.)	A15	23	
Lower Elevation	Address	Direction / Distance	Map ID	Page	
EXXON SERVICE STATIO	3995 N LONG BEACH BL	NNE 0 - 1/8 (0.057 mi.)	B20	29	

CA FID UST: The Facility Inventory Database contains active and inactive underground storage tank locations. The source is the State Water Resource Control Board.

A review of the CA FID UST list, as provided by EDR, and dated 10/31/1994 has revealed that there is 1 CA FID UST site within approximately 0.25 miles of the target property.

Equal/Higher Elevation	Address	Direction / Distance Map		ID Page	
GASCO SERVICE STATIO Facility Id: 19014706 Status: A	3910 LONG BEACH BLVD	SSE 0 - 1/8 (0.034 mi.)	A12	19	

### Other Ascertainable Records

RCRA NonGen / NLR: RCRAInfo is EPA's comprehensive information system, providing access to data supporting the Resource Conservation and Recovery Act (RCRA) of 1976 and the Hazardous and Solid Waste Amendments (HSWA) of 1984. The database includes selective information on sites which generate, transport, store, treat and/or dispose of hazardous waste as defined by the Resource Conservation and Recovery Act (RCRA). Non-Generators do not presently generate hazardous waste.

A review of the RCRA NonGen / NLR list, as provided by EDR, and dated 06/24/2019 has revealed that

there are 6 RCRA NonGen / NLR sites within approximately 0.25 miles of the target property.

Equal/Higher Elevation	Address	Direction / Distance	Map ID	Page
FREDERICK MARSHALL A EPA ID:: CAC002987105	3925 LONG BEACH BOUL	SE 0 - 1/8 (0.014 mi.)	A4	10
Lower Elevation	Address	Direction / Distance	Map ID	Page
ROSS NATHAN MD INC D EPA ID:: CAL000432912	3918 LONG BEACH BLVD	E 0 - 1/8 (0.034 mi.)	A9	12
LASER SKIN CARE CENT EPA ID:: CAR000242313	3918 LONG BEACH BLVD	E 0 - 1/8 (0.034 mi.)	A10	13
HEALTHCARE PARTNERS EPA ID:: CAL000409110	3932 LONG BEACH BLVD	NE 0 - 1/8 (0.046 mi.)	B18	25
SPECTRUM CHEMICAL CO EPA ID:: CAD980694681	360 E CARSON ST - 3	NNE 1/8 - 1/4 (0.205 mi.)	27	35
JOYCE & CHRISTOPHER EPA ID:: CAC002986323	251 EAST CLAIBORNE P	N 1/8 - 1/4 (0.225 mi.)	29	37

HIST CORTESE: The sites for the list are designated by the State Water Resource Control Board [LUST], the Integrated Waste Board [SWF/LS], and the Department of Toxic Substances Control [CALSITES]. This listing is no longer updated by the state agency.

A review of the HIST CORTESE list, as provided by EDR, and dated 04/01/2001 has revealed that there are 5 HIST CORTESE sites within approximately 0.5 miles of the target property.

<b>Equal/Higher Elevation</b>	Address	<b>Direction / Distance</b>	Page	
<b>DESERT PETROLEUM #21</b> Reg ld: 908070143	3910 LONG BEACH BLVD	SSE 0 - 1/8 (0.034 mi.)	A11	16
Lower Elevation	Address	Direction / Distance	Map ID	Page
<b>MOBIL</b> Reg ld: 90807225	3991 LONG BEACH	NNE 0 - 1/8 (0.054 mi.)	B19	26
<b>TOSCO S.S. #0908</b> Reg ld: 908070270	4085 ATLANTIC AVE	ENE 1/4 - 1/2 (0.259 mi.)	E35	41
UNOCAL #2033 (FORMER Reg ld: 908070207	4155 LONG BEACH	N 1/4 - 1/2 (0.294 mi.)	F37	51
GRAND PRIX CAR WASH Reg ld: 908070089	3700 LONG BEACH	S 1/4 - 1/2 (0.354 mi.)	G39	57

Notify 65: Listings of all Proposition 65 incidents reported to counties by the State Water Resources Control Board and the Regional Water Quality Control Board. This database is no longer updated by the reporting agency.

A review of the Notify 65 list, as provided by EDR, and dated 06/17/2019 has revealed that there is 1 Notify 65 site within approximately 1 mile of the target property.

Lower Elevation	Address	Direction / Distance	Map ID	Page
TEXACO	3402 ATLANTIC AVE	SSE 1/2 - 1 (0.771 mi.)	52	78

### **EDR HIGH RISK HISTORICAL RECORDS**

#### **EDR Exclusive Records**

EDR Hist Auto: EDR has searched selected national collections of business directories and has collected listings of potential gas station/filling station/service station sites that were available to EDR researchers. EDR's review was limited to those categories of sources that might, in EDR's opinion, include gas station/filling station/service station establishments. The categories reviewed included, but were not limited to gas, gas station, gasoline station, filling station, auto, automobile repair, auto service station, service station, etc. This database falls within a category of information EDR classifies as "High Risk Historical Records", or HRHR. EDR's HRHR effort presents unique and sometimes proprietary data about past sites and operations that typically create environmental concerns, but may not show up in current government records searches.

A review of the EDR Hist Auto list, as provided by EDR, has revealed that there are 6 EDR Hist Auto sites within approximately 0.125 miles of the target property.

Equal/Higher Elevation	qual/Higher Elevation Address		Map ID	Page	
LAUGHTER SERVICE	3901 LONG BEACH BL	SSE 0 - 1/8 (0.027 mi.)	A5	11	
MCCLELLAN S J	3900 VIRGINIA RD	S 0 - 1/8 (0.033 mi.)	A8	12	
PARKS TEXACO SERVICE	3910 LONG BEACH AV	SSE 0 - 1/8 (0.034 mi.)	A13	22	
PARKS TEXACO SERVICE	325 E ROOSEVELT RD	S 0 - 1/8 (0.041 mi.)	A16	24	
ROBINSON J WV	3860 LONG BEACH BL	SSE 0 - 1/8 (0.069 mi.)	C21	30	
CRUCHLEY E F INC	40 LA LINDA DR	SW 0 - 1/8 (0.117 mi.)	23	30	

EDR Hist Cleaner: EDR has searched selected national collections of business directories and has collected listings of potential dry cleaner sites that were available to EDR researchers. EDR's review was limited to those categories of sources that might, in EDR's opinion, include dry cleaning establishments. The categories reviewed included, but were not limited to dry cleaners, cleaners, laundry, laundromat, cleaning/laundry, wash & dry etc. This database falls within a category of information EDR classifies as "High Risk Historical Records", or HRHR. EDR's HRHR effort presents unique and sometimes proprietary data about past sites and operations that typically create environmental concerns, but may not show up in current government records searches.

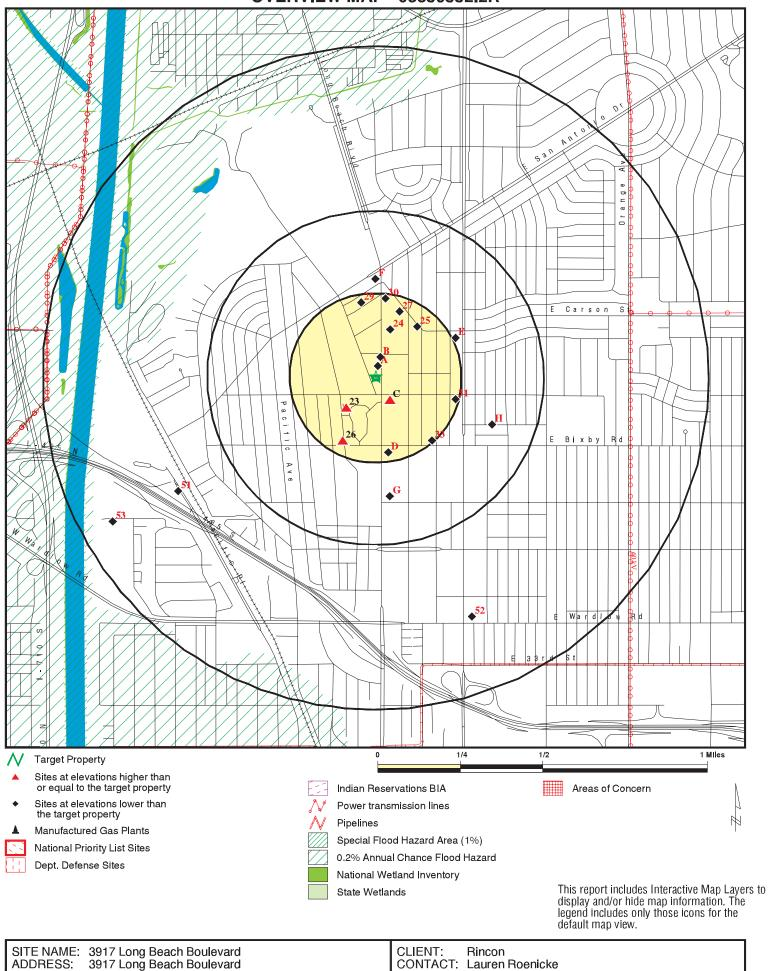
A review of the EDR Hist Cleaner list, as provided by EDR, has revealed that there are 2 EDR Hist Cleaner sites within approximately 0.125 miles of the target property.

Equal/Higher Elevation	Address	Direction / Distance	on / Distance Map ID	
DE WACHTER CAROLINE 3931 LONG BEACH BL		SE 0 - 1/8 (0.008 mi.)	А3	9
			Map ID	_
Lower Elevation	Address	Direction / Distance	Map ID	Page

Due to poor or inadequate address information, the following sites were not mapped. Count: 13 records.

Site Name	Database(s)
K & T LOGISTIC CENTER	CPS-SLIC, CERS
LONG BEACH BLVD R WILLOW ST	CIWQS
CITY OF LONG BEACH - PUBLIC WORKS	HAZNET
LONG BEACH WATER DEPARTMENT	HAZNET
CITY OF LONG BEACH DEPARTMENT OF C	HAZNET
CITY OF LONG BEACH	HAZNET
CITY OF LONG BEACH	HAZNET
CITY OF LONG BEACH REDEVELOPMENT A	HAZNET
EX LONG BEACH,CA ON PACIFIC OC	HMIRS
EX LONG BEACH,CA ON PACIFIC OC	HMIRS
OFF LONG BEACH PORT ON PACIFIC	HMIRS
ACTA SOUTH - PARCEL SE-334	CPS-SLIC
LONG BEACH CITY LANDFILL	RGA LF

# **OVERVIEW MAP - 05839332.2R**



Long Beach CA 90807

33.829696 / 118.189652

LAT/LONG:

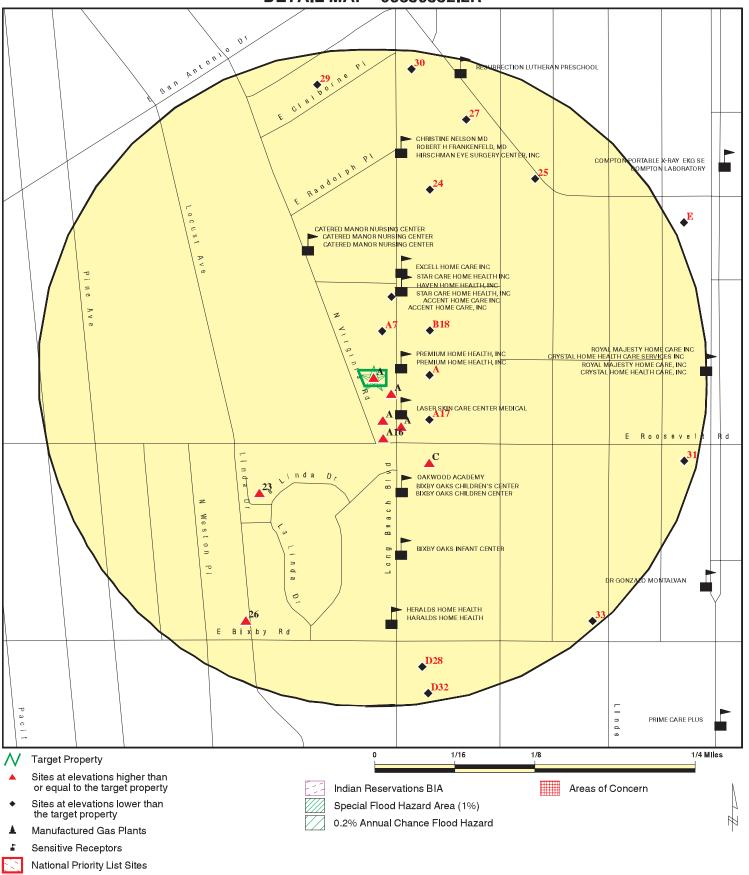
October 22, 2019 3:26 pm

Copyright © 2019 EDR, Inc. © 2015 TomTom Rel. 2015.

INQUIRY #: 05839332.2r

DATE:

### **DETAIL MAP - 05839332.2R**



This report includes Interactive Map Layers to display and/or hide map information. The legend includes only those icons for the default map view.

SITE NAME: 3917 Long Beach Boulevard ADDRESS: 3917 Long Beach Boulevard

Dept. Defense Sites

LAT/LONG:

Long Beach CA 90807 33.829696 / 118.189652 CLIENT: Rincon

CONTACT: Lauren Roenicke INQUIRY #: 05839332.2r

DATE: October 22, 2019 3:27 pm

Database	Search Distance (Miles)	Target Property	< 1/8	1/8 - 1/4	1/4 - 1/2	1/2 - 1	> 1	Total Plotted	
STANDARD ENVIRONMENT	STANDARD ENVIRONMENTAL RECORDS								
Federal NPL site list									
NPL Proposed NPL NPL LIENS	1.000 1.000 1.000		0 0 0	0 0 0	0 0 0	0 0 0	NR NR NR	0 0 0	
Federal Delisted NPL sit	e list								
Delisted NPL	1.000		0	0	0	0	NR	0	
Federal CERCLIS list									
FEDERAL FACILITY SEMS	0.500 0.500		0 0	0 0	0 0	NR NR	NR NR	0 0	
Federal CERCLIS NFRA	P site list								
SEMS-ARCHIVE	0.500		0	1	0	NR	NR	1	
Federal RCRA CORRAC	TS facilities li	st							
CORRACTS	1.000		0	0	0	0	NR	0	
Federal RCRA non-COR	RACTS TSD f	acilities list							
RCRA-TSDF	0.500		0	0	0	NR	NR	0	
Federal RCRA generator	rs list								
RCRA-LQG RCRA-SQG RCRA-VSQG	0.250 0.250 0.250		0 0 0	0 0 0	NR NR NR	NR NR NR	NR NR NR	0 0 0	
Federal institutional con engineering controls reg									
LUCIS US ENG CONTROLS US INST CONTROL	0.500 0.500 0.500		0 0 0	0 0 0	0 0 0	NR NR NR	NR NR NR	0 0 0	
Federal ERNS list									
ERNS	0.001		0	NR	NR	NR	NR	0	
State- and tribal - equiva	lent NPL								
RESPONSE	1.000		0	0	0	0	NR	0	
State- and tribal - equiva	lent CERCLIS	3							
ENVIROSTOR	1.000		0	0	0	2	NR	2	
State and tribal landfill a solid waste disposal site									
SWF/LF	0.500		0	0	0	NR	NR	0	
State and tribal leaking	storage tank l	ists							
LUST	0.500		2	0	5	NR	NR	7	

Database	Search Distance (Miles)	Target Property	< 1/8	1/8 - 1/4	1/4 - 1/2	1/2 - 1	> 1	Total Plotted
INDIAN LUST CPS-SLIC	0.500 0.500		0 0	0 0	0 11	NR NR	NR NR	0 11
State and tribal registere	d storage tar	nk lists						
FEMA UST UST AST INDIAN UST	0.250 0.250 0.250 0.250	1	0 4 0 0	0 6 0	NR NR NR NR	NR NR NR NR	NR NR NR NR	0 11 0 0
State and tribal voluntary	/ cleanup site	es						
INDIAN VCP VCP	0.500 0.500		0 0	0 0	0 0	NR NR	NR NR	0 0
State and tribal Brownfields sites								
BROWNFIELDS	0.500		0	0	0	NR	NR	0
ADDITIONAL ENVIRONMENTAL RECORDS								
Local Brownfield lists								
US BROWNFIELDS	0.500		0	0	0	NR	NR	0
Local Lists of Landfill / Solid Waste Disposal Sites								
WMUDS/SWAT SWRCY HAULERS INDIAN ODI DEBRIS REGION 9 ODI IHS OPEN DUMPS	0.500 0.500 0.001 0.500 0.500 0.500 0.500		0 0 0 0 0 0	0 0 NR 0 0 0	0 0 NR 0 0 0	NR NR NR NR NR NR	NR NR NR NR NR NR	0 0 0 0 0 0
Local Lists of Hazardous waste / Contaminated Sites								
US HIST CDL AOCONCERN HIST Cal-Sites SCH CDL Toxic Pits CERS HAZ WASTE US CDL PFAS	0.001 1.000 1.000 0.250 0.001 1.000 0.250 0.001 0.500		0 0 0 0 0 0 0	NR 0 0 0 NR 0 1 NR	NR 0 0 NR NR 0 NR 0	NR 0 NR NR 0 NR NR	NR NR NR NR NR NR NR	0 0 0 0 0 0 1 0
Local Lists of Registered Storage Tanks								
SWEEPS UST HIST UST CERS TANKS CA FID UST	0.250 0.250 0.250 0.250		1 2 0 1	0 0 0 0	NR NR NR NR	NR NR NR NR	NR NR NR NR	1 2 0 1
Local Land Records								
LIENS	0.001		0	NR	NR	NR	NR	0

Database	Search Distance (Miles)	Target Property	< 1/8	1/8 - 1/4	1/4 - 1/2	1/2 - 1	> 1	Total Plotted
LIENS 2 DEED	0.001 0.500		0	NR 0	NR 0	NR NR	NR NR	0 0
Records of Emergency Release Reports								
HMIRS CHMIRS LDS MCS SPILLS 90	0.001 0.001 0.001 0.001 0.001		0 0 0 0	NR NR NR NR NR	NR NR NR NR NR	NR NR NR NR NR	NR NR NR NR NR	0 0 0 0
Other Ascertainable Rec	cords							
RCRA NonGen / NLR FUDS DOD SCRD DRYCLEANERS US FIN ASSUR EPA WATCH LIST 2020 COR ACTION TSCA TRIS SSTS ROD RMP RAATS PRP PADS ICIS FTTS MLTS COAL ASH DOE COAL ASH DOE COAL ASH EPA PCB TRANSFORMER RADINFO HIST FTTS DOT OPS CONSENT INDIAN RESERV FUSRAP UMTRA LEAD SMELTERS	0.250 1.000 1.000 0.500 0.001 0.001 0.001 0.001 1.000 0.001		4 0 0 0 0 0 0 0 0 0 0 0 0 0 0 0 0 0 0 0	2 0 0 0 NR 0 RR 0 R R NR R R R R R R O R R NR O O O O NR NR NR O NR NR NR O O O O	NOOORRRRRORRRRRRRRRORRROOOOR	NOORRAR NRORRAR NRRRRRRRR NROOORR	NR R R R R R R R R R R R R R R R R R R	600000000000000000000000000000000000000
US AIRS US MINES ABANDONED MINES FINDS DOCKET HWC ECHO UXO FUELS PROGRAM CA BOND EXP. PLAN Cortese CUPA Listings	0.001 0.250 0.250 0.001 0.001 0.001 1.000 0.250 1.000 0.500 0.250		0 0 0 0 0 0 0	NR 0 0 NR NR NR 0 0 0	NR NR NR NR NR NR O NR O NR	NR NR NR NR NR NR O NR O NR	NR NR NR NR NR NR NR NR NR	0 0 0 0 0 0 0

Database	Search Distance (Miles)	Target Property	< 1/8	1/8 - 1/4	1/4 - 1/2	1/2 - 1	> 1	Total Plotted
DRYCLEANERS EMI ENF Financial Assurance HAZNET ICE HIST CORTESE LOS ANGELES CO. HMS HWP HWT MINES MWMP NPDES PEST LIC PROC Notify 65 LA Co. Site Mitigation UIC UIC GEO WASTEWATER PITS WDS WIP MILITARY PRIV SITES PROJECT WDR CIWQS CERS NON-CASE INFO OTHER OIL GAS	0.250 0.001 0.001 0.001 0.001 0.001 0.500 0.001 1.000 0.250 0.250 0.250 0.001 0.001 0.001 0.001 0.500 1.000 0.001 0.001 0.001 0.001 0.001 0.001 0.001 0.001	1	< 1/8 0 0 0 0 0 0 0 0 0 0 0 0 0 0 0 0 0 0 0	O R NR NR O R O O O O O R R O O R O R O	NR NR NR NR ORR NR N	NR R R R R O R R R R R R R R R R R R R R		0 0 0 0 0 1 0 0 0 0 0 0 0 0 0 0 0 0 0 0
PROD WATER PONDS SAMPLING POINT WELL STIM PROJ LOS ANGELES CO LF ME	0.001 0.001 0.001 TH <b>DASUE</b> )		0 0 0	NR NR NR 0	NR NR NR 0	NR NR NR NR	NR NR NR NR	0 0 0
EDR HIGH RISK HISTORICAL RECORDS								
EDR Exclusive Records								
EDR MGP EDR Hist Auto EDR Hist Cleaner	1.000 0.125 0.125		0 6 2	0 NR NR	0 NR NR	0 NR NR	NR NR NR	0 6 2
EDR RECOVERED GOVERNMENT ARCHIVES								
Exclusive Recovered Govt. Archives								
RGA LF RGA LUST	0.001 0.001		0 0	NR NR	NR NR	NR NR	NR NR	0 0
- Totals		2	24	10	19	3	0	58

Search

Distance (Miles)

Target Property

< 1/8 1/8 - 1/4

1/4 - 1/2

1/2 - 1 > 1

Total Plotted

NOTES:

Database

TP = Target Property

NR = Not Requested at this Search Distance

Sites may be listed in more than one database

Direction Distance

Distance EDR ID Number Elevation Site EDR ID Number Database(s) EPA ID Number

A1 1X FIRE STATION #9 HAZNET \$123705979

N/A

Target 3917 LONG BEACH BLVD Property LONG BEACH, CA 90806

Site 1 of 17 in cluster A

Actual: HAZNET: 111 ft. Name:

Name: 1X FIRE STATION #9
Address: 3917 LONG BEACH BLVD
City,State,Zip: LONG BEACH, CA 908060000

Year: 1988

GEPAID: CAC000063093

Contact: FIRE CHIEF JAMES SOUDERS

Telephone: 2134362219 Mailing Name: Not reported

Mailing Address: 400 WEST BROADWAY
Mailing City,St,Zip: LONG BEACH, CA 908060000

Gen County: Los Angeles
TSD EPA ID: CAT080025711
TSD County: San Bernardino

Tons: 0

CA Waste Code: 213-Hydrocarbon solvents (benzene, hexane, Stoddard, Etc.)

Method: 01-

Facility County: Los Angeles

A2 FIRE STATION 9 UST U003660956
Target 3917 LONG BEACH BLVD N/A

Target 3917 LONG BEACH BLVD Property LONG BEACH, CA

Site 2 of 17 in cluster A

Actual: LONG BEACH UST:

**111 ft.** DATA AS OF 02/25/2014:

Name: FIRE STATION 9
Address: 3917 LONG BEACH BLVD
City,State,Zip: LONG BEACH, CA
Region: LONG BEACH

Tanks: 0T

Tank Test: Not reported Leak Test: Not reported Tank Status: Not reported

A3 DE WACHTER CAROLINE MRS EDR Hist Cleaner 1009162793

SE 3931 LONG BEACH BLR 4

< 1/8 LONG BEACH, CA

0.008 mi.

40 ft. Site 3 of 17 in cluster A

Relative: EDR Hist Cleaner

Higher

Actual: Year: Name: Type:

111 ft. 1948 DE WACHTER CAROLINE MRS CLOTHES PRESSERS AND CLEANERS

1948 DE WACHTER CAROLINE MRS CLOTHES PRESSERS AND CLEANERS

N/A

Direction Distance

Distance Elevation Site EDR ID Number Database(s) EPA ID Number

A4 FREDERICK MARSHALL AND DONOVAN EDWARD RICKETTS RCRA NonGen / NLR 1024767230 SE 3925 LONG BEACH BOULEVARD CAC002987105

SE 3925 LONG BEACH BOULEVARD < 1/8 LONG BEACH, CA 90807

0.014 mi.

75 ft. Site 4 of 17 in cluster A
Relative: RCRA NonGen / NLR:

Higher Date form received by agency: 2018-10-30 00:00:00.0

Actual: Facility name: FREDERICK MARSHALL AND DONOVAN EDWARD RICKETTS

111 ft. Facility address: 3925 LONG BEACH BOULEVARD LONG BEACH, CA 90807-2614

EPA ID: CAC002987105

Mailing address: 5350 MARYBELLE LANE

SHINGLE SPRINGS, CA 95682-8368

Contact: FRED RICKETTS
Contact address: 5350 MARYBELLE LANE

SHINGLE SPRINGS, CA 95682-8368

Contact country: Not reported Contact telephone: 916-225-0014

Contact email: STEPHANIECRUZ@ALLIANCE-ENVIRO.COM

EPA Region: 09

Classification: Non-Generator

Description: Handler: Non-Generators do not presently generate hazardous waste

Owner/Operator Summary:

Owner/operator name: FRED RICKETTS
Owner/operator address: 5350 MARYBELLE LANE

SHINGLE SPRINGS, CA 95682

Owner/operator country: Not reported
Owner/operator telephone: 916-225-0014
Owner/operator email: Not reported
Owner/operator fax: Not reported
Owner/operator extension: Not reported
Legal status: Other

Owner/Operator Type: Operator
Owner/Op start date: Not reported
Owner/Op end date: Not reported

Owner/operator name: FREDERICK MARSHALL AND DONOVAN EDWA

Owner/operator address: 5350 MARYBELLE LANE

SHINGLE SPRINGS, CA 95682

Owner/operator country: Not reported 916-225-0014 Owner/operator telephone: Owner/operator email: Not reported Owner/operator fax: Not reported Not reported Owner/operator extension: Other Legal status: Owner/Operator Type: Owner Owner/Op start date: Not reported Owner/Op end date: Not reported

Handler Activities Summary:

U.S. importer of hazardous waste: No Mixed waste (haz. and radioactive): No Recycler of hazardous waste: No Transporter of hazardous waste: No Treater, storer or disposer of HW: No Underground injection activity: No

Direction Distance

**EDR ID Number** Elevation Site Database(s) **EPA ID Number** 

#### FREDERICK MARSHALL AND DONOVAN EDWARD RICKETTS (Continued)

1024767230

On-site burner exemption: No Furnace exemption: No Used oil fuel burner: No Used oil processor: No User oil refiner: No Used oil fuel marketer to burner: No Used oil Specification marketer: No Used oil transfer facility: No Used oil transporter: No

Violation Status: No violations found

Α5 **LAUGHTER SERVICE EDR Hist Auto** 1008996152

3901 LONG BEACH BLVD N/A

SSE < 1/8 LONG BEACH, CA

0.027 mi.

Site 5 of 17 in cluster A 143 ft.

Relative: **EDR Hist Auto** 

Higher

Year: Name: Type:

Actual: MCCLELLAN STEWART GASOLINE AND OIL SERVICE STATIONS 1944 112 ft.

1948 MC CLELLAN J S GASOLINE AND OIL SERVICE STATIONS GASOLINE AND OIL SERVICE STATIONS MC CLELLAN J S 1948

LAUGHTER SERVICE **GASOLINE STATIONS** 1952 **GASOLINE STATIONS** 1952 LAUGHTER SERVICE

1955 LAUGHTER SERVICE STATION Not reported

1957 LAUGHTER SERVICE STATION **GASOLINE STATIONS** 1957 LAUGHTER SERVICE STATION **GASOLINE STATIONS** 

UST U003920098 **A6** 

SSE 3901 LONG BEACH BLVD N/A < 1/8 LONG BEACH, CA

0.027 mi.

143 ft. Site 6 of 17 in cluster A

LONG BEACH UST: Relative: Higher DATA AS OF 02/25/2014:

Actual: Not reported Name:

112 ft. Address: 3901 LONG BEACH BLVD City,State,Zip: LONG BEACH, CA LONG BEACH

Region: Tanks:

Tank Test: Not reported Leak Test: Not reported Not reported Tank Status:

Direction Distance

Distance Elevation Site EDR ID Number

EDR ID Number

EPA ID Number

A7 LOS CERRITOS CLEANERS EDR Hist Cleaner 1009142909

N/A

North 3937 LONG BEACH BLVD < 1/8 LONG BEACH, CA

0.030 mi.

160 ft. Site 7 of 17 in cluster A

Relative: EDR Hist Cleaner

Lower

Actual: Year: Name: Type:

109 ft. 1963 LOS CERRITOS CLEANERS CLEANERS AND DYERS

1963 LOS CERRITOS CLEANERS CLEANERS AND DYERS

A8 MCCLELLAN S J EDR Hist Auto 1009050521

South 3900 VIRGINIA RD N/A

< 1/8 LONG BEACH, CA

0.033 mi.

174 ft. Site 8 of 17 in cluster A

Relative:

EDR Hist Auto

Higher

Actual: Year: Name: Type:

113 ft. 1939 MCCLELLAN S J GASOLINE AND OIL SERVICE STATIONS

A9 ROSS NATHAN MD INC DBA THE HAND & WRIST CENTER RCRA NonGen / NLR 1024864351
East 3918 LONG BEACH BLVD #100 CAL000432912

< 1/8 LONG BEACH, CA 90807

0.034 mi.

178 ft. Site 9 of 17 in cluster A

Relative: RCRA NonGen / NLR:

Lower Date form received by agency: 2018-01-03 00:00:00.0

Actual: Facility name: ROSS NATHAN MD INC DBA THE HAND & WRIST CENTER

108 ft. Facility address: 3918 LONG BEACH BLVD #100

LONG BEACH, CA 90807

EPA ID: CAL000432912
Contact: PAMELA TAUNTON

Contact address: 3918 LONG BEACH BLVD #100

LONG BEACH, CA 90807

Contact country: Not reported Contact telephone: 562-424-9000

Contact email: PAM@HANDWRISTCENTER.COM

EPA Region: 09

Classification: Non-Generator

Description: Handler: Non-Generators do not presently generate hazardous waste

Owner/Operator Summary:

Owner/operator name: PAMELA TAUNTON

Owner/operator address: 3918 LONG BEACH BLVD #100

LONG BEACH, CA 90807

Owner/operator country: Not reported Owner/operator telephone: 562-424-9000 Owner/operator email: Not reported Owner/operator fax: Not reported Not reported Owner/operator extension: Legal status: Other Owner/Operator Type: Operator Owner/Op start date: Not reported Owner/Op end date: Not reported

Direction Distance

Elevation Site Database(s) EPA ID Number

### ROSS NATHAN MD INC DBA THE HAND & WRIST CENTER (Continued)

1024864351

**EDR ID Number** 

Owner/operator name: ROSS NATHAN MD INC
Owner/operator address: 3918 LONG BEACH BLVD #100

LONG BEACH, CA 90807

Owner/operator country: Not reported Owner/operator telephone: 562-424-9000 Owner/operator email: Not reported Owner/operator fax: Not reported Not reported Owner/operator extension: Other Legal status: Owner/Operator Type: Owner Owner/Op start date: Not reported Owner/Op end date: Not reported

Handler Activities Summary:

U.S. importer of hazardous waste: No Mixed waste (haz. and radioactive): No Recycler of hazardous waste: No Transporter of hazardous waste: Yes Treater, storer or disposer of HW: No Underground injection activity: No On-site burner exemption: Nο Furnace exemption: No Used oil fuel burner: No Used oil processor: No User oil refiner: No Used oil fuel marketer to burner: No Used oil Specification marketer: No Used oil transfer facility: No Used oil transporter: No

Violation Status: No violations found

A10 LASER SKIN CARE CENTER
East 3918 LONG BEACH BLVD

LONG BEACH, CA 90807

0.034 mi.

< 1/8

178 ft. Site 10 of 17 in cluster A

Relative: RCRA NonGen / NLR:

LowerDate form received by agency: 2015-03-25 00:00:00.0Actual:Facility name:LASER SKIN CARE CENTER108 ft.Facility address:3918 LONG BEACH BLVD

STE 200

LONG BEACH, CA 90807-2685

EPA ID: CAR000242313
Mailing address: 3828 SCHAUFELE AVE

STE 300

LONG BEACH, CA 90808

Contact: REBECCA LUNA

Contact address: 3828 SCHAUFELE AVE STE 300

LONG BEACH, CA 90808

Contact country: US

Contact telephone: 562-997-1144 Contact email: Not reported

EPA Region: 09

Classification: Non-Generator

Description: Handler: Non-Generators do not presently generate hazardous waste

1016447634

CAR000242313

RCRA NonGen / NLR

**FINDS** 

**ECHO** 

Direction Distance Elevation

Site Database(s) EPA ID Number

### LASER SKIN CARE CENTER (Continued)

1016447634

**EDR ID Number** 

Owner/Operator Summary:

Owner/operator name: LASER CARE SPECIALISTS

Owner/operator address: Not reported

Not reported

Owner/operator country: US

Owner/operator telephone: Not reported
Owner/operator email: Not reported
Owner/operator fax: Not reported
Owner/operator extension: Not reported
Not reported
Not reported
Not reported
Private
Owner/Operator Type:

Owner/Operator Type: Operator

Owner/Op start date: 1997-02-10 00:00:00.0

Owner/Op end date: Not reported

Owner/operator name: BRYNA KANE MD AND EDWARD GLASSBERG MD

Owner/operator address: 3918 LONG BEACH BLVD STE 200

LONG BEACH, CA 90807

Owner/operator country: US

Owner/operator telephone: 562-997-1144
Owner/operator email: Not reported
Owner/operator fax: Not reported
Owner/operator extension: Not reported
Legal status: Private

Owner/Operator Type: Owner

Owner/Op start date: 1997-02-10 00:00:00.0

Owner/Op end date: Not reported

### Handler Activities Summary:

U.S. importer of hazardous waste: No Mixed waste (haz. and radioactive): No Recycler of hazardous waste: No Transporter of hazardous waste: No Treater, storer or disposer of HW: No Underground injection activity: No On-site burner exemption: No Furnace exemption: No Used oil fuel burner: No Used oil processor: No User oil refiner: No Used oil fuel marketer to burner: Nο Used oil Specification marketer: No Used oil transfer facility: No Used oil transporter: No

### Historical Generators:

Date form received by agency: 2013-10-01 00:00:00.0
Site name: LASER SKIN CARE CENTER
Classification: Small Quantity Generator

#### Hazardous Waste Summary:

. Waste code: 121

. Waste name: Alkaline solution (pH >12.5) with metals (antimony, arsenic, barium,

beryllium, cadmium, chromium, cobalt, copper, lead, mercury, molybdenum, nickel, selenium, silver, thallium, vanadium, and zinc)

Map ID MAP FINDINGS Direction

**EDR ID Number** Distance Elevation **EPA ID Number** Site Database(s)

LASER SKIN CARE CENTER (Continued)

Waste code:

122

Waste name:

Alkaline solution without metals (pH > 12.5)

Waste code:

Waste name: Aqueous solution (2 < pH < 12.5) containing reactive anions (azide,

bromate, chlorate, cyanide, fluoride, hypochlorite, nitrite,

perchlorate, and sulfide anions)

Waste code:

Waste name: Unspecified aqueous solution

Waste code: 212

Waste name: Oxygenated solvents (acetone, butanol, ethyl acetate, etc.)

Waste code: 291 Waste name: Latex waste

Waste code: 513

Waste name: Empty containers less than 30 gallons

Waste code: 551

Waste name: Laboratory waste chemicals

Waste code:

Waste name: Liquids with pH < 2

Waste code: D001

Waste name: **IGNITABLE WASTE** 

Waste code: D002

**CORROSIVE WASTE** Waste name:

Waste code: D011 Waste name: **SILVER** 

Waste code: F003

THE FOLLOWING SPENT NONHALOGENATED SOLVENTS: XYLENE, ACETONE, ETHYL Waste name:

> ACETATE, ETHYL BENZENE, ETHYL ETHER, METHYL ISOBUTYL KETONE, N-BUTYL ALCOHOL, CYCLOHEXANONE, AND METHANOL; ALL SPENT SOLVENT

MIXTURES/BLENDS CONTAINING, BEFORE USE, ONLY THE ABOVE SPENT NONHALOGENATED SOLVENTS; AND ALL SPENT SOLVENT MIXTURES/BLENDS CONTAINING, BEFORE USE, ONE OR MORE OF THE ABOVE NONHALOGENATED SOLVENTS, AND A TOTAL OF TEN PERCENT OR MORE (BY VOLUME) OF ONE OR MORE OF THOSE SOLVENTS LISTED IN F001, F002, F004, AND F005; AND STILL BOTTOMS FROM THE RECOVERY OF THESE SPENT SOLVENTS AND SPENT SOLVENT

MIXTURES.

Waste code: F006

WASTEWATER TREATMENT SLUDGES FROM ELECTROPLATING OPERATIONS, EXCEPT Waste name:

FROM THE FOLLOWING PROCESSES: (1) SULFURIC ACID ANODIZING OF ALUMINUM;

(2) TIN PLATING ON CARBON STEEL; (3) ZINC PLATING (SEGREGATED BASIS) ON CARBON STEEL; (4) ALUMINUM OR ZINC-ALUMINUM PLATING ON CARBON STEEL; (5) CLEANING/STRIPPING ASSOCIATED WITH TIN, ZINC, AND ALUMINUM PLATING ON CARBON STEEL; AND (6) CHEMICAL ETCHING AND MILLING OF

ALUMINUM.

P058 Waste code:

1016447634

MAP FINDINGS Map ID

Direction Distance

**EDR ID Number** Elevation Site Database(s) **EPA ID Number** 

### LASER SKIN CARE CENTER (Continued)

1016447634

Waste name: ACETIC ACID, FLUORO-, SODIUM SALT (OR) FLUOROACETIC ACID, SODIUM SALT

P082 Waste code:

METHANIMINE, N-METHYL-N-NITROSO- (OR) N-NITROSODIMETHYLAMINE Waste name:

Waste code:

Waste name: ACETIC ACID, ETHYL ESTER (I) (OR) ETHYL ACETATE (I)

Waste code: U122

Waste name: FORMALDEHYDE

U239 Waste code:

BENZENE, DIMETHYL- (I,T) (OR) XYLENE (I) Waste name:

Violation Status: No violations found

FINDS:

Registry ID: 110056300943

Environmental Interest/Information System

RCRAInfo is a national information system that supports the Resource Conservation and Recovery Act (RCRA) program through the tracking of events and activities related to facilities that generate, transport, and treat, store, or dispose of hazardous waste. RCRAInfo allows RCRA program staff to track the notification, permit, compliance, and

corrective action activities required under RCRA.

Click this hyperlink while viewing on your computer to access additional FINDS: detail in the EDR Site Report.

ECHO:

Envid: 1016447634 Registry ID: 110056300943

DFR URL: http://echo.epa.gov/detailed-facility-report?fid=110056300943

LUST S102428767 **DESERT PETROLEUM #210** 

**HIST CORTESE** SSE 3910 LONG BEACH BLVD N/A < 1/8 LONG BEACH, CA 90807 **CERS** 

0.034 mi.

A11

112 ft.

179 ft. Site 11 of 17 in cluster A

Relative: LUST REG 4: Higher Region: Regional Board: Actual:

Los Angeles County: 908070143 Facility Id: Status: Case Closed Substance: Gasoline Substance Quantity: Not reported Local Case No: Not reported Case Type: Groundwater

Abatement Method Used at the Site: Not reported

04

Global ID: T0603701863 W Global ID: Not reported Staff: UNK Local Agency: 19060

MAP FINDINGS Map ID

Direction Distance

**EDR ID Number** Elevation Site Database(s) **EPA ID Number** 

3/11/1988

### **DESERT PETROLEUM #210 (Continued)**

S102428767

Cross Street: ROOSEVELT RD **Enforcement Type:** Not reported Date Leak Discovered: Not reported

Date Leak First Reported:

Date Leak Record Entered: 3/25/1995 Date Confirmation Began: Not reported Date Leak Stopped: Not reported

Date Case Last Changed on Database: 3/20/1996 Date the Case was Closed: 3/19/1996

How Leak Discovered: Not reported How Leak Stopped: Not reported Not reported Cause of Leak: Leak Source: Not reported Operator: Not reported Water System: Not reported Not reported Well Name:

Approx. Dist To Production Well (ft): 6954.7168738371555110403524097

Source of Cleanup Funding: Not reported Preliminary Site Assessment Workplan Submitted: Not reported Preliminary Site Assessment Began: Not reported Pollution Characterization Began: Not reported Remediation Plan Submitted: Not reported Remedial Action Underway: Not reported Post Remedial Action Monitoring Began: Not reported Not reported **Enforcement Action Date:** Historical Max MTBE Date: Not reported Hist Max MTBE Conc in Groundwater: Not reported Hist Max MTBE Conc in Soil: Not reported Significant Interim Remedial Action Taken: Not reported

GW Qualifier: Not reported Soil Qualifier: Not reported Organization: Not reported Owner Contact: Not reported

Responsible Party: **DESERT PETROLEUM** 

2060 KNOLLS DRIVE VENTURA CA. SUITE 100 RP Address:

LUST Program: 33.8289688 / -1 Lat/Long: Local Agency Staff: Not reported Beneficial Use: Not reported Priority: Not reported Cleanup Fund Id: Not reported Suspended: Not reported Assigned Name: Not reported

CONFIRMATION SOIL ANALYSIS SHOWED 3400 MG/KG TPH. ADDITIONALSAMPLING Summary:

RECOMMENDED TO LONG BEACH BEFORE CASE CLOSURE.

LUST:

**DESERT PETROLEUM #210** Name: Address: 3910 LONG BEACH BLVD City, State, Zip: LONG BEACH, CA 90807 LONG BEACH, CITY OF Lead Agency: Case Type: **LUST Cleanup Site** 

Geo Track: http://geotracker.waterboards.ca.gov/profile\_report.asp?global\_id=T0603701863

Global Id: T0603701863 Latitude: 33.8291379 Longitude: -118.1893095

Status: Completed - Case Closed

Direction Distance

Elevation Site Database(s) EPA ID Number

### **DESERT PETROLEUM #210 (Continued)**

S102428767

**EDR ID Number** 

 Status Date:
 03/19/1996

 Case Worker:
 CP

 RB Case Number:
 908070143

Local Agency: LONG BEACH, CITY OF

File Location: Not reported Local Case Number: Not reported

Potential Media Affect: Other Groundwater (uses other than drinking water)

Potential Contaminants of Concern: Gasoline
Site History: Not reported

LUST:

Global Id: T0603701863

Contact Type: Local Agency Caseworker

Contact Name: CARMEN PIRO

Organization Name: LONG BEACH, CITY OF Address: 2525 GRAND AVE. City: LONG BEACH

Email: carmen.piro@longbeach.gov

Phone Number: 5625704137

Global Id: T0603701863

Contact Type: Regional Board Caseworker

Contact Name: YUE RONG

Organization Name: LOS ANGELES RWQCB (REGION 4)

Address: 320 W. 4TH ST., SUITE 200

City: Los Angeles

Email: yrong@waterboards.ca.gov

Phone Number: Not reported

LUST:

 Global Id:
 T0603701863

 Action Type:
 Other

 Date:
 03/11/1988

 Action:
 Leak Reported

LUST:

Global Id: T0603701863

Status: Open - Case Begin Date

Status Date: 03/11/1988

Global Id: T0603701863

Status: Completed - Case Closed

Status Date: 03/19/1996

HIST CORTESE:

edr\_fname: DESERT PETROLEUM #210
edr\_fadd1: 3910 LONG BEACH
City,State,Zip: LONG BEACH, CA 90807

Region: CORTESE
Facility County Code: 19
Reg By: LTNKA
Reg Id: 908070143

CERS:

Name: DESERT PETROLEUM #210

MAP FINDINGS Map ID

Direction Distance

**EDR ID Number** Elevation Site Database(s) **EPA ID Number** 

### **DESERT PETROLEUM #210 (Continued)**

S102428767

Address: 3910 LONG BEACH BLVD LONG BEACH, CA 90807 City,State,Zip:

Site ID: 259492 CERS ID: T0603701863

**CERS** Description: Leaking Underground Storage Tank Cleanup Site

Affiliation:

Local Agency Caseworker Affiliation Type Desc:

Entity Name: CARMEN PIRO - LONG BEACH, CITY OF

Entity Title: Not reported Affiliation Address: 2525 GRAND AVE. Affiliation City: LONG BEACH CA

Affiliation State:

Affiliation Country: Not reported Affiliation Zip: Not reported Affiliation Phone: 5625704137

Affiliation Type Desc: Regional Board Caseworker

Entity Name: YUE RONG - LOS ANGELES RWQCB (REGION 4)

Entity Title: Not reported

Affiliation Address: 320 W. 4TH ST., SUITE 200

Affiliation City: Los Angeles

Affiliation State: CA

Affiliation Country: Not reported Not reported Affiliation Zip: Affiliation Phone: Not reported

**GASCO SERVICE STATION #210** 3910 LONG BEACH BLVD

0.034 mi.

A12 SSE

< 1/8

Site 12 of 17 in cluster A 179 ft.

SWEEPS UST: Relative:

Higher GASCO SERVICE STATION #210 Name: Address: 3910 LONG BEACH BLVD Actual:

LONG BEACH 112 ft. City:

LONG BEACH, CA 90807

Status: Active Comp Number: 4857 Number:

Board Of Equalization: Not reported Referral Date: 07-01-85 Not reported Action Date: Created Date: 02-29-88

Owner Tank Id:

SWRCB Tank Id: 19-060-004857-000001

Tank Status: Α

20000 Capacity: Active Date: 07-01-85 Tank Use: M.V. FUEL STG: Content: **LEADED** 

Number Of Tanks:

Name: GASCO SERVICE STATION #210 Address: 3910 LONG BEACH BLVD

LONG BEACH City:

SWEEPS UST

**CA FID UST** 

S101618140

N/A

Direction
Distance

Elevation Site Database(s) EPA ID Number

## GASCO SERVICE STATION #210 (Continued)

S101618140

**EDR ID Number** 

Status: Active
Comp Number: 4857
Number: 9

Board Of Equalization: Not reported Referral Date: 07-01-85
Action Date: Not reported Created Date: 02-29-88

Owner Tank Id: 2

SWRCB Tank Id: 19-060-004857-000002

Tank Status: A
Capacity: 20000
Active Date: 07-01-85
Tank Use: M.V. FUEL
STG: P

Content: LEADED
Number Of Tanks: Not reported

Name: GASCO SERVICE STATION #210 Address: 3910 LONG BEACH BLVD

City: LONG BEACH

Status: Active
Comp Number: 4857
Number: 9

Board Of Equalization: Not reported Referral Date: 07-01-85
Action Date: Not reported Created Date: 02-29-88

Owner Tank Id: 3

SWRCB Tank ld: 19-060-004857-000003

 Tank Status:
 A

 Capacity:
 20000

 Active Date:
 07-01-85

 Tank Use:
 M.V. FUEL

 STG:
 P

Content: LEADED
Number Of Tanks: Not reported

Name: GASCO SERVICE STATION #210 Address: 3910 LONG BEACH BLVD

City: LONG BEACH

Status: Active Comp Number: 4857 Number: 9

Board Of Equalization: Not reported Referral Date: 07-01-85 Action Date: Not reported Created Date: 02-29-88

Owner Tank Id:

SWRCB Tank ld: 19-060-004857-000004

Tank Status: A

 Capacity:
 20000

 Active Date:
 07-01-85

 Tank Use:
 M.V. FUEL

 STG:
 P

STG: P
Content: LEADED
Number Of Tanks: Not reported

Direction Distance

Elevation Site Database(s) EPA ID Number

## GASCO SERVICE STATION #210 (Continued)

S101618140

**EDR ID Number** 

Name: GASCO SERVICE STATION #210 Address: 3910 LONG BEACH BLVD

City: LONG BEACH

Status: Active Comp Number: 4857 Number: 9

Board Of Equalization: Not reported Referral Date: 07-01-85
Action Date: Not reported Created Date: 02-29-88

Owner Tank Id: 5

SWRCB Tank Id: 19-060-004857-000005

Tank Status: A
Capacity: 20000
Active Date: 07-01-85
Tank Use: M.V. FUEL
STG: P

Content: LEADED
Number Of Tanks: Not reported

Name: GASCO SERVICE STATION #210 Address: 3910 LONG BEACH BLVD

City: LONG BEACH

Status: Active Comp Number: 4857 Number: 9

Board Of Equalization: Not reported Referral Date: 07-01-85 Action Date: Not reported Created Date: 02-29-88

Owner Tank Id: 6

SWRCB Tank Id: 19-060-004857-000006

Tank Status: A
Capacity: 20000
Active Date: 07-01-85
Tank Use: M.V. FUEL
STG: P
Content: LEADED
Number Of Tanks: Not reported

Name: GASCO SERVICE STATION #210 Address: 3910 LONG BEACH BLVD

City: LONG BEACH

Status: Active
Comp Number: 4857
Number: 9

Board Of Equalization: Not reported Referral Date: 07-01-85 Action Date: Not reported Created Date: 02-29-88

Owner Tank Id: 7

SWRCB Tank ld: 19-060-004857-000007

Tank Status: A
Capacity: 10000
Active Date: 07-01-85
Tank Use: M.V. FUEL

STG: F

Direction Distance

**EDR ID Number** Elevation Site Database(s) **EPA ID Number** 

GASCO SERVICE STATION #210 (Continued)

Content: **REG UNLEADED** Number Of Tanks: Not reported

CA FID UST:

Facility ID: 19014706 Regulated By: **UTNKA** Regulated ID: 00004857 Cortese Code: Not reported SIC Code: Not reported Facility Phone: 2135957848 Mail To: Not reported Mailing Address: P O BOX Mailing Address 2: Not reported

Mailing City, St, Zip: LONG BEACH 90807

Contact: Not reported Not reported Contact Phone: DUNs Number: Not reported NPDES Number: Not reported EPA ID: Not reported Comments: Not reported Active Status:

PARKS TEXACO SERVICE STATION 1009018381 A13 **EDR Hist Auto** 

3910 LONG BEACH AVE E SSE

< 1/8 LONG BEACH, CA

0.034 mi.

179 ft. Site 13 of 17 in cluster A

Relative:

EDR Hist Auto

Higher

A14

Year: Name: Type: Actual:

1969 PARKS TEXACO SERVICE STATION **GASOLINE STATIONS** 112 ft.

3910 LONG BEACH BLVD SSE

**BLOCKBUSTER VIDEO** 

< 1/8 LONG BEACH, CA

0.034 mi.

179 ft. Site 14 of 17 in cluster A

Relative: Higher

112 ft.

DATA AS OF 02/25/2014:

LONG BEACH UST:

Actual:

**BLOCKBUSTER VIDEO** Name: Address: 3910 LONG BEACH BLVD

> City,State,Zip: LONG BEACH, CA Region: LONG BEACH

Tanks: 0T

Tank Test: Not reported Leak Test: Not reported Not reported Tank Status:

S101618140

N/A

UST U003660955

N/A

Direction Distance

**EDR ID Number** Elevation Site Database(s) **EPA ID Number** 

A15 **GASCO SERVICE STATION 210** HIST UST U001566163 N/A

SSE 3910 LONG BEACH BLVD LONG BEACH, CA 90807 < 1/8

0.034 mi.

179 ft. Site 15 of 17 in cluster A

Relative: HIST UST: Higher **GASCO SERVICE STATION 210** Name: Address: 3910 LONG BEACH BLVD Actual: City,State,Zip: LONG BEACH, CA 90807 112 ft.

File Number: 000276A9

URL: http://geotracker.waterboards.ca.gov/ustpdfs/pdf/000276A9.pdf

Region: STATE Facility ID: 00000004857 Facility Type: Gas Station Other Type: Not reported Contact Name: PAUL MARTINEZ Telephone: 2135957848

Owner Name: DESERT PETROLEUM.INC. POST OFFICE BOX 1601 Owner Address: Owner City, St, Zip: OXNARD, CA 93032

Total Tanks: 0007

Tank Num: 001 Container Num: 1

Year Installed: Not reported Tank Capacity: 00020000 Tank Used for: **PRODUCT** Type of Fuel: **REGULAR** Container Construction Thickness: 1/4

Leak Detection: Stock Inventor

Tank Num: 002 Container Num:

Year Installed: Not reported Tank Capacity: 00020000 Tank Used for: **PRODUCT REGULAR** Type of Fuel: Container Construction Thickness: 1/4

Leak Detection: Stock Inventor

003 Tank Num: Container Num: 3

Year Installed: Not reported Tank Capacity: 00020000 **PRODUCT** Tank Used for: Type of Fuel: 06

Container Construction Thickness: 1/4

Leak Detection: Stock Inventor

Tank Num: 004 Container Num:

Not reported Year Installed: Tank Capacity: 00020000 **PRODUCT** Tank Used for: Type of Fuel: 06 Container Construction Thickness: 1/4

Leak Detection: Stock Inventor

Direction Distance

**EDR ID Number** Elevation Site Database(s) **EPA ID Number** 

# **GASCO SERVICE STATION 210 (Continued)**

U001566163

Tank Num: 005 Container Num: 5

Year Installed: Not reported Tank Capacity: 00020000 **PRODUCT** Tank Used for: Type of Fuel: 06 1/4 Container Construction Thickness:

Leak Detection: Stock Inventor

Tank Num: 006 Container Num: 6

Year Installed: Not reported 00020000 Tank Capacity: Tank Used for: **PRODUCT** Type of Fuel: 06 Container Construction Thickness: 1/4

Leak Detection: Stock Inventor

Tank Num: 007 Container Num: 7

Year Installed: Not reported Tank Capacity: 00010000 Tank Used for: **PRODUCT** Type of Fuel: UNLEADED

Container Construction Thickness: 1/4

Leak Detection: Stock Inventor

Click here for Geo Tracker PDF:

A16 PARKS TEXACO SERVICE STATIONS **EDR Hist Auto** 1009017315 N/A

South 325 E ROOSEVELT RD < 1/8 LONG BEACH, CA

0.041 mi.

Site 16 of 17 in cluster A 216 ft.

Relative:

**EDR Hist Auto** 

Higher Actual: Year: Name: Type: PARKS OIL CO **GASOLINE STATIONS** 1952 113 ft. PARKS OIL CO **GASOLINE STATIONS** 1952 1957 PARKS OIL CO **GASOLINE STATIONS** 1957 PARKS OIL CO **GASOLINE STATIONS** GASOLINE STATIONS PARKS TEXACO SERVICE STATIONS 1969 1969 PARKS TEXACO SERVICE STATIONS **GASOLINE STATIONS** 1969 PARKS OIL CO INC **Gasoline Service Stations** 1969 PARKS SERVICE STATIONS Gasoline Service Stations 1970 PARKS OIL CO INC **Gasoline Service Stations** 1970 PARKS SERVICE STATIONS 1971

**Gasoline Service Stations** CASHUBAK INC **Gasoline Service Stations** 1972 PARKS OIL CO INC Gasoline Service Stations 1973 PARKS OIL CO INC Gasoline Service Stations Gasoline Service Stations 1974 PARKS OIL COMPANY INC Gasoline Service Stations 1976 PARKS OIL COMPANY INC 1977 PARKS OIL COMPANY INC Gasoline Service Stations 1978 PARKS OIL COMPANY INC Gasoline Service Stations 1979 PARKS OIL COMPANY INC **Gasoline Service Stations** 

Direction Distance

**EDR ID Number** Elevation Site Database(s) **EPA ID Number** 

A17 UST U003920097 SE

3900 LONG BEACH BLVD N/A

LONG BEACH, CA < 1/8

0.043 mi.

227 ft. Site 17 of 17 in cluster A Relative: LONG BEACH UST: Lower DATA AS OF 02/25/2014:

Actual: Not reported Name:

110 ft. 3900 LONG BEACH BLVD Address:

City, State, Zip: LONG BEACH, CA Region: LONG BEACH 0F

Tanks:

Tank Test: Not reported Leak Test: Not reported Tank Status: Not reported

B18 **HEALTHCARE PARTNERS MEDICAL GRP** RCRA NonGen / NLR 1024850988 ΝE CAL000409110

3932 LONG BEACH BLVD LONG BEACH, CA 90807 < 1/8

0.046 mi.

243 ft. Site 1 of 3 in cluster B

Relative: RCRA NonGen / NLR: Lower Date form received by agency: 2015-08-07 00:00:00.0

Facility name: HEALTHCARE PARTNERS MEDICAL GRP Actual:

Facility address: 3932 LONG BEACH BLVD 107 ft. LONG BEACH, CA 90807

EPA ID: CAL000409110

LUIS DIAZ GARCIA Contact: 19191 S VERMONT AVE Contact address: TORRANCE, CA 90502

Contact country: Not reported Contact telephone: 310-354-4289

LDGARCIA@HEALTHCAREPARTNERS.COM Contact email:

EPA Region:

Classification: Non-Generator

Description: Handler: Non-Generators do not presently generate hazardous waste

Owner/Operator Summary:

LUIS DIAZ GARCIA Owner/operator name: Owner/operator address: 19191 S VERMONT AVE

TORRANCE, CA 90502

Owner/operator country: Not reported Owner/operator telephone: 310-354-4289 Owner/operator email: Not reported Owner/operator fax: Not reported Owner/operator extension: Not reported Legal status: Other Owner/Operator Type: Operator Owner/Op start date: Not reported Owner/Op end date: Not reported

Owner/operator name: HEALTHCARE PARTNERS LLC Owner/operator address: 3932 LONG BEACH BLVD LONG BEACH, CA 90807

Owner/operator country: Not reported Owner/operator telephone: 562-304-2100 Owner/operator email: Not reported

Direction Distance

**EDR ID Number** Elevation Site Database(s) **EPA ID Number** 

## **HEALTHCARE PARTNERS MEDICAL GRP (Continued)**

1024850988

S104406353

Owner/operator fax: Not reported Owner/operator extension: Not reported Legal status: Other Owner/Operator Type: Owner Owner/Op start date: Not reported Owner/Op end date: Not reported

Handler Activities Summary:

U.S. importer of hazardous waste: No Mixed waste (haz. and radioactive): No Recycler of hazardous waste: No Transporter of hazardous waste: Yes Treater, storer or disposer of HW: No Underground injection activity: No On-site burner exemption: No Furnace exemption: No Used oil fuel burner: No Used oil processor: No User oil refiner: No Used oil fuel marketer to burner: No Used oil Specification marketer: Nο Used oil transfer facility: No Used oil transporter: No

Violation Status: No violations found

B19 **MOBIL** LUST

HIST CORTESE **NNE** 3991 LONG BEACH N/A **CERS** 

LONG BEACH, CA 90807 < 1/8

0.054 mi.

283 ft. Site 2 of 3 in cluster B

Relative: LUST REG 4: Lower Region: Regional Board: 04 Actual:

Los Angeles County: 108 ft. Facility Id: 908070225

> Leak being confirmed Status:

Substance:

Substance Quantity: Not reported Local Case No: Not reported Case Type: Soil

Abatement Method Used at the Site: Not reported

Global ID: T0603701870 W Global ID: Not reported Staff: UNK Local Agency: 19060

Cross Street: ROOSEVELT RD Enforcement Type: Not reported Date Leak Discovered: 10/24/1984

Date Leak First Reported: 10/24/1984

Date Leak Record Entered: 9/16/1996 Date Confirmation Began: 10/24/1984 Date Leak Stopped: Not reported

Date Case Last Changed on Database: 10/24/1984 Date the Case was Closed: Not reported

How Leak Discovered: Tank Closure How Leak Stopped: Not reported

Direction Distance

**EDR ID Number** Elevation Site Database(s) **EPA ID Number** 

**MOBIL** (Continued) S104406353

Cause of Leak: Not reported Leak Source: Tank Operator: Not reported Water System: Not reported Well Name: Not reported

Approx. Dist To Production Well (ft): 6978.3288713039812607948820912

Source of Cleanup Funding: Tank Preliminary Site Assessment Workplan Submitted: Not reported Preliminary Site Assessment Began: Not reported Pollution Characterization Began: Not reported Remediation Plan Submitted: Not reported Not reported Remedial Action Underway: Post Remedial Action Monitoring Began: Not reported **Enforcement Action Date:** Not reported Historical Max MTBE Date: Not reported Hist Max MTBE Conc in Groundwater: Not reported Not reported Hist Max MTBE Conc in Soil: Significant Interim Remedial Action Taken: Not reported

GW Qualifier: Not reported Soil Qualifier: Not reported Organization: Not reported Owner Contact: Not reported Responsible Party: **BLANK RP** 

RP Address: 3655 SOTO ST S LOS ANGELES CA 90058

Program: LUST

Lat/Long: 33.8305188 / -1 Local Agency Staff: Not reported Beneficial Use: Not reported Priority: Not reported Cleanup Fund Id: Not reported Suspended: Not reported Assigned Name: Not reported Summary: Not reported

LUST:

Name: **MOBIL** 

Address: 3991 LONG BEACH City, State, Zip: LONG BEACH, CA 90807 LONG BEACH, CITY OF Lead Agency: Case Type: LUST Cleanup Site

Geo Track: http://geotracker.waterboards.ca.gov/profile\_report.asp?global\_id=T0603701870

Global Id: T0603701870 Latitude: 33.830446 Longitude: -118.1893622

Status: Completed - Case Closed

04/03/2009 Status Date: Case Worker: CP RB Case Number: 908070225

LONG BEACH, CITY OF Local Agency:

File Location: Not reported Local Case Number: Not reported Potential Media Affect: Soil Potential Contaminants of Concern: Aviation Site History: Not reported

LUST:

Global Id: T0603701870

Direction Distance

Elevation Site Database(s) EPA ID Number

MOBIL (Continued) S104406353

Contact Type: Local Agency Caseworker

Contact Name: CARMEN PIRO
Organization Name: LONG BEACH, CITY OF
Address: 2525 GRAND AVE.
City: LONG BEACH

Email: carmen.piro@longbeach.gov

Phone Number: 5625704137

Global Id: T0603701870

Contact Type: Regional Board Caseworker

Contact Name: YUE RONG

Organization Name: LOS ANGELES RWQCB (REGION 4)

Address: 320 W. 4TH ST., SUITE 200

City: Los Angeles

Email: yrong@waterboards.ca.gov

Phone Number: Not reported

LUST:

Global Id: T0603701870
Action Type: ENFORCEMENT
Date: 07/31/2006

Action: InterAgency Agreement

 Global Id:
 T0603701870

 Action Type:
 Other

 Date:
 10/24/1984

 Action:
 Leak Discovery

 Global Id:
 T0603701870

 Action Type:
 Other

 Date:
 10/24/1984

 Action:
 Leak Reported

LUST:

Global Id: T0603701870

Status: Open - Case Begin Date

Status Date: 10/24/1984

Global Id: T0603701870

Status: Open - Site Assessment

Status Date: 10/24/1984

Global Id: T0603701870

Status: Completed - Case Closed

Status Date: 04/03/2009

HIST CORTESE:

edr\_fname: MOBIL

edr\_fadd1: 3991 LONG BEACH
City,State,Zip: LONG BEACH, CA 90807

Region: CORTESE
Facility County Code: 19
Reg By: LTNKA
Reg Id: 90807225

**EDR ID Number** 

Direction Distance

Elevation Site Database(s) EPA ID Number

MOBIL (Continued) S104406353

CERS:

Name: MOBIL

Address: 3991 LONG BEACH
City, State, Zip: LONG BEACH, CA 90807

 Site ID:
 223734

 CERS ID:
 T0603701870

CERS Description: Leaking Underground Storage Tank Cleanup Site

Affiliation:

Affiliation Type Desc: Local Agency Caseworker

Entity Name: CARMEN PIRO - LONG BEACH, CITY OF

Entity Title: Not reported
Affiliation Address: 2525 GRAND AVE.
Affiliation City: LONG BEACH

Affiliation State: CA

Affiliation Country: Not reported
Affiliation Zip: Not reported
Affiliation Phone: 5625704137

Affiliation Type Desc: Regional Board Caseworker

Entity Name: YUE RONG - LOS ANGELES RWQCB (REGION 4)

Entity Title: Not reported

Affiliation Address: 320 W. 4TH ST., SUITE 200

Affiliation City: Los Angeles Affiliation State: CA

Affiliation Country: Not reported
Affiliation Zip: Not reported
Affiliation Phone: Not reported

B20 EXXON SERVICE STATION HIST UST S118409877
NNE 3995 N LONG BEACH BLVD N/A

NNE 3995 N LONG BEACH BLVD < 1/8 LONG BEACH, CA 90806

0.057 mi.

302 ft. Site 3 of 3 in cluster B

Relative: HIST UST:

LowerName:EXXON SERVICE STATIONActual:Address:3995 N LONG BEACH BLVD107 ft.City,State,Zip:LONG BEACH, CA 90806

File Number: 0002662B

URL: http://geotracker.waterboards.ca.gov/ustpdfs/pdf/0002662B.pdf

Region: Not reported Not reported Facility ID: Facility Type: Not reported Other Type: Not reported Contact Name: Not reported Not reported Telephone: Not reported Owner Name: Not reported Owner Address: Owner City, St, Zip: Not reported Not reported Total Tanks:

Tank Num: Not reported Container Num: Not reported Year Installed: Not reported Tank Capacity: Not reported Tank Used for: Not reported

**EDR ID Number** 

Direction Distance

**EDR ID Number** Elevation Site Database(s) **EPA ID Number** 

**EXXON SERVICE STATION (Continued)** 

S118409877

U003920096

UST

Type of Fuel: Not reported Not reported Container Construction Thickness: Leak Detection: Not reported

Click here for Geo Tracker PDF:

C21 **ROBINSON J WV EDR Hist Auto** 1008994311

3860 LONG BEACH BLVD SSE N/A

LONG BEACH, CA < 1/8

0.069 mi.

364 ft. Site 1 of 2 in cluster C

Relative: Higher

**EDR Hist Auto** 

Year: Name: Type: Actual:

**ROBINSON J WV** GASOLINE AND OIL SERVICE STATIONS 1948 112 ft. 1948 **ROBINSON J WV** GASOLINE AND OIL SERVICE STATIONS

> 1952 **DUFFY S TEXACO SERVICE GASOLINE STATIONS GASOLINE STATIONS** 1952 **DUFFY S TEXACO SERVICE**

1955 LOS CERRITOS TEXACO STATION Not reported 1976 **FIVE-POINT SUPER SERVICE** Not reported

3860 LONG BEACH BLVD N/A

SSE < 1/8 LONG BEACH, CA

0.069 mi.

C22

364 ft. Site 2 of 2 in cluster C Relative: LONG BEACH UST: Higher

DATA AS OF 02/25/2014: Actual: Name:

Not reported 112 ft. 3860 LONG BEACH BLVD Address:

LONG BEACH, CA City,State,Zip: Region: LONG BEACH

Tanks: 0F Tank Test: Not reported Leak Test: Not reported Tank Status: Not reported

23 **CRUCHLEY E F INC EDR Hist Auto** 1021704240 SW **40 LA LINDA DR** N/A

< 1/8 LONG BEACH, CA 90807

0.117 mi. 617 ft.

Relative: **EDR Hist Auto** Higher

Year: Name: Type: Actual: 1972 CRUCHLEY E F INC Carwashes 116 ft.

1973 CRUCHLEY E F INC Carwashes 1974 CRUCHLEY E F INC Carwashes 1975 CRUCHLEY E F INC Carwashes 1976 CRUCHLEY E F INC Carwashes

Direction Distance

Distance Elevation Site EDR ID Number

EDR ID Number

EPA ID Number

24 DUNN FAMILY CHIROPRACTIC CERS HAZ WASTE S123537830 NNE 4028 LONG BEACH BLVD STE 202 N/A

1/8-1/4 0.145 mi. 765 ft.

Relative: CERS HAZ WASTE:

LONG BEACH, CA 90807

 Lower
 Name:
 DUNN FAMILY CHIROPRACTIC

 Actual:
 Address:
 4028 LONG BEACH BLVD STE 202

106 ft. City,State,Zip: LONG BEACH, CA 90807

 Site ID:
 427345

 CERS ID:
 10716799

CERS Description: Hazardous Waste Generator

Evaluation:

Eval General Type: Compliance Evaluation Inspection

Eval Date: 04-26-2016

Violations Found: No

Eval Type: Routine done by local agency

Eval Notes: 4028 L.B. BLVD

Eval Division: Long Beach Environmental Heath

Eval Program: HW
Eval Source: CERS

Eval General Type: Compliance Evaluation Inspection

Eval Date: 09-12-2017

Violations Found: No

Eval Type: Routine done by local agency

Eval Notes: 4028 L.B. BLVD-OWNER-M.J. BUTTS
Eval Division: Long Beach Environmental Heath

Eval Program: HW
Eval Source: CERS

Eval General Type: Other/Unknown Eval Date: 10-04-2017

Violations Found: No

Eval Type: Other, not routine, done by local agency
Eval Notes: 4028 L.B. BLVD-VIOLATION CORRECTED

Eval Division: Long Beach Environmental Heath

Eval Program: HW
Eval Source: CERS

Eval General Type: Compliance Evaluation Inspection

Eval Date: 11-15-2018

Violations Found: No

Eval Type: Routine done by local agency

Eval Notes: 4028 L.B. BLVD, #202- MYRON BUTTS- NO HWG GENERATION THIS YEAR. HE

PLANS TO SWITCH OVER TO DIGITAL X-RAY EQUIPMENT NEXT YEAR. CERS

UPDATED AT TIME OF INSPECTION

Eval Division: Long Beach Environmental Heath

Eval Program: HW
Eval Source: CERS

Affiliation:

Affiliation Type Desc: CUPA District

Entity Name: Long Beach Environmental Heath

Entity Title: Not reported
Affiliation Address: 2525 Grand Avenue
Affiliation City: Long Beach

Direction Distance

Elevation Site Database(s) EPA ID Number

## **DUNN FAMILY CHIROPRACTIC (Continued)**

S123537830

**EDR ID Number** 

Affiliation State: CA

Affiliation Country: Not reported
Affiliation Zip: 90815
Affiliation Phone: (562) 570-4131

Affiliation Type Desc: Environmental Contact

Entity Name: Myron Butts
Entity Title: Not reported

Affiliation Address: 4028 Long Beach Blvd #202

Affiliation City: Long Beach

Affiliation State: CA

Affiliation Country: Not reported Affiliation Zip: 90807
Affiliation Phone: Not reported

Affiliation Type Desc: Facility Mailing Address

Entity Name: Mailing Address
Entity Title: Not reported

Affiliation Address: 4028 Long Beach Blvd #202

Affiliation City: Long Beach

Affiliation State: CA

Affiliation Country: Not reported Affiliation Zip: 90807

Affiliation Phone: Not reported

Affiliation Type Desc: Legal Owner
Entity Name: Myron Butts
Entity Title: Not reported

Affiliation Address: drmjbutts@hotmail.com

Affiliation City: Long Beach

Affiliation State: CA

Affiliation Country: United States
Affiliation Zip: 90807

Affiliation Phone: (562) 981-0555

Affiliation Type Desc: Parent Corporation
Entity Name: Dunn Family Chiropractic

Entity Title: Not reported
Affiliation Address: Not reported
Affiliation City: Not reported
Affiliation State: Not reported
Affiliation Country: Not reported
Affiliation Zip: Not reported
Affiliation Phone: Not reported

Affiliation Type Desc: Document Preparer

**Entity Name:** Myron Butts **Entity Title:** Not reported Affiliation Address: Not reported Affiliation City: Not reported Affiliation State: Not reported Affiliation Country: Not reported Not reported Affiliation Zip: Affiliation Phone: Not reported

Affiliation Type Desc: Identification Signer

Entity Name: Myron Butts

Direction Distance

**EDR ID Number** Elevation Site Database(s) **EPA ID Number** 

**DUNN FAMILY CHIROPRACTIC (Continued)** 

S123537830

**Entity Title:** Pres Affiliation Address: Not reported Affiliation City: Not reported Affiliation State: Not reported Affiliation Country: Not reported Affiliation Zip: Not reported Affiliation Phone: Not reported

Affiliation Type Desc: Operator Entity Name: Myron Butts Entity Title: Not reported Affiliation Address: Not reported Affiliation City: Not reported Affiliation State: Not reported Affiliation Country: Not reported Affiliation Zip: Not reported Affiliation Phone: (562) 981-0555

**DOUGLAS CENTER** UST U003779423 25 ΝE 440 E CARSON ST STE 100 N/A

1/8-1/4 0.189 mi.

Relative:

999 ft.

UST:

LONG BEACH, CA 90807

Lower Name: **DOUGLAS CENTER** Address: 440 E CARSON ST STE 100 Actual: City,State,Zip: LONG BEACH, CA 90807 103 ft.

19-060-007227 Facility ID:

Permitting Agency: LONG BEACH, CITY OF

Latitude: 33.83205 Longitude: -118.18748

26 **OIL OPERATORS, INC. NORTH PROPERTY** SEMS-ARCHIVE 1003877938 ssw N OF 405 & E OF 710/W OF LOS CERATES PRK CAD983566399

1/8-1/4 LONG BEACH, CA 90807

0.205 mi. 1083 ft.

Relative: SEMS Archive:

Higher Site ID: 0900005 EPA ID: CAD983566399 Actual: 115 ft.

Cong District: 32 FIPS Code: 06037 FF: N

NPL: Not on the NPL

Non NPL Status: NFRAP-Site does not qualify for the NPL based on existing information

SEMS Archive Detail:

09 Region: Site ID: 0900005 EPA ID: CAD983566399

Site Name: OIL OPERATORS, INC. NORTH PROPERTY

NPL: Ν FF: Ν OU: 00

Direction Distance

**EDR ID Number** Elevation Site Database(s) **EPA ID Number** 

## **OIL OPERATORS, INC. NORTH PROPERTY (Continued)**

1003877938

VS Action Code:

ARCH SITE Action Name: SEQ:

Start Date: Not reported 1997-02-28 05:00:00 Finish Date: Not reported Qual: **Current Action Lead:** EPA Perf In-Hse

Region: 09 Site ID: 0900005 EPA ID: CAD983566399

Site Name: OIL OPERATORS, INC. NORTH PROPERTY

NPL: Ν FF: Ν OU: 00 Action Code: PΑ Action Name: PΑ SEQ:

Start Date: Not reported 1990-09-11 04:00:00 Finish Date:

Qual:

Current Action Lead: **EPA Perf** 

Region: 09 Site ID: 0900005 EPA ID: CAD983566399

Site Name: OIL OPERATORS, INC. NORTH PROPERTY

NPL: FF: Ν OU: 00 Action Code: DS Action Name: **DISCVRY** 

SEQ:

Start Date: 1990-04-17 04:00:00 1990-04-17 04:00:00 Finish Date: Not reported Qual: Current Action Lead: EPA Perf

Region: 09 Site ID: 0900005 EPA ID: CAD983566399

Site Name: OIL OPERATORS, INC. NORTH PROPERTY

NPL: Ν FF: Ν OU: 00 Action Code: PΑ Action Name: PΑ SEQ:

Start Date: Not reported 1997-02-18 05:00:00 Finish Date:

Qual: Ν **Current Action Lead:** St Perf

Direction Distance

Elevation Site Database(s) EPA ID Number

 27
 SPECTRUM CHEMICAL CO
 RCRA NonGen / NLR 1000181885

 NNE
 360 E CARSON ST - 3
 FINDS CAD980694681

LONG BEACH, CA 90807 ECHO

1/8-1/4 0.205 mi. 1084 ft.

Relative: RCRA NonGen / NLR:

Lower Date form received by agency: 1982-11-16 00:00:00.0

Actual: Facility name: SPECTRUM CHEMICAL CO
105 ft. Facility address: 360 E CARSON ST - 3
LONG BEACH, CA 90807

EPA ID: CAD980694681

Mailing address: PO BOX 91011

LONG BEACH, CA 90809

Contact: ENVIRONMENTAL MANAGER

Contact address: 360 E CARSON ST - 3

LONG BEACH, CA 90807

Contact country: US

Contact telephone: 213-426-3737 Contact email: Not reported

EPA Region: 09

Classification: Non-Generator

Description: Handler: Non-Generators do not presently generate hazardous waste

Owner/Operator Summary:

Owner/operator name: MAHONEY ROBERT SR

Owner/operator address: NOT REQUIRED

NOT REQUIRED, ME 99999

Owner/operator country: Not reported
Owner/operator telephone: 415-555-1212
Owner/operator email: Not reported
Owner/operator fax: Not reported
Owner/operator extension: Not reported
Legal status: Private
Owner/Operator Type: Owner

Owner/Operator Type: Owner
Owner/Op start date: Not reported
Owner/Op end date: Not reported

Owner/operator name: NOT REQUIRED Owner/operator address: NOT REQUIRED

NOT REQUIRED, ME 99999

Owner/operator country: Not reported 415-555-1212 Owner/operator telephone: Owner/operator email: Not reported Owner/operator fax: Not reported Owner/operator extension: Not reported Legal status: Private Owner/Operator Type: Operator Owner/Op start date: Not reported Owner/Op end date: Not reported

Handler Activities Summary:

U.S. importer of hazardous waste: No Mixed waste (haz. and radioactive): No Recycler of hazardous waste: No Transporter of hazardous waste: Yes Treater, storer or disposer of HW: No Underground injection activity: No

**EDR ID Number** 

Direction Distance

**EDR ID Number** Elevation Site Database(s) **EPA ID Number** 

#### **SPECTRUM CHEMICAL CO (Continued)**

1000181885

On-site burner exemption: No Furnace exemption: No Used oil fuel burner: No Used oil processor: No User oil refiner: No Used oil fuel marketer to burner: No Used oil Specification marketer: No Used oil transfer facility: No Used oil transporter: No

Violation Status: No violations found

FINDS:

Registry ID: 110002670654

Environmental Interest/Information System

RCRAInfo is a national information system that supports the Resource Conservation and Recovery Act (RCRA) program through the tracking of events and activities related to facilities that generate, transport, and treat, store, or dispose of hazardous waste. RCRAInfo allows RCRA program staff to track the notification, permit, compliance, and corrective action activities required under RCRA.

Click this hyperlink while viewing on your computer to access additional FINDS: detail in the EDR Site Report.

ECHO:

Envid: 1000181885 Registry ID: 110002670654

DFR URL: http://echo.epa.gov/detailed-facility-report?fid=110002670654

D28 UST U003920095 3768 LONG BEACH BLVD N/A

South 1/8-1/4 LONG BEACH, CA 0.221 mi.

1168 ft. Site 1 of 2 in cluster D

LONG BEACH UST: Relative: Lower DATA AS OF 02/25/2014:

Actual: Not reported Name: 109 ft.

3768 LONG BEACH BLVD Address: LONG BEACH, CA City,State,Zip: Region: LONG BEACH

Tanks: 0F

Tank Test: Not reported Leak Test: Not reported Tank Status: Not reported

Direction Distance

Distance Elevation Site EDR ID Number Database(s) EPA ID Number

 29
 JOYCE & CHRISTOPHER WILSON
 RCRA NonGen / NLR
 1024766454

 North
 251 EAST CLAIBORNE PL
 CAC002986323

1/8-1/4 LONG BEACH, CA 90807 0.225 mi. 1188 ft.

Relative: RCRA NonGen / NLR:

Lower Date form received by agency: 2018-10-24 00:00:00.0

Actual: Facility name: JOYCE & CHRISTOPHER WILSON 107 ft. Facility address: 251 EAST CLAIBORNE PL LONG BEACH, CA 90807-2612

EPA ID: CAC002986323

Contact: JOYCE & CHRISTOPHER WILSON

Contact address: 251 EAST CLAIBORNE PL

LONG BEACH, CA 90807-2612

Contact country: Not reported Contact telephone: 562-987-2555

Contact email: GENEVADEGUIRE@ALLIANCE-ENVIRO.COM

EPA Region: 09

Classification: Non-Generator

Description: Handler: Non-Generators do not presently generate hazardous waste

Owner/Operator Summary:

Owner/operator name: JOYCE & CHRISTOPHER WILSON

Owner/operator address: 251 EAST CLAIBORNE PL

LONG BEACH, CA 90807

Owner/operator country: Not reported Owner/operator telephone: 562-987-2555 Owner/operator email: Not reported Owner/operator fax: Not reported Owner/operator extension: Not reported Legal status: Other Owner/Operator Type: Owner Owner/Op start date: Not reported Owner/Op end date: Not reported

Owner/operator name: JOYCE & CHRISTOPHER WILSON

Owner/operator address: 251 EAST CLAIBORNE PL LONG BEACH, CA 90807

Owner/operator country: Not reported 562-987-2555 Owner/operator telephone: Owner/operator email: Not reported Owner/operator fax: Not reported Owner/operator extension: Not reported Legal status: Other Operator Owner/Operator Type: Owner/Op start date: Not reported Owner/Op end date: Not reported

Handler Activities Summary:

U.S. importer of hazardous waste: No Mixed waste (haz. and radioactive): No Recycler of hazardous waste: No Transporter of hazardous waste: No Treater, storer or disposer of HW: No Underground injection activity: No On-site burner exemption: No Furnace exemption: No

Direction Distance

**EDR ID Number** Elevation Site Database(s) **EPA ID Number** 

**JOYCE & CHRISTOPHER WILSON (Continued)** 

1024766454

Used oil fuel burner: No Used oil processor: No User oil refiner: No Used oil fuel marketer to burner: No Used oil Specification marketer: No Used oil transfer facility: No Used oil transporter: No

No violations found Violation Status:

30 UST U003920099 N/A

North 4140 LONG BEACH BLVD 1/8-1/4 LONG BEACH, CA

0.236 mi. 1244 ft.

Relative: LONG BEACH UST: Lower DATA AS OF 02/25/2014:

Actual: Not reported Name: 105 ft.

4140 LONG BEACH BLVD Address: LONG BEACH, CA City,State,Zip: Region: LONG BEACH Tanks: 0F

Tank Test: Not reported Leak Test: Not reported Tank Status: Not reported

31 UST U003919826

**ESE** 3855 ATLANTIC AVE LONG BEACH, CA

1/8-1/4 0.240 mi. 1266 ft.

Relative: LONG BEACH UST: Lower DATA AS OF 02/25/2014:

Actual: Not reported Name:

92 ft. 3855 ATLANTIC AVE Address: City,State,Zip: LONG BEACH, CA Region: LONG BEACH

> Tanks: 0T

Tank Test: Not reported Not reported Leak Test: Tank Status: Not reported

D32 UST U003920094 N/A

South 3750 LONG BEACH BLVD 1/8-1/4 LONG BEACH, CA

0.242 mi.

1279 ft. Site 2 of 2 in cluster D Relative: LONG BEACH UST: Lower DATA AS OF 02/25/2014:

Actual: Name: Not reported

107 ft. Address: 3750 LONG BEACH BLVD N/A

Direction Distance

Distance Elevation Site EDR ID Number

Database(s) EPA ID Number

(Continued) U003920094

City,State,Zip: LONG BEACH, CA Region: LONG BEACH

Tanks: 0F

Tank Test: Not reported Leak Test: Not reported Tank Status: Not reported

33 PRIVATE RESIDENCE SE 3805 LINDEN AVE 1/8-1/4 LONG BEACH, CA

0.244 mi. 1290 ft.

Relative: LONG BEACH UST:
Lower

DATA AS OF 02/25/2014:

Actual: Name: PRIVATE RESIDENCE Address: 3805 LINDEN AVE

City,State,Zip: LONG BEACH, CA
Region: LONG BEACH

Tanks: 0T

Tank Test: Not reported Leak Test: Not reported Tank Status: Not reported

E34 TOSCO S.S. #0908 LUST S103282030

ENE 4085 ATLANTIC AVE 1/4-1/2 LONG BEACH, CA 90807

0.259 mi.

1369 ft. Site 1 of 2 in cluster E

Relative: LUST REG 4: Lower Region:

 Lower
 Region:
 4

 Actual:
 Regional Board:
 04

 Of the county:
 Lose

**96 ft.** County: Los Angeles Facility Id: 908070270

Status: Leak being confirmed

Substance: Benzene
Substance Quantity: Not reported
Local Case No: Not reported
Case Type: Soil

Abatement Method Used at the Site: Not reported

Global ID: T0603701875
W Global ID: Not reported
Staff: UNK
Local Agency: 19060
Cross Street: CARSON ST
Enforcement Type: Not reported
Date Leak Discovered: 9/26/1997

Date Leak First Reported: 9/26/1997

Date Leak Record Entered: 3/9/1998
Date Confirmation Began: 9/26/1997
Date Leak Stopped: Not reported

Date Case Last Changed on Database: 1/30/1998
Date the Case was Closed: Not reported

How Leak Discovered: Subsurface Monitoring

How Leak Stopped: Not reported

UST

**CERS** 

N/A

U003660837

N/A

Direction Distance

Elevation Site Database(s) EPA ID Number

TOSCO S.S. #0908 (Continued)

S103282030

**EDR ID Number** 

Cause of Leak: Not reported Leak Source: Not reported Operator: Not reported Water System: Not reported Well Name: Not reported

Approx. Dist To Production Well (ft): 5639.6390950050052671744169039

Source of Cleanup Funding: Not reported Preliminary Site Assessment Workplan Submitted: Not reported Preliminary Site Assessment Began: Not reported Pollution Characterization Began: Not reported Remediation Plan Submitted: Not reported Remedial Action Underway: Not reported Post Remedial Action Monitoring Began: Not reported **Enforcement Action Date:** Not reported Historical Max MTBE Date: Not reported Hist Max MTBE Conc in Groundwater: Not reported Not reported Hist Max MTBE Conc in Soil: Significant Interim Remedial Action Taken: Not reported

GW Qualifier: Not reported Soil Qualifier: Not reported Organization: Not reported Owner Contact: Not reported

Responsible Party: TOSCO MARKETING CO

RP Address: P.O. BOX 25376, SANTA ANA, CA 92799

Program: LUST Lat/Long: 33.83

Lat/Long: 33.8315227 / -1
Local Agency Staff: Not reported
Beneficial Use: Not reported
Priority: Not reported
Cleanup Fund Id: Not reported
Suspended: Not reported
Assigned Name: Not reported
Summary: Not reported

CERS:

 Name:
 TOSCO S.S. #0908

 Address:
 4085 ATLANTIC AVE

 City,State,Zip:
 LONG BEACH, CA 90807

 Site ID:
 216141

 CERS ID:
 T0603701875

CERS Description: Leaking Underground Storage Tank Cleanup Site

Affiliation:

Affiliation Type Desc: Local Agency Caseworker

Entity Name: CARMEN PIRO - LONG BEACH, CITY OF

Entity Title: Not reported
Affiliation Address: 2525 GRAND AVE.
Affiliation City: LONG BEACH
Affiliation State: CA

Affiliation Country: Not reported
Affiliation Zip: Not reported
Affiliation Phone: 5625704137

Affiliation Type Desc: Regional Board Caseworker

Entity Name: YUE RONG - LOS ANGELES RWQCB (REGION 4)

Entity Title: Not reported

Affiliation Address: 320 W. 4TH ST., SUITE 200

Direction Distance

**EDR ID Number** Elevation Site Database(s) **EPA ID Number** 

TOSCO S.S. #0908 (Continued) S103282030

Affiliation City: Los Angeles

Affiliation State: CA

Affiliation Country: Not reported Affiliation Zip: Not reported Affiliation Phone: Not reported

E35 TOSCO S.S. #0908 LUST S100947410 HIST CORTESE **ENE 4085 ATLANTIC AVE** N/A

TOSCO S.S. #0908

1/4-1/2 LONG BEACH, CA 90807

0.259 mi.

1369 ft. Site 2 of 2 in cluster E

Relative: LUST: Lower

Name: Address: Actual: 96 ft.

4085 ATLANTIC AVE City,State,Zip: LONG BEACH, CA 90807 Lead Agency: LONG BEACH, CITY OF Case Type: LUST Cleanup Site

Geo Track: http://geotracker.waterboards.ca.gov/profile\_report.asp?global\_id=T0603701875

T0603701875 Global Id: Latitude: 33.8315227 -118.1851663 Longitude:

Completed - Case Closed Status:

Status Date: 10/23/2006 Case Worker: CP

RB Case Number: 908070270

LONG BEACH, CITY OF Local Agency:

File Location: Not reported Local Case Number: Not reported Potential Media Affect: Soil Potential Contaminants of Concern: Benzene Site History: Not reported

LUST:

Global Id: T0603701875

Contact Type: Local Agency Caseworker

**CARMEN PIRO** Contact Name: Organization Name: LONG BEACH, CITY OF Address: 2525 GRAND AVE. City: LONG BEACH

Email: carmen.piro@longbeach.gov

Phone Number: 5625704137

T0603701875 Global Id:

Contact Type: Regional Board Caseworker

Contact Name: YUE RONG

LOS ANGELES RWQCB (REGION 4) Organization Name:

Address: 320 W. 4TH ST., SUITE 200

City: Los Angeles

Email: yrong@waterboards.ca.gov

Phone Number: Not reported

LUST:

Global Id: T0603701875 Action Type: Other Date: 09/26/1997 Action: Leak Discovery

Direction Distance

**EDR ID Number** Elevation Site Database(s) **EPA ID Number** 

TOSCO S.S. #0908 (Continued)

S100947410

Global Id: T0603701875 Action Type: Other Date: 09/26/1997 Action: Leak Reported

LUST:

Global Id: T0603701875

Status: Open - Case Begin Date

Status Date: 09/26/1997

Global Id: T0603701875

Status: Open - Site Assessment

09/26/1997 Status Date:

Global Id: T0603701875

Completed - Case Closed Status:

10/23/2006 Status Date:

HIST CORTESE:

edr\_fname: TOSCO S.S. #0908 edr\_fadd1: 4085 ATLANTIC

City,State,Zip: LONG BEACH, CA 90807

Region: CORTESE Facility County Code: 19 Reg By: **LTNKA** Reg Id: 908070270

F36 **UNOCAL #2033 (FORMER)** North 4155 LONG BEACH BLVD N LONG BEACH, CA 90807 1/4-1/2

0.294 mi.

Site 1 of 2 in cluster F 1552 ft.

Relative: LUST REG 4: Lower Region:

Regional Board: 04 Actual: County: Los Angeles 105 ft.

Facility Id: 908070207

Status: Remedial action (cleanup) Underway

Substance: Gasoline Substance Quantity: Not reported Local Case No: Not reported Groundwater Case Type:

Abatement Method Used at the Site: Not reported

T0603701869 Global ID: W Global ID: Not reported Staff: NΒ Local Agency: 19060

SAN ANTONIO DR Cross Street:

**Enforcement Type:** SEL Date Leak Discovered: 12/21/1993

Date Leak First Reported: 3/2/1994

Date Leak Record Entered: 3/22/1994 Date Confirmation Began: Not reported Date Leak Stopped: Not reported

Date Case Last Changed on Database: 10/15/2002 LUST

**CERS** 

S101296736

N/A

Direction Distance

**EDR ID Number** Elevation Site Database(s) **EPA ID Number** 

#### UNOCAL #2033 (FORMER) (Continued)

S101296736

Date the Case was Closed: Not reported

How Leak Discovered: How Leak Stopped: Not reported Cause of Leak: Not reported Leak Source: Not reported Operator: Not reported Water System: Not reported Well Name: Not reported

Approx. Dist To Production Well (ft): 6510.0243230941360372103202246

Source of Cleanup Funding: Not reported Preliminary Site Assessment Workplan Submitted: Not reported Preliminary Site Assessment Began: 6/3/1996 Pollution Characterization Began: 4/18/2003 Remediation Plan Submitted: Not reported 7/14/2004 Remedial Action Underway: Post Remedial Action Monitoring Began: 3/2/1994 **Enforcement Action Date:** Not reported Historical Max MTBE Date: 1/1/1965 Hist Max MTBE Conc in Groundwater: 240

Not reported Hist Max MTBE Conc in Soil:

Significant Interim Remedial Action Taken: Yes

**GW Qualifier:** Not reported Soil Qualifier: Not reported Organization: Not reported Owner Contact: Not reported Responsible Party: THOMAS KELTY RP Address: 376 S VALENCIA AVE.

Program: LUST

Lat/Long: 33.8344387 / -1 Local Agency Staff: Not reported Beneficial Use: Not reported Priority: Not reported Cleanup Fund Id: Not reported Suspended: Not reported Assigned Name: Not reported

31JUL95 GRNDWTR SAMPLING, VE & DEWATERING TESTING; LNAPLS Summary:

INGROUNDWATER MONITORING WELL MW-1!@ 27 SEPT 94; 7/14/00 2ND QTR GW MON RPT 2000; 9/30/00 3RD QTR GW MON RPT 2000; 1/9/01 4TH QTR GW MON

RPT 2000; 4/13/01 1ST QTR GW

LUST:

Name: UNOCAL #2033 (FORMER) Address: 4155 LONG BEACH BLVD N City, State, Zip: LONG BEACH, CA 90807

Lead Agency: LOS ANGELES RWQCB (REGION 4)

Case Type: **LUST Cleanup Site** 

Geo Track: http://geotracker.waterboards.ca.gov/profile\_report.asp?global\_id=T0603701869

T0603701869 Global Id: 33.8340625449149 Latitude: Longitude: -118.189684152603 Completed - Case Closed Status:

Status Date: 02/15/2013 NB Case Worker:

RB Case Number: 908070207

Local Agency: LONG BEACH, CITY OF

File Location: Regional Board Local Case Number: Not reported

Direction Distance Elevation

levation Site Database(s) EPA ID Number

## UNOCAL #2033 (FORMER) (Continued)

S101296736

**EDR ID Number** 

Potential Media Affect: Aquifer used for drinking water supply

Potential Contaminants of Concern: Gasoline Site History: Not reported

LUST:

Global Id: T0603701869

Contact Type: Local Agency Caseworker
Contact Name: CARMEN PIRO
Organization Name: LONG BEACH, CITY OF
Address: 2525 GRAND AVE.

City: LONG BEACH

Email: carmen.piro@longbeach.gov

Phone Number: 5625704137

Global Id: T0603701869

Contact Type: Regional Board Caseworker

Contact Name: NHAN BAO

Organization Name: LOS ANGELES RWQCB (REGION 4)
Address: 320 WEST 4TH STREET, SUITE 200

City: LOS ANGELES

Email: nbao@waterboards.ca.gov

Phone Number: 2135766703

LUST:

 Global Id:
 T0603701869

 Action Type:
 ENFORCEMENT

 Date:
 06/15/2009

 Action:
 Staff Letter

Global Id: T0603701869
Action Type: RESPONSE
Date: 10/15/2009

Action: Remedial Progress Report

Global Id: T0603701869
Action Type: RESPONSE
Date: 07/15/2009

Action: Remedial Progress Report

 Global Id:
 T0603701869

 Action Type:
 RESPONSE

 Date:
 07/15/2009

Action: Monitoring Report - Quarterly

Global Id: T0603701869
Action Type: RESPONSE
Date: 01/15/2010

Action: Monitoring Report - Semi-Annually

Global Id: T0603701869
Action Type: RESPONSE
Date: 07/15/2010

Action: Monitoring Report - Semi-Annually

 Global Id:
 T0603701869

 Action Type:
 ENFORCEMENT

 Date:
 02/15/2003

Direction Distance

Elevation Site Database(s) EPA ID Number

## UNOCAL #2033 (FORMER) (Continued)

S101296736

**EDR ID Number** 

Action: Staff Letter

Global Id: T0603701869
Action Type: RESPONSE
Date: 10/15/2002

Action: Monitoring Report - Quarterly

Global Id: T0603701869
Action Type: RESPONSE
Date: 01/15/2003

Action: Monitoring Report - Quarterly

 Global Id:
 T0603701869

 Action Type:
 RESPONSE

 Date:
 04/15/2003

Action: Monitoring Report - Quarterly

 Global Id:
 T0603701869

 Action Type:
 RESPONSE

 Date:
 01/15/2005

Action: Monitoring Report - Quarterly

Global Id: T0603701869
Action Type: RESPONSE
Date: 04/15/2004

Action: Monitoring Report - Quarterly

 Global Id:
 T0603701869

 Action Type:
 RESPONSE

 Date:
 10/15/2003

Action: Soil and Water Investigation Report

 Global Id:
 T0603701869

 Action Type:
 RESPONSE

 Date:
 07/15/2004

Action: Remedial Progress Report

Global Id: T0603701869
Action Type: RESPONSE
Date: 07/15/2002

Action: Monitoring Report - Quarterly

 Global Id:
 T0603701869

 Action Type:
 RESPONSE

 Date:
 07/15/2003

Action: Monitoring Report - Quarterly

 Global Id:
 T0603701869

 Action Type:
 RESPONSE

 Date:
 07/15/2003

Action: Remedial Progress Report

 Global Id:
 T0603701869

 Action Type:
 Other

 Date:
 12/21/1993

 Action:
 Leak Discovery

Direction Distance

**EDR ID Number** Elevation Site Database(s) **EPA ID Number** 

## UNOCAL #2033 (FORMER) (Continued)

S101296736

Global Id: T0603701869 RESPONSE Action Type: 01/15/2004 Date:

Action: Remedial Progress Report

Global Id: T0603701869 **RESPONSE** Action Type: Date: 10/15/2004

Action: Remedial Progress Report

T0603701869 Global Id: **RESPONSE** Action Type: Date: 10/15/2003

Action: Remedial Progress Report

Global Id: T0603701869 **RESPONSE** Action Type: Date: 01/15/2011

Action: Monitoring Report - Semi-Annually

Global Id: T0603701869 **RESPONSE** Action Type: 04/15/2011 Date:

Action: Monitoring Report - Semi-Annually

Global Id: T0603701869 Action Type: **ENFORCEMENT** Date: 05/27/2005 Action: Staff Letter

Global Id: T0603701869 Action Type: **RESPONSE** Date: 07/15/2005

Action: Corrective Action Plan / Remedial Action Plan

Global Id: T0603701869 Action Type: **RESPONSE** Date: 07/15/2005

Action: Soil and Water Investigation Workplan

T0603701869 Global Id: Action Type: **RESPONSE** Date: 04/15/2005

Monitoring Report - Quarterly Action:

Global Id: T0603701869 Action Type: **RESPONSE** Date: 07/15/2004

Action: Monitoring Report - Quarterly

T0603701869 Global Id: Action Type: **RESPONSE** Date: 04/15/2004

Action: Remedial Progress Report

Global Id: T0603701869 Action Type: **RESPONSE** 

Direction Distance

Elevation Site Database(s) EPA ID Number

## UNOCAL #2033 (FORMER) (Continued)

S101296736

**EDR ID Number** 

Date: 01/15/2005

Action: Remedial Progress Report

 Global Id:
 T0603701869

 Action Type:
 RESPONSE

 Date:
 01/15/2008

Action: Monitoring Report - Quarterly

 Global Id:
 T0603701869

 Action Type:
 RESPONSE

 Date:
 12/16/2005

Action: Soil and Water Investigation Workplan

 Global Id:
 T0603701869

 Action Type:
 RESPONSE

 Date:
 01/15/2012

Action: Monitoring Report - Semi-Annually

 Global Id:
 T0603701869

 Action Type:
 RESPONSE

 Date:
 07/15/2012

Action: Monitoring Report - Semi-Annually

 Global Id:
 T0603701869

 Action Type:
 RESPONSE

 Date:
 05/24/2012

Action: Request for Closure

 Global Id:
 T0603701869

 Action Type:
 REMEDIATION

 Date:
 09/01/1994

Action: Soil Vapor Extraction (SVE)

 Global Id:
 T0603701869

 Action Type:
 REMEDIATION

 Date:
 04/01/1993

 Action:
 Excavation

Global Id: T0603701869
Action Type: REMEDIATION
Date: 12/01/1997

Action: Free Product Removal

Global Id: T0603701869
Action Type: REMEDIATION
Date: 09/01/1997

Action: Other (Use Description Field)

Global Id: T0603701869
Action Type: REMEDIATION
Date: 10/10/2005

Action: Other (Use Description Field)

 Global Id:
 T0603701869

 Action Type:
 ENFORCEMENT

 Date:
 11/26/2012

Action: Notification - Preclosure

Direction Distance Flevation

Elevation Site Database(s) EPA ID Number

## UNOCAL #2033 (FORMER) (Continued)

S101296736

**EDR ID Number** 

Global Id: T0603701869
Action Type: Other
Date: 03/02/1994
Action: Leak Reported

 Global Id:
 T0603701869

 Action Type:
 RESPONSE

 Date:
 07/15/2005

Action: Monitoring Report - Quarterly

 Global Id:
 T0603701869

 Action Type:
 RESPONSE

 Date:
 10/15/2005

Action: Monitoring Report - Quarterly

Global Id: T0603701869
Action Type: RESPONSE
Date: 01/15/2006

Action: Monitoring Report - Quarterly

Global Id: T0603701869
Action Type: RESPONSE
Date: 07/15/2006

Action: Monitoring Report - Quarterly

Global Id: T0603701869
Action Type: RESPONSE
Date: 10/15/2006

Action: Monitoring Report - Quarterly

Global Id: T0603701869
Action Type: RESPONSE
Date: 01/15/2007

Action: Monitoring Report - Quarterly

 Global Id:
 T0603701869

 Action Type:
 ENFORCEMENT

 Date:
 06/26/2003

 Action:
 Staff Letter

 Global Id:
 T0603701869

 Action Type:
 ENFORCEMENT

 Date:
 02/15/2013

Action: Closure/No Further Action Letter

Global Id: T0603701869
Action Type: RESPONSE
Date: 04/15/2013

Action: Well Destruction Report

Global Id: T0603701869
Action Type: RESPONSE
Date: 10/15/2007

Action: Remedial Progress Report

Global Id: T0603701869
Action Type: RESPONSE

Direction Distance

Elevation Site Database(s) EPA ID Number

## UNOCAL #2033 (FORMER) (Continued)

S101296736

**EDR ID Number** 

Date: 10/15/2007

Action: Monitoring Report - Quarterly

Global Id: T0603701869
Action Type: RESPONSE
Date: 07/15/2008

Action: Remedial Progress Report

 Global Id:
 T0603701869

 Action Type:
 RESPONSE

 Date:
 10/15/2008

Action: Monitoring Report - Quarterly

 Global Id:
 T0603701869

 Action Type:
 RESPONSE

 Date:
 01/15/2009

Action: Monitoring Report - Quarterly

Global Id: T0603701869
Action Type: RESPONSE
Date: 10/15/2008

Action: Remedial Progress Report

 Global Id:
 T0603701869

 Action Type:
 RESPONSE

 Date:
 07/15/2008

Action: Monitoring Report - Quarterly

Global Id: T0603701869
Action Type: RESPONSE
Date: 04/15/2003

Action: Soil and Water Investigation Workplan

Global Id: T0603701869
Action Type: RESPONSE
Date: 04/15/2006

Action: Monitoring Report - Quarterly

LUST:

Global Id: T0603701869

Status: Open - Case Begin Date

Status Date: 12/21/1993

Global Id: T0603701869

Status: Open - Site Assessment

Status Date: 06/03/1996

Global Id: T0603701869

Status: Open - Site Assessment

Status Date: 10/15/1997

Global Id: T0603701869
Status: Open - Remediation

Status Date: 02/08/2001

Global Id: T0603701869
Status: Open - Remediation

Direction Distance Elevation

**EDR ID Number** Site Database(s) **EPA ID Number** 

#### UNOCAL #2033 (FORMER) (Continued)

S101296736

Status Date: 10/17/2003

T0603701869 Global Id: Status: Open - Remediation 01/29/2004 Status Date:

T0603701869 Global Id: Status: Open - Remediation

Status Date: 04/15/2004

T0603701869 Global Id: Open - Remediation Status:

07/14/2004 Status Date:

T0603701869 Global Id: Status: Open - Remediation

10/12/2004 Status Date:

Global Id: T0603701869 Open - Remediation Status:

Status Date: 12/23/2004

Global Id: T0603701869 Status: Open - Remediation

07/18/2005 Status Date:

T0603701869 Global Id:

Status: Open - Site Assessment

07/18/2005 Status Date:

T0603701869 Global Id: Status: Open - Remediation

Status Date: 10/17/2005

T0603701869 Global Id:

Open - Site Assessment Status:

Status Date: 12/16/2005

Global Id: T0603701869 Open - Remediation Status:

10/11/2007 Status Date:

Global Id: T0603701869

Open - Eligible for Closure Status:

11/02/2012 Status Date:

Global Id: T0603701869

Status: Completed - Case Closed

Status Date: 02/15/2013

CERS:

UNOCAL #2033 (FORMER) Name: Address: 4155 LONG BEACH BLVD N LONG BEACH, CA 90807 City,State,Zip:

Site ID: 189268 T0603701869 CERS ID:

Direction Distance

**EDR ID Number** Elevation Site Database(s) **EPA ID Number** 

UNOCAL #2033 (FORMER) (Continued)

S101296736

**CERS** Description: Leaking Underground Storage Tank Cleanup Site

Affiliation:

Affiliation Type Desc: Regional Board Caseworker

**Entity Name:** NHAN BAO - LOS ANGELES RWQCB (REGION 4)

**Entity Title:** Not reported

320 WEST 4TH STREET, SUITE 200 Affiliation Address:

Affiliation City: LOS ANGELES

Affiliation State: CA

Affiliation Country: Not reported Affiliation Zip: Not reported Affiliation Phone: 2135766703

Affiliation Type Desc: Local Agency Caseworker

CARMEN PIRO - LONG BEACH, CITY OF Entity Name:

Entity Title: Not reported Affiliation Address: 2525 GRAND AVE. Affiliation City: LONG BEACH

Affiliation State: CA

Affiliation Country: Not reported Affiliation Zip: Not reported Affiliation Phone: 5625704137

F37 **UNOCAL #2033 (FORMER)** HIST CORTESE S103993466 N/A

UNOCAL #2033 (FORMER)

North 4155 LONG BEACH 1/4-1/2 LONG BEACH, CA 90807

0.294 mi.

1552 ft. Site 2 of 2 in cluster F

Relative: HIST CORTESE: Lower edr fname:

edr\_fadd1: 4155 LONG BEACH Actual: City, State, Zip: LONG BEACH, CA 90807 105 ft.

Region: **CORTESE** Facility County Code: 19 Reg By: **LTNKA** Reg Id: 908070207

G38 **GRAND PRIX CAR WASH** RCRA-SQG 1000309712 3700 LONG BEACH BLVD South CAD982471849 LUST

LONG BEACH, CA 90807 1/4-1/2 0.354 mi.

1870 ft. Site 1 of 2 in cluster G

Relative: Lower Actual: 98 ft.

RCRA-SQG:

Date form received by agency: 1988-05-23 00:00:00.0 GRAND PRIX CAR WASH Facility name: Facility address: 3700 LONG BEACH BLVD LONG BEACH, CA 90807

EPA ID: CAD982471849 LONG BEACH BLVD Mailing address: LONG BEACH, CA 90807 **UST** 

**SWEEPS UST** 

**HIST UST CA FID UST** 

**FINDS** 

**ECHO** 

**HAZNET** 

Direction Distance Elevation

vation Site Database(s) EPA ID Number

#### **GRAND PRIX CAR WASH (Continued)**

1000309712

**EDR ID Number** 

Contact: ENVIRONMENTAL MANAGER
Contact address: 3700 LONG BEACH BLVD

LONG BEACH, CA 90807

Contact country: US

Contact telephone: 213-865-2204 Contact email: Not reported

EPA Region: 09

Classification: Small Small Quantity Generator

Description: Handler: generates more than 100 and less than 1000 kg of hazardous

waste during any calendar month and accumulates less than 6000 kg of hazardous waste at any time; or generates 100 kg or less of hazardous waste during any calendar month, and accumulates more than 1000 kg of

hazardous waste at any time

Owner/Operator Summary:

Owner/operator name: JAMES FIKE, DOUG TALL

Owner/operator address: NOT REQUIRED

NOT REQUIRED, ME 99999

Owner/operator country: Not reported Owner/operator telephone: 415-555-1212 Owner/operator email: Not reported Owner/operator fax: Not reported Owner/operator extension: Not reported Legal status: County Owner/Operator Type: Owner Owner/Op start date: Not reported Owner/Op end date: Not reported

Owner/operator name: NOT REQUIRED Owner/operator address: NOT REQUIRED

NOT REQUIRED, ME 99999

Owner/operator country: Not reported Owner/operator telephone: 415-555-1212 Owner/operator email: Not reported Owner/operator fax: Not reported Owner/operator extension: Not reported Legal status: County Owner/Operator Type: Operator Owner/Op start date: Not reported Owner/Op end date: Not reported

#### Handler Activities Summary:

U.S. importer of hazardous waste: No Mixed waste (haz. and radioactive): No Recycler of hazardous waste: No Transporter of hazardous waste: No Treater, storer or disposer of HW: No Underground injection activity: No On-site burner exemption: No Furnace exemption: No Used oil fuel burner: No Used oil processor: No User oil refiner: No Used oil fuel marketer to burner: No Used oil Specification marketer: No Used oil transfer facility: No

Direction Distance

**EDR ID Number** Elevation Site Database(s) **EPA ID Number** 

#### **GRAND PRIX CAR WASH (Continued)**

1000309712

Used oil transporter: No

Violation Status: No violations found

LUST REG 4:

Region: 4 Regional Board: 04

County: Los Angeles 908070089 Facility Id: Status: Case Closed Substance: Gasoline Substance Quantity: Not reported Not reported Local Case No: Case Type: Groundwater

Abatement Method Used at the Site: Excavate and Dispose

Global ID: T0603701859 W Global ID: Not reported UNK Staff: Local Agency: 19060 Cross Street: 37TH **Enforcement Type:** Not reported Date Leak Discovered: Not reported

Date Leak First Reported: 12/18/1986

Date Leak Record Entered: 9/9/1987 Date Confirmation Began: Not reported Date Leak Stopped: Not reported

Date Case Last Changed on Database: 9/23/1996 Date the Case was Closed: 9/13/1996

How Leak Discovered: Not reported Not reported How Leak Stopped: UNK Cause of Leak: Leak Source: UNK Operator: Not reported

Water System: Not reported Well Name: Not reported

Approx. Dist To Production Well (ft): 6215.0456549654851443419447993

Source of Cleanup Funding: UNK Preliminary Site Assessment Workplan Submitted: Not reported

Preliminary Site Assessment Began: Not reported 1/5/1988 Pollution Characterization Began: Remediation Plan Submitted: Not reported Not reported Remedial Action Underway: Post Remedial Action Monitoring Began: Not reported **Enforcement Action Date:** Not reported Historical Max MTBE Date: Not reported Hist Max MTBE Conc in Groundwater: Not reported Hist Max MTBE Conc in Soil: Not reported

Significant Interim Remedial Action Taken: Yes

GW Qualifier: Not reported Soil Qualifier: Not reported Organization: Not reported Owner Contact: Not reported Responsible Party: **BLANK RP** 

RP Address: 301 S.W. LINCOLN AVE., APT. 916, PORTLAND OR 97201

Program: LUST

Lat/Long: 33.8242889 / -1 Local Agency Staff: Not reported Beneficial Use: Not reported

Direction Distance

**EDR ID Number** Elevation Site Database(s) **EPA ID Number** 

#### **GRAND PRIX CAR WASH (Continued)**

1000309712

Priority: Not reported Cleanup Fund Id: Not reported Suspended: Not reported Assigned Name: Not reported

Summary: SOIL AND GW CONTAMINATION. REFERRED TO RWQCB 5-24-95.

#### LONG BEACH UST:

#### DATA AS OF 02/25/2014:

Name: **GRAND PRIX CAR WASH** Address: 3700 LONG BEACH BLVD LONG BEACH, CA City,State,Zip: LONG BEACH Region:

Tanks:

Tank Test: Not reported Leak Test: Not reported Tank Status: Not reported

#### SWEEPS UST:

GRAND PRIX CAR WASH Name: Address: 3700 LONG BEACH BLVD

LONG BEACH City: Status: Active 41281 Comp Number: Number:

Board Of Equalization: Not reported Referral Date: 07-01-85 Action Date: Not reported Created Date: 02-29-88

Owner Tank Id:

SWRCB Tank Id: 19-060-041281-000001

Tank Status:

Capacity: Not reported Active Date: 07-01-85 Tank Use: M.V. FUEL STG:

**REG UNLEADED** Content:

Number Of Tanks:

GRAND PRIX CAR WASH Name: Address: 3700 LONG BEACH BLVD

City: LONG BEACH

Status: Active Comp Number: 41281 Number:

Board Of Equalization: Not reported Referral Date: 07-01-85 Not reported Action Date: Created Date: 02-29-88

Owner Tank Id: 2

SWRCB Tank Id: 19-060-041281-000002

Tank Status:

Capacity: Not reported Active Date: 07-01-85 Tank Use: UNKNOWN

STG:

Content: Not reported

Direction Distance

Elevation Site Database(s) EPA ID Number

## **GRAND PRIX CAR WASH (Continued)**

1000309712

**EDR ID Number** 

Number Of Tanks: Not reported

Name: GRAND PRIX CAR WASH Address: 3700 LONG BEACH BLVD

City: LONG BEACH

Status: Active
Comp Number: 41281
Number: 9

Board Of Equalization: Not reported Referral Date: 07-01-85
Action Date: Not reported Created Date: 02-29-88

Owner Tank Id: 3

SWRCB Tank Id: 19-060-041281-000003

Tank Status: A

Capacity: Not reported Active Date: 07-01-85 Tank Use: M.V. FUEL

STG: F

Content: REG UNLEADED Number Of Tanks: Not reported

HIST UST:

Name: GRAND PRIX CAR WASH
Address: 3700 LONG BEACH BLVD
City,State,Zip: LONG BEACH, CA 90807

File Number: 00026C3F

URL: http://geotracker.waterboards.ca.gov/ustpdfs/pdf/00026C3F.pdf

Region: STATE
Facility ID: 00000041281
Facility Type: Gas Station
Other Type: Not reported
Contact Name: Not reported
Telephone: 2134277058

Owner Name: GRAND PRIX CAR WASH CORP.
Owner Address: 3700 LONG BEACH BLVD.
Owner City, St, Zip: LONG BEACH, CA 90807

Total Tanks: 0003

Tank Num: 001 Container Num: 1

Year Installed:

Tank Capacity:

O0000000

Tank Used for:

Type of Fuel:

Container Construction Thickness:

Leak Detection:

Not reported

Not reported

Stock Inventor

Tank Num: 002 Container Num: 2

Year Installed:
Tank Capacity:
O0000000
Tank Used for:
Type of Fuel:
Container Construction Thickness:
Leak Detection:
Not reported
Not reported
Stock Inventor

Direction Distance

Elevation Site Database(s) EPA ID Number

#### **GRAND PRIX CAR WASH (Continued)**

1000309712

**EDR ID Number** 

Tank Num: 003 Container Num: 3

Year Installed:
Tank Capacity:
O0000000
Tank Used for:
Type of Fuel:
Container Construction Thickness:
Leak Detection:
Not reported
Stock Inventor

#### Click here for Geo Tracker PDF:

CA FID UST:

Facility ID: 19001383
Regulated By: UTNKA
Regulated ID: 00041281
Cortese Code: Not reported
SIC Code: Not reported
Facility Phone: 2134277058
Mail To: Not reported

Mailing Address: 3700 LONG BEACH BLVD

Mailing Address 2: Not reported

Mailing City, St, Zip: LONG BEACH 90807

Contact: Not reported
Contact Phone: Not reported
DUNs Number: Not reported
NPDES Number: Not reported
EPA ID: Not reported
Comments: Not reported
Status: Active

# FINDS:

Registry ID: 110002820350

Environmental Interest/Information System

RCRAInfo is a national information system that supports the Resource Conservation and Recovery Act (RCRA) program through the tracking of events and activities related to facilities that generate, transport, and treat, store, or dispose of hazardous waste. RCRAInfo allows RCRA program staff to track the notification, permit, compliance, and corrective action activities required under RCRA.

STATE MASTER

Click this hyperlink while viewing on your computer to access additional FINDS: detail in the EDR Site Report.

ECHO:

Envid: 1000309712 Registry ID: 110002820350

DFR URL: http://echo.epa.gov/detailed-facility-report?fid=110002820350

HAZNET:

Name: GRAND PRIX CAR WASH

Direction Distance

Distance Elevation Site EDR ID Number

EDR ID Number

EPA ID Number

**GRAND PRIX CAR WASH (Continued)** 

1000309712

Address: 3700 LONG BEACH BLVD
City,State,Zip: LONG BEACH, CA 908070000

Year: 1995

GEPAID: CAD982471849

Contact: UNDELIVERABLE 1996 FEES FORM

Telephone: -

Mailing Name: Not reported

Mailing Address: 3700 LONG BEACH BLVD
Mailing City,St,Zip: LONG BEACH, CA 908070000

Gen County: Los Angeles
TSD EPA ID: CAT080011059
TSD County: Los Angeles

Tons: 5.7

CA Waste Code: 221-Waste oil and mixed oil

Method: R01-Recycler Facility County: Los Angeles

 G39
 GRAND PRIX CAR WASH
 LUST
 \$103952918

 South
 3700 LONG BEACH
 HIST CORTESE
 N/A

 1/4-1/2
 LONG BEACH, CA 90807
 CERS

0.354 mi.

1870 ft. Site 2 of 2 in cluster G

Relative: LUST: Lower Name:

 Lower
 Name:
 GRAND PRIX CAR WASH

 Actual:
 Address:
 3700 LONG BEACH BLVD

 98 ft.
 City,State,Zip:
 LONG BEACH, CA 90807

Lead Agency: LOS ANGELES RWQCB (REGION 4)

Case Type: LUST Cleanup Site

Geo Track: http://geotracker.waterboards.ca.gov/profile\_report.asp?global\_id=T0603701859

Global Id: T0603701859
Latitude: 33.824487
Longitude: -118.18891

Status: Completed - Case Closed

 Status Date:
 09/13/1996

 Case Worker:
 YR

 RB Case Number:
 908070089

Local Agency: LONG BEACH, CITY OF

File Location: Not reported Local Case Number: Not reported

Potential Media Affect: Aquifer used for drinking water supply

Potential Contaminants of Concern: Gasoline Site History: Not reported

LUST:

Global Id: T0603701859

Contact Type: Local Agency Caseworker
Contact Name: CARMEN PIRO
Organization Name: LONG BEACH, CITY OF
Address: 2525 GRAND AVE.
City: LONG BEACH

Email: carmen.piro@longbeach.gov

Phone Number: 5625704137

Global Id: T0603701859

Contact Type: Regional Board Caseworker

Contact Name: YUE RONG

Organization Name: LOS ANGELES RWQCB (REGION 4)

Direction Distance

Elevation Site Database(s) **EPA ID Number** 

# **GRAND PRIX CAR WASH (Continued)**

S103952918

**EDR ID Number** 

Address: 320 W. 4TH ST., SUITE 200

City: Los Angeles

yrong@waterboards.ca.gov Email:

Phone Number: Not reported

LUST:

Global Id: T0603701859 Action Type: Other Date: 12/18/1986 Action: Leak Reported

LUST:

Global Id: T0603701859

Status: Open - Case Begin Date

12/18/1986 Status Date:

Global Id: T0603701859

Status: Open - Site Assessment

01/05/1988 Status Date:

T0603701859 Global Id:

Status: Completed - Case Closed

Status Date: 09/13/1996

HIST CORTESE:

edr fname: **GRAND PRIX CAR WASH** edr\_fadd1: 3700 LONG BEACH LONG BEACH, CA 90807 City,State,Zip:

CORTESE Region: Facility County Code: 19 Reg By: **LTNKA** Reg Id: 908070089

CERS:

Name: **GRAND PRIX CAR WASH** Address: 3700 LONG BEACH BLVD City,State,Zip: LONG BEACH, CA 90807

Site ID: 250572 CERS ID: T0603701859

**CERS** Description: Leaking Underground Storage Tank Cleanup Site

Affiliation:

Affiliation Type Desc: Regional Board Caseworker

Entity Name: YUE RONG - LOS ANGELES RWQCB (REGION 4)

Entity Title: Not reported

Affiliation Address: 320 W. 4TH ST., SUITE 200

Affiliation City: Los Angeles Affiliation State:

CA

Affiliation Country: Not reported Affiliation Zip: Not reported Affiliation Phone: Not reported

Affiliation Type Desc: Local Agency Caseworker

**Entity Name:** CARMEN PIRO - LONG BEACH, CITY OF

Entity Title: Not reported

Direction Distance

**EDR ID Number** Elevation Site Database(s) **EPA ID Number** 

**GRAND PRIX CAR WASH (Continued)** 

S103952918

Affiliation Address: 2525 GRAND AVE. LONG BEACH Affiliation City:

Affiliation State: CA

Affiliation Country: Not reported Affiliation Zip: Not reported Affiliation Phone: 5625704137

H40 CPS-SLIC S105119549 DOD - LBNS BLDG. 401 N/A

**ESE** 

1/4-1/2 LONG BEACH, CA 90802

0.369 mi.

1947 ft. Site 1 of 11 in cluster H

Relative: SLIC REG 4:

Lower Region: Facility Status:

No further action required Actual: 91 ft.

SLIC: 0283A01 Substance: Not reported

> Staff: AT

Region:

Facility Status: No further action required

SLIC: 0283A02 Substance: Not reported

Staff: AT

Region: 4

Facility Status: No further action required

SLIC: 0283B21 Substance: Not reported

Staff: AT

Region:

Facility Status: No further action required

SLIC: 0283B22 Substance: Not reported

Staff: AT

CPS-SLIC:

Name: DOD - LBNS BLDG. 816

Address: Not reported

LONG BEACH, CA 90802 City,State,Zip:

Region: STATE

**Facility Status: Completed - Case Closed** 

Status Date: 09/22/2001 Global Id: SLT43157155

Lead Agency: LOS ANGELES RWQCB (REGION 4)

Lead Agency Case Number: Not reported Latitude: 33.827643 Longitude: -118.183516

Case Type: Cleanup Program Site

Case Worker: AMT Local Agency: Not reported RB Case Number: 0283B File Location: Not reported Potential Media Affected: Not reported

Direction Distance

**EDR ID Number** Elevation Site Database(s) **EPA ID Number** 

DOD - LBNS BLDG. 401 (Continued) S105119549

Potential Contaminants of Concern: Not reported Not reported Site History:

Click here to access the California GeoTracker records for this facility:

DOD-LBNSY BLDG. 104 (ADD 13) & BLDG. 150 (ADD 14) CPS-SLIC S106568533 H41

**ESE** 

1/4-1/2 LONG BEACH, CA 90802

0.369 mi.

1947 ft. Site 2 of 11 in cluster H

CPS-SLIC: Relative: Lower Name: DOD-LBNSY BLDG. 104 (ADD 13) & BLDG. 150 (ADD 14)

Not reported Address: Actual:

LONG BEACH, CA 90802 City, State, Zip: 91 ft.

Region: STATE

**Facility Status: Completed - Case Closed** 

Status Date: 08/01/2001 Global Id: SLT43179177

Lead Agency: LOS ANGELES RWQCB (REGION 4)

Lead Agency Case Number: Not reported Latitude: 33.827643 Longitude: -118.183516

Case Type: Cleanup Program Site

Case Worker: **AMT** Local Agency: Not reported RB Case Number: 0283B File Location: Not reported Potential Media Affected: Not reported Potential Contaminants of Concern: Not reported Site History: Not reported

Click here to access the California GeoTracker records for this facility:

H42 LONG BEACH NAVSTA/HOSP/TAPER BLDG. 401 CPS-SLIC S106568526 N/A

**ESE** 

1/4-1/2 LONG BEACH, CA 90802

0.369 mi.

1947 ft. Site 3 of 11 in cluster H

CPS-SLIC: Relative:

Lower LONG BEACH NAVSTA/HOSP/TAPER BLDG. 401 Name:

Address: Not reported Actual:

City, State, Zip: LONG BEACH, CA 90802 91 ft.

> Region: STATE

**Facility Status:** Completed - Case Closed

Status Date: 05/15/2001 Global Id: SLT43156154

Lead Agency: LOS ANGELES RWQCB (REGION 4)

Lead Agency Case Number: Not reported Latitude: 33.827643 Longitude: -118.183516

Case Type: Cleanup Program Site

Case Worker: **AMT** Local Agency: Not reported **RB Case Number:** 0283C

N/A

Direction Distance

Elevation Site Database(s) **EPA ID Number** 

LONG BEACH NAVSTA/HOSP/TAPER BLDG. 401 (Continued)

S106568526

N/A

**EDR ID Number** 

File Location: Not reported Potential Media Affected: Not reported Potential Contaminants of Concern: Not reported Not reported Site History:

Click here to access the California GeoTracker records for this facility:

H43 **DOD - LBNSY DRYDOCK 2 & DRYDOCK 3** CPS-SLIC S106568534

**ESE** 

1/4-1/2 LONG BEACH, CA 90802

0.369 mi.

1947 ft. Site 4 of 11 in cluster H

Relative: CPS-SLIC: Lower Name:

DOD - LBNSY DRYDOCK 2 & DRYDOCK 3

Address: Not reported Actual:

City,State,Zip: LONG BEACH, CA 90802 91 ft.

Region: STATE

**Facility Status: Completed - Case Closed** 

08/01/2001 Status Date: Global Id: SLT43180178

Lead Agency: LOS ANGELES RWQCB (REGION 4)

Lead Agency Case Number: Not reported Latitude: 33.827643 Longitude: -118.183516

Case Type: Cleanup Program Site

Case Worker: **AMT** Local Agency: Not reported RB Case Number: 0283B File Location: Not reported Potential Media Affected: Not reported Potential Contaminants of Concern: Not reported Site History: Not reported

Click here to access the California GeoTracker records for this facility:

**DOD-LBNSY CATCH BASINS 2, 4, 5, AND 6** CPS-SLIC

**ESE** 

1/4-1/2

H44

LONG BEACH, CA 90802

0.369 mi.

1947 ft. Site 5 of 11 in cluster H

CPS-SLIC: Relative:

Lower Name: DOD-LBNSY CATCH BASINS 2, 4, 5, AND 6

Address: Not reported Actual:

City,State,Zip: LONG BEACH, CA 90802 91 ft. STATE Region:

**Facility Status:** 

Completed - Case Closed

Status Date: 01/31/2001 Global Id: SLT43175173

Lead Agency: LOS ANGELES RWQCB (REGION 4)

Lead Agency Case Number: Not reported Latitude: 33.827643 Longitude: -118.183516

Case Type: Cleanup Program Site

Case Worker: **AMT**  S106568530

N/A

Direction Distance

**EDR ID Number** Elevation Site Database(s) **EPA ID Number** 

#### DOD-LBNSY CATCH BASINS 2, 4, 5, AND 6 (Continued)

S106568530

Local Agency: Not reported RB Case Number: 0283B17 File Location: Not reported Potential Media Affected: Not reported Potential Contaminants of Concern: Not reported Site History: Not reported

Click here to access the California GeoTracker records for this facility:

H45 **DOD-LBNSY BLDG. 210 - UST** CPS-SLIC S105119547 N/A

**ESE** 

1/4-1/2 LONG BEACH, CA 90802

0.369 mi.

1947 ft. Site 6 of 11 in cluster H

CPS-SLIC: Relative: Lower Name:

DOD-LBNSY BLDG. 210 - UST Address: Not reported Actual:

LONG BEACH, CA 90802 City,State,Zip: 91 ft.

STATE Region:

**Facility Status:** Completed - Case Closed

Status Date: 10/18/2000 SLT43166164 Global Id:

LOS ANGELES RWQCB (REGION 4) Lead Agency:

Lead Agency Case Number: Not reported Latitude: 33.827643 Longitude: -118.183516

Cleanup Program Site Case Type:

Case Worker: **AMT** 

Local Agency: Not reported RB Case Number: 0283B08 File Location: Not reported Potential Media Affected: Not reported Potential Contaminants of Concern: Not reported Site History: Not reported

Click here to access the California GeoTracker records for this facility:

DOD-LBNSY BLDG. 210 - CLARIFIER Name:

Not reported Address:

City, State, Zip: LONG BEACH, CA 90802

Region: STATE

Facility Status: **Completed - Case Closed** 

Status Date: 02/08/2001 SLT43167165 Global Id:

LOS ANGELES RWQCB (REGION 4) Lead Agency:

Lead Agency Case Number: Not reported Latitude: 33.827643 Longitude: -118.183516

Case Type: Cleanup Program Site

Case Worker: **AMT** Local Agency: Not reported RB Case Number: 0283B09 File Location: Not reported Potential Media Affected: Not reported Potential Contaminants of Concern: Not reported Site History: Not reported

Direction Distance

**EDR ID Number** Elevation Site Database(s) **EPA ID Number** 

#### DOD-LBNSY BLDG. 210 - UST (Continued)

S105119547

N/A

Click here to access the California GeoTracker records for this facility:

H46 **DOD-LBNSY BLDG. 132** CPS-SLIC S105119554

DOD-LBNSY BLDG. 132

**ESE** 

1/4-1/2 LONG BEACH, CA 90802

Site History:

0.369 mi.

1947 ft. Site 7 of 11 in cluster H

Relative: CPS-SLIC: Lower Name:

Address: Not reported Actual: LONG BEACH, CA 90802 91 ft. City, State, Zip:

Region:

**Facility Status: Completed - Case Closed** 

Status Date: 02/08/2001 Global Id: SLT43172170

LOS ANGELES RWQCB (REGION 4) Lead Agency:

Lead Agency Case Number: Not reported Latitude: 33.827643 Longitude: -118.183516

Case Type: Cleanup Program Site

Case Worker: Local Agency: Not reported RB Case Number: 0283B Not reported File Location: Potential Media Affected: Not reported Potential Contaminants of Concern: Not reported

Click here to access the California GeoTracker records for this facility:

DOD-LBNSY BLDG. 132 (UST B132-C) Name:

Not reported

Address: Not reported

LONG BEACH, CA 90802 City,State,Zip:

Region: STATE

**Facility Status:** Completed - Case Closed

02/08/2001 Status Date: SLT43168166 Global Id:

LOS ANGELES RWQCB (REGION 4) Lead Agency:

Lead Agency Case Number: Not reported Latitude: 33.827643 Longitude: -118.183516

Case Type: Cleanup Program Site

Case Worker: **AMT** 

Local Agency: Not reported RB Case Number: 0283B File Location: Not reported Potential Media Affected: Not reported Potential Contaminants of Concern: Not reported Site History: Not reported

Click here to access the California GeoTracker records for this facility:

Direction Distance

**EDR ID Number** Elevation Site Database(s) **EPA ID Number** 

H47 **DOD-LBNSY BLDG. 129 (OWS 129)** CPS-SLIC S106485510 N/A

**ESE** 

1/4-1/2 LONG BEACH, CA 90802

0.369 mi.

1947 ft. Site 8 of 11 in cluster H

Relative: CPS-SLIC: Lower Name:

DOD-LBNSY BLDG. 129 (OWS 129)

Actual: 91 ft.

Address: Not reported LONG BEACH, CA 90802

City,State,Zip: Region: STATE

**Facility Status: Completed - Case Closed** 

Status Date: 07/14/2001 Global Id: SLT43174172

LOS ANGELES RWQCB (REGION 4) Lead Agency:

Lead Agency Case Number: Not reported Latitude: 33.827643 Longitude: -118.183516

Case Type: Cleanup Program Site

Case Worker: **AMT** Local Agency:

Not reported RB Case Number: 0283B File Location: Not reported Potential Media Affected: Not reported Potential Contaminants of Concern: Not reported Site History: Not reported

Click here to access the California GeoTracker records for this facility:

H48 **DOD-LBNSY BLDG. 128 - CLARIFIER B128** 

S106568529 CPS-SLIC **ESE** N/A

1/4-1/2 LONG BEACH, CA 90802

0.369 mi.

1947 ft. Site 9 of 11 in cluster H

CPS-SLIC: Relative:

Lower DOD-LBNSY BLDG. 128 - QUENCHING TANK (AOC PT 10) Name:

Address: Not reported Actual:

91 ft. City, State, Zip: LONG BEACH, CA 90802

Region: STATE

**Facility Status: Completed - Case Closed** 

Status Date: 06/14/2001 Global Id: SLT43177175

Lead Agency: LOS ANGELES RWQCB (REGION 4)

Lead Agency Case Number: Not reported Latitude: 33.827643 Longitude: -118.183516

Case Type: Cleanup Program Site

Case Worker: **AMT** Local Agency: Not reported RB Case Number: 0283B File Location: Not reported Potential Media Affected: Not reported Potential Contaminants of Concern: Not reported Site History: Not reported

Click here to access the California GeoTracker records for this facility:

DOD-LBNSY BLDG. 128 - CLARIFIER B128 Name:

Address: Not reported

Direction Distance

**EDR ID Number** Elevation Site Database(s) **EPA ID Number** 

# DOD-LBNSY BLDG. 128 - CLARIFIER B128 (Continued)

S106568529

City, State, Zip: LONG BEACH, CA 90802

Region: STATE

**Facility Status: Completed - Case Closed** 

Status Date: 02/08/2001 Global Id: SLT43173171

LOS ANGELES RWQCB (REGION 4) Lead Agency:

Lead Agency Case Number: Not reported Latitude: 33.827643 Longitude: -118.183516

Case Type: Cleanup Program Site

Case Worker: **AMT** 

Local Agency: Not reported RB Case Number: 0283B File Location: Not reported Potential Media Affected: Not reported Potential Contaminants of Concern: Not reported Not reported Site History:

Click here to access the California GeoTracker records for this facility:

DOD-LBNSY BLDG. 128 - METAL COOLING PLATFORM AREA Name:

Address: Not reported City, State, Zip:

LONG BEACH, CA 90802

Region: STATE

Facility Status: **Completed - Case Closed** 

Status Date: 08/03/2001 Global Id: SLT43178176

Lead Agency: LOS ANGELES RWQCB (REGION 4)

Lead Agency Case Number: Not reported Latitude: 33.827643 Longitude: -118.183516

Cleanup Program Site Case Type:

Case Worker: **AMT** Local Agency: Not reported RB Case Number: 0283B Not reported File Location: Potential Media Affected: Not reported Potential Contaminants of Concern: Not reported Site History: Not reported

Click here to access the California GeoTracker records for this facility:

H49 TRW PUMP FACILITY CPS-SLIC S103546746 **ESE** N/A

1/4-1/2 LONG BEACH, CA 90802

0.369 mi.

1947 ft. Site 10 of 11 in cluster H Relative: SLIC REG 4:

Lower Region:

Facility Status: No further action required Actual:

91 ft. SLIC: 0064

Substance: Not reported Staff: Not reported

CPS-SLIC:

TRW PUMP FACILITY Name:

Direction Distance

Elevation Site Database(s) EPA ID Number

# TRW PUMP FACILITY (Continued)

S103546746

N/A

**EDR ID Number** 

Address: Not reported

City, State, Zip: LONG BEACH, CA 90802

Region: STATE

Facility Status: Completed - Case Closed

 Status Date:
 06/16/1965

 Global Id:
 SLT4303634

Lead Agency: LOS ANGELES RWQCB (REGION 4)

Lead Agency Case Number: Not reported Latitude: 33.827643 Longitude: -118.183516

Case Type: Cleanup Program Site

Case Worker:
Local Agency:
RB Case Number:
Potential Media Affected:
Potential Contaminants of Concern:
Site History:
Not reported
Not reported
Not reported
Not reported
Not reported

Click here to access the California GeoTracker records for this facility:

H50 DOD-LBNSY BLDG. 121 CPS-SLIC S105119553

ESE 1/4-1/2 LONG BEACH, CA 90802

0.369 mi.

1947 ft. Site 11 of 11 in cluster H

Relative: SLIC REG 4: Lower Region:

Actual: Facility Status: No further action required

91 ft. SLIC: 0283B01 Substance: Not reported

Staff: AT

Region: 4

Facility Status: No further action required

SLIC: 0283B02 Substance: Not reported

Staff: AT

Region: 4

Facility Status: No further action required

SLIC: 0283B03 Substance: Not reported

Staff: AT

Region: 4

Facility Status: No further action required

SLIC: 0283B04 Substance: Not reported

Staff: AT

Region: 4

Facility Status: No further action required

SLIC: 0283B05 Substance: Not reported

Staff: AT

Direction
Distance
Elevation

evation Site Database(s) EPA ID Number

# DOD-LBNSY BLDG. 121 (Continued)

Region: 4

Facility Status: No further action required

SLIC: 0283B06 Substance: Not reported

Staff: AT

Region: 4

Facility Status: No further action required

SLIC: 0283B07 Substance: Not reported

Staff: AT

Region: 4

Facility Status: No further action required

SLIC: 0283B08 Substance: Not reported

Staff: AT

Region:

Facility Status: No further action required

SLIC: 0283B09 Substance: Not reported

Staff: AT

Region: 4

Facility Status: No further action required

SLIC: 0283B10 Substance: Not reported

Staff: AT

Region: 4

Facility Status: No further action required

SLIC: 0283B11 Substance: Not reported

Staff: AT

Region: 4

Facility Status: No further action required

SLIC: 0283B12 Substance: Not reported

Staff: AT

Region: 4

Facility Status: No further action required

SLIC: 0283B13 Substance: Not reported

Staff: AT

Region: 4

Facility Status: No further action required

SLIC: 0283B14 Substance: Not reported

Staff: AT

Region:

Facility Status: No further action required

SLIC: 0283B15

**EDR ID Number** 

S105119553

MAP FINDINGS Map ID Direction

Distance

**EDR ID Number** Elevation Site Database(s) **EPA ID Number** 

# **DOD-LBNSY BLDG. 121 (Continued)**

Substance: Not reported

Staff: ΑT

Region: 4

No further action required Facility Status:

SLIC: 0283B16 Substance: Not reported

Staff: ΑT

Region: 4

Facility Status: No further action required

SLIC: 0283B17 Substance: Not reported

Staff: ΑT

Region: 4

Facility Status: No further action required

SLIC: 0283B18 Substance: Not reported

Staff: ΑT

Region: 4

Facility Status: No further action required

SLIC: 0283B19 Substance: Not reported

Staff: ΑT

Region:

No further action required Facility Status:

0283B20 SLIC: Substance: Not reported

Staff: AT

CPS-SLIC:

Name: DOD-LBNSY BLDG. 121

Address: Not reported

City,State,Zip: LONG BEACH, CA 90802

Region: STATE

**Facility Status: Completed - Case Closed** 

Status Date: 10/18/2000 Global Id: SLT43159157

Lead Agency: LOS ANGELES RWQCB (REGION 4)

Lead Agency Case Number: Not reported Latitude: 33.827643 Longitude: -118.183516

Case Type: Cleanup Program Site

Case Worker: **AMT** Local Agency:

Not reported RB Case Number: 0283B File Location: Not reported Potential Media Affected: Not reported Potential Contaminants of Concern: Not reported Not reported Site History:

Click here to access the California GeoTracker records for this facility:

DOD-LBNSY BLDG. 54 Name:

S105119553

Direction Distance

Elevation Site Database(s) EPA ID Number

# DOD-LBNSY BLDG. 121 (Continued)

S105119553

**EDR ID Number** 

Address: Not reported

City, State, Zip: LONG BEACH, CA 90802

Region: STATE

Facility Status: Completed - Case Closed

 Status Date:
 10/18/2000

 Global Id:
 SLT43162160

Lead Agency: LOS ANGELES RWQCB (REGION 4)

Lead Agency Case Number: Not reported 33.827643 Longitude: -118.183516

Case Type: Cleanup Program Site

Case Worker: AMT
Local Agency: Not reported
RB Case Number: 0283B04
File Location: Not reported
Potential Media Affected: Not reported
Potential Contaminants of Concern: Not reported
Site History: Not reported

Click here to access the California GeoTracker records for this facility:

Name: DOD-LBNSY BLDG. 217

Address: Not reported

City, State, Zip: LONG BEACH, CA 90802

Region: STATE

Facility Status: Completed - Case Closed

 Status Date:
 02/08/2001

 Global Id:
 SLT43171169

Lead Agency: LOS ANGELES RWQCB (REGION 4)

Lead Agency Case Number:Not reportedLatitude:33.827643Longitude:-118.183516

Case Type: Cleanup Program Site

Case Worker: AMT

Local Agency: Not reported
RB Case Number: 0283B13
File Location: Not reported
Potential Media Affected: Not reported
Potential Contaminants of Concern: Not reported
Site History: Not reported

Click here to access the California GeoTracker records for this facility:

Name: DOD-LBNSY BLDG. 216

Address: Not reported

City,State,Zip: LONG BEACH, CA 90802

Region: STATE

Facility Status: Completed - Case Closed

 Status Date:
 02/08/2001

 Global Id:
 SLT43170168

Lead Agency: LOS ANGELES RWQCB (REGION 4)

Lead Agency Case Number: Not reported Latitude: 33.827643 Longitude: -118.183516

Case Type: Cleanup Program Site

Case Worker: AMT

Local Agency: Not reported

Direction Distance

Elevation Site Database(s) EPA ID Number

# DOD-LBNSY BLDG. 121 (Continued)

S105119553

**EDR ID Number** 

RB Case Number: 0283B12
File Location: Not reported
Potential Media Affected: Not reported
Potential Contaminants of Concern: Not reported
Site History: Not reported

Click here to access the California GeoTracker records for this facility:

Name: DOD-LBNSY BLDG. 101

Address: Not reported

City, State, Zip: LONG BEACH, CA 90802

Region: STATE

Facility Status: Completed - Case Closed

 Status Date:
 10/17/2000

 Global Id:
 SLT43163161

Lead Agency: LOS ANGELES RWQCB (REGION 4)

Lead Agency Case Number: Not reported 33.827643 Longitude: -118.183516

Case Type: Cleanup Program Site

Case Worker: AMT

Local Agency: Not reported RB Case Number: 0283B
File Location: Not reported Potential Media Affected: Not reported Potential Contaminants of Concern: Not reported Site History: Not reported

Click here to access the California GeoTracker records for this facility:

Name: DOD-LBNSY BLDG. 150

Address: Not reported

City, State, Zip: LONG BEACH, CA 90802

Region: STATE

Facility Status: Completed - Case Closed

 Status Date:
 08/05/2000

 Global Id:
 SLT43165163

Lead Agency: LOS ANGELES RWQCB (REGION 4)

Lead Agency Case Number: Not reported 33.827643 Longitude: -118.183516

Case Type: Cleanup Program Site

Case Worker: AMT
Local Agency: Not reported
RB Case Number: 0283B
File Location: Not reported
Potential Media Affected: Not reported
Potential Contaminants of Concern: Not reported
Site History: Not reported

Click here to access the California GeoTracker records for this facility:

Name: DOD-LBNSY BLDG. 205

Address: Not reported

City, State, Zip: LONG BEACH, CA 90802

Region: STATE

Facility Status: Completed - Case Closed

Direction Distance

Elevation Site Database(s) EPA ID Number

# DOD-LBNSY BLDG. 121 (Continued)

S105119553

**EDR ID Number** 

 Status Date:
 02/08/2001

 Global Id:
 SLT43169167

Lead Agency: LOS ANGELES RWQCB (REGION 4)

Lead Agency Case Number:Not reportedLatitude:33.827643Longitude:-118.183516

Case Type: Cleanup Program Site

Case Worker: AMT
Local Agency: Not reported
RB Case Number: 0283B11
File Location: Not reported
Potential Media Affected: Not reported
Potential Contaminants of Concern: Not reported
Site History: Not reported

Click here to access the California GeoTracker records for this facility:

Name: DOD-LBNSY BLDG. 122

Address: Not reported

City, State, Zip: LONG BEACH, CA 90802

Region: STATE

Facility Status: Completed - Case Closed

Status Date: 10/18/2000 Global Id: 5LT43160158

Lead Agency: LOS ANGELES RWQCB (REGION 4)

Lead Agency Case Number: Not reported 33.827643 Longitude: -118.183516

Case Type: Cleanup Program Site

Case Worker: AMT
Local Agency: Not reported
RB Case Number: 0283B
File Location: Not reported
Potential Media Affected: Not reported
Potential Contaminants of Concern: Not reported
Site History: Not reported

Click here to access the California GeoTracker records for this facility:

Name: DOD-LBNSY BLDG. 73

Address: Not reported

City, State, Zip: LONG BEACH, CA 90802

Region: STATE

Facility Status: Completed - Case Closed

 Status Date:
 10/18/2000

 Global Id:
 SLT43161159

Lead Agency: LOS ANGELES RWQCB (REGION 4)

Lead Agency Case Number:Not reportedLatitude:33.827643Longitude:-118.183516

Case Type: Cleanup Program Site

Case Worker: AMT
Local Agency: Not reported
RB Case Number: 0283B03
File Location: Not reported
Potential Media Affected: Not reported
Potential Contaminants of Concern: Not reported

Direction Distance

Elevation Site Database(s) EPA ID Number

# DOD-LBNSY BLDG. 121 (Continued)

S105119553

**EDR ID Number** 

Site History: Not reported

Click here to access the California GeoTracker records for this facility:

Name: DOD-LBNSY BLDG. 882

Address: Not reported

City, State, Zip: LONG BEACH, CA 90802

Region: STATE

Facility Status: Completed - Case Closed

 Status Date:
 10/18/2000

 Global Id:
 SLT43164162

Lead Agency: LOS ANGELES RWQCB (REGION 4)

Lead Agency Case Number:Not reportedLatitude:33.827643Longitude:-118.183516

Case Type: Cleanup Program Site

Case Worker: AMT
Local Agency: Not reported
RB Case Number: 0283B06
File Location: Not reported
Potential Media Affected: Not reported
Potential Contaminants of Concern: Not reported
Site History: Not reported

Click here to access the California GeoTracker records for this facility:

51 LONG BEACH INDUSTRIAL PARK (A.K.A FORMER OIL OPERA

WSW 3701 PACIFIC PLACE

ENVIROSTOR S108200056 VCP N/A

1/2-1 LONG BEACH, CA 90806

0.681 mi. 3596 ft.

Relative: ENVIROSTOR:

LOWER Name: LONG BEACH INDUSTRIAL PARK (A.K.A FORMER OIL OPERATORS)

Actual: Address: 3701 PACIFIC PLACE
63 ft. City,State,Zip: LONG BEACH, CA 90806-1163

 Facility ID:
 70000161

 Status:
 Active

 Status Date:
 03/15/2016

 Site Code:
 401865

Site Type: Voluntary Cleanup
Site Type Detailed: Voluntary Cleanup

Acres: 18 NPL: NO

Regulatory Agencies: SMBRP, RWQCB 4 - Los Angeles

Lead Agency: SMBRP
Program Manager: Rania Zabaneh
Supervisor: Eileen Mananian
Division Branch: Cleanup Cypress

Assembly: 70 Senate: 33

Special Program: Voluntary Cleanup Program

Restricted Use: NO

Site Mgmt Req: NONE SPECIFIED Funding: Responsible Party

Latitude: 33.82613 Longitude: -118.2024

APN: 714-0014-019, 714-0014-020, 7140-014-021-04, 7140-014-022-04,

Direction Distance

Elevation Site Database(s) EPA ID Number

# LONG BEACH INDUSTRIAL PARK (A.K.A FORMER OIL OPERATORS) (Continued)

S108200056

**EDR ID Number** 

7140-014-023-04, 7140-014-027-04

Past Use: OIL FIELD

Potential COC: Arsenic Benzene Total Chromium (1:6 ratio Cr VI:Cr III Lead Methane Tetrachloroethylene (PCE TPH-gas Trichloroethylene (TCE Barium and

compounds Benzo[a]pyrene Zinc

Confirmed COC: Arsenic Benzene Total Chromium (1:6 ratio Cr VI:Cr III Lead Methane

30022-NO TPH-gas 30027-NO Barium and compounds Benzo[a]pyrene Zinc

Potential Description: OTH, SOIL, SV

Alias Name: Oil Operators Northsite
Alias Type: Alternate Name
Alias Name: 714-0014-019
Alias Type: APN

Alias Name: 714-0014-020

Alias Type: APN

Alias Name: 7140-014-021-04

Alias Type: APN

Alias Name: 7140-014-022-04

Alias Type: APN

Alias Name: 7140-014-023-04

Alias Type: APN

Alias Name: 7140-014-027-04

 Alias Type:
 APN

 Alias Name:
 110033607899

 Alias Type:
 EPA (FRS #)

 Alias Name:
 SL0603792443

 Alias Type:
 GeoTracker Global ID

Alias Name: 401282

Alias Type: Project Code (Site Code)

Alias Name: 401282

Alias Type: Project Code (Site Code)

Alias Name: 401282

Alias Type: Project Code (Site Code)

Alias Name: 401282

Alias Type: Project Code (Site Code)

Alias Name: 401282

Alias Type: Project Code (Site Code)

Alias Name: 401865

Alias Type: Project Code (Site Code)

Alias Name: 70000161

Alias Type: Envirostor ID Number

Completed Info:

Completed Area Name: PROJECT WIDE Completed Sub Area Name: Not reported

Completed Document Type: Preliminary Endangerment Assessment Report

Completed Date: 05/08/2007

Comments: Further Action Required

Completed Area Name: PROJECT WIDE Completed Sub Area Name: Not reported

Completed Document Type: Remedial Investigation Workplan

Completed Date: 09/06/2007

Comments: DTSC approved the RI workplan for further characterization of soil

and groundwater in order to determine the nature and extent of

contaminants at this site.

Completed Area Name: PROJECT WIDE Completed Sub Area Name: Not reported

Direction Distance

Elevation Site Database(s) EPA ID Number

#### LONG BEACH INDUSTRIAL PARK (A.K.A FORMER OIL OPERATORS) (Continued)

S108200056

**EDR ID Number** 

Completed Document Type: Remedial Investigation Report

Completed Date: 07/01/2009
Comments: Not reported

Completed Area Name: PROJECT WIDE
Completed Sub Area Name: Not reported
Completed Document Type: Public Notice
Completed Date: 10/19/2007
Comments: Not reported

Completed Area Name: PROJECT WIDE
Completed Sub Area Name: Not reported
Completed Document Type: Monitoring Report
Completed Date: 10/07/2008

Comments: Continued monitoring required.

Completed Area Name: PROJECT WIDE Completed Sub Area Name: Not reported

Completed Document Type: Voluntary Cleanup Agreement

Completed Date: 12/13/2005 Comments: Not reported

Completed Area Name: PROJECT WIDE Completed Sub Area Name: Not reported

Completed Document Type: Site Inspections/Visit (Non LUR)

Completed Date: 05/11/2017

Comments: Site visit conducted.

Completed Area Name: PROJECT WIDE
Completed Sub Area Name: Not reported
Completed Document Type: Correspondence
Completed Date: 12/04/2018

Comments: Batch 2 of 2 of documents in pdf were FedExed overnight to

Nave/Meyers law firm on a CD attachment to the letter.

Completed Area Name: PROJECT WIDE
Completed Sub Area Name: Not reported
Completed Document Type: Correspondence
Completed Date: 11/20/2007
Comments: Not reported

Future Area Name: PROJECT WIDE Future Sub Area Name: Not reported

Future Document Type: Design/Implementation Workplan

Future Due Date: 2021

Future Area Name: PROJECT WIDE Future Sub Area Name: Not reported

Future Document Type: Site Characterization Report

Future Due Date: 2020

Future Area Name: PROJECT WIDE
Future Sub Area Name: Not reported
Future Document Type: Certification
Future Due Date: 2021

Future Area Name: PROJECT WIDE
Future Sub Area Name: Not reported
Future Document Type: Land Use Restriction

Future Due Date: 2021

Direction Distance

Elevation Site Database(s) EPA ID Number

# LONG BEACH INDUSTRIAL PARK (A.K.A FORMER OIL OPERATORS) (Continued)

S108200056

**EDR ID Number** 

Schedule Area Name: PROJECT WIDE Schedule Sub Area Name: Not reported

Schedule Document Type: Feasibility Study Report

Schedule Due Date: 09/30/2019
Schedule Revised Date: 04/27/2020
Schedule Area Name: PROJECT WIDE
Schedule Sub Area Name: Not reported

Schedule Document Type: Remedial Action Completion Report

Schedule Due Date: 04/30/2020
Schedule Revised Date: 04/14/2021
Schedule Area Name: PROJECT WIDE
Schedule Sub Area Name: Not reported
Schedule Document Type: Remedial Action Plan

Schedule Due Date: 04/30/2020
Schedule Revised Date: 10/26/2020
Schedule Area Name: PROJECT WIDE
Schedule Sub Area Name: Not reported
Schedule Document Type: Schedule Due Date: 09/30/2019
Schedule Revised Date: 05/28/2020

VCP:

Name: LONG BEACH INDUSTRIAL PARK (A.K.A FORMER OIL OPERATORS)

Address: 3701 PACIFIC PLACE

City,State,Zip: LONG BEACH, CA 90806-1163

Facility ID: 70000161
Site Type: Voluntary Cleanup
Site Type Detail: Voluntary Cleanup
Site Mgmt. Req.: NONE SPECIFIED

Acres: 18 National Priorities List: NO

Cleanup Oversight Agencies: SMBRP, RWQCB 4 - Los Angeles

Lead Agency: SMBRP

Lead Agency Description: DTSC - Site Cleanup Program

Project Manager: Rania Zabaneh Supervisor: Eileen Mananian Division Branch: Cleanup Cypress

 Site Code:
 401865

 Assembly:
 70

 Senate:
 33

Special Programs Code: Voluntary Cleanup Program

Status: Active
Status Date: 03/15/2016
Restricted Use: NO

Funding: Responsible Party Lat/Long: 33.82613 / -118.2024

APN: 714-0014-019, 714-0014-020, 7140-014-021-04, 7140-014-022-04,

7140-014-023-04, 7140-014-027-04

Past Use: OIL FIELD

Potential COC: 30001, 30003, 30005, 30013, 30015, 30022, 30025, 30027, 30067, 30478,

30594

Confirmed COC: 30001,30003,30005,30013,30015,30022-NO,30025,30027-NO,30067,30478,

30594

Potential Description: OTH, SOIL, SV
Alias Name: Oil Operators Northsite
Alias Type: Alternate Name
Alias Name: 714-0014-019

Direction Distance

Elevation Site Database(s) EPA ID Number

#### LONG BEACH INDUSTRIAL PARK (A.K.A FORMER OIL OPERATORS) (Continued)

S108200056

**EDR ID Number** 

Alias Type: APN

Alias Name: 714-0014-020

Alias Type: APN

Alias Name: 7140-014-021-04

Alias Type: APN

Alias Name: 7140-014-022-04

Alias Type: APN

Alias Name: 7140-014-023-04

Alias Type: APN

Alias Name: 7140-014-027-04

Alias Type: APN

 Alias Name:
 110033607899

 Alias Type:
 EPA (FRS #)

 Alias Name:
 SL0603792443

 Alias Type:
 GeoTracker Global ID

Alias Name: 401282

Alias Type: Project Code (Site Code)

Alias Name: 401282

Alias Type: Project Code (Site Code)

Alias Name: 401282

Alias Type: Project Code (Site Code)

Alias Name: 401282

Alias Type: Project Code (Site Code)

Alias Name: 401282

Alias Type: Project Code (Site Code)

Alias Name: 401865

Alias Type: Project Code (Site Code)

Alias Name: 70000161

Alias Type: Envirostor ID Number

Completed Info:

Completed Area Name: PROJECT WIDE Completed Sub Area Name: Not reported

Completed Document Type: Preliminary Endangerment Assessment Report

Completed Date: 05/08/2007

Comments: Further Action Required

Completed Area Name: PROJECT WIDE Completed Sub Area Name: Not reported

Completed Document Type: Remedial Investigation Workplan

Completed Date: 09/06/2007

Comments: DTSC approved the RI workplan for further characterization of soil

and groundwater in order to determine the nature and extent of

contaminants at this site.

Completed Area Name: PROJECT WIDE Completed Sub Area Name: Not reported

Completed Document Type: Remedial Investigation Report

Completed Date: 07/01/2009
Comments: Not reported

Completed Area Name: PROJECT WIDE
Completed Sub Area Name: Not reported
Completed Date: 10/19/2007
Comments: Not reported

Completed Area Name: PROJECT WIDE

Direction Distance

Elevation Site Database(s) EPA ID Number

# LONG BEACH INDUSTRIAL PARK (A.K.A FORMER OIL OPERATORS) (Continued)

S108200056

**EDR ID Number** 

Completed Sub Area Name: Not reported
Completed Document Type: Monitoring Report
Completed Date: 10/07/2008

Comments: Continued monitoring required.

Completed Area Name: PROJECT WIDE Completed Sub Area Name: Not reported

Completed Document Type: Voluntary Cleanup Agreement

Completed Date: 12/13/2005 Comments: Not reported

Completed Area Name: PROJECT WIDE Completed Sub Area Name: Not reported

Completed Document Type: Site Inspections/Visit (Non LUR)

Completed Date: 05/11/2017

Comments: Site visit conducted.

Completed Area Name: PROJECT WIDE
Completed Sub Area Name: Not reported
Completed Document Type: Correspondence
Completed Date: 12/04/2018

Comments: Batch 2 of 2 of documents in pdf were FedExed overnight to

Nave/Meyers law firm on a CD attachment to the letter.

Completed Area Name: PROJECT WIDE
Completed Sub Area Name: Not reported
Completed Document Type: Correspondence
Completed Date: 11/20/2007
Comments: Not reported

Future Area Name: PROJECT WIDE Future Sub Area Name: Not reported

Future Document Type: Design/Implementation Workplan

Future Due Date: 2021

Future Area Name: PROJECT WIDE Future Sub Area Name: Not reported

Future Document Type: Site Characterization Report

Future Due Date: 2020

Future Area Name: PROJECT WIDE
Future Sub Area Name: Not reported
Future Document Type: Certification
Future Due Date: 2021

Future Area Name: PROJECT WIDE
Future Sub Area Name: Not reported
Future Document Type: Land Use Restriction
Future Due Date: 2021

Schedule Area Name: PROJECT WIDE Schedule Sub Area Name: Not reported

Schedule Document Type: Feasibility Study Report

Schedule Due Date: 09/30/2019
Schedule Revised Date: 04/27/2020
Schedule Area Name: PROJECT WIDE
Schedule Sub Area Name: Not reported

Schedule Document Type: Remedial Action Completion Report

Schedule Due Date: 04/30/2020 Schedule Revised Date: 04/14/2021 Schedule Area Name: PROJECT WIDE

Direction Distance

**EDR ID Number** Elevation Site Database(s) **EPA ID Number** 

#### LONG BEACH INDUSTRIAL PARK (A.K.A FORMER OIL OPERATORS) (Continued)

S108200056

Schedule Sub Area Name: Not reported

Remedial Action Plan Schedule Document Type: Schedule Due Date: 04/30/2020

Schedule Revised Date: 10/26/2020 Schedule Area Name: PROJECT WIDE Schedule Sub Area Name: Not reported Public Notice Schedule Document Type: Schedule Due Date: 09/30/2019 Schedule Revised Date: 05/28/2020

LUST S100179422 52 **TEXACO** 

SSE 3402 ATLANTIC AVE **AST** N/A

**CERS HAZ WASTE** 1/2-1 LONG BEACH, CA 90807 0.771 mi. **CERS TANKS** 

4071 ft. Cortese **HAZNET** Relative: **HIST CORTESE** Lower

Notify 65 Actual: **CERS** 88 ft.

LUST:

Name: **TEXACO** 

3402 ATLANTIC AVE Address: LONG BEACH, CA 90807 City, State, Zip: Lead Agency: LONG BEACH, CITY OF Case Type: **LUST Cleanup Site** 

Geo Track: http://geotracker.waterboards.ca.gov/profile\_report.asp?global\_id=T0603701879

Global Id: T0603701879 Latitude: 33.81919 Longitude: -118.184584

Status: Completed - Case Closed

Status Date: 09/02/1994 CP Case Worker: 908070316 RB Case Number:

LONG BEACH, CITY OF Local Agency:

File Location: Not reported Local Case Number: Not reported Potential Media Affect: Soil Potential Contaminants of Concern: Gasoline Site History: Not reported

LUST:

Global Id: T0603701879

Contact Type: Local Agency Caseworker

Contact Name: **CARMEN PIRO** Organization Name: LONG BEACH, CITY OF Address: 2525 GRAND AVE. City: LONG BEACH

Email: carmen.piro@longbeach.gov

Phone Number: 5625704137

T0603701879 Global Id:

Contact Type: Regional Board Caseworker

Contact Name: YUE RONG

Organization Name: LOS ANGELES RWQCB (REGION 4)

Address: 320 W. 4TH ST., SUITE 200

City: Los Angeles

yrong@waterboards.ca.gov Email:

Direction Distance

**EDR ID Number** Elevation Site Database(s) **EPA ID Number** 

**TEXACO (Continued)** S100179422

Phone Number: Not reported

LUST:

Global Id: T0603701879 Action Type: Other 11/10/1989 Date: Action: Leak Discovery

Global Id: T0603701879 Action Type: Other

Date: 11/10/1989 Action: Leak Stopped

T0603701879 Global Id: Action Type: Other 12/15/1989 Date: Action: Leak Reported

LUST:

Global Id: T0603701879

Status: Open - Case Begin Date

Status Date: 11/10/1989

T0603701879 Global Id:

Status: Completed - Case Closed

Status Date: 09/02/1994

SHELL (FORMER TEXACO) Name: Address: 3402 ATLANTIC AVE. City,State,Zip: LONG BEACH, CA 90807

Lead Agency: LOS ANGELES RWQCB (REGION 4)

Case Type: **LUST Cleanup Site** 

Geo Track: http://geotracker.waterboards.ca.gov/profile\_report.asp?global\_id=T0603787524

Global Id: T0603787524 Latitude: 33.819234 Longitude: -118.184529 Open - Remediation Status:

10/22/2014 Status Date: Case Worker: AJL RB Case Number: 908070316A

Local Agency: LONG BEACH, CITY OF

Regional Board File Location: Local Case Number: Not reported

Potential Media Affect: Aquifer used for drinking water supply

Potential Contaminants of Concern: Gasoline Site History: Not reported

LUST:

Global Id: T0603787524

Contact Type: Regional Board Caseworker

Contact Name: AHMAD J. LAMAA

Organization Name: LOS ANGELES RWQCB (REGION 4)

Address: 320 West 4th Street Suite 200

City: Los Angeles

Email: alamaa@waterboards.ca.gov

Phone Number: Not reported

Direction Distance

**EDR ID Number** Elevation Site Database(s) **EPA ID Number** 

**TEXACO (Continued)** S100179422

Global Id: T0603787524

Local Agency Caseworker Contact Type:

Contact Name: **CARMEN PIRO** Organization Name: LONG BEACH, CITY OF Address: 2525 GRAND AVE. LONG BEACH City:

Email: carmen.piro@longbeach.gov

Phone Number: 5625704137

LUST:

Global Id: T0603787524 Action Type: **ENFORCEMENT** Date: 06/15/2009 Action: Staff Letter

Global Id: T0603787524 **RESPONSE** Action Type: Date: 04/15/2010

Action: Monitoring Report - Semi-Annually

T0603787524 Global Id: RESPONSE Action Type: Date: 06/21/2010

Soil and Water Investigation Workplan Action:

Global Id: T0603787524 **RESPONSE** Action Type: Date: 02/09/2015

Action: Site Assessment Report

Global Id: T0603787524 Action Type: **RESPONSE** Date: 04/15/2015

Monitoring Report - Semi-Annually Action:

Global Id: T0603787524 Action Type: **ENFORCEMENT** Date: 04/04/2018

Clean Up Fund - Case Closure Review Summary Report (RSR) Action:

Global Id: T0603787524 Action Type: **ENFORCEMENT** Date: 08/17/2015

Action: Clean Up Fund - Case Closure Review Summary Report (RSR)

Global Id: T0603787524 Action Type: **ENFORCEMENT** 04/11/2003 Date: Action: Staff Letter

Global Id: T0603787524 Action Type: **ENFORCEMENT** Date: 09/30/2003 Action: Staff Letter

Global Id: T0603787524 **RESPONSE** Action Type:

Direction Distance Elevation

tance EDR ID Number vation Site Database(s) EPA ID Number

TEXACO (Continued) S100179422

Date: 06/30/2003

Action: Soil and Water Investigation Workplan

 Global Id:
 T0603787524

 Action Type:
 RESPONSE

 Date:
 03/04/2003

Action: Other Report / Document

 Global Id:
 T0603787524

 Action Type:
 RESPONSE

 Date:
 07/15/2004

Action: Monitoring Report - Quarterly

 Global Id:
 T0603787524

 Action Type:
 RESPONSE

 Date:
 11/15/2003

Action: Soil and Water Investigation Report

 Global Id:
 T0603787524

 Action Type:
 RESPONSE

 Date:
 07/15/2003

Action: Monitoring Report - Quarterly

 Global Id:
 T0603787524

 Action Type:
 RESPONSE

 Date:
 05/30/2003

Action: CAP/RAP - Other Report

Global Id: T0603787524
Action Type: RESPONSE
Date: 01/15/2019

Action: Monitoring Report - Semi-Annually

 Global Id:
 T0603787524

 Action Type:
 RESPONSE

 Date:
 10/15/2010

Action: Monitoring Report - Semi-Annually

Global Id: T0603787524
Action Type: RESPONSE
Date: 10/15/2015

Action: Monitoring Report - Semi-Annually

 Global Id:
 T0603787524

 Action Type:
 RESPONSE

 Date:
 04/02/2003

Action: Tank Removal Report / UST Sampling Report

 Global Id:
 T0603787524

 Action Type:
 RESPONSE

 Date:
 04/15/2003

Action: Monitoring Report - Quarterly

 Global Id:
 T0603787524

 Action Type:
 RESPONSE

 Date:
 10/15/2004

Action: Monitoring Report - Quarterly

Direction Distance

Elevation Site Database(s) EPA ID Number

TEXACO (Continued) S100179422

 Global Id:
 T0603787524

 Action Type:
 RESPONSE

 Date:
 01/15/2005

Action: Monitoring Report - Quarterly

Global Id: T0603787524
Action Type: RESPONSE
Date: 06/26/2003

Action: Tank Removal Report / UST Sampling Report

 Global Id:
 T0603787524

 Action Type:
 RESPONSE

 Date:
 07/15/2003

Action: Interim Remedial Action Report

Global Id: T0603787524
Action Type: RESPONSE
Date: 01/15/2004

Action: Monitoring Report - Quarterly

Global Id: T0603787524
Action Type: RESPONSE
Date: 01/15/2011

Action: Monitoring Report - Semi-Annually

 Global Id:
 T0603787524

 Action Type:
 Other

 Date:
 01/03/2003

 Action:
 Leak Discovery

 Global Id:
 T0603787524

 Action Type:
 RESPONSE

 Date:
 12/17/2004

Action: CAP/RAP - Feasibility Study Report

 Global Id:
 T0603787524

 Action Type:
 RESPONSE

 Date:
 10/15/2003

Action: Monitoring Report - Quarterly

 Global Id:
 T0603787524

 Action Type:
 RESPONSE

 Date:
 04/15/2004

Action: Monitoring Report - Quarterly

 Global Id:
 T0603787524

 Action Type:
 RESPONSE

 Date:
 04/15/2005

Action: Monitoring Report - Quarterly

Global Id: T0603787524
Action Type: RESPONSE
Date: 12/17/2004

Action: Soil and Water Investigation Workplan

Global Id: T0603787524 Action Type: RESPONSE

Direction Distance Elevation

vation Site Database(s) EPA ID Number

TEXACO (Continued) S100179422

Date: 07/15/2005

Action: Monitoring Report - Quarterly

Global Id: T0603787524
Action Type: RESPONSE
Date: 10/15/2011

Action: Monitoring Report - Semi-Annually

 Global Id:
 T0603787524

 Action Type:
 RESPONSE

 Date:
 07/15/2017

Action: Monitoring Report - Semi-Annually

 Global Id:
 T0603787524

 Action Type:
 RESPONSE

 Date:
 01/15/2017

Action: Monitoring Report - Semi-Annually

Global Id: T0603787524
Action Type: RESPONSE
Date: 07/15/2018

Action: Monitoring Report - Semi-Annually

Global Id: T0603787524
Action Type: RESPONSE
Date: 03/30/2017

Action: Interim Remedial Action Report

 Global Id:
 T0603787524

 Action Type:
 RESPONSE

 Date:
 10/14/2005

Action: Well Destruction Report

Global Id: T0603787524
Action Type: RESPONSE
Date: 01/05/2006

Action: Soil and Water Investigation Report

 Global Id:
 T0603787524

 Action Type:
 RESPONSE

 Date:
 01/15/2012

Action: Monitoring Report - Semi-Annually

 Global Id:
 T0603787524

 Action Type:
 RESPONSE

 Date:
 01/15/2018

Action: Monitoring Report - Semi-Annually

 Global Id:
 T0603787524

 Action Type:
 RESPONSE

 Date:
 07/15/2016

Action: Monitoring Report - Semi-Annually

 Global Id:
 T0603787524

 Action Type:
 RESPONSE

 Date:
 10/14/2016

Action: Other Workplan - Regulator Responded

Direction Distance Elevation

**EDR ID Number** Site Database(s) **EPA ID Number** 

**TEXACO (Continued)** S100179422

Global Id: T0603787524 RESPONSE Action Type: 06/05/2015 Date:

Action: Request for Closure - Regulator Responded

Global Id: T0603787524 **ENFORCEMENT** Action Type: Date: 01/24/2017 Action: Staff Letter

T0603787524 Global Id: Action Type: Other 01/03/2003 Date: Action: Leak Reported

Global Id: T0603787524 **RESPONSE** Action Type: Date: 01/15/2006

Action: Monitoring Report - Quarterly

Global Id: T0603787524 **RESPONSE** Action Type: Date: 10/15/2005

Action: Monitoring Report - Quarterly

Global Id: T0603787524 Action Type: **RESPONSE** Date: 07/15/2006

Action: Monitoring Report - Quarterly

Global Id: T0603787524 Action Type: **RESPONSE** Date: 10/15/2006

Action: Monitoring Report - Quarterly

Global Id: T0603787524 Action Type: **RESPONSE** Date: 01/15/2007

Action: Monitoring Report - Quarterly

Global Id: T0603787524 Action Type: **RESPONSE** Date: 04/15/2006

Monitoring Report - Quarterly Action:

Global Id: T0603787524 Action Type: **ENFORCEMENT** Date: 02/04/2003 Action: Staff Letter

T0603787524 Global Id: Action Type: **ENFORCEMENT** 09/29/2003 Date: Action: \* No Action

Global Id: T0603787524 Action Type: **RESPONSE** 

Direction Distance

**EDR ID Number** Elevation Site Database(s) **EPA ID Number** 

**TEXACO (Continued)** S100179422

Date: 01/15/2007

CAP/RAP - Feasibility Study Report Action:

Global Id: T0603787524 Action Type: **RESPONSE** 04/15/2006 Date:

Action: Well Installation Report

Global Id: T0603787524 Action Type: **RESPONSE** 04/15/2007 Date:

Action: Monitoring Report - Quarterly

Global Id: T0603787524 Action Type: **RESPONSE** Date: 01/15/2008

Monitoring Report - Quarterly Action:

Global Id: T0603787524 **RESPONSE** Action Type: Date: 04/15/2014

Action: Monitoring Report - Semi-Annually

Global Id: T0603787524 Action Type: **RESPONSE** Date: 04/15/2013

Action: Monitoring Report - Semi-Annually

T0603787524 Global Id: **RESPONSE** Action Type: Date: 10/15/2012

Action: Monitoring Report - Semi-Annually

Global Id: T0603787524 **RESPONSE** Action Type: 01/15/2009 Date:

Action: Monitoring Report - Quarterly

T0603787524 Global Id: **RESPONSE** Action Type: Date: 10/15/2007

Action: Monitoring Report - Quarterly

T0603787524 Global Id: **RESPONSE** Action Type: Date: 12/11/2012

Action: Site Assessment Report

Global Id: T0603787524 Action Type: **RESPONSE** Date: 02/28/2014

Action: Soil Vapor Intrusion Investigation Report

Global Id: T0603787524 Action Type: **ENFORCEMENT** 04/04/2018 Date:

Action: Clean Up Fund - Case Closure Review Summary Report (RSR)

Direction Distance

**EDR ID Number** Elevation Site Database(s) **EPA ID Number** 

**TEXACO (Continued)** S100179422

Global Id: T0603787524 RESPONSE Action Type: Date: 07/15/2009

Action: Monitoring Report - Semi-Annually

Global Id: T0603787524 **RESPONSE** Action Type: Date: 07/15/2008

Action: Monitoring Report - Quarterly

T0603787524 Global Id: **RESPONSE** Action Type: Date: 04/15/2009

Action: Monitoring Report - Quarterly

Global Id: T0603787524 **RESPONSE** Action Type: Date: 10/15/2008

Action: Monitoring Report - Quarterly

Global Id: T0603787524 **RESPONSE** Action Type: Date: 04/15/2008

Action: Monitoring Report - Quarterly

Global Id: T0603787524 Action Type: **RESPONSE** Date: 07/15/2007

Action: Monitoring Report - Quarterly

Global Id: T0603787524 Action Type: **RESPONSE** Date: 01/15/2010

Action: Monitoring Report - Semi-Annually

Global Id: T0603787524 Action Type: **RESPONSE** Date: 10/15/2013

Action: Monitoring Report - Semi-Annually

T0603787524 Global Id: Action Type: **RESPONSE** Date: 10/15/2014

Monitoring Report - Semi-Annually Action:

LUST:

T0603787524 Global Id:

Open - Case Begin Date Status:

Status Date: 09/25/2002

Global Id: T0603787524

Status: Open - Site Assessment

09/25/2002 Status Date:

Global Id: T0603787524

Status: Open - Site Assessment

01/08/2003 Status Date:

Direction Distance

Elevation Site Database(s) EPA ID Number

TEXACO (Continued) S100179422

Global Id: T0603787524

Status: Open - Site Assessment

Status Date: 02/13/2003

Global Id: T0603787524

Status: Open - Site Assessment

Status Date: 04/09/2003

Global Id: T0603787524 Status: Open - Remediation

Status Date: 05/30/2003

Global Id: T0603787524

Status: Open - Site Assessment

Status Date: 12/15/2004

Global Id: T0603787524

Status: Open - Eligible for Closure

Status Date: 08/02/2013

Global Id: T0603787524
Status: Open - Remediation

Status Date: 10/22/2014

AST:

Name: VALVOLINE INSTANT OIL CHANGE GN0089

 Address:
 3402 ATLANTIC AVE

 City/Zip:
 LONG BEACH,90807

Certified Unified Program Agencies: Not reported

Owner: Henley Pacific LA LLC

Total Gallons: Not reported CERSID: 10160753 Facility ID: Not reported

Business Name: Henley Pacific LA LLC dba Valvoline Instant Oil

Phone: 562-283-0299
Fax: Not reported

Mailing Address: 17802 Sky Park Circle Ste 104

Mailing Address City: Irvine
Mailing Address State: CA

Mailing Address Zip Code: Not reported

Operator Name: Henley Pacific LA LLC
Operator Phone: 617-243-0404
Owner Phone: 617-243-0404

Owner Mail Address: 54 Jaconnet Street Ste 100

Owner State: MA
Owner Zip Code: 2461
Owner Country: United States

Property Owner Name: Camden Holdings, LLC

Property Owner Phone: 310-553-1031

Property Owner Mailing Address: 9454 Wilshire Boulevard, #650

Property Owner City: Beverly Hills
Property Owner Stat: CA
Property Owner Zip Code: 90212
Property Owner Country: United States
EPAID: CAL000370649

Direction Distance

Elevation Site Database(s) EPA ID Number

TEXACO (Continued) S100179422

CERS HAZ WASTE:

Name: VALVOLINE INSTANT OIL CHANGE GN0089

Address: 3402 ATLANTIC AVE
City,State,Zip: LONG BEACH, CA 90807

Site ID: 165833 CERS ID: 10160753

CERS Description: Hazardous Waste Generator

CERS TANKS:

Name: VALVOLINE INSTANT OIL CHANGE GN0089

Address: 3402 ATLANTIC AVE
City, State, Zip: LONG BEACH, CA 90807

Site ID: 165833 CERS ID: 10160753

CERS Description: Aboveground Petroleum Storage

CORTESE:

Name: SHELL (FORMER TEXACO)
Address: 3402 ATLANTIC AVE.
City,State,Zip: LONG BEACH, CA 90807

Region: CORTESE
Envirostor Id: Not reported
Global ID: T0603787524

Site/Facility Type: LUST CLEANUP SITE Cleanup Status: OPEN - REMEDIATION

Status Date: Not reported Site Code: Not reported Latitude: Not reported Not reported Longitude: Owner: Not reported Not reported Enf Type: Swat R: Not reported Flag: active Order No: Not reported

Waste Discharge System No: Not reported Effective Date: Not reported Region 2: Not reported WID Id: Not reported Solid Waste Id No: Not reported Waste Management Uit Name: Not reported Active Open

HAZNET:

Name: VALVOLINE INSTANT OIL CHANGE GN0089

Address: 3402 ATLANTIC AVE City,State,Zip: LONG BEACH, CA 90807

Year: 2017

GEPAID: CAL000370649
Contact: JOSE HERRERA
Telephone: 9494741300
Mailing Name: Not reported

Mailing Address: 17802 SKY PARK CIRCLE STE 104

Mailing City, St, Zip: IRVINE, CA 926140000

Gen County: Los Angeles
TSD EPA ID: AZR000515924

Direction Distance

Elevation Site Database(s) EPA ID Number

TEXACO (Continued) S100179422

TSD County: 99 Tons: 0.425

CA Waste Code: 352-Other organic solids

Method: H141-Storage, Bulking, And/Or Transfer Off Site--No Treatment/Reovery

(H010-H129) Or (H131-H135)

Facility County: Los Angeles

Name: VALVOLINE INSTANT OIL CHANGE GN0089

Address: 3402 ATLANTIC AVE City,State,Zip: LONG BEACH, CA 90807

Year: 2017

GEPAID: CAL000370649
Contact: JOSE HERRERA
Telephone: 9494741300
Mailing Name: Not reported

Mailing Address: 17802 SKY PARK CIRCLE STE 104

Mailing City, St, Zip: IRVINE, CA 926140000

Gen County: Los Angeles
TSD EPA ID: CAD097030993
TSD County: Los Angeles

Tons: 1.275

CA Waste Code: 352-Other organic solids

Method: H141-Storage, Bulking, And/Or Transfer Off Site--No Treatment/Reovery

(H010-H129) Or (H131-H135)

Facility County: Los Angeles

Name: VALVOLINE INSTANT OIL CHANGE GN0089

Address: 3402 ATLANTIC AVE City,State,Zip: LONG BEACH, CA 90807

Year: 2016

GEPAID: CAL000370649
Contact: JOSE HERRERA
Telephone: 9494741300
Mailing Name: Not reported

Mailing Address: 54 JACONNET ST STE 100

Mailing City,St,Zip: NEWTON HIGHLANDS, MA 024611956

Gen County: Los Angeles
TSD EPA ID: CAD097030993
TSD County: Los Angeles

Tons: 0.35

CA Waste Code: 352-Other organic solids

Method: H141-Storage, Bulking, And/Or Transfer Off Site--No Treatment/Reovery

(H010-H129) Or (H131-H135)

Facility County: Los Angeles

Name: VALVOLINE INSTANT OIL CHANGE GN0089

Address: 3402 ATLANTIC AVE City,State,Zip: LONG BEACH, CA 90807

Year: 2016

GEPAID: CAL000370649
Contact: JOSE HERRERA
Telephone: 9494741300
Mailing Name: Not reported

Mailing Address: 54 JACONNET ST STE 100

Mailing City, St, Zip: NEWTON HIGHLANDS, MA 024611956

Gen County: Los Angeles
TSD EPA ID: AZR000515924

Direction Distance

Elevation Site Database(s) EPA ID Number

TEXACO (Continued) S100179422

TSD County: 99 Tons: 0.55

CA Waste Code: 352-Other organic solids

Method: H141-Storage, Bulking, And/Or Transfer Off Site--No Treatment/Reovery

(H010-H129) Or (H131-H135)

Facility County: Los Angeles

Name: VALVOLINE INSTANT OIL CHANGE GN0089

Address: 3402 ATLANTIC AVE City,State,Zip: LONG BEACH, CA 90807

Year: 2015

GEPAID: CAL000370649
Contact: JOSE HERRERA
Telephone: 9494741300
Mailing Name: Not reported

Mailing Address: 54 JACONNET ST STE 100

Mailing City, St, Zip: NEWTON HIGHLANDS, MA 024611956

Gen County: Los Angeles
TSD EPA ID: CAD097030993
TSD County: Los Angeles
Tons: 0.7025

CA Waste Code: 352-Other organic solids

Method: H141-Storage, Bulking, And/Or Transfer Off Site--No Treatment/Reovery

(H010-H129) Or (H131-H135)

Facility County: Los Angeles

<u>Click this hyperlink</u> while viewing on your computer to access 2 additional CA\_HAZNET: record(s) in the EDR Site Report.

HIST CORTESE:

edr\_fname: TEXACO edr\_fadd1: 3402 ATLANTIC

City,State,Zip: LONG BEACH, CA 90807

Region: CORTESE
Facility County Code: 19
Reg By: LTNKA
Reg Id: 908070316

NOTIFY 65:

Date Reported: Not reported Staff Initials: Not reported Board File Number: Not reported Facility Type: Not reported Discharge Date: Not reported Issue Date: Not reported Incident Description: Not reported

CERS:

Name: VALVOLINE INSTANT OIL CHANGE GN0089

Address: 3402 ATLANTIC AVE
City,State,Zip: LONG BEACH, CA 90807

Site ID: 165833 CERS ID: 10160753

CERS Description: Chemical Storage Facilities

Violations:

Direction Distance

**EDR ID Number** Elevation Site Database(s) **EPA ID Number** 

**TEXACO (Continued)** S100179422

Site ID: 165833

Valvoline Instant Oil Change GN0089 Site Name:

Violation Date: 03-17-2017 Citation: **Un-Specified** 

Violation Description: Business Plan Program - Administration/Documentation - General Local

Ordinance

Violation Notes: Returned to compliance on 04/17/2017. Provide signed trainig records

for all employees who use, handle or store hazardous materials or

hazardous waste

Violation Division: Long Beach Environmental Heath

Violation Program: **HMRRP** Violation Source: **CERS** 

Site ID: 165833

Site Name: Valvoline Instant Oil Change GN0089

Violation Date: 09-18-2014

HSC 6.95 Multiple - California Health and Safety Code, Chapter 6.95, Citation:

Section(s) Multiple

Violation Description: Business Plan Program - Administration/Documentation - General Violation Notes: Returned to compliance on 09/18/2014. Provide electronic/hardcopy on

site for inspection.

Violation Division: Long Beach Environmental Heath

Violation Program: **HMRRP** Violation Source: **CERS** 

Evaluation:

Eval General Type: Compliance Evaluation Inspection

Eval Date: 03-15-2017 Violations Found: Yes

Routine done by local agency Eval Type:

Eval Notes: Not reported

**Eval Division:** Long Beach Environmental Heath

**Eval Program: HMRRP** Eval Source: **CERS** 

Eval General Type: Other/Unknown Eval Date: 04-17-2017

Violations Found: No

Eval Type: Other, not routine, done by local agency

**Eval Notes:** Not reported

Eval Division: Long Beach Environmental Heath

Eval Program: **HMRRP** Eval Source: **CERS** 

Eval General Type: Compliance Evaluation Inspection

09-18-2014 Eval Date: Violations Found: Yes

Routine done by local agency Eval Type:

**Eval Notes:** Not reported

**Eval Division:** Long Beach Environmental Heath

Eval Program: **HMRRP** Eval Source: **CERS** 

Eval General Type: Compliance Evaluation Inspection

Eval Date: 10-26-2016

Violations Found:

Eval Type: Routine done by local agency Map ID MAP FINDINGS

Direction Distance

Elevation Site Database(s) EPA ID Number

TEXACO (Continued) S100179422

Eval Notes: Not reported

Eval Division: Long Beach Environmental Heath

Eval Program: APSA Eval Source: CERS

Eval General Type: Compliance Evaluation Inspection

Eval Date: 10-28-2016

Violations Found: No

Eval Type: Routine done by local agency

Eval Notes: Not reported

Eval Division: Long Beach Environmental Heath

Eval Program: HW
Eval Source: CERS

Coordinates:

Site ID: 165833

Facility Name: Valvoline Instant Oil Change GN0089

Env Int Type Code: HWG
Program ID: 10160753
Coord Name: Not reported

Ref Point Type Desc: Center of a facility or station.

Latitude: 33.819190 Longitude: -118.184590

Affiliation:

Affiliation Type Desc: Operator

Entity Name: Henley Pacific LA LLC

Entity Title: Not reported
Affiliation Address: Not reported
Affiliation City: Not reported
Affiliation State: Not reported
Affiliation Country: Not reported
Affiliation Zip: Not reported
Affiliation Phone: (617) 243-0404

Affiliation Type Desc: Facility Mailing Address

Entity Name: Mailing Address
Entity Title: Not reported

Affiliation Address: 17802 Sky Park Circle Ste 104

Affiliation City: Irvine
Affiliation State: CA

Affiliation Country: Not reported Affiliation Zip: 92614-6405 Affiliation Phone: Not reported

Affiliation Type Desc: Legal Owner

Entity Name: Henley Pacific LA LLC

Entity Title: Not reported

Affiliation Address: 54 Jaconnet Street Ste 100

Affiliation City: Newton Highlands

Affiliation State: MA

Affiliation Country: United States
Affiliation Zip: 02461

Affiliation Phone: (617) 243-0404

Affiliation Type Desc: Parent Corporation

**EDR ID Number** 

MAP FINDINGS Map ID

Direction Distance

**EDR ID Number** Elevation Site Database(s) **EPA ID Number** 

**TEXACO (Continued)** S100179422

**Entity Name:** Henley Pacific LA LLC dba Valvoline Instant Oil Change

Not reported **Entity Title:** Affiliation Address: Not reported Affiliation City: Not reported Affiliation State: Not reported Affiliation Country: Not reported Affiliation Zip: Not reported Affiliation Phone: Not reported

Affiliation Type Desc: **Document Preparer Entity Name:** Keith Rondeau Entity Title: Not reported Affiliation Address: Not reported Affiliation City: Not reported Affiliation State: Not reported Not reported Affiliation Country: Affiliation Zip: Not reported Affiliation Phone: Not reported

Affiliation Type Desc: Identification Signer **Entity Name:** Keith Rondeau

Entity Title: Asset Protection and EH&S Manager

Affiliation Address: Not reported Affiliation City: Not reported Not reported Affiliation State: Not reported Affiliation Country: Affiliation Zip: Not reported Affiliation Phone: Not reported

Affiliation Type Desc: **Property Owner** Entity Name: Camden Holdings, LLC

**Entity Title:** Not reported

Affiliation Address: 9454 Wilshire Boulevard, #650

Affiliation City: Beverly Hills

Affiliation State:

Affiliation Country: **United States** Affiliation Zip: 90212

Affiliation Phone: (310) 553-1031

Affiliation Type Desc: **CUPA District** 

Entity Name: Long Beach Environmental Heath

Entity Title: Not reported Affiliation Address: 2525 Grand Avenue Affiliation City:

Long Beach Affiliation State: CA

Affiliation Country: Not reported Affiliation Zip: 90815

Affiliation Phone: (562) 570-4131

Affiliation Type Desc: **Environmental Contact** 

Entity Name: Keith Rondeau Entity Title: Not reported

Affiliation Address: 54 Jaconnet Street Ste 100

Affiliation City: Newton Affiliation State: MA

Affiliation Country: Not reported Affiliation Zip: 02461

MAP FINDINGS Map ID

Direction Distance

Elevation Site Database(s) **EPA ID Number** 

**TEXACO (Continued)** S100179422

Affiliation Phone: Not reported

SHELL (FORMER TEXACO) Name: Address: 3402 ATLANTIC AVE. City, State, Zip: LONG BEACH, CA 90807

Site ID: 249800 CERS ID: T0603787524

CERS Description: Leaking Underground Storage Tank Cleanup Site

Affiliation:

Affiliation Type Desc: Regional Board Caseworker

Entity Name: AHMAD J. LAMAA - LOS ANGELES RWQCB (REGION 4)

Entity Title: Not reported

320 West 4th Street Suite 200 Affiliation Address:

Affiliation City: Los Angeles

Affiliation State: CA

Affiliation Country: Not reported Affiliation Zip: Not reported Affiliation Phone: Not reported

Affiliation Type Desc: Local Agency Caseworker

CARMEN PIRO - LONG BEACH, CITY OF **Entity Name:** 

**Entity Title:** Not reported Affiliation Address: 2525 GRAND AVE. LONG BEACH Affiliation City:

Affiliation State: CA

Affiliation Country: Not reported Affiliation Zip: Not reported Affiliation Phone: 5625704137

19290011

53 **OIL OPERATORS INC** wsw 714 WEST BAKER STREET LONG BEACH, CA 90806 1/2-1

0.899 mi.

Facility ID:

4748 ft.

**ENVIROSTOR:** Relative:

Lower Name: OIL OPERATORS INC 714 WEST BAKER STREET Address: Actual: 30 ft. City,State,Zip: LONG BEACH, CA 90806

> Refer: RWQCB Status: Status Date: 01/11/2011 Site Code: 400564 Site Type: Evaluation Site Type Detailed: Evaluation Acres: 18 NPL: NO Regulatory Agencies: **US EPA**

**US EPA** Lead Agency: Program Manager: Not reported Supervisor: Manny Alonzo Division Branch: Cleanup Cypress

Assembly: 70 Senate: 33

Special Program: EPA - PASI **ENVIROSTOR** 

S101480681

N/A

**EDR ID Number** 

MAP FINDINGS Map ID

Direction Distance

**EDR ID Number** Elevation Site Database(s) **EPA ID Number** 

### **OIL OPERATORS INC (Continued)**

S101480681

Restricted Use: NO

NONE SPECIFIED Site Mgmt Req: Funding: **EPA Grant** Latitude: 33.82333 Longitude: -118.2022

NONE SPECIFIED APN: NONE SPECIFIED Past Use: Potential COC: \* WASTE OIL & MIXED OIL Confirmed COC: NONE SPECIFIED

Potential Description: NONE SPECIFIED

Long Beach Industrial Park Alias Name:

Alias Type: Alternate Name

SIGNAL HILL AREA DUMPSITE (CERCLIS) Alias Name:

Alias Type: Alternate Name Alias Name: CAD983566399

Alias Type: **EPA Identification Number** 

400564 Alias Name:

Alias Type: Project Code (Site Code)

Alias Name: 19290011

**Envirostor ID Number** Alias Type:

Completed Info:

PROJECT WIDE Completed Area Name: Completed Sub Area Name: Not reported

Completed Document Type: Preliminary Assessment Report

Completed Date: 09/20/1996

Comments: A Preliminary Assessment (Re-assessment) was completed under U.S. EPA

> grant. The site does not qualify for further remedial site assessment under CERCLA. The Regional Water Quality Control Board is involved

with the site.

PROJECT WIDE Completed Area Name: Completed Sub Area Name: Not reported Completed Document Type: \* Discovery Completed Date: 10/05/1980

Facility Identified: Waste Haulers #105. Comments:

Future Area Name: Not reported Future Sub Area Name: Not reported Not reported Future Document Type: Not reported Future Due Date: Not reported Schedule Area Name: Schedule Sub Area Name: Not reported Schedule Document Type: Not reported Schedule Due Date: Not reported Schedule Revised Date: Not reported Count: 13 records. ORPHAN SUMMARY

City	EDR ID	Site Name	Site Address	Zip	Database(s)
CARSON	S103878607	K & T LOGISTIC CENTER	2417 CARSON	90810	CPS-SLIC, CERS
CARSON	S105911477	ACTA SOUTH - PARCEL SE-334	CARSON	90810	CPS-SLIC
LONG BEACH	S113460405	CITY OF LONG BEACH - PUBLIC WORKS	LAT 33.843722 LONG -118.192742	90805	HAZNET
LONG BEACH	S118222525	LONG BEACH WATER DEPARTMENT	LAT/LONG_USED	90805	HAZNET
LONG BEACH	2008450068	EX LONG BEACH, CA ON PACIFIC OC	EX LONG BEACH, CA ON PACIFIC OC		HMIRS
LONG BEACH	2008450057	EX LONG BEACH, CA ON PACIFIC OC	EX LONG BEACH, CA ON PACIFIC OC		HMIRS
LONG BEACH	S112965211	CITY OF LONG BEACH DEPARTMENT OF C	4860,62,65,& 70 LONG BEACH BLV	90805	HAZNET
LONG BEACH	S113774999	CITY OF LONG BEACH	LONG BEACH BLVD & E ARBOR ST	90805	HAZNET
LONG BEACH	S121651816	LONG BEACH BLVD R WILLOW ST	LONG BEACH BLVD R WILLOW ST	90806	CIWQS
LONG BEACH	2008450030	OFF LONG BEACH PORT ON PACIFIC	OFF LONG BEACH PORT ON PACIFIC		HMIRS
LONG BEACH	S114729866	LONG BEACH CITY LANDFILL	PARAMOUNT & SOUTH STREET, LONG		RGA LF
SIGNAL HILL	S113463407	CITY OF LONG BEACH	LAT 33.795664 LONG -118.174235	90755	HAZNET
SIGNAL HILL	S113460361	CITY OF LONG BEACH REDEVELOPMENT A	LAT 33.795664 LONG -118.174235	90755	HAZNET

To maintain currency of the following federal and state databases, EDR contacts the appropriate governmental agency on a monthly or quarterly basis, as required.

Number of Days to Update: Provides confirmation that EDR is reporting records that have been updated within 90 days from the date the government agency made the information available to the public.

### STANDARD ENVIRONMENTAL RECORDS

#### Federal NPL site list

NPL: National Priority List

National Priorities List (Superfund). The NPL is a subset of CERCLIS and identifies over 1,200 sites for priority cleanup under the Superfund Program. NPL sites may encompass relatively large areas. As such, EDR provides polygon coverage for over 1,000 NPL site boundaries produced by EPA's Environmental Photographic Interpretation Center (EPIC) and regional EPA offices.

Date of Government Version: 07/19/2019 Source: EPA Date Data Arrived at EDR: 07/30/2019 Telephone: N/A

Date Made Active in Reports: 09/03/2019 Last EDR Contact: 10/02/2019

Number of Days to Update: 35 Next Scheduled EDR Contact: 01/13/2020 Data Release Frequency: Quarterly

**NPL Site Boundaries** 

EPA's Environmental Photographic Interpretation Center (EPIC)

Telephone: 202-564-7333

**EPA Region 1** EPA Region 6

Telephone 617-918-1143 Telephone: 214-655-6659

**EPA Region 3** EPA Region 7

Telephone 215-814-5418 Telephone: 913-551-7247

EPA Region 4 **EPA Region 8** 

Telephone 404-562-8033 Telephone: 303-312-6774

EPA Region 5 EPA Region 9

Telephone 312-886-6686 Telephone: 415-947-4246

**EPA Region 10** 

Telephone 206-553-8665

Proposed NPL: Proposed National Priority List Sites

A site that has been proposed for listing on the National Priorities List through the issuance of a proposed rule in the Federal Register. EPA then accepts public comments on the site, responds to the comments, and places on the NPL those sites that continue to meet the requirements for listing.

Date of Government Version: 07/19/2019 Date Data Arrived at EDR: 07/30/2019

Date Made Active in Reports: 09/03/2019

Number of Days to Update: 35

Source: EPA Telephone: N/A

Last EDR Contact: 10/02/2019

Next Scheduled EDR Contact: 01/13/2020 Data Release Frequency: Quarterly

NPL LIENS: Federal Superfund Liens

Federal Superfund Liens. Under the authority granted the USEPA by CERCLA of 1980, the USEPA has the authority to file liens against real property in order to recover remedial action expenditures or when the property owner received notification of potential liability. USEPA compiles a listing of filed notices of Superfund Liens.

Date of Government Version: 10/15/1991 Date Data Arrived at EDR: 02/02/1994 Date Made Active in Reports: 03/30/1994

Number of Days to Update: 56

Source: EPA

Telephone: 202-564-4267 Last EDR Contact: 08/15/2011

Next Scheduled EDR Contact: 11/28/2011 Data Release Frequency: No Update Planned

#### Federal Delisted NPL site list

Delisted NPL: National Priority List Deletions

The National Oil and Hazardous Substances Pollution Contingency Plan (NCP) establishes the criteria that the EPA uses to delete sites from the NPL. In accordance with 40 CFR 300.425.(e), sites may be deleted from the NPL where no further response is appropriate.

Date of Government Version: 07/19/2019 Date Data Arrived at EDR: 07/30/2019 Date Made Active in Reports: 09/03/2019

Number of Days to Update: 35

Source: EPA Telephone: N/A

Last EDR Contact: 10/02/2019

Next Scheduled EDR Contact: 01/13/2020 Data Release Frequency: Quarterly

#### Federal CERCLIS list

FEDERAL FACILITY: Federal Facility Site Information listing

A listing of National Priority List (NPL) and Base Realignment and Closure (BRAC) sites found in the Comprehensive Environmental Response, Compensation and Liability Information System (CERCLIS) Database where EPA Federal Facilities Restoration and Reuse Office is involved in cleanup activities.

Date of Government Version: 04/03/2019 Date Data Arrived at EDR: 04/05/2019 Date Made Active in Reports: 05/14/2019

Number of Days to Update: 39

Source: Environmental Protection Agency Telephone: 703-603-8704

Last EDR Contact: 10/04/2019

Next Scheduled EDR Contact: 01/13/2020 Data Release Frequency: Varies

### SEMS: Superfund Enterprise Management System

SEMS (Superfund Enterprise Management System) tracks hazardous waste sites, potentially hazardous waste sites, and remedial activities performed in support of EPA's Superfund Program across the United States. The list was formerly know as CERCLIS, renamed to SEMS by the EPA in 2015. The list contains data on potentially hazardous waste sites that have been reported to the USEPA by states, municipalities, private companies and private persons, pursuant to Section 103 of the Comprehensive Environmental Response, Compensation, and Liability Act (CERCLA). This dataset also contains sites which are either proposed to or on the National Priorities List (NPL) and the sites which are in the screening and assessment phase for possible inclusion on the NPL.

Date of Government Version: 07/19/2019 Date Data Arrived at EDR: 07/30/2019 Date Made Active in Reports: 09/03/2019

Number of Days to Update: 35

Source: EPA

Telephone: 800-424-9346 Last EDR Contact: 10/02/2019

Next Scheduled EDR Contact: 01/27/2020 Data Release Frequency: Quarterly

#### Federal CERCLIS NFRAP site list

SEMS-ARCHIVE: Superfund Enterprise Management System Archive

SEMS-ARCHIVE (Superfund Enterprise Management System Archive) tracks sites that have no further interest under the Federal Superfund Program based on available information. The list was formerly known as the CERCLIS-NFRAP, renamed to SEMS ARCHIVE by the EPA in 2015. EPA may perform a minimal level of assessment work at a site while it is archived if site conditions change and/or new information becomes available. Archived sites have been removed and archived from the inventory of SEMS sites. Archived status indicates that, to the best of EPA's knowledge, assessment at a site has been completed and that EPA has determined no further steps will be taken to list the site on the National Priorities List (NPL), unless information indicates this decision was not appropriate or other considerations require a recommendation for listing at a later time. The decision does not necessarily mean that there is no hazard associated with a given site; it only means that based upon available information, the location is not judged to be potential NPL site.

Date of Government Version: 07/19/2019 Date Data Arrived at EDR: 07/30/2019 Date Made Active in Reports: 09/03/2019

Number of Days to Update: 35

Source: EPA

Telephone: 800-424-9346 Last EDR Contact: 10/02/2019

Next Scheduled EDR Contact: 01/27/2020 Data Release Frequency: Quarterly

#### Federal RCRA CORRACTS facilities list

CORRACTS: Corrective Action Report

CORRACTS identifies hazardous waste handlers with RCRA corrective action activity.

Date of Government Version: 06/24/2019
Date Data Arrived at EDR: 06/26/2019
Date Made Active in Reports: 10/17/2019

Number of Days to Update: 113

Source: EPA

Telephone: 800-424-9346 Last EDR Contact: 09/16/2019

Next Scheduled EDR Contact: 01/06/2020 Data Release Frequency: Quarterly

#### Federal RCRA non-CORRACTS TSD facilities list

RCRA-TSDF: RCRA - Treatment, Storage and Disposal

RCRAInfo is EPA's comprehensive information system, providing access to data supporting the Resource Conservation and Recovery Act (RCRA) of 1976 and the Hazardous and Solid Waste Amendments (HSWA) of 1984. The database includes selective information on sites which generate, transport, store, treat and/or dispose of hazardous waste as defined by the Resource Conservation and Recovery Act (RCRA). Transporters are individuals or entities that move hazardous waste from the generator offsite to a facility that can recycle, treat, store, or dispose of the waste. TSDFs treat, store, or dispose of the waste.

Date of Government Version: 06/24/2019 Date Data Arrived at EDR: 06/26/2019 Date Made Active in Reports: 10/17/2019

Number of Days to Update: 113

Source: Environmental Protection Agency

Telephone: (415) 495-8895 Last EDR Contact: 09/16/2019

Next Scheduled EDR Contact: 01/06/2020 Data Release Frequency: Quarterly

### Federal RCRA generators list

RCRA-LQG: RCRA - Large Quantity Generators

RCRAInfo is EPA's comprehensive information system, providing access to data supporting the Resource Conservation and Recovery Act (RCRA) of 1976 and the Hazardous and Solid Waste Amendments (HSWA) of 1984. The database includes selective information on sites which generate, transport, store, treat and/or dispose of hazardous waste as defined by the Resource Conservation and Recovery Act (RCRA). Large quantity generators (LQGs) generate over 1,000 kilograms (kg) of hazardous waste, or over 1 kg of acutely hazardous waste per month.

Date of Government Version: 06/24/2019 Date Data Arrived at EDR: 06/26/2019 Date Made Active in Reports: 10/17/2019 Number of Days to Update: 113 Source: Environmental Protection Agency Telephone: (415) 495-8895 Last EDR Contact: 09/16/2019 Next Scheduled EDR Contact: 01/06/2020 Data Release Frequency: Quarterly

#### RCRA-SQG: RCRA - Small Quantity Generators

RCRAInfo is EPA's comprehensive information system, providing access to data supporting the Resource Conservation and Recovery Act (RCRA) of 1976 and the Hazardous and Solid Waste Amendments (HSWA) of 1984. The database includes selective information on sites which generate, transport, store, treat and/or dispose of hazardous waste as defined by the Resource Conservation and Recovery Act (RCRA). Small quantity generators (SQGs) generate between 100 kg and 1,000 kg of hazardous waste per month.

Date of Government Version: 06/24/2019 Date Data Arrived at EDR: 06/26/2019 Date Made Active in Reports: 10/17/2019

Number of Days to Update: 113

Source: Environmental Protection Agency

Telephone: (415) 495-8895 Last EDR Contact: 09/16/2019

Next Scheduled EDR Contact: 01/06/2020 Data Release Frequency: Quarterly

RCRA-VSQG: RCRA - Very Small Quantity Generators (Formerly Conditionally Exempt Small Quantity Generators)
RCRAInfo is EPA's comprehensive information system, providing access to data supporting the Resource Conservation
and Recovery Act (RCRA) of 1976 and the Hazardous and Solid Waste Amendments (HSWA) of 1984. The database
includes selective information on sites which generate, transport, store, treat and/or dispose of hazardous waste
as defined by the Resource Conservation and Recovery Act (RCRA). Very small quantity generators (VSQGs) generate
less than 100 kg of hazardous waste, or less than 1 kg of acutely hazardous waste per month.

Date of Government Version: 06/24/2019 Date Data Arrived at EDR: 06/26/2019 Date Made Active in Reports: 10/17/2019

Number of Days to Update: 113

Source: Environmental Protection Agency

Telephone: (415) 495-8895 Last EDR Contact: 09/16/2019

Next Scheduled EDR Contact: 01/06/2020 Data Release Frequency: Quarterly

#### Federal institutional controls / engineering controls registries

#### LUCIS: Land Use Control Information System

LUCIS contains records of land use control information pertaining to the former Navy Base Realignment and Closure properties.

Date of Government Version: 08/13/2019 Date Data Arrived at EDR: 08/20/2019 Date Made Active in Reports: 08/26/2019

Number of Days to Update: 6

Source: Department of the Navy Telephone: 843-820-7326 Last EDR Contact: 08/07/2019

Next Scheduled EDR Contact: 11/25/2019 Data Release Frequency: Varies

#### US ENG CONTROLS: Engineering Controls Sites List

A listing of sites with engineering controls in place. Engineering controls include various forms of caps, building foundations, liners, and treatment methods to create pathway elimination for regulated substances to enter environmental media or effect human health.

Date of Government Version: 08/19/2019 Date Data Arrived at EDR: 08/20/2019 Date Made Active in Reports: 08/26/2019

Number of Days to Update: 6

Source: Environmental Protection Agency

Telephone: 703-603-0695 Last EDR Contact: 08/20/2019

Next Scheduled EDR Contact: 12/09/2019 Data Release Frequency: Varies

#### US INST CONTROL: Sites with Institutional Controls

A listing of sites with institutional controls in place. Institutional controls include administrative measures, such as groundwater use restrictions, construction restrictions, property use restrictions, and post remediation care requirements intended to prevent exposure to contaminants remaining on site. Deed restrictions are generally required as part of the institutional controls.

Date of Government Version: 08/19/2019 Date Data Arrived at EDR: 08/20/2019 Date Made Active in Reports: 08/26/2019

Number of Days to Update: 6

Source: Environmental Protection Agency

Telephone: 703-603-0695 Last EDR Contact: 08/20/2019

Next Scheduled EDR Contact: 12/09/2019 Data Release Frequency: Varies

#### Federal ERNS list

ERNS: Emergency Response Notification System

Emergency Response Notification System. ERNS records and stores information on reported releases of oil and hazardous

substances.

Date of Government Version: 09/09/2019 Date Data Arrived at EDR: 09/09/2019 Date Made Active in Reports: 09/23/2019

Number of Days to Update: 14

Source: National Response Center, United States Coast Guard

Telephone: 202-267-2180 Last EDR Contact: 09/09/2019

Next Scheduled EDR Contact: 01/06/2020 Data Release Frequency: Quarterly

#### State- and tribal - equivalent NPL

RESPONSE: State Response Sites

Identifies confirmed release sites where DTSC is involved in remediation, either in a lead or oversight capacity.

These confirmed release sites are generally high-priority and high potential risk.

Date of Government Version: 07/29/2019
Date Data Arrived at EDR: 07/31/2019
Date Made Active in Reports: 10/08/2019

Number of Days to Update: 69

Source: Department of Toxic Substances Control

Telephone: 916-323-3400 Last EDR Contact: 07/31/2019

Next Scheduled EDR Contact: 11/11/2019
Data Release Frequency: Quarterly

#### State- and tribal - equivalent CERCLIS

**ENVIROSTOR:** EnviroStor Database

The Department of Toxic Substances Control's (DTSC's) Site Mitigation and Brownfields Reuse Program's (SMBRP's) EnviroStor database identifes sites that have known contamination or sites for which there may be reasons to investigate further. The database includes the following site types: Federal Superfund sites (National Priorities List (NPL)); State Response, including Military Facilities and State Superfund; Voluntary Cleanup; and School sites. EnviroStor provides similar information to the information that was available in CalSites, and provides additional site information, including, but not limited to, identification of formerly-contaminated properties that have been released for reuse, properties where environmental deed restrictions have been recorded to prevent inappropriate land uses, and risk characterization information that is used to assess potential impacts to public health and the environment at contaminated sites.

Date of Government Version: 07/29/2019 Date Data Arrived at EDR: 07/31/2019 Date Made Active in Reports: 10/08/2019

Number of Days to Update: 69

Source: Department of Toxic Substances Control

Telephone: 916-323-3400 Last EDR Contact: 07/31/2019

Next Scheduled EDR Contact: 11/11/2019 Data Release Frequency: Quarterly

### State and tribal landfill and/or solid waste disposal site lists

SWF/LF (SWIS): Solid Waste Information System

Active, Closed and Inactive Landfills. SWF/LF records typically contain an inventory of solid waste disposal facilities or landfills. These may be active or inactive facilities or open dumps that failed to meet RCRA Section 4004 criteria for solid waste landfills or disposal sites.

Date of Government Version: 08/12/2019 Date Data Arrived at EDR: 08/13/2019 Date Made Active in Reports: 10/09/2019

Number of Days to Update: 57

Source: Department of Resources Recycling and Recovery

Telephone: 916-341-6320 Last EDR Contact: 08/13/2019

Next Scheduled EDR Contact: 11/25/2019 Data Release Frequency: Quarterly

### State and tribal leaking storage tank lists

#### LUST REG 3: Leaking Underground Storage Tank Database

Leaking Underground Storage Tank locations. Monterey, San Benito, San Luis Obispo, Santa Barbara, Santa Cruz counties.

Date of Government Version: 05/19/2003 Date Data Arrived at EDR: 05/19/2003 Date Made Active in Reports: 06/02/2003

Number of Days to Update: 14

Source: California Regional Water Quality Control Board Central Coast Region (3)

Telephone: 805-542-4786 Last EDR Contact: 07/18/2011

Next Scheduled EDR Contact: 10/31/2011 Data Release Frequency: No Update Planned

#### LUST REG 2: Fuel Leak List

Leaking Underground Storage Tank locations. Alameda, Contra Costa, Marin, Napa, San Francisco, San Mateo, Santa Clara, Solano, Sonoma counties.

Date of Government Version: 09/30/2004 Date Data Arrived at EDR: 10/20/2004 Date Made Active in Reports: 11/19/2004

Number of Days to Update: 30

Source: California Regional Water Quality Control Board San Francisco Bay Region (2)

Telephone: 510-622-2433 Last EDR Contact: 09/19/2011

Next Scheduled EDR Contact: 01/02/2012 Data Release Frequency: No Update Planned

### LUST REG 1: Active Toxic Site Investigation

Del Norte, Humboldt, Lake, Mendocino, Modoc, Siskiyou, Sonoma, Trinity counties. For more current information, please refer to the State Water Resources Control Board's LUST database.

Date of Government Version: 02/01/2001 Date Data Arrived at EDR: 02/28/2001 Date Made Active in Reports: 03/29/2001

Number of Days to Update: 29

Source: California Regional Water Quality Control Board North Coast (1)

Telephone: 707-570-3769 Last EDR Contact: 08/01/2011

Next Scheduled EDR Contact: 11/14/2011 Data Release Frequency: No Update Planned

#### LUST REG 4: Underground Storage Tank Leak List

Los Angeles, Ventura counties. For more current information, please refer to the State Water Resources Control Board's LUST database.

Date of Government Version: 09/07/2004 Date Data Arrived at EDR: 09/07/2004 Date Made Active in Reports: 10/12/2004

Number of Days to Update: 35

Source: California Regional Water Quality Control Board Los Angeles Region (4)

Telephone: 213-576-6710 Last EDR Contact: 09/06/2011

Next Scheduled EDR Contact: 12/19/2011 Data Release Frequency: No Update Planned

### LUST REG 6V: Leaking Underground Storage Tank Case Listing

Leaking Underground Storage Tank locations. Inyo, Kern, Los Angeles, Mono, San Bernardino counties.

Date of Government Version: 06/07/2005 Date Data Arrived at EDR: 06/07/2005 Date Made Active in Reports: 06/29/2005

Number of Days to Update: 22

Source: California Regional Water Quality Control Board Victorville Branch Office (6)

Telephone: 760-241-7365 Last EDR Contact: 09/12/2011

Next Scheduled EDR Contact: 12/26/2011 Data Release Frequency: No Update Planned

#### LUST REG 7: Leaking Underground Storage Tank Case Listing

Leaking Underground Storage Tank locations. Imperial, Riverside, San Diego, Santa Barbara counties.

Date of Government Version: 02/26/2004 Date Data Arrived at EDR: 02/26/2004 Date Made Active in Reports: 03/24/2004

Number of Days to Update: 27

Source: California Regional Water Quality Control Board Colorado River Basin Region (7)

Telephone: 760-776-8943 Last EDR Contact: 08/01/2011

Next Scheduled EDR Contact: 11/14/2011 Data Release Frequency: No Update Planned

### LUST REG 5: Leaking Underground Storage Tank Database

Leaking Underground Storage Tank locations. Alameda, Alpine, Amador, Butte, Colusa, Contra Costa, Calveras, El Dorado, Fresno, Glenn, Kern, Kings, Lake, Lassen, Madera, Mariposa, Merced, Modoc, Napa, Nevada, Placer, Plumas, Sacramento, San Joaquin, Shasta, Solano, Stanislaus, Sutter, Tehama, Tulare, Tuolumne, Yolo, Yuba counties.

Date of Government Version: 07/01/2008 Date Data Arrived at EDR: 07/22/2008 Date Made Active in Reports: 07/31/2008

Number of Days to Update: 9

Source: California Regional Water Quality Control Board Central Valley Region (5)

Telephone: 916-464-4834 Last EDR Contact: 07/01/2011

Next Scheduled EDR Contact: 10/17/2011 Data Release Frequency: No Update Planned

LUST REG 6L: Leaking Underground Storage Tank Case Listing

For more current information, please refer to the State Water Resources Control Board's LUST database.

Date of Government Version: 09/09/2003 Date Data Arrived at EDR: 09/10/2003 Date Made Active in Reports: 10/07/2003

Number of Days to Update: 27

Source: California Regional Water Quality Control Board Lahontan Region (6)

Telephone: 530-542-5572 Last EDR Contact: 09/12/2011

Next Scheduled EDR Contact: 12/26/2011 Data Release Frequency: No Update Planned

LUST: Leaking Underground Fuel Tank Report (GEOTRACKER)

Leaking Underground Storage Tank (LUST) Sites included in GeoTracker. GeoTracker is the Water Boards data management system for sites that impact, or have the potential to impact, water quality in California, with emphasis on groundwater.

Date of Government Version: 06/10/2019 Date Data Arrived at EDR: 06/11/2019 Date Made Active in Reports: 08/05/2019

Number of Days to Update: 55

Source: State Water Resources Control Board Telephone: see region list Last EDR Contact: 09/09/2019

Next Scheduled EDR Contact: 12/23/2019

Data Release Frequency: Quarterly

LUST REG 8: Leaking Underground Storage Tanks

California Regional Water Quality Control Board Santa Ana Region (8). For more current information, please refer to the State Water Resources Control Board's LUST database.

Date of Government Version: 02/14/2005 Date Data Arrived at EDR: 02/15/2005 Date Made Active in Reports: 03/28/2005

Number of Days to Update: 41

Source: California Regional Water Quality Control Board Santa Ana Region (8)

Telephone: 909-782-4496 Last EDR Contact: 08/15/2011

Next Scheduled EDR Contact: 11/28/2011
Data Release Frequency: No Update Planned

LUST REG 9: Leaking Underground Storage Tank Report

Orange, Riverside, San Diego counties. For more current information, please refer to the State Water Resources Control Board's LUST database.

Date of Government Version: 03/01/2001 Date Data Arrived at EDR: 04/23/2001 Date Made Active in Reports: 05/21/2001

Number of Days to Update: 28

Source: California Regional Water Quality Control Board San Diego Region (9)

Telephone: 858-637-5595 Last EDR Contact: 09/26/2011

Next Scheduled EDR Contact: 01/09/2012 Data Release Frequency: No Update Planned

INDIAN LUST R1: Leaking Underground Storage Tanks on Indian Land

A listing of leaking underground storage tank locations on Indian Land.

Date of Government Version: 04/11/2019 Date Data Arrived at EDR: 07/29/2019 Date Made Active in Reports: 10/17/2019

Number of Days to Update: 80

Source: EPA Region 1 Telephone: 617-918-1313 Last EDR Contact: 07/29/2019

Next Scheduled EDR Contact: 11/04/2019 Data Release Frequency: Varies

INDIAN LUST R6: Leaking Underground Storage Tanks on Indian Land

LUSTs on Indian land in New Mexico and Oklahoma.

Date of Government Version: 05/01/2019 Date Data Arrived at EDR: 07/29/2019 Date Made Active in Reports: 10/17/2019

Number of Days to Update: 80

Source: EPA Region 6 Telephone: 214-665-6597 Last EDR Contact: 07/29/2019

Next Scheduled EDR Contact: 11/04/2019 Data Release Frequency: Varies

INDIAN LUST R4: Leaking Underground Storage Tanks on Indian Land LUSTs on Indian land in Florida, Mississippi and North Carolina.

Date of Government Version: 04/12/2019 Date Data Arrived at EDR: 07/29/2019 Date Made Active in Reports: 10/17/2019

Number of Days to Update: 80

Source: EPA Region 4 Telephone: 404-562-8677 Last EDR Contact: 07/23/2019

Next Scheduled EDR Contact: 11/04/2019 Data Release Frequency: Varies

INDIAN LUST R5: Leaking Underground Storage Tanks on Indian Land

Leaking underground storage tanks located on Indian Land in Michigan, Minnesota and Wisconsin.

Date of Government Version: 04/08/2019 Date Data Arrived at EDR: 07/30/2019 Date Made Active in Reports: 10/17/2019

Number of Days to Update: 79

Source: EPA, Region 5 Telephone: 312-886-7439 Last EDR Contact: 07/29/2019

Next Scheduled EDR Contact: 11/04/2019 Data Release Frequency: Varies

INDIAN LUST R9: Leaking Underground Storage Tanks on Indian Land LUSTs on Indian land in Arizona, California, New Mexico and Nevada

Date of Government Version: 04/08/2019 Date Data Arrived at EDR: 07/29/2019 Date Made Active in Reports: 10/17/2019

Number of Days to Update: 80

Source: Environmental Protection Agency Telephone: 415-972-3372

Last EDR Contact: 07/29/2019

Next Scheduled EDR Contact: 11/04/2019 Data Release Frequency: Varies

INDIAN LUST R8: Leaking Underground Storage Tanks on Indian Land

LUSTs on Indian land in Colorado, Montana, North Dakota, South Dakota, Utah and Wyoming.

Date of Government Version: 10/16/2018
Date Data Arrived at EDR: 03/07/2019
Date Made Active in Reports: 05/01/2019

Number of Days to Update: 55

Source: EPA Region 8 Telephone: 303-312-6271 Last EDR Contact: 07/29/2019

Next Scheduled EDR Contact: 11/04/2019 Data Release Frequency: Varies

INDIAN LUST R10: Leaking Underground Storage Tanks on Indian Land LUSTs on Indian land in Alaska, Idaho, Oregon and Washington.

Date of Government Version: 04/16/2019 Date Data Arrived at EDR: 07/29/2019 Date Made Active in Reports: 10/17/2019

Number of Days to Update: 80

Source: EPA Region 10 Telephone: 206-553-2857 Last EDR Contact: 07/29/2019

Next Scheduled EDR Contact: 11/04/2019 Data Release Frequency: Varies

INDIAN LUST R7: Leaking Underground Storage Tanks on Indian Land

LUSTs on Indian land in Iowa, Kansas, and Nebraska

Date of Government Version: 02/19/2019 Date Data Arrived at EDR: 03/07/2019 Date Made Active in Reports: 05/01/2019

Number of Days to Update: 55

Source: EPA Region 7 Telephone: 913-551-7003 Last EDR Contact: 10/16/2019

Next Scheduled EDR Contact: 11/04/2019 Data Release Frequency: Varies

CPS-SLIC: Statewide SLIC Cases (GEOTRACKER)

Cleanup Program Sites (CPS; also known as Site Cleanups [SC] and formerly known as Spills, Leaks, Investigations, and Cleanups [SLIC] sites) included in GeoTracker. GeoTracker is the Water Boards data management system for sites that impact, or have the potential to impact, water quality in California, with emphasis on groundwater.

Date of Government Version: 06/10/2019 Date Data Arrived at EDR: 06/11/2019 Date Made Active in Reports: 08/05/2019

Number of Days to Update: 55

Source: State Water Resources Control Board Telephone: 866-480-1028

Last EDR Contact: 09/09/2019

Next Scheduled EDR Contact: 12/23/2019

Data Release Frequency: Varies

SLIC REG 1: Active Toxic Site Investigations

The SLIC (Spills, Leaks, Investigations and Cleanup) program is designed to protect and restore water quality

from spills, leaks, and similar discharges.

Date of Government Version: 04/03/2003 Date Data Arrived at EDR: 04/07/2003 Date Made Active in Reports: 04/25/2003

Number of Days to Update: 18

Source: California Regional Water Quality Control Board, North Coast Region (1)

Telephone: 707-576-2220 Last EDR Contact: 08/01/2011

Next Scheduled EDR Contact: 11/14/2011 Data Release Frequency: No Update Planned

SLIC REG 2: Spills, Leaks, Investigation & Cleanup Cost Recovery Listing

The SLIC (Spills, Leaks, Investigations and Cleanup) program is designed to protect and restore water quality

from spills, leaks, and similar discharges.

Date of Government Version: 09/30/2004 Date Data Arrived at EDR: 10/20/2004 Date Made Active in Reports: 11/19/2004

Number of Days to Update: 30

Source: Regional Water Quality Control Board San Francisco Bay Region (2)

Telephone: 510-286-0457 Last EDR Contact: 09/19/2011

Next Scheduled EDR Contact: 01/02/2012 Data Release Frequency: No Update Planned

SLIC REG 3: Spills, Leaks, Investigation & Cleanup Cost Recovery Listing

The SLIC (Spills, Leaks, Investigations and Cleanup) program is designed to protect and restore water quality

from spills, leaks, and similar discharges.

Date of Government Version: 05/18/2006 Date Data Arrived at EDR: 05/18/2006 Date Made Active in Reports: 06/15/2006

Number of Days to Update: 28

Source: California Regional Water Quality Control Board Central Coast Region (3)

Telephone: 805-549-3147 Last EDR Contact: 07/18/2011

Next Scheduled EDR Contact: 10/31/2011 Data Release Frequency: No Update Planned

SLIC REG 4: Spills, Leaks, Investigation & Cleanup Cost Recovery Listing

The SLIC (Spills, Leaks, Investigations and Cleanup) program is designed to protect and restore water quality

from spills, leaks, and similar discharges.

Date of Government Version: 11/17/2004 Date Data Arrived at EDR: 11/18/2004 Date Made Active in Reports: 01/04/2005

Number of Days to Update: 47

Source: Region Water Quality Control Board Los Angeles Region (4)

Telephone: 213-576-6600 Last EDR Contact: 07/01/2011

Next Scheduled EDR Contact: 10/17/2011
Data Release Frequency: No Update Planned

SLIC REG 5: Spills, Leaks, Investigation & Cleanup Cost Recovery Listing

The SLIC (Spills, Leaks, Investigations and Cleanup) program is designed to protect and restore water quality

from spills, leaks, and similar discharges.

Date of Government Version: 04/01/2005 Date Data Arrived at EDR: 04/05/2005 Date Made Active in Reports: 04/21/2005

Number of Days to Update: 16

Source: Regional Water Quality Control Board Central Valley Region (5)

Telephone: 916-464-3291 Last EDR Contact: 09/12/2011

Next Scheduled EDR Contact: 12/26/2011 Data Release Frequency: No Update Planned

SLIC REG 6V: Spills, Leaks, Investigation & Cleanup Cost Recovery Listing

The SLIC (Spills, Leaks, Investigations and Cleanup) program is designed to protect and restore water quality

from spills, leaks, and similar discharges.

Date of Government Version: 05/24/2005 Date Data Arrived at EDR: 05/25/2005 Date Made Active in Reports: 06/16/2005

Number of Days to Update: 22

Source: Regional Water Quality Control Board, Victorville Branch

Telephone: 619-241-6583 Last EDR Contact: 08/15/2011

Next Scheduled EDR Contact: 11/28/2011 Data Release Frequency: No Update Planned

SLIC REG 6L: SLIC Sites

The SLIC (Spills, Leaks, Investigations and Cleanup) program is designed to protect and restore water quality

from spills, leaks, and similar discharges.

Date of Government Version: 09/07/2004 Date Data Arrived at EDR: 09/07/2004 Date Made Active in Reports: 10/12/2004

Number of Days to Update: 35

Source: California Regional Water Quality Control Board, Lahontan Region

Telephone: 530-542-5574 Last EDR Contact: 08/15/2011

Next Scheduled EDR Contact: 11/28/2011 Data Release Frequency: No Update Planned

SLIC REG 7: SLIC List

The SLIC (Spills, Leaks, Investigations and Cleanup) program is designed to protect and restore water quality

from spills, leaks, and similar discharges.

Date of Government Version: 11/24/2004 Date Data Arrived at EDR: 11/29/2004 Date Made Active in Reports: 01/04/2005

Number of Days to Update: 36

Source: California Regional Quality Control Board, Colorado River Basin Region

Telephone: 760-346-7491 Last EDR Contact: 08/01/2011

Next Scheduled EDR Contact: 11/14/2011 Data Release Frequency: No Update Planned

SLIC REG 8: Spills, Leaks, Investigation & Cleanup Cost Recovery Listing

The SLIC (Spills, Leaks, Investigations and Cleanup) program is designed to protect and restore water quality

from spills, leaks, and similar discharges.

Date of Government Version: 04/03/2008 Date Data Arrived at EDR: 04/03/2008 Date Made Active in Reports: 04/14/2008

Number of Days to Update: 11

Source: California Region Water Quality Control Board Santa Ana Region (8)

Telephone: 951-782-3298 Last EDR Contact: 09/12/2011

Next Scheduled EDR Contact: 12/26/2011 Data Release Frequency: No Update Planned

SLIC REG 9: Spills, Leaks, Investigation & Cleanup Cost Recovery Listing

The SLIC (Spills, Leaks, Investigations and Cleanup) program is designed to protect and restore water quality

from spills, leaks, and similar discharges.

Date of Government Version: 09/10/2007 Date Data Arrived at EDR: 09/11/2007 Date Made Active in Reports: 09/28/2007

Number of Days to Update: 17

Source: California Regional Water Quality Control Board San Diego Region (9)

Telephone: 858-467-2980 Last EDR Contact: 08/08/2011

Next Scheduled EDR Contact: 11/21/2011 Data Release Frequency: No Update Planned

#### State and tribal registered storage tank lists

FEMA UST: Underground Storage Tank Listing

A listing of all FEMA owned underground storage tanks.

Date of Government Version: 05/15/2017 Date Data Arrived at EDR: 05/30/2017 Date Made Active in Reports: 10/13/2017

Number of Days to Update: 136

Source: FEMA

Telephone: 202-646-5797 Last EDR Contact: 10/11/2019

Next Scheduled EDR Contact: 01/20/2020 Data Release Frequency: Varies

UST: Active UST Facilities

Active UST facilities gathered from the local regulatory agencies

Date of Government Version: 06/10/2019 Date Data Arrived at EDR: 06/11/2019 Date Made Active in Reports: 07/23/2019

Number of Days to Update: 42

Source: SWRCB Telephone: 916-341-5851 Last EDR Contact: 09/09/2019

Next Scheduled EDR Contact: 12/23/2019 Data Release Frequency: Semi-Annually

MILITARY UST SITES: Military UST Sites (GEOTRACKER)

Military ust sites

Date of Government Version: 06/10/2019 Date Data Arrived at EDR: 06/11/2019 Date Made Active in Reports: 07/24/2019

Number of Days to Update: 43

Source: State Water Resources Control Board

Telephone: 866-480-1028 Last EDR Contact: 09/09/2019

Next Scheduled EDR Contact: 12/23/2019 Data Release Frequency: Varies

UST CLOSURE: Proposed Closure of Underground Storage Tank (UST) Cases

UST cases that are being considered for closure by either the State Water Resources Control Board or the Executive Director have been posted for a 60-day public comment period. UST Case Closures being proposed for consideration by the State Water Resources Control Board. These are primarily UST cases that meet closure criteria under the decisional framework in State Water Board Resolution No. 92-49 and other Board orders. UST Case Closures proposed for consideration by the Executive Director pursuant to State Water Board Resolution No. 2012-0061. These are cases that meet the criteria of the Low-Threat UST Case Closure Policy. UST Case Closure Review Denials and Approved Orders.

Date of Government Version: 06/10/2019 Date Data Arrived at EDR: 06/12/2019 Date Made Active in Reports: 07/23/2019

Number of Days to Update: 41

Source: State Water Resources Control Board

Telephone: 916-327-7844 Last EDR Contact: 09/09/2019

Next Scheduled EDR Contact: 12/23/2019 Data Release Frequency: Varies

AST: Aboveground Petroleum Storage Tank Facilities

A listing of aboveground storage tank petroleum storage tank locations.

Date of Government Version: 07/06/2016 Date Data Arrived at EDR: 07/12/2016 Date Made Active in Reports: 09/19/2016

Number of Days to Update: 69

Source: California Environmental Protection Agency

Telephone: 916-327-5092 Last EDR Contact: 09/12/2019

Next Scheduled EDR Contact: 12/30/2019 Data Release Frequency: Varies

INDIAN UST R9: Underground Storage Tanks on Indian Land

The Indian Underground Storage Tank (UST) database provides information about underground storage tanks on Indian land in EPA Region 9 (Arizona, California, Hawaii, Nevada, the Pacific Islands, and Tribal Nations).

Date of Government Version: 04/08/2019 Date Data Arrived at EDR: 07/29/2019 Date Made Active in Reports: 10/17/2019

Number of Days to Update: 80

Source: EPA Region 9 Telephone: 415-972-3368 Last EDR Contact: 07/29/2019

Next Scheduled EDR Contact: 11/04/2019 Data Release Frequency: Varies

INDIAN UST R8: Underground Storage Tanks on Indian Land

The Indian Underground Storage Tank (UST) database provides information about underground storage tanks on Indian land in EPA Region 8 (Colorado, Montana, North Dakota, South Dakota, Utah, Wyoming and 27 Tribal Nations).

Date of Government Version: 10/16/2018 Date Data Arrived at EDR: 03/07/2019 Date Made Active in Reports: 05/01/2019

Number of Days to Update: 55

Source: EPA Region 8 Telephone: 303-312-6137 Last EDR Contact: 08/05/2019

Next Scheduled EDR Contact: 11/04/2019 Data Release Frequency: Varies

INDIAN UST R6: Underground Storage Tanks on Indian Land

The Indian Underground Storage Tank (UST) database provides information about underground storage tanks on Indian land in EPA Region 6 (Louisiana, Arkansas, Oklahoma, New Mexico, Texas and 65 Tribes).

Date of Government Version: 05/01/2019 Date Data Arrived at EDR: 07/29/2019 Date Made Active in Reports: 10/17/2019

Number of Days to Update: 80

Source: EPA Region 6 Telephone: 214-665-7591 Last EDR Contact: 07/29/2019

Next Scheduled EDR Contact: 11/04/2019 Data Release Frequency: Varies

INDIAN UST R5: Underground Storage Tanks on Indian Land

The Indian Underground Storage Tank (UST) database provides information about underground storage tanks on Indian land in EPA Region 5 (Michigan, Minnesota and Wisconsin and Tribal Nations).

Date of Government Version: 04/08/2019 Date Data Arrived at EDR: 07/29/2019 Date Made Active in Reports: 10/17/2019

Number of Days to Update: 80

Source: EPA Region 5 Telephone: 312-886-6136 Last EDR Contact: 07/29/2019

Next Scheduled EDR Contact: 11/05/2019 Data Release Frequency: Varies

INDIAN UST R4: Underground Storage Tanks on Indian Land

The Indian Underground Storage Tank (UST) database provides information about underground storage tanks on Indian land in EPA Region 4 (Alabama, Florida, Georgia, Kentucky, Mississippi, North Carolina, South Carolina, Tennessee and Tribal Nations)

Date of Government Version: 04/12/2019 Date Data Arrived at EDR: 07/29/2019 Date Made Active in Reports: 10/17/2019

Number of Days to Update: 80

Source: EPA Region 4 Telephone: 404-562-9424 Last EDR Contact: 07/23/2019

Next Scheduled EDR Contact: 11/04/2019 Data Release Frequency: Varies

INDIAN UST R1: Underground Storage Tanks on Indian Land

The Indian Underground Storage Tank (UST) database provides information about underground storage tanks on Indian land in EPA Region 1 (Connecticut, Maine, Massachusetts, New Hampshire, Rhode Island, Vermont and ten Tribal Nations).

Date of Government Version: 04/11/2019 Date Data Arrived at EDR: 07/30/2019 Date Made Active in Reports: 10/17/2019

Number of Days to Update: 79

Source: EPA, Region 1 Telephone: 617-918-1313 Last EDR Contact: 07/29/2019

Next Scheduled EDR Contact: 11/04/2019 Data Release Frequency: Varies

INDIAN UST R7: Underground Storage Tanks on Indian Land

The Indian Underground Storage Tank (UST) database provides information about underground storage tanks on Indian land in EPA Region 7 (Iowa, Kansas, Missouri, Nebraska, and 9 Tribal Nations).

Date of Government Version: 05/02/2019 Date Data Arrived at EDR: 07/29/2019 Date Made Active in Reports: 10/17/2019

Number of Days to Update: 80

Source: EPA Region 7 Telephone: 913-551-7003 Last EDR Contact: 07/29/2019

Next Scheduled EDR Contact: 11/04/2019 Data Release Frequency: Varies

INDIAN UST R10: Underground Storage Tanks on Indian Land

The Indian Underground Storage Tank (UST) database provides information about underground storage tanks on Indian land in EPA Region 10 (Alaska, Idaho, Oregon, Washington, and Tribal Nations).

Date of Government Version: 04/16/2019 Date Data Arrived at EDR: 07/30/2019 Date Made Active in Reports: 10/17/2019

Number of Days to Update: 79

Source: EPA Region 10 Telephone: 206-553-2857 Last EDR Contact: 07/29/2019

Next Scheduled EDR Contact: 11/04/2019 Data Release Frequency: Varies

#### State and tribal voluntary cleanup sites

VCP: Voluntary Cleanup Program Properties

Contains low threat level properties with either confirmed or unconfirmed releases and the project proponents have request that DTSC oversee investigation and/or cleanup activities and have agreed to provide coverage for DTSC's costs.

Date of Government Version: 07/29/2019 Date Data Arrived at EDR: 07/31/2019 Date Made Active in Reports: 10/08/2019

Number of Days to Update: 69

Source: Department of Toxic Substances Control

Telephone: 916-323-3400 Last EDR Contact: 07/31/2019

Next Scheduled EDR Contact: 11/11/2019 Data Release Frequency: Quarterly

INDIAN VCP R1: Voluntary Cleanup Priority Listing

A listing of voluntary cleanup priority sites located on Indian Land located in Region 1.

Date of Government Version: 07/27/2015
Date Data Arrived at EDR: 09/29/2015
Date Made Active in Reports: 02/18/2016

Number of Days to Update: 142

Source: EPA, Region 1 Telephone: 617-918-1102 Last EDR Contact: 09/19/2019

Next Scheduled EDR Contact: 01/06/2020 Data Release Frequency: Varies

INDIAN VCP R7: Voluntary Cleanup Priority Lisitng

A listing of voluntary cleanup priority sites located on Indian Land located in Region 7.

Date of Government Version: 03/20/2008 Date Data Arrived at EDR: 04/22/2008 Date Made Active in Reports: 05/19/2008

Number of Days to Update: 27

Source: EPA, Region 7 Telephone: 913-551-7365 Last EDR Contact: 04/20/2009

Next Scheduled EDR Contact: 07/20/2009 Data Release Frequency: Varies

#### State and tribal Brownfields sites

BROWNFIELDS: Considered Brownfieds Sites Listing

A listing of sites the SWRCB considers to be Brownfields since these are sites have come to them through the MOA Process.

Date of Government Version: 06/24/2019 Date Data Arrived at EDR: 06/25/2019 Date Made Active in Reports: 08/21/2019

Number of Days to Update: 57

Source: State Water Resources Control Board

Telephone: 916-323-7905 Last EDR Contact: 09/24/2019

Next Scheduled EDR Contact: 01/06/2020 Data Release Frequency: Quarterly

### ADDITIONAL ENVIRONMENTAL RECORDS

### Local Brownfield lists

US BROWNFIELDS: A Listing of Brownfields Sites

Brownfields are real property, the expansion, redevelopment, or reuse of which may be complicated by the presence or potential presence of a hazardous substance, pollutant, or contaminant. Cleaning up and reinvesting in these properties takes development pressures off of undeveloped, open land, and both improves and protects the environment. Assessment, Cleanup and Redevelopment Exchange System (ACRES) stores information reported by EPA Brownfields grant recipients on brownfields properties assessed or cleaned up with grant funding as well as information on Targeted Brownfields Assessments performed by EPA Regions. A listing of ACRES Brownfield sites is obtained from Cleanups in My Community. Cleanups in My Community provides information on Brownfields properties for which information is reported back to EPA, as well as areas served by Brownfields grant programs.

Date of Government Version: 06/03/2019 Date Data Arrived at EDR: 06/04/2019 Date Made Active in Reports: 08/26/2019

Number of Days to Update: 83

Source: Environmental Protection Agency

Telephone: 202-566-2777 Last EDR Contact: 09/19/2019

Next Scheduled EDR Contact: 12/30/2019 Data Release Frequency: Semi-Annually

### Local Lists of Landfill / Solid Waste Disposal Sites

WMUDS/SWAT: Waste Management Unit Database

Waste Management Unit Database System. WMUDS is used by the State Water Resources Control Board staff and the Regional Water Quality Control Boards for program tracking and inventory of waste management units. WMUDS is composed of the following databases: Facility Information, Scheduled Inspections Information, Waste Management Unit Information, SWAT Program Information, SWAT Report Summary Information, SWAT Report Summary Data, Chapter 15 (formerly Subchapter 15) Information, Chapter 15 Monitoring Parameters, TPCA Program Information, RCRA Program Information, Closure Information, and Interested Parties Information.

Date of Government Version: 04/01/2000 Date Data Arrived at EDR: 04/10/2000 Date Made Active in Reports: 05/10/2000

Number of Days to Update: 30

Source: State Water Resources Control Board

Telephone: 916-227-4448 Last EDR Contact: 07/25/2019

Next Scheduled EDR Contact: 11/11/2019
Data Release Frequency: No Update Planned

SWRCY: Recycler Database

A listing of recycling facilities in California.

Date of Government Version: 06/11/2019 Date Data Arrived at EDR: 06/12/2019 Date Made Active in Reports: 08/15/2019

Number of Days to Update: 64

Source: Department of Conservation

Telephone: 916-323-3836 Last EDR Contact: 09/09/2019

Next Scheduled EDR Contact: 12/23/2019 Data Release Frequency: Quarterly

HAULERS: Registered Waste Tire Haulers Listing A listing of registered waste tire haulers.

Date of Government Version: 03/26/2019 Date Data Arrived at EDR: 03/27/2019 Date Made Active in Reports: 04/30/2019

Number of Days to Update: 34

Source: Integrated Waste Management Board

Telephone: 916-341-6422 Last EDR Contact: 08/07/2019

Next Scheduled EDR Contact: 11/25/2019 Data Release Frequency: Varies

INDIAN ODI: Report on the Status of Open Dumps on Indian Lands

Location of open dumps on Indian land.

Date of Government Version: 12/31/1998 Date Data Arrived at EDR: 12/03/2007 Date Made Active in Reports: 01/24/2008

Number of Days to Update: 52

Source: Environmental Protection Agency

Telephone: 703-308-8245 Last EDR Contact: 07/25/2019

Next Scheduled EDR Contact: 11/11/2019 Data Release Frequency: Varies

DEBRIS REGION 9: Torres Martinez Reservation Illegal Dump Site Locations

A listing of illegal dump sites location on the Torres Martinez Indian Reservation located in eastern Riverside County and northern Imperial County, California.

Date of Government Version: 01/12/2009

Date Data Arrived at EDR: 05/07/2009 Date Made Active in Reports: 09/21/2009

Number of Days to Update: 137

Source: EPA, Region 9 Telephone: 415-947-4219 Last EDR Contact: 10/17/2019

Next Scheduled EDR Contact: 02/03/2020 Data Release Frequency: No Update Planned

ODI: Open Dump Inventory

An open dump is defined as a disposal facility that does not comply with one or more of the Part 257 or Part 258 Subtitle D Criteria.

Date of Government Version: 06/30/1985 Date Data Arrived at EDR: 08/09/2004

Date Made Active in Reports: 09/17/2004 Number of Days to Update: 39 Source: Environmental Protection Agency

Telephone: 800-424-9346 Last EDR Contact: 06/09/2004 Next Scheduled EDR Contact: N/A

Data Release Frequency: No Update Planned

IHS OPEN DUMPS: Open Dumps on Indian Land

A listing of all open dumps located on Indian Land in the United States.

Date of Government Version: 04/01/2014
Date Data Arrived at EDR: 08/06/2014
Date Made Active in Reports: 01/29/2015

Number of Days to Update: 176

Source: Department of Health & Human Serivces, Indian Health Service

Telephone: 301-443-1452 Last EDR Contact: 08/02/2019

Next Scheduled EDR Contact: 11/11/2019

Data Release Frequency: Varies

#### Local Lists of Hazardous waste / Contaminated Sites

US HIST CDL: National Clandestine Laboratory Register

A listing of clandestine drug lab locations that have been removed from the DEAs National Clandestine Laboratory Register.

Date of Government Version: 06/11/2019 Date Data Arrived at EDR: 06/13/2019 Date Made Active in Reports: 09/03/2019

Number of Days to Update: 82

Source: Drug Enforcement Administration

Telephone: 202-307-1000 Last EDR Contact: 08/21/2019

Next Scheduled EDR Contact: 12/09/2019
Data Release Frequency: No Update Planned

HIST CAL-SITES: Calsites Database

The Calsites database contains potential or confirmed hazardous substance release properties. In 1996, California EPA reevaluated and significantly reduced the number of sites in the Calsites database. No longer updated by the state agency. It has been replaced by ENVIROSTOR.

Date of Government Version: 08/08/2005 Date Data Arrived at EDR: 08/03/2006 Date Made Active in Reports: 08/24/2006

Number of Days to Update: 21

Source: Department of Toxic Substance Control

Telephone: 916-323-3400 Last EDR Contact: 02/23/2009

Next Scheduled EDR Contact: 05/25/2009 Data Release Frequency: No Update Planned

SCH: School Property Evaluation Program

This category contains proposed and existing school sites that are being evaluated by DTSC for possible hazardous materials contamination. In some cases, these properties may be listed in the CalSites category depending on the level of threat to public health and safety or the environment they pose.

Date of Government Version: 07/29/2019 Date Data Arrived at EDR: 07/31/2019 Date Made Active in Reports: 10/08/2019

Number of Days to Update: 69

Source: Department of Toxic Substances Control

Telephone: 916-323-3400 Last EDR Contact: 07/31/2019

Next Scheduled EDR Contact: 11/11/2019 Data Release Frequency: Quarterly

CDL: Clandestine Drug Labs

A listing of drug lab locations. Listing of a location in this database does not indicate that any illegal drug lab materials were or were not present there, and does not constitute a determination that the location either requires or does not require additional cleanup work.

Date of Government Version: 06/30/2018 Date Data Arrived at EDR: 07/16/2019 Date Made Active in Reports: 09/24/2019

Number of Days to Update: 70

Source: Department of Toxic Substances Control

Telephone: 916-255-6504 Last EDR Contact: 09/24/2019

Next Scheduled EDR Contact: 01/20/2020 Data Release Frequency: Varies

CERS HAZ WASTE: CERS HAZ WASTE

List of sites in the California Environmental Protection Agency (CalEPA) Regulated Site Portal which fall under the Hazardous Chemical Management, Hazardous Waste Onsite Treatment, Household Hazardous Waste Collection, Hazardous Waste Generator, and RCRA LQ HW Generator programs.

Date of Government Version: 08/14/2019 Date Data Arrived at EDR: 08/14/2019 Date Made Active in Reports: 08/21/2019

Number of Days to Update: 7

Source: CalEPA Telephone: 916-323-2514 Last EDR Contact: 08/14/2019

Next Scheduled EDR Contact: 11/04/2019 Data Release Frequency: Quarterly

TOXIC PITS: Toxic Pits Cleanup Act Sites

Toxic PITS Cleanup Act Sites. TOXIC PITS identifies sites suspected of containing hazardous substances where cleanup has not yet been completed.

Date of Government Version: 07/01/1995 Date Data Arrived at EDR: 08/30/1995 Date Made Active in Reports: 09/26/1995

Number of Days to Update: 27

Source: State Water Resources Control Board

Telephone: 916-227-4364 Last EDR Contact: 01/26/2009

Next Scheduled EDR Contact: 04/27/2009 Data Release Frequency: No Update Planned

#### US CDL: Clandestine Drug Labs

A listing of clandestine drug lab locations. The U.S. Department of Justice ("the Department") provides this web site as a public service. It contains addresses of some locations where law enforcement agencies reported they found chemicals or other items that indicated the presence of either clandestine drug laboratories or dumpsites. In most cases, the source of the entries is not the Department, and the Department has not verified the entry and does not guarantee its accuracy. Members of the public must verify the accuracy of all entries by, for example, contacting local law enforcement and local health departments.

Date of Government Version: 06/11/2019 Date Data Arrived at EDR: 06/13/2019 Date Made Active in Reports: 09/03/2019

Number of Days to Update: 82

Source: Drug Enforcement Administration Telephone: 202-307-1000 Last EDR Contact: 08/21/2019

Next Scheduled EDR Contact: 12/09/2019 Data Release Frequency: Quarterly

### PFAS: PFAS Contamination Site Location Listing

A listing of PFAS contaminated sites included in the GeoTracker database.

Date of Government Version: 06/28/2019 Date Data Arrived at EDR: 06/28/2019 Date Made Active in Reports: 07/24/2019

Number of Days to Update: 26

Source: State Water Resources Control Board

Telephone: 866-480-1028 Last EDR Contact: 09/09/2019

Next Scheduled EDR Contact: 12/23/2019 Data Release Frequency: Varies

#### Local Lists of Registered Storage Tanks

### SWEEPS UST: SWEEPS UST Listing

Statewide Environmental Evaluation and Planning System. This underground storage tank listing was updated and maintained by a company contacted by the SWRCB in the early 1990's. The listing is no longer updated or maintained. The local agency is the contact for more information on a site on the SWEEPS list.

Date of Government Version: 06/01/1994 Date Data Arrived at EDR: 07/07/2005 Date Made Active in Reports: 08/11/2005

Number of Days to Update: 35

Source: State Water Resources Control Board

Telephone: N/A

Last EDR Contact: 06/03/2005 Next Scheduled EDR Contact: N/A

Data Release Frequency: No Update Planned

### UST MENDOCINO: Mendocino County UST Database

A listing of underground storage tank locations in Mendocino County.

Date of Government Version: 12/04/2018 Date Data Arrived at EDR: 12/06/2018 Date Made Active in Reports: 12/14/2018

Number of Days to Update: 8

Source: Department of Public Health

Telephone: 707-463-4466 Last EDR Contact: 08/21/2019

Next Scheduled EDR Contact: 12/09/2019 Data Release Frequency: Annually

### HIST UST: Hazardous Substance Storage Container Database

The Hazardous Substance Storage Container Database is a historical listing of UST sites. Refer to local/county source for current data.

Date of Government Version: 10/15/1990 Date Data Arrived at EDR: 01/25/1991 Date Made Active in Reports: 02/12/1991

Number of Days to Update: 18

Source: State Water Resources Control Board

Telephone: 916-341-5851 Last EDR Contact: 07/26/2001 Next Scheduled EDR Contact: N/A

Data Release Frequency: No Update Planned

SAN FRANCISCO AST: Aboveground Storage Tank Site Listing

Aboveground storage tank sites

Date of Government Version: 08/01/2019 Date Data Arrived at EDR: 08/02/2019 Date Made Active in Reports: 10/11/2019

Number of Days to Update: 70

Source: San Francisco County Department of Public Health

Telephone: 415-252-3896 Last EDR Contact: 07/31/2019

Next Scheduled EDR Contact: 11/18/2019 Data Release Frequency: Varies

CA FID UST: Facility Inventory Database

The Facility Inventory Database (FID) contains a historical listing of active and inactive underground storage tank locations from the State Water Resource Control Board. Refer to local/county source for current data.

Date of Government Version: 10/31/1994 Date Data Arrived at EDR: 09/05/1995 Date Made Active in Reports: 09/29/1995

Number of Days to Update: 24

Source: California Environmental Protection Agency

Telephone: 916-341-5851 Last EDR Contact: 12/28/1998 Next Scheduled EDR Contact: N/A

Data Release Frequency: No Update Planned

CERS TANKS: California Environmental Reporting System (CERS) Tanks

List of sites in the California Environmental Protection Agency (CalEPA) Regulated Site Portal which fall under the Aboveground Petroleum Storage and Underground Storage Tank regulatory programs.

Date of Government Version: 08/14/2019 Date Data Arrived at EDR: 08/14/2019 Date Made Active in Reports: 08/21/2019

Number of Days to Update: 7

Source: California Environmental Protection Agency

Telephone: 916-323-2514 Last EDR Contact: 08/14/2019

Next Scheduled EDR Contact: 11/04/2019 Data Release Frequency: Quarterly

#### Local Land Records

LIENS: Environmental Liens Listing

A listing of property locations with environmental liens for California where DTSC is a lien holder.

Date of Government Version: 06/05/2019 Date Data Arrived at EDR: 06/06/2019 Date Made Active in Reports: 08/09/2019

Number of Days to Update: 64

Source: Department of Toxic Substances Control

Telephone: 916-323-3400 Last EDR Contact: 08/28/2019

Next Scheduled EDR Contact: 12/16/2019

Data Release Frequency: Varies

#### LIENS 2: CERCLA Lien Information

A Federal CERCLA ('Superfund') lien can exist by operation of law at any site or property at which EPA has spent Superfund monies. These monies are spent to investigate and address releases and threatened releases of contamination. CERCLIS provides information as to the identity of these sites and properties.

Date of Government Version: 07/30/2019 Date Data Arrived at EDR: 07/30/2019 Date Made Active in Reports: 09/03/2019

Number of Days to Update: 35

Source: Environmental Protection Agency

Telephone: 202-564-6023 Last EDR Contact: 10/02/2019

Next Scheduled EDR Contact: 01/13/2020 Data Release Frequency: Semi-Annually

**DEED: Deed Restriction Listing** 

Site Mitigation and Brownfields Reuse Program Facility Sites with Deed Restrictions & Hazardous Waste Management Program Facility Sites with Deed / Land Use Restriction. The DTSC Site Mitigation and Brownfields Reuse Program (SMBRP) list includes sites cleaned up under the program's oversight and generally does not include current or former hazardous waste facilities that required a hazardous waste facility permit. The list represents deed restrictions that are active. Some sites have multiple deed restrictions. The DTSC Hazardous Waste Management Program (HWMP) has developed a list of current or former hazardous waste facilities that have a recorded land use restriction at the local county recorder's office. The land use restrictions on this list were required by the DTSC HWMP as a result of the presence of hazardous substances that remain on site after the facility (or part of the facility) has been closed or cleaned up. The types of land use restriction include deed notice, deed restriction, or a land use restriction that binds current and future owners.

Date of Government Version: 06/04/2019 Date Data Arrived at EDR: 06/04/2019 Date Made Active in Reports: 08/08/2019

Number of Days to Update: 65

Source: DTSC and SWRCB Telephone: 916-323-3400 Last EDR Contact: 09/04/2019

Next Scheduled EDR Contact: 12/16/2019 Data Release Frequency: Semi-Annually

### Records of Emergency Release Reports

HMIRS: Hazardous Materials Information Reporting System

Hazardous Materials Incident Report System. HMIRS contains hazardous material spill incidents reported to DOT.

Date of Government Version: 06/24/2019 Date Data Arrived at EDR: 06/26/2019 Date Made Active in Reports: 09/23/2019

Number of Days to Update: 89

Source: U.S. Department of Transportation

Telephone: 202-366-4555 Last EDR Contact: 09/24/2019

Next Scheduled EDR Contact: 01/06/2020 Data Release Frequency: Quarterly

CHMIRS: California Hazardous Material Incident Report System

California Hazardous Material Incident Reporting System. CHMIRS contains information on reported hazardous material incidents (accidental releases or spills).

Date of Government Version: 05/15/2019 Date Data Arrived at EDR: 06/24/2019 Date Made Active in Reports: 08/21/2019

Number of Days to Update: 58

Source: Office of Emergency Services

Telephone: 916-845-8400 Last EDR Contact: 07/26/2019

Next Scheduled EDR Contact: 11/04/2019 Data Release Frequency: Semi-Annually

LDS: Land Disposal Sites Listing (GEOTRACKER)

Land Disposal sites (Landfills) included in GeoTracker. GeoTracker is the Water Boards data management system for sites that impact, or have the potential to impact, water quality in California, with emphasis on groundwater.

Date of Government Version: 06/10/2019 Date Data Arrived at EDR: 06/11/2019 Date Made Active in Reports: 08/05/2019

Number of Days to Update: 55

Source: State Water Qualilty Control Board

Telephone: 866-480-1028 Last EDR Contact: 09/09/2019

Next Scheduled EDR Contact: 12/23/2019 Data Release Frequency: Quarterly

MCS: Military Cleanup Sites Listing (GEOTRACKER)

Military sites (consisting of: Military UST sites; Military Privatized sites; and Military Cleanup sites [formerly known as DoD non UST]) included in GeoTracker. GeoTracker is the Water Boards data management system for sites that impact, or have the potential to impact, water quality in California, with emphasis on groundwater.

Date of Government Version: 06/10/2019 Date Data Arrived at EDR: 06/11/2019 Date Made Active in Reports: 07/24/2019

Number of Days to Update: 43

Source: State Water Resources Control Board

Telephone: 866-480-1028 Last EDR Contact: 09/09/2019

Next Scheduled EDR Contact: 12/23/2019
Data Release Frequency: Quarterly

#### SPILLS 90: SPILLS90 data from FirstSearch

Spills 90 includes those spill and release records available exclusively from FirstSearch databases. Typically, they may include chemical, oil and/or hazardous substance spills recorded after 1990. Duplicate records that are already included in EDR incident and release records are not included in Spills 90.

Date of Government Version: 06/06/2012 Date Data Arrived at EDR: 01/03/2013 Date Made Active in Reports: 02/22/2013

Number of Days to Update: 50

Source: FirstSearch Telephone: N/A

Last EDR Contact: 01/03/2013 Next Scheduled EDR Contact: N/A

Data Release Frequency: No Update Planned

#### Other Ascertainable Records

#### RCRA NonGen / NLR: RCRA - Non Generators / No Longer Regulated

RCRAInfo is EPA's comprehensive information system, providing access to data supporting the Resource Conservation and Recovery Act (RCRA) of 1976 and the Hazardous and Solid Waste Amendments (HSWA) of 1984. The database includes selective information on sites which generate, transport, store, treat and/or dispose of hazardous waste as defined by the Resource Conservation and Recovery Act (RCRA). Non-Generators do not presently generate hazardous waste.

Date of Government Version: 06/24/2019 Date Data Arrived at EDR: 06/26/2019 Date Made Active in Reports: 10/17/2019

Number of Days to Update: 113

Source: Environmental Protection Agency

Telephone: (415) 495-8895 Last EDR Contact: 09/16/2019

Next Scheduled EDR Contact: 01/06/2020 Data Release Frequency: Quarterly

#### FUDS: Formerly Used Defense Sites

The listing includes locations of Formerly Used Defense Sites properties where the US Army Corps of Engineers is actively working or will take necessary cleanup actions.

Date of Government Version: 05/15/2019 Date Data Arrived at EDR: 05/21/2019 Date Made Active in Reports: 08/08/2019

Number of Days to Update: 79

Source: U.S. Army Corps of Engineers

Telephone: 202-528-4285 Last EDR Contact: 08/23/2019

Next Scheduled EDR Contact: 12/02/2019 Data Release Frequency: Varies

### DOD: Department of Defense Sites

This data set consists of federally owned or administered lands, administered by the Department of Defense, that have any area equal to or greater than 640 acres of the United States, Puerto Rico, and the U.S. Virgin Islands.

Date of Government Version: 12/31/2005 Date Data Arrived at EDR: 11/10/2006 Date Made Active in Reports: 01/11/2007

Number of Days to Update: 62

Source: USGS

Telephone: 888-275-8747 Last EDR Contact: 10/11/2019

Next Scheduled EDR Contact: 01/20/2020 Data Release Frequency: Semi-Annually

### FEDLAND: Federal and Indian Lands

Federally and Indian administrated lands of the United States. Lands included are administrated by: Army Corps of Engineers, Bureau of Reclamation, National Wild and Scenic River, National Wildlife Refuge, Public Domain Land, Wilderness, Wilderness Study Area, Wildlife Management Area, Bureau of Indian Affairs, Bureau of Land Management, Department of Justice, Forest Service, Fish and Wildlife Service, National Park Service.

Date of Government Version: 12/31/2005 Date Data Arrived at EDR: 02/06/2006 Date Made Active in Reports: 01/11/2007

Number of Days to Update: 339

Source: U.S. Geological Survey Telephone: 888-275-8747 Last EDR Contact: 10/07/2019

Next Scheduled EDR Contact: 01/20/2020

Data Release Frequency: N/A

### SCRD DRYCLEANERS: State Coalition for Remediation of Drycleaners Listing

The State Coalition for Remediation of Drycleaners was established in 1998, with support from the U.S. EPA Office of Superfund Remediation and Technology Innovation. It is comprised of representatives of states with established drycleaner remediation programs. Currently the member states are Alabama, Connecticut, Florida, Illinois, Kansas, Minnesota, Missouri, North Carolina, Oregon, South Carolina, Tennessee, Texas, and Wisconsin.

Date of Government Version: 01/01/2017 Date Data Arrived at EDR: 02/03/2017 Date Made Active in Reports: 04/07/2017

Number of Days to Update: 63

Source: Environmental Protection Agency

Telephone: 615-532-8599 Last EDR Contact: 08/16/2019

Next Scheduled EDR Contact: 11/25/2019 Data Release Frequency: Varies

#### US FIN ASSUR: Financial Assurance Information

All owners and operators of facilities that treat, store, or dispose of hazardous waste are required to provide proof that they will have sufficient funds to pay for the clean up, closure, and post-closure care of their facilities.

Date of Government Version: 06/24/2019 Date Data Arrived at EDR: 06/26/2019 Date Made Active in Reports: 09/23/2019

Number of Days to Update: 89

Source: Environmental Protection Agency

Telephone: 202-566-1917 Last EDR Contact: 09/24/2019

Next Scheduled EDR Contact: 01/06/2020 Data Release Frequency: Quarterly

#### EPA WATCH LIST: EPA WATCH LIST

EPA maintains a "Watch List" to facilitate dialogue between EPA, state and local environmental agencies on enforcement matters relating to facilities with alleged violations identified as either significant or high priority. Being on the Watch List does not mean that the facility has actually violated the law only that an investigation by EPA or a state or local environmental agency has led those organizations to allege that an unproven violation has in fact occurred. Being on the Watch List does not represent a higher level of concern regarding the alleged violations that were detected, but instead indicates cases requiring additional dialogue between EPA, state and local agencies - primarily because of the length of time the alleged violation has gone unaddressed or unresolved.

Date of Government Version: 08/30/2013 Date Data Arrived at EDR: 03/21/2014 Date Made Active in Reports: 06/17/2014

Number of Days to Update: 88

Source: Environmental Protection Agency

Telephone: 617-520-3000 Last EDR Contact: 08/05/2019

Next Scheduled EDR Contact: 11/18/2019

Data Release Frequency: Quarterly

### 2020 COR ACTION: 2020 Corrective Action Program List

The EPA has set ambitious goals for the RCRA Corrective Action program by creating the 2020 Corrective Action Universe. This RCRA cleanup baseline includes facilities expected to need corrective action. The 2020 universe contains a wide variety of sites. Some properties are heavily contaminated while others were contaminated but have since been cleaned up. Still others have not been fully investigated yet, and may require little or no remediation. Inclusion in the 2020 Universe does not necessarily imply failure on the part of a facility to meet its RCRA obligations.

Date of Government Version: 09/30/2017 Date Data Arrived at EDR: 05/08/2018 Date Made Active in Reports: 07/20/2018

Number of Days to Update: 73

Source: Environmental Protection Agency

Telephone: 703-308-4044 Last EDR Contact: 08/09/2019

Next Scheduled EDR Contact: 11/18/2019

Data Release Frequency: Varies

#### TSCA: Toxic Substances Control Act

Toxic Substances Control Act. TSCA identifies manufacturers and importers of chemical substances included on the TSCA Chemical Substance Inventory list. It includes data on the production volume of these substances by plant site.

Date of Government Version: 12/31/2016 Date Data Arrived at EDR: 06/21/2017 Date Made Active in Reports: 01/05/2018

Number of Days to Update: 198

Source: EPA

Telephone: 202-260-5521 Last EDR Contact: 09/19/2019

Next Scheduled EDR Contact: 12/30/2019 Data Release Frequency: Every 4 Years

### TRIS: Toxic Chemical Release Inventory System

Toxic Release Inventory System. TRIS identifies facilities which release toxic chemicals to the air, water and land in reportable quantities under SARA Title III Section 313.

Date of Government Version: 12/31/2016 Date Data Arrived at EDR: 01/10/2018 Date Made Active in Reports: 01/12/2018

Number of Days to Update: 2

Source: EPA

Telephone: 202-566-0250 Last EDR Contact: 08/23/2019

Next Scheduled EDR Contact: 12/02/2019 Data Release Frequency: Annually

#### SSTS: Section 7 Tracking Systems

Section 7 of the Federal Insecticide, Fungicide and Rodenticide Act, as amended (92 Stat. 829) requires all registered pesticide-producing establishments to submit a report to the Environmental Protection Agency by March 1st each year. Each establishment must report the types and amounts of pesticides, active ingredients and devices being produced, and those having been produced and sold or distributed in the past year.

Date of Government Version: 09/30/2018 Date Data Arrived at EDR: 04/24/2019 Date Made Active in Reports: 08/08/2019

Number of Days to Update: 106

Source: EPA Telephone: 202-564-4203

Last EDR Contact: 07/26/2019

Next Scheduled EDR Contact: 11/04/2019 Data Release Frequency: Annually

#### ROD: Records Of Decision

Record of Decision. ROD documents mandate a permanent remedy at an NPL (Superfund) site containing technical and health information to aid in the cleanup.

Date of Government Version: 07/19/2019 Date Data Arrived at EDR: 07/30/2019 Date Made Active in Reports: 09/03/2019

Number of Days to Update: 35

Source: EPA

Telephone: 703-416-0223 Last EDR Contact: 10/02/2019

Next Scheduled EDR Contact: 12/16/2019 Data Release Frequency: Annually

#### RMP: Risk Management Plans

When Congress passed the Clean Air Act Amendments of 1990, it required EPA to publish regulations and guidance for chemical accident prevention at facilities using extremely hazardous substances. The Risk Management Program Rule (RMP Rule) was written to implement Section 112(r) of these amendments. The rule, which built upon existing industry codes and standards, requires companies of all sizes that use certain flammable and toxic substances to develop a Risk Management Program, which includes a(n): Hazard assessment that details the potential effects of an accidental release, an accident history of the last five years, and an evaluation of worst-case and alternative accidental releases; Prevention program that includes safety precautions and maintenance, monitoring, and employee training measures; and Emergency response program that spells out emergency health care, employee training measures and procedures for informing the public and response agencies (e.g the fire department) should an accident occur.

Date of Government Version: 04/25/2019 Date Data Arrived at EDR: 05/02/2019 Date Made Active in Reports: 05/23/2019

Number of Days to Update: 21

Source: Environmental Protection Agency

Telephone: 202-564-8600 Last EDR Contact: 10/21/2019

Next Scheduled EDR Contact: 02/03/2020 Data Release Frequency: Varies

### RAATS: RCRA Administrative Action Tracking System

RCRA Administration Action Tracking System. RAATS contains records based on enforcement actions issued under RCRA pertaining to major violators and includes administrative and civil actions brought by the EPA. For administration actions after September 30, 1995, data entry in the RAATS database was discontinued. EPA will retain a copy of the database for historical records. It was necessary to terminate RAATS because a decrease in agency resources made it impossible to continue to update the information contained in the database.

Date of Government Version: 04/17/1995 Date Data Arrived at EDR: 07/03/1995 Date Made Active in Reports: 08/07/1995

Number of Days to Update: 35

Source: EPA

Telephone: 202-564-4104 Last EDR Contact: 06/02/2008

Next Scheduled EDR Contact: 09/01/2008 Data Release Frequency: No Update Planned

PRP: Potentially Responsible Parties

A listing of verified Potentially Responsible Parties

Date of Government Version: 08/20/2019 Date Data Arrived at EDR: 09/05/2019 Date Made Active in Reports: 09/23/2019

Number of Days to Update: 18

Source: EPA

Telephone: 202-564-6023 Last EDR Contact: 10/02/2019

Next Scheduled EDR Contact: 11/18/2019 Data Release Frequency: Quarterly

PADS: PCB Activity Database System

PCB Activity Database. PADS Identifies generators, transporters, commercial storers and/or brokers and disposers of PCB's who are required to notify the EPA of such activities.

Date of Government Version: 03/20/2019 Date Data Arrived at EDR: 04/10/2019 Date Made Active in Reports: 05/14/2019

Number of Days to Update: 34

Source: EPA

Telephone: 202-566-0500 Last EDR Contact: 10/11/2019

Next Scheduled EDR Contact: 01/20/2020 Data Release Frequency: Annually

ICIS: Integrated Compliance Information System

The Integrated Compliance Information System (ICIS) supports the information needs of the national enforcement and compliance program as well as the unique needs of the National Pollutant Discharge Elimination System (NPDES) program.

Date of Government Version: 11/18/2016 Date Data Arrived at EDR: 11/23/2016 Date Made Active in Reports: 02/10/2017

Number of Days to Update: 79

Source: Environmental Protection Agency

Telephone: 202-564-2501 Last EDR Contact: 10/07/2019

Next Scheduled EDR Contact: 01/20/2020 Data Release Frequency: Quarterly

FTTS: FIFRA/ TSCA Tracking System - FIFRA (Federal Insecticide, Fungicide, & Rodenticide Act)/TSCA (Toxic Substances Control Act)

FTTS tracks administrative cases and pesticide enforcement actions and compliance activities related to FIFRA, TSCA and EPCRA (Emergency Planning and Community Right-to-Know Act). To maintain currency, EDR contacts the Agency on a quarterly basis.

Date of Government Version: 04/09/2009 Date Data Arrived at EDR: 04/16/2009 Date Made Active in Reports: 05/11/2009

Number of Days to Update: 25

Source: EPA/Office of Prevention, Pesticides and Toxic Substances

Telephone: 202-566-1667 Last EDR Contact: 08/18/2017

Next Scheduled EDR Contact: 12/04/2017 Data Release Frequency: No Update Planned

FTTS INSP: FIFRA/ TSCA Tracking System - FIFRA (Federal Insecticide, Fungicide, & Rodenticide Act)/TSCA (Toxic Substances Control Act) A listing of FIFRA/TSCA Tracking System (FTTS) inspections and enforcements.

Date of Government Version: 04/09/2009 Date Data Arrived at EDR: 04/16/2009 Date Made Active in Reports: 05/11/2009

Number of Days to Update: 25

Source: EPA

Telephone: 202-566-1667 Last EDR Contact: 08/18/2017

Next Scheduled EDR Contact: 12/04/2017 Data Release Frequency: No Update Planned

MLTS: Material Licensing Tracking System

MLTS is maintained by the Nuclear Regulatory Commission and contains a list of approximately 8,100 sites which possess or use radioactive materials and which are subject to NRC licensing requirements. To maintain currency, EDR contacts the Agency on a quarterly basis.

Date of Government Version: 06/20/2019 Date Data Arrived at EDR: 06/20/2019 Date Made Active in Reports: 08/08/2019

Number of Days to Update: 49

Source: Nuclear Regulatory Commission Telephone: 301-415-7169

Last EDR Contact: 09/04/2019

Next Scheduled EDR Contact: 11/04/2019 Data Release Frequency: Quarterly

COAL ASH DOE: Steam-Electric Plant Operation Data
A listing of power plants that store ash in surface ponds.

Date of Government Version: 12/31/2005 Date Data Arrived at EDR: 08/07/2009 Date Made Active in Reports: 10/22/2009

Number of Days to Update: 76

Source: Department of Energy Telephone: 202-586-8719 Last EDR Contact: 09/06/2019

Next Scheduled EDR Contact: 12/16/2019 Data Release Frequency: Varies

COAL ASH EPA: Coal Combustion Residues Surface Impoundments List

A listing of coal combustion residues surface impoundments with high hazard potential ratings.

Date of Government Version: 07/01/2014 Date Data Arrived at EDR: 09/10/2014 Date Made Active in Reports: 10/20/2014

Number of Days to Update: 40

Source: Environmental Protection Agency

Telephone: N/A

Last EDR Contact: 09/03/2019

Next Scheduled EDR Contact: 12/16/2019 Data Release Frequency: Varies

PCB TRANSFORMER: PCB Transformer Registration Database

The database of PCB transformer registrations that includes all PCB registration submittals.

Date of Government Version: 05/24/2017 Date Data Arrived at EDR: 11/30/2017 Date Made Active in Reports: 12/15/2017

Number of Days to Update: 15

Source: Environmental Protection Agency

Telephone: 202-566-0517 Last EDR Contact: 08/09/2019

Next Scheduled EDR Contact: 11/04/2019

Data Release Frequency: Varies

**RADINFO: Radiation Information Database** 

The Radiation Information Database (RADINFO) contains information about facilities that are regulated by U.S. Environmental Protection Agency (EPA) regulations for radiation and radioactivity.

Date of Government Version: 07/01/2019 Date Data Arrived at EDR: 07/01/2019 Date Made Active in Reports: 09/23/2019

Number of Days to Update: 84

Source: Environmental Protection Agency

Telephone: 202-343-9775 Last EDR Contact: 10/15/2019

Next Scheduled EDR Contact: 01/13/2020 Data Release Frequency: Quarterly

HIST FTTS: FIFRA/TSCA Tracking System Administrative Case Listing

A complete administrative case listing from the FIFRA/TSCA Tracking System (FTTS) for all ten EPA regions. The information was obtained from the National Compliance Database (NCDB). NCDB supports the implementation of FIFRA (Federal Insecticide, Fungicide, and Rodenticide Act) and TSCA (Toxic Substances Control Act). Some EPA regions are now closing out records. Because of that, and the fact that some EPA regions are not providing EPA Headquarters with updated records, it was decided to create a HIST FTTS database. It included records that may not be included in the newer FTTS database updates. This database is no longer updated.

Date of Government Version: 10/19/2006 Date Data Arrived at EDR: 03/01/2007 Date Made Active in Reports: 04/10/2007

Number of Days to Update: 40

Source: Environmental Protection Agency

Telephone: 202-564-2501 Last EDR Contact: 12/17/2007

Next Scheduled EDR Contact: 03/17/2008

Data Release Frequency: No Update Planned

HIST FTTS INSP: FIFRA/TSCA Tracking System Inspection & Enforcement Case Listing

A complete inspection and enforcement case listing from the FIFRA/TSCA Tracking System (FTTS) for all ten EPA regions. The information was obtained from the National Compliance Database (NCDB). NCDB supports the implementation of FIFRA (Federal Insecticide, Fungicide, and Rodenticide Act) and TSCA (Toxic Substances Control Act). Some EPA regions are now closing out records. Because of that, and the fact that some EPA regions are not providing EPA Headquarters with updated records, it was decided to create a HIST FTTS database. It included records that may not be included in the newer FTTS database updates. This database is no longer updated.

Date of Government Version: 10/19/2006 Date Data Arrived at EDR: 03/01/2007 Date Made Active in Reports: 04/10/2007

Number of Days to Update: 40

Source: Environmental Protection Agency

Telephone: 202-564-2501 Last EDR Contact: 12/17/2008

Next Scheduled EDR Contact: 03/17/2008 Data Release Frequency: No Update Planned

DOT OPS: Incident and Accident Data

Department of Transporation, Office of Pipeline Safety Incident and Accident data.

Date of Government Version: 04/01/2019 Date Data Arrived at EDR: 04/30/2019 Date Made Active in Reports: 08/08/2019

Number of Days to Update: 100

Source: Department of Transporation, Office of Pipeline Safety

Telephone: 202-366-4595 Last EDR Contact: 07/31/2019

Next Scheduled EDR Contact: 11/11/2019 Data Release Frequency: Quarterly

CONSENT: Superfund (CERCLA) Consent Decrees

Major legal settlements that establish responsibility and standards for cleanup at NPL (Superfund) sites. Released periodically by United States District Courts after settlement by parties to litigation matters.

Date of Government Version: 06/30/2019 Date Data Arrived at EDR: 07/16/2019 Date Made Active in Reports: 10/02/2019

Number of Days to Update: 78

Source: Department of Justice, Consent Decree Library

Telephone: Varies

Last EDR Contact: 10/02/2019

Next Scheduled EDR Contact: 01/20/2020

Data Release Frequency: Varies

BRS: Biennial Reporting System

The Biennial Reporting System is a national system administered by the EPA that collects data on the generation and management of hazardous waste. BRS captures detailed data from two groups: Large Quantity Generators (LQG) and Treatment, Storage, and Disposal Facilities.

Date of Government Version: 12/31/2015 Date Data Arrived at EDR: 02/22/2017 Date Made Active in Reports: 09/28/2017

Number of Days to Update: 218

Source: EPA/NTIS Telephone: 800-424-9346 Last EDR Contact: 09/16/2019

Next Scheduled EDR Contact: 01/06/2020 Data Release Frequency: Biennially

INDIAN RESERV: Indian Reservations

This map layer portrays Indian administered lands of the United States that have any area equal to or greater than 640 acres.

Date of Government Version: 12/31/2014 Date Data Arrived at EDR: 07/14/2015 Date Made Active in Reports: 01/10/2017

Number of Days to Update: 546

Source: USGS

Telephone: 202-208-3710 Last EDR Contact: 10/06/2019

Next Scheduled EDR Contact: 01/19/2020 Data Release Frequency: Semi-Annually

FUSRAP: Formerly Utilized Sites Remedial Action Program

DOE established the Formerly Utilized Sites Remedial Action Program (FUSRAP) in 1974 to remediate sites where radioactive contamination remained from Manhattan Project and early U.S. Atomic Energy Commission (AEC) operations.

Date of Government Version: 08/08/2017 Date Data Arrived at EDR: 09/11/2018 Date Made Active in Reports: 09/14/2018

Number of Days to Update: 3

Source: Department of Energy Telephone: 202-586-3559 Last EDR Contact: 07/30/2019

Next Scheduled EDR Contact: 11/18/2019 Data Release Frequency: Varies

UMTRA: Uranium Mill Tailings Sites

Uranium ore was mined by private companies for federal government use in national defense programs. When the mills shut down, large piles of the sand-like material (mill tailings) remain after uranium has been extracted from the ore. Levels of human exposure to radioactive materials from the piles are low; however, in some cases tailings were used as construction materials before the potential health hazards of the tailings were recognized.

Date of Government Version: 06/23/2017 Date Data Arrived at EDR: 10/11/2017 Date Made Active in Reports: 11/03/2017

Number of Days to Update: 23

Source: Department of Energy Telephone: 505-845-0011 Last EDR Contact: 08/21/2019

Next Scheduled EDR Contact: 12/02/2019 Data Release Frequency: Varies

LEAD SMELTER 1: Lead Smelter Sites

A listing of former lead smelter site locations.

Date of Government Version: 07/19/2019 Date Data Arrived at EDR: 07/30/2019 Date Made Active in Reports: 09/03/2019

Number of Days to Update: 35

Source: Environmental Protection Agency

Telephone: 703-603-8787 Last EDR Contact: 10/02/2019

Next Scheduled EDR Contact: 01/13/2020 Data Release Frequency: Varies

LEAD SMELTER 2: Lead Smelter Sites

A list of several hundred sites in the U.S. where secondary lead smelting was done from 1931and 1964. These sites

may pose a threat to public health through ingestion or inhalation of contaminated soil or dust

Date of Government Version: 04/05/2001 Date Data Arrived at EDR: 10/27/2010 Date Made Active in Reports: 12/02/2010

Number of Days to Update: 36

Source: American Journal of Public Health Telephone: 703-305-6451

Last EDR Contact: 12/02/2009 Next Scheduled EDR Contact: N/A

Data Release Frequency: No Update Planned

US AIRS (AFS): Aerometric Information Retrieval System Facility Subsystem (AFS)

The database is a sub-system of Aerometric Information Retrieval System (AIRS). AFS contains compliance data on air pollution point sources regulated by the U.S. EPA and/or state and local air regulatory agencies. This information comes from source reports by various stationary sources of air pollution, such as electric power plants, steel mills, factories, and universities, and provides information about the air pollutants they produce. Action, air program, air program pollutant, and general level plant data. It is used to track emissions and compliance data from industrial plants.

Date of Government Version: 10/12/2016 Date Data Arrived at EDR: 10/26/2016 Date Made Active in Reports: 02/03/2017

Number of Days to Update: 100

Source: EPA

Telephone: 202-564-2496 Last EDR Contact: 09/26/2017

Next Scheduled EDR Contact: 01/08/2018 Data Release Frequency: Annually

US AIRS MINOR: Air Facility System Data A listing of minor source facilities.

Date of Government Version: 10/12/2016 Date Data Arrived at EDR: 10/26/2016 Date Made Active in Reports: 02/03/2017

Number of Days to Update: 100

Source: EPA

Telephone: 202-564-2496 Last EDR Contact: 09/26/2017

Next Scheduled EDR Contact: 01/08/2018 Data Release Frequency: Annually

US MINES: Mines Master Index File

Contains all mine identification numbers issued for mines active or opened since 1971. The data also includes violation information.

Date of Government Version: 05/03/2019 Date Data Arrived at EDR: 05/29/2019 Date Made Active in Reports: 08/08/2019

Number of Days to Update: 71

Source: Department of Labor, Mine Safety and Health Administration

Telephone: 303-231-5959 Last EDR Contact: 08/27/2019

Next Scheduled EDR Contact: 12/09/2019 Data Release Frequency: Semi-Annually

US MINES 2: Ferrous and Nonferrous Metal Mines Database Listing

This map layer includes ferrous (ferrous metal mines are facilities that extract ferrous metals, such as iron ore or molybdenum) and nonferrous (Nonferrous metal mines are facilities that extract nonferrous metals, such as gold, silver, copper, zinc, and lead) metal mines in the United States.

Date of Government Version: 12/05/2005 Date Data Arrived at EDR: 02/29/2008 Date Made Active in Reports: 04/18/2008

Number of Days to Update: 49

Source: USGS

Telephone: 703-648-7709 Last EDR Contact: 08/30/2019

Next Scheduled EDR Contact: 12/09/2019 Data Release Frequency: Varies

#### US MINES 3: Active Mines & Mineral Plants Database Listing

Active Mines and Mineral Processing Plant operations for commodities monitored by the Minerals Information Team of the USGS.

Date of Government Version: 04/14/2011 Date Data Arrived at EDR: 06/08/2011 Date Made Active in Reports: 09/13/2011

Number of Days to Update: 97

Source: USGS

Telephone: 703-648-7709 Last EDR Contact: 08/30/2019

Next Scheduled EDR Contact: 12/09/2019 Data Release Frequency: Varies

### ABANDONED MINES: Abandoned Mines

An inventory of land and water impacted by past mining (primarily coal mining) is maintained by OSMRE to provide information needed to implement the Surface Mining Control and Reclamation Act of 1977 (SMCRA). The inventory contains information on the location, type, and extent of AML impacts, as well as, information on the cost associated with the reclamation of those problems. The inventory is based upon field surveys by State, Tribal, and OSMRE program officials. It is dynamic to the extent that it is modified as new problems are identified and existing problems are reclaimed.

Date of Government Version: 09/10/2019 Date Data Arrived at EDR: 09/10/2019 Date Made Active in Reports: 10/17/2019

Number of Days to Update: 37

Source: Department of Interior Telephone: 202-208-2609 Last EDR Contact: 09/10/2019

Next Scheduled EDR Contact: 12/23/2019 Data Release Frequency: Quarterly

### FINDS: Facility Index System/Facility Registry System

Facility Index System. FINDS contains both facility information and 'pointers' to other sources that contain more detail. EDR includes the following FINDS databases in this report: PCS (Permit Compliance System), AIRS (Aerometric Information Retrieval System), DOCKET (Enforcement Docket used to manage and track information on civil judicial enforcement cases for all environmental statutes), FURS (Federal Underground Injection Control), C-DOCKET (Criminal Docket System used to track criminal enforcement actions for all environmental statutes), FFIS (Federal Facilities Information System), STATE (State Environmental Laws and Statutes), and PADS (PCB Activity Data System).

Date of Government Version: 05/03/2019 Date Data Arrived at EDR: 06/05/2019 Date Made Active in Reports: 09/03/2019

Number of Days to Update: 90

Source: EPA

Telephone: (415) 947-8000 Last EDR Contact: 09/04/2019

Next Scheduled EDR Contact: 12/16/2019 Data Release Frequency: Quarterly

### UXO: Unexploded Ordnance Sites

A listing of unexploded ordnance site locations

Date of Government Version: 12/31/2017 Date Data Arrived at EDR: 01/17/2019 Date Made Active in Reports: 04/01/2019

Number of Days to Update: 74

Source: Department of Defense Telephone: 703-704-1564 Last EDR Contact: 10/10/2019

Next Scheduled EDR Contact: 01/27/2020 Data Release Frequency: Varies

### ECHO: Enforcement & Compliance History Information

ECHO provides integrated compliance and enforcement information for about 800,000 regulated facilities nationwide.

Date of Government Version: 07/06/2019 Date Data Arrived at EDR: 07/09/2019 Date Made Active in Reports: 10/02/2019

Number of Days to Update: 85

Source: Environmental Protection Agency

Telephone: 202-564-2280 Last EDR Contact: 10/08/2019

Next Scheduled EDR Contact: 01/20/2020 Data Release Frequency: Quarterly

DOCKET HWC: Hazardous Waste Compliance Docket Listing

A complete list of the Federal Agency Hazardous Waste Compliance Docket Facilities.

Date of Government Version: 05/31/2018 Date Data Arrived at EDR: 07/26/2018 Date Made Active in Reports: 10/05/2018

Number of Days to Update: 71

Source: Environmental Protection Agency

Telephone: 202-564-0527 Last EDR Contact: 08/21/2019

Next Scheduled EDR Contact: 12/09/2019 Data Release Frequency: Varies

FUELS PROGRAM: EPA Fuels Program Registered Listing

This listing includes facilities that are registered under the Part 80 (Code of Federal Regulations) EPA Fuels

Programs. All companies now are required to submit new and updated registrations.

Date of Government Version: 05/20/2019 Date Data Arrived at EDR: 05/21/2019 Date Made Active in Reports: 08/08/2019

Number of Days to Update: 79

Source: EPA

Telephone: 800-385-6164 Last EDR Contact: 08/20/2019

Next Scheduled EDR Contact: 12/02/2019 Data Release Frequency: Quarterly

CA BOND EXP. PLAN: Bond Expenditure Plan

Department of Health Services developed a site-specific expenditure plan as the basis for an appropriation of

Hazardous Substance Cleanup Bond Act funds. It is not updated.

Date of Government Version: 01/01/1989 Date Data Arrived at EDR: 07/27/1994 Date Made Active in Reports: 08/02/1994

Number of Days to Update: 6

Source: Department of Health Services

Telephone: 916-255-2118 Last EDR Contact: 05/31/1994 Next Scheduled EDR Contact: N/A

Data Release Frequency: No Update Planned

CORTESE: "Cortese" Hazardous Waste & Substances Sites List

The sites for the list are designated by the State Water Resource Control Board (LUST), the Integrated Waste

Board (SWF/LS), and the Department of Toxic Substances Control (Cal-Sites).

Date of Government Version: 06/24/2019 Date Data Arrived at EDR: 06/25/2019 Date Made Active in Reports: 08/21/2019

Number of Days to Update: 57

Source: CAL EPA/Office of Emergency Information

Telephone: 916-323-3400 Last EDR Contact: 09/24/2019

Next Scheduled EDR Contact: 01/06/2020 Data Release Frequency: Quarterly

CUPA LIVERMORE-PLEASANTON: CUPA Facility Listing

list of facilities associated with the various CUPA programs in Livermore-Pleasanton

Date of Government Version: 05/01/2019 Date Data Arrived at EDR: 05/14/2019 Date Made Active in Reports: 07/17/2019

Number of Days to Update: 64

Source: Livermore-Pleasanton Fire Department

Telephone: 925-454-2361 Last EDR Contact: 08/15/2019

Next Scheduled EDR Contact: 11/25/2019 Data Release Frequency: Varies

CUPA SAN FRANCISCO CO: CUPA Facility Listing

Cupa facilities

Date of Government Version: 08/01/2019 Date Data Arrived at EDR: 08/02/2019 Date Made Active in Reports: 10/09/2019

Number of Days to Update: 68

Source: San Francisco County Department of Environmental Health

Telephone: 415-252-3896 Last EDR Contact: 07/31/2019

Next Scheduled EDR Contact: 11/18/2019 Data Release Frequency: Varies

DRYCLEAN SOUTH COAST: South Coast Air Quality Management District Drycleaner Listing

A listing of dry cleaners in the South Coast Air Quality Management District

Date of Government Version: 03/19/2019 Date Data Arrived at EDR: 03/22/2019 Date Made Active in Reports: 04/09/2019

Number of Days to Update: 18

Source: South Coast Air Quality Management District

Telephone: 909-396-3211 Last EDR Contact: 08/21/2019

Next Scheduled EDR Contact: 12/09/2019 Data Release Frequency: Varies

DRYCLEAN AVAQMD: Antelope Valley Air Quality Management District Drycleaner Listing

A listing of dry cleaners in the Antelope Valley Air Quality Management District.

Date of Government Version: 06/03/2019 Date Data Arrived at EDR: 06/04/2019 Date Made Active in Reports: 08/08/2019

Number of Days to Update: 65

Source: Antelope Valley Air Quality Management District

Telephone: 661-723-8070 Last EDR Contact: 08/28/2019

Next Scheduled EDR Contact: 12/16/2019

Data Release Frequency: Varies

DRYCLEANERS: Cleaner Facilities

A list of drycleaner related facilities that have EPA ID numbers. These are facilities with certain SIC codes: power laundries, family and commercial; garment pressing and cleaner's agents; linen supply; coin-operated laundries and cleaning; drycleaning plants, except rugs; carpet and upholster cleaning; industrial launderers; laundry and garment services.

Date of Government Version: 06/04/2019 Date Data Arrived at EDR: 06/28/2019 Date Made Active in Reports: 08/22/2019

Number of Days to Update: 55

Source: Department of Toxic Substance Control

Telephone: 916-327-4498 Last EDR Contact: 08/28/2019

Next Scheduled EDR Contact: 12/16/2019 Data Release Frequency: Annually

EMI: Emissions Inventory Data

Toxics and criteria pollutant emissions data collected by the ARB and local air pollution agencies.

Date of Government Version: 12/31/2017 Date Data Arrived at EDR: 06/24/2019 Date Made Active in Reports: 08/22/2019

Number of Days to Update: 59

Source: California Air Resources Board

Telephone: 916-322-2990 Last EDR Contact: 09/18/2019

Next Scheduled EDR Contact: 12/30/2019 Data Release Frequency: Varies

ENF: Enforcement Action Listing

A listing of Water Board Enforcement Actions. Formal is everything except Oral/Verbal Communication, Notice of Violation, Expedited Payment Letter, and Staff Enforcement Letter.

Date of Government Version: 07/19/2019 Date Data Arrived at EDR: 07/22/2019 Date Made Active in Reports: 09/26/2019

Number of Days to Update: 66

Source: State Water Resoruces Control Board

Telephone: 916-445-9379 Last EDR Contact: 10/17/2019

Next Scheduled EDR Contact: 02/03/2020 Data Release Frequency: Varies

Financial Assurance 1: Financial Assurance Information Listing

Financial Assurance information

Date of Government Version: 07/19/2019 Date Data Arrived at EDR: 07/23/2019 Date Made Active in Reports: 09/30/2019

Number of Days to Update: 69

Source: Department of Toxic Substances Control

Telephone: 916-255-3628 Last EDR Contact: 10/17/2019

Next Scheduled EDR Contact: 02/03/2020

Data Release Frequency: Varies

Financial Assurance 2: Financial Assurance Information Listing

A listing of financial assurance information for solid waste facilities. Financial assurance is intended to ensure that resources are available to pay for the cost of closure, post-closure care, and corrective measures if the owner or operator of a regulated facility is unable or unwilling to pay.

Date of Government Version: 08/16/2019 Date Data Arrived at EDR: 08/20/2019 Date Made Active in Reports: 10/18/2019

Number of Days to Update: 59

Source: California Integrated Waste Management Board

Telephone: 916-341-6066 Last EDR Contact: 08/07/2019

Next Scheduled EDR Contact: 11/25/2019 Data Release Frequency: Varies

#### HAZNET: Facility and Manifest Data

Facility and Manifest Data. The data is extracted from the copies of hazardous waste manifests received each year by the DTSC. The annual volume of manifests is typically 700,000 - 1,000,000 annually, representing approximately 350,000 - 500,000 shipments. Data are from the manifests submitted without correction, and therefore many contain some invalid values for data elements such as generator ID, TSD ID, waste category, and disposal method. This database begins with calendar year 1993.

Date of Government Version: 12/31/2017 Date Data Arrived at EDR: 05/29/2019 Date Made Active in Reports: 07/22/2019

Number of Days to Update: 54

Source: California Environmental Protection Agency

Telephone: 916-255-1136 Last EDR Contact: 10/11/2019

Next Scheduled EDR Contact: 01/20/2020 Data Release Frequency: Annually

#### ICE: ICE

Contains data pertaining to the Permitted Facilities with Inspections / Enforcements sites tracked in Envirostor.

Date of Government Version: 08/19/2019 Date Data Arrived at EDR: 08/20/2019 Date Made Active in Reports: 10/18/2019

Number of Days to Update: 59

Source: Department of Toxic Subsances Control

Telephone: 877-786-9427 Last EDR Contact: 08/20/2019

Next Scheduled EDR Contact: 12/02/2019 Data Release Frequency: Quarterly

#### HIST CORTESE: Hazardous Waste & Substance Site List

The sites for the list are designated by the State Water Resource Control Board [LUST], the Integrated Waste Board [SWF/LS], and the Department of Toxic Substances Control [CALSITES]. This listing is no longer updated by the state agency.

Date of Government Version: 04/01/2001 Date Data Arrived at EDR: 01/22/2009 Date Made Active in Reports: 04/08/2009

Number of Days to Update: 76

Source: Department of Toxic Substances Control

Telephone: 916-323-3400 Last EDR Contact: 01/22/2009 Next Scheduled EDR Contact: N/A

Data Release Frequency: No Update Planned

#### HWP: EnviroStor Permitted Facilities Listing

Detailed information on permitted hazardous waste facilities and corrective action ("cleanups") tracked in EnviroStor.

Date of Government Version: 08/19/2019 Date Data Arrived at EDR: 08/20/2019 Date Made Active in Reports: 10/18/2019

Number of Days to Update: 59

Source: Department of Toxic Substances Control

Telephone: 916-323-3400 Last EDR Contact: 08/20/2019

Next Scheduled EDR Contact: 12/02/2019 Data Release Frequency: Quarterly

### HWT: Registered Hazardous Waste Transporter Database

A listing of hazardous waste transporters. In California, unless specifically exempted, it is unlawful for any person to transport hazardous wastes unless the person holds a valid registration issued by DTSC. A hazardous waste transporter registration is valid for one year and is assigned a unique registration number.

Date of Government Version: 07/08/2019 Date Data Arrived at EDR: 07/09/2019 Date Made Active in Reports: 09/20/2019

Number of Days to Update: 73

Source: Department of Toxic Substances Control

Telephone: 916-440-7145 Last EDR Contact: 10/08/2019

Next Scheduled EDR Contact: 01/20/2020 Data Release Frequency: Quarterly

MINES: Mines Site Location Listing

A listing of mine site locations from the Office of Mine Reclamation.

Date of Government Version: 06/10/2019 Date Data Arrived at EDR: 06/11/2019 Date Made Active in Reports: 08/15/2019

Number of Days to Update: 65

Source: Department of Conservation Telephone: 916-322-1080

Last EDR Contact: 09/09/2019

Next Scheduled EDR Contact: 12/23/2019 Data Release Frequency: Quarterly

MWMP: Medical Waste Management Program Listing

The Medical Waste Management Program (MWMP) ensures the proper handling and disposal of medical waste by permitting and inspecting medical waste Offsite Treatment Facilities (PDF) and Transfer Stations (PDF) throughout the

state. MWMP also oversees all Medical Waste Transporters.

Date of Government Version: 05/17/2019 Date Data Arrived at EDR: 06/04/2019 Date Made Active in Reports: 08/09/2019

Number of Days to Update: 66

Source: Department of Public Health

Telephone: 916-558-1784 Last EDR Contact: 09/04/2019

Next Scheduled EDR Contact: 12/16/2019 Data Release Frequency: Varies

NPDES: NPDES Permits Listing

A listing of NPDES permits, including stormwater.

Date of Government Version: 08/12/2019 Date Data Arrived at EDR: 08/13/2019 Date Made Active in Reports: 10/16/2019

Number of Days to Update: 64

Source: State Water Resources Control Board

Telephone: 916-445-9379 Last EDR Contact: 08/13/2019

Next Scheduled EDR Contact: 11/25/2019 Data Release Frequency: Quarterly

PEST LIC: Pesticide Regulation Licenses Listing

A listing of licenses and certificates issued by the Department of Pesticide Regulation. The DPR issues licenses and/or certificates to: Persons and businesses that apply or sell pesticides; Pest control dealers and brokers; Persons who advise on agricultural pesticide applications.

Date of Government Version: 06/04/2019 Date Data Arrived at EDR: 06/04/2019 Date Made Active in Reports: 08/09/2019

Number of Days to Update: 66

Source: Department of Pesticide Regulation

Telephone: 916-445-4038 Last EDR Contact: 09/04/2019

Next Scheduled EDR Contact: 12/16/2019 Data Release Frequency: Quarterly

PROC: Certified Processors Database A listing of certified processors.

> Date of Government Version: 06/11/2019 Date Data Arrived at EDR: 06/12/2019 Date Made Active in Reports: 08/15/2019

Number of Days to Update: 64

Source: Department of Conservation

Telephone: 916-323-3836 Last EDR Contact: 09/09/2019

Next Scheduled EDR Contact: 12/23/2019 Data Release Frequency: Quarterly

NOTIFY 65: Proposition 65 Records

Listings of all Proposition 65 incidents reported to counties by the State Water Resources Control Board and the Regional Water Quality Control Board. This database is no longer updated by the reporting agency.

Date of Government Version: 06/17/2019 Date Data Arrived at EDR: 06/18/2019 Date Made Active in Reports: 08/22/2019

Number of Days to Update: 65

Source: State Water Resources Control Board

Telephone: 916-445-3846 Last EDR Contact: 09/16/2019

Next Scheduled EDR Contact: 12/30/2019
Data Release Frequency: No Update Planned

UIC: UIC Listing

A listing of wells identified as underground injection wells, in the California Oil and Gas Wells database.

Date of Government Version: 04/27/2018 Date Data Arrived at EDR: 06/13/2018 Date Made Active in Reports: 07/17/2018

Number of Days to Update: 34

Source: Deaprtment of Conservation

Telephone: 916-445-2408 Last EDR Contact: 08/20/2019

Next Scheduled EDR Contact: 12/23/2019 Data Release Frequency: Varies

UIC GEO: Underground Injection Control Sites (GEOTRACKER)

Underground control injection sites

Date of Government Version: 06/10/2019 Date Data Arrived at EDR: 06/11/2019 Date Made Active in Reports: 07/24/2019

Number of Days to Update: 43

Source: State Water Resource Control Board

Telephone: 866-480-1028 Last EDR Contact: 09/09/2019

Next Scheduled EDR Contact: 12/23/2019

Data Release Frequency: Varies

WASTEWATER PITS: Oil Wastewater Pits Listing

Water officials discovered that oil producers have been dumping chemical-laden wastewater into hundreds of unlined pits that are operating without proper permits. Inspections completed by the Central Valley Regional Water Quality Control Board revealed the existence of previously unidentified waste sites. The water boards review found that more than one-third of the region's active disposal pits are operating without permission.

Date of Government Version: 05/08/2018 Date Data Arrived at EDR: 07/11/2018 Date Made Active in Reports: 09/13/2018

Number of Days to Update: 64

Source: RWQCB, Central Valley Region

Telephone: 559-445-5577 Last EDR Contact: 10/11/2019

Next Scheduled EDR Contact: 01/20/2020

Data Release Frequency: Varies

WDS: Waste Discharge System

Sites which have been issued waste discharge requirements.

Date of Government Version: 06/19/2007 Date Data Arrived at EDR: 06/20/2007 Date Made Active in Reports: 06/29/2007

Number of Days to Update: 9

Source: State Water Resources Control Board

Telephone: 916-341-5227 Last EDR Contact: 08/14/2019

Next Scheduled EDR Contact: 12/02/2019 Data Release Frequency: No Update Planned

WIP: Well Investigation Program Case List

Well Investigation Program case in the San Gabriel and San Fernando Valley area.

Date of Government Version: 07/03/2009 Date Data Arrived at EDR: 07/21/2009 Date Made Active in Reports: 08/03/2009

Number of Days to Update: 13

Source: Los Angeles Water Quality Control Board

Telephone: 213-576-6726 Last EDR Contact: 09/19/2019

Next Scheduled EDR Contact: 01/06/2020 Data Release Frequency: No Update Planned

MILITARY PRIV SITES: Military Privatized Sites (GEOTRACKER)

Military privatized sites

Date of Government Version: 06/10/2019 Date Data Arrived at EDR: 06/11/2019 Date Made Active in Reports: 07/24/2019

Number of Days to Update: 43

Source: State Water Resources Control Board

Telephone: 866-480-1028 Last EDR Contact: 09/09/2019

Next Scheduled EDR Contact: 12/23/2019

Data Release Frequency: Varies

PROJECT: Project Sites (GEOTRACKER)

Projects sites

Date of Government Version: 06/10/2019 Date Data Arrived at EDR: 06/11/2019 Date Made Active in Reports: 07/24/2019

Number of Days to Update: 43

Source: State Water Resources Control Board

Telephone: 866-480-1028 Last EDR Contact: 09/09/2019

Next Scheduled EDR Contact: 12/23/2019 Data Release Frequency: Varies

## WDR: Waste Discharge Requirements Listing

In general, the Waste Discharge Requirements (WDRs) Program (sometimes also referred to as the "Non Chapter 15 (Non 15) Program") regulates point discharges that are exempt pursuant to Subsection 20090 of Title 27 and not subject to the Federal Water Pollution Control Act. Exemptions from Title 27 may be granted for nine categories of discharges (e.g., sewage, wastewater, etc.) that meet, and continue to meet, the preconditions listed for each specific exemption. The scope of the WDRs Program also includes the discharge of wastes classified as inert, pursuant to section 20230 of Title 27.

Date of Government Version: 06/11/2019 Date Data Arrived at EDR: 06/12/2019 Date Made Active in Reports: 08/15/2019

Number of Days to Update: 64

Source: State Water Resources Control Board

Telephone: 916-341-5810 Last EDR Contact: 09/09/2019

Next Scheduled EDR Contact: 12/23/2019 Data Release Frequency: Quarterly

## CIWQS: California Integrated Water Quality System

The California Integrated Water Quality System (CIWQS) is a computer system used by the State and Regional Water Quality Control Boards to track information about places of environmental interest, manage permits and other orders, track inspections, and manage violations and enforcement activities.

Date of Government Version: 06/04/2019 Date Data Arrived at EDR: 06/04/2019 Date Made Active in Reports: 08/08/2019

Number of Days to Update: 65

Source: State Water Resources Control Board

Telephone: 866-794-4977 Last EDR Contact: 09/04/2019

Next Scheduled EDR Contact: 12/16/2019

Data Release Frequency: Varies

## CERS: CalEPA Regulated Site Portal Data

The CalEPA Regulated Site Portal database combines data about environmentally regulated sites and facilities in California into a single database. It combines data from a variety of state and federal databases, and provides an overview of regulated activities across the spectrum of environmental programs for any given location in California. These activities include hazardous materials and waste, state and federal cleanups, impacted ground and surface waters, and toxic materials

Date of Government Version: 08/14/2019 Date Data Arrived at EDR: 08/14/2019 Date Made Active in Reports: 08/21/2019

Number of Days to Update: 7

Source: California Environmental Protection Agency

Telephone: 916-323-2514 Last EDR Contact: 08/14/2019

Next Scheduled EDR Contact: 11/04/2019 Data Release Frequency: Varies

## NON-CASE INFO: Non-Case Information Sites (GEOTRACKER)

Non-Case Information sites

Date of Government Version: 06/10/2019 Date Data Arrived at EDR: 06/11/2019 Date Made Active in Reports: 07/24/2019

Number of Days to Update: 43

Source: State Water Resources Control Board

Telephone: 866-480-1028 Last EDR Contact: 09/09/2019

Next Scheduled EDR Contact: 12/23/2019 Data Release Frequency: Varies

## OTHER OIL GAS: Other Oil & Gas Projects Sites (GEOTRACKER)

Other Oil & Gas Projects sites

Date of Government Version: 06/10/2019 Date Data Arrived at EDR: 06/11/2019 Date Made Active in Reports: 07/24/2019

Number of Days to Update: 43

Source: State Water Resources Control Board

Telephone: 866-480-1028 Last EDR Contact: 09/09/2019

Next Scheduled EDR Contact: 12/23/2019 Data Release Frequency: Varies

PROD WATER PONDS: Produced Water Ponds Sites (GEOTRACKER)

Produced water ponds sites

Date of Government Version: 06/10/2019 Date Data Arrived at EDR: 06/11/2019 Date Made Active in Reports: 07/24/2019

Number of Days to Update: 43

Source: State Water Resources Control Board

Telephone: 866-480-1028 Last EDR Contact: 09/09/2019

Next Scheduled EDR Contact: 12/23/2019 Data Release Frequency: Varies

SAMPLING POINT: Sampling Point? Public Sites (GEOTRACKER)

Sampling point - public sites

Date of Government Version: 06/10/2019 Date Data Arrived at EDR: 06/11/2019 Date Made Active in Reports: 07/24/2019

Number of Days to Update: 43

Source: State Water Resources Control Board

Telephone: 866-480-1028 Last EDR Contact: 09/09/2019

Next Scheduled EDR Contact: 12/23/2019 Data Release Frequency: Varies

WELL STIM PROJ: Well Stimulation Project (GEOTRACKER)

Includes areas of groundwater monitoring plans, a depiction of the monitoring network, and the facilities, boundaries, and subsurface characteristics of the oilfield and the features (oil and gas wells, produced water ponds, UIC wells, water supply wells, etc?) being monitored

Date of Government Version: 06/10/2019 Date Data Arrived at EDR: 06/11/2019 Date Made Active in Reports: 07/24/2019

Number of Days to Update: 43

Source: State Water Resources Control Board

Telephone: 866-480-1028 Last EDR Contact: 09/09/2019

Next Scheduled EDR Contact: 12/23/2019

Data Release Frequency: Varies

#### **EDR HIGH RISK HISTORICAL RECORDS**

#### **EDR Exclusive Records**

EDR MGP: EDR Proprietary Manufactured Gas Plants

The EDR Proprietary Manufactured Gas Plant Database includes records of coal gas plants (manufactured gas plants) compiled by EDR's researchers. Manufactured gas sites were used in the United States from the 1800's to 1950's to produce a gas that could be distributed and used as fuel. These plants used whale oil, rosin, coal, or a mixture of coal, oil, and water that also produced a significant amount of waste. Many of the byproducts of the gas production, such as coal tar (oily waste containing volatile and non-volatile chemicals), sludges, oils and other compounds are potentially hazardous to human health and the environment. The byproduct from this process was frequently disposed of directly at the plant site and can remain or spread slowly, serving as a continuous source of soil and groundwater contamination.

Date of Government Version: N/A Date Data Arrived at EDR: N/A Date Made Active in Reports: N/A

Number of Days to Update: N/A

Source: EDR, Inc. Telephone: N/A Last EDR Contact: N/A

Next Scheduled EDR Contact: N/A

Data Release Frequency: No Update Planned

EDR Hist Auto: EDR Exclusive Historical Auto Stations

EDR has searched selected national collections of business directories and has collected listings of potential gas station/filling station/service station sites that were available to EDR researchers. EDR's review was limited to those categories of sources that might, in EDR's opinion, include gas station/filling station/service station establishments. The categories reviewed included, but were not limited to gas, gas station, gasoline station, filling station, auto, automobile repair, auto service station, service station, etc. This database falls within a category of information EDR classifies as "High Risk Historical Records", or HRHR. EDR's HRHR effort presents unique and sometimes proprietary data about past sites and operations that typically create environmental concerns, but may not show up in current government records searches.

Date of Government Version: N/A Date Data Arrived at EDR: N/A Date Made Active in Reports: N/A Number of Days to Update: N/A

Source: EDR, Inc. Telephone: N/A Last EDR Contact: N/A

Next Scheduled EDR Contact: N/A Data Release Frequency: Varies

EDR Hist Cleaner: EDR Exclusive Historical Cleaners

EDR has searched selected national collections of business directories and has collected listings of potential dry cleaner sites that were available to EDR researchers. EDR's review was limited to those categories of sources that might, in EDR's opinion, include dry cleaning establishments. The categories reviewed included, but were not limited to dry cleaners, cleaners, laundry, laundromat, cleaning/laundry, wash & dry etc. This database falls within a category of information EDR classifies as "High Risk Historical Records", or HRHR. EDR's HRHR effort presents unique and sometimes proprietary data about past sites and operations that typically create environmental concerns, but may not show up in current government records searches.

Date of Government Version: N/A Source: EDR, Inc. Date Data Arrived at EDR: N/A Telephone: N/A Date Made Active in Reports: N/A Last EDR Contact: N/A

Next Scheduled EDR Contact: N/A Number of Days to Update: N/A Data Release Frequency: Varies

## **EDR RECOVERED GOVERNMENT ARCHIVES**

#### Exclusive Recovered Govt. Archives

RGA LF: Recovered Government Archive Solid Waste Facilities List

The EDR Recovered Government Archive Landfill database provides a list of landfills derived from historical databases and includes many records that no longer appear in current government lists. Compiled from Records formerly available from the Department of Resources Recycling and Recovery in California.

Date of Government Version: N/A Date Data Arrived at EDR: 07/01/2013 Date Made Active in Reports: 01/13/2014

Number of Days to Update: 196

Source: Department of Resources Recycling and Recovery

Telephone: N/A

Last EDR Contact: 06/01/2012 Next Scheduled EDR Contact: N/A Data Release Frequency: Varies

RGA LUST: Recovered Government Archive Leaking Underground Storage Tank

The EDR Recovered Government Archive Leaking Underground Storage Tank database provides a list of LUST incidents derived from historical databases and includes many records that no longer appear in current government lists. Compiled from Records formerly available from the State Water Resources Control Board in California.

Date of Government Version: N/A Date Data Arrived at EDR: 07/01/2013 Date Made Active in Reports: 12/30/2013

Number of Days to Update: 182

Source: State Water Resources Control Board

Telephone: N/A

Last EDR Contact: 06/01/2012 Next Scheduled EDR Contact: N/A Data Release Frequency: Varies

## **COUNTY RECORDS**

## ALAMEDA COUNTY:

CS ALAMEDA: Contaminated Sites

A listing of contaminated sites overseen by the Toxic Release Program (oil and groundwater contamination from chemical releases and spills) and the Leaking Underground Storage Tank Program (soil and ground water contamination from leaking petroleum USTs).

Date of Government Version: 01/09/2019 Date Data Arrived at EDR: 01/11/2019 Date Made Active in Reports: 03/05/2019

Number of Days to Update: 53

Source: Alameda County Environmental Health Services

Telephone: 510-567-6700 Last EDR Contact: 10/02/2019

Next Scheduled EDR Contact: 01/20/2020 Data Release Frequency: Semi-Annually

UST ALAMEDA: Underground Tanks

Underground storage tank sites located in Alameda county.

Date of Government Version: 04/10/2019 Date Data Arrived at EDR: 04/11/2019 Date Made Active in Reports: 06/20/2019

Number of Days to Update: 70

Source: Alameda County Environmental Health Services

Telephone: 510-567-6700 Last EDR Contact: 10/02/2019

Next Scheduled EDR Contact: 04/24/2047 Data Release Frequency: Semi-Annually

AMADOR COUNTY:

CUPA AMADOR: CUPA Facility List

Cupa Facility List

Date of Government Version: 06/27/2019 Date Data Arrived at EDR: 06/28/2019 Date Made Active in Reports: 07/24/2019

Number of Days to Update: 26

Source: Amador County Environmental Health

Telephone: 209-223-6439 Last EDR Contact: 08/28/2019

Next Scheduled EDR Contact: 12/16/2019

Data Release Frequency: Varies

#### **BUTTE COUNTY:**

CUPA BUTTE: CUPA Facility Listing

Cupa facility list.

Date of Government Version: 04/21/2017 Date Data Arrived at EDR: 04/25/2017 Date Made Active in Reports: 08/09/2017

Number of Days to Update: 106

Source: Public Health Department Telephone: 530-538-7149 Last EDR Contact: 10/02/2019

Next Scheduled EDR Contact: 01/20/2020 Data Release Frequency: No Update Planned

#### CALVERAS COUNTY:

CUPA CALVERAS: CUPA Facility Listing

Cupa Facility Listing

Date of Government Version: 08/05/2019 Date Data Arrived at EDR: 08/07/2019 Date Made Active in Reports: 10/09/2019

Number of Days to Update: 63

Source: Calveras County Environmental Health

Telephone: 209-754-6399 Last EDR Contact: 09/23/2019

Next Scheduled EDR Contact: 01/06/2020 Data Release Frequency: Quarterly

#### COLUSA COUNTY:

CUPA COLUSA: CUPA Facility List

Cupa facility list.

Date of Government Version: 08/14/2019 Date Data Arrived at EDR: 08/20/2019 Date Made Active in Reports: 10/18/2019

Number of Days to Update: 59

Source: Health & Human Services Telephone: 530-458-0396 Last EDR Contact: 08/14/2019

Next Scheduled EDR Contact: 11/18/2019 Data Release Frequency: Semi-Annually

## CONTRA COSTA COUNTY:

SL CONTRA COSTA: Site List

List includes sites from the underground tank, hazardous waste generator and business plan/2185 programs.

Date of Government Version: 05/22/2019 Date Data Arrived at EDR: 05/23/2019 Date Made Active in Reports: 07/18/2019

Number of Days to Update: 56

Source: Contra Costa Health Services Department

Telephone: 925-646-2286 Last EDR Contact: 07/26/2019

Next Scheduled EDR Contact: 11/11/2019 Data Release Frequency: Semi-Annually

## **DEL NORTE COUNTY:**

CUPA DEL NORTE: CUPA Facility List

Cupa Facility list

Date of Government Version: 07/30/2019 Date Data Arrived at EDR: 08/02/2019 Date Made Active in Reports: 10/09/2019

Number of Days to Update: 68

Source: Del Norte County Environmental Health Division

Telephone: 707-465-0426 Last EDR Contact: 07/25/2019

Next Scheduled EDR Contact: 11/11/2019 Data Release Frequency: Varies

EL DORADO COUNTY:

CUPA EL DORADO: CUPA Facility List

CUPA facility list.

Date of Government Version: 06/05/2019 Date Data Arrived at EDR: 06/06/2019 Date Made Active in Reports: 07/23/2019

Number of Days to Update: 47

Source: El Dorado County Environmental Management Department

Telephone: 530-621-6623 Last EDR Contact: 09/05/2019

Next Scheduled EDR Contact: 11/11/2019

Data Release Frequency: Varies

FRESNO COUNTY:

CUPA FRESNO: CUPA Resources List

Certified Unified Program Agency. CUPA's are responsible for implementing a unified hazardous materials and hazardous waste management regulatory program. The agency provides oversight of businesses that deal with hazardous materials, operate underground storage tanks or aboveground storage tanks.

Date of Government Version: 07/11/2019 Date Data Arrived at EDR: 07/11/2019 Date Made Active in Reports: 09/20/2019

Number of Days to Update: 71

Source: Dept. of Community Health Telephone: 559-445-3271 Last EDR Contact: 10/09/2019

Next Scheduled EDR Contact: 01/13/2020 Data Release Frequency: Semi-Annually

GLENN COUNTY:

CUPA GLENN: CUPA Facility List

Cupa facility list

Date of Government Version: 01/22/2018 Date Data Arrived at EDR: 01/24/2018 Date Made Active in Reports: 03/14/2018

Number of Days to Update: 49

Source: Glenn County Air Pollution Control District

Telephone: 830-934-6500 Last EDR Contact: 10/17/2019

Next Scheduled EDR Contact: 02/03/2020 Data Release Frequency: No Update Planned

**HUMBOLDT COUNTY:** 

CUPA HUMBOLDT: CUPA Facility List

CUPA facility list.

Date of Government Version: 07/08/2019 Date Data Arrived at EDR: 07/10/2019 Date Made Active in Reports: 09/20/2019

Number of Days to Update: 72

Source: Humboldt County Environmental Health

Telephone: N/A

Last EDR Contact: 08/19/2019

Next Scheduled EDR Contact: 12/02/2019 Data Release Frequency: Semi-Annually

IMPERIAL COUNTY:

CUPA IMPERIAL: CUPA Facility List

Cupa facility list.

Date of Government Version: 07/19/2019 Date Data Arrived at EDR: 07/23/2019 Date Made Active in Reports: 09/26/2019

Number of Days to Update: 65

Source: San Diego Border Field Office

Telephone: 760-339-2777 Last EDR Contact: 10/17/2019

Next Scheduled EDR Contact: 02/03/2020

Data Release Frequency: Varies

#### INYO COUNTY:

CUPA INYO: CUPA Facility List

Cupa facility list.

Date of Government Version: 04/02/2018 Date Data Arrived at EDR: 04/03/2018 Date Made Active in Reports: 06/14/2018

Number of Days to Update: 72

Source: Inyo County Environmental Health Services

Telephone: 760-878-0238 Last EDR Contact: 08/14/2019

Next Scheduled EDR Contact: 12/02/2019

Data Release Frequency: Varies

#### KERN COUNTY:

UST KERN: Underground Storage Tank Sites & Tank Listing

Kern County Sites and Tanks Listing.

Date of Government Version: 08/01/2019 Date Data Arrived at EDR: 08/06/2019 Date Made Active in Reports: 10/08/2019

Number of Days to Update: 63

Source: Kern County Environment Health Services Department

Telephone: 661-862-8700 Last EDR Contact: 07/31/2019

Next Scheduled EDR Contact: 11/18/2019 Data Release Frequency: Quarterly

#### KINGS COUNTY:

CUPA KINGS: CUPA Facility List

A listing of sites included in the county's Certified Unified Program Agency database. California's Secretary for Environmental Protection established the unified hazardous materials and hazardous waste regulatory program as required by chapter 6.11 of the California Health and Safety Code. The Unified Program consolidates the administration, permits, inspections, and enforcement activities.

Date of Government Version: 08/14/2019 Date Data Arrived at EDR: 08/20/2019 Date Made Active in Reports: 10/18/2019

Number of Days to Update: 59

Source: Kings County Department of Public Health

Telephone: 559-584-1411 Last EDR Contact: 08/14/2019

Next Scheduled EDR Contact: 12/02/2019 Data Release Frequency: Varies

## LAKE COUNTY:

CUPA LAKE: CUPA Facility List

Cupa facility list

Date of Government Version: 08/16/2019 Date Data Arrived at EDR: 08/20/2019 Date Made Active in Reports: 10/18/2019

Number of Days to Update: 59

Source: Lake County Environmental Health

Telephone: 707-263-1164 Last EDR Contact: 10/15/2019

Next Scheduled EDR Contact: 01/27/2020

Data Release Frequency: Varies

#### LASSEN COUNTY:

CUPA LASSEN: CUPA Facility List

Cupa facility list

Date of Government Version: 07/22/2019 Date Data Arrived at EDR: 07/23/2019 Date Made Active in Reports: 09/26/2019

Number of Days to Update: 65

Source: Lassen County Environmental Health

Telephone: 530-251-8528 Last EDR Contact: 10/17/2019

Next Scheduled EDR Contact: 02/03/2020 Data Release Frequency: Varies

#### LOS ANGELES COUNTY:

AOCONCERN: Key Areas of Concerns in Los Angeles County

San Gabriel Valley areas where VOC contamination is at or above the MCL as designated by region 9 EPA office. Date of Government Version: 3/30/2009 Exide Site area is a cleanup plan of lead-impacted soil surrounding the former

Exide Facility as designated by the DTSC. Date of Government Version: 7/17/2017

Date of Government Version: 03/30/2009 Date Data Arrived at EDR: 03/31/2009 Date Made Active in Reports: 10/23/2009

Number of Days to Update: 206

Source: N/A Telephone: N/A

Last EDR Contact: 09/12/2019

Next Scheduled EDR Contact: 12/30/2019 Data Release Frequency: No Update Planned

HMS LOS ANGELES: HMS: Street Number List

Industrial Waste and Underground Storage Tank Sites.

Date of Government Version: 07/09/2019 Date Data Arrived at EDR: 07/11/2019 Date Made Active in Reports: 09/20/2019

Number of Days to Update: 71

Source: Department of Public Works

Telephone: 626-458-3517 Last EDR Contact: 10/02/2019

Next Scheduled EDR Contact: 01/20/2020 Data Release Frequency: Semi-Annually

LF LOS ANGELES: List of Solid Waste Facilities Solid Waste Facilities in Los Angeles County.

> Date of Government Version: 07/15/2019 Date Data Arrived at EDR: 07/17/2019 Date Made Active in Reports: 09/26/2019

Number of Days to Update: 71

Source: La County Department of Public Works

Telephone: 818-458-5185 Last EDR Contact: 10/16/2019

Next Scheduled EDR Contact: 01/27/2020

Data Release Frequency: Varies

LF LOS ANGELES CITY: City of Los Angeles Landfills

Landfills owned and maintained by the City of Los Angeles.

Date of Government Version: 01/01/2019 Date Data Arrived at EDR: 01/15/2019 Date Made Active in Reports: 03/07/2019

Number of Days to Update: 51

Source: Engineering & Construction Division

Telephone: 213-473-7869 Last EDR Contact: 10/09/2019

Next Scheduled EDR Contact: 01/27/2020 Data Release Frequency: Varies

LOS ANGELES AST: Active & Inactive AST Inventory

A listing of active & inactive above ground petroleum storage tank site locations, located in the City of Los Angeles.

Date of Government Version: 06/01/2019 Date Data Arrived at EDR: 06/25/2019 Date Made Active in Reports: 08/22/2019

Number of Days to Update: 58

Source: Los Angeles Fire Department

Telephone: 213-978-3800 Last EDR Contact: 09/27/2019

Next Scheduled EDR Contact: 01/06/2020

Data Release Frequency: Varies

## LOS ANGELES CO LF METHANE: Methane Producing Landfills

This data was created on April 30, 2012 to represent known disposal sites in Los Angeles County that may produce and emanate methane gas. The shapefile contains disposal sites within Los Angeles County that once accepted degradable refuse material. Information used to create this data was extracted from a landfill survey performed by County Engineers (Major Waste System Map, 1973) as well as historical records from CalRecycle, Regional Water Quality Control Board, and Los Angeles County Department of Public Health

Date of Government Version: 04/30/2012 Date Data Arrived at EDR: 04/17/2019 Date Made Active in Reports: 05/29/2019

Telephone: 626-458-6973 Last EDR Contact: 10/18/2019

Next Scheduled EDR Contact: 01/27/2020 Data Release Frequency: No Update Planned

Source: Los Angeles County Department of Public Works

Number of Days to Update: 42

## LOS ANGELES HM: Active & Inactive Hazardous Materials Inventory

A listing of active & inactive hazardous materials facility locations, located in the City of Los Angeles.

Date of Government Version: 06/01/2019 Date Data Arrived at EDR: 06/25/2019 Date Made Active in Reports: 08/22/2019 Source: Los Angeles Fire Department Telephone: 213-978-3800 Last EDR Contact: 09/27/2019

Number of Days to Update: 58

Next Scheduled EDR Contact: 01/06/2020 Data Release Frequency: Varies

## LOS ANGELES UST: Active & Inactive UST Inventory

A listing of active & inactive underground storage tank site locations and underground storage tank historical sites, located in the City of Los Angeles.

Date of Government Version: 06/01/2019

Source: Los Angeles Fire Department

Date Data Arrived at EDR: 06/25/2019 Date Made Active in Reports: 08/22/2019 Telephone: 213-978-3800 Last EDR Contact: 06/25/2019

Number of Days to Update: 58

Next Scheduled EDR Contact: 10/07/2019 Data Release Frequency: Varies

## SITE MIT LOS ANGELES: Site Mitigation List

Industrial sites that have had some sort of spill or complaint.

Date of Government Version: 07/15/2019 Date Data Arrived at EDR: 07/17/2019 Date Made Active in Reports: 08/05/2019 Source: Community Health Services Telephone: 323-890-7806 Last EDR Contact: 10/18/2019

Number of Days to Update: 19

Next Scheduled EDR Contact: 01/27/2020 Data Release Frequency: Annually

## UST EL SEGUNDO: City of El Segundo Underground Storage Tank Underground storage tank sites located in El Segundo city.

Date of Government Version: 01/21/2017 Date Data Arrived at EDR: 04/19/2017 Date Made Active in Reports: 05/10/2017

Source: City of El Segundo Fire Department

Telephone: 310-524-2236 Last EDR Contact: 10/09/2019

Number of Days to Update: 21

Next Scheduled EDR Contact: 01/27/2020 Data Release Frequency: No Update Planned

## UST LONG BEACH: City of Long Beach Underground Storage Tank Underground storage tank sites located in the city of Long Beach.

Date of Government Version: 04/22/2019 Date Data Arrived at EDR: 04/23/2019 Date Made Active in Reports: 06/27/2019

Source: City of Long Beach Fire Department

Telephone: 562-570-2563 Last EDR Contact: 10/17/2019

Number of Days to Update: 65

Next Scheduled EDR Contact: 02/03/2020 Data Release Frequency: Varies

UST TORRANCE: City of Torrance Underground Storage Tank
Underground storage tank sites located in the city of Torrance.

Date of Government Version: 06/27/2019 Date Data Arrived at EDR: 07/30/2019 Date Made Active in Reports: 10/02/2019

Number of Days to Update: 64

Source: City of Torrance Fire Department

Telephone: 310-618-2973 Last EDR Contact: 10/17/2019

Next Scheduled EDR Contact: 02/03/2020 Data Release Frequency: Semi-Annually

#### MADERA COUNTY:

CUPA MADERA: CUPA Facility List

A listing of sites included in the county's Certified Unified Program Agency database. California's Secretary for Environmental Protection established the unified hazardous materials and hazardous waste regulatory program as required by chapter 6.11 of the California Health and Safety Code. The Unified Program consolidates the administration, permits, inspections, and enforcement activities.

Date of Government Version: 05/28/2019 Date Data Arrived at EDR: 05/30/2019 Date Made Active in Reports: 08/05/2019

Number of Days to Update: 67

Source: Madera County Environmental Health

Telephone: 559-675-7823 Last EDR Contact: 08/14/2019

Next Scheduled EDR Contact: 12/02/2019 Data Release Frequency: Varies

## MARIN COUNTY:

UST MARIN: Underground Storage Tank Sites Currently permitted USTs in Marin County.

> Date of Government Version: 09/26/2018 Date Data Arrived at EDR: 10/04/2018 Date Made Active in Reports: 11/02/2018

Number of Days to Update: 29

Source: Public Works Department Waste Management

Telephone: 415-473-6647 Last EDR Contact: 09/25/2019

Next Scheduled EDR Contact: 01/13/2020 Data Release Frequency: Semi-Annually

## MERCED COUNTY:

CUPA MERCED: CUPA Facility List CUPA facility list.

Date of Government Version: 05/29/2019 Date Data Arrived at EDR: 05/30/2019 Date Made Active in Reports: 07/22/2019

Number of Days to Update: 53

Source: Merced County Environmental Health

Telephone: 209-381-1094 Last EDR Contact: 08/14/2019

Next Scheduled EDR Contact: 12/02/2019 Data Release Frequency: Varies

## MONO COUNTY:

CUPA MONO: CUPA Facility List CUPA Facility List

> Date of Government Version: 05/23/2019 Date Data Arrived at EDR: 05/30/2019 Date Made Active in Reports: 07/22/2019

Number of Days to Update: 53

Source: Mono County Health Department

Telephone: 760-932-5580 Last EDR Contact: 08/21/2019

Next Scheduled EDR Contact: 12/09/2019 Data Release Frequency: Varies

#### MONTEREY COUNTY:

CUPA MONTEREY: CUPA Facility Listing

CUPA Program listing from the Environmental Health Division.

Date of Government Version: 07/25/2019 Date Data Arrived at EDR: 07/30/2019 Date Made Active in Reports: 09/30/2019

Number of Days to Update: 62

Source: Monterey County Health Department

Telephone: 831-796-1297 Last EDR Contact: 09/30/2019

Next Scheduled EDR Contact: 01/13/2020 Data Release Frequency: Varies

#### NAPA COUNTY:

LUST NAPA: Sites With Reported Contamination

A listing of leaking underground storage tank sites located in Napa county.

Date of Government Version: 01/09/2017 Date Data Arrived at EDR: 01/11/2017 Date Made Active in Reports: 03/02/2017

Number of Days to Update: 50

Source: Napa County Department of Environmental Management

Telephone: 707-253-4269 Last EDR Contact: 08/21/2019

Next Scheduled EDR Contact: 12/09/2019
Data Release Frequency: No Update Planned

UST NAPA: Closed and Operating Underground Storage Tank Sites Underground storage tank sites located in Napa county.

Date of Government Version: 02/21/2019 Date Data Arrived at EDR: 02/22/2019 Date Made Active in Reports: 03/08/2019

Number of Days to Update: 14

Source: Napa County Department of Environmental Management

Telephone: 707-253-4269 Last EDR Contact: 09/05/2019

Next Scheduled EDR Contact: 12/09/2019
Data Release Frequency: No Update Planned

## **NEVADA COUNTY:**

CUPA NEVADA: CUPA Facility List

CUPA facility list.

Date of Government Version: 07/23/2019 Date Data Arrived at EDR: 07/30/2019 Date Made Active in Reports: 10/02/2019

Number of Days to Update: 64

Source: Community Development Agency

Telephone: 530-265-1467 Last EDR Contact: 07/25/2019

Next Scheduled EDR Contact: 11/11/2019 Data Release Frequency: Varies

# ORANGE COUNTY:

IND\_SITE ORANGE: List of Industrial Site Cleanups

Petroleum and non-petroleum spills.

Date of Government Version: 07/10/2019 Date Data Arrived at EDR: 08/07/2019 Date Made Active in Reports: 10/09/2019

Number of Days to Update: 63

Source: Health Care Agency Telephone: 714-834-3446 Last EDR Contact: 08/05/2019

Next Scheduled EDR Contact: 11/18/2019 Data Release Frequency: Annually

LUST ORANGE: List of Underground Storage Tank Cleanups Orange County Underground Storage Tank Cleanups (LUST).

Date of Government Version: 07/10/2019 Date Data Arrived at EDR: 08/09/2019 Date Made Active in Reports: 10/09/2019

Number of Days to Update: 61

Source: Health Care Agency Telephone: 714-834-3446 Last EDR Contact: 08/05/2019

Next Scheduled EDR Contact: 11/18/2019 Data Release Frequency: Quarterly

UST ORANGE: List of Underground Storage Tank Facilities
Orange County Underground Storage Tank Facilities (UST).

Date of Government Version: 07/10/2019 Date Data Arrived at EDR: 08/06/2019 Date Made Active in Reports: 10/09/2019

Number of Days to Update: 64

Source: Health Care Agency Telephone: 714-834-3446 Last EDR Contact: 08/05/2019

Next Scheduled EDR Contact: 11/18/2019 Data Release Frequency: Quarterly

#### PLACER COUNTY:

MS PLACER: Master List of Facilities

List includes aboveground tanks, underground tanks and cleanup sites.

Date of Government Version: 06/03/2019 Date Data Arrived at EDR: 06/04/2019 Date Made Active in Reports: 08/12/2019

Number of Days to Update: 69

Telephone: 530-745-2363 Last EDR Contact: 08/28/2019

Next Scheduled EDR Contact: 12/16/2019 Data Release Frequency: Semi-Annually

Source: Placer County Health and Human Services

#### PLUMAS COUNTY:

CUPA PLUMAS: CUPA Facility List

Plumas County CUPA Program facilities.

Date of Government Version: 03/31/2019 Date Data Arrived at EDR: 04/23/2019 Date Made Active in Reports: 06/26/2019

Number of Days to Update: 64

Source: Plumas County Environmental Health

Telephone: 530-283-6355 Last EDR Contact: 10/17/2019

Next Scheduled EDR Contact: 02/03/2020

Data Release Frequency: Varies

#### RIVERSIDE COUNTY:

LUST RIVERSIDE: Listing of Underground Tank Cleanup Sites

Riverside County Underground Storage Tank Cleanup Sites (LUST).

Date of Government Version: 07/10/2019 Date Data Arrived at EDR: 07/11/2019 Date Made Active in Reports: 09/20/2019

Number of Days to Update: 71

Source: Department of Environmental Health

Telephone: 951-358-5055 Last EDR Contact: 09/16/2019

Next Scheduled EDR Contact: 12/30/2019 Data Release Frequency: Quarterly

UST RIVERSIDE: Underground Storage Tank Tank List

Underground storage tank sites located in Riverside county.

Date of Government Version: 07/10/2019 Date Data Arrived at EDR: 07/11/2019 Date Made Active in Reports: 09/23/2019

Number of Days to Update: 74

Source: Department of Environmental Health

Telephone: 951-358-5055 Last EDR Contact: 09/16/2019

Next Scheduled EDR Contact: 12/30/2019 Data Release Frequency: Quarterly

## SACRAMENTO COUNTY:

CS SACRAMENTO: Toxic Site Clean-Up List

List of sites where unauthorized releases of potentially hazardous materials have occurred.

Date of Government Version: 05/06/2019 Date Data Arrived at EDR: 06/28/2019 Date Made Active in Reports: 08/22/2019

Number of Days to Update: 55

Source: Sacramento County Environmental Management

Telephone: 916-875-8406 Last EDR Contact: 10/01/2019

Next Scheduled EDR Contact: 01/13/2020 Data Release Frequency: Quarterly

ML SACRAMENTO: Master Hazardous Materials Facility List

Any business that has hazardous materials on site - hazardous material storage sites, underground storage tanks, waste generators.

Date of Government Version: 05/06/2019 Date Data Arrived at EDR: 06/28/2019 Date Made Active in Reports: 09/13/2019

Number of Days to Update: 77

Source: Sacramento County Environmental Management

Telephone: 916-875-8406 Last EDR Contact: 10/01/2019

Next Scheduled EDR Contact: 01/13/2020 Data Release Frequency: Quarterly

SAN BENITO COUNTY:

CUPA SAN BENITO: CUPA Facility List

Cupa facility list

Date of Government Version: 07/16/2019 Date Data Arrived at EDR: 07/16/2019 Date Made Active in Reports: 09/24/2019

Number of Days to Update: 70

Source: San Benito County Environmental Health

Telephone: N/A

Last EDR Contact: 07/16/2019

Next Scheduled EDR Contact: 11/18/2019

Data Release Frequency: Varies

SAN BERNARDINO COUNTY:

PERMITS SAN BERNARDINO: Hazardous Material Permits

This listing includes underground storage tanks, medical waste handlers/generators, hazardous materials handlers, hazardous waste generators, and waste oil generators/handlers.

Date of Government Version: 05/31/2019 Date Data Arrived at EDR: 05/31/2019 Date Made Active in Reports: 07/22/2019

Number of Days to Update: 52

Source: San Bernardino County Fire Department Hazardous Materials Division

Telephone: 909-387-3041 Last EDR Contact: 08/05/2019

Next Scheduled EDR Contact: 11/18/2019
Data Release Frequency: Quarterly

SAN DIEGO COUNTY:

HMMD SAN DIEGO: Hazardous Materials Management Division Database

The database includes: HE58 - This report contains the business name, site address, business phone number, establishment 'H' permit number, type of permit, and the business status. HE17 - In addition to providing the same information provided in the HE58 listing, HE17 provides inspection dates, violations received by the establishment, hazardous waste generated, the quantity, method of storage, treatment/disposal of waste and the hauler, and information on underground storage tanks. Unauthorized Release List - Includes a summary of environmental contamination cases in San Diego County (underground tank cases, non-tank cases, groundwater contamination, and soil contamination are included.)

Date of Government Version: 06/04/2019 Date Data Arrived at EDR: 06/04/2019 Date Made Active in Reports: 08/08/2019

Number of Days to Update: 65

Source: Hazardous Materials Management Division

Telephone: 619-338-2268 Last EDR Contact: 09/04/2019

Next Scheduled EDR Contact: 12/16/2019 Data Release Frequency: Quarterly

LF SAN DIEGO: Solid Waste Facilities

San Diego County Solid Waste Facilities.

Date of Government Version: 04/18/2018 Date Data Arrived at EDR: 04/24/2018 Date Made Active in Reports: 06/19/2018

Number of Days to Update: 56

Source: Department of Health Services

Telephone: 619-338-2209 Last EDR Contact: 10/17/2019

Next Scheduled EDR Contact: 02/03/2020 Data Release Frequency: Varies

SAN DIEGO CO LOP: Local Oversight Program Listing

A listing of all LOP release sites that are or were under the County of San Diego's jurisdiction. Included are closed or transferred cases, open cases, and cases that did not have a case type indicated. The cases without a case type are mostly complaints; however, some of them could be LOP cases.

Date of Government Version: 07/16/2019 Date Data Arrived at EDR: 07/23/2019 Date Made Active in Reports: 09/30/2019

Number of Days to Update: 69

Source: Department of Environmental Health

Telephone: 858-505-6874 Last EDR Contact: 10/17/2019

Next Scheduled EDR Contact: 02/03/2020 Data Release Frequency: Varies

SAN DIEGO CO SAM: Environmental Case Listing

The listing contains all underground tank release cases and projects pertaining to properties contaminated with hazardous substances that are actively under review by the Site Assessment and Mitigation Program.

Date of Government Version: 03/23/2010 Date Data Arrived at EDR: 06/15/2010 Date Made Active in Reports: 07/09/2010

Number of Days to Update: 24

Source: San Diego County Department of Environmental Health

Telephone: 619-338-2371 Last EDR Contact: 08/28/2019

Next Scheduled EDR Contact: 12/16/2019
Data Release Frequency: No Update Planned

SAN FRANCISCO COUNTY:

LUST SAN FRANCISCO: Local Oversite Facilities

A listing of leaking underground storage tank sites located in San Francisco county.

Date of Government Version: 09/19/2008 Date Data Arrived at EDR: 09/19/2008 Date Made Active in Reports: 09/29/2008

Number of Days to Update: 10

Source: Department Of Public Health San Francisco County

Telephone: 415-252-3920 Last EDR Contact: 07/31/2019

Next Scheduled EDR Contact: 11/18/2019
Data Release Frequency: No Update Planned

UST SAN FRANCISCO: Underground Storage Tank Information

Underground storage tank sites located in San Francisco county.

Date of Government Version: 08/01/2019 Date Data Arrived at EDR: 08/02/2019 Date Made Active in Reports: 10/08/2019

Number of Days to Update: 67

Source: Department of Public Health

Telephone: 415-252-3920 Last EDR Contact: 07/31/2019

Next Scheduled EDR Contact: 11/18/2019 Data Release Frequency: Quarterly

SAN JOAQUIN COUNTY:

UST SAN JOAQUIN: San Joaquin Co. UST

A listing of underground storage tank locations in San Joaquin county.

Date of Government Version: 06/22/2018 Date Data Arrived at EDR: 06/26/2018 Date Made Active in Reports: 07/11/2018

Number of Days to Update: 15

Source: Environmental Health Department

Telephone: N/A

Last EDR Contact: 09/11/2019

Next Scheduled EDR Contact: 12/29/2019 Data Release Frequency: Semi-Annually

SAN LUIS OBISPO COUNTY:

CUPA SAN LUIS OBISPO: CUPA Facility List

Cupa Facility List.

Date of Government Version: 08/14/2019 Date Data Arrived at EDR: 08/20/2019 Date Made Active in Reports: 10/18/2019

Number of Days to Update: 59

Source: San Luis Obispo County Public Health Department

Telephone: 805-781-5596 Last EDR Contact: 08/14/2019

Next Scheduled EDR Contact: 12/02/2019 Data Release Frequency: Varies

#### SAN MATEO COUNTY:

BI SAN MATEO: Business Inventory

List includes Hazardous Materials Business Plan, hazardous waste generators, and underground storage tanks.

Date of Government Version: 08/06/2019 Date Data Arrived at EDR: 08/14/2019 Date Made Active in Reports: 08/15/2019

Number of Days to Update: 1

Source: San Mateo County Environmental Health Services Division

Telephone: 650-363-1921 Last EDR Contact: 09/09/2019

Next Scheduled EDR Contact: 12/23/2019 Data Release Frequency: Annually

LUST SAN MATEO: Fuel Leak List

A listing of leaking underground storage tank sites located in San Mateo county.

Date of Government Version: 03/29/2019 Date Data Arrived at EDR: 03/29/2019 Date Made Active in Reports: 05/29/2019

Number of Days to Update: 61

Source: San Mateo County Environmental Health Services Division

Telephone: 650-363-1921 Last EDR Contact: 09/05/2019

Next Scheduled EDR Contact: 12/23/2019 Data Release Frequency: Semi-Annually

## SANTA BARBARA COUNTY:

CUPA SANTA BARBARA: CUPA Facility Listing

CUPA Program Listing from the Environmental Health Services division.

Date of Government Version: 09/08/2011 Date Data Arrived at EDR: 09/09/2011 Date Made Active in Reports: 10/07/2011

Number of Days to Update: 28

Source: Santa Barbara County Public Health Department

Telephone: 805-686-8167 Last EDR Contact: 08/14/2019

Next Scheduled EDR Contact: 12/02/2019
Data Release Frequency: No Update Planned

## SANTA CLARA COUNTY:

CUPA SANTA CLARA: Cupa Facility List

Cupa facility list

Date of Government Version: 08/14/2019 Date Data Arrived at EDR: 08/20/2019 Date Made Active in Reports: 10/18/2019

Number of Days to Update: 59

Source: Department of Environmental Health

Telephone: 408-918-1973 Last EDR Contact: 08/14/2019

Next Scheduled EDR Contact: 12/02/2019 Data Release Frequency: Varies

HIST LUST SANTA CLARA: HIST LUST - Fuel Leak Site Activity Report

A listing of open and closed leaking underground storage tanks. This listing is no longer updated by the county.

Leaking underground storage tanks are now handled by the Department of Environmental Health.

Date of Government Version: 03/29/2005 Date Data Arrived at EDR: 03/30/2005 Date Made Active in Reports: 04/21/2005

Number of Days to Update: 22

Source: Santa Clara Valley Water District

Telephone: 408-265-2600 Last EDR Contact: 03/23/2009

Next Scheduled EDR Contact: 06/22/2009 Data Release Frequency: No Update Planned

LUST SANTA CLARA: LOP Listing

A listing of leaking underground storage tanks located in Santa Clara county.

Date of Government Version: 03/03/2014 Date Data Arrived at EDR: 03/05/2014 Date Made Active in Reports: 03/18/2014

Number of Days to Update: 13

Source: Department of Environmental Health

Telephone: 408-918-3417 Last EDR Contact: 08/21/2019

Next Scheduled EDR Contact: 12/09/2019 Data Release Frequency: No Update Planned

SAN JOSE HAZMAT: Hazardous Material Facilities

Hazardous material facilities, including underground storage tank sites.

Date of Government Version: 07/30/2019 Date Data Arrived at EDR: 08/02/2019 Date Made Active in Reports: 10/08/2019

Number of Days to Update: 67

Source: City of San Jose Fire Department

Telephone: 408-535-7694 Last EDR Contact: 07/31/2019

Next Scheduled EDR Contact: 11/18/2019 Data Release Frequency: Annually

SANTA CRUZ COUNTY:

CUPA SANTA CRUZ: CUPA Facility List

CUPA facility listing.

Date of Government Version: 01/21/2017 Date Data Arrived at EDR: 02/22/2017 Date Made Active in Reports: 05/23/2017

Number of Days to Update: 90

Source: Santa Cruz County Environmental Health

Telephone: 831-464-2761 Last EDR Contact: 08/14/2019

Next Scheduled EDR Contact: 12/02/2019 Data Release Frequency: Varies

SHASTA COUNTY:

CUPA SHASTA: CUPA Facility List

Cupa Facility List.

Date of Government Version: 06/15/2017 Date Data Arrived at EDR: 06/19/2017 Date Made Active in Reports: 08/09/2017

Number of Days to Update: 51

Source: Shasta County Department of Resource Management

Telephone: 530-225-5789 Last EDR Contact: 08/14/2019

Next Scheduled EDR Contact: 12/02/2019 Data Release Frequency: Varies

SOLANO COUNTY:

LUST SOLANO: Leaking Underground Storage Tanks

A listing of leaking underground storage tank sites located in Solano county.

Date of Government Version: 06/04/2019 Date Data Arrived at EDR: 06/06/2019 Date Made Active in Reports: 08/13/2019

Number of Days to Update: 68

Source: Solano County Department of Environmental Management

Telephone: 707-784-6770 Last EDR Contact: 08/28/2019

Next Scheduled EDR Contact: 12/16/2019 Data Release Frequency: Quarterly

UST SOLANO: Underground Storage Tanks

Underground storage tank sites located in Solano county.

Date of Government Version: 06/04/2019 Date Data Arrived at EDR: 06/06/2019 Date Made Active in Reports: 07/23/2019

Number of Days to Update: 47

Source: Solano County Department of Environmental Management

Telephone: 707-784-6770 Last EDR Contact: 08/28/2019

Next Scheduled EDR Contact: 12/16/2019 Data Release Frequency: Quarterly

SONOMA COUNTY:

CUPA SONOMA: Cupa Facility List

Cupa Facility list

Date of Government Version: 06/18/2019 Date Data Arrived at EDR: 06/25/2019 Date Made Active in Reports: 07/24/2019

Number of Days to Update: 29

Source: County of Sonoma Fire & Emergency Services Department

Telephone: 707-565-1174 Last EDR Contact: 10/17/2019

Next Scheduled EDR Contact: 01/06/2020 Data Release Frequency: Varies

LUST SONOMA: Leaking Underground Storage Tank Sites

A listing of leaking underground storage tank sites located in Sonoma county.

Date of Government Version: 07/02/2019 Date Data Arrived at EDR: 07/02/2019 Date Made Active in Reports: 09/20/2019

Number of Days to Update: 80

Source: Department of Health Services

Telephone: 707-565-6565 Last EDR Contact: 09/19/2019

Next Scheduled EDR Contact: 01/06/2020 Data Release Frequency: Quarterly

STANISLAUS COUNTY:

CUPA STANISLAUS: CUPA Facility List

Cupa facility list

Date of Government Version: 07/18/2019 Date Data Arrived at EDR: 07/18/2019 Date Made Active in Reports: 09/26/2019

Number of Days to Update: 70

Source: Stanislaus County Department of Ennvironmental Protection

Telephone: 209-525-6751 Last EDR Contact: 10/15/2019

Next Scheduled EDR Contact: 01/27/2020

Data Release Frequency: Varies

SUTTER COUNTY:

UST SUTTER: Underground Storage Tanks

Underground storage tank sites located in Sutter county.

Date of Government Version: 06/03/2019 Date Data Arrived at EDR: 06/04/2019 Date Made Active in Reports: 07/23/2019

Number of Days to Update: 49

Source: Sutter County Environmental Health Services

Telephone: 530-822-7500 Last EDR Contact: 08/28/2019

Next Scheduled EDR Contact: 12/16/2019 Data Release Frequency: Semi-Annually

TEHAMA COUNTY:

CUPA TEHAMA: CUPA Facility List

Cupa facilities

Date of Government Version: 05/20/2019 Date Data Arrived at EDR: 05/21/2019 Date Made Active in Reports: 07/18/2019

Number of Days to Update: 58

Source: Tehama County Department of Environmental Health

Telephone: 530-527-8020 Last EDR Contact: 07/31/2019

Next Scheduled EDR Contact: 11/18/2019 Data Release Frequency: Varies

TRINITY COUNTY:

CUPA TRINITY: CUPA Facility List

Cupa facility list

Date of Government Version: 07/19/2019 Date Data Arrived at EDR: 07/23/2019 Date Made Active in Reports: 09/26/2019

Number of Days to Update: 65

Source: Department of Toxic Substances Control

Telephone: 760-352-0381 Last EDR Contact: 10/17/2019

Next Scheduled EDR Contact: 02/03/2020

Data Release Frequency: Varies

## TULARE COUNTY:

CUPA TULARE: CUPA Facility List Cupa program facilities

> Date of Government Version: 08/12/2019 Date Data Arrived at EDR: 08/14/2019 Date Made Active in Reports: 10/17/2019

Number of Days to Update: 64

Source: Tulare County Environmental Health Services Division

Telephone: 559-624-7400 Last EDR Contact: 08/05/2019

Next Scheduled EDR Contact: 11/18/2019

Data Release Frequency: Varies

## TUOLUMNE COUNTY:

CUPA TUOLUMNE: CUPA Facility List

Cupa facility list

Date of Government Version: 04/23/2018 Date Data Arrived at EDR: 04/25/2018 Date Made Active in Reports: 06/25/2018

Number of Days to Update: 61

Source: Divison of Environmental Health

Telephone: 209-533-5633 Last EDR Contact: 10/17/2019

Next Scheduled EDR Contact: 02/03/2020

Data Release Frequency: Varies

# VENTURA COUNTY:

BWT VENTURA: Business Plan, Hazardous Waste Producers, and Operating Underground Tanks

The BWT list indicates by site address whether the Environmental Health Division has Business Plan (B), Waste

Producer (W), and/or Underground Tank (T) information.

Date of Government Version: 05/29/2019 Date Data Arrived at EDR: 07/29/2019 Date Made Active in Reports: 09/30/2019

Number of Days to Update: 63

Source: Ventura County Environmental Health Division

Telephone: 805-654-2813 Last EDR Contact: 10/21/2019

Next Scheduled EDR Contact: 02/03/2020 Data Release Frequency: Quarterly

#### LF VENTURA: Inventory of Illegal Abandoned and Inactive Sites

Ventura County Inventory of Closed, Illegal Abandoned, and Inactive Sites.

Date of Government Version: 12/01/2011 Date Data Arrived at EDR: 12/01/2011 Date Made Active in Reports: 01/19/2012

Number of Days to Update: 49

Source: Environmental Health Division

Telephone: 805-654-2813 Last EDR Contact: 09/25/2019

Next Scheduled EDR Contact: 01/13/2020 Data Release Frequency: No Update Planned

## LUST VENTURA: Listing of Underground Tank Cleanup Sites

Ventura County Underground Storage Tank Cleanup Sites (LUST).

Date of Government Version: 05/29/2008 Date Data Arrived at EDR: 06/24/2008 Date Made Active in Reports: 07/31/2008

Number of Days to Update: 37

Source: Environmental Health Division

Telephone: 805-654-2813 Last EDR Contact: 08/07/2019

Next Scheduled EDR Contact: 11/25/2019 Data Release Frequency: No Update Planned

MED WASTE VENTURA: Medical Waste Program List

To protect public health and safety and the environment from potential exposure to disease causing agents, the Environmental Health Division Medical Waste Program regulates the generation, handling, storage, treatment and disposal of medical waste throughout the County.

Date of Government Version: 05/29/2019 Date Data Arrived at EDR: 07/29/2019 Date Made Active in Reports: 09/30/2019

Number of Days to Update: 63

Source: Ventura County Resource Management Agency

Telephone: 805-654-2813 Last EDR Contact: 10/21/2019

Next Scheduled EDR Contact: 02/03/2020 Data Release Frequency: Quarterly

UST VENTURA: Underground Tank Closed Sites List

Ventura County Operating Underground Storage Tank Sites (UST)/Underground Tank Closed Sites List.

Date of Government Version: 06/10/2019 Date Data Arrived at EDR: 06/12/2019 Date Made Active in Reports: 07/24/2019

Number of Days to Update: 42

Source: Environmental Health Division

Telephone: 805-654-2813 Last EDR Contact: 09/09/2019

Next Scheduled EDR Contact: 12/23/2019 Data Release Frequency: Quarterly

## YOLO COUNTY:

UST YOLO: Underground Storage Tank Comprehensive Facility Report Underground storage tank sites located in Yolo county.

Date of Government Version: 06/26/2019 Date Data Arrived at EDR: 06/28/2019 Date Made Active in Reports: 07/31/2019

Number of Days to Update: 33

Source: Yolo County Department of Health

Telephone: 530-666-8646 Last EDR Contact: 09/25/2019

Next Scheduled EDR Contact: 01/13/2020 Data Release Frequency: Annually

## YUBA COUNTY:

CUPA YUBA: CUPA Facility List

CUPA facility listing for Yuba County.

Date of Government Version: 07/26/2019 Date Data Arrived at EDR: 07/31/2019 Date Made Active in Reports: 10/08/2019

Number of Days to Update: 69

Source: Yuba County Environmental Health Department

Telephone: 530-749-7523 Last EDR Contact: 07/25/2019

Next Scheduled EDR Contact: 11/11/2019

Data Release Frequency: Varies

## OTHER DATABASE(S)

Depending on the geographic area covered by this report, the data provided in these specialty databases may or may not be complete. For example, the existence of wetlands information data in a specific report does not mean that all wetlands in the area covered by the report are included. Moreover, the absence of any reported wetlands information does not necessarily mean that wetlands do not exist in the area covered by the report.

CT MANIFEST: Hazardous Waste Manifest Data

Facility and manifest data. Manifest is a document that lists and tracks hazardous waste from the generator through transporters to a tsd facility.

Date of Government Version: 05/14/2019 Date Data Arrived at EDR: 05/14/2019 Date Made Active in Reports: 08/05/2019

Number of Days to Update: 83

Source: Department of Energy & Environmental Protection

Telephone: 860-424-3375 Last EDR Contact: 08/07/2019

Next Scheduled EDR Contact: 11/25/2019
Data Release Frequency: No Update Planned

NJ MANIFEST: Manifest Information

Hazardous waste manifest information.

Date of Government Version: 12/31/2018 Date Data Arrived at EDR: 04/10/2019 Date Made Active in Reports: 05/16/2019

Number of Days to Update: 36

Source: Department of Environmental Protection

Telephone: N/A

Last EDR Contact: 10/02/2019

Next Scheduled EDR Contact: 01/20/2020 Data Release Frequency: Annually

NY MANIFEST: Facility and Manifest Data

Manifest is a document that lists and tracks hazardous waste from the generator through transporters to a TSD

facility.

Date of Government Version: 01/01/2019 Date Data Arrived at EDR: 05/01/2019 Date Made Active in Reports: 06/21/2019

Number of Days to Update: 51

Source: Department of Environmental Conservation

Telephone: 518-402-8651 Last EDR Contact: 07/29/2019

Next Scheduled EDR Contact: 11/11/2019 Data Release Frequency: Quarterly

PA MANIFEST: Manifest Information

Hazardous waste manifest information.

Date of Government Version: 06/30/2018 Date Data Arrived at EDR: 07/19/2019 Date Made Active in Reports: 09/10/2019

Number of Days to Update: 53

Source: Department of Environmental Protection

Telephone: 717-783-8990 Last EDR Contact: 10/09/2019

Next Scheduled EDR Contact: 12/07/2020 Data Release Frequency: Annually

RI MANIFEST: Manifest information
Hazardous waste manifest information

Date of Government Version: 12/31/2017 Date Data Arrived at EDR: 02/23/2018 Date Made Active in Reports: 04/09/2018

Number of Days to Update: 45

Source: Department of Environmental Management

Telephone: 401-222-2797 Last EDR Contact: 08/16/2019

Next Scheduled EDR Contact: 12/02/2019 Data Release Frequency: Annually

WI MANIFEST: Manifest Information
Hazardous waste manifest information.

Date of Government Version: 05/31/2018 Date Data Arrived at EDR: 06/19/2019 Date Made Active in Reports: 09/03/2019

Number of Days to Update: 76

Source: Department of Natural Resources Telephone: N/A

Last EDR Contact: 09/06/2019

Next Scheduled EDR Contact: 12/23/2019 Data Release Frequency: Annually

## Oil/Gas Pipelines

Source: Endeavor Business Media

Petroleum Bundle (Crude Oil, Refined Products, Petrochemicals, Gas Liquids (LPG/NGL), and Specialty Gases (Miscellaneous)) N = Natural Gas Bundle (Natural Gas, Gas Liquids (LPG/NGL), and Specialty Gases (Miscellaneous)). This map includes information copyrighted by Endeavor Business Media. This information is provided on a best effort basis and Endeavor Business Media does not guarantee its accuracy nor warrant its fitness for any particular purpose. Such information has been reprinted with the permission of Endeavor Business Media.

Electric Power Transmission Line Data

Source: Endeavor Business Media

This map includes information copyrighted by Endeavor Business Media. This information is provided on a best effort basis and Endeavor Business Media does not guarantee its accuracy nor warrant its fitness for any particular purpose. Such information has been reprinted with the permission of Endeavor Business Media.

Sensitive Receptors: There are individuals deemed sensitive receptors due to their fragile immune systems and special sensitivity to environmental discharges. These sensitive receptors typically include the elderly, the sick, and children. While the location of all sensitive receptors cannot be determined, EDR indicates those buildings and facilities - schools, daycares, hospitals, medical centers, and nursing homes - where individuals who are sensitive receptors are likely to be located.

#### AHA Hospitals:

Source: American Hospital Association, Inc.

Telephone: 312-280-5991

The database includes a listing of hospitals based on the American Hospital Association's annual survey of hospitals.

Medical Centers: Provider of Services Listing

Source: Centers for Medicare & Medicaid Services

Telephone: 410-786-3000

A listing of hospitals with Medicare provider number, produced by Centers of Medicare & Medicaid Services,

a federal agency within the U.S. Department of Health and Human Services.

#### **Nursing Homes**

Source: National Institutes of Health

Telephone: 301-594-6248

Information on Medicare and Medicaid certified nursing homes in the United States.

#### **Public Schools**

Source: National Center for Education Statistics

Telephone: 202-502-7300

The National Center for Education Statistics' primary database on elementary

and secondary public education in the United States. It is a comprehensive, annual, national statistical database of all public elementary and secondary schools and school districts, which contains data that are comparable across all states.

#### Private Schools

Source: National Center for Education Statistics

Telephone: 202-502-7300

The National Center for Education Statistics' primary database on private school locations in the United States.

Daycare Centers: Licensed Facilities Source: Department of Social Services

Telephone: 916-657-4041

Flood Zone Data: This data was obtained from the Federal Emergency Management Agency (FEMA). It depicts 100-year and 500-year flood zones as defined by FEMA. It includes the National Flood Hazard Layer (NFHL) which incorporates Flood Insurance Rate Map (FIRM) data and Q3 data from FEMA in areas not covered by NFHL.

Source: FEMA

Telephone: 877-336-2627

Date of Government Version: 2003, 2015

NWI: National Wetlands Inventory. This data, available in select counties across the country, was obtained by EDR in 2002, 2005 and 2010 from the U.S. Fish and Wildlife Service.

State Wetlands Data: Wetland Inventory

Source: Department of Fish and Wildlife

Telephone: 916-445-0411

Current USGS 7.5 Minute Topographic Map Source: U.S. Geological Survey

## STREET AND ADDRESS INFORMATION

© 2015 TomTom North America, Inc. All rights reserved. This material is proprietary and the subject of copyright protection and other intellectual property rights owned by or licensed to Tele Atlas North America, Inc. The use of this material is subject to the terms of a license agreement. You will be held liable for any unauthorized copying or disclosure of this material.

# **GEOCHECK®-PHYSICAL SETTING SOURCE ADDENDUM**

## **TARGET PROPERTY ADDRESS**

3917 LONG BEACH BOULEVARD 3917 LONG BEACH BOULEVARD LONG BEACH, CA 90807

## **TARGET PROPERTY COORDINATES**

Latitude (North): 33.829696 - 33° 49′ 46.91″ Longitude (West): 118.189652 - 118° 11′ 22.75″

Universal Tranverse Mercator: Zone 11 UTM X (Meters): 389914.0 UTM Y (Meters): 3743715.8

Elevation: 111 ft. above sea level

## **USGS TOPOGRAPHIC MAP**

Target Property Map: 5652670 LONG BEACH, CA

Version Date: 2012

EDR's GeoCheck Physical Setting Source Addendum is provided to assist the environmental professional in forming an opinion about the impact of potential contaminant migration.

Assessment of the impact of contaminant migration generally has two principle investigative components:

- 1. Groundwater flow direction, and
- 2. Groundwater flow velocity.

Groundwater flow direction may be impacted by surface topography, hydrology, hydrogeology, characteristics of the soil, and nearby wells. Groundwater flow velocity is generally impacted by the nature of the geologic strata.

# **GROUNDWATER FLOW DIRECTION INFORMATION**

Groundwater flow direction for a particular site is best determined by a qualified environmental professional using site-specific well data. If such data is not reasonably ascertainable, it may be necessary to rely on other sources of information, such as surface topographic information, hydrologic information, hydrogeologic data collected on nearby properties, and regional groundwater flow information (from deep aquifers).

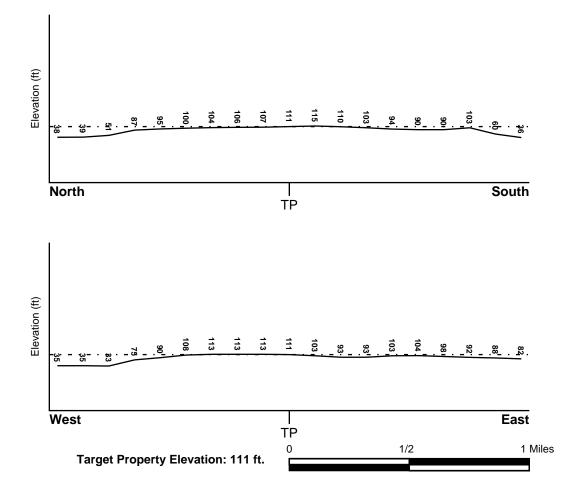
## **TOPOGRAPHIC INFORMATION**

Surface topography may be indicative of the direction of surficial groundwater flow. This information can be used to assist the environmental professional in forming an opinion about the impact of nearby contaminated properties or, should contamination exist on the target property, what downgradient sites might be impacted.

## TARGET PROPERTY TOPOGRAPHY

General Topographic Gradient: General East

#### SURROUNDING TOPOGRAPHY: ELEVATION PROFILES



Source: Topography has been determined from the USGS 7.5' Digital Elevation Model and should be evaluated on a relative (not an absolute) basis. Relative elevation information between sites of close proximity should be field verified.

## HYDROLOGIC INFORMATION

Surface water can act as a hydrologic barrier to groundwater flow. Such hydrologic information can be used to assist the environmental professional in forming an opinion about the impact of nearby contaminated properties or, should contamination exist on the target property, what downgradient sites might be impacted.

Refer to the Physical Setting Source Map following this summary for hydrologic information (major waterways and bodies of water).

## **FEMA FLOOD ZONE**

Flood Plain Panel at Target Property FEMA Source Type

06037C1955F FEMA FIRM Flood data

Additional Panels in search area: FEMA Source Type

06037C1960F FEMA FIRM Flood data

**NATIONAL WETLAND INVENTORY** 

NWI Quad at Target Property Data Coverage

NORTH LONG BEACH (OE) YES - refer to the Overview Map and Detail Map

## HYDROGEOLOGIC INFORMATION

Hydrogeologic information obtained by installation of wells on a specific site can often be an indicator of groundwater flow direction in the immediate area. Such hydrogeologic information can be used to assist the environmental professional in forming an opinion about the impact of nearby contaminated properties or, should contamination exist on the target property, what downgradient sites might be impacted.

## Site-Specific Hydrogeological Data\*:

Search Radius: 1.25 miles Status: Not found

## **AQUIFLOW®**

Search Radius: 1.000 Mile.

EDR has developed the AQUIFLOW Information System to provide data on the general direction of groundwater flow at specific points. EDR has reviewed reports submitted by environmental professionals to regulatory authorities at select sites and has extracted the date of the report, groundwater flow direction as determined hydrogeologically, and the depth to water table.

LOCATION GENERAL DIRECTION

MAP ID FROM TP GROUNDWATER FLOW

Not Reported

# GROUNDWATER FLOW VELOCITY INFORMATION

Groundwater flow velocity information for a particular site is best determined by a qualified environmental professional using site specific geologic and soil strata data. If such data are not reasonably ascertainable, it may be necessary to rely on other sources of information, including geologic age identification, rock stratigraphic unit and soil characteristics data collected on nearby properties and regional soil information. In general, contaminant plumes move more quickly through sandy-gravelly types of soils than silty-clayey types of soils.

## **GEOLOGIC INFORMATION IN GENERAL AREA OF TARGET PROPERTY**

Geologic information can be used by the environmental professional in forming an opinion about the relative speed at which contaminant migration may be occurring.

#### **ROCK STRATIGRAPHIC UNIT**

#### **GEOLOGIC AGE IDENTIFICATION**

Era: Cenozoic Category: Stratifed Sequence

System: Quaternary Series: Quaternary

Code: Q (decoded above as Era, System & Series)

Geologic Age and Rock Stratigraphic Unit Source: P.G. Schruben, R.E. Arndt and W.J. Bawiec, Geology of the Conterminous U.S. at 1:2,500,000 Scale - a digital representation of the 1974 P.B. King and H.M. Beikman Map, USGS Digital Data Series DDS - 11 (1994).

## DOMINANT SOIL COMPOSITION IN GENERAL AREA OF TARGET PROPERTY

The U.S. Department of Agriculture's (USDA) Soil Conservation Service (SCS) leads the National Cooperative Soil Survey (NCSS) and is responsible for collecting, storing, maintaining and distributing soil survey information for privately owned lands in the United States. A soil map in a soil survey is a representation of soil patterns in a landscape. Soil maps for STATSGO are compiled by generalizing more detailed (SSURGO) soil survey maps. The following information is based on Soil Conservation Service STATSGO data.

Soil Component Name: URBAN LAND

Soil Surface Texture: variable

Hydrologic Group: Not reported

Soil Drainage Class: Not reported

Hydric Status: Soil does not meet the requirements for a hydric soil.

Corrosion Potential - Uncoated Steel: Not Reported

Depth to Bedrock Min: > 10 inches

Depth to Bedrock Max: > 10 inches

Soil Layer Information							
	Bou	ndary		Classif	ication		
Layer	Upper	Lower	Soil Texture Class	AASHTO Group	Unified Soil	Permeability Rate (in/hr)	Soil Reaction (pH)
1	0 inches	6 inches	variable	Not reported	Not reported	Max: 0.00 Min: 0.00	Max: 0.00 Min: 0.00

## OTHER SOIL TYPES IN AREA

Based on Soil Conservation Service STATSGO data, the following additional subordinant soil types may appear within the general area of target property.

Soil Surface Textures: loam

clay silt loam loamy sand sandy loam fine sand clay loam

gravelly - sandy loam

coarse sand gravelly - sand

sand

Surficial Soil Types: loam

clay silt loam loamy sand sandy loam fine sand clay loam

gravelly - sandy loam coarse sand

gravelly - sand

sand

Shallow Soil Types: fine sandy loam

gravelly - loam

sand silty clay

Deeper Soil Types: stratified

clay loam silty clay loam gravelly - sandy loam

coarse sand

sand

weathered bedrock very fine sandy loam

# **LOCAL / REGIONAL WATER AGENCY RECORDS**

EDR Local/Regional Water Agency records provide water well information to assist the environmental professional in assessing sources that may impact ground water flow direction, and in forming an opinion about the impact of contaminant migration on nearby drinking water wells.

## WELL SEARCH DISTANCE INFORMATION

DATABASE SEARCH DISTANCE (miles)

Federal USGS 1.000

Federal FRDS PWS Nearest PWS within 1 mile

State Database 1.000

## FEDERAL USGS WELL INFORMATION

LOCATION

LOCATION

MAP ID WELL ID FROM TP

No Wells Found

# FEDERAL FRDS PUBLIC WATER SUPPLY SYSTEM INFORMATION

LOCATION MAP ID WELL ID FROM TP

1 CA3600767 1/8 - 1/4 Mile ESE

Note: PWS System location is not always the same as well location.

## STATE DATABASE WELL INFORMATION

LOCATION MAP ID WELL ID FROM TP

No Wells Found

# OTHER STATE DATABASE INFORMATION

MAP ID	WELL ID	FROM TP
1	CAOG13000131565	1/8 - 1/4 Mile SW
2	CAOG13000131584	1/8 - 1/4 Mile SE
A3	CAOG13000132230	1/8 - 1/4 Mile WSW
B4	CAOG13000130891	1/4 - 1/2 Mile SSW
A5	CAOG13000131339	1/4 - 1/2 Mile WSW
C6	CAOG13000132231	1/4 - 1/2 Mile SW
A7	CAOG13000133398	1/4 - 1/2 Mile SW
A8	CAOG13000130889	1/4 - 1/2 Mile WSW
C9	CAOG13000131797	1/4 - 1/2 Mile SW
B10	CAOG13000131911	1/4 - 1/2 Mile SSW
C11	CAOG13000131796	1/4 - 1/2 Mile SW
C12	CAOG13000131295	1/4 - 1/2 Mile SW
D13	CAOG13000130885	1/4 - 1/2 Mile WSW
B14	CAOG13000131711	1/4 - 1/2 Mile SSW

		LOCATION
MAP ID	WELL ID	FROM TP
C15	CAOG13000132984	1/4 - 1/2 Mile SSW
C16	CAOG13000133084	1/4 - 1/2 Mile SW
B17	CAOG13000132836	1/4 - 1/2 Mile SSW
C18	CAOG13000132181	1/4 - 1/2 Mile SW
C19	CAOG13000131401	1/4 - 1/2 Mile SW
E20	CAOG13000132018	1/4 - 1/2 Mile SSW
B21	CAOG13000131051	1/4 - 1/2 Mile SSW
E22	CAOG13000132598	1/4 - 1/2 Mile SSW
C23	CAOG13000131316	1/4 - 1/2 Mile SW
B24	CAOG13000131645	1/4 - 1/2 Mile SSW
F25	CAOG13000132250	1/4 - 1/2 Mile South
G26	CAOG13000132209	1/4 - 1/2 Mile WSW
B27	CAOG13000132249	1/4 - 1/2 Mile South
C28	CAOG13000132095	1/4 - 1/2 Mile SW
C29	CAOG13000132284	1/4 - 1/2 Mile SW
F30	CAOG13000131794	1/4 - 1/2 Mile South
E31	CAOG13000131167	1/4 - 1/2 Mile SSW
G32	CAOG13000132573	1/4 - 1/2 Mile WSW
E33	CAOG13000132110	1/4 - 1/2 Mile SSW
B34	CAOG13000131405	1/4 - 1/2 Mile SSW
D35	CAOG13000133414	1/4 - 1/2 Mile WSW
B36	CAOG13000131561	1/4 - 1/2 Mile SSW
G37	CAOG13000131196	1/4 - 1/2 Mile SW
C38	CAOG13000131338	1/4 - 1/2 Mile SW
F39	CAOG13000131049	1/4 - 1/2 Mile South
E40	CAOG13000132208	1/4 - 1/2 Mile SSW
G41	CAOG13000132894	1/4 - 1/2 Mile WSW
F42	CAOG13000131094	1/4 - 1/2 Mile South
F43	CAOG13000131792	1/4 - 1/2 Mile South
E44	CAOG13000130887	1/4 - 1/2 Mile SSW
C45	CAOG13000132187	1/4 - 1/2 Mile SW
F46	CAOG13000131793	1/4 - 1/2 Mile South
H47	CAOG13000131407	1/4 - 1/2 Mile SSW
F48	CAOG13000132822	1/4 - 1/2 Mile South
E49	CAOG13000131333	1/4 - 1/2 Mile SW
150	CAOG13000130737	1/4 - 1/2 Mile SW
E51	CAOG13000131096	1/4 - 1/2 Mile SSW
E52	CAOG13000132983	1/4 - 1/2 Mile SSW
H53	CAOG13000133081	1/4 - 1/2 Mile South
H54	CAOG13000131337	1/4 - 1/2 Mile SSW
G55	CAOG13000132186	1/4 - 1/2 Mile SW
F56	CAOG13000132155	1/4 - 1/2 Mile South
H57	CAOG13000131317	1/4 - 1/2 Mile SSW
158	CAOG13000131564	1/4 - 1/2 Mile SW
J59	CAOG13000130888	1/4 - 1/2 Mile WSW
160	CAOG13000130741	1/4 - 1/2 Mile SW
H61	CAOG13000131303	1/4 - 1/2 Mile SSW
E62	CAOG13000131340	1/4 - 1/2 Mile SSW
163	CAOG13000131549	1/4 - 1/2 Mile SW
H64	CAOG13000131343	1/4 - 1/2 Mile SSW
H65	CAOG13000132982	1/4 - 1/2 Mile SSW
H66	CAOG13000132302 CAOG13000131403	1/4 - 1/2 Mile SSW
G67	CAOG13000131403 CAOG13000132188	1/4 - 1/2 Mile WSW
68	CAOG130000132188 CAOG13000005549	1/4 - 1/2 Mile W3W
K69	CAOG13000003349 CAOG13000132840	1/4 - 1/2 Mile North
170	CAOG13000132640 CAOG13000131676	1/4 - 1/2 Mile South
110	CACG 13000 13 1070	1/4 - 1/2 WIIIE 3W

		LOCATION
MAP ID	WELL ID	FROM TP
K71	CAOG13000131566	1/4 - 1/2 Mile South
H72	CAOG13000131445	1/4 - 1/2 Mile South
H73	CAOG13000132030	1/4 - 1/2 Mile SSW
K74	CAOG13000130762	1/4 - 1/2 Mile South
175	CAOG13000130883	1/4 - 1/2 Mile SW
H76	CAOG13000131655	1/4 - 1/2 Mile SSW
K77	CAOG13000133090	1/4 - 1/2 Mile South
L78	CAOG13000131930	1/4 - 1/2 Mile SSW
K79	CAOG13000131016	1/4 - 1/2 Mile South
M80	CAOG13000133204	1/4 - 1/2 Mile SW
H81	CAOG13000132626	1/4 - 1/2 Mile SSW
L82	CAOG13000132289	1/4 - 1/2 Mile SSW
K83	CAOG13000130884	1/4 - 1/2 Mile South
H84	CAOG13000132338	1/4 - 1/2 Mile South
I85	CAOG13000130740	1/4 - 1/2 Mile SW
K86	CAOG13000131795	1/4 - 1/2 Mile South
H87	CAOG13000130901	1/4 - 1/2 Mile SSW
M88	CAOG13000131415	1/4 - 1/2 Mile SW
K89	CAOG13000133419	1/4 - 1/2 Mile South
N90	CAOG13000132329	1/4 - 1/2 Mile South
O91	CAOG13000131560	1/4 - 1/2 Mile SSE
K92	CAOG13000132572	1/4 - 1/2 Mile South
J93	CAOG13000133166	1/4 - 1/2 Mile WSW
K94	CAOG13000132586	1/4 - 1/2 Mile SSE
M95	CAOG13000133408	1/4 - 1/2 Mile SW
N96	CAOG13000133428	1/4 - 1/2 Mile South
K97	CAOG13000131788	1/4 - 1/2 Mile SSE
M98	CAOG13000132025 CAOG13000131181	1/4 - 1/2 Mile SW 1/4 - 1/2 Mile South
K99 N100	CAOG13000131181 CAOG13000132339	1/4 - 1/2 Mile SSW
K101	CAOG13000132339 CAOG13000130854	1/4 - 1/2 Mile SSE
K101 K102	CAOG13000130834 CAOG130001333317	1/4 - 1/2 Mile South
J103	CAOG13000133317 CAOG13000131411	1/4 - 1/2 Mile WSW
L104	CAOG13000131411	1/4 - 1/2 Mile SSW
P105	CAOG13000132027	1/4 - 1/2 Mile SW
N106	CAOG13000131851	1/4 - 1/2 Mile South
Q107	CAOG13000130787	1/4 - 1/2 Mile SSW
N108	CAOG13000131421	1/4 - 1/2 Mile South
K109	CAOG13000131432	1/4 - 1/2 Mile South
L110	CAOG13000132837	1/4 - 1/2 Mile SW
L111	CAOG13000132624	1/4 - 1/2 Mile SSW
K112	CAOG13000131404	1/4 - 1/2 Mile South
K113	CAOG13000132091	1/4 - 1/2 Mile South
L114	CAOG13000131226	1/4 - 1/2 Mile SW
115	CAOG13000130890	1/4 - 1/2 Mile WSW
O116	CAOG13000131606	1/4 - 1/2 Mile SSE
M117	CAOG13000130886	1/4 - 1/2 Mile SW
K118	CAOG13000131997	1/4 - 1/2 Mile South
O119	CAOG13000133356	1/4 - 1/2 Mile SSE
L120	CAOG13000132628	1/4 - 1/2 Mile SSW
L121	CAOG13000132285	1/4 - 1/2 Mile SSW
P122	CAOG13000131553	1/4 - 1/2 Mile SW
N123	CAOG13000132773	1/4 - 1/2 Mile South
N124	CAOG13000132001	1/4 - 1/2 Mile South
K125	CAOG13000131798	1/4 - 1/2 Mile South
M126	CAOG13000132874	1/4 - 1/2 Mile SW

TATE OLD GAO WELL IN GRAINANGE			
		LOCATION	
MAP ID	WELL ID	FROM TP	
Q127	CAOG13000131026	1/4 - 1/2 Mile SSW	
O128	CAOG13000131888	1/4 - 1/2 Mile SSE	
P129	CAOG13000131416	1/4 - 1/2 Mile SW	
L130	CAOG13000132579	1/4 - 1/2 Mile SSW	
131	CAOG13000132879	1/4 - 1/2 Mile West	
N132	CAOG13000133427	1/4 - 1/2 Mile South	
R133	CAOG13000131180	1/4 - 1/2 Mile South	
R134	CAOG13000132190	1/4 - 1/2 Mile South	
Q135	CAOG13000132820	1/4 - 1/2 Mile SSW	
P136	CAOG13000130790	1/4 - 1/2 Mile SW	
N137	CAOG13000131304	1/4 - 1/2 Mile SSW	
N138	CAOG13000131408	1/4 - 1/2 Mile South	
R139	CAOG13000133328	1/4 - 1/2 Mile South	
O140	CAOG13000132841	1/4 - 1/2 Mile SSE	
P141	CAOG13000132164	1/4 - 1/2 Mile SW	
P142	CAOG13000131275	1/4 - 1/2 Mile SW	
Q143	CAOG13000131029	1/4 - 1/2 Mile SSW	
S144	CAOG13000131979	1/4 - 1/2 Mile SW	
Q145	CAOG13000132625	1/4 - 1/2 Mile SSW 1/4 - 1/2 Mile South	
R146 Q147	CAOG13000131492 CAOG13000131465	1/4 - 1/2 Mile SSW	
P148	CAOG13000131463 CAOG13000131910	1/2 - 1 Mile SW	
R149	CAOG13000131910 CAOG13000131227	1/2 - 1 Mile Svv	
R150	CAOG13000131227 CAOG13000132183	1/2 - 1 Mile South	
T151	CAOG13000132163	1/2 - 1 Mile SSE	
Q152	CAOG13000131722	1/2 - 1 Mile SSW	
U153	CAOG13000132295	1/2 - 1 Mile South	
R154	CAOG13000130959	1/2 - 1 Mile South	
R155	CAOG13000133421	1/2 - 1 Mile South	
V156	CAOG13000132947	1/2 - 1 Mile SSW	
R157	CAOG13000132597	1/2 - 1 Mile South	
U158	CAOG13000131993	1/2 - 1 Mile South	
S159	CAOG13000131980	1/2 - 1 Mile SW	
Q160	CAOG13000131420	1/2 - 1 Mile SSW	
S161	CAOG13000131580	1/2 - 1 Mile SW	
T162	CAOG13000132819	1/2 - 1 Mile SSE	
P163	CAOG13000130828	1/2 - 1 Mile SW	
R164	CAOG13000131493	1/2 - 1 Mile South	
U165	CAOG13000131354	1/2 - 1 Mile SSW	
V166	CAOG13000132978	1/2 - 1 Mile SSW	
R167	CAOG13000132821	1/2 - 1 Mile South	
V168	CAOG13000130897	1/2 - 1 Mile SSW	
T169	CAOG13000131183	1/2 - 1 Mile SSE	
W170	CAOG13000131274	1/2 - 1 Mile SW	
W171 R172	CAOG13000130894	1/2 - 1 Mile SW	
	CAOG13000131292	1/2 - 1 Mile SSE 1/2 - 1 Mile SSW	
U173 S174	CAOG13000131419 CAOG13000132337	1/2 - 1 Mile SSW	
S174 S175	CAOG13000132337 CAOG13000131702	1/2 - 1 Mile SW	
V176	CAOG13000131702 CAOG13000131005	1/2 - 1 Mile SW	
S177	CAOG13000131701	1/2 - 1 Mile SW	
V178	CAOG13000131701	1/2 - 1 Mile SSW	
U179	CAOG13000131050	1/2 - 1 Mile SSW	
S180	CAOG13000130908	1/2 - 1 Mile SSW	
X181	CAOG13000133083	1/2 - 1 Mile South	
U182	CAOG13000132026	1/2 - 1 Mile South	

MAP ID	WELL ID	LOCATION FROM TP
U183	CAOG13000131278	1/2 - 1 Mile SSW
R184	CAOG13000131827	1/2 - 1 Mile South
T185	CAOG13000132225	1/2 - 1 Mile SSE
X186	CAOG13000130930	1/2 - 1 Mile South
T187	CAOG13000132034	1/2 - 1 Mile SSE
X188	CAOG13000130957	1/2 - 1 Mile South
189	CAOG13000005735	1/2 - 1 Mile East
Y190	CAOG13000131591	1/2 - 1 Mile SSE
U191	CAOG13000132990	1/2 - 1 Mile South
T192	CAOG13000130960	1/2 - 1 Mile SSE
X193	CAOG13000130958	1/2 - 1 Mile South
Z194	CAOG13000132206	1/2 - 1 Mile SSW
T195	CAOG13000131978	1/2 - 1 Mile SSE
X196	CAOG13000131889	1/2 - 1 Mile South
X197	CAOG13000131829	1/2 - 1 Mile South
Z198	CAOG13000131597	1/2 - 1 Mile SSW
AA199	CAOG13000131556	1/2 - 1 Mile SSW
W200	CAOG13000132124	1/2 - 1 Mile SW
AB201	CAOG13000133278	1/2 - 1 Mile South
X202	CAOG13000133104	1/2 - 1 Mile South
AA203	CAOG13000132121	1/2 - 1 Mile SW
T204	CAOG13000130791	1/2 - 1 Mile SSE
AB205	CAOG13000132090	1/2 - 1 Mile SSE
AB206	CAOG13000130808	1/2 - 1 Mile South
T207	CAOG13000132880	1/2 - 1 Mile SSE
X208	CAOG13000131310	1/2 - 1 Mile South
X209	CAOG13000132024	1/2 - 1 Mile South
X210	CAOG13000132860	1/2 - 1 Mile South
U211	CAOG13000131277	1/2 - 1 Mile South
Z212	CAOG13000131279	1/2 - 1 Mile SSW
AB213	CAOG13000131693	1/2 - 1 Mile SSE
Y214	CAOG13000132237	1/2 - 1 Mile SSE
Z215	CAOG13000133333	1/2 - 1 Mile SSW
X216 X217	CAOG13000130802 CAOG13000131692	1/2 - 1 Mile South 1/2 - 1 Mile South
Y218	CAOG13000131692 CAOG13000131961	1/2 - 1 Mile SSE
X219	CAOG13000131981 CAOG13000131721	1/2 - 1 Mile South
AB220	CAOG13000131721 CAOG13000132228	1/2 - 1 Mile South
Z221	CAOG13000132220	1/2 - 1 Mile SSL
X222	CAOG13000131107	1/2 - 1 Mile South
X222 X223	CAOG13000130717 CAOG13000130774	1/2 - 1 Mile South
AC224	CAOG13000132594	1/2 - 1 Mile South
AA225	CAOG13000130738	1/2 - 1 Mile SSW
X226	CAOG13000132251	1/2 - 1 Mile South
Y227	CAOG13000132633	1/2 - 1 Mile SSE
Z228	CAOG13000131273	1/2 - 1 Mile SSW
AD229	CAOG13000130817	1/2 - 1 Mile SSE
Z230	CAOG13000132590	1/2 - 1 Mile SSW
AB231	CAOG13000131467	1/2 - 1 Mile SSE
AC232	CAOG13000131276	1/2 - 1 Mile South
AB233	CAOG13000131863	1/2 - 1 Mile South
AD234	CAOG13000130878	1/2 - 1 Mile SSE
AC235	CAOG13000131418	1/2 - 1 Mile South
AB236	CAOG13000131883	1/2 - 1 Mile South
AE237	CAOG13000132127	1/2 - 1 Mile SW
AB238	CAOG13000130809	1/2 - 1 Mile SSE

MAP ID	WELL ID	LOCATION FROM TP
AC239	CAOG13000132218	1/2 - 1 Mile South
AB240	CAOG13000132218 CAOG13000130882	1/2 - 1 Mile South
AB240 AB241	CAOG13000130882 CAOG13000132259	1/2 - 1 Mile South
X242	CAOG13000133174	1/2 - 1 Mile South
AD243	CAOG13000133213	1/2 - 1 Mile SSE
AD244	CAOG13000130853	1/2 - 1 Mile SSE
AB245	CAOG13000131382	1/2 - 1 Mile South
AC246	CAOG13000130779	1/2 - 1 Mile South
AC247	CAOG13000133365	1/2 - 1 Mile South
248	CAOG13000133443	1/2 - 1 Mile WSW
Y249	CAOG13000130823	1/2 - 1 Mile SSE
Z250	CAOG13000132987	1/2 - 1 Mile South
AE251	CAOG13000133340	1/2 - 1 Mile SW
Z252	CAOG13000132224	1/2 - 1 Mile SSW
AB253	CAOG13000131718	1/2 - 1 Mile South
AB254	CAOG13000131355	1/2 - 1 Mile South
AD255	CAOG13000131285	1/2 - 1 Mile SSE
AF256	CAOG13000133341	1/2 - 1 Mile SW
AD257	CAOG13000133216	1/2 - 1 Mile SSE
AA258	CAOG13000132123	1/2 - 1 Mile SW
AC259	CAOG13000131024	1/2 - 1 Mile South
AE260	CAOG13000133339	1/2 - 1 Mile SW
AC261	CAOG13000133364	1/2 - 1 Mile South
AB262	CAOG13000132089	1/2 - 1 Mile SSE
AC263	CAOG13000132006	1/2 - 1 Mile South
AG264	CAOG13000131964	1/2 - 1 Mile South
AA265	CAOG13000132073	1/2 - 1 Mile SSW
AH266	CAOG13000131073	1/2 - 1 Mile SSW
AC267	CAOG13000131073	1/2 - 1 Mile South
AE268	CAOG13000132126	1/2 - 1 Mile SW
AC269	CAOG13000132120	1/2 - 1 Mile South
AA270	CAOG13000130081	1/2 - 1 Mile South
AI271	CAOG13000132000	1/2 - 1 Mile SSW
AD272	CAOG13000131074 CAOG13000132182	1/2 - 1 Mile SSW
AB273	CAOG13000132182 CAOG13000131126	1/2 - 1 Mile South
AE274	CAOG13000131120 CAOG13000132125	1/2 - 1 Mile SW
		1/2 - 1 Mile SSE
AD275	CAOC13000132552	
AD276	CAOG13000132551	1/2 - 1 Mile SSE
AB277	CAOG13000131925	1/2 - 1 Mile South
AH278	CAOG13000132064	1/2 - 1 Mile SSW
AD279	CAOG13000131315	1/2 - 1 Mile SSE
AG280	CAOG13000130914	1/2 - 1 Mile South
AJ281	CAOG13000132550	1/2 - 1 Mile SSE
AE282	CAOG13000132066	1/2 - 1 Mile SW
AJ283	CAOG13000132812	1/2 - 1 Mile SSE
AD284	CAOG13000130980	1/2 - 1 Mile SSE
AG285	CAOG13000131924	1/2 - 1 Mile South
AG286	CAOG13000133337	1/2 - 1 Mile South
AC287	CAOG13000133516	1/2 - 1 Mile South
AC288	CAOG13000131164	1/2 - 1 Mile South
AJ289	CAOG13000132962	1/2 - 1 Mile SSE
AD290	CAOG13000130969	1/2 - 1 Mile SSE
AG291	CAOG13000131284	1/2 - 1 Mile South
AK292	CAOG13000131430	1/2 - 1 Mile South
AK293	CAOG13000131429	1/2 - 1 Mile SSE
AH294	CAOG13000131076	1/2 - 1 Mile SSW

		LOCATION
MAP ID	WELL ID	FROM TP
AG295	CAOG13000131028	1/2 - 1 Mile South
AL296	CAOG13000131114	1/2 - 1 Mile South
AD297	CAOG13000131015	1/2 - 1 Mile SSE
AJ298	CAOG13000131435	1/2 - 1 Mile SSE
AD299	CAOG13000131271	1/2 - 1 Mile SSE
AG300	CAOG13000132162	1/2 - 1 Mile South
AJ301	CAOG13000132632	1/2 - 1 Mile SSE
AD302	CAOG13000130896	1/2 - 1 Mile SSE
AG303	CAOG13000131588	1/2 - 1 Mile South
AM304	CAOG13000131327	1/2 - 1 Mile WSW
AM305	CAOG13000133521	1/2 - 1 Mile WSW
AM306	CAOG13000131326	1/2 - 1 Mile WSW
AF307	CAOG13000132212	1/2 - 1 Mile SSW
AH308	CAOG13000132063	1/2 - 1 Mile SSW
AK309	CAOG13000131027	1/2 - 1 Mile SSE
AJ310	CAOG13000130970	1/2 - 1 Mile SSE
AN311	CAOG13000131325	1/2 - 1 Mile WSW
AG312	CAOG13000131116	1/2 - 1 Mile South
Al313	CAOG13000131088	1/2 - 1 Mile SSW
AJ314	CAOG13000130982	1/2 - 1 Mile SSE
AO315	CAOG13000132040	1/2 - 1 Mile South
AL316	CAOG13000131736	1/2 - 1 Mile South
AH317	CAOG13000132062	1/2 - 1 Mile SSW
AL318	CAOG13000131600	1/2 - 1 Mile South
AH319	CAOG13000132065	1/2 - 1 Mile SSW
AJ320	CAOC13000131258	1/2 - 1 Mile SSE
AG321	CAOC13000130968	1/2 - 1 Mile South
AK322	CAOC13000132562	1/2 - 1 Mile South
AG323 AG324	CAOG13000131115 CAOG13000131386	1/2 - 1 Mile South 1/2 - 1 Mile South
AG325	CAOG13000131386 CAOG13000132008	1/2 - 1 Mile South
AG326	CAOG13000132008 CAOG13000130763	1/2 - 1 Mile South
AG320 AH327	CAOG13000130703	1/2 - 1 Mile South
Al328	CAOG13000132247	1/2 - 1 Mile SSW
AP329	CAOG13000132074 CAOG13000131078	1/2 - 1 Mile SW
AK330	CAOG13000130822	1/2 - 1 Mile SV
AL331	CAOG13000130758	1/2 - 1 Mile South
AH332	CAOG13000132248	1/2 - 1 Mile SSW
Al333	CAOG13000132045	1/2 - 1 Mile SSW
AL334	CAOG13000132067	1/2 - 1 Mile South
AH335	CAOG13000132211	1/2 - 1 Mile SSW
AG336	CAOG13000131138	1/2 - 1 Mile South
AK337	CAOG13000130827	1/2 - 1 Mile SSE
AJ338	CAOG13000131210	1/2 - 1 Mile SSE
339	CAOG13000132772	1/2 - 1 Mile West
AL340	CAOG13000130895	1/2 - 1 Mile South
Al341	CAOG13000133089	1/2 - 1 Mile SSW
AN342	CAOG13000131318	1/2 - 1 Mile WSW
AJ343	CAOG13000132210	1/2 - 1 Mile SSE
AO344	CAOG13000132075	1/2 - 1 Mile SSW
AK345	CAOG13000131269	1/2 - 1 Mile South
AH346	CAOG13000132205	1/2 - 1 Mile SSW
AK347	CAOG13000131434	1/2 - 1 Mile SSE
AK348	CAOG13000130900	1/2 - 1 Mile SSE
AG349	CAOG13000131598	1/2 - 1 Mile South
AM350	CAOG13000132060	1/2 - 1 Mile WSW

MAP ID	WELL ID	LOCATION FROM TP
AQ351	CAOG13000133178	1/2 - 1 Mile SSW
AN352	CAOG13000133439	1/2 - 1 Mile WSW
AL353	CAOG13000131412	1/2 - 1 Mile South
AJ354	CAOG13000131907	1/2 - 1 Mile SSE
AL355	CAOG13000132226	1/2 - 1 Mile South
AK356	CAOG13000131117	1/2 - 1 Mile South
AK357	CAOG13000131103	1/2 - 1 Mile SSE
AL358	CAOG13000132079	1/2 - 1 Mile South
AK359	CAOG13000132002	1/2 - 1 Mile South
AP360	CAOG13000133438	1/2 - 1 Mile SW
AQ361	CAOG13000133397	1/2 - 1 Mile SSW
AR362	CAOG13000131012	1/2 - 1 Mile South
AL363	CAOG13000131630	1/2 - 1 Mile South
AL364	CAOG13000133336	1/2 - 1 Mile South
AR365	CAOG13000131356	1/2 - 1 Mile South
AR366	CAOG13000131009	1/2 - 1 Mile South
AO367	CAOG13000132047	1/2 - 1 Mile South
AS368	CAOG13000130965	1/2 - 1 Mile SSE
AQ369	CAOG13000131832	1/2 - 1 Mile SSW
AL370	CAOG13000131081	1/2 - 1 Mile South
AM371	CAOG13000131092	1/2 - 1 Mile WSW
AR372	CAOG13000131025	1/2 - 1 Mile South
AR373	CAOG13000130846	1/2 - 1 Mile South
AT374	CAOG13000132087	1/2 - 1 Mile SSE
AN375	CAOG13000131319	1/2 - 1 Mile WSW
AK376	CAOG13000131013	1/2 - 1 Mile South
AT377	CAOG13000131033	1/2 - 1 Mile SSE
AQ378	CAOG13000131480	1/2 - 1 Mile SSW
AQ379	CAOG13000132300	1/2 - 1 Mile SSW
AM380	CAOG13000131091	1/2 - 1 Mile WSW
AS381	CAOG13000133367	1/2 - 1 Mile SSE
AU382	CAOG13000132794	1/2 - 1 Mile SSW
AT383	CAOG13000133068	1/2 - 1 Mile SSE
AT384	CAOG13000130971	1/2 - 1 Mile SSE
AS385	CAOG13000131491	1/2 - 1 Mile SSE
AS386 AT387	CAOG13000130926	1/2 - 1 Mile SSE 1/2 - 1 Mile SSE
AQ388	CAOG13000133066 CAOG13000131833	1/2 - 1 Mile SSE 1/2 - 1 Mile SSW
AS389	CAOG13000131833 CAOG13000131393	1/2 - 1 Mile SSE
AT390	CAOG13000131393 CAOG13000133067	1/2 - 1 Mile SSE
AR391	CAOG13000133007 CAOG13000131882	1/2 - 1 Mile South
AQ392	CAOG13000131830	1/2 - 1 Mile SSW
393	CAOG13000131030	1/2 - 1 Mile West
AQ394	CAOG13000131738	1/2 - 1 Mile SSW
AS395	CAOG13000133407	1/2 - 1 Mile SSE
AT396	CAOG13000131671	1/2 - 1 Mile SSE
AR397	CAOG13000131309	1/2 - 1 Mile South
AV398	CAOG13000131079	1/2 - 1 Mile South
AW399	CAOG13000131322	1/2 - 1 Mile WSW
AT400	CAOG13000132559	1/2 - 1 Mile SSE
AS401	CAOG13000133325	1/2 - 1 Mile SSE
AW402	CAOG13000131323	1/2 - 1 Mile WSW
AT403	CAOG13000133069	1/2 - 1 Mile SSE
AR404	CAOG13000132593	1/2 - 1 Mile South
AX405	CAOG13000131373	1/2 - 1 Mile South
AS406	CAOG13000131360	1/2 - 1 Mile SSE

MAP ID	WELL ID	LOCATION FROM TP
AR407	CAOG13000130847	1/2 - 1 Mile South
AU408	CAOG13000131524	1/2 - 1 Mile SSW
AT409	CAOG13000133070	1/2 - 1 Mile SSE
AR410	CAOG13000131414	1/2 - 1 Mile South
AS411	CAOG13000131414	1/2 - 1 Mile SSE
AT412	CAOG13000133314	1/2 - 1 Mile SSE
AS413	CAOG13000131413	1/2 - 1 Mile SSE
AU414	CAOG13000131431 CAOG13000132204	1/2 - 1 Mile SSW
AV415	CAOG13000132204 CAOG13000132049	1/2 - 1 Mile South
AY416	CAOG13000132049 CAOG13000133519	1/2 - 1 Mile South
AY417	CAOG13000133319 CAOG13000131984	1/2 - 1 Mile West
AU418	CAOG13000131984 CAOG13000133164	1/2 - 1 Mile SSW
AY419	CAOG13000133104 CAOG13000132858	1/2 - 1 Mile 33W
AV420	CAOG13000132636 CAOG13000131071	1/2 - 1 Mile South
AS421	CAOG13000131071 CAOG13000130913	1/2 - 1 Mile SSE
AS421 AS422	CAOG13000130913 CAOG13000132009	1/2 - 1 Mile SSE
AT423	CAOG13000132009 CAOG13000131444	1/2 - 1 Mile SSE
AU424	CAOG13000131444 CAOG13000131687	1/2 - 1 Mile SSW
AR425	CAOG13000131687 CAOG13000131881	1/2 - 1 Mile South
AY426	CAOG13000131881 CAOG13000131321	1/2 - 1 Mile South
AR427	CAOG13000131321 CAOG13000131433	1/2 - 1 Mile Vvest
AR428	CAOG13000131433 CAOG13000131283	1/2 - 1 Mile South
AY429	CAOG13000131283 CAOG13000133501	1/2 - 1 Mile South
AT429 AT430	CAOG13000133301 CAOG13000131032	1/2 - 1 Mile SSE
AU431	CAOG13000131032	1/2 - 1 Mile SSU
AR432	CAOG13000133403	1/2 - 1 Mile South
AZ433	CAOG13000132122	1/2 - 1 Mile SSW
BA434	CAOG13000132793	1/2 - 1 Mile South
AX435	CAOG13000131195	1/2 - 1 Mile South
AX436	CAOG13000133237	1/2 - 1 Mile South
AU437	CAOG13000132214	1/2 - 1 Mile SSW
AV438	CAOG13000131090	1/2 - 1 Mile South
AT439	CAOG13000131129	1/2 - 1 Mile SSE
AX440	CAOG13000130845	1/2 - 1 Mile South
AR441	CAOG13000133231	1/2 - 1 Mile South
AS442	CAOG13000132029	1/2 - 1 Mile SSE
AX443	CAOG13000130905	1/2 - 1 Mile SSE
AT444	CAOG13000131683	1/2 - 1 Mile SSE
AT445	CAOG13000131672	1/2 - 1 Mile SSE
AS446	CAOG13000132584	1/2 - 1 Mile SSE
BA447	CAOG13000131931	1/2 - 1 Mile South
BA448	CAOG13000131663	1/2 - 1 Mile South
AU449	CAOG13000131008	1/2 - 1 Mile SSW
AY450	CAOG13000132963	1/2 - 1 Mile West
AU451	CAOG13000131018	1/2 - 1 Mile SSW
BA452	CAOG13000130999	1/2 - 1 Mile South
AV453	CAOG13000133357	1/2 - 1 Mile South
AX454	CAOG13000133230	1/2 - 1 Mile South
AX455	CAOG13000131035	1/2 - 1 Mile South
AY456	CAOG13000133520	1/2 - 1 Mile West
AY457	CAOG13000133541	1/2 - 1 Mile West
BB458	CAOG13000131072	1/2 - 1 Mile South
BC459	CAOG13000132917	1/2 - 1 Mile SSE
460	CAOG13000133441	1/2 - 1 Mile WSW
BC461	CAOG13000133218	1/2 - 1 Mile SSE
AX462	CAOG13000131190	1/2 - 1 Mile South

		LOCATION
MAP ID	WELL ID	FROM TP
BC463	CAOG13000131682	1/2 - 1 Mile SSE
AX464	CAOG13000130915	1/2 - 1 Mile SSE
BA465	CAOG13000130939	1/2 - 1 Mile South
466	CAOG13000133498	1/2 - 1 Mile WSW
AX467	CAOG13000132749	1/2 - 1 Mile SSE
BB468	CAOG13000132068	1/2 - 1 Mile South
BB469	CAOG13000131649	1/2 - 1 Mile South
AV470	CAOG13000132072	1/2 - 1 Mile South
AX471	CAOG13000131679	1/2 - 1 Mile South
BD472	CAOG13000131661	1/2 - 1 Mile SSE
BA473	CAOG13000131000	1/2 - 1 Mile SSW
BC474	CAOG13000132868	1/2 - 1 Mile SSE
BB475	CAOG13000133219	1/2 - 1 Mile South
AV476	CAOG13000132071	1/2 - 1 Mile South
BA477	CAOG13000131006	1/2 - 1 Mile SSW
AZ478	CAOG13000131562	1/2 - 1 Mile SSW
BD479	CAOG13000131681	1/2 - 1 Mile SSE
BB480	CAOG13000132044	1/2 - 1 Mile South
BB481	CAOG13000133399	1/2 - 1 Mile South
BC482	CAOG13000131623	1/2 - 1 Mile SSE
AX483	CAOG13000131194	1/2 - 1 Mile South
BB484	CAOG13000131089	1/2 - 1 Mile South
BC485	CAOG13000131192	1/2 - 1 Mile SSE
BA486	CAOG13000131503	1/2 - 1 Mile South
BB487	CAOG13000131065	1/2 - 1 Mile South
AX488	CAOG13000131468	1/2 - 1 Mile South
BE489	CAOG13000131111	1/2 - 1 Mile SSW
BA490	CAOG13000133383	1/2 - 1 Mile SSW
BF491	CAOG13000131003	1/2 - 1 Mile South
BA492	CAOG13000131502	1/2 - 1 Mile South
BE493	CAOG13000131831	1/2 - 1 Mile SSW
BA494	CAOG13000131002	1/2 - 1 Mile SSW
BA495	CAOG13000130998	1/2 - 1 Mile SSW
BD496	CAOG13000132777	1/2 - 1 Mile SSE
BC497	CAOG13000130947	1/2 - 1 Mile SSE
BC498	CAOG13000132916	1/2 - 1 Mile SSE
BG499	CAOG13000133165	1/2 - 1 Mile South
BB500 BF501	CAOG13000131075	1/2 - 1 Mile South
	CAOG13000131596	1/2 - 1 Mile South
BF502 BC503	CAOG13000133227 CAOG13000133321	1/2 - 1 Mile South
BG504	CAOG13000133321 CAOG13000132014	1/2 - 1 Mile SSE
= = = = :		
BG505 BE506	CAOC13000130861	1/2 - 1 Mile South 1/2 - 1 Mile SSW
BF507	CAOG13000132798 CAOG13000131281	1/2 - 1 Mile South
	CAOG13000131281 CAOG13000133229	1/2 - 1 Mile South
BF508 BC509	CAOG13000133229 CAOG13000131113	1/2 - 1 Mile SSE
	CAOG13000131113	1/2 - 1 Mile South
BF510 511	CAOG13000131668 CAOG13000133440	1/2 - 1 Mile SW
BD512	CAOG13000133440 CAOG13000132775	1/2 - 1 Mile SSE
BB513	CAOG13000132773 CAOG13000131228	1/2 - 1 Mile South
BG514	CAOG13000131228 CAOG13000131209	1/2 - 1 Mile South
BH515	CAOG13000131209 CAOG13000133381	1/2 - 1 Mile South
BC516	CAOG13000133381	1/2 - 1 Mile SSE
BG517	CAOG13000130940 CAOG13000131208	1/2 - 1 Mile South
BG517 BG518	CAOG13000131200 CAOG13000130927	1/2 - 1 Mile South
20010	5/10 5 10 00 10 00 E1	1,2 1 Willo Codul

MAP ID	WELL ID	LOCATION FROM TP
BB519	CAOG13000133163	1/2 - 1 Mile South
BG520	CAOG13000133105	1/2 - 1 Mile South
BC521	CAOG13000131133	1/2 - 1 Mile SSE
BE522	CAOG13000133320 CAOG13000132582	1/2 - 1 Mile SSW
BB523	CAOG13000131174	1/2 - 1 Mile South
BF524	CAOG13000132057	1/2 - 1 Mile South
BC525	CAOG13000132171	1/2 - 1 Mile SSE
BG526	CAOG13000131522	1/2 - 1 Mile South
BF527	CAOG13000132041	1/2 - 1 Mile South
BF528	CAOG13000131110	1/2 - 1 Mile South
BF529	CAOG13000132595	1/2 - 1 Mile South
BG530	CAOG13000131128	1/2 - 1 Mile South
BG531	CAOG13000131590	1/2 - 1 Mile South
BF532	CAOG13000131282	1/2 - 1 Mile South
BI533	CAOG13000132172	1/2 - 1 Mile SSE
BG534	CAOG13000131390	1/2 - 1 Mile South
BJ535	CAOG13000005391	1/2 - 1 Mile SW
BH536	CAOG13000130995	1/2 - 1 Mile South
BE537	CAOG13000131216	1/2 - 1 Mile SSW
BK538	CAOG13000131872	1/2 - 1 Mile South
BH539	CAOG13000130994	1/2 - 1 Mile SSW
BK540	CAOG13000133281	1/2 - 1 Mile South
BG541	CAOG13000130935	1/2 - 1 Mile South
BL542	CAOG13000005438	1/2 - 1 Mile NW
BG543	CAOG13000130996	1/2 - 1 Mile South
BK544	CAOG13000131472	1/2 - 1 Mile South
BF545	CAOG13000131670	1/2 - 1 Mile South
BD546	CAOG13000132774	1/2 - 1 Mile SSE
BK547	CAOG13000131473	1/2 - 1 Mile South
BF548	CAOG13000132042	1/2 - 1 Mile South
BG549	CAOG13000131958	1/2 - 1 Mile South
BH550	CAOG13000131004	1/2 - 1 Mile SSW
BI551	CAOG13000133323	1/2 - 1 Mile SSE
BG552	CAOG13000132223	1/2 - 1 Mile South 1/2 - 1 Mile SSE
BI553	CAOC13000131469	1/2 - 1 Mile SSE 1/2 - 1 Mile South
BG554	CAOC13000131595	1/2 - 1 Mile SSE
BI555 BM556	CAOG13000131287 CAOG13000132776	1/2 - 1 Mile SSE
BN557		
	CAOC13000132809	1/2 - 1 Mile SSE 1/2 - 1 Mile SSE
BN558	CAOG13000132556	
BF559 BI560	CAOG13000131087 CAOG13000131932	1/2 - 1 Mile South 1/2 - 1 Mile SSE
BI561	CAOG13000131068	1/2 - 1 Mile SSE 1/2 - 1 Mile South
BO562	CAOC13000132077	
BO563	CAOG13000132061 CAOG13000133030	1/2 - 1 Mile South 1/2 - 1 Mile SSE
BI564 BG565	CAOG13000133030 CAOG13000131324	1/2 - 1 Mile South
BK566	CAOG13000131324 CAOG13000132558	1/2 - 1 Mile South
BK567	CAOG13000132336	1/2 - 1 Mile South
BO568	CAOG13000130788 CAOG13000131064	1/2 - 1 Mile South
BH569	CAOG13000131004 CAOG13000131375	1/2 - 1 Mile South
BK570	CAOG13000131937	1/2 - 1 Mile South
BH571	CAOG13000131007	1/2 - 1 Mile SSW
BK572	CAOG13000133418	1/2 - 1 Mile South
BP573	CAOG13000133079	1/2 - 1 Mile South
BI574	CAOG13000131069	1/2 - 1 Mile SSE

# **GEOCHECK<sup>®</sup> - PHYSICAL SETTING SOURCE SUMMARY**

### STATE OIL/GAS WELL INFORMATION

		LOCATION
MAP ID	WELL ID	FROM TP
BK575	CAOG13000132203	1/2 - 1 Mile South
BK576	CAOG13000131940	1/2 - 1 Mile South
BO577	CAOG13000131066	1/2 - 1 Mile SSE
BK578	CAOG13000131810	1/2 - 1 Mile South
BO579	CAOG13000132080	1/2 - 1 Mile South
BN580	CAOG13000133072	1/2 - 1 Mile SE
BQ581	CAOG13000131255	1/2 - 1 Mile South
BK582	CAOG13000131936	1/2 - 1 Mile South
BH583	CAOG13000131622	1/2 - 1 Mile SSW
BN584	CAOG13000133073	1/2 - 1 Mile SE
BK585	CAOG13000132202	1/2 - 1 Mile South
BK586	CAOG13000131256	1/2 - 1 Mile South
BN587	CAOG13000132560	1/2 - 1 Mile SE
BP588	CAOG13000131257	1/2 - 1 Mile South
BJ589	CAOG13000133442	1/2 - 1 Mile SW
BP590	CAOG13000131548	1/2 - 1 Mile South
591	CAOG13000005349	1/2 - 1 Mile SW
BK592	CAOG13000132213	1/2 - 1 Mile South
BN593	CAOG13000133326	1/2 - 1 Mile SSE
BK594	CAOG13000130761	1/2 - 1 Mile South
BI595	CAOG13000133029	1/2 - 1 Mile SSE
BO596	CAOG13000132051	1/2 - 1 Mile SSE
BQ597	CAOG13000131031	1/2 - 1 Mile South
BO598	CAOG13000132056	1/2 - 1 Mile South
BO599	CAOG13000132052	1/2 - 1 Mile SSE
BL600	CAOG1300005657	1/2 - 1 Mile NW
BO601	CAOG13000132069	1/2 - 1 Mile South
BK602	CAOG13000133382	1/2 - 1 Mile South
BI603	CAOC13000131067	1/2 - 1 Mile SSE
BP604	CAOC13000131571	1/2 - 1 Mile South 1/2 - 1 Mile SE
BR605 BP606	CAOG13000132561 CAOG13000133312	1/2 - 1 Mile Sc 1/2 - 1 Mile South
BP607	CAOG13000133312 CAOG13000130765	1/2 - 1 Mile South
BP608	CAOG13000130763 CAOG13000132238	1/2 - 1 Mile South
BK609	CAOG13000132230	1/2 - 1 Mile South
BQ610	CAOG13000131122	1/2 - 1 Mile South
BS611	CAOG13000131082	1/2 - 1 Mile SSE
BQ612	CAOG13000133161	1/2 - 1 Mile South
BS613	CAOG13000131083	1/2 - 1 Mile SSE
BM614	CAOG13000133031	1/2 - 1 Mile SSE
BP615	CAOG13000131252	1/2 - 1 Mile South
BQ616	CAOG13000131488	1/2 - 1 Mile South
BP617	CAOG13000131367	1/2 - 1 Mile South
BO618	CAOG13000132808	1/2 - 1 Mile South
BQ619	CAOG13000133189	1/2 - 1 Mile South
620	CAOG13000131298	1/2 - 1 Mile SSE
BO621	CAOG13000131070	1/2 - 1 Mile SSE
BQ622	CAOG13000133512	1/2 - 1 Mile South
BO623	CAOG13000132078	1/2 - 1 Mile South
BQ624	CAOG13000131919	1/2 - 1 Mile South
BT625	CAOG13000131956	1/2 - 1 Mile South
626	CAOG13000133514	1/2 - 1 Mile WNW
BQ627	CAOG13000133327	1/2 - 1 Mile South
BO628	CAOG13000131929	1/2 - 1 Mile South
BR629	CAOG13000133411	1/2 - 1 Mile SE
630	CAOG13000005536	1/2 - 1 Mile NW

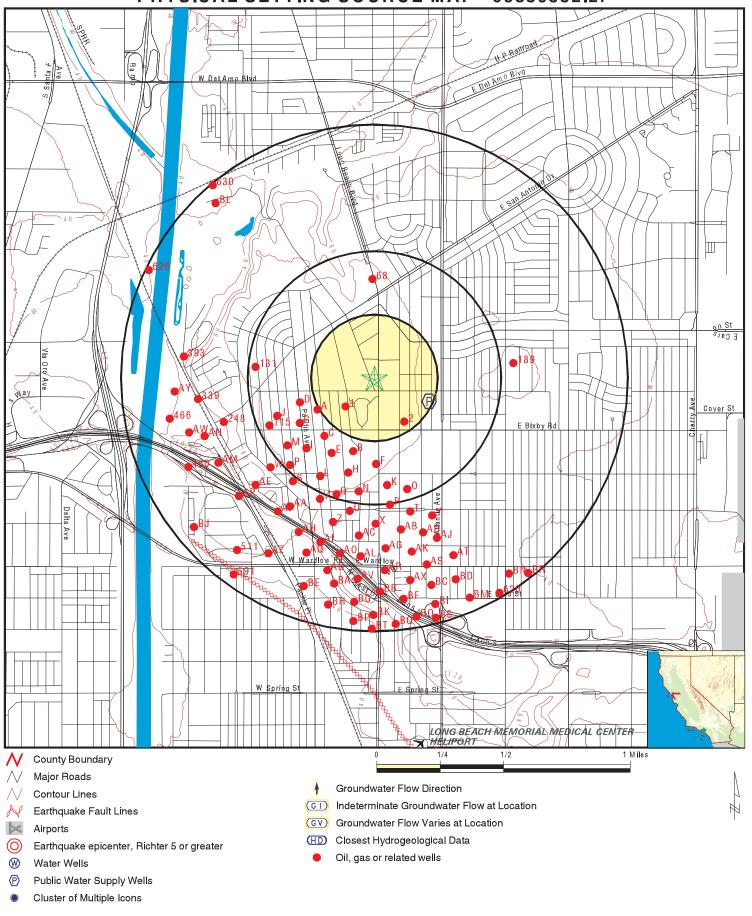
# **GEOCHECK<sup>®</sup> - PHYSICAL SETTING SOURCE SUMMARY**

### STATE OIL/GAS WELL INFORMATION

MAP ID WELL ID FROM TP

BT631 CAOG13000131254 1/2 - 1 Mile South

## PHYSICAL SETTING SOURCE MAP - 05839332.2r



SITE NAME: 3917 Long Beach Boulevard ADDRESS: 3917 Long Beach Boulevard

Long Beach CA 90807 LAT/LONG: 33.829696 / 118.189652

CLIENT: Rincon CONTACT: Lauren Roenicke INQUIRY #: 05839332.2r

DATE: October 22, 2019 3:27 pm

Map ID Direction Distance

EDR ID Number Elevation Database

**ESE** 1/8 - 1/4 Mile **FRDS PWS** CA3600767

Lower

Epa region: 09 State: CA

**CAMP TAHQUITZ** Pwsid: CA3600767 Pwsname:

Cityserved: Not Reported Stateserved: CA 06071 Zipserved: Not Reported Fipscounty: Status: Retpopsrvd: 100 Active Groundwater Pwssvcconn: Psource longname: **TNCWS** Pwstype: Private Owner:

Michael Dermody Camp Tahquitz BSA Contact: Contactorgname: 9097942926 Contactphone: Contactaddress1: PO Box 7338 Contactaddress2: Not Reported Contactcity: Long Beach 90807 Contactstate: CA Contactzip:

Pwsactivitycode:

PWS ID: CA3600767 PWS type: System Owner/Responsible Party

PWS name: CAMP TAHQUITZ, BSA PWS address: Not Reported

PWS city: LONG BEACH PWS state: CA

908070000 PWS zip: PWS name: Camp Tahquitz, BSA

PWS type code: Retail population served: NC

Contact: Michael Dermody Contact address: PO Box 7338

Contact address: Long Beach Contact city: CA

9097942926 Contact state: Contact zip:

Contact telephone: Not Reported

PWS ID: CA3600767 Activity status: Active Date system deactivated: Date system activated: 7706 Not Reported CAMP TAHQUITZ 00000025 Retail population: System name:

System address: CAMP TAHQUITZ, BSA System address: 017TH T01NR01E System state: System city: **BARTON FLATS** CA

System zip: 94234

Population served: Under 101 Persons Treatment: Untreated

Latitude: 334942 Longitude: 1181106

0000002 Violation id: Orig code: S Violation Year: State: CA 2000

Contamination code: 3100 Contamination Name: Coliform (TCR)

Violation code: 23 Violation name: Monitoring, Routine Major (TCR)

Rule code: 110 Rule name: Violation measur: Not Reported Unit of measure: Not Reported Not Reported 07/01/2000 State mcl: Cmp bdt:

09/30/2000 Cmp edt:

0100001 Violation id: Orig code: S Violation Year: State: CA 2000

Coliform (TCR) Contamination code: 3100 Contamination Name:

Monitoring, Routine Major (TCR) Violation code: 23 Violation name:

Rule code: 110 Rule name: Violation measur: Not Reported Unit of measure: Not Reported Not Reported 10/01/2000 State mcl: Cmp bdt:

Cmp edt: 12/31/2000

0200001 S Violation id: Orig code: Violation Year: State: CA 2001

Contamination code: 3100 Contamination Name: Coliform (TCR)

Violation code: 23 Rule code: 110

Violation measur: Not Reported State mcl: Not Reported Cmp edt: 12/31/2001

Violation id: 1300001 State: CA Contamination code: 3100

Contamination code: 3100 Violation code: 21 Rule code: 110

Violation measur: Not Reported State mcl: Not Reported Cmp edt: 10/31/2012

System Name: CAMP TAHQUITZ, BSA

Contaminant: 3100

Compliance End: 9/30/2000 0:00:00 Enforcement Date: 9/30/2007 0:00:00

System Name: CAMP TAHQUITZ, BSA

Contaminant: 3100

Compliance End: 9/30/2000 0:00:00
Enforcement Date: 9/30/2000 No Enf Action as of

System Name: CAMP TAHQUITZ, BSA

Contaminant: 3100

Compliance End: 12/31/2000 0:00:00 Enforcement Date: No Enf Action as of

System Name: CAMP TAHQUITZ, BSA

Contaminant: 3100

Compliance End: 12/31/2000 0:00:00 Enforcement Date: 4/12/2007 0:00:00

System Name: CAMP TAHQUITZ, BSA

Contaminant: 3100
Compliance End: 1995-03-31
Enforcement Date: Not Reported

System Name: CAMP TAHQUITZ, BSA

Contaminant: 3100
Compliance End: 1995-12-31
Enforcement Date: Not Reported

Violation ID: 0000001 Enforcemnt FY: 2010

Enforcement Detail: St Compliance achieved

Violation ID: 0000002 Enforcemnt FY: 2010

Enforcement Detail: St Compliance achieved

Violation ID: 0100001 Enforcemnt FY: 2010

Enforcement Detail: St Compliance achieved

Violation ID: 0200001 Enforcemnt FY: 2002

Enforcement Detail: 2002

St Violation/Reminder Notice

Enforcement Category: Informal

Violation name: Monitoring, Routine Major (TCR)

Rule name: TCR
Unit of measure: Not Reported
Cmp bdt: 10/01/2001

Orig code: S Violation Year: 2012

Contamination Name: Coliform (TCR)
Violation name: MCL, Acute (TCR)

Rule name: TCR

Unit of measure: Not Reported Cmp bdt: 10/01/2012

Violation Type: 23

Compliance Begin: 7/1/2000 0:00:00
Violation ID: 0066002
Enforcement Action: Not Reported

Violation Type: 23

Compliance Begin: 7/1/2000 0:00:00 Violation ID: 0066002

Enforcement Action: 10/17/2006 0:00:00

Violation Type: 23

Compliance Begin: 10/1/2000 0:00:00

Violation ID: 0166001

Enforcement Action: 10/17/2006 0:00:00

Violation Type: 23

Compliance Begin: 10/1/2000 0:00:00 Violation ID: 0166001

Violation ID: 0166001 Enforcement Action: Not Reported

Violation Type: 23

Compliance Begin: 1995-01-01 Violation ID: 9566001 Enforcement Action: Not Reported

Violation Type: 23

Compliance Begin: 1995-10-01 Violation ID: 9666002 Enforcement Action: Not Reported

Orig Code:

Enforcement Action: 05/20/2010 Enforcement Category: Resolving

Orig Code: S

Enforcement Action: 05/20/2010 Enforcement Category: Resolving

Orig Code:

Enforcement Action: 05/20/2010 Enforcement Category: Resolving

Orig Code: S

Enforcement Action: 01/31/2002

Violation ID: 1300001 Orig Code: S

Enforcement FY: 2013 Enforcement Action: 10/25/2012

Enforcement Detail: St AO (w/o penalty) issued Enforcement Category: Formal

Violation ID: 9700001 Orig Code: S

Enforcement FY: 2010 Enforcement Action: 05/20/2010 Enforcement Detail: St Compliance achieved Enforcement Category: Resolving

Violation ID: 9800001 Orig Code: S

Enforcement FY: 2010 Enforcement Action: 05/20/2010 Enforcement Detail: St Compliance achieved Enforcement Category: Resolving

PWS name: Camp Tahquitz, BSA Population served: 25

PWS type code: NC Violation ID: 0000002

Contaminant: COLIFORM (TCR) Violation type: Monitoring, Routine Major (TCR)

Compliance start date: 7/1/2000 0:00:00 Compliance end date: 9/30/2000 0:00:00
Enforcement date: No Enf Action as of Enforcement action: 7/8/2009 0:00:00
Violation measurement: Not Reported

PWS name: Camp Tahquitz, BSA Population served: 25

PWS type code: NC Violation ID: 0100001

Contaminant: COLIFORM (TCR) Violation type: Monitoring, Routine Major (TCR)

Compliance start date: 10/1/2000 0:00:00 Compliance end date: 12/31/2000 0:00:00 Enforcement date: No Enf Action as of Enforcement action: 7/8/2009 0:00:00 Violation measurement: Not Reported

TC05839332.2r Page A-22

Map ID Direction Distance

Distance Database EDR ID Number

1 SW OIL\_GAS CAOG13000131565 1/8 - 1/4 Mile

 API #:
 0403710043
 Well #:
 1

 Well Status:
 Idle
 Well Type:
 OG

Operator Name: C. A. Lawrence Lease Name: Lease by C. A. Lawrence Field Name: Long Beach Area Name: Northwest Extension

GIS Source: hud Confidential Well: N

Directionally Drilled: N SPUD Date: Not Reported

2 SE OIL\_GAS CAOG13000131584 1/8 - 1/4 Mile

 API #:
 0403710062
 Well #:
 1

 Well Status:
 Idle
 Well Type:
 OG

Operator Name: Lynes Oil Syndicate Lease Name: Chateau Thiery

Field Name: Long Beach Area Name: Old GIS Source: hud Confidential Well: N

Directionally Drilled: N SPUD Date: Not Reported

A3
WSW OIL\_GAS CAOG13000132230
1/8 - 1/4 Mile

 API #:
 0403710570
 Well #:
 4

 Well Status:
 Plugged
 Well Type:
 OG

 Operator Name:
 Keck Syndicate #5
 Lease Name:
 Modoc L.B.

Field Name: Long Beach Area Name: Northwest Extension

GIS Source: hud Confidential Well: N

Directionally Drilled: N SPUD Date: Not Reported

B4
SSW OIL\_GAS CAOG13000130891
1/4 - 1/2 Mile

 API #:
 0403709351
 Well #:
 36

 Well Status:
 Plugged
 Well Type:
 OG

Operator Name:

A. J. Delaney
Lease Name:
Lease by A. J. Delaney
Area Name:
Northwest Extension

GIS Source: hud Confidential Well: N

Map ID Direction Distance

Database EDR ID Number

A5 WSW 1/4 - 1/2 Mile

OIL\_GAS CAOG13000131339

API#: 0403709809 Well #: 15 Well Status: Plugged Well Type: OG Chevron U.S.A. Inc. L.B. Operator Name: Lease Name:

Field Name: Long Beach Area Name: Northwest Extension

GIS Source: Confidential Well: hud

Directionally Drilled: Ν SPUD Date: Not Reported

OIL\_GAS CAOG13000132231 1/4 - 1/2 Mile

API#: 0403710571 Well #: Well Status: Plugged Well Type: OG Keck Syndicate #5 Lease Name: Modoc L.B. Operator Name: Field Name: Long Beach Area Name: Northwest Extension

GIS Source: hud Confidential Well:

Directionally Drilled: SPUD Date: Not Reported

OIL\_GAS CAOG13000133398 1/4 - 1/2 Mile

API#: 0403710593 Well #: 4 Well Type: Well Status: Idle OG McAlpine Petro. Corp. Lease Name: Operator Name:

Mcalpine Field Name: Long Beach Area Name: Northwest Extension

Confidential Well: GIS Source: hud

Directionally Drilled: Ν SPUD Date: Not Reported

WSW 1/4 - 1/2 Mile

OIL\_GAS CAOG13000130889

API#: 0403709349 Well #: Well Status: Plugged Well Type: OG

Operator Name: A. J. Delaney Lease Name: Lease by A. J. Delaney Northwest Extension Field Name: Long Beach Area Name:

Confidential Well: GIS Source: hud

Map ID Direction Distance

Database EDR ID Number

SW

OIL\_GAS CAOG13000131797 1/4 - 1/2 Mile

API#: 0403710281 Well #: C-2 Well Status: Plugged Well Type: OG Wilshire Exxon Mobil Corporation Operator Name: Lease Name:

Field Name: Long Beach Northwest Extension Area Name:

Confidential Well: GIS Source: hud

Directionally Drilled: Ν SPUD Date: Not Reported

B10

CAOG13000131911 OIL\_GAS SSW 1/4 - 1/2 Mile

API#: 0403710401 Well #: Well Status: Well Type:

National Gas Syndicate Lease Name: Lease by National Gas Syndicate Operator Name:

Field Name: Long Beach Area Name: Northwest Extension

GIS Source: hud Confidential Well:

Directionally Drilled: SPUD Date: Not Reported

C11

SW 1/4 - 1/2 Mile OIL\_GAS CAOG13000131796

API#: 0403710280 Well #: C-1 Well Type: OG Well Status: Plugged Lease Name: Operator Name: **Exxon Mobil Corporation** Wilshire

Field Name: Long Beach Area Name: Northwest Extension

Confidential Well: GIS Source: hud

Directionally Drilled: Ν SPUD Date: Not Reported

SW 1/4 - 1/2 Mile OIL\_GAS CAOG13000131295

API#: 0403709762 Well #: 1 Well Status: Idle Well Type: OG Operator Name: C. M. Flickinger Lease Name: Jennings

Long Beach Field Name: Northwest Extension Area Name:

GIS Source: hud Confidential Well:

Map ID Direction Distance

Distance Database EDR ID Number

D13
WSW
OIL\_GAS CAOG13000130885
1/4 - 1/2 Mile

 API #:
 0403709345
 Well #:
 23

 Well Status:
 Plugged
 Well Type:
 OG

Operator Name: A. J. Delaney Lease Name: Lease by A. J. Delaney Field Name: Long Beach Area Name: Northwest Extension

GIS Source: hud Confidential Well: N

Directionally Drilled: N SPUD Date: Not Reported

B14
SSW OIL\_GAS CAOG13000131711
1/4 - 1/2 Mile

 API #:
 0403710194
 Well #:
 3

 Well Status:
 Plugged
 Well Type:
 OG

Operator Name: Owens & Applegate Lease Name: Miley
Field Name: Long Beach Area Name: Northwest Extension

GIS Source: hud Confidential Well: N

Directionally Drilled: N SPUD Date: Not Reported

C15 SSW OIL\_GAS CAOG13000132984

1/4 - 1/2 Mile

API #: 0403711496 Well #: 1

Well Status: Plugged Well Type: OG
Operator Name: Chevron U.S.A. Inc. Lease Name: Bucklin

Field Name: Long Beach Area Name: Northwest Extension

GIS Source: hud Confidential Well: N

Directionally Drilled: N SPUD Date: Not Reported

C16

OIL\_GAS CAOG13000133084 1/4 - 1/2 Mile

 API #:
 0403712096
 Well #:
 2

 Well Status:
 Idle
 Well Type:
 OG

Operator Name: A. P. Wallace Lease Name: Lease by A. P. Wallace Field Name: Long Beach Area Name: Northwest Extension

GIS Source: hud Confidential Well: N

Map ID Direction Distance

Database EDR ID Number

B17 SSW 1/4 - 1/2 Mile

OIL\_GAS CAOG13000132836

API#: 0403711370 Well #: 56 Well Status: Plugged Well Type: OG

Crown Central Petro. Corp. Operator Name:

Field Name: Lease Name: Marine Long Beach Northwest Extension GIS Source: Area Name: hud Confidential Well: Directionally Drilled:

SPUD Date: Not Reported

C18 SW 1/4 - 1/2 Mile OIL\_GAS CAOG13000132181

0403710520 API#: Well #: Well Type: OG Well Status: Plugged

Operator Name: Tom Sharp Lease Name: Sharp-Redick Field Name: Long Beach Area Name: Northwest Extension

GIS Source: hud Confidential Well:

SPUD Date: Directionally Drilled: Ν Not Reported

C19 SW 1/4 - 1/2 Mile

CAOG13000131401 OIL\_GAS

API#: 0403709873 Well #: Well Type: Well Status: Plugged OG Prudential Oil Co. Lease Name: Operator Name: Kaweah

Field Name: Long Beach Northwest Extension Area Name:

GIS Source: hud Confidential Well:

Directionally Drilled: Ν SPUD Date: Not Reported

E20 OIL\_GAS CAOG13000132018 SSW 1/4 - 1/2 Mile

API#: 0403708810 Well #: Well Status: Well Type: OG Idle

Operator Name: Roy Maggart & C.C. Cummings, Trustees

Lease Name: Bucklin Field Name: Long Beach Area Name: Northwest Extension GIS Source: hud Confidential Well: Directionally Drilled:

SPUD Date: Not Reported

Map ID Direction Distance

Database EDR ID Number

B21 SSW 1/4 - 1/2 Mile

API#: 0403709513 Well #: 13 Well Status: Plugged Well Type: OG

Lease by Davis Investment LLC Davis Investment LLC Operator Name: Lease Name:

Field Name: Northwest Extension Long Beach Area Name:

Confidential Well: GIS Source: hud

Directionally Drilled: Ν SPUD Date: Not Reported

E22 SSW OIL\_GAS CAOG13000132598 1/4 - 1/2 Mile

API#: 0403711129 Well #: Well Status: Plugged Well Type: OG

Operator Name: Crown Central Petro. Corp.

Lease Name: Field Name: Long Beach Royce GIS Source: Area Name: Northwest Extension hud Confidential Well: Directionally Drilled:

SPUD Date: Not Reported

C23 SW CAOG13000131316 OIL\_GAS 1/4 - 1/2 Mile

API#: 0403709784 Well #: Well Type: Well Status: Plugged OG Operator Name: John F. Gallagher Lease Name: Gallagher

Field Name: Long Beach Northwest Extension Area Name: GIS Source:

hud Confidential Well: SPUD Date: Directionally Drilled: Ν Not Reported

**B24** SSW OIL\_GAS CAOG13000131645 1/4 - 1/2 Mile

API#: 0403710128 Well #: Well Status: Plugged Well Type: OG Mills Oil Co. Lease Name: Operator Name: Gibson Field Name: Long Beach Area Name: Old GIS Source: hud Confidential Well: Ν

Directionally Drilled: Ν SPUD Date: Not Reported

OIL\_GAS

CAOG13000131051

Map ID Direction Distance

Database EDR ID Number

F25 South

OIL\_GAS CAOG13000132250 1/4 - 1/2 Mile

API#: 0403710677 Well #: 2 Well Status: Plugged Well Type: OG Chevron U.S.A. Inc. Operator Name: Lease Name: Frye

Field Name: Long Beach Area Name: Northwest Extension

Confidential Well: GIS Source: hud

Directionally Drilled: Ν SPUD Date: Not Reported

G26 WSW

OIL\_GAS CAOG13000132209 1/4 - 1/2 Mile

API#: 0403710549 Well #: 28 Well Status: Plugged Well Type: OG

A. S. Johnston Drilling Corp. Operator Name:

Lease Name: Lease by A. S. Johnston Drilling Corp.

Field Name: Long Beach Area Name: Northwest Extension

GIS Source: hud Confidential Well:

SPUD Date: Directionally Drilled: Ν Not Reported

**B27** South 1/4 - 1/2 Mile

CAOG13000132249 OIL\_GAS

API#: 0403710676 Well #: Well Status: Well Type: OG Plugged Chevron U.S.A. Inc. Lease Name: Operator Name: Frye

Field Name: Long Beach Area Name: Northwest Extension

Confidential Well: GIS Source: hud

Directionally Drilled: Ν SPUD Date: Not Reported

C28

OIL\_GAS CAOG13000132095 SW 1/4 - 1/2 Mile

API#: 0403708890 Well #: 7 Well Status: Plugged Well Type: OG

Operator Name: Atlantic Richfield Company

Lease by Atlantic Richfield Company Lease Name:

Field Name: Long Beach Area Name: Northwest Extension

GIS Source: hud Confidential Well:

Map ID Direction Distance

Database EDR ID Number

C29 SW

OIL\_GAS CAOG13000132284 1/4 - 1/2 Mile

API#: 0403710711 Well #: 1 OG Well Status: Plugged Well Type: Chevron U.S.A. Inc. Operator Name: Lease Name: Heartwell

Field Name: Long Beach Northwest Extension Area Name:

GIS Source: Confidential Well: hud

Directionally Drilled: Ν SPUD Date: Not Reported

F30 1/4 - 1/2 Mile

CAOG13000131794 OIL\_GAS South

API#: 0403710278 Well #: A-3 Well Status: Plugged Well Type: OG Exxon Mobil Corporation Lease Name: Wilshire Operator Name:

Field Name: Long Beach Area Name: Northwest Extension

GIS Source: hud Confidential Well:

Directionally Drilled: SPUD Date: Not Reported

E31 1/4 - 1/2 Mile

OIL\_GAS CAOG13000131167

API#: 0403709632 Well #: 1 Well Type: OG Well Status: Plugged Lease Name: Operator Name: B. H. Cochran Cochran

Field Name: Long Beach Area Name: Northwest Extension

Confidential Well: GIS Source: hud

Directionally Drilled: Ν SPUD Date: Not Reported

WSW 1/4 - 1/2 Mile

OIL\_GAS CAOG13000132573

API#: 0403711103 Well #: 1 OG Well Status: Idle Well Type: Operator Name: K. L. Smith Lease Name: Smith

Long Beach Field Name: Northwest Extension Area Name:

Confidential Well: GIS Source: hud

Map ID Direction Distance

Distance Database EDR ID Number

E33 SSW 1/4 - 1/2 Mile

OIL\_GAS CAOG13000132110

 API #:
 0403708905
 Well #:
 1

 Well Status:
 Plugged
 Well Type:
 OG

Operator Name: Atlantic Richfield Company

 Lease Name:
 Barnes
 Field Name:
 Long Beach

 Area Name:
 Northwest Extension
 GIS Source:
 hud

 Confidential Well:
 N
 Directionally Drilled:
 N

SPUD Date: Not Reported

B34
SSW OIL\_GAS CAOG13000131405
1/4 - 1/2 Mile

 API #:
 0403709877
 Well #:
 10

 Well Status:
 Plugged
 Well Type:
 OG

Operator Name: Pugh-Miller Drilling Co. Lease Name: Lease by Pugh-Miller Drilling Co.

Field Name: Long Beach Area Name: Northwest Extension

GIS Source: hud Confidential Well: N

Directionally Drilled: N SPUD Date: Not Reported

D35
WSW
OIL\_GAS CAOG13000133414
1/4 - 1/2 Mile

 API #:
 0403710609
 Well #:
 54

 Well Status:
 Plugged
 Well Type:
 OG

Operator Name:Tom R. MerrellLease Name:Lease by Tom R. MerrellField Name:Long BeachArea Name:Northwest Extension

GIS Source: hud Confidential Well: N

Directionally Drilled: N SPUD Date: Not Reported

B36 SSW OIL\_GAS CAOG13000131561 1/4 - 1/2 Mile

 API #:
 0403710038
 Well #:
 55

 Well Status:
 Plugged
 Well Type:
 OG

 Operator Name:
 Martin O. Landers
 Lease Name:
 Marine

Field Name: Long Beach Area Name: Northwest Extension

GIS Source: hud Confidential Well: N

Map ID Direction Distance

Database EDR ID Number

G37 SW

OIL\_GAS CAOG13000131196 1/4 - 1/2 Mile

API#: 0403709662 Well #: 5 Well Status: Idle Well Type: OG

Operator Name: E. E. Combs Business Trust No. 3

Lease Name: E. E. Combs Field Name: Long Beach Old Area Name: GIS Source: hud Confidential Well: Ν Directionally Drilled:

SPUD Date: Not Reported

C38 SW 1/4 - 1/2 Mile OIL\_GAS CAOG13000131338

0403709808 API#: Well #: 14 Well Type: OG Well Status: Plugged Chevron U.S.A. Inc. Operator Name: Lease Name: L.B.

Field Name: Long Beach Area Name: Northwest Extension

GIS Source: hud Confidential Well:

SPUD Date: Directionally Drilled: Ν Not Reported

F39 South 1/4 - 1/2 Mile

CAOG13000131049 OIL\_GAS

API#: 0403709511 Well #: OG Well Status: Well Type: Plugged

Davis Investment LLC Lease Name: Lease by Davis Investment LLC Operator Name:

Field Name: Northwest Extension Long Beach Area Name:

GIS Source: hud Confidential Well:

Directionally Drilled: Ν SPUD Date: Not Reported

E40

OIL\_GAS CAOG13000132208 SSW 1/4 - 1/2 Mile

API#: 0403710548 Well #: 27 Well Status: Well Type: OG Plugged

Operator Name: A. S. Johnston Drilling Corp.

Lease by A. S. Johnston Drilling Corp. Lease Name:

Field Name: Long Beach Area Name: Northwest Extension

GIS Source: hud Confidential Well:

Map ID Direction Distance

Distance Database EDR ID Number

G41
WSW
OIL\_GAS CAOG13000132894
1/4 - 1/2 Mile

 API #:
 0403708408
 Well #:
 1

 Well Status:
 Plugged
 Well Type:
 OG

Operator Name: Atlantic Richfield Company

 Lease Name:
 Cook
 Field Name:
 Long Beach

 Area Name:
 Northwest Extension
 GIS Source:
 hud

 Confidential Well:
 N
 Directionally Drilled:
 N

SPUD Date: Not Reported

F42
South
OIL\_GAS CAOG13000131094
1/4 - 1/2 Mile

 API #:
 0403709556
 Well #:
 2

 Well Status:
 Plugged
 Well Type:
 OG

 Operator Name:
 Calstar Petroleum Co.
 Lease Name:
 Colby

Field Name: Long Beach Area Name: Northwest Extension

GIS Source: hud Confidential Well: N

Directionally Drilled: N SPUD Date: Not Reported

F43
South OIL\_GAS CAOG13000131792
1/4 - 1/2 Mile

API #: 0403710276 Well #: A-1
Well Status: Plugged Well Type: OG
Operator Name: Exxon Mobil Corporation Lease Name: Wilshire

Field Name: Long Beach Area Name: Northwest Extension

GIS Source: hud Confidential Well:

Directionally Drilled: N SPUD Date: Not Reported

E44
SSW OIL\_GAS CAOG13000130887
1/4 - 1/2 Mile

 API #:
 0403709347
 Well #:
 25

 Well Status:
 Plugged
 Well Type:
 OG

Operator Name: A. J. Delaney Lease Name: Lease by A. J. Delaney Field Name: Long Beach Area Name: Northwest Extension

GIS Source: hud Confidential Well: N

Map ID Direction Distance

Database EDR ID Number

C45

OIL\_GAS CAOG13000132187 1/4 - 1/2 Mile

API#: 0403710527 Well #: 5 Well Status: Idle Well Type: OG

Lease by Geo. W. Johnson Operator Name: Geo. W. Johnson Lease Name: Field Name: Long Beach Northwest Extension Area Name:

Confidential Well: GIS Source: hud Directionally Drilled: Ν SPUD Date: Not Reported

F46 South 1/4 - 1/2 Mile

OIL\_GAS CAOG13000131793

API#: 0403710277 Well #: A-2 Well Status: Plugged Well Type: OG Lease Name: Wilshire Operator Name: **Exxon Mobil Corporation** 

Field Name: Long Beach Area Name: Northwest Extension

GIS Source: hud Confidential Well:

Directionally Drilled: SPUD Date: Not Reported

H47 1/4 - 1/2 Mile

OIL\_GAS CAOG13000131407

API#: 0403709879 Well #: 2 Well Type: Well Status: Plugged OG

Pugh-Miller Drilling Co. Lease Name: Operator Name: Marine Trust & Savings Field Name: Long Beach Area Name: Northwest Extension

Confidential Well: GIS Source: hud Ν

Directionally Drilled: Ν SPUD Date: Not Reported

F48 South 1/4 - 1/2 Mile OIL\_GAS CAOG13000132822

API#: 0403711356 Well #: OG Well Status: Plugged Well Type:

Crown Central Petro. Corp. Operator Name:

Long Beach Laughlin Lease Name: Field Name:

Northwest Extension Area Name: GIS Source: hud Confidential Well: Directionally Drilled:

SPUD Date: Not Reported

Map ID Direction Distance

Database EDR ID Number

E49 SW

OIL\_GAS CAOG13000131333 1/4 - 1/2 Mile

API#: 0403709803 Well #: 12 Well Status: Plugged Well Type: OG Chevron U.S.A. Inc. Operator Name: Lease Name: King

Field Name: Long Beach Area Name: Northwest Extension

Confidential Well: GIS Source: hud

Directionally Drilled: Ν SPUD Date: Not Reported

150

CAOG13000130737 OIL\_GAS 1/4 - 1/2 Mile

API#: 0403709191 Well #: Well Status: Plugged Well Type: OG

Operator Name: Atlantic Richfield Company

Lease Name: Field Name: Long Beach Stakemiller GIS Source: Area Name: Northwest Extension hud

Confidential Well: Directionally Drilled:

SPUD Date: Not Reported

E51 SSW CAOG13000131096 OIL\_GAS 1/4 - 1/2 Mile

API#: 0403709558 Well #: Well Type: Well Status: Plugged OG

Operator Name: Estate of Chas. W. Camp Lease Name: Lease by Estate of Chas. W. Camp

Field Name: Long Beach Northwest Extension Area Name:

GIS Source: hud Confidential Well:

SPUD Date: Directionally Drilled: Ν Not Reported

E52 SSW OIL\_GAS CAOG13000132983 1/4 - 1/2 Mile

API#: 0403711495 Well #: 2 Well Status: Well Type: OG Plugged Lease Name: Operator Name: Chevron U.S.A. Inc. Bryant

Field Name: Northwest Extension Long Beach Area Name:

GIS Source: hud Confidential Well:

Map ID Direction Distance

Database EDR ID Number

H53 South 1/4 - 1/2 Mile

0403712093 Well #: 3

OIL\_GAS

CAOG13000133081

API#: Well Status: Idle Well Type: OG

W.M.C. Oil Co. Lease by W.M.C. Oil Co. Operator Name: Lease Name: Field Name: Long Beach Northwest Extension Area Name:

Confidential Well: GIS Source: hud

Directionally Drilled: Ν SPUD Date: Not Reported

H54

OIL\_GAS CAOG13000131337 SSW 1/4 - 1/2 Mile

API#: 0403709807 Well #: 13 Well Status: Plugged Well Type: OG Chevron U.S.A. Inc. Lease Name: Operator Name: L.B.

Field Name: Area Name: Northwest Extension Long Beach

GIS Source: hud Confidential Well:

Directionally Drilled: SPUD Date: Not Reported

**G55** 

SW 1/4 - 1/2 Mile OIL\_GAS CAOG13000132186

API#: 0403710526 Well #: 4-A Well Type: Well Status: Plugged OG

Lease Name: Operator Name: Geo. W. Johnson Lease by Geo. W. Johnson Field Name: Long Beach Area Name: Northwest Extension

Confidential Well: GIS Source: hud

Directionally Drilled: Ν SPUD Date: Not Reported

F56

South 1/4 - 1/2 Mile OIL\_GAS CAOG13000132155

API#: 0403708950 Well #: OG Well Status: Plugged Well Type:

Atlantic Richfield Company Operator Name:

Long Beach **Hodges Community** Lease Name: Field Name: Northwest Extension Area Name: GIS Source: hud

Confidential Well: Directionally Drilled:

SPUD Date: Not Reported

Map ID Direction Distance

Database EDR ID Number

H57 SSW 1/4 - 1/2 Mile

OIL\_GAS CAOG13000131317

API#: 0403709785 Well #: 2 Well Status: Plugged Well Type: OG

John F. Gallagher and W. C. Tomlin Operator Name:

Lease Name: G. & T. Field Name: Long Beach Northwest Extension GIS Source: Area Name: hud Confidential Well: Directionally Drilled:

SPUD Date: Not Reported

158 SW

OIL\_GAS CAOG13000131564 1/4 - 1/2 Mile

0403710042 API#: Well #: Well Type: OG Well Status: Idle

Operator Name: Lease Name: Law and Sanders Lease by Law and Sanders Field Name: Long Beach Area Name: Northwest Extension

GIS Source: hud Confidential Well:

SPUD Date: Directionally Drilled: Ν Not Reported

J59 WSW

CAOG13000130888 OIL\_GAS 1/4 - 1/2 Mile

API#: 0403709348 Well #: Well Type: Well Status: OG Plugged

A. J. Delaney Lease Name: Operator Name: Lease by A. J. Delaney Field Name: Long Beach Northwest Extension Area Name:

GIS Source: hud Confidential Well:

SPUD Date: Directionally Drilled: Ν Not Reported

160 SW 1/4 - 1/2 Mile

SPUD Date:

OIL\_GAS CAOG13000130741

API#: 0403709195 Well #: Well Status: Well Type: OG Plugged

Operator Name: Atlantic Richfield Company

Not Reported

Lease Name: Taylor Field Name: Long Beach Area Name: Northwest Extension GIS Source: hud

Confidential Well: Directionally Drilled:

TC05839332.2r Page A-37

Map ID Direction Distance

Database EDR ID Number

H61 SSW 1/4 - 1/2 Mile

OIL\_GAS

CAOG13000131303

API#: 0403709771 Well #: 1 Well Status: Plugged Well Type: OG

Lease by Four Star Oil Co. Four Star Oil Co. Operator Name: Lease Name: Field Name: Long Beach Northwest Extension Area Name:

GIS Source: Confidential Well: hud

Directionally Drilled: Ν SPUD Date: Not Reported

E62 SSW

OIL\_GAS CAOG13000131340 1/4 - 1/2 Mile

API#: 0403709810 Well #: 16 Well Status: Plugged Well Type: OG Chevron U.S.A. Inc. Lease Name: Operator Name: L.B.

Field Name: Long Beach Area Name: Northwest Extension

GIS Source: hud Confidential Well:

Directionally Drilled: SPUD Date: Not Reported

163 1/4 - 1/2 Mile

OIL\_GAS CAOG13000131549

API#: 0403710025 Well #: 4 Well Type: Well Status: Plugged OG

Lease Name: Lease by Geo. W. Johnson Operator Name: Geo. W. Johnson Field Name: Long Beach Area Name: Northwest Extension

Confidential Well: GIS Source: hud

Directionally Drilled: Ν SPUD Date: Not Reported

SSW 1/4 - 1/2 Mile OIL\_GAS CAOG13000132010

API#: 0403708801 Well #: 8 Well Status: Plugged Well Type: OG Operator Name: E. S. Brooks Lease Name: Cerritos

Long Beach Field Name: Northwest Extension Area Name:

Confidential Well: GIS Source: hud

Map ID Direction Distance

Database EDR ID Number

H65 SSW 1/4 - 1/2 Mile

OIL\_GAS CAOG13000132982

API#: 0403711494 Well #: 1 Well Status: Plugged Well Type: OG Chevron U.S.A. Inc. Operator Name: Lease Name: Bryant

Field Name: Long Beach Area Name: Northwest Extension

Confidential Well: GIS Source: hud

Directionally Drilled: Ν SPUD Date: Not Reported

H66

OIL\_GAS CAOG13000131403 SSW 1/4 - 1/2 Mile

API#: 0403709875 Well #: Well Status: Plugged Well Type:

Pugh-Miller Drilling Co. Lease Name: Lease by Pugh-Miller Drilling Co. Operator Name:

Field Name: Long Beach Area Name: Northwest Extension

GIS Source: hud Confidential Well:

Directionally Drilled: SPUD Date: Not Reported

G67

OIL\_GAS CAOG13000132188 1/4 - 1/2 Mile

API#: 0403710528 Well #: 7 Well Type: OG Well Status: Plugged

Lease Name: Lease by Geo. W. Johnson Operator Name: Geo. W. Johnson Field Name: Long Beach Area Name: Northwest Extension

Confidential Well: GIS Source: hud Ν

SPUD Date: Not Reported Directionally Drilled: Ν

North 1/4 - 1/2 Mile

OIL\_GAS CAOG13000005549

API#: 0403705901 Well #: 1 Well Status: Plugged Well Type: DΗ Operator Name: Shell Western E&P Inc. Lease Name: Virginia Field Name: Any Field Area Name: Any Area

GIS Source: hud Confidential Well:

Map ID Direction Distance

Database EDR ID Number

K69 South

1/4 - 1/2 Mile

OIL\_GAS CAOG13000132840 1/4 - 1/2 Mile

API#: 0403711374 Well #: Well Status: Plugged Well Type: OG

Crown Central Petro. Corp. Operator Name:

Field Name: Lease Name: Mcshane & Lackey Long Beach Northwest Extension GIS Source: Area Name: hud Confidential Well: Directionally Drilled:

SPUD Date: Not Reported

170

OIL\_GAS CAOG13000131676 SW 1/4 - 1/2 Mile

0403710159 API#: Well #: Well Type: OG Well Status: Plugged Operator Name: J. E. O'Donnell Lease Name: Jonte

Field Name: Long Beach Area Name: Northwest Extension

GIS Source: hud Confidential Well:

SPUD Date: Directionally Drilled: Ν Not Reported

K71 CAOG13000131566 OIL\_GAS South

API#: 0403710044 Well #: Well Type: Well Status: Plugged OG

A. O. Lewis Lease Name: Lease by A. O. Lewis Operator Name: Field Name: Long Beach Northwest Extension Area Name:

GIS Source: hud Confidential Well:

Directionally Drilled: Ν SPUD Date: Not Reported

H72 South OIL\_GAS CAOG13000131445 1/4 - 1/2 Mile

0403709918 API#: Well #: 60 Well Status: Well Type: Plugged

Rothschild Oil Co. Operator Name: Lease Name: Lease by Rothschild Oil Co. Field Name: Northwest Extension Long Beach Area Name:

GIS Source: hud Confidential Well:

Map ID Direction Distance

Database EDR ID Number

H73 SSW 1/4 - 1/2 Mile

OIL\_GAS CAOG13000132030

API#: 0403708822 Well #: Well Status: Plugged Well Type: OG

Lease by D. S. Bushnell D. S. Bushnell Operator Name: Lease Name: Field Name: Northwest Extension Long Beach Area Name:

Confidential Well: GIS Source: hud

Directionally Drilled: Ν SPUD Date: Not Reported

K74 South 1/4 - 1/2 Mile

CAOG13000130762 OIL\_GAS

API#: 0403709221 Well #: Well Status: Plugged Well Type: OG W.J. Ball Lease Name: Operator Name: Ball

Field Name: Long Beach Area Name: Northwest Extension

GIS Source: hud Confidential Well:

Directionally Drilled: SPUD Date: Not Reported

175 1/4 - 1/2 Mile

OIL\_GAS CAOG13000130883

API#: 0403709343 Well #: 16 Well Type: Well Status: Plugged OG

Lease Name: Operator Name: A. J. Delaney Lease by A. J. Delaney Field Name: Long Beach Area Name: Northwest Extension

Confidential Well: GIS Source: hud

Not Reported Directionally Drilled: Ν SPUD Date:

OIL\_GAS CAOG13000131655 1/4 - 1/2 Mile

API#: 0403710138 Well #: 2 Well Status: Plugged Well Type: OG Operator Name: Estate of Kenneth Mills Lease Name: Turner

Long Beach Field Name: Northwest Extension Area Name:

Confidential Well: GIS Source: hud

Map ID Direction Distance

Distance Database EDR ID Number

K77 South 1/4 - 1/2 Mile

South

th OIL\_GAS CAOG13000133090

 API #:
 0403712103
 Well #:
 1

 Well Status:
 Plugged
 Well Type:
 OG

Operator Name: Walter Welton & John McGill

Lease Name:VerhaarField Name:Long BeachArea Name:Northwest ExtensionGIS Source:hudConfidential Well:NDirectionally Drilled:N

SPUD Date: Not Reported

L78
SSW
OIL\_GAS
1/4 - 1/2 Mile

API #: 0403710421 Well #: 60
Well Status: Plugged Well Type: OG
Operator Name: Oceanview Oil Corp. Lease Name: Marine

Field Name: Long Beach Area Name: Northwest Extension

GIS Source: hud Confidential Well: N

Directionally Drilled: N SPUD Date: Not Reported

К79

**1/4 - 1/2 Mile**API #: 0403709478 Well #: 82

Well Status: Plugged Well Type: OG
Operator Name: Estate of Louise E. Dabney

Lease Name: Lease by Estate of Louise E. Dabney

Field Name: Long Beach Area Name: Northwest Extension

GIS Source: hud Confidential Well: N

Directionally Drilled: N SPUD Date: Not Reported

M80 SW OIL\_GAS CAOG13000133204 1/4 - 1/2 Mile

 API #:
 0403711782
 Well #:
 15

 Well Status:
 Plugged
 Well Type:
 OG

Operator Name: Transport Oil Co. Lease Name: Lease by Transport Oil Co. Field Name: Long Beach Area Name: Northwest Extension

GIS Source: hud Confidential Well: N

Directionally Drilled: N SPUD Date: Not Reported

OIL\_GAS

CAOG13000131930

CAOG13000131016

Map ID Direction Distance

Distance Database EDR ID Number

H81 SSW 1/4 - 1/2 Mile

OIL\_GAS CAOG13000132626

 API #:
 0403711157
 Well #:
 9

 Well Status:
 Plugged
 Well Type:
 OG

 Operator Name:
 T. & M Petro. Co.
 Lease Name:
 Cerritos

Field Name: Long Beach Area Name: Northwest Extension

GIS Source: hud Confidential Well: N

Directionally Drilled: N SPUD Date: Not Reported

L82 SSW 1/4 - 1/2 Mile

SSW OIL\_GAS CAOG13000132289

 API #:
 0403710716
 Well #:
 1

 Well Status:
 Plugged
 Well Type:
 OG

Operator Name: Chevron U.S.A. Inc. Lease Name: Los Cerritos Synd. Field Name: Long Beach Area Name: Northwest Extension

GIS Source: hud Confidential Well: N

Directionally Drilled: N SPUD Date: Not Reported

K83 South 1/4 - 1/2 Mile

outh OIL\_GAS CAOG13000130884

 API #:
 0403709344
 Well #:
 19

 Well Status:
 Plugged
 Well Type:
 OG

Operator Name: A. J. Delaney Lease Name: Lease by A. J. Delaney Field Name: Lease by A. J. Delaney Area Name: Northwest Extension

GIS Source: hud Confidential Well: N

Directionally Drilled: N SPUD Date: Not Reported

H84

South OIL\_GAS CAOG13000132338 1/4 - 1/2 Mile

 API #:
 0403710766
 Well #:
 1

 Well Status:
 Plugged
 Well Type:
 OG

 Operator Name:
 Chevron U.S.A. Inc.
 Lease Name:
 Walker 2

Field Name: Long Beach Area Name: Northwest Extension

GIS Source: hud Confidential Well: N

Map ID Direction Distance

Database EDR ID Number

I85 SW

1/4 - 1/2 Mile

OIL\_GAS CAOG13000130740 1/4 - 1/2 Mile

API#: 0403709194 Well #: 1 Well Status: Plugged Well Type: OG

Atlantic Richfield Company Operator Name:

Lease Name: Taylor Field Name: Long Beach Northwest Extension GIS Source: Area Name: hud Confidential Well: Directionally Drilled:

SPUD Date: Not Reported

K86 OIL\_GAS CAOG13000131795 South

0403710279 API#: Well #: B-2 Well Type: Well Status: Plugged OG Operator Name: Lease Name: Wilshire **Exxon Mobil Corporation** 

Field Name: Long Beach Area Name: Northwest Extension

GIS Source: hud Confidential Well:

SPUD Date: Directionally Drilled: Ν Not Reported

H87 SSW CAOG13000130901 OIL\_GAS

1/4 - 1/2 Mile API#: 0403709361 Well #: Well Status: OG

Well Type: Plugged Delaney Petroleum Corp. Lease Name: Cerritos Operator Name:

Field Name: Long Beach Northwest Extension Area Name:

Confidential Well: GIS Source: hud

Directionally Drilled: Ν SPUD Date: Not Reported

M88 SW 1/4 - 1/2 Mile OIL\_GAS CAOG13000131415

API#: 0403709888 Well #: Well Status: Well Type: OG Idle

Operator Name: Reliance Home Investment Co.

Lease Name: Lease by Reliance Home Investment Co.

Field Name: Long Beach Area Name: Old GIS Source: hud Confidential Well:

Map ID Direction Distance

Database EDR ID Number

K89 South

OIL\_GAS CAOG13000133419 1/4 - 1/2 Mile

API#: 0403710614 Well #: B-1 Well Status: Plugged Well Type: OG Wilshire Julian J. Miley Operator Name: Lease Name:

Field Name: Long Beach Northwest Extension Area Name:

Confidential Well: GIS Source: hud

Directionally Drilled: Ν SPUD Date: Not Reported

N90 South

OIL\_GAS CAOG13000132329 1/4 - 1/2 Mile

API#: 0403710757 Well #: Well Status: Plugged Well Type: OG Lease Name: Operator Name: Chevron U.S.A. Inc. Royce

Field Name: Long Beach Area Name: Northwest Extension

GIS Source: hud Confidential Well:

Directionally Drilled: SPUD Date: Not Reported

OIL\_GAS CAOG13000131560 1/4 - 1/2 Mile

API#: 0403710037 Well #: 1 Well Type: Well Status: Plugged OG

Lease Name: Lease by W. C. Lance Operator Name: W. C. Lance Field Name: Long Beach Area Name: Northwest Extension

Confidential Well: GIS Source: hud

Directionally Drilled: Ν SPUD Date: Not Reported

K92

South 1/4 - 1/2 Mile OIL\_GAS CAOG13000132572

API#: 0403711102 Well #: 1 OG Well Status: Plugged Well Type:

Operator Name: J. A. Smith, Trustee Lease Name: Clark & Caston Long Beach Northwest Extension Field Name: Area Name:

Confidential Well: GIS Source: hud

Map ID Direction Distance

Database EDR ID Number

J93 WSW

OIL\_GAS CAOG13000133166 1/4 - 1/2 Mile

API#: 0403712179 Well #: 3 Well Status: Plugged Well Type: OG Woolner Oil Corp., Ltd. L.B. Fee Operator Name: Lease Name:

Field Name: Long Beach Northwest Extension Area Name:

Confidential Well: GIS Source: hud

Directionally Drilled: Ν SPUD Date: Not Reported

K94

OIL\_GAS CAOG13000132586 SSE 1/4 - 1/2 Mile

API#: 0403711117 Well #: Well Status: Plugged Well Type: OG

Standlee Oil Co. Lease Name: Lease by Standlee Oil Co. Operator Name: Field Name: Long Beach Area Name: Northwest Extension

GIS Source: hud Confidential Well:

Directionally Drilled: SPUD Date: Not Reported

M95

OIL\_GAS CAOG13000133408 1/4 - 1/2 Mile

API#: 0403710603 Well #: 1 Well Type: OG Well Status: Idle

Lease Name: Operator Name: M. W. Mcvey Mcvey Field Name: Long Beach Area Name: Northwest Extension

Confidential Well: GIS Source: hud

Directionally Drilled: Ν SPUD Date: Not Reported

N96

South 1/4 - 1/2 Mile OIL\_GAS CAOG13000133428

API#: 0403710623 Well #: 13 Well Status: Plugged Well Type: OG Operator Name: Mills Oil Co. Lease Name: Delaney Field Name: Long Beach Old Area Name: Confidential Well: GIS Source: hud Ν

Map ID Direction Distance

Database EDR ID Number

K97 SSE

OIL\_GAS CAOG13000131788 1/4 - 1/2 Mile

API#: 0403710272 Well #: 7 Well Status: Plugged Well Type: OG Exxon Mobil Corporation Operator Name: Lease Name: L.B.

Field Name: Long Beach Northwest Extension Area Name:

Confidential Well: GIS Source: hud

Directionally Drilled: Ν SPUD Date: Not Reported

M98

OIL\_GAS CAOG13000132025 1/4 - 1/2 Mile

API#: 0403708817 Well #: Well Status: Plugged Well Type:

R. R. Bush Oil Co. Lease Name: Lease by R. R. Bush Oil Co. Operator Name: Field Name: Long Beach Area Name: Northwest Extension

GIS Source: hud Confidential Well:

Directionally Drilled: SPUD Date: Not Reported

K99 South 1/4 - 1/2 Mile

OIL\_GAS CAOG13000131181

API#: 0403709647 Well #: 4 Well Type: Well Status: Plugged OG Cockriel Petroleum Lease Name: Operator Name: Shasta

Field Name: Long Beach Area Name: Northwest Extension

Confidential Well: GIS Source: hud

Directionally Drilled: Ν SPUD Date: Not Reported

N100

SSW 1/4 - 1/2 Mile OIL\_GAS CAOG13000132339

API#: 0403710767 Well #: 1 OG Well Status: Plugged Well Type:

Operator Name: Chevron U.S.A. Inc. Lease Name: Wedum-Aldahl Field Name: Long Beach Northwest Extension Area Name:

Confidential Well: GIS Source: hud

Map ID Direction Distance

Database EDR ID Number

K101 SSE

OIL\_GAS CAOG13000130854 1/4 - 1/2 Mile

API#: 0403709314 Well #: 1 Well Status: Plugged Well Type: OG

Applegate & Herwick Lease by Applegate & Herwick Operator Name: Lease Name:

Field Name: Long Beach Northwest Extension Area Name:

Confidential Well: GIS Source: hud

Directionally Drilled: Ν SPUD Date: Not Reported

K102

OIL\_GAS CAOG13000133317 South 1/4 - 1/2 Mile

API#: 0403712405 Well #: Well Status: Plugged Well Type: OG Westates Petroleum Co. Lease Name: Operator Name: Gem

Field Name: Long Beach Area Name: Northwest Extension

GIS Source: hud Confidential Well:

Directionally Drilled: SPUD Date: Not Reported

J103

wsw OIL\_GAS CAOG13000131411 1/4 - 1/2 Mile

API#: 0403709884 Well #: 2 Well Type: OG Well Status: Plugged Lease Name: Operator Name: Queen and Scott Scott

Field Name: Long Beach Area Name: Northwest Extension

Confidential Well: GIS Source: hud

Not Reported Directionally Drilled: Ν SPUD Date:

L104 SSW 1/4 - 1/2 Mile

OIL\_GAS CAOG13000132627

API#: 0403711158 Well #: 1 Well Status: Plugged Well Type: OG Operator Name: T. &. M Petro. Co. Lease Name: Fee

Long Beach Field Name: Northwest Extension Area Name:

Confidential Well: GIS Source: hud

Map ID Direction Distance

Database EDR ID Number

P105

SW 1/4 - 1/2 Mile OIL\_GAS CAOG13000131336

API#: 0403709806 Well #: 11 Well Status: Plugged Well Type: OG Chevron U.S.A. Inc. L.B. Operator Name: Lease Name:

Field Name: Northwest Extension Long Beach Area Name:

GIS Source: Confidential Well: hud

Directionally Drilled: Ν SPUD Date: Not Reported

N106

CAOG13000131851 OIL\_GAS South 1/4 - 1/2 Mile

API#: 0403710340 Well #: Well Status: Plugged Well Type: OG A. D. Mitchell Lease Name: Operator Name: Gem

Field Name: Long Beach Area Name: Northwest Extension

GIS Source: hud Confidential Well:

Directionally Drilled: SPUD Date: Not Reported

Q107

OIL\_GAS CAOG13000130787 1/4 - 1/2 Mile

API#: 0403709246 Well #: 2 Well Type: OG Well Status: Plugged Lease Name: Operator Name: Bessie Berman B. B.

Field Name: Long Beach Area Name: Northwest Extension

Confidential Well: GIS Source: hud

Directionally Drilled: Ν SPUD Date: Not Reported

N108

South 1/4 - 1/2 Mile OIL\_GAS CAOG13000131421

API#: 0403709894 Well #: 81 Well Status: Plugged Well Type: OG Operator Name: Retsof Drilling Co. Lease Name: Foster

Field Name: Long Beach Northwest Extension Area Name:

Confidential Well: GIS Source: hud

Map ID Direction Distance

Database EDR ID Number

K109 South

OIL\_GAS CAOG13000131432 1/4 - 1/2 Mile

API#: 0403709905 Well #: 18 Well Status: Plugged Well Type: OG

Ring Oil Co. Lease by Ring Oil Co. Operator Name: Lease Name: Field Name: Long Beach Northwest Extension Area Name:

Confidential Well: GIS Source: hud

Directionally Drilled: Ν SPUD Date: Not Reported

L110

OIL\_GAS CAOG13000132837 1/4 - 1/2 Mile

API#: 0403711371 Well #: 59 Well Status: Plugged Well Type: OG

Operator Name: Crown Central Petro. Corp.

Field Name: Long Beach Lease Name: Marine Area Name: Northwest Extension GIS Source: hud Directionally Drilled:

Confidential Well: SPUD Date: Not Reported

L111 SSW

CAOG13000132624 OIL\_GAS 1/4 - 1/2 Mile

API#: 0403711155 Well #: Well Type: Well Status: Plugged OG T. &. M Petro. Co. Lease Name: Cerritos Operator Name:

Field Name: Long Beach Northwest Extension Area Name:

GIS Source: hud Confidential Well:

Directionally Drilled: Ν SPUD Date: Not Reported

K112

OIL\_GAS CAOG13000131404 South 1/4 - 1/2 Mile

API#: 0403709876 Well #: 7 Well Status: Plugged Well Type:

Pugh-Miller Drilling Co. Lease by Pugh-Miller Drilling Co. Operator Name: Lease Name:

Field Name: Long Beach Northwest Extension Area Name:

GIS Source: hud Confidential Well:

Map ID Direction Distance

Database EDR ID Number

K113 South 1/4 - 1/2 Mile

OIL\_GAS CAOG13000132091

API#: 0403708886 Well #: 13 Well Status: Plugged Well Type: OG

Shasta Atlantic Oil Company Operator Name: Lease Name: Field Name: Northwest Extension Long Beach Area Name:

Confidential Well: GIS Source: hud

Directionally Drilled: Ν SPUD Date: Not Reported

L114

OIL\_GAS CAOG13000131226 1/4 - 1/2 Mile

API#: 0403709692 Well #: Well Status: Plugged Well Type:

Lease Name: Operator Name: E. L. Cragen Lease by E. L. Cragen Field Name: Long Beach Area Name: Northwest Extension

GIS Source: hud Confidential Well:

Directionally Drilled: SPUD Date: Not Reported

1/4 - 1/2 Mile

OIL\_GAS CAOG13000130890

API#: 0403709350 Well #: 35 Well Type: Well Status: Plugged OG

Lease Name: Operator Name: A. J. Delaney Lease by A. J. Delaney Field Name: Long Beach Area Name: Northwest Extension

Confidential Well: GIS Source: hud

Directionally Drilled: Ν SPUD Date: Not Reported

OIL\_GAS CAOG13000131606 1/4 - 1/2 Mile

API#: 0403710085 Well #: 1 Well Status: Plugged Well Type: OG Operator Name: A. N. Macrate Lease Name: Hines

Field Name: Long Beach Northwest Extension Area Name:

GIS Source: hud Confidential Well:

Map ID Direction Distance

Database EDR ID Number

M117 SW

OIL\_GAS CAOG13000130886 1/4 - 1/2 Mile

API#: 0403709346 Well #: 24 Well Status: Plugged Well Type: OG

Lease by A. J. Delaney A. J. Delaney Operator Name: Lease Name: Field Name: Long Beach Northwest Extension Area Name:

Confidential Well: GIS Source: hud

Directionally Drilled: Ν SPUD Date: Not Reported

K118

OIL\_GAS CAOG13000131997 South 1/4 - 1/2 Mile

API#: 0403708788 Well #: 10 Well Status: Plugged Well Type: OG Lease Name: Shasta Operator Name: Harry H. Briggs

Field Name: Long Beach Area Name: Northwest Extension

GIS Source: hud Confidential Well:

Directionally Drilled: SPUD Date: Not Reported

0119

SSE 1/4 - 1/2 Mile OIL\_GAS CAOG13000133356

API#: 0403710477 Well #: 1 Well Type: OG Well Status: Plugged A. B. Scott Lease Name: Operator Name: Corbett

Field Name: Long Beach Area Name: Northwest Extension

Confidential Well: GIS Source: hud

Directionally Drilled: Ν SPUD Date: Not Reported

L120

SSW 1/4 - 1/2 Mile OIL\_GAS CAOG13000132628

API#: 0403711159 Well #: 1 OG Well Status: Plugged Well Type: Operator Name: T. &. M Petro. Co. Lease Name: Holton

Long Beach Field Name: Northwest Extension Area Name:

Confidential Well: GIS Source: hud

Map ID Direction Distance

Database EDR ID Number

L121 SSW 1/4 - 1/2 Mile

OIL\_GAS CAOG13000132285

API#: 0403710712 Well #: 1 Well Status: Plugged Well Type: OG Chevron U.S.A. Inc. Hilton Operator Name: Lease Name:

Field Name: Northwest Extension Long Beach Area Name:

Confidential Well: GIS Source: hud

Directionally Drilled: Ν SPUD Date: Not Reported

P122

SW 1/4 - 1/2 Mile OIL\_GAS CAOG13000131553

API#: 0403710029 Well #: Well Status: Plugged Well Type: OG Lacy, McLachlen & Lacy Lease Name: Operator Name: Mclachlen

Field Name: Long Beach Area Name: Northwest Extension

GIS Source: hud Confidential Well:

Directionally Drilled: SPUD Date: Not Reported

N123 South

OIL\_GAS CAOG13000132773 1/4 - 1/2 Mile

API#: 0403711307 Well #: 3 Well Type: Well Status: Plugged OG

Operator Name: Phillips Petroleum Company

Lease Name: Field Name: Reagan Long Beach Northwest Extension GIS Source: Area Name: hud Confidential Well: **Directionally Drilled:** 

SPUD Date: Not Reported

N124 OIL\_GAS CAOG13000132001 South 1/4 - 1/2 Mile

API#: 0403708792 Well #: Well Status: Plugged Well Type: OG

Operator Name: Robert Bromberg, Trustee for Community.

Lease Name: Humiston Field Name: Long Beach Area Name: Northwest Extension GIS Source: hud Confidential Well: Directionally Drilled:

SPUD Date: Not Reported

Map ID Direction Distance

Database EDR ID Number

K125 South 1/4 - 1/2 Mile

OIL\_GAS CAOG13000131798

API#: 0403710282 Well #: D-1 Well Status: Plugged Well Type: OG Exxon Mobil Corporation Wilshire Operator Name: Lease Name:

Field Name: Northwest Extension Long Beach Area Name:

Confidential Well: GIS Source: hud

Directionally Drilled: Ν SPUD Date: Not Reported

M126

SW 1/4 - 1/2 Mile OIL\_GAS CAOG13000132874

API#: 0403708388 Well #: Well Status: Plugged Well Type: OG

Atlantic Richfield Company Operator Name:

Mckeon-Cerritos Field Name: Long Beach Lease Name: Area Name: Northwest Extension GIS Source: hud Confidential Well: Directionally Drilled:

SPUD Date: Not Reported

Q127 SSW

CAOG13000131026 OIL\_GAS 1/4 - 1/2 Mile

API#: 0403709488 Well #: Well Status: Well Type: OG Plugged

Estate of Louise E. Dabney Operator Name:

Field Name: Long Beach Lease Name: Craig-Burns Area Name: GIS Source: Northwest Extension hud Confidential Well: **Directionally Drilled:** Ν

SPUD Date: Not Reported

**O128** SSE 1/4 - 1/2 Mile OIL\_GAS CAOG13000131888

API#: 0403710378 Well #:

Well Type: Plugged OG Well Status: Lease Name:

Lease by Montello Oil Co. Ltd. Montello Oil Co. Ltd. Operator Name:

Field Name: Long Beach Area Name: Northwest Extension

GIS Source: hud Confidential Well:

Map ID Direction Distance

Database EDR ID Number

P129

OIL\_GAS CAOG13000131416 1/4 - 1/2 Mile

API#: 0403709889 Well #: 3 Well Status: Plugged Well Type: OG

Operator Name: Reliance Home Investment Co.

Lease Name: Lease by Reliance Home Investment Co.

Field Name: Long Beach Area Name: Northwest Extension

GIS Source: hud Confidential Well:

SPUD Date: Directionally Drilled: Ν Not Reported

L130 SSW

OIL\_GAS CAOG13000132579 1/4 - 1/2 Mile

0403711109 API#: Well #: OG Well Status: Plugged Well Type:

Operator Name: Southern California Salvage Co.

Lease by Southern California Salvage Co. Lease Name:

Field Name: Long Beach Area Name: Northwest Extension

GIS Source: hud Confidential Well:

Directionally Drilled: SPUD Date: Not Reported Ν

131 West 1/4 - 1/2 Mile

OIL\_GAS CAOG13000132879

API#: 0403708393 Well #: Well Status: Plugged Well Type: OG

Atlantic Richfield Company Operator Name:

Lease Name: O'Donnell Field Name: Long Beach GIS Source: Area Name: Northwest Extension hud Directionally Drilled: Confidential Well: Ν

SPUD Date: Not Reported

N132 OIL\_GAS CAOG13000133427 South 1/4 - 1/2 Mile

API#: 0403710622 Well #: 7 Well Type: OG Well Status: Plugged Operator Name: Estate of Kenneth Mills Lease Name: Delaney

Field Name: Long Beach Area Name: Northwest Extension

GIS Source: Confidential Well: hud

Map ID Direction Distance

Distance Database EDR ID Number

R133
South OIL\_GAS CAOG13000131180
1/4 - 1/2 Mile

 API #:
 0403709646
 Well #:
 3

 Well Status:
 Plugged
 Well Type:
 OG

 Operator Name:
 Cockriel Petroleum
 Lease Name:
 Shasta

Field Name: Long Beach Area Name: Northwest Extension

GIS Source: hud Confidential Well: N

Directionally Drilled: N SPUD Date: Not Reported

R134
South OIL\_GAS CAOG13000132190
1/4 - 1/2 Mile

 API #:
 0403710530
 Well #:
 2

 Well Status:
 Plugged
 Well Type:
 OG

Operator Name: Roggie-Johnson Drilling Co.

Lease Name: Lease by Roggie-Johnson Drilling Co.

Field Name: Long Beach Area Name: Northwest Extension

GIS Source: hud Confidential Well: N

Directionally Drilled: N SPUD Date: Not Reported

Q135 SSW OIL\_GAS CAOG13000132820 1/4 - 1/2 Mile

 API #:
 0403711354
 Well #:
 1

 Well Status:
 Plugged
 Well Type:
 OG

Operator Name: Crown Central Petro. Corp.

Lease Name:DunlapField Name:Long BeachArea Name:Northwest ExtensionGIS Source:hudConfidential Well:NDirectionally Drilled:N

SPUD Date: Not Reported

P136 SW OIL\_GAS CAOG13000130790 1/4 - 1/2 Mile

 API #:
 0403709250
 Well #:
 1

 Well Status:
 Plugged
 Well Type:
 OG

Operator Name: R. H. Bess Lease Name: Lease by R. H. Bess Field Name: Long Beach Area Name: Northwest Extension

GIS Source: hud Confidential Well: N

Map ID Direction Distance

Distance Database EDR ID Number

N137 SSW OIL\_GAS CAOG13000131304 1/4 - 1/2 Mile

 API #:
 0403709772
 Well #:
 4

 Well Status:
 Plugged
 Well Type:
 OG

Operator Name: Four Star Oil Co. Lease Name: Lease by Four Star Oil Co. Field Name: Long Beach Area Name: Northwest Extension

GIS Source: hud Confidential Well: N

Directionally Drilled: N SPUD Date: Not Reported

N138
South OIL\_GAS CAOG13000131408
1/4 - 1/2 Mile

 API #:
 0403709881
 Well #:
 1

 Well Status:
 Plugged
 Well Type:
 OG

 Operator Name:
 Carter Purvis
 Lease Name:
 Travers

Field Name: Long Beach Area Name: Northwest Extension

GIS Source: hud Confidential Well: N

Directionally Drilled: N SPUD Date: Not Reported

R139
South OIL\_GAS CAOG13000133328
1/4 - 1/2 Mile

 API #:
 0403712416
 Well #:
 21

 Well Status:
 Plugged
 Well Type:
 OG

 Operator Name:
 W. G. Wickey
 Lease Name:
 Delar

Operator Name: W. G. Wickey Lease Name: Delaney
Field Name: Long Beach Area Name: Northwest Extension

GIS Source: hud Confidential Well: N

Directionally Drilled: N SPUD Date: Not Reported

O140
SSE OIL\_GAS CAOG13000132841
1/4 - 1/2 Mile

 API #:
 0403711375
 Well #:
 1

 Well Status:
 Plugged
 Well Type:
 OG

Operator Name: Crown Central Petro. Corp.

Lease Name: Mills Field Name: Long Beach

Area Name: Northwest Extension GIS Source: hud Confidential Well: N Directionally Drilled: N

Confidential Well: N Directionally Drilled: N SPUD Date: Not Reported

Map ID Direction Distance

Database EDR ID Number

P141

OIL\_GAS CAOG13000132164 1/4 - 1/2 Mile

API#: 0403708959 Well #: OG Well Status: Plugged Well Type:

Atlantic Richfield Company Operator Name:

Lease Name: Ketchum Field Name: Long Beach Northwest Extension GIS Source: Area Name: hud Confidential Well: Directionally Drilled:

SPUD Date: Not Reported

P142

OIL\_GAS CAOG13000131275 1/4 - 1/2 Mile

0403709742 API#: Well #: Well Type: OG Well Status: Plugged

Operator Name: J. Farbstein Lease Name: Lease by J. Farbstein Field Name: Northwest Extension Long Beach Area Name:

GIS Source: hud Confidential Well:

SPUD Date: Directionally Drilled: Ν Not Reported

Q143 SSW

1/4 - 1/2 Mile

CAOG13000131029 OIL\_GAS 1/4 - 1/2 Mile

API#: 0403709491 Well #: Well Status: Well Type: OG Plugged

Estate of Louise E. Dabney Operator Name:

Field Name: Long Beach Lease Name: Delaney Area Name: Northwest Extension GIS Source: hud Confidential Well: **Directionally Drilled:** Ν

SPUD Date: Not Reported

S144 OIL\_GAS CAOG13000131979

API#: 0403710472 Well #: 2 Well Type: Plugged OG Well Status: Santa Cruz Island Co. Lease Name: Operator Name: Lineberger

Field Name: Long Beach Area Name: Northwest Extension

GIS Source: hud Confidential Well:

Map ID Direction Distance

Database EDR ID Number

Q145 SSW 1/4 - 1/2 Mile

OIL\_GAS CAOG13000132625

API#: 0403711156 Well #: 6 Well Status: Plugged Well Type: OG T. &. M Petro. Co. Operator Name: Lease Name: Cerritos

Field Name: Northwest Extension Long Beach Area Name:

Confidential Well: GIS Source: hud

Directionally Drilled: Ν SPUD Date: Not Reported

R146

OIL\_GAS CAOG13000131492 South 1/4 - 1/2 Mile

API#: 0403709968 Well #: 12 Well Status: Plugged Well Type: OG Lease Name: Shasta Operator Name: C. C. Herwick

Field Name: Long Beach Area Name: Northwest Extension

GIS Source: hud Confidential Well:

Directionally Drilled: SPUD Date: Not Reported

Q147

OIL\_GAS CAOG13000131465 1/4 - 1/2 Mile

API#: 0403709940 Well #: 10 Well Type: Well Status: Plugged OG

Lease Name: Operator Name: M. M. Harris Lease by M. M. Harris Field Name: Long Beach Area Name: Northwest Extension

Confidential Well: GIS Source: hud Ν

SPUD Date: Directionally Drilled: Ν Not Reported

P148 SW 1/2 - 1 Mile OIL\_GAS CAOG13000131910

API#: 0403710400 Well #: Well Status: Plugged Well Type: OG

Operator Name: National Gas Syndicate Lease Name: Lease by National Gas Syndicate

Northwest Extension Field Name: Long Beach Area Name:

Confidential Well: GIS Source: hud

Map ID Direction Distance

Distance Database EDR ID Number

R149
South
OIL\_GAS
1/2 - 1 Mile

 API #:
 0403709693
 Well #:
 2

 Well Status:
 Plugged
 Well Type:
 OG

Operator Name: E. L. Cragen Lease Name: Lease by E. L. Cragen Field Name: Long Beach Area Name: Northwest Extension

GIS Source: hud Confidential Well: N

Directionally Drilled: N SPUD Date: Not Reported

R150
South OIL\_GAS CAOG13000132183
1/2 - 1 Mile

 API #:
 0403710523
 Well #:
 11

 Well Status:
 Plugged
 Well Type:
 OG

 Operator Name:
 Shasta Petro. Co.
 Lease Name:
 Shasta

Field Name: Long Beach Area Name: Northwest Extension

GIS Source: hud Confidential Well: N

Directionally Drilled: N SPUD Date: Not Reported

T151
SSE OIL\_GAS CAOG13000131722
1/2 - 1 Mile

 API #:
 0403710206
 Well #:
 10

 Well Status:
 Plugged
 Well Type:
 OG

Operator Name: Painted Hills Oil Ass'n Lease Name: Lease by Painted Hills Oil Ass'n

Field Name: Long Beach Area Name: Northwest Extension

GIS Source: hud Confidential Well: N

Directionally Drilled: N SPUD Date: Not Reported

Q152 SSW OIL\_GAS CAOG13000131811 1/2 - 1 Mile

 API #:
 0403710296
 Well #:
 7

 Well Status:
 Plugged
 Well Type:
 OG

Operator Name: R. E. Ibbetson Drilling Co.

Lease Name: Lease by R. E. Ibbetson Drilling Co.

Field Name: Long Beach Area Name: Northwest Extension

GIS Source: hud Confidential Well: N

Directionally Drilled: N SPUD Date: Not Reported

CAOG13000131227

Map ID Direction Distance

Database EDR ID Number

U153 South 1/2 - 1 Mile

OIL\_GAS CAOG13000132295

API#: 0403710722 Well #: Well Status: Plugged Well Type: OG Chevron U.S.A. Inc. Operator Name: Lease Name: Marquis Field Name: Long Beach Area Name: Old Confidential Well: GIS Source: hud

Directionally Drilled: Ν SPUD Date: Not Reported

R154 South

CAOG13000130959 OIL\_GAS 1/2 - 1 Mile

API#: 0403709421 Well #: Well Status: Idle Well Type: OG L. T. Edwards Lease Name: Operator Name: Hines

Field Name: Long Beach Area Name: Old GIS Source: hud Confidential Well: Ν

Directionally Drilled: SPUD Date: Not Reported

R155 South 1/2 - 1 Mile

OIL\_GAS CAOG13000133421

API#: 0403710616 Well #: 1 Well Type: Well Status: Plugged OG

E. E. Millican Lease Name: Lease by E. E. Millican Operator Name: Field Name: Long Beach Area Name: Northwest Extension

Confidential Well: GIS Source: hud

Directionally Drilled: Ν SPUD Date: Not Reported

V156

SSW 1/2 - 1 Mile OIL\_GAS CAOG13000132947

API#: 0403708461 Well #: OG Well Status: Plugged Well Type:

Atlantic Richfield Company Operator Name:

Bowles-Griffith Long Beach Lease Name: Field Name: Northwest Extension Area Name: GIS Source: hud

Confidential Well: Directionally Drilled: Ν

SPUD Date: Not Reported

Map ID Direction Distance

Distance Database EDR ID Number

R157
South OIL\_GAS CAOG13000132597
1/2 - 1 Mile

 API #:
 0403711128
 Well #:
 2

 Well Status:
 Plugged
 Well Type:
 OG

Operator Name: Crown Central Petro. Corp.

Lease Name:ReaganField Name:Long BeachArea Name:Northwest ExtensionGIS Source:hudConfidential Well:NDirectionally Drilled:N

SPUD Date: Not Reported

U158
South
1/2 - 1 Mile
OIL\_GAS CAOG13000131993

 API #:
 0403708784
 Well #:
 1

 Well Status:
 Plugged
 Well Type:
 OG

 Operator Name:
 Philip R. Brain Oil Co.
 Lease Name:
 Athon

Field Name: Long Beach Area Name: Northwest Extension

GIS Source: hud Confidential Well: N

Directionally Drilled: N SPUD Date: Not Reported

\$159 \$W OIL\_GAS CAOG13000131980 1/2 - 1 Mile

API #: 0403710473 Well #: 3
Well Status: Plugged Well Type: OG
Operator Name: Santa Cruz Island Co. Lease Name: Lineberger

Field Name: Long Beach Area Name: Northwest Extension

GIS Source: hud Confidential Well: N

Directionally Drilled: N SPUD Date: Not Reported

Q160
SSW OIL\_GAS CAOG13000131420
1/2 - 1 Mile

API #: 0403709893 Well #: 78

Well Status: Idle Well Type: OG

Operator Name: Retsof Drilling Co. Lease Name: Lease by Retsof Drilling Co. Field Name: Lease Name: Northwest Extension

GIS Source: hud Confidential Well: N

Map ID Direction Distance

Database EDR ID Number

S161

OIL\_GAS CAOG13000131580 1/2 - 1 Mile

API#: 0403710058 Well #: 1 OG Well Status: Plugged Well Type: Lowry Hydraulic Co. Inc. Operator Name: Lease Name: Davis

Field Name: Northwest Extension Long Beach Area Name:

Confidential Well: GIS Source: hud

Directionally Drilled: Ν SPUD Date: Not Reported

T162

SSE 1/2 - 1 Mile OIL\_GAS CAOG13000132819

API#: 0403711353 Well #: Well Status: Plugged Well Type: OG

Operator Name: Crown Central Petro. Corp.

Lease Name: Chandler Field Name: Long Beach GIS Source: Area Name: Northwest Extension hud Confidential Well: Directionally Drilled:

SPUD Date: Not Reported

P163 SW

CAOG13000130828 OIL\_GAS 1/2 - 1 Mile

API#: 0403709288 Well #: Well Type: Well Status: Plugged OG

Operator Name: Adams & Moore Lease Name: Lease by Adams & Moore Field Name: Long Beach Northwest Extension Area Name:

GIS Source: hud Confidential Well:

SPUD Date: Directionally Drilled: Ν Not Reported

R164 OIL\_GAS CAOG13000131493 South 1/2 - 1 Mile

API#: 0403709969 Well #: 4 Well Status: Plugged Well Type: OG W. F. Higgins Lease Name: Operator Name: Higgins

Long Beach Field Name: Northwest Extension Area Name:

GIS Source: hud Confidential Well:

Map ID Direction Distance

Database EDR ID Number

U165 SSW 1/2 - 1 Mile

OIL\_GAS CAOG13000131354

API#: 0403709824 Well #: 1 Well Status: Plugged Well Type: OG

H. Giessner Edington-Witz Operator Name: Lease Name: Field Name: Northwest Extension Long Beach Area Name:

Confidential Well: GIS Source: hud

Directionally Drilled: Ν SPUD Date: Not Reported

V166 SSW

CAOG13000132978 OIL\_GAS 1/2 - 1 Mile

API#: 0403711489 Well #: Well Status: Plugged Well Type: OG Chevron U.S.A. Inc. Lease Name: Operator Name: Berk

Field Name: Area Name: Northwest Extension Long Beach

GIS Source: hud Confidential Well:

Directionally Drilled: SPUD Date: Not Reported

R167 South 1/2 - 1 Mile

OIL\_GAS CAOG13000132821

API#: 0403711355 Well #: 2 Well Type: Well Status: Plugged OG

Operator Name: Crown Central Petro. Corp.

Field Name: Lease Name: Fee Long Beach Northwest Extension GIS Source: Area Name: hud Confidential Well: **Directionally Drilled:** 

SPUD Date: Not Reported

V168 OIL\_GAS CAOG13000130897 SSW 1/2 - 1 Mile

API#: 0403709357 Well #: Well Status: Well Type: Plugged

Lease by Delaney Petroleum Corp. Operator Name: Delaney Petroleum Corp. Lease Name:

Field Name: Northwest Extension Long Beach Area Name:

GIS Source: hud Confidential Well:

Map ID Direction Distance

Database EDR ID Number

T169

SSE 1/2 - 1 Mile OIL\_GAS CAOG13000131183

API#: 0403709649 Well #: 1 OG Well Status: Plugged Well Type: Charles B. Colby Operator Name: Lease Name: Extension

Field Name: Long Beach Area Name: Northwest Extension

Confidential Well: GIS Source: hud

Directionally Drilled: Ν SPUD Date: Not Reported

W170

SW 1/2 - 1 Mile OIL\_GAS CAOG13000131274

API#: 0403709741 Well #: Well Status: Plugged Well Type: OG

Lease Name: Lease by J. Farbstein Operator Name: J. Farbstein Field Name: Long Beach Area Name: Northwest Extension

GIS Source: hud Confidential Well:

Directionally Drilled: SPUD Date: Not Reported

W171

SW 1/2 - 1 Mile OIL\_GAS CAOG13000130894

API#: 0403709354 Well #: 1

Well Type: Well Status: Plugged OG Delaney Petroleum Corp. Lease Name: Operator Name:

Lease by Delaney Petroleum Corp. Field Name: Long Beach Area Name: Northwest Extension

Confidential Well: GIS Source: hud Ν

Directionally Drilled: Ν SPUD Date: Not Reported

SSE 1/2 - 1 Mile OIL\_GAS CAOG13000131292

API#: 0403709759 Well #: 2 Well Status: Plugged Well Type: OG

Operator Name: Fred Fitch Lease Name: Lease by Fred Fitch Field Name: Long Beach Northwest Extension Area Name:

GIS Source: hud Confidential Well:

Map ID Direction Distance

Database EDR ID Number

U173 SSW 1/2 - 1 Mile

OIL\_GAS

CAOG13000131419

API#: 0403709892 Well #: 77 Well Status: Idle Well Type: OG

Retsof Drilling Co. Lease by Retsof Drilling Co. Operator Name: Lease Name: Field Name: Long Beach Northwest Extension Area Name: Confidential Well:

GIS Source: hud Directionally Drilled: Ν SPUD Date: Not Reported

S174

OIL\_GAS CAOG13000132337 1/2 - 1 Mile

API#: 0403710765 Well #: Well Status: Plugged Well Type: OG Chevron U.S.A. Inc. Operator Name: Lease Name: Vallette

Field Name: Area Name: Northwest Extension Long Beach

GIS Source: hud Confidential Well:

Directionally Drilled: SPUD Date: Not Reported

S175

SW 1/2 - 1 Mile OIL\_GAS CAOG13000131702

API#: 0403710185 Well #: 1 Well Type: OG Well Status: Plugged Lease Name: Operator Name: Olsen-Oliver Wallace

Field Name: Long Beach Area Name: Northwest Extension

Confidential Well: GIS Source: hud

Directionally Drilled: Ν SPUD Date: Not Reported

V176

SSW 1/2 - 1 Mile OIL\_GAS CAOG13000131005

API#: 0403709467 Well #: 39 Well Status: Plugged Well Type: OG

Estate of Louise E. Dabney Operator Name:

Lease Name: Lease by Estate of Louise E. Dabney

Field Name: Long Beach Area Name: Northwest Extension

GIS Source: hud Confidential Well:

SPUD Date: Directionally Drilled: Ν Not Reported

Map ID Direction Distance

Database EDR ID Number

**S177** SW

OIL\_GAS CAOG13000131701 1/2 - 1 Mile

API#: 0403710184 Well #: 1-1 Well Status: Plugged Well Type: OG Olsen-Oliver Operator Name: Lease Name: Comm.

Field Name: Long Beach Northwest Extension Area Name:

Confidential Well: GIS Source: hud

Directionally Drilled: Ν SPUD Date: Not Reported

V178 SSW

OIL\_GAS CAOG13000133208 1/2 - 1 Mile

API#: 0403711787 Well #: Well Status: Plugged Well Type: OG Lease Name: Lineberger Operator Name: Tryon & Brain

Field Name: Long Beach Area Name: Northwest Extension

GIS Source: hud Confidential Well:

Directionally Drilled: SPUD Date: Not Reported

U179

SSW 1/2 - 1 Mile OIL\_GAS CAOG13000131050

API#: 0403709512 Well #: 12 Well Type: Well Status: Plugged OG

Lease Name: Operator Name: Davis Investment LLC Lease by Davis Investment LLC

Field Name: Long Beach Area Name: Northwest Extension

Confidential Well: GIS Source: hud Ν

Directionally Drilled: Ν SPUD Date: Not Reported

S180

SSW 1/2 - 1 Mile OIL\_GAS CAOG13000130908

API#: 0403709369 Well #: 1 Well Status: Plugged Well Type: OG Operator Name: Delaney Petroleum Corp. Lease Name: Lineberger

Field Name: Long Beach Northwest Extension Area Name:

Confidential Well: GIS Source: hud

Map ID Direction Distance

Database EDR ID Number

X181 South 1/2 - 1 Mile

OIL\_GAS CAOG13000133083

API#: 0403712095 Well #: 1 Well Status: Plugged Well Type: OG

Lease by A. P. Wallace A. P. Wallace Operator Name: Lease Name: Field Name: Long Beach Northwest Extension Area Name:

Confidential Well: GIS Source: hud

Directionally Drilled: Ν SPUD Date: Not Reported

U182 South

OIL\_GAS CAOG13000132026 1/2 - 1 Mile

API#: 0403708818 Well #: Well Status: Plugged Well Type: OG R. R. Bush Oil Co. Lease Name: Operator Name: Bell

Field Name: Long Beach Area Name: Northwest Extension

GIS Source: hud Confidential Well:

Directionally Drilled: SPUD Date: Not Reported

U183

SSW 1/2 - 1 Mile OIL\_GAS CAOG13000131278

API#: 0403709745 Well #: 19 Well Type: Well Status: Plugged OG

Lease Name: Operator Name: J. Farbstein Lease by J. Farbstein Field Name: Long Beach Area Name: Northwest Extension

Confidential Well: GIS Source: hud

Directionally Drilled: Ν SPUD Date: Not Reported

R184 South

OIL\_GAS CAOG13000131827 1/2 - 1 Mile

API#: 0403710314 Well #: 1 OG Well Status: Plugged Well Type: Operator Name: Minus E. Jackson Lease Name: Rainbow

Long Beach Field Name: Northwest Extension Area Name:

Confidential Well: GIS Source: hud

Map ID Direction Distance

Database EDR ID Number

T185 SSE 1/2 - 1 Mile

OIL\_GAS CAOG13000132225

API#: 0403710565 Well #: 1 Well Status: Plugged Well Type: OG Julian Petroleum Corp. Operator Name: Lease Name: Barnes

Field Name: Long Beach Northwest Extension Area Name:

Confidential Well: GIS Source: hud

Directionally Drilled: Ν SPUD Date: Not Reported

X186 South

CAOG13000130930 OIL\_GAS 1/2 - 1 Mile

API#: 0403709392 Well #: Well Status: Well Type: OG Joseph H. Duncan Lease Name: Operator Name: Castle

Field Name: Long Beach Area Name: Northwest Extension

GIS Source: hud Confidential Well:

Directionally Drilled: SPUD Date: Not Reported

T187 SSE 1/2 - 1 Mile

OIL\_GAS CAOG13000132034

API#: 0403708826 Well #: 1 Well Type: Well Status: Plugged OG

C. & M. Oil Co. Lease Name: Lease by C. & M. Oil Co. Operator Name: Field Name: Long Beach Area Name: Northwest Extension

Confidential Well: GIS Source: hud

Directionally Drilled: Ν SPUD Date: Not Reported

X188

South 1/2 - 1 Mile OIL\_GAS CAOG13000130957

API#: 0403709419 Well #: 1 Well Status: Plugged Well Type: OG Operator Name: E. V. Edmondson Lease Name: Hughes

Long Beach Field Name: Northwest Extension Area Name:

Confidential Well: GIS Source: hud

Map ID Direction Distance

Database EDR ID Number

189 **East** 

OIL\_GAS CAOG13000005735 1/2 - 1 Mile

API#: 0403706089 Well #: 1 Well Status: Plugged Well Type: DH

Chevron U.S.A. Inc. Operator Name: Lease Name: Jothan Bixby Field Name: Any Field Area Name: Any Area Confidential Well: GIS Source: hud

Directionally Drilled: Ν SPUD Date: Not Reported

Y190

OIL\_GAS CAOG13000131591 SSE 1/2 - 1 Mile

API#: 0403710070 Well #: Well Status: Plugged Well Type: OG Mack Oil Co. Lease Name: McCullough Operator Name:

Field Name: Long Beach Area Name: Northwest Extension

GIS Source: hud Confidential Well:

Directionally Drilled: SPUD Date: Not Reported

U191 South

OIL\_GAS CAOG13000132990 1/2 - 1 Mile

API#: 0403711502 Well #: 1 Well Type: Well Status: Plugged OG

Lease Name: Operator Name: Chevron U.S.A. Inc. Campbell-Morris Field Name: Long Beach Area Name: Northwest Extension

Confidential Well: GIS Source: hud

Directionally Drilled: Ν SPUD Date: Not Reported

T192

SSE 1/2 - 1 Mile OIL\_GAS CAOG13000130960

API#: 0403709422 Well #: 7 OG Well Status: Plugged Well Type: Operator Name: Elbe Oil Land Dev. Co. Lease Name: Elbe

Long Beach Field Name: Northwest Extension Area Name:

Confidential Well: GIS Source: hud

Map ID Direction Distance

Database EDR ID Number

X193 South 1/2 - 1 Mile

OIL\_GAS CAOG13000130958

API#: 0403709420 Well #: 1 Well Status: Plugged Well Type: OG E. V. Edmondson Operator Name: Lease Name: Neat

Field Name: Long Beach Area Name: Northwest Extension

Confidential Well: GIS Source: hud

Directionally Drilled: Ν SPUD Date: Not Reported

Z194 SSW

OIL\_GAS CAOG13000132206 1/2 - 1 Mile

API#: 0403710546 Well #: 22 Well Status: Plugged Well Type: OG

A. S. Johnston Drilling Corp. Operator Name:

Lease Name: Lease by A. S. Johnston Drilling Corp.

Field Name: Old Long Beach Area Name: GIS Source: hud Confidential Well:

Directionally Drilled: SPUD Date: Ν Not Reported

T195

CAOG13000131978 OIL\_GAS SSE 1/2 - 1 Mile

API#: 0403710471 Well #: Well Type: Well Status: OG Plugged Santa Cruz Island Co. Lease Name: Operator Name: Jameco

Field Name: Long Beach Northwest Extension Area Name:

GIS Source: hud Confidential Well:

SPUD Date: Directionally Drilled: Ν Not Reported

X196

OIL\_GAS CAOG13000131889 South 1/2 - 1 Mile

API#: 0403710379 Well #: Well Status: Plugged Well Type: OG Fred T. Moody Lease Name: Operator Name: Detroit

Field Name: Long Beach Area Name: Northwest Extension

GIS Source: hud Confidential Well:

Map ID Direction Distance

Database EDR ID Number

X197 South 1/2 - 1 Mile

OIL\_GAS CAOG13000131829

API#: 0403710316 Well #: 2 Well Status: Plugged Well Type: OG

Lease by Robert E. Jackson Robert E. Jackson Operator Name: Lease Name: Field Name: Long Beach Northwest Extension Area Name:

Confidential Well: GIS Source: hud

Directionally Drilled: Ν SPUD Date: Not Reported

Z198

OIL\_GAS CAOG13000131597 SSW 1/2 - 1 Mile

API#: 0403710076 Well #: Well Status: Plugged Well Type:

Operator Name: A. N. Macrate Lease Name: Lease by A. N. Macrate Field Name: Long Beach Area Name: Northwest Extension

GIS Source: hud Confidential Well:

Directionally Drilled: SPUD Date: Not Reported

**AA199** 

OIL\_GAS CAOG13000131556 1/2 - 1 Mile

API#: 0403710032 Well #: Well Status: Plugged Well Type: OG

Lake View Oil & Refining Co. Operator Name:

Lease Name: Lease by Lake View Oil & Refining Co.

Field Name: Long Beach Northwest Extension Area Name:

Confidential Well: GIS Source: hud

SPUD Date: Directionally Drilled: Ν Not Reported

W200

OIL\_GAS CAOG13000132124 SW 1/2 - 1 Mile

API#: 0403708919 Well #: 3 Well Status: Plugged Well Type: OG

Operator Name: Atlantic Richfield Company

Lease Name: Bixby Field Name: Long Beach Area Name: Northwest Extension GIS Source: hud

Confidential Well: Directionally Drilled:

SPUD Date: Not Reported

Map ID Direction Distance

istance Database EDR ID Number

AB201
South OIL\_GAS CAOG13000133278
1/2 - 1 Mile

 API #:
 0403711857
 Well #:
 2

 Well Status:
 Plugged
 Well Type:
 OG

Operator Name: Vesta Petroleum Co., Ltd. Lease Name: Lease by Vesta Petroleum Co., Ltd.

Field Name: Long Beach Area Name: Northwest Extension

GIS Source: hud Confidential Well: N

Directionally Drilled: N SPUD Date: Not Reported

X202
South OIL\_GAS CAOG13000133104
1/2 - 1 Mile

API#: 0403712117 Well #: 3 Well Status: Plugged Well Type: OG Operator Name: S & C Oil Co., Inc. Lease Name: Bell Field Name: Long Beach Area Name: Old Well Summary GIS Source: Confidential Well: Ν

Directionally Drilled: N SPUD Date: 04/30/1930

AA203

SW OIL\_GAS CAOG13000132121 1/2 - 1 Mile

 API #:
 0403708916
 Well #:
 1

 Well Status:
 Plugged
 Well Type:
 OG

Operator Name: Atlantic Richfield Company

Lease Name:BixbyField Name:Long BeachArea Name:Northwest ExtensionGIS Source:hudConfidential Well:NDirectionally Drilled:N

SPUD Date: Not Reported

T204
SSE OIL\_GAS CAOG13000130791
1/2 - 1 Mile

 API #:
 0403709251
 Well #:
 1

 Well Status:
 Plugged
 Well Type:
 OG

 Operator Name:
 The Bev Oil Co.
 Lease Name:
 Bev

Field Name: Long Beach Area Name: Northwest Extension

GIS Source: hud Confidential Well: N

Map ID Direction Distance

Database EDR ID Number

**AB205** SSE

OIL\_GAS CAOG13000132090 1/2 - 1 Mile

API#: 0403708885 Well #: 5 Well Status: Plugged Well Type: OG Atlantic Oil Company Shasta Operator Name: Lease Name:

Field Name: Long Beach Area Name: Northwest Extension

Confidential Well: GIS Source: hud

Directionally Drilled: Ν SPUD Date: Not Reported

**AB206** 

OIL\_GAS CAOG13000130808 South 1/2 - 1 Mile

API#: 0403709268 Well #: Well Status: Well Type:

Biltmore Petro. Corp. Operator Name: Lease Name: Lease by Biltmore Petro. Corp.

Field Name: Area Name: Northwest Extension Long Beach

GIS Source: hud Confidential Well:

**Directionally Drilled:** SPUD Date: Not Reported

T207

SSE 1/2 - 1 Mile OIL\_GAS CAOG13000132880

API#: 0403708394 Well #: 1 Well Status: Plugged Well Type: OG

Operator Name: Atlantic Richfield Company

Field Name: Lease Name: **Pantages** Long Beach GIS Source: Area Name: Northwest Extension hud Confidential Well: Directionally Drilled:

SPUD Date: Not Reported

X208

OIL\_GAS CAOG13000131310 South 1/2 - 1 Mile

API#: 0403709778 Well #: Well Status: Well Type: OG Plugged

Operator Name: Frankley, Andrews & Zellers

Lease Name: Lease by Frankley, Andrews & Zellers

Field Name: Long Beach Area Name: Northwest Extension

GIS Source: hud Confidential Well:

Map ID Direction Distance

Database EDR ID Number

X209 South 1/2 - 1 Mile

OIL\_GAS CAOG13000132024

API#: 0403708816 Well #: 15 Well Status: Idle Well Type: OG

Lease by R. R. Bush Oil Co. R. R. Bush Oil Co. Operator Name: Lease Name: Field Name: Northwest Extension Long Beach Area Name:

Confidential Well: GIS Source: hud

Directionally Drilled: Ν SPUD Date: Not Reported

X210 South 1/2 - 1 Mile

OIL\_GAS CAOG13000132860

API#: 0403706418 Well #: Well Status: Plugged Well Type: OG Shasta Pan Oil Co. Operator Name: Lease Name: Shasta

Field Name: Long Beach Area Name: Northwest Extension

GIS Source: hud Confidential Well:

Directionally Drilled: SPUD Date: Not Reported

U211 South 1/2 - 1 Mile

OIL\_GAS CAOG13000131277

API#: 0403709744 Well #: 18 Well Type: Well Status: Plugged OG

Lease Name: Operator Name: J. Farbstein Lease by J. Farbstein Field Name: Long Beach Area Name: Northwest Extension

Confidential Well: GIS Source: hud Ν

Directionally Drilled: Ν SPUD Date: Not Reported

SSW 1/2 - 1 Mile OIL\_GAS CAOG13000131279

API#: 0403709746 Well #: 20 Well Status: Plugged Well Type: OG

Operator Name: J. Farbstein Lease Name: Lease by J. Farbstein Field Name: Long Beach Northwest Extension Area Name:

GIS Source: hud Confidential Well:

Map ID Direction Distance

Database EDR ID Number

**AB213** SSE 1/2 - 1 Mile

OIL\_GAS CAOG13000131693

API#: 0403710176 Well #: 6 Well Status: Plugged Well Type: OG

Lease by The Oil Tool Corp. The Oil Tool Corp. Operator Name: Lease Name: Field Name: Long Beach Northwest Extension Area Name:

Confidential Well: GIS Source: hud

Directionally Drilled: Ν SPUD Date: Not Reported

Y214

SSE OIL\_GAS CAOG13000132237 1/2 - 1 Mile

API#: 0403710578 Well #: Well Status: Plugged Well Type: OG

Lease Name: H. & B. Operator Name: Estate of Kenneth Mills Field Name: Long Beach Area Name: Northwest Extension

GIS Source: hud Confidential Well:

Directionally Drilled: SPUD Date: Not Reported

Z215

OIL\_GAS CAOG13000133333 1/2 - 1 Mile

API#: 0403712421 Well #: 1 Well Type: Well Status: Plugged OG

Lease Name: Operator Name: L. V. Wilson Lease by L. V. Wilson Field Name: Long Beach Area Name: Northwest Extension

Confidential Well: GIS Source: hud

SPUD Date: Directionally Drilled: Ν Not Reported

X216 South 1/2 - 1 Mile

OIL\_GAS CAOG13000130802

API#: 0403709262 Well #: Well Status: Plugged Well Type: OG

Operator Name: L. E. Bishop Oil Co. Lease Name: Lease by L. E. Bishop Oil Co.

Long Beach Northwest Extension Field Name: Area Name:

Confidential Well: GIS Source: hud

Map ID Direction Distance

Database EDR ID Number

X217 South 1/2 - 1 Mile

OIL\_GAS CAOG13000131692

API#: 0403710175 Well #: 1 Well Status: Plugged Well Type: OG

Lease by Oil Producers, Ltd. Oil Producers, Ltd. Operator Name: Lease Name: Field Name: Long Beach Northwest Extension Area Name:

Confidential Well: GIS Source: hud

Directionally Drilled: Ν SPUD Date: Not Reported

Y218 SSE

OIL\_GAS CAOG13000131961 1/2 - 1 Mile

API#: 0403710454 Well #: Well Status: Plugged Well Type: OG

Santa Barbara Asphalt & Refining Co. Operator Name:

Lease Name: Lease by Santa Barbara Asphalt & Refining Co.

Field Name: Long Beach Area Name: Northwest Extension

GIS Source: hud Confidential Well:

SPUD Date: Directionally Drilled: Ν Not Reported

X219 South 1/2 - 1 Mile

CAOG13000131721 OIL\_GAS

API#: 0403710205 Well #: Well Status: Plugged Well Type: OG

Painted Hills Oil Ass'n Lease Name: Lease by Painted Hills Oil Ass'n Operator Name:

Field Name: Northwest Extension Long Beach Area Name:

Confidential Well: GIS Source: hud

Directionally Drilled: Ν SPUD Date: Not Reported

**AB220** 

SSE 1/2 - 1 Mile OIL\_GAS CAOG13000132228

API#: 0403710568 Well #: 2 Well Status: Plugged Well Type:

Operator Name: Keck and McWherter Lease Name: Lease by Keck and McWherter

Field Name: Northwest Extension Long Beach Area Name:

GIS Source: hud Confidential Well:

Map ID Direction Distance

Database EDR ID Number

Z221 SSW 1/2 - 1 Mile

OIL\_GAS CAOG13000131107

API#: 0403709569 Well #: Well Status: Active Well Type: OG Remora Operating CA, LLC Operator Name: Lease Name: Ten Eyck Field Name: Long Beach Area Name: Old GPS Confidential Well: GIS Source:

Directionally Drilled: Ν SPUD Date: Not Reported

X222

OIL\_GAS CAOG13000130717 South 1/2 - 1 Mile

API#: 0403709170 Well #: Well Status: Plugged Well Type: OG

Lease Name: Operator Name: John M. Abrams Lease by John M. Abrams Field Name: Long Beach Area Name: Northwest Extension

GIS Source: hud Confidential Well:

Directionally Drilled: SPUD Date: Not Reported

X223 South 1/2 - 1 Mile

OIL\_GAS CAOG13000130774

API#: 0403709233 Well #: 1 Well Type: Well Status: Plugged OG

Lease Name: Lease by Baxter Petro. Co., Ltd. Operator Name: Baxter Petro. Co., Ltd.

Field Name: Long Beach Area Name: Northwest Extension

Confidential Well: GIS Source: hud Ν

SPUD Date: Directionally Drilled: Ν Not Reported

AC224 South 1/2 - 1 Mile

OIL\_GAS CAOG13000132594

API#: 0403711125 Well #: 7 OG Well Status: Plugged Well Type: Operator Name: C. F. Sudduth Lease Name: Sudduth Field Name: Long Beach Old Area Name: Confidential Well: GIS Source: hud Ν

Map ID Direction Distance

Database EDR ID Number

AA225 SSW 1/2 - 1 Mile

OIL\_GAS CAOG13000130738

API#: 0403709192 Well #: OG Well Status: Plugged Well Type:

Atlantic Richfield Company Operator Name:

Stewart Field Name: Lease Name: Long Beach Northwest Extension GIS Source: Area Name: hud Confidential Well: Directionally Drilled:

SPUD Date: Not Reported

X226

OIL\_GAS CAOG13000132251 South 1/2 - 1 Mile

API#: 0403710678 Well #: Well Type: OG Well Status: Plugged Operator Name: Lease Name: Chevron U.S.A. Inc. Good

Field Name: Long Beach Area Name: Northwest Extension

GIS Source: hud Confidential Well:

SPUD Date: Directionally Drilled: Ν Not Reported

Y227 SSE 1/2 - 1 Mile

CAOG13000132633 OIL\_GAS

API#: 0403711165 Well #: Well Status: Well Type: Plugged

Walter P. Temple Oil Co. Lease Name: Lease by Walter P. Temple Oil Co. Operator Name:

Field Name: Long Beach Northwest Extension Area Name:

GIS Source: hud Confidential Well:

Directionally Drilled: Ν SPUD Date: Not Reported

**Z228** 

OIL\_GAS CAOG13000131273 SSW 1/2 - 1 Mile

API#: 0403709740 Well #: Well Status: Well Type: OG Plugged

Lease Name: Operator Name: J. Farbstein Lease by J. Farbstein Field Name: Northwest Extension Long Beach Area Name:

GIS Source: hud Confidential Well:

Map ID Direction Distance

Database EDR ID Number

**AD229** SSE 1/2 - 1 Mile

OIL\_GAS CAOG13000130817

API#: 0403709277 Well #: 1 Well Status: Idle Well Type: OG

Lease by J. W. Alford Operator Name: J. W. Alford Lease Name: Field Name: Northwest Extension Long Beach Area Name:

Confidential Well: GIS Source: hud

Directionally Drilled: Ν SPUD Date: Not Reported

Z230

OIL\_GAS CAOG13000132590 SSW 1/2 - 1 Mile

API#: 0403711121 Well #: Well Status: Plugged Well Type:

Goldie & Rosa Steiner Operator Name: Lease Name: Lease by Goldie & Rosa Steiner

Field Name: Long Beach Area Name: Northwest Extension

GIS Source: hud Confidential Well:

Directionally Drilled: SPUD Date: Not Reported

**AB231** 

OIL\_GAS CAOG13000131467

API#: 0403709942 Well #: 1 Well Type: OG Well Status: Plugged Sunrock Oil Co. Lease Name: Operator Name: Carter

Field Name: Long Beach Area Name: Northwest Extension

Confidential Well: GIS Source: hud

Directionally Drilled: Ν SPUD Date: Not Reported

AC232 South 1/2 - 1 Mile

OIL\_GAS CAOG13000131276

API#: 0403709743 Well #: 17 Well Status: Plugged Well Type: OG

Operator Name: J. Farbstein Lease Name: Lease by J. Farbstein Field Name: Long Beach Northwest Extension Area Name:

GIS Source: hud Confidential Well:

Map ID Direction Distance

Database EDR ID Number

**AB233** OIL\_GAS CAOG13000131863 South 1/2 - 1 Mile

API#: 0403710352 Well #: 5 Well Status: Plugged Well Type: OG

Mobil Oil Corporation Lease by Mobil Oil Corporation Operator Name: Lease Name:

Field Name: Long Beach Northwest Extension Area Name:

Confidential Well: GIS Source: hud

Directionally Drilled: Ν SPUD Date: Not Reported

AD234 SSE 1/2 - 1 Mile OIL\_GAS CAOG13000130878

API#: 0403709338 Well #: Well Status: Plugged Well Type: OG

Dr. John B. Davis Operator Name: Lease Name: Lease by Dr. John B. Davis Field Name: Long Beach Area Name: Northwest Extension

GIS Source: hud Confidential Well:

Directionally Drilled: SPUD Date: Not Reported

AC235 South OIL\_GAS CAOG13000131418 1/2 - 1 Mile

API#: 0403709891 Well #: 75 Well Type: Well Status: Plugged OG

Lease Name: Operator Name: Retsof Drilling Co. Lease by Retsof Drilling Co. Field Name: Long Beach Area Name: Northwest Extension

Confidential Well: GIS Source: hud Ν

Directionally Drilled: Ν SPUD Date: Not Reported

**AB236** South 1/2 - 1 Mile

API#: 0403710373 Well #: 1 OG Well Status:

Plugged Well Type: Operator Name: Mobil Oil Corporation Lease Name: Ransome

Long Beach Field Name: Northwest Extension Area Name:

GIS Source: hud Confidential Well:

Directionally Drilled: Ν SPUD Date: Not Reported

OIL\_GAS

CAOG13000131883

Map ID Direction Distance

Database EDR ID Number

**AE237** 

OIL\_GAS CAOG13000132127 1/2 - 1 Mile

API#: 0403708922 Well #: 6 Well Status: Plugged Well Type: OG

Atlantic Richfield Company Operator Name:

Lease Name: Field Name: Long Beach Bixby Northwest Extension Area Name: GIS Source: hud Confidential Well: Directionally Drilled:

SPUD Date: Not Reported

**AB238** 

CAOG13000130809 OIL\_GAS SSE 1/2 - 1 Mile

API#: 0403709269 Well #: OG Well Status: Plugged Well Type:

Operator Name: Lease Name: Lease by Biltmore Petro. Corp. Biltmore Petro. Corp.

Field Name: Long Beach Area Name: Northwest Extension

GIS Source: hud Confidential Well:

SPUD Date: Directionally Drilled: Ν Not Reported

AC239 South

CAOG13000132218 OIL\_GAS 1/2 - 1 Mile

API#: 0403710558 Well #: 52 Well Status: Plugged Well Type: OG

A. S. Johnston Drilling Corp. Operator Name: Lease by A. S. Johnston Drilling Corp. Lease Name:

Long Beach Field Name: Area Name: Old GIS Source: hud Confidential Well: Ν

SPUD Date: Directionally Drilled: Not Reported Ν

**AB240** South 1/2 - 1 Mile OIL\_GAS CAOG13000130882

API#: 0403709342 Well #: 6 Well Type: Plugged Well Status: OG

A. J. Delaney Lease Name: Operator Name: Lease by A. J. Delaney Field Name: Long Beach Area Name: Northwest Extension

GIS Source: hud Confidential Well:

Map ID Direction Distance

Database EDR ID Number

**AB241** South

OIL\_GAS CAOG13000132259 1/2 - 1 Mile

API#: 0403710686 Well #: 1 OG Well Status: Plugged Well Type: Chevron U.S.A. Inc. Operator Name: Lease Name: Green

Field Name: Northwest Extension Long Beach Area Name:

Confidential Well: GIS Source: hud

Directionally Drilled: Ν SPUD Date: Not Reported

X242 South

OIL\_GAS CAOG13000133174 1/2 - 1 Mile

API#: 0403712187 Well #: Well Status: Plugged Well Type:

S. S. Wortley Lease Name: Operator Name: Lease by S. S. Wortley Field Name: Long Beach Area Name: Northwest Extension

GIS Source: hud Confidential Well:

Directionally Drilled: SPUD Date: Not Reported

**AD243** SSE 1/2 - 1 Mile

OIL\_GAS CAOG13000133213

API#: 0403711792 Well #: 1 Well Type: Well Status: Plugged OG Lease Name: Operator Name: Turner Petro. Co. N.W.

Field Name: Long Beach Area Name: Northwest Extension

Confidential Well: GIS Source: hud

Not Reported Directionally Drilled: Ν SPUD Date:

**AD244** SSE 1/2 - 1 Mile OIL\_GAS CAOG13000130853

API#: 0403709313 Well #: 6 Well Status: Plugged Well Type: OG

Operator Name: Gilbert Applegate Lease Name: Lease by Gilbert Applegate Northwest Extension Field Name: Long Beach Area Name:

GIS Source: hud Confidential Well:

Map ID Direction Distance

Distance Database EDR ID Number

AB245
South OIL\_GAS CAOG13000131382
1/2 - 1 Mile

 API #:
 0403709854
 Well #:
 5

 Well Status:
 Plugged
 Well Type:
 OG

Operator Name: F. G. Phillips & Co. Lease Name: Lease by F. G. Phillips & Co. Field Name: Long Beach Area Name: Northwest Extension

GIS Source: hud Confidential Well: N

Directionally Drilled: N SPUD Date: Not Reported

AC246
South OIL\_GAS CAOG13000130779
1/2 - 1 Mile

 API #:
 0403709238
 Well #:
 2

 Well Status:
 Idle
 Well Type:
 OG

Operator Name: W. W. Beldin Lease Name: Lease by W. W. Beldin Field Name: Long Beach Area Name: Northwest Extension

GIS Source: hud Confidential Well: N

Directionally Drilled: N SPUD Date: Not Reported

AC247
South OIL\_GAS CAOG13000133365
1/2 - 1 Mile

 API #:
 0403710486
 Well #:
 2

 Well Status:
 Active
 Well Type:
 OG

Operator Name: E & B Natural Resources Management Corporation
Lease Name: Just Field Name: Long Beach
Area Name: Old GIS Source: GPS

Confidential Well: N Directionally Drilled: N

SPUD Date: Not Reported

1/2 - 1 Mile

248
WSW OIL\_GAS CAOG13000133443

 API #:
 0403725197
 Well #:
 6

 Well Status:
 Plugged
 Well Type:
 CH

Operator Name: Shell Western E&P Inc. Lease Name: Bixby Core Hole Field Name: Long Beach Area Name: Northwest Extension

GIS Source: hud Confidential Well: N

Map ID Direction Distance

Database EDR ID Number

Y249 SSE 1/2 - 1 Mile

OIL\_GAS CAOG13000130823

API#: 0403709283 Well #: 7 OG Well Status: Plugged Well Type: American Oil Service Shasta Operator Name: Lease Name:

Field Name: Northwest Extension Long Beach Area Name:

Confidential Well: GIS Source: hud

Directionally Drilled: Ν SPUD Date: Not Reported

Z250 South

1/2 - 1 Mile

OIL\_GAS CAOG13000132987 1/2 - 1 Mile

API#: 0403711499 Well #: Well Status: Plugged Well Type: OG Chevron U.S.A. Inc. Operator Name: Lease Name: Brush

Field Name: Area Name: Northwest Extension Long Beach

GIS Source: hud Confidential Well:

Directionally Drilled: SPUD Date: Not Reported

**AE251** 

SW 1/2 - 1 Mile OIL\_GAS CAOG13000133340

API#: 0403712674 Well #: 33 Well Status: Plugged Well Type: OG

Operator Name: A. S. Johnston Drilling Corp.

Lease Name: Lease by A. S. Johnston Drilling Corp.

Field Name: Long Beach Northwest Extension Area Name:

Confidential Well: GIS Source: hud

SPUD Date: Directionally Drilled: Ν Not Reported

Z252 OIL\_GAS CAOG13000132224 SSW

API#: 0403710564 Well #: Well Status: Well Type: OG Plugged Julian Petroleum Corp. Operator Name: Lease Name: Amsel

Field Name: Long Beach Area Name: Northwest Extension

GIS Source: hud Confidential Well:

Map ID Direction Distance

Distance Database EDR ID Number

AB253 South 1/2 - 1 Mile

OIL\_GAS CAOG13000131718

 API #:
 0403710202
 Well #:
 2

 Well Status:
 Plugged
 Well Type:
 OG

Operator Name: Padre Oil Co. Lease Name: Lease by Padre Oil Co. Field Name: Long Beach Area Name: Northwest Extension

GIS Source: hud Confidential Well: N

Directionally Drilled: N SPUD Date: Not Reported

AB254

South OIL\_GAS CAOG13000131355 1/2 - 1 Mile

 API #:
 0403709825
 Well #:
 1

 Well Status:
 Plugged
 Well Type:
 OG

Operator Name: H. Giessner Lease Name: Wheeler-Obrien-Star Field Name: Long Beach Area Name: Northwest Extension

GIS Source: hud Confidential Well: N

Directionally Drilled: N SPUD Date: Not Reported

\_\_\_\_\_

AD255 SSE 1/2 - 1 Mile

E OIL\_GAS CAOG13000131285

 API #:
 0403709752
 Well #:
 5

 Well Status:
 Idle
 Well Type:
 OG

Operator Name: Chas. Fickert Lease Name: Lease by Chas. Fickert Field Name: Lease by Chas. Fickert Area Name: Northwest Extension

GIS Source: hud Confidential Well: N

Directionally Drilled: N SPUD Date: Not Reported

AF256 SW OIL\_GAS CAOG13000133341 1/2 - 1 Mile

 API #:
 0403712675
 Well #:
 34

 Well Status:
 Plugged
 Well Type:
 OG

Operator Name: A. S. Johnston Drilling Corp.

Lease Name: Lease by A. S. Johnston Drilling Corp.

Field Name: Long Beach Area Name: Northwest Extension

GIS Source: hud Confidential Well: N

Map ID Direction Distance

Database EDR ID Number

AD257 SSE

OIL\_GAS CAOG13000133216 1/2 - 1 Mile

API#: 0403711795 Well #: 3 Well Status: Plugged Well Type: OG Turner Petro. Co. Operator Name: Lease Name: Vesta

Field Name: Northwest Extension Long Beach Area Name:

Confidential Well: GIS Source: hud

Directionally Drilled: Ν SPUD Date: Not Reported

**AA258** 

OIL\_GAS CAOG13000132123 1/2 - 1 Mile

API#: 0403708918 Well #: 2-A Well Status: Plugged Well Type: OG

Operator Name: Atlantic Richfield Company

Field Name: Long Beach Lease Name: Bixby Area Name: Northwest Extension GIS Source: hud Directionally Drilled:

Confidential Well: SPUD Date: Not Reported

AC259 South 1/2 - 1 Mile

CAOG13000131024 OIL\_GAS

API#: 0403709486 Well #: Well Status: Well Type: OG Plugged

Estate of Louise E. Dabney Operator Name:

Field Name: Long Beach Lease Name: Craig-Burns Area Name: Northwest Extension GIS Source: hud Confidential Well: **Directionally Drilled:** Ν

SPUD Date: Not Reported

AE260 SW 1/2 - 1 Mile OIL\_GAS CAOG13000133339

API#: 0403712673 Well #: 53 Plugged Well Status: Well Type: OG

A. S. Johnston Drilling Corp. Operator Name:

Lease Name: Lease by A. S. Johnston Drilling Corp.

Field Name: Long Beach Area Name: Northwest Extension

GIS Source: Confidential Well: hud

Map ID Direction Distance

Distance Database EDR ID Number

AC261
South
OIL\_GAS CAOG13000133364
1/2 - 1 Mile

 API #:
 0403710485
 Well #:
 1

 Well Status:
 Active
 Well Type:
 OG

Operator Name: E & B Natural Resources Management Corporation

Lease Name:JustField Name:Long BeachArea Name:OldGIS Source:GPSConfidential Well:NDirectionally Drilled:N

SPUD Date: Not Reported

AB262 SSE OIL\_GAS CAOG13000132089 1/2 - 1 Mile

API #: 0403708884 Well #: 4
Well Status: Plugged Well Type: OG
Operator Name: Atlantic Oil Company Lease Name: Robertson

Field Name: Long Beach Area Name: Northwest Extension

GIS Source: hud Confidential Well: N

Directionally Drilled: N SPUD Date: Not Reported

AC263
South
OIL\_GAS CAOG13000132006
1/2 - 1 Mile

 API #:
 0403708797
 Well #:
 1

 Well Status:
 Plugged
 Well Type:
 OG

 Operator Name:
 A. W. Brooks Production
 Lease Name:
 Abrams

Field Name: Long Beach Area Name: Northwest Extension

GIS Source: hud Confidential Well: N

Directionally Drilled: N SPUD Date: Not Reported

AG264
South OIL\_GAS CAOG13000131964
1/2 - 1 Mile

 API #:
 0403710457
 Well #:
 1

 Well Status:
 Plugged
 Well Type:
 OG

Operator Name: Santa Cruz Island Co. Lease Name: Benton Smith
Field Name: Long Beach Area Name: Northwest Extension

GIS Source: hud Confidential Well: N

Map ID Direction Distance

Distance Database EDR ID Number

AA265 SSW 1/2 - 1 Mile

SW OIL\_GAS CAOG13000132073

 API #:
 0403708868
 Well #:
 1

 Well Status:
 Plugged
 Well Type:
 OG

Operator Name: State of California Lease Name: Markham-Maud Anna Field Name: Long Beach Area Name: Morthwest Extension

GIS Source: hud Confidential Well: N

Directionally Drilled: N SPUD Date: Not Reported

AH266

SSW OIL\_GAS CAOG13000131073
1/2 - 1 Mile

 API #:
 0403709535
 Well #:
 33

 Well Status:
 Plugged
 Well Type:
 OG

 Operator Name:
 State of California
 Lease Name:
 Preston

Field Name: Long Beach Area Name: Northwest Extension

GIS Source: hud Confidential Well: N

Directionally Drilled: N SPUD Date: Not Reported

AC267 South 1/2 - 1 Mile

South OIL\_GAS CAOG13000132207

 API #:
 0403710547
 Well #:
 23

 Well Status:
 Plugged
 Well Type:
 OG

Operator Name: A. S. Johnston Drilling Corp.

Lease Name: Lease by A. S. Johnston Drilling Corp.

Field Name: Long Beach Area Name: Northwest Extension

GIS Source: hud Confidential Well: N

Directionally Drilled: N SPUD Date: Not Reported

AE268 SW

SW OIL\_GAS CAOG13000132126 1/2 - 1 Mile

 API #:
 0403708921
 Well #:
 5

 Well Status:
 Plugged
 Well Type:
 OG

Operator Name: Atlantic Richfield Company

Lease Name: Bixby Field Name: Long Beach

Area Name: Northwest Extension GIS Source: hud Confidential Well: N Directionally Drilled: N

SPUD Date: Not Reported

Map ID Direction Distance

1/2 - 1 Mile

Distance Database EDR ID Number

AC269
South OIL\_GAS
1/2 - 1 Mile

 API #:
 0403709341
 Well #:
 2

 Well Status:
 Plugged
 Well Type:
 OG

Operator Name:

A. J. Delaney
Lease Name:
Lease by A. J. Delaney
Area Name:
Northwest Extension

GIS Source: hud Confidential Well: N

Directionally Drilled: N SPUD Date: Not Reported

AA270 SW OIL\_GAS CAOG13000132086 1/2 - 1 Mile

 API #:
 0403708881
 Well #:
 1

 Well Status:
 Plugged
 Well Type:
 OG

 Operator Name:
 Atlantic Oil Company
 Lease Name:
 Mcdonald

Field Name: Long Beach Area Name: Northwest Extension

GIS Source: hud Confidential Well: N

Directionally Drilled: N SPUD Date: Not Reported

A1271
SSW OIL\_GAS CAOG13000131074

 API #:
 0403709536
 Well #:
 1

 Well Status:
 Plugged
 Well Type:
 OG

Operator Name: State of California Lease Name: Rhea
Field Name: Long Beach Area Name: Northwest Extension

GIS Source: hud Confidential Well: N

Directionally Drilled: N SPUD Date: Not Reported

AD272 SSE OIL\_GAS CAOG13000132182 1/2 - 1 Mile

 API #:
 0403710522
 Well #:
 8

 Well Status:
 Plugged
 Well Type:
 OG

 Operator Name:
 Shasta Petro. Co.
 Lease Name:
 Shasta

Field Name: Long Beach Area Name: Northwest Extension

GIS Source: hud Confidential Well: N

Directionally Drilled: N SPUD Date: Not Reported

Map ID Direction Distance

Distance Database EDR ID Number

AB273
South OIL\_GAS CAOG13000131126
1/2 - 1 Mile

 API #:
 0403709589
 Well #:
 3

 Well Status:
 Plugged
 Well Type:
 OG

Operator Name: Chiksan Oil Co., Ltd. Lease Name: Lease by Chiksan Oil Co., Ltd.

Field Name: Long Beach Area Name: Northwest Extension

GIS Source: hud Confidential Well: N

Directionally Drilled: N SPUD Date: Not Reported

AE274 SW OIL\_GAS CAOG13000132125 1/2 - 1 Mile

**1/2 - 1 Mile**API #: 0403708920 Well #: 4

Well Status: Plugged Well Type: OG

Operator Name: Atlantic Richfield Company

Lease Name:BixbyField Name:Long BeachArea Name:Northwest ExtensionGIS Source:hud

Confidential Well: N Directionally Drilled: N

SPUD Date: Not Reported

AD275 SSE OIL\_GAS CAOG13000132552 1/2 - 1 Mile

 API #:
 0403711081
 Well #:
 50

 Well Status:
 Plugged
 Well Type:
 OG

Well Status: Plugged Well Type: OG
Operator Name: Phillips Petroleum Company

Lease Name:SignalField Name:Long BeachArea Name:Northwest ExtensionGIS Source:hud

Confidential Well: N Directionally Drilled: Y SPUD Date: Not Reported

AD276 SSE OIL\_GAS CAOG13000132551 1/2 - 1 Mile

API #: 0403711080 Well #: 49

Well Status: Plugged Well Type: OG
Operator Name: Phillips Petroleum Company

Lease Name: Community 1-A Field Name: Long Beach

Area Name: Northwest Extension GIS Source: hud Confidential Well: N Directionally Drilled: Y

Confidential Well: N Directionally Drilled: SPUD Date: Not Reported

Map ID Direction Distance

Distance Database EDR ID Number

AB277 South 1/2 - 1 Mile

0403710416 Well #: 2

OIL\_GAS

CAOG13000131925

 API #:
 0403710416
 Well #:
 2

 Well Status:
 Plugged
 Well Type:
 OG

Operator Name: R. F. Oakes, E. E. Combs, et al

Lease Name:CharlieField Name:Long BeachArea Name:Northwest ExtensionGIS Source:hudConfidential Well:NDirectionally Drilled:Y

SPUD Date: Not Reported

AH278
SSW
OIL\_GAS CAOG13000132064
1/2 - 1 Mile

API #: 0403708859 Well #: 35
Well Status: Plugged Well Type: OG
Operator Name: State of California Lease Name: Johnston

Field Name: Long Beach Area Name: Northwest Extension

GIS Source: hud Confidential Well:

Directionally Drilled: N SPUD Date: Not Reported

AD279
SSE OIL\_GAS CAOG13000131315
1/2 - 1 Mile

 API #:
 0403709783
 Well #:
 1

 Well Status:
 Plugged
 Well Type:
 OG

 Operator Name:
 A. L. Frye
 Lease Name:
 Rudy

Field Name: Long Beach Area Name: Northwest Extension

GIS Source: hud Confidential Well: N

Directionally Drilled: N SPUD Date: Not Reported

AG280
South OIL\_GAS CAOG13000130914
1/2 - 1 Mile

API #: 0403709375 Well #: 26
Well Status: Plugged Well Type: OG
Operator Name: Delaney Petroleum Corp. Lease Name: Herwick

Field Name: Long Beach Area Name: Northwest Extension

GIS Source: hud Confidential Well: N

Map ID Direction Distance

Database EDR ID Number

AJ281 SSE 1/2 - 1 Mile

OIL\_GAS CAOG13000132550

API#: 0403711079 Well #: 48 Well Status: Plugged Well Type: OG

Phillips Petroleum Company Operator Name:

Lease Name: Community 1-A Field Name: Long Beach Northwest Extension GIS Source: Area Name: hud Confidential Well: Directionally Drilled:

SPUD Date: Not Reported

**AE282** 

CAOG13000132066 OIL\_GAS 1/2 - 1 Mile

API#: 0403708861 Well #: Well Type: OG Well Status: Plugged

State of California Operator Name: Lease Name: Johnston-Mcdonald Field Name: Long Beach Area Name: Northwest Extension

GIS Source: hud Confidential Well:

SPUD Date: Directionally Drilled: Ν Not Reported

AJ283 SSE 1/2 - 1 Mile

CAOG13000132812 OIL\_GAS

API#: 0403711346 Well #: Well Status: Well Type: OG Plugged

Phillips Petroleum Company Operator Name:

Field Name: Long Beach Lease Name: Signal Area Name: Northwest Extension GIS Source: hud Confidential Well: Directionally Drilled:

SPUD Date: Not Reported

AD284 SSE 1/2 - 1 Mile OIL\_GAS CAOG13000130980

API#: 0403709442 Well #: Well Type: Plugged OG Well Status:

Estate of Louise E. Dabney Operator Name:

Lease Name: Lease by Estate of Louise E. Dabney

Field Name: Long Beach Area Name: Northwest Extension

GIS Source: Confidential Well: hud

Map ID Direction Distance

Distance Database EDR ID Number

AG285
South OIL\_GAS CAOG13000131924
1/2 - 1 Mile

 API #:
 0403710415
 Well #:
 1

 Well Status:
 Plugged
 Well Type:
 OG

Operator Name: F. E. Null & R. V. Hearons

Lease Name: Lease by F. E. Null & R. V. Hearons

Field Name: Long Beach Area Name: Northwest Extension

GIS Source: hud Confidential Well: N

Directionally Drilled: N SPUD Date: Not Reported

AG286
South OIL\_GAS CAOG13000133337
1/2 - 1 Mile

 API #:
 0403712426
 Well #:
 4

 Well Status:
 Plugged
 Well Type:
 OG

Operator Name: Wood-Callahan Oil Co., Ltd.

Lease Name: Lease by Wood-Callahan Oil Co., Ltd.

Field Name: Long Beach Area Name: Northwest Extension

GIS Source: hud Confidential Well: N

Directionally Drilled: N SPUD Date: Not Reported

AC287
South OIL\_GAS CAOG13000133516
1/2 - 1 Mile

API#: 0403700389 Well #: Well Status: Well Type: OG Active 888-5 Partners, LLC Lease Name: Operator Name: Leavell Field Name: Long Beach Area Name: Old GIS Source: **GPS** Confidential Well: Ν

Directionally Drilled: N SPUD Date: Not Reported

AC288

South OIL\_GAS CAOG13000131164 1/2 - 1 Mile

API#: 0403709629 Well #: Well Type: Plugged OG Well Status: Operator Name: Coast Supply Company Ltd. Lease Name: Vesta Field Name: Long Beach Area Name: Old GIS Source: hud Confidential Well:

Map ID Direction Distance

Database EDR ID Number

**AJ289** SSE

OIL\_GAS CAOG13000132962 1/2 - 1 Mile

API#: 0403713524 Well #: 1 Well Status: Plugged Well Type: OG Coast Supply Company Ltd. Bennett Operator Name: Lease Name:

Field Name: Northwest Extension Long Beach Area Name:

Confidential Well: GIS Source: hud

Directionally Drilled: Ν SPUD Date: Not Reported

AD290

SSE 1/2 - 1 Mile OIL\_GAS CAOG13000130969

API#: 0403709431 Well #: Well Status: Plugged Well Type:

D. B. M. Oil Company Lease Name: Lease by D. B. M. Oil Company Operator Name:

Field Name: Area Name: Northwest Extension Long Beach

GIS Source: hud Confidential Well:

Directionally Drilled: SPUD Date: Not Reported

AG291 South 1/2 - 1 Mile OIL\_GAS CAOG13000131284

API#: 0403709751 Well #: 15 Well Status: Plugged Well Type: OG

Operator Name: Featherstone & Preston Inc.

Field Name: Lease Name: Featherstone Long Beach GIS Source: Area Name: Northwest Extension hud **Directionally Drilled:** Confidential Well:

SPUD Date: Not Reported

**AK292** South 1/2 - 1 Mile OIL\_GAS CAOG13000131430

API#: 0403709903 Well #: 5-A Well Status: Plugged Well Type:

Operator Name: Ring Oil Co. Lease Name: Lease by Ring Oil Co. Field Name: Long Beach Northwest Extension Area Name:

GIS Source: hud Confidential Well:

Map ID Direction Distance

Database EDR ID Number

**AK293** SSE 1/2 - 1 Mile

OIL\_GAS CAOG13000131429

API#: 0403709902 Well #: 5 Well Status: Idle Well Type: OG

Ring Oil Co. Lease by Ring Oil Co. Operator Name: Lease Name: Field Name: Long Beach Northwest Extension Area Name:

Confidential Well: GIS Source: hud

Directionally Drilled: Ν SPUD Date: Not Reported

AH294

OIL\_GAS CAOG13000131076 SSW 1/2 - 1 Mile

API#: 0403709538 Well #: Well Status: Plugged Well Type: OG

State of California Lease Name: Richfield-Bixby Operator Name: Field Name: Long Beach Area Name: Northwest Extension

GIS Source: hud Confidential Well:

Directionally Drilled: SPUD Date: Not Reported

AG295

South 1/2 - 1 Mile OIL\_GAS CAOG13000131028

API#: 0403709490 Well #: 22 Well Status: Plugged Well Type: OG

Operator Name: Estate of Louise E. Dabney

Craig-Burns Field Name: Lease Name: Long Beach Northwest Extension GIS Source: Area Name: hud

**Directionally Drilled:** Confidential Well:

SPUD Date: Not Reported

**AL296** 

South 1/2 - 1 Mile OIL\_GAS CAOG13000131114

API#: 0403709576 Well #: Well Status: Well Type: OG Active Operator Name: 888-5 Partners, LLC Lease Name: Cather Field Name: Area Name: Old

Long Beach GIS Source: **GPS** Confidential Well: Ν

Map ID Direction Distance

Database EDR ID Number

AD297 SSE

OIL\_GAS CAOG13000131015 1/2 - 1 Mile

API#: 0403709477 Well #: 80 Well Status: Plugged Well Type: OG

Operator Name: Estate of Louise E. Dabney

Lease by Estate of Louise E. Dabney Lease Name:

Field Name: Long Beach Area Name: Northwest Extension

GIS Source: hud Confidential Well:

SPUD Date: Directionally Drilled: Ν Not Reported

**AJ298** 

OIL\_GAS CAOG13000131435 SSE 1/2 - 1 Mile

0403709908 API#: Well #: Well Type: OG Well Status: Plugged

Operator Name: Robal Petro. Ltd. Lease Name: Lease by Robal Petro. Ltd. Field Name: Long Beach Area Name: Northwest Extension

GIS Source: hud Confidential Well:

SPUD Date: Directionally Drilled: Ν Not Reported

AD299

SSE 1/2 - 1 Mile OIL\_GAS CAOG13000131271

API#: 0403709738 Well #: Well Status: Idle Well Type: OG

F. E. Fairfield & A. D. Mitchell Operator Name:

Lease by F. E. Fairfield & A. D. Mitchell Lease Name:

Field Name: Long Beach Area Name: Northwest Extension

GIS Source: hud Confidential Well:

Directionally Drilled: SPUD Date: Ν Not Reported

AG300 South 1/2 - 1 Mile OIL\_GAS CAOG13000132162

API#: 0403708957 Well #: Plugged OG Well Status: Well Type:

Atlantic Richfield Company Operator Name:

Lease Name: Jameco Field Name: Long Beach Area Name: Northwest Extension GIS Source: hud Confidential Well: Directionally Drilled: Ν

SPUD Date: Not Reported

Map ID Direction Distance

Database EDR ID Number

AJ301 SSE 1/2 - 1 Mile

OIL\_GAS CAOG13000132632

API#: 0403711164 Well #: Well Status: Plugged Well Type: OG

Walter P. Temple Oil Co. Lease by Walter P. Temple Oil Co. Operator Name: Lease Name:

Field Name: Northwest Extension Long Beach Area Name:

Confidential Well: GIS Source: hud

Directionally Drilled: Ν SPUD Date: Not Reported

AD302

AG303

SSE 1/2 - 1 Mile OIL\_GAS CAOG13000130896

API#: 0403709356 Well #: Well Status: Plugged Well Type:

Delaney Petroleum Corp. Lease Name: Lease by Delaney Petroleum Corp. Operator Name:

Field Name: Long Beach Area Name: Northwest Extension

GIS Source: hud Confidential Well:

Directionally Drilled: SPUD Date: Not Reported

South 1/2 - 1 Mile

API#: 0403710066 Well #: 1 Well Type: Well Status: Plugged OG

Lease Name: Lease by Harry E. MacAdam Operator Name: Harry E. MacAdam Field Name: Long Beach Area Name: Northwest Extension

Confidential Well: GIS Source: hud Ν

Directionally Drilled: SPUD Date: Ν Not Reported

AM304 WSW 1/2 - 1 Mile OIL\_GAS CAOG13000131327

API#: 0403709797 Well #: 5-4 Well Status: Plugged Well Type: OG Operator Name: CRG Properties Ltd. Lease Name: Nwlbu Long Beach Field Name: Area Name: Old GIS Source: **GPS** Confidential Well: Ν

Directionally Drilled: Ν SPUD Date: Not Reported

OIL\_GAS

Map ID Direction Distance

Well Status:

Distance Database EDR ID Number

AM305 WSW OIL\_GAS CAOG13000133521 1/2 - 1 Mile

 API #:
 0403700397
 Well #:
 5-2

 Well Status:
 Plugged
 Well Type:
 OG

 Operator Name:
 CRG Properties Ltd.
 Lease Name:
 Nwlbu

Field Name: Long Beach Area Name: Northwest Extension

GIS Source: GPS Confidential Well:

Directionally Drilled: N SPUD Date: 04/08/1938

AM306 WSW OIL\_GAS CAOG13000131326 1/2 - 1 Mile

API#: 0403709796 Well #: 5-3 Well Status: Plugged Well Type: OG CRG Properties Ltd. Lease Name: Nwlbu Operator Name: Field Name: Long Beach Area Name: Old GPS GIS Source: Confidential Well: Ν

Directionally Drilled: N SPUD Date: 05/05/1938

AF307

1/2 - 1 Mile

API #: 0403710552 Well #: 38

Operator Name: A. S. Johnston Drilling Corp.

Lease Name: Lease by A. S. Johnston Drilling Corp.

Plugged

Field Name: Long Beach Area Name: Northwest Extension

Well Type:

GIS Source: hud Confidential Well: N

Directionally Drilled: N SPUD Date: Not Reported

AH308
SSW OIL\_GAS CAOG13000132063
1/2 - 1 Mile

API #: 0403708858 Well #: 21
Well Status: Plugged Well Type: OG
Operator Name: State of California Lease Name: Johnston

Field Name: Long Beach Area Name: Northwest Extension

GIS Source: hud Confidential Well: N

Directionally Drilled: N SPUD Date: Not Reported

OIL\_GAS

OG

Map ID Direction Distance

Database EDR ID Number

**AK309** SSE 1/2 - 1 Mile

OIL\_GAS CAOG13000131027

API#: 0403709489 Well #: 15 Well Status: Plugged Well Type: OG

Operator Name: Estate of Louise E. Dabney

Lease Name: Craig-Burns Field Name: Long Beach Northwest Extension GIS Source: Area Name: hud Confidential Well: Directionally Drilled:

SPUD Date: Not Reported

AJ310 CAOG13000130970 OIL\_GAS SSE 1/2 - 1 Mile

API#: 0403709432 Well #: Well Type: Well Status: Plugged OG

Operator Name: D. B. M. Oil Company Lease Name: Lease by D. B. M. Oil Company

Field Name: Long Beach Area Name: Northwest Extension

GIS Source: hud Confidential Well:

SPUD Date: Directionally Drilled: Ν Not Reported

AN311 WSW

1/2 - 1 Mile API#: 0403709795 Well #: 5-1

Well Status: Well Type: OG Plugged Pacific Energy Resources Ltd. Operator Name:

Field Name: Long Beach Lease Name: Nwlbu Area Name: Northwest Extension GIS Source: hud Confidential Well: **Directionally Drilled:** Ν

SPUD Date: Not Reported

AG312 South 1/2 - 1 Mile OIL\_GAS CAOG13000131116

API#: 0403709578 Well #: Well Type: OG Well Status: Active

Lease Name: Cather-Cherokee Operator Name: 888-6 Partners, LLC

Field Name: Long Beach Area Name: Old GIS Source: **GPS** Confidential Well:

Directionally Drilled: SPUD Date: Not Reported Ν

OIL\_GAS

Map ID Direction Distance

Distance Database EDR ID Number

Al313 SSW 1/2 - 1 Mile

SW OIL\_GAS CAOG13000131088

 API #:
 0403709550
 Well #:
 1

 Well Status:
 Plugged
 Well Type:
 OG

 Operator Name:
 State of California
 Lease Name:
 Venago

Field Name: Long Beach Area Name: Northwest Extension

GIS Source: hud Confidential Well: N

Directionally Drilled: N SPUD Date: Not Reported

AJ314

SSE OIL\_GAS CAOG13000130982 1/2 - 1 Mile

 API #:
 0403709444
 Well #:
 2

 Well Status:
 Plugged
 Well Type:
 OG

Operator Name: Estate of Louise E. Dabney

Lease Name: Lease by Estate of Louise E. Dabney

Field Name: Long Beach Area Name: Northwest Extension

GIS Source: hud Confidential Well: N

Directionally Drilled: N SPUD Date: Not Reported

AO315 South 1/2 - 1 Mile

South OIL\_GAS CAOG13000132040

 API #:
 0403708835
 Well #:
 1

 Well Status:
 Plugged
 Well Type:
 OG

 Operator Name:
 State of California
 Lease Name:
 A & E

Field Name: Long Beach Area Name: Northwest Extension

GIS Source: hud Confidential Well: N

Directionally Drilled: N SPUD Date: Not Reported

AL316

South OIL\_GAS CAOG13000131736 1/2 - 1 Mile

 API #:
 0403710220
 Well #:
 1

 Well Status:
 Plugged
 Well Type:
 OG

 Operator Name:
 The Petro. Co.
 Lease Name:
 Nigus

Field Name: Long Beach Area Name: Northwest Extension

GIS Source: hud Confidential Well: N

Map ID Direction Distance

Database EDR ID Number

AH317 SSW 1/2 - 1 Mile

0403708857 Well #: 20

OIL\_GAS

CAOG13000132062

API#: Well Status: Plugged Well Type: OG State of California Operator Name: Lease Name: Johnston

Field Name: Long Beach Area Name: Northwest Extension

Confidential Well: GIS Source: hud

Directionally Drilled: Ν SPUD Date: Not Reported

**AL318** 

OIL\_GAS CAOG13000131600 South 1/2 - 1 Mile

API#: 0403710079 Well #: Well Status: Plugged Well Type: OG

Lease Name: Operator Name: A. N. Macrate Lease by A. N. Macrate Field Name: Long Beach Area Name: Northwest Extension

GIS Source: hud Confidential Well:

Directionally Drilled: SPUD Date: Not Reported

AH319

SSW 1/2 - 1 Mile OIL\_GAS CAOG13000132065

API#: 0403708860 Well #: 36 Well Type: Well Status: Plugged OG State of California Lease Name: Operator Name: Johnston

Field Name: Long Beach Area Name: Northwest Extension

Confidential Well: GIS Source: hud

Directionally Drilled: Ν SPUD Date: Not Reported

AJ320

SSE 1/2 - 1 Mile OIL\_GAS CAOG13000131258

API#: 0403709725 Well #: Well Status: Plugged Well Type: OG

Operator Name: Davis Investment LLC Lease Name: Lease by Davis Investment LLC

Long Beach Field Name: Old Area Name: GIS Source: hud Confidential Well:

Map ID Direction

Distance Database EDR ID Number

AG321
South OIL\_GAS CAOG13000130968
1/2 - 1 Mile

 API #:
 0403709430
 Well #:
 67

 Well Status:
 Plugged
 Well Type:
 OG

Operator Name: D. B. M. Oil Company Lease Name: Lease by D. B. M. Oil Company

Field Name: Long Beach Area Name: Northwest Extension

GIS Source: hud Confidential Well: N

Directionally Drilled: N SPUD Date: Not Reported

AK322
South OIL\_GAS CAOG13000132562
1/2 - 1 Mile

 API #:
 0403711091
 Well #:
 1

 Well Status:
 Plugged
 Well Type:
 OG

Operator Name: Phillips Petroleum Company

Lease Name: Stevens Field Name: Long Beach
Area Name: Northwest Extension GIS Source: hud

Area Name: Northwest Extension GIS Source: hud Confidential Well: N Directionally Drilled: N

SPUD Date: Not Reported

AG323
South OIL\_GAS CAOG13000131115
1/2 - 1 Mile

 API #:
 0403709577
 Well #:
 2

 Well Status:
 Active
 Well Type:
 OG

Operator Name: 888-6 Partners, LLC Lease Name: Cather-Cherokee

Field Name: Long Beach Area Name: Old GIS Source: GPS Confidential Well: N

Directionally Drilled: N SPUD Date: Not Reported

AG324
South OIL\_GAS CAOG13000131386
1/2 - 1 Mile

 API #:
 0403709858
 Well #:
 1

 Well Status:
 Idle
 Well Type:
 OG

 Operator Name:
 W. A. Playter
 Lease Name:
 Bunny

Field Name: Long Beach Area Name: Northwest Extension

GIS Source: hud Confidential Well: N

Map ID Direction Distance

Database EDR ID Number

AG325 South 1/2 - 1 Mile

OIL\_GAS CAOG13000132008

API#: 0403708799 Well #: 4 Well Status: Plugged Well Type: OG A. W. Brooks Production Operator Name: Lease Name: Macmillan

Field Name: Long Beach Area Name: Northwest Extension

Confidential Well: GIS Source: hud

Directionally Drilled: Ν SPUD Date: Not Reported

AG326

CAOG13000130763 OIL\_GAS South 1/2 - 1 Mile

API#: 0403709222 Well #: Well Status: Active Well Type: OG 888-5 Partners, LLC Lease Name: Operator Name: Lamb

Field Name: Long Beach Area Name: Old GPS GIS Source: Confidential Well: Ν

Directionally Drilled: Ν SPUD Date: Not Reported

AH327

OIL\_GAS CAOG13000132247 1/2 - 1 Mile

API#: 0403710589 Well #: 1 Well Type: OG Well Status: Plugged

Lease Name: Operator Name: L. T. Mayo **Grant-Miller** Northwest Extension Field Name: Long Beach Area Name:

Confidential Well: GIS Source: hud

Directionally Drilled: Ν SPUD Date: Not Reported

AI328

SSW 1/2 - 1 Mile OIL\_GAS CAOG13000132074

API#: 0403708869 Well #: 1 OG Well Status: Plugged Well Type:

Operator Name: State of California Lease Name: Mayo-Chiksan Long Beach Field Name: Northwest Extension Area Name:

Confidential Well: GIS Source: hud

Map ID Direction Distance

Database EDR ID Number

**AP329** 

OIL\_GAS CAOG13000131078 1/2 - 1 Mile

API#: 0403709540 Well #: 1 OG Well Status: Plugged Well Type:

State of California Shell-Amebco Operator Name: Lease Name: Field Name: Long Beach Area Name: Northwest Extension

Confidential Well: GIS Source: hud

Directionally Drilled: Ν SPUD Date: Not Reported

**AK330** 

SSE 1/2 - 1 Mile CAOG13000130822 OIL\_GAS

API#: 0403709282 Well #: Well Status: Plugged Well Type: OG American Oil Service Lease Name: Operator Name: Shasta

Field Name: Long Beach Area Name: Northwest Extension

GIS Source: hud Confidential Well:

Directionally Drilled: SPUD Date: Not Reported

**AL331** South 1/2 - 1 Mile

OIL\_GAS CAOG13000130758

API#: 0403709216 Well #: 1 Well Type: OG Well Status: Plugged Lease Name: Operator Name: C. E. Braly Fee Old Field Name: Long Beach Area Name: Confidential Well: GIS Source: hud Ν

Directionally Drilled: Ν SPUD Date: Not Reported

AH332 SSW 1/2 - 1 Mile OIL\_GAS CAOG13000132248

API#: 0403710590 Well #: 2 Well Status: Plugged Well Type: OG Operator Name: L. T. Mayo Lease Name: **Grant-Miller** 

Long Beach Field Name: Northwest Extension Area Name:

Confidential Well: GIS Source: hud

Map ID Direction Distance

Database EDR ID Number

AI333 SSW 1/2 - 1 Mile

OIL\_GAS CAOG13000132045

API#: 0403708840 Well #: 1 Well Status: Plugged Well Type: OG

State of California Operator Name: Lease Name: Coast-Alamo Field Name: Long Beach Area Name: Northwest Extension

Confidential Well: GIS Source: hud

Directionally Drilled: Ν SPUD Date: Not Reported

AL334

OIL\_GAS CAOG13000132067 South 1/2 - 1 Mile

API#: 0403708862 Well #: Well Status: Well Type: OG State of California Operator Name: Lease Name: Jones

Field Name: Area Name: Northwest Extension Long Beach

GIS Source: hud Confidential Well:

Directionally Drilled: SPUD Date: Not Reported

**AH335** 

SSW 1/2 - 1 Mile OIL\_GAS CAOG13000132211

API#: 0403710551 Well #: 37 Well Status: Plugged Well Type: OG

Operator Name: A. S. Johnston Drilling Corp.

Lease Name: Lease by A. S. Johnston Drilling Corp.

Field Name: Long Beach Northwest Extension Area Name:

GIS Source: hud Confidential Well:

SPUD Date: Directionally Drilled: Ν Not Reported

AG336

South 1/2 - 1 Mile OIL\_GAS CAOG13000131138

API#: 0403709601 Well #: Well Status: Plugged Well Type: OG Buffum Operator Name: William A. Clark Lease Name:

Field Name: Long Beach Area Name: Northwest Extension

GIS Source: hud Confidential Well:

Map ID Direction Distance

Database EDR ID Number

**AK337** SSE 1/2 - 1 Mile

OIL\_GAS CAOG13000130827

API#: 0403709287 Well #: 1 Well Status: Plugged Well Type: OG Herbert E. Adams Operator Name: Lease Name: Bruce

Field Name: Northwest Extension Long Beach Area Name:

Confidential Well: GIS Source: hud

Directionally Drilled: Ν SPUD Date: Not Reported

**AJ338** 

339

SSE 1/2 - 1 Mile OIL\_GAS CAOG13000131210

API#: 0403709676 Well #: Well Status: Plugged Well Type: OG Lease Name: Operator Name: W. H. Coons Rappaport

Northwest Extension Field Name: Long Beach Area Name:

GIS Source: hud Confidential Well:

Directionally Drilled: SPUD Date: Not Reported

West OIL\_GAS CAOG13000132772 1/2 - 1 Mile

API#: 0403711306 Well #: 1 Well Type: Well Status: Plugged OG

Operator Name: Phillips Petroleum Company

Pacific Electric Field Name: Lease Name: Long Beach Northwest Extension GIS Source: Area Name: hud Confidential Well: **Directionally Drilled:** 

SPUD Date: Not Reported

**AL340** South 1/2 - 1 Mile OIL\_GAS CAOG13000130895

0403709355 API#: Well #: 3 Well Status: Well Type: Plugged

Lease by Delaney Petroleum Corp. Operator Name: Delaney Petroleum Corp. Lease Name:

Field Name: Northwest Extension Long Beach Area Name:

GIS Source: hud Confidential Well:

Map ID Direction Distance

Database EDR ID Number

Al341 SSW 1/2 - 1 Mile

OIL\_GAS CAOG13000133089 0403712101 Well #: 1

API#: Well Status: Plugged Well Type: OG R. B. Watkins Wolter Operator Name: Lease Name:

Field Name: Northwest Extension Long Beach Area Name:

Confidential Well: GIS Source: hud

Directionally Drilled: Ν SPUD Date: Not Reported

AN342 **WSW** 

OIL\_GAS CAOG13000131318 1/2 - 1 Mile

API#: 0403709788 Well #: 6-1 Well Status: Plugged Well Type: OG

Operator Name: Pacific Energy Resources Ltd.

Field Name: Long Beach Lease Name: Nwlbu Area Name: Northwest Extension GIS Source: hud Confidential Well: Directionally Drilled:

SPUD Date: Not Reported

AJ343 SSE 1/2 - 1 Mile

OIL\_GAS

API#: 0403710550 Well #: Well Status: Plugged Well Type:

D. B. M. Oil Company Lease Name: Lease by D. B. M. Oil Company Operator Name:

Field Name: Long Beach Northwest Extension Area Name:

GIS Source: hud Confidential Well:

Directionally Drilled: Ν SPUD Date: Not Reported

AO344

SSW 1/2 - 1 Mile OIL\_GAS CAOG13000132075

API#: 0403708870 Well #: Well Status: Plugged Well Type: OG State of California Operator Name: Lease Name: Mills

Field Name: Long Beach Area Name: Northwest Extension

GIS Source: hud Confidential Well:

Directionally Drilled: Ν SPUD Date: Not Reported

Map ID Direction Distance

Database EDR ID Number

**AK345** South

OIL\_GAS CAOG13000131269 1/2 - 1 Mile

API#: 0403709736 Well #: 1 Well Status: Plugged Well Type: OG Exeter Oil Co. Stevens Operator Name: Lease Name:

Field Name: Long Beach Area Name: Northwest Extension

Confidential Well: GIS Source: hud

Directionally Drilled: Ν SPUD Date: Not Reported

**AH346** 

SSW 1/2 - 1 Mile OIL\_GAS CAOG13000132205

API#: 0403710545 Well #: 19 Well Status: Plugged Well Type: OG

A. S. Johnston Drilling Corp. Operator Name:

Lease Name: Lease by A. S. Johnston Drilling Corp.

Field Name: Long Beach Area Name: Northwest Extension

GIS Source: hud Confidential Well:

SPUD Date: Directionally Drilled: Ν Not Reported

AK347 SSE

CAOG13000131434 OIL\_GAS 1/2 - 1 Mile

API#: 0403709907 Well #: Well Type: OG Well Status: Plugged

Ring Oil Co. Lease Name: Sam Johnson Operator Name: Field Name: Long Beach Northwest Extension Area Name:

GIS Source: hud Confidential Well:

Directionally Drilled: Ν SPUD Date: Not Reported

**AK348** 

SSE 1/2 - 1 Mile OIL\_GAS CAOG13000130900

API#: 0403709360 Well #: 3 Well Status: Well Type: OG Plugged Cather Operator Name: Delaney Petroleum Corp. Lease Name:

Field Name: Long Beach Area Name: Northwest Extension

GIS Source: hud Confidential Well:

Map ID Direction Distance

Database EDR ID Number

AG349 South 1/2 - 1 Mile

0403710077 Well #: 2(Repetto)

OIL\_GAS

CAOG13000131598

API#: Well Status: Idle Well Type: OG

Lease by A. N. Macrate Operator Name: A. N. Macrate Lease Name: Field Name: Northwest Extension Long Beach Area Name:

Confidential Well: GIS Source: hud

Directionally Drilled: Ν SPUD Date: Not Reported

AM350

OIL\_GAS CAOG13000132060 **WSW** 1/2 - 1 Mile

API#: 0403708855 Well #: Well Status: Plugged Well Type: OG

State of California Operator Name: Lease Name: Gen. Exp. Amebco Field Name: Long Beach Area Name: Northwest Extension

GIS Source: hud Confidential Well:

Directionally Drilled: SPUD Date: Not Reported

AQ351 1/2 - 1 Mile

OIL\_GAS CAOG13000133178

API#: 0403712192 Well #: 7 Well Type: OG Well Status: Plugged Lease Name: Operator Name: Yunker, Morton & Dolley Wolter

Field Name: Long Beach Area Name: Northwest Extension

Confidential Well: GIS Source: hud

Directionally Drilled: Ν SPUD Date: Not Reported

AN352 WSW 1/2 - 1 Mile OIL\_GAS CAOG13000133439

API#: 0403725193 Well #: 2A Well Status: Plugged Well Type: СН

Operator Name: Shell Western E&P Inc. Lease Name: Bixby Core Hole Long Beach Field Name: Northwest Extension Area Name:

GIS Source: hud Confidential Well:

Map ID Direction Distance

Distance Database EDR ID Number

AL353
South OIL\_GAS CAOG13000131412
1/2 - 1 Mile

API#: 0403709885 Well #: 1 Well Status: Active Well Type: OG Remora Operating CA, LLC Operator Name: Lease Name: Bott Field Name: Long Beach Area Name: Old GPS Confidential Well: GIS Source: Ν

Directionally Drilled: N SPUD Date: Not Reported

AJ354
SSE OIL\_GAS CAOG13000131907
1/2 - 1 Mile

 API #:
 0403710397
 Well #:
 1

 Well Status:
 Plugged
 Well Type:
 OG

 Operator Name:
 N. B. & M. Oil Co.
 Lease Name:
 Aidlin

Field Name: Long Beach Area Name: Northwest Extension

GIS Source: hud Confidential Well: N

Directionally Drilled: N SPUD Date: Not Reported

AL355
South OIL\_GAS CAOG13000132226
1/2 - 1 Mile

 API #:
 0403710566
 Well #:
 1

 Well Status:
 Plugged
 Well Type:
 OG

 Operator Name:
 Julian Petroleum Corp.
 Lease Name:
 K. M. & B.

Field Name: Long Beach Area Name: Northwest Extension

GIS Source: hud Confidential Well: N

Directionally Drilled: N SPUD Date: Not Reported

AK356
South OIL\_GAS CAOG13000131117
1/2 - 1 Mile

API#: 0403709579 Well #: OG Well Status: Active Well Type: Operator Name: Remora Operating CA, LLC Lease Name: James Long Beach Field Name: Old Area Name: GPS Confidential Well: GIS Source: Ν

Map ID Direction Distance

Database EDR ID Number

**AK357** SSE 1/2 - 1 Mile

OIL\_GAS CAOG13000131103

API#: 0403709565 Well #: 1 Well Status: Plugged Well Type: OG Canadian Capital Corp. W.M.C. Operator Name: Lease Name:

Field Name: Northwest Extension Long Beach Area Name:

Confidential Well: GIS Source: hud

Directionally Drilled: Ν SPUD Date: Not Reported

**AL358** 

OIL\_GAS CAOG13000132079 South 1/2 - 1 Mile

API#: 0403708874 Well #: Well Status: Plugged Well Type: OG

State of California N & S Spaulding Operator Name: Lease Name: Field Name: Long Beach Area Name: Northwest Extension

GIS Source: hud Confidential Well:

Directionally Drilled: SPUD Date: Not Reported

**AK359** South 1/2 - 1 Mile

OIL\_GAS CAOG13000132002

API#: 0403708793 Well #: 1 Well Type: Well Status: Plugged OG Lease Name: Operator Name: A. W. Brooks Fee

Field Name: Long Beach Area Name: Northwest Extension

Confidential Well: GIS Source: hud

Directionally Drilled: Ν SPUD Date: Not Reported

**AP360** 

SW 1/2 - 1 Mile OIL\_GAS CAOG13000133438

API#: 0403725192 Well #: 1 Well Status: Plugged Well Type: СН

Operator Name: Shell Western E&P Inc. Lease Name: Bixby Core Hole Long Beach Northwest Extension Field Name: Area Name:

GIS Source: hud Confidential Well:

Map ID Direction Distance

Database EDR ID Number

**AQ361** SSW

OIL\_GAS CAOG13000133397 1/2 - 1 Mile

API#: 0403710592 Well #: 1 Well Status: Plugged Well Type: OG L. T. Mayo Shotliff Operator Name: Lease Name:

Field Name: Northwest Extension Long Beach Area Name:

Confidential Well: GIS Source: hud

Directionally Drilled: Ν SPUD Date: Not Reported

**AR362** 

OIL\_GAS CAOG13000131012 South 1/2 - 1 Mile

API#: 0403709474 Well #: 65 Well Status: Plugged Well Type: OG

Operator Name: Estate of Louise E. Dabney

Lease Name: Lease by Estate of Louise E. Dabney

Field Name: Long Beach Area Name: Northwest Extension

GIS Source: hud Confidential Well:

SPUD Date: Directionally Drilled: Ν Not Reported

**AL363** South 1/2 - 1 Mile

CAOG13000131630 OIL\_GAS

API#: 0403710113 Well #: Well Status: Plugged Well Type: OG

Lease by Howard S. Martin Howard S. Martin Lease Name: Operator Name: Field Name: Long Beach Northwest Extension Area Name:

GIS Source: hud Confidential Well:

Directionally Drilled: Ν SPUD Date: Not Reported

**AL364** South 1/2 - 1 Mile

OIL\_GAS CAOG13000133336

API#: 0403712425 Well #: Well Status: Well Type: OG Plugged

Wood-Callahan Oil Co., Ltd. Operator Name:

Lease by Wood-Callahan Oil Co., Ltd. Lease Name:

Field Name: Long Beach Area Name: Northwest Extension

GIS Source: hud Confidential Well:

Map ID Direction Distance

Distance Database EDR ID Number

AR365
South OIL\_GAS CAOG13000131356
1/2 - 1 Mile

 API #:
 0403709826
 Well #:
 1

 Well Status:
 Plugged
 Well Type:
 OG

Operator Name: Harold A. Gilman and J. Farbstein

Lease Name: Lease by Harold A. Gilman and J. Farbstein

Field Name: Long Beach Area Name: Northwest Extension

GIS Source: hud Confidential Well: N

Directionally Drilled: N SPUD Date: Not Reported

AR366
South OIL\_GAS CAOG13000131009
1/2 - 1 Mile

 API #:
 0403709471
 Well #:
 56

 Well Status:
 Plugged
 Well Type:
 OG

Operator Name: Estate of Louise E. Dabney

Lease Name: Lease by Estate of Louise E. Dabney

Field Name: Long Beach Area Name: Northwest Extension

GIS Source: hud Confidential Well: N

Directionally Drilled: N SPUD Date: Not Reported

AO367

South OIL\_GAS CAOG13000132047 1/2 - 1 Mile

 API #:
 0403708842
 Well #:
 38

 Well Status:
 Plugged
 Well Type:
 OG

 Operator Name:
 State of California
 Lease Name:
 Dabney

Field Name: Long Beach Area Name: Northwest Extension

GIS Source: hud Confidential Well: N

Directionally Drilled: N SPUD Date: Not Reported

AS368
SSE OIL\_GAS CAOG13000130965
1/2 - 1 Mile

API#: 0403709427 Well #: 49 Well Type: Plugged OG Well Status: The Termo Company Operator Name: Lease Name: Gallagher Field Name: Long Beach Area Name: Old GIS Source: **GPS** Confidential Well:

Map ID Direction Distance

Database EDR ID Number

**AQ369** SSW 1/2 - 1 Mile OIL\_GAS CAOG13000131832

API#: 0403710321 Well #: 9 Well Status: Plugged Well Type: OG

Jergins Syndicate, Inc. Lease by Jergins Syndicate, Inc. Operator Name: Lease Name:

Field Name: Long Beach Northwest Extension Area Name:

Confidential Well: GIS Source: hud

Directionally Drilled: Ν SPUD Date: Not Reported

AL370 OIL\_GAS CAOG13000131081 South 1/2 - 1 Mile

API#: 0403709543 Well #: Well Status: Plugged Well Type:

State of California Spaulding-Probasco Operator Name: Lease Name: Field Name: Long Beach Area Name: Northwest Extension

GIS Source: hud Confidential Well:

Directionally Drilled: SPUD Date: Not Reported

AM371 OIL\_GAS CAOG13000131092 1/2 - 1 Mile

API#: 0403709554 Well #: 1 Well Type: OG Well Status: Plugged

State of California Lease Name: Operator Name: Winrock-Willis Field Name: Long Beach Area Name: Northwest Extension

Confidential Well: GIS Source: hud Ν

Directionally Drilled: Ν SPUD Date: Not Reported

**AR372** South 1/2 - 1 Mile OIL\_GAS CAOG13000131025

API#: 0403709487 Well #: 5 OG Well Status: Plugged Well Type:

Estate of Louise E. Dabney Operator Name:

Long Beach Craig-Burns Lease Name: Field Name: Northwest Extension Area Name: GIS Source: hud

Confidential Well:

Map ID Direction Distance

Distance Database EDR ID Number

AR373
South
OIL\_GAS CAOG13000130846
1/2 - 1 Mile

 API #:
 0403709306
 Well #:
 1

 Well Status:
 Plugged
 Well Type:
 OG

Operator Name: Apex Petroleum Corporation, Ltd.

Lease Name:NollField Name:Long BeachArea Name:Northwest ExtensionGIS Source:hudConfidential Well:NDirectionally Drilled:N

SPUD Date: Not Reported

AT374
SSE OIL\_GAS CAOG13000132087
1/2 - 1 Mile

 API #:
 0403708882
 Well #:
 1

 Well Status:
 Plugged
 Well Type:
 OG

 Operator Name:
 Atlantic Oil Company
 Lease Name:
 Nedal

Field Name: Long Beach Area Name: Northwest Extension

GIS Source: hud Confidential Well: N

Directionally Drilled: N SPUD Date: Not Reported

AN375
WSW OIL\_GAS CAOG13000131319
1/2 - 1 Mile

 API #:
 0403709789
 Well #:
 6-2

 Well Status:
 Plugged
 Well Type:
 OG

Operator Name: Pacific Energy Resources Ltd.

Lease Name:NwlbuField Name:Long BeachArea Name:Northwest ExtensionGIS Source:hudConfidential Well:NDirectionally Drilled:N

SPUD Date: Not Reported

AK376
South OIL\_GAS CAOG13000131013
1/2 - 1 Mile

 API #:
 0403709475
 Well #:
 71

 Well Status:
 Plugged
 Well Type:
 OG

Operator Name: Estate of Louise E. Dabney

Lease Name: Lease by Estate of Louise E. Dabney

Field Name: Long Beach Area Name: Northwest Extension

GIS Source: hud Confidential Well: N

Map ID Direction Distance

Database EDR ID Number

AT377
SSE OIL\_GAS
1/2 - 1 Mile

 API #:
 0403709495
 Well #:
 50

 Well Status:
 Idle
 Well Type:
 OG

Operator Name: Estate of Louise E. Dabney

 Lease Name:
 O'Donnell
 Field Name:
 Long Beach

 Area Name:
 Northwest Extension
 GIS Source:
 hud

 Confidential Well:
 N
 Directionally Drilled:
 N

SPUD Date: Not Reported

AQ378
SSW OIL\_GAS CAOG13000131480
1/2 - 1 Mile

API #: 0403709956 Well #: 1
Well Status: Plugged Well Type: OG
Operator Name: Hearrell Oil Co. Lease Name: Riedman

Field Name: Long Beach Area Name: Northwest Extension

GIS Source: hud Confidential Well: N

Directionally Drilled: N SPUD Date: Not Reported

AQ379 SSW OIL\_GAS CAOG13000132300 1/2 - 1 Mile

 API #:
 0403710727
 Well #:
 1

 Well Status:
 Plugged
 Well Type:
 OG

 Operator Name:
 Chevron U.S.A. Inc.
 Lease Name:
 Marine Fee

Field Name: Long Beach Area Name: Northwest Extension

GIS Source: hud Confidential Well: N

Directionally Drilled: N SPUD Date: Not Reported

AM380
WSW OIL\_GAS CAOG13000131091
1/2 - 1 Mile

 API #:
 0403709553
 Well #:
 1

 Well Status:
 Plugged
 Well Type:
 OG

Operator Name: State of California Lease Name: Winrock-Encinas Field Name: Long Beach Area Name: Worthwest Extension

GIS Source: hud Confidential Well: N

Directionally Drilled: N SPUD Date: Not Reported

Map ID Direction Distance

Database EDR ID Number

**AS381** SSE

OIL\_GAS CAOG13000133367 1/2 - 1 Mile

API#: 0403710488 Well #: 1 OG Well Status: Plugged Well Type: The Termo Company Patton Operator Name: Lease Name: Field Name: Long Beach Area Name: Old GPS Confidential Well: GIS Source: Ν

Directionally Drilled: Ν SPUD Date: Not Reported

AU382

SSW 1/2 - 1 Mile CAOG13000132794 OIL\_GAS

API#: 0403711328 Well #: 21 Well Status: Plugged Well Type: OG

Operator Name: Phillips Petroleum Company

Field Name: Long Beach Lease Name: Signal Area Name: GIS Source:

Northwest Extension hud Confidential Well: Directionally Drilled:

SPUD Date: Not Reported

AT383 SSE 1/2 - 1 Mile

API#: 0403712080 Well #:

Well Type: Well Status: OG Active

The Termo Company Lease Name: Olive Community Operator Name: Field Name: Old

Long Beach Area Name: GIS Source: **GPS** Confidential Well:

Directionally Drilled: Υ SPUD Date: Not Reported

AT384 SSE 1/2 - 1 Mile OIL\_GAS CAOG13000130971

API#: 0403709433 Well #: 81 Well Status: Plugged Well Type:

D. B. M. Oil Company Operator Name: Lease Name: Lease by D. B. M. Oil Company

Field Name: Northwest Extension Long Beach Area Name:

GIS Source: hud Confidential Well:

Directionally Drilled: Ν SPUD Date: Not Reported

OIL\_GAS

Map ID Direction Distance

Database EDR ID Number

**AS385** SSE 1/2 - 1 Mile

OIL\_GAS CAOG13000131491

API#: 0403709967 Well #: 9 Well Status: Plugged Well Type: OG C. C. Herwick Shasta Operator Name: Lease Name:

Field Name: Northwest Extension Long Beach Area Name:

Confidential Well: GIS Source: hud

Directionally Drilled: Ν SPUD Date: Not Reported

**AS386** 

SSE 1/2 - 1 Mile OIL\_GAS CAOG13000130926

API#: 0403709388 Well #: Well Status: Plugged Well Type: OG Operator Name: L. C. Dougan Lease Name: Herwick

Field Name: Long Beach Area Name: Northwest Extension

GIS Source: hud Confidential Well:

Directionally Drilled: Ν SPUD Date: Not Reported

AT387

OIL\_GAS CAOG13000133066

API#: 0403712078 Well #: 1 Well Type: Well Status: Plugged OG

Victory Oil Company LLC Lease Name: Operator Name: Olive Community Field Name: Long Beach Area Name: Northwest Extension

Confidential Well: GIS Source: hud

Directionally Drilled: SPUD Date: Ν Not Reported

**AQ388** SSW 1/2 - 1 Mile OIL\_GAS CAOG13000131833

API#: 0403710322 Well #: 10 Well Status: Plugged Well Type: OG

Operator Name: Jergins Syndicate, Inc. Lease Name: Lease by Jergins Syndicate, Inc.

Field Name: Long Beach Northwest Extension Area Name:

GIS Source: hud Confidential Well:

Map ID Direction Distance

Database EDR ID Number

**AS389** SSE 1/2 - 1 Mile

OIL\_GAS CAOG13000131393

API#: 0403709865 Well #: 1 Well Status: Plugged Well Type: OG

Primar Oil Corp. Ltd. Lease by Primar Oil Corp. Ltd. Operator Name: Lease Name:

Field Name: Long Beach Northwest Extension Area Name:

Confidential Well: GIS Source: hud

Directionally Drilled: Ν SPUD Date: Not Reported

AT390

SSE 1/2 - 1 Mile OIL\_GAS CAOG13000133067

API#: 0403712079 Well #: Well Status: Plugged Well Type: OG

Victory Oil Company LLC Olive Community Operator Name: Lease Name: Field Name: Long Beach Area Name: Northwest Extension

GIS Source: hud Confidential Well:

Directionally Drilled: SPUD Date: Not Reported

AR391 South 1/2 - 1 Mile

OIL\_GAS CAOG13000131882

API#: 0403710372 Well #: 2 Well Type: Well Status: Plugged OG Lease Name: A. R. Parks Operator Name: Mobil Oil Corporation

Field Name: Long Beach Area Name: Northwest Extension

Confidential Well: GIS Source: hud

Directionally Drilled: SPUD Date: Ν Not Reported

AQ392 SSW 1/2 - 1 Mile OIL\_GAS CAOG13000131830

API#: 0403710319 Well #: 6 Well Status: Plugged Well Type: OG

Operator Name: Jergins Syndicate, Inc. Lease Name: Lease by Jergins Syndicate, Inc.

Field Name: Long Beach Northwest Extension Area Name:

GIS Source: hud Confidential Well:

Map ID Direction Distance

Distance Database EDR ID Number

393 West 1/2 - 1 Mile

OIL\_GAS CAOG13000130788

 API #:
 0403709248
 Well #:
 1

 Well Status:
 Plugged
 Well Type:
 OG

 Operator Name:
 Berry-Loukonen Ltd.
 Lease Name:
 Jones

Field Name: Long Beach Area Name: Northwest Extension

GIS Source: hud Confidential Well: N

Directionally Drilled: N SPUD Date: Not Reported

AQ394

SSW OIL\_GAS CAOG13000131738 1/2 - 1 Mile

API #: 0403710222 Well #: 3
Well Status: Plugged Well Type: OG
Operator Name: Petroleum Securities Co. Lease Name: Bixby

Field Name: Long Beach Area Name: Northwest Extension

GIS Source: hud Confidential Well: N

Directionally Drilled: N SPUD Date: Not Reported

AS395

SSE OIL\_GAS CAOG13000133407 1/2 - 1 Mile

 API #:
 0403710602
 Well #:
 3

 Well Status:
 Plugged
 Well Type:
 OG

 Operator Name:
 Paul F. McKenzie
 Lease Name:
 Beam

Field Name: Long Beach Area Name: Northwest Extension

GIS Source: hud Confidential Well: N

Directionally Drilled: N SPUD Date: Not Reported

AT396

SSE OIL\_GAS CAOG13000131671 1/2 - 1 Mile

 API #:
 0403710154
 Well #:
 2

 Well Status:
 Plugged
 Well Type:
 OG

Operator Name: J. E. O'Donnell Lease Name: Combs & Weaver Field Name: Long Beach Area Name: Northwest Extension

GIS Source: hud Confidential Well: N

Map ID Direction Distance

Distance Database EDR ID Number

AR397
South OIL\_GAS CAOG13000131309
1/2 - 1 Mile

 API #:
 0403709777
 Well #:
 1

 Well Status:
 Plugged
 Well Type:
 OG

Operator Name: Frankley, Andrews & Zellers

Lease Name: Lease by Frankley, Andrews & Zellers

Field Name: Long Beach Area Name: Northwest Extension

GIS Source: hud Confidential Well: N

Directionally Drilled: N SPUD Date: Not Reported

AV398
South OIL\_GAS CAOG13000131079
1/2 - 1 Mile

API #: 0403709541 Well #: 4
Well Status: Plugged Well Type: OG
Operator Name: State of California Lease Name: Southern

Field Name: Long Beach Area Name: Northwest Extension

GIS Source: hud Confidential Well: N

Directionally Drilled: N SPUD Date: Not Reported

AW399
WSW OIL\_GAS CAOG13000131322
1/2 - 1 Mile

 API #:
 0403709792
 Well #:
 8-1

 Well Status:
 Plugged
 Well Type:
 OG

Operator Name: Pacific Energy Resources Ltd.

Lease Name:NwlbuField Name:Long BeachArea Name:Northwest ExtensionGIS Source:hudConfidential Well:NDirectionally Drilled:N

SPUD Date: Not Reported

AT400 SSE OIL\_GAS CAOG13000132559 1/2 - 1 Mile

API#: 0403711088 Well #: 9-1 Well Type: OG Well Status: Active Signal Unit Lease Name: Operator Name: The Termo Company Field Name: Long Beach Area Name: Old GIS Source: **GPS** Confidential Well:

Map ID Direction Distance

Database EDR ID Number

**AS401** SSE

OIL\_GAS CAOG13000133325 1/2 - 1 Mile

API#: 0403712413 Well #: 2 Well Status: Idle Well Type: OG

Lease by H.L. Whiston Operator Name: H.L. Whiston Lease Name: Field Name: Long Beach Northwest Extension Area Name:

Confidential Well: GIS Source: hud

Directionally Drilled: Ν SPUD Date: Not Reported

AW402 **WSW** 

OIL\_GAS CAOG13000131323 1/2 - 1 Mile

API#: 0403709793 Well #: 8-2 Well Status: Plugged Well Type: OG

Operator Name: Pacific Energy Resources Ltd.

Long Beach Lease Name: Nwlbu Field Name: Area Name: Northwest Extension GIS Source: hud

Confidential Well: Directionally Drilled:

SPUD Date: Not Reported

AT403 SSE 1/2 - 1 Mile CAOG13000133069 OIL\_GAS

API#: 0403712081 Well #: Well Status: Well Type: OG Active

The Termo Company Lease Name: Olive Community Operator Name:

Field Name: Long Beach Area Name: Old GIS Source: **GPS** Confidential Well:

Directionally Drilled: Υ SPUD Date: Not Reported

**AR404** OIL\_GAS CAOG13000132593 South 1/2 - 1 Mile

API#: 0403711124 Well #: Well Status: Well Type: OG Plugged

Robert W. Lee, Investments Operator Name:

Lease Name: Styx Field Name: Long Beach Area Name: Old GIS Source: hud Confidential Well: Directionally Drilled:

SPUD Date: Not Reported

Map ID Direction Distance

Database EDR ID Number

**AX405** South

OIL\_GAS CAOG13000131373 1/2 - 1 Mile

API#: 0403709845 Well #: 36 Well Status: Plugged Well Type: OG Operator Name: Lee Grumbaugh Lease Name: Locke

Field Name: Area Name: Northwest Extension Long Beach

Confidential Well: GIS Source: hud

Directionally Drilled: Ν SPUD Date: Not Reported

**AS406** 

SPUD Date:

SSE 1/2 - 1 Mile OIL\_GAS CAOG13000131360

API#: 0403709830 Well #: Well Status: Well Type:

Golden Gate Oil Co. Operator Name: Lease Name: Lease by Golden Gate Oil Co.

Field Name: Area Name: Northwest Extension Long Beach

GIS Source: hud Confidential Well:

Directionally Drilled: SPUD Date: Not Reported

**AR407** 

South OIL\_GAS CAOG13000130847 1/2 - 1 Mile

API#: 0403709307 Well #: 41 Well Type: Well Status: Plugged OG

Operator Name: Apex Petroleum Corporation, Ltd.

Not Reported

S. S. & L. Field Name: Lease Name: Long Beach Northwest Extension GIS Source: Area Name: hud

**Directionally Drilled:** Confidential Well:

**AU408** SSW 1/2 - 1 Mile OIL\_GAS CAOG13000131524

API#: 0403710000 Well #: Well Status: Well Type: OG Idle Operator Name: Hub Oil Co. Lease Name: Woodward

Field Name: Northwest Extension Long Beach Area Name:

GIS Source: hud Confidential Well:

Map ID Direction Distance

Database EDR ID Number

AT409 SSE

OIL\_GAS CAOG13000133070 1/2 - 1 Mile

API#: 0403712082 Well #: 5 Well Status: Plugged Well Type: OG

Victory Oil Company LLC Operator Name: Lease Name: Olive Community Field Name: Long Beach Northwest Extension Area Name:

Confidential Well: GIS Source: hud

Directionally Drilled: SPUD Date: Not Reported

**AR410** 

CAOG13000131414 OIL\_GAS South 1/2 - 1 Mile

API#: 0403709887 Well #: Well Status: Plugged Well Type: OG Operator Name: Kenneth Chen Lease Name: Carlin Field Name: Area Name: Old Long Beach GIS Source: hud Confidential Well: Ν

Directionally Drilled: SPUD Date: Not Reported

**AS411** 

OIL\_GAS CAOG13000133314 1/2 - 1 Mile

API#: 0403712402 Well #: Well Status: Idle Well Type: OG

Operator Name: Western Oil & Refining Co., Gillis, Rec.

Lease Name: Lease by Western Oil & Refining Co., Gillis, Rec.

Field Name: Long Beach Northwest Extension Area Name: Confidential Well:

GIS Source: hud

Directionally Drilled: Ν SPUD Date: Not Reported

AT412

SSE 1/2 - 1 Mile OIL\_GAS CAOG13000131413

API#: 0403709886 Well #: 5 Well Status: Well Type: Plugged

Recknagel Oil Co. Operator Name: Lease Name: Lease by Recknagel Oil Co. Field Name: Northwest Extension Long Beach Area Name:

GIS Source: hud Confidential Well:

Map ID Direction Distance

Database EDR ID Number

**AS413** SSE

OIL\_GAS CAOG13000131431 1/2 - 1 Mile

API#: 0403709904 Well #: 17 Well Status: Plugged Well Type: OG

Lease by Ring Oil Co. Ring Oil Co. Operator Name: Lease Name: Field Name: Long Beach Northwest Extension Area Name:

Confidential Well: GIS Source: hud

Directionally Drilled: Ν SPUD Date: Not Reported

**AU414** SSW

OIL\_GAS CAOG13000132204 1/2 - 1 Mile

API#: 0403710544 Well #: 18 Well Status: Plugged Well Type: OG

A. S. Johnston Drilling Corp. Operator Name:

Lease Name: Lease by A. S. Johnston Drilling Corp.

Field Name: Long Beach Area Name: Northwest Extension

GIS Source: hud Confidential Well:

SPUD Date: Directionally Drilled: Ν Not Reported

AV415 South 1/2 - 1 Mile

CAOG13000132049 OIL\_GAS

API#: 0403708844 Well #: Well Status: Plugged Well Type: OG

State of California Lease Name: Dabney-Scott-Mogle Operator Name: Field Name: Long Beach Northwest Extension Area Name:

Confidential Well: GIS Source: hud

Directionally Drilled: Ν SPUD Date: Not Reported

**AY416** West 1/2 - 1 Mile CAOG13000133519

API#: 0403700392 Well #: 9-4 Well Status: Well Type: OG Plugged CRG Properties Ltd. Operator Name: Lease Name: Nwlbu

Field Name: Long Beach Area Name: Northwest Extension

GIS Source: **GPS** Confidential Well:

08/27/1940 Directionally Drilled: Ν SPUD Date:

OIL\_GAS

Map ID Direction Distance

Distance Database EDR ID Number

AY417
West OIL\_GAS CAOG13000131984
1/2 - 1 Mile

 API #:
 0403706496
 Well #:
 8-3

 Well Status:
 Plugged
 Well Type:
 OG

 Operator Name:
 CRG Properties Ltd.
 Lease Name:
 Nwlbu

Field Name: Long Beach Area Name: Northwest Extension

GIS Source: GPS Confidential Well: N

Directionally Drilled: N SPUD Date: 11/05/1937

AU418
SSW OIL\_GAS CAOG13000133164
1/2 - 1 Mile

 API #:
 0403712177
 Well #:
 1

 Well Status:
 Plugged
 Well Type:
 OG

 Operator Name:
 Woolner Oil Corp., Ltd.
 Lease Name:
 L.B. Fee

Field Name: Long Beach Area Name: Northwest Extension

GIS Source: hud Confidential Well: N

Directionally Drilled: N SPUD Date: Not Reported

AY419
West OIL\_GAS CAOG13000132858
1/2 - 1 Mile

 API #:
 0403706415
 Well #:
 8-4

 Well Status:
 Plugged
 Well Type:
 OG

Operator Name: CRG Properties Ltd. Lease Name: Nwlbu
Field Name: Long Beach Area Name: Northwest Extension

GIS Source: GPS Confidential Well: N

Directionally Drilled: N SPUD Date: Not Reported

AV420
South OIL\_GAS CAOG13000131071
1/2 - 1 Mile

 API #:
 0403709533
 Well #:
 8

 Well Status:
 Plugged
 Well Type:
 OG

Operator Name:State of CaliforniaLease Name:Painted HillsField Name:Long BeachArea Name:Northwest Extension

GIS Source: hud Confidential Well: N

Map ID Direction Distance

Database EDR ID Number

**AS421** SSE 1/2 - 1 Mile

OIL\_GAS CAOG13000130913

API#: 0403709374 Well #: 25 Well Status: Plugged Well Type: OG

Delaney Producing & Refining Co. Operator Name:

Lease Name: Herwick Field Name: Long Beach Northwest Extension Area Name: GIS Source: hud Confidential Well: Directionally Drilled:

SPUD Date: Not Reported

**AS422** OIL\_GAS CAOG13000132009 SSE 1/2 - 1 Mile

API#: 0403708800 Well #: Well Type: OG Well Status: Plugged Operator Name: A. W. Brooks Production Lease Name: Enid

Field Name: Long Beach Area Name: Northwest Extension

GIS Source: hud Confidential Well:

SPUD Date: Directionally Drilled: Ν Not Reported

AT423 SSE 1/2 - 1 Mile CAOG13000131444 OIL\_GAS

API#: 0403709917 Well #: Well Status: Well Type: OG Plugged

Rothschild Oil Co. Lease Name: Lease by Rothschild Oil Co. Operator Name: Field Name: Long Beach Northwest Extension Area Name:

GIS Source: hud Confidential Well:

Directionally Drilled: Ν SPUD Date: Not Reported

**AU424** 

SSW 1/2 - 1 Mile OIL\_GAS CAOG13000131687 API#: 0403710170 Well #:

Well Status: Plugged Well Type: OG J. E. O'Donnell Operator Name: Lease Name: Strader

Field Name: Long Beach Area Name: Northwest Extension

GIS Source: hud Confidential Well:

Map ID Direction Distance

Database EDR ID Number

**AR425** South 1/2 - 1 Mile

OIL\_GAS CAOG13000131881

API#: 0403710371 Well #: 1 Well Status: Plugged Well Type: OG

Mobil Oil Corporation A. R. Parks Operator Name: Lease Name: Field Name: Long Beach Area Name: Northwest Extension

Confidential Well: GIS Source: hud

Directionally Drilled: Ν SPUD Date: Not Reported

**AY426** 

West 1/2 - 1 Mile OIL\_GAS CAOG13000131321

API#: 0403709791 Well #: 9-3 Well Status: Plugged Well Type: OG CRG Properties Ltd. Lease Name: Nwlbu Operator Name:

Field Name: Long Beach Area Name: Northwest Extension

GPS GIS Source: Confidential Well:

Directionally Drilled: Ν SPUD Date: 10/02/1937

**AR427** South 1/2 - 1 Mile

OIL\_GAS CAOG13000131433

API#: 0403709906 Well #: 1 Well Type: OG Well Status: Plugged Lease Name: Operator Name: Ring Oil Co. Grant

Field Name: Long Beach Area Name: Northwest Extension

Confidential Well: GIS Source: hud

Directionally Drilled: Ν SPUD Date: Not Reported

**AR428** South 1/2 - 1 Mile OIL\_GAS CAOG13000131283

API#: 0403709750 Well #: 14 Well Status: Plugged Well Type: OG

Featherstone & Preston Inc. Operator Name:

Long Beach Lease Name: Featherstone Field Name:

Area Name: Northwest Extension GIS Source: hud Confidential Well: Directionally Drilled: Ν

SPUD Date: Not Reported

Map ID Direction Distance

Database EDR ID Number

**AY429** West 1/2 - 1 Mile OIL\_GAS CAOG13000133501

API#: 0403722512 Well #: 8-7 Well Status: Plugged Well Type: OG CRG Properties Ltd. Nwlbu Operator Name: Lease Name:

Field Name: Long Beach Northwest Extension Area Name:

GPS Confidential Well: GIS Source:

Directionally Drilled: SPUD Date: 08/24/1981

AT430 SSE 1/2 - 1 Mile OIL\_GAS CAOG13000131032

API#: 0403709494 Well #: 46 Well Status: Plugged Well Type: OG

Operator Name: Estate of Louise E. Dabney

Not Reported

Lease Name: O'Donnell Field Name: Long Beach GIS Source: Area Name: Northwest Extension hud

Confidential Well: Directionally Drilled: SPUD Date:

AU431 CAOG13000133403 OIL\_GAS SSW 1/2 - 1 Mile

API#: 0403710598 Well #: A-2 Well Type: Well Status: OG Active

P&M Oil Company, Inc. Lease Name: A.S. Johnston Operator Name:

Field Name: Long Beach Area Name: Old

GIS Source: **GPS** Confidential Well:

Directionally Drilled: Ν SPUD Date: Not Reported

AR432 South 1/2 - 1 Mile OIL\_GAS CAOG13000131880

API#: 0403710370 Well #: Well Status: Plugged Well Type: OG Mobil Oil Corporation Parks Operator Name: Lease Name:

Field Name: Long Beach Area Name: Northwest Extension

GIS Source: hud Confidential Well:

Map ID Direction Distance

Distance Database EDR ID Number

AZ433
SSW OIL\_GAS CAOG13000132122
1/2 - 1 Mile

 API #:
 0403708917
 Well #:
 1

 Well Status:
 Plugged
 Well Type:
 OG

Operator Name: Atlantic Richfield Company

Lease Name:Bixby 2Field Name:Long BeachArea Name:Northwest ExtensionGIS Source:hudConfidential Well:NDirectionally Drilled:N

SPUD Date: Not Reported

BA434
South OIL\_GAS CAOG13000132793
1/2 - 1 Mile

 API #:
 0403711327
 Well #:
 20

 Well Status:
 Plugged
 Well Type:
 OG

Operator Name: Phillips Petroleum Company

Lease Name:SignalField Name:Long BeachArea Name:Northwest ExtensionGIS Source:hud

Area Name: Northwest Extension GIS Source: hud Confidential Well: N Directionally Drilled: N

SPUD Date: Not Reported

AX435
South OIL\_GAS CAOG13000131195
1/2 - 1 Mile

 API #:
 0403709661
 Well #:
 4

 Well Status:
 Plugged
 Well Type:
 OG

Operator Name: E. E. Combs Business Trust No. 3

Lease Name: E. E. Combs Field Name: Long Beach Area Name: Northwest Extension GIS Source: hud Confidential Well: N Directionally Drilled: N

SPUD Date: Not Reported

South 1/2 - 1 Mile

AX436

API#: 0403711816 Well #: 1

Well Status: Plugged Well Type: OG

Operator Name: Union Oil Company of California

Lease Name:BixbyField Name:Long BeachArea Name:Northwest ExtensionGIS Source:hudConfidential Well:NDirectionally Drilled:N

SPUD Date: Not Reported

OIL\_GAS

CAOG13000133237

Map ID Direction Distance

Distance Database EDR ID Number

AU437 SSW OIL\_GAS CAOG13000132214 1/2 - 1 Mile

 API #:
 0403710554
 Well #:
 40

 Well Status:
 Plugged
 Well Type:
 OG

Operator Name: A. S. Johnston Drilling Corp.

Lease Name: Lease by A. S. Johnston Drilling Corp.

Field Name: Long Beach Area Name: Northwest Extension

GIS Source: hud Confidential Well: N

Directionally Drilled: N SPUD Date: Not Reported

AV438
South OIL\_GAS CAOG13000131090
1/2 - 1 Mile

API #: 0403709552 Well #: 2
Well Status: Plugged Well Type: OG
Operator Name: State of California Lease Name: Weaver

Field Name: Long Beach Area Name: Northwest Extension

GIS Source: hud Confidential Well: N

Directionally Drilled: N SPUD Date: Not Reported

AT439
SSE OIL\_GAS CAOG13000131129
1/2 - 1 Mile

 API #:
 0403709592
 Well #:
 1

 Well Status:
 Plugged
 Well Type:
 OG

Operator Name: Christopher Oil Co. Lease Name: Clark Oil Co. Field Name: Long Beach Area Name: Northwest Extension

GIS Source: hud Confidential Well: N

Directionally Drilled: N SPUD Date: Not Reported

AX440
South OIL\_GAS CAOG13000130845
1/2 - 1 Mile

 API #:
 0403709305
 Well #:
 35

 Well Status:
 Plugged
 Well Type:
 OG

Operator Name: Apex Petroleum Corporation, Ltd.

Lease Name: Locke Field Name: Long Beach

Area Name: Northwest Extension GIS Source: hud Confidential Well: N Directionally Drilled: N

SPUD Date: Not Reported

Map ID Direction Distance

Distance Database EDR ID Number

AR441
South OIL\_GAS
1/2 - 1 Mile

 API #:
 0403711810
 Well #:
 1

 Well Status:
 Plugged
 Well Type:
 OG

Operator Name: Robert W. Lee, Investments

Lease Name:GreyelField Name:Long BeachArea Name:OldGIS Source:hudConfidential Well:NDirectionally Drilled:N

SPUD Date: Not Reported

AS442 SSE OIL\_GAS CAOG13000132029 1/2 - 1 Mile

 API #:
 0403708821
 Well #:
 1

 Well Status:
 Plugged
 Well Type:
 OG

 Operator Name:
 R. R. Bush Oil Co.
 Lease Name:
 Guichard

Field Name: Long Beach Area Name: Northwest Extension

GIS Source: hud Confidential Well: N

Directionally Drilled: N SPUD Date: Not Reported

AX443
SSE OIL\_GAS CAOG13000130905
1/2 - 1 Mile

API #: 0403709365 Well #: 1
Well Status: Plugged Well Type: OG
Operator Name: Delaney Petroleum Corp. Lease Name: Esser

Field Name: Long Beach Area Name: Northwest Extension

GIS Source: hud Confidential Well: N

Directionally Drilled: N SPUD Date: Not Reported

AT444
SSE OIL\_GAS CAOG13000131683
1/2 - 1 Mile

API#: 0403710166 Well #: 52 Well Status: Well Type: OG Idle J. E. O'Donnell Operator Name: Lease Name: O'Donnell Field Name: Long Beach Area Name: Old GIS Source: hud Confidential Well: Ν

Directionally Drilled: N SPUD Date: Not Reported

CAOG13000133231

Map ID Direction Distance

Database EDR ID Number

AT445 SSE 1/2 - 1 Mile

OIL\_GAS CAOG13000131672

API#: 0403710155 Well #: 20 Well Status: Plugged Well Type: OG J. E. O'Donnell Operator Name: Lease Name: Delaney

Field Name: Northwest Extension Long Beach Area Name:

Confidential Well: GIS Source: hud

Directionally Drilled: Ν SPUD Date: Not Reported

**AS446** 

SSE 1/2 - 1 Mile OIL\_GAS CAOG13000132584

API#: 0403711114 Well #: Well Status: Plugged Well Type: OG Standard Dehydrating Co. Lease Name: Operator Name: Delford

Field Name: Long Beach Area Name: Northwest Extension

GIS Source: hud Confidential Well:

Directionally Drilled: SPUD Date: Not Reported

**BA447** South

OIL\_GAS CAOG13000131931 1/2 - 1 Mile

API#: 0403710422 Well #: 1 Well Type: OG Well Status: Plugged

Lease Name: Odell-Shippey Operator Name: Odell Petro. Corp. Field Name: Long Beach Area Name: Northwest Extension

Confidential Well: GIS Source: hud

Directionally Drilled: SPUD Date: Ν Not Reported

**BA448** South 1/2 - 1 Mile OIL\_GAS CAOG13000131663

API#: 0403710146 Well #: 3 Well Status: Plugged Well Type: OG

Operator Name: J. E. O'Donnell Lease Name: Lease by J. E. O'Donnell Long Beach Field Name: Northwest Extension Area Name:

GIS Source: hud Confidential Well:

Map ID Direction

Distance Database EDR ID Number

AU449
SSW OIL\_GAS CAOG13000131008
1/2 - 1 Mile

 API #:
 0403709470
 Well #:
 50

 Well Status:
 Plugged
 Well Type:
 OG

Operator Name: Estate of Louise E. Dabney

Lease Name: Lease by Estate of Louise E. Dabney

Field Name: Long Beach Area Name: Northwest Extension

GIS Source: hud Confidential Well: N

Directionally Drilled: N SPUD Date: Not Reported

AY450
West OIL\_GAS CAOG13000132963
1/2 - 1 Mile

 API #:
 0403713525
 Well #:
 9-2

 Well Status:
 Plugged
 Well Type:
 OG

 Operator Name:
 CRG Properties Ltd.
 Lease Name:
 Nwlbu

Field Name: Long Beach Area Name: Northwest Extension

GIS Source: GPS Confidential Well: N

Directionally Drilled: N SPUD Date: 02/06/1938

AU451
SSW OIL\_GAS CAOG13000131018
1/2 - 1 Mile

 API #:
 0403709480
 Well #:
 87

 Well Status:
 Plugged
 Well Type:
 OG

Operator Name: Estate of Louise E. Dabney
Lease Name: Lease by Estate of Louise E. Dabney

Field Name: Long Beach Area Name: Northwest Extension

GIS Source: hud Confidential Well: N

Directionally Drilled: N SPUD Date: Not Reported

BA452 South OIL\_GAS CAOG13000130999 1/2 - 1 Mile

 API #:
 0403709461
 Well #:
 29

 Well Status:
 Plugged
 Well Type:
 OG

Operator Name: Estate of Louise E. Dabney

Lease Name: Lease by Estate of Louise E. Dabney

Field Name: Long Beach Area Name: Northwest Extension

GIS Source: hud Confidential Well: N

Map ID Direction Distance

Database EDR ID Number

AV453 South 1/2 - 1 Mile

OIL\_GAS CAOG13000133357

API#: 0403710478 Well #: 1 Well Status: Plugged Well Type: OG Scott Oil Co. Operator Name: Lease Name: Anderson

Field Name: Long Beach Area Name: Northwest Extension

Confidential Well: GIS Source: hud

Directionally Drilled: Ν SPUD Date: Not Reported

AX454 South

OIL\_GAS CAOG13000133230 1/2 - 1 Mile

API#: 0403711809 Well #: 2 Well Status: Active Well Type: OG

Signal Hill Petroleum, Inc. Operator Name:

Eureka Long Beach Lease Name: Field Name: **GPS** Area Name: Old GIS Source: Confidential Well: Directionally Drilled:

SPUD Date: Not Reported

South 1/2 - 1 Mile

**AX455** CAOG13000131035 OIL\_GAS

API#: 0403709497 Well #: Well Status: Well Type: OG Plugged

Estate of Louise E. Dabney Operator Name:

Shepard Trust Field Name: Long Beach Lease Name: Area Name: GIS Source: Northwest Extension hud Confidential Well: **Directionally Drilled:** Ν

SPUD Date: Not Reported

AY456

West 1/2 - 1 Mile OIL\_GAS CAOG13000133520

API#: 0403700393 Well #: 9-6 Well Type: Plugged OG Well Status: CRG Properties Ltd. Lease Name: Operator Name: Nwlbu

Field Name: Long Beach Area Name: Northwest Extension

GIS Source: **GPS** Confidential Well:

Map ID Direction Distance

istance Database EDR ID Number

AY457 West 1/2 - 1 Mile

OIL\_GAS CAOG13000133541

 API #:
 0403700142
 Well #:
 9-5

 Well Status:
 Plugged
 Well Type:
 OG

 Operator Name:
 CRG Properties Ltd.
 Lease Name:
 Nwlbu

Field Name: Long Beach Area Name: Northwest Extension

GIS Source: GPS Confidential Well:

Directionally Drilled: N SPUD Date: 08/27/1940

BB458

South OIL\_GAS CAOG13000131072 1/2 - 1 Mile

API #: 0403709534 Well #: 2
Well Status: Plugged Well Type: OG
Operator Name: State of California Lease Name: Paulin

Field Name: Long Beach Area Name: Northwest Extension

GIS Source: hud Confidential Well: N

Directionally Drilled: N SPUD Date: Not Reported

BC459

SSE OIL\_GAS CAOG13000132917 1/2 - 1 Mile

 API #:
 0403708431
 Well #:
 6

 Well Status:
 Plugged
 Well Type:
 OG

Operator Name: Atlantic Richfield Company

Lease Name:DerryField Name:Long BeachArea Name:Northwest ExtensionGIS Source:hudConfidential Well:NDirectionally Drilled:N

SPUD Date: Not Reported

460 WSW OIL\_GAS CAOG13000133441 1/2 - 1 Mile

 API #:
 0403725195
 Well #:
 4

 Well Status:
 Plugged
 Well Type:
 CH

Operator Name: Shell Western E&P Inc. Lease Name: Bixby Core Hole Field Name: Long Beach Area Name: Northwest Extension

GIS Source: hud Confidential Well: N

Map ID Direction Distance

Distance Database EDR ID Number

BC461 SSE OIL\_GAS CAOG13000133218 1/2 - 1 Mile

 API #:
 0403711797
 Well #:
 3

 Well Status:
 Plugged
 Well Type:
 OG

Operator Name: Two and One Oil Co., Ltd. Lease Name: Two & One
Field Name: Long Beach Area Name: Northwest Extension

Field Name: Long Beach Area Name: N
GIS Source: hud Confidential Well: N

Directionally Drilled: N SPUD Date: Not Reported

AX462
South OIL\_GAS CAOG13000131190
1/2 - 1 Mile

 API #:
 0403709656
 Well #:
 1

 Well Status:
 Plugged
 Well Type:
 OG

Operator Name: R. T. Colter and W. G. McAdoo

Lease Name: King Field Name: Long Beach

Area Name: Northwest Extension GIS Source: hud Confidential Well: N Directionally Drilled: N

SPUD Date: Not Reported

BC463 SSE OIL\_GAS CAOG13000131682 1/2 - 1 Mile

 API #:
 0403710165
 Well #:
 49

 Well Status:
 Plugged
 Well Type:
 OG

 Operator Name:
 J. E. O'Donnell
 Lease Name:
 O'Donnell

Field Name: Long Beach Area Name: Northwest Extension

GIS Source: hud Confidential Well: N

Directionally Drilled: N SPUD Date: Not Reported

AX464
SSE OIL\_GAS CAOG13000130915
1/2 - 1 Mile

 API #:
 0403709376
 Well #:
 3

 Well Status:
 Plugged
 Well Type:
 OG

Operator Name: De Leske Petro. Corp. Lease Name: Lease by De Leske Petro. Corp.

Field Name: Long Beach Area Name: Northwest Extension

GIS Source: hud Confidential Well: N

Map ID Direction Distance

Distance Database EDR ID Number

BA465
South OIL\_GAS CAOG13000130939
1/2 - 1 Mile

 API #:
 0403709401
 Well #:
 14

 Well Status:
 Plugged
 Well Type:
 OG

Operator Name: D D Dunlap Oil Co. Lease Name: Lease by D D Dunlap Oil Co. Field Name: Long Beach Area Name: Northwest Extension

GIS Source: hud Confidential Well: N

Directionally Drilled: N SPUD Date: Not Reported

466
WSW OIL\_GAS CAOG13000133498
1/2 - 1 Mile

 API #:
 0403722295
 Well #:
 8-5

 Well Status:
 Plugged
 Well Type:
 OG

Operator Name: Sun Exploration & Production Co.

Lease Name:NwlbuField Name:Long BeachArea Name:OldGIS Source:hudConfidential Well:NDirectionally Drilled:N

SPUD Date: Not Reported

AX467
SSE OIL\_GAS CAOG13000132749
1/2 - 1 Mile

 API #:
 0403711282
 Well #:
 4

 Well Status:
 Plugged
 Well Type:
 OG

 Operator Name:
 Silver Petro. Co.
 Lease Name:
 Deeds

Field Name: Long Beach Area Name: Northwest Extension

GIS Source: hud Confidential Well: N

Directionally Drilled: N SPUD Date: Not Reported

\_\_\_\_

BB468
South OIL\_GAS CAOG13000132068
1/2 - 1 Mile

API #: 0403708863 Well #: 1
Well Status: Plugged Well Type: OG
Operator Name: State of California Lease Name: Jones-Juan

Field Name: Long Beach Area Name: Northwest Extension

GIS Source: hud Confidential Well: N

Map ID Direction Distance

Distance Database EDR ID Number

BB469
South OIL\_GAS CAOG13000131649
1/2 - 1 Mile

 API #:
 0403710132
 Well #:
 1

 Well Status:
 Plugged
 Well Type:
 OG

 Operator Name:
 Estate of Kenneth Mills
 Lease Name:
 M-W

Operator Name: Estate of Kenneth Mills Lease Name: M-W
Field Name: Long Beach Area Name: Northwest Extension

GIS Source: hud Confidential Well: N

Directionally Drilled: N SPUD Date: Not Reported

AV470 South OIL\_GAS CAOG13000132072 1/2 - 1 Mile

API #: 0403708867 Well #: 1-A
Well Status: Plugged Well Type: OG
Operator Name: State of California Lease Name: Main

Field Name: Long Beach Area Name: Northwest Extension

GIS Source: hud Confidential Well: N

Directionally Drilled: N SPUD Date: Not Reported

AX471
South
1/2 - 1 Mile
OIL\_GAS CAOG13000131679

 API #:
 0403710162
 Well #:
 44

 Well Status:
 Plugged
 Well Type:
 OG

 Operator Name:
 J. E. O'Donnell
 Lease Name:
 O'Donnell

Field Name: Long Beach Area Name: Northwest Extension

GIS Source: hud Confidential Well: N

Directionally Drilled: N SPUD Date: Not Reported

BD472 SSE OIL\_GAS CAOG13000131661 1/2 - 1 Mile

 API #:
 0403710144
 Well #:
 1

 Well Status:
 Plugged
 Well Type:
 OG

Operator Name: J. E. O'Donnell Lease Name: Lease by J. E. O'Donnell Field Name: Long Beach Area Name: Northwest Extension

GIS Source: hud Confidential Well: N

Map ID Direction Distance

SPUD Date:

Distance Database EDR ID Number

BA473 SSW OIL\_GAS CAOG13000131000 1/2 - 1 Mile

 API #:
 0403709462
 Well #:
 30

 Well Status:
 Plugged
 Well Type:
 OG

Operator Name: Estate of Louise E. Dabney

Lease Name: Lease by Estate of Louise E. Dabney

Field Name: Long Beach Area Name: Northwest Extension

GIS Source: hud Confidential Well: N

Directionally Drilled: N SPUD Date: Not Reported

BC474
SSE OIL\_GAS CAOG13000132868
1/2 - 1 Mile

 API #:
 0403708382
 Well #:
 4

 Well Status:
 Plugged
 Well Type:
 OG

Operator Name: Atlantic Richfield Company

Lease Name: Guichard Field Name: Long Beach Area Name: Northwest Extension GIS Source: hud

Confidential Well: N Directionally Drilled:

Not Reported

BB475
South OIL\_GAS CAOG13000133219
1/2 - 1 Mile

 API #:
 0403711798
 Well #:
 40

 Well Status:
 Plugged
 Well Type:
 OG

 Operator Name:
 Umpire Petro. Corp.
 Lease Name:
 Dad

Field Name: Long Beach Area Name: Northwest Extension

GIS Source: hud Confidential Well: N

Directionally Drilled: N SPUD Date: Not Reported

AV476
South
OIL\_GAS CAOG13000132071
1/2 - 1 Mile

API #: 0403708866 Well #: 1
Well Status: Plugged Well Type: OG
Operator Name: State of California Lease Name: Main

Field Name: Long Beach Area Name: Northwest Extension

GIS Source: hud Confidential Well: N

Directionally Drilled: N SPUD Date: Not Reported

Ν

Map ID Direction Distance

Distance Database EDR ID Number

BA477 SSW OIL\_GAS CAOG13000131006 1/2 - 1 Mile

 API #:
 0403709468
 Well #:
 41

 Well Status:
 Plugged
 Well Type:
 OG

Operator Name: Estate of Louise E. Dabney

Lease Name: Lease by Estate of Louise E. Dabney

Field Name: Long Beach Area Name: Northwest Extension

GIS Source: hud Confidential Well: N

Directionally Drilled: N SPUD Date: Not Reported

AZ478
SSW OIL\_GAS CAOG13000131562
1/2 - 1 Mile

 API #:
 0403710039
 Well #:
 1

 Well Status:
 Plugged
 Well Type:
 OG

 Operator Name:
 G. A. Langstaff
 Lease Name:
 Bixby

Field Name: Long Beach Area Name: Northwest Extension

GIS Source: hud Confidential Well: N

Directionally Drilled: N SPUD Date: Not Reported

BD479
SSE OIL\_GAS CAOG13000131681
1/2 - 1 Mile

 API #:
 0403710164
 Well #:
 48

 Well Status:
 Plugged
 Well Type:
 OG

 Operator Name:
 J. E. O'Donnell
 Lease Name:
 O'Donnell

Field Name: Long Beach Area Name: Northwest Extension

GIS Source: hud Confidential Well: N

Directionally Drilled: N SPUD Date: Not Reported

BB480 South OIL\_GAS CAOG13000132044 1/2 - 1 Mile

 API #:
 0403708839
 Well #:
 14

 Well Status:
 Plugged
 Well Type:
 OG

 Operator Name:
 State of California
 Lease Name:
 Bush

Field Name: Long Beach Area Name: Northwest Extension

GIS Source: hud Confidential Well: N

Map ID Direction Distance

Distance Database EDR ID Number

BB481
South OIL\_GAS CAOG13000133399
1/2 - 1 Mile

 API #:
 0403710594
 Well #:
 2

 Well Status:
 Plugged
 Well Type:
 OG

Operator Name: MCBO OIL CO. Lease Name: Lease by MCBO OIL CO. Field Name: Long Beach Area Name: Northwest Extension

GIS Source: hud Confidential Well: N

Directionally Drilled: N SPUD Date: Not Reported

BC482 SSE OIL\_GAS CAOG13000131623 1/2 - 1 Mile

 API #:
 0403710103
 Well #:
 1

 Well Status:
 Plugged
 Well Type:
 OG

Operator Name: Malibu Signal Oil Co., Ltd.

Lease Name: Lease by Malibu Signal Oil Co., Ltd.

Field Name: Long Beach Area Name: Northwest Extension

GIS Source: hud Confidential Well: N

Directionally Drilled: N SPUD Date: Not Reported

AX483
South
OIL\_GAS CAOG13000131194
1/2 - 1 Mile

 API #:
 0403709660
 Well #:
 3

 Well Status:
 Plugged
 Well Type:
 OG

Operator Name: E. E. Combs Business Trust No. 3

Lease Name:E. E. CombsField Name:Long BeachArea Name:Northwest ExtensionGIS Source:hudConfidential Well:NDirectionally Drilled:N

SPUD Date: Not Reported

BB484
South OIL\_GAS CAOG13000131089
1/2 - 1 Mile

API #: 0403709551 Well #: 1
Well Status: Plugged Well Type: OG
Operator Name: State of California Lease Name: Weaver

Field Name: Long Beach Area Name: Northwest Extension

GIS Source: hud Confidential Well: N

Map ID Direction Distance

Database EDR ID Number

BC485 SSE 1/2 - 1 Mile OIL\_GAS CAOG13000131192

API#: 0403709658 Well #: 1 Well Status: Active Well Type: OG Operator Name: TJ Investments Lease Name: Fee Field Name: Long Beach Old Area Name: GPS Confidential Well: GIS Source: Ν

Directionally Drilled: Ν SPUD Date: Not Reported

**BA486** OIL\_GAS CAOG13000131503 South 1/2 - 1 Mile

API#: 0403709979 Well #: Well Status: Plugged Well Type: OG Hocking & Andrews Lease Name: Walker Operator Name:

Field Name: Long Beach Area Name: Northwest Extension

GIS Source: hud Confidential Well:

Directionally Drilled: SPUD Date: Not Reported

**BB487** South 1/2 - 1 Mile OIL\_GAS CAOG13000131065

API#: 0403709527 Well #: 2 Well Type: OG Well Status: Plugged State of California Lease Name: Operator Name: O & M

Field Name: Long Beach Area Name: Northwest Extension

Confidential Well: GIS Source: hud

Directionally Drilled: Ν SPUD Date: Not Reported

**AX488** South 1/2 - 1 Mile

API#: 0403709943 Well #: 1 Well Status: Plugged Well Type: OG Operator Name: Tom D. Harrison Lease Name: Jones

Long Beach Field Name: Northwest Extension Area Name:

Confidential Well: GIS Source: hud

Directionally Drilled: Ν SPUD Date: Not Reported

OIL\_GAS

CAOG13000131468

Map ID Direction Distance

Distance Database EDR ID Number

BE489
SSW OIL\_GAS CAOG13000131111
1/2 - 1 Mile

 API #:
 0403709573
 Well #:
 1

 Well Status:
 Plugged
 Well Type:
 OG

Operator Name: Carter Petro. Co., Ltd. Lease Name: Lease by Carter Petro. Co., Ltd.

Field Name: Long Beach Area Name: Northwest Extension

GIS Source: hud Confidential Well: N

Directionally Drilled: N SPUD Date: Not Reported

BA490 SSW OIL\_GAS CAOG13000133383 1/2 - 1 Mile

 API #:
 0403710504
 Well #:
 9

 Well Status:
 Plugged
 Well Type:
 OG

Operator Name: Selbar Oil Co. Lease Name: Lease by Selbar Oil Co. Field Name: Long Beach Area Name: Northwest Extension

GIS Source: hud Confidential Well: N

Directionally Drilled: N SPUD Date: Not Reported

BF491
South OIL\_GAS CAOG13000131003
1/2 - 1 Mile

 API #:
 0403709465
 Well #:
 36

 Well Status:
 Plugged
 Well Type:
 OG

Operator Name: Estate of Louise E. Dabney

Lease Name: Lease by Estate of Louise E. Dabney

Field Name: Long Beach Area Name: Northwest Extension

GIS Source: hud Confidential Well: N

Directionally Drilled: N SPUD Date: Not Reported

BA492 South OIL\_GAS CAOG13000131502 1/2 - 1 Mile

 API #:
 0403709978
 Well #:
 1

 Well Status:
 Plugged
 Well Type:
 OG

 Operator Name:
 Hocking & Andrews
 Lease Name:
 Walker

Field Name: Long Beach Area Name: Northwest Extension

GIS Source: hud Confidential Well: N

Map ID Direction

Distance Database EDR ID Number

**BE493** OIL\_GAS CAOG13000131831 SSW 1/2 - 1 Mile

API#: 0403710320 Well #: 8 Well Status: Plugged Well Type: OG

Jergins Syndicate, Inc. Lease by Jergins Syndicate, Inc. Operator Name: Lease Name:

Field Name: Long Beach Northwest Extension Area Name:

Confidential Well: GIS Source: hud

Directionally Drilled: Ν SPUD Date: Not Reported

**BA494** OIL\_GAS CAOG13000131002 SSW 1/2 - 1 Mile

API#: 0403709464 Well #: 34 Well Status: Plugged Well Type: OG

Estate of Louise E. Dabney Operator Name:

Lease Name: Lease by Estate of Louise E. Dabney

Field Name: Long Beach Area Name: Northwest Extension

GIS Source: hud Confidential Well:

SPUD Date: Directionally Drilled: Ν Not Reported

**BA495** SSW 1/2 - 1 Mile OIL\_GAS CAOG13000130998

Area Name:

API#: 0403709460 Well #: 27 Well Status: Plugged Well Type: OG

Estate of Louise E. Dabney Operator Name:

Field Name:

Lease by Estate of Louise E. Dabney Lease Name:

Long Beach Northwest Extension GIS Source: hud Confidential Well:

SPUD Date: Directionally Drilled: Ν Not Reported

**BD496** SSE 1/2 - 1 Mile OIL\_GAS CAOG13000132777

API#: 0403711311 Well #: Well Type: Plugged OG Well Status:

Yunker, Morton & Dolley Lease Name: Berry Operator Name:

Field Name: Long Beach Area Name: Northwest Extension GIS Source: hud Confidential Well:

Map ID Direction Distance

Database EDR ID Number

BC497 SSE 1/2 - 1 Mile

OIL\_GAS CAOG13000130947

API#: 0403709409 Well #: 1 OG Well Status: Plugged Well Type: E & E Prod. Operator Name: Lease Name: Hutter

Field Name: Northwest Extension Long Beach Area Name:

Confidential Well: GIS Source: hud

Directionally Drilled: Ν SPUD Date: Not Reported

**BC498** 

SSE 1/2 - 1 Mile OIL\_GAS CAOG13000132916

API#: 0403708430 Well #: 3 Well Status: Plugged Well Type: OG Cree Oil LLC Lease Name: Derry Operator Name: Field Name: Long Beach Area Name: Old GIS Source: hud Confidential Well: Ν

Directionally Drilled: SPUD Date: Not Reported

**BG499** South 1/2 - 1 Mile

OIL\_GAS CAOG13000133165

API#: 0403712178 Well #: 2 OG Well Type: Well Status: Plugged Lease Name: Operator Name: Woolner Oil Corp., Ltd. L.B. Fee

Field Name: Long Beach Area Name: Northwest Extension

Confidential Well: GIS Source: hud

Directionally Drilled: Ν SPUD Date: Not Reported

**BB500** 

South 1/2 - 1 Mile OIL\_GAS CAOG13000131075

API#: 0403709537 Well #: 1 OG Well Status: Plugged Well Type:

Operator Name: State of California Lease Name: Richfield-Adams Long Beach Northwest Extension Field Name: Area Name:

Confidential Well: GIS Source: hud

Map ID Direction Distance

Database EDR ID Number

BF501 South 1/2 - 1 Mile

OIL\_GAS CAOG13000131596

API#: 0403710075 Well #: 1 Well Status: Plugged Well Type: OG

Lease by A. N. Macrate A. N. Macrate Operator Name: Lease Name: Field Name: Long Beach Northwest Extension Area Name:

Confidential Well: GIS Source: hud

Directionally Drilled: Ν SPUD Date: Not Reported

BF502 South

OIL\_GAS CAOG13000133227 1/2 - 1 Mile

API#: 0403711806 Well #: Well Status: Active Well Type: OG

Signal Hill Petroleum, Inc. Operator Name:

Christenson Field Name: Long Beach Lease Name: **GPS** Area Name: Old GIS Source: Confidential Well: Directionally Drilled:

SPUD Date: Not Reported

BC503

SSE 1/2 - 1 Mile CAOG13000133321 OIL\_GAS

API#: 0403712409 Well #: Well Status: Well Type: OG Plugged

Western States Drilling Co. Operator Name:

Lyons & Bourdo Field Name: Long Beach Lease Name: Area Name: Northwest Extension GIS Source: hud Confidential Well: **Directionally Drilled:** Ν

SPUD Date: Not Reported

**BG504** 

South 1/2 - 1 Mile OIL\_GAS CAOG13000132014

API#: 0403708805 Well #: Well Type: Plugged OG Well Status: D. L. Brown Lease Name: Operator Name: Johnson

Field Name: Long Beach Area Name: Northwest Extension

GIS Source: hud Confidential Well:

Map ID Direction Distance

1/2 - 1 Mile

Distance Database EDR ID Number

BG505 South OIL\_GAS CAOG13000130861 1/2 - 1 Mile

 API #:
 0403709321
 Well #:
 5

 Well Status:
 Plugged
 Well Type:
 OG

Operator Name: Atlantic Oil Company Lease Name: Lease by Atlantic Oil Company

Field Name: Long Beach Area Name: Northwest Extension

GIS Source: hud Confidential Well: N

Directionally Drilled: N SPUD Date: Not Reported

BE506 SSW OIL\_GAS CAOG13000132798 1/2 - 1 Mile

 API #:
 0403711332
 Well #:
 25

 Well Status:
 Plugged
 Well Type:
 OG

Operator Name: Phillips Petroleum Company

Lease Name:SignalField Name:Long BeachArea Name:Northwest ExtensionGIS Source:hud

Area Name: Northwest Extension GIS Source: hud Confidential Well: N Directionally Drilled: N

SPUD Date: Not Reported Directionally Drilled:

BF507
South OIL\_GAS CAOG13000131281

API #: 0403709748 Well #: 9
Well Status: Well Type: OG

Well Status: Idle Well Type: OG
Operator Name: Featherstone & Preston Inc.

Lease Name: Featherstone Field Name: Long Beach Area Name: Northwest Extension GIS Source: hud

Confidential Well: N Directionally Drilled: N SPUD Date: Not Reported

BF508
South OIL\_GAS CAOG13000133229
1/2 - 1 Mile

 API #:
 0403711808
 Well #:
 1

 Well Status:
 Active
 Well Type:
 OG

Operator Name: Signal Hill Petroleum, Inc.

Lease Name:EurekaField Name:Long BeachArea Name:OldGIS Source:GPSConfidential Well:NDirectionally Drilled:N

SPUD Date: Not Reported

Map ID Direction Distance

Database EDR ID Number

BC509 SSE 1/2 - 1 Mile

OIL\_GAS CAOG13000131113

API#: 0403709575 Well #: 1 OG Well Status: Active Well Type: Remora Operating CA, LLC Operator Name: Lease Name: Green Field Name: Long Beach Area Name: Old GPS Confidential Well: GIS Source: Ν

Directionally Drilled: Ν SPUD Date: Not Reported

BF510 South

OIL\_GAS CAOG13000131668 1/2 - 1 Mile

API#: 0403710151 Well #: Well Status: Plugged Well Type:

J. E. O'Donnell Lease Name: Lease by J. E. O'Donnell Operator Name: Field Name: Long Beach Area Name: Northwest Extension

GIS Source: hud Confidential Well:

Directionally Drilled: SPUD Date: Not Reported

511

OIL\_GAS CAOG13000133440 1/2 - 1 Mile

API#: 0403725194 Well #: 3 Well Type: Well Status: Plugged CH

Lease Name: Operator Name: Shell Western E&P Inc. Bixby Core Hole Field Name: Long Beach Area Name: Northwest Extension

Confidential Well: GIS Source: hud

Directionally Drilled: Ν SPUD Date: Not Reported

**BD512** 

SSE 1/2 - 1 Mile OIL\_GAS CAOG13000132775

API#: 0403711309 Well #: 2 OG Well Status: Plugged Well Type:

Phillips Petroleum Company Operator Name:

Long Beach Lease Name: Signal Field Name:

Area Name: Northwest Extension GIS Source: hud Confidential Well: Directionally Drilled:

SPUD Date: Not Reported

Map ID Direction Distance

Distance Database EDR ID Number

BB513
South OIL\_GAS CAOG13000131228
1/2 - 1 Mile

 API #:
 0403709694
 Well #:
 1

 Well Status:
 Plugged
 Well Type:
 OG

Operator Name: Craig-Burns & Co. Inc. Lease Name: Lease by Craig-Burns & Co. Inc.

Field Name: Long Beach Area Name: Northwest Extension

GIS Source: hud Confidential Well: N

Directionally Drilled: N SPUD Date: Not Reported

BG514
South OIL\_GAS CAOG13000131209
1/2 - 1 Mile

 API #:
 0403709675
 Well #:
 1-A

 Well Status:
 Plugged
 Well Type:
 OG

Operator Name: Convoy Petro. Co. Lease Name: Lease by Convoy Petro. Co. Field Name: Lease by Convoy Petro. Co. Area Name: Northwest Extension

GIS Source: hud Confidential Well: N

Directionally Drilled: N SPUD Date: Not Reported

BH515
South OIL\_GAS CAOG13000133381
1/2 - 1 Mile

 API #:
 0403710502
 Well #:
 7

 Well Status:
 Plugged
 Well Type:
 OG

Operator Name: Selbar Oil Co. Lease Name: Lease by Selbar Oil Co. Field Name: Long Beach Area Name: Northwest Extension

GIS Source: hud Confidential Well: N

Directionally Drilled: N SPUD Date: Not Reported

BC516 SSE OIL\_GAS CAOG13000130946 1/2 - 1 Mile

 API #:
 0403709408
 Well #:
 2

 Well Status:
 Plugged
 Well Type:
 OG

 Operator Name:
 E & E Prod.
 Lease Name:
 Frew

Field Name: Long Beach Area Name: Northwest Extension

GIS Source: hud Confidential Well: N

Map ID Direction Distance

Database EDR ID Number

**BG517** OIL\_GAS CAOG13000131208 South 1/2 - 1 Mile

API#: 0403709674 Well #: 1 Well Status: Plugged Well Type: OG

Convoy Petro. Co. Lease by Convoy Petro. Co. Operator Name: Lease Name: Field Name: Northwest Extension Long Beach Area Name:

Confidential Well: GIS Source: hud

Directionally Drilled: Ν SPUD Date: Not Reported

**BG518** OIL\_GAS CAOG13000130927 South 1/2 - 1 Mile

API#: 0403709389 Well #: Well Status: Plugged Well Type: OG Lease Name: Operator Name: C. B. Douglas Donna

Field Name: Long Beach Area Name: Northwest Extension

GIS Source: hud Confidential Well:

Directionally Drilled: SPUD Date: Not Reported

**BB519** South OIL\_GAS CAOG13000133163 1/2 - 1 Mile

API#: 0403712176 Well #: 1 Well Type: Well Status: Plugged OG Lease Name: Operator Name: Woolner Oil Corp., Ltd.

Leedom Field Name: Long Beach Area Name: Northwest Extension

Confidential Well: GIS Source: hud

Directionally Drilled: SPUD Date: Ν Not Reported

**BG520** 

South 1/2 - 1 Mile API#: 0403709619 Well #: 1 OG Well Status: Plugged Well Type:

Operator Name: Coast Supply Company Ltd. Lease Name: Liebert

Long Beach Field Name: Northwest Extension Area Name:

GIS Source: hud Confidential Well:

Directionally Drilled: Ν SPUD Date: Not Reported

OIL\_GAS

CAOG13000131155

Map ID Direction Distance

Database EDR ID Number

BC521 SSE 1/2 - 1 Mile

OIL\_GAS CAOG13000133320

API#: 0403712408 Well #: Well Status: Plugged Well Type: OG

Operator Name: Western States Drilling Co.

Lease Name: Lyons & Bourdo Field Name: Long Beach Northwest Extension Area Name: GIS Source: hud Confidential Well: Directionally Drilled:

SPUD Date: Not Reported

BE522 CAOG13000132582 OIL\_GAS SSW 1/2 - 1 Mile

API#: 0403711112 Well #: OG Well Status: Idle Well Type:

Operator Name: Special Delivery Oil Syndicate #4

Lease Name: Lease by Special Delivery Oil Syndicate #4

Field Name: Long Beach Area Name: Northwest Extension

GIS Source: hud Confidential Well:

Directionally Drilled: SPUD Date: Not Reported Ν

BB523 CAOG13000131174 OIL\_GAS South 1/2 - 1 Mile

API#: 0403709640 Well #: 19 Well Status: Well Type: Plugged

Cockriel Petroleum Lease Name: Lease by Cockriel Petroleum Operator Name:

Field Name: Long Beach Area Name: Northwest Extension

GIS Source: hud Confidential Well:

SPUD Date: Directionally Drilled: Ν Not Reported

BF524 South 1/2 - 1 Mile OIL\_GAS CAOG13000132057

API#: 0403708852 Well #: 11 Well Type: Plugged OG Well Status:

State of California Operator Name: Lease Name: Featherstone Field Name: Long Beach Area Name: Northwest Extension

GIS Source: hud Confidential Well:

Map ID Direction Distance

Distance Database EDR ID Number

BC525 SSE 1/2 - 1 Mile

SSE OIL\_GAS CAOG13000132171

 API #:
 0403708966
 Well #:
 2

 Well Status:
 Plugged
 Well Type:
 OG

Operator Name: Atlantic Richfield Company

Lease Name:LawField Name:Long BeachArea Name:Northwest ExtensionGIS Source:hudConfidential Well:NDirectionally Drilled:N

SPUD Date: Not Reported

BG526 South OIL\_GAS CAOG13000131522 1/2 - 1 Mile

 API #:
 0403709998
 Well #:
 1

 Well Status:
 Plugged
 Well Type:
 OG

 Operator Name:
 Hub Oil Co.
 Lease Name:
 Roger

Field Name: Long Beach Area Name: Northwest Extension

GIS Source: hud Confidential Well: N

Directionally Drilled: N SPUD Date: Not Reported

BF527
South OIL\_GAS CAOG13000132041
1/2 - 1 Mile

 API #:
 0403708836
 Well #:
 38

 Well Status:
 Plugged
 Well Type:
 OG

Operator Name: State of California Lease Name: A-T O'Donnell Field Name: Long Beach Area Name: Northwest Extension

GIS Source: hud Confidential Well: N

Directionally Drilled: N SPUD Date: Not Reported

BF528
South OIL\_GAS CAOG13000131110
1/2 - 1 Mile

 API #:
 0403709572
 Well #:
 1

 Well Status:
 Plugged
 Well Type:
 OG

Operator Name: Carrey & Edwards Lease Name: Horton & Gulvin
Field Name: Long Beach Area Name: Northwest Extension

GIS Source: hud Confidential Well: N

Map ID Direction Distance

Database EDR ID Number

BF529 South 1/2 - 1 Mile

0403711126 Well #: 14

OIL\_GAS

CAOG13000132595

API#: Well Status: Plugged Well Type: OG C. F. Sudduth Operator Name: Lease Name: Sudduth

Field Name: Long Beach Northwest Extension Area Name:

Confidential Well: GIS Source: hud

Directionally Drilled: Ν SPUD Date: Not Reported

**BG530** 

OIL\_GAS CAOG13000131128 South 1/2 - 1 Mile

API#: 0403709591 Well #: Well Status: Plugged Well Type: OG Chiksan Oil Co., Ltd. Lease Name: Operator Name: Rodgers

Field Name: Long Beach Area Name: Northwest Extension

GIS Source: hud Confidential Well:

Directionally Drilled: SPUD Date: Not Reported

**BG531** South 1/2 - 1 Mile

OIL\_GAS CAOG13000131590

API#: 0403710069 Well #: 2 Well Type: OG Well Status: Plugged Lease Name: Operator Name: Mack Oil Co. Mack

Field Name: Long Beach Area Name: Northwest Extension

Confidential Well: GIS Source: hud

Directionally Drilled: Ν SPUD Date: Not Reported

BF532

South 1/2 - 1 Mile OIL\_GAS CAOG13000131282

API#: 0403709749 Well #: 10 Well Status: Idle Well Type: OG

Featherstone & Preston Inc. Operator Name:

Long Beach Lease Name: Featherstone Field Name:

Area Name: Northwest Extension GIS Source: hud Confidential Well: Directionally Drilled: Ν

SPUD Date: Not Reported

Map ID Direction Distance

Database EDR ID Number

**BI533** SSE 1/2 - 1 Mile

OIL\_GAS CAOG13000132172

API#: 0403708967 Well #: 5 Well Status: Plugged Well Type: OG

Operator Name: Atlantic Richfield Company

Lease Name: Field Name: Long Beach Northwest Extension Area Name: GIS Source: hud Confidential Well: Directionally Drilled:

SPUD Date: Not Reported

**BG534** CAOG13000131390 OIL\_GAS South 1/2 - 1 Mile

API#: 0403709862 Well #: Well Type: OG Well Status: Plugged

Operator Name: L. W. Herman, Receiver for Max Pray

Lease Name: Lease by L. W. Herman, Receiver for Max Pray

Field Name: Long Beach Area Name: Northwest Extension

GIS Source: hud Confidential Well:

Directionally Drilled: SPUD Date: Not Reported Ν

BJ535 SW CAOG13000005391 OIL\_GAS 1/2 - 1 Mile

API#: 0403705631 Well #: 1 Well Type: DH Well Status: Plugged Lease Name: Operator Name: Marvel Oil Co. Christenson Field Name: Any Field Area Name: Any Area GIS Source: hud Confidential Well: SPUD Date: Directionally Drilled: Ν Not Reported

**BH536** South 1/2 - 1 Mile OIL\_GAS CAOG13000130995

API#: 0403709457 Well #: 24 Well Type: Plugged Well Status: OG

Operator Name: Estate of Louise E. Dabney

Lease Name: Lease by Estate of Louise E. Dabney

Field Name: Long Beach Area Name: Northwest Extension

GIS Source: Confidential Well: hud

Map ID Direction Distance

Distance Database EDR ID Number

BE537
SSW OIL\_GAS CAOG13000131216
1/2 - 1 Mile

 API #:
 0403709682
 Well #:
 1

 Well Status:
 Plugged
 Well Type:
 OG

Operator Name: Core Oil Syndicate Lease Name: Lease by Core Oil Syndicate Field Name: Lease Name: Northwest Extension

GIS Source: hud Confidential Well: N

Directionally Drilled: N SPUD Date: Not Reported

BK538
South OIL\_GAS CAOG13000131872
1/2 - 1 Mile

 API #:
 0403710362
 Well #:
 1

 Well Status:
 Plugged
 Well Type:
 OG

 Operator Name:
 Mobil Oil Corporation
 Lease Name:
 Hunt

Field Name: Long Beach Area Name: Northwest Extension

GIS Source: hud Confidential Well: N

Directionally Drilled: N SPUD Date: Not Reported

BH539
SSW OIL\_GAS CAOG13000130994
1/2 - 1 Mile

 API #:
 0403709456
 Well #:
 20

 Well Status:
 Plugged
 Well Type:
 OG

Operator Name: Estate of Louise E. Dabney

Lease Name: Lease by Estate of Louise E. Dabney

Field Name: Long Beach Area Name: Northwest Extension

GIS Source: hud Confidential Well: N

Directionally Drilled: N SPUD Date: Not Reported

BK540
South OIL\_GAS CAOG13000133281
1/2 - 1 Mile

0403711861 API#: Well #: 7 Well Status: Well Type: OG Plugged Operator Name: Davis Investment LLC Lease Name: Sovereign Field Name: Long Beach Area Name: Old GIS Source: hud Confidential Well: Ν

Map ID Direction

Distance Database EDR ID Number

BG541
South OIL\_GAS CAOG13000130935
1/2 - 1 Mile

 API #:
 0403709397
 Well #:
 2

 Well Status:
 Plugged
 Well Type:
 OG

Operator Name: D D Dunlap Oil Co. Lease Name: Lease by D D Dunlap Oil Co. Field Name: Long Beach Area Name: Northwest Extension

GIS Source: hud Confidential Well: N

Directionally Drilled: N SPUD Date: Not Reported

BL542 NW OIL\_GAS CAOG13000005438 1/2 - 1 Mile

 API #:
 0403705737
 Well #:
 1

 Well Status:
 Plugged
 Well Type:
 DH

Operator Name: Occidental Petroleum Corporation

Lease Name:Virginia Country ClubField Name:Any FieldArea Name:Any AreaGIS Source:hudConfidential Well:NDirectionally Drilled:Y

SPUD Date: Not Reported

BG543
South OIL\_GAS CAOG13000130996
1/2 - 1 Mile

 API #:
 0403709458
 Well #:
 25

 Well Status:
 Plugged
 Well Type:
 OG

Operator Name: Estate of Louise E. Dabney
Lease Name: Lease by Estate of Louise E. Dabney

Field Name: Long Beach Area Name: Northwest Extension

GIS Source: hud Confidential Well: N

Directionally Drilled: N SPUD Date: Not Reported

BK544
South OIL\_GAS CAOG13000131472
1/2 - 1 Mile

 API #:
 0403709947
 Well #:
 1

 Well Status:
 Active
 Well Type:
 OG

Operator Name: Signal Hill Petroleum, Inc.

Lease Name:Fulton-McKeeField Name:Long BeachArea Name:OldGIS Source:GPSConfidential Well:NDirectionally Drilled:N

SPUD Date: Not Reported

Map ID Direction Distance

Database EDR ID Number

BF545 South 1/2 - 1 Mile

OIL\_GAS CAOG13000131670 0403710153 Well #: 2

API#: Well Status: Plugged Well Type: OG J. E. O'Donnell Operator Name: Lease Name: Cerritos

Field Name: Northwest Extension Long Beach Area Name:

Confidential Well: GIS Source: hud

Directionally Drilled: Ν SPUD Date: Not Reported

**BD546** 

SSE 1/2 - 1 Mile CAOG13000132774 OIL\_GAS

API#: 0403711308 Well #: Well Status: Plugged Well Type: OG

Operator Name: Phillips Petroleum Company

Field Name: Long Beach Lease Name: Signal GIS Source: Area Name: Northwest Extension hud

Confidential Well: Directionally Drilled:

SPUD Date: Not Reported

BK547 South 1/2 - 1 Mile

OIL\_GAS

API#: 0403709948 Well #: Well Type: OG Well Status: Plugged

J & M Operators Lease Name: Fulton-Mckee Operator Name: Field Name: Long Beach Northwest Extension Area Name:

GIS Source: hud Confidential Well:

Directionally Drilled: Ν SPUD Date: Not Reported

BF548

South 1/2 - 1 Mile OIL\_GAS CAOG13000132042

API#: 0403708837 Well #: 2 Well Status: Plugged Well Type: OG State of California Operator Name: Lease Name: Aitken

Field Name: Long Beach Area Name: Northwest Extension

GIS Source: hud Confidential Well:

Directionally Drilled: Ν SPUD Date: Not Reported

CAOG13000131473

Map ID Direction

Distance Database EDR ID Number

BG549
South OIL\_GAS CAOG13000131958
1/2 - 1 Mile

 API #:
 0403710451
 Well #:
 2

 Well Status:
 Plugged
 Well Type:
 OG

Operator Name: San Andres Oil Co., Inc. Lease Name: Lease by San Andres Oil Co., Inc.

Field Name: Long Beach Area Name: Northwest Extension

GIS Source: hud Confidential Well: N

Directionally Drilled: N SPUD Date: Not Reported

BH550 SSW OIL\_GAS CAOG13000131004 1/2 - 1 Mile

 API #:
 0403709466
 Well #:
 37

 Well Status:
 Plugged
 Well Type:
 OG

Operator Name: Estate of Louise E. Dabney

Lease Name: Lease by Estate of Louise E. Dabney

Field Name: Long Beach Area Name: Northwest Extension

GIS Source: hud Confidential Well: N

Directionally Drilled: N SPUD Date: Not Reported

BI551
SSE OIL\_GAS CAOG13000133323
1/2 - 1 Mile

 API #:
 0403712411
 Well #:
 1

 Well Status:
 Plugged
 Well Type:
 OG

Operator Name: Western States Drilling Co.

Lease Name:RainbowField Name:Long BeachArea Name:Northwest ExtensionGIS Source:hudConfidential Well:NDirectionally Drilled:N

SPUD Date: Not Reported

BG552 South OIL\_GAS CAOG13000132223 1/2 - 1 Mile

API#: 0403710563 Well #: Well Type: Plugged OG Well Status: J & M Operators Lease Name: Operator Name: Daly Field Name: Long Beach Area Name: Old GIS Source: hud Confidential Well:

Map ID Direction Distance

Database EDR ID Number

**BI553** SSE 1/2 - 1 Mile

OIL\_GAS CAOG13000131469

API#: 0403709944 Well #: 1 OG Well Status: Plugged Well Type: Tom D. Harrison Operator Name: Lease Name: McCrindle

Field Name: Long Beach Area Name: Northwest Extension

Confidential Well: GIS Source: hud

Directionally Drilled: Ν SPUD Date: Not Reported

**BG554** 

OIL\_GAS CAOG13000131595 South 1/2 - 1 Mile

API#: 0403710074 Well #: Well Status: Plugged Well Type: OG Macmillan Petroleum Corp. Lease Name: Operator Name: Wellman

Field Name: Long Beach Area Name: Northwest Extension

GIS Source: hud Confidential Well:

Directionally Drilled: SPUD Date: Not Reported

**BI555** 

SSE 1/2 - 1 Mile OIL\_GAS CAOG13000131287

API#: 0403709754 Well #: 1 Well Type: OG Well Status: Active Remora Operating CA, LLC Lease Name: Operator Name: Finbow Field Name: Long Beach Area Name: Old GPS Confidential Well: GIS Source: Ν

Directionally Drilled: SPUD Date: Not Reported Ν

BM556

OIL\_GAS CAOG13000132776 1/2 - 1 Mile

API#: 0403711310 Well #: 3 OG Well Status: Plugged Well Type:

Phillips Petroleum Company Operator Name:

Long Beach Lease Name: Signal Field Name:

Area Name: Northwest Extension GIS Source: hud Confidential Well: Directionally Drilled:

SPUD Date: Not Reported

Map ID Direction Distance

Distance Database EDR ID Number

BN557
SSE OIL\_GAS CAOG13000132809
1/2 - 1 Mile

 API #:
 0403711343
 Well #:
 36

 Well Status:
 Plugged
 Well Type:
 OG

Operator Name: Phillips Petroleum Company

Lease Name:SignalField Name:Long BeachArea Name:Northwest ExtensionGIS Source:hudConfidential Well:NDirectionally Drilled:Y

SPUD Date: Not Reported

BN558
SSE OIL\_GAS CAOG13000132556
1/2 - 1 Mile

 API #:
 0403711085
 Well #:
 5

 Well Status:
 Active
 Well Type:
 OG

Operator Name: Signal Hill Petroleum, Inc.

Lease Name:BerryField Name:Long BeachArea Name:OldGIS Source:GPSConfidential Well:NDirectionally Drilled:Y

SPUD Date: Not Reported

BF559
South OIL\_GAS CAOG13000131087
1/2 - 1 Mile

 API #:
 0403709549
 Well #:
 1

 Well Status:
 Plugged
 Well Type:
 OG

Operator Name: State of California Lease Name: Tryon W & K
Field Name: Long Beach Area Name: Northwest Extension

GIS Source: hud Confidential Well: N

Directionally Drilled: N SPUD Date: Not Reported

BI560
SSE OIL\_GAS CAOG13000131932
1/2 - 1 Mile

 API #:
 0403710423
 Well #:
 1

 Well Status:
 Plugged
 Well Type:
 OG

 Operator Name:
 O'Depage! Oil 11 C
 Lease Name:
 Figure

Operator Name: O'Donnell Oil, LLC Lease Name: Finney
Field Name: Long Beach Area Name: Northwest Extension

GIS Source: hud Confidential Well: N

Map ID Direction Distance

Database EDR ID Number

**BI561** SSE 1/2 - 1 Mile

OIL\_GAS CAOG13000131068

API#: 0403709530 Well #: 40 Well Status: Plugged Well Type: OG O'Donnell State of California Operator Name: Lease Name:

Field Name: Long Beach Area Name: Northwest Extension

Confidential Well: GIS Source: hud

Directionally Drilled: Ν SPUD Date: Not Reported

**BO562** 

OIL\_GAS CAOG13000132077 South 1/2 - 1 Mile

API#: 0403708872 Well #: Well Status: Plugged Well Type: OG

State of California Morton & Elder G-N Operator Name: Lease Name: Field Name: Long Beach Area Name: Northwest Extension

GIS Source: hud Confidential Well:

Directionally Drilled: SPUD Date: Not Reported

**BO563** South 1/2 - 1 Mile

OIL\_GAS CAOG13000132061

API#: 0403708856 Well #: 37 Well Type: Well Status: Plugged OG

State of California Lease Name: Operator Name: Hancock-O'Donnell Field Name: Long Beach Area Name: Northwest Extension

Confidential Well: GIS Source: hud Ν

Directionally Drilled: Ν SPUD Date: Not Reported

**BI564** 

SSE 1/2 - 1 Mile OIL\_GAS CAOG13000133030

API#: 0403711542 Well #: Α1 Well Status: Plugged Well Type: OG

Signal Hill Petroleum, Inc. Operator Name:

Lease by Signal Hill Petroleum, Inc. Lease Name:

Field Name: Long Beach Area Name: Old GIS Source: hud Confidential Well: Ν

Map ID Direction Distance

Distance Database EDR ID Number

BG565 South OIL\_GAS CAOG13000131324 1/2 - 1 Mile

API #: 0403709794 Well #: 2
Well Status: Plugged Well Type: OG
Operator Name: General Expl. Co. of Ca Lease Name: Wellman

Field Name: Long Beach Area Name: Northwest Extension

GIS Source: hud Confidential Well: N

Directionally Drilled: N SPUD Date: Not Reported

BK566
South OIL\_GAS CAOG13000132558
1/2 - 1 Mile

 API #:
 0403711087
 Well #:
 1

 Well Status:
 Plugged
 Well Type:
 OG

Operator Name: Phillips Petroleum Company

Lease Name: Signal-Hancock-Morrill Field Name: Long Beach Area Name: Northwest Extension GIS Source: hud Confidential Well: N Directionally Drilled: N

SPUD Date: Not Reported

BK567
South OIL\_GAS CAOG13000130786
1/2 - 1 Mile

 API #:
 0403709245
 Well #:
 1

 Well Status:
 Plugged
 Well Type:
 OG

 Operator Name:
 Benwood Oil Co.
 Lease Name:
 Benwood

Field Name: Long Beach Area Name: Northwest Extension

GIS Source: hud Confidential Well: N

Directionally Drilled: N SPUD Date: Not Reported

BO568

South OIL\_GAS CAOG13000131064 1/2 - 1 Mile

API #: 0403709526 Well #: 2
Well Status: Plugged Well Type: OG
Operator Name: State of California Lease Name: Neveda

Field Name: Long Beach Area Name: Northwest Extension

GIS Source: hud Confidential Well: N

Map ID Direction Distance

Distance Database EDR ID Number

BH569
South OIL\_GAS CAOG13000131375
1/2 - 1 Mile

 API #:
 0403709847
 Well #:
 1

 Well Status:
 Idle
 Well Type:
 OG

Operator Name: H. C. S. Oil Co. Lease Name: Lease by H. C. S. Oil Co. Field Name: Long Beach Area Name: Northwest Extension

GIS Source: hud Confidential Well: N

Directionally Drilled: N SPUD Date: Not Reported

BK570 South OIL\_GAS CAOG13000131937 1/2 - 1 Mile

API #: 0403710429 Well #: 1
Well Status: Plugged Well Type: OG
Operator Name: Peter B. Rothschild Lease Name: Dollarhide

Field Name: Long Beach Area Name: Northwest Extension

GIS Source: hud Confidential Well: N

Directionally Drilled: N SPUD Date: Not Reported

BH571
SSW OIL\_GAS CAOG13000131007
1/2 - 1 Mile

 API #:
 0403709469
 Well #:
 42

 Well Status:
 Plugged
 Well Type:
 OG

Operator Name: Estate of Louise E. Dabney

Lease Name: Lease by Estate of Louise E. Dabney

Field Name: Long Beach Area Name: Northwest Extension

GIS Source: hud Confidential Well: N

Directionally Drilled: N SPUD Date: Not Reported

BK572
South OIL\_GAS CAOG13000133418
1/2 - 1 Mile

 API #:
 0403710613
 Well #:
 1

 Well Status:
 Plugged
 Well Type:
 OG

Operator Name: Meyer-Bassett-Rorex Co. Lease Name: Lease by Meyer-Bassett-Rorex Co.

Field Name: Long Beach Area Name: Northwest Extension

GIS Source: hud Confidential Well: N

Map ID Direction Distance

Distance Database EDR ID Number

BP573
South OIL\_GAS CAOG13000133079
1/2 - 1 Mile

 API #:
 0403712091
 Well #:
 1

 Well Status:
 Plugged
 Well Type:
 OG

Operator Name: The Virginian Inc. Lease Name: Lease by The Virginian Inc. Field Name: Long Beach Area Name: Northwest Extension

GIS Source: hud Confidential Well: N

Directionally Drilled: N SPUD Date: Not Reported

BI574
SSE OIL\_GAS CAOG13000131069
1/2 - 1 Mile

 API #:
 0403709531
 Well #:
 45

 Well Status:
 Plugged
 Well Type:
 OG

 Operator Name:
 State of California
 Lease Name:
 O'Donnell

Field Name: Long Beach Area Name: Northwest Extension

GIS Source: hud Confidential Well: N

Directionally Drilled: N SPUD Date: Not Reported

BK575
South OIL\_GAS CAOG13000132203
1/2 - 1 Mile

 API #:
 0403710543
 Well #:
 17

 Well Status:
 Plugged
 Well Type:
 OG

Operator Name: A. S. Johnston Drilling Corp.

Lease Name: Lease by A. S. Johnston Drilling Corp.

Field Name: Long Beach Area Name: Northwest Extension

GIS Source: hud Confidential Well: N

Directionally Drilled: N SPUD Date: Not Reported

BK576
South OIL\_GAS CAOG13000131940
1/2 - 1 Mile

 API #:
 0403710432
 Well #:
 6

 Well Status:
 Plugged
 Well Type:
 OG

 Operator Name:
 Peter B. Rothschild
 Lease Name:
 Mcbo

Field Name: Long Beach Area Name: Northwest Extension

GIS Source: hud Confidential Well: N

Map ID Direction Distance

Database EDR ID Number

**BO577** SSE 1/2 - 1 Mile

OIL\_GAS CAOG13000131066

API#: 0403709528 Well #: 1 OG Well Status: Plugged Well Type: O'Donnell State of California Operator Name: Lease Name:

Field Name: Long Beach Area Name: Northwest Extension

Confidential Well: GIS Source: hud

Directionally Drilled: Ν SPUD Date: Not Reported

**BK578** 

OIL\_GAS CAOG13000131810 South 1/2 - 1 Mile

API#: 0403710295 Well #: Well Status: Well Type: OG

R. E. Ibbetson Drilling Co. Operator Name:

Lease Name: Lease by R. E. Ibbetson Drilling Co.

Field Name: Long Beach Area Name: Northwest Extension

GIS Source: hud Confidential Well:

SPUD Date: Directionally Drilled: Ν Not Reported

**BO579** South 1/2 - 1 Mile

CAOG13000132080 OIL\_GAS

API#: 0403708875 Well #: Well Type: Well Status: Plugged OG

State of California Lease Name: National-Seeple Operator Name: Field Name: Long Beach Northwest Extension Area Name:

GIS Source: hud Confidential Well:

Directionally Drilled: Ν SPUD Date: Not Reported

BN580

SE 1/2 - 1 Mile OIL\_GAS CAOG13000133072

API#: 0403712084 Well #: Well Status: Plugged Well Type: OG Victory Oil Company LLC Operator Name: Lease Name: Wardlow

Field Name: Long Beach Area Name: Northwest Extension

GIS Source: hud Confidential Well:

Map ID Direction Distance

Distance Database EDR ID Number

BQ581
South OIL\_GAS CAOG13000131255
1/2 - 1 Mile

API#: 0403709722 Well #: 32 Well Status: Active Well Type: OG Gallagher Operator Name: The Termo Company Lease Name: Field Name: Long Beach Area Name: Old GPS Confidential Well: GIS Source:

Directionally Drilled: N SPUD Date: Not Reported

BK582
South OIL\_GAS CAOG13000131936
1/2 - 1 Mile

 API #:
 0403710428
 Well #:
 10

 Well Status:
 Plugged
 Well Type:
 OG

Operator Name: Peter B. Rothschild Lease Name: Lease by Peter B. Rothschild

Field Name: Long Beach Area Name: Northwest Extension

GIS Source: hud Confidential Well: N

Directionally Drilled: N SPUD Date: Not Reported

BH583
SSW OIL\_GAS CAOG13000131622
1/2 - 1 Mile

 API #:
 0403710102
 Well #:
 2

 Well Status:
 Idle
 Well Type:
 OG

 Operator Name:
 Main Oil Well Supply Co.
 Lease Name:
 Judd

Operator Name: Main Oil Well Supply Co. Lease Name: Judd
Field Name: Long Beach Area Name: Northwest Extension

GIS Source: hud Confidential Well: N

Directionally Drilled: N SPUD Date: Not Reported

BN584

SE OIL\_GAS CAOG13000133073 1/2 - 1 Mile

 API #:
 0403712085
 Well #:
 2

 Well Status:
 Plugged
 Well Type:
 OG

 Operator Name:
 Victory Oil Company LLC
 Lease Name:
 Wardlow

Field Name: Long Beach Area Name: Northwest Extension

GIS Source: hud Confidential Well: N

Map ID Direction Distance

Distance Database EDR ID Number

BK585
South OIL\_GAS CAOG13000132202
1/2 - 1 Mile

 API #:
 0403710542
 Well #:
 16

 Well Status:
 Plugged
 Well Type:
 OG

Operator Name: A. S. Johnston Drilling Corp.

Lease Name: Lease by A. S. Johnston Drilling Corp.

Field Name: Long Beach Area Name: Northwest Extension

GIS Source: hud Confidential Well: N

Directionally Drilled: N SPUD Date: Not Reported

BK586
South OIL\_GAS CAOG13000131256
1/2 - 1 Mile

 API #:
 0403709723
 Well #:
 40

 Well Status:
 Plugged
 Well Type:
 OG

Operator Name: Davis Investment LLC Lease Name: Lease by Davis Investment LLC

Field Name: Long Beach Area Name: Old GIS Source: hud Confidential Well: N

Directionally Drilled: N SPUD Date: Not Reported

BN587 SE OIL\_GAS CAOG13000132560 1/2 - 1 Mile

 API #:
 0403711089
 Well #:
 10-1

 Well Status:
 Plugged
 Well Type:
 OG

 Operator Name:
 Victory Oil Company LLC
 Lease Name:
 Unit

Field Name: Long Beach Area Name: Northwest Extension

GIS Source: hud Confidential Well: N

Directionally Drilled: Y SPUD Date: Not Reported

BP588
South
1/2 - 1 Mile

OIL\_GAS CAOG13000131257

 API #:
 0403709724
 Well #:
 44

 Well Status:
 Plugged
 Well Type:
 OG

Operator Name: Grayson Service, Inc. Lease Name: Lease by Grayson Service, Inc.

Field Name: Long Beach Area Name: Old GIS Source: GPS Confidential Well: N

Map ID Direction Distance

Distance Database EDR ID Number

BJ589 SW 1/2 - 1 Mile

SW OIL\_GAS CAOG13000133442

 API #:
 0403725196
 Well #:
 5

 Well Status:
 Plugged
 Well Type:
 CH

Operator Name:Shell Western E&P Inc.Lease Name:Bixby Core HoleField Name:Long BeachArea Name:Northwest Extension

GIS Source: hud Confidential Well:

Directionally Drilled: N SPUD Date: Not Reported

BP590

South OIL\_GAS CAOG13000131548 1/2 - 1 Mile

 API #:
 0403710024
 Well #:
 1

 Well Status:
 Plugged
 Well Type:
 OG

Operator Name: A. R. Johnson Lease Name: Lease by A. R. Johnson

Field Name:Long BeachArea Name:OldGIS Source:hudConfidential Well:N

Directionally Drilled: N SPUD Date: Not Reported

591 SW

SW OIL\_GAS CAOG13000005349 1/2 - 1 Mile

 API #:
 0403705558
 Well #:
 1

 Well Status:
 Plugged
 Well Type:
 DH

Operator Name: Flugged vveil Type: DH

Co. Lease Name: Lease by Kramildon Oil Co.

Co. Lease Name: Lease by Kramildon Oil Co.

Field Name: Any Field Area Name: Any Area GIS Source: hud Confidential Well: N

Directionally Drilled: N SPUD Date: Not Reported

BK592
South OIL\_GAS CAOG13000132213
1/2 - 1 Mile

 API #:
 0403710553
 Well #:
 39

 Well Status:
 Plugged
 Well Type:
 OG

Operator Name: A. S. Johnston Drilling Corp.

Lease Name: Lease by A. S. Johnston Drilling Corp.

Field Name: Long Beach Area Name: Northwest Extension

GIS Source: hud Confidential Well: N

Map ID Direction Distance

Database EDR ID Number

BN593 SSE 1/2 - 1 Mile

OIL\_GAS CAOG13000133326

API#: 0403712414 Well #: 1 Well Status: Idle Well Type: OG Operator Name: H.L. Whiston Lease Name: Fee

Field Name: Long Beach Area Name: Northwest Extension

Confidential Well: GIS Source: hud

Directionally Drilled: Ν SPUD Date: Not Reported

**BK594** 

OIL\_GAS CAOG13000130761 South 1/2 - 1 Mile

API#: 0403709219 Well #: 1-A Well Status: Plugged Well Type: OG

L. W. Babcock A. S. Johnston Operator Name: Lease Name: Field Name: Long Beach Area Name: Northwest Extension

GIS Source: hud Confidential Well:

Directionally Drilled: SPUD Date: Not Reported

**BI595** SSE 1/2 - 1 Mile

OIL\_GAS CAOG13000133029

API#: 0403711541 Well #: A2 Well Status: Active Well Type: OG

Operator Name: Signal Hill Petroleum, Inc.

Lease Name: Lease by Signal Hill Petroleum, Inc. Field Name: Long Beach Area Name:

Old GIS Source: Confidential Well: **GPS** 

SPUD Date: Directionally Drilled: Ν Not Reported

**BO596** 

SSE 1/2 - 1 Mile OIL\_GAS CAOG13000132051

API#: 0403708846 Well #: Well Status: Plugged Well Type: OG

State of California Operator Name: Lease Name: Delaney-Drake Field Name: Northwest Extension Long Beach Area Name:

GIS Source: hud Confidential Well:

Map ID Direction Distance

Distance Database EDR ID Number

BQ597
South OIL\_GAS CAOG13000131031
1/2 - 1 Mile

 API #:
 0403709493
 Well #:
 1

 Well Status:
 Plugged
 Well Type:
 OG

Operator Name: Estate of Louise E. Dabney

Lease Name:NatzkeField Name:Long BeachArea Name:Northwest ExtensionGIS Source:hudConfidential Well:NDirectionally Drilled:N

SPUD Date: Not Reported

BO598
South OIL\_GAS CAOG13000132056
1/2 - 1 Mile

 API #:
 0403708851
 Well #:
 8

 Well Status:
 Plugged
 Well Type:
 OG

Operator Name: State of California Lease Name: Featherstone
Field Name: Long Beach Area Name: Northwest Extension

GIS Source: hud Confidential Well: N

Directionally Drilled: N SPUD Date: Not Reported

BO599
SSE OIL\_GAS CAOG13000132052
1/2 - 1 Mile

 API #:
 0403708847
 Well #:
 1

 Well Status:
 Plugged
 Well Type:
 OG

Operator Name: State of California Lease Name: Delaney-Drake Lease Field Name: Long Beach Area Name: Northwest Extension

GIS Source: hud Confidential Well: N

Directionally Drilled: N SPUD Date: Not Reported

BL600 NW OIL\_GAS CAOG13000005657 1/2 - 1 Mile

 API #:
 0403706067
 Well #:
 1

 Well Status:
 Plugged
 Well Type:
 DH

Operator Name:Chevron U.S.A. Inc.Lease Name:Carson (nct-1)Field Name:Any FieldArea Name:Any AreaGIS Source:hudConfidential Well:N

Map ID Direction Distance

Database EDR ID Number

**BO601** South 1/2 - 1 Mile

OIL\_GAS CAOG13000132069

API#: 0403708864 Well #: 1 Well Status: Plugged Well Type: OG

State of California Knight & O'Neill Operator Name: Lease Name: Field Name: Northwest Extension Long Beach Area Name:

Confidential Well: GIS Source: hud

Directionally Drilled: Ν SPUD Date: Not Reported

**BK602** 

OIL\_GAS CAOG13000133382 South 1/2 - 1 Mile

API#: 0403710503 Well #: Well Status: Plugged Well Type: OG

Selbar Oil Co. Lease Name: Lease by Selbar Oil Co. Operator Name: Field Name: Long Beach Area Name: Northwest Extension

GIS Source: hud Confidential Well:

Directionally Drilled: SPUD Date: Not Reported

BI603

SSE 1/2 - 1 Mile OIL\_GAS CAOG13000131067

API#: 0403709529 Well #: 39 Well Type: Well Status: Plugged OG

State of California Lease Name: Operator Name: O'Donnell Field Name: Long Beach Area Name: Northwest Extension

Confidential Well: GIS Source: hud

Directionally Drilled: Ν SPUD Date: Not Reported

**BP604** 

South 1/2 - 1 Mile OIL\_GAS CAOG13000131571

API#: 0403710049 Well #: 1 Well Status: Plugged Well Type: OG Operator Name: Locust Oil Co. Lease Name: Mun

Field Name: Long Beach Northwest Extension Area Name:

GIS Source: hud Confidential Well:

Map ID Direction Distance

Distance Database EDR ID Number

BR605 SE 1/2 - 1 Mile

SE OIL\_GAS CAOG13000132561

 API #:
 0403711090
 Well #:

 Well Status:
 Plugged
 Well Type:

Operator Name: Phillips Petroleum Company

Lease Name:Signal Unit 11Field Name:Long BeachArea Name:Northwest ExtensionGIS Source:hudConfidential Well:NDirectionally Drilled:N

SPUD Date: Not Reported

BP606
South OIL\_GAS CAOG13000133312
1/2 - 1 Mile

 API #:
 0403712400
 Well #:
 5

 Well Status:
 Plugged
 Well Type:
 OG

Operator Name: Westates Petroleum Co. Lease Name: Petroleum Consolidated, Ltd.

Field Name: Long Beach Area Name: Northwest Extension

GIS Source: hud Confidential Well: N

Directionally Drilled: N SPUD Date: Not Reported

BP607
South OIL\_GAS CAOG13000130765
1/2 - 1 Mile

 API #:
 0403709224
 Well #:
 1

 Well Status:
 Idle
 Well Type:
 OG

Operator Name: Barnhart-Morrow Consolidated

Lease Name:HartleyField Name:Long BeachArea Name:Northwest ExtensionGIS Source:hudConfidential Well:NDirectionally Drilled:N

SPUD Date: Not Reported

BP608
South OIL\_GAS CAOG13000132238
1/2 - 1 Mile

 API #:
 0403710579
 Well #:
 46

 Well Status:
 Plugged
 Well Type:
 OG

 Operator Name:
 Kern Petroleum Corp.
 Lease Name:
 O'Donnell

Field Name: Long Beach Area Name: Northwest Extension

GIS Source: hud Confidential Well: N

Directionally Drilled: N SPUD Date: Not Reported

OG

Map ID Direction Distance

Distance Database EDR ID Number

BK609
South OIL\_GAS CAOG13000131122
1/2 - 1 Mile

 API #:
 0403709584
 Well #:
 10

 Well Status:
 Plugged
 Well Type:
 OG

Operator Name: Century Oil Co. Lease Name: Century Marine
Field Name: Long Beach Area Name: Northwest Extension

GIS Source: hud Confidential Well: N

Directionally Drilled: N SPUD Date: Not Reported

BQ610 South OIL\_GAS CAOG13000131010 1/2 - 1 Mile

 API #:
 0403709472
 Well #:
 58

 Well Status:
 Plugged
 Well Type:
 OG

Operator Name: Estate of Louise E. Dabney

Lease Name: Lease by Estate of Louise E. Dabney

Field Name: Long Beach Area Name: Northwest Extension

GIS Source: hud Confidential Well: N

Directionally Drilled: N SPUD Date: Not Reported

BS611 SSE OIL\_GAS CAOG13000131082 1/2 - 1 Mile

 API #:
 0403709544
 Well #:
 1

 Well Status:
 Plugged
 Well Type:
 OG

 Operator Name:
 State of California
 Lease Name:
 Tex.

Operator Name: State of California Lease Name: Texaco R-B Field Name: Long Beach Area Name: Northwest Extension

GIS Source: hud Confidential Well: N

Directionally Drilled: N SPUD Date: Not Reported

BQ612 South OIL\_GAS CAOG13000133161 1/2 - 1 Mile

 API #:
 0403712174
 Well #:
 3

 Well Status:
 Plugged
 Well Type:
 OG

Operator Name: Westates Petroleum Co. Lease Name: Petroleum Consolidated, Ltd.

Field Name: Long Beach Area Name: Northwest Extension

GIS Source: Unknown Confidential Well: N

Map ID Direction Distance

Distance Database EDR ID Number

BS613 SSE 1/2 - 1 Mile

SSE OIL\_GAS CAOG13000131083

 API #:
 0403709545
 Well #:
 1A

 Well Status:
 Plugged
 Well Type:
 OG

Operator Name: State of California Lease Name: Texaco R-B

Field Name: Long Beach Area Name: Northwest Extension

GIS Source: hud Confidential Well: N

Directionally Drilled: N SPUD Date: Not Reported

BM614

SSE OIL\_GAS CAOG13000133031 1/2 - 1 Mile

 API #:
 0403711543
 Well #:
 18

 Well Status:
 Plugged
 Well Type:
 OG

 Operator Name:
 Chevron U.S.A. Inc.
 Lease Name:
 Field

Operator Name: Chevron U.S.A. Inc. Lease Name: Field
Field Name: Long Beach Area Name: Northwest Extension

GIS Source: hud Confidential Well: N

Directionally Drilled: N SPUD Date: Not Reported

BP615 South 1/2 - 1 Mile

1 Mile

 API #:
 0403709719
 Well #:
 21

 Well Status:
 Plugged
 Well Type:
 OG

Operator Name: D. B. M. Oil Company Lease Name: Lease by D. B. M. Oil Company

Field Name: Long Beach Area Name: Northwest Extension

GIS Source: hud Confidential Well: N

Directionally Drilled: N SPUD Date: Not Reported

BQ616
South OIL\_GAS CAOG13000131488
1/2 - 1 Mile

API#: 0403709964 Well #: 1 Well Status: Active Well Type: OG Operator Name: Herley-Kelley LLC Lease Name: Fee Long Beach Field Name: Old Area Name: GPS Confidential Well: GIS Source: Ν

Directionally Drilled: N SPUD Date: Not Reported

OIL\_GAS

CAOG13000131252

Map ID Direction Distance

Distance Database EDR ID Number

BP617
South OIL\_GAS CAOG13000131367
1/2 - 1 Mile

 API #:
 0403709838
 Well #:
 2

 Well Status:
 Plugged
 Well Type:
 OG

 Operator Name:
 Graham-Loftus Oil Corp.
 Lease Name:
 Del Mar

Field Name: Long Beach Area Name: Northwest Extension

GIS Source: hud Confidential Well: N

Directionally Drilled: N SPUD Date: Not Reported

BO618
South OIL\_GAS CAOG13000132808
1/2 - 1 Mile

 API #:
 0403711342
 Well #:
 35

 Well Status:
 Plugged
 Well Type:
 OG

Operator Name: Phillips Petroleum Company

Lease Name: Signal Field Name: Long Beach

Area Name: Northwest Extension GIS Source: hud Confidential Well: N Directionally Drilled: N

SPUD Date: Not Reported

BQ619
South OIL\_GAS CAOG13000133189
1/2 - 1 Mile

 API #:
 0403712204
 Well #:
 1

 Well Status:
 Plugged
 Well Type:
 OG

 Operator Name:
 Yunker Oil Co.
 Lease Name:
 Lack-Walsh

Field Name: Long Beach Area Name: Lack-Walsh

GIS Source: hud Confidential Well: N

Directionally Drilled: N SPUD Date: Not Reported

620 SSE OIL\_GAS CAOG13000131298 1/2 - 1 Mile

 API #:
 0403709766
 Well #:
 38

 Well Status:
 Plugged
 Well Type:
 OG

Operator Name: Fred B. Foster & Co. Lease Name: Lease by Fred B. Foster & Co.

Field Name: Long Beach Area Name: Northwest Extension

GIS Source: hud Confidential Well: N

Map ID Direction

Distance Database EDR ID Number

**BO621** SSE 1/2 - 1 Mile

OIL\_GAS CAOG13000131070

API#: 0403709532 Well #: 2 Well Status: Plugged Well Type: OG

State of California O'Donnell-Richmond Operator Name: Lease Name: Field Name: Northwest Extension Long Beach Area Name:

Confidential Well: GIS Source: hud

Directionally Drilled: Ν SPUD Date: Not Reported

**BQ622** 

OIL\_GAS CAOG13000133512 South 1/2 - 1 Mile

API#: 0403719203 Well #: 1-A Well Status: Well Type: OG

Nevada Signal Hill Oil Co. Operator Name:

Lease Name: Lease by Nevada Signal Hill Oil Co.

Field Name: Long Beach Area Name: Northwest Extension

GIS Source: hud Confidential Well:

SPUD Date: Directionally Drilled: Ν Not Reported

**BO623** South 1/2 - 1 Mile

CAOG13000132078 OIL\_GAS

API#: 0403708873 Well #: Well Status: Well Type: OG Plugged

State of California Lease Name: Morton & Elder-Noll Operator Name: Field Name: Long Beach Northwest Extension Area Name:

GIS Source: hud Confidential Well:

Directionally Drilled: Ν SPUD Date: Not Reported

**BQ624** 

South 1/2 - 1 Mile OIL\_GAS CAOG13000131919

API#: 0403710409 Well #: Well Type: OG Well Status: Plugged

Nevada Signal Hill Oil Co. Operator Name:

Lease by Nevada Signal Hill Oil Co. Lease Name:

Field Name: Long Beach Area Name: Northwest Extension

GIS Source: hud Confidential Well:

Map ID Direction Distance

Database EDR ID Number

**BT625** South 1/2 - 1 Mile

OIL\_GAS CAOG13000131956

API#: 0403710449 Well #: 1 Well Status: Plugged Well Type: OG St. Louis Oil Co. Operator Name: Lease Name: Murphy

Field Name: Long Beach Area Name: Northwest Extension

Confidential Well: GIS Source: hud

Directionally Drilled: Ν SPUD Date: Not Reported

626 WNW 1/2 - 1 Mile

OIL\_GAS CAOG13000133514

API#: 0403719067 Well #: Well Status: Plugged Well Type: СН

Shell Western E&P Inc. Lease Name: Operator Name: Carson Core Hole Field Name: Long Beach Area Name: Northwest Extension

GIS Source: hud Confidential Well:

Directionally Drilled: SPUD Date: Not Reported

**BQ627** South 1/2 - 1 Mile

OIL\_GAS CAOG13000133327

API#: 0403712415 Well #: 1 Well Type: OG Well Status: Plugged H.L. Whiston Lease Name: Operator Name: Fullerton

Field Name: Long Beach Area Name: Northwest Extension

Confidential Well: GIS Source: hud

SPUD Date: Directionally Drilled: Ν Not Reported

**BO628** 

South 1/2 - 1 Mile OIL\_GAS CAOG13000131929

API#: 0403710420 Well #: 1 Well Status: Plugged Well Type: OG Operator Name: Oceanview Oil Corp. Lease Name: Anglo

Long Beach Field Name: Northwest Extension Area Name:

Confidential Well: GIS Source: hud

Map ID Direction Distance

Database EDR ID Number

**BR629** 

SE 1/2 - 1 Mile OIL\_GAS CAOG13000133411

API#: 0403710606 Well #: 1 OG Well Status: Plugged Well Type: Rose Meeker-Garner Oil Co. Operator Name: Lease Name:

Field Name: Northwest Extension Long Beach Area Name:

Confidential Well: GIS Source: hud

Directionally Drilled: Ν SPUD Date: Not Reported

630 NW

CAOG13000005536 OIL\_GAS

1/2 - 1 Mile

API#: 0403705881 Well #: Well Status: Plugged Well Type: DH Shell Western E&P Inc. Lease Name: Operator Name: Carson Field Name: Any Field Area Name: Any Area

GIS Source: Confidential Well: hud

Directionally Drilled: SPUD Date: Not Reported

**BT631** 

South 1/2 - 1 Mile OIL\_GAS CAOG13000131254

API#: 0403709721 Well #: 31 Well Type: Well Status: Plugged OG

Lease Name: Operator Name: Wayne Ballinger Lease by Wayne Ballinger

Field Name: Long Beach Area Name: Old GIS Source: hud Confidential Well: Ν

## AREA RADON INFORMATION

State Database: CA Radon

Radon Test Results

Zipcode	Num Tests	> 4 pCi/L
	<del></del>	
90807	25	0

Federal EPA Radon Zone for LOS ANGELES County: 2

Note: Zone 1 indoor average level > 4 pCi/L.

: Zone 2 indoor average level >= 2 pCi/L and <= 4 pCi/L.

: Zone 3 indoor average level < 2 pCi/L.

Federal Area Radon Information for LOS ANGELES COUNTY, CA

Number of sites tested: 63

Area	Average Activity	% <4 pCi/L	% 4-20 pCi/L	% >20 pCi/L
Living Area - 1st Floor Living Area - 2nd Floor	0.711 pCi/L Not Reported	98% Not Reported	2% Not Reported	0% Not Reported
Basement	0.933 pCi/L	100%	0%	0%

## PHYSICAL SETTING SOURCE RECORDS SEARCHED

#### **TOPOGRAPHIC INFORMATION**

USGS 7.5' Digital Elevation Model (DEM)

Source: United States Geologic Survey

EDR acquired the USGS 7.5' Digital Elevation Model in 2002 and updated it in 2006. The 7.5 minute DEM corresponds to the USGS 1:24,000- and 1:25,000-scale topographic quadrangle maps. The DEM provides elevation data with consistent elevation units and projection.

Current USGS 7.5 Minute Topographic Map

Source: U.S. Geological Survey

#### **HYDROLOGIC INFORMATION**

Flood Zone Data: This data was obtained from the Federal Emergency Management Agency (FEMA). It depicts 100-year and 500-year flood zones as defined by FEMA. It includes the National Flood Hazard Layer (NFHL) which incorporates Flood Insurance Rate Map (FIRM) data and Q3 data from FEMA in areas not covered by NFHL.

Source: FEMA

Telephone: 877-336-2627

Date of Government Version: 2003, 2015

NWI: National Wetlands Inventory. This data, available in select counties across the country, was obtained by EDR in 2002, 2005 and 2010 from the U.S. Fish and Wildlife Service.

State Wetlands Data: Wetland Inventory

Source: Department of Fish and Wildlife

Telephone: 916-445-0411

#### HYDROGEOLOGIC INFORMATION

AQUIFLOW<sup>R</sup> Information System

Source: EDR proprietary database of groundwater flow information

EDR has developed the AQUIFLOW Information System (AIS) to provide data on the general direction of groundwater flow at specific points. EDR has reviewed reports submitted to regulatory authorities at select sites and has extracted the date of the report, hydrogeologically determined groundwater flow direction and depth to water table information.

#### **GEOLOGIC INFORMATION**

Geologic Age and Rock Stratigraphic Unit

Source: P.G. Schruben, R.E. Arndt and W.J. Bawiec, Geology of the Conterminous U.S. at 1:2,500,000 Scale - A digital representation of the 1974 P.B. King and H.M. Beikman Map, USGS Digital Data Series DDS - 11 (1994).

STATSGO: State Soil Geographic Database

Source: Department of Agriculture, Natural Resources Conservation Service (NRCS)

The U.S. Department of Agriculture's (USDA) Natural Resources Conservation Service (NRCS) leads the national Conservation Soil Survey (NCSS) and is responsible for collecting, storing, maintaining and distributing soil survey information for privately owned lands in the United States. A soil map in a soil survey is a representation of soil patterns in a landscape. Soil maps for STATSGO are compiled by generalizing more detailed (SSURGO) soil survey maps.

SSURGO: Soil Survey Geographic Database

Source: Department of Agriculture, Natural Resources Conservation Service (NRCS)

Telephone: 800-672-5559

SSURGO is the most detailed level of mapping done by the Natural Resources Conservation Service, mapping scales generally range from 1:12,000 to 1:63,360. Field mapping methods using national standards are used to construct the soil maps in the Soil Survey Geographic (SSURGO) database. SSURGO digitizing duplicates the original soil survey maps. This level of mapping is designed for use by landowners, townships and county natural resource planning and management.

## PHYSICAL SETTING SOURCE RECORDS SEARCHED

#### **LOCAL / REGIONAL WATER AGENCY RECORDS**

#### FEDERAL WATER WELLS

PWS: Public Water Systems

Source: EPA/Office of Drinking Water

Telephone: 202-564-3750

Public Water System data from the Federal Reporting Data System. A PWS is any water system which provides water to at least 25 people for at least 60 days annually. PWSs provide water from wells, rivers and other sources.

PWS ENF: Public Water Systems Violation and Enforcement Data

Source: EPA/Office of Drinking Water

Telephone: 202-564-3750

Violation and Enforcement data for Public Water Systems from the Safe Drinking Water Information System (SDWIS) after August 1995. Prior to August 1995, the data came from the Federal Reporting Data System (FRDS).

USGS Water Wells: USGS National Water Inventory System (NWIS)

This database contains descriptive information on sites where the USGS collects or has collected data on surface water and/or groundwater. The groundwater data includes information on wells, springs, and other sources of groundwater.

#### STATE RECORDS

Water Well Database

Source: Department of Water Resources

Telephone: 916-651-9648

California Drinking Water Quality Database Source: Department of Public Health

Telephone: 916-324-2319

The database includes all drinking water compliance and special studies monitoring for the state of California since 1984. It consists of over 3,200,000 individual analyses along with well and water system information.

## OTHER STATE DATABASE INFORMATION

California Oil and Gas Well Locations Source: Department of Conservation

Telephone: 916-323-1779

Oil and Gas well locations in the state.

#### California Earthquake Fault Lines

Source: California Division of Mines and Geology

The fault lines displayed on EDR's Topographic map are digitized quaternary fault lines prepared in 1975 by the United State Geological Survey. Additional information (also from 1975) regarding activity at specific fault lines comes from California's Preliminary Fault Activity Map prepared by the California Division of Mines and Geology.

#### **RADON**

State Database: CA Radon

Source: Department of Public Health

Telephone: 916-210-8558 Radon Database for California

Area Radon Information

Source: USGS

Telephone: 703-356-4020

The National Radon Database has been developed by the U.S. Environmental Protection Agency

(USEPA) and is a compilation of the EPA/State Residential Radon Survey and the National Residential Radon Survey. The study covers the years 1986 - 1992. Where necessary data has been supplemented by information collected at

private sources such as universities and research institutions.

## PHYSICAL SETTING SOURCE RECORDS SEARCHED

EPA Radon Zones Source: EPA

Telephone: 703-356-4020

Sections 307 & 309 of IRAA directed EPA to list and identify areas of U.S. with the potential for elevated indoor

radon levels.

#### OTHER

Airport Landing Facilities: Private and public use landing facilities

Source: Federal Aviation Administration, 800-457-6656

Epicenters: World earthquake epicenters, Richter 5 or greater

Source: Department of Commerce, National Oceanic and Atmospheric Administration

California Earthquake Fault Lines: The fault lines displayed on EDR's Topographic map are digitized quaternary fault lines, prepared in 1975 by the United State Geological Survey. Additional information (also from 1975) regarding activity at specific fault lines comes from California's Preliminary Fault Activity Map prepared by the California Division of Mines and Geology.

## STREET AND ADDRESS INFORMATION

© 2015 TomTom North America, Inc. All rights reserved. This material is proprietary and the subject of copyright protection and other intellectual property rights owned by or licensed to Tele Atlas North America, Inc. The use of this material is subject to the terms of a license agreement. You will be held liable for any unauthorized copying or disclosure of this material.



**Historical Research Documentation** 

# 3917 Long Beach Boulevard

3917 Long Beach Boulevard Long Beach, CA 90807

Inquiry Number: 5839332.8

October 22, 2019

# The EDR Aerial Photo Decade Package



## **EDR Aerial Photo Decade Package**

10/22/19

Site Name: Client Name:

3917 Long Beach Boulevard 3917 Long Beach Boulevard

Long Beach, CA 90807
EDR Inquiry # 5839332.8

Rincon
180 North Ashwood Avenue

Ventura, CA 93003-0000 Contact: Lauren Roenicke



Environmental Data Resources, Inc. (EDR) Aerial Photo Decade Package is a screening tool designed to assist environmental professionals in evaluating potential liability on a target property resulting from past activities. EDR's professional researchers provide digitally reproduced historical aerial photographs, and when available, provide one photo per decade.

### Search Results:

<u>Year</u>	<u>Scale</u>	<u>Details</u>	Source
2016	1"=500'	Flight Year: 2016	USDA/NAIP
2012	1"=500'	Flight Year: 2012	USDA/NAIP
2009	1"=500'	Flight Year: 2009	USDA/NAIP
2005	1"=500'	Flight Year: 2005	USDA/NAIP
2002	1"=500'	Flight Date: June 10, 2002	USDA
1994	1"=500'	Acquisition Date: May 31, 1994	USGS/DOQQ
1989	1"=500'	Flight Date: August 22, 1989	USDA
1981	1"=500'	Flight Date: February 21, 1981	EDR Proprietary Brewster Pacific
1977	1"=500'	Flight Date: January 18, 1977	EDR Proprietary Brewster Pacific
1972	1"=500'	Flight Date: November 24, 1972	EDR Proprietary Brewster Pacific
1963	1"=500'	Flight Date: February 28, 1963	USGS
1953	1"=500'	Flight Date: November 19, 1953	USDA
1947	1"=500'	Flight Date: June 17, 1947	FAIR
1928	1"=500'	Flight Date: January 01, 1928	FAIR

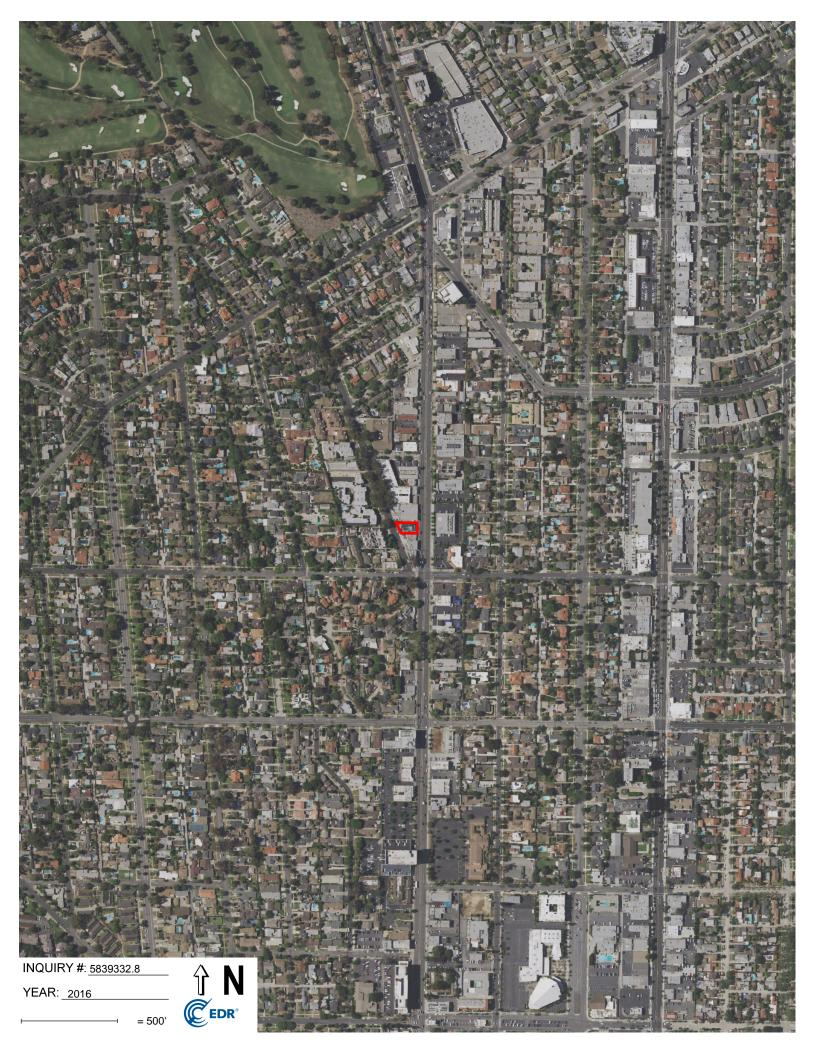
When delivered electronically by EDR, the aerial photo images included with this report are for ONE TIME USE ONLY. Further reproduction of these aerial photo images is prohibited without permission from EDR. For more information contact your EDR Account Executive.

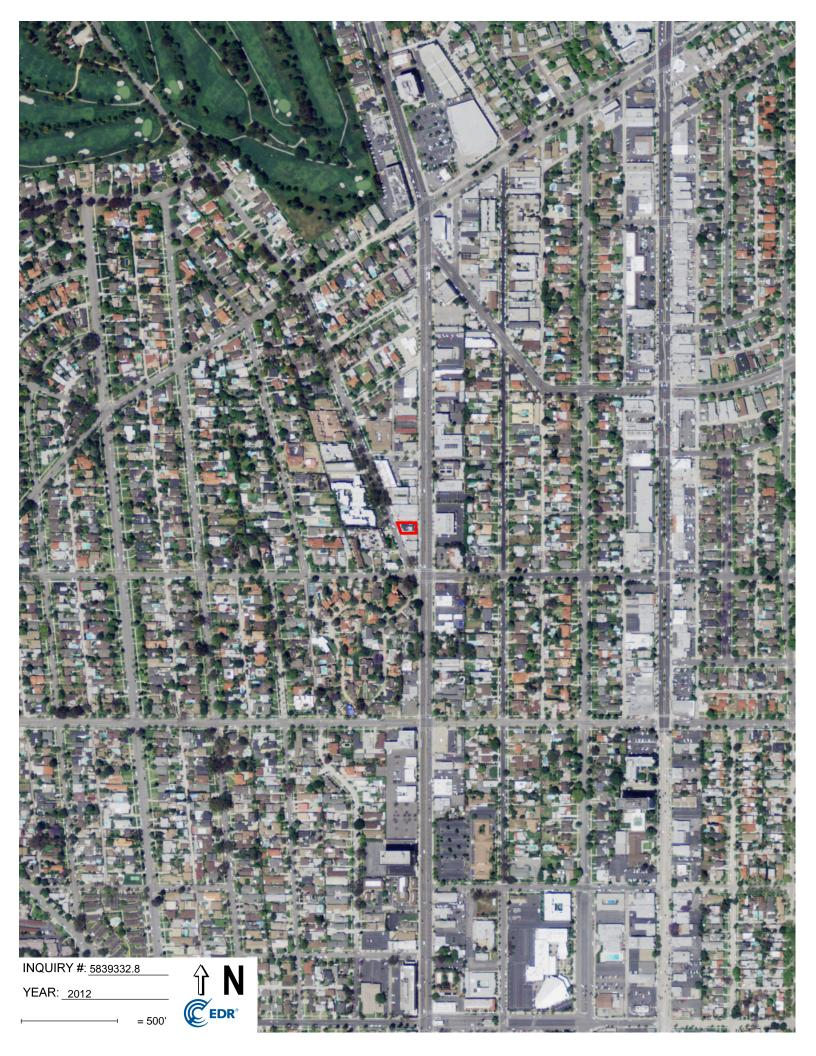
#### **Disclaimer - Copyright and Trademark Notice**

This Report contains certain information obtained from a variety of public and other sources reasonably available to Environmental Data Resources, Inc. It cannot be concluded from this Report that coverage information for the target and surrounding properties does not exist from other sources. NO WARRANTY EXPRESSED OR IMPLIED, IS MADE WHATSOEVER IN CONNECTION WITH THIS REPORT. ENVIRONMENTAL DATA RESOURCES, INC. SPECIFICALLY DISCLAIMS THE MAKING OF ANY SUCH WARRANTIES, INCLUDING WITHOUT LIMITATION, MERCHANTABILITY OR FITNESS FOR A PARTICULAR USE OR PURPOSE. ALL RISK IS ASSUMED BY THE USER. IN NO EVENT SHALL ENVIRONMENTAL DATA RESOURCES, INC. BE LIABLE TO ANYONE, WHETHER ARISING OUT OF ERRORS OR OMISSIONS, NEGLIGENCE, ACCIDENT OR ANY OTHER CAUSE, FOR ANY LOSS OF DAMAGE, INCLUDING, WITHOUT LIMITATION, SPECIAL, INCIDENTAL, CONSEQUENTIAL, OR EXEMPLARY DAMAGES. ANY LIABILITY ON THE PART OF ENVIRONMENTAL DATA RESOURCES, INC. IS STRICTLY LIMITED TO A REFUND OF THE AMOUNT PAID FOR THIS REPORT. Purchaser accepts this Report "AS IS". Any analyses, estimates, ratings, environmental risk levels or risk codes provided in this Report are provided for illustrative purposes only, and are not intended to provide, nor should they be interpreted as providing any facts regarding, or prediction or forecast of, any environmental risk for any property. Only a Phase I Environmental Site Assessment performed by an environmental professional can provide information regarding the environmental risk for any property. Additionally, the information provided in this Report is not to be construed as legal advice.

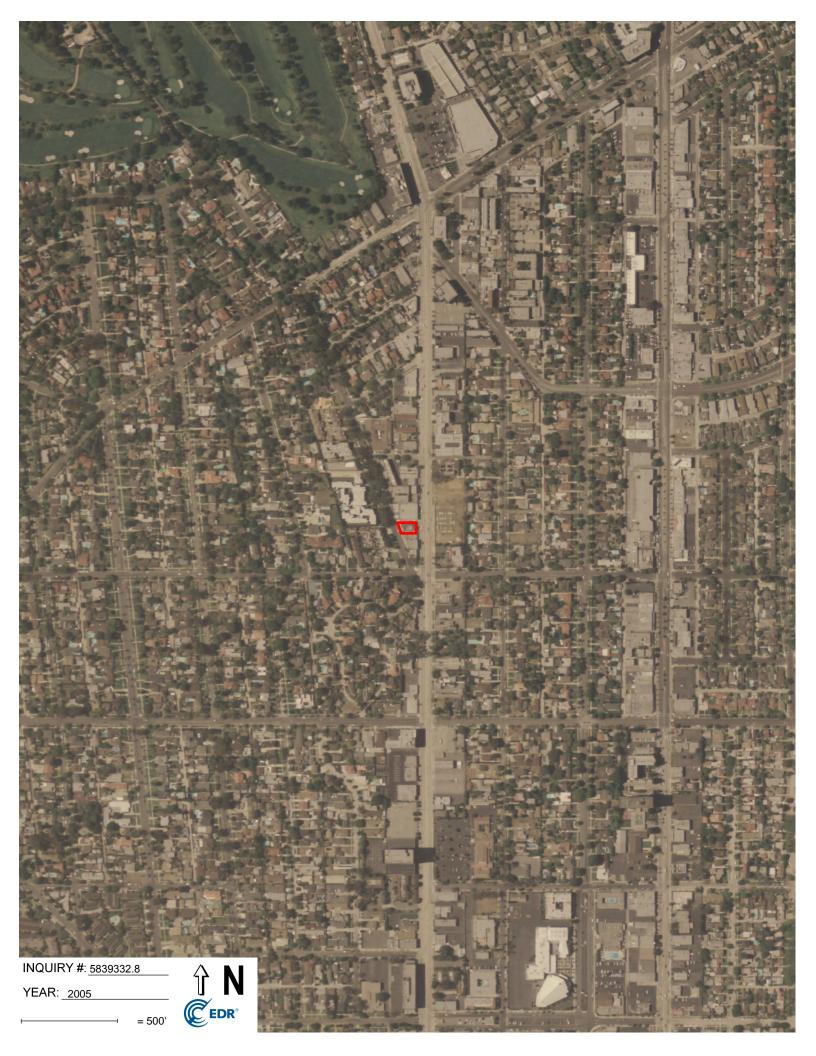
Copyright 2019 by Environmental Data Resources, Inc. All rights reserved. Reproduction in any media or format, in whole or in part, of any report or map of Environmental Data Resources, Inc., or its affiliates, is prohibited without prior written permission.

EDR and its logos (including Sanborn and Sanborn Map) are trademarks of Environmental Data Resources, Inc. or its affiliates. All other trademarks used herein are the property of their respective owners.

































3917 Long Beach Boulevard

3917 Long Beach Boulevard Long Beach, CA 90807

Inquiry Number: 5839332.5

October 22, 2019

# **The EDR-City Directory Abstract**



### **TABLE OF CONTENTS**

### **SECTION**

**Executive Summary** 

**Findings** 

**City Directory Images** 

**Thank you for your business.**Please contact EDR at 1-800-352-0050 with any questions or comments.

#### **Disclaimer - Copyright and Trademark Notice**

This Report contains certain information obtained from a variety of public and other sources reasonably available to Environmental Data Resources, Inc. It cannot be concluded from this Report that coverage information for the target and surrounding properties does not exist from other sources. NO WARRANTY EXPRESSED OR IMPLIED, IS MADE WHATSOEVER IN CONNECTION WITH THIS REPORT. ENVIRONMENTAL DATA RESOURCES, INC. SPECIFICALLY DISCLAIMS THE MAKING OF ANY SUCH WARRANTIES, INCLUDING WITHOUT LIMITATION, MERCHANTABILITY OR FITNESS FOR A PARTICULAR USE OR PURPOSE. ALL RISK IS ASSUMED BY THE USER. IN NO EVENT SHALL ENVIRONMENTAL DATA RESOURCES, INC. BE LIABLE TO ANYONE, WHETHER ARISING OUT OF ERRORS OR OMISSIONS, NEGLIGENCE, ACCIDENT OR ANY OTHER CAUSE, FOR ANY LOSS OR DAMAGE, INCLUDING. WITHOUT LIMITATION, SPECIAL, INCIDENTAL, CONSEQUENTIAL, OR EXEMPLARY DAMAGES. ANY LIABILITY ON THE PART OF ENVIRONMENTAL DATA RESOURCES, INC. IS STRICTLY LIMITED TO A REFUND OF THE AMOUNT PAID FOR THIS REPORT. Purchaser accepts this Report "AS IS". Any analyses, estimates, ratings, environmental risk levels or risk codes provided in this Report are provided for illustrative purposes only, and are not intended to provide, nor should they be interpreted as providing any facts regarding, or prediction orforecast of, any environmental risk for any property. Only a Phase I Environmental Site Assessment performed by an environmental professional can provide information regarding the environmental risk for any property. Additionally, the information provided in this Report is not to be construed as legal advice.

Copyright 2017 by Environmental Data Resources, Inc. All rights reserved. Reproduction in any media or format, in whole or in part, of any report or map of Environmental Data Resources, Inc. or its affiliates is prohibited without prior written permission.

EDR and its logos (including Sanborn and Sanborn Map) are trademarks of Environmental Data Resources, Inc. or its affiliates. All other trademarks used herein are the property of their respective owners.

### **DESCRIPTION**

Environmental Data Resources, Inc.'s (EDR) City Directory Abstract is a screening tool designed to assist environmental professionals in evaluating potential liability on a target property resulting from past activities. EDR's City Directory Abstract includes a search and abstract of available city directory data. For each address, the directory lists the name of the corresponding occupant at five year intervals.

Business directories including city, cross reference and telephone directories were reviewed, if available, at approximately five year intervals for the years spanning 1920 through 2014. This report compiles information gathered in this review by geocoding the latitude and longitude of properties identified and gathering information about properties within 660 feet of the target property.

A summary of the information obtained is provided in the text of this report.

#### **RECORD SOURCES**

EDR's Digital Archive combines historical directory listings from sources such as Cole Information and Dun & Bradstreet. These standard sources of property information complement and enhance each other to provide a more comprehensive report.

EDR is licensed to reproduce certain City Directory works by the copyright holders of those works. The purchaser of this EDR City Directory Report may include it in report(s) delivered to a customer. Reproduction of City Directories without permission of the publisher or licensed vendor may be a violation of copyright.



#### **RESEARCH SUMMARY**

The following research sources were consulted in the preparation of this report. An "X" indicates where information was identified in the source and provided in this report.

<u>Year</u>	<u>Source</u>	<u>TP</u>	<u>Adjoining</u>	Text Abstract	Source Image
2014	EDR Digital Archive	-	Χ	X	-
2010	EDR Digital Archive	-	X	X	-
2006	Haines Company, Inc.	-	X	X	-
2004	Haines Company	-	-	-	-
2003	Haines & Company	-	-	-	-
2001	Haines & Company, Inc.	-	-	-	-
2000	Haines	-	X	X	-
1999	Haines Company	-	-	-	-
1996	GTE	-	-	-	-
1995	Pacific Bell	-	X	X	-
1992	PACIFIC BELL WHITE PAGES	-	-	-	-
1991	Pacific Bell	-	X	X	-

<u>Year</u>	Source	<u>TP</u>	<u>Adjoining</u>	Text Abstract	Source Image
1990	Pacific Bell	-	X	X	-
1986	Pacific Bell	-	X	X	-
1985	Pacific Bell	-	X	X	-
1981	Pacific Telephone	-	X	X	-
1980	Pacific Telephone	-	X	X	-
1976	R.L. Polk & Co Publishers	-	-	-	-
1975	Pacific Telephone	-	X	X	-
1972	R. L. Polk & Co.	-	-	-	-
1971	Pacific Telephone	-	X	X	-
1970	Pacific Telephone	-	X	X	-
1969	Pacific Telephone	-	X	X	-
	Pacific Telephone	Χ	X	X	-
1967	Pacific Telephone	-	X	X	-
1966	Pacific Telephone	-	-	-	-
1965	GTE	-	-	-	-
1964	Pacific Telephone	-	X	Χ	-
1963	Pacific Telephone	-	X	Χ	-
	Pacific Telephone	Χ	X	Χ	-
1962	Pacific Telephone	-	X	Χ	-
1961	R. L. Polk & Co.	_	-	-	-
1960	Pacific Telephone	_	X	X	-
1958	Pacific Telephone	_	-	-	-
1957	Pacific Telephone	_	X	X	-
	Pacific Telephone	Χ	X	X	-
1956	Pacific Telephone	_	-	-	-
1955	R. L. Polk & Co.	_	-	-	-
1954	R. L. Polk & Co.	_	X	X	-
1952	Los Angeles Directory Co.	_	X	X	-
	Los Angeles Directory Co.	Χ	X	X	-
1951	Los Angeles Directory Co Publishers	_	-	-	-
1950	Pacific Telephone	_	X	X	-
1949	Los Angeles Directory Co.	_	-	-	-
1948	Los Angeles Directory Co.	_	X	X	-
1947	Pacific Directory Co.	_	-	-	-
1946	Southern California Telephone Co	_	-	-	-
1945	The Glendale Directory Co.	_	-	-	-
1944	R. L. Polk & Co.	_	X	X	-
	R. L. Polk & Co.	Χ	X	X	-
1942	Los Angeles Directory Co.	_	-	-	-
1940	Los Angeles Directory Co.	_	-	-	-
1939	Los Angeles Directory Co.	_	Χ	X	-
	Los Angeles Directory Co.	Χ	Χ	X	-

<u>Year</u>	Source	<u>TP</u>	<u>Adjoining</u>	Text Abstract	Source Image
1938	Los Angeles Directory Company Publishers	-	-	-	-
1937	Los Angeles Directory Co.	-	-	-	-
1936	Los Angeles Directory Co.	-	-	-	-
1935	Los Angeles Directory Co.	-	X	X	-
1934	Los Angeles Directory Co.	-	-	-	-
1933	Los Angeles Directory Co.	-	-	-	-
1932	Los Angeles Directory Co.	-	-	-	-
1931	Los Angeles Directory Co.	-	X	X	-
1930	Los Angeles Directory Co.	-	-	-	-
1929	Los Angeles Directory Co.	-	X	X	-
1928	Los Angeles Directory Co.	-	-	-	-
1927	Los Angeles Directory Co.	-	-	-	-
1926	Los Angeles Directory Co.	-	-	-	-
1925	Los Angeles Directory Co.	-	-	-	-
1924	Los Angeles Directory Co.	-	X	X	-
1923	Los Angeles Directory Co.	-	-	-	-
1921	Los Angeles Directory Co.	-	-	-	-
1920	Los Angeles Directory Co.	-	-	-	-

# **SELECTED ADDRESSES**

The following addresses were selected by the client, for EDR to research. An "X" indicates where information was identified.

<u>Address</u>	<u>Type</u>	<u>Findings</u>
3923 Long Beach Boulevard	Client Entered	X
3918 Long Beach Boulevard	Client Entered	X
3915 Long Beach Boulevard	Client Entered	X
3939 N Virginia Road	Client Entered	X
3913 N Virginia Road	Client Entered	X

### TARGET PROPERTY INFORMATION

# **ADDRESS**

3917 Long Beach Boulevard Long Beach, CA 90807

# **FINDINGS DETAIL**

Target Property research detail.

# **LONG BEACH BLVD**

#### 3917 LONG BEACH BLVD

<u>Year</u>	<u>Uses</u>	<u>Source</u>
1969	LONG BEACH CITY FIRE DEPT STA NO	Pacific Telephone
1963	Fire Dept Sta No	Pacific Telephone
1957	Vacant	Pacific Telephone
1952	City Fire Dept Sta No	Los Angeles Directory Co.
1944	Fire Dept Sta No	R. L. Polk & Co.
1939	Fire Dept sta	Los Angeles Directory Co.

5839332-5

# **ADJOINING PROPERTY DETAIL**

The following Adjoining Property addresses were researched for this report. Detailed findings are provided for each address.

# **E ELM AVE**

### 3844 E ELM AVE

<u>Year</u>	<u>Uses</u>	<u>Source</u>
1954	SHORT E G	R. L. Polk & Co.
1950	SHORT E G	Pacific Telephone

#### **3849 E ELM AVE**

<u>Year</u>	<u>Uses</u>	<u>Source</u>
1954	ROBINSON G P	R. L. Polk & Co.
1950	HOSSOM LYNN OR	Pacific Telephone

### 3850 E ELM AVE

<u>Year</u>	<u>Uses</u>	<u>Source</u>
1954	HAMMOND G	R. L. Polk & Co.
1950	HAWKINS VERDA M R	Pacific Telephone
	HAWKINS GLEN V R	Pacific Telephone
	HAWKINS ETTA MARIE R	Pacific Telephone

### **3852 E ELM AVE**

<u>Year</u>	<u>Uses</u>	<u>Source</u>
1954	JUDD ARTILLA R	R. L. Polk & Co.
	MEEHANR2ELMA	R. L. Polk & Co.
1950	JUDD ARTILLA R	Pacific Telephone

### **3857 E ELM AVE**

<u>Year</u>	<u>Uses</u>	<u>Source</u>
1954	WATSON LEONARD A JR	R. L. Polk & Co.
1950	HAMMAN CLARE D R	Pacific Telephone

#### 3860 E ELM AVE

<u>Year</u>	<u>Uses</u>	<u>Source</u>
1954	SPRINGER ALBERT L	R. L. Polk & Co.
1950	BRIGGS R H R	Pacific Telephone

#### 3902 E ELM AVE

<u>Year</u>	<u>Uses</u>	<u>Source</u>
1954	WALLACE BRUCE R	R. L. Polk & Co.
1950	WALLACE BRUCE R	Pacific Telephone

### 3908 E ELM AVE

<u>Year</u>	<u>Uses</u>	<u>Source</u>
1954	HARBERT L H	R. L. Polk & Co.
1950	HARBERT L H	Pacific Telephone

### **3910 E ELM AVE**

<u>Year</u>	<u>Uses</u>	<u>Source</u>
1954	WILSON EDGAR H	R. L. Polk & Co.
1950	MOORE EDW JLT COL USMCR R	Pacific Telephone

#### **3915 E ELM AVE**

<u>Year</u>	<u>Uses</u>	<u>Source</u>
1954	FLORY ARTHUR F	R. L. Polk & Co.
1950	FLORY A F R	Pacific Telephone

### **3918 E ELM AVE**

<u>Year</u>	<u>Uses</u>	<u>Source</u>
1954	PETERSON RUSSELL A	R. L. Polk & Co.
1950	PETERSON RUSSELL A R	Pacific Telephone

### **3924 E ELM AVE**

<u>Year</u>	<u>Uses</u>	<u>Source</u>
1954	WALLACE B G R	R. L. Polk & Co.
1950	WALLACE B G R	Pacific Telephone

### 3925 E ELM AVE

<u>Year</u>	<u>Uses</u>	<u>Source</u>
1954	BROWN M P	R. L. Polk & Co.
1950	EVANS J P MRSR	Pacific Telephone

### 3926 E ELM AVE

<u>Year</u>	<u>Uses</u>	<u>Source</u>
1954	SKURDAHL CARL J	R. L. Polk & Co.
1950	DEATHERAGE W C R	Pacific Telephone

#### **3927 E ELM AVE**

<u>Year</u>	<u>Uses</u>	<u>Source</u>
1954	CLOCKSIN W F R	R. L. Polk & Co.
1950	CLOCKSIN W F R	Pacific Telephone

### **3929 E ELM AVE**

<u>Year</u>	<u>Uses</u>	<u>Source</u>
1954	GRASSLE F KARL	R. L. Polk & Co.
1950	GRASSLE F KARL	Pacific Telephone

### **3930 E ELM AVE**

<u>Year</u>	<u>Uses</u>	<u>Source</u>
1954	GRANGER LEE R	R. L. Polk & Co.
1950	GRANGER LEE R	Pacific Telephone

#### **3936 E ELM AVE**

<u>Year</u>	<u>Uses</u>	<u>Source</u>
1950	BERNARD F M R	Pacific Telephone

### **3937 E ELM AVE**

<u>Year</u>	<u>Uses</u>	<u>Source</u>
1954	SEXTON NORMA B	R. L. Polk & Co.
1950	SEXTON CHAS J DR R	Pacific Telephone

### **3940 E ELM AVE**

<u>Year</u>	<u>Uses</u>	<u>Source</u>
1954	DAVIES ROY L	R. L. Polk & Co.
1950	DAVIS EARL HARRISONR	Pacific Telephone

### **3944 E ELM AVE**

<u>Year</u>	<u>Uses</u>	<u>Source</u>
1954	GISSBERG G J R	R. L. Polk & Co.
1950	GISSBERG G J R	Pacific Telephone

# 3945 E ELM AVE

<u>Year</u>	<u>Uses</u>	<u>Source</u>
1954	PICKERING L M	R. L. Polk & Co.
1950	PICKERING L M	Pacific Telephone

### **3947 E ELM AVE**

<u>Year</u>	<u>Uses</u>	Source
1954	ARD FRANCIS J	R. L. Polk & Co.

<u>Year</u>	<u>Uses</u>	<u>Source</u>
-------------	-------------	---------------

1950 PARD FRANCIS J Pacific Telephone

### **3950 E ELM AVE**

<u>Year</u>	<u>Uses</u>	<u>Source</u>
-------------	-------------	---------------

1954 GOSSOM J H1950 GOSSOM J HRR. L. Polk & Co.Pacific Telephone

#### 4001 E ELM AVE

<u>Year</u>	<u>Uses</u>	<u>Source</u>

1954 MCKINNEY ED S R
 1950 MCKINNEY ED S R
 R. L. Polk & Co.
 Pacific Telephone

#### 4002 E ELM AVE

<u>Year</u>	<u>Uses</u>	<u>Source</u>
1954	DEAN FLOYD C MD	R. L. Polk & Co.

1950 DEAN FLOYD C MD Pacific Telephone

### 4004 E ELM AVE

<u>Year</u>	<u>Uses</u>	<u>Source</u>
1954	NICOLAI W E	R. L. Polk & Co.
1950	NICOLAI W ER	Pacific Telephone

### 4007 E ELM AVE

<u>Year</u>	<u>Uses</u>	<u>Source</u>
1954	ERLEWINE W W R	R. L. Polk & Co.
1950	ERLEWINE W W R	Pacific Telephone

#### 4009 E ELM AVE

<u>Year</u>	<u>Uses</u>	<u>Source</u>
1954	SCHWARZ BERTHA MRS	R. L. Polk & Co.
1950	SCHWARZ A C R	Pacific Telephone

### 4010 E ELM AVE

<u>Year</u>	<u>Uses</u>	<u>Source</u>
1954	RODOCKER B F R	R. L. Polk & Co.
1950	RODOCKER B FR	Pacific Telephone

### 4011 E ELM AVE

<u>Year</u>	<u>Uses</u>	<u>Source</u>
1954	NEAL BLAINE R R	R. L. Polk & Co.
1950	NEAJLBLAMNER R	Pacific Telephone

# E MARSHALL PL

#### 333 E MARSHALL PL

<u>Year</u>	<u>Uses</u>	<u>Source</u>
2006	MCPHAIL Isobel	Haines Company, Inc.
1991	Lymburner Sumner	Pacific Bell
1985	Chapman S L	Pacific Bell
	CHAPMAN S L	Pacific Bell
1980	Chapman S L	Pacific Telephone
1975	Giallanza Chas P	Pacific Telephone
	GIALLANZA CHAS P	Pacific Telephone

### 335 E MARSHALL PL

<u>Year</u>	<u>Uses</u>	<u>Source</u>
2006	0 MCPHAIL Isobel	Haines Company, Inc.
1991	Groden Joel & Lynn	Pacific Bell
1975	Lewis Clayton A	Pacific Telephone
	LEWIS GLAYTON A	Pacific Telephone

### E Roosevelt Rd

# 201 E Roosevelt Rd

<u>Year</u>	<u>Uses</u>	<u>Source</u>
2014	AL-MATT INCORPORATED	EDR Digital Archive
	NIE SAY INC	EDR Digital Archive
	AL-MATT INCORPORATED	EDR Digital Archive
	NIE SAY INC	EDR Digital Archive
2010	LIN CON INC	EDR Digital Archive
	NIE SAY INC	EDR Digital Archive
	AL-MATT INCORPORATED	EDR Digital Archive
	LIN CON INC	EDR Digital Archive
	NIE SAY INC	EDR Digital Archive
	AL-MATT INCORPORATED	EDR Digital Archive

# **E ROOSEVELT RD**

### 201 E ROOSEVELT RD

<u>Year</u>	<u>Uses</u>	<u>Source</u>
1975	Goldberg Herbert	Pacific Telephone
1964	GOLDBERG HERBERT	Pacific Telephone
1960	GOLDBERG HERBERT	Pacific Telephone

<u>Year</u>	<u>Uses</u>	<u>Source</u>
1957	GOLDBERG HERBERT	Pacific Telephone
	MCCLANAHAN EDITH	Pacific Telephone
1954	GOLDBERG HERBERT	R. L. Polk & Co.
	MCCLANAHAN EDITH	R. L. Polk & Co.
1950	GOLDBERG HERBERT	Pacific Telephone
1948	Goldberg Victor	Los Angeles Directory Co.

### 207 E ROOSEVELT RD

<u>Year</u>	<u>Uses</u>	<u>Source</u>
2006	GUTIERREZ Michael	Haines Company, Inc.
1985	Freedland Jeffrey Dr & Rachael Dr	Pacific Bell
	FREEDLAND JEFFREY DR & RACHAEL DR	Pacific Bell
1980	MUDGE GREG	Pacific Telephone
	Mudge Greg	Pacific Telephone
1975	MUDGE GREG	Pacific Telephone
	Mudge Greg	Pacific Telephone
1964	PAWSON B S MRS	Pacific Telephone
1960	PAWSON B S MRS	Pacific Telephone
1957	PAWSON B S MRS	Pacific Telephone
1954	PNSE RS R	R. L. Polk & Co.
1950	PAWSON B S MRS R	Pacific Telephone
1948	APawson A M Mrs	Los Angeles Directory Co.

### 211 E ROOSEVELT RD

<u>Year</u>	<u>Uses</u>	<u>Source</u>
2006	SHEALeslie	Haines Company, Inc.
1980	HART BILL	Pacific Telephone
	HART M C	Pacific Telephone
	Hart Bill	Pacific Telephone
	Hart M C	Pacific Telephone
1975	HART BILL	Pacific Telephone
	HART M C	Pacific Telephone
	Hart Bill	Pacific Telephone
	Hart M C	Pacific Telephone
1964	HART BILL	Pacific Telephone
	HART M C	Pacific Telephone
1960	HART BILL	Pacific Telephone
	HART M C	Pacific Telephone

<u>Year</u>	<u>Uses</u>	<u>Source</u>
1957	HLAHLEU ALHERT A	Pacific Telephone
1954	MAHIEU ALBERT A R	R. L. Polk & Co.
1950	MAHIEU ALBERT AR	Pacific Telephone
1948	Mahieu A A	Los Angeles Directory Co.

### 215 E ROOSEVELT RD

<u>Year</u>	<u>Uses</u>	<u>Source</u>
2006	C GUTSTADTGus	Haines Company, Inc.
	MATIN Bashir	Haines Company, Inc.
	PROVOST Thomas	Haines Company, Inc.
	TAYLORWilliam	Haines Company, Inc.
1991	Corporate Relocation Specialists	Pacific Bell
	Gulrich J A	Pacific Bell
	Gutstadt Gus & Rosemary	Pacific Bell
	Hollander Alan	Pacific Bell
1985	Whitehead Robt P	Pacific Bell
	Hollander Alan	Pacific Bell
	Clinton Roy	Pacific Bell
	CLINTON ROY	Pacific Bell
	HOLLANDER ALAN	Pacific Bell
	WHITEHEAD ROBT P	Pacific Bell
1964	FARNHAM JIM L	Pacific Telephone
1954	MARTIN WALLACE A	R. L. Polk & Co.
1950	JACKSON E	Pacific Telephone
1948	s Reichner L E	Los Angeles Directory Co.

# E Roosevelt Rd

### 217 E Roosevelt Rd

<u>Year</u>	<u>Uses</u>	<u>Source</u>
2010	TRIPLE C CONSTRUCTION CORP	EDR Digital Archive
	TRIPLE C CONSTRUCTION CORP	EDR Digital Archive

### **E ROOSEVELT RD**

### 217 E ROOSEVELT RD

<u>Year</u>	<u>Uses</u>	<u>Source</u>
2006	SAWYER Palndk	Haines Company, Inc.
1991	Jasinski Jos	Pacific Bell
1985	Jasinski Jos	Pacific Bell

<u>Year</u>	<u>Uses</u>	<u>Source</u>
1985	JASINSKI JOS	Pacific Bell
1980	JASINSKI JOS	Pacific Telephone
	Jasinski Jos	Pacific Telephone
1975	Jasinski Jas	Pacific Telephone
	JASINSKI JOS	Pacific Telephone
1964	NELSON EMILY S MRS	Pacific Telephone
1957	ROMLNGER	Pacific Telephone
1950	TRIBOLE FRAIIK F	Pacific Telephone
1948	Tribole F F	Los Angeles Directory Co.

### 259 E ROOSEVELT RD

<u>Year</u>	<u>Uses</u>	<u>Source</u>
2006	BRUECKNER Scotl	Haines Company, Inc.
1991	Brueckner Scott	Pacific Bell
1980	Goff Nancy	Pacific Telephone
	GOFF NANCY	Pacific Telephone
1975	Richards Wm E	Pacific Telephone
1964	STELLATO JACK	Pacific Telephone
1960	STELLATO JACK	Pacific Telephone
1957	STELLATO JACK	Pacific Telephone
1954	WEYANT R W	R. L. Polk & Co.
1950	PRINCE PAUL W DR R	Pacific Telephone

### 325 E ROOSEVELT RD

<u>Year</u>	<u>Uses</u>	<u>Source</u>
1985	RESEARCH MEDICAL CLINIC	Pacific Bell
1980	GLOVER GRAPHICS	Pacific Telephone
	Glover Graphics	Pacific Telephone
1975	PARKS TEXACO SERVICE STATIONS	Pacific Telephone
	Ofc	Pacific Telephone
1964	PARKS TEXACO SERV STNS	Pacific Telephone
1960	PARKS TEXACO SERV STNS	Pacific Telephone
1957	PARKS SERV STNSOFC	Pacific Telephone
1954	PARKS SERV STNS	R. L. Polk & Co.
1950	PARKS SERV STNS	Pacific Telephone

# E Roosevelt Rd

#### 345 E Roosevelt Rd

<u>Year</u>	<u>Uses</u>	<u>Source</u>
2010	S & C WORLD	EDR Digital Archive
	S & C WORLD	EDR Digital Archive

# E ROOSEVELT RD

### 345 E ROOSEVELT RD

<u>Year</u>	<u>Uses</u>	<u>Source</u>
2006	GARCIARon	Haines Company, Inc.
1991	Martinez Caron	Pacific Bell
1985	SHIPMAN EVERETT K	Pacific Bell
	Shipman Everett K	Pacific Bell
1980	Shipman Everett K	Pacific Telephone
1975	Shipman Everett K	Pacific Telephone
1964	GOFF BRYCE	Pacific Telephone
1960	FISCHER W F	Pacific Telephone

### 349 E ROOSEVELT RD

<u>Year</u>	<u>Uses</u>	<u>Source</u>
2006	CHUAChona	Haines Company, Inc.
1964	BURROWS KENNETH P	Pacific Telephone
1960	BROWN EDW	Pacific Telephone
1957	BROWN EDW	Pacific Telephone
1954	BROWN EDW	R. L. Polk & Co.

#### 359 E ROOSEVELT RD

<u> year</u>	<u>Uses</u>	<u>Source</u>
1948	APrince P W	Los Angeles Directory Co.

# E Roosevelt Rd

### 420 E Roosevelt Rd

<u>year</u>	<u>Uses</u>	Source
2010	EN BARONG PILIPINO INC	EDR Digital Archive
	EN BARONG PILIPINO INC	EDR Digital Archive

# E ROOSEVELT RD

### 420 E ROOSEVELT RD

pany, Inc.
hone
hone
hone
hone
)

### 421 E ROOSEVELT RD

<u>Year</u>	<u>Uses</u>	<u>Source</u>
2006	No Current Listing	Haines Company, Inc.
1985	DUTHIE JOHN B	Pacific Bell
	Duthie John B	Pacific Bell
1980	Duthie John B	Pacific Telephone
	DUTHIE JOHN B	Pacific Telephone
1975	DUTHIE JOHN B	Pacific Telephone
	Duthie John B	Pacific Telephone
1964	DUTHIE JOHN B	Pacific Telephone
1960	DUTHIE JOHN B	Pacific Telephone
1957	RANDLE HAROLD J	Pacific Telephone
1954	RANDLE HAROLD J	R. L. Polk & Co.
1950	WIGGINS R PR	Pacific Telephone
1948	Wiggins R P	Los Angeles Directory Co.

### 455 E ROOSEVELT RD

<u>Year</u>	<u>Uses</u>	<u>Source</u>
1954	GOBLE B EVERETT	R. L. Polk & Co.

# **ELM AVE**

### **3840 ELM AVE**

<u>Year</u>	<u>Uses</u>	<u>Source</u>
2006	a PALMER Kerwyn	Haines Company, Inc.
2000	PALMER Kerwyn	Haines
1991	Miller Robt	Pacific Bell
1980	Beeks Graydon F	Pacific Telephone
1969	RAASCH ROLAND E	Pacific Telephone

<u>Year</u>	<u>Uses</u>	<u>Source</u>
1963	Raasch Roland E G	Pacific Telephone
1957	Raasch Roland E ga	Pacific Telephone
1952	Raasch R HO	Los Angeles Directory Co.

### **3844 ELM AVE**

<u>Year</u>	<u>Uses</u>	<u>Source</u>
2006	o LAIDLAW Stewart	Haines Company, Inc.
2000	LAIDLAW Stewart	Haines
1991	Scholler David & Janice	Pacific Bell
1985	Scholler David	Pacific Bell
1980	Scholler David	Pacific Telephone
1975	Wilson Harvey H dntst	Pacific Telephone
	Wilson Harry V	Pacific Telephone
1969	WILSON HARRY V	Pacific Telephone
1963	Dorsch Wm A G	Pacific Telephone
1957	Dorsch Wm A ga	Pacific Telephone
1952	Short E G	Los Angeles Directory Co.

# **3845 ELM AVE**

<u>Year</u>	<u>Uses</u>	<u>Source</u>
2006	ANDERSONSusell	Haines Company, Inc.
2000	ANDERSON Susett	Haines
1969	SCHUCK MELVIN H	Pacific Telephone
1963	Schuck Melvin H G	Pacific Telephone
1957	Schuck Melvin H	Pacific Telephone

#### **3849 ELM AVE**

<u>Year</u>	<u>Uses</u>	<u>Source</u>
2006	LEUNGTha	Haines Company, Inc.
	e HORNKang	Haines Company, Inc.
2000	LEUNG Tha	Haines
1969	FEIDT ROBT L	Pacific Telephone
1963	Merrell John B B GA	Pacific Telephone
1957	Merrell John B ga	Pacific Telephone
1952	Robinson G P	Los Angeles Directory Co.
1948	AHossom L	Los Angeles Directory Co.
1944	AHossom L	R. L. Polk & Co.
1939	AHubbell MS	Los Angeles Directory Co.
1931	Hamman C D	Los Angeles Directory Co.

#### **3850 ELM AVE**

<u>Year</u>	<u>Uses</u>	<u>Source</u>
2006	No Current Listing	Haines Company, Inc.
2000	OATEY Robert L	Haines
1980	Partridge P	Pacific Telephone
	Caporusso Pietro J	Pacific Telephone
1975	Schmit W Phil	Pacific Telephone
1969	DODSON ROBT E	Pacific Telephone
1963	Wayman Thus E	Pacific Telephone
1957	Trent Sumner E ga	Pacific Telephone
1952	Hawkins G V	Los Angeles Directory Co.
1948	Hawkins G V	Los Angeles Directory Co.
1944	AGernert K B Mrs	R. L. Polk & Co.
1939	OALacey J A	Los Angeles Directory Co.
1935	Laccy J A	Los Angeles Directory Co.
1931	Vacant	Los Angeles Directory Co.

# 3852 ELM AVE

<u>Year</u>	<u>Uses</u>	<u>Source</u>
1991	Coulter Jim	Pacific Bell
1985	Stebbins H R	Pacific Bell
1980	Stebbins H R	Pacific Telephone
1975	Fernandez Manuel N	Pacific Telephone
	Fernandez Jill E	Pacific Telephone
	Fravel Ronald W	Pacific Telephone
1969	FRUEAUF ALEX	Pacific Telephone
1963	Reinhardt John K G	Pacific Telephone
1957	Perachini Enzo J ga	Pacific Telephone
1952	Judd J I	Los Angeles Directory Co.
1948	AJudd J I	Los Angeles Directory Co.
1944	AMc Ginity Lawrence	R. L. Polk & Co.
1939	AGernert Esther U	Los Angeles Directory Co.
1935	Gornert Esther	Los Angeles Directory Co.
1931	Gernert Esther IU o	Los Angeles Directory Co.

### **3857 ELM AVE**

<u>Year</u>	<u>Uses</u>	<u>Source</u>
2006	BAUGH Helen	Haines Company, Inc.
2000	BAUGH Helen	Haines
1975	Doty C Leroy Jr Rev	Pacific Telephone

<u>Year</u>	<u>Uses</u>	<u>Source</u>
1969	GRANDLE PAUL	Pacific Telephone
1963	Grandle Paul S G	Pacific Telephone
1957	v Vatson Leonard A jr ga	Pacific Telephone
1952	Watson L A	Los Angeles Directory Co.
1948	AHamman C DR	Los Angeles Directory Co.
1944	AHamman C D	R. L. Polk & Co.
1939	ABammann C 13DR	Los Angeles Directory Co.

### **3860 ELM AVE**

<u>Year</u>	<u>Uses</u>	<u>Source</u>
2006	PARK Gary	Haines Company, Inc.
	CLOUD Larry	Haines Company, Inc.
2000	X ROOSEVELT RD E	Haines
	TERRY Robert	Haines
	MAKLEFF Aryeh	Haines
1975	Neil Jas R	Pacific Telephone
1969	FLORES ANTHONY S o	Pacific Telephone
1963	Nero Morrie E G	Pacific Telephone
1957	Scherbart J Donald	Pacific Telephone
1952	Springer A L	Los Angeles Directory Co.

### **3884 ELM AVE**

<u>Year</u>	<u>Uses</u>	<u>Source</u>
1924	B A Branch	Los Angeles Directory Co.

### **3902 ELM AVE**

<u>Year</u>	<u>Uses</u>	<u>Source</u>
2006	KOVALSKY Martin	Haines Company, Inc.
2000	KOVALSKY Martin	Haines
1991	Liddi Nick & Alice	Pacific Bell
1985	Liddi Nick & Alice	Pacific Bell
1980	Liddi Nick & Alice	Pacific Telephone
1975	Liddl Nick	Pacific Telephone
1969	STURGES FREOK W	Pacific Telephone
1963	Sturges Fredk Wi G	Pacific Telephone
1957	Sturges Fredk W AGA	Pacific Telephone
1952	Wallace B J	Los Angeles Directory Co.
1948	AWallace B J	Los Angeles Directory Co.
1944	AHanchette G R	R. L. Polk & Co.

# Elm Ave

#### 3908 Elm Ave

<u>Year</u>	<u>Uses</u>	<u>Source</u>
2014	ANDERSON METAL FIREPLACE	EDR Digital Archive
	ANDERSON METAL FIREPLACE	EDR Digital Archive
2010	ANDERSON METAL FIREPLACE	EDR Digital Archive
	ANDERSON METAL FIREPLACE	EDR Digital Archive

# **ELM AVE**

### **3908 ELM AVE**

<u>Year</u>	<u>Uses</u>	<u>Source</u>
2006	o ANDERSONHildur	Haines Company, Inc.
2000	ANDERSON Hildur	Haines
1980	Harbert Leonard H	Pacific Telephone
1975	Harbert Leonard H	Pacific Telephone
1969	HARBERT LEONARD H	Pacific Telephone
1963	Harbert Leonard H G	Pacific Telephone
1957	Harbert Leonard H ga	Pacific Telephone
1952	Harbert L H	Los Angeles Directory Co.

# Elm Ave

### 3909 Elm Ave

<u>Year</u>	<u>Uses</u>	<u>Source</u>
2014	AMECO SOLAR	EDR Digital Archive
	AMECO SOLAR	EDR Digital Archive
2010	AMECO SOLAR	EDR Digital Archive
	AMECO SOLAR	EDR Digital Archive

# **ELM AVE**

### **3909 ELM AVE**

<u>Year</u>	<u>Uses</u>	<u>Source</u>
2006	REDGATE Patrlnick	Haines Company, Inc.
2000	REDGATE Patrick	Haines
1969	SCOTT WM N	Pacific Telephone
1963	Martin Rhoda W Mrs G	Pacific Telephone
1957	Martin Rhoda W Mrs	Pacific Telephone
1952	Martin Rhoda Mrs	Los Angeles Directory Co.

#### **3910 ELM AVE**

<u>Year</u>	<u>Uses</u>	<u>Source</u>
2006	ANDERSON Donald	Haines Company, Inc.
2000	HAYS Stuart W	Haines
1991	Hays Stuart W	Pacific Bell
1985	Hays Stuart W	Pacific Bell
1980	Hays Stuart W	Pacific Telephone
1975	Hays Stuart W	Pacific Telephone
1969	HAYS STUART W	Pacific Telephone
1963	Hays Stuart WR G	Pacific Telephone
1957	Hermanson Elof W ga	Pacific Telephone
1952	Moore Rhea R Mrs	Los Angeles Directory Co.
1948	I Moore E J	Los Angeles Directory Co.
1944	W ells J	R. L. Polk & Co.
1935	Wells J	Los Angeles Directory Co.
1931	Wells J	Los Angeles Directory Co.

### Elm Ave

### 3915 Elm Ave

<u>Year</u>	<u>Uses</u>	<u>Source</u>
2010	DAVIS CLARK TIGER	EDR Digital Archive
	DAVIS CLARK TIGER	EDR Digital Archive

# **ELM AVE**

### **3915 ELM AVE**

<u>Year</u>	<u>Uses</u>	<u>Source</u>
2006	a DAVISKnrslin	Haines Company, Inc.
2000	DAVIS Clark	Haines
1991	Stebbins Larry	Pacific Bell
1985	Stebbins Larry	Pacific Bell
1980	Stebbins Larry	Pacific Telephone
1975	Vigeant Real	Pacific Telephone
1969	KORTZ RALPH G II	Pacific Telephone
1963	De Scl Lem Wesley H G	Pacific Telephone
1957	Flory F	Pacific Telephone
1952	Flory A F	Los Angeles Directory Co.
1948	SFlory A F	Los Angeles Directory Co.
1939	SAFlory Arth	Los Angeles Directory Co.

#### **3918 ELM AVE**

<u>Year</u>	<u>Uses</u>	<u>Source</u>
2006	CARTER Paul	Haines Company, Inc.
2000	DAY Thelma	Haines
1969	DAY THELMA L MRS S	Pacific Telephone
1963	Day Thelma L Mrs G	Pacific Telephone
1957	Day Wm G ga	Pacific Telephone
1952	Peterson R A	Los Angeles Directory Co.
1948	APeterson R A	Los Angeles Directory Co.
1944	APeterson R A	R. L. Polk & Co.
1939	Peterson R A	Los Angeles Directory Co.

### 3919 ELM AVE

<u>Year</u>	<u>Uses</u>	<u>Source</u>
2006	SCHOLAR Harry	Haines Company, Inc.
2000	SCHOLAR Harry	Haines
1991	Scholar Harry	Pacific Bell
1985	Scholar Harry	Pacific Bell
1980	Scholar H	Pacific Telephone
	Scholar Harry	Pacific Telephone
1975	Scholar H	Pacific Telephone
	Scholar Harry	Pacific Telephone
1969	SCHOLAR HARRY	Pacific Telephone
1963	Scholar Harry G	Pacific Telephone
1957	Scholar Harry ga	Pacific Telephone
1952	Scholar Harry	Los Angeles Directory Co.

### **3920 ELM AVE**

<u>Year</u>	<u>Uses</u>	<u>Source</u>
1948	ODavis E H	Los Angeles Directory Co.

### **3924 ELM AVE**

<u>Year</u>	<u>Uses</u>	<u>Source</u>
2006	WICKSTORMJohn H	Haines Company, Inc.
2000	WICKSTORM John H	Haines
1991	Wickstorm John H	Pacific Bell
1980	Wallace B G	Pacific Telephone
1975	Wallace B G	Pacific Telephone
1969	WALLACE CARNETTE F MRS	Pacific Telephone
1963	Wallace Bruce G G	Pacific Telephone

<u>Year</u>	<u>Uses</u>	<u>Source</u>
1957	Wallace Bruce G ga	Pacific Telephone
1952	Wallace B G	Los Angeles Directory Co.
1948	Wallace B G	Los Angeles Directory Co.
1944	AWallace B G	R. L. Polk & Co.
1939	Vacant	Los Angeles Directory Co.

### **3925 ELM AVE**

<u>Year</u>	<u>Uses</u>	<u>Source</u>
2006	PROCOPIO Gregory	Haines Company, Inc.
2000	PROCOPIO Gregory	Haines
1969	KASTER DOYLE H S	Pacific Telephone
1963	Brown Mildred L Mrs	Pacific Telephone
1957	Brown Marion P ga	Pacific Telephone
1952	Brown M P	Los Angeles Directory Co.
1948	Brown M P	Los Angeles Directory Co.
1944	Brown M P	R. L. Polk & Co.
1939	AEvans J P	Los Angeles Directory Co.

# **3926 ELM AVE**

<u>Year</u>	<u>Uses</u>	<u>Source</u>
2006	No Current Listing	Haines Company, Inc.
2000	XXXX	Haines
1985	Brown Z N	Pacific Bell
1980	Brown Z N	Pacific Telephone
1975	Brown Zelle N	Pacific Telephone
1969	AINSWORTH LORENE	Pacific Telephone
1963	Skurdahl Carl J G	Pacific Telephone
1957	Skurdahl Carl J ga	Pacific Telephone
1944	AWilson D J	R. L. Polk & Co.
1939	Vacant	Los Angeles Directory Co.

# Elm Ave

# 3927 Elm Ave

<u>Year</u>	<u>Uses</u>	<u>Source</u>
2014	VANDENBERG & ASSOCIATES INC	EDR Digital Archive
	VANDENBERG & ASSOCIATES INC	EDR Digital Archive
2010	VANDENBERG & ASSOCIATES INC	EDR Digital Archive
	VANDENBERG & ASSOCIATES INC	EDR Digital Archive

# **ELM AVE**

#### **3927 ELM AVE**

<u>Year</u>	<u>Uses</u>	<u>Source</u>
2006	VANDENBERG&	Haines Company, Inc.
	ASSOCIATES	Haines Company, Inc.
2000	VANDENBERG Richard	Haines
	VANDENBERG & ASSOCIATES	Haines
1975	Woodbury Rita C	Pacific Telephone
1969	CLOCKSIN MATIE L MRS	Pacific Telephone
	DUMLER WALTER	Pacific Telephone
1963	Clocksin Wm F G	Pacific Telephone
	1/2 Gordon Robt B G	Pacific Telephone
1957	Clocksin Wm F ga	Pacific Telephone
	k Gordon Robt B	Pacific Telephone
1952	k Gordon Mary Mrs	Los Angeles Directory Co.
	Clockson W F	Los Angeles Directory Co.
1948	AClockson W F bldg cr	Los Angeles Directory Co.
1944	AClockson m W F	R. L. Polk & Co.
	Young 3 W	R. L. Polk & Co.
1939	AClocksin W F	Los Angeles Directory Co.
	1/2 Meets I F Mrs	Los Angeles Directory Co.
1935	1/2 Mett H Edw	Los Angeles Directory Co.
	Olockain W F	Los Angeles Directory Co.
1931	Sorenson Russell	Los Angeles Directory Co.
	Clocksin W F o	Los Angeles Directory Co.

# Elm Ave

### 3929 Elm Ave

<u>Year</u>	<u>Uses</u>	<u>Source</u>
2010	VANDENBERG RICHARD	EDR Digital Archive
	VANDENBERG RICHARD	EDR Digital Archive

# **ELM AVE**

### **3929 ELM AVE**

<u>Year</u>	<u>Uses</u>	<u>Source</u>
2000	xxxx	Haines
1985	Mc Roberts S	Pacific Bell

1985 Jauhal Narendra Pacific Bell  1980 Hooker Carmen Pacific Telephone  1969 MOTT RUBY M MRS Pacific Telephone  K CLARK LULA MRS Pacific Telephone  1963 1/2 Grannis Rachael Mrs GPacific Telephone  1957 k Bohan Margt Mrs gaPacific Telephone  1957 k Bohan Margt Mrs gaPacific Telephone  Grassle F Karl gaPacific Telephone  1952 k Bromley H EGassle F K  Grassle F K  Los Angeles Directory Co.  1948 1/2 401iver B B Mrs  Regan Sylvia Mrs  Los Angeles Directory Co.  1944 A 01iver B E Mrs  R L. Polk & Co.  1945 Bixby A M E Mrs  Los Angeles Directory Co.  1946 Co.  1947 Bixby A M E Mrs  Los Angeles Directory Co.  1948 Los Angeles Directory Co.  1949 Bixby A M E Mrs  Los Angeles Directory Co.  1940 Los Angeles Directory Co.  1941 Barr H T  Los Angeles Directory Co.  1942 Los Angeles Directory Co.  1943 Barr H T  Los Angeles Directory Co.  1944 Los Angeles Directory Co.  1945 Barr H T  Los Angeles Directory Co.  1956 Los Angeles Directory Co.  1957 Los Angeles Directory Co.  1958 Barr H T  Los Angeles Directory Co.  1959 Los Angeles Directory Co.  1950 Los Angeles Directory Co.  1951 Barr H T  Los Angeles Directory Co.  1951 Los Angeles Directory Co.	<u>Year</u>	<u>Uses</u>	<u>Source</u>
1969 MOTT RUBY M MRS  K CLARK LULA MRS  Pacific Telephone  1963 1/2 Grannis Rachael Mrs G  Dolan Irene D Mrs G  Pacific Telephone  Los Angeles Directory Co.  Grassle F K  Los Angeles Directory Co.  Regan Sylvia Mrs  Los Angeles Directory Co.  Regan Sylvia Mrs  Los Angeles Directory Co.  Pacific Telephone  Pacific Te	1985	Jauhal Narendra	Pacific Bell
K CLARK LULA MRS  1963  1/2 Grannis Rachael Mrs G  Dolan Irene D Mrs G  Pacific Telephone  Brassle F Karl ga  Pacific Telephone  Pacific Telephone  Los Angeles Directory Co.  Grassle F K  Los Angeles Directory Co.  Regan Sylvia Mrs  Los Angeles Directory Co.  Regan Sylvia Mrs  Los Angeles Directory Co.  Regan Sylvia Mrs  Los Angeles Directory Co.  Pacific Telephone  Pacif	1980	Hooker Carmen	Pacific Telephone
1963 1/2 Grannis Rachael Mrs G Dolan Irene D Mrs G Pacific Telephone  1957 k Bohan Margt Mrs ga Pacific Telephone Grassle F Karl ga Pacific Telephone Pacific Telephone  1952 k Bromley H E Los Angeles Directory Co. Grassle F K Los Angeles Directory Co. 1948 1/2 401iver B B Mrs Regan Sylvia Mrs Los Angeles Directory Co. Regan Sylvia Mrs R. L. Polk & Co. W 111iams W H R. L. Polk & Co. 1939 Bixby A M E Mrs Los Angeles Directory Co. 1935 Bixby A M E Mr M Los Angeles Directory Co. 1931 Barr H T Los Angeles Directory Co. Los Angeles Directory Co. Los Angeles Directory Co.	1969	MOTT RUBY M MRS	Pacific Telephone
Dolan Irene D Mrs G  Regan Sylvia Mrs  A 01iver B E Mrs  W 111iams W H  Bixby A M E Mrs  1931  Dolan Irene D Mrs G  Pacific Telephone  Pacific Telephone  Pacific Telephone  Pacific Telephone  Pacific Telephone  Pacific Telephone  Los Angeles Directory Co.  Los Angeles Directory Co.  Los Angeles Directory Co.  Regan Sylvia Mrs  Los Angeles Directory Co.  R. L. Polk & Co.  R. L. Polk & Co.  R. L. Polk & Co.  Los Angeles Directory Co.  1935  Bixby A M E Mr M  Los Angeles Directory Co.  1931  Barr H T  Los Angeles Directory Co.		K CLARK LULA MRS	Pacific Telephone
1957 k Bohan Margt Mrs ga Grassle F Karl ga 1952 k Bromley H E Grassle F K 1948 1/2 401iver B B Mrs Regan Sylvia Mrs 1944 A 01iver B E Mrs W 111iams W H 1939 Bixby A M E Mrs 1935 Bixby A M E Mr M 1931 Barr H T 1957 Recific Telephone Pacific Telephone Los Angeles Directory Co. Los Angeles Directory Co. Los Angeles Directory Co. R. L. Polk & Co. R. L. Polk & Co. Los Angeles Directory Co. Los Angeles Directory Co. Los Angeles Directory Co.	1963	1/2 Grannis Rachael Mrs G	Pacific Telephone
Grassle F Karl ga  Pacific Telephone  Los Angeles Directory Co. Grassle F K  Los Angeles Directory Co.  1948  1/2 401iver B B Mrs Los Angeles Directory Co. Regan Sylvia Mrs  Los Angeles Directory Co.  Regan Sylvia Mrs  Los Angeles Directory Co.  Regan Sylvia Mrs  Los Angeles Directory Co.  R. L. Polk & Co.  R. L. Polk & Co.  R. L. Polk & Co.  Los Angeles Directory Co.  1/2 AClark Vance  Los Angeles Directory Co.  1935  Bixby A M E Mr M  Los Angeles Directory Co.  1931  Barr H T  Los Angeles Directory Co.		Dolan Irene D Mrs G	Pacific Telephone
1952 K Bromley H E Los Angeles Directory Co. Grassle F K Los Angeles Directory Co.  1948 1/2 401iver B B Mrs Los Angeles Directory Co. Regan Sylvia Mrs Los Angeles Directory Co.  1944 A 01iver B E Mrs R. L. Polk & Co. W 111iams W H R. L. Polk & Co.  1939 Bixby A M E Mrs Los Angeles Directory Co. 1/2 AClark Vance Los Angeles Directory Co.  1935 Bixby A M E Mr M Los Angeles Directory Co. 1931 Barr H T Los Angeles Directory Co.	1957	k Bohan Margt Mrs ga	Pacific Telephone
Grassle F K  Los Angeles Directory Co.  1948  1/2 401iver B B Mrs  Regan Sylvia Mrs  Los Angeles Directory Co.  Regan Sylvia Mrs  Los Angeles Directory Co.  R. L. Polk & Co.  W 111iams W H  R. L. Polk & Co.  1939  Bixby A M E Mrs  Los Angeles Directory Co.  Los Angeles Directory Co.  Los Angeles Directory Co.  1935  Bixby A M E Mr M  Los Angeles Directory Co.  1931  Barr H T  Los Angeles Directory Co.		Grassle F Karl ga	Pacific Telephone
1948 1/2 401iver B B Mrs Los Angeles Directory Co. Regan Sylvia Mrs Los Angeles Directory Co.  1944 A 01iver B E Mrs R. L. Polk & Co. W 111iams W H R. L. Polk & Co.  1939 Bixby A M E Mrs Los Angeles Directory Co. 1/2 AClark Vance Los Angeles Directory Co.  1935 Bixby A M E Mr M Los Angeles Directory Co.  1931 Barr H T Los Angeles Directory Co.	1952	k Bromley H E	Los Angeles Directory Co.
Regan Sylvia Mrs  Los Angeles Directory Co.  R. L. Polk & Co.  W 111iams W H  R. L. Polk & Co.  Bixby A M E Mrs  Los Angeles Directory Co.  Los Angeles Directory Co.  Los Angeles Directory Co.  Los Angeles Directory Co.  Bixby A M E Mr M  Los Angeles Directory Co.  Bixby A M E Mr M  Los Angeles Directory Co.  Bixby A M E Mr M  Los Angeles Directory Co.		Grassle F K	Los Angeles Directory Co.
1944 A 01iver B E Mrs R. L. Polk & Co.  W 111iams W H R. L. Polk & Co.  1939 Bixby A M E Mrs Los Angeles Directory Co.  1/2 AClark Vance Los Angeles Directory Co.  1935 Bixby A M E Mr M Los Angeles Directory Co.  1931 Barr H T Los Angeles Directory Co.	1948	1/2 401iver B B Mrs	Los Angeles Directory Co.
W 111iams W H  R. L. Polk & Co.  1939  Bixby A M E Mrs  Los Angeles Directory Co.  1/2 AClark Vance  Los Angeles Directory Co.  Los Angeles Directory Co.  Los Angeles Directory Co.  1931  Barr H T  Los Angeles Directory Co.		Regan Sylvia Mrs	Los Angeles Directory Co.
1939 Bixby A M E Mrs Los Angeles Directory Co. 1/2 AClark Vance Los Angeles Directory Co. 1935 Bixby A M E Mr M Los Angeles Directory Co. 1931 Barr H T Los Angeles Directory Co.	1944	A 01iver B E Mrs	R. L. Polk & Co.
1/2 AClark Vance Los Angeles Directory Co.  1935 Bixby A M E Mr M Los Angeles Directory Co.  1931 Barr H T Los Angeles Directory Co.		W 111iams W H	R. L. Polk & Co.
1935 Bixby A M E Mr M Los Angeles Directory Co. 1931 Barr H T Los Angeles Directory Co.	1939	Bixby A M E Mrs	Los Angeles Directory Co.
1931 Barr H T Los Angeles Directory Co.		1/2 AClark Vance	Los Angeles Directory Co.
Dail III	1935	Bixby A M E Mr M	Los Angeles Directory Co.
Vickers FW J Los Angeles Directory Co.	1931	Barr H T	Los Angeles Directory Co.
		Vickers FW J	Los Angeles Directory Co.

# Elm Ave

# 3930 Elm Ave

<u>Year</u>	<u>Uses</u>	<u>Source</u>
2010	KENNEL KARE LTD	EDR Digital Archive
	KENNEL KARE LTD	EDR Digital Archive

# **ELM AVE**

# **3930 ELM AVE**

<u>Year</u>	<u>Uses</u>	<u>Source</u>
2000	WALKER W W	Haines
	WALKER W W	Haines
1991	Walker W W	Pacific Bell
1985	Walker W W	Pacific Bell
1980	Walker W W	Pacific Telephone
1975	Walker W W	Pacific Telephone
1969	CULLEN JACK	Pacific Telephone
1963	Granger H Lee G	Pacific Telephone

<u>Year</u>	<u>Uses</u>	Source
1957	Granger H Lee ga	Pacific Telephone
1952	Granger H L	Los Angeles Directory Co.
1948	Granger H L	Los Angeles Directory Co.
1944	AGranger H L	R. L. Polk & Co.
1939	AAdsit G D	Los Angeles Directory Co.

### **3931 ELM AVE**

<u>Year</u>	<u>Uses</u>	<u>Source</u>
2000	XXXX	Haines
1991	Le Boeuf John	Pacific Bell
1985	Herndon Evelyn M	Pacific Bell
1975	Millard C Wm	Pacific Telephone

# **3933 ELM AVE**

<u>Year</u>	<u>Uses</u>	<u>Source</u>
2000	XXXX	Haines
1985	Perry M	Pacific Bell
1975	Runolfsson J	Pacific Telephone

### **3935 ELM AVE**

<u>Year</u>	<u>Uses</u>	<u>Source</u>
2000	ALEVY Allen	Haines
1980	Steers C Wm	Pacific Telephone
1975	Steers C Wm	Pacific Telephone
1969	LOOP JAMES H	Pacific Telephone
1963	Zavat Sami G	Pacific Telephone
1957	Sauer Curtis E ga	Pacific Telephone
1952	Taylor J R	Los Angeles Directory Co.

# Elm Ave

### 3936 Elm Ave

<u>Year</u>	<u>Uses</u>	<u>Source</u>
2014	SD CANTRELL	EDR Digital Archive
	ATHELETES FOR LIFE FOUNDATION	EDR Digital Archive
	ATHELETES FOR LIFE FOUNDATION	EDR Digital Archive
	SD CANTRELL	EDR Digital Archive
2010	SD CANTRELL	EDR Digital Archive
	SD CANTRELL	EDR Digital Archive

# **ELM AVE**

### **3936 ELM AVE**

<u>Year</u>	<u>Uses</u>	<u>Source</u>
2006	a CANTRELLSleven	Haines Company, Inc.
2000	GUTIERREZ Raul	Haines
	MARTINEZ Frances	Haines
	MARTINEZ Sonia	Haines
1985	Guzman Gabriel	Pacific Bell
1980	Buchanan Larry N	Pacific Telephone
1975	Buchanan Larry N	Pacific Telephone
1969	BERNARD IRMA V MRS	Pacific Telephone
1963	Bernard Irma V Mrs G	Pacific Telephone
1957	Chapman Edw W	Pacific Telephone
1952	Bernard F M	Los Angeles Directory Co.
1948	ASBernard F M	Los Angeles Directory Co.
1944	ABernard F M	R. L. Polk & Co.
1939	Mills A K	Los Angeles Directory Co.
1935	Wilhelm G A	Los Angeles Directory Co.
1931	Wilhelm G A a	Los Angeles Directory Co.
	Wilhelm Georgia B drsmkr	Los Angeles Directory Co.

# Elm Ave

### 3937 Elm Ave

<u>Year</u>	<u>Uses</u>	<u>Source</u>
2014	LAW OFFCES JMES A BUSSE JR INC	EDR Digital Archive
	LAW OFFCES JMES A BUSSE JR INC	EDR Digital Archive
2010	LAW OFFCES JMES A BUSSE JR INC	EDR Digital Archive
	SMITHE & WILLIEMS PUBLISHING L	EDR Digital Archive
	SMITHE & WILLIEMS PUBLISHING L	EDR Digital Archive
	LAW OFFCES JMES A BUSSE JR INC	EDR Digital Archive

# **ELM AVE**

### **3937 ELM AVE**

<u>Year</u>	<u>Uses</u>	<u>Source</u>
2000	BUSSE James	Haines
1991	Busse J A & T L	Pacific Bell
1969	VACANT	Pacific Telephone

<u>Year</u>	<u>Uses</u>	<u>Source</u>
1963	Walter Alonzo L G	Pacific Telephone
1957	Sexton Norma B Mrs	Pacific Telephone
1952	Lorenz G	Los Angeles Directory Co.
1948	ASexton C J	Los Angeles Directory Co.
1944	ASexton C	R. L. Polk & Co.
1939	ASexton C J	Los Angeles Directory Co.

### 3940 ELM AVE

<u>Year</u>	<u>Uses</u>	<u>Source</u>
2006	No Current Listing	Haines Company, Inc.
2000	WARREN Charles	Haines
1969	NO RETURN	Pacific Telephone
1963	Davies Roy L G	Pacific Telephone
1957	Davies Roy L ga	Pacific Telephone
1952	Davis E HR	Los Angeles Directory Co.
1944	ADavis E HR	R. L. Polk & Co.
1939	ADavis E H	Los Angeles Directory Co.

### **3944 ELM AVE**

GUENTHERLynda Haines Company, Inc.  TRUNEK Diane Haines TRUNEK Robt J Haines  1991 Bugin Josh Pacific Bell Weltman Robt Pacific Bell  1980 Rodgers Dan B Pacific Telephone  1975 Gissberg G J Pacific Telephone  1969 GISSBERG GUSTAF J Pacific Telephone  1963 Gissberg Gustaf J G Pacific Telephone  1957 Gissberg Gustaf J Pacific Telephone  1958 Gissberg Gustaf J Company, Inc.  Haines  Pacific Telephone  1952  Rodger  Pacific Telephone  Pacific Telep	<u>Year</u>	<u>Uses</u>	Source
TRUNEK Robt J  Bugin Josh Weltman Robt  Pacific Bell  Pacific Bell  Pacific Bell  Pacific Bell  Pacific Bell  Pacific Telephone  Pacific Telephone	2006	GUENTHERLynda	Haines Company, Inc.
Bugin Josh Weltman Robt Pacific Bell Weltman Robt Pacific Bell Pacific Bell Pacific Bell Pacific Bell Pacific Telephone	2000	TRUNEK Diane	Haines
Weltman Robt Pacific Bell  Pacific Bell  Pacific Bell  Pacific Telephone  Diffic Telephone  Pacific Telephone  Pacific Telephone  Pacific Telephone  Pacific Telephone  Diffic Telephone  Pacific Telephone		TRUNEK Robt J	Haines
Weltman Robt Pacific Bell Pacific Telephone Paci	1991	Bugin Josh	Pacific Bell
1980 Rodgers Dan B Pacific Telephone 1975 Gissberg G J Pacific Telephone 1969 GISSBERG GUSTAF J Pacific Telephone 1963 Gissberg Gustaf J G Pacific Telephone 1957 Gissberg Gustaf J Pacific Telephone 1952 Gissberg G J Los Angeles Directory Co. 1948 AGissberg G J Los Angeles Directory Co. 1944 AGissberg G R. L. Polk & Co. 1939 AGissber R G J Los Angeles Directory Co. 1935 Lundbewr C A Los Angeles Directory Co. 1931 White C J Los Angeles Directory Co.		Weltman Robt	Pacific Bell
1975 Gissberg G J Pacific Telephone 1969 GISSBERG GUSTAF J Pacific Telephone 1963 Gissberg Gustaf J G Pacific Telephone 1957 Gissberg Gustaf J Pacific Telephone 1952 Gissberg G J Los Angeles Directory Co. 1948 AGissberg G J Los Angeles Directory Co. 1944 AGissberg G R. L. Polk & Co. 1939 AGissber R G J Los Angeles Directory Co. 1935 Lundbewr C A Los Angeles Directory Co. 1931 White C J Los Angeles Directory Co.	1985	Weltman Robt	Pacific Bell
1969 GISSBERG GUSTAF J Pacific Telephone 1963 Gissberg Gustaf J G Pacific Telephone 1957 Gissberg Gustaf J Pacific Telephone 1952 Gissberg G J Los Angeles Directory Co. 1948 AGissberg G J Los Angeles Directory Co. 1944 AGissberg G R. L. Polk & Co. 1939 AGissber R G J Los Angeles Directory Co. 1935 Lundbewr C A Los Angeles Directory Co. 1931 White C J Los Angeles Directory Co.	1980	Rodgers Dan B	Pacific Telephone
Gissberg Gustaf J G  Pacific Telephone  Pacific Telephone  Pacific Telephone  Pacific Telephone  Pacific Telephone  Dissberg G J  Dissberg G J  Los Angeles Directory Co.  AGissberg G  R. L. Polk & Co.  AGissber R G J  Los Angeles Directory Co.  Los Angeles Directory Co.  Los Angeles Directory Co.  Dissberg G  White C J  Los Angeles Directory Co.  Los Angeles Directory Co.  Los Angeles Directory Co.	1975	Gissberg G J	Pacific Telephone
1957 Gissberg Gustaf J Pacific Telephone 1952 Gissberg G J Los Angeles Directory Co. 1948 AGissberg G J Los Angeles Directory Co. 1944 AGissberg G R. L. Polk & Co. 1939 AGissber R G J Los Angeles Directory Co. 1935 Lundbewr C A Los Angeles Directory Co. 1931 White C J Los Angeles Directory Co.	1969	GISSBERG GUSTAF J	Pacific Telephone
1952 Gissberg G J Los Angeles Directory Co. 1948 AGissberg G J Los Angeles Directory Co. 1944 AGissberg G R. L. Polk & Co. 1939 AGissber R G J Los Angeles Directory Co. 1935 Lundbewr C A Los Angeles Directory Co. 1931 White C J Los Angeles Directory Co.	1963	Gissberg Gustaf J G	Pacific Telephone
1948 AGissberg G J Los Angeles Directory Co. 1944 AGissberg G R. L. Polk & Co. 1939 AGissber R G J Los Angeles Directory Co. 1935 Lundbewr C A Los Angeles Directory Co. 1931 White C J Los Angeles Directory Co.	1957	Gissberg Gustaf J	Pacific Telephone
1944 AGissberg G R. L. Polk & Co. 1939 AGissber R G J Los Angeles Directory Co. 1935 Lundbewr C A Los Angeles Directory Co. 1931 White C J Los Angeles Directory Co.	1952	Gissberg G J	Los Angeles Directory Co.
1939 AGissber R G J Los Angeles Directory Co. 1935 Lundbewr C A Los Angeles Directory Co. 1931 White C J Los Angeles Directory Co.	1948	AGissberg G J	Los Angeles Directory Co.
1935 Lundbewr C A Los Angeles Directory Co. 1931 White C J Los Angeles Directory Co.	1944	AGissberg G	R. L. Polk & Co.
1931 White C J Los Angeles Directory Co.	1939	AGissber R G J	Los Angeles Directory Co.
	1935	Lundbewr C A	Los Angeles Directory Co.
1929 Axtel Beual A clk Los Angeles Directory Co.	1931	White C J	Los Angeles Directory Co.
	1929	Axtel Beual A clk	Los Angeles Directory Co.

#### **3945 ELM AVE**

<u>Year</u>	<u>Uses</u>	<u>Source</u>
2006	No Current Listing	Haines Company, Inc.
2000	DALTON Theron	Haines
1975	Pickering L M	Pacific Telephone
1969	PICKERING LILLIE M MRS	Pacific Telephone
1963	Pickering Lillie M Mrs G	Pacific Telephone
1957	Pickering Lillie Mrs ga	Pacific Telephone
1952	Pickering Llie Mrs	Los Angeles Directory Co.
1948	SPickernng Lillie Mrs C	Los Angeles Directory Co.
1939	Pickering H A	Los Angeles Directory Co.
1935	Pickering H A ao	Los Angeles Directory Co.
1931	Pickering H A o	Los Angeles Directory Co.

### **3946 ELM AVE**

<u>Year</u>	<u>Uses</u>	<u>Source</u>
2006	GURROLALuis	Haines Company, Inc.

### **3947 ELM AVE**

<u>Year</u>	<u>Uses</u>	<u>Source</u>
2006	a DOANTao	Haines Company, Inc.
2000	DOAN Tao	Haines
1991	Pard F John	Pacific Bell
1985	Pard F John	Pacific Bell
1980	Pard Francis J	Pacific Telephone
1975	Pard Francis J	Pacific Telephone
1969	PARD FRANCIS J JR	Pacific Telephone
1963	Pard Francis J jrR G	Pacific Telephone
1957	Pard Francis J jr	Pacific Telephone
1952	Strongbow Jules	Los Angeles Directory Co.

### **3948 ELM AVE**

<u>Year</u>	<u>Uses</u>	<u>Source</u>
1935	Hamman C D	Los Angeles Directory Co.

### **3950 ELM AVE**

<u>Year</u>	<u>Uses</u>	<u>Source</u>
2006	e DUCARJohn	Haines Company, Inc.
2000	SMITH June	Haines
	X MARSHALL PL E	Haines
1969	SMITH JUNE S	Pacific Telephone

<u>Year</u>	<u>Uses</u>	<u>Source</u>
1963	Mc Kee Joseph W	Pacific Telephone
1957	Gossom J Homer ga	Pacific Telephone
1952	Gossom J H	Los Angeles Directory Co.
1948	OGossom J H	Los Angeles Directory Co.
1944	AGossom J H	R. L. Polk & Co.
1939	AGossom J H	Los Angeles Directory Co.
1935	Goasom 3 H	Los Angeles Directory Co.
1931	Gossom H J o	Los Angeles Directory Co.

### **4001 ELM AVE**

<u>Year</u>	<u>Uses</u>	<u>Source</u>
2006	ABBOTT Linda	Haines Company, Inc.
2000	ABBOTT Linda	Haines
1969	VACANT	Pacific Telephone
1963	Dorsey Dan I B G	Pacific Telephone
1957	Dorsey Danl B ga	Pacific Telephone
1952	Mc Kinney E S	Los Angeles Directory Co.
1948	10 Mc Kinney E S	Los Angeles Directory Co.
1944	Hooker C M	R. L. Polk & Co.

### 4002 ELM AVE

<u>Year</u>	<u>Uses</u>	<u>Source</u>
2006	ERTEL Frank	Haines Company, Inc.
2000	ERTEL Frank	Haines
1980	Rodgers J W	Pacific Telephone
1975	Rodgers J W	Pacific Telephone
1969	ROGERS DAVID H	Pacific Telephone
1963	Banta Homer W plstr contr G	Pacific Telephone
1957	Dean Floyd C ga	Pacific Telephone
1952	Dean F C	Los Angeles Directory Co.

### 4004 ELM AVE

<u>Year</u>	<u>Uses</u>	<u>Source</u>
2006	FURLOW Theodore	Haines Company, Inc.
2000	FURLOW Theodore	Haines
1991	Furlow Theodore	Pacific Bell
1985	Furlow Theodore	Pacific Bell
1980	Murphy Cathy	Pacific Telephone
1975	Murphy Margaret M	Pacific Telephone

<u>Year</u>	<u>Uses</u>	Source
1969	MURPHY DENIS n S	Pacific Telephone
1963	Murphy Denis M	Pacific Telephone
1957	Nicolai Wm E ga	Pacific Telephone
1952	Nicolal W E	Los Angeles Directory Co.
1948	A 0 Nicolai W E	Los Angeles Directory Co.

### **4007 ELM AVE**

<u>Year</u>	<u>Uses</u>	<u>Source</u>
2000	CRISTIANO Vincenzo	Haines
1975	Cristiano Michael	Pacific Telephone
1969	CRISTIANO VINCENZO	Pacific Telephone
1963	Erlewine Walter W G	Pacific Telephone
1957	Erlewine Walter W ga	Pacific Telephone
1952	Erlewine W W	Los Angeles Directory Co.
1948	AE 3rlewine W W	Los Angeles Directory Co.
1944	AErlewine W W	R. L. Polk & Co.
1939	AErlewine W W	Los Angeles Directory Co.

### 4009 ELM AVE

<u>Year</u>	<u>Uses</u>	<u>Source</u>
2006	HELENE Spencer	Haines Company, Inc.
2000	SPENCER Helene	Haines
1991	Wooledge G Thompson	Pacific Bell
1985	Wooledge G Thompson	Pacific Bell
1980	Miller F	Pacific Telephone
1975	Miller F	Pacific Telephone
1969	COMBS ELDREDGE E	Pacific Telephone
1963	a Scott Glenn B G	Pacific Telephone
	b Bradley Wilbur W G	Pacific Telephone
1957	Schwarz Bertha M Mrs ga	Pacific Telephone
1952	Schwarz A G	Los Angeles Directory Co.
1948	ASchwarz A G	Los Angeles Directory Co.
1944	AParker W D	R. L. Polk & Co.
1939	Vacant	Los Angeles Directory Co.
1935	Yenglian A C	Los Angeles Directory Co.
1931	Klein Eddie	Los Angeles Directory Co.

#### **4010 ELM AVE**

<u>Year</u>	<u>Uses</u>	<u>Source</u>
2006	a MORENO Jimmy	Haines Company, Inc.
2000	BIART Gail	Haines
1991	Reeves Edwin E Rev	Pacific Bell
1985	Houts J	Pacific Bell
1980	Houts Laurence & Jane	Pacific Telephone
1975	Chastain Billie D	Pacific Telephone
1969	PARKER FRANCES E MRS	Pacific Telephone
1963	Rodocker Burt F G	Pacific Telephone
1957	Rodocker Bert F ga	Pacific Telephone
1952	Rodocker B F	Los Angeles Directory Co.
1948	Rodocker B F	Los Angeles Directory Co.
1944	ARodocker B F	R. L. Polk & Co.
1939	Rodocker B F	Los Angeles Directory Co.
1935	Rodocker B F	Los Angeles Directory Co.

## **4011 ELM AVE**

<u>Year</u>	<u>Uses</u>	Source
2006	No Current Listing	Haines Company, Inc.
2000	XXXX	Haines
1991	Jones C K	Pacific Bell
1985	Jones C K	Pacific Bell
1980	Briscoe I E	Pacific Telephone
1975	Barbee Bill	Pacific Telephone
1969	BARBEE ELIZ D MRS	Pacific Telephone
1957	Neal Blaine R ga	Pacific Telephone
1952	Neal BR	Los Angeles Directory Co.
1948	ANeal B R	Los Angeles Directory Co.
1944	Dupuy A M	R. L. Polk & Co.
1939	Malone J P	Los Angeles Directory Co.
1935	Vacant	Los Angeles Directory Co.
1931	Aim C J	Los Angeles Directory Co.

## La Linda Dr

#### 12 La Linda Dr

<u>Year</u>	<u>Uses</u>	<u>Source</u>
2014	SMITH PARK LLC	EDR Digital Archive
	SMITH PARK LLC	EDR Digital Archive

# LA LINDA DR

#### 12 LA LINDA DR

<u>Year</u>	<u>Uses</u>	<u>Source</u>
2006	FEVESAaron	Haines Company, Inc.
1991	Braden Oscar H	Pacific Bell
1985	Braden Oscar H	Pacific Bell
	BRADEN OSCAR H	Pacific Bell
1969	NYE WALTER	Pacific Telephone
1964	BLUMBERG FRED P	Pacific Telephone
1963	Blumberg Alverda A Mrs G	Pacific Telephone
1960	BLUMBERG FRED P	Pacific Telephone
1957	BLUMBERG FRED P	Pacific Telephone

### 16 LA LINDA DR

<u>Year</u>	<u>Uses</u>	<u>Source</u>
2006	CLINTON Adam	Haines Company, Inc.
1969	WENSLEY CLARENCE A	Pacific Telephone
1963	Wensley Clarence A G	Pacific Telephone
1960	WENSLEY CLARENCE A PHYS & SURG DO	Pacific Telephone
1957	WENSLEY CLARENCE A PHYS & SAURG DO	Pacific Telephone
1952	Wensley C A	Los Angeles Directory Co.

## La Linda Dr

### 19 La Linda Dr

<u> </u>	<u>Uses</u>	<u>Source</u>
2010	KIND COMPANY	EDR Digital Archive
	KIND COMPANY	EDR Digital Archive

## LA LINDA DR

### 19 LA LINDA DR

<u>Year</u>	<u>Uses</u>	<u>Source</u>
2006	KIND Nancy	Haines Company, Inc.
1985	DIMOCK JAS G	Pacific Bell
	Dimock Jas G	Pacific Bell
1969	DIMOCK JAMES G	Pacific Telephone
1964	WOOLARD CLIFFORD	Pacific Telephone

<u>Year</u>	<u>Uses</u>	<u>Source</u>
1963	Woolard Clifford G	Pacific Telephone
1960	WOOLARD CLIFFORD	Pacific Telephone
1957	WOOLARD CLIFFORD	Pacific Telephone
1954	WOOLARD CLIFFORD	R. L. Polk & Co.
1952	Woolard Clifford	Los Angeles Directory Co.
1950	WOOLARD CLIFFORD	Pacific Telephone
1948	Vacant	Los Angeles Directory Co.

### 20 LA LINDA DR

<u>Year</u>	<u>Uses</u>	<u>Source</u>
2006	RAPPAPORT Ellie	Haines Company, Inc.
1991	Swart Burton D	Pacific Bell
1985	Swart Burton D	Pacific Bell
	SWART BURTON D	Pacific Bell
1969	BURGESS CLARK C	Pacific Telephone
1964	BURGESS CLARK C	Pacific Telephone
1963	Burgess Clark C GA	Pacific Telephone
1960	BURGESS CLARK C	Pacific Telephone
1954	BURGESS CLARK C	R. L. Polk & Co.
1952	Burgess C C	Los Angeles Directory Co.
1950	BURGESS CLARK C R	Pacific Telephone
1948	Burgess C C	Los Angeles Directory Co.
1944	Atkins D	R. L. Polk & Co.

### 21 LA LINDA DR

<u>Year</u>	<u>Uses</u>	<u>Source</u>
2006	PEYS James	Haines Company, Inc.
1969	PIERCE HOWARD W	Pacific Telephone
1964	PIERCE HOWARD W	Pacific Telephone
1963	Pierce Howard W G	Pacific Telephone
1960	PIERCE HOWARD W	Pacific Telephone
1957	PIERCE HOWARD W	Pacific Telephone
1954	PIERCE HOWARD W	R. L. Polk & Co.
1952	Pierce H W	Los Angeles Directory Co.
1950	PIERCE HOWARD W	Pacific Telephone
1948	Pierce H W	Los Angeles Directory Co.

#### 22 LA LINDA DR

<u>Year</u>	<u>Uses</u>	<u>Source</u>
1969	VACANT	Pacific Telephone
1964	KIRKPATRICK ROBT R	Pacific Telephone
1963	Kirkpatrick Robt R G	Pacific Telephone
1960	BERGERON G W	Pacific Telephone
1957	BERGERON G W	Pacific Telephone
1952	Bergeron G W	Los Angeles Directory Co.

### 23 LA LINDA DR

<u>Year</u>	<u>Uses</u>	<u>Source</u>
1991	Buchanan Neil W	Pacific Bell
1985	Buchanan Neil W	Pacific Bell
	BUCHANAN NEIL W	Pacific Bell

#### 24 LA LINDA DR

<u>Year</u>	<u>Uses</u>	<u>Source</u>
2006	GROFFFred L Jr	Haines Company, Inc.
1991	Groff Fred L Jr	Pacific Bell
1985	GROFF FRED L JR	Pacific Bell
	Groff Fred L Jr	Pacific Bell
1969	GROFF FRED L JR	Pacific Telephone
1964	GROFF FRED L JR	Pacific Telephone
1963	Groff Fred L jr G	Pacific Telephone
1960	GROFF FRED L JR	Pacific Telephone
1957	PRESTWICH CYRIL T	Pacific Telephone
1952	Prestwick C T	Los Angeles Directory Co.

# La Linda Dr

### 25 La Linda Dr

<u>Year</u>	<u>Uses</u>	<u>Source</u>
2014	NWFO LLC	EDR Digital Archive
	NWFO LLC	EDR Digital Archive

## LA LINDA DR

### 25 LA LINDA DR

<u>Year</u>	<u>Uses</u>	<u>Source</u>
2006	a NOURREUR Charles	Haines Company, Inc.
1991	Cloyd Marvin H	Pacific Bell

<u>Year</u>	<u>Uses</u>	<u>Source</u>
1985	CLOYD MARVIN H	Pacific Bell
	Cloyd Marvin H	Pacific Bell
1969	CLOYD MARVIN H	Pacific Telephone
1964	CLOYD MARVIN H	Pacific Telephone
1963	Cloyd Marvin H G	Pacific Telephone
1957	BRANTINGHAM CHAS R DR	Pacific Telephone
1954	BRANTINGHAM CHAS R DR	R. L. Polk & Co.
1952	King D R	Los Angeles Directory Co.
1950	RECHOW G C RL -ALONG BCH40-3846	Pacific Telephone
	RECHOW MYRI INTERIORS	Pacific Telephone
1948	Rechow G C	Los Angeles Directory Co.
1944	Furman C IA	R. L. Polk & Co.
1939	AKee O B	Los Angeles Directory Co.
1935	Kee B o	Los Angeles Directory Co.

### 26 LA LINDA DR

<u>Year</u>	<u>Uses</u>	<u>Source</u>
2006	FARIS JOHN W	Haines Company, Inc.
	DDS PAULGlenn	Haines Company, Inc.
1969	MATHIS ALMA A MRS	Pacific Telephone
1964	MATHIS MAURICE P	Pacific Telephone
1963	Mathis Alma A Mrs G	Pacific Telephone
1960	MATHIS MAURICE P	Pacific Telephone
1957	MATHIS MAURICE P	Pacific Telephone
1954	MATHIS MAURICE P	R. L. Polk & Co.
1952	Mathis A A Mrs	Los Angeles Directory Co.
1950	MATHIS MAURICE P	Pacific Telephone
1948	ALeonard M M	Los Angeles Directory Co.
	Mathis M P	Los Angeles Directory Co.

### 27 LA LINDA DR

<u>Year</u>	<u>Uses</u>	<u>Source</u>
2006	o BAHRET Jason	Haines Company, Inc.
1969	PECKHAM EUG C	Pacific Telephone
1963	Payne W B ir G	Pacific Telephone
1960	PAYNE W S JR	Pacific Telephone
1957	PAYNE W S JR ENGNR	Pacific Telephone

#### 28 LA LINDA DR

<u>Year</u>	<u>Uses</u>	<u>Source</u>
2006	SHALLMAN Phyllis	Haines Company, Inc.
1969	CULLEN MICHL	Pacific Telephone
1964	CALL DERRALL W	Pacific Telephone
1963	Call Derrall W G	Pacific Telephone
1960	CALL DERRALL W	Pacific Telephone
1957	CALL DERRALL W	Pacific Telephone

## 30 LA LINDA DR

<u>Year</u>	<u>Uses</u>	<u>Source</u>
2006	DRUEENGene	Haines Company, Inc.
1985	Mojica Miguel	Pacific Bell
	MOJICA MIGUEL	Pacific Bell
	Shidler Lloyd	Pacific Bell
1969	SHIDLER LLOYD G	Pacific Telephone
1964	SHIDLER LLOYD	Pacific Telephone
1963	Shidler Lloyd G	Pacific Telephone
1960	SHIDLER LLOYD	Pacific Telephone
1957	SHIDLER LLOYD	Pacific Telephone

#### 32 LA LINDA DR

<u>Year</u>	<u>Uses</u>	<u>Source</u>
2006	REYNOLDS Beverly	Haines Company, Inc.
1991	Undeerwood J	Pacific Bell
	Undeerwood Chas Rev & Juanita	Pacific Bell
1985	Undeerwood Chas Rev & Juanita	Pacific Bell
	Mahieu Albert	Pacific Bell
	UNDERWOOD CHAS REV & JUANITA	Pacific Bell
	MAHIEU ALBERT	Pacific Bell
1969	MAHIEU ALBERT	Pacific Telephone
1964	MAHIEU ALBERT	Pacific Telephone
1963	Braden Eva Mrs G	Pacific Telephone
1960	BRADEN B B REV	Pacific Telephone
1957	BRADEN B B REV	Pacific Telephone
1954	BRADEN B B REV R	R. L. Polk & Co.
1952	Braden B B Rev	Los Angeles Directory Co.
1950	BRADEN B B REV R	Pacific Telephone
1948	Braderi B B Rev	Los Angeles Directory Co.
1944	Bradten li 1 Ite M N	R. L. Polk & Co.

<u>Year</u>	<u>Uses</u>	<u>Source</u>
1939	AArnold S G	Los Angeles Directory Co.
1935	Pavey Russell	Los Angeles Directory Co.

### 34 LA LINDA DR

<u>Year</u>	<u>Uses</u>	<u>Source</u>
2006	BALL Lincoln	Haines Company, Inc.
1991	Ball Lincoln	Pacific Bell
1985	Ball Lincoln	Pacific Bell
	BALL LINCOLN	Pacific Bell
1969	BALL J LINCOLN	Pacific Telephone
1964	BALL LINCOLN	Pacific Telephone
1963	No Return	Pacific Telephone
1960	KELCH WINONA M MRS	Pacific Telephone
1957	KELCH WINONA N MRS	Pacific Telephone
1954	KELCH WINONA M MRS R	R. L. Polk & Co.
1952	Kelch W M Mrs	Los Angeles Directory Co.
1950	KELCH WINONA M MRS R	Pacific Telephone
1948	AKelch W M Mrs	Los Angeles Directory Co.
1944	AKelch Winona M	R. L. Polk & Co.
1939	AZimmerman J R	Los Angeles Directory Co.
1935	Waldvogel G J o	Los Angeles Directory Co.

### 35 LA LINDA DR

<u>Year</u>	<u>Uses</u>	<u>Source</u>
2006	HERNANDEZ	Haines Company, Inc.
	Raymond	Haines Company, Inc.
1985	GETLIN LONNEY	Pacific Bell
	LOGRANDE ROSA A	Pacific Bell
	Getlin Lonney	Pacific Bell
	Logrande Rosa A	Pacific Bell
1969	HOUSER MARION C	Pacific Telephone
1964	HOUSER MARION C	Pacific Telephone
1963	Houser Marion C G	Pacific Telephone
1960	HOUSER MARION C	Pacific Telephone
1957	HOUSER MARION C	Pacific Telephone
1954	HOUSER EDNA D	R. L. Polk & Co.
1952	Vacant	Los Angeles Directory Co.
1950	GARNER BLANCHE	Pacific Telephone

# La Linda Dr

#### 36 La Linda Dr

<u>Year</u>	<u>Uses</u>	<u>Source</u>
2014	TEMPLE AVENUE LLC	EDR Digital Archive
	TEMPLE AVENUE LLC	EDR Digital Archive
2010	HOPE AND DEV FOUNDATION	EDR Digital Archive
	TEMPLE AVENUE LLC	EDR Digital Archive
	WISCONSIN AVENUE LLC	EDR Digital Archive
	HOPE AND DEV FOUNDATION	EDR Digital Archive
	TEMPLE AVENUE LLC	EDR Digital Archive
	WISCONSIN AVENUE LLC	<b>EDR Digital Archive</b>

# LA LINDA DR

### 36 LA LINDA DR

<u>Year</u>	<u>Uses</u>	<u>Source</u>
2006	o ARANDA Daniel 00 i	Haines Company, Inc.
1991	Hertzog Kimberly	Pacific Bell
1969	WASHINGTON SAM A	Pacific Telephone
1964	EMERSON ROBT C	Pacific Telephone
1963	Emerson Robt C G	Pacific Telephone
1960	EMERSON ROBT C	Pacific Telephone
1957	EMERSON ROBT C	Pacific Telephone
1954	SCHOOLING WENDELL W R	R. L. Polk & Co.
1952	Schooling W W	Los Angeles Directory Co.
1950	SCHOOLING WENDELL W R	Pacific Telephone
1948	AOSchooling W W	Los Angeles Directory Co.
1939	ASnyder F L Mrs	Los Angeles Directory Co.
1935	Snyder Florence L	Los Angeles Directory Co.

### 38 LA LINDA DR

<u>Year</u>	<u>Uses</u>	<u>Source</u>
2006	BELKIN Michael	Haines Company, Inc.
1969	MILLS RUTH L	Pacific Telephone
1964	MILLS RUTH HALL	Pacific Telephone
	MILLS TED B	Pacific Telephone
1963	Mills Theo B G	Pacific Telephone
1960	MILLS RUTH HALL	Pacific Telephone
	MILLS TED B	Pacific Telephone

<u>Year</u>	<u>Uses</u>	<u>Source</u>
1957	MILLS RUTH HALL	Pacific Telephone
	MILLS TED B	Pacific Telephone
1954	MILLS RUTH HALL	R. L. Polk & Co.
	MILLS TED B	R. L. Polk & Co.
1952	Mills T B	Los Angeles Directory Co.
1950	HALL RUTH LEE MRS R	Pacific Telephone
1948	ABa II R L Mrs	Los Angeles Directory Co.
1939	SAHall R L Mrs	Los Angeles Directory Co.
1935	Hall R L Mrs	Los Angeles Directory Co.

### 40 LA LINDA DR

<u>Year</u>	<u>Uses</u>	Source
2006	a CAMPANO Ricardo	Haines Company, Inc.
1985	Cruchley E F	Pacific Bell
	CRUCHLEY E F	Pacific Bell
1969	CRUCHLEY EDW F	Pacific Telephone
1964	CRUCHLEY E F	Pacific Telephone
1963	Cruchley Edw F G	Pacific Telephone
1960	CRUCHLEY E F	Pacific Telephone
1957	CRUCHLEY E F-GARFD	Pacific Telephone
1954	CRUCHLEY E F	R. L. Polk & Co.
1952	Cruchley E F	Los Angeles Directory Co.
1950	CRUCHLEY E F R	Pacific Telephone
1948	ACruchley B F	Los Angeles Directory Co.
1944	Cruchloy 1 1 F N	R. L. Polk & Co.
1939	Vacant	Los Angeles Directory Co.
1935	Robinson Kitt Mrs	Los Angeles Directory Co.

## 41 LA LINDA DR

<u>Year</u>	<u>Uses</u>	<u>Source</u>
2006	MCCORTWayne	Haines Company, Inc.
1991	Johnson Jeffrey L	Pacific Bell
1985	HOLDERNESS S S	Pacific Bell
	Holderness S S	Pacific Bell
1969	HOLDERNESS BERNICE B MRS S	Pacific Telephone
1964	HOLDERNESS S S	Pacific Telephone
1963	Holderness Sidney S G	Pacific Telephone
1960	HOLDERNESS S S	Pacific Telephone
1957	LOLDERNESS S S	Pacific Telephone

<u>Year</u>	<u>Uses</u>	<u>Source</u>
1952	Holderness S S	Los Angeles Directory Co.
1948	Bolderness S S	Los Angeles Directory Co.

### 42 LA LINDA DR

<u>Year</u>	<u>Uses</u>	<u>Source</u>
1991	Kildebeck Jerry C	Pacific Bell
1985	Kildebeck Jerry C	Pacific Bell
	KILDEBECK JERRY C	Pacific Bell
1969	JOHNSON PETER	Pacific Telephone
1964	GOODKNIGHT DOROTHY W	Pacific Telephone
	GOODKNIGHT LOGAN H	Pacific Telephone
1963	Goodknight Logan H G	Pacific Telephone
1960	GOODKNIGHT LOGAN H	Pacific Telephone
	GOODKNIGHT DOROTHY W	Pacific Telephone
1957	GOODKNIGHT LOGAN H	Pacific Telephone
1954	GOODKNIGHT LOGAN H R	R. L. Polk & Co.
1952	Goodknight L H	Los Angeles Directory Co.
1950	GOODKNIGHT LOGAN H R	Pacific Telephone
1948	AGoodknight L H	Los Angeles Directory Co.
1944	Goodkni Kht L 1 H	R. L. Polk & Co.

## La Linda Dr

### 45 La Linda Dr

<u>Year</u>	<u>Uses</u>	<u>Source</u>
2014	EPD ENGINEERING	EDR Digital Archive
	EPD ENGINEERING	EDR Digital Archive
2010	EPD ENGINEERING	EDR Digital Archive
	FPD FNGINFFRING	EDR Digital Archive

# LA LINDA DR

#### 45 LA LINDA DR

<u>Year</u>	<u>Uses</u>	<u>Source</u>
2006	POPE Harry	Haines Company, Inc.
1991	Pope H & J	Pacific Bell
	Pope Harry & J A	Pacific Bell
1985	TOMASI JAS L	Pacific Bell
	Tomasi Jas L	Pacific Bell
1969	BASSETT ELDON S	Pacific Telephone

<u>Year</u>	<u>Uses</u>	<u>Source</u>
1964	BASSETT ELDON S DR	Pacific Telephone
1963	Bassett Eldon S G	Pacific Telephone
1960	BASSETT ELDON S DR	Pacific Telephone
1957	BASSETT ELDON S DR	Pacific Telephone
1954	BASSETT ELDON S DR	R. L. Polk & Co.
1952	Bassett E S	Los Angeles Directory Co.
1950	CHRISTIANSEN H 0 R	Pacific Telephone
1948	Christlansen H O	Los Angeles Directory Co.
1944	G 111 W I	R. L. Polk & Co.

### 46 LA LINDA DR

<u>Year</u>	<u>Uses</u>	Source
2006	DOBIESZ Patncia	Haines Company, Inc.
1991	Dobiesz P A	Pacific Bell
	Dykstra Lee	Pacific Bell
1969	BROOKS NOLA V MRS	Pacific Telephone
1964	BROOKS NOLA V	Pacific Telephone
	LUTH L E MRS	Pacific Telephone
1963	Brooks Nola F G	Pacific Telephone
1960	BROOKS NOLA V	Pacific Telephone
	LUTH L E MRS	Pacific Telephone
1957	BROOKS NOLA V	Pacific Telephone
1952	Brooks Nola F	Los Angeles Directory Co.

### 47 LA LINDA DR

<u>Year</u>	<u>Uses</u>	<u>Source</u>
2006	HAMRICKGary	Haines Company, Inc.
1985	Bator Jos	Pacific Bell
	BATOR JOS	Pacific Bell
1969	WALTER JOHN L	Pacific Telephone
1964	LUCKETT WM E	Pacific Telephone
1963	Luckett Wmi E G	Pacific Telephone
1960	LUCKETT WM E	Pacific Telephone
1957	LUCKETT WM E	Pacific Telephone

## 52 LA LINDA DR

<u>Year</u>	<u>Uses</u>	<u>Source</u>
1964	CUMMINS MARCUS J LONG BEACH	Pacific Telephone

#### LA LINDA DR E

#### 12 LA LINDA DR E

YearUsesSource2000FEVES AaronHaines

#### 16 LA LINDA DR E

YearUsesSource2000THAI LienHaines

#### 19 LA LINDA DR E

YearUsesSource2000KIND ArnoldHaines

#### 20 LA LINDA DR E

YearUsesSource2000SWART Burton DHaines

#### 22 LA LINDA DR E

YearUsesSource2000FLANIGAN JeremiahHaines

#### 24 LA LINDA DR E

YearUsesSource2000GROFF Fred JrHaines

#### 25 LA LINDA DR E

YearUsesSource2000FRIENDLAND LindaHaines

#### 26 LA LINDA DR E

YearUsesSource2000FARIS John W 3D DDSHaines

#### 27 LA LINDA DR E

YearUsesSource2000BAHRET JasonHaines

#### 28 LA LINDA DR E

YearUsesSource2000SHALLMAN MichaelHaines

#### 30 LA LINDA DR E

<u>Year</u> <u>Uses</u> <u>Source</u>

2000 DRUEEN Gene Haines

32 LA LINDA DR E

Year Uses Source

2000 REYNOLDS Michael Haines

34 LA LINDA DR E

Year Uses Source

2000 BALL Lincoln Haines

35 LA LINDA DR E

<u>Year</u> <u>Uses</u> <u>Source</u>

2000 GETLIN Lonney Haines

36 LA LINDA DR E

<u>Year</u> <u>Uses</u> <u>Source</u>

2000 HERTZOG Kimberly Haines

38 LA LINDA DR E

<u>Year</u> <u>Uses</u> <u>Source</u>

2000 BELKIN Michael Haines

40 LA LINDA DR E

<u>Year</u> <u>Uses</u> <u>Source</u>

2000 CRUCHLEY Sue Haines

41 LA LINDA DR E

<u>Year</u> <u>Uses</u> <u>Source</u>

2000 MCCORT Wayne Haines

42 LA LINDA DR E

<u>Year</u> <u>Uses</u> <u>Source</u>

2000 MCINTOSH Geoffrey Haines

45 LA LINDA DR E

<u>Year</u> <u>Uses</u> <u>Source</u>

2000 POPE Harry Haines

POPE J A Haines

#### 46 LA LINDA DR E

YearUsesSource2000DYKSTRA LeeHaines

### 47 LA LINDA DR E

YearUsesSource2000HAMRICK GaryHaines

#### **Locust Ave**

#### 3920 Locust Ave

YearUsesSource2014PINE LK EST APT A CAL PARTNEREDR Digital ArchivePINE LK EST APT A CAL PARTNEREDR Digital Archive

### **LOCUST AVE**

#### 3920 LOCUST AVE

<u>Year</u>	<u>Uses</u>	<u>Source</u>
2006	SAHNIRanbir	Haines Company, Inc.
2000	ARCE Juan	Haines
1985	Scheller F	Pacific Bell
	SCHELLER F	Pacific Bell
1980	Scheller F	Pacific Telephone
1975	Scheller F	Pacific Telephone
1969	SCHELLER FRIEDA MRS	Pacific Telephone
1964	SCHELLER FRIEDA MRS	Pacific Telephone
1963	Scheller Frieda Mrs G	Pacific Telephone
1960	SCHELLER FRIEDA MRS	Pacific Telephone
1957	SCHELLER FRIEDA MRS	Pacific Telephone
	Scheller Henry A ga	Pacific Telephone
1952	Scheller H A B	Los Angeles Directory Co.
1948	i Hallaway F L Mrs	Los Angeles Directory Co.
1944	Hallaway Frieda Mrs	R. L. Polk & Co.
1939	Hallaway John	Los Angeles Directory Co.
1935	Hall way John to	Los Angeles Directory Co.
1931	Halloway John o	Los Angeles Directory Co.

### 3921 LOCUST AVE

<u>Year</u>	<u>Uses</u>	<u>Source</u>
2006	SHOELZELTracy	Haines Company, Inc.

<u>Year</u>	<u>Uses</u>	<u>Source</u>
2000	HOELZEL Tracy	Haines
1991	Bloom Beverly	Pacific Bell
1985	Rollins Jas A	Pacific Bell
	ROLLINS JAS A	Pacific Bell
1980	LONG BEACH METALS INC	Pacific Telephone
	LONG BEACH METALS INC	Pacific Telephone
1975	LONG BEACH METALS INC	Pacific Telephone
	LONG BEACH METALS INC	Pacific Telephone
1969	WILSON JOYCE MRS	Pacific Telephone
1964	RICHARD EDW A	Pacific Telephone
1963	Richard Edw A G	Pacific Telephone
1960	RICHARD EDW A	Pacific Telephone
1957	RICHARD EDW A	Pacific Telephone
	Richard Edw	Pacific Telephone
1954	SHAWVER LUTHER L R	R. L. Polk & Co.
1952	Shawver L L B	Los Angeles Directory Co.
1950	SHAWVER LUTHER L R	Pacific Telephone
1948	AShawver L L	Los Angeles Directory Co.

#### 3928 LOCUST AVE

<u>Year</u>	<u>Uses</u>	<u>Source</u>

1952 Zongker A K Los Angeles Directory Co.

## 3938 LOCUST AVE

<u>Year</u>	<u>Uses</u>	<u>Source</u>
1954	THOMAS BRENNAN S	R. L. Polk & Co.
	BOUQUET RUDOLPH L	R. L. Polk & Co.
1950	GERNAND CARL F MRS	Pacific Telephone
	ALFORD MARION E	Pacific Telephone

## **LOCUST CIR**

## 3920 LOCUST CIR

<u>Year</u>	<u>Uses</u>	<u>Source</u>
1950	HALLAWAY JOHN R	Pacific Telephone

#### 3929 LOCUST CIR

<u>Year</u>	<u>Uses</u>	<u>Source</u>
1954	ZONGKER A K R	R. L. Polk & Co.
1950	ZONGKER A K R	Pacific Telephone

## **LONG BEACH BLVD**

#### 3824 LONG BEACH BLVD

<u>Year</u>	<u>Uses</u>	<u>Source</u>
1952	Remeir G M Mrs	Los Angeles Directory Co.
	Koontz Zuleime H	Los Angeles Directory Co.
	Crest Motel	Los Angeles Directory Co.

## **Long Beach Blvd**

## 3826 Long Beach Blvd

<u>Year</u>	<u>Uses</u>	<u>Source</u>
2014	S&A HOTELS LLC	EDR Digital Archive
	CREST MOTEL	EDR Digital Archive
	CREST MOTEL	EDR Digital Archive
	S&A HOTELS LLC	EDR Digital Archive
2010	CREST MOTEL	EDR Digital Archive
	CREST MOTEL	<b>EDR Digital Archive</b>

# **LONG BEACH BLVD**

### 3826 LONG BEACH BLVD

<u>Year</u>	<u>Uses</u>	<u>Source</u>
2006	CRes T MOTEL	Haines Company, Inc.
1991	Cox Nancy	Pacific Bell
	Crest Motel	Pacific Bell
1985	CREST MOTEL	Pacific Bell
	Crest Motel	Pacific Bell
	Cox Nancy	Pacific Bell
1980	Barr John Y	Pacific Telephone
	Cox Clifford	Pacific Telephone
	Crest Motel	Pacific Telephone
	Hovis Raymond & Thelma	Pacific Telephone
	BARR JOHN Y	Pacific Telephone
	COX NANCY	Pacific Telephone
	CREST MOTEL	Pacific Telephone
	HOVIS RAYMOND & THELMA	Pacific Telephone
1975	CREST MOTEL	Pacific Telephone
	Crest Motel	Pacific Telephone
1969	KOONTZ ZULEIME H	Pacific Telephone

<u>Year</u>	<u>Uses</u>	<u>Source</u>
1969	CREST MOTEL	Pacific Telephone
1963	Crest Motel G	Pacific Telephone
	Koontz Zuleime H	Pacific Telephone
	Remier G Marie Mrs	Pacific Telephone
1957	Crest Motel ga	Pacific Telephone

### 3827 LONG BEACH BLVD

<u>Year</u>	<u>Uses</u>	<u>Source</u>
2006	KELLYSUTHERLIN	Haines Company, Inc.
1969	VACANT	Pacific Telephone
1963	Lunn Jos P dentist G	Pacific Telephone
1957	De Swarte Clarence G eng ga	Pacific Telephone

# **Long Beach Blvd**

## 3832 Long Beach Blvd

<u>Year</u>	<u>Uses</u>	<u>Source</u>
2014	BIXBY OAKS CHILDRENS CTR INC	EDR Digital Archive
	BIXBY OAKS CHILDRENS CTR INC	EDR Digital Archive
2010	BIXBY OAKS CHILDRENS CTR INC	EDR Digital Archive
	BIXBY OAKS CHILDRENS CTR INC	<b>EDR Digital Archive</b>

## **LONG BEACH BLVD**

#### 3832 LONG BEACH BLVD

<u>Year</u>	<u>Uses</u>	<u>Source</u>
2006	BIXBYOAKS	Haines Company, Inc.
	CHILDREN CENTER	Haines Company, Inc.
1991	Hernandez Gilbert	Pacific Bell
1986	KELLY SERVICES	Pacific Bell
1985	KELLY SERVICES	Pacific Bell
	KELLY SERVICES	Pacific Bell
1980	KELLY SERVICES	Pacific Telephone
1975	Van Anda R E Antiques	Pacific Telephone
1969	TIFFANY HELEN J MRS	Pacific Telephone
	SOMNER DALE D	Pacific Telephone
1963	Garrett John	Pacific Telephone
	Shipley Lee Mrs dressmaker	Pacific Telephone
1957	k Benson Milton	Pacific Telephone
	Cook Herbert	Pacific Telephone

<u>Year</u>	<u>Uses</u>	<u>Source</u>
1952	Cook HO	Los Angeles Directory Co.
	Cook Constr Co fences	Los Angeles Directory Co.
1944	Gillis F J	R. L. Polk & Co.
1939	Brown B L	Los Angeles Directory Co.

#### 3833 LONG BEACH BLVD

<u>Year</u>	<u>Uses</u>	<u>Source</u>
2006	KILLINGSWORTH	Haines Company, Inc.
1991	Killingsworth Stricker Lindgren Wilson & Associates	Pacific Bell
	Killingsworth Edw A archt	Pacific Bell
1985	Killingsworth Stricker Lindgren Wilson & Associates	Pacific Bell
	Killingsworth Edw A archt	Pacific Bell
	KILLINGSWORTH STRICKER LINDGREN WILSON & ASSOCIATES	Pacific Bell
1980	Killingsworth Edw A archt	Pacific Telephone
	Killingsworth Brady & Associates inc archts	Pacific Telephone
	KILLINGSWORTH BRADY & ASSOCIATES INC ARCHTS	Pacific Telephone
	KILLINGSWORTH EDW A ARCHT	Pacific Telephone
1975	BRADY JULES ARCHT	Pacific Telephone
	Killingsworth Edw A archt	Pacific Telephone
	Killingsworth Brady & Associates Inc archts	Pacific Telephone
	Brady Jules archt	Pacific Telephone
	KILLINGSWORTH EDW A ARCHT	Pacific Telephone
	KILLINGSWORTH BRADY & ASSOCIATES INC ARCHTS	Pacific Telephone
1969	KILLINGSWORTH BRADY & ASSOC ARCHTS	Pacific Telephone
1967	Killingsworth Brady & Associates archts	Pacific Telephone
1963	Killingsworth Brady & Smith	Pacific Telephone
1957	Smith archts ga	Pacific Telephone
	Killingsworth Brady	Pacific Telephone

# **Long Beach Blvd**

# 3834 Long Beach Blvd

<u>Year</u>	<u>Uses</u>	<u>Source</u>
2014	KILLINGSWORTH ENTERPRISES	EDR Digital Archive

<u>Year</u>	<u>Uses</u>	<u>Source</u>
2014	KILLINGSWORTH ENTERPRISES	EDR Digital Archive
2010	KILLINGSWORTH ENTERPRISES	EDR Digital Archive
	KILLINGSWORTH ENTERPRISES	EDR Digital Archive

# **LONG BEACH BLVD**

### 3834 LONG BEACH BLVD

<u>Year</u>	<u>Uses</u>	<u>Source</u>
2006	KILUNGSWORTH	Haines Company, Inc.
	PRESENTATIONS	Haines Company, Inc.
1995	KILLINGSWORTH PRESENTATIONS	Pacific Bell
1991	Killingsworth Presentations	Pacific Bell
1985	KILLINGSWORTH PRESENTATIONS	Pacific Bell
	Killingsworth Presentations	Pacific Bell

#### 3835 LONG BEACH BLVD

<u>Year</u>	<u>Uses</u>	<u>Source</u>
1957	Vest Niles L dentist ga	Pacific Telephone

### 3836 LONG BEACH BLVD

<u>Year</u>	<u>Uses</u>	<u>Source</u>
1980	Long Beach	Pacific Telephone
1975	TIZZARD CONSTRUCTION	Pacific Telephone
	Lawrence J E	Pacific Telephone
	LAWRENCE J E	Pacific Telephone
1969	VACANT 3836 A THRU 3836 C	Pacific Telephone
	INSTRON CORP	Pacific Telephone
1963	Instron Engineering Corp br G	Pacific Telephone
	a Sipe Donald	Pacific Telephone
	b Phillips Wellington L G	Pacific Telephone
	c Grabyan Michl J G	Pacific Telephone
1957	Mc Cord J E ga	Pacific Telephone
	a Vacant	Pacific Telephone
	b Hunter Robt G	Pacific Telephone
	c Duffy Dean A ga	Pacific Telephone
1952	a Bell C E	Los Angeles Directory Co.
	b Hunter Robt	Los Angeles Directory Co.
	c Duffy D	Los Angeles Directory Co.
	Mc Cord JE	Los Angeles Directory Co.
1944	Blendin R H	R. L. Polk & Co.

<u>Year</u>	<u>Uses</u>	<u>Source</u>
1944	Mc Cord J E	R. L. Polk & Co.

## 3837 LONG BEACH BLVD

<u>Year</u>	<u>Uses</u>	<u>Source</u>
1969	VACANT	Pacific Telephone
1967	McKenna & Olsen CPA	Pacific Telephone
1963	Mc Kenna & Olson accts G	Pacific Telephone
1962	Mc Kenna & Olsen CPA	Pacific Telephone
1957	Vacant	Pacific Telephone

### 3838 LONG BEACH BLVD

<u>Year</u>	<u>Uses</u>	<u>Source</u>
1980	KILLINGSWORTH DEVELOPMENT	Pacific Telephone
	Killingsworth Development	Pacific Telephone
1939	QWhitelock J J	Los Angeles Directory Co.

## **Long Beach Blvd**

## 3839 Long Beach Blvd

<u>Year</u>	<u>Uses</u>	<u>Source</u>
2014	O SULLIVAN DENNIS J	EDR Digital Archive
	VITTORIOS INC	EDR Digital Archive
	NEWPORT BEACH REST MGT INC	EDR Digital Archive
	VITTORIOS RESTAURANT MGT INC	EDR Digital Archive
	VITTORIOS RESTAURANT	EDR Digital Archive
	O SULLIVAN DENNIS J	EDR Digital Archive
	VITTORIOS INC	EDR Digital Archive
	NEWPORT BEACH REST MGT INC	EDR Digital Archive
	VITTORIOS RESTAURANT MGT INC	EDR Digital Archive
	VITTORIOS RESTAURANT	EDR Digital Archive
2010	VITTORIOS RESTAURANT MGT INC	EDR Digital Archive
	VITTORIOS RESTAURANT	EDR Digital Archive
	VITTORIOS INC	EDR Digital Archive
	O SULLIVAN DENNIS J	EDR Digital Archive
	NEWPORT BEACH REST MGT INC	EDR Digital Archive
	VITTORIOS RESTAURANT MGT INC	EDR Digital Archive
	VITTORIOS RESTAURANT	EDR Digital Archive
	VITTORIOS INC	EDR Digital Archive
	O SULLIVAN DENNIS J	EDR Digital Archive
	NEWPORT BEACH REST MGT INC	EDR Digital Archive

# **LONG BEACH BLVD**

#### 3839 LONG BEACH BLVD

<u>Year</u>	<u>Uses</u>		<u>Source</u>
2006	JATTY		Haines Company, Inc.
	J OSULLIVAN DENNIS		Haines Company, Inc.
	OSULLIVAN DENNIS		Haines Company, Inc.
1991	CARRIAGE TRADE THE		Pacific Bell
1990	FORBCO MANAGEMENT CORP BEACH	LONG	Pacific Bell
1986	FORBCO MANAGEMENT CORP BEACH	LONG	Pacific Bell
1985	Forbco Management Corp		Pacific Bell
	FORBCO MANAGEMENT CORP		Pacific Bell
1981	FORBCO MANAGEMENT CORP BEACH	LONG	Pacific Telephone
1980	FORBCO MANAGEMENT CORP		Pacific Telephone
	Forbco Management Corp		Pacific Telephone
1975	Randall Dorothy Interiors		Pacific Telephone
1971	Randall Dorothy Interiors		Pacific Telephone
1963	S&G Enterprises Inc bldg contr		Pacific Telephone

### 3840 LONG BEACH BLVD

<u>Year</u>	<u>Uses</u>	<u>Source</u>
1991	LONG BEACH STATE EMPLOYEES CREDIT UNION	Pacific Bell
1985	BERG WALLACE G CPA	Pacific Bell
	Berg Wallace G CPA	Pacific Bell
1980	Berg Wallace G CPA	Pacific Telephone
	Ofc	Pacific Telephone
	PHILLIPS WELLINGTON L SR rl est	Pacific Telephone
	BERG WALLACE G CPA	Pacific Telephone
	BRISTOW DON AGENCY	Pacific Telephone
	PHILLIPS WELLINGTON L SR RL EST	Pacific Telephone
1975	Berg Wallace G CPA	Pacific Telephone
	Bristow Don rl est	Pacific Telephone
	Ofc	Pacific Telephone
	PHILLIPS WELLINGTON L SR rl est	Pacific Telephone
	V T N Consolidated engnrs	Pacific Telephone
	BERG WALLACE G CPA	Pacific Telephone
	BRISTOW DON RL EST	Pacific Telephone

<u>Year</u>	<u>Uses</u>	<u>Source</u>
1975	OBERACKER MARTY INS	Pacific Telephone
	PHILLIPS WELLINGTON L SR RL EST	Pacific Telephone
1969	PHILLIPS ANNE G INC INt DEC	Pacific Telephone
	PHILLIPS WELLINGTON L REALTOR	Pacific Telephone
1963	Phillips Anne G Inc int dec G	Pacific Telephone
1957	Phillips Anne G int dec ga	Pacific Telephone
	Phillips Wm L real est	Pacific Telephone

### 3841 LONG BEACH BLVD

<u>Year</u>	<u>Uses</u>	<u>Source</u>
1963	Macy J Winthrop osteo GA	Pacific Telephone
1957	Northwestern Mut Ins Co ga	Pacific Telephone

## 3843 LONG BEACH BLVD

<u>Year</u>	<u>Uses</u>	<u>Source</u>
1980	Gabelich Gary	Pacific Telephone
	GABELICH GARY	Pacific Telephone
1969	RANDALL DOROTHY INTERIOR DESIGN	Pacific Telephone
1963	Provident Life & Accident Ins Co G	Pacific Telephone
1957	Vacant	Pacific Telephone

### 3844 LONG BEACH BLVD

<u>Year</u>	<u>Uses</u>	Source
2006	ERAANDERSON	Haines Company, Inc.
	REALTY ERAANDERSON	Haines Company, Inc.
	REALTY	Haines Company, Inc.
1991	ERA ANDERSON REALTY	Pacific Bell
	Anderson Saml real estate	Pacific Bell
	Anderson Realty	Pacific Bell
1980	HUNTER H J ASSOCIATES RL EST	Pacific Telephone
	HUNTER ASSOCIATES	Pacific Telephone
	CENTURY 21 HUNTER ASSOCIATES	Pacific Telephone
	CENTURY 21 SALES OFFICES BIXBY KNOLLS CENTURY 21 HUNTER ASSOCIATES	Pacific Telephone
	Hunter H J Associates rl est	Pacific Telephone
	HUNTER ASSOCIATES	Pacific Telephone
1975	FREDERIKSEN ENGINEERING CO INC	Pacific Telephone
	FREDERIKSEN ENGINEERING CO INC	Pacific Telephone
1970	BLUE SHIELD	Pacific Telephone

<u>Year</u>	<u>Uses</u>	<u>Source</u>
1970	CALIFORNIA BLUE SHIELD	Pacific Telephone
	CALIFORNIA PHYSICIANS SERVICE BLUE SHIELD	Pacific Telephone
1969	CALIFORNIA PHYSICIANS SERVICE BLUE SHIELD INS	Pacific Telephone
1967	California Physicians Service	Pacific Telephone

### 3845 LONG BEACH BLVD

<u>Year</u>	<u>Uses</u>	<u>Source</u>
1980	Cole Diane L	Pacific Telephone
	COLE DIANE L	Pacific Telephone
1969	SHAW BOB TRAVEL SERVICE	Pacific Telephone
1963	Overman Lawson Travel Agcy G	Pacific Telephone
1957	Overman Lawson travel agcy ga	Pacific Telephone

#### 3846 LONG BEACH BLVD

<u>Year</u>	<u>Uses</u>	<u>Source</u>
1991	Timely Investments & Development	Pacific Bell

#### 3849 LONG BEACH BLVD

<u>Year</u>	<u>Uses</u>	<u>Source</u>
2006	BAHRET Jason	Haines Company, Inc.
1985	WESTERN TRAINING SERVICES	Pacific Bell
	Western Training Services	Pacific Bell
1980	Western Training Services	Pacific Telephone
1975	Western Training Services	Pacific Telephone
1969	MANAGEMENT CONSULTANTS	Pacific Telephone
	WESTERN TRAINING SERVICE	Pacific Telephone

# **Long Beach Blvd**

## 3850 Long Beach Blvd

<u>Year</u>	<u>Uses</u>	<u>Source</u>
2014	OAKWOOD ACADEMY SCHOOLS INC	EDR Digital Archive
	OAKWOOD ACADEMY SCHOOLS INC	EDR Digital Archive
	ELM STREET LTD A CAL LTD PRTNR	EDR Digital Archive
	PARK CIRCLE A CALIFORNIA LTD P	EDR Digital Archive
	TIMELY FUND I A CALIFORNIA LTD	EDR Digital Archive
	OAKWOOD ACADEMY SCHOOLS INC	EDR Digital Archive
	OAKWOOD ACADEMY SCHOOLS INC	EDR Digital Archive
	ELM STREET LTD A CAL LTD PRTNR	<b>EDR Digital Archive</b>

<u>Year</u>	<u>Uses</u>	<u>Source</u>
2014	PARK CIRCLE A CALIFORNIA LTD P	EDR Digital Archive
	TIMELY FUND I A CALIFORNIA LTD	EDR Digital Archive
2010	ELM STREET LTD A CAL LTD PRTNR	EDR Digital Archive
	PARK CIRCLE A CALIFORNIA LTD P	EDR Digital Archive
	TIMELY FUND I A CALIFORNIA LTD	EDR Digital Archive
	ACCELERATED EDUCTL PROGRAMS	EDR Digital Archive
	ELM STREET LTD A CAL LTD PRTNR	EDR Digital Archive
	PARK CIRCLE A CALIFORNIA LTD P	EDR Digital Archive
	TIMELY FUND I A CALIFORNIA LTD	EDR Digital Archive
	ACCELERATED EDUCTL PROGRAMS	EDR Digital Archive

# **LONG BEACH BLVD**

### 3850 LONG BEACH BLVD

<u>Year</u>	<u>Uses</u>	<u>Source</u>
2006	OAKWOOD	Haines Company, Inc.
	ACADEMY	Haines Company, Inc.
1991	Rda	Pacific Bell
1985	CIGNA HEALTHPLAN S OF CALIFORNIA FORMERLY INA AND ROSS LOAS HEALTHPLANS HEA	Pacific Bell
	Long Beach Ofc	Pacific Bell
1980	Ofc	Pacific Telephone
	Morris Stanley F MD Ross Loos Medical Group	Pacific Telephone
	Ross Loos Medical Group Long Beach Ofc	Pacific Telephone
	CLAYPOOL C E DNTST	Pacific Telephone
1975	Claypool C E dntst	Pacific Telephone
	Morris Stanley F MD Ross Loos Medical Group	Pacific Telephone
	Ross Loos Medical Group Long Beach Ofc	Pacific Telephone
1971	Long Beach Ofc	Pacific Telephone
	Ross Loos Medical Group	Pacific Telephone
1969	CESPON POLIENO PHYS	Pacific Telephone
	ROSS LOOS MEDICAL GROUP	Pacific Telephone
	GUNDERSON PETER PHYS	Pacific Telephone
	CLAYPOOL CHARLES E DENTIST	Pacific Telephone
	MORRIS STANLEY F PHYS	Pacific Telephone
	LE BOEUF WM G PHYS	Pacific Telephone

<u>Year</u>	<u>Uses</u>	<u>Source</u>
1969	SWARTZ REX F PHYS	Pacific Telephone
1967	Long Beach Office	Pacific Telephone
	Ross Loos Medical Group Contd	Pacific Telephone
1957	Claypool Chas E dentist ga	Pacific Telephone
	Morris Stanley F phys ga	Pacific Telephone
	Norman S P phys ga	Pacific Telephone
	Pomicter Lorna S ga	Pacific Telephone
	Ross Loos Med Group ga	Pacific Telephone
	Swartz Rex F phys ga	Pacific Telephone
1952	Claypool C E dentist	Los Angeles Directory Co.
	Ross Loos Medical Group phys	Los Angeles Directory Co.

#### 3851 LONG BEACH BLVD

<u>Year</u>	<u>Uses</u>	<u>Source</u>
1991	Thomas Trade Group Ltd	Pacific Bell
1985	BIXBY KNOLLS REALTORS INC	Pacific Bell
	HOAG MAURY BIXBY KNOLLS REALTORS INC	Pacific Bell
	BIXBY KNOLLS REALTORS INC	Pacific Bell
	Ofc	Pacific Bell
1980	BIXBY KNOLLS REALTORS INC	Pacific Telephone
	Ofc	Pacific Telephone
	Olson Harold CPA	Pacific Telephone
	HOAG MAURY BIXBY KNOLLS REALTORS INC	Pacific Telephone
	OLSON HAROLD CPA	Pacific Telephone
	BIXBY KNOLLS REALTORS INC	Pacific Telephone
1975	OLSON HAROLD CPA	Pacific Telephone
	Olson Harold CPA	Pacific Telephone
	Stromquist Ken G R I Realtor Real Estate Investments	Pacific Telephone
1969	BIG PENNY SALES CAR WASH EQUIP S	Pacific Telephone
1963	Payne W S jr petroleum eng G	Pacific Telephone
	Smith Wayne M genl G	Pacific Telephone
1957	Vacant	Pacific Telephone

### 3852 LONG BEACH BLVD

<u>Year</u>	<u>Uses</u>	<u>Source</u>
1935	Clinton R W	Los Angeles Directory Co.
	Kellogg Corn Mrs o	Los Angeles Directory Co.

<u>Year</u> <u>Uses</u> <u>Source</u>

1931 Clinton It W to Los Angeles Directory Co.

### 3856 LONG BEACH BLVD

YearUsesSource1991Research Medical ClinicPacific Bell

#### 3858 LONG BEACH BLVD

<u>Year</u>	<u>Uses</u>	<u>Source</u>
1991	Brooks Knox Hearing Instruments	Pacific Bell
	Long Beach	Pacific Bell

#### 3860 LONG BEACH BLVD

<u>Year</u>	<u>Uses</u>	<u>Source</u>
2006	DONUT	Haines Company, Inc.
	ANGELFOOD	Haines Company, Inc.
	MRS CHAPMANS	Haines Company, Inc.
1991	Mrs Chapmans Angel Food Donut Shops	Pacific Bell
1985	Mrs Chapmans Angel Food Donut Shops	Pacific Bell
	MRS CHAPMANS ANGEL FOOD DONUT SHOPS	Pacific Bell
1980	MRS CHAPMAN S ANGEL FOOD DONUT SHOPS	Pacific Telephone
	MRS CHAPMANS ANGEL FOOD DONUT SHOPS	Pacific Telephone
1975	MRS CHAPMANS ANGEL FOOD DONUT SHOPS	Pacific Telephone
	MRS CHAPMAN S ANGEL FOOD DONUT SHOPS	Pacific Telephone
1969	ANGEL FOOD DO NUT SHOP	Pacific Telephone
1963	Angel Food Donut Drive In G	Pacific Telephone
1957	Puskar Geo S Texaco Serv ga	Pacific Telephone
1952	Duffys Texaco Serv	Los Angeles Directory Co.
1939	Lj Belniont Realty Ca	Los Angeles Directory Co.

### 3890 LONG BEACH BLVD

<u>Year</u>	<u>Uses</u>	<u>Source</u>
1957	Munger Auto:Court	Pacific Telephone

## **Long Beach Blvd**

## 3900 Long Beach Blvd

<u>Year</u>	<u>Uses</u>	<u>Source</u>
2014	EYE TREATMENT CENTER	EDR Digital Archive
	EYE TREATMENT CENTER	EDR Digital Archive

## 3901 Long Beach Blvd

<u>Year</u>	<u>Uses</u>	<u>Source</u>
2014	BIXBY KNOLLS FLORIST	EDR Digital Archive
	BIXBY KNOLLS FLORIST	EDR Digital Archive
2010	BIXBY KNOLLS FLORIST	EDR Digital Archive
	BIXBY KNOLLS FLORIST	EDR Digital Archive

## **LONG BEACH BLVD**

### 3901 LONG BEACH BLVD

<u>Year</u>	<u>Uses</u>	<u>Source</u>
2006	PAWSONSFLOWER	Haines Company, Inc.
1991	PAWSONS FLOWER SHOP	Pacific Bell
1985	PAWSONS FLOWER SHOP	Pacific Bell
	PAWSON S FLOWER SHOP	Pacific Bell
1980	PAWSONS FLOWER SHOP	Pacific Telephone
	PAWSON S FLOWER SHOP	Pacific Telephone
1975	PAWSONS FLOWER SHOP	Pacific Telephone
	PAWSONS FLOWER SHOP	Pacific Telephone
1957	Laughter Serv Sta A	Pacific Telephone
1952	Laughter Serv gas st	Los Angeles Directory Co.
1944	Mc Clellan Stewart gas sta	R. L. Polk & Co.

## **Long Beach Blvd**

## 3903 Long Beach Blvd

<u>Year</u>	<u>Uses</u>	<u>Source</u>
2014	BIXBY KNOLLS DENTAL GROUP	EDR Digital Archive
	MOSHREFI DANESHMAND DDS INC	EDR Digital Archive
	BIXBY KNOLLS DENTAL GROUP	EDR Digital Archive
	MOSHREFI DANESHMAND DDS INC	EDR Digital Archive
2010	MOSHREFI DANESHMAND DDS INC	EDR Digital Archive
	MOSHREFI DANESHMAND DDS INC	EDR Digital Archive

## **LONG BEACH BLVD**

#### 3903 LONG BEACH BLVD

<u>Year</u>	<u>Uses</u>	<u>Source</u>
2006	DENTAL GROUP MOSHREFIABDY	Haines Company, Inc.
	BIXBY KNOLLS	Haines Company, Inc.
1991	Fabrigas Ernesto V DMD	Pacific Bell
1985	Fabrigas Ernesto V DMD	Pacific Bell
	FABRIGAS ERNESTO V DMD	Pacific Bell
1980	GAREY NEAL H DDS INC	Pacific Telephone
	Garey Neal H DDS Inc	Pacific Telephone
1975	Garey Neal H DDS Inc	Pacific Telephone
	GAREY NEAL H DDS INC	Pacific Telephone

#### 3905 LONG BEACH BLVD

<u>Year</u>	<u>Uses</u>	<u>Source</u>
1975	NASHUA CORPORATION	Pacific Telephone

### **Long Beach Blvd**

### 3910 Long Beach Blvd

<u>Year</u>	<u>Uses</u>	<u>Source</u>
2014	ROMERO ELIZABETH	EDR Digital Archive
	ROMERO ELIZABETH	EDR Digital Archive
2010	ROMERO ELIZABETH	EDR Digital Archive
	BLOCKBUSTER INC	EDR Digital Archive
	ROMERO ELIZABETH	EDR Digital Archive
	BLOCKBUSTER INC	EDR Digital Archive

## **LONG BEACH BLVD**

#### 3910 LONG BEACH BLVD

<u>Year</u>	<u>Uses</u>	<u>Source</u>
2006	VIDEO PAPA JOHNS PIZZA	Haines Company, Inc.
	BLOCKBus TER	Haines Company, Inc.
1985	TEXACO STATION	Pacific Bell
	Texaco Station	Pacific Bell
1980	Long Beach	Pacific Telephone
	PARKS TEXACO SERVICE STATIONS	Pacific Telephone
1975	PARKS TEXACO SERVICE STATIONS LONG BEACH	Pacific Telephone

<u>Year</u>	<u>Uses</u>	<u>Source</u>
1975	Long Beach	Pacific Telephone
1969	PARKS TEXACO SERVICE STATION	Pacific Telephone
1963	Parks Serv Sta	Pacific Telephone
1957	Parks Serv Sta No	Pacific Telephone
1944	Vacant	R. L. Polk & Co.
1939	Bell F D restr	Los Angeles Directory Co.
1935	Huntington J J restr	Los Angeles Directory Co.
1931	Los Cerrito Golf Iourse N	Los Angeles Directory Co.
	Elfin Sanutwici Hop	Los Angeles Directory Co.

# **Long Beach Blvd**

# 3911 Long Beach Blvd

<u>Year</u>	<u>Uses</u>	<u>Source</u>
2014	PROPANE HOME DELIVERY LLC	EDR Digital Archive
	5-STAR PRODUCE INC	EDR Digital Archive
	BAIS CHARGE LLC	EDR Digital Archive
	ULTIM HOME HEALT CARE OF BEVER	EDR Digital Archive
	ULTIM HOME HEALT CARE OF BEVER	EDR Digital Archive
	5-STAR PRODUCE INC	EDR Digital Archive
	BAIS CHARGE LLC	EDR Digital Archive
	PROPANE HOME DELIVERY LLC	EDR Digital Archive
2010	CERTIFIED TAX & FINANCIAL SVC	EDR Digital Archive
	PROPANE HOME DELIVERY LLC	EDR Digital Archive
	BAIS CHARGE LLC	EDR Digital Archive
	BAIS CHARGE LLC	EDR Digital Archive
	PROPANE HOME DELIVERY LLC	EDR Digital Archive
	CERTIFIED TAX & FINANCIAL SVC	EDR Digital Archive

# **LONG BEACH BLVD**

### 3911 LONG BEACH BLVD

<u>Year</u>	<u>Uses</u>	<u>Source</u>
2006	CERTIFIEDTAX	Haines Company, Inc.
1991	Bicycle Company Of Long Beach The	Pacific Bell
1985	Gavins Pharmacy	Pacific Bell
	Amcare Pharmacy	Pacific Bell
	AMCARE PHARMACY	Pacific Bell
	GAVIN S PHARMACY	Pacific Bell

<u>Year</u>	<u>Uses</u>	<u>Source</u>
1980	DAHLIN PHARMACY	Pacific Telephone
	GAVIN S PHARMACY	Pacific Telephone
	Gavins Pharmacy	Pacific Telephone
	DAHLIN PHARMACY	Pacific Telephone
1975	GAVIN S PHARMACY	Pacific Telephone
	DAHLIN PRESCRIPTION PHARMACY	Pacific Telephone
	Gavins Pharmacy	Pacific Telephone
	DAHLIN PRESCRIPTION PHARMACY	Pacific Telephone
1969	DAHLIN PRESCRIPTION PHARMACY INC	Pacific Telephone
1963	Gavins Drug Store G	Pacific Telephone
1957	Gavins Drug Store ga	Pacific Telephone
1952	Gavins Drug Store	Los Angeles Directory Co.
1935	Los Cerritos Pharmacy	Los Angeles Directory Co.
1931	Toler Pharmway	Los Angeles Directory Co.

# **Long Beach Blvd**

## 3913 Long Beach Blvd

<u>Year</u>	<u>Uses</u>	<u>Source</u>
2014	ROLLYS TAX SERVICES	EDR Digital Archive
	ROLLYS TAX SERVICES	EDR Digital Archive
2010	ROLLYS TAX SERVICES	EDR Digital Archive
	ROLLYS TAX SERVICES	EDR Digital Archive

## **LONG BEACH BLVD**

### 3913 LONG BEACH BLVD

<u>Year</u>	<u>Uses</u>	<u>Source</u>
2006	JEWELS 4 YOU	Haines Company, Inc.
1991	Amorn Electrical Engineers	Pacific Bell
1985	Huntington Signal Oil Co	Pacific Bell
	HUNTINGTON SIGNAL OIL CO	Pacific Bell
1980	Huntington Signal Oil Co	Pacific Telephone
	Weir Lou Media Services	Pacific Telephone
	HUNTINGTON SIGNAL OIL CO	Pacific Telephone
1975	Paramedical Insurance Services	Pacific Telephone
	PARAMEDICAL INSURANCE SERVICES	Pacific Telephone
1969	MC COMBS SECURITIES CO INC FINANCIAL PLANNING	Pacific Telephone

<u>Year</u>	<u>Uses</u>	<u>Source</u>
1969	ARTS PHOTOGRAPHY 6 CATERING	Pacific Telephone
1963	Beauchamp & Randall ins G	Pacific Telephone
	a Ripperdan Edwin H archt G	Pacific Telephone
1939	QHarrin A S meats	Los Angeles Directory Co.
	CLXaisli Otto jr gro	Los Angeles Directory Co.
1935	Harrin A S meats	Los Angeles Directory Co.
	Ya 15li Otto jr gro	Los Angeles Directory Co.
1931	Tucker I W & Seen gre	Los Angeles Directory Co.

## **Long Beach Blvd**

## 3915 Long Beach Blvd

<u>Year</u>	<u>Uses</u>	<u>Source</u>
2014	JEWELS 4 U	EDR Digital Archive
	NORMS HOME COMPANION SERVICES	EDR Digital Archive
	JEWELS 4 U	EDR Digital Archive
	NORMS HOME COMPANION SERVICES	EDR Digital Archive
2010	JEWELS 4 U	EDR Digital Archive
	JEWELS 4 U	EDR Digital Archive

# **LONG BEACH BLVD**

### 3915 LONG BEACH BLVD

<u>Year</u>	<u>Uses</u>	<u>Source</u>
1991	Rae Richard podtrst	Pacific Bell
1985	Rae Richard podtrst	Pacific Bell
	RAE RICHARD PODTRST	Pacific Bell
1980	Rae Richard podtrst	Pacific Telephone
1975	Rae Richard podtrst	Pacific Telephone
	Rae Harold Franklin podtrst	Pacific Telephone
1969	RAE HAROLD F PODIATRIST	Pacific Telephone
	RAE RICHD H PODIATRIST	Pacific Telephone
1963	Rae Harold E podiatrist G	Pacific Telephone

## **Long Beach Blvd**

## 3918 Long Beach Blvd

<u>Year</u>	<u>Uses</u>	<u>Source</u>
2014	CHERRY MEDICAL GROUP	EDR Digital Archive
	HAND & WRIST CENTER	EDR Digital Archive

<u>Year</u>	<u>Uses</u>	<u>Source</u>
2014	LASER CRE SPCIALSTS A PRFFSNL	EDR Digital Archive
	FERNANDO A RVSSOUD MD MED CORP	EDR Digital Archive
	LASER SKIN CARE CENTER DERM	EDR Digital Archive
	WILTSE WIATER ORTHOPEDIC GROUP	EDR Digital Archive
	LASER CRE SPCIALSTS A PRFFSNL	EDR Digital Archive
	FERNANDO A RVSSOUD MD MED CORP	EDR Digital Archive
	LASER SKIN CARE CENTER DERM	EDR Digital Archive
	WILTSE WIATER ORTHOPEDIC GROUP	EDR Digital Archive
	CHERRY MEDICAL GROUP	EDR Digital Archive
	HAND & WRIST CENTER	EDR Digital Archive
2010	HAND & WRIST CENTER	EDR Digital Archive
	FERNANDO A RVSSOUD MD MED CORP	EDR Digital Archive
	LASER SKIN CARE CENTER DERM	EDR Digital Archive
	JSK FINANCIAL SERVICE INC	EDR Digital Archive
	FERNANDO A RVSSOUD MD MED CORP	EDR Digital Archive
	LASER SKIN CARE CENTER DERM	EDR Digital Archive
	HAND & WRIST CENTER	EDR Digital Archive
	JSK FINANCIAL SERVICE INC	EDR Digital Archive

## **LONG BEACH BLVD**

## 3918 LONG BEACH BLVD

<u>Year</u>	<u>Uses</u>	<u>Source</u>
2006	BRIAN TABAKMD	Haines Company, Inc.
	NATHAN ROSSMD	Haines Company, Inc.
	CENTER THE KANEBRYNAMD	Haines Company, Inc.
	EDWARD MD HANDANDWRIST	Haines Company, Inc.
	MD GLASSBERG	Haines Company, Inc.
	GHASRIPEYMANN	Haines Company, Inc.
	YUNPATRICAMD	Haines Company, Inc.
1991	Rosewood Family Restaurant	Pacific Bell
1985	ROSEWOOD FAMILY RESTAURANT	Pacific Bell
	ROSEWOOD RESTAURANT	Pacific Bell
	ROSEWOOD FAMILY RESTAURANT	Pacific Bell
	ROSEWOOD RESTAURANT	Pacific Bell
1980	ROSEWOOD FAMILY RESTAURANT	Pacific Telephone

<u>Y</u> (	<u>ear</u>	<u>Uses</u>	<u>Source</u>
19	980	Rosewood Restaurant	Pacific Telephone
19	975	KENS RESTAURANT	Pacific Telephone
		KENS RESTAURANT	Pacific Telephone
19	969	KENS RESTAURANT	Pacific Telephone
19	963	Pancake Parade restr G	Pacific Telephone
19	957	Dinner Bell The ga	Pacific Telephone
19	952	Kens Dinner Bell restr	Los Angeles Directory Co.

### 3920 LONG BEACH BLVD

<u>Year</u>	<u>Uses</u>	<u>Source</u>
1952	Kens Ice Cream	Los Angeles Directory Co.

## **Long Beach Blvd**

## 3923 Long Beach Blvd

<u>Year</u>	<u>Uses</u>	<u>Source</u>
2014	BLUEPRINTING UNLIMITED INC	EDR Digital Archive
	BLUEPRINTING UNLIMITED INC	EDR Digital Archive
2010	BLUEPRINTING UNLIMITED INC	EDR Digital Archive
	BLUEPRINTING UNLIMITED INC	EDR Digital Archive

# **LONG BEACH BLVD**

### 3923 LONG BEACH BLVD

<u>Year</u>	<u>Uses</u>	<u>Source</u>
2006	DYNAMIC IMAGING	Haines Company, Inc.
	DYNAMICIMAGING	Haines Company, Inc.
1991	Blueprint Place The	Pacific Bell
	Blueprint Place The	Pacific Bell
	Specialty Resins & Chemicals	Pacific Bell
1985	Blueprint Place The	Pacific Bell
	Blueprint Place The	Pacific Bell
	Specialty Resins & Chemicals	Pacific Bell
	BLUEPRINT PLACE THE	Pacific Bell
	BLUEPRINT PLACE II THE	Pacific Bell
	SPECIALTY RESINS & CHEMICALS	Pacific Bell
	Pampered Parrot & Cage Co	Pacific Bell
	Blueprint Place II The	Pacific Bell
1980	LOS CERRITOS MKT	Pacific Telephone
	Los Cerritos Mkt	Pacific Telephone

<u>Year</u>	<u>Uses</u>	<u>Source</u>
1980	LOS CERRITOS ROCK SHOP	Pacific Telephone
1975	Los Cerritos Mkt	Pacific Telephone
	Los Cerritos Mkt	Pacific Telephone
	LOS CERRITOS ROCK SHOP	Pacific Telephone
	LOS CERRITOS MKT	Pacific Telephone
	LOS CERRITOS MKT	Pacific Telephone
1969	LOS CERRITOS MARKET	Pacific Telephone
	LOS CERRITOS MEAT MARKET	Pacific Telephone
	PAWSONS FLOWER SHOP	Pacific Telephone
1963	Los Cerritos Mkt G	Pacific Telephone
	Los Cerritos Meat Mkt G	Pacific Telephone
	Pawsons Flower Shop G	Pacific Telephone
1957	Los Cerritos Coffee	Pacific Telephone
	Los Cerritos Mkt gro ga	Pacific Telephone
	Los Cerritos Meat Mkt ga	Pacific Telephone
	Pawsons Flower Shop ga	Pacific Telephone
1952	Los Cerritos Bakery Los Cerritos Flower Shop	Los Angeles Directory Co.
	Los Cerritos Mkt gro	Los Angeles Directory Co.
	Los Cerritos Meat Mkt	Los Angeles Directory Co.

## **Long Beach Blvd**

## 3925 Long Beach Blvd

<u>Year</u>	<u>Uses</u>	<u>Source</u>
2014	LUCYS BOUDOIR	EDR Digital Archive
	LB PARTNERSHIP INC	EDR Digital Archive
	LUCYS BOUDOIR	EDR Digital Archive
	LB PARTNERSHIP INC	EDR Digital Archive
2010	LB PARTNERSHIP INC	EDR Digital Archive
	NATURES CURE COLLECTIVE	EDR Digital Archive
	PET GROOMING SENSATIONS	EDR Digital Archive
	LB PARTNERSHIP INC	EDR Digital Archive
	NATURES CURE COLLECTIVE	EDR Digital Archive
	PET GROOMING SENSATIONS	EDR Digital Archive

# **LONG BEACH BLVD**

#### 3925 LONG BEACH BLVD

<u>Year</u>	<u>Uses</u>	<u>Source</u>
2006	PETGROOMING	Haines Company, Inc.
	SENSATIONS	Haines Company, Inc.
1980	SLEEP CITY RETAIL SALES	Pacific Telephone
	Long Beach	Pacific Telephone
1975	Apple Pie Antiques	Pacific Telephone
	APPLE PIE ANTIQUES	Pacific Telephone
1969	MALLORYS BARBER SHOP	Pacific Telephone
1963	Los Cerritos Liquors G	Pacific Telephone
1957	Los Cerritos Liquors ga	Pacific Telephone
1952	Los Cerritos Liquors	Los Angeles Directory Co.

### 3926 LONG BEACH BLVD

<u>Year</u>	<u>Uses</u>	<u>Source</u>
1969	KENS OF LONG BEACH RESTR	Pacific Telephone
1963	Kens of Long Beach restr G	Pacific Telephone
1957	restr	Pacific Telephone
	Kens of Long Beach	Pacific Telephone

### 3927 LONG BEACH BLVD

<u>Year</u>	<u>Uses</u>	<u>Source</u>
1969	VACANT	Pacific Telephone
1963	Nancy & Karens Hair Fashions	Pacific Telephone
1931	Vacant	Los Angeles Directory Co.

### 3929 LONG BEACH BLVD

<u>Year</u>	<u>Uses</u>	<u>Source</u>
1991	Bennett Dwight E & Associates archts	Pacific Bell
1985	Bennett Dwight E & Associates archts	Pacific Bell
	BENNETT DWIGHT E & ASSOCIATES ARCHTS	Pacific Bell
1980	BENNETT DWIGHT E & ASSOCIATES ARCHTS	Pacific Telephone
	Bennett Dwight E & Associates archts	Pacific Telephone
1975	Riddle John B & Associates Ofc	Pacific Telephone
	Bennett Dwight E & Associates archts	Pacific Telephone
	BENNETT DWIGHT E & ASSOCIATES ARCHTS	Pacific Telephone

<u>Year</u>	<u>Uses</u>	<u>Source</u>
1969	BENNETT DWIGHT E ARCHT	Pacific Telephone
1963	Am Business Serv letter shop G	Pacific Telephone

## **Long Beach Blvd**

## 3931 Long Beach Blvd

<u>Year</u>	<u>Uses</u>	<u>Source</u>
2014	MJS FINANCIAL PARTNERS	EDR Digital Archive
	JOHN PROTTI DESIGN	EDR Digital Archive
	MJS FINANCIAL PARTNERS	EDR Digital Archive
	JOHN PROTTI DESIGN	EDR Digital Archive
2010	JOHN PROTTI DESIGN	EDR Digital Archive
	JOHN PROTTI DESIGN	EDR Digital Archive

## **LONG BEACH BLVD**

## 3931 LONG BEACH BLVD

<u>Year</u>	<u>Uses</u>	<u>Source</u>
1969	VACANT	Pacific Telephone
1957	Los Cerritos Barber Shop Al G	Pacific Telephone
	Putnam Beauty Shop ga	Pacific Telephone
1952	Los Cerritos Barber Shop	Los Angeles Directory Co.
	Blew W J Porter M E Mrs	Los Angeles Directory Co.
1931	Frazier R H Mrs	Los Angeles Directory Co.
	De Couuires TI C	Los Angeles Directory Co.

### **Long Beach Blvd**

## 3932 Long Beach Blvd

<u>Year</u>	<u>Uses</u>	<u>Source</u>
2014	LEKA TESFAYE W MD	EDR Digital Archive
	GONZALES MARY	EDR Digital Archive
	HEALTHCARE PARTNERS LLC	EDR Digital Archive
	JAMEI MOHSEN MD	EDR Digital Archive
	LYON GARY C DDS	EDR Digital Archive
	KNOLLS DENTAL GROUP	EDR Digital Archive
	JAMEI MOHSEN MD	EDR Digital Archive
	LYON GARY C DDS	EDR Digital Archive
	KNOLLS DENTAL GROUP	EDR Digital Archive
	LEKA TESFAYE W MD	EDR Digital Archive

<u>Year</u>	<u>Uses</u>	<u>Source</u>
2014	GONZALES MARY	EDR Digital Archive
	HEALTHCARE PARTNERS LLC	EDR Digital Archive
2010	KNOLLS DENTAL GROUP	EDR Digital Archive
	LYON GARY C DDS	EDR Digital Archive
	GONZALES MARY	EDR Digital Archive
	GONZALES MARY	EDR Digital Archive
	KNOLLS DENTAL GROUP	EDR Digital Archive
	LYON GARY C DDS	<b>EDR Digital Archive</b>

## **LONG BEACH BLVD**

### 3932 LONG BEACH BLVD

<u>Year</u>	<u>Uses</u>	<u>Source</u>
1991	CHIEF MOTEL	Pacific Bell
1985	Chief Motel	Pacific Bell
	CHIEF MOTEL	Pacific Bell
1980	CHIEF MOTEL	Pacific Telephone
	Chief Motel	Pacific Telephone
1975	Kelson G A	Pacific Telephone
	KELSON G A	Pacific Telephone
1969	CHIEF MOTEL	Pacific Telephone
	NICKEL JAMES F	Pacific Telephone
	VACANT	Pacific Telephone
	DENHAM EDNA	Pacific Telephone
	VACANT	Pacific Telephone
1963	Chief Motel & Apartments G	Pacific Telephone
	Hodges Lloyd B landscape archt G	Pacific Telephone
1957	Chief Motel ga	Pacific Telephone
	Race Lola ga	Pacific Telephone
1952	Chief Motel	Los Angeles Directory Co.
	Slack N G mgr	Los Angeles Directory Co.
1944	AChief Motel	R. L. Polk & Co.
1939	logrefe C R	Los Angeles Directory Co.
	Molte B: E	Los Angeles Directory Co.
	Straley Rella Mrs	Los Angeles Directory Co.
	Thompson E D	Los Angeles Directory Co.
	j 4 Chief Auto Inn	Los Angeles Directory Co.
	Clausing Lolo Mrs	Los Angeles Directory Co.
1935	Clausing Louis o	Los Angeles Directory Co.

<u>Year</u>	<u>Uses</u>	<u>Source</u>
1935	Chief Auto Inn	Los Angeles Directory Co.
1931	Blessting Eleanor music tchr	Los Angeles Directory Co.
	Chief Auto Inn	Los Angeles Directory Co.
	Clausing Louis	Los Angeles Directory Co.
	Shuster L C	Los Angeles Directory Co.

### 3933 LONG BEACH BLVD

<u>Year</u>	<u>Uses</u>	<u>Source</u>
1975	Murello Lucio	Pacific Telephone
	MURELLO LUCIO	Pacific Telephone
1969	VACANT	Pacific Telephone
1963	Lowe Thos D	Pacific Telephone
1957	Jensen Leland L	Pacific Telephone

### 3935 LONG BEACH BLVD

<u>Year</u>	<u>Uses</u>	<u>Source</u>
1975	Barraza Jose	Pacific Telephone
	BARRAZA JOSE	Pacific Telephone
1969	VACANT	Pacific Telephone
1963	Donnelly Judith Mrs	Pacific Telephone
1957	Blew Alice Mrs	Pacific Telephone

### 3937 LONG BEACH BLVD

<u>Year</u>	<u>Uses</u>	<u>Source</u>
2006	NICHOLSON William	Haines Company, Inc.
	NOBLESI	Haines Company, Inc.
1991	New Century Real Estate	Pacific Bell
1985	New Century Real Estate	Pacific Bell
	NEW CENTURY REAL ESTATE	Pacific Bell
1980	DUANES PIANO STUDIO	Pacific Telephone
	Duanes Piano Studio	Pacific Telephone
	Mc Namara Paul E	Pacific Telephone
1969	VACANT	Pacific Telephone
	GRAYDON LOS CERRITOS CLEANERS	Pacific Telephone
	SMITH HOWARD	Pacific Telephone
1963	Los Cerritos Cins G	Pacific Telephone
	Smith Graydon J	Pacific Telephone
	Art Decorating Serv With Oil Paintings int dec	Pacific Telephone
1957	Graydon Cins & Dyers ga	Pacific Telephone

<u>Year</u>	<u>Uses</u>	<u>Source</u>
1952	Thomson Peter	Los Angeles Directory Co.
1931	Webb C L	Los Angeles Directory Co.
	Lee C A	Los Angeles Directory Co.
	Foster F C	Los Angeles Directory Co.
	Curtis J T	Los Angeles Directory Co.
	Curtis J S	Los Angeles Directory Co.
	Bixby Court	Los Angeles Directory Co.

## **Long Beach Blvd**

## 3939 Long Beach Blvd

<u>Year</u>	<u>Uses</u>	<u>Source</u>
2014	HPP CARES	EDR Digital Archive
	HPP CARES	EDR Digital Archive
2010	GOLDEN WIND ZEN CENTER	EDR Digital Archive
	GOLDEN WIND ZEN CENTER	EDR Digital Archive

## **LONG BEACH BLVD**

### 3939 LONG BEACH BLVD

<u>Year</u>	<u>Uses</u>	<u>Source</u>
2006	CENTER	Haines Company, Inc.
	GOLDEN WIND ZEN	Haines Company, Inc.
1991	Vickys Beauty Shop	Pacific Bell
1985	Silver Shear Hair Design	Pacific Bell
	Blades	Pacific Bell
	BLADES	Pacific Bell
	SILVER SHEAR HAIR DESIGN	Pacific Bell
1980	BLADES	Pacific Telephone
	Blades	Pacific Telephone
	Silvershear Hair Design	Pacific Telephone
1975	A & T Beauty Box	Pacific Telephone
	A & T BEAUTY BOX	Pacific Telephone
1969	NANCY & KARENS HAIR FASHIONS	Pacific Telephone
1963	Martin & Louis Hair Stylists	Pacific Telephone
1957	Terrys Beauty Shop ga	Pacific Telephone
1952	Lackey W D chiropractor	Los Angeles Directory Co.

### 3941 LONG BEACH BLVD

<u>Year</u>	<u>Uses</u>	<u>Source</u>
1985	Lackey Wm D Dr DC	Pacific Bell
	LACKEY WM D DR DC	Pacific Bell
1980	Lackey Wm D Dr DC	Pacific Telephone
	LACKEY WM D DR D C	Pacific Telephone
1975	LACKEY WM D DR DC	Pacific Telephone
	Lackey Wm Dr DC	Pacific Telephone
1969	LACKEY WM D CHIROPRACTOR	Pacific Telephone
	LONG BEACH BLVD Contd	Pacific Telephone
1963	Lackey Win D chiropractor G	Pacific Telephone
1957	Lackey Wm D chiro ga	Pacific Telephone

# Long Beach Blvd

## 3945 Long Beach Blvd

<u>Year</u>	<u>Uses</u>	<u>Source</u>
2010	KEYSET SYSTEMS KONTROL INC	EDR Digital Archive
	KEYSET SYSTEMS KONTROL INC	EDR Digital Archive

## **LONG BEACH BLVD**

## 3945 LONG BEACH BLVD

<u>Year</u>	<u>Uses</u>	<u>Source</u>
2006	HOUSTON P	Haines Company, Inc.
	TAM Michael	Haines Company, Inc.
1991	Briseno Cayetano	Pacific Bell
	Izeppi Anna E	Pacific Bell
	Limon Ramon C	Pacific Bell
	Miranda Jaime	Pacific Bell
	Sanchez Martin	Pacific Bell
	Sandoval Marylou	Pacific Bell
1985	HERNANDEZ LUIS	Pacific Bell
	Limon Ramon C	Pacific Bell
	Vega Macristina	Pacific Bell
	LIMON RAMAN C	Pacific Bell
	VEGA MACRISTINA	Pacific Bell
1980	Hernandez Jose	Pacific Telephone
	Limon Aureliano	Pacific Telephone
	Meza Raul	Pacific Telephone

<u>Year</u>	<u>Uses</u>	Source
1980	Sanchez Rogelio	Pacific Telephone
	MEZA RAUL	Pacific Telephone
1975	Austria Perpetua	Pacific Telephone
	Bautista Armida	Pacific Telephone
	Hernandez Jose	Pacific Telephone
	Hintz Melvin H	Pacific Telephone
	Sanchez Juan	Pacific Telephone
	Valenzuela V	Pacific Telephone
	AUSTRIA PERPETUA	Pacific Telephone
	BAUTISTA ARMIDA	Pacific Telephone
	HERNANDEZ JOSE	Pacific Telephone
	HINTZ MELVIN H	Pacific Telephone
1969	APARTMENTS	Pacific Telephone
	VACANT	Pacific Telephone
	JOHNSON MELVIN B	Pacific Telephone
	HINTZ MELVIN H	Pacific Telephone
	VACANT	Pacific Telephone
	DIONNE EOW A	Pacific Telephone
	VACANT	Pacific Telephone
	VACANT	Pacific Telephone
	8 VACANT	Pacific Telephone
	STUBBLEFIELD GEO E	Pacific Telephone
	VACANT	Pacific Telephone
	DEONNE RAY	Pacific Telephone
	VACANT	Pacific Telephone
	JUAREZ FRANK	Pacific Telephone
	ANDERSON JACK	Pacific Telephone
	DEGRAFFENREID HOBSON	Pacific Telephone
	DICIOCCO TONY	Pacific Telephone
1963	Stephens Harold	Pacific Telephone
	Terrazas Sybil Mrs	Pacific Telephone
	Peterson David	Pacific Telephone
	Proeton Jim	Pacific Telephone
	Story Douglas	Pacific Telephone
	a Nelson John	Pacific Telephone
	b Smith Glenn	Pacific Telephone
	c Jandahl C R	Pacific Telephone
	d Norton Chas H	Pacific Telephone

<u>Year</u>	<u>Uses</u>	<u>Source</u>
1963	e Scott Howard	Pacific Telephone
	f Hintz Melvine	Pacific Telephone
	g Shannon John	Pacific Telephone
	Innerst Cora E Mrs B G	Pacific Telephone
	Philo Frank G phys G	Pacific Telephone
	Apartments	Pacific Telephone
	Helms Jack W N	Pacific Telephone
	Woods Michl	Pacific Telephone
	Hadley Rose Mrs	Pacific Telephone
	Dionne Eddie	Pacific Telephone
	Vacant	Pacific Telephone
	Uhl Don	Pacific Telephone
	Kendall Ruth Mrs	Pacific Telephone
1957	La Linda Motel	Pacific Telephone
1952	La Linda Motel	Los Angeles Directory Co.
	Warren B W	Los Angeles Directory Co.
1939	Modern Auto Court	Los Angeles Directory Co.
	Duensing I M	Los Angeles Directory Co.

### 3948 LONG BEACH BLVD

<u>Year</u>	<u>Uses</u>	<u>Source</u>
1980	Hugoboom Mary A	Pacific Telephone
	HUGOBOOM MARY A	Pacific Telephone
1975	INNERST H L	Pacific Telephone
	Innerst H L	Pacific Telephone
1969	INNERST CORA E MRS	Pacific Telephone
1957	Innerst Howard L ga	Pacific Telephone
1952	Innerst Hi R	Los Angeles Directory Co.
1944	Innerst H L	R. L. Polk & Co.
1939	St Innerst B L	Los Angeles Directory Co.
1935	Innerst H L o	Los Angeles Directory Co.
1931	Innerst H L o	Los Angeles Directory Co.

## **Long Beach Blvd**

## 3949 Long Beach Blvd

<u>Year</u>	<u>Uses</u>	<u>Source</u>
2014	SALON SOL	EDR Digital Archive
	SALON SOL	EDR Digital Archive

<u>Year</u> <u>Uses</u>	<u>Source</u>
-------------------------	---------------

2010 SALON SOL EDR Digital Archive SALON SOL EDR Digital Archive

## **LONG BEACH BLVD**

### 3949 LONG BEACH BLVD

<u>Year</u>	<u>Uses</u>	<u>Source</u>
2006	SALON SOL	Haines Company, Inc.
1985	Cooks Quick Print	Pacific Bell
	COOKS QUICK PRINT	Pacific Bell
1980	Ernies Shoe Repair	Pacific Telephone
1975	Ernies Shoe Repair	Pacific Telephone
	ERNIE S SHOE REPAIR	Pacific Telephone
1969	ERNIES SHOP REPAIR & DRY CLEANERS	Pacific Telephone
1957	Marshall pi inter	Pacific Telephone
	sects	Pacific Telephone
	Philo Frank G phys ga	Pacific Telephone
1952	Petitfils R Q phys	Los Angeles Directory Co.

## **Long Beach Blvd**

## 3950 Long Beach Blvd

<u>Year</u>	<u>Uses</u>	<u>Source</u>
2014	ETERNITY PROPERTIES LLC	EDR Digital Archive
	FAITH CHRISTIAN ACADEMY SOU	EDR Digital Archive
	CAMBRIDGE CONSORTIUM LLC	EDR Digital Archive
	HAIR LOSS TREATMENT CENTER	EDR Digital Archive
	MED ART	EDR Digital Archive
	NEXUS	EDR Digital Archive
	ACPR INC	EDR Digital Archive
	BAYER WISHMAM & LEOTTA	EDR Digital Archive
	MULACH BRENNER EYE CENTER	EDR Digital Archive
	MULACH BRENNER EYE CENTER	EDR Digital Archive
	ETERNITY PROPERTIES LLC	EDR Digital Archive
	MED ART	EDR Digital Archive
	HAIR LOSS TREATMENT CENTER	EDR Digital Archive
	FAITH CHRISTIAN ACADEMY SOU	EDR Digital Archive
	CAMBRIDGE CONSORTIUM LLC	EDR Digital Archive
	BAYER WISHMAM & LEOTTA	EDR Digital Archive

<u>Year</u>	<u>Uses</u>	<u>Source</u>
2014	ACPR INC	EDR Digital Archive
	NEXUS	EDR Digital Archive
2010	FIRST CHOICE ADMINISTRATOR	EDR Digital Archive
	A & B CUSTOM DESIGNS INC	EDR Digital Archive
	CPAC ARCHITECTS INC	EDR Digital Archive
	FAITH CHRISTIAN ACADEMY SOU	EDR Digital Archive
	LAW OFFICES OF JACKSON JACK	EDR Digital Archive
	BAYER WISHMAM & LEOTTA	EDR Digital Archive
	HAIR LOSS TREATMENT CENTER	EDR Digital Archive
	TAMMY BURRELL OPTOMETRY DR	EDR Digital Archive
	PREMIUM HOME HEALTH INC	EDR Digital Archive
	ELEMENTARY INSURANCE BROKERS	EDR Digital Archive
	MEDICAL SERVICING COMPANY	EDR Digital Archive
	FU SU MEN INC	EDR Digital Archive
	SO CALIF PERFERED PHYSICIANS M	EDR Digital Archive
	MULACH BRENNER EYE CENTER	EDR Digital Archive
	CAMBRIDGE CONSORTIUM LLC	EDR Digital Archive
	VERVE 8 MEDIA	EDR Digital Archive
	MULACH BRENNER EYE CENTER	EDR Digital Archive
	TAMMY BURRELL OPTOMETRY DR	EDR Digital Archive
	SO CALIF PERFERED PHYSICIANS M	EDR Digital Archive
	FAITH CHRISTIAN ACADEMY SOU	EDR Digital Archive
	BAYER WISHMAM & LEOTTA	EDR Digital Archive
	LAW OFFICES OF JACKSON JACK	EDR Digital Archive
	CAMBRIDGE CONSORTIUM LLC	EDR Digital Archive
	A & B CUSTOM DESIGNS INC	EDR Digital Archive
	FIRST CHOICE ADMINISTRATOR	EDR Digital Archive
	CPAC ARCHITECTS INC	EDR Digital Archive
	HAIR LOSS TREATMENT CENTER	EDR Digital Archive
	PREMIUM HOME HEALTH INC	EDR Digital Archive
	FU SU MEN INC	EDR Digital Archive
	ELEMENTARY INSURANCE BROKERS	EDR Digital Archive
	MEDICAL SERVICING COMPANY	EDR Digital Archive
	VERVE 8 MEDIA	EDR Digital Archive

## **LONG BEACH BLVD**

### 3950 LONG BEACH BLVD

<u>Year</u>	<u>Uses</u>	<u>Source</u>
2006	WELLS FARGO	Haines Company, Inc.
	PRFRD PHYSCNS	Haines Company, Inc.
	CENTER SOUTHRN CA	Haines Company, Inc.
	VOCATIONAL	Haines Company, Inc.
	INC SOUTH BAY	Haines Company, Inc.
	HEALTH SYSTEMS	Haines Company, Inc.
	MD SANTA RITA	Haines Company, Inc.
	BROKERS INC FIRST CHOICE	Haines Company, Inc.
	HOME MORTGAGE	Haines Company, Inc.
	BUILDING BANKRUPTCY	Haines Company, Inc.
	OFFICE BRENNER M MD	Haines Company, Inc.
	TECHNOLOGIES DANABRUCELAW	Haines Company, Inc.
	OFFICE DARROW STEPHEN	Haines Company, Inc.
	ELEMENTARY INS	Haines Company, Inc.
	ADMINISTRATRS INC HAIR LOSS TRTMNT	Haines Company, Inc.
	CT JOSEPH MULACH	Haines Company, Inc.
	EYE KUSHNER FR	Haines Company, Inc.
	MACY J WINTHROP	Haines Company, Inc.
	MDFACS MICHELIS MARY K	Haines Company, Inc.
1991	Fitzpatrick Josephine A atty	Pacific Bell
	Med Art Media Inc	Pacific Bell
	Norwest Mortgage Inc	Pacific Bell
	West Coast Polymers Inc	Pacific Bell
2050 I ON	C BEACH BLVD	

#### 3959 LONG BEACH BLVD

<u>Year</u>	<u>Uses</u>	<u>Source</u>
1991	Bowers Companies	Pacific Bell

## **Long Beach Blvd**

## 4000 Long Beach Blvd

<u>Year</u>	<u>Uses</u>	<u>Source</u>
2014	S M H COMMUNICATIONS	EDR Digital Archive
	SMH COMMUNICATIONS NETWOR	EDR Digital Archive
	FALLBROOK MORTGAGE CORP	EDR Digital Archive

<u>Year</u>	<u>Uses</u>	Source
2014	PAMCOR INCORPORATED	EDR Digital Archive
	PAN PACIFIC GOLD INC	EDR Digital Archive
	CEDAR GROVE HOMES ASSOCIATION	EDR Digital Archive
	CONSUMER CREDIT COUNSELING SVC	EDR Digital Archive
	LAWSON S ATMATED BUS SOLUTIONS	EDR Digital Archive
	EMPOWERMENT GROUP INC	EDR Digital Archive
	SONG PILGRIMAGE TOURS	EDR Digital Archive
	SSA MARINE INC	EDR Digital Archive
	GRAPHITECH SOFTWARE SOLUTIONS	EDR Digital Archive
	LAWSON AUTOMATED BUS SOLUTIONS	EDR Digital Archive
	LEFT FOOT SOFTWARE LLC	EDR Digital Archive
	RENTAL SOLUTIONS SOFTWARE	EDR Digital Archive
	JPS ENTERPRISES INC	EDR Digital Archive
	TECH SOLUTIONS	EDR Digital Archive
	DON MITCHELL ASSOCIATES	EDR Digital Archive
	ENDOIL INC	EDR Digital Archive
	WORD ENCRGEMENT MINISTRIES INC	EDR Digital Archive
	TRENTS TRUCKING & DELIVERY SE	EDR Digital Archive
	IBT TRAVEL INC	EDR Digital Archive
	SHINEX FLOORS INC	EDR Digital Archive
	RATED ATHLETICS INC	EDR Digital Archive
	PYROCOP INC	EDR Digital Archive
	HILL ROBERT	EDR Digital Archive
	DOUGLAS MOIR - HYPNOTHERAPY	EDR Digital Archive
	GREEN AVE BNGLOWS HMWNERS ASSN	EDR Digital Archive
	AMERICA CARENET	EDR Digital Archive
	LIFE FAITH CHRISTIAN COMM FEL	EDR Digital Archive
	INFINITE INSUR FINCL SVCS INC	EDR Digital Archive
	ATLANTIC & PACIFIC REAL ESTATE	EDR Digital Archive
	DR IBRAHEEM	EDR Digital Archive
	COUNTRYSIDE MORTGAGE	EDR Digital Archive
	J J REAL ESTATE ENTE	EDR Digital Archive
	INTEGRITY REAL ESTATE & FIN	EDR Digital Archive
	WEST COAST HOME BUYERS AJ LLC	EDR Digital Archive
	MILLENNIUM REAL ESTATE & FINCL	EDR Digital Archive
	FORMAN ASSOCIATES INC	EDR Digital Archive
	CENTURY 21 REAL ESTATE LLC	EDR Digital Archive

<u>Year</u>	<u>Uses</u>	<u>Source</u>
2014	COASTLINE REHABILITATION GROUP	EDR Digital Archive
	RENEW INTEGRATED PROGRAM 2	EDR Digital Archive
	RENEW BEHAVIORAL HEALTH INC	EDR Digital Archive
	ACCENT HOME CARE	EDR Digital Archive
	ERNST & HAAS MANAGEMENT CO INC	EDR Digital Archive
	STARGATE DEVELOPMENT CORP	EDR Digital Archive
	DAG DIVERSIFIED HOLDINGS INC	EDR Digital Archive
	AR CAPITAL INC	EDR Digital Archive
	PEREZ CLEANING AND RESTORATION	EDR Digital Archive
	PEOPLES SOLTIONS HLTHCRE STFFI	EDR Digital Archive
	BENSTAR PROFESSIONAL STAFFING	EDR Digital Archive
	MITCHELL INTERNATIONAL INC	EDR Digital Archive
	QUALITY LGSTICS OTSOURCING LLC	EDR Digital Archive
	LAW OFFICES OF JOSE MEDINA	EDR Digital Archive
	ATLANTIC & PACIFIC REAL ESTATE	EDR Digital Archive
	INFINITE INSUR FINCL SVCS INC	EDR Digital Archive
	FALLBROOK MORTGAGE CORP	EDR Digital Archive
	PAN PACIFIC GOLD INC	EDR Digital Archive
	PAMCOR INCORPORATED	EDR Digital Archive
	CEDAR GROVE HOMES ASSOCIATION	EDR Digital Archive
	S M H COMMUNICATIONS	EDR Digital Archive
	SMH COMMUNICATIONS NETWOR	EDR Digital Archive
	EMPOWERMENT GROUP INC	EDR Digital Archive
	CONSUMER CREDIT COUNSELING SVC	EDR Digital Archive
	SSA MARINE INC	EDR Digital Archive
	GRAPHITECH SOFTWARE SOLUTIONS	EDR Digital Archive
	LAWSON S ATMATED BUS SOLUTIONS	EDR Digital Archive
	PYROCOP INC	EDR Digital Archive
	HILL ROBERT	EDR Digital Archive
	SHINEX FLOORS INC	EDR Digital Archive
	RATED ATHLETICS INC	EDR Digital Archive
	DOUGLAS MOIR - HYPNOTHERAPY	EDR Digital Archive
	GREEN AVE BNGLOWS HMWNERS ASSN	EDR Digital Archive
	AMERICA CARENET	EDR Digital Archive
	LIFE FAITH CHRISTIAN COMM FEL	EDR Digital Archive
	IBT TRAVEL INC	EDR Digital Archive
	TRENTS TRUCKING & DELIVERY SE	EDR Digital Archive

<u>Year</u>	<u>Uses</u>	<u>Source</u>
2014	SONG PILGRIMAGE TOURS	EDR Digital Archive
	DON MITCHELL ASSOCIATES	EDR Digital Archive
	ENDOIL INC	EDR Digital Archive
	WORD ENCRGEMENT MINISTRIES INC	EDR Digital Archive
	LAWSON AUTOMATED BUS SOLUTIONS	EDR Digital Archive
	LEFT FOOT SOFTWARE LLC	EDR Digital Archive
	RENTAL SOLUTIONS SOFTWARE	EDR Digital Archive
	JPS ENTERPRISES INC	EDR Digital Archive
	TECH SOLUTIONS	EDR Digital Archive
	COUNTRYSIDE MORTGAGE	EDR Digital Archive
	J J REAL ESTATE ENTE	EDR Digital Archive
	INTEGRITY REAL ESTATE & FIN	EDR Digital Archive
	WEST COAST HOME BUYERS AJ LLC	EDR Digital Archive
	MILLENNIUM REAL ESTATE & FINCL	EDR Digital Archive
	FORMAN ASSOCIATES INC	EDR Digital Archive
	CENTURY 21 REAL ESTATE LLC	EDR Digital Archive
	ACCENT HOME CARE	EDR Digital Archive
	DR IBRAHEEM	EDR Digital Archive
	COASTLINE REHABILITATION GROUP	EDR Digital Archive
	RENEW INTEGRATED PROGRAM 2	EDR Digital Archive
	RENEW BEHAVIORAL HEALTH INC	EDR Digital Archive
	PEOPLES SOLTIONS HLTHCRE STFFI	EDR Digital Archive
	BENSTAR PROFESSIONAL STAFFING	EDR Digital Archive
	MITCHELL INTERNATIONAL INC	EDR Digital Archive
	QUALITY LGSTICS OTSOURCING LLC	EDR Digital Archive
	LAW OFFICES OF JOSE MEDINA	EDR Digital Archive
	DAG DIVERSIFIED HOLDINGS INC	EDR Digital Archive
	ERNST & HAAS MANAGEMENT CO INC	EDR Digital Archive
	STARGATE DEVELOPMENT CORP	EDR Digital Archive
	AR CAPITAL INC	EDR Digital Archive
	PEREZ CLEANING AND RESTORATION	EDR Digital Archive
2010	PEREZ CLEANING AND RESTORATION	EDR Digital Archive
	DAG DIVERSIFIED HOLDINGS INC	EDR Digital Archive
	WALL STREET HOLDINGS	EDR Digital Archive
	STARGATE DEVELOPMENT CORP	EDR Digital Archive
	ERNST & HAAS MANAGEMENT CO INC	EDR Digital Archive
	ALPHA INVESTMENT	EDR Digital Archive
	AR CAPITAL INC	EDR Digital Archive

<u>Year</u>	<u>Uses</u>	<u>Source</u>
2010	HOBBS REALTY & INVESTMENT	EDR Digital Archive
	WEST COAST VENTURES INC	EDR Digital Archive
	LAW OFFICES OF JOSE MEDINA	EDR Digital Archive
	POSITIVE VISION	EDR Digital Archive
	ARON STARK ATTORNEY AT LAW	EDR Digital Archive
	AHART KEN J	EDR Digital Archive
	LIFE FAITH CHRISTIAN COMM FEL	EDR Digital Archive
	MITCHELL INTERNATIONAL INC	EDR Digital Archive
	BENSTAR PROFESSIONAL STAFFING	EDR Digital Archive
	ACCENT HOME CARE	EDR Digital Archive
	PSYCHSHIELD INC	EDR Digital Archive
	SUTTON WILEY PHD LLC	EDR Digital Archive
	RENEW INTEGRATED PROGRAM 2	EDR Digital Archive
	PACIFIC CENTER FOR WELLNESS	EDR Digital Archive
	COASTLINE REHABILITATION GROUP	EDR Digital Archive
	DR IBRAHEEM	EDR Digital Archive
	LAWSON S ATMATED BUS SOLUTIONS	EDR Digital Archive
	LEE MAYFIELD	EDR Digital Archive
	ENDOIL INC	EDR Digital Archive
	EMBRACING LATINA LEADERSHIP	EDR Digital Archive
	ONE STOP SETTLE INC	EDR Digital Archive
	AMERICA CARENET	EDR Digital Archive
	COUNTRYSIDE MORTGAGE	EDR Digital Archive
	RAYHILL REAL ESTATE & FUNDING	EDR Digital Archive
	J J REAL ESTATE ENTE	EDR Digital Archive
	INTEGRITY REAL ESTATE & FIN	EDR Digital Archive
	REAL ESTATE BY GRAVES	EDR Digital Archive
	MILLENNIUM REAL ESTATE & FINCL	EDR Digital Archive
	FORMAN ASSOCIATES INC	EDR Digital Archive
	RENTAL SOLUTIONS SOFTWARE	EDR Digital Archive
	ADVERTRAILER SYSTEMS	EDR Digital Archive
	LAWSON AUTOMATED BUS SOLUTIONS	EDR Digital Archive
	TRENTS TRUCKING & DELIVERY SE	EDR Digital Archive
	SONG PILGRIMAGE TOURS	EDR Digital Archive
	ISRAEL VISION TOURS	EDR Digital Archive
	SSA MARINE INC	EDR Digital Archive
	EMPOWERMENT GROUP INC	EDR Digital Archive
	IBT TRAVEL INC	EDR Digital Archive

<u>Year</u>	<u>Uses</u>	<u>Source</u>
2010	CONSUMER CREDIT COUNSELING SVC	EDR Digital Archive
	DAYBREAK COUNSELING SERVICE	EDR Digital Archive
	GRAPHITECH SOFTWARE SOLUTIONS	EDR Digital Archive
	TALIN TIRE INC	EDR Digital Archive
	SMH COMMUNICATIONS NETWOR	EDR Digital Archive
	PAN PACIFIC GOLD INC	EDR Digital Archive
	PAMCOR INCORPORATED	EDR Digital Archive
	CEDAR GROVE HOMES ASSOCIATION	EDR Digital Archive
	ACE HOME HEALTH	EDR Digital Archive
	MYRIADS FUNDING CORPORATION	EDR Digital Archive
	ENOVA WORLD WIDE LLC	EDR Digital Archive
	POPES COMPLETE	EDR Digital Archive
	BEST QUALITY DISTRIBUTORS INC	EDR Digital Archive
	ACE INDUSTRIAL SUPPLY	EDR Digital Archive
	TONY YEPEZ INVESTMENTS	EDR Digital Archive
	FLOWERS INVESTMENT GROUP LLC	EDR Digital Archive
	INFINITE INSUR FINCL SVCS INC	EDR Digital Archive
	WEST COAST HOME BUYERS	EDR Digital Archive
	CENTURY 21 REAL ESTATE CORP	EDR Digital Archive
	WAIDER MARVIN D	EDR Digital Archive
	BRS REAL ESTATE	EDR Digital Archive
	ATLANTIC & PACIFIC REAL ESTATE	EDR Digital Archive
	FALLBROOK MORTGAGE CORP	EDR Digital Archive
	S M H COMMUNICATIONS	EDR Digital Archive
	LAW OFFICES OF JOSE MEDINA	EDR Digital Archive
	POSITIVE VISION	EDR Digital Archive
	MITCHELL INTERNATIONAL INC	EDR Digital Archive
	BENSTAR PROFESSIONAL STAFFING	EDR Digital Archive
	PEREZ CLEANING AND RESTORATION	EDR Digital Archive
	ALPHA INVESTMENT	EDR Digital Archive
	AR CAPITAL INC	EDR Digital Archive
	HOBBS REALTY & INVESTMENT	EDR Digital Archive
	WEST COAST VENTURES INC	EDR Digital Archive
	DAG DIVERSIFIED HOLDINGS INC	EDR Digital Archive
	WALL STREET HOLDINGS	EDR Digital Archive
	STARGATE DEVELOPMENT CORP	EDR Digital Archive
	ERNST & HAAS MANAGEMENT CO INC	EDR Digital Archive
	LAWSON S ATMATED BUS SOLUTIONS	EDR Digital Archive

<u>Year</u>	<u>Uses</u>	<u>Source</u>
2010	LEE MAYFIELD	EDR Digital Archive
	ENDOIL INC	EDR Digital Archive
	AMERICA CARENET	EDR Digital Archive
	ONE STOP SETTLE INC	EDR Digital Archive
	EMBRACING LATINA LEADERSHIP	EDR Digital Archive
	ACCENT HOME CARE	EDR Digital Archive
	PSYCHSHIELD INC	EDR Digital Archive
	SUTTON WILEY PHD LLC	EDR Digital Archive
	RENEW INTEGRATED PROGRAM 2	EDR Digital Archive
	COASTLINE REHABILITATION GROUP	EDR Digital Archive
	COUNTRYSIDE MORTGAGE	EDR Digital Archive
	RAYHILL REAL ESTATE & FUNDING	EDR Digital Archive
	J J REAL ESTATE ENTE	EDR Digital Archive
	INTEGRITY REAL ESTATE & FIN	EDR Digital Archive
	REAL ESTATE BY GRAVES	EDR Digital Archive
	MILLENNIUM REAL ESTATE & FINCL	EDR Digital Archive
	FORMAN ASSOCIATES INC	EDR Digital Archive
	PACIFIC CENTER FOR WELLNESS	EDR Digital Archive
	DR IBRAHEEM	EDR Digital Archive
	BRS REAL ESTATE	EDR Digital Archive
	ATLANTIC & PACIFIC REAL ESTATE	EDR Digital Archive
	WEST COAST HOME BUYERS	EDR Digital Archive
	CENTURY 21 REAL ESTATE CORP	EDR Digital Archive
	INFINITE INSUR FINCL SVCS INC	EDR Digital Archive
	WAIDER MARVIN D	EDR Digital Archive
	ENOVA WORLD WIDE LLC	EDR Digital Archive
	POPES COMPLETE	EDR Digital Archive
	BEST QUALITY DISTRIBUTORS INC	EDR Digital Archive
	ACE INDUSTRIAL SUPPLY	EDR Digital Archive
	MYRIADS FUNDING CORPORATION	EDR Digital Archive
	TONY YEPEZ INVESTMENTS	EDR Digital Archive
	FLOWERS INVESTMENT GROUP LLC	EDR Digital Archive
	LIFE FAITH CHRISTIAN COMM FEL	EDR Digital Archive
	ARON STARK ATTORNEY AT LAW	EDR Digital Archive
	AHART KEN J	EDR Digital Archive
	SONG PILGRIMAGE TOURS	EDR Digital Archive
	ISRAEL VISION TOURS	EDR Digital Archive
	TRENTS TRUCKING & DELIVERY SE	EDR Digital Archive

<u>Year</u>	<u>Uses</u>	Source
2010	RENTAL SOLUTIONS SOFTWARE	EDR Digital Archive
	ADVERTRAILER SYSTEMS	EDR Digital Archive
	LAWSON AUTOMATED BUS SOLUTIONS	EDR Digital Archive
	GRAPHITECH SOFTWARE SOLUTIONS	EDR Digital Archive
	SSA MARINE INC	EDR Digital Archive
	IBT TRAVEL INC	EDR Digital Archive
	EMPOWERMENT GROUP INC	EDR Digital Archive
	CONSUMER CREDIT COUNSELING SVC	EDR Digital Archive
	DAYBREAK COUNSELING SERVICE	EDR Digital Archive
	CEDAR GROVE HOMES ASSOCIATION	EDR Digital Archive
	ACE HOME HEALTH	EDR Digital Archive
	PAN PACIFIC GOLD INC	EDR Digital Archive
	PAMCOR INCORPORATED	EDR Digital Archive
	TALIN TIRE INC	EDR Digital Archive
	S M H COMMUNICATIONS	EDR Digital Archive
	FALLBROOK MORTGAGE CORP	EDR Digital Archive
	SMH COMMUNICATIONS NETWOR	EDR Digital Archive

## **LONG BEACH BLVD**

### 4000 LONG BEACH BLVD

<u>Year</u>	<u>Uses</u>	<u>Source</u>
2006	MORTGAGE DEATHERAGE	Haines Company, Inc.
	ATTORNEY AT LAW DONMITCHELL&	Haines Company, Inc.
	ASSOCIATES EMMANUELLE	Haines Company, Inc.
	MORTGAGE EMPOWERMENT	Haines Company, Inc.
	GROUP INC THE ERNST& HAAS	Haines Company, Inc.
	ESQUIRE REALTY	Haines Company, Inc.
	EYEDESIGN	Haines Company, Inc.
	FALLBROOK	Haines Company, Inc.
	MORTGAGE CORP	Haines Company, Inc.
	FOOTHILL	Haines Company, Inc.
	REHABILITATION FRUITION	Haines Company, Inc.
	FINANCIAL GALA	Haines Company, Inc.
	ENTERTAINMENT	Haines Company, Inc.
	INC GRIFFITH SUE PSY	Haines Company, Inc.
	MFCC HAASELAINE	Haines Company, Inc.
	HOBBS REALTY	Haines Company, Inc.

<u>Year</u>	<u>Uses</u>	<u>Source</u>
2006	AND INVESTMENT INTEGRITY	Haines Company, Inc.
	Bus INESS	Haines Company, Inc.
	SOLUTION INTEGRITY REAL	Haines Company, Inc.
	ESTSTE&FINANCE INTL LOGISTICS	Haines Company, Inc.
	KENYAN ASCTN	Haines Company, Inc.
	EMER FUND KNOXJEANNE&	Haines Company, Inc.
	PSYCOTHERAPY LACH OF CHRIST	Haines Company, Inc.
	SOUTH REGION LAW OFFICE OF	Haines Company, Inc.
	DEATHERAGE LAWSONS	Haines Company, Inc.
	AUTOMATED BUS	Haines Company, Inc.
	SLTNS MEDIA MORTGAGE	Haines Company, Inc.
	METRO MYRIAD	Haines Company, Inc.
	HOME LOANS MGA &ASSOCIATES	Haines Company, Inc.
	MILLENNIUM REAL	Haines Company, Inc.
	ESTATE&FNCL MYRIADS FUNDING	Haines Company, Inc.
	CORP PAMCOR	Haines Company, Inc.
	PAMCOR INC	Haines Company, Inc.
	POSITIVE VISIONS	Haines Company, Inc.
	SERVICE CNTR PRINCIPAL	Haines Company, Inc.
	PLANNING SERVICE	Haines Company, Inc.
	INC REAL ESTATES BY	Haines Company, Inc.
	GRAVES&ASSOCT RENEW	Haines Company, Inc.
	INTERGRATED	Haines Company, Inc.
	PRGRM 2 INC RENTALSLTN	Haines Company, Inc.
	SOFTWRE SHARI MARIA H	Haines Company, Inc.
	HR TRVL NOTRY SHORELINE REAL	Haines Company, Inc.
	ESTATE&FNCL SHROTMAN P FNCL	Haines Company, Inc.
	PLN SMH	Haines Company, Inc.
	COMMUNICATIONS STAR CARE HOME	Haines Company, Inc.
	HEALTH INC STARGATE	Haines Company, Inc.
	DEVELOPMENT	Haines Company, Inc.
	CORP SUITTONWILEYO	Haines Company, Inc.
	PHD TESTED BY FIRE	Haines Company, Inc.
	THRIVENT FNCL	Haines Company, Inc.
	FOR LUTHERANS TRAVELPLACETHE	Haines Company, Inc.
	WALL STREET	Haines Company, Inc.
	HOLDINGS WALLSTREET	Haines Company, Inc.
	HOLDINGS LLC WOODWARD	Haines Company, Inc.

<u>Year</u>	<u>Uses</u>	Source
2006	ADRIAN ATTY	Haines Company, Inc.
	ASIAN AMERICAN	Haines Company, Inc.
	AUTOMTD	Haines Company, Inc.
	Bus INESS	Haines Company, Inc.
	SOLUTIONS INC + BENSTAR	Haines Company, Inc.
	PROFESSIONAL	Haines Company, Inc.
	STAFFING BIXBY KNLLS	Haines Company, Inc.
	BOOKKEEPING BROWN PHYLLIS	Haines Company, Inc.
	ATTORNEY AT LAW CENTURY 21 REAL	Haines Company, Inc.
	ESTATE CONSMRCRDT	Haines Company, Inc.
	COUNSLNGSERV COUNTRYSIDE	Haines Company, Inc.
	BUILDING 1ST CALL REGISTRY	Haines Company, Inc.
	1ST FINANCIAL	Haines Company, Inc.
	SERVICES INC ACCENTHOME	Haines Company, Inc.
	CARE ACCESSHOME	Haines Company, Inc.
	CARE ACE HOME HEALTH	Haines Company, Inc.
	ADVERTRAILER	Haines Company, Inc.
	SYSTEMS	Haines Company, Inc.
	AHART KEN JATTY 562 98 B 1665	Haines Company, Inc.
	AMERICA CARE NET	Haines Company, Inc.
1991	Hatten Teresa A Certified Public Accountant	Pacific Bell
	Kano Design Group	Pacific Bell
	Langston Financial Group	Pacific Bell
	Liddi Diane P CPA	Pacific Bell
	Lindseys Janitorial Service	Pacific Bell
	Principal Planning Service	Pacific Bell
	Sevarg Financial Services And Investments	Pacific Bell
	Sevedge L Long Beach	Pacific Bell
	Shrotman Phillip Q	Pacific Bell
	SHORTMAN PHILLIP Q FINANCIAL PLANNING	Pacific Bell
	South Coast Title Co	Pacific Bell
	T & T INSURANCE AGENCY	Pacific Bell
	Wall Street Realty	Pacific Bell
	Williams & Ribb	Pacific Bell
	Ainbinder & Blatt Inc attys	Pacific Bell
	Approved Vocational Evaluators	Pacific Bell
	Bixby Knolls Bookkeeping	Pacific Bell

<u>Year</u>	<u>Uses</u>	<u>Source</u>
1991	D P Nicoli Inc	Pacific Bell
	Diatec Polymers	Pacific Bell
	Faile Wendell W A Professional Law Corp	Pacific Bell
	Farwest Advertising	Pacific Bell
	FARWEST SAVINGS	Pacific Bell
	Fidelity Financial	Pacific Bell
	Financial Recruitors	Pacific Bell
	Grayson Martin L atty	Pacific Bell
1985	HISAKOS MASSAGE	Pacific Bell
	LONG BEACH ATHLETIC CLUB	Pacific Bell
	Hisakos Massage	Pacific Bell
	Long Beach Athletic Club	Pacific Bell
1980	Hisakos Massage	Pacific Telephone
	Long Beach Athletic Club	Pacific Telephone
	HISAKOS MASSAGE	Pacific Telephone
	LONG BEACH ATHLETIC CLUB	Pacific Telephone
1975	LONG BEACH ATHLETIC CLUB	Pacific Telephone
	Long Beach Athletic Club	Pacific Telephone

### **4001 LONG BEACH BLVD**

<u>Year</u>	<u>Uses</u>	<u>Source</u>
2006	FOR THE CHILD	Haines Company, Inc.
1991	Long Beach	Pacific Bell
1957	Durham Realty ga	Pacific Telephone

## 4004 LONG BEACH BLVD

<u>Year</u>	<u>Uses</u>	<u>Source</u>
1963	Metro ins Agcy G	Pacific Telephone
	Metro Realty Co G	Pacific Telephone
1957	Metro Ins Co ga	Pacific Telephone
	Metro Realty Co ga	Pacific Telephone

## 4005 LONG BEACH BLVD

<u>Year</u>	<u>Uses</u>	<u>Source</u>
1985	KALTY & SALIOS SALES	Pacific Bell
	Kalty & Salios Sales	Pacific Bell
1980	Three D Department Inc	Pacific Telephone
1975	KELLEY BLUE BOOK	Pacific Telephone
	KELLEY BLUE BOOK	Pacific Telephone

<u>Year</u>	<u>Uses</u>	<u>Source</u>
1971	PACIFIC MUTUAL LIFE INSURANCE COMPANY Agencies Corona Del Mar Thompson Agency	Pacific Telephone
	Long Beach Puchalski Agency	Pacific Telephone
1969	BAUM & HUBBARD INSURANCE	Pacific Telephone
	PACIFIC MUTUAL LIFE INSURANCE CO	Pacific Telephone
1967	Long Beach Daisey Agency	Pacific Telephone
	PACIFIC MUTUAL LIFE INSURANCE COMPANY Agencies	Pacific Telephone
1963	Baum & Hubbard Insurance	Pacific Telephone
	Pac Mut Life Ins Co GA	Pacific Telephone
1962	PACIFIC MUTUAL LIFE INSURANCE CO Home Ofc	Pacific Telephone
	Hawkins Walter J Genl Agcy	Pacific Telephone
1957	Boone Danl M ins ga	Pacific Telephone
1952	Smith F S	Los Angeles Directory Co.

### 4008 LONG BEACH BLVD

<u>Year</u>	<u>Uses</u>	<u>Source</u>
1975	AMERICAN BUSINESS SERVICE	Pacific Telephone
	AMERICAN BUSINESS SERVICE	Pacific Telephone
1969	AMERICAN BUSINESS SERVICE LETTER SHOP	Pacific Telephone
1963	Cal Physicians Serv Blue Shield G	Pacific Telephone
1957	Cal Phys Serv Blue Shield ga	Pacific Telephone

## **Long Beach Blvd**

### 4010 Long Beach Blvd

<u>Year</u>	<u>Uses</u>	<u>Source</u>
2010	CANNA COOPERATIVE LONG BCH INC	EDR Digital Archive
	CCLB	EDR Digital Archive
	CANNA COOPERATIVE LONG BCH INC	EDR Digital Archive
	CCLB	EDR Digital Archive

## **LONG BEACH BLVD**

### 4010 LONG BEACH BLVD

<u>Year</u>	<u>Uses</u>	<u>Source</u>
2006	DIOSA THE SALON	Haines Company, Inc.
1991	Advanced Data Systems Inc	Pacific Bell

<u>Year</u>	<u>Uses</u>	<u>Source</u>
1990	ADVANCED DATA SYSTEMS INC LONG BEACH	Pacific Bell
1986	ADVANCED DATA SYSTEMS INC LONG BEACH	Pacific Bell
1985	Christy Jas & Carole	Pacific Bell
	Advanced Data Systems Inc	Pacific Bell
	CHRISTY JAS & CAROLE	Pacific Bell
1981	ADVANCED DATA SYSTEMS INC LONG BEACH	Pacific Telephone
1980	CHRISTY JAS & CAROLE	Pacific Telephone
	ADVANCED DATA SYSTEMS INC	Pacific Telephone
	Christy Jas & Carole	Pacific Telephone
	Advanced Data Systems Inc	Pacific Telephone
1975	Tullys Antiques	Pacific Telephone
1969	TULLY WM L	Pacific Telephone
	TULLYS ANTIQUES	Pacific Telephone
1963	Tully Wm L	Pacific Telephone
	Tullys Antiques G	Pacific Telephone
1957	Tully Wm L ga	Pacific Telephone
	Tullys Antiques ga	Pacific Telephone

#### **4011 LONG BEACH BLVD**

<u>Year</u>	<u>Uses</u>	<u>Source</u>
1985	ADVANCED DATA SYSTEMS INC	Pacific Bell

## **Long Beach Blvd**

## 4014 Long Beach Blvd

<u>Year</u>	<u>Uses</u>	<u>Source</u>
2014	SECURITY TESTING	EDR Digital Archive
	FGZ CORPORATION	EDR Digital Archive
	LBMC	EDR Digital Archive
	ALMARIE CORPORATION	EDR Digital Archive
	TRIMBLE & TIEU CHIROPRACTIC	EDR Digital Archive
	QUANTUM CHIROPRACTIC	EDR Digital Archive
	SECURITY TESTING	EDR Digital Archive
	FGZ CORPORATION	EDR Digital Archive
	LBMC	EDR Digital Archive
	ALMARIE CORPORATION	EDR Digital Archive
	QUANTUM CHIROPRACTIC	EDR Digital Archive

<u>Year</u>	<u>Uses</u>	<u>Source</u>
2014	TRIMBLE & TIEU CHIROPRACTIC	EDR Digital Archive
2010	ALMARIE CORPORATION	EDR Digital Archive
	ARTWORK SOLUTIONS INC	EDR Digital Archive
	ALLSAFE HOMECARE	EDR Digital Archive
	DFC BUILDING LLC	EDR Digital Archive
	QUANTUM CHIROPRACTIC	EDR Digital Archive
	AMERON REALTY CORPORATION	EDR Digital Archive
	EPD PROPERTIES LLC	EDR Digital Archive
	UNIVERSAL STAFFING AGENCY	EDR Digital Archive
	FGZ CORPORATION	EDR Digital Archive
	DELPHI FINANCIAL CORPORATION	EDR Digital Archive
	INFINITY BUSINESS SERVICES	EDR Digital Archive
	SECURITY TESTING	EDR Digital Archive
	QUANTUM CHIROPRACTIC	EDR Digital Archive
	ALMARIE CORPORATION	EDR Digital Archive
	ARTWORK SOLUTIONS INC	EDR Digital Archive
	DFC BUILDING LLC	EDR Digital Archive
	ALLSAFE HOMECARE	EDR Digital Archive
	UNIVERSAL STAFFING AGENCY	EDR Digital Archive
	AMERON REALTY CORPORATION	EDR Digital Archive
	DELPHI FINANCIAL CORPORATION	EDR Digital Archive
	EPD PROPERTIES LLC	EDR Digital Archive
	FGZ CORPORATION	EDR Digital Archive
	SECURITY TESTING	EDR Digital Archive
	INFINITY BUSINESS SERVICES	EDR Digital Archive

## **LONG BEACH BLVD**

### 4014 LONG BEACH BLVD

<u>Year</u>	<u>Uses</u>	<u>Source</u>
2006	DELPHIFINANCIAL	Haines Company, Inc.
	CORP EXCEL HOME CARE	Haines Company, Inc.
	INC LONG BCH PRIME	Haines Company, Inc.
	MEDICALGROUP TAFRESHI JULIAN	Haines Company, Inc.
	CHIROPRTC INC	Haines Company, Inc.
1991	Able Legal Clinic	Pacific Bell
	California Legal Preparation	Pacific Bell
	Chacon Robert Z CPA	Pacific Bell
	In Home Quality Care Inc	Pacific Bell

<u>Year</u>	<u>Uses</u>	Source
1991	Linebarger Telecommunications	Pacific Bell
	Romaritima Shipping Corp	Pacific Bell
	South Pacific Tour Planner	Pacific Bell
	Thomas Cook Australia And New Zealand	Pacific Bell
1985	L H Printing	Pacific Bell
	Pacific Labor Exchange	Pacific Bell
	Bus Ofc	Pacific Bell
	L H PRINTING	Pacific Bell
	PACIFIC LABOR EXCHANGE	Pacific Bell
	S C S ENGINEERS	Pacific Bell
1980	S C S ENGINEERS	Pacific Telephone
1975	A B Dick Co I P O	Pacific Telephone
	Carolina Steel & Wire Corp	Pacific Telephone
	Dick A B Co I P O	Pacific Telephone
	A B DICK CO I P O	Pacific Telephone
	CAROLINA STEEL & WIRE CORP	Pacific Telephone
	DICK A B CO I P O	Pacific Telephone
	ENCYCLOPAEDIA BRITANNICA	Pacific Telephone
	GARR GEORGE & ASSOCIATES CPAS	Pacific Telephone
	GROVE VALVE & REGULATOR CO	Pacific Telephone
	HACKENSACK CABLE CORP	Pacific Telephone
	HARRIS SEMICONDUCTOR	Pacific Telephone
	LUCAS GLEN D ATTY	Pacific Telephone
	ENCYCLOPAEDIA BRITANNICA	Pacific Telephone
	Garr George & Associates CPAs	Pacific Telephone
	Grove Valve & Regulator Co	Pacific Telephone
	Hackensack Cable Corp	Pacific Telephone
	Harris Semiconductor	Pacific Telephone
	Irv Cox Enterprises	Pacific Telephone
	Lucas Glen D atty	Pacific Telephone
	Radiation Incorporated Microelectronics Division	Pacific Telephone
	S C S ENGINEERS	Pacific Telephone
	Samuel Chas E atty	Pacific Telephone
	Samuel & Lucas attys	Pacific Telephone
	Sederholm Carl R atty	Pacific Telephone
	Signal Management Inc	Pacific Telephone
	Sales Ofc	Pacific Telephone
1971	Harris Semiconductor	Pacific Telephone

<u>Year</u>	<u>Uses</u>	<u>Source</u>
1969	HANKINS BUILDING	Pacific Telephone
	VACANT	Pacific Telephone
	SAMUEL & LUCAS LWYRS	Pacific Telephone
	VACANT	Pacific Telephone
	SEDERHOLM CARL R LWYR	Pacific Telephone
	VACANT	Pacific Telephone
	VACANT	Pacific Telephone
	AUTOMATED MANAGEMENT SYSTEMS DATA PROCESSING	Pacific Telephone
	VACANT	Pacific Telephone
	A E A EMPLLYMENT AGENCY	Pacific Telephone
	VACANT	Pacific Telephone
	VACANT	Pacific Telephone
	HANKINS LEONARD B LWYR	Pacific Telephone
	MILLS WALLACE V ACCT	Pacific Telephone
	VACANT RM 205 THRU	Pacific Telephone
	GRAYSON EMPLOYEES CREDLT	Pacific Telephone
	UNION SAVINGS & LCAN	Pacific Telephone
	VACANT	Pacific Telephone
	WESTINGHOUSE CREDIT CORP	Pacific Telephone
	GARR GEO ASSOCIATES ACCTS	Pacific Telephone
	STREET CONTINUED	Pacific Telephone
1967	Long Beach Ofc	Pacific Telephone
	WESTINGHOUSE CREDIT CORP	Pacific Telephone
1963	Hankins Building	Pacific Telephone
	Hankins Leonard B	Pacific Telephone
1957	Hankins Tax Serv ga	Pacific Telephone
1952	Royce Realtor	Los Angeles Directory Co.
1944	Royce B S Mrs real est	R. L. Polk & Co.
	Royce D E	R. L. Polk & Co.

## 4015 LONG BEACH BLVD

<u>Year</u>	<u>Uses</u>	<u>Source</u>
1952	Willie May Motel	Los Angeles Directory Co.
	Mallett HA	Los Angeles Directory Co.

## **Long Beach Blvd**

## 4017 Long Beach Blvd

<u>Year</u>	<u>Uses</u>	<u>Source</u>
2014	BEEKS GARY E	EDR Digital Archive
	HARMON THOMAS ATTORNEY	EDR Digital Archive
	BEEKS GARY E	EDR Digital Archive
	HARMON THOMAS ATTORNEY	EDR Digital Archive
2010	HARMON THOMAS ATTORNEY	EDR Digital Archive
	BEEKS GARY E	EDR Digital Archive
	SCHMOCKER JOHN B ATTORNEY	EDR Digital Archive
	HARMON THOMAS ATTORNEY	EDR Digital Archive
	BEEKS GARY E	EDR Digital Archive
	SCHMOCKER JOHN B ATTORNEY	EDR Digital Archive

## **LONG BEACH BLVD**

### 4017 LONG BEACH BLVD

<u>Year</u>	<u>Uses</u>	<u>Source</u>
2006	HARMONTHOSM	Haines Company, Inc.
	ATTY MENDOZAMARTIN	Haines Company, Inc.
	SCHMOCKERJOHN	Haines Company, Inc.
1991	Holtom Gregory L	Pacific Bell
	Finley Deborah atty	Pacific Bell
	Gutierrez Ezequiel Jr atty	Pacific Bell
	Harmon Thomas M atty	Pacific Bell
	Loumeau Kirsten CPA	Pacific Bell
	Loumeau Kirsten Almaas	Pacific Bell
	Schmocker John B atty	Pacific Bell
	Spagnoletti Helen C atty	Pacific Bell
1985	Gutierrez Ezequiel Jr atty	Pacific Bell
	Harmon Thomas M atty	Pacific Bell
	Holtom Gregory L	Pacific Bell
	Schmocker John B atty	Pacific Bell
	Spagnoletti Helen C atty	Pacific Bell
	GUTIERREZ EZEQUIEL JR ATTY	Pacific Bell
	HARMON THOMAS M ATTY	Pacific Bell
	SCHMOCKER JOHN B ATTY	Pacific Bell
	SPAGNOLETTI HELEN C ATTY	Pacific Bell
1980	FORT JOHN L ATTY	Pacific Telephone

<u>Year</u>	<u>Uses</u>	<u>Source</u>
1980	Fort John L atty	Pacific Telephone
	Harmon Thomas M atty	Pacific Telephone
	Williams John S atty	Pacific Telephone
1975	GERHOLD SHELLY LCSW	Pacific Telephone
	LAKE GERALD E MD	Pacific Telephone
	Lake Gerald E MD	Pacific Telephone
	Gerhold Shelly LCSW	Pacific Telephone
1969	VACANT	Pacific Telephone
1963	Welch Kenneth D real est G	Pacific Telephone
	Dempsey Merle H ins G	Pacific Telephone
1957	Welch Kenneth D real est ga	Pacific Telephone

# Long Beach Blvd

## 4020 Long Beach Blvd

<u>Year</u>	<u>Uses</u>	<u>Source</u>
2014	GEORGIAN HOTEL INC	EDR Digital Archive
	M4 ENGINEERING INC	EDR Digital Archive
	EXERGY LLC	EDR Digital Archive
	M4 WIND SERVICES INC	EDR Digital Archive
	GEORGIAN HOTEL INC	EDR Digital Archive
	M4 ENGINEERING INC	EDR Digital Archive
	EXERGY LLC	EDR Digital Archive
	M4 WIND SERVICES INC	EDR Digital Archive
2010	EXERGY LLC	EDR Digital Archive
	M4 ENGINEERING INC	EDR Digital Archive
	GEORGIAN HOTEL INC	EDR Digital Archive
	M4 WIND SERVICES INC	EDR Digital Archive
	WESTVIEW STAR FOUNDATION	EDR Digital Archive
	EXERGY LLC	EDR Digital Archive
	M4 ENGINEERING INC	EDR Digital Archive
	GEORGIAN HOTEL INC	EDR Digital Archive
	M4 WIND SERVICES INC	EDR Digital Archive
	WESTVIEW STAR FOUNDATION	EDR Digital Archive

## **LONG BEACH BLVD**

### 4020 LONG BEACH BLVD

<u>Year</u>	<u>Uses</u>	<u>Source</u>
2006	HOSPICE	Haines Company, Inc.
	FLEX A BEDINC	Haines Company, Inc.
	MILESTONE	Haines Company, Inc.
1991	Flex A Bed Inc	Pacific Bell
	Guard Systems Inc	Pacific Bell
	Haltun Golf Travel	Pacific Bell
1990	ITT FINANCIAL SERVICES LONG BEACH OFC LONG BEACH	Pacific Bell
1985	Long Beach	Pacific Bell
	AETNA LIFE & CASUALTY	Pacific Bell
	AETNA FINANCE CO	Pacific Bell
1980	Blueprint Place The	Pacific Telephone
	BLUEPRINT PLACE THE	Pacific Telephone
1975	GUS S CAFE	Pacific Telephone
	Guss Cafe	Pacific Telephone
1969	GUSS CAFE	Pacific Telephone
1963	Guss Cafe G	Pacific Telephone
1957	Pegs Cafe ga	Pacific Telephone
1952	Bobbies Dairy Lunch	Los Angeles Directory Co.
1944	Mountain View Dairies Inc	R. L. Polk & Co.
1939	LGillet H F restr	Los Angeles Directory Co.
	Mountain View Dairies Inc	Los Angeles Directory Co.
1935	Mountain View Dairies Inc	Los Angeles Directory Co.
	Wagner Mary Mrs confy	Los Angeles Directory Co.
1931	Mosuntain View Dairies Inc	Los Angeles Directory Co.

### **4024 LONG BEACH BLVD**

<u>Year</u>	<u>Uses</u>	<u>Source</u>
2006	AVILAY	Haines Company, Inc.
	BARAJAS Maria	Haines Company, Inc.
1985	BELL SHIP SUPPLY CO	Pacific Bell
	MATTERN SAML III	Pacific Bell
	PRO MAINTENANCE	Pacific Bell
	TIMESAVER RENTALS	Pacific Bell
	Bell Ship Supply Co	Pacific Bell
	Mattern Saml III	Pacific Bell

<u>Year</u>	<u>Uses</u>	Source
1985	Pro Maintenance	Pacific Bell
1980	ABI	Pacific Telephone
	Action Business Investments	Pacific Telephone
	ABI	Pacific Telephone
	ACTION BUSINESS INVESTMENTS	Pacific Telephone
1975	Frombach John	Pacific Telephone
	Oliva Carlos	Pacific Telephone
	FROMBACH JOHN	Pacific Telephone
	OLIVA CARLOS	Pacific Telephone
1969	MARK APARTMENTS	Pacific Telephone
	OBER HARRY	Pacific Telephone
	FLOREN E M	Pacific Telephone
	MUNZO MANUEL	Pacific Telephone
	TAYLOR CLAYTON	Pacific Telephone
	PROWS THOS	Pacific Telephone
	DUAIDE LILY	Pacific Telephone
	HORN RICHD	Pacific Telephone
	VACANT	Pacific Telephone
1963	Mark Apartments	Pacific Telephone
	Krug Mildred S Mrs G	Pacific Telephone
	Bugarin Mauro	Pacific Telephone
	Folds Thos	Pacific Telephone
	North Evelyn R G	Pacific Telephone
	Dennis Jas B	Pacific Telephone
	Heiser Marjorie	Pacific Telephone
	Vacant	Pacific Telephone
	Rose Wm A	Pacific Telephone
1957	Marker Apartments	Pacific Telephone
	Krug Mildred S Mrs ga	Pacific Telephone
	Schuett Geo R	Pacific Telephone
	Parcel Thos W ga	Pacific Telephone
	Korth Evelyn ga	Pacific Telephone
	Dennis Jas	Pacific Telephone
	Mc Cracken Arth ga	Pacific Telephone
	Saxby John HI ga	Pacific Telephone
	Blair Clinton C ga	Pacific Telephone
1952	Krug E P apts	Los Angeles Directory Co.
	Kuhn Eug	Los Angeles Directory Co.

<u>Year</u> <u>Uses</u>	<u>Source</u>
-------------------------	---------------

1952 Gianetto Joe Los Angeles Directory Co.
Gogle L H Los Angeles Directory Co.
Hines Otto Los Angeles Directory Co.
Paine W I Los Angeles Directory Co.
Williams Jack Los Angeles Directory Co.

#### 3923A LONG BEACH BLVD

YearUsesSource1985PAMPERED PARROT & CAGE COPacific Bell1980LOS CERRITOS ROCK SHOPPacific Telephone

### **LONG BEACH BLVD N**

#### 3826 LONG BEACH BLVD N

YearUsesSource2000NAIK AshwinHainesNIAK Niraj 502 988 aHaines

### 3827 LONG BEACH BLVD N

YearUsesSource2000KILLINGSWORT EHaines

#### 3832 LONG BEACH BLVD N

YearUsesSource2000BIXBY OAKS CHILDREN CENTERHaines

#### 3833 LONG BEACH BLVD N

YearUsesSource2000KILLINGSWORTH EDWHaines

### 3834 LONG BEACH BLVD N

YearUsesSource2000XXXXHaines

### 3836 LONG BEACH BLVD N

YearUsesSource2000LONG BCH BLVD N 90807 CONTHainesXXXXHaines

#### 3837 LONG BEACH BLVD N

YearUsesSource2000KILLINGSWORT EHaines

3838 LONG BEACH BLVD N

YearUsesSource2000XXXX OOHaines

3839 LONG BEACH BLVD N

YearUsesSource2000COLE JoyceHaines

3840 LONG BEACH BLVD N

YearUsesSource2000LONG BCHST CR UNHaines

3843 LONG BEACH BLVD N

YearUsesSource2000CALVERT THOMAS A AIAHainesCALVERT ARCHITECTURAL GROUPHaines

3844 LONG BEACH BLVD N

YearUsesSource2000ANDERSON REALTYHainesE R A ANDERSON RLTYHaines

3845 LONG BEACH BLVD N

Year Uses Source
2000 XXXX OO Haines

3846 LONG BEACH BLVD N

YearUsesSource2000XXXX OOHaines

3849 LONG BEACH BLVD N

YearUsesSource2000BAHRET JasonHaines

3850 LONG BEACH BLVD N

 Year
 Uses
 Source

 2000
 XXXX OO
 Haines

 XXXX OO
 Haines

#### 3858 LONG BEACH BLVD N

<u>Year</u>	<u>Uses</u>	<u>Source</u>
2000	XXXX OO	Haines

### 3880 LONG BEACH BLVD N

<u>Year</u>	<u>Uses</u>	<u>Source</u>
2000	MRS CHAPMANS ANGEL FOOD DONUT	Haines
	X VIRGINIA RD N	Haines

#### 3900 LONG BEACH BLVD N

<u>Year</u>	<u>Uses</u>	<u>Source</u>
2000	YANG Gregory	Haines
	X ROOSEVELT RD E	Haines

#### 3901 LONG BEACH BLVD N

<u>Year</u>	<u>Uses</u>	<u>Source</u>
2000	PAWSONS FLOWER SHOP	Haines

### 3903 LONG BEACH BLVD N

<u>Year</u>	<u>Uses</u>	<u>Source</u>
2000	SAN PEDRO FAMILY DENTISTRY	Haines

#### 3910 LONG BEACH BLVD N

<u>Year</u>	<u>Uses</u>	<u>Source</u>
2000	BLOCKBUSTER VIDEO	Haines

### 3911 LONG BEACH BLVD N

<u>Year</u>	<u>Uses</u>	<u>Source</u>
2000	KRUPPAJAY	Haines
	CERTIFIED TAX	Haines

#### 3913 LONG BEACH BLVD N

<u>Year</u>	<u>Uses</u>	<u>Source</u>
2000	EYECARE SERV PLAN	Haines

### 3915 LONG BEACH BLVD N

<u>Year</u>	<u>Uses</u>	<u>Source</u>
2000	XXXX OO	Haines

#### 3918 LONG BEACH BLVD N

<u>Year</u>	<u>Uses</u>	<u>Source</u>
2000	CUNNINGHAM Larry	Haines

#### 3923 LONG BEACH BLVD N

<u>Year</u>	<u>Uses</u>	<u>Source</u>
2000	BLUEPRINT PLACE THE	Haines
	RICKETTS Donovan	Haines
	BLUEPRINT PLACE THE	Haines

#### 3925 LONG BEACH BLVD N

<u>Year</u>	<u>Uses</u>	<u>Source</u>
2000	PET GROOMING SENSATIONS	Haines

### 3926 LONG BEACH BLVD N

<u>Year</u>	<u>Uses</u>	<u>Source</u>
2000	CUNNINGHAM Larry	Haines

#### 3929 LONG BEACH BLVD N

<u>Year</u>	<u>Uses</u>	<u>Source</u>
2000	EVERFRAN ENTERPRISES INC	Haines
	FENG Reng	Haines

### 3932 LONG BEACH BLVD N

<u>Year</u>	<u>Uses</u>	<u>Source</u>
2000	XXXX OO	Haines

### 3933 LONG BEACH BLVD N

<u>Year</u>	<u>Uses</u>	<u>Source</u>
2000	XXXX OO	Haines

### 3935 LONG BEACH BLVD N

<u>Year</u>	<u>Uses</u>	<u>Source</u>
2000	XXXX OO	Haines

#### 3941 LONG BEACH BLVD N

<u>Year</u>	<u>Uses</u>	<u>Source</u>
2000	QUINTERO Elisa	Haines

### 3945 LONG BEACH BLVD N

<u>Year</u>	<u>Uses</u>	<u>Source</u>
2000	BOW Tina	Haines
	CASTORENA Maria M	Haines
	ROSE Danny	Haines
	CERVANTES Juana	Haines

#### 3948 LONG BEACH BLVD N

<u>Year</u>	<u>Uses</u>	<u>Source</u>
2000	KNUTSON Robert	Haines

### 3949 LONG BEACH BLVD N

<u>Year</u>	<u>Uses</u>	<u>Source</u>
2000	OAKLEY John	Haines
	AMER SAFETY INSTITUTE	Haines

#### 3950 LONG BEACH BLVD N

<u>Year</u>	<u>Uses</u>	<u>Source</u>
2000	HAIR LOSS TRTMNT CT	Haines
	MICHELIS MARY K MD	Haines
	BANKRUPTCY OFFICE	Haines
	BRENNER M MD FACS	Haines
	DARROW STEPHEN	Haines
	MACY J WINTHROP MD	Haines
	JOSEPH MULACH EYE	Haines

### 4000 LONG BEACH BLVD N

<u>Year</u>	<u>Uses</u>	<u>Source</u>
2000	BUILDING ADDISON AND MOORE TENANT DFNSE	Haines
	ADDISON & MOORE TENANT DEFENSE	Haines
	AHART KEN J ATTY	Haines
	BIXBY KNLLS BOOKKEEPING	Haines
	ERNST & HAAS	Haines
	CASTILLO HOME LOANS	Haines
	DIAMONO COAST FEDERAL	Haines
	DOUBLE EAGLE SALES CO	Haines
	BROWN PHYLLIS ATTORNEY AT LAW	Haines

### 4001 LONG BEACH BLVD N

<u>Year</u>	<u>Uses</u>	<u>Source</u>
2000	FOR THE CHILD	Haines

#### 4003 LONG BEACH BLVD N

<u>Year</u>	<u>Uses</u>	<u>Source</u>
2000	FORMAN Paul	Haines

#### 4008 LONG BEACH BLVD N

<u>Year</u>	<u>Uses</u>	<u>Source</u>
2000	XXXX	Haines

### 4010 LONG BEACH BLVD N

<u>Year</u>	<u>Uses</u>	<u>Source</u>
2000	ADVANCED DATA SYST	Haines
	CHRISTY Dennis	Haines

## 4014 LONG BEACH BLVD N

<u>Year</u>	<u>Uses</u>	<u>Source</u>
2000	R N D MARKETING	Haines

### 4017 LONG BEACH BLVD N

<u>Year</u>	<u>Uses</u>	<u>Source</u>
2000	HARMON THOS M ATTY	Haines
	VITALE LYNDA J ATTORNEY AT LAW	Haines
	SCHMOCKER JOHN B	Haines

### 4020 LONG BEACH BLVD N

<u>Year</u>	<u>Uses</u>	<u>Source</u>
2000	HALTUN GOLF TRAVEL	Haines
	FLEX A BED INC	Haines

## 4024 LONG BEACH BLVD N

<u>Year</u>	<u>Uses</u>	<u>Source</u>
2000	SHEN Hsiao	Haines
	ESCOBAR Pablo	Haines

## **Long Beach Boulevard**

### 3915 Long Beach Boulevard

<u>Year</u>	<u>Uses</u>	<u>Source</u>
2000	XXXX OO	Haines
1991	Rae Richard podtrst	Pacific Bell
1985	RAE RICHARD PODTRST	Pacific Bell
	Rae Richard podtrst	Pacific Bell
1980	Rae Richard podtrst	Pacific Telephone
1975	Rae Harold Franklin podtrst	Pacific Telephone
	Rae Richard podtrst	Pacific Telephone
1969	RAE HAROLD F PODIATRIST	Pacific Telephone

<u>Year</u>	<u>Uses</u>	<u>Source</u>
1969	RAE RICHD H PODIATRIST	Pacific Telephone
1963	Rae Harold E podiatrist G	Pacific Telephone

## 3918 Long Beach Boulevard

<u>Year</u>	<u>Uses</u>	<u>Source</u>
2006	BRIAN TABAKMD	Haines Company, Inc.
	GHASRIPEYMANN	Haines Company, Inc.
	MD GLASSBERG	Haines Company, Inc.
	EDWARD MD HANDANDWRIST	Haines Company, Inc.
	CENTER THE KANEBRYNAMD	Haines Company, Inc.
	NATHAN ROSSMD	Haines Company, Inc.
	YUNPATRICAMD	Haines Company, Inc.
2000	CUNNINGHAM Larry	Haines
1991	Rosewood Family Restaurant	Pacific Bell
1985	ROSEWOOD FAMILY RESTAURANT	Pacific Bell
	ROSEWOOD RESTAURANT	Pacific Bell
	ROSEWOOD FAMILY RESTAURANT	Pacific Bell
	ROSEWOOD RESTAURANT	Pacific Bell
1980	ROSEWOOD FAMILY RESTAURANT	Pacific Telephone
	Rosewood Restaurant	Pacific Telephone
1975	KENS RESTAURANT	Pacific Telephone
	KENS RESTAURANT	Pacific Telephone
1969	KENS RESTAURANT	Pacific Telephone
1963	Pancake Parade restr G	Pacific Telephone
1957	Dinner Bell The ga	Pacific Telephone
1952	Kens Dinner Bell restr	Los Angeles Directory Co.

## 3923 Long Beach Boulevard

<u>Year</u>	<u>Uses</u>	Source
2006	DYNAMICIMAGING	Haines Company, Inc.
	DYNAMIC IMAGING	Haines Company, Inc.
2000	BLUEPRINT PLACE THE	Haines
	BLUEPRINT PLACE THE	Haines
	RICKETTS Donovan	Haines
1991	Blueprint Place The	Pacific Bell
	Blueprint Place The	Pacific Bell
	Specialty Resins & Chemicals	Pacific Bell
1985	BLUEPRINT PLACE THE	Pacific Bell
	BLUEPRINT PLACE II THE	Pacific Bell

<u>Year</u>	<u>Uses</u>	<u>Source</u>
1985	SPECIALTY RESINS & CHEMICALS	Pacific Bell
	Blueprint Place The	Pacific Bell
	Blueprint Place The	Pacific Bell
	Blueprint Place II The	Pacific Bell
	Pampered Parrot & Cage Co	Pacific Bell
	Specialty Resins & Chemicals	Pacific Bell
1980	Los Cerritos Mkt	Pacific Telephone
	LOS CERRITOS ROCK SHOP	Pacific Telephone
	LOS CERRITOS MKT	Pacific Telephone
1975	LOS CERRITOS MKT	Pacific Telephone
	LOS CERRITOS MKT	Pacific Telephone
	Los Cerritos Mkt	Pacific Telephone
	Los Cerritos Mkt	Pacific Telephone
	LOS CERRITOS ROCK SHOP	Pacific Telephone
1969	LOS CERRITOS MARKET	Pacific Telephone
	LOS CERRITOS MEAT MARKET	Pacific Telephone
	PAWSONS FLOWER SHOP	Pacific Telephone
1963	Los Cerritos Mkt G	Pacific Telephone
	Los Cerritos Meat Mkt G	Pacific Telephone
	Pawsons Flower Shop G	Pacific Telephone
1957	Los Cerritos Coffee	Pacific Telephone
	Los Cerritos Mkt gro ga	Pacific Telephone
	Los Cerritos Meat Mkt ga	Pacific Telephone
	Pawsons Flower Shop ga	Pacific Telephone
1952	Los Cerritos Bakery Los Cerritos Flower Shop	Los Angeles Directory Co.
	Los Cerritos Mkt gro	Los Angeles Directory Co.
	Los Cerritos Meat Mkt	Los Angeles Directory Co.

## N LONG BEACH BLVD

#### 3881 N LONG BEACH BLVD

<u>Year</u>	<u>Uses</u>		<u>Source</u>
1986	BOULEVARD BUICK	LONG BEACH	Pacific Bell

## N Virginia Rd

## 3903 N Virginia Rd

<u>Year</u>	<u>Uses</u>	<u>Source</u>
2014	DU ROSS JOSEPH DDS	EDR Digital Archive

<u>Year</u>	<u>Uses</u>	<u>Source</u>
2014	DU ROSS JOSEPH DDS	EDR Digital Archive
2010	DU ROSS JOSEPH DDS	EDR Digital Archive

DU ROSS JOSEPH DDS EDR Digital Archive

#### **N VIRGINIA RD**

#### 3903 N VIRGINIA RD

<u>Year</u>	<u>Uses</u>	<u>Source</u>
2006	GAREY DANIELJ	Haines Company, Inc.
	DOS MS	Haines Company, Inc.
	DUROSSJOSEPHT	Haines Company, Inc.
	DOS MS	Haines Company, Inc.
	DDS GAREY DANIEL J	Haines Company, Inc.

#### 3909 N VIRGINIA RD

Year	Uses	Source

2006 o LOURDESFlores Haines Company, Inc.

#### N Virginia Rd

#### 3913 N Virginia Rd

<u>Year</u>	<u>Uses</u>	<u>Source</u>
2010	TISBY CONSULTING	EDR Digital Archive
	TISBY CONSULTING	EDR Digital Archive

### **N VIRGINIA RD**

#### 3913 N VIRGINIA RD

<u>Year</u>	<u>Uses</u>	<u>Source</u>
2006	APARTMENTS	Haines Company, Inc.
	WOOD Rebecc	Haines Company, Inc.
	BOYLAN William	Haines Company, Inc.
	CARPIET Conna	Haines Company, Inc.
	CLINTON Paul	Haines Company, Inc.
	COIL Paltck	Haines Company, Inc.
	CULVER Don	Haines Company, Inc.
	o DELOZIER Doin	Haines Company, Inc.
	EINBINDER Harold	Haines Company, Inc.
	GIFFORD Zachary	Haines Company, Inc.
	OGILKERSON Daniel	Haines Company, Inc.

<u>Year</u>	<u>Uses</u>	Source	2
2006	GOODALEDarryl	Haines	Company, Inc.
	HART Bruce	Haines	Company, Inc.
	OJANSSENYvonne	Haines	Company, Inc.
	KAMINSKI Manlyn	Haines	Company, Inc.
	MIREAnne Oe	Haines	Company, Inc.
	OULES Kimberly	Haines	Company, Inc.
	ROSOL Marek	Haines	Company, Inc.
	ORUMISHEK Mattlihew	Haines	Company, Inc.
	OSANOERS Sharon	Haines	Company, Inc.
	SCHNEIDER Harold	Haines	Company, Inc.
	SELB William	Haines	Company, Inc.
	SMITH Toiya	Haines	Company, Inc.
	THOMPSON Jason	Haines	Company, Inc.
	TISBY Cynthia	Haines	Company, Inc.
	TONGMane	Haines	Company, Inc.
	WILHELMINAPatncia	Haines	Company, Inc.
	BEESLEY Jacqueline	Haines	Company, Inc.

## N Virginia Rd

## 3926 N Virginia Rd

<u>Year</u>	<u>Uses</u>	<u>Source</u>
2014	RYAN EVANS	EDR Digital Archive
	SILVER SHEAR HAIR DESIGN	EDR Digital Archive
	RYAN EVANS	EDR Digital Archive
	SILVER SHEAR HAIR DESIGN	EDR Digital Archive
2010	CRUISE HOLIDAYS INTERNATIONAL	EDR Digital Archive
	SILVER SHEAR HAIR DESIGN	EDR Digital Archive
	ACTION HEALTH CARE	EDR Digital Archive
	SILVER SHEAR HAIR DESIGN	EDR Digital Archive
	CRUISE HOLIDAYS INTERNATIONAL	EDR Digital Archive
	ACTION HEALTH CARE	EDR Digital Archive

## **N VIRGINIA RD**

## 3926 N VIRGINIA RD

<u>Year</u>	<u>Uses</u>	<u>Source</u>
2006	CARE SILVER SHEAR HAIR	Haines Company, Inc.
	DESIGN	Haines Company, Inc.

<u>Year</u> <u>Uses</u> <u>Source</u>

2006 ACTION HEALTH Haines Company, Inc.

## N Virginia Rd

## 3932 N Virginia Rd

<u>Year</u>	<u>Uses</u>	<u>Source</u>
2010	VIRGINIA CLUB VILLAS HOMEOWNER	EDR Digital Archive
	ROBERTSON AND ASSOCIATES	EDR Digital Archive
	VIRGINIA CLUB VILLAS HOMEOWNER	EDR Digital Archive
	ROBERTSON AND ASSOCIATES	EDR Digital Archive

#### **N VIRGINIA RD**

#### 3932 N VIRGINIA RD

<u>Year</u>	<u>Uses</u>	<u>Source</u>
2006	SALYER P	Haines Company, Inc.
	SCHNEIDER Harold	Haines Company, Inc.
	SILVERS Kenneth L	Haines Company, Inc.
	SMITH Belle	Haines Company, Inc.
	TUGGLE Janet	Haines Company, Inc.
	VELASQUEZ Dania	Haines Company, Inc.
	o WALKER Patia	Haines Company, Inc.
	WILSON Linda	Haines Company, Inc.
	BROWN Chester	Haines Company, Inc.
	CONRRAD Jessica	Haines Company, Inc.
	ENGELAlexander	Haines Company, Inc.
	FERNANDEZMana	Haines Company, Inc.
	GALVESOLOF	Haines Company, Inc.
	HARRIS Wesley	Haines Company, Inc.
	HENRY Stacy 562 426 B	Haines Company, Inc.
	JONES Deirdre	Haines Company, Inc.
	LAFAYETTE Bums	Haines Company, Inc.
	MAGALONG July	Haines Company, Inc.
	MANGLICMOT Bency	Haines Company, Inc.
	OCAMPO Garry	Haines Company, Inc.
	PARKER Michael	Haines Company, Inc.
	PENDILLALoren A	Haines Company, Inc.
	ROBERTSON Evelyn	Haines Company, Inc.
	ZIMMERMANMarcia	Haines Company, Inc.

<u>Year</u>	<u>Uses</u>	<u>Source</u>
2006	VIRGINIA VILLAGE	Haines Company, Inc.
	BAKRE Felice	Haines Company, Inc.
	BEANE Donald	Haines Company, Inc.
	CORTES Armando	Haines Company, Inc.
	DEVIRES MOLE	Haines Company, Inc.
	Maro DEVRIESArmand	Haines Company, Inc.
	ESPOSITO Johnny	Haines Company, Inc.
	HELTON Patncia	Haines Company, Inc.
	HUTCHINSONLelon	Haines Company, Inc.
	HYKA EDWINW	Haines Company, Inc.
	HYKA Lillian	Haines Company, Inc.
	o MENSHEK Richard	Haines Company, Inc.
	OSBORN Wiliam	Haines Company, Inc.
	REICHER Arnold	Haines Company, Inc.
	ROSS Rosemary	Haines Company, Inc.

## N Virginia Rd

## 3933 N Virginia Rd

<u>Year</u>	<u>Uses</u>	<u>Source</u>
2014	JOHNSON J L GENERAL CONTRACTOR	EDR Digital Archive
	ELECTRODIAGNOSTIC TEC SERVICES	EDR Digital Archive
	NEMESYSCO SERVICE CENTER	EDR Digital Archive
	ELECTRODIAGNOSTIC TEC SERVICES	EDR Digital Archive
	NEMESYSCO SERVICE CENTER	EDR Digital Archive
	JOHNSON J L GENERAL CONTRACTOR	EDR Digital Archive
2010	ELECTRODIAGNOSTIC TEC SERVICES	EDR Digital Archive
	ELECTRODIAGNOSTIC TEC SERVICES	EDR Digital Archive

## 3939 N Virginia Rd

<u>Year</u>	<u>Uses</u>	<u>Source</u>
2014	DREAM MAKER FOUNDATION	EDR Digital Archive
	DREAM MAKER FOUNDATION	EDR Digital Archive
2010	DREAM MAKER FOUNDATION	EDR Digital Archive
	DAYCON LLC	EDR Digital Archive
	DREAM MAKER FOUNDATION	EDR Digital Archive
	DAYCON LLC	EDR Digital Archive

## **N VIRGINIA RD**

#### 3939 N VIRGINIA RD

<u>Year</u>	<u>Uses</u>	<u>Source</u>
2006	GONZALESPaul	Haines Company, Inc.
	GORING Helen	Haines Company, Inc.
	HORNER Thelma	Haines Company, Inc.
	o INGRAM Brenda	Haines Company, Inc.
	KATORyan T	Haines Company, Inc.
	FARMER Ermly	Haines Company, Inc.
	CUICO Marina	Haines Company, Inc.
	CABERoy L	Haines Company, Inc.
	BLYTHEJim	Haines Company, Inc.
	YAMADAAlbert	Haines Company, Inc.
	TSONG Ralph	Haines Company, Inc.
	o SCRIBNER Susan	Haines Company, Inc.
	ASSOCIATE	Haines Company, Inc.
	SCRIBNER&	Haines Company, Inc.
	o RIVERA David	Haines Company, Inc.
	REID Currie	Haines Company, Inc.
	o PHIPPARD Kathleenr	Haines Company, Inc.
	PARKERWilliam	Haines Company, Inc.
	OFALLON Evelyn	Haines Company, Inc.
	MEDOSCHNick	Haines Company, Inc.
	KRISTECarole	Haines Company, Inc.
	s NMCCOY Timothy	Haines Company, Inc.

## N Virginia Rd

## 3945 N Virginia Rd

<u>Year</u>	<u>Uses</u>	<u>Source</u>
2014	VILLA ALONDRA SENIOR APARTMENT	EDR Digital Archive
	VILLA ALONDRA SENIOR APARTMENT	EDR Digital Archive
2010	VILLA ALONDRA SENIOR APARTMENT	EDR Digital Archive
	NOVINSHOAR INC	EDR Digital Archive
	CARAFINO INTERNATIONAL INC	EDR Digital Archive
	ST CLAIRE BUSINESS SERVICE	EDR Digital Archive
	VILLA ALONDRA SENIOR APARTMENT	EDR Digital Archive
	NOVINSHOAR INC	EDR Digital Archive
	CARAFINO INTERNATIONAL INC	EDR Digital Archive

<u>Year</u> <u>Uses</u> <u>Source</u>

2010 ST CLAIRE BUSINESS SERVICE EDR Digital Archive

## **N VIRGINIA RD**

#### 3945 N VIRGINIA RD

<u>Year</u>	<u>Uses</u>	<u>Source</u>
2006	VLLAALONDRA	Haines Company, Inc.
	SENIOR	Haines Company, Inc.
	APARTMENT	Haines Company, Inc.
	CAMPBELLJohn	Haines Company, Inc.
	KIM Hyung S	Haines Company, Inc.
	MAGALLANESMana	Haines Company, Inc.
	G NOVININC	Haines Company, Inc.
	PENA Octav	Haines Company, Inc.

## N Virginia Rd

#### 3950 N Virginia Rd

<u>Year</u>	<u>Uses</u>	<u>Source</u>
2014	VIRGINIA TERRACE APARTMENTS	EDR Digital Archive
	RTI PROPERTIES	EDR Digital Archive
	BIXBY	EDR Digital Archive
	UNDER WRAPS INCORPORATED	EDR Digital Archive
	VIRGINIA TERRACE APARTMENTS	EDR Digital Archive
	RTI PROPERTIES	EDR Digital Archive
	UNDER WRAPS INCORPORATED	EDR Digital Archive
	BIXBY	EDR Digital Archive
2010	MASSAGER	EDR Digital Archive
	SHEILD AND SHIELD INVESTM	EDR Digital Archive
	MASSAGER	EDR Digital Archive
	SHEILD AND SHIELD INVESTM	EDR Digital Archive

## **N VIRGINIA RD**

#### 3950 N VIRGINIA RD

<u>Year</u>	<u>Uses</u>	<u>Source</u>
2006	KIBLER Misty M	Haines Company, Inc.
	JASKAKelly Jo	Haines Company, Inc.
	APARTMENTS HERNANDEZArthur	Haines Company, Inc.
	SCHOONMAKER	Haines Company, Inc.

<u>Year</u> <u>Uses</u> <u>Source</u>

2006 Andrew WILSON Ellen Haines Company, Inc.

#### 4005 N VIRGINIA RD

<u>Year</u>	<u>Uses</u>	Source
2006	YANG Patrick	Haines Company, Inc.
	POMPEYLela	Haines Company, Inc.
	Cathenne	Haines Company, Inc.
	o MARGULIES	Haines Company, Inc.
	LI MCACO Robert	Haines Company, Inc.
	LEE Jung H	Haines Company, Inc.
	JUNGHee	Haines Company, Inc.
	HOFAnn	Haines Company, Inc.
	GREEN Raymond Jr	Haines Company, Inc.
	DESTEFANO Michael	Haines Company, Inc.
	o CHERNECraig	Haines Company, Inc.
	BERRYJacqueline	Haines Company, Inc.
	CALVIN Donald	Haines Company, Inc.

#### **4010 N VIRGINIA RD**

<u>Year</u> <u>Uses</u> <u>Source</u>

2006 SOTERO Denise Haines Company, Inc.

CATEREDMANOR Haines Company, Inc.

WINSLOW L Haines Company, Inc.

....

## **N Virginia Road**

## 3913 N Virginia Road

<u>Year</u>	<u>Uses</u>	<u>Source</u>
2006	APARTMENTS	Haines Company, Inc.
	BEESLEY Jacqueline	Haines Company, Inc.
	BOYLAN William	Haines Company, Inc.
	CARPIET Conna	Haines Company, Inc.
	CLINTON Paul	Haines Company, Inc.
	COIL Paltck	Haines Company, Inc.
	CULVER Don	Haines Company, Inc.
	o DELOZIER Doin	Haines Company, Inc.
	EINBINDER Harold	Haines Company, Inc.
	GIFFORD Zachary	Haines Company, Inc.
	OGILKERSON Daniel	Haines Company, Inc.
	GOODALEDarryl	Haines Company, Inc.

<u>Year</u>	<u>Uses</u>	<u>Source</u>
2006	HART Bruce	Haines Company, Inc.
	OJANSSENYvonne	Haines Company, Inc.
	KAMINSKI Manlyn	Haines Company, Inc.
	MIREAnne Oe	Haines Company, Inc.
	OULES Kimberly	Haines Company, Inc.
	ROSOL Marek	Haines Company, Inc.
	ORUMISHEK Mattlihew	Haines Company, Inc.
	OSANOERS Sharon	Haines Company, Inc.
	SCHNEIDER Harold	Haines Company, Inc.
	SELB William	Haines Company, Inc.
	SMITH Toiya	Haines Company, Inc.
	THOMPSON Jason	Haines Company, Inc.
	TISBY Cynthia	Haines Company, Inc.
	TONGMane	Haines Company, Inc.
	WILHELMINAPatncia	Haines Company, Inc.
	WOOD Rebecc	Haines Company, Inc.
2000	APARTMENTS ANDALIBIAN Rehimeh	Haines
	GAUTHIER Michael	Haines
	LACKEY John J	Haines
	LALLY Ke	Haines
	ROBERTS Robbie W	Haines
	WOOD Rebecca	Haines
	BICYCLE COMPANY OF LONG BEACH	Haines
	SANTORO Louis	Haines
	XXXX	Haines
	SANDALWOOD CONSTRUCTION	Haines
	SILVER SHEAR HAIR DESIGN	Haines
	XXXX	Haines
	CLARK C C	Haines
	EDWARDS Bruce	Haines
1969	KLAUCK JEROME W	Pacific Telephone
	REAR TWEDELL 8 ENJ	Pacific Telephone
3030 N Vi	rginia Road	

## 3939 N Virginia Road

<u>Year</u>	<u>Uses</u>	<u>Source</u>
2006	BLYTHEJim	Haines Company, Inc.
	CABERoy L	Haines Company, Inc.
	CUICO Marina	Haines Company, Inc.
	FARMER Ermly	Haines Company, Inc.

<u>Year</u>	<u>Uses</u>	<u>Source</u>
2006	GONZALESPaul	Haines Company, Inc.
	GORING Helen	Haines Company, Inc.
	HORNER Thelma	Haines Company, Inc.
	o INGRAM Brenda	Haines Company, Inc.
	KATORyan T	Haines Company, Inc.
	KRISTECarole	Haines Company, Inc.
	s NMCCOY Timothy	Haines Company, Inc.
	MEDOSCHNick	Haines Company, Inc.
	OFALLON Evelyn	Haines Company, Inc.
	PARKERWilliam	Haines Company, Inc.
	o PHIPPARD Kathleenr	Haines Company, Inc.
	REID Currie	Haines Company, Inc.
	o RIVERA David	Haines Company, Inc.
	SCRIBNER&	Haines Company, Inc.
	ASSOCIATE	Haines Company, Inc.
	o SCRIBNER Susan	Haines Company, Inc.
	TSONG Ralph	Haines Company, Inc.
	YAMADAAlbert	Haines Company, Inc.
2000	APARTMENTS BECK Jas M	Haines
	CABE Roy L	Haines
	FARMER Emily	Haines
	MUNNEKE Simon	Haines
	THATCH E A	Haines
	WINN Sharon	Haines
	XXXX	Haines
	BUSHARD Dennis W	Haines
	DARROW Warren	Haines
	KIM Hyung S	Haines
	XXXX	Haines
	XXXX	Haines

## ROOSEVELT RD E

## 201 ROOSEVELT RD E

<u>Year</u>	<u>Uses</u>	<u>Source</u>
1969	GOLDBERG HERBERT	Pacific Telephone
1963	Goldberg Herbert R4 G	Pacific Telephone
1957	Goldberg Herbert ga	Pacific Telephone
1952	Goldberg Herbt H	Los Angeles Directory Co.

#### 207 ROOSEVELT RD E

Y	<u>ear</u>	<u>Uses</u>	<u>Source</u>
20	000	MY Lan	Haines
19	969	PAWSON ALMA M MRS	Pacific Telephone
19	963	Pawson Alma M Mrs G	Pacific Telephone
19	957	Pawson Alma M Mrs ga	Pacific Telephone
19	952	Pawson A M Mrs	Los Angeles Directory Co.

#### 208 ROOSEVELT RD E

<u>Year</u>	<u>Uses</u>	<u>Source</u>
1969	NO RETURN	Pacific Telephone

## 211 ROOSEVELT RD E

<u>Year</u>	<u>Uses</u>	<u>Source</u>
2000	SHEA Leslie	Haines
1969	HART MORRIS C S	Pacific Telephone
1963	Hart Morris C G	Pacific Telephone
1957	Mahieu Albert A	Pacific Telephone
1952	Mahieu A A landscape gdnr H	Los Angeles Directory Co.

#### 215 ROOSEVELT RD E

<u>Year</u>	<u>Uses</u>	<u>Source</u>
2000	GUTSTADT Gus	Haines
	HOLLANDER Alan	Haines
	GUTSTADT Rosemary	Haines
1969	WEAVER KENTON	Pacific Telephone
1963	Coons Eug T	Pacific Telephone
1957	Martin Wallace A	Pacific Telephone
1952	Vacant	Los Angeles Directory Co.

#### 217 ROOSEVELT RD E

<u>Year</u>	<u>Uses</u>	<u>Source</u>
2000	JASINSKI Eleonora	Haines
1969	NELSON EMILY S MRS	Pacific Telephone
1963	No return	Pacific Telephone
1957	Rominger O F	Pacific Telephone
1952	Tribole F F	Los Angeles Directory Co.

#### 259 ROOSEVELT RD E

<u>Year</u>	<u>Uses</u>	<u>Source</u>
2000	X VIRGINIA RD N	Haines

<u>Year</u>	<u>Uses</u>	<u>Source</u>
2000	BRUECKNER Scott	Haines
	X LONG BEACH BLVD N	Haines
1969	STELLATO JULIUS	Pacific Telephone
1963	Stellato Julius H	Pacific Telephone
1957	Stellato Julius	Pacific Telephone
1952	Weyant R W H	Los Angeles Directory Co.

#### 325 ROOSEVELT RD E

<u>Year</u>	<u>Uses</u>	<u>Source</u>
2000	XXXX	Haines
1969	PARKS OIL CO INC OIL DLRS	Pacific Telephone
	PARKS TEXACO SERVICE STATIONS OFC	Pacific Telephone
1963	Parks Oil Co Inc G	Pacific Telephone
	Parks Texaco Serv Stas G	Pacific Telephone
1957	Parks Oil Co ofc	Pacific Telephone
1952	Parks Oil Co	Los Angeles Directory Co.

## 345 ROOSEVELT RD E

<u>Year</u>	<u>Uses</u>	<u>Source</u>
2000	GARCIA Ronald	Haines
1969	GOFF BRYCE V	Pacific Telephone
1963	Brown Edw G	Pacific Telephone

#### 349 ROOSEVELT RD E

<u>Year</u>	<u>Uses</u>	<u>Source</u>
2000	CHEA Chonaa	Haines
	X ELM AV N	Haines
1969	EVANS JOHN R	Pacific Telephone
1963	Cotter Herman C R4 G	Pacific Telephone
1957	Brown Edw 0 ga	Pacific Telephone

#### 420 ROOSEVELT RD E

<u>Year</u>	<u>Uses</u>	<u>Source</u>
2000	NADRES Felicidad	Haines
1969	WALLER JAMES P	Pacific Telephone
1963	Loehnis John G	Pacific Telephone

#### **421 ROOSEVELT RD E**

<u>Year</u>	<u>Uses</u>	<u>Source</u>
2000	ESHELMAN Garfield	Haines
1969	DUTHIE JOHN B	Pacific Telephone
1963	Duthie John B G	Pacific Telephone
1957	Handle Harold J	Pacific Telephone
1952	Randle Harold	Los Angeles Directory Co.

#### 455 ROOSEVELT RD E

<u>Year</u>	<u>Uses</u>	<u>Source</u>
2000	CREMENS Donald	Haines
	X LINDEN AV	Haines
1969	FRYE MURIEL G MRS	Pacific Telephone
1963	Frye Carl A G	Pacific Telephone
1957	Goble B Everett	Pacific Telephone

## **VIRGINIA RD**

#### 3903 VIRGINIA RD

<u>Year</u>	<u>Uses</u>	<u>Source</u>
2000	DUROSS Jos T DDS	Haines
	GAREY Daniel J DDS	Haines
1969	BISHOP MEDICAL GROUP	Pacific Telephone

#### 3907 VIRGINIA RD

<u>Year</u>	<u>Uses</u>	<u>Source</u>
1969	BISHOP MEDICAL GROUP ANNEX	Pacific Telephone

#### 3909 VIRGINIA RD

<u>Year</u>	<u>Uses</u>	<u>Source</u>
2000	xxxx	Haines

#### 3912 VIRGINIA RD

<u>Year</u>	<u>Uses</u>	<u>Source</u>
2000	xxxx	Haines
1969	VINCENT MINNIE MRS	Pacific Telephone

### 3913 VIRGINIA RD

<u>Year</u>	<u>Uses</u>	<u>Source</u>
2000	APARTMENTS ANDALIBIAN Rehimeh	Haines
	GAUTHIER Michael	Haines

<u>Uses</u>	<u>Source</u>
LACKEY John J	Haines
LALLY Ke	Haines
ROBERTS Robbie W	Haines
WOOD Rebecca	Haines
BICYCLE COMPANY OF LONG BEACH	Haines
SANTORO Louis	Haines
XXXX	Haines
SANDALWOOD CONSTRUCTION	Haines
SILVER SHEAR HAIR DESIGN	Haines
XXXX	Haines
CLARK C C	Haines
EDWARDS Bruce	Haines
KLAUCK JEROME W	Pacific Telephone
REAR TWEDELL 8 ENJ	Pacific Telephone
	LACKEY John J LALLY Ke ROBERTS Robbie W WOOD Rebecca BICYCLE COMPANY OF LONG BEACH SANTORO Louis XXXX SANDALWOOD CONSTRUCTION SILVER SHEAR HAIR DESIGN XXXX CLARK C C EDWARDS Bruce KLAUCK JEROME W

#### 3914 VIRGINIA RD

<u>Year</u>	<u>Uses</u>	<u>Source</u>
1969	GARMAN VOREE MRS	Pacific Telephone

#### 3924 VIRGINIA RD

<u>Year</u>	<u>Uses</u>	<u>Source</u>
1969	YAISLE WALTER C	Pacific Telephone

#### 3926 VIRGINIA RD

<u>Year</u>	<u>Uses</u>	<u>Source</u>
1969	LISAS HAIR STYLING	Pacific Telephone
	MOORE ELIZ	Pacific Telephone

#### 3932 VIRGINIA RD

<u>Year</u>	<u>Uses</u>	<u>Source</u>
1969	APARTMENTS	Pacific Telephone
	MICKLE WM N	Pacific Telephone
	ANDERSON RICHD	Pacific Telephone
	RECIO ALEX J	Pacific Telephone
	BREWER JACK	Pacific Telephone
	BEARD CARL F	Pacific Telephone
	YOUNG MARTHA	Pacific Telephone

#### 3939 VIRGINIA RD

<u>Year</u>	<u>Uses</u>	<u>Source</u>
2000	XXXX	Haines
	BUSHARD Dennis W	Haines
	DARROW Warren	Haines
	KIM Hyung S	Haines
	XXXX	Haines
	WINN Sharon	Haines
	THATCH E A	Haines
	MUNNEKE Simon	Haines
	FARMER Emily	Haines
	CABE Roy L	Haines
	APARTMENTS BECK Jas M	Haines
	XXXX	Haines

#### 3945 VIRGINIA RD

<u>Year</u>	<u>Uses</u>	<u>Source</u>
-------------	-------------	---------------

1969 VACANT Pacific Telephone

#### 3947 VIRGINIA RD

<u>Year</u> <u>Uses</u> <u>Source</u>

1969 COLLICOTT ALETH Pacific Telephone

## 3949 VIRGINIA RD

<u>Year</u> <u>Uses</u> <u>Source</u>

1969 LEVITT JOYCE C MRS Pacific Telephone

#### 3950 VIRGINIA RD

<u>Year</u>	<u>Uses</u>	<u>Source</u>
2000	LOS CERRITOS APTS	Haines
	ABBASI Robert	Haines
	ALANOUF S	Haines
	DYESS Jeffrey	Haines
	KENT Stevan	Haines
	MASADA Marvin	Haines
	NGUYEN Alain	Haines
	ROWTON Clark	Haines
	VIRGINIA RD 90807 CONT	Haines
1969	LOS CERRITOS APARTMENTS	Pacific Telephone
	PHILLIPS THOS S	Pacific Telephone
	WILSON DEAN	Pacific Telephone

Year	<u>Uses</u>	Source
1969	SLOBODTIAN GEO E	Pacific Telephone
	ELLIOTT W L	Pacific Telephone
	LARSON JAMES R	Pacific Telephone
	SMITH MAX C	Pacific Telephone
	CAMPBELL AGNES	Pacific Telephone
	ZELLINGER JOAN N	Pacific Telephone
	NOSCHES JOHN J	Pacific Telephone
	STROBLE LEE	Pacific Telephone
	SMITH ELMER J	Pacific Telephone
	NILES RUTH W	Pacific Telephone
	CARPENTER MARIE S	Pacific Telephone
	DYE WALTER L	Pacific Telephone
	BUCHANAN CHRISTINA L	Pacific Telephone
	KEATING LAWRENCE	Pacific Telephone
	SHARP JACK	Pacific Telephone
	KURTZ VINCENT L	Pacific Telephone
	LITWIN WALTER	Pacific Telephone
	MC DERMOTT MICHL	Pacific Telephone
	VACANT	Pacific Telephone
	CHAPPELLE T R	Pacific Telephone
	MC MILLIAN PAT	Pacific Telephone
	KENNEY EDW J	Pacific Telephone
	DU PUIS JAQUELINE	Pacific Telephone
	NO RETURN	Pacific Telephone
	MARTINEZ HECTOR	Pacific Telephone
	MESICK MARTHA E MRS	Pacific Telephone
	SIGIYAMA RICHD Y	Pacific Telephone
	BARROW NORMA	Pacific Telephone
	OSULLIVAN J F	Pacific Telephone
	MARR LELAND E	Pacific Telephone
	MEYER TERRY C	Pacific Telephone
	NORTON W L	Pacific Telephone
	THIEL H A	Pacific Telephone
	HANOVER HARRY M	Pacific Telephone
	DUHAMEL GENE	Pacific Telephone
	GRIBBEN RITA A	Pacific Telephone
	CUDDEBY GORDON	Pacific Telephone
	VACANT	Pacific Telephone

<u>Year</u>	<u>Uses</u>	<u>Source</u>
1969	GIBBONS JOHN M	Pacific Telephone
	MOLINA JULIUS C	Pacific Telephone
	MC CLURE JOAN	Pacific Telephone
	ENGEL RODGER R	Pacific Telephone
	ROBERTS KEN	Pacific Telephone
	CULLEN MICHL	Pacific Telephone

#### 3951 VIRGINIA RD

<u>Year</u> <u>Uses</u> <u>Source</u>

1969 MANUEL ROSE Pacific Telephone

3952 VIRGINIA RD

<u>Year</u> <u>Uses</u> <u>Source</u>

1969 UNDER CONSTN Pacific Telephone

3953 VIRGINIA RD

Year Uses Source
2000 XXXX Haines

1969 MULLIN HAL Pacific Telephone

3955 VIRGINIA RD

YearUsesSource2000XXXXHainesX MARSHALL PL EHaines

### 4005 VIRGINIA RD

<u>Year</u>	<u>Uses</u>	<u>Source</u>
2000	PENNER Thomas	Haines
	JAHNS Kenneth	Haines
	BOLLINGER Joel R	Haines
	GLARSEN Todd A	Haines
	XXXX	Haines
	MARANI Ilja	Haines
	PEREZ Guadalupe	Haines
	X CLAIBORNE PL E	Haines
	APARTMENTS BERRY Jackie	Haines
	BURTON Mabel B	Haines
	DAVIS M W	Haines
	GREEN Audrey	Haines
	GREEN Raymond Jr	Haines

<u>Uses</u>	<u>Source</u>
LEE Jung H	Haines
XXXX	Haines
BROOKS Alene E	Haines
CATERED MANOR	Haines
MIEDZINSKI Charles	Haines
XXXX	Haines
MOSS Dean	Haines
NORGAARD Gary Sr	Haines
XXXX	Haines
CHAPUT Robt	Haines
VANDYKE Linda	Haines
X RANDOLPH PL E	Haines
VACANT	Pacific Telephone
	LEE Jung H  XXXX  BROOKS Alene E  CATERED MANOR  MIEDZINSKI Charles  XXXX  MOSS Dean  NORGAARD Gary Sr  XXXX  CHAPUT Robt  VANDYKE Linda  X RANDOLPH PL E

#### 4010 VIRGINIA RD

<u>Year</u>	<u>Uses</u>	<u>Source</u>
1969	MIEDZINSKI PAULA	Pacific Telephone
	COUNTRY CLUB MANOR	Pacific Telephone

## ADJOINING PROPERTY: ADDRESSES NOT IDENTIFIED IN RESEARCH SOURCE

The following Adjoining Property addresses were researched for this report, and the addresses were not identified in research source.

Address Researched	Address Not Identified in Research Source
12 La Linda Dr	2010, 2006, 2004, 2003, 2001, 2000, 1999, 1996, 1995, 1992, 1991, 1990, 1986, 1985, 1981, 1980, 1976, 1975, 1972, 1971, 1970, 1969, 1967, 1966, 1965, 1964, 1963, 1962, 1961, 1960, 1958, 1957, 1956, 1955, 1954, 1952, 1951, 1950, 1949, 1948, 1947, 1946, 1945, 1944, 1942, 1940, 1939, 1938, 1937, 1936, 1935, 1934, 1933, 1932, 1931, 1930, 1929, 1928, 1927, 1926, 1925, 1924, 1923, 1921, 1920
12 La Linda Dr	2010, 2006, 2004, 2003, 2001, 2000, 1999, 1996, 1995, 1992, 1991, 1990, 1986, 1985, 1981, 1980, 1976, 1975, 1972, 1971, 1970, 1969, 1967, 1966, 1965, 1964, 1963, 1962, 1961, 1960, 1958, 1957, 1956, 1955, 1954, 1952, 1951, 1950, 1949, 1948, 1947, 1946, 1945, 1944, 1942, 1940, 1939, 1938, 1937, 1936, 1935, 1934, 1933, 1932, 1931, 1930, 1929, 1928, 1927, 1926, 1925, 1924, 1923, 1921, 1920
12 LA LINDA DR	2014, 2010, 2004, 2003, 2001, 2000, 1999, 1996, 1995, 1992, 1990, 1986, 1981, 1980, 1976, 1975, 1972, 1971, 1970, 1967, 1966, 1965, 1962, 1961, 1958, 1956, 1955, 1954, 1952, 1951, 1950, 1949, 1948, 1947, 1946, 1945, 1944, 1942, 1940, 1939, 1938, 1937, 1936, 1935, 1934, 1933, 1932, 1931, 1930, 1929, 1928, 1927, 1926, 1925, 1924, 1923, 1921, 1920
12 LA LINDA DR E	2014, 2010, 2006, 2004, 2003, 2001, 1999, 1996, 1995, 1992, 1991, 1990, 1986, 1985, 1981, 1980, 1976, 1975, 1972, 1971, 1970, 1969, 1967, 1966, 1965, 1964, 1963, 1962, 1961, 1960, 1958, 1957, 1956, 1955, 1954, 1952, 1951, 1950, 1949, 1948, 1947, 1946, 1945, 1944, 1942, 1940, 1939, 1938, 1937, 1936, 1935, 1934, 1933, 1932, 1931, 1930, 1929, 1928, 1927, 1926, 1925, 1924, 1923, 1921, 1920
16 LA LINDA DR	2014, 2010, 2004, 2003, 2001, 2000, 1999, 1996, 1995, 1992, 1991, 1990, 1986, 1985, 1981, 1980, 1976, 1975, 1972, 1971, 1970, 1967, 1966, 1965, 1964, 1962, 1961, 1958, 1956, 1955, 1954, 1951, 1950, 1949, 1948, 1947, 1946, 1945, 1944, 1942, 1940, 1939, 1938, 1937, 1936, 1935, 1934, 1933, 1932, 1931, 1930, 1929, 1928, 1927, 1926, 1925, 1924, 1923, 1921, 1920
16 LA LINDA DR E	2014, 2010, 2006, 2004, 2003, 2001, 1999, 1996, 1995, 1992, 1991, 1990, 1986, 1985, 1981, 1980, 1976, 1975, 1972, 1971, 1970, 1969, 1967, 1966, 1965, 1964, 1963, 1962, 1961, 1960, 1958, 1957, 1956, 1955, 1954, 1952, 1951, 1950, 1949, 1948, 1947, 1946, 1945, 1944, 1942, 1940, 1939, 1938, 1937, 1936, 1935, 1934, 1933, 1932, 1931, 1930, 1929, 1928, 1927, 1926, 1925, 1924, 1923, 1921, 1920
19 LA LINDA DR	2014, 2010, 2004, 2003, 2001, 2000, 1999, 1996, 1995, 1992, 1991, 1990, 1986, 1981, 1980, 1976, 1975, 1972, 1971, 1970, 1967, 1966, 1965, 1962, 1961, 1958, 1956, 1955, 1951, 1949, 1947, 1946, 1945, 1944, 1942, 1940, 1939, 1938, 1937, 1936, 1935, 1934, 1933, 1932, 1931, 1930, 1929, 1928, 1927, 1926, 1925, 1924, 1923, 1921, 1920
19 La Linda Dr	2014, 2006, 2004, 2003, 2001, 2000, 1999, 1996, 1995, 1992, 1991, 1990, 1986, 1985, 1981, 1980, 1976, 1975, 1972, 1971, 1970, 1969, 1967, 1966, 1965, 1964, 1963, 1962, 1961, 1960, 1958, 1957, 1956, 1955, 1954, 1952, 1951, 1950, 1949, 1948, 1947, 1946, 1945, 1944, 1942, 1940, 1939, 1938, 1937, 1936, 1935, 1934, 1933, 1932, 1931, 1930, 1929, 1928, 1927, 1926, 1925, 1924, 1923, 1921, 1920
19 La Linda Dr	2014, 2006, 2004, 2003, 2001, 2000, 1999, 1996, 1995, 1992, 1991, 1990, 1986, 1985, 1981, 1980, 1976, 1975, 1972, 1971, 1970, 1969, 1967, 1966, 1965, 1964, 1963, 1962, 1961, 1960, 1958, 1957, 1956, 1955, 1954, 1952, 1951, 1950, 1949, 1948, 1947, 1946, 1945, 1944, 1942, 1940, 1939, 1938, 1937, 1936, 1935, 1934, 1933, 1932, 1931, 1930, 1929, 1928, 1927, 1926, 1925, 1924, 1923, 1921, 1920

Address Researched	Address Not Identified in Research Source
19 LA LINDA DR E	2014, 2010, 2006, 2004, 2003, 2001, 1999, 1996, 1995, 1992, 1991, 1990, 1986, 1985, 1981, 1980, 1976, 1975, 1972, 1971, 1970, 1969, 1967, 1966, 1965, 1964, 1963, 1962, 1961, 1960, 1958, 1957, 1956, 1955, 1954, 1952, 1951, 1950, 1949, 1948, 1947, 1946, 1945, 1944, 1942, 1940, 1939, 1938, 1937, 1936, 1935, 1934, 1933, 1932, 1931, 1930, 1929, 1928, 1927, 1926, 1925, 1924, 1923, 1921, 1920
20 LA LINDA DR	2014, 2010, 2004, 2003, 2001, 2000, 1999, 1996, 1995, 1992, 1990, 1986, 1981, 1980, 1976, 1975, 1972, 1971, 1970, 1967, 1966, 1965, 1962, 1961, 1958, 1957, 1956, 1955, 1951, 1949, 1947, 1946, 1945, 1942, 1940, 1939, 1938, 1937, 1936, 1935, 1934, 1933, 1932, 1931, 1930, 1929, 1928, 1927, 1926, 1925, 1924, 1923, 1921, 1920
20 LA LINDA DR E	2014, 2010, 2006, 2004, 2003, 2001, 1999, 1996, 1995, 1992, 1991, 1990, 1986, 1985, 1981, 1980, 1976, 1975, 1972, 1971, 1970, 1969, 1967, 1966, 1965, 1964, 1963, 1962, 1961, 1960, 1958, 1957, 1956, 1955, 1954, 1952, 1951, 1950, 1949, 1948, 1947, 1946, 1945, 1944, 1942, 1940, 1939, 1938, 1937, 1936, 1935, 1934, 1933, 1932, 1931, 1930, 1929, 1928, 1927, 1926, 1925, 1924, 1923, 1921, 1920
201 E ROOSEVELT RD	2014, 2010, 2006, 2004, 2003, 2001, 2000, 1999, 1996, 1995, 1992, 1991, 1990, 1986, 1985, 1981, 1980, 1976, 1972, 1971, 1970, 1969, 1967, 1966, 1965, 1963, 1962, 1961, 1958, 1956, 1955, 1952, 1951, 1949, 1947, 1946, 1945, 1944, 1942, 1940, 1939, 1938, 1937, 1936, 1935, 1934, 1933, 1932, 1931, 1930, 1929, 1928, 1927, 1926, 1925, 1924, 1923, 1921, 1920
201 E Roosevelt Rd	2006, 2004, 2003, 2001, 2000, 1999, 1996, 1995, 1992, 1991, 1990, 1986, 1985, 1981, 1980, 1976, 1975, 1972, 1971, 1970, 1969, 1967, 1966, 1965, 1964, 1963, 1962, 1961, 1960, 1958, 1957, 1956, 1955, 1954, 1952, 1951, 1950, 1949, 1948, 1947, 1946, 1945, 1944, 1942, 1940, 1939, 1938, 1937, 1936, 1935, 1934, 1933, 1932, 1931, 1930, 1929, 1928, 1927, 1926, 1925, 1924, 1923, 1921, 1920
201 E Roosevelt Rd	2006, 2004, 2003, 2001, 2000, 1999, 1996, 1995, 1992, 1991, 1990, 1986, 1985, 1981, 1980, 1976, 1975, 1972, 1971, 1970, 1969, 1967, 1966, 1965, 1964, 1963, 1962, 1961, 1960, 1958, 1957, 1956, 1955, 1954, 1952, 1951, 1950, 1949, 1948, 1947, 1946, 1945, 1944, 1942, 1940, 1939, 1938, 1937, 1936, 1935, 1934, 1933, 1932, 1931, 1930, 1929, 1928, 1927, 1926, 1925, 1924, 1923, 1921, 1920
201 ROOSEVELT RD E	2014, 2010, 2006, 2004, 2003, 2001, 2000, 1999, 1996, 1995, 1992, 1991, 1990, 1986, 1985, 1981, 1980, 1976, 1975, 1972, 1971, 1970, 1967, 1966, 1965, 1964, 1962, 1961, 1960, 1958, 1956, 1955, 1954, 1951, 1950, 1949, 1948, 1947, 1946, 1945, 1944, 1942, 1940, 1939, 1938, 1937, 1936, 1935, 1934, 1933, 1932, 1931, 1930, 1929, 1928, 1927, 1926, 1925, 1924, 1923, 1921, 1920
207 E ROOSEVELT RD	2014, 2010, 2004, 2003, 2001, 2000, 1999, 1996, 1995, 1992, 1991, 1990, 1986, 1981, 1976, 1972, 1971, 1970, 1969, 1967, 1966, 1965, 1963, 1962, 1961, 1958, 1956, 1955, 1952, 1951, 1949, 1947, 1946, 1945, 1944, 1942, 1940, 1939, 1938, 1937, 1936, 1935, 1934, 1933, 1932, 1931, 1930, 1929, 1928, 1927, 1926, 1925, 1924, 1923, 1921, 1920
207 ROOSEVELT RD E	2014, 2010, 2006, 2004, 2003, 2001, 1999, 1996, 1995, 1992, 1991, 1990, 1986, 1985, 1981, 1980, 1976, 1975, 1972, 1971, 1970, 1967, 1966, 1965, 1964, 1962, 1961, 1960, 1958, 1956, 1955, 1954, 1951, 1950, 1949, 1948, 1947, 1946, 1945, 1944, 1942, 1940, 1939, 1938, 1937, 1936, 1935, 1934, 1933, 1932, 1931, 1930, 1929, 1928, 1927, 1926, 1925, 1924, 1923, 1921, 1920
208 ROOSEVELT RD E	2014, 2010, 2006, 2004, 2003, 2001, 2000, 1999, 1996, 1995, 1992, 1991, 1990, 1986, 1985, 1981, 1980, 1976, 1975, 1972, 1971, 1970, 1967, 1966, 1965, 1964, 1963, 1962, 1961, 1960, 1958, 1957, 1956, 1955, 1954, 1952, 1951, 1950, 1949, 1948, 1947, 1946, 1945, 1944, 1942, 1940, 1939, 1938, 1937, 1936, 1935, 1934, 1933, 1932, 1931, 1930, 1929, 1928, 1927, 1926, 1925, 1924, 1923, 1921, 1920
21 LA LINDA DR	2014, 2010, 2004, 2003, 2001, 2000, 1999, 1996, 1995, 1992, 1991, 1990, 1986, 1985, 1981, 1980, 1976, 1975, 1972, 1971, 1970, 1967, 1966, 1965, 1962, 1961, 1958, 1956, 1955, 1951, 1949, 1947, 1946, 1945, 1944, 1942, 1940, 1939, 1938, 1937, 1936, 1935, 1934, 1933, 1932, 1931, 1930, 1929, 1928, 1927, 1926, 1925, 1924, 1923, 1921, 1920

Address Researched	Address Not Identified in Research Source
211 E ROOSEVELT RD	2014, 2010, 2004, 2003, 2001, 2000, 1999, 1996, 1995, 1992, 1991, 1990, 1986, 1985, 1981, 1976, 1972, 1971, 1970, 1969, 1967, 1966, 1965, 1963, 1962, 1961, 1958, 1956, 1955, 1952, 1951, 1949, 1947, 1946, 1945, 1944, 1942, 1940, 1939, 1938, 1937, 1936, 1935, 1934, 1933, 1932, 1931, 1930, 1929, 1928, 1927, 1926, 1925, 1924, 1923, 1921, 1920
211 ROOSEVELT RD E	2014, 2010, 2006, 2004, 2003, 2001, 1999, 1996, 1995, 1992, 1991, 1990, 1986, 1985, 1981, 1980, 1976, 1975, 1972, 1971, 1970, 1967, 1966, 1965, 1964, 1962, 1961, 1960, 1958, 1956, 1955, 1954, 1951, 1950, 1949, 1948, 1947, 1946, 1945, 1944, 1942, 1940, 1939, 1938, 1937, 1936, 1935, 1934, 1933, 1932, 1931, 1930, 1929, 1928, 1927, 1926, 1925, 1924, 1923, 1921, 1920
215 E ROOSEVELT RD	2014, 2010, 2004, 2003, 2001, 2000, 1999, 1996, 1995, 1992, 1990, 1986, 1981, 1980, 1976, 1975, 1972, 1971, 1970, 1969, 1967, 1966, 1965, 1963, 1962, 1961, 1960, 1958, 1957, 1956, 1955, 1952, 1951, 1949, 1947, 1946, 1945, 1944, 1942, 1940, 1939, 1938, 1937, 1936, 1935, 1934, 1933, 1932, 1931, 1930, 1929, 1928, 1927, 1926, 1925, 1924, 1923, 1921, 1920
215 ROOSEVELT RD E	2014, 2010, 2006, 2004, 2003, 2001, 1999, 1996, 1995, 1992, 1991, 1990, 1986, 1985, 1981, 1980, 1976, 1975, 1972, 1971, 1970, 1967, 1966, 1965, 1964, 1962, 1961, 1960, 1958, 1956, 1955, 1954, 1951, 1950, 1949, 1948, 1947, 1946, 1945, 1944, 1942, 1940, 1939, 1938, 1937, 1936, 1935, 1934, 1933, 1932, 1931, 1930, 1929, 1928, 1927, 1926, 1925, 1924, 1923, 1921, 1920
217 E ROOSEVELT RD	2014, 2010, 2004, 2003, 2001, 2000, 1999, 1996, 1995, 1992, 1990, 1986, 1981, 1976, 1972, 1971, 1970, 1969, 1967, 1966, 1965, 1963, 1962, 1961, 1960, 1958, 1956, 1955, 1954, 1952, 1951, 1949, 1947, 1946, 1945, 1944, 1942, 1940, 1939, 1938, 1937, 1936, 1935, 1934, 1933, 1932, 1931, 1930, 1929, 1928, 1927, 1926, 1925, 1924, 1923, 1921, 1920
217 E Roosevelt Rd	2014, 2006, 2004, 2003, 2001, 2000, 1999, 1996, 1995, 1992, 1991, 1990, 1986, 1985, 1981, 1980, 1976, 1975, 1972, 1971, 1970, 1969, 1967, 1966, 1965, 1964, 1963, 1962, 1961, 1960, 1958, 1957, 1956, 1955, 1954, 1952, 1951, 1950, 1949, 1948, 1947, 1946, 1945, 1944, 1942, 1940, 1939, 1938, 1937, 1936, 1935, 1934, 1933, 1932, 1931, 1930, 1929, 1928, 1927, 1926, 1925, 1924, 1923, 1921, 1920
217 E Roosevelt Rd	2014, 2006, 2004, 2003, 2001, 2000, 1999, 1996, 1995, 1992, 1991, 1990, 1986, 1985, 1981, 1980, 1976, 1975, 1972, 1971, 1970, 1969, 1967, 1966, 1965, 1964, 1963, 1962, 1961, 1960, 1958, 1957, 1956, 1955, 1954, 1952, 1951, 1950, 1949, 1948, 1947, 1946, 1945, 1944, 1942, 1940, 1939, 1938, 1937, 1936, 1935, 1934, 1933, 1932, 1931, 1930, 1929, 1928, 1927, 1926, 1925, 1924, 1923, 1921, 1920
217 ROOSEVELT RD E	2014, 2010, 2006, 2004, 2003, 2001, 1999, 1996, 1995, 1992, 1991, 1990, 1986, 1985, 1981, 1980, 1976, 1975, 1972, 1971, 1970, 1967, 1966, 1965, 1964, 1962, 1961, 1960, 1958, 1956, 1955, 1954, 1951, 1950, 1949, 1948, 1947, 1946, 1945, 1944, 1942, 1940, 1939, 1938, 1937, 1936, 1935, 1934, 1933, 1932, 1931, 1930, 1929, 1928, 1927, 1926, 1925, 1924, 1923, 1921, 1920
22 LA LINDA DR	2014, 2010, 2006, 2004, 2003, 2001, 2000, 1999, 1996, 1995, 1992, 1991, 1990, 1986, 1985, 1981, 1980, 1976, 1975, 1972, 1971, 1970, 1967, 1966, 1965, 1962, 1961, 1958, 1956, 1955, 1954, 1951, 1950, 1949, 1948, 1947, 1946, 1945, 1944, 1942, 1940, 1939, 1938, 1937, 1936, 1935, 1934, 1933, 1932, 1931, 1930, 1929, 1928, 1927, 1926, 1925, 1924, 1923, 1921, 1920
22 LA LINDA DR E	2014, 2010, 2006, 2004, 2003, 2001, 1999, 1996, 1995, 1992, 1991, 1990, 1986, 1985, 1981, 1980, 1976, 1975, 1972, 1971, 1970, 1969, 1967, 1966, 1965, 1964, 1963, 1962, 1961, 1960, 1958, 1957, 1956, 1955, 1954, 1952, 1951, 1950, 1949, 1948, 1947, 1946, 1945, 1944, 1942, 1940, 1939, 1938, 1937, 1936, 1935, 1934, 1933, 1932, 1931, 1930, 1929, 1928, 1927, 1926, 1925, 1924, 1923, 1921, 1920
23 LA LINDA DR	2014, 2010, 2006, 2004, 2003, 2001, 2000, 1999, 1996, 1995, 1992, 1990, 1986, 1981, 1980, 1976, 1975, 1972, 1971, 1970, 1969, 1967, 1966, 1965, 1964, 1963, 1962, 1961, 1960, 1958, 1957, 1956, 1955, 1954, 1952, 1951, 1950, 1949, 1948, 1947, 1946, 1945, 1944, 1942, 1940, 1939, 1938, 1937, 1936, 1935, 1934, 1933, 1932, 1931, 1930, 1929, 1928, 1927, 1926, 1925, 1924, 1923, 1921, 1920

Address Researched	Address Not Identified in Research Source
24 LA LINDA DR	2014, 2010, 2004, 2003, 2001, 2000, 1999, 1996, 1995, 1992, 1990, 1986, 1981, 1980, 1976, 1975, 1972, 1971, 1970, 1967, 1966, 1965, 1962, 1961, 1958, 1956, 1955, 1954, 1951, 1950, 1949, 1948, 1947, 1946, 1945, 1944, 1942, 1940, 1939, 1938, 1937, 1936, 1935, 1934, 1933, 1932, 1931, 1930, 1929, 1928, 1927, 1926, 1925, 1924, 1923, 1921, 1920
24 LA LINDA DR E	2014, 2010, 2006, 2004, 2003, 2001, 1999, 1996, 1995, 1992, 1991, 1990, 1986, 1985, 1981, 1980, 1976, 1975, 1972, 1971, 1970, 1969, 1967, 1966, 1965, 1964, 1963, 1962, 1961, 1960, 1958, 1957, 1956, 1955, 1954, 1952, 1951, 1950, 1949, 1948, 1947, 1946, 1945, 1944, 1942, 1940, 1939, 1938, 1937, 1936, 1935, 1934, 1933, 1932, 1931, 1930, 1929, 1928, 1927, 1926, 1925, 1924, 1923, 1921, 1920
25 LA LINDA DR	2014, 2010, 2004, 2003, 2001, 2000, 1999, 1996, 1995, 1992, 1990, 1986, 1981, 1980, 1976, 1975, 1972, 1971, 1970, 1967, 1966, 1965, 1962, 1961, 1960, 1958, 1956, 1955, 1951, 1949, 1947, 1946, 1945, 1942, 1940, 1938, 1937, 1936, 1934, 1933, 1932, 1931, 1930, 1929, 1928, 1927, 1926, 1925, 1924, 1923, 1921, 1920
25 La Linda Dr	2010, 2006, 2004, 2003, 2001, 2000, 1999, 1996, 1995, 1992, 1991, 1990, 1986, 1985, 1981, 1980, 1976, 1975, 1972, 1971, 1970, 1969, 1967, 1966, 1965, 1964, 1963, 1962, 1961, 1960, 1958, 1957, 1956, 1955, 1954, 1952, 1951, 1950, 1949, 1948, 1947, 1946, 1945, 1944, 1942, 1940, 1939, 1938, 1937, 1936, 1935, 1934, 1933, 1932, 1931, 1930, 1929, 1928, 1927, 1926, 1925, 1924, 1923, 1921, 1920
25 La Linda Dr	2010, 2006, 2004, 2003, 2001, 2000, 1999, 1996, 1995, 1992, 1991, 1990, 1986, 1985, 1981, 1980, 1976, 1975, 1972, 1971, 1970, 1969, 1967, 1966, 1965, 1964, 1963, 1962, 1961, 1960, 1958, 1957, 1956, 1955, 1954, 1952, 1951, 1950, 1949, 1948, 1947, 1946, 1945, 1944, 1942, 1940, 1939, 1938, 1937, 1936, 1935, 1934, 1933, 1932, 1931, 1930, 1929, 1928, 1927, 1926, 1925, 1924, 1923, 1921, 1920
25 LA LINDA DR E	2014, 2010, 2006, 2004, 2003, 2001, 1999, 1996, 1995, 1992, 1991, 1990, 1986, 1985, 1981, 1980, 1976, 1975, 1972, 1971, 1970, 1969, 1967, 1966, 1965, 1964, 1963, 1962, 1961, 1960, 1958, 1957, 1956, 1955, 1954, 1952, 1951, 1950, 1949, 1948, 1947, 1946, 1945, 1944, 1942, 1940, 1939, 1938, 1937, 1936, 1935, 1934, 1933, 1932, 1931, 1930, 1929, 1928, 1927, 1926, 1925, 1924, 1923, 1921, 1920
259 E ROOSEVELT RD	2014, 2010, 2004, 2003, 2001, 2000, 1999, 1996, 1995, 1992, 1990, 1986, 1985, 1981, 1976, 1972, 1971, 1970, 1969, 1967, 1966, 1965, 1963, 1962, 1961, 1958, 1956, 1955, 1952, 1951, 1949, 1948, 1947, 1946, 1945, 1944, 1942, 1940, 1939, 1938, 1937, 1936, 1935, 1934, 1933, 1932, 1931, 1930, 1929, 1928, 1927, 1926, 1925, 1924, 1923, 1921, 1920
259 ROOSEVELT RD E	2014, 2010, 2006, 2004, 2003, 2001, 1999, 1996, 1995, 1992, 1991, 1990, 1986, 1985, 1981, 1980, 1976, 1975, 1972, 1971, 1970, 1967, 1966, 1965, 1964, 1962, 1961, 1960, 1958, 1956, 1955, 1954, 1951, 1950, 1949, 1948, 1947, 1946, 1945, 1944, 1942, 1940, 1939, 1938, 1937, 1936, 1935, 1934, 1933, 1932, 1931, 1930, 1929, 1928, 1927, 1926, 1925, 1924, 1923, 1921, 1920
26 LA LINDA DR	2014, 2010, 2004, 2003, 2001, 2000, 1999, 1996, 1995, 1992, 1991, 1990, 1986, 1985, 1981, 1980, 1976, 1975, 1972, 1971, 1970, 1967, 1966, 1965, 1962, 1961, 1958, 1956, 1955, 1951, 1949, 1947, 1946, 1945, 1944, 1942, 1940, 1939, 1938, 1937, 1936, 1935, 1934, 1933, 1932, 1931, 1930, 1929, 1928, 1927, 1926, 1925, 1924, 1923, 1921, 1920
26 LA LINDA DR E	2014, 2010, 2006, 2004, 2003, 2001, 1999, 1996, 1995, 1992, 1991, 1990, 1986, 1985, 1981, 1980, 1976, 1975, 1972, 1971, 1970, 1969, 1967, 1966, 1965, 1964, 1963, 1962, 1961, 1960, 1958, 1957, 1956, 1955, 1954, 1952, 1951, 1950, 1949, 1948, 1947, 1946, 1945, 1944, 1942, 1940, 1939, 1938, 1937, 1936, 1935, 1934, 1933, 1932, 1931, 1930, 1929, 1928, 1927, 1926, 1925, 1924, 1923, 1921, 1920
27 LA LINDA DR	2014, 2010, 2004, 2003, 2001, 2000, 1999, 1996, 1995, 1992, 1991, 1990, 1986, 1985, 1981, 1980, 1976, 1975, 1972, 1971, 1970, 1967, 1966, 1965, 1964, 1962, 1961, 1958, 1956, 1955, 1954, 1952, 1951, 1950, 1949, 1948, 1947, 1946, 1945, 1944, 1942, 1940, 1939, 1938, 1937, 1936, 1935, 1934, 1933, 1932, 1931, 1930, 1929, 1928, 1927, 1926, 1925, 1924, 1923, 1921, 1920

Address Researched	Address Not Identified in Research Source
27 LA LINDA DR E	2014, 2010, 2006, 2004, 2003, 2001, 1999, 1996, 1995, 1992, 1991, 1990, 1986, 1985, 1981, 1980, 1976, 1975, 1972, 1971, 1970, 1969, 1967, 1966, 1965, 1964, 1963, 1962, 1961, 1960, 1958, 1957, 1956, 1955, 1954, 1952, 1951, 1950, 1949, 1948, 1947, 1946, 1945, 1944, 1942, 1940, 1939, 1938, 1937, 1936, 1935, 1934, 1933, 1932, 1931, 1930, 1929, 1928, 1927, 1926, 1925, 1924, 1923, 1921, 1920
28 LA LINDA DR	2014, 2010, 2004, 2003, 2001, 2000, 1999, 1996, 1995, 1992, 1991, 1990, 1986, 1985, 1981, 1980, 1976, 1975, 1972, 1971, 1970, 1967, 1966, 1965, 1962, 1961, 1958, 1956, 1955, 1954, 1952, 1951, 1950, 1949, 1948, 1947, 1946, 1945, 1944, 1942, 1940, 1939, 1938, 1937, 1936, 1935, 1934, 1933, 1932, 1931, 1930, 1929, 1928, 1927, 1926, 1925, 1924, 1923, 1921, 1920
28 LA LINDA DR E	2014, 2010, 2006, 2004, 2003, 2001, 1999, 1996, 1995, 1992, 1991, 1990, 1986, 1985, 1981, 1980, 1976, 1975, 1972, 1971, 1970, 1969, 1967, 1966, 1965, 1964, 1963, 1962, 1961, 1960, 1958, 1957, 1956, 1955, 1954, 1952, 1951, 1950, 1949, 1948, 1947, 1946, 1945, 1944, 1942, 1940, 1939, 1938, 1937, 1936, 1935, 1934, 1933, 1932, 1931, 1930, 1929, 1928, 1927, 1926, 1925, 1924, 1923, 1921, 1920
30 LA LINDA DR	2014, 2010, 2004, 2003, 2001, 2000, 1999, 1996, 1995, 1992, 1991, 1990, 1986, 1981, 1980, 1976, 1975, 1972, 1971, 1970, 1967, 1966, 1965, 1962, 1961, 1958, 1956, 1955, 1954, 1952, 1951, 1950, 1949, 1948, 1947, 1946, 1945, 1944, 1942, 1940, 1939, 1938, 1937, 1936, 1935, 1934, 1933, 1932, 1931, 1930, 1929, 1928, 1927, 1926, 1925, 1924, 1923, 1921, 1920
30 LA LINDA DR E	2014, 2010, 2006, 2004, 2003, 2001, 1999, 1996, 1995, 1992, 1991, 1990, 1986, 1985, 1981, 1980, 1976, 1975, 1972, 1971, 1970, 1969, 1967, 1966, 1965, 1964, 1963, 1962, 1961, 1960, 1958, 1957, 1956, 1955, 1954, 1952, 1951, 1950, 1949, 1948, 1947, 1946, 1945, 1944, 1942, 1940, 1939, 1938, 1937, 1936, 1935, 1934, 1933, 1932, 1931, 1930, 1929, 1928, 1927, 1926, 1925, 1924, 1923, 1921, 1920
32 LA LINDA DR	2014, 2010, 2004, 2003, 2001, 2000, 1999, 1996, 1995, 1992, 1990, 1986, 1981, 1980, 1976, 1975, 1972, 1971, 1970, 1967, 1966, 1965, 1962, 1961, 1958, 1956, 1955, 1951, 1949, 1947, 1946, 1945, 1942, 1940, 1938, 1937, 1936, 1934, 1933, 1932, 1931, 1930, 1929, 1928, 1927, 1926, 1925, 1924, 1923, 1921, 1920
32 LA LINDA DR E	2014, 2010, 2006, 2004, 2003, 2001, 1999, 1996, 1995, 1992, 1991, 1990, 1986, 1985, 1981, 1980, 1976, 1975, 1972, 1971, 1970, 1969, 1967, 1966, 1965, 1964, 1963, 1962, 1961, 1960, 1958, 1957, 1956, 1955, 1954, 1952, 1951, 1950, 1949, 1948, 1947, 1946, 1945, 1944, 1942, 1940, 1939, 1938, 1937, 1936, 1935, 1934, 1933, 1932, 1931, 1930, 1929, 1928, 1927, 1926, 1925, 1924, 1923, 1921, 1920
325 E ROOSEVELT RD	2014, 2010, 2006, 2004, 2003, 2001, 2000, 1999, 1996, 1995, 1992, 1991, 1990, 1986, 1981, 1976, 1972, 1971, 1970, 1969, 1967, 1966, 1965, 1963, 1962, 1961, 1958, 1956, 1955, 1952, 1951, 1949, 1948, 1947, 1946, 1945, 1944, 1942, 1940, 1939, 1938, 1937, 1936, 1935, 1934, 1933, 1932, 1931, 1930, 1929, 1928, 1927, 1926, 1925, 1924, 1923, 1921, 1920
325 ROOSEVELT RD E	2014, 2010, 2006, 2004, 2003, 2001, 1999, 1996, 1995, 1992, 1991, 1990, 1986, 1985, 1981, 1980, 1976, 1975, 1972, 1971, 1970, 1967, 1966, 1965, 1964, 1962, 1961, 1960, 1958, 1956, 1955, 1954, 1951, 1950, 1949, 1948, 1947, 1946, 1945, 1944, 1942, 1940, 1939, 1938, 1937, 1936, 1935, 1934, 1933, 1932, 1931, 1930, 1929, 1928, 1927, 1926, 1925, 1924, 1923, 1921, 1920
333 E MARSHALL PL	2014, 2010, 2004, 2003, 2001, 2000, 1999, 1996, 1995, 1992, 1990, 1986, 1981, 1976, 1972, 1971, 1970, 1969, 1967, 1966, 1965, 1964, 1963, 1962, 1961, 1960, 1958, 1957, 1956, 1955, 1954, 1952, 1951, 1950, 1949, 1948, 1947, 1946, 1945, 1944, 1942, 1940, 1939, 1938, 1937, 1936, 1935, 1934, 1933, 1932, 1931, 1930, 1929, 1928, 1927, 1926, 1925, 1924, 1923, 1921, 1920
335 E MARSHALL PL	2014, 2010, 2004, 2003, 2001, 2000, 1999, 1996, 1995, 1992, 1990, 1986, 1985, 1981, 1980, 1976, 1972, 1971, 1970, 1969, 1967, 1966, 1965, 1964, 1963, 1962, 1961, 1960, 1958, 1957, 1956, 1955, 1954, 1952, 1951, 1950, 1949, 1948, 1947, 1946, 1945, 1944, 1942, 1940, 1939, 1938, 1937, 1936, 1935, 1934, 1933, 1932, 1931, 1930, 1929, 1928, 1927, 1926, 1925, 1924, 1923, 1921, 1920

Address Researched	Address Not Identified in Research Source
34 LA LINDA DR	2014, 2010, 2004, 2003, 2001, 2000, 1999, 1996, 1995, 1992, 1990, 1986, 1981, 1980, 1976, 1975, 1972, 1971, 1970, 1967, 1966, 1965, 1962, 1961, 1958, 1956, 1955, 1951, 1949, 1947, 1946, 1945, 1942, 1940, 1938, 1937, 1936, 1934, 1933, 1932, 1931, 1930, 1929, 1928, 1927, 1926, 1925, 1924, 1923, 1921, 1920
34 LA LINDA DR E	2014, 2010, 2006, 2004, 2003, 2001, 1999, 1996, 1995, 1992, 1991, 1990, 1986, 1985, 1981, 1980, 1976, 1975, 1972, 1971, 1970, 1969, 1967, 1966, 1965, 1964, 1963, 1962, 1961, 1960, 1958, 1957, 1956, 1955, 1954, 1952, 1951, 1950, 1949, 1948, 1947, 1946, 1945, 1944, 1942, 1940, 1939, 1938, 1937, 1936, 1935, 1934, 1933, 1932, 1931, 1930, 1929, 1928, 1927, 1926, 1925, 1924, 1923, 1921, 1920
345 E ROOSEVELT RD	2014, 2010, 2004, 2003, 2001, 2000, 1999, 1996, 1995, 1992, 1990, 1986, 1981, 1976, 1972, 1971, 1970, 1969, 1967, 1966, 1965, 1963, 1962, 1961, 1958, 1957, 1956, 1955, 1954, 1952, 1951, 1950, 1949, 1948, 1947, 1946, 1945, 1944, 1942, 1940, 1939, 1938, 1937, 1936, 1935, 1934, 1933, 1932, 1931, 1930, 1929, 1928, 1927, 1926, 1925, 1924, 1923, 1921, 1920
345 E Roosevelt Rd	2014, 2006, 2004, 2003, 2001, 2000, 1999, 1996, 1995, 1992, 1991, 1990, 1986, 1985, 1981, 1980, 1976, 1975, 1972, 1971, 1970, 1969, 1967, 1966, 1965, 1964, 1963, 1962, 1961, 1960, 1958, 1957, 1956, 1955, 1954, 1952, 1951, 1950, 1949, 1948, 1947, 1946, 1945, 1944, 1942, 1940, 1939, 1938, 1937, 1936, 1935, 1934, 1933, 1932, 1931, 1930, 1929, 1928, 1927, 1926, 1925, 1924, 1923, 1921, 1920
345 E Roosevelt Rd	2014, 2006, 2004, 2003, 2001, 2000, 1999, 1996, 1995, 1992, 1991, 1990, 1986, 1985, 1981, 1980, 1976, 1975, 1972, 1971, 1970, 1969, 1967, 1966, 1965, 1964, 1963, 1962, 1961, 1960, 1958, 1957, 1956, 1955, 1954, 1952, 1951, 1950, 1949, 1948, 1947, 1946, 1945, 1944, 1942, 1940, 1939, 1938, 1937, 1936, 1935, 1934, 1933, 1932, 1931, 1930, 1929, 1928, 1927, 1926, 1925, 1924, 1923, 1921, 1920
345 ROOSEVELT RD E	2014, 2010, 2006, 2004, 2003, 2001, 1999, 1996, 1995, 1992, 1991, 1990, 1986, 1985, 1981, 1980, 1976, 1975, 1972, 1971, 1970, 1967, 1966, 1965, 1964, 1962, 1961, 1960, 1958, 1957, 1956, 1955, 1954, 1952, 1951, 1950, 1949, 1948, 1947, 1946, 1945, 1944, 1942, 1940, 1939, 1938, 1937, 1936, 1935, 1934, 1933, 1932, 1931, 1930, 1929, 1928, 1927, 1926, 1925, 1924, 1923, 1921, 1920
349 E ROOSEVELT RD	2014, 2010, 2004, 2003, 2001, 2000, 1999, 1996, 1995, 1992, 1991, 1990, 1986, 1985, 1981, 1980, 1976, 1975, 1972, 1971, 1970, 1969, 1967, 1966, 1965, 1963, 1962, 1961, 1958, 1956, 1955, 1952, 1951, 1950, 1949, 1948, 1947, 1946, 1945, 1944, 1942, 1940, 1939, 1938, 1937, 1936, 1935, 1934, 1933, 1932, 1931, 1930, 1929, 1928, 1927, 1926, 1925, 1924, 1923, 1921, 1920
349 ROOSEVELT RD E	2014, 2010, 2006, 2004, 2003, 2001, 1999, 1996, 1995, 1992, 1991, 1990, 1986, 1985, 1981, 1980, 1976, 1975, 1972, 1971, 1970, 1967, 1966, 1965, 1964, 1962, 1961, 1960, 1958, 1956, 1955, 1954, 1952, 1951, 1950, 1949, 1948, 1947, 1946, 1945, 1944, 1942, 1940, 1939, 1938, 1937, 1936, 1935, 1934, 1933, 1932, 1931, 1930, 1929, 1928, 1927, 1926, 1925, 1924, 1923, 1921, 1920
35 LA LINDA DR	2014, 2010, 2004, 2003, 2001, 2000, 1999, 1996, 1995, 1992, 1991, 1990, 1986, 1981, 1980, 1976, 1975, 1972, 1971, 1970, 1967, 1966, 1965, 1962, 1961, 1958, 1956, 1955, 1951, 1949, 1948, 1947, 1946, 1945, 1944, 1942, 1940, 1939, 1938, 1937, 1936, 1935, 1934, 1933, 1932, 1931, 1930, 1929, 1928, 1927, 1926, 1925, 1924, 1923, 1921, 1920
35 LA LINDA DR E	2014, 2010, 2006, 2004, 2003, 2001, 1999, 1996, 1995, 1992, 1991, 1990, 1986, 1985, 1981, 1980, 1976, 1975, 1972, 1971, 1970, 1969, 1967, 1966, 1965, 1964, 1963, 1962, 1961, 1960, 1958, 1957, 1956, 1955, 1954, 1952, 1951, 1950, 1949, 1948, 1947, 1946, 1945, 1944, 1942, 1940, 1939, 1938, 1937, 1936, 1935, 1934, 1933, 1932, 1931, 1930, 1929, 1928, 1927, 1926, 1925, 1924, 1923, 1921, 1920
359 E ROOSEVELT RD	2014, 2010, 2006, 2004, 2003, 2001, 2000, 1999, 1996, 1995, 1992, 1991, 1990, 1986, 1985, 1981, 1980, 1976, 1975, 1972, 1971, 1970, 1969, 1967, 1966, 1965, 1964, 1963, 1962, 1961, 1960, 1958, 1957, 1956, 1955, 1954, 1952, 1951, 1950, 1949, 1947, 1946, 1945, 1944, 1942, 1940, 1939, 1938, 1937, 1936, 1935, 1934, 1933, 1932, 1931, 1930, 1929, 1928, 1927, 1926, 1925, 1924, 1923, 1921, 1920

Address Researched	Address Not Identified in Research Source
36 LA LINDA DR	2014, 2010, 2004, 2003, 2001, 2000, 1999, 1996, 1995, 1992, 1990, 1986, 1985, 1981, 1980, 1976, 1975, 1972, 1971, 1970, 1967, 1966, 1965, 1962, 1961, 1958, 1956, 1955, 1951, 1949, 1947, 1946, 1945, 1944, 1942, 1940, 1938, 1937, 1936, 1934, 1933, 1932, 1931, 1930, 1929, 1928, 1927, 1926, 1925, 1924, 1923, 1921, 1920
36 La Linda Dr	2006, 2004, 2003, 2001, 2000, 1999, 1996, 1995, 1992, 1991, 1990, 1986, 1985, 1981, 1980, 1976, 1975, 1972, 1971, 1970, 1969, 1967, 1966, 1965, 1964, 1963, 1962, 1961, 1960, 1958, 1957, 1956, 1955, 1954, 1952, 1951, 1950, 1949, 1948, 1947, 1946, 1945, 1944, 1942, 1940, 1939, 1938, 1937, 1936, 1935, 1934, 1933, 1932, 1931, 1930, 1929, 1928, 1927, 1926, 1925, 1924, 1923, 1921, 1920
36 La Linda Dr	2006, 2004, 2003, 2001, 2000, 1999, 1996, 1995, 1992, 1991, 1990, 1986, 1985, 1981, 1980, 1976, 1975, 1972, 1971, 1970, 1969, 1967, 1966, 1965, 1964, 1963, 1962, 1961, 1960, 1958, 1957, 1956, 1955, 1954, 1952, 1951, 1950, 1949, 1948, 1947, 1946, 1945, 1944, 1942, 1940, 1939, 1938, 1937, 1936, 1935, 1934, 1933, 1932, 1931, 1930, 1929, 1928, 1927, 1926, 1925, 1924, 1923, 1921, 1920
36 LA LINDA DR E	2014, 2010, 2006, 2004, 2003, 2001, 1999, 1996, 1995, 1992, 1991, 1990, 1986, 1985, 1981, 1980, 1976, 1975, 1972, 1971, 1970, 1969, 1967, 1966, 1965, 1964, 1963, 1962, 1961, 1960, 1958, 1957, 1956, 1955, 1954, 1952, 1951, 1950, 1949, 1948, 1947, 1946, 1945, 1944, 1942, 1940, 1939, 1938, 1937, 1936, 1935, 1934, 1933, 1932, 1931, 1930, 1929, 1928, 1927, 1926, 1925, 1924, 1923, 1921, 1920
38 LA LINDA DR	2014, 2010, 2004, 2003, 2001, 2000, 1999, 1996, 1995, 1992, 1991, 1990, 1986, 1985, 1981, 1980, 1976, 1975, 1972, 1971, 1970, 1967, 1966, 1965, 1962, 1961, 1958, 1956, 1955, 1951, 1949, 1947, 1946, 1945, 1944, 1942, 1940, 1938, 1937, 1936, 1934, 1933, 1932, 1931, 1930, 1929, 1928, 1927, 1926, 1925, 1924, 1923, 1921, 1920
38 LA LINDA DR E	2014, 2010, 2006, 2004, 2003, 2001, 1999, 1996, 1995, 1992, 1991, 1990, 1986, 1985, 1981, 1980, 1976, 1975, 1972, 1971, 1970, 1969, 1967, 1966, 1965, 1964, 1963, 1962, 1961, 1960, 1958, 1957, 1956, 1955, 1954, 1952, 1951, 1950, 1949, 1948, 1947, 1946, 1945, 1944, 1942, 1940, 1939, 1938, 1937, 1936, 1935, 1934, 1933, 1932, 1931, 1930, 1929, 1928, 1927, 1926, 1925, 1924, 1923, 1921, 1920
3824 LONG BEACH BLVD	2014, 2010, 2006, 2004, 2003, 2001, 2000, 1999, 1996, 1995, 1992, 1991, 1990, 1986, 1985, 1981, 1980, 1976, 1975, 1972, 1971, 1970, 1969, 1967, 1966, 1965, 1964, 1963, 1962, 1961, 1960, 1958, 1957, 1956, 1955, 1954, 1951, 1950, 1949, 1948, 1947, 1946, 1945, 1944, 1942, 1940, 1939, 1938, 1937, 1936, 1935, 1934, 1933, 1932, 1931, 1930, 1929, 1928, 1927, 1926, 1925, 1924, 1923, 1921, 1920
3826 LONG BEACH BLVD	2014, 2010, 2004, 2003, 2001, 2000, 1999, 1996, 1995, 1992, 1990, 1986, 1981, 1976, 1972, 1971, 1970, 1967, 1966, 1965, 1964, 1962, 1961, 1960, 1958, 1956, 1955, 1954, 1952, 1951, 1950, 1949, 1948, 1947, 1946, 1945, 1944, 1942, 1940, 1939, 1938, 1937, 1936, 1935, 1934, 1933, 1932, 1931, 1930, 1929, 1928, 1927, 1926, 1925, 1924, 1923, 1921, 1920
3826 Long Beach Blvd	2006, 2004, 2003, 2001, 2000, 1999, 1996, 1995, 1992, 1991, 1990, 1986, 1985, 1981, 1980, 1976, 1975, 1972, 1971, 1970, 1969, 1967, 1966, 1965, 1964, 1963, 1962, 1961, 1960, 1958, 1957, 1956, 1955, 1954, 1952, 1951, 1950, 1949, 1948, 1947, 1946, 1945, 1944, 1942, 1940, 1939, 1938, 1937, 1936, 1935, 1934, 1933, 1932, 1931, 1930, 1929, 1928, 1927, 1926, 1925, 1924, 1923, 1921, 1920
3826 Long Beach Blvd	2006, 2004, 2003, 2001, 2000, 1999, 1996, 1995, 1992, 1991, 1990, 1986, 1985, 1981, 1980, 1976, 1975, 1972, 1971, 1970, 1969, 1967, 1966, 1965, 1964, 1963, 1962, 1961, 1960, 1958, 1957, 1956, 1955, 1954, 1952, 1951, 1950, 1949, 1948, 1947, 1946, 1945, 1944, 1942, 1940, 1939, 1938, 1937, 1936, 1935, 1934, 1933, 1932, 1931, 1930, 1929, 1928, 1927, 1926, 1925, 1924, 1923, 1921, 1920
3826 LONG BEACH BLVD N	2014, 2010, 2006, 2004, 2003, 2001, 1999, 1996, 1995, 1992, 1991, 1990, 1986, 1985, 1981, 1980, 1976, 1975, 1972, 1971, 1970, 1969, 1967, 1966, 1965, 1964, 1963, 1962, 1961, 1960, 1958, 1957, 1956, 1955, 1954, 1952, 1951, 1950, 1949, 1948, 1947, 1946, 1945, 1944, 1942, 1940, 1939, 1938, 1937, 1936, 1935, 1934, 1933, 1932, 1931, 1930, 1929, 1928, 1927, 1926, 1925, 1924, 1923, 1921, 1920

Address Researched	Address Not Identified in Research Source
3827 LONG BEACH BLVD	2014, 2010, 2004, 2003, 2001, 2000, 1999, 1996, 1995, 1992, 1991, 1990, 1986, 1985, 1981, 1980, 1976, 1975, 1972, 1971, 1970, 1967, 1966, 1965, 1964, 1962, 1961, 1960, 1958, 1956, 1955, 1954, 1952, 1951, 1950, 1949, 1948, 1947, 1946, 1945, 1944, 1942, 1940, 1939, 1938, 1937, 1936, 1935, 1934, 1933, 1932, 1931, 1930, 1929, 1928, 1927, 1926, 1925, 1924, 1923, 1921, 1920
3827 LONG BEACH BLVD N	2014, 2010, 2006, 2004, 2003, 2001, 1999, 1996, 1995, 1992, 1991, 1990, 1986, 1985, 1981, 1980, 1976, 1975, 1972, 1971, 1970, 1969, 1967, 1966, 1965, 1964, 1963, 1962, 1961, 1960, 1958, 1957, 1956, 1955, 1954, 1952, 1951, 1950, 1949, 1948, 1947, 1946, 1945, 1944, 1942, 1940, 1939, 1938, 1937, 1936, 1935, 1934, 1933, 1932, 1931, 1930, 1929, 1928, 1927, 1926, 1925, 1924, 1923, 1921, 1920
3832 LONG BEACH BLVD	2014, 2010, 2004, 2003, 2001, 2000, 1999, 1996, 1995, 1992, 1990, 1981, 1976, 1972, 1971, 1970, 1967, 1966, 1965, 1964, 1962, 1961, 1960, 1958, 1956, 1955, 1954, 1951, 1950, 1949, 1948, 1947, 1946, 1945, 1942, 1940, 1938, 1937, 1936, 1935, 1934, 1933, 1932, 1931, 1930, 1929, 1928, 1927, 1926, 1925, 1924, 1923, 1921, 1920
3832 Long Beach Blvd	2006, 2004, 2003, 2001, 2000, 1999, 1996, 1995, 1992, 1991, 1990, 1986, 1985, 1981, 1980, 1976, 1975, 1972, 1971, 1970, 1969, 1967, 1966, 1965, 1964, 1963, 1962, 1961, 1960, 1958, 1957, 1956, 1955, 1954, 1952, 1951, 1950, 1949, 1948, 1947, 1946, 1945, 1944, 1942, 1940, 1939, 1938, 1937, 1936, 1935, 1934, 1933, 1932, 1931, 1930, 1929, 1928, 1927, 1926, 1925, 1924, 1923, 1921, 1920
3832 Long Beach Blvd	2006, 2004, 2003, 2001, 2000, 1999, 1996, 1995, 1992, 1991, 1990, 1986, 1985, 1981, 1980, 1976, 1975, 1972, 1971, 1970, 1969, 1967, 1966, 1965, 1964, 1963, 1962, 1961, 1960, 1958, 1957, 1956, 1955, 1954, 1952, 1951, 1950, 1949, 1948, 1947, 1946, 1945, 1944, 1942, 1940, 1939, 1938, 1937, 1936, 1935, 1934, 1933, 1932, 1931, 1930, 1929, 1928, 1927, 1926, 1925, 1924, 1923, 1921, 1920
3832 LONG BEACH BLVD N	2014, 2010, 2006, 2004, 2003, 2001, 1999, 1996, 1995, 1992, 1991, 1990, 1986, 1985, 1981, 1980, 1976, 1975, 1972, 1971, 1970, 1969, 1967, 1966, 1965, 1964, 1963, 1962, 1961, 1960, 1958, 1957, 1956, 1955, 1954, 1952, 1951, 1950, 1949, 1948, 1947, 1946, 1945, 1944, 1942, 1940, 1939, 1938, 1937, 1936, 1935, 1934, 1933, 1932, 1931, 1930, 1929, 1928, 1927, 1926, 1925, 1924, 1923, 1921, 1920
3833 LONG BEACH BLVD	2014, 2010, 2004, 2003, 2001, 2000, 1999, 1996, 1995, 1992, 1990, 1986, 1981, 1976, 1972, 1971, 1970, 1966, 1965, 1964, 1962, 1961, 1960, 1958, 1956, 1955, 1954, 1952, 1951, 1950, 1949, 1948, 1947, 1946, 1945, 1944, 1942, 1940, 1939, 1938, 1937, 1936, 1935, 1934, 1933, 1932, 1931, 1930, 1929, 1928, 1927, 1926, 1925, 1924, 1923, 1921, 1920
3833 LONG BEACH BLVD N	2014, 2010, 2006, 2004, 2003, 2001, 1999, 1996, 1995, 1992, 1991, 1990, 1986, 1985, 1981, 1980, 1976, 1975, 1972, 1971, 1970, 1969, 1967, 1966, 1965, 1964, 1963, 1962, 1961, 1960, 1958, 1957, 1956, 1955, 1954, 1952, 1951, 1950, 1949, 1948, 1947, 1946, 1945, 1944, 1942, 1940, 1939, 1938, 1937, 1936, 1935, 1934, 1933, 1932, 1931, 1930, 1929, 1928, 1927, 1926, 1925, 1924, 1923, 1921, 1920
3834 LONG BEACH BLVD	2014, 2010, 2004, 2003, 2001, 2000, 1999, 1996, 1992, 1990, 1986, 1981, 1980, 1976, 1975, 1972, 1971, 1970, 1969, 1967, 1966, 1965, 1964, 1963, 1962, 1961, 1960, 1958, 1957, 1956, 1955, 1954, 1952, 1951, 1950, 1949, 1948, 1947, 1946, 1945, 1944, 1942, 1940, 1939, 1938, 1937, 1936, 1935, 1934, 1933, 1932, 1931, 1930, 1929, 1928, 1927, 1926, 1925, 1924, 1923, 1921, 1920
3834 Long Beach Blvd	2006, 2004, 2003, 2001, 2000, 1999, 1996, 1995, 1992, 1991, 1990, 1986, 1985, 1981, 1980, 1976, 1975, 1972, 1971, 1970, 1969, 1967, 1966, 1965, 1964, 1963, 1962, 1961, 1960, 1958, 1957, 1956, 1955, 1954, 1952, 1951, 1950, 1949, 1948, 1947, 1946, 1945, 1944, 1942, 1940, 1939, 1938, 1937, 1936, 1935, 1934, 1933, 1932, 1931, 1930, 1929, 1928, 1927, 1926, 1925, 1924, 1923, 1921, 1920
3834 Long Beach Blvd	2006, 2004, 2003, 2001, 2000, 1999, 1996, 1995, 1992, 1991, 1990, 1986, 1985, 1981, 1980, 1976, 1975, 1972, 1971, 1970, 1969, 1967, 1966, 1965, 1964, 1963, 1962, 1961, 1960, 1958, 1957, 1956, 1955, 1954, 1952, 1951, 1950, 1949, 1948, 1947, 1946, 1945, 1944, 1942, 1940, 1939, 1938, 1937, 1936, 1935, 1934, 1933, 1932, 1931, 1930, 1929, 1928, 1927, 1926, 1925, 1924, 1923, 1921, 1920

Address Researched	Address Not Identified in Research Source
3834 LONG BEACH BLVD N	2014, 2010, 2006, 2004, 2003, 2001, 1999, 1996, 1995, 1992, 1991, 1990, 1986, 1985, 1981, 1980, 1976, 1975, 1972, 1971, 1970, 1969, 1967, 1966, 1965, 1964, 1963, 1962, 1961, 1960, 1958, 1957, 1956, 1955, 1954, 1952, 1951, 1950, 1949, 1948, 1947, 1946, 1945, 1944, 1942, 1940, 1939, 1938, 1937, 1936, 1935, 1934, 1933, 1932, 1931, 1930, 1929, 1928, 1927, 1926, 1925, 1924, 1923, 1921, 1920
3835 LONG BEACH BLVD	2014, 2010, 2006, 2004, 2003, 2001, 2000, 1999, 1996, 1995, 1992, 1991, 1990, 1986, 1985, 1981, 1980, 1976, 1975, 1972, 1971, 1970, 1969, 1967, 1966, 1965, 1964, 1963, 1962, 1961, 1960, 1958, 1956, 1955, 1954, 1952, 1951, 1950, 1949, 1948, 1947, 1946, 1945, 1944, 1942, 1940, 1939, 1938, 1937, 1936, 1935, 1934, 1933, 1932, 1931, 1930, 1929, 1928, 1927, 1926, 1925, 1924, 1923, 1921, 1920
3836 LONG BEACH BLVD	2014, 2010, 2006, 2004, 2003, 2001, 2000, 1999, 1996, 1995, 1992, 1991, 1990, 1986, 1985, 1981, 1976, 1972, 1971, 1970, 1967, 1966, 1965, 1964, 1962, 1961, 1960, 1958, 1956, 1955, 1954, 1951, 1950, 1949, 1948, 1947, 1946, 1945, 1942, 1940, 1939, 1938, 1937, 1936, 1935, 1934, 1933, 1932, 1931, 1930, 1929, 1928, 1927, 1926, 1925, 1924, 1923, 1921, 1920
3836 LONG BEACH BLVD N	2014, 2010, 2006, 2004, 2003, 2001, 1999, 1996, 1995, 1992, 1991, 1990, 1986, 1985, 1981, 1980, 1976, 1975, 1972, 1971, 1970, 1969, 1967, 1966, 1965, 1964, 1963, 1962, 1961, 1960, 1958, 1957, 1956, 1955, 1954, 1952, 1951, 1950, 1949, 1948, 1947, 1946, 1945, 1944, 1942, 1940, 1939, 1938, 1937, 1936, 1935, 1934, 1933, 1932, 1931, 1930, 1929, 1928, 1927, 1926, 1925, 1924, 1923, 1921, 1920
3837 LONG BEACH BLVD	2014, 2010, 2006, 2004, 2003, 2001, 2000, 1999, 1996, 1995, 1992, 1991, 1990, 1986, 1985, 1981, 1980, 1976, 1975, 1972, 1971, 1970, 1966, 1965, 1964, 1961, 1960, 1958, 1956, 1955, 1954, 1952, 1951, 1950, 1949, 1948, 1947, 1946, 1945, 1944, 1942, 1940, 1939, 1938, 1937, 1936, 1935, 1934, 1933, 1932, 1931, 1930, 1929, 1928, 1927, 1926, 1925, 1924, 1923, 1921, 1920
3837 LONG BEACH BLVD N	2014, 2010, 2006, 2004, 2003, 2001, 1999, 1996, 1995, 1992, 1991, 1990, 1986, 1985, 1981, 1980, 1976, 1975, 1972, 1971, 1970, 1969, 1967, 1966, 1965, 1964, 1963, 1962, 1961, 1960, 1958, 1957, 1956, 1955, 1954, 1952, 1951, 1950, 1949, 1948, 1947, 1946, 1945, 1944, 1942, 1940, 1939, 1938, 1937, 1936, 1935, 1934, 1933, 1932, 1931, 1930, 1929, 1928, 1927, 1926, 1925, 1924, 1923, 1921, 1920
3838 LONG BEACH BLVD	2014, 2010, 2006, 2004, 2003, 2001, 2000, 1999, 1996, 1995, 1992, 1991, 1990, 1986, 1985, 1981, 1976, 1975, 1972, 1971, 1970, 1969, 1967, 1966, 1965, 1964, 1963, 1962, 1961, 1960, 1958, 1957, 1956, 1955, 1954, 1952, 1951, 1950, 1949, 1948, 1947, 1946, 1945, 1944, 1942, 1940, 1938, 1937, 1936, 1935, 1934, 1933, 1932, 1931, 1930, 1929, 1928, 1927, 1926, 1925, 1924, 1923, 1921, 1920
3838 LONG BEACH BLVD N	2014, 2010, 2006, 2004, 2003, 2001, 1999, 1996, 1995, 1992, 1991, 1990, 1986, 1985, 1981, 1980, 1976, 1975, 1972, 1971, 1970, 1969, 1967, 1966, 1965, 1964, 1963, 1962, 1961, 1960, 1958, 1957, 1956, 1955, 1954, 1952, 1951, 1950, 1949, 1948, 1947, 1946, 1945, 1944, 1942, 1940, 1939, 1938, 1937, 1936, 1935, 1934, 1933, 1932, 1931, 1930, 1929, 1928, 1927, 1926, 1925, 1924, 1923, 1921, 1920
3839 LONG BEACH BLVD	2014, 2010, 2004, 2003, 2001, 2000, 1999, 1996, 1995, 1992, 1976, 1972, 1970, 1969, 1967, 1966, 1965, 1964, 1962, 1961, 1960, 1958, 1957, 1956, 1955, 1954, 1952, 1951, 1950, 1949, 1948, 1947, 1946, 1945, 1944, 1942, 1940, 1939, 1938, 1937, 1936, 1935, 1934, 1933, 1932, 1931, 1930, 1929, 1928, 1927, 1926, 1925, 1924, 1923, 1921, 1920
3839 Long Beach Blvd	2006, 2004, 2003, 2001, 2000, 1999, 1996, 1995, 1992, 1991, 1990, 1986, 1985, 1981, 1980, 1976, 1975, 1972, 1971, 1970, 1969, 1967, 1966, 1965, 1964, 1963, 1962, 1961, 1960, 1958, 1957, 1956, 1955, 1954, 1952, 1951, 1950, 1949, 1948, 1947, 1946, 1945, 1944, 1942, 1940, 1939, 1938, 1937, 1936, 1935, 1934, 1933, 1932, 1931, 1930, 1929, 1928, 1927, 1926, 1925, 1924, 1923, 1921, 1920
3839 Long Beach Blvd	2006, 2004, 2003, 2001, 2000, 1999, 1996, 1995, 1992, 1991, 1990, 1986, 1985, 1981, 1980, 1976, 1975, 1972, 1971, 1970, 1969, 1967, 1966, 1965, 1964, 1963, 1962, 1961, 1960, 1958, 1957, 1956, 1955, 1954, 1952, 1951, 1950, 1949, 1948, 1947, 1946, 1945, 1944, 1942, 1940, 1939, 1938, 1937, 1936, 1935, 1934, 1933, 1932, 1931, 1930, 1929, 1928, 1927, 1926, 1925, 1924, 1923, 1921, 1920

Address Researched	Address Not Identified in Research Source
3839 LONG BEACH BLVD N	2014, 2010, 2006, 2004, 2003, 2001, 1999, 1996, 1995, 1992, 1991, 1990, 1986, 1985, 1981, 1980, 1976, 1975, 1972, 1971, 1970, 1969, 1967, 1966, 1965, 1964, 1963, 1962, 1961, 1960, 1958, 1957, 1956, 1955, 1954, 1952, 1951, 1950, 1949, 1948, 1947, 1946, 1945, 1944, 1942, 1940, 1939, 1938, 1937, 1936, 1935, 1934, 1933, 1932, 1931, 1930, 1929, 1928, 1927, 1926, 1925, 1924, 1923, 1921, 1920
3840 ELM AVE	2014, 2010, 2004, 2003, 2001, 1999, 1996, 1995, 1992, 1990, 1986, 1985, 1981, 1976, 1975, 1972, 1971, 1970, 1967, 1966, 1965, 1964, 1962, 1961, 1960, 1958, 1956, 1955, 1954, 1951, 1950, 1949, 1948, 1947, 1946, 1945, 1944, 1942, 1940, 1939, 1938, 1937, 1936, 1935, 1934, 1933, 1932, 1931, 1930, 1929, 1928, 1927, 1926, 1925, 1924, 1923, 1921, 1920
3840 LONG BEACH BLVD	2014, 2010, 2006, 2004, 2003, 2001, 2000, 1999, 1996, 1995, 1992, 1990, 1986, 1981, 1976, 1972, 1971, 1970, 1967, 1966, 1965, 1964, 1962, 1961, 1960, 1958, 1956, 1955, 1954, 1952, 1951, 1950, 1949, 1948, 1947, 1946, 1945, 1944, 1942, 1940, 1939, 1938, 1937, 1936, 1935, 1934, 1933, 1932, 1931, 1930, 1929, 1928, 1927, 1926, 1925, 1924, 1923, 1921, 1920
3840 LONG BEACH BLVD N	2014, 2010, 2006, 2004, 2003, 2001, 1999, 1996, 1995, 1992, 1991, 1990, 1986, 1985, 1981, 1980, 1976, 1975, 1972, 1971, 1970, 1969, 1967, 1966, 1965, 1964, 1963, 1962, 1961, 1960, 1958, 1957, 1956, 1955, 1954, 1952, 1951, 1950, 1949, 1948, 1947, 1946, 1945, 1944, 1942, 1940, 1939, 1938, 1937, 1936, 1935, 1934, 1933, 1932, 1931, 1930, 1929, 1928, 1927, 1926, 1925, 1924, 1923, 1921, 1920
3841 LONG BEACH BLVD	2014, 2010, 2006, 2004, 2003, 2001, 2000, 1999, 1996, 1995, 1992, 1991, 1990, 1986, 1985, 1981, 1980, 1976, 1975, 1972, 1971, 1970, 1969, 1967, 1966, 1965, 1964, 1962, 1961, 1960, 1958, 1956, 1955, 1954, 1952, 1951, 1950, 1949, 1948, 1947, 1946, 1945, 1944, 1942, 1940, 1939, 1938, 1937, 1936, 1935, 1934, 1933, 1932, 1931, 1930, 1929, 1928, 1927, 1926, 1925, 1924, 1923, 1921, 1920
3843 LONG BEACH BLVD	2014, 2010, 2006, 2004, 2003, 2001, 2000, 1999, 1996, 1995, 1992, 1991, 1990, 1986, 1985, 1981, 1976, 1975, 1972, 1971, 1970, 1967, 1966, 1965, 1964, 1962, 1961, 1960, 1958, 1956, 1955, 1954, 1952, 1951, 1950, 1949, 1948, 1947, 1946, 1945, 1944, 1942, 1940, 1939, 1938, 1937, 1936, 1935, 1934, 1933, 1932, 1931, 1930, 1929, 1928, 1927, 1926, 1925, 1924, 1923, 1921, 1920
3843 LONG BEACH BLVD N	2014, 2010, 2006, 2004, 2003, 2001, 1999, 1996, 1995, 1992, 1991, 1990, 1986, 1985, 1981, 1980, 1976, 1975, 1972, 1971, 1970, 1969, 1967, 1966, 1965, 1964, 1963, 1962, 1961, 1960, 1958, 1957, 1956, 1955, 1954, 1952, 1951, 1950, 1949, 1948, 1947, 1946, 1945, 1944, 1942, 1940, 1939, 1938, 1937, 1936, 1935, 1934, 1933, 1932, 1931, 1930, 1929, 1928, 1927, 1926, 1925, 1924, 1923, 1921, 1920
3844 E ELM AVE	2014, 2010, 2006, 2004, 2003, 2001, 2000, 1999, 1996, 1995, 1992, 1991, 1990, 1986, 1985, 1981, 1980, 1976, 1975, 1972, 1971, 1970, 1969, 1967, 1966, 1965, 1964, 1963, 1962, 1961, 1960, 1958, 1957, 1956, 1955, 1952, 1951, 1949, 1948, 1947, 1946, 1945, 1944, 1942, 1940, 1939, 1938, 1937, 1936, 1935, 1934, 1933, 1932, 1931, 1930, 1929, 1928, 1927, 1926, 1925, 1924, 1923, 1921, 1920
3844 ELM AVE	2014, 2010, 2004, 2003, 2001, 1999, 1996, 1995, 1992, 1990, 1986, 1981, 1976, 1972, 1971, 1970, 1967, 1966, 1965, 1964, 1962, 1961, 1960, 1958, 1956, 1955, 1954, 1951, 1950, 1949, 1948, 1947, 1946, 1945, 1944, 1942, 1940, 1939, 1938, 1937, 1936, 1935, 1934, 1933, 1932, 1931, 1930, 1929, 1928, 1927, 1926, 1925, 1924, 1923, 1921, 1920
3844 LONG BEACH BLVD	2014, 2010, 2004, 2003, 2001, 2000, 1999, 1996, 1995, 1992, 1990, 1986, 1985, 1981, 1976, 1972, 1971, 1966, 1965, 1964, 1963, 1962, 1961, 1960, 1958, 1957, 1956, 1955, 1954, 1952, 1951, 1950, 1949, 1948, 1947, 1946, 1945, 1944, 1942, 1940, 1939, 1938, 1937, 1936, 1935, 1934, 1933, 1932, 1931, 1930, 1929, 1928, 1927, 1926, 1925, 1924, 1923, 1921, 1920
3844 LONG BEACH BLVD N	2014, 2010, 2006, 2004, 2003, 2001, 1999, 1996, 1995, 1992, 1991, 1990, 1986, 1985, 1981, 1980, 1976, 1975, 1972, 1971, 1970, 1969, 1967, 1966, 1965, 1964, 1963, 1962, 1961, 1960, 1958, 1957, 1956, 1955, 1954, 1952, 1951, 1950, 1949, 1948, 1947, 1946, 1945, 1944, 1942, 1940, 1939, 1938, 1937, 1936, 1935, 1934, 1933, 1932, 1931, 1930, 1929, 1928, 1927, 1926, 1925, 1924, 1923, 1921, 1920

Address Researched	Address Not Identified in Research Source
3845 ELM AVE	2014, 2010, 2004, 2003, 2001, 1999, 1996, 1995, 1992, 1991, 1990, 1986, 1985, 1981, 1980, 1976, 1975, 1972, 1971, 1970, 1967, 1966, 1965, 1964, 1962, 1961, 1960, 1958, 1956, 1955, 1954, 1952, 1951, 1950, 1949, 1948, 1947, 1946, 1945, 1944, 1942, 1940, 1939, 1938, 1937, 1936, 1935, 1934, 1933, 1932, 1931, 1930, 1929, 1928, 1927, 1926, 1925, 1924, 1923, 1921, 1920
3845 LONG BEACH BLVD	2014, 2010, 2006, 2004, 2003, 2001, 2000, 1999, 1996, 1995, 1992, 1991, 1990, 1986, 1985, 1981, 1976, 1975, 1972, 1971, 1970, 1967, 1966, 1965, 1964, 1962, 1961, 1960, 1958, 1956, 1955, 1954, 1952, 1951, 1950, 1949, 1948, 1947, 1946, 1945, 1944, 1942, 1940, 1939, 1938, 1937, 1936, 1935, 1934, 1933, 1932, 1931, 1930, 1929, 1928, 1927, 1926, 1925, 1924, 1923, 1921, 1920
3845 LONG BEACH BLVD N	2014, 2010, 2006, 2004, 2003, 2001, 1999, 1996, 1995, 1992, 1991, 1990, 1986, 1985, 1981, 1980, 1976, 1975, 1972, 1971, 1970, 1969, 1967, 1966, 1965, 1964, 1963, 1962, 1961, 1960, 1958, 1957, 1956, 1955, 1954, 1952, 1951, 1950, 1949, 1948, 1947, 1946, 1945, 1944, 1942, 1940, 1939, 1938, 1937, 1936, 1935, 1934, 1933, 1932, 1931, 1930, 1929, 1928, 1927, 1926, 1925, 1924, 1923, 1921, 1920
3846 LONG BEACH BLVD	2014, 2010, 2006, 2004, 2003, 2001, 2000, 1999, 1996, 1995, 1992, 1990, 1986, 1985, 1981, 1980, 1976, 1975, 1972, 1971, 1970, 1969, 1967, 1966, 1965, 1964, 1963, 1962, 1961, 1960, 1958, 1957, 1956, 1955, 1954, 1952, 1951, 1950, 1949, 1948, 1947, 1946, 1945, 1944, 1942, 1940, 1939, 1938, 1937, 1936, 1935, 1934, 1933, 1932, 1931, 1930, 1929, 1928, 1927, 1926, 1925, 1924, 1923, 1921, 1920
3846 LONG BEACH BLVD N	2014, 2010, 2006, 2004, 2003, 2001, 1999, 1996, 1995, 1992, 1991, 1990, 1986, 1985, 1981, 1980, 1976, 1975, 1972, 1971, 1970, 1969, 1967, 1966, 1965, 1964, 1963, 1962, 1961, 1960, 1958, 1957, 1956, 1955, 1954, 1952, 1951, 1950, 1949, 1948, 1947, 1946, 1945, 1944, 1942, 1940, 1939, 1938, 1937, 1936, 1935, 1934, 1933, 1932, 1931, 1930, 1929, 1928, 1927, 1926, 1925, 1924, 1923, 1921, 1920
3849 E ELM AVE	2014, 2010, 2006, 2004, 2003, 2001, 2000, 1999, 1996, 1995, 1992, 1991, 1990, 1986, 1985, 1981, 1980, 1976, 1975, 1972, 1971, 1970, 1969, 1967, 1966, 1965, 1964, 1963, 1962, 1961, 1960, 1958, 1957, 1956, 1955, 1952, 1951, 1949, 1948, 1947, 1946, 1945, 1944, 1942, 1940, 1939, 1938, 1937, 1936, 1935, 1934, 1933, 1932, 1931, 1930, 1929, 1928, 1927, 1926, 1925, 1924, 1923, 1921, 1920
3849 ELM AVE	2014, 2010, 2004, 2003, 2001, 1999, 1996, 1995, 1992, 1991, 1990, 1986, 1985, 1981, 1980, 1976, 1975, 1972, 1971, 1970, 1967, 1966, 1965, 1964, 1962, 1961, 1960, 1958, 1956, 1955, 1954, 1951, 1950, 1949, 1947, 1946, 1945, 1942, 1940, 1938, 1937, 1936, 1935, 1934, 1933, 1932, 1930, 1929, 1928, 1927, 1926, 1925, 1924, 1923, 1921, 1920
3849 LONG BEACH BLVD	2014, 2010, 2004, 2003, 2001, 2000, 1999, 1996, 1995, 1992, 1991, 1990, 1986, 1981, 1976, 1972, 1971, 1970, 1967, 1966, 1965, 1964, 1963, 1962, 1961, 1960, 1958, 1957, 1956, 1955, 1954, 1952, 1951, 1950, 1949, 1948, 1947, 1946, 1945, 1944, 1942, 1940, 1939, 1938, 1937, 1936, 1935, 1934, 1933, 1932, 1931, 1930, 1929, 1928, 1927, 1926, 1925, 1924, 1923, 1921, 1920
3849 LONG BEACH BLVD N	2014, 2010, 2006, 2004, 2003, 2001, 1999, 1996, 1995, 1992, 1991, 1990, 1986, 1985, 1981, 1980, 1976, 1975, 1972, 1971, 1970, 1969, 1967, 1966, 1965, 1964, 1963, 1962, 1961, 1960, 1958, 1957, 1956, 1955, 1954, 1952, 1951, 1950, 1949, 1948, 1947, 1946, 1945, 1944, 1942, 1940, 1939, 1938, 1937, 1936, 1935, 1934, 1933, 1932, 1931, 1930, 1929, 1928, 1927, 1926, 1925, 1924, 1923, 1921, 1920
3850 E ELM AVE	2014, 2010, 2006, 2004, 2003, 2001, 2000, 1999, 1996, 1995, 1992, 1991, 1990, 1986, 1985, 1981, 1980, 1976, 1975, 1972, 1971, 1970, 1969, 1967, 1966, 1965, 1964, 1963, 1962, 1961, 1960, 1958, 1957, 1956, 1955, 1952, 1951, 1949, 1948, 1947, 1946, 1945, 1944, 1942, 1940, 1939, 1938, 1937, 1936, 1935, 1934, 1933, 1932, 1931, 1930, 1929, 1928, 1927, 1926, 1925, 1924, 1923, 1921, 1920
3850 ELM AVE	2014, 2010, 2004, 2003, 2001, 1999, 1996, 1995, 1992, 1991, 1990, 1986, 1985, 1981, 1976, 1972, 1971, 1970, 1967, 1966, 1965, 1964, 1962, 1961, 1960, 1958, 1956, 1955, 1954, 1951, 1950, 1949, 1947, 1946, 1945, 1942, 1940, 1938, 1937, 1936, 1934, 1933, 1932, 1930, 1929, 1928, 1927, 1926, 1925, 1924, 1923, 1921, 1920

Address Researched	Address Not Identified in Research Source
3850 LONG BEACH BLVD	2014, 2010, 2004, 2003, 2001, 2000, 1999, 1996, 1995, 1992, 1990, 1986, 1981, 1976, 1972, 1970, 1966, 1965, 1964, 1963, 1962, 1961, 1960, 1958, 1956, 1955, 1954, 1951, 1950, 1949, 1948, 1947, 1946, 1945, 1944, 1942, 1940, 1939, 1938, 1937, 1936, 1935, 1934, 1933, 1932, 1931, 1930, 1929, 1928, 1927, 1926, 1925, 1924, 1923, 1921, 1920
3850 Long Beach Blvd	2006, 2004, 2003, 2001, 2000, 1999, 1996, 1995, 1992, 1991, 1990, 1986, 1985, 1981, 1980, 1976, 1975, 1972, 1971, 1970, 1969, 1967, 1966, 1965, 1964, 1963, 1962, 1961, 1960, 1958, 1957, 1956, 1955, 1954, 1952, 1951, 1950, 1949, 1948, 1947, 1946, 1945, 1944, 1942, 1940, 1939, 1938, 1937, 1936, 1935, 1934, 1933, 1932, 1931, 1930, 1929, 1928, 1927, 1926, 1925, 1924, 1923, 1921, 1920
3850 Long Beach Blvd	2006, 2004, 2003, 2001, 2000, 1999, 1996, 1995, 1992, 1991, 1990, 1986, 1985, 1981, 1980, 1976, 1975, 1972, 1971, 1970, 1969, 1967, 1966, 1965, 1964, 1963, 1962, 1961, 1960, 1958, 1957, 1956, 1955, 1954, 1952, 1951, 1950, 1949, 1948, 1947, 1946, 1945, 1944, 1942, 1940, 1939, 1938, 1937, 1936, 1935, 1934, 1933, 1932, 1931, 1930, 1929, 1928, 1927, 1926, 1925, 1924, 1923, 1921, 1920
3850 LONG BEACH BLVD N	2014, 2010, 2006, 2004, 2003, 2001, 1999, 1996, 1995, 1992, 1991, 1990, 1986, 1985, 1981, 1980, 1976, 1975, 1972, 1971, 1970, 1969, 1967, 1966, 1965, 1964, 1963, 1962, 1961, 1960, 1958, 1957, 1956, 1955, 1954, 1952, 1951, 1950, 1949, 1948, 1947, 1946, 1945, 1944, 1942, 1940, 1939, 1938, 1937, 1936, 1935, 1934, 1933, 1932, 1931, 1930, 1929, 1928, 1927, 1926, 1925, 1924, 1923, 1921, 1920
3851 LONG BEACH BLVD	2014, 2010, 2006, 2004, 2003, 2001, 2000, 1999, 1996, 1995, 1992, 1990, 1986, 1981, 1976, 1972, 1971, 1970, 1967, 1966, 1965, 1964, 1962, 1961, 1960, 1958, 1956, 1955, 1954, 1952, 1951, 1950, 1949, 1948, 1947, 1946, 1945, 1944, 1942, 1940, 1939, 1938, 1937, 1936, 1935, 1934, 1933, 1932, 1931, 1930, 1929, 1928, 1927, 1926, 1925, 1924, 1923, 1921, 1920
3852 E ELM AVE	2014, 2010, 2006, 2004, 2003, 2001, 2000, 1999, 1996, 1995, 1992, 1991, 1990, 1986, 1985, 1981, 1980, 1976, 1975, 1972, 1971, 1970, 1969, 1967, 1966, 1965, 1964, 1963, 1962, 1961, 1960, 1958, 1957, 1956, 1955, 1952, 1951, 1949, 1948, 1947, 1946, 1945, 1944, 1942, 1940, 1939, 1938, 1937, 1936, 1935, 1934, 1933, 1932, 1931, 1930, 1929, 1928, 1927, 1926, 1925, 1924, 1923, 1921, 1920
3852 ELM AVE	2014, 2010, 2006, 2004, 2003, 2001, 2000, 1999, 1996, 1995, 1992, 1990, 1986, 1981, 1976, 1972, 1971, 1970, 1967, 1966, 1965, 1964, 1962, 1961, 1960, 1958, 1956, 1955, 1954, 1951, 1950, 1949, 1947, 1946, 1945, 1942, 1940, 1938, 1937, 1936, 1934, 1933, 1932, 1930, 1929, 1928, 1927, 1926, 1925, 1924, 1923, 1921, 1920
3852 LONG BEACH BLVD	2014, 2010, 2006, 2004, 2003, 2001, 2000, 1999, 1996, 1995, 1992, 1991, 1990, 1986, 1985, 1981, 1980, 1976, 1975, 1972, 1971, 1970, 1969, 1967, 1966, 1965, 1964, 1963, 1962, 1961, 1960, 1958, 1957, 1956, 1955, 1954, 1952, 1951, 1950, 1949, 1948, 1947, 1946, 1945, 1944, 1942, 1940, 1939, 1938, 1937, 1936, 1934, 1933, 1932, 1930, 1929, 1928, 1927, 1926, 1925, 1924, 1923, 1921, 1920
3856 LONG BEACH BLVD	2014, 2010, 2006, 2004, 2003, 2001, 2000, 1999, 1996, 1995, 1992, 1990, 1986, 1985, 1981, 1980, 1976, 1975, 1972, 1971, 1970, 1969, 1967, 1966, 1965, 1964, 1963, 1962, 1961, 1960, 1958, 1957, 1956, 1955, 1954, 1952, 1951, 1950, 1949, 1948, 1947, 1946, 1945, 1944, 1942, 1940, 1939, 1938, 1937, 1936, 1935, 1934, 1933, 1932, 1931, 1930, 1929, 1928, 1927, 1926, 1925, 1924, 1923, 1921, 1920
3857 E ELM AVE	2014, 2010, 2006, 2004, 2003, 2001, 2000, 1999, 1996, 1995, 1992, 1991, 1990, 1986, 1985, 1981, 1980, 1976, 1975, 1972, 1971, 1970, 1969, 1967, 1966, 1965, 1964, 1963, 1962, 1961, 1960, 1958, 1957, 1956, 1955, 1952, 1951, 1949, 1948, 1947, 1946, 1945, 1944, 1942, 1940, 1939, 1938, 1937, 1936, 1935, 1934, 1933, 1932, 1931, 1930, 1929, 1928, 1927, 1926, 1925, 1924, 1923, 1921, 1920
3857 ELM AVE	2014, 2010, 2004, 2003, 2001, 1999, 1996, 1995, 1992, 1991, 1990, 1986, 1985, 1981, 1980, 1976, 1972, 1971, 1970, 1967, 1966, 1965, 1964, 1962, 1961, 1960, 1958, 1956, 1955, 1954, 1951, 1950, 1949, 1947, 1946, 1945, 1942, 1940, 1938, 1937, 1936, 1935, 1934, 1933, 1932, 1931, 1930, 1929, 1928, 1927, 1926, 1925, 1924, 1923, 1921, 1920

Address Researched	Address Not Identified in Research Source
3858 LONG BEACH BLVD	2014, 2010, 2006, 2004, 2003, 2001, 2000, 1999, 1996, 1995, 1992, 1990, 1986, 1985, 1981, 1980, 1976, 1975, 1972, 1971, 1970, 1969, 1967, 1966, 1965, 1964, 1963, 1962, 1961, 1960, 1958, 1957, 1956, 1955, 1954, 1952, 1951, 1950, 1949, 1948, 1947, 1946, 1945, 1944, 1942, 1940, 1939, 1938, 1937, 1936, 1935, 1934, 1933, 1932, 1931, 1930, 1929, 1928, 1927, 1926, 1925, 1924, 1923, 1921, 1920
3858 LONG BEACH BLVD N	2014, 2010, 2006, 2004, 2003, 2001, 1999, 1996, 1995, 1992, 1991, 1990, 1986, 1985, 1981, 1980, 1976, 1975, 1972, 1971, 1970, 1969, 1967, 1966, 1965, 1964, 1963, 1962, 1961, 1960, 1958, 1957, 1956, 1955, 1954, 1952, 1951, 1950, 1949, 1948, 1947, 1946, 1945, 1944, 1942, 1940, 1939, 1938, 1937, 1936, 1935, 1934, 1933, 1932, 1931, 1930, 1929, 1928, 1927, 1926, 1925, 1924, 1923, 1921, 1920
3860 E ELM AVE	2014, 2010, 2006, 2004, 2003, 2001, 2000, 1999, 1996, 1995, 1992, 1991, 1990, 1986, 1985, 1981, 1980, 1976, 1975, 1972, 1971, 1970, 1969, 1967, 1966, 1965, 1964, 1963, 1962, 1961, 1960, 1958, 1957, 1956, 1955, 1952, 1951, 1949, 1948, 1947, 1946, 1945, 1944, 1942, 1940, 1939, 1938, 1937, 1936, 1935, 1934, 1933, 1932, 1931, 1930, 1929, 1928, 1927, 1926, 1925, 1924, 1923, 1921, 1920
3860 ELM AVE	2014, 2010, 2004, 2003, 2001, 1999, 1996, 1995, 1992, 1991, 1990, 1986, 1985, 1981, 1980, 1976, 1972, 1971, 1970, 1967, 1966, 1965, 1964, 1962, 1961, 1960, 1958, 1956, 1955, 1954, 1951, 1950, 1949, 1948, 1947, 1946, 1945, 1944, 1942, 1940, 1939, 1938, 1937, 1936, 1935, 1934, 1933, 1932, 1931, 1930, 1929, 1928, 1927, 1926, 1925, 1924, 1923, 1921, 1920
3860 LONG BEACH BLVD	2014, 2010, 2004, 2003, 2001, 2000, 1999, 1996, 1995, 1992, 1990, 1986, 1981, 1976, 1972, 1971, 1970, 1967, 1966, 1965, 1964, 1962, 1961, 1960, 1958, 1956, 1955, 1954, 1951, 1950, 1949, 1948, 1947, 1946, 1945, 1944, 1942, 1940, 1938, 1937, 1936, 1935, 1934, 1933, 1932, 1931, 1930, 1929, 1928, 1927, 1926, 1925, 1924, 1923, 1921, 1920
3880 LONG BEACH BLVD N	2014, 2010, 2006, 2004, 2003, 2001, 1999, 1996, 1995, 1992, 1991, 1990, 1986, 1985, 1981, 1980, 1976, 1975, 1972, 1971, 1970, 1969, 1967, 1966, 1965, 1964, 1963, 1962, 1961, 1960, 1958, 1957, 1956, 1955, 1954, 1952, 1951, 1950, 1949, 1948, 1947, 1946, 1945, 1944, 1942, 1940, 1939, 1938, 1937, 1936, 1935, 1934, 1933, 1932, 1931, 1930, 1929, 1928, 1927, 1926, 1925, 1924, 1923, 1921, 1920
3881 N LONG BEACH BLVD	2014, 2010, 2006, 2004, 2003, 2001, 2000, 1999, 1996, 1995, 1992, 1991, 1990, 1985, 1981, 1980, 1976, 1975, 1972, 1971, 1970, 1969, 1967, 1966, 1965, 1964, 1963, 1962, 1961, 1960, 1958, 1957, 1956, 1955, 1954, 1952, 1951, 1950, 1949, 1948, 1947, 1946, 1945, 1944, 1942, 1940, 1939, 1938, 1937, 1936, 1935, 1934, 1933, 1932, 1931, 1930, 1929, 1928, 1927, 1926, 1925, 1924, 1923, 1921, 1920
3884 ELM AVE	2014, 2010, 2006, 2004, 2003, 2001, 2000, 1999, 1996, 1995, 1992, 1991, 1990, 1986, 1985, 1981, 1980, 1976, 1975, 1972, 1971, 1970, 1969, 1967, 1966, 1965, 1964, 1963, 1962, 1961, 1960, 1958, 1957, 1956, 1955, 1954, 1952, 1951, 1950, 1949, 1948, 1947, 1946, 1945, 1944, 1942, 1940, 1939, 1938, 1937, 1936, 1935, 1934, 1933, 1932, 1931, 1930, 1929, 1928, 1927, 1926, 1925, 1923, 1921, 1920
3890 LONG BEACH BLVD	2014, 2010, 2006, 2004, 2003, 2001, 2000, 1999, 1996, 1995, 1992, 1991, 1990, 1986, 1985, 1981, 1980, 1976, 1975, 1972, 1971, 1970, 1969, 1967, 1966, 1965, 1964, 1963, 1962, 1961, 1960, 1958, 1956, 1955, 1954, 1952, 1951, 1950, 1949, 1948, 1947, 1946, 1945, 1944, 1942, 1940, 1939, 1938, 1937, 1936, 1935, 1934, 1933, 1932, 1931, 1930, 1929, 1928, 1927, 1926, 1925, 1924, 1923, 1921, 1920
3900 Long Beach Blvd	2010, 2006, 2004, 2003, 2001, 2000, 1999, 1996, 1995, 1992, 1991, 1990, 1986, 1985, 1981, 1980, 1976, 1975, 1972, 1971, 1970, 1969, 1967, 1966, 1965, 1964, 1963, 1962, 1961, 1960, 1958, 1957, 1956, 1955, 1954, 1952, 1951, 1950, 1949, 1948, 1947, 1946, 1945, 1944, 1942, 1940, 1939, 1938, 1937, 1936, 1935, 1934, 1933, 1932, 1931, 1930, 1929, 1928, 1927, 1926, 1925, 1924, 1923, 1921, 1920
3900 Long Beach Blvd	2010, 2006, 2004, 2003, 2001, 2000, 1999, 1996, 1995, 1992, 1991, 1990, 1986, 1985, 1981, 1980, 1976, 1975, 1972, 1971, 1970, 1969, 1967, 1966, 1965, 1964, 1963, 1962, 1961, 1960, 1958, 1957, 1956, 1955, 1954, 1952, 1951, 1950, 1949, 1948, 1947, 1946, 1945, 1944, 1942, 1940, 1939, 1938, 1937, 1936, 1935, 1934, 1933, 1932, 1931, 1930, 1929, 1928, 1927, 1926, 1925, 1924, 1923, 1921, 1920

Address Researched	Address Not Identified in Research Source
3900 LONG BEACH BLVD N	2014, 2010, 2006, 2004, 2003, 2001, 1999, 1996, 1995, 1992, 1991, 1990, 1986, 1985, 1981, 1980, 1976, 1975, 1972, 1971, 1970, 1969, 1967, 1966, 1965, 1964, 1963, 1962, 1961, 1960, 1958, 1957, 1956, 1955, 1954, 1952, 1951, 1950, 1949, 1948, 1947, 1946, 1945, 1944, 1942, 1940, 1939, 1938, 1937, 1936, 1935, 1934, 1933, 1932, 1931, 1930, 1929, 1928, 1927, 1926, 1925, 1924, 1923, 1921, 1920
3901 LONG BEACH BLVD	2014, 2010, 2004, 2003, 2001, 2000, 1999, 1996, 1995, 1992, 1990, 1986, 1981, 1976, 1972, 1971, 1970, 1969, 1967, 1966, 1965, 1964, 1963, 1962, 1961, 1960, 1958, 1956, 1955, 1954, 1951, 1950, 1949, 1948, 1947, 1946, 1945, 1942, 1940, 1939, 1938, 1937, 1936, 1935, 1934, 1933, 1932, 1931, 1930, 1929, 1928, 1927, 1926, 1925, 1924, 1923, 1921, 1920
3901 Long Beach Blvd	2006, 2004, 2003, 2001, 2000, 1999, 1996, 1995, 1992, 1991, 1990, 1986, 1985, 1981, 1980, 1976, 1975, 1972, 1971, 1970, 1969, 1967, 1966, 1965, 1964, 1963, 1962, 1961, 1960, 1958, 1957, 1956, 1955, 1954, 1952, 1951, 1950, 1949, 1948, 1947, 1946, 1945, 1944, 1942, 1940, 1939, 1938, 1937, 1936, 1935, 1934, 1933, 1932, 1931, 1930, 1929, 1928, 1927, 1926, 1925, 1924, 1923, 1921, 1920
3901 Long Beach Blvd	2006, 2004, 2003, 2001, 2000, 1999, 1996, 1995, 1992, 1991, 1990, 1986, 1985, 1981, 1980, 1976, 1975, 1972, 1971, 1970, 1969, 1967, 1966, 1965, 1964, 1963, 1962, 1961, 1960, 1958, 1957, 1956, 1955, 1954, 1952, 1951, 1950, 1949, 1948, 1947, 1946, 1945, 1944, 1942, 1940, 1939, 1938, 1937, 1936, 1935, 1934, 1933, 1932, 1931, 1930, 1929, 1928, 1927, 1926, 1925, 1924, 1923, 1921, 1920
3901 LONG BEACH BLVD N	2014, 2010, 2006, 2004, 2003, 2001, 1999, 1996, 1995, 1992, 1991, 1990, 1986, 1985, 1981, 1980, 1976, 1975, 1972, 1971, 1970, 1969, 1967, 1966, 1965, 1964, 1963, 1962, 1961, 1960, 1958, 1957, 1956, 1955, 1954, 1952, 1951, 1950, 1949, 1948, 1947, 1946, 1945, 1944, 1942, 1940, 1939, 1938, 1937, 1936, 1935, 1934, 1933, 1932, 1931, 1930, 1929, 1928, 1927, 1926, 1925, 1924, 1923, 1921, 1920
3902 E ELM AVE	2014, 2010, 2006, 2004, 2003, 2001, 2000, 1999, 1996, 1995, 1992, 1991, 1990, 1986, 1985, 1981, 1980, 1976, 1975, 1972, 1971, 1970, 1969, 1967, 1966, 1965, 1964, 1963, 1962, 1961, 1960, 1958, 1957, 1956, 1955, 1952, 1951, 1949, 1948, 1947, 1946, 1945, 1944, 1942, 1940, 1939, 1938, 1937, 1936, 1935, 1934, 1933, 1932, 1931, 1930, 1929, 1928, 1927, 1926, 1925, 1924, 1923, 1921, 1920
3902 ELM AVE	2014, 2010, 2004, 2003, 2001, 1999, 1996, 1995, 1992, 1990, 1986, 1981, 1976, 1972, 1971, 1970, 1967, 1966, 1965, 1964, 1962, 1961, 1960, 1958, 1956, 1955, 1954, 1951, 1950, 1949, 1947, 1946, 1945, 1942, 1940, 1939, 1938, 1937, 1936, 1935, 1934, 1933, 1932, 1931, 1930, 1929, 1928, 1927, 1926, 1925, 1924, 1923, 1921, 1920
3903 LONG BEACH BLVD	2014, 2010, 2004, 2003, 2001, 2000, 1999, 1996, 1995, 1992, 1990, 1986, 1981, 1976, 1972, 1971, 1970, 1969, 1967, 1966, 1965, 1964, 1963, 1962, 1961, 1960, 1958, 1957, 1956, 1955, 1954, 1952, 1951, 1950, 1949, 1948, 1947, 1946, 1945, 1944, 1942, 1940, 1939, 1938, 1937, 1936, 1935, 1934, 1933, 1932, 1931, 1930, 1929, 1928, 1927, 1926, 1925, 1924, 1923, 1921, 1920
3903 Long Beach Blvd	2006, 2004, 2003, 2001, 2000, 1999, 1996, 1995, 1992, 1991, 1990, 1986, 1985, 1981, 1980, 1976, 1975, 1972, 1971, 1970, 1969, 1967, 1966, 1965, 1964, 1963, 1962, 1961, 1960, 1958, 1957, 1956, 1955, 1954, 1952, 1951, 1950, 1949, 1948, 1947, 1946, 1945, 1944, 1942, 1940, 1939, 1938, 1937, 1936, 1935, 1934, 1933, 1932, 1931, 1930, 1929, 1928, 1927, 1926, 1925, 1924, 1923, 1921, 1920
3903 Long Beach Blvd	2006, 2004, 2003, 2001, 2000, 1999, 1996, 1995, 1992, 1991, 1990, 1986, 1985, 1981, 1980, 1976, 1975, 1972, 1971, 1970, 1969, 1967, 1966, 1965, 1964, 1963, 1962, 1961, 1960, 1958, 1957, 1956, 1955, 1954, 1952, 1951, 1950, 1949, 1948, 1947, 1946, 1945, 1944, 1942, 1940, 1939, 1938, 1937, 1936, 1935, 1934, 1933, 1932, 1931, 1930, 1929, 1928, 1927, 1926, 1925, 1924, 1923, 1921, 1920
3903 LONG BEACH BLVD N	2014, 2010, 2006, 2004, 2003, 2001, 1999, 1996, 1995, 1992, 1991, 1990, 1986, 1985, 1981, 1980, 1976, 1975, 1972, 1971, 1970, 1969, 1967, 1966, 1965, 1964, 1963, 1962, 1961, 1960, 1958, 1957, 1956, 1955, 1954, 1952, 1951, 1950, 1949, 1948, 1947, 1946, 1945, 1944, 1942, 1940, 1939, 1938, 1937, 1936, 1935, 1934, 1933, 1932, 1931, 1930, 1929, 1928, 1927, 1926, 1925, 1924, 1923, 1921, 1920

Address Researched	Address Not Identified in Research Source
3903 N VIRGINIA RD	2014, 2010, 2004, 2003, 2001, 2000, 1999, 1996, 1995, 1992, 1991, 1990, 1986, 1985, 1981, 1980, 1976, 1975, 1972, 1971, 1970, 1969, 1967, 1966, 1965, 1964, 1963, 1962, 1961, 1960, 1958, 1957, 1956, 1955, 1954, 1952, 1951, 1950, 1949, 1948, 1947, 1946, 1945, 1944, 1942, 1940, 1939, 1938, 1937, 1936, 1935, 1934, 1933, 1932, 1931, 1930, 1929, 1928, 1927, 1926, 1925, 1924, 1923, 1921, 1920
3903 N Virginia Rd	2006, 2004, 2003, 2001, 2000, 1999, 1996, 1995, 1992, 1991, 1990, 1986, 1985, 1981, 1980, 1976, 1975, 1972, 1971, 1970, 1969, 1967, 1966, 1965, 1964, 1963, 1962, 1961, 1960, 1958, 1957, 1956, 1955, 1954, 1952, 1951, 1950, 1949, 1948, 1947, 1946, 1945, 1944, 1942, 1940, 1939, 1938, 1937, 1936, 1935, 1934, 1933, 1932, 1931, 1930, 1929, 1928, 1927, 1926, 1925, 1924, 1923, 1921, 1920
3903 N Virginia Rd	2006, 2004, 2003, 2001, 2000, 1999, 1996, 1995, 1992, 1991, 1990, 1986, 1985, 1981, 1980, 1976, 1975, 1972, 1971, 1970, 1969, 1967, 1966, 1965, 1964, 1963, 1962, 1961, 1960, 1958, 1957, 1956, 1955, 1954, 1952, 1951, 1950, 1949, 1948, 1947, 1946, 1945, 1944, 1942, 1940, 1939, 1938, 1937, 1936, 1935, 1934, 1933, 1932, 1931, 1930, 1929, 1928, 1927, 1926, 1925, 1924, 1923, 1921, 1920
3903 VIRGINIA RD	2014, 2010, 2006, 2004, 2003, 2001, 1999, 1996, 1995, 1992, 1991, 1990, 1986, 1985, 1981, 1980, 1976, 1975, 1972, 1971, 1970, 1967, 1966, 1965, 1964, 1963, 1962, 1961, 1960, 1958, 1957, 1956, 1955, 1954, 1952, 1951, 1950, 1949, 1948, 1947, 1946, 1945, 1944, 1942, 1940, 1939, 1938, 1937, 1936, 1935, 1934, 1933, 1932, 1931, 1930, 1929, 1928, 1927, 1926, 1925, 1924, 1923, 1921, 1920
3905 LONG BEACH BLVD	2014, 2010, 2006, 2004, 2003, 2001, 2000, 1999, 1996, 1995, 1992, 1991, 1990, 1986, 1985, 1981, 1980, 1976, 1972, 1971, 1970, 1969, 1967, 1966, 1965, 1964, 1963, 1962, 1961, 1960, 1958, 1957, 1956, 1955, 1954, 1952, 1951, 1950, 1949, 1948, 1947, 1946, 1945, 1944, 1942, 1940, 1939, 1938, 1937, 1936, 1935, 1934, 1933, 1932, 1931, 1930, 1929, 1928, 1927, 1926, 1925, 1924, 1923, 1921, 1920
3907 VIRGINIA RD	2014, 2010, 2006, 2004, 2003, 2001, 2000, 1999, 1996, 1995, 1992, 1991, 1990, 1986, 1985, 1981, 1980, 1976, 1975, 1972, 1971, 1970, 1967, 1966, 1965, 1964, 1963, 1962, 1961, 1960, 1958, 1957, 1956, 1955, 1954, 1952, 1951, 1950, 1949, 1948, 1947, 1946, 1945, 1944, 1942, 1940, 1939, 1938, 1937, 1936, 1935, 1934, 1933, 1932, 1931, 1930, 1929, 1928, 1927, 1926, 1925, 1924, 1923, 1921, 1920
3908 E ELM AVE	2014, 2010, 2006, 2004, 2003, 2001, 2000, 1999, 1996, 1995, 1992, 1991, 1990, 1986, 1985, 1981, 1980, 1976, 1975, 1972, 1971, 1970, 1969, 1967, 1966, 1965, 1964, 1963, 1962, 1961, 1960, 1958, 1957, 1956, 1955, 1952, 1951, 1949, 1948, 1947, 1946, 1945, 1944, 1942, 1940, 1939, 1938, 1937, 1936, 1935, 1934, 1933, 1932, 1931, 1930, 1929, 1928, 1927, 1926, 1925, 1924, 1923, 1921, 1920
3908 ELM AVE	2014, 2010, 2004, 2003, 2001, 1999, 1996, 1995, 1992, 1991, 1990, 1986, 1985, 1981, 1976, 1972, 1971, 1970, 1967, 1966, 1965, 1964, 1962, 1961, 1960, 1958, 1956, 1955, 1954, 1951, 1950, 1949, 1948, 1947, 1946, 1945, 1944, 1942, 1940, 1939, 1938, 1937, 1936, 1935, 1934, 1933, 1932, 1931, 1930, 1929, 1928, 1927, 1926, 1925, 1924, 1923, 1921, 1920
3908 Elm Ave	2006, 2004, 2003, 2001, 2000, 1999, 1996, 1995, 1992, 1991, 1990, 1986, 1985, 1981, 1980, 1976, 1975, 1972, 1971, 1970, 1969, 1967, 1966, 1965, 1964, 1963, 1962, 1961, 1960, 1958, 1957, 1956, 1955, 1954, 1952, 1951, 1950, 1949, 1948, 1947, 1946, 1945, 1944, 1942, 1940, 1939, 1938, 1937, 1936, 1935, 1934, 1933, 1932, 1931, 1930, 1929, 1928, 1927, 1926, 1925, 1924, 1923, 1921, 1920
3908 Elm Ave	2006, 2004, 2003, 2001, 2000, 1999, 1996, 1995, 1992, 1991, 1990, 1986, 1985, 1981, 1980, 1976, 1975, 1972, 1971, 1970, 1969, 1967, 1966, 1965, 1964, 1963, 1962, 1961, 1960, 1958, 1957, 1956, 1955, 1954, 1952, 1951, 1950, 1949, 1948, 1947, 1946, 1945, 1944, 1942, 1940, 1939, 1938, 1937, 1936, 1935, 1934, 1933, 1932, 1931, 1930, 1929, 1928, 1927, 1926, 1925, 1924, 1923, 1921, 1920
3909 Elm Ave	2006, 2004, 2003, 2001, 2000, 1999, 1996, 1995, 1992, 1991, 1990, 1986, 1985, 1981, 1980, 1976, 1975, 1972, 1971, 1970, 1969, 1967, 1966, 1965, 1964, 1963, 1962, 1961, 1960, 1958, 1957, 1956, 1955, 1954, 1952, 1951, 1950, 1949, 1948, 1947, 1946, 1945, 1944, 1942, 1940, 1939, 1938, 1937, 1936, 1935, 1934, 1933, 1932, 1931, 1930, 1929, 1928, 1927, 1926, 1925, 1924, 1923, 1921, 1920

Address Researched	Address Not Identified in Research Source
3909 Elm Ave	2006, 2004, 2003, 2001, 2000, 1999, 1996, 1995, 1992, 1991, 1990, 1986, 1985, 1981, 1980, 1976, 1975, 1972, 1971, 1970, 1969, 1967, 1966, 1965, 1964, 1963, 1962, 1961, 1960, 1958, 1957, 1956, 1955, 1954, 1952, 1951, 1950, 1949, 1948, 1947, 1946, 1945, 1944, 1942, 1940, 1939, 1938, 1937, 1936, 1935, 1934, 1933, 1932, 1931, 1930, 1929, 1928, 1927, 1926, 1925, 1924, 1923, 1921, 1920
3909 ELM AVE	2014, 2010, 2004, 2003, 2001, 1999, 1996, 1995, 1992, 1991, 1990, 1986, 1985, 1981, 1980, 1976, 1975, 1972, 1971, 1970, 1967, 1966, 1965, 1964, 1962, 1961, 1960, 1958, 1956, 1955, 1954, 1951, 1950, 1949, 1948, 1947, 1946, 1945, 1944, 1942, 1940, 1939, 1938, 1937, 1936, 1935, 1934, 1933, 1932, 1931, 1930, 1929, 1928, 1927, 1926, 1925, 1924, 1923, 1921, 1920
3909 N VIRGINIA RD	2014, 2010, 2004, 2003, 2001, 2000, 1999, 1996, 1995, 1992, 1991, 1990, 1986, 1985, 1981, 1980, 1976, 1975, 1972, 1971, 1970, 1969, 1967, 1966, 1965, 1964, 1963, 1962, 1961, 1960, 1958, 1957, 1956, 1955, 1954, 1952, 1951, 1950, 1949, 1948, 1947, 1946, 1945, 1944, 1942, 1940, 1939, 1938, 1937, 1936, 1935, 1934, 1933, 1932, 1931, 1930, 1929, 1928, 1927, 1926, 1925, 1924, 1923, 1921, 1920
3909 VIRGINIA RD	2014, 2010, 2006, 2004, 2003, 2001, 1999, 1996, 1995, 1992, 1991, 1990, 1986, 1985, 1981, 1980, 1976, 1975, 1972, 1971, 1970, 1969, 1967, 1966, 1965, 1964, 1963, 1962, 1961, 1960, 1958, 1957, 1956, 1955, 1954, 1952, 1951, 1950, 1949, 1948, 1947, 1946, 1945, 1944, 1942, 1940, 1939, 1938, 1937, 1936, 1935, 1934, 1933, 1932, 1931, 1930, 1929, 1928, 1927, 1926, 1925, 1924, 1923, 1921, 1920
3910 E ELM AVE	2014, 2010, 2006, 2004, 2003, 2001, 2000, 1999, 1996, 1995, 1992, 1991, 1990, 1986, 1985, 1981, 1980, 1976, 1975, 1972, 1971, 1970, 1969, 1967, 1966, 1965, 1964, 1963, 1962, 1961, 1960, 1958, 1957, 1956, 1955, 1952, 1951, 1949, 1948, 1947, 1946, 1945, 1944, 1942, 1940, 1939, 1938, 1937, 1936, 1935, 1934, 1933, 1932, 1931, 1930, 1929, 1928, 1927, 1926, 1925, 1924, 1923, 1921, 1920
3910 ELM AVE	2014, 2010, 2004, 2003, 2001, 1999, 1996, 1995, 1992, 1990, 1986, 1981, 1976, 1972, 1971, 1970, 1967, 1966, 1965, 1964, 1962, 1961, 1960, 1958, 1956, 1955, 1954, 1951, 1950, 1949, 1947, 1946, 1945, 1942, 1940, 1939, 1938, 1937, 1936, 1934, 1933, 1932, 1930, 1929, 1928, 1927, 1926, 1925, 1924, 1923, 1921, 1920
3910 LONG BEACH BLVD	2014, 2010, 2004, 2003, 2001, 2000, 1999, 1996, 1995, 1992, 1991, 1990, 1986, 1981, 1976, 1972, 1971, 1970, 1967, 1966, 1965, 1964, 1962, 1961, 1960, 1958, 1956, 1955, 1954, 1952, 1951, 1950, 1949, 1948, 1947, 1946, 1945, 1942, 1940, 1938, 1937, 1936, 1934, 1933, 1932, 1930, 1929, 1928, 1927, 1926, 1925, 1924, 1923, 1921, 1920
3910 Long Beach Blvd	2006, 2004, 2003, 2001, 2000, 1999, 1996, 1995, 1992, 1991, 1990, 1986, 1985, 1981, 1980, 1976, 1975, 1972, 1971, 1970, 1969, 1967, 1966, 1965, 1964, 1963, 1962, 1961, 1960, 1958, 1957, 1956, 1955, 1954, 1952, 1951, 1950, 1949, 1948, 1947, 1946, 1945, 1944, 1942, 1940, 1939, 1938, 1937, 1936, 1935, 1934, 1933, 1932, 1931, 1930, 1929, 1928, 1927, 1926, 1925, 1924, 1923, 1921, 1920
3910 Long Beach Blvd	2006, 2004, 2003, 2001, 2000, 1999, 1996, 1995, 1992, 1991, 1990, 1986, 1985, 1981, 1980, 1976, 1975, 1972, 1971, 1970, 1969, 1967, 1966, 1965, 1964, 1963, 1962, 1961, 1960, 1958, 1957, 1956, 1955, 1954, 1952, 1951, 1950, 1949, 1948, 1947, 1946, 1945, 1944, 1942, 1940, 1939, 1938, 1937, 1936, 1935, 1934, 1933, 1932, 1931, 1930, 1929, 1928, 1927, 1926, 1925, 1924, 1923, 1921, 1920
3910 LONG BEACH BLVD N	2014, 2010, 2006, 2004, 2003, 2001, 1999, 1996, 1995, 1992, 1991, 1990, 1986, 1985, 1981, 1980, 1976, 1975, 1972, 1971, 1970, 1969, 1967, 1966, 1965, 1964, 1963, 1962, 1961, 1960, 1958, 1957, 1956, 1955, 1954, 1952, 1951, 1950, 1949, 1948, 1947, 1946, 1945, 1944, 1942, 1940, 1939, 1938, 1937, 1936, 1935, 1934, 1933, 1932, 1931, 1930, 1929, 1928, 1927, 1926, 1925, 1924, 1923, 1921, 1920
3911 LONG BEACH BLVD	2014, 2010, 2004, 2003, 2001, 2000, 1999, 1996, 1995, 1992, 1990, 1986, 1981, 1976, 1972, 1971, 1970, 1967, 1966, 1965, 1964, 1962, 1961, 1960, 1958, 1956, 1955, 1954, 1951, 1950, 1949, 1948, 1947, 1946, 1945, 1944, 1942, 1940, 1939, 1938, 1937, 1936, 1934, 1933, 1932, 1930, 1929, 1928, 1927, 1926, 1925, 1924, 1923, 1921, 1920

Address Researched	Address Not Identified in Research Source
3911 Long Beach Blvd	2006, 2004, 2003, 2001, 2000, 1999, 1996, 1995, 1992, 1991, 1990, 1986, 1985, 1981, 1980, 1976, 1975, 1972, 1971, 1970, 1969, 1967, 1966, 1965, 1964, 1963, 1962, 1961, 1960, 1958, 1957, 1956, 1955, 1954, 1952, 1951, 1950, 1949, 1948, 1947, 1946, 1945, 1944, 1942, 1940, 1939, 1938, 1937, 1936, 1935, 1934, 1933, 1932, 1931, 1930, 1929, 1928, 1927, 1926, 1925, 1924, 1923, 1921, 1920
3911 Long Beach Blvd	2006, 2004, 2003, 2001, 2000, 1999, 1996, 1995, 1992, 1991, 1990, 1986, 1985, 1981, 1980, 1976, 1975, 1972, 1971, 1970, 1969, 1967, 1966, 1965, 1964, 1963, 1962, 1961, 1960, 1958, 1957, 1956, 1955, 1954, 1952, 1951, 1950, 1949, 1948, 1947, 1946, 1945, 1944, 1942, 1940, 1939, 1938, 1937, 1936, 1935, 1934, 1933, 1932, 1931, 1930, 1929, 1928, 1927, 1926, 1925, 1924, 1923, 1921, 1920
3911 LONG BEACH BLVD N	2014, 2010, 2006, 2004, 2003, 2001, 1999, 1996, 1995, 1992, 1991, 1990, 1986, 1985, 1981, 1980, 1976, 1975, 1972, 1971, 1970, 1969, 1967, 1966, 1965, 1964, 1963, 1962, 1961, 1960, 1958, 1957, 1956, 1955, 1954, 1952, 1951, 1950, 1949, 1948, 1947, 1946, 1945, 1944, 1942, 1940, 1939, 1938, 1937, 1936, 1935, 1934, 1933, 1932, 1931, 1930, 1929, 1928, 1927, 1926, 1925, 1924, 1923, 1921, 1920
3912 VIRGINIA RD	2014, 2010, 2006, 2004, 2003, 2001, 1999, 1996, 1995, 1992, 1991, 1990, 1986, 1985, 1981, 1980, 1976, 1975, 1972, 1971, 1970, 1967, 1966, 1965, 1964, 1963, 1962, 1961, 1960, 1958, 1957, 1956, 1955, 1954, 1952, 1951, 1950, 1949, 1948, 1947, 1946, 1945, 1944, 1942, 1940, 1939, 1938, 1937, 1936, 1935, 1934, 1933, 1932, 1931, 1930, 1929, 1928, 1927, 1926, 1925, 1924, 1923, 1921, 1920
3913 LONG BEACH BLVD	2014, 2010, 2004, 2003, 2001, 2000, 1999, 1996, 1995, 1992, 1990, 1986, 1981, 1976, 1972, 1971, 1970, 1967, 1966, 1965, 1964, 1962, 1961, 1960, 1958, 1957, 1956, 1955, 1954, 1952, 1951, 1950, 1949, 1948, 1947, 1946, 1945, 1944, 1942, 1940, 1938, 1937, 1936, 1934, 1933, 1932, 1930, 1929, 1928, 1927, 1926, 1925, 1924, 1923, 1921, 1920
3913 Long Beach Blvd	2006, 2004, 2003, 2001, 2000, 1999, 1996, 1995, 1992, 1991, 1990, 1986, 1985, 1981, 1980, 1976, 1975, 1972, 1971, 1970, 1969, 1967, 1966, 1965, 1964, 1963, 1962, 1961, 1960, 1958, 1957, 1956, 1955, 1954, 1952, 1951, 1950, 1949, 1948, 1947, 1946, 1945, 1944, 1942, 1940, 1939, 1938, 1937, 1936, 1935, 1934, 1933, 1932, 1931, 1930, 1929, 1928, 1927, 1926, 1925, 1924, 1923, 1921, 1920
3913 Long Beach Blvd	2006, 2004, 2003, 2001, 2000, 1999, 1996, 1995, 1992, 1991, 1990, 1986, 1985, 1981, 1980, 1976, 1975, 1972, 1971, 1970, 1969, 1967, 1966, 1965, 1964, 1963, 1962, 1961, 1960, 1958, 1957, 1956, 1955, 1954, 1952, 1951, 1950, 1949, 1948, 1947, 1946, 1945, 1944, 1942, 1940, 1939, 1938, 1937, 1936, 1935, 1934, 1933, 1932, 1931, 1930, 1929, 1928, 1927, 1926, 1925, 1924, 1923, 1921, 1920
3913 LONG BEACH BLVD N	2014, 2010, 2006, 2004, 2003, 2001, 1999, 1996, 1995, 1992, 1991, 1990, 1986, 1985, 1981, 1980, 1976, 1975, 1972, 1971, 1970, 1969, 1967, 1966, 1965, 1964, 1963, 1962, 1961, 1960, 1958, 1957, 1956, 1955, 1954, 1952, 1951, 1950, 1949, 1948, 1947, 1946, 1945, 1944, 1942, 1940, 1939, 1938, 1937, 1936, 1935, 1934, 1933, 1932, 1931, 1930, 1929, 1928, 1927, 1926, 1925, 1924, 1923, 1921, 1920
3913 N VIRGINIA RD	2014, 2010, 2004, 2003, 2001, 2000, 1999, 1996, 1995, 1992, 1991, 1990, 1986, 1985, 1981, 1980, 1976, 1975, 1972, 1971, 1970, 1969, 1967, 1966, 1965, 1964, 1963, 1962, 1961, 1960, 1958, 1957, 1956, 1955, 1954, 1952, 1951, 1950, 1949, 1948, 1947, 1946, 1945, 1944, 1942, 1940, 1939, 1938, 1937, 1936, 1935, 1934, 1933, 1932, 1931, 1930, 1929, 1928, 1927, 1926, 1925, 1924, 1923, 1921, 1920
3913 N Virginia Rd	2014, 2006, 2004, 2003, 2001, 2000, 1999, 1996, 1995, 1992, 1991, 1990, 1986, 1985, 1981, 1980, 1976, 1975, 1972, 1971, 1970, 1969, 1967, 1966, 1965, 1964, 1963, 1962, 1961, 1960, 1958, 1957, 1956, 1955, 1954, 1952, 1951, 1950, 1949, 1948, 1947, 1946, 1945, 1944, 1942, 1940, 1939, 1938, 1937, 1936, 1935, 1934, 1933, 1932, 1931, 1930, 1929, 1928, 1927, 1926, 1925, 1924, 1923, 1921, 1920
3913 N Virginia Rd	2014, 2006, 2004, 2003, 2001, 2000, 1999, 1996, 1995, 1992, 1991, 1990, 1986, 1985, 1981, 1980, 1976, 1975, 1972, 1971, 1970, 1969, 1967, 1966, 1965, 1964, 1963, 1962, 1961, 1960, 1958, 1957, 1956, 1955, 1954, 1952, 1951, 1950, 1949, 1948, 1947, 1946, 1945, 1944, 1942, 1940, 1939, 1938, 1937, 1936, 1935, 1934, 1933, 1932, 1931, 1930, 1929, 1928, 1927, 1926, 1925, 1924, 1923, 1921, 1920

Address Researched	Address Not Identified in Research Source
3913 N Virginia Road	2014, 2010, 2004, 2003, 2001, 1999, 1996, 1995, 1992, 1991, 1990, 1986, 1985, 1981, 1980, 1976, 1975, 1972, 1971, 1970, 1967, 1966, 1965, 1964, 1963, 1962, 1961, 1960, 1958, 1957, 1956, 1955, 1954, 1952, 1951, 1950, 1949, 1948, 1947, 1946, 1945, 1944, 1942, 1940, 1939, 1938, 1937, 1936, 1935, 1934, 1933, 1932, 1931, 1930, 1929, 1928, 1927, 1926, 1925, 1924, 1923, 1921, 1920
3913 VIRGINIA RD	2014, 2010, 2006, 2004, 2003, 2001, 1999, 1996, 1995, 1992, 1991, 1990, 1986, 1985, 1981, 1980, 1976, 1975, 1972, 1971, 1970, 1967, 1966, 1965, 1964, 1963, 1962, 1961, 1960, 1958, 1957, 1956, 1955, 1954, 1952, 1951, 1950, 1949, 1948, 1947, 1946, 1945, 1944, 1942, 1940, 1939, 1938, 1937, 1936, 1935, 1934, 1933, 1932, 1931, 1930, 1929, 1928, 1927, 1926, 1925, 1924, 1923, 1921, 1920
3914 VIRGINIA RD	2014, 2010, 2006, 2004, 2003, 2001, 2000, 1999, 1996, 1995, 1992, 1991, 1990, 1986, 1985, 1981, 1980, 1976, 1975, 1972, 1971, 1970, 1967, 1966, 1965, 1964, 1963, 1962, 1961, 1960, 1958, 1957, 1956, 1955, 1954, 1952, 1951, 1950, 1949, 1948, 1947, 1946, 1945, 1944, 1942, 1940, 1939, 1938, 1937, 1936, 1935, 1934, 1933, 1932, 1931, 1930, 1929, 1928, 1927, 1926, 1925, 1924, 1923, 1921, 1920
3915 E ELM AVE	2014, 2010, 2006, 2004, 2003, 2001, 2000, 1999, 1996, 1995, 1992, 1991, 1990, 1986, 1985, 1981, 1980, 1976, 1975, 1972, 1971, 1970, 1969, 1967, 1966, 1965, 1964, 1963, 1962, 1961, 1960, 1958, 1957, 1956, 1955, 1952, 1951, 1949, 1948, 1947, 1946, 1945, 1944, 1942, 1940, 1939, 1938, 1937, 1936, 1935, 1934, 1933, 1932, 1931, 1930, 1929, 1928, 1927, 1926, 1925, 1924, 1923, 1921, 1920
3915 ELM AVE	2014, 2010, 2004, 2003, 2001, 1999, 1996, 1995, 1992, 1990, 1986, 1981, 1976, 1972, 1971, 1970, 1967, 1966, 1965, 1964, 1962, 1961, 1960, 1958, 1956, 1955, 1954, 1951, 1950, 1949, 1947, 1946, 1945, 1944, 1942, 1940, 1938, 1937, 1936, 1935, 1934, 1933, 1932, 1931, 1930, 1929, 1928, 1927, 1926, 1925, 1924, 1923, 1921, 1920
3915 Elm Ave	2014, 2006, 2004, 2003, 2001, 2000, 1999, 1996, 1995, 1992, 1991, 1990, 1986, 1985, 1981, 1980, 1976, 1975, 1972, 1971, 1970, 1969, 1967, 1966, 1965, 1964, 1963, 1962, 1961, 1960, 1958, 1957, 1956, 1955, 1954, 1952, 1951, 1950, 1949, 1948, 1947, 1946, 1945, 1944, 1942, 1940, 1939, 1938, 1937, 1936, 1935, 1934, 1933, 1932, 1931, 1930, 1929, 1928, 1927, 1926, 1925, 1924, 1923, 1921, 1920
3915 Elm Ave	2014, 2006, 2004, 2003, 2001, 2000, 1999, 1996, 1995, 1992, 1991, 1990, 1986, 1985, 1981, 1980, 1976, 1975, 1972, 1971, 1970, 1969, 1967, 1966, 1965, 1964, 1963, 1962, 1961, 1960, 1958, 1957, 1956, 1955, 1954, 1952, 1951, 1950, 1949, 1948, 1947, 1946, 1945, 1944, 1942, 1940, 1939, 1938, 1937, 1936, 1935, 1934, 1933, 1932, 1931, 1930, 1929, 1928, 1927, 1926, 1925, 1924, 1923, 1921, 1920
3915 Long Beach Blvd	2006, 2004, 2003, 2001, 2000, 1999, 1996, 1995, 1992, 1991, 1990, 1986, 1985, 1981, 1980, 1976, 1975, 1972, 1971, 1970, 1969, 1967, 1966, 1965, 1964, 1963, 1962, 1961, 1960, 1958, 1957, 1956, 1955, 1954, 1952, 1951, 1950, 1949, 1948, 1947, 1946, 1945, 1944, 1942, 1940, 1939, 1938, 1937, 1936, 1935, 1934, 1933, 1932, 1931, 1930, 1929, 1928, 1927, 1926, 1925, 1924, 1923, 1921, 1920
3915 LONG BEACH BLVD	2014, 2010, 2006, 2004, 2003, 2001, 2000, 1999, 1996, 1995, 1992, 1990, 1986, 1981, 1976, 1972, 1971, 1970, 1967, 1966, 1965, 1964, 1962, 1961, 1960, 1958, 1957, 1956, 1955, 1954, 1952, 1951, 1950, 1949, 1948, 1947, 1946, 1945, 1944, 1942, 1940, 1939, 1938, 1937, 1936, 1935, 1934, 1933, 1932, 1931, 1930, 1929, 1928, 1927, 1926, 1925, 1924, 1923, 1921, 1920
3915 Long Beach Blvd	2006, 2004, 2003, 2001, 2000, 1999, 1996, 1995, 1992, 1991, 1990, 1986, 1985, 1981, 1980, 1976, 1975, 1972, 1971, 1970, 1969, 1967, 1966, 1965, 1964, 1963, 1962, 1961, 1960, 1958, 1957, 1956, 1955, 1954, 1952, 1951, 1950, 1949, 1948, 1947, 1946, 1945, 1944, 1942, 1940, 1939, 1938, 1937, 1936, 1935, 1934, 1933, 1932, 1931, 1930, 1929, 1928, 1927, 1926, 1925, 1924, 1923, 1921, 1920
3915 LONG BEACH BLVD N	2014, 2010, 2006, 2004, 2003, 2001, 1999, 1996, 1995, 1992, 1991, 1990, 1986, 1985, 1981, 1980, 1976, 1975, 1972, 1971, 1970, 1969, 1967, 1966, 1965, 1964, 1963, 1962, 1961, 1960, 1958, 1957, 1956, 1955, 1954, 1952, 1951, 1950, 1949, 1948, 1947, 1946, 1945, 1944, 1942, 1940, 1939, 1938, 1937, 1936, 1935, 1934, 1933, 1932, 1931, 1930, 1929, 1928, 1927, 1926, 1925, 1924, 1923, 1921, 1920

Address Researched	Address Not Identified in Research Source
3915 Long Beach Boulevard	2014, 2010, 2006, 2004, 2003, 2001, 1999, 1996, 1995, 1992, 1990, 1986, 1981, 1976, 1972, 1971, 1970, 1967, 1966, 1965, 1964, 1962, 1961, 1960, 1958, 1957, 1956, 1955, 1954, 1952, 1951, 1950, 1949, 1948, 1947, 1946, 1945, 1944, 1942, 1940, 1939, 1938, 1937, 1936, 1935, 1934, 1933, 1932, 1931, 1930, 1929, 1928, 1927, 1926, 1925, 1924, 1923, 1921, 1920
3918 E ELM AVE	2014, 2010, 2006, 2004, 2003, 2001, 2000, 1999, 1996, 1995, 1992, 1991, 1990, 1986, 1985, 1981, 1980, 1976, 1975, 1972, 1971, 1970, 1969, 1967, 1966, 1965, 1964, 1963, 1962, 1961, 1960, 1958, 1957, 1956, 1955, 1952, 1951, 1949, 1948, 1947, 1946, 1945, 1944, 1942, 1940, 1939, 1938, 1937, 1936, 1935, 1934, 1933, 1932, 1931, 1930, 1929, 1928, 1927, 1926, 1925, 1924, 1923, 1921, 1920
3918 ELM AVE	2014, 2010, 2004, 2003, 2001, 1999, 1996, 1995, 1992, 1991, 1990, 1986, 1985, 1981, 1980, 1976, 1975, 1972, 1971, 1970, 1967, 1966, 1965, 1964, 1962, 1961, 1960, 1958, 1956, 1955, 1954, 1951, 1950, 1949, 1947, 1946, 1945, 1942, 1940, 1938, 1937, 1936, 1935, 1934, 1933, 1932, 1931, 1930, 1929, 1928, 1927, 1926, 1925, 1924, 1923, 1921, 1920
3918 LONG BEACH BLVD	2014, 2010, 2004, 2003, 2001, 2000, 1999, 1996, 1995, 1992, 1990, 1986, 1981, 1976, 1972, 1971, 1970, 1967, 1966, 1965, 1964, 1962, 1961, 1960, 1958, 1956, 1955, 1954, 1951, 1950, 1949, 1948, 1947, 1946, 1945, 1944, 1942, 1940, 1939, 1938, 1937, 1936, 1935, 1934, 1933, 1932, 1931, 1930, 1929, 1928, 1927, 1926, 1925, 1924, 1923, 1921, 1920
3918 Long Beach Blvd	2006, 2004, 2003, 2001, 2000, 1999, 1996, 1995, 1992, 1991, 1990, 1986, 1985, 1981, 1980, 1976, 1975, 1972, 1971, 1970, 1969, 1967, 1966, 1965, 1964, 1963, 1962, 1961, 1960, 1958, 1957, 1956, 1955, 1954, 1952, 1951, 1950, 1949, 1948, 1947, 1946, 1945, 1944, 1942, 1940, 1939, 1938, 1937, 1936, 1935, 1934, 1933, 1932, 1931, 1930, 1929, 1928, 1927, 1926, 1925, 1924, 1923, 1921, 1920
3918 Long Beach Blvd	2006, 2004, 2003, 2001, 2000, 1999, 1996, 1995, 1992, 1991, 1990, 1986, 1985, 1981, 1980, 1976, 1975, 1972, 1971, 1970, 1969, 1967, 1966, 1965, 1964, 1963, 1962, 1961, 1960, 1958, 1957, 1956, 1955, 1954, 1952, 1951, 1950, 1949, 1948, 1947, 1946, 1945, 1944, 1942, 1940, 1939, 1938, 1937, 1936, 1935, 1934, 1933, 1932, 1931, 1930, 1929, 1928, 1927, 1926, 1925, 1924, 1923, 1921, 1920
3918 LONG BEACH BLVD N	2014, 2010, 2006, 2004, 2003, 2001, 1999, 1996, 1995, 1992, 1991, 1990, 1986, 1985, 1981, 1980, 1976, 1975, 1972, 1971, 1970, 1969, 1967, 1966, 1965, 1964, 1963, 1962, 1961, 1960, 1958, 1957, 1956, 1955, 1954, 1952, 1951, 1950, 1949, 1948, 1947, 1946, 1945, 1944, 1942, 1940, 1939, 1938, 1937, 1936, 1935, 1934, 1933, 1932, 1931, 1930, 1929, 1928, 1927, 1926, 1925, 1924, 1923, 1921, 1920
3918 Long Beach Boulevard	2014, 2010, 2004, 2003, 2001, 1999, 1996, 1995, 1992, 1990, 1986, 1981, 1976, 1972, 1971, 1970, 1967, 1966, 1965, 1964, 1962, 1961, 1960, 1958, 1956, 1955, 1954, 1951, 1950, 1949, 1948, 1947, 1946, 1945, 1944, 1942, 1940, 1939, 1938, 1937, 1936, 1935, 1934, 1933, 1932, 1931, 1930, 1929, 1928, 1927, 1926, 1925, 1924, 1923, 1921, 1920
3919 ELM AVE	2014, 2010, 2004, 2003, 2001, 1999, 1996, 1995, 1992, 1990, 1986, 1981, 1976, 1972, 1971, 1970, 1967, 1966, 1965, 1964, 1962, 1961, 1960, 1958, 1956, 1955, 1954, 1951, 1950, 1949, 1948, 1947, 1946, 1945, 1944, 1942, 1940, 1939, 1938, 1937, 1936, 1935, 1934, 1933, 1932, 1931, 1930, 1929, 1928, 1927, 1926, 1925, 1924, 1923, 1921, 1920
3920 ELM AVE	2014, 2010, 2006, 2004, 2003, 2001, 2000, 1999, 1996, 1995, 1992, 1991, 1990, 1986, 1985, 1981, 1980, 1976, 1975, 1972, 1971, 1970, 1969, 1967, 1966, 1965, 1964, 1963, 1962, 1961, 1960, 1958, 1957, 1956, 1955, 1954, 1952, 1951, 1950, 1949, 1947, 1946, 1945, 1944, 1942, 1940, 1939, 1938, 1937, 1936, 1935, 1934, 1933, 1932, 1931, 1930, 1929, 1928, 1927, 1926, 1925, 1924, 1923, 1921, 1920
3920 LOCUST AVE	2014, 2010, 2004, 2003, 2001, 1999, 1996, 1995, 1992, 1991, 1990, 1986, 1981, 1976, 1972, 1971, 1970, 1967, 1966, 1965, 1962, 1961, 1958, 1956, 1955, 1954, 1951, 1950, 1949, 1947, 1946, 1945, 1942, 1940, 1938, 1937, 1936, 1934, 1933, 1932, 1930, 1929, 1928, 1927, 1926, 1925, 1924, 1923, 1921, 1920

Address Researched	Address Not Identified in Research Source
3920 Locust Ave	2010, 2006, 2004, 2003, 2001, 2000, 1999, 1996, 1995, 1992, 1991, 1990, 1986, 1985, 1981, 1980, 1976, 1975, 1972, 1971, 1970, 1969, 1967, 1966, 1965, 1964, 1963, 1962, 1961, 1960, 1958, 1957, 1956, 1955, 1954, 1952, 1951, 1950, 1949, 1948, 1947, 1946, 1945, 1944, 1942, 1940, 1939, 1938, 1937, 1936, 1935, 1934, 1933, 1932, 1931, 1930, 1929, 1928, 1927, 1926, 1925, 1924, 1923, 1921, 1920
3920 Locust Ave	2010, 2006, 2004, 2003, 2001, 2000, 1999, 1996, 1995, 1992, 1991, 1990, 1986, 1985, 1981, 1980, 1976, 1975, 1972, 1971, 1970, 1969, 1967, 1966, 1965, 1964, 1963, 1962, 1961, 1960, 1958, 1957, 1956, 1955, 1954, 1952, 1951, 1950, 1949, 1948, 1947, 1946, 1945, 1944, 1942, 1940, 1939, 1938, 1937, 1936, 1935, 1934, 1933, 1932, 1931, 1930, 1929, 1928, 1927, 1926, 1925, 1924, 1923, 1921, 1920
3920 LOCUST CIR	2014, 2010, 2006, 2004, 2003, 2001, 2000, 1999, 1996, 1995, 1992, 1991, 1990, 1986, 1985, 1981, 1980, 1976, 1975, 1972, 1971, 1970, 1969, 1967, 1966, 1965, 1964, 1963, 1962, 1961, 1960, 1958, 1957, 1956, 1955, 1954, 1952, 1951, 1949, 1948, 1947, 1946, 1945, 1944, 1942, 1940, 1939, 1938, 1937, 1936, 1935, 1934, 1933, 1932, 1931, 1930, 1929, 1928, 1927, 1926, 1925, 1924, 1923, 1921, 1920
3920 LONG BEACH BLVD	2014, 2010, 2006, 2004, 2003, 2001, 2000, 1999, 1996, 1995, 1992, 1991, 1990, 1986, 1985, 1981, 1980, 1976, 1975, 1972, 1971, 1970, 1969, 1967, 1966, 1965, 1964, 1963, 1962, 1961, 1960, 1958, 1957, 1956, 1955, 1954, 1951, 1950, 1949, 1948, 1947, 1946, 1945, 1944, 1942, 1940, 1939, 1938, 1937, 1936, 1935, 1934, 1933, 1932, 1931, 1930, 1929, 1928, 1927, 1926, 1925, 1924, 1923, 1921, 1920
3921 LOCUST AVE	2014, 2010, 2004, 2003, 2001, 1999, 1996, 1995, 1992, 1990, 1986, 1981, 1976, 1972, 1971, 1970, 1967, 1966, 1965, 1962, 1961, 1958, 1956, 1955, 1951, 1949, 1947, 1946, 1945, 1944, 1942, 1940, 1939, 1938, 1937, 1936, 1935, 1934, 1933, 1932, 1931, 1930, 1929, 1928, 1927, 1926, 1925, 1924, 1923, 1921, 1920
3923 LONG BEACH BLVD	2014, 2010, 2004, 2003, 2001, 2000, 1999, 1996, 1995, 1992, 1990, 1986, 1981, 1976, 1972, 1971, 1970, 1967, 1966, 1965, 1964, 1962, 1961, 1960, 1958, 1956, 1955, 1954, 1951, 1950, 1949, 1948, 1947, 1946, 1945, 1944, 1942, 1940, 1939, 1938, 1937, 1936, 1935, 1934, 1933, 1932, 1931, 1930, 1929, 1928, 1927, 1926, 1925, 1924, 1923, 1921, 1920
3923 Long Beach Blvd	2006, 2004, 2003, 2001, 2000, 1999, 1996, 1995, 1992, 1991, 1990, 1986, 1985, 1981, 1980, 1976, 1975, 1972, 1971, 1970, 1969, 1967, 1966, 1965, 1964, 1963, 1962, 1961, 1960, 1958, 1957, 1956, 1955, 1954, 1952, 1951, 1950, 1949, 1948, 1947, 1946, 1945, 1944, 1942, 1940, 1939, 1938, 1937, 1936, 1935, 1934, 1933, 1932, 1931, 1930, 1929, 1928, 1927, 1926, 1925, 1924, 1923, 1921, 1920
3923 Long Beach Blvd	2006, 2004, 2003, 2001, 2000, 1999, 1996, 1995, 1992, 1991, 1990, 1986, 1985, 1981, 1980, 1976, 1975, 1972, 1971, 1970, 1969, 1967, 1966, 1965, 1964, 1963, 1962, 1961, 1960, 1958, 1957, 1956, 1955, 1954, 1952, 1951, 1950, 1949, 1948, 1947, 1946, 1945, 1944, 1942, 1940, 1939, 1938, 1937, 1936, 1935, 1934, 1933, 1932, 1931, 1930, 1929, 1928, 1927, 1926, 1925, 1924, 1923, 1921, 1920
3923 LONG BEACH BLVD N	2014, 2010, 2006, 2004, 2003, 2001, 1999, 1996, 1995, 1992, 1991, 1990, 1986, 1985, 1981, 1980, 1976, 1975, 1972, 1971, 1970, 1969, 1967, 1966, 1965, 1964, 1963, 1962, 1961, 1960, 1958, 1957, 1956, 1955, 1954, 1952, 1951, 1950, 1949, 1948, 1947, 1946, 1945, 1944, 1942, 1940, 1939, 1938, 1937, 1936, 1935, 1934, 1933, 1932, 1931, 1930, 1929, 1928, 1927, 1926, 1925, 1924, 1923, 1921, 1920
3923 Long Beach Boulevard	2014, 2010, 2004, 2003, 2001, 1999, 1996, 1995, 1992, 1990, 1986, 1981, 1976, 1972, 1971, 1970, 1967, 1966, 1965, 1964, 1962, 1961, 1960, 1958, 1956, 1955, 1954, 1951, 1950, 1949, 1948, 1947, 1946, 1945, 1944, 1942, 1940, 1939, 1938, 1937, 1936, 1935, 1934, 1933, 1932, 1931, 1930, 1929, 1928, 1927, 1926, 1925, 1924, 1923, 1921, 1920
3923A LONG BEACH BLVD	2014, 2010, 2006, 2004, 2003, 2001, 2000, 1999, 1996, 1995, 1992, 1991, 1990, 1986, 1981, 1976, 1975, 1972, 1971, 1970, 1969, 1967, 1966, 1965, 1964, 1963, 1962, 1961, 1960, 1958, 1957, 1956, 1955, 1954, 1952, 1951, 1950, 1949, 1948, 1947, 1946, 1945, 1944, 1942, 1940, 1939, 1938, 1937, 1936, 1935, 1934, 1933, 1932, 1931, 1930, 1929, 1928, 1927, 1926, 1925, 1924, 1923, 1921, 1920

Address Researched	Address Not Identified in Research Source
3924 E ELM AVE	2014, 2010, 2006, 2004, 2003, 2001, 2000, 1999, 1996, 1995, 1992, 1991, 1990, 1986, 1985, 1981, 1980, 1976, 1975, 1972, 1971, 1970, 1969, 1967, 1966, 1965, 1964, 1963, 1962, 1961, 1960, 1958, 1957, 1956, 1955, 1952, 1951, 1949, 1948, 1947, 1946, 1945, 1944, 1942, 1940, 1939, 1938, 1937, 1936, 1935, 1934, 1933, 1932, 1931, 1930, 1929, 1928, 1927, 1926, 1925, 1924, 1923, 1921, 1920
3924 ELM AVE	2014, 2010, 2004, 2003, 2001, 1999, 1996, 1995, 1992, 1990, 1986, 1985, 1981, 1976, 1972, 1971, 1970, 1967, 1966, 1965, 1964, 1962, 1961, 1960, 1958, 1956, 1955, 1954, 1951, 1950, 1949, 1947, 1946, 1945, 1942, 1940, 1938, 1937, 1936, 1935, 1934, 1933, 1932, 1931, 1930, 1929, 1928, 1927, 1926, 1925, 1924, 1923, 1921, 1920
3924 VIRGINIA RD	2014, 2010, 2006, 2004, 2003, 2001, 2000, 1999, 1996, 1995, 1992, 1991, 1990, 1986, 1985, 1981, 1980, 1976, 1975, 1972, 1971, 1970, 1967, 1966, 1965, 1964, 1963, 1962, 1961, 1960, 1958, 1957, 1956, 1955, 1954, 1952, 1951, 1950, 1949, 1948, 1947, 1946, 1945, 1944, 1942, 1940, 1939, 1938, 1937, 1936, 1935, 1934, 1933, 1932, 1931, 1930, 1929, 1928, 1927, 1926, 1925, 1924, 1923, 1921, 1920
3925 E ELM AVE	2014, 2010, 2006, 2004, 2003, 2001, 2000, 1999, 1996, 1995, 1992, 1991, 1990, 1986, 1985, 1981, 1980, 1976, 1975, 1972, 1971, 1970, 1969, 1967, 1966, 1965, 1964, 1963, 1962, 1961, 1960, 1958, 1957, 1956, 1955, 1952, 1951, 1949, 1948, 1947, 1946, 1945, 1944, 1942, 1940, 1939, 1938, 1937, 1936, 1935, 1934, 1933, 1932, 1931, 1930, 1929, 1928, 1927, 1926, 1925, 1924, 1923, 1921, 1920
3925 ELM AVE	2014, 2010, 2004, 2003, 2001, 1999, 1996, 1995, 1992, 1991, 1990, 1986, 1985, 1981, 1980, 1976, 1975, 1972, 1971, 1970, 1967, 1966, 1965, 1964, 1962, 1961, 1960, 1958, 1956, 1955, 1954, 1951, 1950, 1949, 1947, 1946, 1945, 1942, 1940, 1938, 1937, 1936, 1935, 1934, 1933, 1932, 1931, 1930, 1929, 1928, 1927, 1926, 1925, 1924, 1923, 1921, 1920
3925 LONG BEACH BLVD	2014, 2010, 2004, 2003, 2001, 2000, 1999, 1996, 1995, 1992, 1991, 1990, 1986, 1985, 1981, 1976, 1972, 1971, 1970, 1967, 1966, 1965, 1964, 1962, 1961, 1960, 1958, 1956, 1955, 1954, 1951, 1950, 1949, 1948, 1947, 1946, 1945, 1944, 1942, 1940, 1939, 1938, 1937, 1936, 1935, 1934, 1933, 1932, 1931, 1930, 1929, 1928, 1927, 1926, 1925, 1924, 1923, 1921, 1920
3925 Long Beach Blvd	2006, 2004, 2003, 2001, 2000, 1999, 1996, 1995, 1992, 1991, 1990, 1986, 1985, 1981, 1980, 1976, 1975, 1972, 1971, 1970, 1969, 1967, 1966, 1965, 1964, 1963, 1962, 1961, 1960, 1958, 1957, 1956, 1955, 1954, 1952, 1951, 1950, 1949, 1948, 1947, 1946, 1945, 1944, 1942, 1940, 1939, 1938, 1937, 1936, 1935, 1934, 1933, 1932, 1931, 1930, 1929, 1928, 1927, 1926, 1925, 1924, 1923, 1921, 1920
3925 Long Beach Blvd	2006, 2004, 2003, 2001, 2000, 1999, 1996, 1995, 1992, 1991, 1990, 1986, 1985, 1981, 1980, 1976, 1975, 1972, 1971, 1970, 1969, 1967, 1966, 1965, 1964, 1963, 1962, 1961, 1960, 1958, 1957, 1956, 1955, 1954, 1952, 1951, 1950, 1949, 1948, 1947, 1946, 1945, 1944, 1942, 1940, 1939, 1938, 1937, 1936, 1935, 1934, 1933, 1932, 1931, 1930, 1929, 1928, 1927, 1926, 1925, 1924, 1923, 1921, 1920
3925 LONG BEACH BLVD N	2014, 2010, 2006, 2004, 2003, 2001, 1999, 1996, 1995, 1992, 1991, 1990, 1986, 1985, 1981, 1980, 1976, 1975, 1972, 1971, 1970, 1969, 1967, 1966, 1965, 1964, 1963, 1962, 1961, 1960, 1958, 1957, 1956, 1955, 1954, 1952, 1951, 1950, 1949, 1948, 1947, 1946, 1945, 1944, 1942, 1940, 1939, 1938, 1937, 1936, 1935, 1934, 1933, 1932, 1931, 1930, 1929, 1928, 1927, 1926, 1925, 1924, 1923, 1921, 1920
3926 E ELM AVE	2014, 2010, 2006, 2004, 2003, 2001, 2000, 1999, 1996, 1995, 1992, 1991, 1990, 1986, 1985, 1981, 1980, 1976, 1975, 1972, 1971, 1970, 1969, 1967, 1966, 1965, 1964, 1963, 1962, 1961, 1960, 1958, 1957, 1956, 1955, 1952, 1951, 1949, 1948, 1947, 1946, 1945, 1944, 1942, 1940, 1939, 1938, 1937, 1936, 1935, 1934, 1933, 1932, 1931, 1930, 1929, 1928, 1927, 1926, 1925, 1924, 1923, 1921, 1920
3926 ELM AVE	2014, 2010, 2004, 2003, 2001, 1999, 1996, 1995, 1992, 1991, 1990, 1986, 1981, 1976, 1972, 1971, 1970, 1967, 1966, 1965, 1964, 1962, 1961, 1960, 1958, 1956, 1955, 1954, 1952, 1951, 1950, 1949, 1948, 1947, 1946, 1945, 1942, 1940, 1938, 1937, 1936, 1935, 1934, 1933, 1932, 1931, 1930, 1929, 1928, 1927, 1926, 1925, 1924, 1923, 1921, 1920

Address Researched	Address Not Identified in Research Source
3926 LONG BEACH BLVD	2014, 2010, 2006, 2004, 2003, 2001, 2000, 1999, 1996, 1995, 1992, 1991, 1990, 1986, 1985, 1981, 1980, 1976, 1975, 1972, 1971, 1970, 1967, 1966, 1965, 1964, 1962, 1961, 1960, 1958, 1956, 1955, 1954, 1952, 1951, 1950, 1949, 1948, 1947, 1946, 1945, 1944, 1942, 1940, 1939, 1938, 1937, 1936, 1935, 1934, 1933, 1932, 1931, 1930, 1929, 1928, 1927, 1926, 1925, 1924, 1923, 1921, 1920
3926 LONG BEACH BLVD N	2014, 2010, 2006, 2004, 2003, 2001, 1999, 1996, 1995, 1992, 1991, 1990, 1986, 1985, 1981, 1980, 1976, 1975, 1972, 1971, 1970, 1969, 1967, 1966, 1965, 1964, 1963, 1962, 1961, 1960, 1958, 1957, 1956, 1955, 1954, 1952, 1951, 1950, 1949, 1948, 1947, 1946, 1945, 1944, 1942, 1940, 1939, 1938, 1937, 1936, 1935, 1934, 1933, 1932, 1931, 1930, 1929, 1928, 1927, 1926, 1925, 1924, 1923, 1921, 1920
3926 N VIRGINIA RD	2014, 2010, 2004, 2003, 2001, 2000, 1999, 1996, 1995, 1992, 1991, 1990, 1986, 1985, 1981, 1980, 1976, 1975, 1972, 1971, 1970, 1969, 1967, 1966, 1965, 1964, 1963, 1962, 1961, 1960, 1958, 1957, 1956, 1955, 1954, 1952, 1951, 1950, 1949, 1948, 1947, 1946, 1945, 1944, 1942, 1940, 1939, 1938, 1937, 1936, 1935, 1934, 1933, 1932, 1931, 1930, 1929, 1928, 1927, 1926, 1925, 1924, 1923, 1921, 1920
3926 N Virginia Rd	2006, 2004, 2003, 2001, 2000, 1999, 1996, 1995, 1992, 1991, 1990, 1986, 1985, 1981, 1980, 1976, 1975, 1972, 1971, 1970, 1969, 1967, 1966, 1965, 1964, 1963, 1962, 1961, 1960, 1958, 1957, 1956, 1955, 1954, 1952, 1951, 1950, 1949, 1948, 1947, 1946, 1945, 1944, 1942, 1940, 1939, 1938, 1937, 1936, 1935, 1934, 1933, 1932, 1931, 1930, 1929, 1928, 1927, 1926, 1925, 1924, 1923, 1921, 1920
3926 N Virginia Rd	2006, 2004, 2003, 2001, 2000, 1999, 1996, 1995, 1992, 1991, 1990, 1986, 1985, 1981, 1980, 1976, 1975, 1972, 1971, 1970, 1969, 1967, 1966, 1965, 1964, 1963, 1962, 1961, 1960, 1958, 1957, 1956, 1955, 1954, 1952, 1951, 1950, 1949, 1948, 1947, 1946, 1945, 1944, 1942, 1940, 1939, 1938, 1937, 1936, 1935, 1934, 1933, 1932, 1931, 1930, 1929, 1928, 1927, 1926, 1925, 1924, 1923, 1921, 1920
3926 VIRGINIA RD	2014, 2010, 2006, 2004, 2003, 2001, 2000, 1999, 1996, 1995, 1992, 1991, 1990, 1986, 1985, 1981, 1980, 1976, 1975, 1972, 1971, 1970, 1967, 1966, 1965, 1964, 1963, 1962, 1961, 1960, 1958, 1957, 1956, 1955, 1954, 1952, 1951, 1950, 1949, 1948, 1947, 1946, 1945, 1944, 1942, 1940, 1939, 1938, 1937, 1936, 1935, 1934, 1933, 1932, 1931, 1930, 1929, 1928, 1927, 1926, 1925, 1924, 1923, 1921, 1920
3927 E ELM AVE	2014, 2010, 2006, 2004, 2003, 2001, 2000, 1999, 1996, 1995, 1992, 1991, 1990, 1986, 1985, 1981, 1980, 1976, 1975, 1972, 1971, 1970, 1969, 1967, 1966, 1965, 1964, 1963, 1962, 1961, 1960, 1958, 1957, 1956, 1955, 1952, 1951, 1949, 1948, 1947, 1946, 1945, 1944, 1942, 1940, 1939, 1938, 1937, 1936, 1935, 1934, 1933, 1932, 1931, 1930, 1929, 1928, 1927, 1926, 1925, 1924, 1923, 1921, 1920
3927 ELM AVE	2014, 2010, 2004, 2003, 2001, 1999, 1996, 1995, 1992, 1991, 1990, 1986, 1985, 1981, 1980, 1976, 1972, 1971, 1970, 1967, 1966, 1965, 1964, 1962, 1961, 1960, 1958, 1956, 1955, 1954, 1951, 1950, 1949, 1947, 1946, 1945, 1942, 1940, 1938, 1937, 1936, 1934, 1933, 1932, 1930, 1929, 1928, 1927, 1926, 1925, 1924, 1923, 1921, 1920
3927 Elm Ave	2006, 2004, 2003, 2001, 2000, 1999, 1996, 1995, 1992, 1991, 1990, 1986, 1985, 1981, 1980, 1976, 1975, 1972, 1971, 1970, 1969, 1967, 1966, 1965, 1964, 1963, 1962, 1961, 1960, 1958, 1957, 1956, 1955, 1954, 1952, 1951, 1950, 1940, 1948, 1947, 1946, 1945, 1944, 1942, 1940, 1939, 1938, 1937, 1936, 1935, 1934, 1933, 1932, 1931, 1930, 1929, 1928, 1927, 1926, 1925, 1924, 1923, 1921, 1920
3927 Elm Ave	2006, 2004, 2003, 2001, 2000, 1999, 1996, 1995, 1992, 1991, 1990, 1986, 1985, 1981, 1980, 1976, 1975, 1972, 1971, 1970, 1969, 1967, 1966, 1965, 1964, 1963, 1962, 1961, 1960, 1958, 1957, 1956, 1955, 1954, 1952, 1951, 1950, 1949, 1948, 1947, 1946, 1945, 1944, 1942, 1940, 1939, 1938, 1937, 1936, 1935, 1934, 1933, 1932, 1931, 1930, 1929, 1928, 1927, 1926, 1925, 1924, 1923, 1921, 1920
3927 LONG BEACH BLVD	2014, 2010, 2006, 2004, 2003, 2001, 2000, 1999, 1996, 1995, 1992, 1991, 1990, 1986, 1985, 1981, 1980, 1976, 1975, 1972, 1971, 1970, 1967, 1966, 1965, 1964, 1962, 1961, 1960, 1958, 1957, 1956, 1955, 1954, 1952, 1951, 1950, 1949, 1948, 1947, 1946, 1945, 1944, 1942, 1940, 1939, 1938, 1937, 1936, 1935, 1934, 1933, 1932, 1930, 1929, 1928, 1927, 1926, 1925, 1924, 1923, 1921, 1920

Address Researched	Address Not Identified in Research Source
3928 LOCUST AVE	2014, 2010, 2006, 2004, 2003, 2001, 2000, 1999, 1996, 1995, 1992, 1991, 1990, 1986, 1985, 1981, 1980, 1976, 1975, 1972, 1971, 1970, 1969, 1967, 1966, 1965, 1964, 1963, 1962, 1961, 1960, 1958, 1957, 1956, 1955, 1954, 1951, 1950, 1949, 1948, 1947, 1946, 1945, 1944, 1942, 1940, 1939, 1938, 1937, 1936, 1935, 1934, 1933, 1932, 1931, 1930, 1929, 1928, 1927, 1926, 1925, 1924, 1923, 1921, 1920
3929 E ELM AVE	2014, 2010, 2006, 2004, 2003, 2001, 2000, 1999, 1996, 1995, 1992, 1991, 1990, 1986, 1985, 1981, 1980, 1976, 1975, 1972, 1971, 1970, 1969, 1967, 1966, 1965, 1964, 1963, 1962, 1961, 1960, 1958, 1957, 1956, 1955, 1952, 1951, 1949, 1948, 1947, 1946, 1945, 1944, 1942, 1940, 1939, 1938, 1937, 1936, 1935, 1934, 1933, 1932, 1931, 1930, 1929, 1928, 1927, 1926, 1925, 1924, 1923, 1921, 1920
3929 ELM AVE	2014, 2010, 2006, 2004, 2003, 2001, 1999, 1996, 1995, 1992, 1991, 1990, 1986, 1981, 1976, 1975, 1972, 1971, 1970, 1967, 1966, 1965, 1964, 1962, 1961, 1960, 1958, 1956, 1955, 1954, 1951, 1950, 1949, 1947, 1946, 1945, 1942, 1940, 1938, 1937, 1936, 1934, 1933, 1932, 1930, 1929, 1928, 1927, 1926, 1925, 1924, 1923, 1921, 1920
3929 Elm Ave	2014, 2006, 2004, 2003, 2001, 2000, 1999, 1996, 1995, 1992, 1991, 1990, 1986, 1985, 1981, 1980, 1976, 1975, 1972, 1971, 1970, 1969, 1967, 1966, 1965, 1964, 1963, 1962, 1961, 1960, 1958, 1957, 1956, 1955, 1954, 1952, 1951, 1950, 1949, 1948, 1947, 1946, 1945, 1944, 1942, 1940, 1939, 1938, 1937, 1936, 1935, 1934, 1933, 1932, 1931, 1930, 1929, 1928, 1927, 1926, 1925, 1924, 1923, 1921, 1920
3929 Elm Ave	2014, 2006, 2004, 2003, 2001, 2000, 1999, 1996, 1995, 1992, 1991, 1990, 1986, 1985, 1981, 1980, 1976, 1975, 1972, 1971, 1970, 1969, 1967, 1966, 1965, 1964, 1963, 1962, 1961, 1960, 1958, 1957, 1956, 1955, 1954, 1952, 1951, 1950, 1949, 1948, 1947, 1946, 1945, 1944, 1942, 1940, 1939, 1938, 1937, 1936, 1935, 1934, 1933, 1932, 1931, 1930, 1929, 1928, 1927, 1926, 1925, 1924, 1923, 1921, 1920
3929 LOCUST CIR	2014, 2010, 2006, 2004, 2003, 2001, 2000, 1999, 1996, 1995, 1992, 1991, 1990, 1986, 1985, 1981, 1980, 1976, 1975, 1972, 1971, 1970, 1969, 1967, 1966, 1965, 1964, 1963, 1962, 1961, 1960, 1958, 1957, 1956, 1955, 1952, 1951, 1949, 1948, 1947, 1946, 1945, 1944, 1942, 1940, 1939, 1938, 1937, 1936, 1935, 1934, 1933, 1932, 1931, 1930, 1929, 1928, 1927, 1926, 1925, 1924, 1923, 1921, 1920
3929 LONG BEACH BLVD	2014, 2010, 2006, 2004, 2003, 2001, 2000, 1999, 1996, 1995, 1992, 1990, 1986, 1981, 1976, 1972, 1971, 1970, 1967, 1966, 1965, 1964, 1962, 1961, 1960, 1958, 1957, 1956, 1955, 1954, 1952, 1951, 1950, 1949, 1948, 1947, 1946, 1945, 1944, 1942, 1940, 1939, 1938, 1937, 1936, 1935, 1934, 1933, 1932, 1931, 1930, 1929, 1928, 1927, 1926, 1925, 1924, 1923, 1921, 1920
3929 LONG BEACH BLVD N	2014, 2010, 2006, 2004, 2003, 2001, 1999, 1996, 1995, 1992, 1991, 1990, 1986, 1985, 1981, 1980, 1976, 1975, 1972, 1971, 1970, 1969, 1967, 1966, 1965, 1964, 1963, 1962, 1961, 1960, 1958, 1957, 1956, 1955, 1954, 1952, 1951, 1950, 1949, 1948, 1947, 1946, 1945, 1944, 1942, 1940, 1939, 1938, 1937, 1936, 1935, 1934, 1933, 1932, 1931, 1930, 1929, 1928, 1927, 1926, 1925, 1924, 1923, 1921, 1920
3930 E ELM AVE	2014, 2010, 2006, 2004, 2003, 2001, 2000, 1999, 1996, 1995, 1992, 1991, 1990, 1986, 1985, 1981, 1980, 1976, 1975, 1972, 1971, 1970, 1969, 1967, 1966, 1965, 1964, 1963, 1962, 1961, 1960, 1958, 1957, 1956, 1955, 1952, 1951, 1949, 1948, 1947, 1946, 1945, 1944, 1942, 1940, 1939, 1938, 1937, 1936, 1935, 1934, 1933, 1932, 1931, 1930, 1929, 1928, 1927, 1926, 1925, 1924, 1923, 1921, 1920
3930 ELM AVE	2014, 2010, 2006, 2004, 2003, 2001, 1999, 1996, 1995, 1992, 1990, 1986, 1981, 1976, 1972, 1971, 1970, 1967, 1966, 1965, 1964, 1962, 1961, 1960, 1958, 1956, 1955, 1954, 1951, 1950, 1949, 1947, 1946, 1945, 1942, 1940, 1938, 1937, 1936, 1935, 1934, 1933, 1932, 1931, 1930, 1929, 1928, 1927, 1926, 1925, 1924, 1923, 1921, 1920
3930 Elm Ave	2014, 2006, 2004, 2003, 2001, 2000, 1999, 1996, 1995, 1992, 1991, 1990, 1986, 1985, 1981, 1980, 1976, 1975, 1972, 1971, 1970, 1969, 1967, 1966, 1965, 1964, 1963, 1962, 1961, 1960, 1958, 1957, 1956, 1955, 1954, 1952, 1951, 1950, 1949, 1948, 1947, 1946, 1945, 1944, 1942, 1940, 1939, 1938, 1937, 1936, 1935, 1934, 1933, 1932, 1931, 1930, 1929, 1928, 1927, 1926, 1925, 1924, 1923, 1921, 1920

Address Researched	Address Not Identified in Research Source
3930 Elm Ave	2014, 2006, 2004, 2003, 2001, 2000, 1999, 1996, 1995, 1992, 1991, 1990, 1986, 1985, 1981, 1980, 1976, 1975, 1972, 1971, 1970, 1969, 1967, 1966, 1965, 1964, 1963, 1962, 1961, 1960, 1958, 1957, 1956, 1955, 1954, 1952, 1951, 1950, 1949, 1948, 1947, 1946, 1945, 1944, 1942, 1940, 1939, 1938, 1937, 1936, 1935, 1934, 1933, 1932, 1931, 1930, 1929, 1928, 1927, 1926, 1925, 1924, 1923, 1921, 1920
3931 ELM AVE	2014, 2010, 2006, 2004, 2003, 2001, 1999, 1996, 1995, 1992, 1990, 1986, 1981, 1980, 1976, 1972, 1971, 1970, 1969, 1967, 1966, 1965, 1964, 1963, 1962, 1961, 1960, 1958, 1957, 1956, 1955, 1954, 1952, 1951, 1950, 1949, 1948, 1947, 1946, 1945, 1944, 1942, 1940, 1939, 1938, 1937, 1936, 1935, 1934, 1933, 1932, 1931, 1930, 1929, 1928, 1927, 1926, 1925, 1924, 1923, 1921, 1920
3931 LONG BEACH BLVD	2014, 2010, 2006, 2004, 2003, 2001, 2000, 1999, 1996, 1995, 1992, 1991, 1990, 1986, 1985, 1981, 1980, 1976, 1975, 1972, 1971, 1970, 1967, 1966, 1965, 1964, 1963, 1962, 1961, 1960, 1958, 1956, 1955, 1954, 1951, 1950, 1949, 1948, 1947, 1946, 1945, 1944, 1942, 1940, 1939, 1938, 1937, 1936, 1935, 1934, 1933, 1932, 1930, 1929, 1928, 1927, 1926, 1925, 1924, 1923, 1921, 1920
3931 Long Beach Blvd	2006, 2004, 2003, 2001, 2000, 1999, 1996, 1995, 1992, 1991, 1990, 1986, 1985, 1981, 1980, 1976, 1975, 1972, 1971, 1970, 1969, 1967, 1966, 1965, 1964, 1963, 1962, 1961, 1960, 1958, 1957, 1956, 1955, 1954, 1952, 1951, 1950, 1940, 1948, 1947, 1946, 1945, 1944, 1942, 1940, 1939, 1938, 1937, 1936, 1935, 1934, 1933, 1932, 1931, 1930, 1929, 1928, 1927, 1926, 1925, 1924, 1923, 1921, 1920
3931 Long Beach Blvd	2006, 2004, 2003, 2001, 2000, 1999, 1996, 1995, 1992, 1991, 1990, 1986, 1985, 1981, 1980, 1976, 1975, 1972, 1971, 1970, 1969, 1967, 1966, 1965, 1964, 1963, 1962, 1961, 1960, 1958, 1957, 1956, 1955, 1954, 1952, 1951, 1950, 1949, 1948, 1947, 1946, 1945, 1944, 1942, 1940, 1939, 1938, 1937, 1936, 1935, 1934, 1933, 1932, 1931, 1930, 1929, 1928, 1927, 1926, 1925, 1924, 1923, 1921, 1920
3932 Long Beach Blvd	2006, 2004, 2003, 2001, 2000, 1999, 1996, 1995, 1992, 1991, 1990, 1986, 1985, 1981, 1980, 1976, 1975, 1972, 1971, 1970, 1969, 1967, 1966, 1965, 1964, 1963, 1962, 1961, 1960, 1958, 1957, 1956, 1955, 1954, 1952, 1951, 1950, 1949, 1948, 1947, 1946, 1945, 1944, 1942, 1940, 1939, 1938, 1937, 1936, 1935, 1934, 1933, 1932, 1931, 1930, 1929, 1928, 1927, 1926, 1925, 1924, 1923, 1921, 1920
3932 Long Beach Blvd	2006, 2004, 2003, 2001, 2000, 1999, 1996, 1995, 1992, 1991, 1990, 1986, 1985, 1981, 1980, 1976, 1975, 1972, 1971, 1970, 1969, 1967, 1966, 1965, 1964, 1963, 1962, 1961, 1960, 1958, 1957, 1956, 1955, 1954, 1952, 1951, 1950, 1949, 1948, 1947, 1946, 1945, 1944, 1942, 1940, 1939, 1938, 1937, 1936, 1935, 1934, 1933, 1932, 1931, 1930, 1929, 1928, 1927, 1926, 1925, 1924, 1923, 1921, 1920
3932 LONG BEACH BLVD	2014, 2010, 2006, 2004, 2003, 2001, 2000, 1999, 1996, 1995, 1992, 1990, 1986, 1981, 1976, 1972, 1971, 1970, 1967, 1966, 1965, 1964, 1962, 1961, 1960, 1958, 1956, 1955, 1954, 1951, 1950, 1949, 1948, 1947, 1946, 1945, 1942, 1940, 1938, 1937, 1936, 1934, 1933, 1932, 1930, 1929, 1928, 1927, 1926, 1925, 1924, 1923, 1921, 1920
3932 LONG BEACH BLVD N	2014, 2010, 2006, 2004, 2003, 2001, 1999, 1996, 1995, 1992, 1991, 1990, 1986, 1985, 1981, 1980, 1976, 1975, 1972, 1971, 1970, 1969, 1967, 1966, 1965, 1964, 1963, 1962, 1961, 1960, 1958, 1957, 1956, 1955, 1954, 1952, 1951, 1950, 1949, 1948, 1947, 1946, 1945, 1944, 1942, 1940, 1939, 1938, 1937, 1936, 1935, 1934, 1933, 1932, 1931, 1930, 1929, 1928, 1927, 1926, 1925, 1924, 1923, 1921, 1920
3932 N VIRGINIA RD	2014, 2010, 2004, 2003, 2001, 2000, 1999, 1996, 1995, 1992, 1991, 1990, 1986, 1985, 1981, 1980, 1976, 1975, 1972, 1971, 1970, 1969, 1967, 1966, 1965, 1964, 1963, 1962, 1961, 1960, 1958, 1957, 1956, 1955, 1954, 1952, 1951, 1950, 1949, 1948, 1947, 1946, 1945, 1944, 1942, 1940, 1939, 1938, 1937, 1936, 1935, 1934, 1933, 1932, 1931, 1930, 1929, 1928, 1927, 1926, 1925, 1924, 1923, 1921, 1920
3932 N Virginia Rd	2014, 2006, 2004, 2003, 2001, 2000, 1999, 1996, 1995, 1992, 1991, 1990, 1986, 1985, 1981, 1980, 1976, 1975, 1972, 1971, 1970, 1969, 1967, 1966, 1965, 1964, 1963, 1962, 1961, 1960, 1958, 1957, 1956, 1955, 1954, 1952, 1951, 1950, 1949, 1948, 1947, 1946, 1945, 1944, 1942, 1940, 1939, 1938, 1937, 1936, 1935, 1934, 1933, 1932, 1931, 1930, 1929, 1928, 1927, 1926, 1925, 1924, 1923, 1921, 1920

Address Researched	Address Not Identified in Research Source
3932 N Virginia Rd	2014, 2006, 2004, 2003, 2001, 2000, 1999, 1996, 1995, 1992, 1991, 1990, 1986, 1985, 1981, 1980, 1976, 1975, 1972, 1971, 1970, 1969, 1967, 1966, 1965, 1964, 1963, 1962, 1961, 1960, 1958, 1957, 1956, 1955, 1954, 1952, 1951, 1950, 1949, 1948, 1947, 1946, 1945, 1944, 1942, 1940, 1939, 1938, 1937, 1936, 1935, 1934, 1933, 1932, 1931, 1930, 1929, 1928, 1927, 1926, 1925, 1924, 1923, 1921, 1920
3932 VIRGINIA RD	2014, 2010, 2006, 2004, 2003, 2001, 2000, 1999, 1996, 1995, 1992, 1991, 1990, 1986, 1985, 1981, 1980, 1976, 1975, 1972, 1971, 1970, 1967, 1966, 1965, 1964, 1963, 1962, 1961, 1960, 1958, 1957, 1956, 1955, 1954, 1952, 1951, 1950, 1949, 1948, 1947, 1946, 1945, 1944, 1942, 1940, 1939, 1938, 1937, 1936, 1935, 1934, 1933, 1932, 1931, 1930, 1929, 1928, 1927, 1926, 1925, 1924, 1923, 1921, 1920
3933 ELM AVE	2014, 2010, 2006, 2004, 2003, 2001, 1999, 1996, 1995, 1992, 1991, 1990, 1986, 1981, 1980, 1976, 1972, 1971, 1970, 1969, 1967, 1966, 1965, 1964, 1963, 1962, 1961, 1960, 1958, 1957, 1956, 1955, 1954, 1952, 1951, 1950, 1949, 1948, 1947, 1946, 1945, 1944, 1942, 1940, 1939, 1938, 1937, 1936, 1935, 1934, 1933, 1932, 1931, 1930, 1929, 1928, 1927, 1926, 1925, 1924, 1923, 1921, 1920
3933 LONG BEACH BLVD	2014, 2010, 2006, 2004, 2003, 2001, 2000, 1999, 1996, 1995, 1992, 1991, 1990, 1986, 1985, 1981, 1980, 1976, 1972, 1971, 1970, 1967, 1966, 1965, 1964, 1962, 1961, 1960, 1958, 1956, 1955, 1954, 1952, 1951, 1950, 1949, 1948, 1947, 1946, 1945, 1944, 1942, 1940, 1939, 1938, 1937, 1936, 1935, 1934, 1933, 1932, 1931, 1930, 1929, 1928, 1927, 1926, 1925, 1924, 1923, 1921, 1920
3933 LONG BEACH BLVD N	2014, 2010, 2006, 2004, 2003, 2001, 1999, 1996, 1995, 1992, 1991, 1990, 1986, 1985, 1981, 1980, 1976, 1975, 1972, 1971, 1970, 1969, 1967, 1966, 1965, 1964, 1963, 1962, 1961, 1960, 1958, 1957, 1956, 1955, 1954, 1952, 1951, 1950, 1949, 1948, 1947, 1946, 1945, 1944, 1942, 1940, 1939, 1938, 1937, 1936, 1935, 1934, 1933, 1932, 1931, 1930, 1929, 1928, 1927, 1926, 1925, 1924, 1923, 1921, 1920
3933 N Virginia Rd	2006, 2004, 2003, 2001, 2000, 1999, 1996, 1995, 1992, 1991, 1990, 1986, 1985, 1981, 1980, 1976, 1975, 1972, 1971, 1970, 1969, 1967, 1966, 1965, 1964, 1963, 1962, 1961, 1960, 1958, 1957, 1956, 1955, 1954, 1952, 1951, 1950, 1949, 1948, 1947, 1946, 1945, 1944, 1942, 1940, 1939, 1938, 1937, 1936, 1935, 1934, 1933, 1932, 1931, 1930, 1929, 1928, 1927, 1926, 1925, 1924, 1923, 1921, 1920
3933 N Virginia Rd	2006, 2004, 2003, 2001, 2000, 1999, 1996, 1995, 1992, 1991, 1990, 1986, 1985, 1981, 1980, 1976, 1975, 1972, 1971, 1970, 1969, 1967, 1966, 1965, 1964, 1963, 1962, 1961, 1960, 1958, 1957, 1956, 1955, 1954, 1952, 1951, 1950, 1949, 1948, 1947, 1946, 1945, 1944, 1942, 1940, 1939, 1938, 1937, 1936, 1935, 1934, 1933, 1932, 1931, 1930, 1929, 1928, 1927, 1926, 1925, 1924, 1923, 1921, 1920
3935 ELM AVE	2014, 2010, 2006, 2004, 2003, 2001, 1999, 1996, 1995, 1992, 1991, 1990, 1986, 1985, 1981, 1976, 1972, 1971, 1970, 1967, 1966, 1965, 1964, 1962, 1961, 1960, 1958, 1956, 1955, 1954, 1951, 1950, 1949, 1948, 1947, 1946, 1945, 1944, 1942, 1940, 1939, 1938, 1937, 1936, 1935, 1934, 1933, 1932, 1931, 1930, 1929, 1928, 1927, 1926, 1925, 1924, 1923, 1921, 1920
3935 LONG BEACH BLVD	2014, 2010, 2006, 2004, 2003, 2001, 2000, 1999, 1996, 1995, 1992, 1991, 1990, 1986, 1985, 1981, 1980, 1976, 1972, 1971, 1970, 1967, 1966, 1965, 1964, 1962, 1961, 1960, 1958, 1956, 1955, 1954, 1952, 1951, 1950, 1949, 1948, 1947, 1946, 1945, 1944, 1942, 1940, 1939, 1938, 1937, 1936, 1935, 1934, 1933, 1932, 1931, 1930, 1929, 1928, 1927, 1926, 1925, 1924, 1923, 1921, 1920
3935 LONG BEACH BLVD N	2014, 2010, 2006, 2004, 2003, 2001, 1999, 1996, 1995, 1992, 1991, 1990, 1986, 1985, 1981, 1980, 1976, 1975, 1972, 1971, 1970, 1969, 1967, 1966, 1965, 1964, 1963, 1962, 1961, 1960, 1958, 1957, 1956, 1955, 1954, 1952, 1951, 1950, 1949, 1948, 1947, 1946, 1945, 1944, 1942, 1940, 1939, 1938, 1937, 1936, 1935, 1934, 1933, 1932, 1931, 1930, 1929, 1928, 1927, 1926, 1925, 1924, 1923, 1921, 1920
3936 E ELM AVE	2014, 2010, 2006, 2004, 2003, 2001, 2000, 1999, 1996, 1995, 1992, 1991, 1990, 1986, 1985, 1981, 1980, 1976, 1975, 1972, 1971, 1970, 1969, 1967, 1966, 1965, 1964, 1963, 1962, 1961, 1960, 1958, 1957, 1956, 1955, 1954, 1952, 1951, 1949, 1948, 1947, 1946, 1945, 1944, 1942, 1940, 1939, 1938, 1937, 1936, 1935, 1934, 1933, 1932, 1931, 1930, 1929, 1928, 1927, 1926, 1925, 1924, 1923, 1921, 1920

Address Researched	Address Not Identified in Research Source
3936 ELM AVE	2014, 2010, 2004, 2003, 2001, 1999, 1996, 1995, 1992, 1991, 1990, 1986, 1981, 1976, 1972, 1971, 1970, 1967, 1966, 1965, 1964, 1962, 1961, 1960, 1958, 1956, 1955, 1954, 1951, 1950, 1949, 1947, 1946, 1945, 1942, 1940, 1938, 1937, 1936, 1934, 1933, 1932, 1930, 1929, 1928, 1927, 1926, 1925, 1924, 1923, 1921, 1920
3936 Elm Ave	2006, 2004, 2003, 2001, 2000, 1999, 1996, 1995, 1992, 1991, 1990, 1986, 1985, 1981, 1980, 1976, 1975, 1972, 1971, 1970, 1969, 1967, 1966, 1965, 1964, 1963, 1962, 1961, 1960, 1958, 1957, 1956, 1955, 1954, 1952, 1951, 1950, 1949, 1948, 1947, 1946, 1945, 1944, 1942, 1940, 1939, 1938, 1937, 1936, 1935, 1934, 1933, 1932, 1931, 1930, 1929, 1928, 1927, 1926, 1925, 1924, 1923, 1921, 1920
3936 Elm Ave	2006, 2004, 2003, 2001, 2000, 1999, 1996, 1995, 1992, 1991, 1990, 1986, 1985, 1981, 1980, 1976, 1975, 1972, 1971, 1970, 1969, 1967, 1966, 1965, 1964, 1963, 1962, 1961, 1960, 1958, 1957, 1956, 1955, 1954, 1952, 1951, 1950, 1949, 1948, 1947, 1946, 1945, 1944, 1942, 1940, 1939, 1938, 1937, 1936, 1935, 1934, 1933, 1932, 1931, 1930, 1929, 1928, 1927, 1926, 1925, 1924, 1923, 1921, 1920
3937 E ELM AVE	2014, 2010, 2006, 2004, 2003, 2001, 2000, 1999, 1996, 1995, 1992, 1991, 1990, 1986, 1985, 1981, 1980, 1976, 1975, 1972, 1971, 1970, 1969, 1967, 1966, 1965, 1964, 1963, 1962, 1961, 1960, 1958, 1957, 1956, 1955, 1952, 1951, 1949, 1948, 1947, 1946, 1945, 1944, 1942, 1940, 1939, 1938, 1937, 1936, 1935, 1934, 1933, 1932, 1931, 1930, 1929, 1928, 1927, 1926, 1925, 1924, 1923, 1921, 1920
3937 ELM AVE	2014, 2010, 2006, 2004, 2003, 2001, 1999, 1996, 1995, 1992, 1990, 1986, 1985, 1981, 1980, 1976, 1975, 1972, 1971, 1970, 1967, 1966, 1965, 1964, 1962, 1961, 1960, 1958, 1956, 1955, 1954, 1951, 1950, 1949, 1947, 1946, 1945, 1942, 1940, 1938, 1937, 1936, 1935, 1934, 1933, 1932, 1931, 1930, 1929, 1928, 1927, 1926, 1925, 1924, 1923, 1921, 1920
3937 Elm Ave	2006, 2004, 2003, 2001, 2000, 1999, 1996, 1995, 1992, 1991, 1990, 1986, 1985, 1981, 1980, 1976, 1975, 1972, 1971, 1970, 1969, 1967, 1966, 1965, 1964, 1963, 1962, 1961, 1960, 1958, 1957, 1956, 1955, 1954, 1952, 1951, 1950, 1949, 1948, 1947, 1946, 1945, 1944, 1942, 1940, 1939, 1938, 1937, 1936, 1935, 1934, 1933, 1932, 1931, 1930, 1929, 1928, 1927, 1926, 1925, 1924, 1923, 1921, 1920
3937 Elm Ave	2006, 2004, 2003, 2001, 2000, 1999, 1996, 1995, 1992, 1991, 1990, 1986, 1985, 1981, 1980, 1976, 1975, 1972, 1971, 1970, 1969, 1967, 1966, 1965, 1964, 1963, 1962, 1961, 1960, 1958, 1957, 1956, 1955, 1954, 1952, 1951, 1950, 1949, 1948, 1947, 1946, 1945, 1944, 1942, 1940, 1939, 1938, 1937, 1936, 1935, 1934, 1933, 1932, 1931, 1930, 1929, 1928, 1927, 1926, 1925, 1924, 1923, 1921, 1920
3937 LONG BEACH BLVD	2014, 2010, 2004, 2003, 2001, 2000, 1999, 1996, 1995, 1992, 1990, 1986, 1981, 1976, 1975, 1972, 1971, 1970, 1967, 1966, 1965, 1964, 1962, 1961, 1960, 1958, 1956, 1955, 1954, 1951, 1950, 1949, 1948, 1947, 1946, 1945, 1944, 1942, 1940, 1939, 1938, 1937, 1936, 1935, 1934, 1933, 1932, 1930, 1929, 1928, 1927, 1926, 1925, 1924, 1923, 1921, 1920
3938 LOCUST AVE	2014, 2010, 2006, 2004, 2003, 2001, 2000, 1999, 1996, 1995, 1992, 1991, 1990, 1986, 1985, 1981, 1980, 1976, 1975, 1972, 1971, 1970, 1969, 1967, 1966, 1965, 1964, 1963, 1962, 1961, 1960, 1958, 1957, 1956, 1955, 1952, 1951, 1949, 1948, 1947, 1946, 1945, 1944, 1942, 1940, 1939, 1938, 1937, 1936, 1935, 1934, 1933, 1932, 1931, 1930, 1929, 1928, 1927, 1926, 1925, 1924, 1923, 1921, 1920
3939 LONG BEACH BLVD	2014, 2010, 2004, 2003, 2001, 2000, 1999, 1996, 1995, 1992, 1990, 1986, 1981, 1976, 1972, 1971, 1970, 1967, 1966, 1965, 1964, 1962, 1961, 1960, 1958, 1956, 1955, 1954, 1951, 1950, 1949, 1948, 1947, 1946, 1945, 1944, 1942, 1940, 1939, 1938, 1937, 1936, 1935, 1934, 1933, 1932, 1931, 1930, 1929, 1928, 1927, 1926, 1925, 1924, 1923, 1921, 1920
3939 Long Beach Blvd	2006, 2004, 2003, 2001, 2000, 1999, 1996, 1995, 1992, 1991, 1990, 1986, 1985, 1981, 1980, 1976, 1975, 1972, 1971, 1970, 1969, 1967, 1966, 1965, 1964, 1963, 1962, 1961, 1960, 1958, 1957, 1956, 1955, 1954, 1952, 1951, 1950, 1949, 1948, 1947, 1946, 1945, 1944, 1942, 1940, 1939, 1938, 1937, 1936, 1935, 1934, 1933, 1932, 1931, 1930, 1929, 1928, 1927, 1926, 1925, 1924, 1923, 1921, 1920

Address Researched	Address Not Identified in Research Source
3939 Long Beach Blvd	2006, 2004, 2003, 2001, 2000, 1999, 1996, 1995, 1992, 1991, 1990, 1986, 1985, 1981, 1980, 1976, 1975, 1972, 1971, 1970, 1969, 1967, 1966, 1965, 1964, 1963, 1962, 1961, 1960, 1958, 1957, 1956, 1955, 1954, 1952, 1951, 1950, 1949, 1948, 1947, 1946, 1945, 1944, 1942, 1940, 1939, 1938, 1937, 1936, 1935, 1934, 1933, 1932, 1931, 1930, 1929, 1928, 1927, 1926, 1925, 1924, 1923, 1921, 1920
3939 N Virginia Rd	2006, 2004, 2003, 2001, 2000, 1999, 1996, 1995, 1992, 1991, 1990, 1986, 1985, 1981, 1980, 1976, 1975, 1972, 1971, 1970, 1969, 1967, 1966, 1965, 1964, 1963, 1962, 1961, 1960, 1958, 1957, 1956, 1955, 1954, 1952, 1951, 1950, 1949, 1948, 1947, 1946, 1945, 1944, 1942, 1940, 1939, 1938, 1937, 1936, 1935, 1934, 1933, 1932, 1931, 1930, 1929, 1928, 1927, 1926, 1925, 1924, 1923, 1921, 1920
3939 N Virginia Rd	2006, 2004, 2003, 2001, 2000, 1999, 1996, 1995, 1992, 1991, 1990, 1986, 1985, 1981, 1980, 1976, 1975, 1972, 1971, 1970, 1969, 1967, 1966, 1965, 1964, 1963, 1962, 1961, 1960, 1958, 1957, 1956, 1955, 1954, 1952, 1951, 1950, 1949, 1948, 1947, 1946, 1945, 1944, 1942, 1940, 1939, 1938, 1937, 1936, 1935, 1934, 1933, 1932, 1931, 1930, 1929, 1928, 1927, 1926, 1925, 1924, 1923, 1921, 1920
3939 N VIRGINIA RD	2014, 2010, 2004, 2003, 2001, 2000, 1999, 1996, 1995, 1992, 1991, 1990, 1986, 1985, 1981, 1980, 1976, 1975, 1972, 1971, 1970, 1969, 1967, 1966, 1965, 1964, 1963, 1962, 1961, 1960, 1958, 1957, 1956, 1955, 1954, 1952, 1951, 1950, 1949, 1948, 1947, 1946, 1945, 1944, 1942, 1940, 1939, 1938, 1937, 1936, 1935, 1934, 1933, 1932, 1931, 1930, 1929, 1928, 1927, 1926, 1925, 1924, 1923, 1921, 1920
3939 N Virginia Road	2014, 2010, 2004, 2003, 2001, 1999, 1996, 1995, 1992, 1991, 1990, 1986, 1985, 1981, 1980, 1976, 1975, 1972, 1971, 1970, 1969, 1967, 1966, 1965, 1964, 1963, 1962, 1961, 1960, 1958, 1957, 1956, 1955, 1954, 1952, 1951, 1950, 1949, 1948, 1947, 1946, 1945, 1944, 1942, 1940, 1939, 1938, 1937, 1936, 1935, 1934, 1933, 1932, 1931, 1930, 1929, 1928, 1927, 1926, 1925, 1924, 1923, 1921, 1920
3939 VIRGINIA RD	2014, 2010, 2006, 2004, 2003, 2001, 1999, 1996, 1995, 1992, 1991, 1990, 1986, 1985, 1981, 1980, 1976, 1975, 1972, 1971, 1970, 1969, 1967, 1966, 1965, 1964, 1963, 1962, 1961, 1960, 1958, 1957, 1956, 1955, 1954, 1952, 1951, 1950, 1949, 1948, 1947, 1946, 1945, 1944, 1942, 1940, 1939, 1938, 1937, 1936, 1935, 1934, 1933, 1932, 1931, 1930, 1929, 1928, 1927, 1926, 1925, 1924, 1923, 1921, 1920
3940 E ELM AVE	2014, 2010, 2006, 2004, 2003, 2001, 2000, 1999, 1996, 1995, 1992, 1991, 1990, 1986, 1985, 1981, 1980, 1976, 1975, 1972, 1971, 1970, 1969, 1967, 1966, 1965, 1964, 1963, 1962, 1961, 1960, 1958, 1957, 1956, 1955, 1952, 1951, 1949, 1948, 1947, 1946, 1945, 1944, 1942, 1940, 1939, 1938, 1937, 1936, 1935, 1934, 1933, 1932, 1931, 1930, 1929, 1928, 1927, 1926, 1925, 1924, 1923, 1921, 1920
3940 ELM AVE	2014, 2010, 2004, 2003, 2001, 1999, 1996, 1995, 1992, 1991, 1990, 1986, 1985, 1981, 1980, 1976, 1975, 1972, 1971, 1970, 1967, 1966, 1965, 1964, 1962, 1961, 1960, 1958, 1956, 1955, 1954, 1951, 1950, 1949, 1948, 1947, 1946, 1945, 1942, 1940, 1938, 1937, 1936, 1935, 1934, 1933, 1932, 1931, 1930, 1929, 1928, 1927, 1926, 1925, 1924, 1923, 1921, 1920
3941 LONG BEACH BLVD	2014, 2010, 2006, 2004, 2003, 2001, 2000, 1999, 1996, 1995, 1992, 1991, 1990, 1986, 1981, 1976, 1972, 1971, 1970, 1967, 1966, 1965, 1964, 1962, 1961, 1960, 1958, 1956, 1955, 1954, 1952, 1951, 1950, 1949, 1948, 1947, 1946, 1945, 1944, 1942, 1940, 1939, 1938, 1937, 1936, 1935, 1934, 1933, 1932, 1931, 1930, 1929, 1928, 1927, 1926, 1925, 1924, 1923, 1921, 1920
3941 LONG BEACH BLVD N	2014, 2010, 2006, 2004, 2003, 2001, 1999, 1996, 1995, 1992, 1991, 1990, 1986, 1985, 1981, 1980, 1976, 1975, 1972, 1971, 1970, 1969, 1967, 1966, 1965, 1964, 1963, 1962, 1961, 1960, 1958, 1957, 1956, 1955, 1954, 1952, 1951, 1950, 1949, 1948, 1947, 1946, 1945, 1944, 1942, 1940, 1939, 1938, 1937, 1936, 1935, 1934, 1933, 1932, 1931, 1930, 1929, 1928, 1927, 1926, 1925, 1924, 1923, 1921, 1920
3944 E ELM AVE	2014, 2010, 2006, 2004, 2003, 2001, 2000, 1999, 1996, 1995, 1992, 1991, 1990, 1986, 1985, 1981, 1980, 1976, 1975, 1972, 1971, 1970, 1969, 1967, 1966, 1965, 1964, 1963, 1962, 1961, 1960, 1958, 1957, 1956, 1955, 1952, 1951, 1949, 1948, 1947, 1946, 1945, 1944, 1942, 1940, 1939, 1938, 1937, 1936, 1935, 1934, 1933, 1932, 1931, 1930, 1929, 1928, 1927, 1926, 1925, 1924, 1923, 1921, 1920

Address Researched	Address Not Identified in Research Source
3944 ELM AVE	2014, 2010, 2004, 2003, 2001, 1999, 1996, 1995, 1992, 1990, 1986, 1981, 1976, 1972, 1971, 1970, 1967, 1966, 1965, 1964, 1962, 1961, 1960, 1958, 1956, 1955, 1954, 1951, 1950, 1949, 1947, 1946, 1945, 1942, 1940, 1938, 1937, 1936, 1934, 1933, 1932, 1930, 1928, 1927, 1926, 1925, 1924, 1923, 1921, 1920
3945 E ELM AVE	2014, 2010, 2006, 2004, 2003, 2001, 2000, 1999, 1996, 1995, 1992, 1991, 1990, 1986, 1985, 1981, 1980, 1976, 1975, 1972, 1971, 1970, 1969, 1967, 1966, 1965, 1964, 1963, 1962, 1961, 1960, 1958, 1957, 1956, 1955, 1952, 1951, 1949, 1948, 1947, 1946, 1945, 1944, 1942, 1940, 1939, 1938, 1937, 1936, 1935, 1934, 1933, 1932, 1931, 1930, 1929, 1928, 1927, 1926, 1925, 1924, 1923, 1921, 1920
3945 ELM AVE	2014, 2010, 2004, 2003, 2001, 1999, 1996, 1995, 1992, 1991, 1990, 1986, 1985, 1981, 1980, 1976, 1972, 1971, 1970, 1967, 1966, 1965, 1964, 1962, 1961, 1960, 1958, 1956, 1955, 1954, 1951, 1950, 1949, 1947, 1946, 1945, 1944, 1942, 1940, 1938, 1937, 1936, 1934, 1933, 1932, 1930, 1929, 1928, 1927, 1926, 1925, 1924, 1923, 1921, 1920
3945 LONG BEACH BLVD	2014, 2010, 2004, 2003, 2001, 2000, 1999, 1996, 1995, 1992, 1990, 1986, 1981, 1976, 1972, 1971, 1970, 1967, 1966, 1965, 1964, 1962, 1961, 1960, 1958, 1956, 1955, 1954, 1951, 1950, 1949, 1948, 1947, 1946, 1945, 1944, 1942, 1940, 1938, 1937, 1936, 1935, 1934, 1933, 1932, 1931, 1930, 1929, 1928, 1927, 1926, 1925, 1924, 1923, 1921, 1920
3945 Long Beach Blvd	2014, 2006, 2004, 2003, 2001, 2000, 1999, 1996, 1995, 1992, 1991, 1990, 1986, 1985, 1981, 1980, 1976, 1975, 1972, 1971, 1970, 1969, 1967, 1966, 1965, 1964, 1963, 1962, 1961, 1960, 1958, 1957, 1956, 1955, 1954, 1952, 1951, 1950, 1949, 1948, 1947, 1946, 1945, 1944, 1942, 1940, 1939, 1938, 1937, 1936, 1935, 1934, 1933, 1932, 1931, 1930, 1929, 1928, 1927, 1926, 1925, 1924, 1923, 1921, 1920
3945 Long Beach Blvd	2014, 2006, 2004, 2003, 2001, 2000, 1999, 1996, 1995, 1992, 1991, 1990, 1986, 1985, 1981, 1980, 1976, 1975, 1972, 1971, 1970, 1969, 1967, 1966, 1965, 1964, 1963, 1962, 1961, 1960, 1958, 1957, 1956, 1955, 1954, 1952, 1951, 1950, 1949, 1948, 1947, 1946, 1945, 1944, 1942, 1940, 1939, 1938, 1937, 1936, 1935, 1934, 1933, 1932, 1931, 1930, 1929, 1928, 1927, 1926, 1925, 1924, 1923, 1921, 1920
3945 LONG BEACH BLVD N	2014, 2010, 2006, 2004, 2003, 2001, 1999, 1996, 1995, 1992, 1991, 1990, 1986, 1985, 1981, 1980, 1976, 1975, 1972, 1971, 1970, 1969, 1967, 1966, 1965, 1964, 1963, 1962, 1961, 1960, 1958, 1957, 1956, 1955, 1954, 1952, 1951, 1950, 1949, 1948, 1947, 1946, 1945, 1944, 1942, 1940, 1939, 1938, 1937, 1936, 1935, 1934, 1933, 1932, 1931, 1930, 1929, 1928, 1927, 1926, 1925, 1924, 1923, 1921, 1920
3945 N VIRGINIA RD	2014, 2010, 2004, 2003, 2001, 2000, 1999, 1996, 1995, 1992, 1991, 1990, 1986, 1985, 1981, 1980, 1976, 1975, 1972, 1971, 1970, 1969, 1967, 1966, 1965, 1964, 1963, 1962, 1961, 1960, 1958, 1957, 1956, 1955, 1954, 1952, 1951, 1950, 1949, 1948, 1947, 1946, 1945, 1944, 1942, 1940, 1939, 1938, 1937, 1936, 1935, 1934, 1933, 1932, 1931, 1930, 1929, 1928, 1927, 1926, 1925, 1924, 1923, 1921, 1920
3945 N Virginia Rd	2006, 2004, 2003, 2001, 2000, 1999, 1996, 1995, 1992, 1991, 1990, 1986, 1985, 1981, 1980, 1976, 1975, 1972, 1971, 1970, 1969, 1967, 1966, 1965, 1964, 1963, 1962, 1961, 1960, 1958, 1957, 1956, 1955, 1954, 1952, 1951, 1950, 1949, 1948, 1947, 1946, 1945, 1944, 1942, 1940, 1939, 1938, 1937, 1936, 1935, 1934, 1933, 1932, 1931, 1930, 1929, 1928, 1927, 1926, 1925, 1924, 1923, 1921, 1920
3945 N Virginia Rd	2006, 2004, 2003, 2001, 2000, 1999, 1996, 1995, 1992, 1991, 1990, 1986, 1985, 1981, 1980, 1976, 1975, 1972, 1971, 1970, 1969, 1967, 1966, 1965, 1964, 1963, 1962, 1961, 1960, 1958, 1957, 1956, 1955, 1954, 1952, 1951, 1950, 1949, 1948, 1947, 1946, 1945, 1944, 1942, 1940, 1939, 1938, 1937, 1936, 1935, 1934, 1933, 1932, 1931, 1930, 1929, 1928, 1927, 1926, 1925, 1924, 1923, 1921, 1920
3945 VIRGINIA RD	2014, 2010, 2006, 2004, 2003, 2001, 2000, 1999, 1996, 1995, 1992, 1991, 1990, 1986, 1985, 1981, 1980, 1976, 1975, 1972, 1971, 1970, 1967, 1966, 1965, 1964, 1963, 1962, 1961, 1960, 1958, 1957, 1956, 1955, 1954, 1952, 1951, 1950, 1949, 1948, 1947, 1946, 1945, 1944, 1942, 1940, 1939, 1938, 1937, 1936, 1935, 1934, 1933, 1932, 1931, 1930, 1929, 1928, 1927, 1926, 1925, 1924, 1923, 1921, 1920

Address Researched	Address Not Identified in Research Source
3946 ELM AVE	2014, 2010, 2004, 2003, 2001, 2000, 1999, 1996, 1995, 1992, 1991, 1990, 1986, 1985, 1981, 1980, 1976, 1975, 1972, 1971, 1970, 1969, 1967, 1966, 1965, 1964, 1963, 1962, 1961, 1960, 1958, 1957, 1956, 1955, 1954, 1952, 1951, 1950, 1949, 1948, 1947, 1946, 1945, 1944, 1942, 1940, 1939, 1938, 1937, 1936, 1935, 1934, 1933, 1932, 1931, 1930, 1929, 1928, 1927, 1926, 1925, 1924, 1923, 1921, 1920
3947 E ELM AVE	2014, 2010, 2006, 2004, 2003, 2001, 2000, 1999, 1996, 1995, 1992, 1991, 1990, 1986, 1985, 1981, 1980, 1976, 1975, 1972, 1971, 1970, 1969, 1967, 1966, 1965, 1964, 1963, 1962, 1961, 1960, 1958, 1957, 1956, 1955, 1952, 1951, 1949, 1948, 1947, 1946, 1945, 1944, 1942, 1940, 1939, 1938, 1937, 1936, 1935, 1934, 1933, 1932, 1931, 1930, 1929, 1928, 1927, 1926, 1925, 1924, 1923, 1921, 1920
3947 ELM AVE	2014, 2010, 2004, 2003, 2001, 1999, 1996, 1995, 1992, 1990, 1986, 1981, 1976, 1972, 1971, 1970, 1967, 1966, 1965, 1964, 1962, 1961, 1960, 1958, 1956, 1955, 1954, 1951, 1950, 1949, 1948, 1947, 1946, 1945, 1944, 1942, 1940, 1939, 1938, 1937, 1936, 1935, 1934, 1933, 1932, 1931, 1930, 1929, 1928, 1927, 1926, 1925, 1924, 1923, 1921, 1920
3947 VIRGINIA RD	2014, 2010, 2006, 2004, 2003, 2001, 2000, 1999, 1996, 1995, 1992, 1991, 1990, 1986, 1985, 1981, 1980, 1976, 1975, 1972, 1971, 1970, 1967, 1966, 1965, 1964, 1963, 1962, 1961, 1960, 1958, 1957, 1956, 1955, 1954, 1952, 1951, 1950, 1949, 1948, 1947, 1946, 1945, 1944, 1942, 1940, 1939, 1938, 1937, 1936, 1935, 1934, 1933, 1932, 1931, 1930, 1929, 1928, 1927, 1926, 1925, 1924, 1923, 1921, 1920
3948 ELM AVE	2014, 2010, 2006, 2004, 2003, 2001, 2000, 1999, 1996, 1995, 1992, 1991, 1990, 1986, 1985, 1981, 1980, 1976, 1975, 1972, 1971, 1970, 1969, 1967, 1966, 1965, 1964, 1963, 1962, 1961, 1960, 1958, 1957, 1956, 1955, 1954, 1952, 1951, 1950, 1949, 1948, 1947, 1946, 1945, 1944, 1942, 1940, 1939, 1938, 1937, 1936, 1934, 1933, 1932, 1931, 1930, 1929, 1928, 1927, 1926, 1925, 1924, 1923, 1921, 1920
3948 LONG BEACH BLVD	2014, 2010, 2006, 2004, 2003, 2001, 2000, 1999, 1996, 1995, 1992, 1991, 1990, 1986, 1985, 1981, 1976, 1972, 1971, 1970, 1967, 1966, 1965, 1964, 1963, 1962, 1961, 1960, 1958, 1956, 1955, 1954, 1951, 1950, 1949, 1948, 1947, 1946, 1945, 1942, 1940, 1938, 1937, 1936, 1934, 1933, 1932, 1930, 1929, 1928, 1927, 1926, 1925, 1924, 1923, 1921, 1920
3948 LONG BEACH BLVD N	2014, 2010, 2006, 2004, 2003, 2001, 1999, 1996, 1995, 1992, 1991, 1990, 1986, 1985, 1981, 1980, 1976, 1975, 1972, 1971, 1970, 1969, 1967, 1966, 1965, 1964, 1963, 1962, 1961, 1960, 1958, 1957, 1956, 1955, 1954, 1952, 1951, 1950, 1949, 1948, 1947, 1946, 1945, 1944, 1942, 1940, 1939, 1938, 1937, 1936, 1935, 1934, 1933, 1932, 1931, 1930, 1929, 1928, 1927, 1926, 1925, 1924, 1923, 1921, 1920
3949 LONG BEACH BLVD	2014, 2010, 2004, 2003, 2001, 2000, 1999, 1996, 1995, 1992, 1991, 1990, 1986, 1981, 1976, 1972, 1971, 1970, 1967, 1966, 1965, 1964, 1963, 1962, 1961, 1960, 1958, 1956, 1955, 1954, 1951, 1950, 1949, 1948, 1947, 1946, 1945, 1944, 1942, 1940, 1939, 1938, 1937, 1936, 1935, 1934, 1933, 1932, 1931, 1930, 1929, 1928, 1927, 1926, 1925, 1924, 1923, 1921, 1920
3949 Long Beach Blvd	2006, 2004, 2003, 2001, 2000, 1999, 1996, 1995, 1992, 1991, 1990, 1986, 1985, 1981, 1980, 1976, 1975, 1972, 1971, 1970, 1969, 1967, 1966, 1965, 1964, 1963, 1962, 1961, 1960, 1958, 1957, 1956, 1955, 1954, 1952, 1951, 1950, 1949, 1948, 1947, 1946, 1945, 1944, 1942, 1940, 1939, 1938, 1937, 1936, 1935, 1934, 1933, 1932, 1931, 1930, 1929, 1928, 1927, 1926, 1925, 1924, 1923, 1921, 1920
3949 Long Beach Blvd	2006, 2004, 2003, 2001, 2000, 1999, 1996, 1995, 1992, 1991, 1990, 1986, 1985, 1981, 1980, 1976, 1975, 1972, 1971, 1970, 1969, 1967, 1966, 1965, 1964, 1963, 1962, 1961, 1960, 1958, 1957, 1956, 1955, 1954, 1952, 1951, 1950, 1949, 1948, 1947, 1946, 1945, 1944, 1942, 1940, 1939, 1938, 1937, 1936, 1935, 1934, 1933, 1932, 1931, 1930, 1929, 1928, 1927, 1926, 1925, 1924, 1923, 1921, 1920
3949 LONG BEACH BLVD N	2014, 2010, 2006, 2004, 2003, 2001, 1999, 1996, 1995, 1992, 1991, 1990, 1986, 1985, 1981, 1980, 1976, 1975, 1972, 1971, 1970, 1969, 1967, 1966, 1965, 1964, 1963, 1962, 1961, 1960, 1958, 1957, 1956, 1955, 1954, 1952, 1951, 1950, 1949, 1948, 1947, 1946, 1945, 1944, 1942, 1940, 1939, 1938, 1937, 1936, 1935, 1934, 1933, 1932, 1931, 1930, 1929, 1928, 1927, 1926, 1925, 1924, 1923, 1921, 1920

Address Researched	Address Not Identified in Research Source
3949 VIRGINIA RD	2014, 2010, 2006, 2004, 2003, 2001, 2000, 1999, 1996, 1995, 1992, 1991, 1990, 1986, 1985, 1981, 1980, 1976, 1975, 1972, 1971, 1970, 1967, 1966, 1965, 1964, 1963, 1962, 1961, 1960, 1958, 1957, 1956, 1955, 1954, 1952, 1951, 1950, 1949, 1948, 1947, 1946, 1945, 1944, 1942, 1940, 1939, 1938, 1937, 1936, 1935, 1934, 1933, 1932, 1931, 1930, 1929, 1928, 1927, 1926, 1925, 1924, 1923, 1921, 1920
3950 E ELM AVE	2014, 2010, 2006, 2004, 2003, 2001, 2000, 1999, 1996, 1995, 1992, 1991, 1990, 1986, 1985, 1981, 1980, 1976, 1975, 1972, 1971, 1970, 1969, 1967, 1966, 1965, 1964, 1963, 1962, 1961, 1960, 1958, 1957, 1956, 1955, 1952, 1951, 1949, 1948, 1947, 1946, 1945, 1944, 1942, 1940, 1939, 1938, 1937, 1936, 1935, 1934, 1933, 1932, 1931, 1930, 1929, 1928, 1927, 1926, 1925, 1924, 1923, 1921, 1920
3950 ELM AVE	2014, 2010, 2004, 2003, 2001, 1999, 1996, 1995, 1992, 1991, 1990, 1986, 1985, 1981, 1980, 1976, 1975, 1972, 1971, 1970, 1967, 1966, 1965, 1964, 1962, 1961, 1960, 1958, 1956, 1955, 1954, 1951, 1950, 1949, 1947, 1946, 1945, 1942, 1940, 1938, 1937, 1936, 1934, 1933, 1932, 1930, 1929, 1928, 1927, 1926, 1925, 1924, 1923, 1921, 1920
3950 Long Beach Blvd	2006, 2004, 2003, 2001, 2000, 1999, 1996, 1995, 1992, 1991, 1990, 1986, 1985, 1981, 1980, 1976, 1975, 1972, 1971, 1970, 1969, 1967, 1966, 1965, 1964, 1963, 1962, 1961, 1960, 1958, 1957, 1956, 1955, 1954, 1952, 1951, 1950, 1949, 1948, 1947, 1946, 1945, 1944, 1942, 1940, 1939, 1938, 1937, 1936, 1935, 1934, 1933, 1932, 1931, 1930, 1929, 1928, 1927, 1926, 1925, 1924, 1923, 1921, 1920
3950 Long Beach Blvd	2006, 2004, 2003, 2001, 2000, 1999, 1996, 1995, 1992, 1991, 1990, 1986, 1985, 1981, 1980, 1976, 1975, 1972, 1971, 1970, 1969, 1967, 1966, 1965, 1964, 1963, 1962, 1961, 1960, 1958, 1957, 1956, 1955, 1954, 1952, 1951, 1950, 1949, 1948, 1947, 1946, 1945, 1944, 1942, 1940, 1939, 1938, 1937, 1936, 1935, 1934, 1933, 1932, 1931, 1930, 1929, 1928, 1927, 1926, 1925, 1924, 1923, 1921, 1920
3950 LONG BEACH BLVD	2014, 2010, 2004, 2003, 2001, 2000, 1999, 1996, 1995, 1992, 1990, 1986, 1985, 1981, 1980, 1976, 1975, 1972, 1971, 1970, 1969, 1967, 1966, 1965, 1964, 1963, 1962, 1961, 1960, 1958, 1957, 1956, 1955, 1954, 1952, 1951, 1950, 1949, 1948, 1947, 1946, 1945, 1944, 1942, 1940, 1939, 1938, 1937, 1936, 1935, 1934, 1933, 1932, 1931, 1930, 1929, 1928, 1927, 1926, 1925, 1924, 1923, 1921, 1920
3950 LONG BEACH BLVD N	2014, 2010, 2006, 2004, 2003, 2001, 1999, 1996, 1995, 1992, 1991, 1990, 1986, 1985, 1981, 1980, 1976, 1975, 1972, 1971, 1970, 1969, 1967, 1966, 1965, 1964, 1963, 1962, 1961, 1960, 1958, 1957, 1956, 1955, 1954, 1952, 1951, 1950, 1949, 1948, 1947, 1946, 1945, 1944, 1942, 1940, 1939, 1938, 1937, 1936, 1935, 1934, 1933, 1932, 1931, 1930, 1929, 1928, 1927, 1926, 1925, 1924, 1923, 1921, 1920
3950 N Virginia Rd	2006, 2004, 2003, 2001, 2000, 1999, 1996, 1995, 1992, 1991, 1990, 1986, 1985, 1981, 1980, 1976, 1975, 1972, 1971, 1970, 1969, 1967, 1966, 1965, 1964, 1963, 1962, 1961, 1960, 1958, 1957, 1956, 1955, 1954, 1952, 1951, 1950, 1949, 1948, 1947, 1946, 1945, 1944, 1942, 1940, 1939, 1938, 1937, 1936, 1935, 1934, 1933, 1932, 1931, 1930, 1929, 1928, 1927, 1926, 1925, 1924, 1923, 1921, 1920
3950 N Virginia Rd	2006, 2004, 2003, 2001, 2000, 1999, 1996, 1995, 1992, 1991, 1990, 1986, 1985, 1981, 1980, 1976, 1975, 1972, 1971, 1970, 1969, 1967, 1966, 1965, 1964, 1963, 1962, 1961, 1960, 1958, 1957, 1956, 1955, 1954, 1952, 1951, 1950, 1949, 1948, 1947, 1946, 1945, 1944, 1942, 1940, 1939, 1938, 1937, 1936, 1935, 1934, 1933, 1932, 1931, 1930, 1929, 1928, 1927, 1926, 1925, 1924, 1923, 1921, 1920
3950 N VIRGINIA RD	2014, 2010, 2004, 2003, 2001, 2000, 1999, 1996, 1995, 1992, 1991, 1990, 1986, 1985, 1981, 1980, 1976, 1975, 1972, 1971, 1970, 1969, 1967, 1966, 1965, 1964, 1963, 1962, 1961, 1960, 1958, 1957, 1956, 1955, 1954, 1952, 1951, 1950, 1949, 1948, 1947, 1946, 1945, 1944, 1942, 1940, 1939, 1938, 1937, 1936, 1935, 1934, 1933, 1932, 1931, 1930, 1929, 1928, 1927, 1926, 1925, 1924, 1923, 1921, 1920
3950 VIRGINIA RD	2014, 2010, 2006, 2004, 2003, 2001, 1999, 1996, 1995, 1992, 1991, 1990, 1986, 1985, 1981, 1980, 1976, 1975, 1972, 1971, 1970, 1967, 1966, 1965, 1964, 1963, 1962, 1961, 1960, 1958, 1957, 1956, 1955, 1954, 1952, 1951, 1950, 1949, 1948, 1947, 1946, 1945, 1944, 1942, 1940, 1939, 1938, 1937, 1936, 1935, 1934, 1933, 1932, 1931, 1930, 1929, 1928, 1927, 1926, 1925, 1924, 1923, 1921, 1920

Address Researched	Address Not Identified in Research Source
3951 VIRGINIA RD	2014, 2010, 2006, 2004, 2003, 2001, 2000, 1999, 1996, 1995, 1992, 1991, 1990, 1986, 1985, 1981, 1980, 1976, 1975, 1972, 1971, 1970, 1967, 1966, 1965, 1964, 1963, 1962, 1961, 1960, 1958, 1957, 1956, 1955, 1954, 1952, 1951, 1950, 1949, 1948, 1947, 1946, 1945, 1944, 1942, 1940, 1939, 1938, 1937, 1936, 1935, 1934, 1933, 1932, 1931, 1930, 1929, 1928, 1927, 1926, 1925, 1924, 1923, 1921, 1920
3952 VIRGINIA RD	2014, 2010, 2006, 2004, 2003, 2001, 2000, 1999, 1996, 1995, 1992, 1991, 1990, 1986, 1985, 1981, 1980, 1976, 1975, 1972, 1971, 1970, 1967, 1966, 1965, 1964, 1963, 1962, 1961, 1960, 1958, 1957, 1956, 1955, 1954, 1952, 1951, 1950, 1949, 1948, 1947, 1946, 1945, 1944, 1942, 1940, 1939, 1938, 1937, 1936, 1935, 1934, 1933, 1932, 1931, 1930, 1929, 1928, 1927, 1926, 1925, 1924, 1923, 1921, 1920
3953 VIRGINIA RD	2014, 2010, 2006, 2004, 2003, 2001, 1999, 1996, 1995, 1992, 1991, 1990, 1986, 1985, 1981, 1980, 1976, 1975, 1972, 1971, 1970, 1967, 1966, 1965, 1964, 1963, 1962, 1961, 1960, 1958, 1957, 1956, 1955, 1954, 1952, 1951, 1950, 1949, 1948, 1947, 1946, 1945, 1944, 1942, 1940, 1939, 1938, 1937, 1936, 1935, 1934, 1933, 1932, 1931, 1930, 1929, 1928, 1927, 1926, 1925, 1924, 1923, 1921, 1920
3955 VIRGINIA RD	2014, 2010, 2006, 2004, 2003, 2001, 1999, 1996, 1995, 1992, 1991, 1990, 1986, 1985, 1981, 1980, 1976, 1975, 1972, 1971, 1970, 1969, 1967, 1966, 1965, 1964, 1963, 1962, 1961, 1960, 1958, 1957, 1956, 1955, 1954, 1952, 1951, 1950, 1949, 1948, 1947, 1946, 1945, 1944, 1942, 1940, 1939, 1938, 1937, 1936, 1935, 1934, 1933, 1932, 1931, 1930, 1929, 1928, 1927, 1926, 1925, 1924, 1923, 1921, 1920
3959 LONG BEACH BLVD	2014, 2010, 2006, 2004, 2003, 2001, 2000, 1999, 1996, 1995, 1992, 1990, 1986, 1985, 1981, 1980, 1976, 1975, 1972, 1971, 1970, 1969, 1967, 1966, 1965, 1964, 1963, 1962, 1961, 1960, 1958, 1957, 1956, 1955, 1954, 1952, 1951, 1950, 1949, 1948, 1947, 1946, 1945, 1944, 1942, 1940, 1939, 1938, 1937, 1936, 1935, 1934, 1933, 1932, 1931, 1930, 1929, 1928, 1927, 1926, 1925, 1924, 1923, 1921, 1920
40 LA LINDA DR	2014, 2010, 2004, 2003, 2001, 2000, 1999, 1996, 1995, 1992, 1991, 1990, 1986, 1981, 1980, 1976, 1975, 1972, 1971, 1970, 1967, 1966, 1965, 1962, 1961, 1958, 1956, 1955, 1951, 1949, 1947, 1946, 1945, 1942, 1940, 1938, 1937, 1936, 1934, 1933, 1932, 1931, 1930, 1929, 1928, 1927, 1926, 1925, 1924, 1923, 1921, 1920
40 LA LINDA DR E	2014, 2010, 2006, 2004, 2003, 2001, 1999, 1996, 1995, 1992, 1991, 1990, 1986, 1985, 1981, 1980, 1976, 1975, 1972, 1971, 1970, 1969, 1967, 1966, 1965, 1964, 1963, 1962, 1961, 1960, 1958, 1957, 1956, 1955, 1954, 1952, 1951, 1950, 1949, 1948, 1947, 1946, 1945, 1944, 1942, 1940, 1939, 1938, 1937, 1936, 1935, 1934, 1933, 1932, 1931, 1930, 1929, 1928, 1927, 1926, 1925, 1924, 1923, 1921, 1920
4000 LONG BEACH BLVD	2014, 2010, 2004, 2003, 2001, 2000, 1999, 1996, 1995, 1992, 1990, 1986, 1981, 1976, 1972, 1971, 1970, 1969, 1967, 1966, 1965, 1964, 1963, 1962, 1961, 1960, 1958, 1957, 1956, 1955, 1954, 1952, 1951, 1950, 1949, 1948, 1947, 1946, 1945, 1944, 1942, 1940, 1939, 1938, 1937, 1936, 1935, 1934, 1933, 1932, 1931, 1930, 1929, 1928, 1927, 1926, 1925, 1924, 1923, 1921, 1920
4000 Long Beach Blvd	2006, 2004, 2003, 2001, 2000, 1999, 1996, 1995, 1992, 1991, 1990, 1986, 1985, 1981, 1980, 1976, 1975, 1972, 1971, 1970, 1969, 1967, 1966, 1965, 1964, 1963, 1962, 1961, 1960, 1958, 1957, 1956, 1955, 1954, 1952, 1951, 1950, 1949, 1948, 1947, 1946, 1945, 1944, 1942, 1940, 1939, 1938, 1937, 1936, 1935, 1934, 1933, 1932, 1931, 1930, 1929, 1928, 1927, 1926, 1925, 1924, 1923, 1921, 1920
4000 Long Beach Blvd	2006, 2004, 2003, 2001, 2000, 1999, 1996, 1995, 1992, 1991, 1990, 1986, 1985, 1981, 1980, 1976, 1975, 1972, 1971, 1970, 1969, 1967, 1966, 1965, 1964, 1963, 1962, 1961, 1960, 1958, 1957, 1956, 1955, 1954, 1952, 1951, 1950, 1949, 1948, 1947, 1946, 1945, 1944, 1942, 1940, 1939, 1938, 1937, 1936, 1935, 1934, 1933, 1932, 1931, 1930, 1929, 1928, 1927, 1926, 1925, 1924, 1923, 1921, 1920
4000 LONG BEACH BLVD N	2014, 2010, 2006, 2004, 2003, 2001, 1999, 1996, 1995, 1992, 1991, 1990, 1986, 1985, 1981, 1980, 1976, 1975, 1972, 1971, 1970, 1969, 1967, 1966, 1965, 1964, 1963, 1962, 1961, 1960, 1958, 1957, 1956, 1955, 1954, 1952, 1951, 1950, 1949, 1948, 1947, 1946, 1945, 1944, 1942, 1940, 1939, 1938, 1937, 1936, 1935, 1934, 1933, 1932, 1931, 1930, 1929, 1928, 1927, 1926, 1925, 1924, 1923, 1921, 1920

Address Researched	Address Not Identified in Research Source
4001 E ELM AVE	2014, 2010, 2006, 2004, 2003, 2001, 2000, 1999, 1996, 1995, 1992, 1991, 1990, 1986, 1985, 1981, 1980, 1976, 1975, 1972, 1971, 1970, 1969, 1967, 1966, 1965, 1964, 1963, 1962, 1961, 1960, 1958, 1957, 1956, 1955, 1952, 1951, 1949, 1948, 1947, 1946, 1945, 1944, 1942, 1940, 1939, 1938, 1937, 1936, 1935, 1934, 1933, 1932, 1931, 1930, 1929, 1928, 1927, 1926, 1925, 1924, 1923, 1921, 1920
4001 ELM AVE	2014, 2010, 2004, 2003, 2001, 1999, 1996, 1995, 1992, 1991, 1990, 1986, 1985, 1981, 1980, 1976, 1975, 1972, 1971, 1970, 1967, 1966, 1965, 1964, 1962, 1961, 1960, 1958, 1956, 1955, 1954, 1951, 1950, 1949, 1947, 1946, 1945, 1942, 1940, 1939, 1938, 1937, 1936, 1935, 1934, 1933, 1932, 1931, 1930, 1929, 1928, 1927, 1926, 1925, 1924, 1923, 1921, 1920
4001 LONG BEACH BLVD	2014, 2010, 2004, 2003, 2001, 2000, 1999, 1996, 1995, 1992, 1990, 1986, 1985, 1981, 1980, 1976, 1975, 1972, 1971, 1970, 1969, 1967, 1966, 1965, 1964, 1963, 1962, 1961, 1960, 1958, 1956, 1955, 1954, 1952, 1951, 1950, 1949, 1948, 1947, 1946, 1945, 1944, 1942, 1940, 1939, 1938, 1937, 1936, 1935, 1934, 1933, 1932, 1931, 1930, 1929, 1928, 1927, 1926, 1925, 1924, 1923, 1921, 1920
4001 LONG BEACH BLVD N	2014, 2010, 2006, 2004, 2003, 2001, 1999, 1996, 1995, 1992, 1991, 1990, 1986, 1985, 1981, 1980, 1976, 1975, 1972, 1971, 1970, 1969, 1967, 1966, 1965, 1964, 1963, 1962, 1961, 1960, 1958, 1957, 1956, 1955, 1954, 1952, 1951, 1950, 1949, 1948, 1947, 1946, 1945, 1944, 1942, 1940, 1939, 1938, 1937, 1936, 1935, 1934, 1933, 1932, 1931, 1930, 1929, 1928, 1927, 1926, 1925, 1924, 1923, 1921, 1920
4002 E ELM AVE	2014, 2010, 2006, 2004, 2003, 2001, 2000, 1999, 1996, 1995, 1992, 1991, 1990, 1986, 1985, 1981, 1980, 1976, 1975, 1972, 1971, 1970, 1969, 1967, 1966, 1965, 1964, 1963, 1962, 1961, 1960, 1958, 1957, 1956, 1955, 1952, 1951, 1949, 1948, 1947, 1946, 1945, 1944, 1942, 1940, 1939, 1938, 1937, 1936, 1935, 1934, 1933, 1932, 1931, 1930, 1929, 1928, 1927, 1926, 1925, 1924, 1923, 1921, 1920
4002 ELM AVE	2014, 2010, 2004, 2003, 2001, 1999, 1996, 1995, 1992, 1991, 1990, 1986, 1985, 1981, 1976, 1972, 1971, 1970, 1967, 1966, 1965, 1964, 1962, 1961, 1960, 1958, 1956, 1955, 1954, 1951, 1950, 1949, 1948, 1947, 1946, 1945, 1944, 1942, 1940, 1939, 1938, 1937, 1936, 1935, 1934, 1933, 1932, 1931, 1930, 1929, 1928, 1927, 1926, 1925, 1924, 1923, 1921, 1920
4003 LONG BEACH BLVD N	2014, 2010, 2006, 2004, 2003, 2001, 1999, 1996, 1995, 1992, 1991, 1990, 1986, 1985, 1981, 1980, 1976, 1975, 1972, 1971, 1970, 1969, 1967, 1966, 1965, 1964, 1963, 1962, 1961, 1960, 1958, 1957, 1956, 1955, 1954, 1952, 1951, 1950, 1949, 1948, 1947, 1946, 1945, 1944, 1942, 1940, 1939, 1938, 1937, 1936, 1935, 1934, 1933, 1932, 1931, 1930, 1929, 1928, 1927, 1926, 1925, 1924, 1923, 1921, 1920
4004 E ELM AVE	2014, 2010, 2006, 2004, 2003, 2001, 2000, 1999, 1996, 1995, 1992, 1991, 1990, 1986, 1985, 1981, 1980, 1976, 1975, 1972, 1971, 1970, 1969, 1967, 1966, 1965, 1964, 1963, 1962, 1961, 1960, 1958, 1957, 1956, 1955, 1952, 1951, 1949, 1948, 1947, 1946, 1945, 1944, 1942, 1940, 1939, 1938, 1937, 1936, 1935, 1934, 1933, 1932, 1931, 1930, 1929, 1928, 1927, 1926, 1925, 1924, 1923, 1921, 1920
4004 ELM AVE	2014, 2010, 2004, 2003, 2001, 1999, 1996, 1995, 1992, 1990, 1986, 1981, 1976, 1972, 1971, 1970, 1967, 1966, 1965, 1964, 1962, 1961, 1960, 1958, 1956, 1955, 1954, 1951, 1950, 1949, 1947, 1946, 1945, 1944, 1942, 1940, 1939, 1938, 1937, 1936, 1935, 1934, 1933, 1932, 1931, 1930, 1929, 1928, 1927, 1926, 1925, 1924, 1923, 1921, 1920
4004 LONG BEACH BLVD	2014, 2010, 2006, 2004, 2003, 2001, 2000, 1999, 1996, 1995, 1992, 1991, 1990, 1986, 1985, 1981, 1980, 1976, 1975, 1972, 1971, 1970, 1969, 1967, 1966, 1965, 1964, 1962, 1961, 1960, 1958, 1956, 1955, 1954, 1952, 1951, 1950, 1949, 1948, 1947, 1946, 1945, 1944, 1942, 1940, 1939, 1938, 1937, 1936, 1935, 1934, 1933, 1932, 1931, 1930, 1929, 1928, 1927, 1926, 1925, 1924, 1923, 1921, 1920
4005 LONG BEACH BLVD	2014, 2010, 2006, 2004, 2003, 2001, 2000, 1999, 1996, 1995, 1992, 1991, 1990, 1986, 1981, 1976, 1972, 1970, 1966, 1965, 1964, 1961, 1960, 1958, 1956, 1955, 1954, 1951, 1950, 1949, 1948, 1947, 1946, 1945, 1944, 1942, 1940, 1939, 1938, 1937, 1936, 1935, 1934, 1933, 1932, 1931, 1930, 1929, 1928, 1927, 1926, 1925, 1924, 1923, 1921, 1920

Address Researched	Address Not Identified in Research Source
4005 N VIRGINIA RD	2014, 2010, 2004, 2003, 2001, 2000, 1999, 1996, 1995, 1992, 1991, 1990, 1986, 1985, 1981, 1980, 1976, 1975, 1972, 1971, 1970, 1969, 1967, 1966, 1965, 1964, 1963, 1962, 1961, 1960, 1958, 1957, 1956, 1955, 1954, 1952, 1951, 1950, 1949, 1948, 1947, 1946, 1945, 1944, 1942, 1940, 1939, 1938, 1937, 1936, 1935, 1934, 1933, 1932, 1931, 1930, 1929, 1928, 1927, 1926, 1925, 1924, 1923, 1921, 1920
4005 VIRGINIA RD	2014, 2010, 2006, 2004, 2003, 2001, 1999, 1996, 1995, 1992, 1991, 1990, 1986, 1985, 1981, 1980, 1976, 1975, 1972, 1971, 1970, 1967, 1966, 1965, 1964, 1963, 1962, 1961, 1960, 1958, 1957, 1956, 1955, 1954, 1952, 1951, 1950, 1949, 1948, 1947, 1946, 1945, 1944, 1942, 1940, 1939, 1938, 1937, 1936, 1935, 1934, 1933, 1932, 1931, 1930, 1929, 1928, 1927, 1926, 1925, 1924, 1923, 1921, 1920
4007 E ELM AVE	2014, 2010, 2006, 2004, 2003, 2001, 2000, 1999, 1996, 1995, 1992, 1991, 1990, 1986, 1985, 1981, 1980, 1976, 1975, 1972, 1971, 1970, 1969, 1967, 1966, 1965, 1964, 1963, 1962, 1961, 1960, 1958, 1957, 1956, 1955, 1952, 1951, 1949, 1948, 1947, 1946, 1945, 1944, 1942, 1940, 1939, 1938, 1937, 1936, 1935, 1934, 1933, 1932, 1931, 1930, 1929, 1928, 1927, 1926, 1925, 1924, 1923, 1921, 1920
4007 ELM AVE	2014, 2010, 2006, 2004, 2003, 2001, 1999, 1996, 1995, 1992, 1991, 1990, 1986, 1985, 1981, 1980, 1976, 1972, 1971, 1970, 1967, 1966, 1965, 1964, 1962, 1961, 1960, 1958, 1956, 1955, 1954, 1951, 1950, 1949, 1947, 1946, 1945, 1942, 1940, 1938, 1937, 1936, 1935, 1934, 1933, 1932, 1931, 1930, 1929, 1928, 1927, 1926, 1925, 1924, 1923, 1921, 1920
4008 LONG BEACH BLVD	2014, 2010, 2006, 2004, 2003, 2001, 2000, 1999, 1996, 1995, 1992, 1991, 1990, 1986, 1985, 1981, 1980, 1976, 1972, 1971, 1970, 1967, 1966, 1965, 1964, 1962, 1961, 1960, 1958, 1956, 1955, 1954, 1952, 1951, 1950, 1949, 1948, 1947, 1946, 1945, 1944, 1942, 1940, 1939, 1938, 1937, 1936, 1935, 1934, 1933, 1932, 1931, 1930, 1929, 1928, 1927, 1926, 1925, 1924, 1923, 1921, 1920
4008 LONG BEACH BLVD N	2014, 2010, 2006, 2004, 2003, 2001, 1999, 1996, 1995, 1992, 1991, 1990, 1986, 1985, 1981, 1980, 1976, 1975, 1972, 1971, 1970, 1969, 1967, 1966, 1965, 1964, 1963, 1962, 1961, 1960, 1958, 1957, 1956, 1955, 1954, 1952, 1951, 1950, 1949, 1948, 1947, 1946, 1945, 1944, 1942, 1940, 1939, 1938, 1937, 1936, 1935, 1934, 1933, 1932, 1931, 1930, 1929, 1928, 1927, 1926, 1925, 1924, 1923, 1921, 1920
4009 E ELM AVE	2014, 2010, 2006, 2004, 2003, 2001, 2000, 1999, 1996, 1995, 1992, 1991, 1990, 1986, 1985, 1981, 1980, 1976, 1975, 1972, 1971, 1970, 1969, 1967, 1966, 1965, 1964, 1963, 1962, 1961, 1960, 1958, 1957, 1956, 1955, 1952, 1951, 1949, 1948, 1947, 1946, 1945, 1944, 1942, 1940, 1939, 1938, 1937, 1936, 1935, 1934, 1933, 1932, 1931, 1930, 1929, 1928, 1927, 1926, 1925, 1924, 1923, 1921, 1920
4009 ELM AVE	2014, 2010, 2004, 2003, 2001, 1999, 1996, 1995, 1992, 1990, 1986, 1981, 1976, 1972, 1971, 1970, 1967, 1966, 1965, 1964, 1962, 1961, 1960, 1958, 1956, 1955, 1954, 1951, 1950, 1949, 1947, 1946, 1945, 1942, 1940, 1938, 1937, 1936, 1934, 1933, 1932, 1930, 1929, 1928, 1927, 1926, 1925, 1924, 1923, 1921, 1920
4010 E ELM AVE	2014, 2010, 2006, 2004, 2003, 2001, 2000, 1999, 1996, 1995, 1992, 1991, 1990, 1986, 1985, 1981, 1980, 1976, 1975, 1972, 1971, 1970, 1969, 1967, 1966, 1965, 1964, 1963, 1962, 1961, 1960, 1958, 1957, 1956, 1955, 1952, 1951, 1949, 1948, 1947, 1946, 1945, 1944, 1942, 1940, 1939, 1938, 1937, 1936, 1935, 1934, 1933, 1932, 1931, 1930, 1929, 1928, 1927, 1926, 1925, 1924, 1923, 1921, 1920
4010 ELM AVE	2014, 2010, 2004, 2003, 2001, 1999, 1996, 1995, 1992, 1990, 1986, 1981, 1976, 1972, 1971, 1970, 1967, 1966, 1965, 1964, 1962, 1961, 1960, 1958, 1956, 1955, 1954, 1951, 1950, 1949, 1947, 1946, 1945, 1942, 1940, 1938, 1937, 1936, 1934, 1933, 1932, 1931, 1930, 1929, 1928, 1927, 1926, 1925, 1924, 1923, 1921, 1920
4010 LONG BEACH BLVD	2014, 2010, 2004, 2003, 2001, 2000, 1999, 1996, 1995, 1992, 1976, 1972, 1971, 1970, 1967, 1966, 1965, 1964, 1962, 1961, 1960, 1958, 1956, 1955, 1954, 1952, 1951, 1950, 1949, 1948, 1947, 1946, 1945, 1944, 1942, 1940, 1939, 1938, 1937, 1936, 1935, 1934, 1933, 1932, 1931, 1930, 1929, 1928, 1927, 1926, 1925, 1924, 1923, 1921, 1920

Address Researched	Address Not Identified in Research Source
4010 Long Beach Blvd	2014, 2006, 2004, 2003, 2001, 2000, 1999, 1996, 1995, 1992, 1991, 1990, 1986, 1985, 1981, 1980, 1976, 1975, 1972, 1971, 1970, 1969, 1967, 1966, 1965, 1964, 1963, 1962, 1961, 1960, 1958, 1957, 1956, 1955, 1954, 1952, 1951, 1950, 1949, 1948, 1947, 1946, 1945, 1944, 1942, 1940, 1939, 1938, 1937, 1936, 1935, 1934, 1933, 1932, 1931, 1930, 1929, 1928, 1927, 1926, 1925, 1924, 1923, 1921, 1920
4010 Long Beach Blvd	2014, 2006, 2004, 2003, 2001, 2000, 1999, 1996, 1995, 1992, 1991, 1990, 1986, 1985, 1981, 1980, 1976, 1975, 1972, 1971, 1970, 1969, 1967, 1966, 1965, 1964, 1963, 1962, 1961, 1960, 1958, 1957, 1956, 1955, 1954, 1952, 1951, 1950, 1949, 1948, 1947, 1946, 1945, 1944, 1942, 1940, 1939, 1938, 1937, 1936, 1935, 1934, 1933, 1932, 1931, 1930, 1929, 1928, 1927, 1926, 1925, 1924, 1923, 1921, 1920
4010 LONG BEACH BLVD N	2014, 2010, 2006, 2004, 2003, 2001, 1999, 1996, 1995, 1992, 1991, 1990, 1986, 1985, 1981, 1980, 1976, 1975, 1972, 1971, 1970, 1969, 1967, 1966, 1965, 1964, 1963, 1962, 1961, 1960, 1958, 1957, 1956, 1955, 1954, 1952, 1951, 1950, 1949, 1948, 1947, 1946, 1945, 1944, 1942, 1940, 1939, 1938, 1937, 1936, 1935, 1934, 1933, 1932, 1931, 1930, 1929, 1928, 1927, 1926, 1925, 1924, 1923, 1921, 1920
4010 N VIRGINIA RD	2014, 2010, 2004, 2003, 2001, 2000, 1999, 1996, 1995, 1992, 1991, 1990, 1986, 1985, 1981, 1980, 1976, 1975, 1972, 1971, 1970, 1969, 1967, 1966, 1965, 1964, 1963, 1962, 1961, 1960, 1958, 1957, 1956, 1955, 1954, 1952, 1951, 1950, 1949, 1948, 1947, 1946, 1945, 1944, 1942, 1940, 1939, 1938, 1937, 1936, 1935, 1934, 1933, 1932, 1931, 1930, 1929, 1928, 1927, 1926, 1925, 1924, 1923, 1921, 1920
4010 VIRGINIA RD	2014, 2010, 2006, 2004, 2003, 2001, 2000, 1999, 1996, 1995, 1992, 1991, 1990, 1986, 1985, 1981, 1980, 1976, 1975, 1972, 1971, 1970, 1967, 1966, 1965, 1964, 1963, 1962, 1961, 1960, 1958, 1957, 1956, 1955, 1954, 1952, 1951, 1950, 1949, 1948, 1947, 1946, 1945, 1944, 1942, 1940, 1939, 1938, 1937, 1936, 1935, 1934, 1933, 1932, 1931, 1930, 1929, 1928, 1927, 1926, 1925, 1924, 1923, 1921, 1920
4011 E ELM AVE	2014, 2010, 2006, 2004, 2003, 2001, 2000, 1999, 1996, 1995, 1992, 1991, 1990, 1986, 1985, 1981, 1980, 1976, 1975, 1972, 1971, 1970, 1969, 1967, 1966, 1965, 1964, 1963, 1962, 1961, 1960, 1958, 1957, 1956, 1955, 1952, 1951, 1949, 1948, 1947, 1946, 1945, 1944, 1942, 1940, 1939, 1938, 1937, 1936, 1935, 1934, 1933, 1932, 1931, 1930, 1929, 1928, 1927, 1926, 1925, 1924, 1923, 1921, 1920
4011 ELM AVE	2014, 2010, 2004, 2003, 2001, 1999, 1996, 1995, 1992, 1990, 1986, 1981, 1976, 1972, 1971, 1970, 1967, 1966, 1965, 1964, 1963, 1962, 1961, 1960, 1958, 1956, 1955, 1954, 1951, 1950, 1949, 1947, 1946, 1945, 1942, 1940, 1938, 1937, 1936, 1934, 1933, 1932, 1930, 1929, 1928, 1927, 1926, 1925, 1924, 1923, 1921, 1920
4011 LONG BEACH BLVD	2014, 2010, 2006, 2004, 2003, 2001, 2000, 1999, 1996, 1995, 1992, 1991, 1990, 1986, 1981, 1980, 1976, 1975, 1972, 1971, 1970, 1969, 1967, 1966, 1965, 1964, 1963, 1962, 1961, 1960, 1958, 1957, 1956, 1955, 1954, 1952, 1951, 1950, 1949, 1948, 1947, 1946, 1945, 1944, 1942, 1940, 1939, 1938, 1937, 1936, 1935, 1934, 1933, 1932, 1931, 1930, 1929, 1928, 1927, 1926, 1925, 1924, 1923, 1921, 1920
4014 LONG BEACH BLVD	2014, 2010, 2004, 2003, 2001, 2000, 1999, 1996, 1995, 1992, 1990, 1986, 1981, 1976, 1972, 1970, 1966, 1965, 1964, 1962, 1961, 1960, 1958, 1956, 1955, 1954, 1951, 1950, 1949, 1948, 1947, 1946, 1945, 1942, 1940, 1939, 1938, 1937, 1936, 1935, 1934, 1933, 1932, 1931, 1930, 1929, 1928, 1927, 1926, 1925, 1924, 1923, 1921, 1920
4014 Long Beach Blvd	2006, 2004, 2003, 2001, 2000, 1999, 1996, 1995, 1992, 1991, 1990, 1986, 1985, 1981, 1980, 1976, 1975, 1972, 1971, 1970, 1969, 1967, 1966, 1965, 1964, 1963, 1962, 1961, 1960, 1958, 1957, 1956, 1955, 1954, 1952, 1951, 1950, 1949, 1948, 1947, 1946, 1945, 1944, 1942, 1940, 1939, 1938, 1937, 1936, 1935, 1934, 1933, 1932, 1931, 1930, 1929, 1928, 1927, 1926, 1925, 1924, 1923, 1921, 1920
4014 Long Beach Blvd	2006, 2004, 2003, 2001, 2000, 1999, 1996, 1995, 1992, 1991, 1990, 1986, 1985, 1981, 1980, 1976, 1975, 1972, 1971, 1970, 1969, 1967, 1966, 1965, 1964, 1963, 1962, 1961, 1960, 1958, 1957, 1956, 1955, 1954, 1952, 1951, 1950, 1949, 1948, 1947, 1946, 1945, 1944, 1942, 1940, 1939, 1938, 1937, 1936, 1935, 1934, 1933, 1932, 1931, 1930, 1929, 1928, 1927, 1926, 1925, 1924, 1923, 1921, 1920

Address Researched	Address Not Identified in Research Source
4014 LONG BEACH BLVD N	2014, 2010, 2006, 2004, 2003, 2001, 1999, 1996, 1995, 1992, 1991, 1990, 1986, 1985, 1981, 1980, 1976, 1975, 1972, 1971, 1970, 1969, 1967, 1966, 1965, 1964, 1963, 1962, 1961, 1960, 1958, 1957, 1956, 1955, 1954, 1952, 1951, 1950, 1949, 1948, 1947, 1946, 1945, 1944, 1942, 1940, 1939, 1938, 1937, 1936, 1935, 1934, 1933, 1932, 1931, 1930, 1929, 1928, 1927, 1926, 1925, 1924, 1923, 1921, 1920
4015 LONG BEACH BLVD	2014, 2010, 2006, 2004, 2003, 2001, 2000, 1999, 1996, 1995, 1992, 1991, 1990, 1986, 1985, 1981, 1980, 1976, 1975, 1972, 1971, 1970, 1969, 1967, 1966, 1965, 1964, 1963, 1962, 1961, 1960, 1958, 1957, 1956, 1955, 1954, 1951, 1950, 1949, 1948, 1947, 1946, 1945, 1944, 1942, 1940, 1939, 1938, 1937, 1936, 1935, 1934, 1933, 1932, 1931, 1930, 1929, 1928, 1927, 1926, 1925, 1924, 1923, 1921, 1920
4017 LONG BEACH BLVD	2014, 2010, 2004, 2003, 2001, 2000, 1999, 1996, 1995, 1992, 1990, 1986, 1981, 1976, 1972, 1971, 1970, 1967, 1966, 1965, 1964, 1962, 1961, 1960, 1958, 1956, 1955, 1954, 1952, 1951, 1950, 1949, 1948, 1947, 1946, 1945, 1944, 1942, 1940, 1939, 1938, 1937, 1936, 1935, 1934, 1933, 1932, 1931, 1930, 1929, 1928, 1927, 1926, 1925, 1924, 1923, 1921, 1920
4017 Long Beach Blvd	2006, 2004, 2003, 2001, 2000, 1999, 1996, 1995, 1992, 1991, 1990, 1986, 1985, 1981, 1980, 1976, 1975, 1972, 1971, 1970, 1969, 1967, 1966, 1965, 1964, 1963, 1962, 1961, 1960, 1958, 1957, 1956, 1955, 1954, 1952, 1951, 1950, 1949, 1948, 1947, 1946, 1945, 1944, 1942, 1940, 1939, 1938, 1937, 1936, 1935, 1934, 1933, 1932, 1931, 1930, 1929, 1928, 1927, 1926, 1925, 1924, 1923, 1921, 1920
4017 Long Beach Blvd	2006, 2004, 2003, 2001, 2000, 1999, 1996, 1995, 1992, 1991, 1990, 1986, 1985, 1981, 1980, 1976, 1975, 1972, 1971, 1970, 1969, 1967, 1966, 1965, 1964, 1963, 1962, 1961, 1960, 1958, 1957, 1956, 1955, 1954, 1952, 1951, 1950, 1949, 1948, 1947, 1946, 1945, 1944, 1942, 1940, 1939, 1938, 1937, 1936, 1935, 1934, 1933, 1932, 1931, 1930, 1929, 1928, 1927, 1926, 1925, 1924, 1923, 1921, 1920
4017 LONG BEACH BLVD N	2014, 2010, 2006, 2004, 2003, 2001, 1999, 1996, 1995, 1992, 1991, 1990, 1986, 1985, 1981, 1980, 1976, 1975, 1972, 1971, 1970, 1969, 1967, 1966, 1965, 1964, 1963, 1962, 1961, 1960, 1958, 1957, 1956, 1955, 1954, 1952, 1951, 1950, 1949, 1948, 1947, 1946, 1945, 1944, 1942, 1940, 1939, 1938, 1937, 1936, 1935, 1934, 1933, 1932, 1931, 1930, 1929, 1928, 1927, 1926, 1925, 1924, 1923, 1921, 1920
4020 LONG BEACH BLVD	2014, 2010, 2004, 2003, 2001, 2000, 1999, 1996, 1995, 1992, 1986, 1981, 1976, 1972, 1971, 1970, 1967, 1966, 1965, 1964, 1962, 1961, 1960, 1958, 1956, 1955, 1954, 1951, 1950, 1949, 1948, 1947, 1946, 1945, 1942, 1940, 1938, 1937, 1936, 1934, 1933, 1932, 1930, 1929, 1928, 1927, 1926, 1925, 1924, 1923, 1921, 1920
4020 Long Beach Blvd	2006, 2004, 2003, 2001, 2000, 1999, 1996, 1995, 1992, 1991, 1990, 1986, 1985, 1981, 1980, 1976, 1975, 1972, 1971, 1970, 1969, 1967, 1966, 1965, 1964, 1963, 1962, 1961, 1960, 1958, 1957, 1956, 1955, 1954, 1952, 1951, 1950, 1949, 1948, 1947, 1946, 1945, 1944, 1942, 1940, 1939, 1938, 1937, 1936, 1935, 1934, 1933, 1932, 1931, 1930, 1929, 1928, 1927, 1926, 1925, 1924, 1923, 1921, 1920
4020 Long Beach Blvd	2006, 2004, 2003, 2001, 2000, 1999, 1996, 1995, 1992, 1991, 1990, 1986, 1985, 1981, 1980, 1976, 1975, 1972, 1971, 1970, 1969, 1967, 1966, 1965, 1964, 1963, 1962, 1961, 1960, 1958, 1957, 1956, 1955, 1954, 1952, 1951, 1950, 1949, 1948, 1947, 1946, 1945, 1944, 1942, 1940, 1939, 1938, 1937, 1936, 1935, 1934, 1933, 1932, 1931, 1930, 1929, 1928, 1927, 1926, 1925, 1924, 1923, 1921, 1920
4020 LONG BEACH BLVD N	2014, 2010, 2006, 2004, 2003, 2001, 1999, 1996, 1995, 1992, 1991, 1990, 1986, 1985, 1981, 1980, 1976, 1975, 1972, 1971, 1970, 1969, 1967, 1966, 1965, 1964, 1963, 1962, 1961, 1960, 1958, 1957, 1956, 1955, 1954, 1952, 1951, 1950, 1949, 1948, 1947, 1946, 1945, 1944, 1942, 1940, 1939, 1938, 1937, 1936, 1935, 1934, 1933, 1932, 1931, 1930, 1929, 1928, 1927, 1926, 1925, 1924, 1923, 1921, 1920
4024 LONG BEACH BLVD	2014, 2010, 2004, 2003, 2001, 2000, 1999, 1996, 1995, 1992, 1991, 1990, 1986, 1981, 1976, 1972, 1971, 1970, 1967, 1966, 1965, 1964, 1962, 1961, 1960, 1958, 1956, 1955, 1954, 1951, 1950, 1949, 1948, 1947, 1946, 1945, 1944, 1942, 1940, 1939, 1938, 1937, 1936, 1935, 1934, 1933, 1932, 1931, 1930, 1929, 1928, 1927, 1926, 1925, 1924, 1923, 1921, 1920

Address Researched	Address Not Identified in Research Source
4024 LONG BEACH BLVD N	2014, 2010, 2006, 2004, 2003, 2001, 1999, 1996, 1995, 1992, 1991, 1990, 1986, 1985, 1981, 1980, 1976, 1975, 1972, 1971, 1970, 1969, 1967, 1966, 1965, 1964, 1963, 1962, 1961, 1960, 1958, 1957, 1956, 1955, 1954, 1952, 1951, 1950, 1949, 1948, 1947, 1946, 1945, 1944, 1942, 1940, 1939, 1938, 1937, 1936, 1935, 1934, 1933, 1932, 1931, 1930, 1929, 1928, 1927, 1926, 1925, 1924, 1923, 1921, 1920
41 LA LINDA DR	2014, 2010, 2004, 2003, 2001, 2000, 1999, 1996, 1995, 1992, 1990, 1986, 1981, 1980, 1976, 1975, 1972, 1971, 1970, 1967, 1966, 1965, 1962, 1961, 1958, 1956, 1955, 1954, 1951, 1950, 1949, 1947, 1946, 1945, 1944, 1942, 1940, 1939, 1938, 1937, 1936, 1935, 1934, 1933, 1932, 1931, 1930, 1929, 1928, 1927, 1926, 1925, 1924, 1923, 1921, 1920
41 LA LINDA DR E	2014, 2010, 2006, 2004, 2003, 2001, 1999, 1996, 1995, 1992, 1991, 1990, 1986, 1985, 1981, 1980, 1976, 1975, 1972, 1971, 1970, 1969, 1967, 1966, 1965, 1964, 1963, 1962, 1961, 1960, 1958, 1957, 1956, 1955, 1954, 1952, 1951, 1950, 1949, 1948, 1947, 1946, 1945, 1944, 1942, 1940, 1939, 1938, 1937, 1936, 1935, 1934, 1933, 1932, 1931, 1930, 1929, 1928, 1927, 1926, 1925, 1924, 1923, 1921, 1920
42 LA LINDA DR	2014, 2010, 2006, 2004, 2003, 2001, 2000, 1999, 1996, 1995, 1992, 1990, 1986, 1981, 1980, 1976, 1975, 1972, 1971, 1970, 1967, 1966, 1965, 1962, 1961, 1958, 1956, 1955, 1951, 1949, 1947, 1946, 1945, 1942, 1940, 1939, 1938, 1937, 1936, 1935, 1934, 1933, 1932, 1931, 1930, 1929, 1928, 1927, 1926, 1925, 1924, 1923, 1921, 1920
42 LA LINDA DR E	2014, 2010, 2006, 2004, 2003, 2001, 1999, 1996, 1995, 1992, 1991, 1990, 1986, 1985, 1981, 1980, 1976, 1975, 1972, 1971, 1970, 1969, 1967, 1966, 1965, 1964, 1963, 1962, 1961, 1960, 1958, 1957, 1956, 1955, 1954, 1952, 1951, 1950, 1949, 1948, 1947, 1946, 1945, 1944, 1942, 1940, 1939, 1938, 1937, 1936, 1935, 1934, 1933, 1932, 1931, 1930, 1929, 1928, 1927, 1926, 1925, 1924, 1923, 1921, 1920
420 E ROOSEVELT RD	2014, 2010, 2004, 2003, 2001, 2000, 1999, 1996, 1995, 1992, 1990, 1986, 1985, 1981, 1976, 1972, 1971, 1970, 1969, 1967, 1966, 1965, 1963, 1962, 1961, 1958, 1957, 1956, 1955, 1954, 1952, 1951, 1950, 1949, 1948, 1947, 1946, 1945, 1944, 1942, 1940, 1939, 1938, 1937, 1936, 1935, 1934, 1933, 1932, 1931, 1930, 1929, 1928, 1927, 1926, 1925, 1924, 1923, 1921, 1920
420 E Roosevelt Rd	2014, 2006, 2004, 2003, 2001, 2000, 1999, 1996, 1995, 1992, 1991, 1990, 1986, 1985, 1981, 1980, 1976, 1975, 1972, 1971, 1970, 1969, 1967, 1966, 1965, 1964, 1963, 1962, 1961, 1960, 1958, 1957, 1956, 1955, 1954, 1952, 1951, 1950, 1949, 1948, 1947, 1946, 1945, 1944, 1942, 1940, 1939, 1938, 1937, 1936, 1935, 1934, 1933, 1932, 1931, 1930, 1929, 1928, 1927, 1926, 1925, 1924, 1923, 1921, 1920
420 E Roosevelt Rd	2014, 2006, 2004, 2003, 2001, 2000, 1999, 1996, 1995, 1992, 1991, 1990, 1986, 1985, 1981, 1980, 1976, 1975, 1972, 1971, 1970, 1969, 1967, 1966, 1965, 1964, 1963, 1962, 1961, 1960, 1958, 1957, 1956, 1955, 1954, 1952, 1951, 1950, 1949, 1948, 1947, 1946, 1945, 1944, 1942, 1940, 1939, 1938, 1937, 1936, 1935, 1934, 1933, 1932, 1931, 1930, 1929, 1928, 1927, 1926, 1925, 1924, 1923, 1921, 1920
420 ROOSEVELT RD E	2014, 2010, 2006, 2004, 2003, 2001, 1999, 1996, 1995, 1992, 1991, 1990, 1986, 1985, 1981, 1980, 1976, 1975, 1972, 1971, 1970, 1967, 1966, 1965, 1964, 1962, 1961, 1960, 1958, 1957, 1956, 1955, 1954, 1952, 1951, 1950, 1949, 1948, 1947, 1946, 1945, 1944, 1942, 1940, 1939, 1938, 1937, 1936, 1935, 1934, 1933, 1932, 1931, 1930, 1929, 1928, 1927, 1926, 1925, 1924, 1923, 1921, 1920
421 E ROOSEVELT RD	2014, 2010, 2004, 2003, 2001, 2000, 1999, 1996, 1995, 1992, 1991, 1990, 1986, 1981, 1976, 1972, 1971, 1970, 1969, 1967, 1966, 1965, 1963, 1962, 1961, 1958, 1956, 1955, 1952, 1951, 1949, 1947, 1946, 1945, 1944, 1942, 1940, 1939, 1938, 1937, 1936, 1935, 1934, 1933, 1932, 1931, 1930, 1929, 1928, 1927, 1926, 1925, 1924, 1923, 1921, 1920
421 ROOSEVELT RD E	2014, 2010, 2006, 2004, 2003, 2001, 1999, 1996, 1995, 1992, 1991, 1990, 1986, 1985, 1981, 1980, 1976, 1975, 1972, 1971, 1970, 1967, 1966, 1965, 1964, 1962, 1961, 1960, 1958, 1956, 1955, 1954, 1951, 1950, 1949, 1948, 1947, 1946, 1945, 1944, 1942, 1940, 1939, 1938, 1937, 1936, 1935, 1934, 1933, 1932, 1931, 1930, 1929, 1928, 1927, 1926, 1925, 1924, 1923, 1921, 1920

Address Researched	Address Not Identified in Research Source
45 LA LINDA DR	2014, 2010, 2004, 2003, 2001, 2000, 1999, 1996, 1995, 1992, 1990, 1986, 1981, 1980, 1976, 1975, 1972, 1971, 1970, 1967, 1966, 1965, 1962, 1961, 1958, 1956, 1955, 1951, 1949, 1947, 1946, 1945, 1942, 1940, 1939, 1938, 1937, 1936, 1935, 1934, 1933, 1932, 1931, 1930, 1929, 1928, 1927, 1926, 1925, 1924, 1923, 1921, 1920
45 La Linda Dr	2006, 2004, 2003, 2001, 2000, 1999, 1996, 1995, 1992, 1991, 1990, 1986, 1985, 1981, 1980, 1976, 1975, 1972, 1971, 1970, 1969, 1967, 1966, 1965, 1964, 1963, 1962, 1961, 1960, 1958, 1957, 1956, 1955, 1954, 1952, 1951, 1950, 1949, 1948, 1947, 1946, 1945, 1944, 1942, 1940, 1939, 1938, 1937, 1936, 1935, 1934, 1933, 1932, 1931, 1930, 1929, 1928, 1927, 1926, 1925, 1924, 1923, 1921, 1920
45 La Linda Dr	2006, 2004, 2003, 2001, 2000, 1999, 1996, 1995, 1992, 1991, 1990, 1986, 1985, 1981, 1980, 1976, 1975, 1972, 1971, 1970, 1969, 1967, 1966, 1965, 1964, 1963, 1962, 1961, 1960, 1958, 1957, 1956, 1955, 1954, 1952, 1951, 1950, 1949, 1948, 1947, 1946, 1945, 1944, 1942, 1940, 1939, 1938, 1937, 1936, 1935, 1934, 1933, 1932, 1931, 1930, 1929, 1928, 1927, 1926, 1925, 1924, 1923, 1921, 1920
45 LA LINDA DR E	2014, 2010, 2006, 2004, 2003, 2001, 1999, 1996, 1995, 1992, 1991, 1990, 1986, 1985, 1981, 1980, 1976, 1975, 1972, 1971, 1970, 1969, 1967, 1966, 1965, 1964, 1963, 1962, 1961, 1960, 1958, 1957, 1956, 1955, 1954, 1952, 1951, 1950, 1949, 1948, 1947, 1946, 1945, 1944, 1942, 1940, 1939, 1938, 1937, 1936, 1935, 1934, 1933, 1932, 1931, 1930, 1929, 1928, 1927, 1926, 1925, 1924, 1923, 1921, 1920
455 E ROOSEVELT RD	2014, 2010, 2006, 2004, 2003, 2001, 2000, 1999, 1996, 1995, 1992, 1991, 1990, 1986, 1985, 1981, 1980, 1976, 1975, 1972, 1971, 1970, 1969, 1967, 1966, 1965, 1964, 1963, 1962, 1961, 1960, 1958, 1957, 1956, 1955, 1952, 1951, 1950, 1949, 1948, 1947, 1946, 1945, 1944, 1942, 1940, 1939, 1938, 1937, 1936, 1935, 1934, 1933, 1932, 1931, 1930, 1929, 1928, 1927, 1926, 1925, 1924, 1923, 1921, 1920
455 ROOSEVELT RD E	2014, 2010, 2006, 2004, 2003, 2001, 1999, 1996, 1995, 1992, 1991, 1990, 1986, 1985, 1981, 1980, 1976, 1975, 1972, 1971, 1970, 1967, 1966, 1965, 1964, 1962, 1961, 1960, 1958, 1956, 1955, 1954, 1952, 1951, 1950, 1949, 1948, 1947, 1946, 1945, 1944, 1942, 1940, 1939, 1938, 1937, 1936, 1935, 1934, 1933, 1932, 1931, 1930, 1929, 1928, 1927, 1926, 1925, 1924, 1923, 1921, 1920
46 LA LINDA DR	2014, 2010, 2004, 2003, 2001, 2000, 1999, 1996, 1995, 1992, 1990, 1986, 1985, 1981, 1980, 1976, 1975, 1972, 1971, 1970, 1967, 1966, 1965, 1962, 1961, 1958, 1956, 1955, 1954, 1951, 1950, 1949, 1948, 1947, 1946, 1945, 1944, 1942, 1940, 1939, 1938, 1937, 1936, 1935, 1934, 1933, 1932, 1931, 1930, 1929, 1928, 1927, 1926, 1925, 1924, 1923, 1921, 1920
46 LA LINDA DR E	2014, 2010, 2006, 2004, 2003, 2001, 1999, 1996, 1995, 1992, 1991, 1990, 1986, 1985, 1981, 1980, 1976, 1975, 1972, 1971, 1970, 1969, 1967, 1966, 1965, 1964, 1963, 1962, 1961, 1960, 1958, 1957, 1956, 1955, 1954, 1952, 1951, 1950, 1949, 1948, 1947, 1946, 1945, 1944, 1942, 1940, 1939, 1938, 1937, 1936, 1935, 1934, 1933, 1932, 1931, 1930, 1929, 1928, 1927, 1926, 1925, 1924, 1923, 1921, 1920
47 LA LINDA DR	2014, 2010, 2004, 2003, 2001, 2000, 1999, 1996, 1995, 1992, 1991, 1990, 1986, 1981, 1980, 1976, 1975, 1972, 1971, 1970, 1967, 1966, 1965, 1962, 1961, 1958, 1956, 1955, 1954, 1952, 1951, 1950, 1949, 1948, 1947, 1946, 1945, 1944, 1942, 1940, 1939, 1938, 1937, 1936, 1935, 1934, 1933, 1932, 1931, 1930, 1929, 1928, 1927, 1926, 1925, 1924, 1923, 1921, 1920
47 LA LINDA DR E	2014, 2010, 2006, 2004, 2003, 2001, 1999, 1996, 1995, 1992, 1991, 1990, 1986, 1985, 1981, 1980, 1976, 1975, 1972, 1971, 1970, 1969, 1967, 1966, 1965, 1964, 1963, 1962, 1961, 1960, 1958, 1957, 1956, 1955, 1954, 1952, 1951, 1950, 1949, 1948, 1947, 1946, 1945, 1944, 1942, 1940, 1939, 1938, 1937, 1936, 1935, 1934, 1933, 1932, 1931, 1930, 1929, 1928, 1927, 1926, 1925, 1924, 1923, 1921, 1920
52 LA LINDA DR	2014, 2010, 2006, 2004, 2003, 2001, 2000, 1999, 1996, 1995, 1992, 1991, 1990, 1986, 1985, 1981, 1980, 1976, 1975, 1972, 1971, 1970, 1969, 1967, 1966, 1965, 1963, 1962, 1961, 1960, 1958, 1957, 1956, 1955, 1954, 1952, 1951, 1950, 1949, 1948, 1947, 1946, 1945, 1944, 1942, 1940, 1939, 1938, 1937, 1936, 1935, 1934, 1933, 1932, 1931, 1930, 1929, 1928, 1927, 1926, 1925, 1924, 1923, 1921, 1920

#### TARGET PROPERTY: ADDRESS NOT IDENTIFIED IN RESEARCH SOURCE

The following Target Property addresses were researched for this report, and the addresses were not identified in the research source.

#### **Address Researched**

#### **Address Not Identified in Research Source**

3917 Long Beach Boulevard

2014, 2010, 2006, 2004, 2003, 2001, 2000, 1999, 1996, 1995, 1992, 1991, 1990, 1986, 1985, 1981, 1980, 1976, 1975, 1972, 1971, 1970, 1967, 1966, 1965, 1964, 1962, 1961, 1960, 1958, 1956, 1955, 1954, 1951, 1950, 1949, 1948, 1947, 1946, 1945, 1942, 1940, 1938, 1937, 1936, 1935, 1934, 1933, 1932, 1931, 1930, 1929, 1928, 1927, 1926, 1925, 1924, 1923, 1921, 1920

3917 Long Beach Boulevard 3917 Long Beach Boulevard Long Beach, CA 90807

Inquiry Number: 5839332.3

October 22, 2019

# **Certified Sanborn® Map Report**



### **Certified Sanborn® Map Report**

10/22/19

Site Name: Client Name:

3917 Long Beach Boulevard Rincon

3917 Long Beach Boulevard

Long Beach, CA 90807

EDR Inquiry # 5839332.3

180 North Ashwood Avenue
Ventura, CA 93003-0000
Contact: Lauren Roenicke



The Sanborn Library has been searched by EDR and maps covering the target property location as provided by Rincon were identified for the years listed below. The Sanborn Library is the largest, most complete collection of fire insurance maps. The collection includes maps from Sanborn, Bromley, Perris & Browne, Hopkins, Barlow, and others. Only Environmental Data Resources Inc. (EDR) is authorized to grant rights for commercial reproduction of maps by the Sanborn Library LLC, the copyright holder for the collection. Results can be authenticated by visiting www.edrnet.com/sanborn.

The Sanborn Library is continually enhanced with newly identified map archives. This report accesses all maps in the collection as of the day this report was generated.

#### Certified Sanborn Results:

**Certification #** 25C8-4078-8198

**PO #** 19-08656

Project 3917 Long Beach Boulevard

#### Maps Provided:

1963

1950

1923



Sanborn® Library search results

Certification #: 25C8-4078-8198

The Sanborn Library includes more than 1.2 million fire insurance maps from Sanborn, Bromley, Perris & Browne, Hopkins, Barlow and others which track historical property usage in approximately 12,000 American cities and towns. Collections searched:

Library of Congress

University Publications of America

EDR Private Collection

The Sanborn Library LLC Since 1866™

#### **Limited Permission To Make Copies**

Rincon (the client) is permitted to make up to FIVE photocopies of this Sanborn Map transmittal and each fire insurance map accompanying this report solely for the limited use of its customer. No one other than the client is authorized to make copies. Upon request made directly to an EDR Account Executive, the client may be permitted to make a limited number of additional photocopies. This permission is conditioned upon compliance by the client, its customer and their agents with EDR's copyright policy; a copy of which is available upon request.

#### **Disclaimer - Copyright and Trademark Notice**

This Report contains certain information obtained from a variety of public and other sources reasonably available to Environmental Data Resources, Inc. It cannot be concluded from this Report that coverage information for the target and surrounding properties does not exist from other sources. NO WARRANTY EXPRESSED OR IMPLIED, IS MADE WHATSOEVER IN CONNECTION WITH THIS REPORT. ENVIRONMENTAL DATA RESOURCES, INC. SPECIFICALLY DISCLAIMS THE MAKING OF ANY SUCH WARRANTIES, INCLUDING WITHOUT LIMITATION, MERCHANTABILITY OR FITNESS FOR A PARTICULAR USE OR PURPOSE. ALL RISK IS ASSUMED BY THE USER. IN NO EVENT SHALL ENVIRONMENTAL DATA RESOURCES, INC. BE LIABLE TO ANYONE, WHETHER ARISING OUT OF ERRORS OR OMISSIONS, NEGLIGENCE, ACCIDENT OR ANY OTHER CAUSE, FOR ANY LOSS OF DAMAGE, INCLUDING, WITHOUT LIMITATION, SPECIAL, INCIDENTAL, CONSEQUENTIAL, OR EXEMPLARY DAMAGES. ANY LIABILITY ON THE PART OF ENVIRONMENTAL DATA RESOURCES, INC. IS STRICTLY LIMITED TO A REFUND OF THE AMOUNT PAID FOR THIS REPORT. Purchaser accepts this Report "AS IS". Any analyses, estimates, ratings, environmental risk levels or risk codes provided in this Report are provided for illustrative purposes only, and are not intended to provide, nor should they be interpreted as providing any facts regarding, or prediction or forecast of, any environmental risk for any property. Only a Phase I Environmental Site Assessment performed by an environmental professional can provide information regarding the environmental risk for any property. Additionally, the information provided in this Report is not to be construed as legal advice.

Copyright 2019 by Environmental Data Resources, Inc. All rights reserved. Reproduction in any media or format, in whole or in part, of any report or map of Environmental Data Resources, Inc., or its affiliates, is prohibited without prior written permission.

EDR and its logos (including Sanborn and Sanborn Map) are trademarks of Environmental Data Resources, Inc. or its affiliates. All other trademarks used herein are the property of their respective owners.

page 2

#### Sanborn Sheet Key

This Certified Sanborn Map Report is based upon the following Sanborn Fire Insurance map sheets.



#### 1963 Source Sheets



Volume 2, Sheet 277 1963



Volume 2, Sheet 281 1963

#### 1950 Source Sheets



Volume 2, Sheet 281 1950



Volume 2, Sheet 277 1950

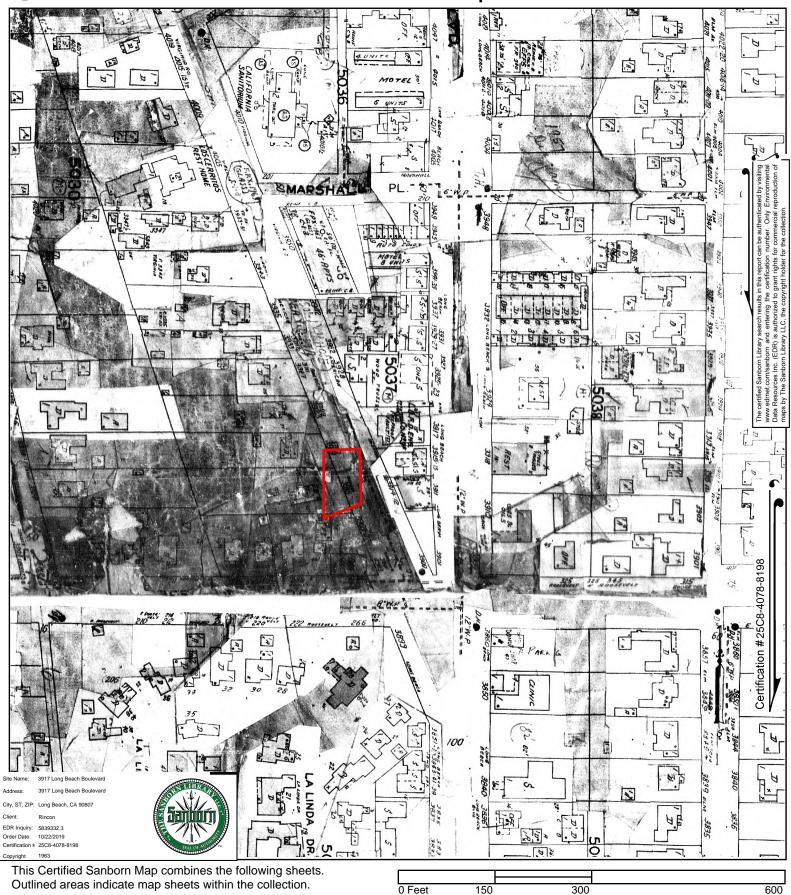


Volume 2, Sheet 277 1923




Volume 2, Sheet 281 1923









Volume 2, Sheet 281 Volume 2, Sheet 277

3917 Long Beach Boulevard 3917 Long Beach Boulevard Long Beach, CA 90807

Inquiry Number: 5839332.4

October 22, 2019

# **EDR Historical Topo Map Report**

with QuadMatch™



### **EDR Historical Topo Map Report**

10/22/19

Site Name: Client Name:

3917 Long Beach Boulevard 3917 Long Beach Boulevard Long Beach, CA 90807

EDR Inquiry # 5839332.4

Rincon 180 North Ashwood Avenue Ventura, CA 93003-0000 Contact: Lauren Roenicke



EDR Topographic Map Library has been searched by EDR and maps covering the target property location as provided by Rincon were identified for the years listed below. EDR's Historical Topo Map Report is designed to assist professionals in evaluating potential liability on a target property resulting from past activities. EDRs Historical Topo Map Report includes a search of a collection of public and private color historical topographic maps, dating back to the late 1800s.

Search Results:		Coordinates:	
P.O.#	19-08656	Latitude:	33.829696 33° 49' 47" North
Project:	3917 Long Beach Boulevard	Longitude:	-118.189652 -118° 11' 23" West
-	· ·	UTM Zone:	Zone 11 North
		<b>UTM X Meters:</b>	389916.43
		<b>UTM Y Meters:</b>	3743909.58
		Elevation:	110.79' above sea level

#### **Maps Provided:**

2012	1924, 1925
1981	1902
1972	1899
1964	1896
1949	
1947	
1943	
1942	

#### **Disclaimer - Copyright and Trademark Notice**

This Report contains certain information obtained from a variety of public and other sources reasonably available to Environmental Data Resources, Inc. It cannot be concluded from this Report that coverage information for the target and surrounding properties does not exist from other sources. NO WARRANTY EXPRESSED OR IMPLIED, IS MADE WHATSOEVER IN CONNECTION WITH THIS REPORT. ENVIRONMENTAL DATA RESOURCES, INC. SPECIFICALLY DISCLAIMS THE MAKING OF ANY SUCH WARRANTIES, INCLUDING WITHOUT LIMITATION, MERCHANTABILITY OR FITNESS FOR A PARTICULAR USE OR PURPOSE. ALL RISK IS ASSUMED BY THE USER. IN NO EVENT SHALL ENVIRONMENTAL DATA RESOURCES, INC. BE LIABLE TO ANYONE, WHETHER ARISING OUT OF ERRORS OR OMISSIONS, NEGLIGENCE, ACCIDENT OR ANY OTHER CAUSE, FOR ANY LOSS OF DAMAGE, INCLUDING, WITHOUT LIMITATION, SPECIAL, INCIDENTAL, CONSEQUENTIAL, OR EXEMPLARY DAMAGES. ANY LIABILITY ON THE PART OF ENVIRONMENTAL DATA RESOURCES, INC. IS STRICTLY LIMITED TO A REFUND OF THE AMOUNT PAID FOR THIS REPORT. Purchaser accepts this Report "AS IS". Any analyses, estimates, ratings, environmental risk levels or risk codes provided in this Report are provided for illustrative purposes only, and are not intended to provide, nor should they be interpreted as providing any facts regarding, or prediction or forecast of, any environmental risk for any property. Only a Phase I Environmental Site Assessment performed by an environmental professional can provide information regarding the environmental risk for any property. Additionally, the information provided in this Report is not to be construed as legal advice.

Copyright 2019 by Environmental Data Resources, Inc. All rights reserved. Reproduction in any media or format, in whole or in part, of any report or map of Environmental Data Resources, Inc., or its affiliates, is prohibited without prior written permission.

EDR and its logos (including Sanborn and Sanborn Map) are trademarks of Environmental Data Resources, Inc. or its affiliates. All other trademarks used herein are the property of their respective owners.

#### Topo Sheet Key

This EDR Topo Map Report is based upon the following USGS topographic map sheets.

#### 2012 Source Sheets



Long Beach 2012 7.5-minute, 24000

#### 1981 Source Sheets



Long Beach 1981 7.5-minute, 24000 Aerial Photo Revised 1978

#### 1972 Source Sheets



Long Beach 1972 7.5-minute, 24000 Aerial Photo Revised 1972



Long Beach 1964 7.5-minute, 24000 Aerial Photo Revised 1963

#### Topo Sheet Key

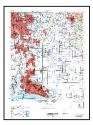
This EDR Topo Map Report is based upon the following USGS topographic map sheets.

#### 1949 Source Sheets



Long Beach 1949 7.5-minute, 24000

#### 1947 Source Sheets



DOWNEY 1947 15-minute, 50000

#### 1943 Source Sheets



Downey 1943 15-minute, 62500 Aerial Photo Revised 1939



Downey 1942 15-minute, 62500

#### Topo Sheet Key

This EDR Topo Map Report is based upon the following USGS topographic map sheets.

#### 1924, 1925 Source Sheets



Compton 1924 7.5-minute, 24000



Clearwater 1925 7.5-minute, 24000

#### 1902 Source Sheets



Downey 1902 15-minute, 62500

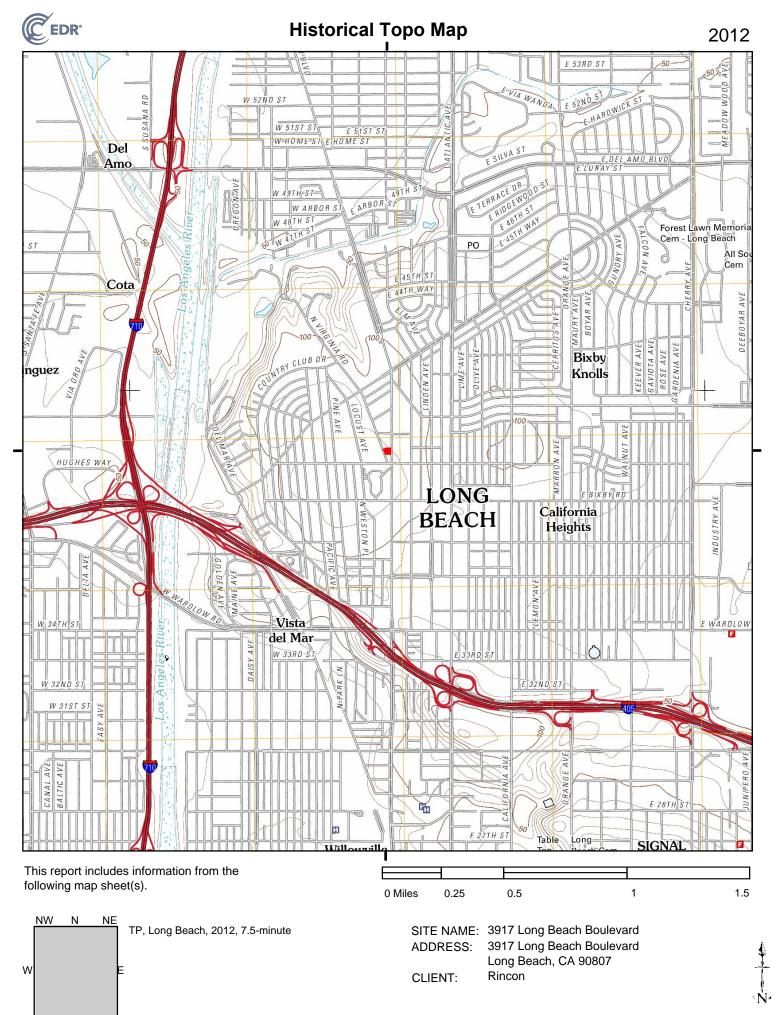
#### 1899 Source Sheets



Downey 1899 15-minute, 62500



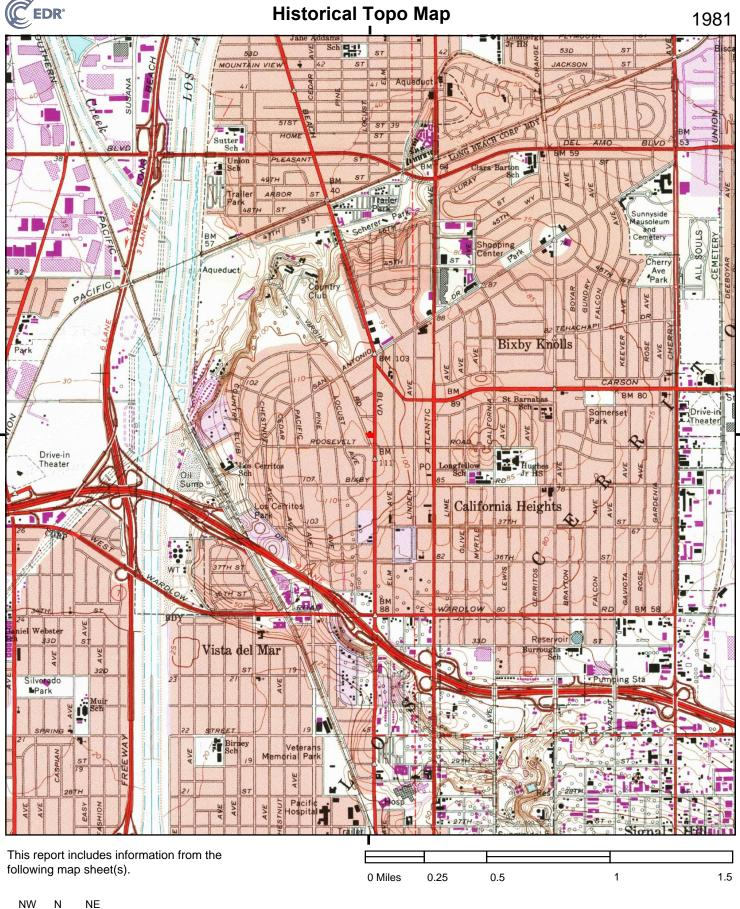
Downey 1896 15-minute, 62500



SW

S

SE



TP, Long Beach, 1981, 7.5-minute

SW

S

SITE NAME: 3917 Long Beach Boulevard ADDRESS: 3917 Long Beach Boulevard

Long Beach, CA 90807

CLIENT: Rincon

following map sheet(s).

NW N NE TP, Long Beach, 1972, 7.5-minute

This report includes information from the

W

SW

S

SE

0 Miles 0.25 0.5 1 1.5

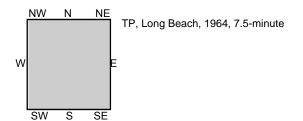
SITE NAME: 3917 Long Beach Boulevard ADDRESS: 3917 Long Beach Boulevard

Long Beach, CA 90807

CLIENT: Rincon



This report includes information from the following map sheet(s).



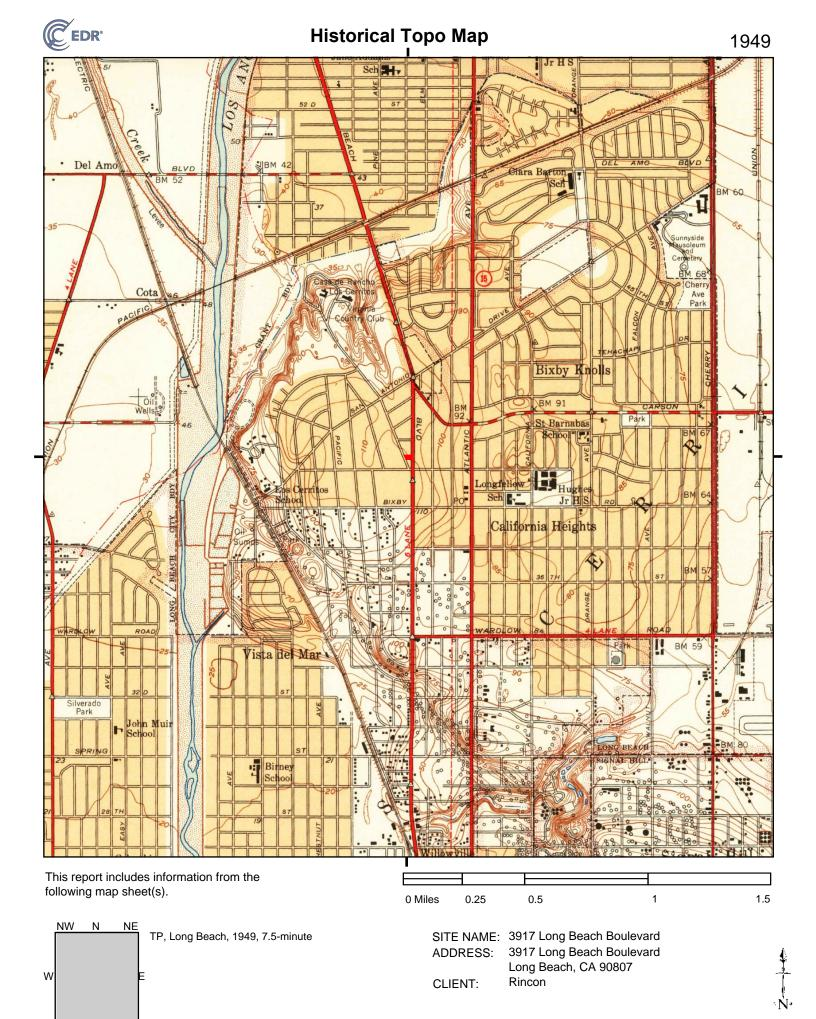
0 Miles 0.25 0.5 1.5

SITE NAME: 3917 Long Beach Boulevard 3917 Long Beach Boulevard ADDRESS:

Long Beach, CA 90807

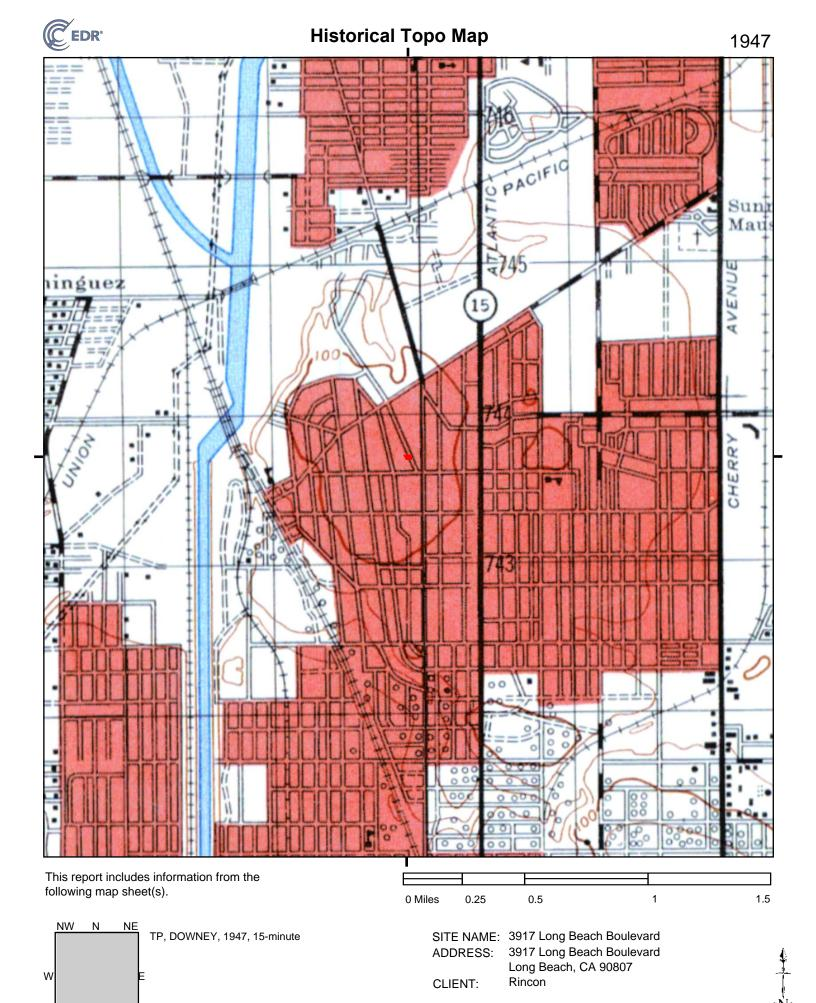
Rincon CLIENT:

page 9



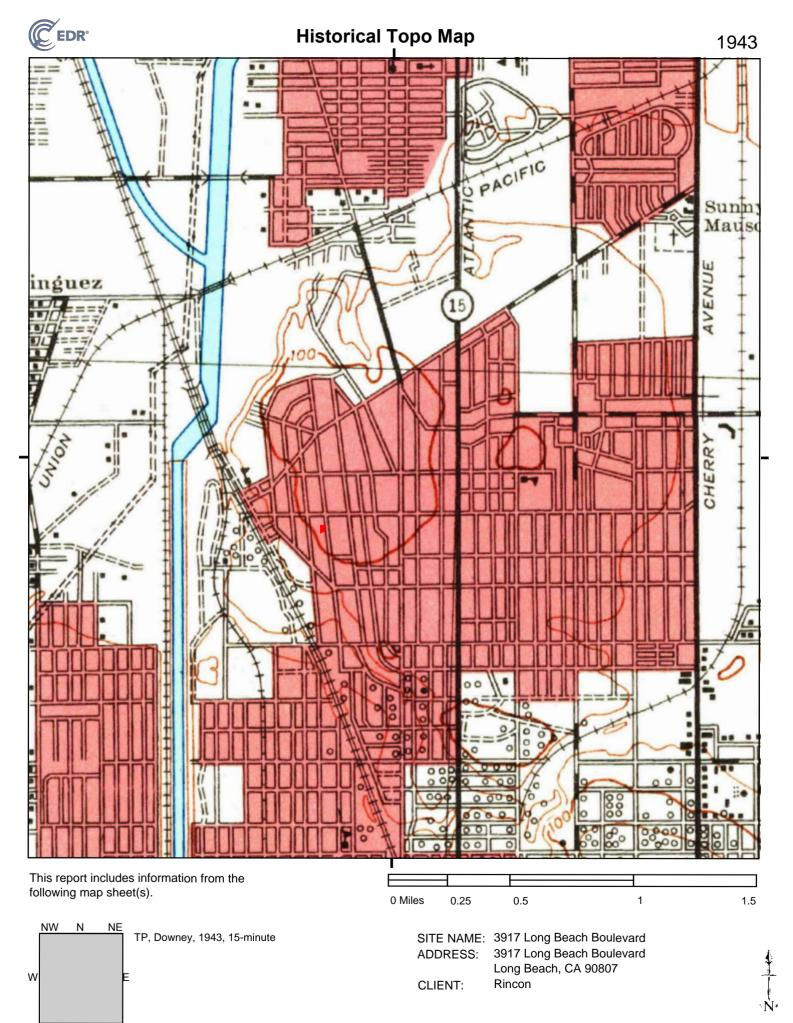
SW

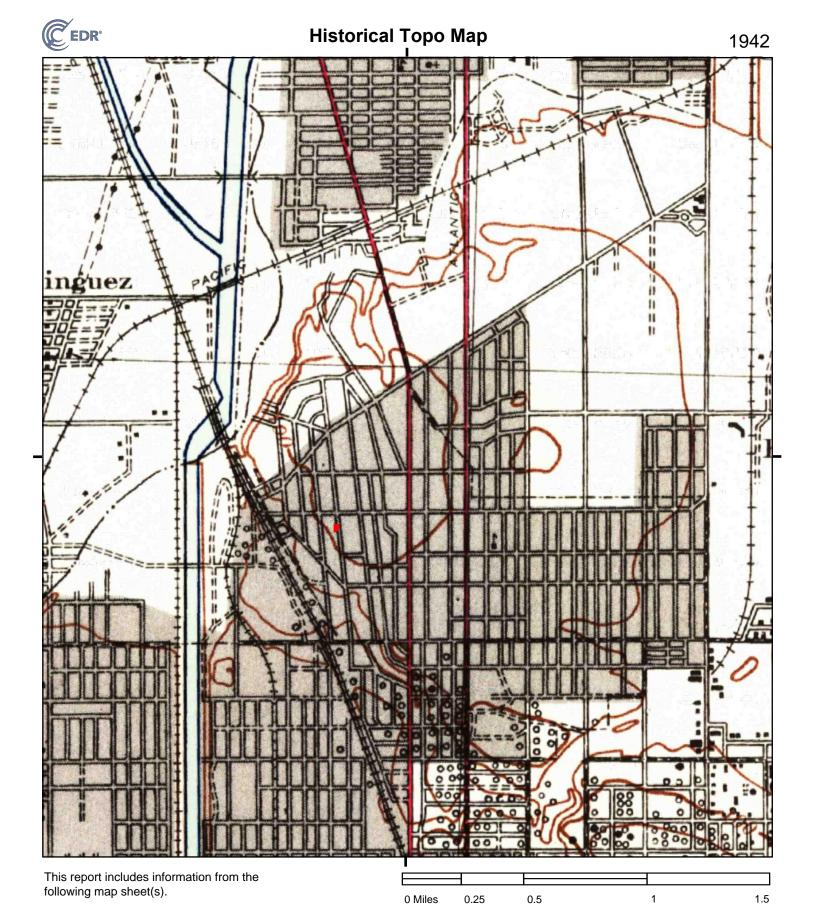
S



SW

S





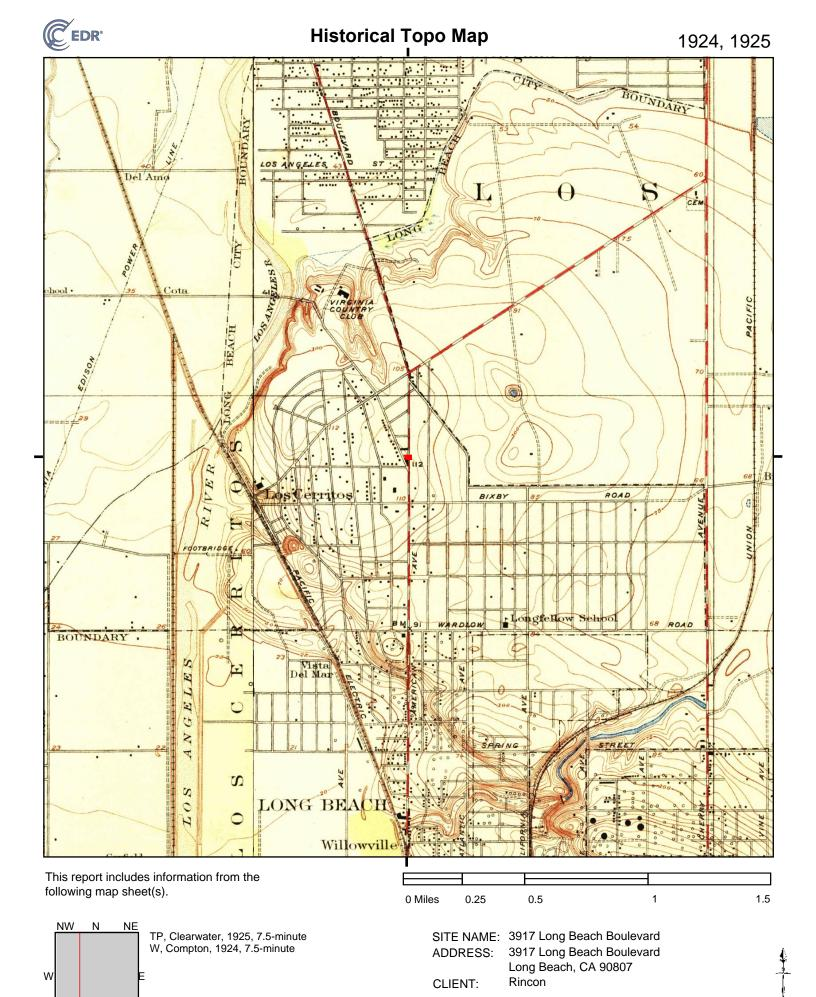
NW N NE
TP, Downey, 1942, 15-minute

SITE NAME: 3917 Long Beach Boulevard ADDRESS: 3917 Long Beach Boulevard

Long Beach, CA 90807

CLIENT: Rincon





SW

S

