Draft EIR	
	Appendix A
	Appelluix A
	EIR Noticing and Public Involvemen

Contra Costa County—Scannell Properties Project



Contra Costa County—Scannell Properties Project Draft EIR	
	A.1 - Notice of Preparation
	A.1 - Notice of Freparation




Lead Agency:

Department of Conservation and Development

30 Muir Road Martinez, CA 94553

Phone:1-855-323-2626

Contra Costa County



John Kopchik Director

Aruna Bhat Deputy Director

Jason Crapo Deputy Director

Maureen Toms
Deputy Director

Kelli ZennBusiness Operations Manager

November 7, 2019

NOTICE OF PREPARATION / NOTICE OF SCOPING MEETING FOR A DRAFT ENVIRONMENTAL IMPACT REPORT

PROJECT TITLE: <u>SCANNELL</u> PROPERTIES, LLC NORTH RICHMOND WAREHOUSES

TO: RESPONSIBLE AND TRUSTEE AGENCIES, AND OTHERWISE INTERESTED AGENCIES, ORGANIZATIONS, AND INDIVIDUALS

The Contra Costa County Department of Conservation & Development (DCD) has received an application for a Development Plan permit (**County File Number: DP17-3045**) to allow construction of two warehouse buildings totaling 327,207 square feet. DCD is the lead agency for preparation of the environmental impact report (EIR) for this project and is issuing this Notice of Preparation pursuant to Section 15082 of the California Environmental Quality Act (CEQA) Guidelines.

PROJECT DESCRIPTION

The applicant, Scannell Properties (3468 Mt. Diablo Blvd., Suite B115 Lafayette, CA 94549, (925) 298-5818), is requesting approval of a Development Plan which includes the following:

- Demolition of the existing improvements (buildings, foundations, asphalt, concrete, fence poles;
- Construction of two tilt-up warehouse buildings totaling 327,207 square feet;
- Installation of 425,000 square feet of landscaped areas;

- 608 auto parking spaces and 194 trailer parking spaces;
- Off-site roadway/pedestrian improvements;
- Drainage improvements on-site and off-site;
- Annexation of one or more parcels into the West County Wastewater District;
- Annexation of subject parcels into Community Facilities District (CFD) 2010-1 formed for the Countywide Street Light Financing;
- Removal of 1 Coast Redwood tree;
- Grading of approximately 31,900 cubic yards (16,400 cut and 15,500 fill);

PROJECT LOCATION

The project site consists of approximately 29.4 acres encompassing numerous parcels (reference Assessor's Parcel Number: 408-090-040) in unincorporated western Contra Costa County. The site is addressed as 81, 55, and 177 Parr Boulevard, which is located at the northeast corner of the Richmond Parkway and Parr Boulevard in the North Richmond area.

Latitude / Longitude:

37° 58′ 10.84″ / 122° 22′ 14.63″

ANTICIPATED IMPACTS

Pursuant to CEQA Guidelines Section 15060(d), DCD will not prepare an initial study prior to commencing work on the EIR. Based on knowledge of other projects in the vicinity of the project site, we anticipate that the project may result in potentially significant impacts in the following CEQA topic areas:

- <u>Aesthetics</u>: constructing two warehouse buildings will alter the aesthetics of a site that is mostly vacant of any significant improvements.
- <u>Air Quality</u>: construction activities and on-going business operations would cause a temporary/permanent increase in emissions of criteria pollutants and greenhouse gases.
- <u>Biological Resources</u>: construction activities may result in impacts to a variety of protected plant, animal species and wetland habitat. Of special concern are potential impacts to avian species.

Page 2

- <u>Cultural Resources</u>: construction activities may disturb previously undiscovered cultural resources.
- <u>Geology & Soils</u>: the existing soil conditions need to be analyzed and prepared in order to ensure soil preparation is sufficient for the project.
- <u>Hydrology & Water Quality</u>: off-site improvements may be needed to increase the capacity of the local drainage system.
- <u>Noise</u>: ambient noise levels may increase temporarily during construction and may increase permanently during operation.
- <u>Transportation & Traffic</u>: business operations may cause significant impacts to various intersections' level of serve.
- <u>Wetland Impacts</u>: permanent fill of U.S. Army Corps of Engineers jurisdictional wetlands/waters totaling 0.145 acres and mitigations.

PUBLIC COMMENTS

All responsible and trustee agencies, and interested agencies, organizations, and individuals are invited to submit comments which address environmental concerns resulting from the implementation of the proposed project.

Due to the time limits mandated by State Law, your response must be sent at the earliest possible date but no later than 30 days after receipt of this letter. Correspondence must be received at the following address by 5:00 p.m. on Monday, December 9, 2019:

Contra Costa County
Department of Conservation & Development
Community Development Division
30 Muir Road
Martinez, California 94553
Attention: Francisco Avila

The County File Number stated above should be included in all correspondence.

SCOPING MEETING

A scoping meeting will be held on **Monday**, **December 16**, **2019**, **at 3:30 p.m.**, at 30 Muir Road, Martinez, California. At this meeting, interested agencies, organizations, and individuals may submit oral and written comments pertaining to environmental concerns related to the proposed project.

Page 3

SUPPORTING DOCUMENTS

The Development Plan application and supporting documents are available for review at the Department of Conservation & Development, Community Development Division. If you wish to obtain a copy of any documents related to this project, please contact me at (925) 674-7801 or Francisco. Avila@dcd.cccounty.us.

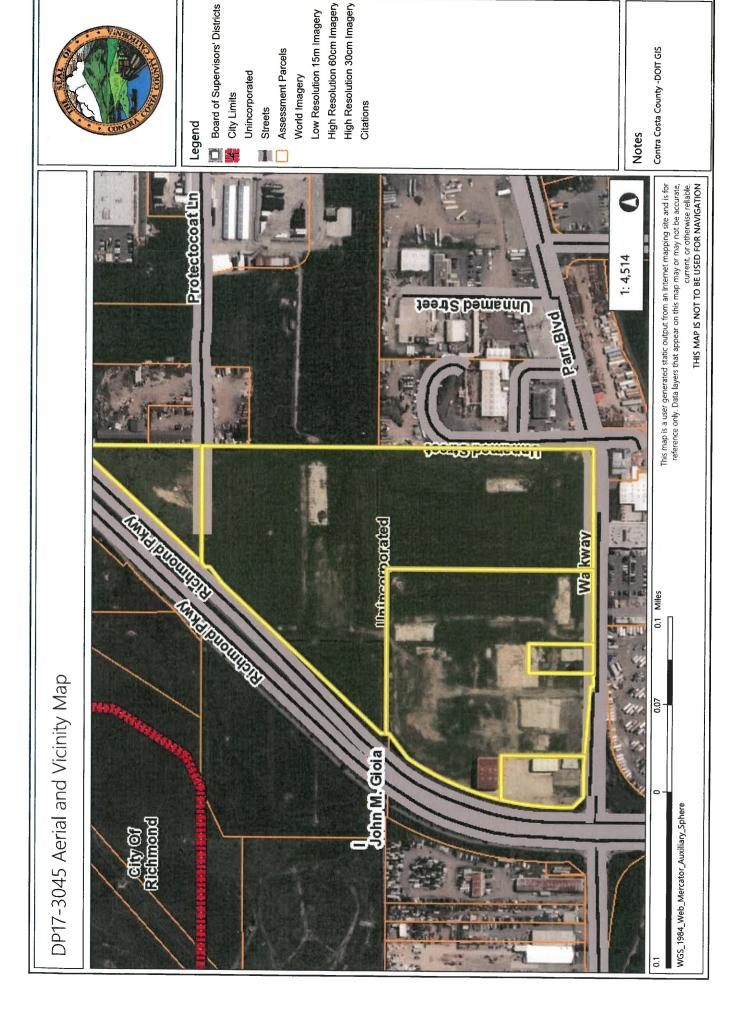
Signature:

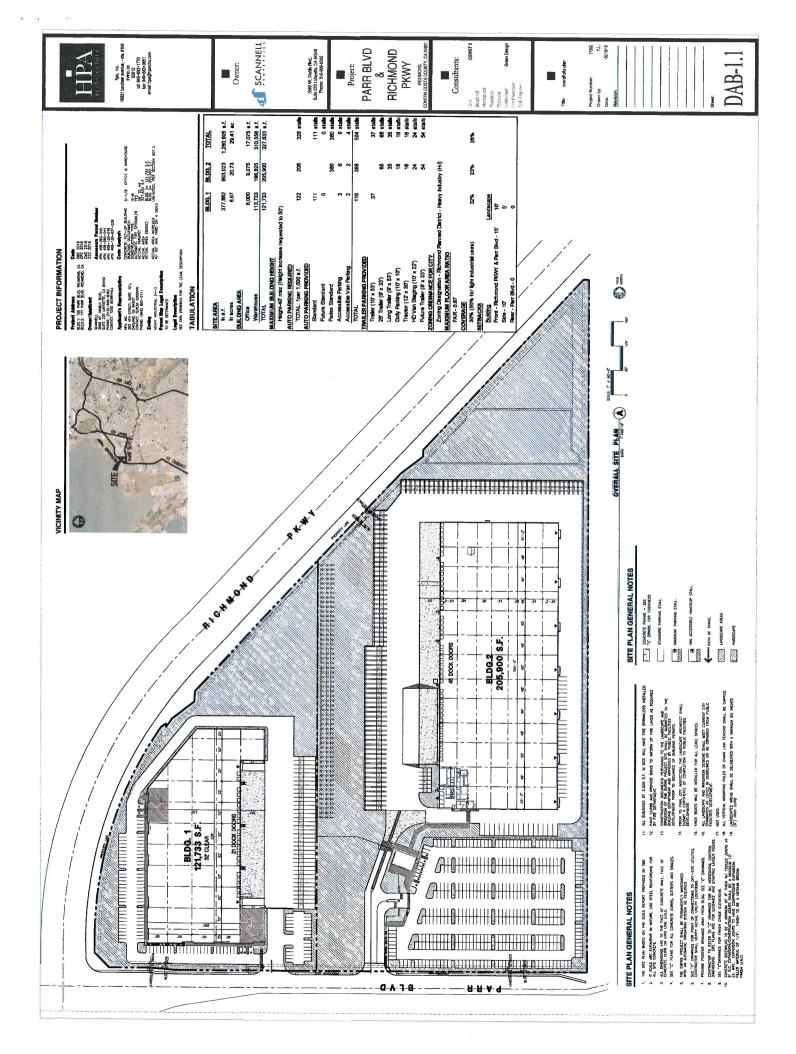
Francisco Avila, Senior Planner

Contra Costa County

Department of Conservation & Development

Att: Vicinity Map
Plans





Contra Costa County—Scannell Properties Project Draft EIR	
DIGIT EIN	
	A 2 Notice of Properties Comment Latters
	A.2 - Notice of Preparation Comment Letters





STATE OF CALIFORNIA Governor's Office of Planning and Research State Clearinghouse and Planning Unit



Director

Notice of Preparation

November 8, 2019

To:

Reviewing Agencies

Re:

Scannell Properties North Richmond Warehouse Project

SCH# 2019110186

Attached for your review and comment is the Notice of Preparation (NOP) for the Scannell Properties North Richmond Warehouse Project draft Environmental Impact Report (EIR).

Responsible agencies must transmit their comments on the scope and content of the NOP, focusing on specific information related to their own statutory responsibility, within 30 days of receipt of the NOP from the Lead Agency. This is a courtesy notice provided by the State Clearinghouse with a reminder for you to comment in a timely manner. We encourage other agencies to also respond to this notice and express their concerns early in the environmental review process.

Please direct your comments to:

Francisco Avila **Contra Costa County** 30 Muir Rd Martinez, CA 94553

with a copy to the State Clearinghouse in the Office of Planning and Research at state.clearinghouse@opr.ca.gov . Please refer to the SCH number noted above in all correspondence concerning this project on our website: https://ceqanet.opr.ca.gov/2019110186/2.

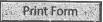
If you have any questions about the environmental document review process, please call the State Clearinghouse at (916) 445-0613.

Sincerely.

Scott Morgan

Director, State Clearinghouse

cc: Lead Agency



Notice of Completion & Environmental Document Transmittal

Mail to: State Clearinghouse, P.O. Box 3044, Sacramento, CA 95812-3044 (916) 445-0613 For Hand Delivery/Street Address: 1400 Tenth Street, Sacramento, CA 95814 Project Title: Scannell Properties North Richmond Warehouse Project Lead Agency: Department of Conservation and Development , UNVALUSTA Contact Person: Francisco Avila Mailing Address: 30 Muir Road Phone: 925-674-7801 City: Martinez County: Contra Costa Zip: 94553 Project Location: County: Contra Costa City/Nearest Community: North Richmond Cross Streets: Richmond Parkway and Parr Boulevard Zip Code: 94801 10.84"N / 122 ° 22 14.66" W Total Acres: 29.4 Longitude/Latitude (degrees, minutes and seconds): 37 Assessor's Parcel No.: 408-090-040 (reference APN) Section: -Twp.: -Range: -State Hwy #: I-80 and I-580 Within 2 Miles: Waterways: San Pablo Bay Airports: N/A Railways: Union Pacific Schools: Verde Elementary **Document Type:** CEQA: 🔀 NOP Draft EIR NEPA: NOI Joint Document Early Cons ☐ Supplement/Subsequent EIR EA Final Document Neg Dec (Prior SCH No.) Draft Office of Planning & Mit Neg Dec Other: **Local Action Type:** General Plan Update Specific Plan Rezone TATE CLEARINGH Annexation General Plan Amendment Master Plan Development General Plan Element Planned Unit Development ☐ Use Permit Coastal Permit ☐ Community Plan Site Plan ☐ Land Division (Subdivision, etc.) Other: Development Pia **Development Type:** Residential: Units Office: Sq.ft. Acres Employees_ Transportation: Type Commercial:Sq.ft. Acres **Employees** Mining: Mineral Industrial: Sq.ft. 327,207 Acres 7.5 Employees 100 Power: Type MW Educational: Waste Treatment: Type MGD Recreational: Hazardous Waste:Type ☐ Water Facilities: Type Project Issues Discussed in Document: ★ Aesthetic/Visual ☐ Fiscal Recreation/Parks Vegetation Agricultural Land Flood Plain/Flooding Schools/Universities Water Quality Forest Land/Fire Hazard ☐ Septic Systems ☐ Water Supply/Groundwater ★ Archeological/Historical ➤ Geologic/Seismic ☐ Sewer Capacity ☐ Wetland/Riparian ⊠ Biological Resources Soil Erosion/Compaction/Grading Minerals Growth Inducement Coastal Zone × Noise Solid Waste Land Use ■ Drainage/Absorption Population/Housing Balance ☐ Toxic/Hazardous ▼ Cumulative Effects Economic/Jobs Public Services/Facilities X Traffic/Circulation Other: Present Land Use/Zoning/General Plan Designation:

Vacant Land/North Richmond Planned Unit District/Heavy and Light Industrial

Project Description: (please use a separate page if necessary)

Attached.

SCH#201911018

Regional Water Quality Control Board (RWQCB) RWQCB 1 Cathleen Hudson North Coast Region (1) RWQCB 2 Environmental Document Coordinator San Francisco Bay Region (2) RWQCB 3 Central Coast Region (3) RWQCB 4 Teresa Rodgers Los Angeles Region (4) RWQCB 5S	Central Valley Kegion (5) RWQCB 5F Central Valley Region (5) Fresno Branch Office RWQCB 5R Central Valley Region (5) Redding Branch Office	Lahontan Neglon (6) Lahontan Region (6) Victorville Branch Office RWQCB 7 Colorado River Basin Region (7) RWQCB 8 Santa Ana Region (8) Can Diago Basion (9)	Other	Conservancy Last Updated 5/22/18
Caltrans, District 9 Gayle Rosander Caltrans, District 10 Tom Dumas Caltrans, District 11 Jacob Armstrong Caltrans, District 12 Maureen El Harake Air Resources Board Air Resources Board Jack Wursten Transportation Projects	Nesamani Kalandiyur Industrial/Energy Projects Mike Tollstrup California Department of Resources, Recycling & Recovery Kevin Taylor/Jeff Esquivel State Water Resources Control	Board Regional Programs Unit Division of Financial Assistance State Water Resources Control Board Cindy Forbes – Asst Deputy Division of Drinking Water State Water Resources Control Board Div. Drinking Water #	State Water Resources Control Board Student Intern, 401 Water Quality Certification Unit Division of Water Quality State Water Resouces Control Board Phil Crader Division of Water Rights	CEQA Tracking Center Department of Pesticide Regulation CEQA Coordinator
Native American Heritage Comm. Debbie Treadway Public Utilities Commission Supervisor Supervisor Supervisor Guangyu Wang Guangyu Wang Tahoe Regional Planning Agency (TRPA) Cal State Transportation Agency CalSTA	Caltrans - Division of Aeronautics Philip Crimmins Caltrans - Planning HQ LD-IGR Christian Bushong California Highway Patrol Suzann Ikeuchi	Office of Special Projects Dept. of Transportation Caltrans, District 1 Rex Jackman Caltrans, District 2 Marcelino Gonzalez Caltrans, District 3 Susan Zanchi	Caltrans, District 4 Patricia Maurice Caltrans, District 5 Larry Newland Caltrans, District 6 Michael Navarro Caltrans, District 7 Dianna Watson	Caltrans, District 8 Mark Roberts
Fish & Wildlife Region 4 Julie Vance Fish & Wildlife Region 5 Leslie Newton-Reed Habitat Conservation Program Fish & Wildlife Region 6 Tiffany Ellis Habitat Conservation Program Fish & Wildlife Region 6 I/M Heidi Calvert Inyo/Mono, Habitat Conservation Program Dept. of Fish & Wildlife M William Paznokas Marine Region	Other Departments California Department of Education Lesley Taylor OES (Office of Emergency Services) Monique Wilber	Food & Agriculture Sandra Schubert Dept. of Food and Agriculture Dept. of General Services Cathy Buck Environmental Services Section Housing & Comm. Dev. CEQA Coordinator	Housing Policy Division Independent Commissions, Boards Commission Erik Vink Delta Stewardship Council	California Energy Commission Eric Knight
Ces Agency ources Agency ell Gayou Dept. of Boating & Waterways Denise Peterson California Coastal Commission Allyson Hitt Colorado River Board Elsa Contreras Dept. of Conservation Crina Chan Cal Fire Dan Foster	Central Valley Flood Protection Board James Herota Office of Historic Preservation Ron Parsons t of Parks & Recreation ironmental Stewardship	S.F. Bay Conservation & Dev't. Comm. Steve Goldbeck Dept. of Water Resources Resources Agency Nadell Gayou h and Wildlife Depart of Fish & Wildlife	Scott Flint Environmental Services Division Fish & Wildlife Region 1 Curt Babcock Fish & Wildlife Region 1E Laurie Harnsberger Fish & Wildlife Region 2	Jerr Drongesen Fish & Wildlife Region 3 Craig Weightman

Francisco Avila

From:

Jamar Stamps

Sent:

Monday, December 09, 2019 4:57 PM

To:

Francisco Avila

Subject:

FW: Centerpoint NOP - transportation comments

Attachments:

Centerpoint_NOP_DCD transportation comments.pdf

Francisco,

Comments on the Centerpoint NOP can also apply to the Scannell NOP (except the project specific information). Given that and considering the consultant (Fehr & Peers) is the same for both projects I don't plan to prepare a separate comment memo for the Scannell NOP unless otherwise instructed.

Thank you,

Jamar I. Stamps, AICP
Senior Planner
Contra Costa County
Department of Conservation & Development
Transportation Planning Section
30 Muir Rd., 2nd Floor
Martinez, CA. 94553-4601
(925) 674-7832
(925) 674-7258 FAX

What should Contra Costa County be and look like in 20 years? Check out EnvisionContraCosta2040.org and let us know!



From: Colin Piethe <Colin.Piethe@dcd.cccounty.us>

Sent: Monday, December 02, 2019 4:23 PM

To: Francisco Avila < Francisco. Avila@dcd.cccounty.us>

Cc: John Cunningham < John. Cunningham@dcd.cccounty.us>; Maureen Toms < Maureen. Toms@dcd.cccounty.us>; Jamar

Stamps < Jamar. Stamps@dcd.cccounty.us>

Subject: Centerpoint NOP - transportation comments

Hi Francisco,

Please see the attached comments from the transportation section for the Centerpoint NOP. Initial comments on the project from 2018 are included for reference.

Thank you,

Colin Piethe



CONTRA COSTA COUNTY **DEPARTMENT OF CONSERVATION & DEVELOPMENT**

30 Muir Road – 2nd Floor Martinez, CA 94553-1229

Telephone:

(925) 674-7832

Fax: (925) 674-7250

TO:

Francisco Avila, Senior Planner, Current Planning Section

FROM:

Colin Piethe, Planner, Transportation Planning Section

DATE:

December 2, 2019

SUBJECT:

Centerpoint North Richmond Warehouse Project

Notice of Preparation ("NOP")

APN: 409-300-037

County File: DP18-3007

This memo serves as the Department of Conservation and Development – Transportation Planning Section comments on the subject project. Thank you for the opportunity to comment on this Notice of Preparation. Please note previous comments from the Transportation Planning Section (May 8, 2018) are attached to this memo for reference.

1. Trip Generation and Transportation Demand Management

Fehr and Peers produced a traffic analysis assumptions memorandum that begins to estimate the potential number of trips that this project will generate. Fehr and Peers note that the tenants have not been chosen, making it difficult to choose the appropriate trip generation rate and land use category for the project, but they recommend using Scenario 1B, "High-Cube Transload and Short Term Storage Warehouse." The project under this scenario will generate 130 AM Peak Hour Trips and 159 PM Peak Hour trips. Therefore, per County General Plan Growth Management Element a traffic impact analysis is required prepared in according to the Contra Costa Transportation Authority's ("CCTA") Technical Procedures.

Additionally, the project will be required to comply with County Ordinance Code Chapter 82-32 - Transportation Demand Management ("TDM"). The applicant must provide TDM strategies that reduce single-occupant vehicle trips generated by this project (e.g. allow employees to work from home, comply with the Bay Area Commuter Benefit Program, providing transit passes, parking cash-out, electric vehicle and carpool-only parking spots, shuttle service, and/or monetary or other incentives to choose these modes over driving alone). TDM compliance will be a condition of project approval and County staff may recommend more specific mitigations once the Environmental Impact Report is released for this project.

Lastly, under Senate Bill ("SB") 743, The California Office of Planning and Research will require by July 2020 that transportation impacts are no longer measured by delay under the California Environmental Quality Act ("CEQA"), but by the amount of vehicle miles traveled ("VMT") that they generate. Given this shift towards policies that discourage high VMT-generating projects, implementing TDM strategies for employees will help achieve state, regional and local goals toward reducing VMT and greenhouse gas emissions.

2. Local and state transportation policies and studies

Action #25 of the West County Action Plan for Routes of Regional Significance aims to "... discourage non-local heavy truck traffic..." in West County.

The North Richmond Truck Route Study (2007) examined the feasibility of alternative truck routes to reduce truck traffic in the residential area of North Richmond and near Verde Elementary School. During outreach for the study, community members supported solutions to these issues, and voiced concerns about diesel emissions from big rig trucks and traffic safety issues of trucks operating near schools and residential areas.

Given local policies regarding truck traffic, public health and safety concerns voiced by the community of North Richmond, the applicant should provide substantial measures for trucks to use alternate routes to local streets (including physical improvements to the project's ingress/ingress points to encourage the use of specific routes). An existing preferred route is to take Richmond Parkway to Parr Boulevard to Fred Jackson Way to access the project site.

3. Parking

The project must comply with County Ordinance Code Chapter 82-16 – Off-street Parking. The current number of proposed parking spaces (704) exceeds the amount required by County Ordinance Code Section 82-16.406 – Off-street Parking (1 space per thousand square feet of gross floor area; 556 spaces for 555,537 sq ft.). Given the County's policies to reduce GHG emissions (General Plan Goal 5-L and Policy 5-24), staff encourages the applicant reduce the number of parking spaces to, or below, the amount required; particularly auto parking spaces. In addition to off-street parking, the future site plans must demonstrate compliance with the landscaping and bicycle parking provisions of the aforementioned Code chapter.

Additionally, the project must comply with County Code Chapter 74-4.006(j) – Electric Vehicle ("EV") Charging. Future site plans must clearly indicate location total number of these facilities.

4. Informational VMT Analysis

Per Fehr & Peers' staff traffic analysis assumptions memorandum, we also recommend that the applicant conduct an informational analysis of the amount of VMT that this project will generate.

5. Proposed "off-site roadway/pedestrian improvements" and Complete Streets

Please provide more information regarding these improvements. Per the County's Complete Street Policy, the applicant should provide adequate pedestrian infrastructure, bike lanes, and other roadway design treatments around the project site, and at off-site locations if deemed appropriate. In particular, the applicant should prioritize bicycle and pedestrian safety and mobility at all

vehicle entry points. The applicant should coordinate with Contra Costa County Conservation and Development, and Public Works staff to implement streetscape recommendations

6. "Removal of 8 Trees"

Please clarify where these trees are located. Street trees provide shading and traffic calming benefits, and staff encourages the applicant to replace any street trees removed as part of this project.

7. Impact Criteria

Despite having "historically been used to evaluate impacts in the North Richmond area," the following proposed CEQA threshold should provide a reference given it is not an adopted County standard: "...increasing the average control delay at the intersection by more than 5.0 seconds."

If you have any questions, please call me at 925-674-7755 or email at colin.piethe@dcd.cccounty.us.

cc: Maureen Toms, DCD John Cunningham, DCD



CONTRA COSTA COUNTY DEPARTMENT OF CONSERVATION & DEVELOPMENT

30 Muir Road – 2nd Floor Martinez, CA 94553-1229

Telephone:

(925) 674-7209

Fax: (925) 674-7250

TO:

Francisco Avila, Senior Planner

FROM:

John Cunningham, Principal Planner

DATE:

May 8, 2018

SUBJECT:

Traffic Impact Review: #DP18-3007 (506 Brookside)

This memo provides comments on the subject project from the Transportation Planning Section. Please let me know if you have any questions.

- 1. Consistent with 1) the West County Action Plan [Action #25 "...discourage non-local heavy truck traffic...], 2) the goals/intent of the North Richmond Truck Route Study, and 3) approach taken with the Panattoni project, in order to direct traffic away from the residential area and Verde Elemenatary, the applicant should provide more substantial measures to compel trucks accessing the project site to use Richmond Parkway: Parr Boulevard: Fred Jackson Way. Some measure are proposed, restricted driveway movements (similar to Panattoni) are not included however.
- 2. With the latest version of the Contra Costa Transportation Authority's (CCTA's) adopted travel demand model, the entire County was analyzed at full General Plan buildout. That said, any development consistent with the applicable General Plan is considered grandfathered in terms of traffic impacts. The traffic consultant should confer with CCTA staff to determine how best to characterize the status in the traffic study.
- 3. Page 2 ES: The study should clarify what is meant in the following bullet point, "Buildout as defined by ABAG....as the in-process traffic volumes". Is this establishing that the CCTA model reflects the ABAG inputs or were ABAG numbers directly sourced in order to generate volumes? Typically, the CCTA model numbers would be used. If some other inputs are used the study should clarify if those numbers result in higher or lower volumes than native CCTA data.
- 4. The traffic study should reference the latest version¹ of the CCTA Bicycle Pedestrian Plan in identifying planned and existing facilities. Both the 2009 and Draft 2018 Plan include facilities adjacent to the project. This is in conflict with the Recommendations and Bicycle Access and Parking sections, "Since these roadways lack existing and planned bicycle facilities..." The applicant should work with Public Works to ensure appropriate right of way is set aside for future improvements and explore opportunities to implement planned

¹ http://keepcontracostamoving.net/documents/

facilities.

- 5. Page 14: Transit Facilities: The consultant should clarify this statement, "BART is an Amtrak train that services the East Bay, San Mateo County and San Francisco.".
- 6. Where project volumes worsen existing violations but it is determined that the impact is less than significant; the study should identify what the threshold is to make that determination.
- 7. Please provide me with the responses provided to Carol Huang (San Pablo), and another other interested jurisdiction, regarding the City's input on the subject application.
- c: Warren Lai, Public Works Mary Halle, Public Works



Brian M. Balbas, Director
Deputy Directors
Mike Carlson
Stephen Kowalewski
Carrie Ricci
Joe Yee

Memo

March 7, 2018

TO:

Francisco Avila, Senior Planner, Department of Conservation and Development

FROM:

Jocelyn A. Bolibol LaRocque, Senior Civil Engineer, Engineering Services Division

By: Larry Gossett, Consulting Engineer, Engineering Services Division

SUBJECT:

PERMIT DP18-3007

30-DAY COMMENTS - INCOMPLETE

(Centerpoint/Brookside Dr. & Fred Jackson Way/N. Richmond/409-300-037 et al)

FILE:

DP18-3007

We have reviewed the application for development permit DP18-3007 received by your office on February 5, 2018 and submit the following comments:

Background

The applicant requests approval of a development plan to construct three warehouse buildings totaling 552,646 square feet on 19 parcels totaling 31.5 acres in the North Richmond area. The property is located at the southeast corner of Brookside Drive and Fred Jackson Way.

There are a few existing buildings located in the northeast portion of the property, but the site is predominantly vacant. All existing buildings will be removed.

Traffic and Circulation

This project proposes three driveways onto Brookside Dive and three onto Fred Jackson Way. Of these, two of the Brookside and one of the Fred Jackson driveways would be considered major truck access points.

The major driveway on Fred Jackson Way should be located further south to align with the intersection of Pittsburg Avenue, the major connector to Richmond Parkway.

Much concern has been expressed in the community with regards to cut-through truck traffic in residential neighborhoods in the Richmond area. The applicant will likely need to construct offsite truck traffic calming improvements as identified within the August 24, 2016, Preliminary Truck Traffic Calming Assessment for the North Richmond Neighborhood on one of the key corridors and/or those identified in the Traffic Impact Analysis. The driveways should be designed for ease of ingress from southbound Fred Jackson Way and to restrict left-turn egress

Francisco Avila March 7, 2018 Page 2 of 4

from the project site. And as stated above, a major driveway should be aligned with Pittsburg Avenue. There are studies underway and proposals to promote designated truck routes and discourage (or prohibit) truck use of residential streets. These mitigation measures will be further identified as the project moves through the environmental review process.

More detailed comments will be forthcoming from our Transportation Engineering Division under separate cover.

Overhead Utilities

There are existing overhead utilities along both Brookside drive and Fred Jackson Way. These will be required to be undergrounded as part of the construction of frontage improvements along the site.

Drainage

Division 914 of the County Ordinance Code requires that all storm water entering and/or originating on this property to be collected and conveyed, without diversion and within an adequate storm drainage system, to an adequate natural watercourse having a definable bed and banks or to an existing adequate public storm drainage system which conveys the storm water to an adequate natural watercourse.

The subject property is within Drainage Area 19A. The adopted drainage plan for this area indicates the majority of the site drains northerly via 'Line B" to San Pablo Creek. The remainder drains southerly via "Line A" to Wildcat Creek. It appears the north/south portions of both Lines A and B have been constructed within Fred Jackson Way, but their adequacy will need to be verified based on current and future land use projections.

The east/west reaches of these storm drains have not been constructed. Their proposed alignment abuts the subject property; Line B along Brookside Drive and Line A along the south property line. Construction of these drainage facilities would be required in conjunction with this project.

A Preliminary Hydrology and Hydraulics Report was included as part of this submittal, but it did not address the adequacy of existing downstream facilities. It merely determined the difference in the runoff from the project site for pre and post-project conditions and the required storage volume necessary to detain the additional runoff for mitigation purposes. The intent was to store the additional runoff within the C3 facilities, but no volume/capacity calculations for said facilities was included.

Stormwater Management and Discharge Control Ordinance

A Stormwater Control Plan (SWCP) is required for applications that will create and/or redevelop impervious surface area exceeding 10,000 square feet in compliance with the County's Stormwater Management and Discharge Control Ordinance (§1014) and the County's Municipal

Francisco Avila March 7, 2018 Page 3 of 4

Separate Storm Sewer System (MS4) National Pollutant Discharge Elimination System (NPDES) Permit.

A Preliminary Stormwater Control Plan was submitted with the application, but there are several inconsistencies that need to be addressed:

- The initial "Table 1" appears to be a summary of both the on-site and frontage improvements. There is a pervious/impervious area summary table on the back side of Table 1, but the numbers do not correlate with those in Table 1 itself.
- Table 1 states that HMP compliance is not applicable. , whereas the text in the fourth paragraph of the Executive Summary correctly states that it is.
- The IMP sizing calculations are for treatment only. Volume and outlet orifice sizes for hydromodification are not shown.

Provision C.10, Trash Load Reduction, of the County's NPDES permits requires control of trash in local waterways. To prevent or remove trash loads from municipal storm drain systems, trash capture devices shall be installed in catch basins (excludes those located within a bioretention/stormwater treatment facility). Devices must meet the County's NPDES permits and approved by Public Works Department. Location must be approved by Public Works Department.

Floodplain Management

The project does not lie within the 100-year flood boundary as designated on the Federal Emergency Flood Rate Maps.

Annexation to a Lighting District

The subject parcel is **not** annexed into the lighting district. The applicant will be required, as a condition of approval, to annex into the Community Facilities District (CFD) 2010-1 formed for the Countywide Street Light Financing.

Area of Benefit Fee

The applicant will need to comply with the requirements of the Bridge/Thoroughfare Fee Ordinance for the North Richmond, West Contra Costa Transportation Advisory Committee (WCCTAC) Transit/Pedestrian and WCCTAC Bridges/Roads Areas of Benefit, as adopted by the Board of Supervisors. These fees shall be paid prior to issuance of building permits. Eligible construction costs for improvements relative to projects that comprise the basis for these fees may be credited against the applicable fee.

Drainage Area Fee

The applicant will be required to comply with the drainage fee requirements for Drainage Area 19A as adopted by the Board of Supervisors. Eligible construction costs for improvements relative to projects that comprise the basis for these fees may be credited against the applicable fee.

Francisco Avila March 7, 2018 Page 4 of 4

The submitted application should be considered incomplete. Before accepting the application as complete, the following concerns should be addressed:

- Provide adequate information on existing property information, rights of way, easements, etc. which may affect the design
- Provide adequate information on existing major road improvements (street layout, dimensions, typical street sections, etc.) which may affect the design
- Provide adequate information on the existing and proposed on and off-site drainage improvements (layout, easements, access) which may affect the design.
- Provide adequate preliminary SWCP.
- Any exceptions requested from County Ordinance Code Standards must be requested by the applicant in conjunction with the application submittal in accordance with Chapter 92-6 of the County Ordinance Code.

JL:LG:ss \PW-DATA\grpdata\engsvc\Land Dev\DP\DP 18-3007\Application\DP18-3007 30-day comments.docx

CC: W. Lai, Engineering Services
T. Rei, Flood Control
M. Halle, Transportation Engineering
M. Sen Transportation Engineering
William Lu, (Applicant/Owner)
C/o Centerpoint Properties, 725 S. Figueroa St., Ste 3005, Los Angeles, CA 90017



Brian M. Balbas, Director
Deputy Directors
Stephen Kowalewski, Chief
Mike Carlson
Carrie Ricci
Joe Yee

Memo

March 29, 2018

TO:

Larry Gossett, Engineering Services

FROM:

Jason Yee, Transportation Engineering

SUBJECT:

Review of Revised Traffic Impact Analysis, 506 Brookside Drive

MESSAGE: Transportation and Traffic Engineering Staff have reviewed the Draft Traffic Impact Analysis (TIA) for the proposed Industrial Use development at 506 Brookside Drive, Richmond.

General Comments

- 1. Contra Costa County has an active project entitled Fred Jackson Way First Mile/Last Mile, which is scheduled for construction in 2021 and extends adjacent to 506 Brookside Drive. The timing of these two efforts may provide opportunities for a collaborative approach to pedestrian and bicycle infrastructure, as well as clean water features. We recommend a meeting between Public Works staff and the developers to identify partnership opportunities.
- 2. The community has expressed interest in using Da Villa, south of the proposed development, to access the school. The school can currently be accessed only through Giaramita Street, and Da Villa would allow for a secondary access route. The applicant should coordinate with the County to assure the site plan is compatible with this potential future widening to public road standards.
- 3. As an advisory comment, staff would like to make the applicant aware of the traffic mitigation fee programs that apply to properties in the North Richmond area. The North Richmond Area of Benefit (AOB) and West Contra Costa Transportation Advisory Committee (WCCTAC) fees will apply to this development.

Traffic Impact Analysis

- 1. Include the intersection of Goodrick Avenue and Parr Boulevard in the traffic impact analysis.
- 2. On page 3, "On-Site Circulation/Site-Access Operations", it is stated that there are two proposed driveways along Fred Jackson Way. The development plan set shows three driveways on Fred Jackson Way.

- On page 4, "Recommendations", the third bullet recommends adjustment of signal timing at the intersection of Fred Jackson Way at Parr Boulevard. This intersection is controlled by a Three-way Stop. Please clarify if the analysis suggests that this intersection should be signalized.
- 4. On page 4, "Recommendations", the sixth bullet recommends narrowing the intersection of Pittsburg Street and Fred Jackson Way with bollards to prevent large trucks from turning right from Pittsburg Avenue onto Fred Jackson Way. Bollards can easily be damaged by large trucks, creating a maintenance issue. Consider installing a bulb-out, pork-chop island, or other channelization method and signage restricting trucks on southbound Fred Jackson Way. Install a Truck Route sign with a left arrow on Fred Jackson Way facing Pittsburg Street to direct trucks to the proper turning direction.
- 5. On page 7, "15. Rumrill Boulevard/Brookside Drive (Contra Costa County)" resides within the jurisdiction of the City of San Pablo.
- 6. On pages 23 through 28, the trip distribution patterns are included. Clarify the trip distribution patterns as described in the comments below:
 - i. On pages 23-24 the trip distribution pattern due to the traffic generated by the development is provided. However, Figures 7 and Figures 8 show different trip distribution patterns. Figure 8 is labelled as the Projected Truck Trip Distribution Pattern. The percentages on Figure 8 follow the distribution percentages described in pages 23-24, which are not specified specifically truck trip distributions.
 - ii. On page 24, the trip distribution pattern states that 15 percent of the traffic generated by the development is projected to travel west towards Richmond Parkway. However, on Figure 8, the traffic distribution is shown to travel east.
- 7. Consider sending the draft TIA to the City of San Pablo to collaborate on the analysis prior to public review.
- 8. On page 36, Intersection 16 is labelled as "Richmond Parkway/Brookside Drive," when the intersection should be "Richmond Parkway/Hilltop Drive."
- 9. The analysis identifies an increase of 294 daily truck trips and recommends a truck calming measure. However, the analysis does not identify this as a traffic impact. It is recommended that the document identify the truck traffic impacts and propose a mitigation method with truck traffic calming measure.

10. An additional 12.7 second delay is introduced in the northbound direction at Richmond Parkway/Pittsburg Avenue during the P.M. hours, due to the traffic impacts from the proposed project. The delay can be observed between the Cumulative (Year 2040) No Project and Cumulative (Year 2040) Plus Project scenarios in the appendices. Provide a scenario in the traffic model for the Cumulative (Year 2040) Plus Project Total Traffic Level Post-Mitigation, to demonstrate the effects of the revision to the signal timing at Richmond Parkway/Pittsburg Avenue and the surrounding intersections.

Plan Set Comments

- On Fred Jackson Way, consolidate the three southernmost driveways into a single driveway aligned with Pittsburg Avenue. This alignment will improve circulation along Fred Jackson Way. With this new configuration, the consultant should determine if a 2-way stop or all-way stop is warranted at Pittsburg Avenue and Fred Jackson Way.
- 2. Remove the two driveways located at the northeast corner of the development, or relocate them further away from the intersection of Fred Jackson Way and Brookside Drive. The relocation of the two driveways away from the intersection will reduce conflicts near the All-Way Stop intersection. The proposed driveway locations should align with driveway access across Brookside Drive.
- 3. Staff recommends that the applicant designate the specific on-site circulation for passenger vehicles, trucks, and/or loading/unloading purposes. This is to address the increase in truck trips generated by the proposed development and how the site plan will facilitate truck movements on/off the Richmond Parkway and discourage truck trips through residential streets.
- 4. Include pedestrian improvements along the development frontages on Fred Jackson Way and Brookside Drive.
- 5. We would like to confirm that DCD staff is leading efforts to address best management practices in the site design related to air quality.
- The applicant has identified a stormwater treatment facility in the public right-of-way.
 If this is to be allowed, a funding mechanism should be established for landscape maintenance.

Please contact me if you have any questions, or need additional information.

MH:JY;sr G:\transeng\EIR\North Richmond\:506 Brookside Dr\TIA March 2018.docx C: J Fahv. TE

J. Fahy, TE M. Halle, TE M. Sen, TE N. Wein, TE



T 510.836.4200 E 510.836.4205

1939 Harrison Street, Ste. 150 Oakland, CA 94612 www.lozeaudrury.com michael@lozeaudrury.com

Via Email and U.S. Mail

November 22, 2019

Francisco Avila
Contra Costa County
Department of Conservation and Development
30 Muir Road
Martinez, CA 94553

Francisco.Avila@dcd.cccounty.us

John Kopchik, Director
Contra Costa County
Dept. of Conservation and Development
30 Muir Road
Martinez, CA 94553
John.Kopchik@dcd.cccounty.us

County Clerk 555 Escobar Street Martinez, CA 94553

Re: CEQA and Land Use Notice Request for the Project known as Scannell Properties
North Richmond

Dear Mr. Avila, Mr. Kopchik, and County Clerk:

I am writing on behalf of the Laborers International Union of North America, Local Union 324 and its members living in Contra Costa County ("LiUNA"), regarding the project known as Scannell Properties North Richmond, including all actions related or referring to the construction of two warehouse buildings totaling 327,207 square feet located at 81, 55 and 177 Parr Boulevard, APN: 408-090-1040 in the County of Contra Costa ("Project").

We hereby request that Contra Costa County ("County") send by electronic mail, if possible or U.S. Mail to our firm at the address below notice of any and all actions or hearings related to activities undertaken, authorized, approved, permitted, licensed, or certified by the County and any of its subdivisions, and/or supported, in whole or in part, through contracts, grants, subsidies, loans or other forms of assistance from the County, including, but not limited to the following:

- Notice of any public hearing in connection with projects as required by California Planning and Zoning Law pursuant to Government Code Section 65091.
- Any and all notices prepared pursuant to the California Environmental Quality Act ("CEQA"), including, but not limited to:
 - Notices of any public hearing held pursuant to CEQA.
 - Notices of determination that an Environmental Impact Report ("EIR") or supplemental EIR is required for the project, prepared pursuant to Public Resources Code Section 21080.4.
 - Notices of any scoping meeting held pursuant to Public Resources Code Section 21083.9.
 - Notices of preparation of an EIR or a negative declaration for the project, prepared pursuant to Public Resources Code Section 21092.
 - Notices of availability of an EIR or a negative declaration for the project, prepared pursuant to Public Resources Code Section 21152 and Section 15087 of Title 14 of the California Code of Regulations.

November 22, 2019 CEQA and Land Use Notice Request for the Project known as Scannell Properties North Richmond Page 2 of 2

- Notices of approval and/or determination to carry out the project, prepared pursuant to Public Resources Code Section 21152 or any other provision of law.
- Notices of approval or certification of any EIR or negative declaration, prepared pursuant to Public Resources Code Section 21152 or any other provision of law.
- Notices of determination that the project is exempt from CEQA, prepared pursuant to Public Resources Code section 21152 or any other provision of law.
- Notice of any Final EIR prepared pursuant to CEQA.
- Notice of determination, prepared pursuant to Public Resources Code Section 21108 or Section 21152.

Please note that we are requesting notices of CEQA actions and notices of any public hearings to be held under any provision of Title 7 of the California Government Code governing California Planning and Zoning Law. This request is filed pursuant to Public Resources Code Sections 21092.2 and 21167(f), and Government Code Section 65092, which requires agencies to mail such notices to any person who has filed a written request for them with the clerk of the agency's governing body.

In addition, we request that the County send to us via email or U.S. Mail a copy of all Planning Commission, and Board of Supervisors meeting and/or hearing agendas.

Please send notice by electronic mail, if possible or U.S. Mail to:

Michael Lozeau Hannah Hughes Komal Toor Lozeau Drury LLP 1939 Harrison Street, Suite 150 Oakland, California 94612 510 836-4200 michael@lozeaudrury.com hannah@lozeaudrury.com komal@lozeaudrury.com

Please call if you have any questions. Thank you for your attention to this matter.

Sincerely,

Hannah Hughes Legal Assistant

and 2 Higher

Lozeau | Drury LLP



BAY AREA
AIR QUALITY

MANAGEMENT

DISTRICT

ALAMEDA COUNTY
John J. Bauters
Pauline Russo Cutter
Scott Haggerty
Nate Miley

CONTRA COSTA COUNTY
John Gioia
David Hudson
Karen Mitchoff
Mark Ross

MARIN COUNTY
Katie Rice
(Chair)

NAPA COUNTY Brad Wagenknecht

SAN FRANCISCO COUNTY Gordon Mar Shamann Walton Tyrone Jue (SF Mayor's Appointee)

SAN MATEO COUNTY
David J. Canepa
Carole Groom
Davina Hurt

SANTA CLARA COUNTY Margaret Abe-Koga Cindy Chavez (Secretary) Liz Kniss Rod G. Sinks (Vice Chair)

SOLANO COUNTY
James Spering
Lori Wilson

SONOMA COUNTY
Teresa Barrett
Shirlee Zane

Jack P. Broadbent EXECUTIVE OFFICER/APCO

Connect with the Bay Area Air District:



December 9, 2019

Francisco Avila, Senior Planner
Contra Costa County
Department of Conservation & Development
Community Development Division
30 Muir Road
Martinez, CA 94553

RE: Scannell Properties, LLC North Richmond Warehouse Project – Notice of Preparation for a Draft Environmental Impact Report (County File Number: DP17-3045)

Dear Mr. Avila,

Bay Area Air Quality Management District (Air District) staff has reviewed the Notice of Preparation (NOP) of a Draft Environmental Impact Report (DEIR) for the CenterPoint North Richmond Warehouse Project (Project). The Project proposes to develop two tilt-up warehouse buildings totaling 327,207 square feet, 608 auto parking spaces and 194 trailer parking spaces, and grading of approximately 31,900 cubic yards.

The Richmond-San Pablo community is disproportionately impacted by air pollution. We have identified Richmond-San Pablo as a priority community through our Community Air Risk Evaluation (CARE) program and, more recently, through our Community Health Protection Program. The Air District has worked for many years to improve air quality and health in Richmond, and these efforts continue today as we currently work with community partners to develop a Richmond-San Pablo Area Community Air Monitoring Plan. Accordingly, increased emissions in Richmond-San Pablo would be concerning.

Air District staff recommends the EIR include the following information and analysis:

 As identified by the Air District's CARE program and our Community Health Protection Program, the Richmond-San Pablo community is currently cumulatively impacted with air pollution, which makes additional air pollution a potentially significant localized impact. We recommend that the EIR use a very conservative significance threshold to evaluate impacts and mitigation requirements for this Project.

- The GHG impact analysis should include an evaluation of the Project's consistency with the most recent draft of the AB 32 Scoping Plan by the California Air Resources Board and with the State's 2030 and 2050 climate goals. The Air District's current recommended GHG thresholds in our CEQA Guidelines are based on the State's 2020 GHG targets, which are now superseded by the 2030 GHG targets established in SB 32. The EIR should demonstrate how the Project will be consistent with the Scoping Plan.
- The EIR should estimate and evaluate the potential health risk to existing and future sensitive populations near the Project area from toxic air contaminants (TAC) and fine particulate matter (PM_{2.5}) as a result of the Project's construction and operation. Air District staff recommends that the EIR evaluate potential cumulative health risk impacts of TAC and PM_{2.5} emissions on sensitive receptors near the Project area.
- The EIR should evaluate all feasible measures, both onsite and offsite, to minimize air
 quality and GHG impacts. The EIR should prioritize onsite mitigation measures, followed by
 offsite mitigation measures, within the Project area. Examples of potential emission
 reduction measures that should be evaluated and considered include, but are not limited to:
 - Require or incentivize zero emission trucks for facility operations to the greatest degree feasible
 - Prohibit or minimize the use of diesel fuel, consistent with the Air District's Diesel Free
 By '33 initiative (http://dieselfree33.baaqmd.gov/)
 - Require construction vehicles to operate with the Tier 4 or the highest tier engines commercially available
 - Prohibit trucks from idling for more than two minutes or prohibit idling altogether
 - Implement a program that incentivizes construction workers and building tenants to carpool, use EVs, or use public transit to commute to and from the site. The program may include the following features, as feasible:
 - a. Provide a shuttle service to and from BART,
 - b. Provide preferential parking to carpool vehicles, vanpool vehicles, and EVs,
 - Schedule work shifts to be compatible with the schedules of local transit services;
 - Install electric vehicle charging infrastructure
 - Install electric connections for transportation refrigeration units
 - Require electric forklifts and install associated charging stations
 - Install outdoor electrical receptacles for charging or powering of electric landscape equipment

- The EIR should evaluate the Project's consistency with the Air District's 2017 Clean Air Plan (2017 CAP). The EIR should discuss 2017 CAP measures relevant to the Project and show the Project's consistency with the measures. The 2017 CAP can be found on the Air District's website: http://www.baaqmd.gov/plans-and-climate/air-quality-plans/current-plans.
- The Air District's CEQA website contains several tools and resources to assist lead agencies
 in analyzing air quality and GHG impacts. These tools include guidance on quantifying local
 emissions and exposure impacts. The tools can be found on the Air District's website:
 http://www.baaqmd.gov/plans-and-climate/california-environmental-quality-act-ceqa/ceqa-tools.
- Certain aspects of the Project may require a permit from the Air District (for example, back-up diesel generators). Please contact Barry Young, Senior Advanced Projects Advisor, at (415) 749-4721 or byoung@baaqmd.gov to discuss permit requirements. Any applicable permit requirements should be discussed in the EIR.

We encourage the City to contact Air District staff with any questions and/or to request assistant during the environmental review process. If you have any questions regarding these comments, or would like to schedule a meeting, please contact Areana Flores, Environmental Planner, at (415) 749-4616, or aflores@baaqmd.gov.

Sincerely,

Henry Hilken

Director of Planning and Climate Protection

cc: BAAQMD Director John Gioia BAAQMD Director David Hudson BAAQMD Director Karen Mitchoff BAAQMD Director Mark Ross



November 19, 2019

Contra Costa County
Department of Conservation & Development
Community Development Division
30 Muir Road
Martinez, CA 94553
Attention: Francisco Avila

Re: Scannell Properties, LLC North Richmond Warehouses NOP and Scoping; DP17-3045

Dear Mr. Avila,

Thank you for the opportunity to express the position of the Contra Costa Mosquito & Vector Control District (the District) regarding the proposed scope and content of the Environmental Impact Report for the Scannell Properties, LLC North Richmond Warehouses located in unincorporated North Richmond.

As a bit of background, the District is tasked with reducing the risk of diseases spread through vectors in Contra Costa County by controlling them in a responsible, environmentally-conscious manner. A "vector" means any animal capable of transmitting the causative agent of human disease or capable of producing human discomfort or injury, including, but not limited to, mosquitoes, flies, mites, ticks, other arthropods, and rodents and other vertebrates. Under the California Health and Safety Code, property owners retain the responsibility to ensure that the structure(s), device(s), other project elements, and all additional facets of their property do not produce or harbor vectors or otherwise create a nuisance. Owners are required to take measures to abate any nuisance caused by activities undertaken and/or by the structure(s), device(s), or other feature(s) of their property. Failure by the owner to adequately address a nuisance may lead to abatement by the Contra Costa Mosquito & Vector Control District and civil penalties up to \$1,000 per day pursuant to California Health and Safety Code §2060-2067.

Potential impacts to human health by disease vectors is not properly addressed under CEQA—an oversight that has created problems for mosquito abatement and vector control agencies throughout California. The analysis for a project should consider evidence of potential environmental impacts, even if such impacts are not specifically listed on the Appendix G checklist [CEQA Guidelines, § 15063(f)]. To determine whether Public Health and Safety may be significantly impacted, lead agencies should refer to the California Health and Safety Code § 2000-2093 for definitions and liabilities associated with the creation of habitat conducive to vector production and to guidance provided by local mosquito and vector control districts/agencies in their determination of environmental impacts. Would the project:

- a) Increase the potential exposure of the public to disease vectors (e.g., mosquitoes, flies, ticks, and rats)?
- b) Increase potential mosquito/vector breeding habitat (i.e., areas of prolonged standing/ponded water like wetlands or stormwater treatment control BMPs and LID features)?

Protecting Public Health Since 1927

Addressing these concerns in the environmental review and project planning phases can not only better protect public health and reduce the need for pesticide applications for vector control efforts, but avoid costly retrofits and fines for property owners in the future. Please don't hesitate to contact the District should you have any questions or need anything further.

Sincerely,

Jeremy Shannon

Vector Control Planner

925-771-6119

js hann on @contracos tamos quito.com



Lou Ann Texeira

Executive Officer

CONTRA COSTA LOCAL AGENCY FORMATION COMMISSION 40 Muir Road, 1st Floor • Martinez, CA 94553

e-mail: LouAnn.Texeira@lafco.cccounty.us (925) 313-7133

MEMBERS

Candace Andersen County Member Donald A. Blubaugh Public Member

Tone Butt

City Member

County Member
Michael R. McGill
Special District Member
Rob Schroder
City Member

Federal Glover

Igor Skaredoff
Special District Member

ALTERNATE MEMBERS

Diane Burgis
County Member
Stanley Caldwell
Special District Member
Charles R. Lewis, IV
Public Member
Sean Wright
City Member

November 14, 2019

Francisco Avila Contra Costa County Department of Conservation & Development 30 Muir Road Martinez, CA 94553

SUBJECT: Notice of Preparation/Notice of Scoping Meeting for a Draft Environmental Impact Report – Scannell Properties, LLC - North Richmond Warehouses

Dear Mr. Avila:

Thank you for sending the Contra Costa Local Agency Formation Commission (LAFCO) the Notice of Preparation (NOP)/Notice of Scoping Meeting for a Draft Environmental Impact Report (DEIR) on the Scannell Properties, LLC - North Richmond Warehouses project.

We understand that the project proposes construction of two warehouses and related on-site and off-site improvements. As the County prepares to commence work on the DEIR for this project, we offer the following general and specific comments.

General Comments

LAFCO is an independent, regulatory agency with discretion to approve, wholly, partially or conditionally, or disapprove, changes of organization or reorganizations. In accordance with the Cortese-Knox-Hertzberg Local Government Reorganization Act of 2000, LAFCO is required to consider various factors when evaluating a proposal, including, but not limited to, the provision of municipal services and infrastructure to the project site, timely and available supply of water, fair share of regional housing, consistency with regional plans, and other factors.

The factors relating to boundary and SOI changes are contained in Government Code sections 56668 and 56425, respectively. Including an assessment of these factors in the County's environmental document will facilitate LAFCO's review and the LAFCO process. Deficiencies in the environmental document as required by LAFCO may result in the need for additional CEQA compliance work.

As a Responsible Agency pursuant to the CEQA, LAFCO will need to rely on the County's EIR in consideration of any local agency boundary changes required for the project. Given that LAFCO's approvals will be a fundamental part of the entitlements required for this project, the EIR should specifically 1) reference the LAFCO action(s) in the Project Description (e.g., SOI amendments, annexations), 2) list LAFCO as Other Public Agencies Whose Approval is Required, and 3) most importantly, the LAFCO action(s) and relevant factors should be adequately evaluated in the environmental document.

Specific Comments

- 1. Wastewater Services As noted in our previous comments on the project, the subject parcels will require annexation to the West County Wastewater District (WCWD). The EIR should include detailed information relating to wastewater service demand and supply/capacity, including: (1) an enumeration and description of the services to be extended to the project area; (2) level and range of services; (3) indication of when those services can feasibly be extended to the project area; (4) description of any improvements or upgrading of structures, roads, sewer or water facilities, or other conditions required in conjunction with the project; and (5) information with respect to how services will be financed.
- 2. Annexation Boundary, Roadways and Right of Way (ROW) In accordance with LAFCO law and local LAFCO policies, boundary descriptions of territory included in any proposal shall be definite and certain. LAFCO discourages boundaries that split lines of assessment or legal parcel lines, or create islands, strips, or corridors. Boundaries which follow existing political boundaries and natural or manmade features such as rivers, lakes, railroad tracks, roads and freeways are preferred. Boundary lines of areas proposed for annexation, which include, where possible, land abutting both sides of a given street or right of way within the same entity are favored. When a boundary must follow a street or highway, the boundary will include the complete right of way for the entire street or highway.

The annexation of the subject area to WCWD should include surrounding roadways and ROW to avoid the creation of islands and/or illogical boundaries.

Also, the notice indicates that the deadline for comments is December 9, 2019 and the scoping meeting will be held on December 16th after the deadline for comments – is this correct?

Thank you for inviting our input and comments regarding the scope of the DEIR for this project. Please contact the LAFCO office if you have any questions.

Sincerely

Lou Ann Texeira Executive Officer

c: LAFCO Planner

NATIVE AMERICAN HERITAGE COMMISSION Cultural and Environmental Department 1550 Harbor Blvd., Suite 100 West Sacramento, CA 95691 Phone: (916) 373-3710 Email: nahc@nahc.ca.gov

Website: http://www.nahc.ca.gov

November 14, 2019

Francisco Avila Contra Costa County 30 Muir Rd Martinez, CA 94553

RE: SCH# 2019110186, Scannell Properties North Richmond Warehouse Project, Contra Costa County

Dear Mr. Avila:

The Native American Heritage Commission (NAHC) has received the Notice of Preparation (NOP), Draft Environmental Impact Report (DEIR) or Early Consultation for the project referenced above. The California Environmental Quality Act (CEQA) (Pub. Resources Code §21000 et seq.), specifically Public Resources Code §21084.1, states that a project that may cause a substantial adverse change in the significance of a historical resource, is a project that may have a significant effect on the environment. (Pub. Resources Code § 21084.1; Cal. Code Regs., tit.14, §15064.5 (b) (CEQA Guidelines §15064.5 (b)). If there is substantial evidence, in light of the whole record before a lead agency, that a project may have a significant effect on the environment, an Environmental Impact Report (EIR) shall be prepared. (Pub. Resources Code §21080 (d); Cal. Code Regs., tit. 14, § 5064 subd.(a)(1) (CEQA Guidelines §15064 (a)(1)). In order to determine whether a project will cause a substantial adverse change in the significance of a historical resource, a lead agency will need to determine whether there are historical resources within the area of potential effect (APE).

CEQA was amended significantly in 2014. Assembly Bill 52 (Gatto, Chapter 532, Statutes of 2014) (AB 52) amended CEQA to create a separate category of cultural resources, "tribal cultural resources" (Pub. Resources Code §21074) and provides that a project with an effect that may cause a substantial adverse change in the significance of a tribal cultural resource is a project that may have a significant effect on the environment. (Pub. Resources Code §21084.2). Public agencies shall, when feasible, avoid damaging effects to any tribal cultural resource. (Pub. Resources Code §21084.3 (a)). AB 52 applies to any project for which a notice of preparation, a notice of negative declaration, or a mitigated negative declaration is filed on or after July 1, 2015. If your project involves the adoption of or amendment to a general plan or a specific plan, or the designation or proposed designation of open space, on or after March 1, 2005, it may also be subject to Senate Bill 18 (Burton, Chapter 905, Statutes of 2004) (SB 18). Both SB 18 and AB 52 have tribal consultation requirements. If your project is also subject to the federal National Environmental Policy Act (42 U.S.C. § 4321 et seq.) (NEPA), the tribal consultation requirements of Section 106 of the National Historic Preservation Act of 1966 (154 U.S.C. 300101, 36 C.F.R. §800 et seq.) may also apply.

The NAHC recommends consultation with California Native American tribes that are traditionally and culturally affiliated with the geographic area of your proposed project as early as possible in order to avoid inadvertent discoveries of Native American human remains and best protect tribal cultural resources. Below is a brief summary of portions of AB 52 and SB 18 as well as the NAHC's recommendations for conducting cultural resources assessments.

Consult your legal counsel about compliance with AB 52 and SB 18 as well as compliance with any other applicable laws.



AB 52

AB 52 has added to CEQA the additional requirements listed below, along with many other requirements:

- 1. Fourteen Day Period to Provide Notice of Completion of an Application/Decision to Undertake a Project: Within fourteen (14) days of determining that an application for a project is complete or of a decision by a public agency to undertake a project, a lead agency shall provide formal notification to a designated contact of, or tribal representative of, traditionally and culturally affiliated California Native American tribes that have requested notice, to be accomplished by at least one written notice that includes:
 - a. A brief description of the project.
 - **b.** The lead agency contact information.
 - **c.** Notification that the California Native American tribe has 30 days to request consultation. (Pub. Resources Code §21080.3.1 (d)).
 - d. A "California Native American tribe" is defined as a Native American tribe located in California that is on the contact list maintained by the NAHC for the purposes of Chapter 905 of Statutes of 2004 (SB 18). (Pub. Resources Code §21073).
- 2. Begin Consultation Within 30 Days of Receiving a Tribe's Request for Consultation and Before Releasing a Negative Declaration, Mitigated Negative Declaration, or Environmental Impact Report: A lead agency shall begin the consultation process within 30 days of receiving a request for consultation from a California Native American tribe that is traditionally and culturally affiliated with the geographic area of the proposed project. (Pub. Resources Code §21080.3.1, subds. (d) and (e)) and prior to the release of a negative declaration, mitigated negative declaration or Environmental Impact Report. (Pub. Resources Code §21080.3.1(b)).
 - a. For purposes of AB 52, "consultation shall have the same meaning as provided in Gov. Code §65352.4 (SB 18). (Pub. Resources Code §21080.3.1 (b)).
- 3. <u>Mandatory Topics of Consultation If Requested by a Tribe</u>: The following topics of consultation, if a tribe requests to discuss them, are mandatory topics of consultation:
 - a. Alternatives to the project.
 - b. Recommended mitigation measures.
 - c. Significant effects. (Pub. Resources Code §21080.3.2 (a)).
- **4.** <u>Discretionary Topics of Consultation</u>: The following topics are discretionary topics of consultation:
 - a. Type of environmental review necessary.
 - **b.** Significance of the tribal cultural resources.
 - c. Significance of the project's impacts on tribal cultural resources.
 - **d.** If necessary, project alternatives or appropriate measures for preservation or mitigation that the tribe may recommend to the lead agency. (Pub. Resources Code §21080.3.2 (a)).
- 5. Confidentiality of Information Submitted by a Tribe During the Environmental Review Process: With some exceptions, any information, including but not limited to, the location, description, and use of tribal cultural resources submitted by a California Native American tribe during the environmental review process shall not be included in the environmental document or otherwise disclosed by the lead agency or any other public agency to the public, consistent with Government Code §6254 (r) and §6254.10. Any information submitted by a California Native American tribe during the consultation or environmental review process shall be published in a confidential appendix to the environmental document unless the tribe that provided the information consents, in writing, to the disclosure of some or all of the information to the public. (Pub. Resources Code §21082.3 (c)(1)).
- 6. <u>Discussion of Impacts to Tribal Cultural Resources in the Environmental Document:</u> If a project may have a significant impact on a tribal cultural resource, the lead agency's environmental document shall discuss both of the following:
 - a. Whether the proposed project has a significant impact on an identified tribal cultural resource.
 - b. Whether feasible alternatives or mitigation measures, including those measures that may be agreed to pursuant to Public Resources Code §21082.3, subdivision (a), avoid or substantially lessen the impact on the identified tribal cultural resource. (Pub. Resources Code §21082.3 (b)).

- Conclusion of Consultation: Consultation with a tribe shall be considered concluded when either of the following occurs:
 - **a.** The parties agree to measures to mitigate or avoid a significant effect, if a significant effect exists, on a tribal cultural resource; or
 - **b.** A party, acting in good faith and after reasonable effort, concludes that mutual agreement cannot be reached. (Pub. Resources Code §21080.3.2 (b)).
- 8. Recommending Mitigation Measures Agreed Upon in Consultation in the Environmental Document: Any mitigation measures agreed upon in the consultation conducted pursuant to Public Resources Code §21080.3.2 shall be recommended for inclusion in the environmental document and in an adopted mitigation monitoring and reporting program, if determined to avoid or lessen the impact pursuant to Public Resources Code §21082.3, subdivision (b), paragraph 2, and shall be fully enforceable. (Pub. Resources Code §21082.3 (a)).
- 9. Required Consideration of Feasible Mitigation: If mitigation measures recommended by the staff of the lead agency as a result of the consultation process are not included in the environmental document or if there are no agreed upon mitigation measures at the conclusion of consultation, or if consultation does not occur, and if substantial evidence demonstrates that a project will cause a significant effect to a tribal cultural resource, the lead agency shall consider feasible mitigation pursuant to Public Resources Code §21084.3 (b). (Pub. Resources Code §21082.3 (e)).
- 10. Examples of Mitigation Measures That, If Feasible, May Be Considered to Avoid or Minimize Significant Adverse Impacts to Tribal Cultural Resources:
 - a. Avoidance and preservation of the resources in place, including, but not limited to:
 - i. Planning and construction to avoid the resources and protect the cultural and natural context.
 - ii. Planning greenspace, parks, or other open space, to incorporate the resources with culturally appropriate protection and management criteria.
 - **b.** Treating the resource with culturally appropriate dignity, taking into account the tribal cultural values and meaning of the resource, including, but not limited to, the following:
 - i. Protecting the cultural character and integrity of the resource.
 - ii. Protecting the traditional use of the resource.
 - iii. Protecting the confidentiality of the resource.
 - **c.** Permanent conservation easements or other interests in real property, with culturally appropriate management criteria for the purposes of preserving or utilizing the resources or places.
 - d. Protecting the resource. (Pub. Resource Code §21084.3 (b)).
 - e. Please note that a federally recognized California Native American tribe or a non-federally recognized California Native American tribe that is on the contact list maintained by the NAHC to protect a California prehistoric, archaeological, cultural, spiritual, or ceremonial place may acquire and hold conservation easements if the conservation easement is voluntarily conveyed. (Civ. Code §815.3 (c)).
 - f. Please note that it is the policy of the state that Native American remains and associated grave artifacts shall be repatriated. (Pub. Resources Code §5097.991).
- 11. <u>Prerequisites for Certifying an Environmental Impact Report or Adopting a Mitigated Negative Declaration or Negative Declaration with a Significant Impact on an Identified Tribal Cultural Resource</u>: An Environmental Impact Report may not be certified, nor may a mitigated negative declaration or a negative declaration be adopted unless one of the following occurs:
 - **a.** The consultation process between the tribes and the lead agency has occurred as provided in Public Resources Code §21080.3.1 and §21080.3.2 and concluded pursuant to Public Resources Code §21080.3.2.
 - **b.** The tribe that requested consultation failed to provide comments to the lead agency or otherwise failed to engage in the consultation process.
 - c. The lead agency provided notice of the project to the tribe in compliance with Public Resources Code §21080.3.1 (d) and the tribe failed to request consultation within 30 days. (Pub. Resources Code §21082.3 (d)).

The NAHC's PowerPoint presentation titled, "Tribal Consultation Under AB 52: Requirements and Best Practices" may be found online at: http://nahc.ca.gov/wp-content/uploads/2015/10/AB52TribalConsultation CalEPAPDF.pdf

SB 18

SB 18 applies to local governments and requires local governments to contact, provide notice to, refer plans to, and consult with tribes prior to the adoption or amendment of a general plan or a specific plan, or the designation of open space. (Gov. Code §65352.3). Local governments should consult the Governor's Office of Planning and Research's "Tribal Consultation Guidelines," which can be found online at: https://www.opr.ca.gov/docs/09_14_05_Updated_Guidelines_922.pdf

Some of SB 18's provisions include:

- 1. <u>Tribal Consultation</u>: If a local government considers a proposal to adopt or amend a general plan or a specific plan, or to designate open space it is required to contact the appropriate tribes identified by the NAHC by requesting a "Tribal Consultation List." If a tribe, once contacted, requests consultation the local government must consult with the tribe on the plan proposal. A tribe has 90 days from the date of receipt of notification to request consultation unless a shorter timeframe has been agreed to by the tribe. (Gov. Code §65352.3 (a)(2)).
- 2. No Statutory Time Limit on SB 18 Tribal Consultation. There is no statutory time limit on SB 18 tribal consultation.
- 3. Confidentiality: Consistent with the guidelines developed and adopted by the Office of Planning and Research pursuant to Gov. Code §65040.2, the city or county shall protect the confidentiality of the information concerning the specific identity, location, character, and use of places, features and objects described in Public Resources Code §5097.9 and §5097.993 that are within the city's or county's jurisdiction. (Gov. Code §65352.3 (b)).
- 4. Conclusion of SB 18 Tribal Consultation: Consultation should be concluded at the point in which:
 - **a.** The parties to the consultation come to a mutual agreement concerning the appropriate measures for preservation or mitigation; or
 - **b.** Either the local government or the tribe, acting in good faith and after reasonable effort, concludes that mutual agreement cannot be reached concerning the appropriate measures of preservation or mitigation. (Tribal Consultation Guidelines, Governor's Office of Planning and Research (2005) at p. 18).

Agencies should be aware that neither AB 52 nor SB 18 precludes agencies from initiating tribal consultation with tribes that are traditionally and culturally affiliated with their jurisdictions before the timeframes provided in AB 52 and SB 18. For that reason, we urge you to continue to request Native American Tribal Contact Lists and "Sacred Lands File" searches from the NAHC. The request forms can be found online at: http://nahc.ca.gov/resources/forms/

NAHC Recommendations for Cultural Resources Assessments

To adequately assess the existence and significance of tribal cultural resources and plan for avoidance, preservation in place, or barring both, mitigation of project-related impacts to tribal cultural resources, the NAHC recommends the following actions:

- 1. Contact the appropriate regional California Historical Research Information System (CHRIS) Center (http://ohp.parks.ca.gov/?page_id=1068) for an archaeological records search. The records search will determine:
 - a. If part or all of the APE has been previously surveyed for cultural resources.
 - b. If any known cultural resources have already been recorded on or adjacent to the APE.
 - c. If the probability is low, moderate, or high that cultural resources are located in the APE.
 - d. If a survey is required to determine whether previously unrecorded cultural resources are present.
- 2. If an archaeological inventory survey is required, the final stage is the preparation of a professional report detailing the findings and recommendations of the records search and field survey.
 - a. The final report containing site forms, site significance, and mitigation measures should be submitted immediately to the planning department. All information regarding site locations, Native American human remains, and associated funerary objects should be in a separate confidential addendum and not be made available for public disclosure.
 - **b.** The final written report should be submitted within 3 months after work has been completed to the appropriate regional CHRIS center.

3. Contact the NAHC for:

- a. A Sacred Lands File search. Remember that tribes do not always record their sacred sites in the Sacred Lands File, nor are they required to do so. A Sacred Lands File search is not a substitute for consultation with tribes that are traditionally and culturally affiliated with the geographic area of the project's APE.
- **b.** A Native American Tribal Consultation List of appropriate tribes for consultation concerning the project site and to assist in planning for avoidance, preservation in place, or, failing both, mitigation measures.
- **4.** Remember that the lack of surface evidence of archaeological resources (including tribal cultural resources) does not preclude their subsurface existence.
 - a. Lead agencies should include in their mitigation and monitoring reporting program plan provisions for the identification and evaluation of inadvertently discovered archaeological resources per Cal. Code Regs., tit. 14, §15064.5(f) (CEQA Guidelines §15064.5(f)). In areas of identified archaeological sensitivity, a certified archaeologist and a culturally affiliated Native American with knowledge of cultural resources should monitor all ground-disturbing activities.
 - b. Lead agencies should include in their mitigation and monitoring reporting program plans provisions for the disposition of recovered cultural items that are not burial associated in consultation with culturally affiliated Native Americans.
 - c. Lead agencies should include in their mitigation and monitoring reporting program plans provisions for the treatment and disposition of inadvertently discovered Native American human remains. Health and Safety Code §7050.5, Public Resources Code §5097.98, and Cal. Code Regs., tit. 14, §15064.5, subdivisions (d) and (e) (CEQA Guidelines §15064.5, subds. (d) and (e)) address the processes to be followed in the event of an inadvertent discovery of any Native American human remains and associated grave goods in a location other than a dedicated cemetery.

If you have any questions or need additional information, please contact me at my email address: <u>Nancy.Gonzalez-</u> Lopez@nahc.ca.gov.

Sincerely,

Nancy Gonzalez-Lopez Staff Services Analyst

cc: State Clearinghouse



December 2, 2019

Francisco Avila, Senior Planner Contra Costa County Department of Conservation & Development Community Development Division 30 Muir Road Martinez, CA 94553

Re:

Notice of Preparation of a Draft Environmental Impact Report – Scannell Properties North Richmond Warehouse Project (County File #DP17-3045), Richmond

Dear Mr. Avila:

East Bay Municipal Utility District (EBMUD) appreciates the opportunity to comment on the Notice of Preparation (NOP) of a Draft Environmental Impact Report (EIR) for the Scannell Properties North Richmond Warehouse Project located in the City of Richmond (City). EBMUD has the following comments.

WATER SERVICE

EBMUD's Central Pressure Zone, with a service elevation between 0 and 100 feet, will serve the proposed development. Once the property is subdivided, separate meters for each lot will be required. Similarly, separate structures on a single parcel require separate water services. When the development plans are finalized, the project sponsor should contact EBMUD's New Business Office and request a water service estimate to determine costs and conditions for providing water service to the proposed project. Engineering and installation of water services require substantial lead time, which should be provided for in the project sponsor's development schedule.

WATER CONSERVATION

The proposed project presents an opportunity to incorporate water conservation measures. EBMUD requests that the City include in its conditions of approval, a requirement that the project sponsor comply with Assembly Bill 325, "Model Water Efficient Landscape Ordinance," (Division 2, Title 23, California Code of Regulations, Chapter 2.7, Sections 490 through 495). The project sponsor should be aware that Section 31 of EBMUD's Water Service Regulations requires that water service shall not be furnished for new or expanded service unless all the applicable water-efficiency measures described in the regulation are installed at the project sponsor's expense.

Francisco Avila, Senior Planner December 2, 2019 Page 2

If you have any questions concerning this response, please contact Timothy R. McGowan, Senior Civil Engineer, Major Facilities Planning Section at (510) 287-1981.

Sincerely,

David J. Rehnstrom

Manager of Water Distribution Planning

DJR:DWG:sjp

sb19_240 Scannell Properties North Richmond

Davel of Munther



Brian M. Balbas, ex officio Chief Engineer Allison Knapp, Deputy Chief Engineer

December 12, 2019

Francisco Avila, Senior Planner Department of Conservation & Development 30 Muir Road Martinez, CA 94553

RE: Notice of Preparation of Scannell Properties

Draft Environmental Impact Report

Our File: 3082-06 408-090-040

Dear Mr. Avila:

We received the Notice of Preparation and Notice of Scoping Meeting of a Draft Environmental Impact Report (DEIR) on November 14, 2019, and Preliminary Drainage Study on December 10, 2019, for the Scannell Properties located at the northeast corner of the Richmond Parkway and Parr Boulevard in the North Richmond area (APN 408-090-040). We submit the following comments:

- 1. The DEIR should note that this project is located within unformed Drainage Area 82, for which there are no drainage fees due at this time. The Contra Costa County Flood Control and Water Conservation District (FC District) has not developed master plans for this unformed drainage area. The DEIR should discuss how these drainage areas will be impacted by the development and propose mitigation measures.
- 2. We recommend the following mitigation measures be included in the DEIR to address the drainage concerns:
 - a. Future development within the project area will be required to construct improvements to mitigate drainage impacts and identify a perpetual funding source for maintenance of the new drainage facilities.
 - b. Scannell Properties, Inc. should develop a Drainage Master Plan for this specific area. This plan should be approved by Engineering Services and the FC District prior to allowing development within Scannell Properties. The Drainage Master Plan should include detailed hydrologic modeling of the watershed that considers land use, existing facilities, soil, and topographic data.

- 3. In the Hydrology Section of the DEIR, please identify and show all existing watercourses, tributaries, and man-made drainage facilities within the project site that could be impacted by this project. As a mitigation measure for the drainage impacts, this development should be required to perform an analysis of the capacity of the existing watercourses and storm drains to prove their adequacy or recommend improvements to make them adequate for the flows that they will receive as a result of the development.
- 4. We recommend that the DEIR address the design and construction of storm drain facilities to adequately collect and convey stormwater entering or originating within the development to the nearest adequate man-made drainage facility or natural watercourse, without diversion of the watershed, per Title 9 of the County Ordinance Code.
- 5. The DEIR should discuss the adverse impacts of the runoff from the project site to the existing drainage facilities and drainage problems in the adjacent and downstream areas of the project area that are within a Special Flood Hazard Area. These areas are identified as Zone AE hazard areas.
- 6. The DEIR Plan should include a discussion of the basin design information (i.e., capacity, sizes of inlet and outlet structures, routing, etc.).

We appreciate the opportunity to review projects that involve drainage matters and welcome continued coordination. Should you have any questions, please contact me at (925) 313-2263 or by e-mail at Aleki.Mao@pw.cccounty.us.

Sincerely,

Aleki S. Mao

Staff Engineer

Contra Costa County Flood Control & Water Conservation District

AM:cw

\pw-data\grpdata\fidcti\CurDev\CITIES\North Richmond\3082-06\APN 408-090-040 Scannell Properties\Scannell Properties_Comments.docx

c: Tim Jensen, Flood Control Michelle Cordis, Flood Control Teri E. Rie, Flood Control

cc: Scannell Properties
3468 Mt. Diablo Blvd., Suite B115
Lafayette, CA 94549

Francisco Avila

From:

Cultural Resource Department Inbox <crd@wiltonrancheria-nsn.gov>

Sent:

Friday, November 22, 2019 10:44 AM

To:

Francisco Avila

Cc:

Cultural Resource Department Inbox

Subject:

County File NO: DP17-3045 Mt. Diablo BLVD

Attachments:

1_Mitigation_Measures_NEPA_Avoidance.docx; 2

_Mitigation_Measures_NEPA_NativeAmericanMonitors.docx

Wilton Rancheria received a letter from Contra Costa County dated November 7, 2019 formally notifying us of a proposed project, the County File NO: DP17-3045 Mt. Diablo BLVD Project in Contra Costa County, and an opportunity to consult under AB 52. This letter is notice that Wilton Rancheria would like to initiate consultation under AB 52.

This letter is also a formal request to allow Wilton Rancheria tribal representatives to observe and participate in all cultural resource surveys, including initial pedestrian surveys for the project. Please send us all existing cultural resource assessments, as well as requests for, and the results of, any records searches that may have been conducted prior to our first consultation meeting. If tribal cultural resources are identified within the project area, it is Wilton Rancheria's policy that tribal monitors must be present for all ground disturbing activities. Finally, please be advised that Wilton Rancheria's strong preference is to preserve tribal cultural resources in place and avoid them whenever possible. Subsurface testing and data recovery must not occur without first consulting with Wilton Rancheria and receiving Wilton Rancheria's written consent.

In the letter, Francisco Avila is identified as the lead contact person for consultation on the proposed project. Mariah Mayberry will be Wilton Rancheria's point of contact for this consultation. Please contact Mariah by phone at (916) 683-6000 EX 2023 or email at mmayberry@wiltonrancheria-nsn.gov to begin the consultation process.

Thank you for involving Wilton Rancheria in the planning process at an early stage. We ask that you make this letter a part of the project record and we look forward to working with you to ensure that tribal cultural resources are protected.

Sincerely,



Wilton Rancheria
Tel: 916.683.6000 ext 2023 | Fax: 916.683.6015
9728 Kent Street | Elk Grove | CA | 95624
mmayberry@wiltonrancheria-nsn.gov
wiltonrancheria-nsn.gov

Mariah Mayberry

Tribal Cultural Resource Avoidance Mitigation Measure

Avoidance and preservation in place is the preferred manner of mitigating impacts to tribal cultural resources and will be accomplished by several means, including:

- Planning construction to avoid tribal cultural resources, archaeological sites and/ or other resources; incorporating sites within parks, green-space or other open space; covering archaeological sites; deeding a site to a permanent conservation easement; or other preservation and protection methods agreeable to consulting parties and regulatory authorities with jurisdiction over the activity. Recommendations for avoidance of cultural resources will be reviewed by the CEOA lead agency representative, interested Native American Tribes and the appropriate agencies, in light of factors such as costs, logistics, feasibility, design, technology and social, cultural and environmental considerations, and the extent to which avoidance is consistent with project objectives. Avoidance and design alternatives may include realignment within the project area to avoid cultural resources, modification of the design to eliminate or reduce impacts to cultural resources or modification or realignment to avoid highly significant features within a cultural resource. Native American Representatives from interested Native American Tribes will be allowed to review and comment on these analyses and shall have the opportunity to meet with the CEQA lead agency representative and its representatives who have technical expertise to identify and recommend feasible avoidance and design alternatives, so that appropriate and feasible avoidance and design alternatives can be identified.
- If the resource can be avoided, the construction contractor(s), with paid Native American monitors from culturally affiliated Native American Tribes present, will install protective fencing outside the site boundary, including a buffer area, before construction restarts. The construction contractor(s) will maintain the protective fencing throughout construction to avoid the site during all remaining phases of construction. The area will be demarcated as an "Environmentally Sensitive Area". Native American representatives from interested Native American Tribes and the CEQA lead agency representative will also consult to develop measures for long term management of the resource and routine operation and maintenance within culturally sensitive areas that retain resource integrity, including tribal cultural integrity, and including archaeological material, Traditional Cultural Properties and cultural landscapes, in accordance with state and federal guidance including National Register Bulletin 30 (Guidelines for Evaluating and Documenting Rural Historic Landscapes), Bulletin 36 (Guidelines for Evaluating and Registering Archaeological Properties), and Bulletin 38 (Guidelines for Evaluating and Documenting Traditional Cultural Properties); National Park Service Preservation Brief 36 (Protecting Cultural Landscapes: Planning, Treatment and Management of Historic Landscapes) and using the Advisory Council on Historic Preservation (ACHP) Native American Traditional Cultural Landscapes Action Plan for further guidance. Use of temporary and

Tribal Cultural Resource Avoidance Mitigation Measure

permanent forms of protective fencing will be determined in consultation with Native American rrepresentatives from interested Native American Tribes.

Native American Monitoring Mitigation Measure

To minimize the potential for destruction of or damage to existing or previously undiscovered burials, archaeological and tribal cultural resources and to identify any such resources at the earliest possible time during project-related earthmoving activities, THE PROJECT PROPONENT and its construction contractor(s) will implement the following measures:

- Paid Native American monitors from culturally affiliated Native American Tribes will be invited
 to monitor the vegetation grubbing, stripping, grading or other ground-disturbing activities in the
 project area to determine the presence or absence of any cultural resources. Native American
 representatives from cultural affiliated Native American Tribes act as a representative of their
 Tribal government and shall be consulted before any cultural studies or ground-disturbing
 activities begin.
- Native American representatives and Native American monitors have the authority to identify
 sites or objects of significance to Native Americans and to request that work be stopped, diverted
 or slowed if such sites or objects are identified within the direct impact area. Only a Native
 American representative can recommend appropriate treatment of such sites or objects.
- If buried cultural resources, such as chipped or ground stone, historic debris, building foundations, or bone, are discovered during ground-disturbing activities, work will stop in that area and within 100 feet of the find until a archaeologist who meets the Secretary of the Interior's qualification standards can assess the significance of the find and, if necessary, develop appropriate treatment measures in consultation with the Caltrans, the SHPO, and other appropriate agencies. Appropriate treatment measures may include development of avoidance or protection methods, archaeological excavations to recover important information about the resource, research, or other actions determined during consultation.
- In accordance with the California Health and Safety Code, if human remains are uncovered during ground disturbing activities, the construction contractor or the County, or both, shall immediately halt potentially damaging excavation in the area of the burial and notify the County coroner and a qualified professional archaeologist to determine the nature of the remains. The coroner shall examine all discoveries of human remains within 48 hours of receiving notice of a discovery on private or state lands, in accordance with Section 7050(b) of the Health and Safety Code. If the coroner determines that the remains are those of a Native American, he or she shall contact the NAHC by phone within 24 hours of making that determination (Health and Safety Code Section 7050[c]). After the coroner's findings are presented, the County, the archaeologist, and the NAHC-designated Most Likely Descendant (MLD) shall determine the ultimate treatment and disposition of the remains and take appropriate steps to ensure that additional human interments are not disturbed.

Francisco Avila

From:

Hart, Kathryn@Waterboards <Kathryn.Hart@waterboards.ca.gov>

Sent:

Monday, December 09, 2019 5:32 PM

To:

Francisco Avila

Cc:

'State Clearinghouse'

Subject:

Scannell Properties North Richmond Warehouse Project, SCH# 2019110186

Mr. Avila,

This correspondence is with respect to the Notice of Preparation for the Scannell Properties North Richmond Warehouse Project draft Environmental Impact Report (EIR).

We have received a 401 water quality certification application for a proposed project on the subject site (Parr Boulevard Development Project), and have provided comments to the applicant. Of particular note is the extent to which the federal and state waters have not been adequately characterized at the site. The noted impacts to approximately 0.145 acre of federally jurisdictional wetlands may need to be updated and revised to reflect actual site conditions. Further, there may be wetlands on site that are State, but not federally jurisdictional that need to be included in the analysis. To our knowledge, the project proponent has not yet submitted the a revised wetland delineation to the U.S. Army Corps of Engineers for evaluation. Such an evaluation should be included in further environmental review of the site so that impacts to federal and State jurisdictional wetlands and other waters can be appropriately characterized, and onsite mitigation identified as part of the environmental review process.

During further evaluation of the site for development under Section 401 of the Clean Water Act, the project proponent will be required to avoid and minimize impacts to the various wetlands that are scattered throughout the site, and provide onsite mitigation for all unavoidable impacts. The draft EIR should include mitigation measures for all proposed impacts.

The draft EIR should also include a full analysis of the potential impacts of anticipated sea level rise on the project, and the project's wetlands and wetlands mitigation work.

Please contact me with any questions or concerns.

Sincerely,

Katie Hart, P.E. SF Bay Regional Water Quality Control Board 1515 Clay St., Suite 1400 Oakland, CA 94612 Tel. (510) 622-2356 Email: Kathryn.hart@waterboards.ca.gov Public Comment letter, written by Healthy Richmond staff and North Richmond Resident Leadership Team, for: "Proposed *Centerpoint* North Richmond Warehouse Project" (Development Plan Permit; County File Number: DP18-3007)



12 16 20 9

PONING ADMINISTRATOR HEARING

TODA TEM # 20 30 (3:30)

Contra Costa County Department of Conservation and Development,

Thank you for sending us the Environmental Impact Report for the two proposals for future development projects. This letter will focus on the "Proposed *Centerpoint* North Richmond Warehouse Project" (Development Plan Permit; County File Number: DP18-3007). The staff at Healthy Richmond has supported the North Richmond Resident Leadership Team to review the proposal and prepare public comments on the Environmental Impact Report, filed on October 31st, 2019, by the DCD.

The North Richmond Resident Leadership Team, or NRRLT, is a group of ten volunteer residents, known for their community organizing work. In 2019, they worked with residents, elected officials, and other stakeholders, to produce the Quality of Life plan; it laid out foundational components such as housing, business, and community safety that must be prioritized, protected, and transformed, in any future developments in North Richmond, to ensure the livelihood and health of current and future residents and their families. The Department of Conservation and Development are very familiar with our work, and signed on as partners to ensure that some of the community's collective recommendations are reflected in future County-level decisions, such as the Envision Contra Costa 2040 general plan, housing development, and traffic safety assessments and infrastructure improvements including greening projects.

As you know, the NRRLT has been actively engaged in attending both the Envision North Richmond Community meetings and the DCD Climate Action Plan meeting. The RLT is also reviewing the community development plans for the Las Deltas property led by the Housing Authority of CCC.

At our last RLT meeting, we were able to review the Notice of Preparation/Notice of Scoping Meeting for the draft EIR. Below is the specific list of anticipated impacts from their deliberations:

- EROSION OF ROADS- North Richmond is already facing poor infrastructure issues including crumbling roads and flooding due to poor drainage. The impact that this development would have on traffic and public infrastructure would be detrimental, because it sits on the corner of two primary roads, Fred Jackson Way and Brookside Blvd. The proposal requested to develop "438 auto parkings paces and 266 trailer parking", which is absolutely unsustainable, unless the County makes significant improvements to these streets, such as adding a middle lane to both these streets. These streets are notorious for three things: (1)big industrials trucks, (2)speeding, and (3)not having a pedestrian sidewalk, despite being a popular an essential walkway for residents.
- TRAFFIC- density in and around the neighborhood greatly impacts safety for pedestrians and drivers. Trucks continue to use the neighborhood streets as shortcuts to the Richmond

Public Comment letter, written by Healthy Richmond staff and North Richmond Resident Leadership Team, for: "Proposed *Centerpoint* North Richmond Warehouse Project" (Development Plan Permit; County File Number: DP18-3007)



Parkway and the 80 and 580 freeways. Additional traffic will only exacerbate the high traffic issues in and around the neighborhood unless there is CHP enforcement of strict truck route restrictions, such as weight and height limitations.

- AIR POLLUTION AND INCREASE TO EMISSIONS- North Richmond has a history of
 environmental injustices, and is an epitome for health disparities, especially when
 compared to other areas in Contra Costa County; construction of this warehouse would
 have to ignore the impacts on residential spaces, culture, and families and further advance
 historic repressive environmental practices:
 - We are already in the center of every major freeway and highway in the East Contra Costa County (Richmond Parkway, I-80, and I-580), and drivers use Fred Jackson and Brookside to get from one part of Richmond to the other. Streets like Fred Jackson and Brookside are vital to the North Richmond residents, because of the multiple railroad crossings and waterways that create dead-end streets and very limited options to access areas outside of North Richmond.
 - Every day, North Richmond residents must cross railroads, hoping that the street does not get shut down by the trains that carry travelers, oil, coal, and other industrial transports. This has always been an issue for North Richmond, especially during crisis situations where emergency vehicles cannot access certain parts of North Richmond, transporting victims to emergency services, and so on.
 - Everyday, semi-trucks and other large vehicles drive through these two streets; when they attempt to make a turn at this intersection, they spend at least 3-10 minutes doing so, because the streets are very narrow.
- AESTHETICS- Having a huge warehouse that borders one of North Richmond's only parks and school is not what the community wants to see everyday. This will not foster the transformation through development that we articulated in the Quality of Life report, such as traffic improvements and greening infrastructure; this proposal goes against the very vision and purpose of our recommendations to create a walkable, healthy environment to improve the wellbeing of residents..
- SCHOOLS AND YOUTH- Since the NRRLT began their collective journey, the residents have always grounded their recommendations around the experiences of youth and children. Residents have always inquired about the space where this proposal takes place, because it is right next to the Lucky A's North Richmond Baseball Field and the Verde Elementary School. Residents expressed a vision where this unused land could be transformed into green spaces that are accessible to families (i.e., walkways to connect school to parks, urban forests, etc), especially because families and children at Verde Elementary School have longed expressed a current lack of green spaces. Hundreds of vehicles, trucks, and trailers driving in and out of three large warehouses that would be operating in the same area as this school would cause significant negative impacts to the environment, health, and well-being of the youth of North Richmond.
- CONSTRUCTION AND DETOURS- Multi-street construction projects would significantly affect the day-to-day lives of residents, and anyone traveling to or from

Public Comment letter, written by Healthy Richmond staff and North Richmond Resident Leadership Team, for: "Proposed *Centerpoint* North Richmond Warehouse Project" (Development Plan Permit; County File Number: DP18-3007)



North Richmond. This is evident by the impact of the current construction happening on Fred Jackson Way. In the event that two or more constructions projects happen simultaneously, it would only exacerbate residents' sentiments towards the impact it will have on transportation.

Given the history of North Richmond and the health burdens such as high asthma rates that have sustained over generations, we hope that future development decisions will assist the community in transforming the neighborhood from a "community of concern" to a healthy environment that spurs small business development and greening infrastructure to assist in climate resiliency. We also ask that the Department of Conservation and Development explore and report on any "community benefits" that this project may have for residents of North Richmond.

Sincerely,
North Richmond Resident Leadership Team
Healthy Richmond
1015 Nevin Ave #101
Richmond, CA 94801
healthyrichmondbhc@gmail.com
Main Office: (510) 680-3135

Contra Costa County—Scannell Properties Project Draft EIR	
	A.3 - Scannel Properties Scoping Session



December 16, 2019- Scoping Session 3:30 p.m.

Item 2a:

Centerpoint Properties LLC DP18-3007 & MS19-0009

Ann Abrerell ??- 18 year resident of Richmond. So I'm here first as a concerned resident, my 2nd capacity is that I'm a member of Healthy Richmond. The quality access, the access to quality healthcare committee. There are two things I wanted to point out in the information that was sent. First there is no, nothing new to us knowing the asthma and that air quality in Richmond. They increased asthma issues with the air quality in Richmond that is nothing new. It's been going on for a very, very long time. Children are being affected, families are being affected. There are many reports that are public notice that talk about the air quality, specifically about asthma there in the report or in the scoping the developer mentions air quality activities and on-going business operations would cause a temporary/permanent increase in emissions of criteria pollutions and greenhouse gases. The heightened concern, the concern period is temporary but the heighten concern is that in the scope the word permanent is used. The use of that word translates to the community as saying this construction and new development can cause a perminate air quality issue. I'm not quite sure that any develop, I'm hoping that this county would really pay close attention to any development that says there will be a permeate air issue that could cause death that can increase health dispraises. There's already health and inequities we know about them in Richmond. There are reports that the CC health services that are all on line and that could be read about, There is no secret to what's been going on in Richmond in many, many years. The second thing that's not in the report. There is no allude to it. Is any community benefit might come a little bit down the road. Very curious why nothing in **** has been mentioned. Not to say that it replaces any of the other issues, but there is nothing about the community benefit. If there were, it will be great to see if you are going to propose a temporary or permanent air quality issue at the bare minimum can there be community benefits in the area of health that can cover a lot of the health disparities that are going to happen as a result of this build.

Jay Berrington (sp)- I represent Ghilotti brothers. We are the adjacent land owners, just on the other side of Fred Jackson Parkway at 180 Brookside and we have ** construction yard that's been there for many years and we are really pleased with this project and what it does to the neighborhood, how it's laid out and just the overall improvements to the neighborhood. We are very much in support of it.

December 16, 2019 – Scoping Session 3:30 p.m.

Item 2b

Scannell Properties LLC DP17-3045

Matt Henderson - My name is Matt Henderson I'm a representative from Scannell Properties and I'm just making a comment that I was looking at the request for approval bullet points here of various things parking insight and improvement annexations. I just wanted to make a comment that we should maybe consider including a lot line adjustment as part of the project as we will be moving some of the lot line parcels on the properties. I wanted to make sure we included in the scope.

Ann Abrerell ??: My comments remain the same with this project in terms of the huge concern with the air quality and emission that will happen. I do understand a lot of this will come out in the ER for both projects but a lot what the major concern is the kind of the blankness of the statement of yes there will be and there is just kind of just saying yep there is going to be some air quality issues and keep going. Its amazing how that tremendous health and equity is just so pushed to the side and when these constructions yes we need housing, yes we need new development but yes we want people to live. We don't want them passing by the way side for the sake of a new building. So yet again my same comments around the air quality can already many, many, reports right now even through the bay area air quality air management district in SF that talks about the issues in Richmond.