

Rodeo Property Traffic Impact Analysis

Mott MacDonald 1300 First Street Suite B Gilroy CA 95020 United States of America

T +1 (408) 848 3122 F +1 (408) 848 2202 mottmac.com/americas

SyWest Development 150 Pelican Way San Rafael, CA 94901

Rodeo Property Traffic Impact Analysis

June 12, 2019

SyWest Development

Issue and revision record

Revision	Date	Originator	Checker	Approver	Description
0	06/19/17	Jeffrey Waller	Julie Oates	Leo Trujillo	Administrative Draft Report
1	07/21/17	Julie Oates	Jeffrey Waller	Leo Trujillo	Draft Report
2	12/06/17	Jeffrey Waller	Julie Oates	Leo Trujillo	Revised Draft Report
3	04/13/18	J. Daniel Takacs	Julie Oates	Leo Trujillo	Revised Draft Report
4	05/17/18	J. Daniel Takacs	Julie Oates	Leo Trujillo	Revised Draft Report
5	08/28/18	J. Daniel Takacs	Shruti Malik	Shruti Malik	Revised Draft Report
6	05/29/19	J. Daniel Takacs	Ravi Narayanan	Shruti Malik	Revised Draft Report
7	06/12/19	J. Daniel Takacs	Ravi Narayanan	Shruti Malik	Final Report

Document reference: 382731 | 1 | 3

Information class: Standard

This document is issued for the party which commissioned it and for specific purposes connected with the abovecaptioned project only. It should not be relied upon by any other party or used for any other purpose.

We accept no responsibility for the consequences of this document being relied upon by any other party, or being used for any other purpose, or containing any error or omission which is due to an error or omission in data supplied to us by other parties.

This document contains confidential information and proprietary intellectual property. It should not be shown to other parties without consent from us and from the party which commissioned it.

Contents

1	Rep	port Summary	i
	1.1	Existing Conditions	ii
	1.2	Existing Plus Project Conditions	ii
	1.3	Background Conditions	vi
	1.4	Background Plus Project Conditions	vii
	1.5	Cumulative Without Project Conditions	іх
	1.6	Cumulative Plus Project Conditions	xi
2	Intro	oduction	1
	2.1	Scope of Work	1
	2.2	Study Network	1
	2.3	Level of Service Standard	7
	2.4	Analysis Methodology	7
	2.5	Significance Criteria	7
		2.5.1 City of Salinas	7
		2.5.2 Caltrans	8
	2.6	Funding for Transportation Improvements	8
		2.6.1 City of Salinas Traffic Impact Fee	8
		2.6.2 TAMC Regional Development Impact Fee	8
3	Exis	sting Conditions	10
	3.1	Existing Road Network	10
	3.2	Existing Pedestrian Network	11
	3.3	Existing Bicycle Network	12
	3.4	Existing Transit Network	12
	3.5	Existing Condition Traffic Circulation	13
		3.5.1 Vehicle Circulation	13
		3.5.2 Pedestrian Circulation	16
		3.5.3 Bicycle Circulation	16
4	Exis	sting Plus Project Conditions	17
	4.1	Project Description	17
	4.2	Project Trip Generation	17
	4.3	Project Trip Distribution and Assignment	18
	4.4	Existing Plus Project Condition Traffic Circulation	18
		4.4.1 Vehicle Circulation	18
		4.4.2 Pedestrian Circulation	20
		4.4.3 Bicycle Circulation	21
		4.4.4 Transit Circulation	21

	4.5	City of Salinas Traffic Fee Ordinance	21
	4.6	TAMC Regional Development Impact Fee	21
5	Bac	kground Conditions	30
	5.1	Background Traffic Volumes	30
	5.2	Background Condition Traffic Circulation	30
6	Bac	kground Plus Project Conditions	33
	6.1	Background Plus Project Traffic Volumes	33
	6.2	Background Plus Project Conditions Traffic Circulation	33
		6.2.1 Vehicle Circulation	33
7	Cun	nulative Without Project Conditions	40
	7.1	Derivation of Cumulative Without Project Condition Volumes	40
	7.2	Cumulative Without Project Condition Traffic Circulation	41
		7.2.1 Vehicle Circulation	41
8	Cun	nulative Plus Project Conditions	44
	8.1	Derivation of Cumulative Plus Project Condition Volumes	44
	8.2	Cumulative Plus Project Condition Traffic Circulation	44
		8.2.1 Vehicle Circulation	44
9	Refe	erences	52
	9.1	List of References	52
	9.2	List of Contacts	52

Tables

Table ES-1: Existing Plus Project Condition Intersection Levels of Service With Project's	
Percentage Share of Deficiency at Significantly Impacted Intersections	xiv
Table ES-2: Background Plus Project Condition Intersection Levels of Service With	
Project's Percentage Share of Deficiency at Significantly Impacted Intersections	xv
Table ES-3: Cumualtive Plus Project Condition Intersection Levels of Service With Project's	
Percentage Share of Deficiency at Significantly Impacted Intersections	xvi
Table ES-4: Recommended Intersection Improvements	xvii
Table 1: Project Trip Generation	17
Table 2: Intersection Levels of Service – Existing and Existing Plus Project Conditions	27
Table 3: Recommended Intersection Improvements	29
Table 4: Intersection Levels of Service – Background and Background Plus Project	
Conditions	38
Table 5: Intersection Levels of Service – Cumulative Without Project and Cumulative Plus	
Project Conditions	50

Figures

Figure 1: Project Location Map	3
Figure 2: Project Parcel	4
Figure 3: Study Intersection Traffic Controls and Lane Configurations	5
Figure 4: Existing Conditions – AM and PM Peak Hour Volumes	14
Figure 5: Project Trip Distribution	22
Figure 6: Project Trip Assignment – AM and PM Peak Hour Volumes	23
Figure 7: Existing Plus Project Conditions – AM and PM Peak Hour Volumes	25
Figure 8: Background Conditions – AM and PM Peak Hour Volumes	31
Figure 9: Background Plus Project Conditions – AM and PM Peak Hour Volumes	36
Figure 10: Cumulative Without Project Conditions – AM and PM Peak Hour Volumes	42
Figure 11: Cumulative Plus Project Conditions – AM and PM Peak Hour Volumes	48

1 Report Summary

The project is a General Plan amendment and Rezone change that would allow development of industrial and commercial uses on a 6.8-acre site located on Sun Street adjacent to US 101. The proposed land use designation would allow site to be developed at a floor area ratio 0.4, which would allow for up to 118,600 square feet of industrial floor space. For purposes of this traffic study, 4 percent of the floor space (4,700 square feet) was assumed to be occupied by support office space and this space was modeled as general office space. The remaining floor area (113,900 square feet) was modeled as light industrial space.

The site is designated in the General Plan as Open Space. Access to the site is provided via Sun Street and its connection to Calle Cebu and E. Market Street.

This report summarizes the potential traffic circulation impacts associated with the proposed Rodeo Property General Plan Amendment (GPA) and Rezoning in Salinas, California. Vehicular, pedestrian and bicycle circulation issues were evaluated at the project site and the surrounding street network in Salinas. The project site is located on Sun Street between US 101 and East Market Street. Access to the site is provided via Sun Street and its connection to Calle Cebu and E. Market Street.

This report concludes that the identified traffic impacts can be mitigated and that there are no significant and unavoidable traffic impacts with the Implementation of the proposed mitigation measures. The Applicants payment of TFO fees or the funding of required mitigation measures as described in this report shall occur after the Applicants future submittal of a project specific plan and the City Staff evaluation of the actual impacts. This report utilized the maximum allowable FAR of .40 as consistent with the proposed zoning and general plan changes, it is anticipated that the future project specific application may include a lower FAR.

Study Network

The AM and PM peak periods were analyzed at the following intersections:

- 1. Natividad Road / East Laurel Drive;
- 2. Sherwood Drive Natividad Road / East Bernal Drive La Posada Way;
- 3. North Main Street / Bernal Drive;
- 4. Sherwood Drive / Sherwood Place;
- 5. North Main Street (State Route 183) / Rossi Street;
- 6. Sherwood Drive / East Rossi Street Calle Cebu;
- 7. Kern Street / US 101 Northbound Ramps Mobray Way;
- 8. East Market Street Front Street / East Market Street;
- 9. East Market Street Sherwood Drive / Market Place East Market Street;
- 10. Sun Street / East Market Street;
- 11.Griffin Street Simas Street / East Market Street;
- 12.US 101 Southbound Offramp Merced Street / East Market Street;
- 13.US 101 Southbound Onramp / East Market Street;
- 14. Kern Street / East Market Street;
- 15. Front Street / East Alisal Street; and

Traffic operations for the Existing, Existing Plus Project, Background, Background Plus Project, Cumulative (General Plan Buildout) Without Project and Cumulative (General Plan Buildout) Plus Project development scenarios were analyzed.

1.1 Existing Conditions

The intersection turning movement counts were collected during the AM (7:00 - 9:00 AM) and PM (4:00 - 6:00) peak hours on Friday, June 2 and Monday, June 5, 2017. As the intersection traffic volumes were collected on atypical days of the week and when Salinas area schools were not in session, the collected intersection traffic volumes were adjusted to be consistent with available historical volumes when schools were in session.

Although most of the study intersections currently operate at or better than their respective level of service standards under Existing conditions, the following five intersections currently operate below their standards:

- 1. Natividad Road / E Laurel Drive: LOS E (AM and PM)
- 2. Sherwood Drive Natividad Road / E Bernal Drive La Posada Way: LOS E (AM), LOS F (PM)
- 5. N Main Street (SR 183) / Rossi Street: LOS D (PM)
- 10. Sun Street / E Market Street: Side-street approach LOS F (PM)
- 12. US 101 Southbound Offramp Merced Street / E Market Street: Overall LOS F (PM), Side-street approach LOS F (AM and PM)

A review of the traffic counts found that there is a low to moderate level of pedestrian activity near the project site. Pedestrian activity is highest near the residential and commercial areas on Sherwood Drive and E Market Street, especially during the PM peak hour (compared to the AM peak hour).

A review of the traffic counts found that there is relatively little bicycle activity in the study network, including near the project site.

1.2 Existing Plus Project Conditions

The project is a General Plan amendment and Rezone change that would allow development of industrial and commercial uses on a 6.8-acre site located on Sun Street adjacent to US 101. The proposed land use designation would allow site to be developed at a floor area ratio 0.4, which would allow for up to 118,600 square feet of industrial floor space. For purposes of this traffic study, 4 percent of the floor space (4,700 square feet) was assumed to be occupied by support office space and this space was modeled as general office space. The remaining floor area (113,900 square feet) was modeled as light industrial space. A specific development project is not proposed for the site at this time.

The site is designated in the General Plan as Open Space. Access to the site is provided via Sun Street and its connection to Calle Cebu and E. Market Street.

Project Trip Generation

The estimate was derived using trip rates from the Institute of Transportation Engineers (ITE) publication *Trip Generation Manual*, 10th Edition, 2017. Note that trip generation estimates for the industrial and office components of the project have been separately calculated.

In total, the project is estimated to generate 611 daily trips, with 85 trips (74 in, 11 out) during the AM peak hour and 77 trips (10 in, 67 out) during the PM peak hour.

Vehicle Circulation

Although most of the study intersections would continue operate at or better than their respective level of service (LOS) standards, the following five intersections that currently operate below acceptable LOS would be significantly impacted by the proposed project based upon the significance criteria utilized for this study:

- 1. Natividad Road / E Laurel Drive: LOS E (AM and PM)
- Sherwood Drive Natividad Road / E Bernal Drive La Posada Way: LOS E (AM), LOS F (PM)
- 5. N Main Street (SR 183) / Rossi Street: LOS D (PM)
- 10. Sun Street / E Market Street: Side-street approach LOS F (PM)
- US 101 Southbound Offramp Merced Street / E Market Street: Overall LOS F (PM), Side-street approach LOS F (AM and PM).

Figure ES-1 shows the levels of service with and without the project at each of the significantly impacted intersections for the Existing Plus Project Condition. **Figure ES-1** also shows the contribution of the project to the intersection deficiency and project's percentage of total overall intersection delay.

See **Figure ES-4** for the recommended improvements at these intersections for the Existing Condition. Implementation of these improvements would reduce the project's impact contribution at these intersections to less-than-significant. The impact and the recommended mitigation measure at each intersection is described below.

• Intersection #1 – Natividad Road / E Laurel Drive:

This intersection would operate at a deficient LOS E during the AM and PM peak hours, unchanged from Existing Conditions. The project would add 16 AM peak hour and 17 PM peak hour trips to this intersection.

Impact: The impact of the Project to the intersection is significant because the Project will add peak hour trips to the intersection that operates at a deficient level without the project.

Mitigation: Add a third northbound and third southbound lane to Natividad Road through this intersection. Intersection operations would improve during the AM and PM peak hour to LOS D.

Salinas TFO Project: This improvement is included in the City of Salinas TFO (Project 61).

Project Responsibility: Pay the Salinas traffic impact fees, which would represent the project's fair-share contribution of this improvement.

 Intersection #2 – Sherwood Drive – Natividad Road / E Bernal Drive – La Posada Way: This intersection would operate at a deficient LOS E (AM) and F (PM), unchanged from Existing Conditions. The project would add 16 AM peak hour and 17 PM peak hour trips to this intersection.

Impact: The impact of the Project to the intersection is significant because the Project will add peak hour trips to the intersection that operates at a deficient level without the project.

Mitigation: Convert the signal phasing on the east and west intersection approaches from concurrent phasing to split phasing. Intersection operations would improve during the AM and PM peak hour to LOS D.

Project Responsibility: To ensure that the intersection of Sherwood Drive – Natividad Road / E. Bernal Drive-La Posada Way will operate at acceptable levels of service, the applicant shall either: (1) Prior to the City's issuance of the first grading permit for a specific development project at project site, pay a traffic impact fee provided the City has updated its Traffic Fee Ordinance to include the signal modifications at this intersection as one of the improvements that is funded by the TFO, or (2) if the signal modifications at this intersection has not been included in the TFO, the applicant shall be responsible for either: (a) Fund the signal phasing and ensure that the signal modification is in operation prior to the issuance of the first Certificate of Occupancy for a specific development project at the project site, or (b) Concurrent with the issuance of the first grading permit for a specific development project at project at project at the City in order for the City to obtain the requisite permits and modify the signal phasing ensuring that the signal modification is operational prior to the issuance of the first Certificate of Occupancy for a specific development project at the project at project at project site, deposit funds with the City in order for the City to obtain the requisite permits and modify the signal phasing ensuring that the signal modification is operational prior to the issuance of the first Certificate of Occupancy for a specific development project at the project at the project site.

Intersection #5 – N Main Street (SR 183) / Rossi Street:

This intersection, which is under Caltrans jurisdiction, would operate at a deficient LOS D during the PM peak hour, unchanged from Existing Conditions. The project would add 6 trips to this intersection during the PM peak hour and increase the PM peak hour delay by 0.1 seconds.

Impact: The impact of the Project to the intersection is significant because the Project will increase the average vehicle delay during the PM peak hour by at least 0.1 seconds.

Mitigation: Add a third northbound and third southbound lane on N. Main Street through this intersection. Intersection operations would improve during the PM peak hour to LOS C.

Salinas TFO Project: This improvement is included in the City of Salinas TFO (Project 31).

Project Responsibility: Pay the Salinas traffic impact fees, which would represent the project's fair-share contribution of this improvement.

Intersection #10 – Sun Street / E Market Street:

Side-street operations at this intersection (the southbound Sun Street approach) would operate at a deficient LOS F during the PM peak hour, unchanged from Existing Conditions. The project would add 31 trips to this approach during the PM peak hour.

Impact: The impact of the Project to the intersection is significant because the Project will add peak hour trips to the intersection whose southbound approach operates at LOS F without the Project.

Mitigation: Signalize the intersection. The intersection would operate at LOS A during the AM and PM peak hours with signalization.

Salinas TFO Project: This improvement is not included in the City of Salinas TFO.

Project Responsibility: To ensure that the intersection of Sun Street and East Market Street will operate at acceptable levels of service, the applicant shall be responsible for either: (a) Fund the improvements and obtain the requisite encroachment or other permits for installation of a traffic signal and ensure that the signal is in operation prior to the issuance of the first Certificate of Occupancy for a specific development project at the project site, or (b) Concurrent with the issuance of the first grading permit for a specific development project at project site, deposit funds with the City in order for the City to obtain the requisite permits for,

and installation of, a traffic signal that will be operational prior to the issuance of the first Certificate of Occupancy for a specific development project at the project site. v

Intersection #12 – US 101 Southbound Offramp – Merced Street / E Market Street:

This intersection would operate at a deficient LOS F during the PM peak hour, while sidestreet operations (the southbound US 101 Southbound Offramp approach) would operate at a deficient LOS F during the AM and PM peak hours, unchanged from Existing Conditions. The project would add 30 AM peak hour and 27 PM peak hour trips to this intersection.

Impact: The impact of the Project to the intersection is significant because the Project will increase the average vehicle delay during the AM and PM peak hours by at least 0.1 seconds.

Mitigation: Signalize the intersection. Intersection operations would improve during the AM and PM peak hours to LOS B.

Salinas TFO Project: This improvement is not included in the City of Salinas TFO.

Project Responsibility: To ensure that the intersection of U.S. 101 Southbound Offramp – Merced Street/East Market Street will operate at acceptable levels of service, the applicant shall either: (1) Prior to the City's issuance of the first grading permit for a specific development project at project site, pay a traffic impact fee provided the City has updated its Traffic Fee Ordinance to include a traffic signal at this intersection as one of the improvements that is funded by the TFO, or (2) if the traffic signal at this intersection has not been included in the TFO, the applicant shall be responsible for either: (a) Fund the improvements and obtain the requisite encroachment or other permits for installation of a traffic signal and ensure that the signal is in operation prior to the issuance of the first Certificate of Occupancy for a specific development project at the project site, or (b) Concurrent with the issuance of the first grading permit for a specific development project at project site, deposit funds with the City in order for the City to obtain the requisite permits and install the traffic signal ensuring that the signal is operational prior to the issuance of the first Certificate of Occupancy for a specific development project at the project site.

Pedestrian Circulation

Pedestrian traffic that is generated by development of the project site would likely be traveling from areas easily reached on foot from the project site, such as adjacent neighborhoods and bus stops. It is anticipated that the complete sidewalk and crosswalk network in the greater study area would facilitate pedestrian access from these areas. However, potential pedestrian impacts should be assessed at the time the project site is proposed to be developed by a specific project.

Bicycle Circulation

Development on the project site is anticipated to generate little bicycle traffic. As with the pedestrian traffic, the bicycle traffic that would be generated by the project would be traveling to areas easily reached on bike from the project site, such as residential areas that are more than a 10-minute bike ride from the project site. Although there are few bike facilities in the study area nearest the project site, the small level of bicycle traffic will be low enough to minimize any effects on existing vehicle traffic. Potential bicycle traffic impacts should be assessed at the time the project site is proposed to be developed by a specific project.

Transit Circulation

Development on the project site is anticipated to generate little transit usage. The transit usage that would be generated by the project would likely be walking to and from the bust stops within a 10-minute walk from the project site (as enumerated in Section 2.4). The small level of transit usage generated by the project would be low enough to minimize any effects on existing transit demand for bus routes in the area. Potential transit traffic impacts should be assessed at the time the project site is proposed to be developed by a specific project.

Impact Fees

The future development project constructed on the project site would be responsible for payment of the City of Salinas TFO and the Transportation Agency for Monterey County (TAMC) Regional Development Impact fees.

1.3 Background Conditions

Traffic volumes under Background conditions were derived by applying growth factors to the existing volumes on the study corridors in this analysis. More specifically, the corridors and their associated growth factors are the following:

- 1. E Laurel Drive 2% (AM), 3% (PM)
- 2. Natividad Road 2% (AM), 3% (PM)
- 3. Sherwood Drive 2% (AM), 3% (PM)
- 4. E Rossi Street and W Rossi Street 2% (AM), 3% (PM)
- 5. N Main Street:
 - a. North of US 101 2% (AM), 3% (PM)
 - b. South of US 101 10% (AM), 15% (PM)
- 6. E Market Street 2% (AM), 3% (PM)
- 7. Front Street 2% (AM), 3% (PM)
- 8. E Alisal Street 2% (AM), 3% (PM)
- 9. Kern Street 2% (AM), 3% (PM)
- 10.US 101 Onramps and Offramps 2% (AM), 3% (PM)

The growth factors were primarily applied to the mainline traffic on each corridor. The lower of the two growth factors on intersecting streets was applied to the turning movements between those streets. The growth factors used are consistent with the net increase in traffic on these corridors attributable to approved projects in past traffic analyses in the study area.

Vehicle Circulation

Although most of the study intersections would continue to operate at or better than their respective level of service standards under Background conditions, the following six intersections would operate below their standards:

- 1. Natividad Road / E Laurel Drive: LOS E (AM and PM)
- Sherwood Drive Natividad Road / E Bernal Drive La Posada Way: LOS E (AM), LOS F (PM)
- 5. N. Main Street (SR 183) / Rossi Street: LOS D (AM and PM)
- Kern Street / US 101 Northbound Ramps Mobray Way: Side Street approach LOS F (PM)

- 10. Sun Street / E Market Street: Side-street approach LOS F (PM)
- US 101 Southbound Offramp Merced Street / E Market Street: Overall LOS F (PM), Side-street approach LOS F (AM and PM)

1.4 Background Plus Project Conditions

Vehicle Circulation

The same five intersections significantly impacted under Existing Conditions would be significantly impacted by the project under Background Conditions:

- 1. Natividad Road / E Laurel Drive: LOS E (AM and PM)
- Sherwood Drive Natividad Road / E Bernal Drive La Posada Way: LOS E (AM), LOS F (PM)
- 5. N. Main Street (SR 183) / Rossi Street: LOS D (PM)
- 10. Sun Street / E Market Street: Side-street approach LOS F (PM)
- US 101 Southbound Offramp Merced Street / E Market Street: Overall LOS F (PM), Side-street approach LOS F (AM and PM).

Figure ES-2 shows the levels of service with and without the project at each of the significantly impacted intersections for the Background Plus Project Condition. **Figure ES-2** also shows the contribution of the project to the intersection deficiency and project's percentage of total overall intersection delay.

See **Figure ES-4** for the recommended improvements at these intersections under Background Conditions. Implementation of these improvements would reduce the project's impact at these intersections to less-than-significant. The impact and the recommended mitigation measure at each intersection is described below.

Intersection #1 – Natividad Road / E Laurel Drive:

This intersection would operate at a deficient LOS E during the AM and PM peak hours, unchanged from Background Conditions. The project would add 16 AM peak hour and 17 PM peak hour trips to this intersection.

Impact: The impact of the Project to the intersection is significant because the Project will add peak hour trips to the intersection that operates at a deficient level without the project.

Mitigation: Add a third northbound and third southbound lane to Natividad Road through this intersection. Intersection operations would improve during the AM and PM peak hour to LOS D.

Salinas TFO Project: This improvement is included in the City of Salinas TFO (Project 61).

Project Responsibility: Pay the Salinas traffic impact fees, which would represent the project's fair-share contribution of this improvement.

 Intersection #2 – Sherwood Drive – Natividad Road / E Bernal Drive – La Posada Way: This intersection would operate at a deficient LOS E (AM) and F (PM), unchanged from Background Conditions. The project would add 16 AM peak hour and 17 PM peak hour trips to this intersection.

Impact: The impact of the Project to the intersection is significant because the Project will add peak hour trips to the intersection that operates at a deficient level without the project.

Mitigation: Convert the signal phasing on the east and west intersection approaches from concurrent phasing to split phasing. Intersection operations would improve during the AM and PM peak hour to LOS D.

Project Responsibility: To ensure that the intersection of Sherwood Drive – Natividad Road / E. Bernal Drive-La Posada Way will operate at acceptable levels of service, the applicant shall either: (1) Prior to the City's issuance of the first grading permit for a specific development project at project site, pay a traffic impact fee provided the City has updated its Traffic Fee Ordinance to include the signal modifications at this intersection as one of the improvements that is funded by the TFO, or (2) if the signal modifications at this intersection has not been included in the TFO, the applicant shall be responsible for either: (a) Fund the improvements and obtain the requisite encroachment or other permits for modifying the signal phasing and ensure that the signal modification is in operation prior to the issuance of the first Certificate of Occupancy for a specific development project at the project at project at project site, deposit funds with the City in order for the City to obtain the requisite permits and modify the signal phasing ensuring that the signal modification is operational prior to the issuance of the first Certificate of Occupancy for a specific development project at the project at project at project site, deposit funds with the City in order for the City to obtain the requisite permits and modify the signal phasing ensuring that the signal modification is operational prior to the issuance of the first Certificate of Occupancy for a specific development project at the project at the project site.

Intersection #5 – N Main Street (SR 183) / Rossi Street:

This intersection, which is under Caltrans jurisdiction, would operate at a deficient LOS D during the AM and PM peak hours, unchanged from Background Conditions. The project would add 17 trips to this intersection during the AM peak hour and 15 trips to this intersection during the PM peak hour. The trips added by the Project would not increase the average vehicle delay during the AM peak hour, but would increase the PM peak hour vehicle delay by 0.1 seconds.

Impact: The impact of the Project to the intersection is significant because the Project will increase the average vehicle delay during the PM peak hour by at least 0.1 seconds.

Mitigation: Add a third northbound and third southbound lane on N. Main Street through this intersection. Intersection operations would improve during the PM peak hour to LOS C.

Salinas TFO Project: This improvement is included in the City of Salinas TFO (Project 31).

Project Responsibility: Pay the Salinas traffic impact fees, which would represent the project's fair-share contribution of this improvement.

Intersection #10 – Sun Street / E Market Street:

Side-street operations at this intersection (the southbound Sun Street approach) would operate at a deficient LOS F during the PM peak hour, unchanged from Background Conditions. The project would add 31 trips to this approach during the PM peak hour.

Impact: The impact of the Project to the intersection is significant because the Project will add peak hour trips to the intersection whose southbound approach operates at LOS F without the Project.

Mitigation: Signalize the intersection. The intersection would operate at LOS A during the AM and PM peak hours with signalization.

Salinas TFO Project: This improvement is not included in the City of Salinas TFO.

Project Responsibility: To ensure that the intersection of Sun Street and East Market Street will operate at acceptable levels of service, the applicant shall be responsible for either: (a) Fund the improvements and obtain the requisite encroachment or other permits for installation of a traffic signal and ensure that the signal is in operation prior to the issuance of the first Certificate of Occupancy for a specific development project at the project site, or (b) Concurrent with the issuance of the first grading permit for a specific development project at project at project site, deposit funds with the City in order for the City to obtain the requisite permits for and installation of a traffic signal that will be operational prior to the issuance of the first Certificate of Occupancy for a specific development project at the project site.

• Intersection #12 – US 101 Southbound Offramp – Merced Street / E Market Street:

This intersection would operate at a deficient LOS F during the PM peak hour, while sidestreet operations (the southbound US 101 Southbound Offramp approach) would operate at a deficient LOS F during the AM and PM peak hours, unchanged from Background Conditions. The project would add 30 AM peak hour and 27 PM peak hour trips to this intersection.

Impact: The impact of the Project to the intersection is significant because the Project will increase the average vehicle delay on the southbound off-ramp approach during the AM and PM peak hours by at least 0.1 seconds.

Mitigation: Signalize the intersection. Intersection operations would improve during the AM and PM peak hours to LOS B.

Salinas TFO Project: This improvement is not included in the City of Salinas TFO.

Project Responsibility: To ensure that the intersection of U.S. 101 Southbound Offramp – Merced Street/East Market Street will operate at acceptable levels of service, the applicant shall either: (1) Prior to the City's issuance of the first grading permit for a specific development project at project site, pay a traffic impact fee provided the City has updated its Traffic Fee Ordinance to include a traffic signal at this intersection as one of the improvements that is funded by the TFO, or (2) if the traffic signal at this intersection has not been included in the TFO, the applicant shall be responsible for either: (a) Fund the improvements and obtain the requisite encroachment or other permits for installation of a traffic signal and ensure that the signal is in operation prior to the issuance of the first Certificate of Occupancy for a specific development project at the project site, or (b) Concurrent with the issuance of the first grading permit for a specific development project at project site, deposit funds with the City in order for the City to obtain the requisite permits and install the traffic signal ensuring that the signal is operational prior to the issuance of the first Certificate of Occupancy for a specific development project at the project site.

1.5 Cumulative Without Project Conditions

The Cumulative Without Project condition traffic volumes are primarily on traffic forecasts documented in the City of Salinas General Plan Circulation Study prepared by Higgins Associates in 2002. Traffic forecasts documented in the following reports were also referenced:

- 1. Monterey County Jail Housing Addition Traffic Impact Analysis, Hatch Mott MacDonald, April 29, 2014.
- 2. Haciendas Phase III/IV Traffic Impact Analysis, Hatch Mott MacDonald, April 8, 2014.

- 3. Sun Street Solid Waste Transfer Station Access Plan Traffic Impact Analysis, Higgins Associates, August 27, 2007.
- 4. Tynan Village Mixed Use Development Traffic Impact Study Report, Higgins Associates, November 22, 2004.
- 5. Salinas Sphere of Influence Amendment and Annexation Supplemental TIA, Fehr & Peers, November 14, 2007.

The Cumulative Condition traffic volume forecasts reflect new road links and the level of service calculations for the Cumulative Condition include intersection improvements that are included in the City of Salinas Traffic Fee Ordinance and are planned for implementation in conjunction with buildout of the city's General Plan. These improvements include the following:

- 1. TFO Project No. 30: Rossi Street Widening widen to four lanes between Main Street and Sherwood Drive.
- 2. TFO Project No. 31: Main Street Widening widen from a four to six-lane arterial between Casentini Street and Market Street.
- 3. TFO Project No. 33A: Bernal Drive Extension extend as a four-lane arterial from Sherwood Drive/Natividad Road intersection to Kern Street.
- 4. TFO Project No. 33B: Bernal Drive Widening widen, construct sidewalk and retaining wall on north side between Main Street and Rosarita Drive.
- 5. TFO Project No. 34: Constitution Boulevard Extension extend from Laurel Drive to Bernal Drive Extension.
- 6. TFO Project No. 45: Laurel Drive Widening widen to six lanes between Natividad and Constitution. Add left turn channelization east of Constitution.
- TFO Project No. 46: Main Street Widening widen to six lanes between Market Street and Bernal by eliminating on-street parking and widening UP Structure north of Market Street.
- 8. TFO Project No. 61: Natividad Road/Laurel Drive Intersection widen the Natividad Road north and south intersection legs to provide the following lane configuration on the intersection approaches:
 - a. Northbound approach 1 left turn lane, 3 through lanes, 1 right turn lane
 - b. Southbound approach 2 left turn lanes, 2 through lanes, 1 through/right turn lane.
 - c. Eastbound approach 1 left turn lane, 2 through lanes, 1 right turn lane.
 - d. Westbound approach 2 left turn lanes, 2 through lanes, 1 right turn lane.

Vehicle Circulation

Although some of the study intersections would operate at or better than their respective level of service standards under Cumulative Without Project conditions, the following intersections would operate below their standards:

#5: N Main Street (SR 183) / Rossi Street: LOS D (PM)

#7: Kern Street / US 101 Northbound Ramps – Mobray Way: Overall LOS F, Side Street approach LOS F (PM)

#10: Sun Street / E Market Street: Side-street approach LOS F (PM)

#12: US 101 Southbound Offramp – Merced Street / E Market Street: Overall LOS E (AM) and LOS F (PM), Side-street approach LOS F (AM and PM)

#14: Kern Street / E Market Street: LOS F (PM)

1.6 Cumulative Plus Project Conditions

Vehicle Circulation

Although some of the study intersections would operate at or better than their respective level of service standards under Cumulative Plus Project conditions, the following intersections would operate below their standards and the project would contribute to the cumulative impact:

#5: N Main Street (SR 183) / Rossi Street: LOS D (PM)

#7: Kern Street / US 101 Northbound Ramps – Mobray Way: Overall LOS F, Side Street approach LOS F (PM)

#10: Sun Street / E Market Street: Side-street approach LOS F (PM)

#12: US 101 Southbound Offramp – Merced Street / E Market Street: Overall LOS E (AM) and LOS F (PM), Side-street approach LOS F (AM and PM)

#14: Kern Street / E Market Street: LOS F (PM)

Figure ES-3 shows the levels of service with and without the project at each of the significantly impacted intersections for the Cumulative Plus Project Condition. **Figure ES-3** also shows the contribution of the project to the intersection deficiency and project's percentage of total overall intersection delay.

See **Figure ES-4** for the recommended improvements at these intersections under Cumulative Conditions. Implementation of these improvements would reduce the project's impact at these intersections to less-than-significant. The impact and the recommended mitigation measure at each intersection is described below.

Intersection #5 – N Main Street (SR 183) / Rossi Street:

This intersection, which is under Caltrans jurisdiction, would operate at LOS C during the AM peak hour and a deficient LOS D during the PM peak hour unchanged from Cumulative Conditions. The project would add 17 trips to this intersection during the AM peak hour and 15 trips to this intersection during the PM peak hour. The trips added by the Project would not increase the average vehicle delay during the PM peak hour vehicle delay by 0.1 seconds.

Impact: The impact of the Project to the intersection is significant because the Project will increase the average vehicle delay during the PM peak hour by at least 0.1 seconds. The Project's impact to this intersection is significant under Existing and Background Conditions.

Mitigation:

- Add a third northbound through lane and third southbound through lane to N. Main Street at this intersection. The improvement would be achieved by converting the existing right turn lanes on northbound and southbound N. Main Street to through/right turn lanes.
- Add a second left turn lane on the westbound Rossi Street approach. TFO Project 30 would widen Rossi Street to a four-lane divided arterial within a right of way of 106 feet.

With the second left turn lane included in the mitigation, the PM peak hour delay would be 41.8 seconds, which would be lower than the Cumulative Condition without project PM peak hour delay of 42.5 seconds. Therefore, the Project's cumulative impact would be mitigated.

Salinas TFO Project: Projects 30 and 31. The City would need to modify Project 30 to include the second left turn lane on the westbound Rossi Street approach to N. Main Street.

Salinas TFO Project: Salinas TFO Project 30 and Project 31.

Project Responsibility: Pay the Salinas traffic impact fees, which would represent the project's fair-share contribution of this improvement.

Intersection #7 – Kern Street / US 101 Northbound Ramps – Mobray Way:

This intersection would operate at an overall LOS F with side-street operations (the eastbound US 101 Northbound Ramps approach) of LOS F during the PM peak hour, unchanged from Cumulative Without Project Conditions. The project would add 2 trips to the eastbound off-ramp approach during the PM peak hour. The project by itself would not significantly impact the intersection, but the project would contribute to the cumulative operating deficiency at the intersection. Traffic diversions associated with the Bernal Avenue Extension and the Constitution Boulevard Extension will contribute to the deficient operations at this intersection under Cumulative Conditions.

Impact: The impact of the Project to the intersection is significant because the Project will increase the average vehicle delay on the eastbound off-ramp approach during the PM peak hour by at least 0.1 seconds.

Mitigation: Signalize the intersection. Intersection operations would improve during the AM peak hour to LOS B and to LOS C during the PM peak hour.

Salinas TFO Project: This improvement is not included in the City of Salinas TFO. It is recommended that this improvement be added to Salinas TFO Project 33A (Bernal Avenue Extension) and 34 (Constitution Boulevard Extension). Traffic diversions associated with the extensions of Bernal Avenue and Constitution Boulevard will create new turning movement patterns at the Kern Avenue/Northbound US 101 ramps intersection and these new turning patterns will necessitate modification of the existing intersection traffic control. For this reason, the costs for the new intersection traffic control should be included in the TFO.

Project Responsibility: This improvement is not currently included in the City's Capital Improvement Program nor the TFO. To mitigate the Project's cumulative impact, a mechanism would need to be in place that ensures the ultimate full funding and completion of the improvement. This could be accomplished by adding the improvement to the City TFO or Capital Improvement Program. The Project's cumulative impact would be mitigated by the following:

Alternative 1: Add the improvement to the TFO and pay the TFO fee. Alternative 2: Include the improvement in the Capital Improvement Program and pay a pro-rata contribution toward implementation of the project that would be combined with future development impact fees to fully fund implementation of the improvement. The pro-rata contribution would be based upon the project's share of cumulative traffic growth, where cumulative traffic growth equals Cumulative With Project volumes minus Existing volumes. The equitable share contribution calculation is based on the average of AM and PM peak hour volumes. The project's equitable share of cumulative traffic growth is 1 percent (1%).

Intersection #10 – Sun Street / E Market Street:

Side-street operations at this intersection (the southbound Sun Street approach) would operate at a deficient LOS F during the PM peak hour, unchanged from Cumulative Conditions. The project would add 31 trips to this approach during the PM peak hour. The Project's impact to this intersection is significant under Existing and Background Conditions.

Impact: The impact of the Project to the intersection is significant because the Project will add peak hour trips to the intersection whose southbound approach operates at LOS F without the Project.

Mitigation: Signalize the intersection. The intersection would operate at LOS A during the AM and PM peak hours with signalization.

Salinas TFO Project: This improvement is not included in the City of Salinas TFO.

Project Responsibility: The Project's impact to this intersection was identified as significant under Existing and Background Conditions. The mitigation required for Cumulative Conditions (signalization) is the same as the mitigation recommended for Existing and Background Conditions. Therefore, the Project's responsibility to mitigate cumulative impacts is the same as the responsibility identified for the Existing and Background Conditions, which is as follows: To ensure that the intersection of Sun Street and East Market Street will operate at acceptable levels of service, the applicant shall be responsible for either: (a) Fund the improvements and obtain the requisite encroachment or other permits for installation of a traffic signal and ensure that the signal is in operation prior to the issuance of the first Certificate of Occupancy for a specific development project at the project site, or (b) Concurrent with the issuance of the first grading permit for a specific development project at project site, deposit funds with the City in order for the City to obtain the requisite permits for installation of a traffic signal that will be operational prior to the issuance of the first Certificate of Occupancy for a specific development project at the project site.

Intersection #12 – US 101 Southbound Off-ramp – Merced Street / E Market Street:

This intersection would operate at a deficient LOS E during the AM peak hour and LOS F during the PM peak hour, while side-street operations (the southbound US 101 Southbound Off-ramp approach) would operate at a deficient LOS F during the AM and PM peak hours, unchanged from Cumulative Conditions. The project would add 30 AM peak hour and 27 PM peak hour trips to this intersection. The Project's impact to this intersection is significant under Existing and Background Conditions.

Impact: The impact of the Project to the intersection is significant because the Project will increase the average vehicle delay on the southbound off-ramp approach during the AM and PM peak hours by at least 0.1 seconds.

Mitigation: Signalize the intersection. Intersection operations would improve during the AM and PM peak hours to LOS B.

Salinas TFO Project: This improvement is not included in the City of Salinas TFO.

Project Responsibility: The Project's impact to this intersection was identified as significant under Existing and Background Conditions. The mitigation required for Cumulative Conditions (signalization) is the same as the mitigation recommended for Existing and Background Conditions. Therefore, the Project's responsibility to mitigate cumulative impacts is the same as the responsibility identified for the Existing and Background Conditions, which is as follows: To ensure that the intersection of U.S. 101 Southbound Offramp - Merced Street/East Market Street will operate at acceptable levels of service, the applicant shall either: (1) Prior to the City's issuance of the first grading permit for a specific development project at project site, pay a traffic impact fee provided the City has updated its Traffic Fee Ordinance to include a traffic signal at this intersection as one of the improvements that is funded by the TFO, or (2) if the traffic signal at this intersection has not been included in the TFO, the applicant shall be responsible for either: (a) Fund the improvements and obtain the requisite encroachment or other permits for installation of a traffic signal and ensure that the signal is in operation prior to the issuance of the first Certificate of Occupancy for a specific development project at the project site, or (b) Concurrent with the issuance of the first grading permit for a specific development project at project site, deposit funds with the City in order for the City to obtain the requisite permits

and install the traffic signal ensuring that the signal is operational prior to the issuance of the first Certificate of Occupancy for a specific development project at the project site.

Intersection #14 – Kern Street / E Market Street:

This intersection would operate at a deficient LOS F during the PM peak hour, unchanged from Cumulative without Project Conditions. The project would add 17 PM peak hour trips to this intersection. The project by itself would not significantly impact the intersection, but the project would contribute to the cumulative operating deficiency at the intersection. Traffic diversions associated with the Bernal Avenue Extension and the Constitution Boulevard Extension will contribute to the deficient operations at this intersection under Cumulative Conditions.

Impact: The impact of the Project to the intersection is significant because the Project will add trips to the intersection that operates at a deficient level without the project.

Mitigation: Restripe the westbound E. Market Street approach as one exclusive left turn lane, one through lane and one exclusive right turn lane. With this improvement, the intersection would operate at LOS C during the AM peak hour and LOS D during the PM peak hour.

Salinas TFO Project: This improvement is not included in the City of Salinas TFO. It is recommended that this improvement be added to Salinas TFO Project 33A (Bernal Avenue Extension) and 34 (Constitution Boulevard Extension). Traffic diversions associated with the extensions of Bernal Avenue and Constitution Boulevard will create new turning movement patterns at the Kern Avenue/E. Market Street intersection and these new turning patterns, including an increase in the volume of traffic turning right from westbound E. Market Street to northbound Kern Avenue, will necessitate modification of the existing intersection lane configuration. For this reason, the costs for the new intersection configuration should be included in the TFO.

Project Responsibility: This improvement is not currently included in the City's Capital Improvement Program nor the TFO. To mitigate the Project's cumulative impact, a mechanism would need to be in place that ensures the ultimate full funding and completion of the improvement. This could be accomplished by adding the improvement to the City TFO or Capital Improvement Program. The Project's cumulative impact would be mitigated by the following:

Alternative 1: If the improvement is added to the TFO, pay the TFO fee. Alternative 2: Include the improvement in the Capital Improvement Program and pay a pro-rata contribution toward implementation of the project that would be combined with future development impact fees to fully fund implementation of the improvement. The pro-rata contribution would be based upon the project's share of cumulative traffic growth, where cumulative traffic growth equals Cumulative With Project volumes minus Existing volumes. The equitable share contribution calculation is based on the average of the AM and PM peak hour volumes. The project's share of cumulative traffic growth is three percent (3%).

											Intersection -	Average of A	Il Movements		Un	signalized Inte	ersection Side	e Street Approa	ach	Project Contri Intersectio	
			Existing			Existing Cond	itions	Existing Plue Project Condition		Maximum Satisfactory	Amount of Ex + Proj Delay Over	Increment Attributable	Percentage of Deficiency	Project Percentage	Maximum Satisfactory	Amount of Ex + Proj Delay Over	Increment Attributable	Percentage of Deficiency	Project Percentage	Total Existing Plus Project	Project Vehicle Trips
	N-S Street	E-W Street	Intersection Control	LOS Stnd.	Peak Hour	Delay (sec)	LOS	Delay (sec)	LOS	Delay (sec)	Maximum Limit (sec)	to Project (sec)	Attributable to Project	of Total Delay	Delay (sec)	Maximum Limit (sec)	to Project (sec)	Attributable to Project	of Total Delay	Intersection Volume	Added to Intersection
1	Natividad	East	Signal	D	AM	61.1	E	62.1	E	55.0	7.1	1.0	14.08%	1.61%	-	-	-	-	-	4,008	17
	Road	Laurel Drive			PM	62.5	E	62.7	E	55.0	7.7	0.2	2.60%	0.32%	-	-	-	-	-	5,273	16
			With Imp	provement	AM PM			<u>48.2</u> 52.9	D D												
2	Sherwood	East	Signal	D	AM	57.8	Е	58.7	E	55.0	3.7	0.9	24.32%	1.53%						2.961	17
2	Drive -	Bernal	Signal		PM	92.1	F	93.2	F	55.0	38.2	1.1	24.32%	1.18%	-	-	-	-	-	3,262	16
	Natividad Road	Drive - La Posada	With Im	provement	AM			34.2	с												
	Nouu	Way	, , , , , , , , , , , , , , , , , , ,	1	PM			44.0	D												
5	North	Rossi	Signal	C/D	AM	30.5	С	30.5	С	-	-	-	-		-	-	-	-	-	-	-
	Main Street	Street		(Caltrans)	PM	39.9	D	40.0	D	35.0	5.0	0.1	2.00%	0.25%	-	-	-	-	-	3,876	15
	(SR 183)		With Imp	provement	AM PM			26.5 32.7	C C												
		1							-												
10	Sun Street	East Market	Two-Way Stop	D (E/E)	AM PM	1.7 (24.7/32.2) 3.9 (33.0/79.8)	A (C/D) A (D/F)	1.9 (25.8/34.7) 8.4 (33.4/142.2)	A (D/D) A (D/F)	-	-	-	-	-	- 50.0	- 92.2	- 62.4	- 0.68	- 0.44	- 1,866	- 36
		Street	14/14/2010		AM	. ,		70													
				provement	PM			<u>7.0</u> 7.0	A A												
12	US 101	East	Two-Way Stop	C/D (E/E)	AM	19.5 (18.4/78.9)	C (C/F)	21.9 (19.2/90.8)	C (C/F)	-	-	-	-	-	50.0	40.8	11.9	0.29	0.13	1,447	30
	Southbound	Market Street		(Caltrans)	PM	69.3 (20.9/*)	F (C/F)	72.5 (22.2/*)	F (C/F)	25.0	47.5	3.2	6.70%	4.41%	50.0	-	-	-	-	2,109	27
	Offramp - Merced	Sileei	With Imp	l provement				10.3	В	ļ											
	Street				PM			12.8	В												

Table ES-1: Existing Plus Project Condition Intersection Levels of Service With Project's Percentage Share of Deficiency at Significantly Impacted Intersections

Notes:

1. LOS Stnd. = Level of Service Standard.

2. XX (YY) = Overall (Side Street).

3. Analysis performed using 2010 Highway Capacity Manual methodologies.

 Overall level of service standard for the City of Salinas is LOS D. Maximum delay for LOS D at a signalized intersection = 55.0 sec per vehicle

Maximum delay for LOS D at an unsignalized intersection = 35.0 sec per vehicle

5. Overall level of service standard for the Caltrans is the transition between LOS C and LOS D (LOS C/D).

Maximum delay for LOS C at a signalized intersection = 35.0 sec per vehicle

Maximum delay for LOS C at an unsignalized intersection = 25.0 sec per vehicle

6. Worst approach level of service standard is generally LOS E. Level of service "F" is the level of service at which improvements would normally be required.

Maximum delay for LOS E at an unsignalized intersection approach = 50.0 sec per vehicle

7. *: Delay exceeds 300 seconds per vehicle. Percentage of delay deficiency calculation not shown for conditions when the delay is greater than 300 seconds per vehicle due to the problematic nature of the delay calculation at high levels of saturation.

											Intersection -	Average of A	Il Movements		Un	signalized Inte	ersection Side	e Street Approa	ach	Project Contri Intersectio	bution to Total on Volume
	N-S Street	E-W Street	Existing Intersection Control	LOS Stnd.	Peak Hour	Backgrour Condition Delay (sec)		Background P Project Condition Delay (sec)		Maximum Satisfactory Delay (sec)	Amount of Back + Proj Delay Over Maximum Limit (sec)	Increment Attributable to Project (sec)	Percentage of Deficiency Attributable to Project	Project Percentage of Total Delay	Maximum Satisfactory Delay (sec)	Amount of Back + Proj Delay Over Maximum Limit (sec)	Increment Attributable to Project (sec)	Percentage of Deficiency Attributable to Project	Project Percentage of Total Delay	Total Background Plus Project Intersection Volume	Project Vehicle Trips Added to Intersection
1	Natividad Road	East Laurel Drive	Signal	D	AM PM	63.9 66.7	E	65.1 66.9	E	55.0 55.0	10.1 11.9	1.2 0.2	11.88% 1.68%	1.84% 0.30%	-	-	-		-	4,087 5,429	17 16
			With Imp	provement	AM PM			50.0 54.5	D D												
2	Sherwood Drive - Natividad	East Bernal Drive -	Signal	D	AM PM	61.3 98.5	E F	62.5 99.8	E F	55.0 55.0	7.5 44.8	1.2 1.3	16.00% 2.90%	1.92% 1.30%						3,019 3,358	17 16
	Road	La Posada Way	With Imp	provement	AM PM			36.4 54.5	D D												
5	North Main Street	Rossi Street	Signal	C/D (Caltrans)	AM PM	35.8 47.1	D D	35.8 47.3	D D	- 35.0	- 12.3	0.2	- 1.63%	0.42%					-	- 4,239	- 15
	(SR 183)		With Imp	brovement	AM PM			29.1 34.8	C C												
10	Sun Street	East Market Street	Two-Way Stop	D (E/E)	AM PM	1.7 (25.2/33.5) 4.4 (35.0/92.0)	A (D/D) A (E/F)	2.1 (26.8/39.0) 9.5 (36.1/166.0)	A (D/E) A (E/F)	-		-			- 50.0	<u>-</u> 116.0	- 74.0	- 63.80%	- 44.58%	- 1,915	- 36
			With Imp	provement	AM PM			4.9 6.2	A A												
12	US 101 Southbound Offramp -	East Market Street	Two-Way Stop	C/D (E/E) (Caltrans)		22.1 (19.1/89.8) 81.8 (23.0/ *)	C (C/F) F (C/F)	24.6 (19.9/102.2) 84.7 (24.4/ *)	C (C/F) F (C/F)	- 25.0	- 59.7	2.9	- 4.90%	- 3.42%	50.0 50.0	52.2 -	12.4 -	23.80%	12.13% -	1,473 2,166	30 27
	Merced Street		With Imp	ı provement	AM PM			10.4 13.2	B B												

Table ES-2: Background Plus Project Condition Intersection Levels of Service With Project's Percentage Share of Deficiency at Significantly Impacted Intersections

Notes:

1. LOS Stnd. = Level of Service Standard.

2. XX (YY) = Overall (Side Street).

3. Analysis performed using 2010 Highway Capacity Manual methodologies

4. Overall level of service standard for the City of Salinas is LOS D.

Maximum delay for LOS D at a signalized intersection = 55.0 sec per vehicle

Maximum delay for LOS D at an unsignalized intersection = 35.0 sec per vehicle

 Overall level of service standard for the Caltrans is the transition between LOS C and LOS D (LOS C/D). Maximum delay for LOS C at a signalized intersection = 35.0 sec per vehicle

Maximum delay for LOS C at a signalized intersection = 55.0 sec per vehicle

Worst approach level of service standard is generally LOS E. Level of service "F" is the level of service at which improvements would normally be required.

6. Worst approach level of service standard is generally LOS E. Level of service "+" is the level of service at which improvements would normally be required Maximum delay for LOS E at an unsignalized intersection approach = 50.0 sec per vehicle

7. *: Delay exceeds 300 seconds per vehicle. Percentage of delay deficiency calculation not shown for conditions when the delay is greater than 300 seconds per vehicle due to the problematic nature of the delay calculation at high levels of saturation.

											Intersection -	Average of A	II Movements		U	Insignalized In	tersection Side	e Street Approad	ch	Project Contril Intersectio	
		- - - w	Existing		D. I	Cumulative Cor		Cumulative P Project Condit	ions	Maximum Satisfactory	Amount of C + Proj Delay Over	Attributable	Percentage of Deficiency	Project Percentage	Maximum Satisfactory	Amount of C + Proj Delay Over	Increment Attributable	Percentage of Deficiency	Project Percentage	Total Cumulative Plus Project	Project Vehicle Trips
	N-S Street	E-W Street	Intersection Control	LOS Stnd.	Peak Hour	Delay (sec)	LOS	Delay (sec)	LOS	Delay (sec)	Maximum Limit (sec)	to Project (sec)	Attributable to Project	of Total Delay	Delay (sec)	Maximum Limit (sec)	to Project (sec)	Attributable to Project	of Total Delay	Intersection Volume	Added to Intersection
5	North Main	Rossi Street	Signal	C/D (Caltrans)	AM PM	34.6 42.5	C D	34.8 42.6	C D	- 35.0	- 7.6	- 0.1	- 1.32%	- 0.23%	-		-	-	-	- 4,603	- 15
	Street (SR 183)		With Imp	provement	AM	~		<u>34.7</u> 41.8	C D	~											
7	Kern	US 101	One-Way Stop		AM	8.1 (21.3)	A (C)	8.2 (21.3)	A (C)	-	-	-	-	-	-	-	-		-	-	_
	Street	Northbound Ramps - Mobray	With Imp	(Caltrans)	AM	*(*)	F (F)	* (*) 12.3	F (F) <i>B</i>	-	-	-	-	-	-	-	-	-	-	2,105	2
		Way			PM			26.4	C												
10	Sun Street	East Market Street	Two-Way Stop	D (E/E)	AM PM	1.7 (27.9/35.5) 8.4 (48.8/180.2)	A (D/E) A (E/F)	2.1 (29.3/41.8) 18.2 (49.8/ *)	A (D/E) C (E/F)	-	-	-	-	-	- 50.0	-	-	-	-	- 2,107	- 36
		Olicet	With Imp	orovement	AM PM	~		<u>3.8</u> 4.9	A A	-											
12	US 101 Southbound	East Market	Two-Way Stop	C/D (E/E)	AM PM	44.1 (23.2/164.0) 228.0 (-/*)	E (C/F) F (F/F)	48.7 (24.2/184.3) 236.6 (-/ *)	E (C/F) F (F/F)	25.0 25.0	23.7 211.6	4.6 8.6	19.40% 4.10%	9.45% 3.63%	50.0 50.0	134.3 -	20.3	15.10%	11.01%	1,761 2,530	30 27
	Offramp - Merced Street	Street	With Imp	provement	AM			<u>10.1</u> 14.9	B												
14	Kern	East	Signal	D	AM	25.2	с	25.8	c	-	-	-	-		-	-	-	<u>-</u>	-	2.116	28
	Street	Market Street	- 3	-	PM	82.0	F	81.9	F				0.00%	0.00%	-	-	-	-	-	3,478	17
			With Imp	orovement	AM PM	~		23.3 48.1	C D	~											

Table ES-3: Cumulative Plus Project Condition Intersection Levels of Service With Project's Percentage Share of Deficiency at Significantly Impacted Intersections

Notes:

1. LOS Stnd. = Level of Service Standard.

2. XX (YY) = Overall (Side Street).

3. Analysis performed using 2010 Highway Capacity Manual methodologies.

 Overall level of service standard for the City of Salinas is LOS D. Maximum delay for LOS D at a signalized intersection = 55.0 sec per vehicle Maximum delay for LOS D at an unsignalized intersection = 35.0 sec per vehicle

5. Overall level of service standard for the Caltrans is the transition between LOS C and LOS D (LOS C/D).

Maximum delay for LOS C at a signalized intersection = 35.0 sec per vehicle Maximum delay for LOS C at an unsignalized intersection = 25.0 sec per vehicle

6. Worst approach level of service standard is generally LOS E. Level of service "F" is the level of service at which improvements would normally be required.

Maximum delay for LOS E at an unsignalized intersection approach = 50.0 sec per vehicle

7. *: Delay exceeds 300 seconds per vehicle. Percentage of delay deficiency calculation not shown for conditions when the delay is greater than 300 seconds per vehicle due to the problematic nature of the delay calculation at high levels of saturation.

Figure ES-4: Recommended Intersection Improvements

	N-S Street	E-W Street	Existing Intersection Control	Existing Plus Project Mitigation	Background Plus Project Mitigation	Cumulative Plus Project Mitigation
1	Natividad Road	East Laurel Drive	Signal	Add 3rd NB T, 3rd SB T (TFO Project No. 61)	Same as Existing Plus Project.	-
2	Sherwood Drive - Natividad Road	East Bernal Drive - La Posada Way	Signal	Change E Bernal - La Posada Signal Phasing to Split Phasing. (Not currently included in the Salinas TFO.)	Same as Existing Plus Project.	-
5	North Main Street (SR 183)	Rossi Street	Signal	Add 3rd NB T, 3rd SB T. (TFO Project 31)	Same as Existing Plus Project.	 Add 3rd NB T & 3rd SB T: TFO Project 31 Provide a second left turn lane on the westbound Rossi Street approach to N. Main. (TFO Project 30, modified by the City to include a second westbound left turn lane on Rossi within the 106 foot right of way planned by TFO Project 30.)
7	Kern Street	US 101 Northbound Ramps - Mobray Way	One-Way Stop	-	-	Signalize intersection.
10	Sun Street	East Market Street	Two-Way Stop	Signalize intersection.	Same as Existing Plus Project.	Same as Existing Plus Project.
12	US 101 Southbound Offramp - Merced Street	East Market Street	Two-Way Stop	Signalize Intersection	Same as Existing Plus Project.	Same as Existing Plus Project.
14	Kern Street	East Market Street	Signal	-	-	Restripe westbound E. Market approach to provide left turn lane, 1 through lane and 1 right turn lane.

Notes:

1. LOS Stnd. = Level of Service Standard

2. L, T, R, EB, WB, NB, SB, RTO = Left, Through, Right, Eastbound, Westbound, Southbound, Northbound, Right Turn Overlap signal phase.

Source: Mott MacDonald.

2 Introduction

This report summarizes the potential traffic circulation issues associated with the proposed Rodeo Property General Plan Amendment (GPA) and Rezoning in Salinas, California Vehicular, pedestrian and bicycle circulation issues were evaluated at the project site and the surrounding street network in Salinas, along with site access and internal circulation. The project site is located on Sun Street between US 101 and East Market Street. The location of the project site with respect to the area road network is indicated on **Figure 1**. **Figure 2** shows the project parcel. Access to the site is provided via Sun Street and its connection to Calle Cebu and E. Market Street.

2.1 Scope of Work

A specific development to be constructed on the project is not proposed at this time. Developed at a 0.4 Floor Area Ratio, the GPA Amendment and Rezoning would allow for the development of up to 118,600 square feet of floor space on the project site. For this study, the transportation impacts associated with the development of 118,600 square feet of floor space were analyzed. For purposes of this traffic study, 4 percent of the floor space (4,700 square feet) was assumed to be occupied by support office space and this space was modeled as general office space. The remaining floor area (113,900 square feet) was modeled as light industrial space.

This report addresses the following:

- Existing vehicular, pedestrian, bicycle and transit circulation at the project site and the surrounding street network.
- Assessment of potential direct impacts to vehicular, pedestrian, bicycle and transit circulation due to the GPA, and recommendations to minimize or alleviate those impacts.
- Assessment of potential cumulative traffic impacts.
- Potential site access issues.

2.2 Study Network

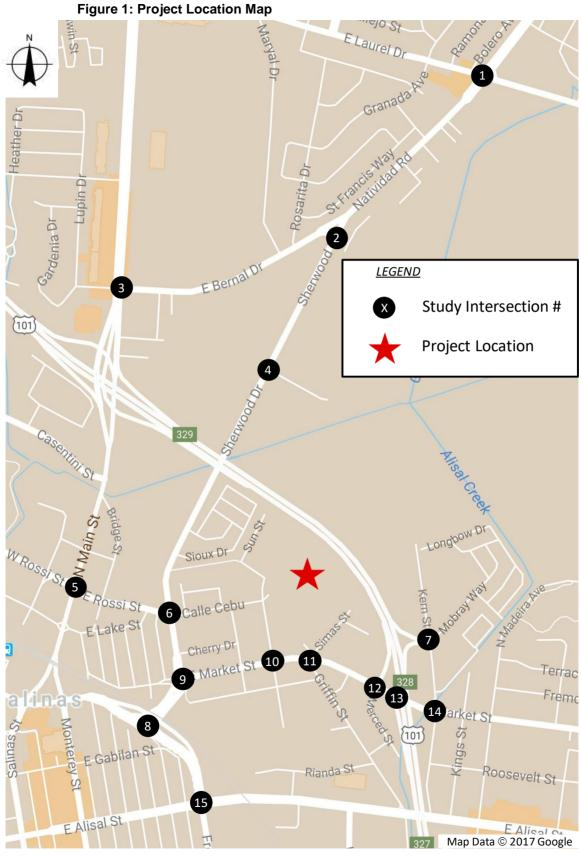
The AM and PM peak periods were analyzed at the following intersections:

- 1. Natividad Road / East Laurel Drive;
- 2. Sherwood Drive Natividad Road / East Bernal Drive La Posada Way;
- 3. North Main Street / Bernal Drive;
- 4. Sherwood Drive / Sherwood Place;
- 5. North Main Street (State Route 183) / Rossi Street;
- 6. Sherwood Drive / East Rossi Street Calle Cebu;
- 7. Kern Street / US 101 Northbound Ramps Mobray Way;
- 8. East Market Street Front Street / East Market Street;
- 9. East Market Street Sherwood Drive / Market Place East Market Street;
- 10. Sun Street / East Market Street;
- 11.Griffin Street Simas Street / East Market Street;
- 12.US 101 Southbound Offramp Merced Street / East Market Street;
- 13.US 101 Southbound Onramp / East Market Street;
- 14.Kern Street / East Market Street; and
- 15. Front Street / East Alisal Street.

Figure 3 shows the existing traffic controls and lane configurations at the study intersections.

Traffic operations for the Existing, Existing Plus Project, Background, Background Plus Project, Cumulative Without Project and Cumulative Plus Project development scenarios were analyzed. Improvements recommended to address project and cumulative impacts are recommended where warranted.

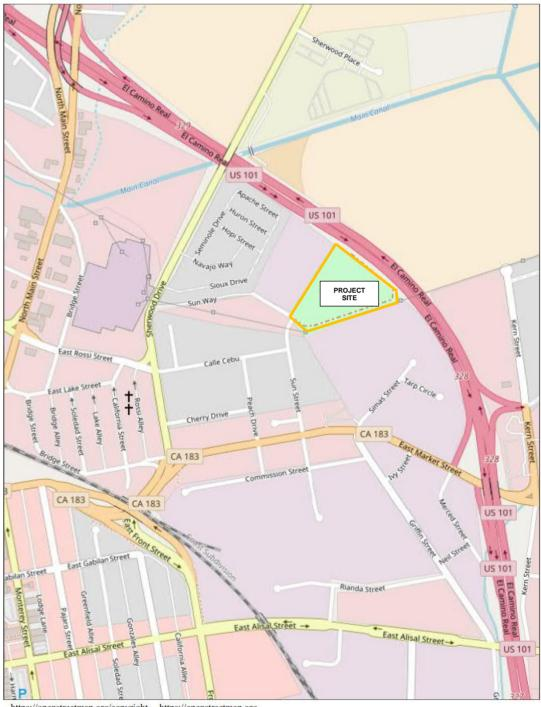
2



Base map Source:

Google Maps, 2017.

Figure 2: Project Parcel



4

https://openstreetmap.org/copyright https://openstreetmap.org Copyright OpenStreetMap and contributors, under an open license

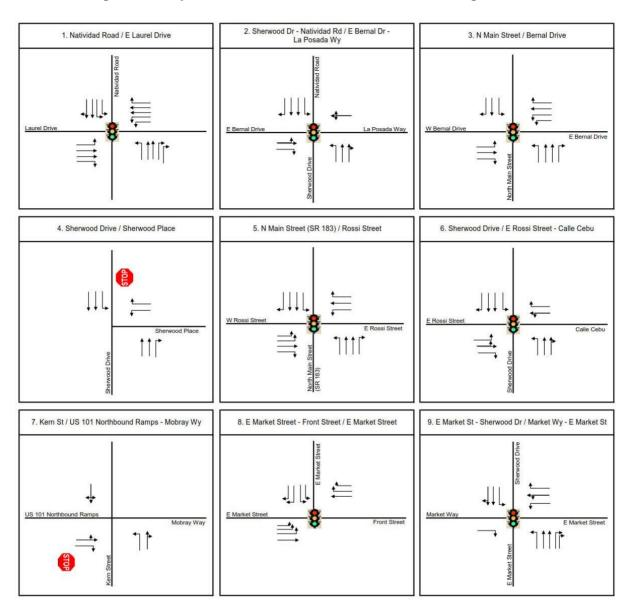


Figure 3: Study Intersection Traffic Controls and Lane Configurations

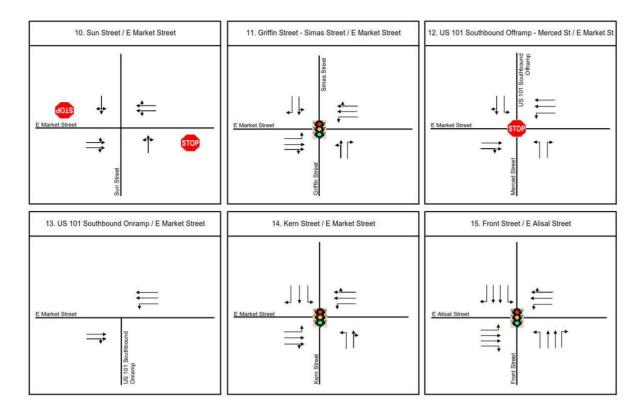
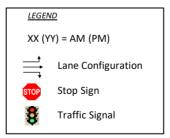


Figure 3: Study Intersection Traffic Controls and Lane Configurations (Continued)

Source: Mott MacDonald



2.3 Level of Service Standard

Intersection traffic operations were evaluated based upon the level of service (LOS) concept. LOS is a qualitative description of an intersection's operations, ranging from LOS A to LOS F. Level of Service "A" represents free flow uncongested traffic conditions. Level of Service "F" represents highly congested traffic conditions with unacceptable delay to vehicles at intersections. The intermediate levels of service represent incremental levels of congestion and delay between these two extremes. The analysis was performed using both the *2000* and *2010 Highway Capacity Manual* methodologies. A LOS description is included as **Appendix A**.

The study area includes intersections under the jurisdictions of the City of Salinas and Caltrans. The City of Salinas has an overall level of service (LOS) standard of LOS D, which applies to Intersections #1-4, 6, 8-11, and 14-15. The Caltrans' overall level of service standard is generally the transition from LOS C to LOS D (abbreviated as LOS C/D in this document), which applies to Intersections #5, 7, 12 and 13. According to the *Caltrans Guide for the Preparation of Traffic Impact Studies*, the existing measure of effectiveness should be maintained when an existing State highway facility is operating at less than the appropriate target level of service.

2.4 Analysis Methodology

The Synchro 9 software was used for analysis of intersection delays and associated levels of service.

Note: The traffic signal at Intersection #3 – N Main Street / Bernal Drive – is controlled by the InSync adaptive traffic control system, which optimizes traffic throughput through this intersection and to other corridor intersections to the north N Main Street. There is currently no analysis methodology that fully models the exact operations of an InSync system. For that reason, the analysis results for this intersection should be considered conservative.

2.5 Significance Criteria

According to the California Environmental Quality Act (CEQA) guidelines, a project may have a significant effect on the environment if it would cause an increase in traffic that is substantial in relation to the existing traffic load and capacity of the street system. The following significance criteria has been used within this study, based upon the jurisdiction of each study intersection:

2.5.1 City of Salinas

The City of Salinas impact criteria for transportation-related impacts is used in this study. It is as follows:

Signalized Intersection (Intersections #1-3, 6, 8-9, 11, and 14-15)

A significant impact at a **signalized study intersection** is defined to occur under either of the following two conditions:

- The addition of project traffic causes operations to deteriorate from an acceptable level (LOS D or better) to an unacceptable level (LOS E or LOS F); or
- The addition of project traffic adds one vehicle trip to intersections already operating at LOS E or LOS F.

One- or Two-Way Stop-Controlled Intersection (Intersections #4 and 10)

A significant impact at a **one- or two-way stop-controlled study intersection** is defined to occur under either of the following two conditions:

 The addition of project traffic causes overall operations to deteriorate from an acceptable level (LOS D or better) to an unacceptable level (LOS E or LOS F); or • The addition of project traffic adds one vehicle trip to intersections whose side-street operations are already operating at LOS F.

2.5.2 Caltrans

The following significance criteria have been used within this study at intersections under the jurisdiction of Caltrans:

Signalized Intersection (LOS C/D Standard) (Intersection #5)

A significant impact at a **signalized study intersection** is defined to occur under either of the following two conditions:

- A significant impact would occur if an intersection operating at LOS A, B or C degrades to D, E or F; or
- For intersections already operating at unacceptable levels D, E or F, a significant impact would occur if the project would cause overall delay to increase by at least 0.1 seconds.

A significant impact is satisfactorily mitigated when mitigation measures are implemented that would restore the intersection level of service to the pre-project condition or better.

One- or Two-Way Stop-Controlled Intersection (Intersections #7, 12, 13)

A significant impact at a **one- or two-way stop-controlled study intersection** is defined to occur under either of the following two conditions:

- A significant impact would occur if any traffic movement operating at LOS A, B, C, D or E degrades to F; or
- For traffic movements already operating at unacceptable level F, a significant impact would occur if the project would cause delay for the movement operating at LOS F to increase by at least 0.1 seconds.

A significant impact is satisfactorily mitigated when mitigation measures are implemented that would restore the intersection level of service to the pre-project condition or better.

2.6 Funding for Transportation Improvements

2.6.1 City of Salinas Traffic Impact Fee

The City of Salinas adopted the first Salinas Traffic Fee Ordinance (TFO) program in August 1987. The fee program links increases in traffic generated by new development to the cost of transportation improvements that would be required to mitigate the traffic impacts caused by the new development. Projects such as schools are exempt from payment of this fee.

The City of Salinas Traffic Improvement Program, Wood Rodgers, March 2010, identifies the roadway improvements currently funded by the TFO. These improvements are cited as potential improvement methods to offset project and cumulative impacts. New development constructed on the project site would be subject to payment of traffic impact fees according to the requirements of the TFO.

2.6.2 TAMC Regional Development Impact Fee

The Transportation Agency for Monterey County (TAMC) and its member jurisdictions have adopted a county-wide, regional development impact fee to cover the costs for studies and construction of many improvements throughout Monterey County. This impact fee, which went into effect on August 27, 2008, is applied to all new development within Monterey County. As with the Salinas TFO, projects such as schools are exempt from payment of the TAMC fee.

The governing document for the fee is the *Regional Impact Fee Nexus Study Update* (March 26, 2008) prepared by Kimley-Horn Associates, Inc. *The Regional Impact Fee Nexus Study Update* was updated again in June 2013 by Wood Rodgers. New development constructed on the project site would be subject to payment of the TAMC fee.

3 Existing Conditions

This chapter of the report evaluates Existing traffic conditions and includes a description of the project setting.

3.1 Existing Road Network

The project site is located off Sun Street in the central portion of Salinas, northeast of the downtown central business district (i.e., Downtown). The site is surrounded by US 101 to the north and industrial and commercial uses to the east, south and west.

The site would be directly accessible via Sun Street and indirectly accessible from Calle Cebu (via Sun Street); see Chapter 3, Existing Plus Project Conditions, for more information about the project access points. Sun Street connects to East Market Street, while Calle Cebu connects to Sherwood Drive. Regional access to the project site is provided by US 101, East Market Street, Sherwood Drive, Natividad Road, North Main Street and Front Street. Other streets in the area include East Laurel Drive, Bernal Drive, La Posada Way, Sherwood Place, Rossi Street, Kern Street, Mobray Way, Market Way, Griffin Street, Merced Street and East Alisal Street. Each street is discussed below, in alphabetical order.

East Alisal Street is a four-lane major arterial running in an east-west direction though central Salinas. The speed limit on Alisal Street is 35 miles per hour (mph) east of Front Street and 25 mph west of Front Street.

East Bernal Drive is a three-lane (one lane eastbound and two lanes westbound) major arterial that runs between North Main Street and Sherwood Drive. The roadway continues as a two-lane roadway (West Bernal Drive) west of North Main Street. The speed limit on East Bernal Drive is 35 mph, while the speed limit on West Bernal Drive is 25 mph.

Calle Cebu is a two-lane east-west local street that runs between Sherwood Drive and Sun Street, east of Sherwood Drive. On-street parking is allowed on both sides of the street. Calle Cebu becomes Rossi Street west of Sherwood Drive. The speed limit on Calle Cebu is 25 mph.

Front Street is a four-lane north-south major arterial that runs between East Market Street and John Street. It provides access to commercial and residential land uses. Front Street has a posted speed limit of 25 mph north of East Alisal Street and 35 mph south of East Alisal Street.

Griffin Street is a minor arterial in central Salinas providing access to the commercial and industrial areas between Downtown and US 101. The speed limit on Griffin Street is 25 mph.

Kern Street is a minor arterial in eastern Salinas that connects the northbound US 101 ramps to E. Market Street. It provides access to commercial and residential uses directly east of US 101. There are no speed limit signs on Kern Street; thus, the speed limit is presumed to be 30 mph.

La Posada Way is a local street in northern Salinas that provides access to a residential neighborhood. The speed limit on La Posada Way is 25 mph.

East Laurel Drive is an east/west four-lane major arterial that extends between North Davis Road on the west and Williams Road on east, where it terminates. East Laurel Drive has a posted speed limit of 35 mph west of Natividad Road and 45 mph east of Natividad Road.

North Main Street is a four- to six-lane north-south major arterial in central and northern Salinas. It provides primary access to the Downtown from the north, as well as to northbound and southbound US 101 approximately one-half mile north of Rossi Street. Commercial and

residential land uses line North Main Street. South of US 101, North Main Street is also State Route 183, which continues south then west towards Castroville. The speed limit on North Main Street is 40 miles per hour in the vicinity of the project site.

East Market Street is a four-lane east-west major arterial in the vicinity of the project site, connecting the Downtown with eastern Salinas. It provides access primarily to commercial land uses along its frontage. It also provides direct access to and from southbound US 101 and access to and from northbound US 101 via Kern Street. The speed limit on East Market Street is 25 mph west of Sherwood Drive and 35 mph east of Sherwood Drive.

Market Way is two-lane collector street providing access to the Chinatown neighborhood north of Downtown. The speed limit on Market Way is 25 mph.

Merced Street is a two-lane local street just west of US 101, providing access to commercial and residential land uses south of East Market Street. The speed limit on Merced Street is 25 mph.

Mobray Way is a private road that provides access to the Sherwood Lake Mobile Home Park.

Natividad Road begins as a continuation of Sherwood Drive. Between East Bernal Drive and East Laurel Drive, Natividad Road is a four-lane major arterial. Natividad Road is a six-lane divided major arterial between East Laurel Drive and Boronda Road. Natividad Road is a two-lane rural roadway north of Boronda Road to Old Stage Road. Natividad Road has a posted speed limit of 45 mph.

Rossi Street is a two-lane east-west minor arterial west of Sherwood Drive. It provides access to residential and commercial land uses. The posted speed limit on Rossi Street is 40 mph west of North Main Street and 25 mph east of North Main Street.

Sherwood Drive is a four-lane north-south major arterial that runs from East Market Street to East Bernal Drive, where its name changes to Natividad Road. It provides access to commercial and residential land uses. The posted speed limit on Sherwood Drive is 45 mph between East Bernal Drive and Sherwood Place and 35 mph between Sherwood Place and East Market Street.

Sherwood Place is a two-lane local street off of Sherwood Drive, providing access to the Salinas Education Center, a collection of schools and offices operate by the Salinas Unified High School District (SUHSD). The speed limit on Sherwood Place is 25 mph.

Simas Street is a two-lane local street north of East Market Street. It provides access to both commercial and industrial land uses. The speed limit on Simas Street is 25 mph.

Sun Street is a two-lane local street in central Salinas, east of Downtown. It provides access to commercial, industrial, and residential areas. The speed limit on Sun Street is 25 mph.

US 101 is a four-lane freeway in Salinas, extending south to San Luis Obispo and Los Angeles and north to San Jose and San Francisco. The speed limit on US 101 is 65 mph.

3.2 Existing Pedestrian Network

Sidewalks are present along both sides of Sun Street and Calle Cebu, extending to the study project site at the north end of Sun Street. These sidewalks are continuous onto intersecting streets, such as East Market Street, Sherwood Drive, North Market Street and Front Street. Although the sidewalks also continue onto Natividad Road, there is a gap in the sidewalk network along southbound Natividad Road between Sorrentini Drive and East Bernal Drive.

3.3 Existing Bicycle Network

The City of Salinas has adopted a Master Bikeway Plan that designates routes along roadways that can be used by bicycling commuters and recreational riders for safe access to major employers, shopping centers and schools. Consistent with State and Federal designations, there are three basic types of bicycle facilities in Salinas. Each bike facility type is described below:

- Bike path (Class I) A separate right-of-way designed for the exclusive use of cyclists and pedestrians, with minimal crossings for motorists.
- Bike lane (Class II) A lane on a regular roadway, separated from the motorized vehicle right-of-way by paint striping, designated for the exclusive or semi-exclusive use of bicycles. Bike lanes allow one-way bike travel. Through travel by motor vehicles or pedestrians is prohibited, but crossing by pedestrians and motorists is permitted.
- Bike route (Class III) Provides shared use of the roadway with motorists, designated by signs or permanent markings.

There are no dedicated bicycle facilities (Class I bicycle paths) near the project site.

Class II bike lanes are currently provided on Rossi Street and Sherwood Drive near the project site.

There are no designated bike routes (Class III) in the project vicinity.

Appendix B illustrates the City of Salinas bicycle facilities.

3.4 Existing Transit Network

Public transit service in the County of Monterey and City of Salinas is provided by Monterey-Salinas Transit (MST). MST focuses on improving operational conditions through established bus routes and schedules that efficiently meet travel demands, reduce travel times, improve service reliability, and encourage bike-and-ride initiatives. All MST buses are wheelchair accessible and equipped with bike racks. The following MST routes serve the immediate project area:

- Route 45 Northridge Salinas
- Route 46 Salinas Natividad

Appendix C illustrates the existing transit routes in the vicinity of the project site.

The nearest bus stops to the project site are located at the following locations:

- Eastbound East Market Street, east of Peach Street (Line 45);
- Eastbound East Market Street, east of Griffin Street (Line 45);
- Westbound East Market Street, west of Simas Street (Line 45);
- Northbound Sherwood Drive, north of Calle Cebu (Line 46);
- Westbound East Rossi Street, west of Sherwood Drive (Line 46).

These bus stops are located within a 10-minute walk from the project site.

Note: Although Lines 82 and 86 also travel along East Market Street, neither line stops at any of the bus stops on East Market Street near the project site.

3.5 Existing Condition Traffic Circulation

3.5.1 Vehicle Circulation

The intersection turning movement counts were collected during the AM (7:00 – 9:00 AM) and PM (4:00 – 6:00) peak hours on Friday, June 2 and Monday, June 5, 2017. Traffic data was collected for cars, trucks, buses, bicyclists, and pedestrians. From these counts, the AM and PM peak hour volumes were derived. The intersection traffic volumes were collected on atypical days of the week and when Salinas area schools were not in session. Therefore, the collected intersection traffic volumes were adjusted to be consistent with available historical volumes when schools were in session.

Appendix D contains the traffic count data at the study intersections, including a table summarizing when each intersection volume was collected. **Appendix L** provides a comparison of the traffic volumes utilized for this study and traffic counts collected for previous traffic studies and traffic counts collected by the City at selected intersections. The tables contained in Appendix L show the adjustments that were made for each study intersection. The tables in Appendix L also include existing AM and PM peak hour traffic volumes that were utilized in previously prepared traffic studies. These studies are as follows:

- 1. Haciendas Phase III/IV Traffic Impact Analysis, Hatch Mott MacDonald, April 8, 2014.
- 2. Sun Street Solid Waste Transfer Station, Hatch Mott MacDonald memorandum to Jose Gamboa, August 17, 2011.
- 3. Proposed New City of Salinas Police Station Traffic Impact Report, Crane Associates, September 6, 2017. Traffic counts collected July 2017.

Traffic counts collected by the City of Salinas within the last two-year period that are available on the city's website are also included in the tables for comparison.

Because Sherwood Place provides access to a school, peak hour turning movement volumes from the Haciendas Phase III/IV traffic impact study at the Sherwood Drive/Sherwood Place intersection were used for this study. The Haciendas Phase III/IV traffic volumes were collected when Salinas schools were in session.

Figure 4 depicts the peak turning movement volumes for the study intersections under Existing Conditions.

The intersection levels of service for the Exiting Condition are summarized in **Table 2**. Although most of the study intersections currently operate at or better than their respective level of service standards under Existing conditions, the following five intersections currently operate below their standards:

- 1. Natividad Road / E Laurel Drive: LOS E (AM and PM)
- 2. Sherwood Drive Natividad Road / E Bernal Drive La Posada Way: LOS E (AM), LOS F (PM)
- 5. N Main Street (SR 183) / Rossi Street: LOS D (PM)
- 10. Sun Street / E Market Street: Side-street approach LOS F (PM)
- 12. US 101 Southbound Offramp Merced Street / E Market Street: Overall LOS F (PM), Side-street approach LOS F (AM and PM)

See Appendix E for the level of service calculations under Existing Conditions.

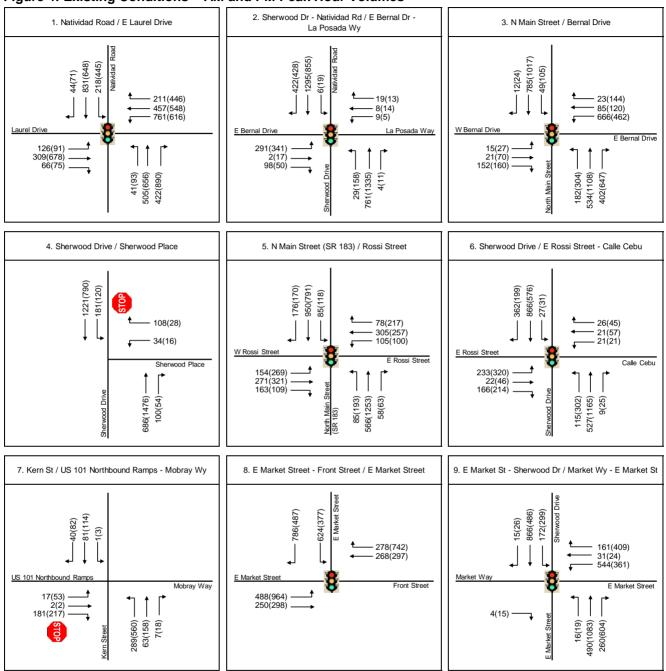
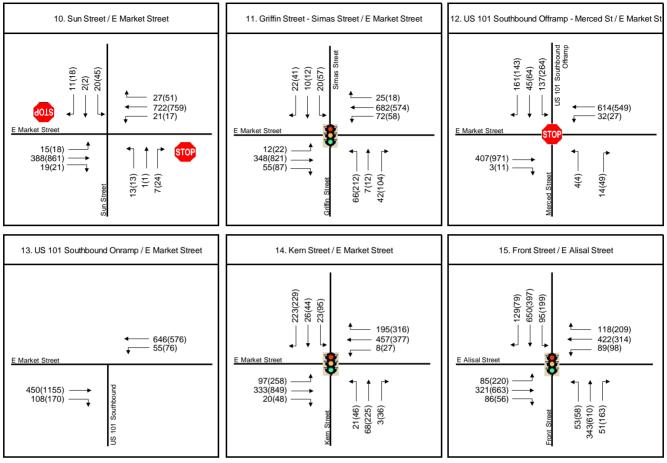
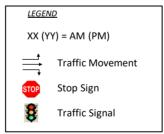


Figure 4: Existing Conditions – AM and PM Peak Hour Volumes







3.5.2 Pedestrian Circulation

A review of the traffic counts found that there is a low to moderate level of pedestrian activity near the project site. Pedestrian activity is highest near the residential and commercial areas on Sherwood Drive and E Market Street, especially during the PM peak hour (compared to the AM peak hour).

3.5.3 Bicycle Circulation

A review of the traffic counts found that there is relatively little bicycle activity in the study network, including near the project site.

4 Existing Plus Project Conditions

This chapter describes the analysis of the transportation impacts under Existing Plus Project traffic conditions.

4.1 **Project Description**

The project is a General Plan amendment and Rezone change that would allow development of industrial and commercial uses on a 6.8-acre site located on Sun Street adjacent to US 101. The proposed land use designation would allow site to be developed at a floor area ratio 0.4, which would allow for up to 118,600 square feet of industrial floor space. For purposes of this traffic study, 4 percent of the floor space (4,700 square feet) was assumed to be occupied by support office space and this space was modeled as general office space. The remaining floor area (113,900 square feet) was modeled as light industrial space.

The site is designated in the General Plan as Open Space. Access to the site is provided via Sun Street and its connection to Calle Cebu and E. Market Street.

4.2 **Project Trip Generation**

Table 1 contains the trip generation estimate for the project. The estimate was derived using trip rates from the Institute of Transportation Engineers (ITE) publication *Trip Generation Manual*, 10th Edition, 2017. Note that trip generation estimates for the industrial and office components of the project have been separately calculated.

In total, the project is estimated to generate 611 daily trips, with 85 trips (74 in, 11 out) during the AM peak hour and 77 trips (10 in, 67 out) during the PM peak hour.

			AM PEAK HOUR				PM PEAK HOUR			
	ITE	DAILY	PEAK	%			PEAK	%		
	LAND USE	TRIP	HOUR	OF	%	%	HOUR	OF	%	%
TRIP GENERATION RATES	CODE	RATE	RATE	ADT	IN	OUT	RATE	ADT	IN	OUT
General Light Industrial (per 1,000 sq. ft.)	110	4.96	0.70	14%	88%	12%	0.63	13%	13%	87%
General Office	710	9.74	1.16	12%	86%	14%	1.15	12%	16%	84%
				AM PEA	K HOUR			AM PE	AK HOU	R
				AM PEA	K HOUR			AM PE	AK HOU	R
			PEAK	%			PEAK	%		
	PROJECT	DAILY	HOUR	OF	TRIPS	TRIPS	HOUR	OF	TRIPS	TRIPS
GENERATED TRIPS	PROJECT SITE	DAILY TRIPS			TRIPS IN	TRIPS OUT			TRIPS IN	TRIPS OUT
			HOUR	OF			HOUR	OF		
GENERATED TRIPS Industrial Office	SITE	TRIPS	Hour Trips	OF ADT	IN	OUT	Hour Trips	OF ADT	IN	OUT

Table 1: Project Trip Generation

Notes:

1. Trip generation rates from Institute of Transportation Engineers, Trip Generation Manual, 10th Edition, 2017, unless otherwise noted.

2. "sq. ft." = square feet.

4.3 **Project Trip Distribution and Assignment**

Figure 5 depicts the trip distribution for the project. This distribution was derived based upon adjacent complementary uses in the greater Salinas area. Note that this distribution was previously included in *Rodeo Property Preliminary Traffic Assessment, Salinas California,* Mott MacDonald, December 15, 2016. The trip distribution was combined with the trip generation to derive the project trip assignment depicted on **Figure 6**. The trip assignment was added to the existing traffic volumes to create the Existing Plus Project volumes depicted in **Figure 7**.

4.4 Existing Plus Project Condition Traffic Circulation

4.4.1 Vehicle Circulation

Table 2 summarizes the levels of service at the study intersections under Existing and Existing Plus Project conditions. Although most of the study intersections would operate at or better than their respective level of service standards, the following five intersections that currently operate below acceptable LOS would be significantly impacted by the project based upon the significance criteria utilized for this study:

- 1. Natividad Road / E Laurel Drive: LOS E (AM and PM)
- Sherwood Drive Natividad Road / E Bernal Drive La Posada Way: LOS E (AM), LOS F (PM)
- 5. N Main Street (SR 183) / Rossi Street: LOS D (PM)
- 10. Sun Street / E Market Street: Side-street approach LOS F (PM)
- 12. US 101 Southbound Offramp Merced Street / E Market Street: Overall LOS F (PM), Side-street approach LOS F (AM and PM)

See **Appendix F** for the level of service calculations under Existing Plus Project Conditions.

Below is a discussion of deficient operations and recommended improvements at the study intersections under Existing Plus Project conditions. Recommended improvements are summarized in **Table 3**.

Intersection #1 – Natividad Road / E Laurel Drive:

This intersection would operate at a deficient LOS E during the AM and PM peak hours, unchanged from Existing Conditions. The project would add 16 AM peak hour and 17 PM peak hour trips to this intersection.

Impact: The impact of the Project to the intersection is significant because the Project will add peak hour trips to the intersection that operates at a deficient level without the project.

Mitigation: Add a third northbound and third southbound lane to Natividad Road through this intersection. Intersection operations would improve during the AM and PM peak hour to LOS D.

Salinas TFO Project: This improvement is included in the City of Salinas TFO (Project 61).

Project Responsibility: Pay the Salinas traffic impact fees, which would represent the project's fair-share contribution of this improvement.

 Intersection #2 – Sherwood Drive – Natividad Road / E Bernal Drive – La Posada Way: This intersection would operate at a deficient LOS E (AM) and F (PM), unchanged from Existing Conditions. The project would add 16 AM peak hour and 17 PM peak hour trips to this intersection.

Impact: The impact of the Project to the intersection is significant because the Project will add peak hour trips to the intersection that operates at a deficient level without the project.

Mitigation: Convert the signal phasing on the east and west intersection approaches from concurrent phasing to split phasing. Intersection operations would improve during the AM and PM peak hour to LOS D.

Project Responsibility: To ensure that the intersection of Sherwood Drive – Natividad Road / E. Bernal Drive-La Posada Way will operate at acceptable levels of service, the applicant shall either: (1) Prior to the City's issuance of the first grading permit for a specific development project at project site, pay a traffic impact fee provided the City has updated its Traffic Fee Ordinance to include the signal modifications at this intersection as one of the improvements that is funded by the TFO, or (2) if the signal modifications at this intersection has not been included in the TFO, the applicant shall be responsible for either: (a) Fund the improvements and obtain the requisite encroachment or other permits for modifying the signal phasing and ensure that the signal modification is in operation prior to the issuance of the first Certificate of Occupancy for a specific development project at the project at project at project site, or (b) Concurrent with the issuance of the first grading permit for a specific development project at project at project at the City in order for the City to obtain the requisite permits and modify the signal phasing ensuring that the signal modification is operational prior to the issuance of the first Certificate of Occupancy for a specific development project at the project at project at project site, deposit funds with the City in order for the City to obtain the requisite permits and modify the signal phasing ensuring that the signal modification is operational prior to the issuance of the first Certificate of Occupancy for a specific development project at the project at the project site.

Intersection #5 – N Main Street (SR 183) / Rossi Street:

This intersection, which is under Caltrans jurisdiction, would operate at a deficient LOS D during the PM peak hour, unchanged from Existing Conditions. The project would add 6 trips to this intersection during the PM peak hour and increase the PM peak hour delay by 0.1 seconds.

Impact: The impact of the Project to the intersection is significant because the Project will increase the average vehicle delay during the PM peak hour by at least 0.1 seconds.

Mitigation: Add a third northbound and third southbound lane on N. Main Street through this intersection. Intersection operations would improve during the PM peak hour to LOS C.

Salinas TFO Project: This improvement is included in the City of Salinas TFO (Project 31).

Project Responsibility: Pay the Salinas traffic impact fees, which would represent the project's fair-share contribution of this improvement.

Intersection #10 – Sun Street / E Market Street:

Side-street operations at this intersection (the southbound Sun Street approach) would operate at a deficient LOS F during the PM peak hour, unchanged from Existing Conditions. The project would add 31 trips to this approach during the PM peak hour.

Impact: The impact of the Project to the intersection is significant because the Project will add peak hour trips to the intersection whose southbound approach operates at LOS F without the Project.

Mitigation: Signalize the intersection. The intersection would operate at LOS A during the AM and PM peak hours with signalization.

Salinas TFO Project: This improvement is not included in the City of Salinas TFO.

Project Responsibility: To ensure that the intersection of Sun Street and East Market Street will operate at acceptable levels of service, the applicant shall be responsible for either: (a) Fund the improvements and obtain the requisite encroachment or other permits for installation of a traffic signal and ensure that the signal is in operation prior to the issuance of the first Certificate of Occupancy for a specific development project at the project site, or (b) Concurrent with the issuance of the first grading permit for a specific development project at project site, deposit funds with the City in order for the City to obtain the requisite permits for installation of a traffic signal that will be operational prior to the issuance of the first Certificate of Occupancy for a specific development project at the project site.

Intersection #12 – US 101 Southbound Offramp – Merced Street / E Market Street:

This intersection would operate at a deficient LOS F during the PM peak hour, while sidestreet operations (the southbound US 101 Southbound Offramp approach) would operate at a deficient LOS F during the AM and PM peak hours, unchanged from Existing Conditions. The project would add 30 AM peak hour and 27 PM peak hour trips to this intersection.

Impact: The impact of the Project to the intersection is significant because the Project will increase the average vehicle delay during the AM and PM peak hours by at least 0.1 seconds.

Mitigation: Signalize the intersection. Intersection operations would improve during the AM and PM peak hours to LOS B.

Salinas TFO Project: This improvement is not included in the City of Salinas TFO.

Project Responsibility: To ensure that the intersection of U.S. 101 Southbound Offramp – Merced Street/East Market Street will operate at acceptable levels of service, the applicant shall either: (1) Prior to the City's issuance of the first grading permit for a specific development project at project site, pay a traffic impact fee provided the City has updated its Traffic Fee Ordinance to include a traffic signal at this intersection as one of the improvements that is funded by the TFO, or (2) if the traffic signal at this intersection has not been included in the TFO, the applicant shall be responsible for either: (a) Fund the improvements and obtain the requisite encroachment or other permits for installation of a traffic signal and ensure that the signal is in operation prior to the issuance of the first Certificate of Occupancy for a specific development project at the project site, or (b) Concurrent with the issuance of the first grading permit for a specific development project at project site, deposit funds with the City in order for the City to obtain the requisite permits and install the traffic signal ensuring that the signal is operational prior to the issuance of the first Certificate of Occupancy for a specific development project at the project site.

4.4.2 Pedestrian Circulation

Pedestrian traffic that is generated by development of the project site would likely be traveling from areas easily reached on foot from the project site, such as adjacent neighborhoods and bus stops. It is anticipated that the complete sidewalk and crosswalk network in the greater study area would facilitate pedestrian access from these areas. However, potential pedestrian impacts should be assessed at the time the project site is proposed to be developed by a specific project.

4.4.3 Bicycle Circulation

Development on the project site is anticipated to generate little bicycle traffic. As with the pedestrian traffic, the bicycle traffic that would be generated by the project would be traveling to areas easily reached on bike from the project site, such as residential areas that are more than a 10-minute bike ride from the project site. Although there are few bike facilities in the study area nearest the project site, the small level of bicycle traffic will be low enough to minimize any effects on existing vehicle traffic. Potential bicycle traffic impacts should be assessed at the time the project site is proposed to be developed by a specific project.

4.4.4 Transit Circulation

Development on the project site is anticipated to generate little transit usage. The transit usage that would be generated by the project would likely be walking to and from the bust stops within a 10-minute walk from the project site (as enumerated in Section 2.4). The small level of transit usage generated by the project would be low enough to minimize any effects on existing transit demand for bus routes in the area. Potential transit traffic impacts should be assessed at the time the project site is proposed to be developed by a specific project.

4.5 City of Salinas Traffic Fee Ordinance

A development project constructed on the project site would be responsible for payment of the City of Salinas Traffic Fee Ordinance (TFO) traffic impact fee, which would represent the development's contribution towards citywide roadway improvements funded by the fee program.

4.6 TAMC Regional Development Impact Fee

A development project constructed on the project site would be responsible for payment of the TAMC Regional Development Impact Fee, which would represent the project's contribution towards countywide roadway improvements funded by the fee program.

Maryal Dr 90 St E Laurel D 10 Granada Heather Dr Rosarita Dr StFrancis Nativida -upin D 8% Sherinood 2 Irdenia Dr E Bernal Dr <u>LEGEND</u> $\overline{XX}(YY) = AM(PM)$ 3 10% Study Intersection # (101) **Traffic Movement** 4 Sherwoodr Stop Sign STO Caseniini St **Traffic Signal Project Location Project Distribution** N Main St aridge Si Sun St XX Sioux Dr Rossi St 5 Mobraywa E Rossi St Calle Cebu 6 Lake St E Cherry Dr 11 Crithin St Market St 10 Terrac 9 149 12 13 remo 20% 14 arket S rced St. Monterey St Salinas Sr 8 ings St (101) E Gabilan St Rianda St Roosevelt St 15 15% E Alisal St 11% E Alisal C 327 Map Data © 2017 Google

Figure 5: Project Trip Distribution

Base map Source:

Google Maps, 2017.

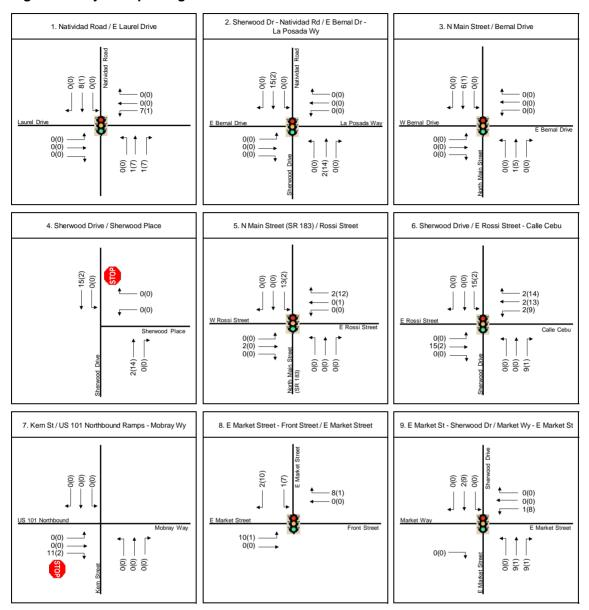


Figure 6: Project Trip Assignment – AM and PM Peak Hour Volumes

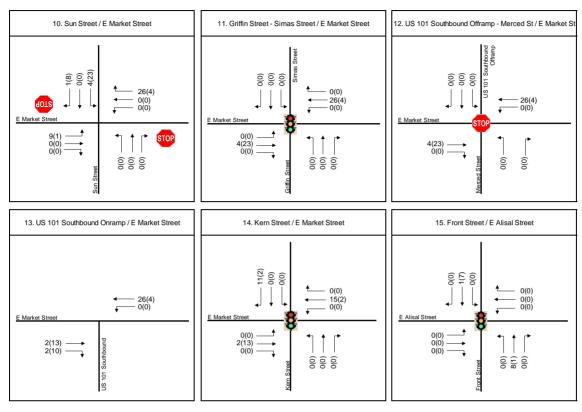


Figure 6: Project Trip Assignment – AM and PM Peak Hour Volumes (Continued)



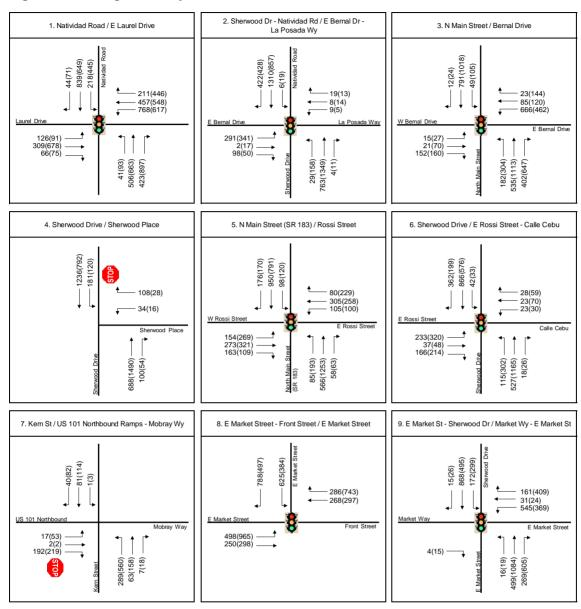


Figure 7: Existing Plus Project Conditions – AM and PM Peak Hour Volumes

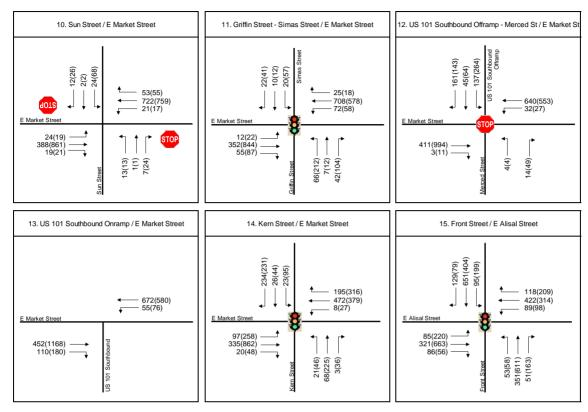
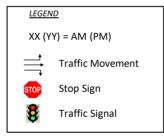


Figure 7: Existing Plus Project Conditions – AM and PM Peak Hour Volumes (Continued)



			Existing			Existing Cond	ditions	Existing Pl Project Condi	
	N-S Street	E-W Street	Intersection Control	LOS Stnd.	Peak Hour	Delay (sec)	LOS	Delay (sec)	LOS
1	Natividad Road	East Laurel Drive	Signal	D	AM PM	61.1 62.5	E	62.1 62.7	E
			With Imp	provement	AM PM			48.2 52.9	D D
2	Sherwood Drive - Natividad	East Bernal Drive -	Signal	D	AM PM	57.8 92.1	F	58.7 93.2	E F
	Road	La Posada Way	With Imp	provement	AM PM			34.2 44.0	C D
3	North Main Street	Bernal Drive	Signal	D	AM PM	41.6 52.5	D D	41.6 52.5	D D
4	Sherwood Drive	Sherwood Place	One-Way Stop	D (E)	AM PM	2.0 (19.5) 1.3 (25.4)	A (C) A (D)	2.0 (19.6) 1.3 (25.8)	A (C) A (D)
5	North Main Street (SR 183)	Rossi Street	Signal With Imp	C/D (Caltrans) provement	AM PM <i>AM</i> <i>PM</i>	30.5 39.9	C D	30.5 40.0 26.5 32.7	C D C C
6	Sherwood Drive	East Rossi Street - Calle Cebu	Signal	D	AM PM	23.1 32.5	C C	24.3 34.2	C C
7	Kern Street	US 101 Northbound Ramps - Mobray Way	One-Way Stop	C/D (E)	AM PM	6.7 (10.8) 15.0 (46.3)	B (B) B (E)	6.7 (10.8) 14.9 (46.0)	B (B) B (E)
8	East Market Street - Front Street	East Market Street	Signal	D	AM PM	5.5 8.8	AA	5.6 8.8	AA
9	East Market Street - Sherwood Drive	Market Way - East Market Street	Signal	D	AM PM	18.7 23.6	B C	18.8 23.6	B C

Table 2: Intersection Levels of Service – Existing and Existing Plus Project Conditions

Table 2: Intersection Levels of Service – Existing and Existing Plus Project Conditions (Continued)

			Existing			Existing Conditions		Existing Plus Project Conditions	
	N-S	E-W	Intersection		Peak	Delay	LOS	Delay	LOS
	Street	Street	Control	Stnd.	Hour	(sec)		(sec)	
10	Sun	East	Two-Way Stop	D (E/E)	AM	1.7 (24.7/32.2)	A (C/D)	1.9 (25.8/34.7)	A (D/D)
	Street	Market Street			PM	3.9 (33.0/79.8)	A (D/F)	8.4 (33.4/142.2)	B (D/F)
		Slieel	With Imp	l provement	AM			7.0	A
					PM			7.0	A
11	Griffin	East	Signal	D	AM	6.7	А	6.7	А
	Street -	Market	0		PM	10.9	A	11.1	В
	Simas Street	Street							
12	US 101	East	Two-Way Stop	C/D (E/E)	AM	19.5 (18.4/78.9)	C (C/F)	21.9 (19.2/90.8)	C (C/F)
	Southbound	Market		(Caltrans)	PM	69.3 (20.9/*)	F (C/F)	72.5 (22.2/*)	F (C/F)
	Offramp - Merced	Street	Mith Imr	provement	AM			10.3	В
	Street		vviur inip	lovement	PM			12.8	B
13	US 101	East	Uncontrolled	D (E)	AM	0.4 (0.0)	A (A)	0.4 (0.0)	A (A)
15	Southbound	Market	Oncontrolled	D (E)	PM	0.4 (0.0)	A (A) A (A)	0.5 (0.0)	A (A) A (A)
	Onramp	Street					~ /	× ,	
14	Kern	East	Signal	D	AM	11.8	В	11.9	В
•••	Street	Market	Cigilai	5	PM	22.8	C	22.9	C
		Street							
15	Front	East	Signal	D	AM	31.3	С	31.3	с
-	Street	Alisal	5		PM	47.4	D	47.4	D
		Street							

Notes:

- LOS Stnd. = Level of Service Standard
 XX (YY) = Overall (Side Street).
 Analysis performed using 2000 and 2010 Highway Capacity Manual methodologies.
- 4. Overall level of service standard for the City of Salinas is LOS D. Overall level of service standard for Caltrans is the transition between LOS C and LOS D (LOS C/D).
- 5. Worst approach level of service standard is generally LOS E. Level of service "F" is the level of service at which improvements would normally be required.
- 6. Above delays and levels of service are summarized from calculations in Appendices E through J.
- 7. Items in **bold** represent significant impacts.
- 8. *: Delay is greater than 300 seconds per vehicle.

	N-S Street	E-W Street	Existing Intersection Control	Existing Plus Project Mitigation	Background Plus Project Mitigation	Cumulative Plus Project Mitigation
1	Natividad Road	East Laurel Drive	Signal	Add 3rd NB T, 3rd SB T (TFO Project No. 61)	Same as Existing Plus Project.	-
2	Sherwood Drive - Natividad Road	East Bernal Drive - La Posada Way	Signal	Change E Bernal - La Posada Signal Phasing to Split Phasing. (Not currently included in the Salinas TFO.)	Same as Existing Plus Project.	-
5	North Main Street (SR 183)	Rossi Street	Signal	Add 3rd NB T, 3rd SB T. (TFO Project 31)	Same as Existing Plus Project.	 Add 3rd NB T & 3rd SB T: TFO Project 31 Provide a second left turn lane on the westbound Rossi Street approach to N. Main. (TFO Project 30, modified by the City to include a second westbound left turn lane on Rossi within the 106 foot right of way planned by TFO Project 30.)
7	Kern Street	US 101 Northbound Ramps - Mobray Way	One-Way Stop	-	-	Signalize intersection.
10	Sun Street	East Market Street	Two-Way Stop	Signalize intersection.	Same as Existing Plus Project.	Same as Existing Plus Project.
12	US 101 Southbound Offramp - Merced Street	East Market Street	Two-Way Stop	Signalize Intersection	Same as Existing Plus Project.	Same as Existing Plus Project.
14	Kern Street	East Market Street	Signal	-	-	Restripe westbound E. Market approach to provide left turn lane, 1 through lane and 1 right turn lane.

Notes:

1. LOS Stnd. = Level of Service Standard

2. L, T, R, EB, WB, NB, SB, RTO = Left, Through, Right, Eastbound, Westbound, Southbound, Northbound,

Right Turn Overlap signal phase.

5 Background Conditions

This chapter describes Background Conditions, which represents traffic operations approximately five years into the future (i.e., the Year 2022). Note that this scenario does not include trips from the study project.

5.1 Background Traffic Volumes

Traffic volumes under Background conditions were derived by applying growth factors to the existing volumes on the study corridors in this analysis. More specifically, the corridors and their associated growth factors are the following:

- 1. E Laurel Drive 2% (AM), 3% (PM)
- 2. Natividad Road 2% (AM), 3% (PM)
- 3. Sherwood Drive 2% (AM), 3% (PM)
- 4. E Rossi Street and W Rossi Street 2% (AM), 3% (PM)
- 5. N Main Street:
 - a. North of US 101 2% (AM), 3% (PM)
 - b. South of US 101 10% (AM), 15% (PM)
- 6. E Market Street 2% (AM), 3% (PM)
- 7. Front Street 2% (AM), 3% (PM)
- 8. E Alisal Street 2% (AM), 3% (PM)
- 9. Kern Street 2% (AM), 3% (PM)
- 10.US 101 Onramps and Offramps 2% (AM), 3% (PM)

The growth factors were primarily applied to the mainline traffic on each corridor. The lower of the two growth factors on intersecting streets was applied to the turning movements between those streets. The growth factors used are consistent with the net increase in traffic on these corridors attributable to approved projects in past traffic analyses in the study area.

The resulting traffic growth attributable to approved projects includes trips generated by the approved Police Station and the Salinas Ag Industrial Center, with the one exception the assignment of approved trips at the Front Street / Alisal Street intersection. The traffic assignment for the police station that is documented in the Police Station TIA was included in the Background Condition volumes because of the magnitude of trips that the Police Station is forecast to add at this intersection.

The Background Condition traffic volumes are depicted in Figure 8.

5.2 Background Condition Traffic Circulation

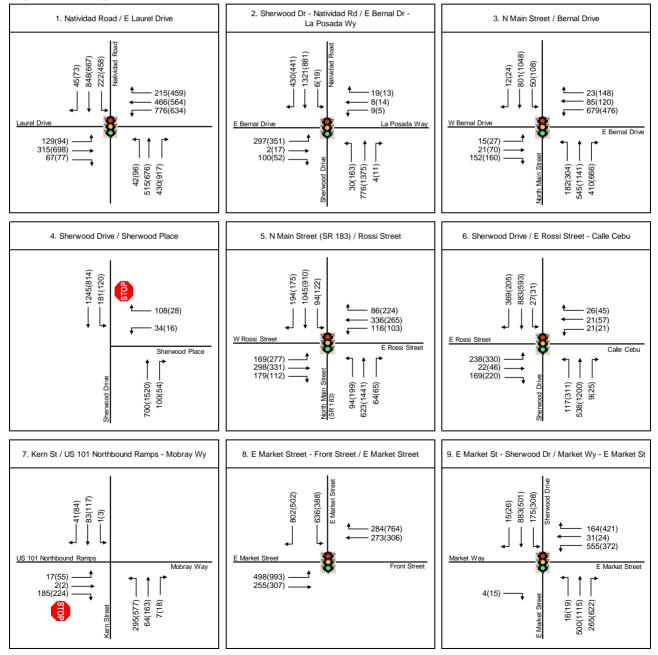
The intersection levels of service for the Background Condition are summarized in **Table 4**. The analysis of Background Conditions includes one modification to the road network. The westbound

Although most of the study intersections would operate at or better than their respective level of service standards under Background conditions, the following six intersections would operate below their standards:

- 1. Natividad Road / E Laurel Drive: LOS E (AM and PM)
- Sherwood Drive Natividad Road / E Bernal Drive La Posada Way: LOS E (AM), LOS F (PM)
- 5. N. Main Street (SR 183) / Rossi Street: LOS D (AM and PM)
- Kern Street / US 101 Northbound Ramps Mobray Way: Side Street approach LOS F (PM)
- 10. Sun Street / E Market Street: Side-street approach LOS F (PM)
- US 101 Southbound Offramp Merced Street / E Market Street: Overall LOS F (PM), Side-street approach LOS F (AM and PM)

See Appendix G for the level of service calculations under Background Conditions.

Figure 8: Background Conditions – AM and PM Peak Hour Volumes



382731 | 1 | 3 | June 12, 2019 Rodeo GPA Traffic Report 041318.docx

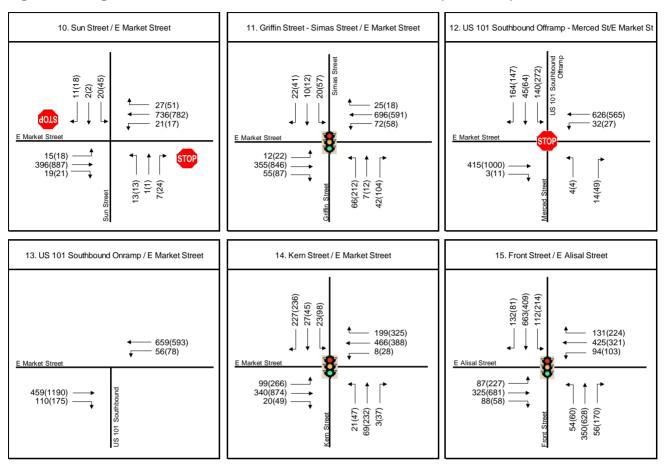
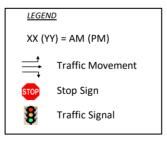


Figure 8: Background Conditions – AM and PM Peak Hour Volumes (Continued)



6 Background Plus Project Conditions

This chapter provides a description of the analysis under Background Plus Project traffic conditions, which analyzes Background Conditions plus anticipated traffic from the proposed project.

6.1 Background Plus Project Traffic Volumes

The project trip assignment (**Figure 6**) was added to the Background Condition volumes (**Figure 8**) to create the Background Plus Project Condition volumes shown in **Figure 9**.

6.2 Background Plus Project Conditions Traffic Circulation

6.2.1 Vehicle Circulation

Table 4 summarizes the levels of service at the study intersections under Background and Background Plus Project conditions. The following intersections would operate below their level of service standards and would be significantly impacted be the project based upon the significance criteria utilized for this study:

- 1. Natividad Road / E Laurel Drive: LOS E (AM and PM)
- Sherwood Drive Natividad Road / E Bernal Drive La Posada Way: LOS E (AM), LOS F (PM)
- 5. N Main Street (SR 183) / Rossi Street: LOS D (PM)
- 10. Sun Street / E Market Street: Side-street approach LOS F (PM)
- US 101 Southbound Offramp Merced Street / E Market Street: Overall LOS F (PM), Side-street approach LOS F (AM and PM)

See Appendix H for the level of service calculations under Background Plus Project Conditions.

Below is a discussion of deficient operations and recommended improvements at the study intersections under Background Plus Project conditions. Recommended improvements are summarized in **Table 3**. The same intersections that are significantly impacted by the Project under Existing Conditions are significantly impacted under Background Conditions. No additional intersections are significantly impacted by the Project under Background Conditions and the mitigation measures recommended for Existing Conditions remain unchanged for Background Conditions.

Intersection #1 – Natividad Road / E Laurel Drive:

This intersection would operate at a deficient LOS E during the AM and PM peak hours, unchanged from Background Conditions. The project would add 16 AM peak hour and 17 PM peak hour trips to this intersection.

Impact: The impact of the Project to the intersection is significant because the Project will add peak hour trips to the intersection that operates at a deficient level without the project.

Mitigation: Add a third northbound and third southbound lane to Natividad Road through this intersection. Intersection operations would improve during the AM and PM peak hour to LOS D.

Salinas TFO Project: This improvement is included in the City of Salinas TFO (Project 61).

Project Responsibility: Pay the Salinas traffic impact fees, which would represent the project's fair-share contribution of this improvement.

 Intersection #2 – Sherwood Drive – Natividad Road / E Bernal Drive – La Posada Way: This intersection would operate at a deficient LOS E (AM) and F (PM), unchanged from Background Conditions. The project would add 16 AM peak hour and 17 PM peak hour trips to this intersection.

Impact: The impact of the Project to the intersection is significant because the Project will add peak hour trips to the intersection that operates at a deficient level without the project.

Mitigation: Convert the signal phasing on the east and west intersection approaches from concurrent phasing to split phasing. Intersection operations would improve during the AM and PM peak hour to LOS D.

Project Responsibility: To ensure that the intersection of Sherwood Drive – Natividad Road / E. Bernal Drive-La Posada Way will operate at acceptable levels of service, the applicant shall either: (1) Prior to the City's issuance of the first grading permit for a specific development project at project site, pay a traffic impact fee provided the City has updated its Traffic Fee Ordinance to include the signal modifications at this intersection as one of the improvements that is funded by the TFO, or (2) if the signal modifications at this intersection has not been included in the TFO, the applicant shall be responsible for either: (a) Fund the improvements and obtain the requisite encroachment or other permits for modifying the signal phasing and ensure that the signal modification is in operation prior to the issuance of the first Certificate of Occupancy for a specific development project at the project site, or (b) Concurrent with the issuance of the first grading permit for a specific development project at project at project site, deposit funds with the City in order for the City to obtain the requisite permits and modify the signal phasing ensuring that the signal modification is operational prior to the issuance of the first Certificate of Occupancy for a specific development project at the project at project at project site, deposit funds with the City in order for the City to obtain the requisite permits and modify the signal phasing ensuring that the signal modification is operational prior to the issuance of the first Certificate of Occupancy for a specific development project at the project at the project site.

• Intersection #5 – N Main Street (SR 183) / Rossi Street:

This intersection, which is under Caltrans jurisdiction, would operate at a deficient LOS D during the AM and PM peak hours, unchanged from Background Conditions. The project would add 17 trips to this intersection during the AM peak hour and 15 trips to this intersection during the PM peak hour. The trips added by the Project would not increase the average vehicle delay during the AM peak hour, but would increase the PM peak hour vehicle delay by 0.1 seconds.

Impact: The impact of the Project to the intersection is significant because the Project will increase the average vehicle delay during the PM peak hour by at least 0.1 seconds.

Mitigation: Add a third northbound and third southbound lane on N. Main Street through this intersection. Intersection operations would improve during the PM peak hour to LOS C.

Salinas TFO Project: This improvement is included in the City of Salinas TFO (Project 31).

Project Responsibility: Pay the Salinas traffic impact fees, which would represent the project's fair-share contribution of this improvement.

Intersection #10 – Sun Street / E Market Street:

Side-street operations at this intersection (the southbound Sun Street approach) would operate at a deficient LOS F during the PM peak hour, unchanged from Background Conditions. The project would add 31 trips to this approach during the PM peak hour.

Impact: The impact of the Project to the intersection is significant because the Project will add peak hour trips to the intersection whose southbound approach operates at LOS F without the Project.

Mitigation: Signalize the intersection. The intersection would operate at LOS A during the AM and PM peak hours with signalization.

Salinas TFO Project: This improvement is not included in the City of Salinas TFO.

Project Responsibility: To ensure that the intersection of Sun Street and East Market Street will operate at acceptable levels of service, the applicant shall be responsible for either: (a) Fund the improvements and obtain the requisite encroachment or other permits for installation of a traffic signal and ensure that the signal is in operation prior to the issuance of the first Certificate of Occupancy for a specific development project at the project site, or (b) Concurrent with the issuance of the first grading permit for a specific development project at project site, deposit funds with the City in order for the City to obtain the requisite permits for installation of a traffic signal that will be operational prior to the issuance of the first Certificate of Occupancy for a specific development project at the project site.

Intersection #12 – US 101 Southbound Offramp – Merced Street / E Market Street:

This intersection would operate at a deficient LOS F during the PM peak hour, while sidestreet operations (the southbound US 101 Southbound Offramp approach) would operate at a deficient LOS F during the AM and PM peak hours, unchanged from Background Conditions. The project would add 30 AM peak hour and 27 PM peak hour trips to this intersection.

Impact: The impact of the Project to the intersection is significant because the Project will increase the average vehicle delay on the southbound off-ramp approach during the AM and PM peak hours by at least 0.1 seconds.

Mitigation: Signalize the intersection. Intersection operations would improve during the AM and PM peak hours to LOS B.

Salinas TFO Project: This improvement is not included in the City of Salinas TFO.

Project Responsibility: To ensure that the intersection of U.S. 101 Southbound Offramp – Merced Street/East Market Street will operate at acceptable levels of service, the applicant shall either: (1) Prior to the City's issuance of the first grading permit for a specific development project at project site, pay a traffic impact fee provided the City has updated its Traffic Fee Ordinance to include a traffic signal at this intersection as one of the improvements that is funded by the TFO, or (2) if the traffic signal at this intersection has not been included in the TFO, the applicant shall be responsible for either: (a) Fund the improvements and obtain the requisite encroachment or other permits for installation of a traffic signal and ensure that the signal is in operation prior to the issuance of the first Certificate of Occupancy for a specific development project at the project site, or (b) Concurrent with the issuance of the first grading permit for a specific development project at project site, deposit funds with the City in order for the City to obtain the requisite permits and install the traffic signal ensuring that the signal is operational prior to the issuance of the first Certificate of Occupancy for a specific development project at the project site.

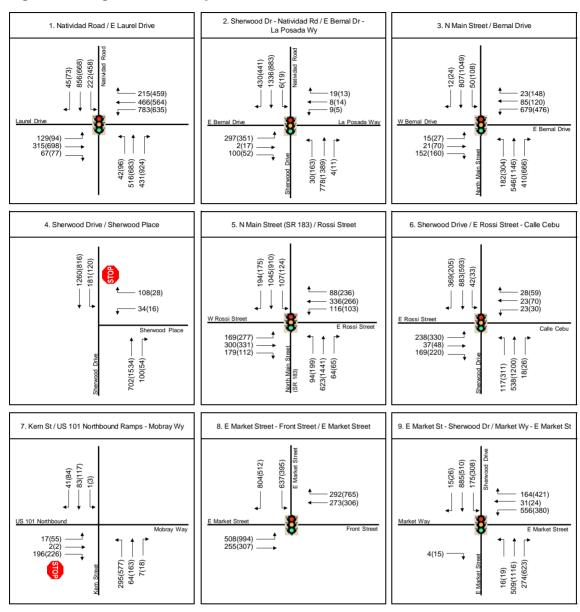


Figure 9: Background Plus Project Conditions – AM and PM Peak Hour Volumes

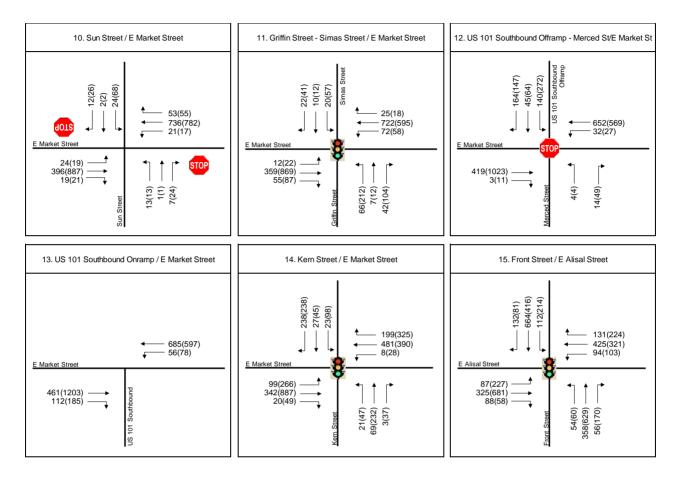


Figure 9: Background Plus Project Conditions – AM and PM Peak Hour Volumes (Continued

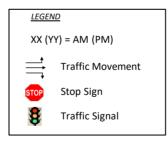


Table 4: Intersection Levels of Service – Background and Background Plus Project Conditions

Conc						Backgrou	nd	Background P	lus
			Existing			Conditio		Project Conditi	
	N-S Street	E-W Street	Intersection Control	LOS Stnd.	Peak Hour	Delay (sec)	LOS	Delay (sec)	LOS
1	Natividad Road	East Laurel Drive	Signal	D	AM PM	63.9 66.7	E E	65.1 66.9	E E
			With Imp	provement	AM PM			50.0 54.5	D D
2	Sherwood Drive - Natividad	East Bernal Drive -	Signal	D	AM PM	61.3 98.5	F	62.5 99.8	E F
	Road	La Posada Way	With Imp	provement	AM PM			36.4 54.5	D D
3	North Main Street	Bernal Drive	Signal	D	AM PM	47.4 42.3	D	47.6 42.3	D D
4	Sherwood Drive	Sherwood Place	One-Way Stop	D (E)	AM PM	2.0 (19.9) 1.3 (26.7)	A (C) A (D)	2.0 (20.0) 1.3 (27.0)	A (C) A (D)
5	North Main Street (SR 183)	Rossi Street	Signal With Imp	C/D (Caltrans)	AM PM <i>AM</i>	35.8 47.1	D D	35.8 47.3 29.1	D D C
	· · ·			1	РM			34.8	С
6	Sherwood Drive	East Rossi Street - Calle Cebu	Signal	D	AM PM	23.5 32.6	C C	24.6 33.6	C C
7	Kern Street	US 101 Northbound Ramps - Mobray Way	One-Way Stop	C/D (E) (Caltrans)	AM PM	6.7 (10.9) 17.4 (56.6)	A (B) C (F)	6.8 (11.0) 17.4 (56.2)	A (B) C (F)
8	East Market Street - Front Street	East Market Street	Signal	D	AM PM	5.9 9.0	AA	5.7 9.0	AA
9	East Market Street - Sherwood Drive	Market Way - East Market Street	Signal	D	AM PM	19.2 23.3	B C	19.2 23.4	B C

Table 4: Intersection Levels of Service – Background and Background Plus Project **Conditions (Continued)**

				1		Destau		Deal and the	
			Evicting			Backgrou Conditior		Background F	
	N-S	E-W	Existing Intersection	1.06	Peak		LOS	Project Condit Delay	LOS
						Delay	L03		LUS
	Street	Street	Control	Stnd.	Hour	(sec)		(sec)	
10	Sun	East	Two-Way Stop	D (E/E)	AM	1.7 (25.2/33.5)	A (D/D)	2.1 (26.8/39.0)	A (D/E)
	Street	Market			PM	4.4 (35.0/92.0)	A (E/F)	9.5 (36.1/166.0)	A (E/F)
		Street	Mith Inc.		A 4 4			4.0	
				provement	AM PM			4.9 6.2	A A
		l		-	1 101			0.2	7
11	Griffin	East	Signal	D	AM	6.7	Α	5.5	A B
	Street -	Market			PM	11.1	В	11.2	В
	Simas Street	Street							
		1							
12	US 101	East	Two-Way Stop	C/D (E/E)		22.1 (19.1/89.8)	C (C/F)	24.6 (19.9/102.2)	C (C/F)
	Southbound Offramp -	Market Street		(Caltrans)	PM	81.8 (23.0/*)	F (C/F)	84.7 (24.4/*)	F (C/F)
	Merced	Sueer	With Imr	provement	AM			10.4	В
	Street				РM			13.2	В
13	US 101	East	Uncontrolled	D (E)	AM	0.4 (0.0)	A (A)	0.4 (0.0)	A (A)
10	Southbound	Market	Oncontrolled	D (L)	PM	0.6 (0.0)	A (A)	0.6 (0.0)	A (A)
	Onramp	Street					· · /		()
14	Kern	East	Signal	D	AM	17.9	В	18.2	В
	Street	Market	- 5 -		PM	22.8	С	22.8	С
		Street							
		l							
15	Front	East	Signal	D (E)	AM	39.4	D	39.4	D
	Street	Alisal			PM	51.2	D	51.2	D
		Street							
									<u> </u>

Notes:

- 1. LOS Stnd. = Level of Service Standard
- XX (YY) = Overall (Side Street).
 Analysis performed using 2000 and 2010 Highway Capacity Manual methodologies.
- 4. Overall level of service standard for the City of Salinas is LOS D. Overall level of service standard for Caltrans is the transition between LOS C and LOS D (LOS C/D).
- 5. Worst approach level of service standard is generally LOS E. Level of service "F" is the level of service at which improvements would normally be required.
- 6. Above delays and levels of service are summarized from calculations in Appendices E through J.
- 7. Items in **bold** represent significant impacts.

7 Cumulative Without Project Conditions

This chapter describes the analysis results under Cumulative conditions without the study project developed. The Cumulative Without Project traffic condition is defined as buildout of the current City of Salinas General Plan. Note that this analysis scenario does not include traffic from the study project.

7.1 Derivation of Cumulative Without Project Condition Volumes

The Cumulative Without Project condition volumes in **Figure 10** are primarily on traffic forecasts documented in the City of Salinas General Plan Circulation Study prepared by Higgins Associates in 2002. Traffic forecasts documented in the following reports were also referenced:

- 1. Monterey County Jail Housing Addition Traffic Impact Analysis, Hatch Mott MacDonald, April 29, 2014.
- 2. Haciendas Phase III/IV Traffic Impact Analysis, Hatch Mott MacDonald, April 8, 2014.
- 3. Sun Street Solid Waste Transfer Station Access Plan Traffic Impact Analysis, Higgins Associates, August 27, 2007.
- 4. Tynan Village Mixed Use Development Traffic Impact Study Report, Higgins Associates, November 22, 2004.
- 5. Salinas Sphere of Influence Amendment and Annexation Supplemental TIA, Fehr & Peers, November 14, 2007.

The traffic volume forecasts shown on **Figure 10** reflect new road links and the level of service calculations include intersection improvements that are included in the City of Salinas Traffic Fee Ordinance and are planned for implementation in conjunction with buildout of the city's General Plan. These improvements include the following:

- 1. TFO Project No. 30: Rossi Street Widening widen to four lanes between Main Street and Sherwood Drive.
- 2. TFO Project No. 31: Main Street Widening widen from a four to six-lane arterial between Casentini Street and Market Street.
- 3. TFO Project No. 33A: Bernal Drive Extension extend as a four-lane arterial from Sherwood Drive/Natividad Road intersection to Kern Street.
- 4. TFO Project No. 33B: Bernal Drive Widening widen, construct sidewalk and retaining wall on north side between Main Street and Rosarita Drive.
- 5. TFO Project No. 34: Constitution Boulevard Extension extend from Laurel Drive to Bernal Drive Extension.
- 6. TFO Project No. 45: Laurel Drive Widening widen to six lanes between Natividad and Constitution. Add left turn channelization east of Constitution.
- TFO Project No. 46: Main Street Widening widen to six lanes between Market Street and Bernal by eliminating on-street parking and widening UP Structure north of Market Street.

- 8. TFO Project No. 61: Natividad Road/Laurel Drive Intersection widen the Natividad Road north and south intersection legs to provide the following lane configuration on the intersection approaches:
 - a. Northbound approach 1 left turn lane, 3 through lanes, 1 right turn lane
 - b. Southbound approach 2 left turn lanes, 2 through lanes, 1 through/right turn lane.
 - c. Eastbound approach 1 left turn lane, 2 through lanes, 1 right turn lane.
 - d. Westbound approach 2 left turn lanes, 2 through lanes, 1 right turn lane.

7.2 Cumulative Without Project Condition Traffic Circulation

7.2.1 Vehicle Circulation

The intersection levels of service for the Cumulative Condition are summarized in **Table 5**. The following intersections would operate below their level of service standards:

#5: N Main Street (SR 183) / Rossi Street: LOS D (PM)

#7: Kern Street / US 101 Northbound Ramps – Mobray Way: Overall LOS F, Side Street approach LOS F (PM)

#10: Sun Street / E Market Street: Side-street approach LOS F (PM)

#12: US 101 Southbound Offramp – Merced Street / E Market Street: Overall LOS E (AM) and LOS F (PM), Side-street approach LOS F (AM and PM)

#14: Kern Street / E Market Street: LOS F (PM)

#15: Front Street / Alisal Street: LOS E (AM and PM)

See **Appendix I** for the level of service calculations under Cumulative Without Project Conditions.




Figure 10: Cumulative Without Project Conditions – AM and PM Peak Hour Volumes

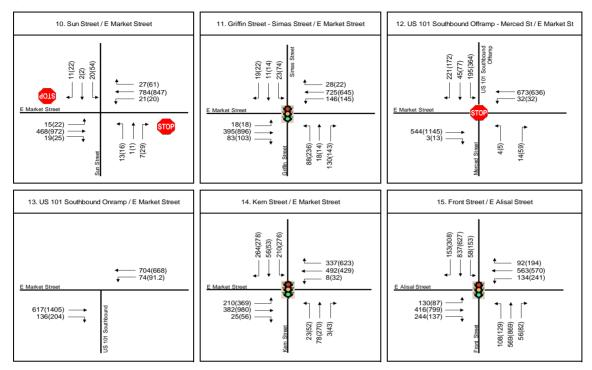
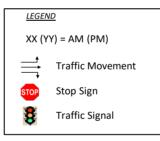


Figure 10: Cumulative Without Project Conditions – AM and PM Peak Hour Volumes (Continued)



8 Cumulative Plus Project Conditions

This chapter describes Cumulative Plus Project conditions, which represent traffic conditions with General Plan Buildout including the proposed GPA and Rezoning.

8.1 Derivation of Cumulative Plus Project Condition Volumes

The project trip assignment volumes Cumulative (**Figure 6**) were added to the Cumulative Without Project Condition volumes (**Figure 10**) to create the Cumulative Plus Project Condition volumes depicted in **Figure 11**.

8.2 Cumulative Plus Project Condition Traffic Circulation

8.2.1 Vehicle Circulation

Table 5 summarizes the levels of service at the study intersections under Cumulative Plus Project conditions. Although some of the study intersections would operate at or better than their respective level of service standards under Cumulative Plus Project conditions, the following intersections would continue to operate below their standard and the project would contribute to the cumulative impact:

#5: N Main Street (SR 183) / Rossi Street: LOS D (PM)

#7: Kern Street / US 101 Northbound Ramps – Mobray Way: Overall LOS F, Side Street approach LOS F (PM)

#10: Sun Street / E Market Street: Side-street approach LOS F (PM)

#12: US 101 Southbound Offramp – Merced Street / E Market Street: Overall LOS E (AM) and LOS F (PM), Side-street approach LOS F (AM and PM)

#14: Kern Street / E Market Street: LOS F (PM)

#15: Front Street / Alisal Street: LOS E (AM and PM)

See Appendix J for the level of service calculations under Cumulative Plus Project Conditions.

Below is a discussion of the deficient operations and recommended improvements at the study intersections under Cumulative Plus Project conditions. Recommended improvements are summarized in **Table 3**.

Intersection #5 – N Main Street (SR 183) / Rossi Street:

This intersection, which is under Caltrans jurisdiction, would operate at LOS C during the AM peak hour and a deficient LOS D during the PM peak hour unchanged from Cumulative Conditions. The project would add 17 trips to this intersection during the AM peak hour and 15 trips to this intersection during the PM peak hour. The trips added by the Project would not increase the average vehicle delay during the PM peak hour vehicle delay by 0.1 seconds.

Impact: The impact of the Project to the intersection is significant because the Project will increase the average vehicle delay during the PM peak hour by at least 0.1 seconds. The Project's impact to this intersection is significant under Existing and Background Conditions.

Mitigation:

 Add a third northbound through lane and third southbound through lane to N. Main Street at this intersection. The improvement would be achieved by converting the existing right turn lanes on northbound and southbound N. Main Street to through/right turn lanes. Add a second left turn lane on the westbound Rossi Street approach. TFO Project 30 would widen Rossi Street to a four-lane divided arterial within a right of way of 106 feet.

With the second left turn lane included in the mitigation, the PM peak hour delay would be 41.8 seconds, which would be lower than the Cumulative Condition without project PM peak hour delay of 42.5 seconds. Therefore, the Project's cumulative impact would be mitigated.

Salinas TFO Project: Projects 30 and 31. The City would need to modify Project 30 to include the second left turn lane on the westbound Rossi Street approach to N. Main Street.

Salinas TFO Project: Salinas TFO Project 30 and Project 31.

Project Responsibility: Pay the Salinas traffic impact fees, which would represent the project's fair-share contribution of this improvement.

Intersection #7 – Kern Street / US 101 Northbound Ramps – Mobray Way:

This intersection would operate at an overall LOS F with side-street operations (the eastbound US 101 Northbound Ramps approach) of LOS F during the PM peak hour, unchanged from Cumulative Without Project Conditions. The project would add 2 trips to the eastbound off-ramp approach during the PM peak hour. The project by itself would not significantly impact the intersection, but the project would contribute to the cumulative operating deficiency at the intersection. Traffic diversions associated with the Bernal Avenue Extension and the Constitution Boulevard Extension will contribute to the deficient operations at this intersection under Cumulative Conditions.

Impact: The impact of the Project to the intersection is significant because the Project will increase the average vehicle delay on the eastbound off-ramp approach during the PM peak hour by at least 0.1 seconds.

Mitigation: Signalize the intersection. Intersection operations would improve during the AM peak hour to LOS B and to LOS C during the PM peak hour.

Salinas TFO Project: This improvement is not included in the City of Salinas TFO. It is recommended that this improvement be added to Salinas TFO Project 33A (Bernal Avenue Extension) and 34 (Constitution Boulevard Extension). Traffic diversions associated with the extensions of Bernal Avenue and Constitution Boulevard will create new turning movement patterns at the Kern Avenue/Northbound US 101 ramps intersection and these new turning patterns will necessitate modification of the existing intersection traffic control. For this reason, the costs for the new intersection traffic control should be included in the TFO.

Project Responsibility: This improvement is not currently included in the City's Capital Improvement Program nor the TFO. To mitigate the Project's cumulative impact, a mechanism would need to be in place that ensures the ultimate full funding and completion of the improvement. This could be accomplished by adding the improvement to the City TFO or Capital Improvement Program. The Project's cumulative impact would be mitigated by the following:

Alternative 1: Add the improvement to the TFO and pay the TFO fee. Alternative 2: Include the improvement in the Capital Improvement Program and pay a pro-rata contribution toward implementation of the project that would be combined with future development impact fees to fully fund implementation of the improvement. The pro-rata contribution would be based upon the project's share of cumulative traffic growth, where cumulative traffic growth equals Cumulative With Project volumes minus Existing volumes. The equitable share contribution calculation is based on the average of AM and PM peak hour volumes. The project's equitable share of cumulative traffic growth is 1 percent (1%).

Intersection #10 – Sun Street / E Market Street:

Side-street operations at this intersection (the southbound Sun Street approach) would operate at a deficient LOS F during the PM peak hour, unchanged from Cumulative Conditions. The project would add 31 trips to this approach during the PM peak hour. The Project's impact to this intersection is significant under Existing and Background Conditions.

Impact: The impact of the Project to the intersection is significant because the Project will add peak hour trips to the intersection whose southbound approach operates at LOS F without the Project.

Mitigation: Signalize the intersection. The intersection would operate at LOS A during the AM and PM peak hours with signalization.

Salinas TFO Project: This improvement is not included in the City of Salinas TFO.

Project Responsibility: The Project's impact to this intersection was identified as significant under Existing and Background Conditions. The mitigation required for Cumulative Conditions (signalization) is the same as the mitigation recommended for Existing and Background Conditions. Therefore, the Project's responsibility to mitigate cumulative impacts is the same as the responsibility identified for the Existing and Background Conditions, which is as follows: To ensure that the intersection of Sun Street and East Market Street will operate at acceptable levels of service, the applicant shall be responsible for either: (a) Fund the improvements and obtain the requisite encroachment or other permits for installation of a traffic signal and ensure that the signal is in operation prior to the issuance of the first Certificate of Occupancy for a specific development project at the project site, or (b) Concurrent with the issuance of the first grading permit for a specific development project at project site, deposit funds with the City in order for the City to obtain the requisite permits for installation of a traffic signal that will be operational prior to the issuance of the first Certificate of Occupancy for a specific development project at the project site, certificate of a specific development project at project site, deposit funds with the City in order for the City to obtain the requisite permits for installation of a traffic signal that will be operational prior to the issuance of the first Certificate of Occupancy for a specific development project site.

Intersection #12 – US 101 Southbound Offramp – Merced Street / E Market Street:

This intersection would operate at a deficient LOS E during the AM peak hour and LOS F during the PM peak hour, while side-street operations (the southbound US 101 Southbound Offramp approach) would operate at a deficient LOS F during the AM and PM peak hours, unchanged from Cumulative Conditions. The project would add 30 AM peak hour and 27 PM peak hour trips to this intersection. The Project's impact to this intersection is significant under Existing and Background Conditions.

Impact: The impact of the Project to the intersection is significant because the Project will increase the average vehicle delay on the southbound off-ramp approach during the AM and PM peak hours by at least 0.1 seconds.

Mitigation: Signalize the intersection. Intersection operations would improve during the AM and PM peak hours to LOS B.

Salinas TFO Project: This improvement is not included in the City of Salinas TFO.

Project Responsibility: The Project's impact to this intersection was identified as significant under Existing and Background Conditions. The mitigation required for Cumulative Conditions (signalization) is the same as the mitigation recommended for Existing and Background Conditions. Therefore, the Project's responsibility to mitigate cumulative impacts is the same as the responsibility identified for the Existing and Background Conditions, which is as follows: To ensure that the intersection of U.S. 101 Southbound Offramp – Merced Street/East Market Street will operate at acceptable levels of service, the applicant shall either: (1) Prior to the City's issuance of the first grading permit for a specific development project at project site, pay a traffic impact fee provided the City has updated its

Traffic Fee Ordinance to include a traffic signal at this intersection as one of the improvements that is funded by the TFO, or (2) if the traffic signal at this intersection has not been included in the TFO, the applicant shall be responsible for either: (a) Fund the improvements and obtain the requisite encroachment or other permits for installation of a traffic signal and ensure that the signal is in operation prior to the issuance of the first Certificate of Occupancy for a specific development project at the project site, or (b) Concurrent with the issuance of the first grading permit for a specific development project at project site, deposit funds with the City in order for the City to obtain the requisite permits and install the traffic signal ensuring that the signal is operational prior to the issuance of the first Certificate of Occupancy for a specific development project at the project site.

Intersection #14 – Kern Street / E Market Street:

This intersection would operate at a deficient LOS F during the PM peak hour, unchanged from Cumulative without Project Conditions. The project would add 17 PM peak hour trips to this intersection. The project by itself would not significantly impact the intersection, but the project would contribute to the cumulative operating deficiency at the intersection. Traffic diversions associated with the Bernal Avenue Extension and the Constitution Boulevard Extension will contribute to the deficient operations at this intersection under Cumulative Conditions.

Impact: The impact of the Project to the intersection is significant because the Project will add trips to the intersection that operates at a deficient level without the project.

Mitigation: Restripe the westbound E. Market Street approach as one exclusive left turn lane, one through lane and one exclusive right turn lane. With this improvement, the intersection would operate at LOS C during the AM peak hour and LOS D during the PM peak hour.

Salinas TFO Project: This improvement is not included in the City of Salinas TFO. It is recommended that this improvement be added to Salinas TFO Project 33A (Bernal Avenue Extension) and 34 (Constitution Boulevard Extension). Traffic diversions associated with the extensions of Bernal Avenue and Constitution Boulevard will create new turning movement patterns at the Kern Avenue/E. Market Street intersection and these new turning patterns, including an increase in the volume of traffic turning right from westbound E. Market Street to northbound Kern Avenue, will necessitate modification of the existing intersection lane configuration. For this reason, the costs for the new intersection configuration should be included in the TFO.

Project Responsibility: This improvement is not currently included in the City's Capital Improvement Program nor the TFO. To mitigate the Project's cumulative impact, a mechanism would need to be in place that ensures the ultimate full funding and completion of the improvement. This could be accomplished by adding the improvement to the City TFO or Capital Improvement Program. The Project's cumulative impact would be mitigated by the following:

Alternative 1: If the improvement is added to the TFO, pay the TFO fee. Alternative 2: Include the improvement in the Capital Improvement Program and pay a pro-rata contribution toward implementation of the project that would be combined with future development impact fees to fully fund implementation of the improvement. The pro-rata contribution would be based upon the project's share of cumulative traffic growth, where cumulative traffic growth equals Cumulative With Project volumes minus Existing volumes. The equitable share contribution calculation is based on the average of the AM and PM peak hour volumes. The project's share of cumulative traffic growth is three percent (3%).

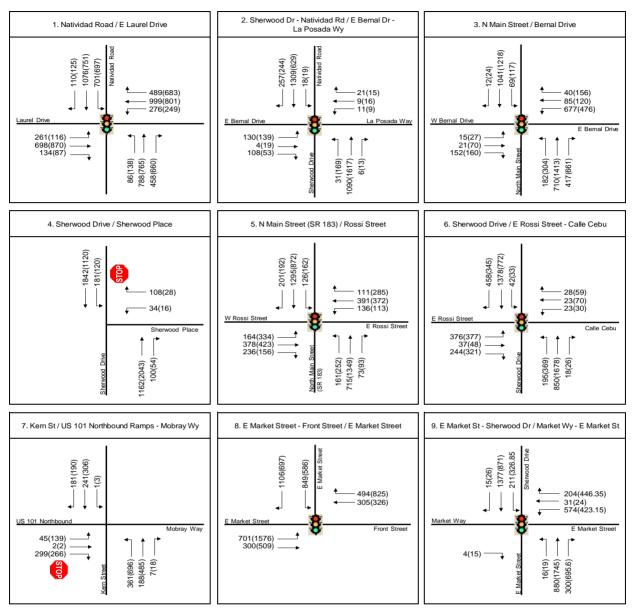
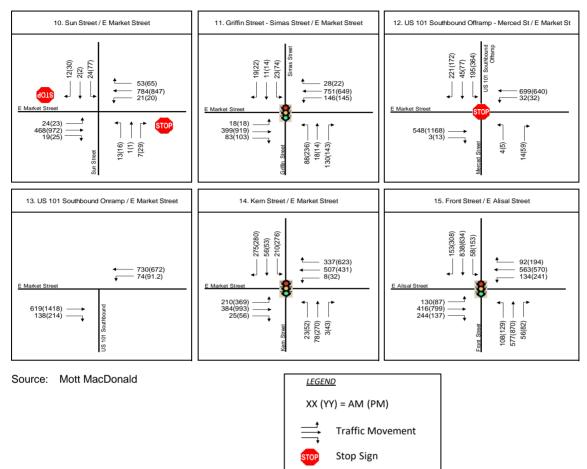


Figure 11: Cumulative Plus Project Conditions – AM and PM Peak Hour Volumes



8

Traffic Signal

Figure 11: Cumulative Plus Project Conditions – AM and PM Peak Hour Volumes (Continued)



Table 5: Intersection Levels of Service – Cumulative Without Project and Cumulative Plus Project Conditions

			Existing			Cumulative W Project Cond		Cumulative P Project Condit	
	N-S Street	E-W Street	Intersection Control	LOS Stnd.	Peak Hour	Delay (sec)	LOS	Delay (sec)	LOS
1	Natividad Road	East Laurel Drive	Signal	D	AM PM	53.7 52	D D	53.8 52.1	D
2	Sherwood Drive - Natividad Road	East Bernal Drive - La Posada Way	Signal	D	AM PM	24.7 42.7	C D	25.2 44.3	C D
3	North Main Street	Bernal Drive	Signal	D	AM PM	44.2 44.8	D D	44.2 44.8	D D
4	Sherwood Drive	Sherwood Place	One-Way Stop	D (E)	AM PM	2.4 (37.6) 1.7 (48.1)	A (E) A (E)	2.4 (37.6) 1.7 (49.1)	A (E) A (E)
5	North Main Street (SR 183)	Rossi Street	Signal With Imp	C/D (Caltrans) provement	AM PM AM PM	34.6 42.5	C D	34.8 42.6 34.7 41.8	C D C D
6	Sherwood Drive	East Rossi Street - Calle Cebu	Signal	D	AM PM	44.2 45.7	D	46.0 48.3	D D
7	Kern Street	US 101 Northbound Ramps - Mobray Way	One-Way Stop With Imp	C/D (E) (Caltrans) provement	AM PM AM PM	8.1 (21.3) * (*)	A (C) F (F)	8.2 (21.3) *(*) 12.3 26.4	A (C) F (F) B C
8	East Market Street - Front Street	East Market Street	Signal	D	AM PM	7.0 11.9	A B	7.1 11.9	A B
9	East Market Street - Sherwood Drive	Market Way - East Market Street	Signal	D	AM PM	24.6 45.0	C D	24.7 43.5	C D

Table 5: Intersection Levels of Service – Cumulative Without Project and Cumulative Plus Project Conditions (Continued)

			/		1				
						Cumulative W		Cumulative P	
		1	Existing			Project Cond		Project Condit	
	N-S	E-W	Intersection		Peak	Delay	LOS	Delay	LOS
	Street	Street	Control	Stnd.	Hour	(sec)		(sec)	
10	Sun	East	Two-Way Stop	D (E/E)	AM	1.7 (27.9/35.5)	A (D/E)	2.1 (29.3/41.8)	A (D/E)
	Street	Market Street			PM	8.4 (48.8/180.2)	A (E/F)	18.2 (49.8/*)	C (E/F)
		Olicet	With Imp	provement	AM			3.8	A
			,	1	PM			4.9	A
11	Griffin	East	Signal	D	AM	7.0	А	7.0	A B
	Street - Simas	Market Street			PM	13.1	В	13.2	В
	Street	Olicet							
12	US 101	East	Two-Way Stop	C/D (E/E)	AM	44.1 (23.2/164.0)	E (C/F)	48.7 (24.2/184.3)	E (C/F)
	Southbound Offramp -	Market Street			PM	228.0 (*/*)	F (F/F)	236.6 (*/*)	F (F/F)
	Merced	Sileet	With Imp	provement	AM			10.1	В
	Street		,	1	PM			14.9	В
13	US 101	East	Uncontrolled	D (E)	AM	0.5 (0.0)	A (A)	0.5 (0.0)	A (A)
	Southbound Onramp	Market Street			PM	0.7 (0.0)	A (A)	0.7 (0.0)	A (A)
	Chiamp								
14	Kern	East	Signal	D	AM	25.2	С	25.8	С
	Street	Market Street			PM	82.0	F	81.9	F
		Slieel	With Imp	l provement	AM			23.3	С
				I	PM			48.1	D
15	Front	East	Signal	D	AM	52.6	D	52.5	D
	Street	Alisal Street			PM	54.9	D	54.9	D

Notes:

- 1. LOS Stnd. = Level of Service Standard
- 2. XX (YY) = Overall (Side Street).
- 3. Analysis performed using 2000 and 2010 Highway Capacity Manual methodologies.
- 4. Overall level of service standard for the City of Salinas is LOS D. Overall level of service standard for Caltrans is the transition between LOS C and LOS D (LOS C/D).
- 5. Worst approach level of service standard is generally LOS E. Level of service "F" is the level of service at which improvements would normally be required.
- 6. Above delays and levels of service are summarized from calculations in Appendices E through J.
- 7. * = Delay exceeds ability for 2000/2010 HCM to quantify.
- 8. Items in **bold** represent significant impacts.

9 References

9.1 List of References

- 1. 2000 Highway Capacity Manual, Transportation Research Board, 2000.
- 2. 2010 Highway Capacity Manual, Transportation Research Board, 2010.
- 3. City of Salinas General Plan, Cotton/Bridges/Associates, September 2002.
- 4. Transportation Agency for Monterey County Bicycle and Pedestrian Master Plan, Alta Planning + Design, December 2011.
- 5. Monterey-Salinas Transit website, www.mst.org, Accessed May 10, 2017.
- Haciendas Phase III/IV Traffic Impact Analysis, Hatch Mott MacDonald, April 8, 2014.
- 7. Sun Street Solid Waste Transfer Station Access Plan Traffic Impact Analysis, Higgins Associates, August 27, 2007.
- 8. Tynan Village Mixed Use Development Traffic Impact Study Report, Higgins Associates, November 22, 2004.
- 9. Trip Generation Manual, 9th Edition, Institute of Transportation Engineers, 2012.
- 10. Rodeo Property Preliminary Traffic Assessment, Salinas, California, Mott MacDonald, December 15, 2016.
- 11. *Highway Design Manual*, 6th Edition, California Department of Transportation (Caltrans), Updated December 30, 2015.
- 12. California Manual on Uniform Traffic Control Devices, California Department of Transportation (Caltrans), April 7, 2017.

9.2 List of Contacts

- 1. Robert Atkinson, SyWest Development, San Rafael, California.
- 2. Tracy LaTray, SyWest Development, San Rafael, California.
- 3. Andrew Easterling, City of Salinas Public Works Department, Salinas, CA
- 4. James Serrano, City of Salinas Public Works Department, Salinas, CA
- 5. Courtney Grossman, City of Salinas Community Development Department, Salinas, California.
- 6. Julie Gonzales, California Department of Transportation (Caltrans) District 5, San Luis Obispo, California.

