## A NEGATIVE CULTURAL RESOURCES SURVEY REPORT FOR THE AUTOZONE PROJECT

### SAN DIEGO COUNTY, CALIFORNIA

#### PDS2017-LDGRMJ-30144

#### Lead Agency:

County of San Diego Planning and Development Services Contact: Donna Beddow 5510 Overland Avenue, Suite 310 San Diego, California 92123 (858) 694-3656

#### Preparer:

Caitlin A.M. Foote, B.A. and Brian F. Smith, M.A., Principal Investigator Brian F. Smith and Associates, Inc. 14010 Poway Road, Suite A Poway, California 92064 (858) 484-0915

**Signature** 

#### **Project Proponent:**

AutoZone Development Corporation 123 South Front Street Memphis, Tennessee 38103 (901) 495-8714

March 26, 2018

## **Archaeological Database Information**

Authors: Caitlin A.M. Foote, B.A. and Brian F. Smith, M.A., Principal

Investigator

**Consulting Firm:** Brian F. Smith and Associates, Inc.

14010 Poway Road, Suite A Poway, California 92064

(858) 484-0915

*Client/Project Proponent:* AutoZone Development Corporation

123 South Front Street

Memphis, Tennessee 38103

Report Date: March 26, 2018

**Report Title:** A Negative Cultural Resources Survey Report for the AutoZone

Project, San Diego County, California (PDS2017-LDGRMJ-

30144)

**Type of Study:** Phase I Intensive Pedestrian Survey

**New Sites:** No sites identified

**Updated Sites:** No sites updated

**USGS Quadrangles:** Valley Center, California (7.5 minute)

**Acreage:** Approximately five acres

**Key Words:** USGS Valley Center Quadrangle (7.5 minute); archaeological

survey; negative; no significant effects; monitoring

recommended.

March 26, 2018

Donna Beddow County of San Diego Planning and Development Services 5510 Overland Avenue, Suite 310 San Diego, California 92123

RE: Cultural Resources Negative Findings for the AutoZone Project, San Diego County, California (PDS2017-LDGRMJ-30144)

Please be advised that a survey has been conducted for the above-referenced project. It has been determined that there are no cultural resources present on this property. The project has been plotted on the attached USGS Valley Center, California 7.5-minute topographic quadrangle map for your information. The pertinent survey data is presented below:

County: San Diego

USGS 7.5' Quadrangle: Valley Center

**Date:** Digital (no date)

Section: 24

Township: 11 South

Range: 2 West

Other Locational Data: The project can be found on Valley Center Road, south of Mirar De

Valle Road, in the community of Valley Center, California

Assessor's Parcel Number (APN): 186-270-08

UTM: 496822.03 mE / 3674534.13 mN

**Elevation:** 1,305 to 1,340 feet

Owner and Address: Mitch Bramlitt, 123 South Front Street, Memphis, Tennessee 38103

**Survey Type:** Phase I Intensive Pedestrian Survey

Date of Survey: March 22, 2018

Field Crew: Principal Investigator Brian F. Smith directed the field survey with assistance from field technician James Shrieve. Native American monitor Cody Reed of Native Grounds was

present for the cultural resources survey of the project area.

#### **INTRODUCTION**

Brian F. Smith and Associates, Inc. (BFSA) conducted an archaeological assessment for the AutoZone Project to assess the potential for cultural resources within the Area of Potential Effect (APE). The proposed development consists of a 3,780 square-foot commercial building, 34 parking spaces, a biofiltration system, and associated improvements on APN 186-270-08 in San Diego County, California. The property is vacant, but on the east side of the Area of Potential Effect (APE), by Valley Center Road, an improved gravel road bisects the project that is frequently used by local residents. The project consists of an open grassy pasture that gently slopes from west to east. The parcel was previously used for agriculture. The parcel is characterized as a disturbed agricultural field covered in non-native grasses and trees.

#### RESULTS OF THE INSTITUTIONAL RECORDS SEARCHES AND RESEARCH

BFSA reviewed an archaeological records search for a half-mile radius around the project area (Attachment B) that was conducted by the South Coastal Information Center (SCIC) at San Diego State University (SDSU). The SCIC reported that no previously recorded archaeological sites exists within the project boundaries. Within a half-mile radius of the project, a total of 16 cultural resource locations have been recorded (Table 1). The previously recorded sites are primarily prehistoric isolates (N=6) followed by milling feature sites with associated artifact scatters (N=4) and milling feature sites (N=3). The remaining sites consist of a prehistoric residential camp, a historic ceramic scatter, and a historic residence. In total, 20 cultural resource studies have been conducted within a half-mile radius of the project, three of which included the project APE (Chace 1984; Chace and Collins 1987; Guerrero and Gallegos 2008).

Table 1
Archaeological Sites Located Within a Half-Mile Radius of the AutoZone Project

| Site(s)  | Description                  |
|--|------------------------------|
| P-37-015413, P-37-029061, P-37-033519, P-37-033520, P-37-033521, and P-37-022522 | Prehistoric isolate          |
| SDI-10,464, SDI-10,554, and SDI-21,073   | Bedrock milling feature(s)   |
| SDI-5812, SDI-13,585, SDI-21,074,  | Bedrock milling feature(s)   |
| and SDI-21,114   | with an associated scatter   |
| SDI-10,564   | Prehistoric residential camp |
| SDI-21,075   | Historic ceramic scatter     |
| SDI-12,651/H   | Historic residence           |

BFSA also reviewed the following historic sources:

- The National Register of Historic Places Index
- The Office of Historic Preservation, Archaeological Determinations of Eligibility
- The Office of Historic Preservation, Directory of Properties in the Historic Property Data File
- The USGS 7.5-minute *Valley Center* Quadrangle (1948)
- San Diego County Historic Roads Map (1769 to 1885)
- Official Map of San Diego County (1872)

BFSA requested a records search of the Sacred Lands File (SLF) by the Native American Heritage Commission (NAHC) (Attachment C). The NAHC SLF search indicated that sites have been located within the project area. In accordance with the recommendations of the NAHC, BFSA contacted all Native American consultants listed in the NAHC response letter. The Agua Caliente Band of Cahuilla Indians indicated that the project is not located within the Tribe's Traditional Use Area. The Viejas Band of Kumeyaay Indians indicated that the project site has cultural significance or ties to the Kumeyaay Nation and recommended that the San Pasqual Band of Mission Indians be notified. Further, Viejas also requested that all NEPA/CEQA/NAGPRA laws be followed and that San Pasqual be immediately contacted regarding any changes or inadvertent discoveries.

#### RESULTS OF THE FIELD SURVEY

The archaeological survey of the subject property was conducted on March 22, 2018, with a follow up site visit on March 26, 2018. The intensive pedestrian survey was directed by Principal Investigator Brian F. Smith with assistance from field technician James Shrieve. Native American monitor Cody Reed of Native Grounds was present for the cultural resources survey of the project.

The entire project was accessible for the survey, which consisted of an intensive reconnaissance consisting of a series of parallel survey transects spaced at approximately 10-meter intervals oriented from north to south across the property, as appropriate. The entire property was accessible and ground surface visibility was approximately 15 percent, with short green grasses and weeds obscuring ground visibility in some areas. In general, the property consists of an open grassy pasture that gently slopes from west to east, contains a palm tree and an unknown tree, and has previously been used for agriculture, grazing, or both. There is also a gravel roadway located on the eastern portion of the APE that is frequently used by local residents. There are no structures on the property and there is no evidence of any previously existing structures. Aerial photographs of the property show disking lines running from east to west, but these lines were not visible during the survey or have since deflated. The property is

bound on the south by an unnamed residential access road, on the north by Mirar de Valle Road, on the west by white fencing, and on the east by Valley Center Road.

The pedestrian survey indicated that much of the project has been affected by cultivation for several decades. The characterization of the property as minimally disturbed is relevant to the consideration of cultural resources on the property. For the current APE, if surface deposits of cultural resources were present, they would have been readily observable within the APE. Photographs were taken to document project conditions at the time of the survey (Plate 1). The survey did not result in the identification of any new historic or prehistoric cultural resources within the project APE.



Plate 1: Overview of the project, facing east.

The Phase I archaeological assessment for the AutoZone Project was negative for the presence of cultural resources. Based upon the results of the survey and the lack of any potential for cultural resources on this property, no site-specific mitigation measures will be required. However, because of the number of recorded sites in close proximity to the project APE, mitigation monitoring will be recommended as a condition of approval. Monitoring would be conditioned to include both an archaeologist and a Native American representative during the grading.

Sincerely,

Brian F. Smith

Principal Investigator

Brian F. Smith and Associates, Inc.

14010 Poway Road, Suite A

Poway, California 92064

(858) 484-0915

Attachments:

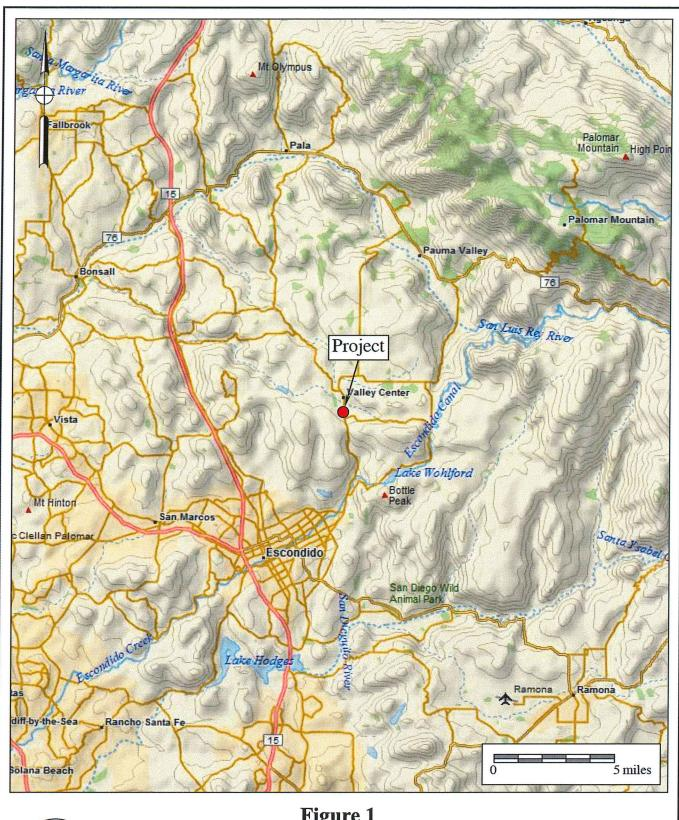
Attachment A – Figures

Attachment B – Archaeological Records Search Results

Attachment C – NAHC Sacred Lands File Search Results

## **ATTACHMENT A**

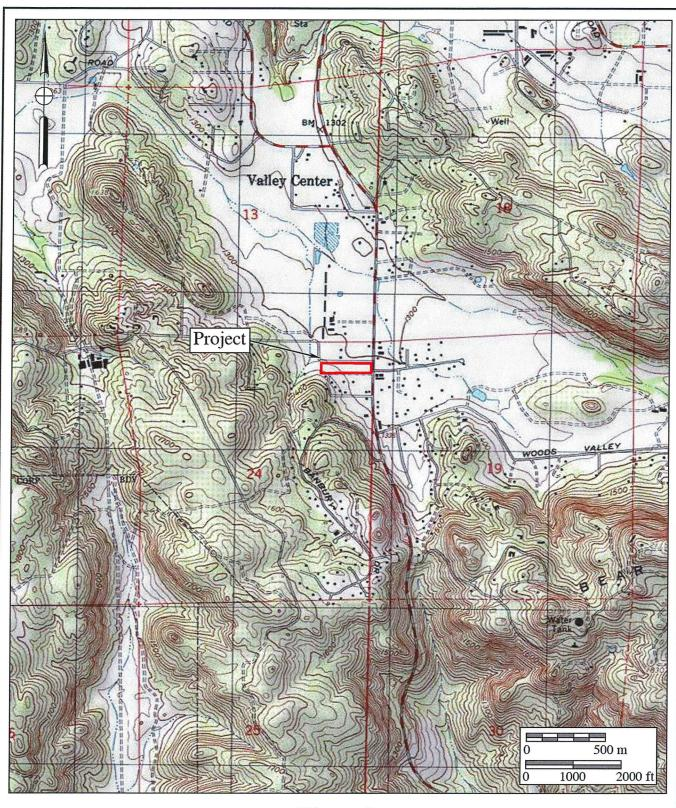
**Figures** 





# Figure 1 General Location Map

The AutoZone Project
DeLorme (1:250,000)





# Figure 2 Project Location Map

The AutoZone Project

USGS Valley Center Quadrangle (7.5-minute series)

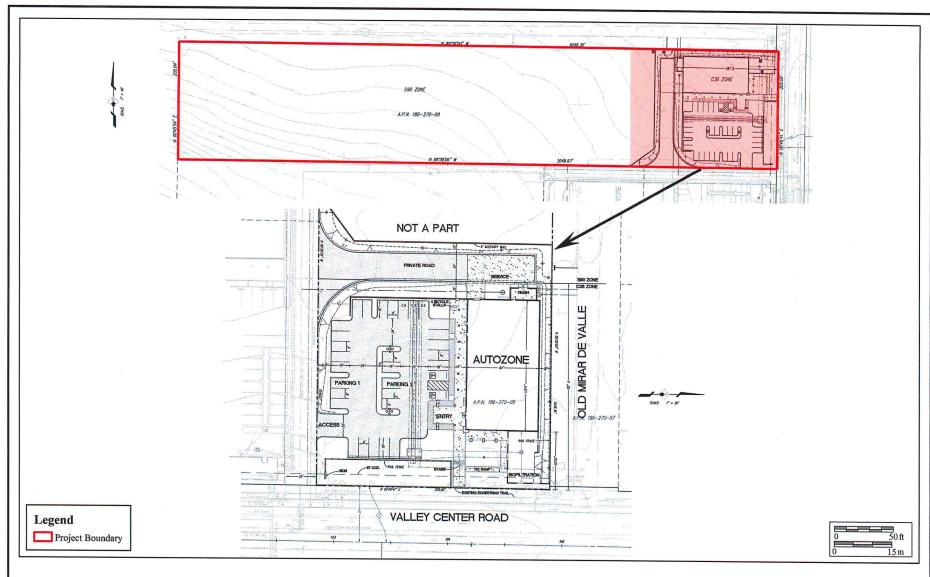




Figure 3
Project Development Map

The AutoZone Project

## ATTACHMENT B

**Archaeological Records Search Results** 

#### **BRIAN F. SMITH and ASSOCIATES**

## CALIFORNIA HISTORICAL RESOURCES INFORMATION SYSTEMS RECORDS SEARCH

**Company:** Brian F. Smith and Associates

Processed By: Andrew Garrison

Date Processed: 02-28-18

**Project Identification:** AutoZone

**Information Center:** South Coastal Information Center

Search Radius: 1/2 Mile

#### **Historical Resources:**

Trinomial and Primary site maps have been reviewed. All sites within the project boundaries and the specified radius of the project area have been plotted. Copies of the site record forms have been reviewed for all recorded sites.

There are 16 resources within a half-mile of the current project area. None intersect the current APE.

#### **Previous Survey Report Boundaries:**

Project boundary maps have been reviewed. National Archaeological Database (NADB) citations for reports within the project boundaries and within the specified radius of the project area have been reviewed.

There are 20 reports within a half-mile of the current project area and three (SD-593, 765,12041) intersect the APE.

## ATTACHMENT C

**NAHC Sacred Lands File Search Results** 



#### **Brian F. Smith & Associates**

#### Archaeological/Biological/Historical/Paleontological/Air/Traffic/Noise Consulting

February 28, 2018

For: Native American Heritage Commission

915 Capitol Mall, Room 364 Sacramento, California 95814

From: Andrew Garrison M.A., RPA

Brian F. Smith and Associates Inc.

14010 Poway Rd. Suite A

Poway, CA 92064

Re: Request for Sacred Lands File and Native American Contact List for the AutoZone Project, San Diego County, California.

I would like to request a record search of the Sacred Lands File and a list of appropriate Native American contacts for the following project: <u>AutoZone</u> (Project No. 18-048). The project is a Phase I study for a commercial development, on Valley Center Road, south of Mirar de Valle, in Valley Center, San Diego County, CA. Specifically, the project is located within Sections 24 Township 11S Range 2W SBBM as shown on the USGS *Valley Center* Quadrangle. A copy of the project map showing the project area to be searched is included for the processing of this request. Thank you for your time.

#### Sincerely,

Andrew Garrison M.A., RPA

Project Archaeologist

Billing: 14678 Ibex Court, San Diego, CA 92129

Phone: 858-484-0915

Email: Agarrison@bfsa-ca.com

#### Attachments:

USGS 7.5 Valley Center, California, topographic maps with project area delineated.

Sacred Lands File request form

#### Sacred Lands File & Native American Contacts List Request NATIVE AMERICAN HERITAGE COMMISSION

915 Capitol Mall, RM 364 \* Sacramento, CA 95814 \* (916) 653-4082 (916) 657-5390 – Fax \* nahc@pacbell.net

Information Below is Required for a Sacred Lands File Search

Project: AutoZone 18-048

County: San Diego

USGS Quadrangle Name: Valley Center

Township: 11S Range: 02W

Company/Firm/Agency: Brian F. Smith & Associates Inc.

Contact Person: Andrew Garrison

Street Address: 14010 Poway Road, Suite A

City: Poway

Zip: 92064

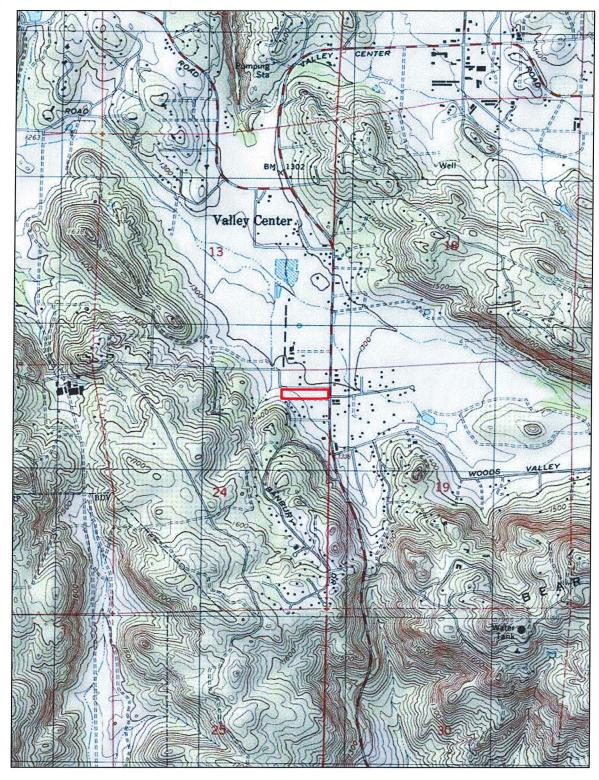
Phone: 858-484-0915

Fax: 858-679-9896

Email: Agarrison@bfsa-ca.com

Project Description:

The project is a Phase I study for a commercial development, in Valley Center, San Diego County, CA. Specifically, the project is located within Sections 24 Township 11S Range 2W SBBM as shown on the USGS *Valley Center* Quadrangle.





AJG. BFSA 2-28-18

Record Search Location Map AutoZone 18-048 USGS *Valley Center* Quadrangle (7.5-minute series)



1:24,000

#### NATIVE AMERICAN HERITAGE COMMISSION

Environmental and Cultural Department 1550 Harbor Blvd., ROOM 100 West SACRAMENTO, CA 95691 (916) 373-3710



March 2, 2018

Andrew Garrison

Brian F. Smith & Associates, Inc.

Sent by E-mail: agarrison@bfsa-ca.com

RE: Proposed AutoZone 18-048 Project, Community of Valley Center: Valley Center USGS Quadrangle, San Diego County, California

Dear Mr. Garrison:

Attached is a list of tribes that have cultural and traditional affiliation to the areas of potential project effect (APE) referenced above. I suggest you contact all of those listed, if they cannot supply information, they might recommend others with specific knowledge. The list should provide a starting place to locate areas of potential adverse impact within the APE. By contacting all those on the list, your organization will be better able to respond to claims of failure to consult, as may be required under particular state statutes. If a response has not been received within two weeks of notification, the Native American Heritage Commission (NAHC) requests that you follow-up with a telephone call to ensure that the project information has been received.

#### THIS INFORMATION IS CONFIDENTIAL! PLEASE DO NOT INCLUDE IN PUBLIC DOCUMENTS.

A record search of the Native American Heritage Commission (NAHC) Sacred Lands File (SLF) was completed for the area of potential project effect (APE) for the above referenced project. Sites have been located within the APE you provided that may be impacted by the project. Please immediately contact the San Pasqual Band of Mission Indians at (760) 749-3200 for more information about these sites.

If you receive notification of change of addresses and phone numbers from any of these individuals or groups, please notify me. With your assistance, we are able to assure that our lists contain current information. If you have any questions, please contact me at my email address: gayle.totton@nahc.ca.gov.

Sincerely,

Gayle Totton
Gayle Totton, M.A., PhD.

Associate Governmental Program Analyst

(916) 373-3714

**CONFIDENTIALITY NOTICE**: This communication with its contents may contain confidential and/or legally privileged information. It is solely for the use of the intended recipient(s). Unauthorized interception, review, use or disclosure is prohibited and may violate applicable laws including the Electronic Communications Privacy Act. If you are not the intended recipient, please contact the sender and destroy all copies of the communication.

Agua Caliente Band of Cahuilla Indians

Jeff Grubbe, Chairperson 5401 Dinah Shore Drive Palm Springs, CA, 92264

Phone: (760) 699 - 6800 Fax: (760) 699-6919

Cahuilla Luiseno

Kumeyaay

Agua Caliente Band of Cahuilla Indians

Patricia Garcia-Plotkin, Director 5401 Dinah Shore Drive Cahuilla Palm Springs, CA, 92264 Luiseno Phone: (760) 699 - 6907 Fax: (760) 699-6924 ACBCI-THPO@aguacaliente.net

Barona Group of the Capitan Grande

Edwin Romero, Chairperson 1095 Barona Road Kumeyaay Lakeside, CA, 92040 Phone: (619) 443 - 6612 Fax: (619) 443-0681 cloyd@barona-nsn.gov

Campo Band of Mission Indians

Ralph Goff, Chairperson 36190 Church Road, Suite 1 Kumeyaay Campo, CA, 91906 Phone: (619) 478 - 9046 Fax: (619) 478-5818 rgoff@campo-nsn.gov

Ewijaapaayp Tribal Office

Robert Pinto, Chairperson 4054 Willows Road Alpine, CA, 91901

Phone: (619) 445 - 6315 Fax: (619) 445-9126

Ewilaapaayp Tribal Office

Michael Garcia, Vice Chairperson 4054 Willows Road Kumeyaay Alpine, CA, 91901

Phone: (619) 445 - 6315 Fax: (619) 445-9126 michaelg@leaningrock.net lipay Nation of Santa Ysabel

Clint Linton, Director of Cultural

Resources P.O. Box 507

Santa Ysabel, CA, 92070 Phone: (760) 803 - 5694

cjlinton73@aol.com

lipay Nation of Santa Ysabel

Virgil Perez, Chairperson P.O. Box 130 Santa Ysabel, CA, 92070

Phone: (760) 765 - 0845 Fax: (760) 765-0320

Rebecca Osuna, Chairperson 2005 S. Escondido Blvd. Escondido, CA, 92025 Phone: (760) 737 - 7628

Fax: (760) 747-8568

Jamul Indian Village

Erica Pinto, Chairperson P.O. Box 612

Jamul, CA, 91935 Phone: (619) 669 - 4785 Fax: (619) 669-4817

Kwaaymii Laguna Band of Mission Indians

Carmen Lucas, P.O. Box 775

Pine Valley, CA, 91962 Phone: (619) 709 - 4207

Indians

22000 Highway 76

Pauma Valley, CA, 92061 Phone: (760) 742 - 3771

Kumeyaay

Kumeyaay

Inaja Band of Mission Indians

Kumeyaay

Kumeyaay

Kumeyaay

La Jolla Band of Luiseno

Thomas Rodriguez, Chairperson

Luiseno

This list is current only as of the date of this document. Distribution of this list does not relieve any person of statutory responsibility as defined in Section 7050.5 of the Health and Safety Code, Section 5097.94 of the Public Resource Section 5097.98 of the Public Resources Code.

This list is only applicable for contacting local Native Americans with regard to cultural resources assessment for the proposed AutoZone 18-048 Project, San Diego County.

La Posta Band of Mission Indians

Gwendolyn Parada, Chairperson

8 Crestwood Road

Kumeyaay

Boulevard, CA, 91905 Phone: (619) 478 - 2113 Fax: (619) 478-2125 LP13boots@aol.com

La Posta Band of Mission Indians

Javaughn Miller, Tribal Administrator

8 Crestwood Road

Boulevard, CA, 91905

Phone: (619) 478 - 2113 Fax: (619) 478-2125 jmiller@LPtribe.net

Manzanita Band of Kumeyaay Nation

Angela Elliott Santos, Chairperson

P.O. Box 1302

Kumeyaay

Kumeyaay

Boulevard, CA, 91905 Phone: (619) 766 - 4930 Fax: (619) 766-4957

Mesa Grande Band of Mission Indians

Virgil Oyos, Chairperson

P.O Box 270

Kumeyaay

Santa Ysabel, CA, 92070 Phone: (760) 782 - 3818 Fax: (760) 782-9092 mesagrandeband@msn.com

Mesa Grande Band of Mission Indians

Mario Morales, Cultural Resources Representative

PMB 366 35008 Pala Temecula Kumeyaay

Pala, CA, 92059

Phone: (760) 622 - 1336

Pala Band of Mission Indians

Shasta Gaughen, Tribal Historic

Preservation Officer

PMB 50, 35008 Pala Temecula

Cupeno Luiseno

Rd. Pala, CA, 92059

Phone: (760) 891 - 3515

Fax: (760) 742-3189

sgaughen@palatribe.com

Pauma Band of Luiseno Indians - Pauma & Yuima Reservation

Temet Aguilar, Chairperson

P.O. Box 369

Luiseno

Pauma Valley, CA, 92061 Phone: (760) 742 - 1289 Fax: (760) 742-3422

Pechanga Band of Mission índians

Paul Macarro, Cultural Resources

Coordinator

P.O. Box 1477

Luiseno

Luiseno

Luiseno

Temecula, CA, 92593 Phone: (951) 770 - 6306 Fax: (951) 506-9491

pmacarro@pechanga-nsn.gov

Pechanga Band of Mission Indians

Mark Macarro, Chairperson

P.O. Box 1477

Temecula, CA, 92593

Phone: (951) 770 - 6000

Fax: (951) 695-1778

epreston@pechanga-nsn.gov

Rincon Band of Mission Indians

Bo Mazzetti, Chairperson

1 West Tribal Road

Valley Center, CA, 92082

Phone: (760) 749 - 1051

Fax: (760) 749-5144

bomazzetti@aol.com

This list is current only as of the date of this document. Distribution of this list does not relieve any person of statutory responsibility as defined in Section 7050.5 of the Health and Safety Code, Section 5097.94 of the Public Resource Section 5097.98 of the Public Resources Code,

This list is only applicable for contacting local Native Americans with regard to cultural resources assessment for the proposed AutoZone 18-048 Project, San Diego County.

Rincon Band of Mission Indians

Jim McPherson, Tribal Historic

Preservation Officer

1 West Tribal Road

Luiseno

Valley Center, CA, 92082 Phone: (760) 749 - 1051

Fax: (760) 749-5144 vwhipple@rincontribe.org

San Luis Rey Band of Mission

Indians

1889 Sunset Drive

Luiseno

Vista, CA, 92081 Phone: (760) 724 - 8505

Fax: (760) 724-2172

cimojado@slrmissionindians.org

San Luis Rey Band of Mission Indians

San Luis Rey, Tribal Council

1889 Sunset Drive

Luiseno

Vista, CA, 92081 Phone: (760) 724 - 8505

Fax: (760) 724-2172

cimojado@slrmissionindians.org

San Pasqual Band of Mission Indians

Allen E. Lawson, Chairperson

P.O. Box 365

Kumeyaay

Valley Center, CA, 92082 Phone: (760) 749 - 3200

Fax: (760) 749-3876 alleni@sanpasquattribe.org

San Pasqual Band of Mission Indians

John Flores, Environmental

Coordinator

P. O. Box 365

Valley Center, CA, 92082 Phone: (760) 749 - 3200

Fax: (760) 749-3876

johnf@sanpasqualtribe.org

Kumeyaay

Soboba Band of Luiseno Indians

Joseph Ontiveros, Cultural

Cahuilla

Luiseno

Cahuilla

Luiseno

Cahuilla

Luiseno

Kumeyaay

Kumeyaay

Resource Department

P.O. BOX 487

San Jacinto, CA, 92581

Phone: (951) 663 - 5279 Fax: (951) 654-4198

jontiveros@soboba-nsn.gov

Soboba Band of Luiseno

Indians

Scott Cozart, Chairperson

P. O. Box 487

San Jacinto, CA, 92583

Phone: (951) 654 - 2765

Fax: (951) 654-4198

Soboba Band of Luiseno Indians

Carrie Garcia, Cultural Resources

Manager

P. O. Box 487

San Jacinto, CA, 92583

Phone: (951) 654 - 2765

Fax: (951) 654-4198 carrieg@soboba-nsn.gov

Sycuan Band of the Kumeyaay Nation

Lisa Haws, Cultural Resources

Manager

1 Kwaaypaay Court

El Cajon, CA, 92019

Phone: (619) 312 - 1935

lhaws@sycuan-nsn.gov

Sycuan Band of the Kumeyaay Nation

Cody J. Martinez, Chairperson

1 Kwaavpaav Court

El Caion, CA, 92019

Phone: (619) 445 - 2613

Fax: (619) 445-1927 ssilva@sycuan-nsn.gov

This list is current only as of the date of this document. Distribution of this list does not relieve any person of statutory responsibility as defined in Section 7050.5 of the Health and Safety Code, Section 5097.94 of the Public Resource Section 5097.98 of the Public Resources Code.

This list is only applicable for contacting local Native Americans with regard to cultural resources assessment for the proposed AutoZone 18-048 Project, San Diego County.

#### Viejas Band of Kumeyaay Indians

Julie Hagen,

1 Viejas Grade Road Alpine, CA, 91901

Phone: (619) 445 - 3810 Fax: (619) 445-5337 jhagen@viejas-nsn.gov Kumeyaay

#### Viejas Band of Kumeyaay Indians

Robert Welch, Chairperson 1 Viejas Grade Road Alpine, CA, 91901

Phone: (619) 445 - 3810 Fax: (619) 445-5337 jhagen@viejas-nsn.gov Kumeyaay

This list is current only as of the date of this document. Distribution of this list does not relieve any person of statutory responsibility as defined in Section 7050.5 of the Health and Safety Code, Section 5097.94 of the Public Resource Section 5097.98 of the Public Resource Code.

This ilst is only applicable for contacting local Native Americans with regard to cultural resources assessment for the proposed AutoZone 18-048 Project, San Diego County.



March 12, 2018

Alexis M. Vargas Sycuan Tribal Government Sycuan Band of the Kumeyaay Nation 1 Kwaaypaay Court El Cajon, California 92019

Subject: Information regarding Native American cultural resources on or near the AutoZone Project, San Diego County, California

Dear Ms. Vargas:

This inquiry is requesting information you may have regarding the existence of Native American cultural resources on or near the AutoZone Project. The information you provide will be used to assess areas of potential adverse impact within the proposed project's Area of Potential Effect (APE). Any information you might provide will be kept confidential and will not be divulged to the public.

The project is in San Diego County, California. The project area can be found on Valley Center Road south of Mirar de Valle in Valley Center, California (APN 186-270-08). Specifically, this project is located in Section 24 of the USGS 7.5-minute *Valley Center*, *California* topographic quadrangle (Township 11 South, Range 2 West). The proposed development consists of a commercial building site. Please find enclosed sections of the USGS *Valley Center* Quadrangle map on which the project is delineated.

The Sacred Lands File search came back positive for sites that may be impacted by the AutoZone Project. The Native American Heritage Commission requested that we consult with you directly regarding the potential for the presence of Native American cultural resources that may be impacted by this project. If you do have information to provide regarding any resources on or near the project, please contact Brian Smith or myself at (858) 484-0915, or contact the County of San Diego directly. We would like to extend our thanks for your response regarding this issue.

Sincerely,

Tracy A. Stropes, M.A., RPA Senior Project Archaeologist

tstropes@bfsa-ca.com

Attachment:



March 12, 2018

Allen E. Lawson Chairperson San Pasqual Band of Mission Indians P.O. Box 365 Valley Center, California 92082

Subject: Information regarding Native American cultural resources on or near the AutoZone Project, San Diego County, California

Dear Mr. Lawson:

This inquiry is requesting information you may have regarding the existence of Native American cultural resources on or near the AutoZone Project. The information you provide will be used to assess areas of potential adverse impact within the proposed project's Area of Potential Effect (APE). Any information you might provide will be kept confidential and will not be divulged to the public.

The project is in San Diego County, California. The project area can be found on Valley Center Road south of Mirar de Valle in Valley Center, California (APN 186-270-08). Specifically, this project is located in Section 24 of the USGS 7.5-minute *Valley Center*, *California* topographic quadrangle (Township 11 South, Range 2 West). The proposed development consists of a commercial building site. Please find enclosed sections of the USGS *Valley Center* Quadrangle map on which the project is delineated.

The Sacred Lands File search came back positive for sites that may be impacted by the AutoZone Project. The Native American Heritage Commission requested that we consult with you directly regarding the potential for the presence of Native American cultural resources that may be impacted by this project. If you do have information to provide regarding any resources on or near the project, please contact Brian Smith or myself at (858) 484-0915, or contact the County of San Diego directly. We would like to extend our thanks for your response regarding this issue.

Sincerely,

Tracy A. Stropes, M.A., RPA Senior Project Archaeologist

tstropes@bfsa-ca.com

Attachment:



March 12, 2018

Angela Elliott Santos Chairperson Manzanita Band of Kumeyaay Nation P.O. Box 1302 Boulevard, California 91905

Subject: Information regarding Native American cultural resources on or near the AutoZone Project, San

Diego County, California

Dear Ms. Elliott Santos:

This inquiry is requesting information you may have regarding the existence of Native American cultural resources on or near the AutoZone Project. The information you provide will be used to assess areas of potential adverse impact within the proposed project's Area of Potential Effect (APE). Any information you might provide will be kept confidential and will not be divulged to the public.

The project is in San Diego County, California. The project area can be found on Valley Center Road south of Mirar de Valle in Valley Center, California (APN 186-270-08). Specifically, this project is located in Section 24 of the USGS 7.5-minute *Valley Center*, *California* topographic quadrangle (Township 11 South, Range 2 West). The proposed development consists of a commercial building site. Please find enclosed sections of the USGS *Valley Center* Quadrangle map on which the project is delineated.

The Sacred Lands File search came back positive for sites that may be impacted by the AutoZone Project. The Native American Heritage Commission requested that we consult with you directly regarding the potential for the presence of Native American cultural resources that may be impacted by this project. If you do have information to provide regarding any resources on or near the project, please contact Brian Smith or myself at (858) 484-0915, or contact the County of San Diego directly. We would like to extend our thanks for your response regarding this issue.

Sincerely,

Tracy A. Stropes, M.A., RPA Senior Project Archaeologist

tstropes@bfsa-ca.com

Attachment:



Bo Mazzetti Chairperson Rincon Band of Mission Indians 1 West Tribal Road Valley Center, California 92082

Subject: Information regarding Native American cultural resources on or near the AutoZone Project, San Diego County, California

Archaeology / Biology / History / Paleontology / Air Quality / Traffic / Acoustics

Dear Mr. Mazzetti:

This inquiry is requesting information you may have regarding the existence of Native American cultural resources on or near the AutoZone Project. The information you provide will be used to assess areas of potential adverse impact within the proposed project's Area of Potential Effect (APE). Any information you might provide will be kept confidential and will not be divulged to the public.

The project is in San Diego County, California. The project area can be found on Valley Center Road south of Mirar de Valle in Valley Center, California (APN 186-270-08). Specifically, this project is located in Section 24 of the USGS 7.5-minute Valley Center, California topographic quadrangle (Township 11 South, Range 2 West). The proposed development consists of a commercial building site. Please find enclosed sections of the USGS Valley Center Quadrangle map on which the project is delineated.

The Sacred Lands File search came back positive for sites that may be impacted by the AutoZone Project. The Native American Heritage Commission requested that we consult with you directly regarding the potential for the presence of Native American cultural resources that may be impacted by this project. If you do have information to provide regarding any resources on or near the project, please contact Brian Smith or myself at (858) 484-0915, or contact the County of San Diego directly. We would like to extend our thanks for your response regarding this issue.

Sincerely,

Tracy A. Stropes, M.A., RPA Senior Project Archaeologist

tstropes@bfsa-ca.com

Attachment:

Carmen Lucas Kwaaymii Laguna Band of Mission Indians P.O. Box 775 Pine Valley, California 91962

Subject: Information regarding Native American cultural resources on or near the AutoZone Project, San Diego County, California

Dear Ms. Lucas:

This inquiry is requesting information you may have regarding the existence of Native American cultural resources on or near the AutoZone Project. The information you provide will be used to assess areas of potential adverse impact within the proposed project's Area of Potential Effect (APE). Any information you might provide will be kept confidential and will not be divulged to the public.

The project is in San Diego County, California. The project area can be found on Valley Center Road south of Mirar de Valle in Valley Center, California (APN 186-270-08). Specifically, this project is located in Section 24 of the USGS 7.5-minute *Valley Center*, *California* topographic quadrangle (Township 11 South, Range 2 West). The proposed development consists of a commercial building site. Please find enclosed sections of the USGS *Valley Center* Quadrangle map on which the project is delineated.

The Sacred Lands File search came back positive for sites that may be impacted by the AutoZone Project. The Native American Heritage Commission requested that we consult with you directly regarding the potential for the presence of Native American cultural resources that may be impacted by this project. If you do have information to provide regarding any resources on or near the project, please contact Brian Smith or myself at (858) 484-0915, or contact the County of San Diego directly. We would like to extend our thanks for your response regarding this issue.

Sincerely,

Tracy A. Stropes, M.A., RPA Senior Project Archaeologist

tstropes@bfsa-ca.com

Attachment:



Carrie Garcia Cultural Resources Manager Soboba Band of Luiseño Indians P.O. Box 487 San Jacinto, California 92583

Subject: Information regarding Native American cultural resources on or near the AutoZone Project, San

Diego County, California

Dear Ms. Garcia:

This inquiry is requesting information you may have regarding the existence of Native American cultural resources on or near the AutoZone Project. The information you provide will be used to assess areas of potential adverse impact within the proposed project's Area of Potential Effect (APE). Any information you might provide will be kept confidential and will not be divulged to the public.

The project is in San Diego County, California. The project area can be found on Valley Center Road south of Mirar de Valle in Valley Center, California (APN 186-270-08). Specifically, this project is located in Section 24 of the USGS 7.5-minute *Valley Center*, *California* topographic quadrangle (Township 11 South, Range 2 West). The proposed development consists of a commercial building site. Please find enclosed sections of the USGS *Valley Center* Quadrangle map on which the project is delineated.

The Sacred Lands File search came back positive for sites that may be impacted by the AutoZone Project. The Native American Heritage Commission requested that we consult with you directly regarding the potential for the presence of Native American cultural resources that may be impacted by this project. If you do have information to provide regarding any resources on or near the project, please contact Brian Smith or myself at (858) 484-0915, or contact the County of San Diego directly. We would like to extend our thanks for your response regarding this issue.

Sincerely.

Tracy A. Stropes, M.A., RPA Senior Project Archaeologist

tstropes@bfsa-ca.com

Attachment:



Chris Devers
Cultural Liaison
Pauma Band of Luiseño Indians – Pauma & Yuima Reservation
P.O. Box 369
Pauma Valley, California 92061

Subject: Information regarding Native American cultural resources on or near the AutoZone Project, San Diego County, California

Dear Mr. Devers:

This inquiry is requesting information you may have regarding the existence of Native American cultural resources on or near the AutoZone Project. The information you provide will be used to assess areas of potential adverse impact within the proposed project's Area of Potential Effect (APE). Any information you might provide will be kept confidential and will not be divulged to the public.

The project is in San Diego County, California. The project area can be found on Valley Center Road south of Mirar de Valle in Valley Center, California (APN 186-270-08). Specifically, this project is located in Section 24 of the USGS 7.5-minute *Valley Center*, *California* topographic quadrangle (Township 11 South, Range 2 West). The proposed development consists of a commercial building site. Please find enclosed sections of the USGS *Valley Center* Quadrangle map on which the project is delineated.

The Sacred Lands File search came back positive for sites that may be impacted by the AutoZone Project. The Native American Heritage Commission requested that we consult with you directly regarding the potential for the presence of Native American cultural resources that may be impacted by this project. If you do have information to provide regarding any resources on or near the project, please contact Brian Smith or myself at (858) 484-0915, or contact the County of San Diego directly. We would like to extend our thanks for your response regarding this issue.

Sincerely,

Tracy A. Stropes, M.A., RPA Senior Project Archaeologist

tstropes@bfsa-ca.com

Attachment:



March 12, 2018

Clint Linton
Director of Cultural Resources
Iipay Nation of Santa Ysabel
P.O. Box 507
Santa Ysabel, California 92070

Subject: Information regarding Native American cultural resources on or near the AutoZone Project, San

Diego County, California

Dear Mr. Linton:

This inquiry is requesting information you may have regarding the existence of Native American cultural resources on or near the AutoZone Project. The information you provide will be used to assess areas of potential adverse impact within the proposed project's Area of Potential Effect (APE). Any information you might provide will be kept confidential and will not be divulged to the public.

The project is in San Diego County, California. The project area can be found on Valley Center Road south of Mirar de Valle in Valley Center, California (APN 186-270-08). Specifically, this project is located in Section 24 of the USGS 7.5-minute *Valley Center*, *California* topographic quadrangle (Township 11 South, Range 2 West). The proposed development consists of a commercial building site. Please find enclosed sections of the USGS *Valley Center* Quadrangle map on which the project is delineated.

The Sacred Lands File search came back positive for sites that may be impacted by the AutoZone Project. The Native American Heritage Commission requested that we consult with you directly regarding the potential for the presence of Native American cultural resources that may be impacted by this project. If you do have information to provide regarding any resources on or near the project, please contact Brian Smith or myself at (858) 484-0915, or contact the County of San Diego directly. We would like to extend our thanks for your response regarding this issue.

Sincerely,

Tracy A. Stropes, M.A., RPA Senior Project Archaeologist

tstropes@bfsa-ca.com

Attachment:



March 12, 2018

Cody J. Martinez Chairperson Sycuan Band of the Kumeyaay Nation 1 Kwaaypaay Court El Cajon, California 92019

Subject: Information regarding Native American cultural resources on or near the AutoZone Project, San Diego County, California

Dear Mr. Martinez:

This inquiry is requesting information you may have regarding the existence of Native American cultural resources on or near the AutoZone Project. The information you provide will be used to assess areas of potential adverse impact within the proposed project's Area of Potential Effect (APE). Any information you might provide will be kept confidential and will not be divulged to the public.

The project is in San Diego County, California. The project area can be found on Valley Center Road south of Mirar de Valle in Valley Center, California (APN 186-270-08). Specifically, this project is located in Section 24 of the USGS 7.5-minute *Valley Center*, *California* topographic quadrangle (Township 11 South, Range 2 West). The proposed development consists of a commercial building site. Please find enclosed sections of the USGS *Valley Center* Quadrangle map on which the project is delineated.

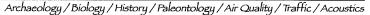
The Sacred Lands File search came back positive for sites that may be impacted by the AutoZone Project. The Native American Heritage Commission requested that we consult with you directly regarding the potential for the presence of Native American cultural resources that may be impacted by this project. If you do have information to provide regarding any resources on or near the project, please contact Brian Smith or myself at (858) 484-0915, or contact the County of San Diego directly. We would like to extend our thanks for your response regarding this issue.

Sincerely,

Tracy A. Stropes, M.A., RPA Senior Project Archaeologist

tstropes@bfsa-ca.com

Attachment:



Edwin Romero Chairperson Barona Group of the Capitan Grande 1095 Barona Road Lakeside, California 92040

Subject: Information regarding Native American cultural resources on or near the AutoZone Project, San Diego County, California

Diego County, Camo

Dear Mr. Romero:

This inquiry is requesting information you may have regarding the existence of Native American cultural resources on or near the AutoZone Project. The information you provide will be used to assess areas of potential adverse impact within the proposed project's Area of Potential Effect (APE). Any information you might provide will be kept confidential and will not be divulged to the public.

The project is in San Diego County, California. The project area can be found on Valley Center Road south of Mirar de Valle in Valley Center, California (APN 186-270-08). Specifically, this project is located in Section 24 of the USGS 7.5-minute *Valley Center*, *California* topographic quadrangle (Township 11 South, Range 2 West). The proposed development consists of a commercial building site. Please find enclosed sections of the USGS *Valley Center* Quadrangle map on which the project is delineated.

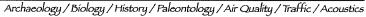
The Sacred Lands File search came back positive for sites that may be impacted by the AutoZone Project. The Native American Heritage Commission requested that we consult with you directly regarding the potential for the presence of Native American cultural resources that may be impacted by this project. If you do have information to provide regarding any resources on or near the project, please contact Brian Smith or myself at (858) 484-0915, or contact the County of San Diego directly. We would like to extend our thanks for your response regarding this issue.

Sincerely,

Tracy A. Stropes, M.A., RPA Senior Project Archaeologist

tstropes@bfsa-ca.com

Attachment:



Erica Pinto Chairperson Jamul Indian Village P.O. Box 612 Jamul, California 91935

Subject: Information regarding Native American cultural resources on or near the AutoZone Project, San

Diego County, California

Dear Ms. Pinto:

This inquiry is requesting information you may have regarding the existence of Native American cultural resources on or near the AutoZone Project. The information you provide will be used to assess areas of potential adverse impact within the proposed project's Area of Potential Effect (APE). Any information you might provide will be kept confidential and will not be divulged to the public.

The project is in San Diego County, California. The project area can be found on Valley Center Road south of Mirar de Valle in Valley Center, California (APN 186-270-08). Specifically, this project is located in Section 24 of the USGS 7.5-minute *Valley Center*, *California* topographic quadrangle (Township 11 South, Range 2 West). The proposed development consists of a commercial building site. Please find enclosed sections of the USGS *Valley Center* Quadrangle map on which the project is delineated.

The Sacred Lands File search came back positive for sites that may be impacted by the AutoZone Project. The Native American Heritage Commission requested that we consult with you directly regarding the potential for the presence of Native American cultural resources that may be impacted by this project. If you do have information to provide regarding any resources on or near the project, please contact Brian Smith or myself at (858) 484-0915, or contact the County of San Diego directly. We would like to extend our thanks for your response regarding this issue.

Sincerely,

Tracy A. Stropes, M.A., RPA Senior Project Archaeologist

tstropes@bfsa-ca.com

Attachment:



Gwendolyn Parada Chairperson La Posta Band of Mission Indians 8 Crestwood Road Boulevard, California 91905

Subject: Information regarding Native American cultural resources on or near the AutoZone Project, San Diego County, California

Dear Ms. Parada:

This inquiry is requesting information you may have regarding the existence of Native American cultural resources on or near the AutoZone Project. The information you provide will be used to assess areas of potential adverse impact within the proposed project's Area of Potential Effect (APE). Any information you might provide will be kept confidential and will not be divulged to the public.

The project is in San Diego County, California. The project area can be found on Valley Center Road south of Mirar de Valle in Valley Center, California (APN 186-270-08). Specifically, this project is located in Section 24 of the USGS 7.5-minute *Valley Center*, *California* topographic quadrangle (Township 11 South, Range 2 West). The proposed development consists of a commercial building site. Please find enclosed sections of the USGS *Valley Center* Quadrangle map on which the project is delineated.

The Sacred Lands File search came back positive for sites that may be impacted by the AutoZone Project. The Native American Heritage Commission requested that we consult with you directly regarding the potential for the presence of Native American cultural resources that may be impacted by this project. If you do have information to provide regarding any resources on or near the project, please contact Brian Smith or myself at (858) 484-0915, or contact the County of San Diego directly. We would like to extend our thanks for your response regarding this issue.

Sincerely,

Tracy A. Stropes, M.A., RPA Senior Project Archaeologist

tstropes@bfsa-ca.com

Attachment:



Javaughn Miller Tribal Administrator La Posta Band of Mission Indians 8 Crestwood Road Boulevard, California 91905

Subject: Information regarding Native American cultural resources on or near the AutoZone Project, San

Diego County, California

Dear Mr. Miller:

This inquiry is requesting information you may have regarding the existence of Native American cultural resources on or near the AutoZone Project. The information you provide will be used to assess areas of potential adverse impact within the proposed project's Area of Potential Effect (APE). Any information you might provide will be kept confidential and will not be divulged to the public.

The project is in San Diego County, California. The project area can be found on Valley Center Road south of Mirar de Valle in Valley Center, California (APN 186-270-08). Specifically, this project is located in Section 24 of the USGS 7.5-minute *Valley Center*, *California* topographic quadrangle (Township 11 South, Range 2 West). The proposed development consists of a commercial building site. Please find enclosed sections of the USGS *Valley Center* Quadrangle map on which the project is delineated.

The Sacred Lands File search came back positive for sites that may be impacted by the AutoZone Project. The Native American Heritage Commission requested that we consult with you directly regarding the potential for the presence of Native American cultural resources that may be impacted by this project. If you do have information to provide regarding any resources on or near the project, please contact Brian Smith or myself at (858) 484-0915, or contact the County of San Diego directly. We would like to extend our thanks for your response regarding this issue.

Sincerely.

Tracy A. Stropes, M.A., RPA Senior Project Archaeologist

tstropes@bfsa-ca.com

Attachment:



Jeff Grubbe Chairperson Agua Caliente Band of Cahuilla Indians 5401 Dinah Shore Drive Palm Springs, California 92264

Subject: Information regarding Native American cultural resources on or near the AutoZone Project, San Diego County, California

Dear Mr. Grubbe:

This inquiry is requesting information you may have regarding the existence of Native American cultural resources on or near the AutoZone Project. The information you provide will be used to assess areas of potential adverse impact within the proposed project's Area of Potential Effect (APE). Any information you might provide will be kept confidential and will not be divulged to the public.

The project is in San Diego County, California. The project area can be found on Valley Center Road south of Mirar de Valle in Valley Center, California (APN 186-270-08). Specifically, this project is located in Section 24 of the USGS 7.5-minute *Valley Center*, *California* topographic quadrangle (Township 11 South, Range 2 West). The proposed development consists of a commercial building site. Please find enclosed sections of the USGS *Valley Center* Quadrangle map on which the project is delineated.

The Sacred Lands File search came back positive for sites that may be impacted by the AutoZone Project. The Native American Heritage Commission requested that we consult with you directly regarding the potential for the presence of Native American cultural resources that may be impacted by this project. If you do have information to provide regarding any resources on or near the project, please contact Brian Smith or myself at (858) 484-0915, or contact the County of San Diego directly. We would like to extend our thanks for your response regarding this issue.

Sincerely,

Tracy A. Stropes, M.A., RPA Senior Project Archaeologist

tstropes@bfsa-ca.com

Attachment:



March 12, 2018

Jim McPherson Manager San Pasqual Economic Development Agency 28000 Via Viso Road, P.O. Box 10 Valley Center, California 92082

Subject: Information regarding Native American cultural resources on or near the AutoZone Project, San Diego County, California

Dear Mr. McPherson:

This inquiry is requesting information you may have regarding the existence of Native American cultural resources on or near the AutoZone Project. The information you provide will be used to assess areas of potential adverse impact within the proposed project's Area of Potential Effect (APE). Any information you might provide will be kept confidential and will not be divulged to the public.

The project is in San Diego County, California. The project area can be found on Valley Center Road south of Mirar de Valle in Valley Center, California (APN 186-270-08). Specifically, this project is located in Section 24 of the USGS 7.5-minute *Valley Center*, *California* topographic quadrangle (Township 11 South, Range 2 West). The proposed development consists of a commercial building site. Please find enclosed sections of the USGS *Valley Center* Quadrangle map on which the project is delineated.

The Sacred Lands File search came back positive for sites that may be impacted by the AutoZone Project. The Native American Heritage Commission requested that we consult with you directly regarding the potential for the presence of Native American cultural resources that may be impacted by this project. If you do have information to provide regarding any resources on or near the project, please contact Brian Smith or myself at (858) 484-0915, or contact the County of San Diego directly. We would like to extend our thanks for your response regarding this issue.

Sincerely,

Tracy A. Stropes, M.A., RPA Senior Project Archaeologist

tstropes@bfsa-ca.com

Attachment:



March 12, 2018

Jim McPherson Tribal Historic Preservation Officer Rincon Band of Mission Indians 1 West Tribal Road Valley Center, California 92082

Subject: Information regarding Native American cultural resources on or near the AutoZone Project, San Diego County, California

Dear Mr. McPherson:

This inquiry is requesting information you may have regarding the existence of Native American cultural resources on or near the AutoZone Project. The information you provide will be used to assess areas of potential adverse impact within the proposed project's Area of Potential Effect (APE). Any information you might provide will be kept confidential and will not be divulged to the public.

The project is in San Diego County, California. The project area can be found on Valley Center Road south of Mirar de Valle in Valley Center, California (APN 186-270-08). Specifically, this project is located in Section 24 of the USGS 7.5-minute *Valley Center*, *California* topographic quadrangle (Township 11 South, Range 2 West). The proposed development consists of a commercial building site. Please find enclosed sections of the USGS *Valley Center* Quadrangle map on which the project is delineated.

The Sacred Lands File search came back positive for sites that may be impacted by the AutoZone Project. The Native American Heritage Commission requested that we consult with you directly regarding the potential for the presence of Native American cultural resources that may be impacted by this project. If you do have information to provide regarding any resources on or near the project, please contact Brian Smith or myself at (858) 484-0915, or contact the County of San Diego directly. We would like to extend our thanks for your response regarding this issue.

Sincerely,

Tracy A. Stropes, M.A., RPA Senior Project Archaeologist

tstropes@bfsa-ca.com

Attachment:



John Flores
Environmental Coordinator
San Pasqual Band of Mission Indians
P.O. Box 365
Valley Center, California 92082

Subject: Information regarding Native American cultural resources on or near the AutoZone Project, San

Diego County, California

Dear Mr. Flores:

This inquiry is requesting information you may have regarding the existence of Native American cultural resources on or near the AutoZone Project. The information you provide will be used to assess areas of potential adverse impact within the proposed project's Area of Potential Effect (APE). Any information you might provide will be kept confidential and will not be divulged to the public.

The project is in San Diego County, California. The project area can be found on Valley Center Road south of Mirar de Valle in Valley Center, California (APN 186-270-08). Specifically, this project is located in Section 24 of the USGS 7.5-minute *Valley Center*, *California* topographic quadrangle (Township 11 South, Range 2 West). The proposed development consists of a commercial building site. Please find enclosed sections of the USGS *Valley Center* Quadrangle map on which the project is delineated.

The Sacred Lands File search came back positive for sites that may be impacted by the AutoZone Project. The Native American Heritage Commission requested that we consult with you directly regarding the potential for the presence of Native American cultural resources that may be impacted by this project. If you do have information to provide regarding any resources on or near the project, please contact Brian Smith or myself at (858) 484-0915, or contact the County of San Diego directly. We would like to extend our thanks for your response regarding this issue.

Sincerely,

Tracy A. Stropes, M.A., RPA Senior Project Archaeologist

tstropes@bfsa-ca.com

Attachment:



Joseph Ontiveros Cultural Resource Department Soboba Band of Luiseño Indians P.O. Box 487 San Jacinto, California 92581

Subject: Information regarding Native American cultural resources on or near the AutoZone Project, San Diego County, California

Dear Mr. Ontiveros:

This inquiry is requesting information you may have regarding the existence of Native American cultural resources on or near the AutoZone Project. The information you provide will be used to assess areas of potential adverse impact within the proposed project's Area of Potential Effect (APE). Any information you might provide will be kept confidential and will not be divulged to the public.

The project is in San Diego County, California. The project area can be found on Valley Center Road south of Mirar de Valle in Valley Center, California (APN 186-270-08). Specifically, this project is located in Section 24 of the USGS 7.5-minute *Valley Center*, *California* topographic quadrangle (Township 11 South, Range 2 West). The proposed development consists of a commercial building site. Please find enclosed sections of the USGS *Valley Center* Quadrangle map on which the project is delineated.

The Sacred Lands File search came back positive for sites that may be impacted by the AutoZone Project. The Native American Heritage Commission requested that we consult with you directly regarding the potential for the presence of Native American cultural resources that may be impacted by this project. If you do have information to provide regarding any resources on or near the project, please contact Brian Smith or myself at (858) 484-0915, or contact the County of San Diego directly. We would like to extend our thanks for your response regarding this issue.

Sincerely,

Tracy A. Stropes, M.A., RPA Senior Project Archaeologist

tstropes@bfsa-ca.com

Attachment:



March 12, 2018

Julie Hagen Viejas Band of Kumeyaay Indians 1 Viejas Grade Road Alpine, California 91901

Subject: Information regarding Native American cultural resources on or near the AutoZone Project, San

Diego County, California

Dear Ms. Hagen:

This inquiry is requesting information you may have regarding the existence of Native American cultural resources on or near the AutoZone Project. The information you provide will be used to assess areas of potential adverse impact within the proposed project's Area of Potential Effect (APE). Any information you might provide will be kept confidential and will not be divulged to the public.

The project is in San Diego County, California. The project area can be found on Valley Center Road south of Mirar de Valle in Valley Center, California (APN 186-270-08). Specifically, this project is located in Section 24 of the USGS 7.5-minute *Valley Center*, *California* topographic quadrangle (Township 11 South, Range 2 West). The proposed development consists of a commercial building site. Please find enclosed sections of the USGS *Valley Center* Quadrangle map on which the project is delineated.

The Sacred Lands File search came back positive for sites that may be impacted by the AutoZone Project. The Native American Heritage Commission requested that we consult with you directly regarding the potential for the presence of Native American cultural resources that may be impacted by this project. If you do have information to provide regarding any resources on or near the project, please contact Brian Smith or myself at (858) 484-0915, or contact the County of San Diego directly. We would like to extend our thanks for your response regarding this issue.

Sincerely,

Tracy A. Stropes, M.A., RPA Senior Project Archaeologist

tstropes@bfsa-ca.com

Attachment:



March 12, 2018

Lisa Haws Cultural Resources Manager Sycuan Band of the Kumeyaay Nation 1 Kwaaypaay Court El Cajon, California 92019

Subject: Information regarding Native American cultural resources on or near the AutoZone Project, San Diego County, California

Dear Ms. Haws:

This inquiry is requesting information you may have regarding the existence of Native American cultural resources on or near the AutoZone Project. The information you provide will be used to assess areas of potential adverse impact within the proposed project's Area of Potential Effect (APE). Any information you might provide will be kept confidential and will not be divulged to the public.

The project is in San Diego County, California. The project area can be found on Valley Center Road south of Mirar de Valle in Valley Center, California (APN 186-270-08). Specifically, this project is located in Section 24 of the USGS 7.5-minute *Valley Center*, *California* topographic quadrangle (Township 11 South, Range 2 West). The proposed development consists of a commercial building site. Please find enclosed sections of the USGS *Valley Center* Quadrangle map on which the project is delineated.

The Sacred Lands File search came back positive for sites that may be impacted by the AutoZone Project. The Native American Heritage Commission requested that we consult with you directly regarding the potential for the presence of Native American cultural resources that may be impacted by this project. If you do have information to provide regarding any resources on or near the project, please contact Brian Smith or myself at (858) 484-0915, or contact the County of San Diego directly. We would like to extend our thanks for your response regarding this issue.

Sincerely,

Tracy A. Stropes, M.A., RPA Senior Project Archaeologist

tstropes@bfsa-ca.com

Attachment:



March 12, 2018

Lisa K. Cumper Cultural Resource Manager/Tribal Liaison Jamul Indian Village P.O. Box 612 Jamul, California 91935

Subject: Information regarding Native American cultural resources on or near the AutoZone Project, San Diego County, California

Dear Ms. Cumper:

This inquiry is requesting information you may have regarding the existence of Native American cultural resources on or near the AutoZone Project. The information you provide will be used to assess areas of potential adverse impact within the proposed project's Area of Potential Effect (APE). Any information you might provide will be kept confidential and will not be divulged to the public.

The project is in San Diego County, California. The project area can be found on Valley Center Road south of Mirar de Valle in Valley Center, California (APN 186-270-08). Specifically, this project is located in Section 24 of the USGS 7.5-minute *Valley Center*, *California* topographic quadrangle (Township 11 South, Range 2 West). The proposed development consists of a commercial building site. Please find enclosed sections of the USGS *Valley Center* Quadrangle map on which the project is delineated.

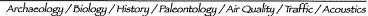
The Sacred Lands File search came back positive for sites that may be impacted by the AutoZone Project. The Native American Heritage Commission requested that we consult with you directly regarding the potential for the presence of Native American cultural resources that may be impacted by this project. If you do have information to provide regarding any resources on or near the project, please contact Brian Smith or myself at (858) 484-0915, or contact the County of San Diego directly. We would like to extend our thanks for your response regarding this issue.

Sincerely,

Tracy A. Stropes, M.A., RPA Senior Project Archaeologist

tstropes@bfsa-ca.com

Attachment:



Mariah Banares Administrative Assistant San Pasqual Band of Mission Indians P.O. Box 365 Valley Center, California 92082

Subject: Information regarding Native American cultural resources on or near the AutoZone Project, San Diego County, California

Dear Ms. Banares:

This inquiry is requesting information you may have regarding the existence of Native American cultural resources on or near the AutoZone Project. The information you provide will be used to assess areas of potential adverse impact within the proposed project's Area of Potential Effect (APE). Any information you might provide will be kept confidential and will not be divulged to the public.

The project is in San Diego County, California. The project area can be found on Valley Center Road south of Mirar de Valle in Valley Center, California (APN 186-270-08). Specifically, this project is located in Section 24 of the USGS 7.5-minute Valley Center, California topographic quadrangle (Township 11 South, Range 2 West). The proposed development consists of a commercial building site. Please find enclosed sections of the USGS Valley Center Quadrangle map on which the project is delineated.

The Sacred Lands File search came back positive for sites that may be impacted by the AutoZone Project. The Native American Heritage Commission requested that we consult with you directly regarding the potential for the presence of Native American cultural resources that may be impacted by this project. If you do have information to provide regarding any resources on or near the project, please contact Brian Smith or myself at (858) 484-0915, or contact the County of San Diego directly. We would like to extend our thanks for your response regarding this issue.

Sincerely,

Tracy A. Stropes, M.A., RPA Senior Project Archaeologist

tstropes@bfsa-ca.com

Attachment:

March 12, 2018

Mario Morales Cultural Resources Representative Mesa Grande Band of Mission Indians PMB 366, 35008 Pala Temecula Road Pala, California 92059

Subject: Information regarding Native American cultural resources on or near the AutoZone Project, San

Diego County, California

Dear Mr. Morales:

This inquiry is requesting information you may have regarding the existence of Native American cultural resources on or near the AutoZone Project. The information you provide will be used to assess areas of potential adverse impact within the proposed project's Area of Potential Effect (APE). Any information you might provide will be kept confidential and will not be divulged to the public.

The project is in San Diego County, California. The project area can be found on Valley Center Road south of Mirar de Valle in Valley Center, California (APN 186-270-08). Specifically, this project is located in Section 24 of the USGS 7.5-minute *Valley Center*, *California* topographic quadrangle (Township 11 South, Range 2 West). The proposed development consists of a commercial building site. Please find enclosed sections of the USGS *Valley Center* Quadrangle map on which the project is delineated.

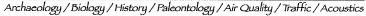
The Sacred Lands File search came back positive for sites that may be impacted by the AutoZone Project. The Native American Heritage Commission requested that we consult with you directly regarding the potential for the presence of Native American cultural resources that may be impacted by this project. If you do have information to provide regarding any resources on or near the project, please contact Brian Smith or myself at (858) 484-0915, or contact the County of San Diego directly. We would like to extend our thanks for your response regarding this issue.

Sincerely,

Tracy A. Stropes, M.A., RPA Senior Project Archaeologist

tstropes@bfsa-ca.com

Attachment:



Mark Macarro Chairperson Pechanga Band of Mission Indians P.O. Box 1477 Temecula, California 92593

Subject: Information regarding Native American cultural resources on or near the AutoZone Project, San Diego County, California

Dear Mr. Macarro:

This inquiry is requesting information you may have regarding the existence of Native American cultural resources on or near the AutoZone Project. The information you provide will be used to assess areas of potential adverse impact within the proposed project's Area of Potential Effect (APE). Any information you might provide will be kept confidential and will not be divulged to the public.

The project is in San Diego County, California. The project area can be found on Valley Center Road south of Mirar de Valle in Valley Center, California (APN 186-270-08). Specifically, this project is located in Section 24 of the USGS 7.5-minute *Valley Center*, *California* topographic quadrangle (Township 11 South, Range 2 West). The proposed development consists of a commercial building site. Please find enclosed sections of the USGS *Valley Center* Quadrangle map on which the project is delineated.

The Sacred Lands File search came back positive for sites that may be impacted by the AutoZone Project. The Native American Heritage Commission requested that we consult with you directly regarding the potential for the presence of Native American cultural resources that may be impacted by this project. If you do have information to provide regarding any resources on or near the project, please contact Brian Smith or myself at (858) 484-0915, or contact the County of San Diego directly. We would like to extend our thanks for your response regarding this issue.

Sincerely,

Tracy A. Stropes, M.A., RPA Senior Project Archaeologist

tstropes@bfsa-ca.com

Attachment:



March 12, 2018

Michael Garcia Vice Chairperson Ewiiaapaayp Tribal Office 4054 Willows Road Alpine, California 91901

Subject: Information regarding Native American cultural resources on or near the AutoZone Project, San

Diego County, California

Dear Mr. Garcia:

This inquiry is requesting information you may have regarding the existence of Native American cultural resources on or near the AutoZone Project. The information you provide will be used to assess areas of potential adverse impact within the proposed project's Area of Potential Effect (APE). Any information you might provide will be kept confidential and will not be divulged to the public.

The project is in San Diego County, California. The project area can be found on Valley Center Road south of Mirar de Valle in Valley Center, California (APN 186-270-08). Specifically, this project is located in Section 24 of the USGS 7.5-minute *Valley Center*, *California* topographic quadrangle (Township 11 South, Range 2 West). The proposed development consists of a commercial building site. Please find enclosed sections of the USGS *Valley Center* Quadrangle map on which the project is delineated.

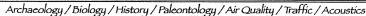
The Sacred Lands File search came back positive for sites that may be impacted by the AutoZone Project. The Native American Heritage Commission requested that we consult with you directly regarding the potential for the presence of Native American cultural resources that may be impacted by this project. If you do have information to provide regarding any resources on or near the project, please contact Brian Smith or myself at (858) 484-0915, or contact the County of San Diego directly. We would like to extend our thanks for your response regarding this issue.

Sincerely,

Tracy A. Stropes, M.A., RPA

Senior Project Archaeologist tstropes@bfsa-ca.com

Attachment:



Patricia Garcia-Plotkin Director Agua Caliente Band of Cahuilla Indians 5401 Dinah Shore Drive Palm Springs, California 92264

Subject: Information regarding Native American cultural resources on or near the AutoZone Project, San

Diego County, California

Dear Ms. Garcia-Plotkin:

This inquiry is requesting information you may have regarding the existence of Native American cultural resources on or near the AutoZone Project. The information you provide will be used to assess areas of potential adverse impact within the proposed project's Area of Potential Effect (APE). Any information you might provide will be kept confidential and will not be divulged to the public.

The project is in San Diego County, California. The project area can be found on Valley Center Road south of Mirar de Valle in Valley Center, California (APN 186-270-08). Specifically, this project is located in Section 24 of the USGS 7.5-minute *Valley Center*, *California* topographic quadrangle (Township 11 South, Range 2 West). The proposed development consists of a commercial building site. Please find enclosed sections of the USGS *Valley Center* Quadrangle map on which the project is delineated.

The Sacred Lands File search came back positive for sites that may be impacted by the AutoZone Project. The Native American Heritage Commission requested that we consult with you directly regarding the potential for the presence of Native American cultural resources that may be impacted by this project. If you do have information to provide regarding any resources on or near the project, please contact Brian Smith or myself at (858) 484-0915, or contact the County of San Diego directly. We would like to extend our thanks for your response regarding this issue.

Sincerely,

Tracy A. Stropes, M.A., RPA Senior Project Archaeologist

tstropes@bfsa-ca.com

Attachment:



March 12, 2018

Paul Macarro Cultural Resources Coordinator Pechanga Band of Mission Indians P.O. Box 1477 Temecula, California 92593

Subject: Information regarding Native American cultural resources on or near the AutoZone Project, San Diego County, California

Dear Mr. Macarro:

This inquiry is requesting information you may have regarding the existence of Native American cultural resources on or near the AutoZone Project. The information you provide will be used to assess areas of potential adverse impact within the proposed project's Area of Potential Effect (APE). Any information you might provide will be kept confidential and will not be divulged to the public.

The project is in San Diego County, California. The project area can be found on Valley Center Road south of Mirar de Valle in Valley Center, California (APN 186-270-08). Specifically, this project is located in Section 24 of the USGS 7.5-minute *Valley Center*, *California* topographic quadrangle (Township 11 South, Range 2 West). The proposed development consists of a commercial building site. Please find enclosed sections of the USGS *Valley Center* Quadrangle map on which the project is delineated.

The Sacred Lands File search came back positive for sites that may be impacted by the AutoZone Project. The Native American Heritage Commission requested that we consult with you directly regarding the potential for the presence of Native American cultural resources that may be impacted by this project. If you do have information to provide regarding any resources on or near the project, please contact Brian Smith or myself at (858) 484-0915, or contact the County of San Diego directly. We would like to extend our thanks for your response regarding this issue.

Sincerely,

Tracy A. Stropes, M.A., RPA Senior Project Archaeologist

tstropes@bfsa-ca.com

Attachment:



March 12, 2018

Ralph Goff Chairperson Campo Band of Mission Indians 36190 Church Road, Suite 1 Campo, California 91906

Subject: Information regarding Native American cultural resources on or near the AutoZone Project, San

Diego County, California

Dear Mr. Goff:

This inquiry is requesting information you may have regarding the existence of Native American cultural resources on or near the AutoZone Project. The information you provide will be used to assess areas of potential adverse impact within the proposed project's Area of Potential Effect (APE). Any information you might provide will be kept confidential and will not be divulged to the public.

The project is in San Diego County, California. The project area can be found on Valley Center Road south of Mirar de Valle in Valley Center, California (APN 186-270-08). Specifically, this project is located in Section 24 of the USGS 7.5-minute *Valley Center*, *California* topographic quadrangle (Township 11 South, Range 2 West). The proposed development consists of a commercial building site. Please find enclosed sections of the USGS *Valley Center* Quadrangle map on which the project is delineated.

The Sacred Lands File search came back positive for sites that may be impacted by the AutoZone Project. The Native American Heritage Commission requested that we consult with you directly regarding the potential for the presence of Native American cultural resources that may be impacted by this project. If you do have information to provide regarding any resources on or near the project, please contact Brian Smith or myself at (858) 484-0915, or contact the County of San Diego directly. We would like to extend our thanks for your response regarding this issue.

Sincerely,

Tracy A. Stropes, M.A., RPA Senior Project Archaeologist

tstropes@bfsa-ca.com

Attachment:



Rebecca Osuna Chairperson Inaja Band of Mission Indians 2005 South Escondido Boulevard Escondido, California 92025

Subject: Information regarding Native American cultural resources on or near the AutoZone Project, San

Diego County, California

Dear Ms. Osuna:

This inquiry is requesting information you may have regarding the existence of Native American cultural resources on or near the AutoZone Project. The information you provide will be used to assess areas of potential adverse impact within the proposed project's Area of Potential Effect (APE). Any information you might provide will be kept confidential and will not be divulged to the public.

The project is in San Diego County, California. The project area can be found on Valley Center Road south of Mirar de Valle in Valley Center, California (APN 186-270-08). Specifically, this project is located in Section 24 of the USGS 7.5-minute *Valley Center*, *California* topographic quadrangle (Township 11 South, Range 2 West). The proposed development consists of a commercial building site. Please find enclosed sections of the USGS *Valley Center* Quadrangle map on which the project is delineated.

The Sacred Lands File search came back positive for sites that may be impacted by the AutoZone Project. The Native American Heritage Commission requested that we consult with you directly regarding the potential for the presence of Native American cultural resources that may be impacted by this project. If you do have information to provide regarding any resources on or near the project, please contact Brian Smith or myself at (858) 484-0915, or contact the County of San Diego directly. We would like to extend our thanks for your response regarding this issue.

Sincerely.

Tracy A. Stropes, M.A., RPA Senior Project Archaeologist

tstropes@bfsa-ca.com

Attachment:



March 12, 2018

Robert Pinto Chairperson Ewiiaapaayp Tribal Office 4054 Willows Road Alpine, California 91901

Subject: Information regarding Native American cultural resources on or near the AutoZone Project, San Diego County, California

Dear Mr. Pinto:

This inquiry is requesting information you may have regarding the existence of Native American cultural resources on or near the AutoZone Project. The information you provide will be used to assess areas of potential adverse impact within the proposed project's Area of Potential Effect (APE). Any information you might provide will be kept confidential and will not be divulged to the public.

The project is in San Diego County, California. The project area can be found on Valley Center Road south of Mirar de Valle in Valley Center, California (APN 186-270-08). Specifically, this project is located in Section 24 of the USGS 7.5-minute *Valley Center*, *California* topographic quadrangle (Township 11 South, Range 2 West). The proposed development consists of a commercial building site. Please find enclosed sections of the USGS *Valley Center* Quadrangle map on which the project is delineated.

The Sacred Lands File search came back positive for sites that may be impacted by the AutoZone Project. The Native American Heritage Commission requested that we consult with you directly regarding the potential for the presence of Native American cultural resources that may be impacted by this project. If you do have information to provide regarding any resources on or near the project, please contact Brian Smith or myself at (858) 484-0915, or contact the County of San Diego directly. We would like to extend our thanks for your response regarding this issue.

Sincerely,

Tracy A. Stropes, M.A., RPA Senior Project Archaeologist

tstropes@bfsa-ca.com

Attachment:



March 12, 2018

Robert Welch Chairperson Viejas Band of Kumeyaay Indians 1 Viejas Grade Road Alpine, California 91901

Subject: Information regarding Native American cultural resources on or near the AutoZone Project, San

Diego County, California

Dear Mr. Welch:

This inquiry is requesting information you may have regarding the existence of Native American cultural resources on or near the AutoZone Project. The information you provide will be used to assess areas of potential adverse impact within the proposed project's Area of Potential Effect (APE). Any information you might provide will be kept confidential and will not be divulged to the public.

The project is in San Diego County, California. The project area can be found on Valley Center Road south of Mirar de Valle in Valley Center, California (APN 186-270-08). Specifically, this project is located in Section 24 of the USGS 7.5-minute *Valley Center*, *California* topographic quadrangle (Township 11 South, Range 2 West). The proposed development consists of a commercial building site. Please find enclosed sections of the USGS *Valley Center* Quadrangle map on which the project is delineated.

The Sacred Lands File search came back positive for sites that may be impacted by the AutoZone Project. The Native American Heritage Commission requested that we consult with you directly regarding the potential for the presence of Native American cultural resources that may be impacted by this project. If you do have information to provide regarding any resources on or near the project, please contact Brian Smith or myself at (858) 484-0915, or contact the County of San Diego directly. We would like to extend our thanks for your response regarding this issue.

Sincerely,

Tracy A. Stropes, M.A., RPA Senior Project Archaeologist

tstropes@bfsa-ca.com

Attachment:



March 12, 2018

San Luis Rey Band of Mission Indians 1889 Sunset Drive Vista, California 92081

Subject: Information regarding Native American cultural resources on or near the AutoZone Project, San

Diego County, California

To Whom It May Concern:

This inquiry is requesting information you may have regarding the existence of Native American cultural resources on or near the AutoZone Project. The information you provide will be used to assess areas of potential adverse impact within the proposed project's Area of Potential Effect (APE). Any information you might provide will be kept confidential and will not be divulged to the public.

The project is in San Diego County, California. The project area can be found on Valley Center Road south of Mirar de Valle in Valley Center, California (APN 186-270-08). Specifically, this project is located in Section 24 of the USGS 7.5-minute *Valley Center*, *California* topographic quadrangle (Township 11 South, Range 2 West). The proposed development consists of a commercial building site. Please find enclosed sections of the USGS *Valley Center* Quadrangle map on which the project is delineated.

The Sacred Lands File search came back positive for sites that may be impacted by the AutoZone Project. The Native American Heritage Commission requested that we consult with you directly regarding the potential for the presence of Native American cultural resources that may be impacted by this project. If you do have information to provide regarding any resources on or near the project, please contact Brian Smith or myself at (858) 484-0915, or contact the County of San Diego directly. We would like to extend our thanks for your response regarding this issue.

Sincerely,

Tracy A. Stropes, M.A., RPA Senior Project Archaeologist

tstropes@bfsa-ca.com

Attachment:



March 12, 2018

San Luis Rey Tribal Council San Luis Rey Band of Mission Indians 1889 Sunset Drive Vista, California 92081

Subject: Information regarding Native American cultural resources on or near the AutoZone Project, San Diego County, California

To Whom It May Concern:

This inquiry is requesting information you may have regarding the existence of Native American cultural resources on or near the AutoZone Project. The information you provide will be used to assess areas of potential adverse impact within the proposed project's Area of Potential Effect (APE). Any information you might provide will be kept confidential and will not be divulged to the public.

The project is in San Diego County, California. The project area can be found on Valley Center Road south of Mirar de Valle in Valley Center, California (APN 186-270-08). Specifically, this project is located in Section 24 of the USGS 7.5-minute *Valley Center*, *California* topographic quadrangle (Township 11 South, Range 2 West). The proposed development consists of a commercial building site. Please find enclosed sections of the USGS *Valley Center* Quadrangle map on which the project is delineated.

The Sacred Lands File search came back positive for sites that may be impacted by the AutoZone Project. The Native American Heritage Commission requested that we consult with you directly regarding the potential for the presence of Native American cultural resources that may be impacted by this project. If you do have information to provide regarding any resources on or near the project, please contact Brian Smith or myself at (858) 484-0915, or contact the County of San Diego directly. We would like to extend our thanks for your response regarding this issue.

Sincerely,

Tracy A. Stropes, M.A., RPA Senior Project Archaeologist

tstropes@bfsa-ca.com

Attachment:



March 12, 2018

Scott Cozart Chairperson Soboba Band of Luiseño Indians P.O. Box 487 San Jacinto, California 92583

Subject: Information regarding Native American cultural resources on or near the AutoZone Project, San

Diego County, California

Dear Mr. Cozart:

This inquiry is requesting information you may have regarding the existence of Native American cultural resources on or near the AutoZone Project. The information you provide will be used to assess areas of potential adverse impact within the proposed project's Area of Potential Effect (APE). Any information you might provide will be kept confidential and will not be divulged to the public.

The project is in San Diego County, California. The project area can be found on Valley Center Road south of Mirar de Valle in Valley Center, California (APN 186-270-08). Specifically, this project is located in Section 24 of the USGS 7.5-minute *Valley Center*, *California* topographic quadrangle (Township 11 South, Range 2 West). The proposed development consists of a commercial building site. Please find enclosed sections of the USGS *Valley Center* Quadrangle map on which the project is delineated.

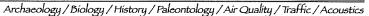
The Sacred Lands File search came back positive for sites that may be impacted by the AutoZone Project. The Native American Heritage Commission requested that we consult with you directly regarding the potential for the presence of Native American cultural resources that may be impacted by this project. If you do have information to provide regarding any resources on or near the project, please contact Brian Smith or myself at (858) 484-0915, or contact the County of San Diego directly. We would like to extend our thanks for your response regarding this issue.

Sincerely,

Tracy A. Stropes, M.A., RPA Senior Project Archaeologist

tstropes@bfsa-ca.com

Attachment:



Shasta Gaughen Tribal Historic Preservation Officer Pala Band of Mission Indians PMB 50, 35008 Pala Temecula Road Pala, California 92059

Subject: Information regarding Native American cultural resources on or near the AutoZone Project, San Diego County, California

Dear Ms. Gaughen:

This inquiry is requesting information you may have regarding the existence of Native American cultural resources on or near the AutoZone Project. The information you provide will be used to assess areas of potential adverse impact within the proposed project's Area of Potential Effect (APE). Any information you might provide will be kept confidential and will not be divulged to the public.

The project is in San Diego County, California. The project area can be found on Valley Center Road south of Mirar de Valle in Valley Center, California (APN 186-270-08). Specifically, this project is located in Section 24 of the USGS 7.5-minute *Valley Center*, *California* topographic quadrangle (Township 11 South, Range 2 West). The proposed development consists of a commercial building site. Please find enclosed sections of the USGS *Valley Center* Quadrangle map on which the project is delineated.

The Sacred Lands File search came back positive for sites that may be impacted by the AutoZone Project. The Native American Heritage Commission requested that we consult with you directly regarding the potential for the presence of Native American cultural resources that may be impacted by this project. If you do have information to provide regarding any resources on or near the project, please contact Brian Smith or myself at (858) 484-0915, or contact the County of San Diego directly. We would like to extend our thanks for your response regarding this issue.

Sincerely,

Tracy A. Stropes, M.A., RPA Senior Project Archaeologist

tstropes@bfsa-ca.com

Attachment:

Temet Aguilar Chairperson Pauma Band of Luiseño Indians – Pauma & Yuima Reservation P.O. Box 369 Pauma Valley, California 92061

Subject: Information regarding Native American cultural resources on or near the AutoZone Project, San Diego County, California

Dear Mr. Aguilar:

This inquiry is requesting information you may have regarding the existence of Native American cultural resources on or near the AutoZone Project. The information you provide will be used to assess areas of potential adverse impact within the proposed project's Area of Potential Effect (APE). Any information you might provide will be kept confidential and will not be divulged to the public.

The project is in San Diego County, California. The project area can be found on Valley Center Road south of Mirar de Valle in Valley Center, California (APN 186-270-08). Specifically, this project is located in Section 24 of the USGS 7.5-minute *Valley Center*, *California* topographic quadrangle (Township 11 South, Range 2 West). The proposed development consists of a commercial building site. Please find enclosed sections of the USGS *Valley Center* Quadrangle map on which the project is delineated.

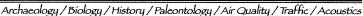
The Sacred Lands File search came back positive for sites that may be impacted by the AutoZone Project. The Native American Heritage Commission requested that we consult with you directly regarding the potential for the presence of Native American cultural resources that may be impacted by this project. If you do have information to provide regarding any resources on or near the project, please contact Brian Smith or myself at (858) 484-0915, or contact the County of San Diego directly. We would like to extend our thanks for your response regarding this issue.

Sincerely,

Tracy A. Stropes, M.A., RPA Senior Project Archaeologist

tstropes@bfsa-ca.com

Attachment:



Thomas Rodriguez Chairperson La Jolla Band of Luiseño Indians 22000 Highway 76 Pauma Valley, California 92061

Subject: Information regarding Native American cultural resources on or near the AutoZone Project, San

Diego County, California

Dear Mr. Rodriguez:

This inquiry is requesting information you may have regarding the existence of Native American cultural resources on or near the AutoZone Project. The information you provide will be used to assess areas of potential adverse impact within the proposed project's Area of Potential Effect (APE). Any information you might provide will be kept confidential and will not be divulged to the public.

The project is in San Diego County, California. The project area can be found on Valley Center Road south of Mirar de Valle in Valley Center, California (APN 186-270-08). Specifically, this project is located in Section 24 of the USGS 7.5-minute *Valley Center*, *California* topographic quadrangle (Township 11 South, Range 2 West). The proposed development consists of a commercial building site. Please find enclosed sections of the USGS *Valley Center* Quadrangle map on which the project is delineated.

The Sacred Lands File search came back positive for sites that may be impacted by the AutoZone Project. The Native American Heritage Commission requested that we consult with you directly regarding the potential for the presence of Native American cultural resources that may be impacted by this project. If you do have information to provide regarding any resources on or near the project, please contact Brian Smith or myself at (858) 484-0915, or contact the County of San Diego directly. We would like to extend our thanks for your response regarding this issue.

Sincerely,

Tracy A. Stropes, M.A., RPA Senior Project Archaeologist

tstropes@bfsa-ca.com

Attachment:



March 12, 2018

Virgil Oyos Chairperson Mesa Grande Band of Mission Indians P.O. Box 270 Santa Ysabel, California 92070

Subject: Information regarding Native American cultural resources on or near the AutoZone Project, San

Diego County, California

Dear Mr. Oyos:

This inquiry is requesting information you may have regarding the existence of Native American cultural resources on or near the AutoZone Project. The information you provide will be used to assess areas of potential adverse impact within the proposed project's Area of Potential Effect (APE). Any information you might provide will be kept confidential and will not be divulged to the public.

The project is in San Diego County, California. The project area can be found on Valley Center Road south of Mirar de Valle in Valley Center, California (APN 186-270-08). Specifically, this project is located in Section 24 of the USGS 7.5-minute *Valley Center*, *California* topographic quadrangle (Township 11 South, Range 2 West). The proposed development consists of a commercial building site. Please find enclosed sections of the USGS *Valley Center* Quadrangle map on which the project is delineated.

The Sacred Lands File search came back positive for sites that may be impacted by the AutoZone Project. The Native American Heritage Commission requested that we consult with you directly regarding the potential for the presence of Native American cultural resources that may be impacted by this project. If you do have information to provide regarding any resources on or near the project, please contact Brian Smith or myself at (858) 484-0915, or contact the County of San Diego directly. We would like to extend our thanks for your response regarding this issue.

Sincerely,

Tracy A. Stropes, M.A., RPA Senior Project Archaeologist

tstropes@bfsa-ca.com

Attachment:



Virgil Oyos Chairperson Mesa Grande Band of Mission Indians P.O. Box 270 Santa Ysabel, California 92070

Subject: Information regarding Native American cultural resources on or near the AutoZone Project, San Diego County, California

Dear Mr. Oyos:

This inquiry is requesting information you may have regarding the existence of Native American cultural resources on or near the AutoZone Project. The information you provide will be used to assess areas of potential adverse impact within the proposed project's Area of Potential Effect (APE). Any information you might provide will be kept confidential and will not be divulged to the public.

The project is in San Diego County, California. The project area can be found on Valley Center Road south of Mirar de Valle in Valley Center, California (APN 186-270-08). Specifically, this project is located in Section 24 of the USGS 7.5-minute Valley Center, California topographic quadrangle (Township 11 South, Range 2 West). The proposed development consists of a commercial building site. Please find enclosed sections of the USGS Valley Center Quadrangle map on which the project is delineated.

The Sacred Lands File search came back positive for sites that may be impacted by the AutoZone Project. The Native American Heritage Commission requested that we consult with you directly regarding the potential for the presence of Native American cultural resources that may be impacted by this project. If you do have information to provide regarding any resources on or near the project, please contact Brian Smith or myself at (858) 484-0915, or contact the County of San Diego directly. We would like to extend our thanks for your response regarding this issue.

Sincerely,

Tracy A. Stropes, M.A., RPA Senior Project Archaeologist

tstropes@bfsa-ca.com

Attachment:



March 12, 2018

Virgil Perez Chairperson Iipay Nation of Santa Ysabel P.O. Box 130 Santa Ysabel, California 92070

Subject: Information regarding Native American cultural resources on or near the AutoZone Project, San Diego County, California

Dear Mr. Perez:

This inquiry is requesting information you may have regarding the existence of Native American cultural resources on or near the AutoZone Project. The information you provide will be used to assess areas of potential adverse impact within the proposed project's Area of Potential Effect (APE). Any information you might provide will be kept confidential and will not be divulged to the public.

The project is in San Diego County, California. The project area can be found on Valley Center Road south of Mirar de Valle in Valley Center, California (APN 186-270-08). Specifically, this project is located in Section 24 of the USGS 7.5-minute *Valley Center*, *California* topographic quadrangle (Township 11 South, Range 2 West). The proposed development consists of a commercial building site. Please find enclosed sections of the USGS *Valley Center* Quadrangle map on which the project is delineated.

The Sacred Lands File search came back positive for sites that may be impacted by the AutoZone Project. The Native American Heritage Commission requested that we consult with you directly regarding the potential for the presence of Native American cultural resources that may be impacted by this project. If you do have information to provide regarding any resources on or near the project, please contact Brian Smith or myself at (858) 484-0915, or contact the County of San Diego directly. We would like to extend our thanks for your response regarding this issue.

Sincerely,

Tracy A. Stropes, M.A., RPA Senior Project Archaeologist

tstropes@bfsa-ca.com

Attachment:

From: THPO Consulting ACBCI-THPO@aguacaliente.net

Subject: RE: Information regarding Native American cultural resources on or near the AutoZone Project, Valley Center

Date: March 12, 2018 at 3:25 PM To: naconsult@bfsa-ca.com



## Greetings,

A records check of the Tribal Historic preservation office's cultural registry revealed that this project is not located within the Tribe's Traditional Use Area. Therefore, we defer to the other tribes in the area. This letter shall conclude our consultation efforts.

## Thank you,

Katie Croft
Cultural Resources Manager
Agua Caliente Band of Cahuilla Indians
5401 Dinah Shore Drive
Palm Springs, CA 92264
760-699-6829 Office
760-413-6253 Cell
kcroft@aguacaliente.net

From: naconsult@bfsa-ca.com [mailto:naconsult@bfsa-ca.com]

Sent: Monday, March 12, 2018 3:19 PM

To: THPO Consulting <ACBCI-THPO@aguacaliente.net>

Subject: Information regarding Native American cultural resources on or near the

AutoZone Project, Valley Center

## Good afternoon,

Please see the attached request for information regarding Native American cultural resources on or near the AutoZone Project, San Diego County, California.

Should you have any questions or require any further information from us, you may contact myself or Brian Smith at (858) 484-0915.

## Sincerely,

Mr. Tracy A. Stropes, M.A., RPA Senior Project Archaeologist tstropes@bfsa-ca.com naconsult@bfsa-ca.com

The information contained in this message may be privileged and confidential and protected from disclosure. If the reader of this message is not the intended recipient, or an employee or agent responsible for delivering this message to the intended recipient, you are hereby notified that any dissemination, distribution, or copying of this communication is strictly prohibited. If you have received this communication in error, please notify us immediately by replying to the message and deleting it from your computer



P.O Box 908 Alpine, CA 91903 #1 Viejas Grade Road Alpine, CA 91901

Phone: 619445.3810 Fax: 619445.5337

viejas.com

March 19, 2018

Tracy A. Stropes
Senior Project Archaeologist
Brian F. Smith and Associates, Inc.
14010 Poway Road, Suite A
Poway, CA 92064

RE: AutoZone Project

Dear Mr. Stropes,

The Viejas Band of Kumeyaay Indians ("Viejas") has reviewed the proposed project and at this time we have determined that the project site has cultural significance or ties to the Kumeyaay Nation. We recommend that you notify the:

San Pasqual Band of Mission Indians P.O. Box 365 Valley Center, Ca 92082

Additionally, we request, as appropriate, the following:

- All NEPA/CEQA/NAGPRA laws be followed
- Immediately contact San Pasqual on any changes or inadvertent discoveries.

Thank you for your collaboration and support in preserving our Tribal cultural resources. I look forward to hearing from you. Please call me at 619-659-2312 or Ernest Pingleton at 619-659-2314, or email, <a href="mailto:rteran@viejas-nsn.gov">rteran@viejas-nsn.gov</a> or <a href="mailto:epingleton@viejas-nsn.gov">epingleton@viejas-nsn.gov</a>, for scheduling. Thank you.

Sincerely,

Ray Teran, Resource Management

VIEJAS BAND OF KUMEYAAY INDIANS

Cc: San Pasqual