Form F

Sample Summary for Electronic Document Submittal

15 copies of this document may be included when a Lead Agency is submitting electronic copies of environmental impact reports, negative declarations, mitigated negative declarations, or notices of preparation to the SCH. The SCH will still accept other summarie such as an EIR summary prepared pursuant to CEQA Guidelines Section 15123, attached to the electronic copies of the document.
SCH#
Lead Agency: City of Rio Vista
Project Title: Pinnacle Gardens, LLC
Project Location: 1000 St. Francis Way Suite E Rio Vista, CA 94571 Solano
City County
Please provide a Project Decription (Proposed Actions, location, and/or consequences).
The applicant requests approval of the following:
Conditional Use Permit for a Cannabis Type 12-license Development Agreement for a Cannabis Type 12-license by and between the City of Rio Vista and Pinnacle Gardens, LLC
Please identify the project's significant or potentially significant effects and briefly describe any proposed mitigation measures that would reduce or avoid that effect.
The potential significant impact would be multiple complaints about cannabis odors eminating from the business operation. If necessary the Mitigation Measure would give the city leverage to require additional equipment to control odor, or modify business operation, or stop business operations.

cn	nt	in	ue	А
·	116	***	uc	u

If applicable, please describe any of the project's areas of controversy known to the Lead Agency, including issues raised by agencies and the public.
One person located in the business park has complained about cannabis odor. The proposed mitigation will make it possible to address complaints should the problem be deemed significant.
Please provide a list of the responsible or trustee agencies for the project.
None

Notice of Completion & Environmental Document Transmittal

Mail to: State Clearinghouse, I For Hand Delivery/Street Additional Control of the Control of th			16) 445-0613	SCH#
Project Title: Pinnacle Garde	ns, LLC		-	
Lead Agency: City of Rio Vista			Contact Person: 1	amont C. Thompson
Mailing Address: 1 Main Street			_	'4-6451 ext. 1104
			County: Solano	
Project Location: County: Sol		City/Nearest Com	munity: Rio Vista	
Cross Streets: Saint Francis Wa	y and Airport Road Road			Zip Code: <u>94571</u>
Longitude/Latitude (degrees, minu	ites and seconds): 38 ° 170			Total Acres:
Assessor's Parcel No.: 178-230-0				Range: <u>69</u> Base: <u>6</u>
	12, and State Hwy # 84	Waterways: Sacran		
Airports: Rio	Vista Municipal			Schools: D H White Elementary
☐ Neg Dec (F	Draft EIR Supplement/Subsequent EIR Prior SCH No.)		NOI Other EA Draft EIS FONSI	r:
Local Action Type: General Plan Update General Plan Amendment General Plan Element Community Plan	☐ Specific Plan ☐ Master Plan ☐ Planned Unit Developmen ☐ Site Plan		ion (Subdivision, c	Annexation Redevelopment Coastal Permit etc.) Other: DA
Development Type:				
Residential: Units Office: Sq.ft. Commercial: Sq.ft. Industrial: Sq.ft. 6,325 Educational:	Acres Employees Employees Employees	Mining: Mining: Power: Waste Tre	Mineral Type eatment:Type is Waste:Type	MWMGD
Project Issues Discussed in I	Document:			
Aesthetic/Visual Agricultural Land Air Quality Archeological/Historical Biological Resources Coastal Zone Drainage/Absorption Economic/Jobs	Fiscal Flood Plain/Flooding Forest Land/Fire Hazard Geologic/Seismic Minerals Noise Population/Housing Baland Public Services/Facilities	Solid Waste	ersities s cy Compaction/Gradin ous	☐ Vegetation ☐ Water Quality ☐ Water Supply/Groundwater ☐ Wetland/Riparian ☐ Growth Inducement ☐ Land Use ☐ Cumulative Effects ☐ Other:
Present Land Use/Zoning/Ger Commercial Retail Manufac		Industrial Employ	ment Limited (I-	E <u>-</u> L)
Project Description: (please The applicant, Pinnacle Gar 1. a Conditional Use Permit 2. a Development Agreemer Gardens, LLC that would Project address is 1000 Sain	use a separate page if necestates, LLC requests approvious that would allow operation of (Ordinance XXX-2019) be allow a Type-12 Microbusi	val of the following of a Type-12 can by and between the iness for cannabis	g: nabis license; a A City of Rio Vis	nd,

Reviewing Agencies Checklist Lead Agencies may recommend State Clearinghouse distribution by marking agencies below with and "X". If you have already sent your document to the agency please denote that with an "S". Air Resources Board Office of Historic Preservation Boating & Waterways, Department of Office of Public School Construction California Emergency Management Agency Parks & Recreation, Department of California Highway Patrol Pesticide Regulation, Department of Caltrans District # **Public Utilities Commission** Caltrans Division of Aeronautics Regional WQCB # Caltrans Planning Resources Agency Central Valley Flood Protection Board Resources Recycling and Recovery, Department of Coachella Valley Mtns. Conservancy S.F. Bay Conservation & Development Comm. Coastal Commission San Gabriel & Lower L.A. Rivers & Mtns. Conservancy Colorado River Board San Joaquin River Conservancy Conservation, Department of Santa Monica Mtns. Conservancy Corrections, Department of State Lands Commission **Delta Protection Commission** SWRCB: Clean Water Grants Education, Department of SWRCB: Water Quality SWRCB: Water Rights **Energy Commission** Fish & Game Region # Tahoe Regional Planning Agency Food & Agriculture, Department of Toxic Substances Control, Department of Forestry and Fire Protection, Department of Water Resources, Department of General Services, Department of Other: Yolo Solano Air Quality Management District Health Services, Department of Other: Housing & Community Development Native American Heritage Commission Local Public Review Period (to be filled in by lead agency) Starting Date August 10, 2019 Ending Date September 9, 2019 Lead Agency (Complete if applicable): Applicant: Pinnacle Gardens, LLC Consulting Firm: None Address: 39 California Street Suite 198 Address: City/State/Zip: Valley Springs, CA 95252 City/State/Zip: Phone: (269) 208-7918 Contact: ___ Date: 8/6/2019 Signature of Lead Agency Representative:

Authority cited: Section 21083, Public Resources Code. Reference: Section 21161, Public Resources Code.

CEQA APPENDIX G: ENVIRONMENTAL CHECKLIST FORM

1. Project title:

Pinnacle Gardens, LLC

2. Lead agency name and address:

City of Rio Vista 1 Main Street

Rio Vista, CA 94571

3. Contact person and phone number:

Lamont C. Thompson (707) 374-6451 ext. 1111

4. Project location:

1000 Saint Francis Way, Suite E, Rio Vista, CA 94571

5. Project sponsor's name and address:

Pinnacle Gardens, LLC 39 California Street, Suite 198 Valley Springs, CA 95252

6. General plan designation:

Industrial / Employment Limited (I-E-L)

7. Zoning:

The building where the Type-12 (manufacturing) Facility will be located has a zoning designation of Business Park (B-P).

8. Description of project:

The applicant requests approval of the following:

- 1. a Conditional Use Permit that will allow operation of a Type-12 Microbusiness license for grow, manufacturing, and distribution to wholesalers and retailers, and
- 2. a Development Agreement by and between the City of Rio Vista and Pinnacle Gardens, LLC.

The applicant will lease 6,325 square feet in the George building,1000 Saint Francis Way, Suite E Rio Vista, CA 94571.

9. Surrounding land uses and setting: Briefly describe the project's surroundings:

The property is primarily surrounded on by vacant land and other industrial uses. In the Northeast direction there is vacant land and Rio Vista Muffler shop. In an easterly direction there is Asta Construction equipment yard. To the south is vacant land with an approved Conditional Use Permit for an RV and Boat Storage facility. In the southwest direction is Rio Vista City Transit corporation storage yard. In the westerly direction Endive food processing plant, city of Rio Vista Police Department, Rio Vista Farms. In the Northwesterly direction T-4 Manufacturing and vacant land.

10. Other public agencies whose approval is required (e.g., permits, financing approval, or participation agreement.)

None

ENVIRONMENTAL FACTORS POTENTIALLY AFFECTED:

	environmental factors check ct" as indicated by the chec			ed by t	his project, involving at least one impact that is a "Potentially Significant		
	Aesthetics		Agriculture and Forestry Resources	\boxtimes	Air Quality		
	Biological Resources		Cultural Resources		Geology /Soils		
	Greenhouse Gas Emissions		Hazards & Hazardous Materials		Hydrology / Water Quality		
	Land Use / Planning		Mineral Resources		Noise		
	Population / Housing		Public Services		Recreation		
	Transportation/Traffic		Utilities / Service Systems		Mandatory Findings of Significance		
DETE	RMINATION: (To be comple	ted by	the Lead Agency)				
On th	e basis of this initial evalua	tion:					
prepa		roject	COULD NOT have a signific	ant ef	fect on the environment, and a NEGATIVE DECLARATION will be		
becau prepa	ise revisions in the project	posed have	project could have a significate been made by or agreed to by	nt effe the pr	ct on the environment, there will not be a significant effect in this case oject proponent. A MITIGATED NEGATIVE DECLARATION will be		
	I find that the proposed proj	ect M	AY have a significant effect on	the en	vironment, and an ENVIRONMENTAL IMPACT REPORT is required.		
envire addre	I find that the proposed project MAY have a "potentially significant impact" or "potentially significant unless mitigated" impact on the environment, but at least one effect 1) has been adequately analyzed in an earlier document pursuant to applicable legal standards, and 2) has been addressed by mitigation measures based on the earlier analysis as described on attached sheets. An ENVIRONMENTAL IMPACT REPORT is required, but it must analyze only the effects that remain to be addressed.						
been	I find that although the proposed project could have a significant effect on the environment, because all potentially significant effects (a) have been analyzed adequately in an earlier EIR or NEGATIVE DECLARATION pursuant to applicable standards, and (b) have been avoided or mitigated pursuant to that earlier EIR or NEGATIVE DECLARATION, including revisions or mitigation measures that are imposed upon the proposed project, nothing further is required.						
Signa	dure Jant	Th	- Arr		Date 8 8 2019		
Signa	ture				Date		
C1/A	LILATION OF THE UDO	AILAIT	NITAL IMPACTO.				

EVALUATION OF ENVIRONMENTAL IMPACTS:

- 1) A brief explanation is required for all answers except "No Impact" answers that are adequately supported by the information sources a lead agency cites in the parentheses following each question. A "No Impact" answer is adequately supported if the referenced information sources show that the impact simply does not apply to projects like the one involved (e.g., the project falls outside a fault rupture zone). A "No Impact" answer should be explained where it is based on project-specific factors as well as general standards (e.g., the project will not expose sensitive receptors to pollutants, based on a project-specific screening analysis).
- All answers must take account of the whole action involved, including off-site as well as on-site, cumulative as well as project-level, indirect as well as direct, and construction as well as operational impacts.
- 3) Once the lead agency has determined that a particular physical impact may occur, then the checklist answers must indicate whether the impact is potentially significant, less than significant with mitigation, or less than significant. "Potentially Significant Impact" is appropriate if there is substantial evidence that

- an effect may be significant. If there are one or more "Potentially Significant Impact" entries when the determination is made, an EIR is required.
- "Negative Declaration: Less Than Significant With Mitigation Incorporated" applies where the incorporation of mitigation measures has reduced an effect from "Potentially Significant Impact" to a "Less Than Significant Impact." The lead agency must describe the mitigation measures, and briefly explain how they reduce the effect to a less than significant level (mitigation measures from "Earlier Analyses," as described in (5) below, may be cross-referenced).
- 5) Earlier analyses may be used where, pursuant to the tiering, program EIR, or other CEQA process, an effect has been adequately analyzed in an earlier EIR or negative declaration. Section 15063(c)(3)(D). In this case, a brief discussion should identify the following:
 - a) Earlier Analysis Used. Identify and state where they are available for review.
 - , b) Impacts Adequately Addressed. Identify which effects from the above checklist were within the scope of and adequately analyzed in an earlier document pursuant to applicable legal standards, and state whether such effects were addressed by mitigation measures based on the earlier analysis.
 - c) Mitigation Measures. For effects that are "Less than Significant with Mitigation Measures Incorporated," describe the mitigation measures which were incorporated or refined from the earlier document and the extent to which they address site-specific conditions for the project.
- 6) Lead agencies are encouraged to incorporate into the checklist references to information sources for potential impacts (e.g., general plans, zoning ordinances). Reference to a previously prepared or outside document should, where appropriate, include a reference to the page or pages where the statement is substantiated.
- 7) Supporting Information Sources: A source list should be attached, and other sources used or individuals contacted should be cited in the discussion.
- 8) This is only a suggested form, and lead agencies are free to use different formats; however, lead agencies should normally address the questions from this checklist that are relevant to a project's environmental effects in whatever format is selected.
- 9) The explanation of each issue should identify:
 - a) the significance criteria or threshold, if any, used to evaluate each question; and
 - b) the mitigation measure identified, if any, to reduce the impact to less than significance

		Potentially Significant Impact	Less Than Significant with Mitigation Incorporated	Less Than Significant Impact	No Impact
I. AEST	HETICS. Would the project:				
a) Ha	ve a substantial adverse effect on a scenic vista?			П	\bowtie
	ject will not have any substantial adverse effect on a scenic vista. sting views are of industrial facilities or vacant land.	_			
tree	bstantially damage scenic resources, including, but not limited to, es, rock outcroppings, and historic buildings within a state scenic shway?				\boxtimes
	d demolition does not substantially affect scenic resources within a enic highway, the project does not affect a scenic highway.				
	bstantially degrade the existing visual character or quality of the site d its surroundings?				\boxtimes
	ject does not substantially degrade the existing visual character of and its surroundings as it will place improvements on an already ed site.				
	eate a new source of substantial light or glare which would versely affect day or nighttime views in the area?				\boxtimes
area as i	d lighting does not adversely affect day or nighttime views in the t will be down light, dark sky lighting, and minimal necessary for and way finding.				
whether effects, Evaluati Dept. of agriculturesource agencies of Fores land, inc Legacy	impacts to agricultural resources are significant environmental lead agencies may refer to the California Agricultural Land for and Site Assessment Model (1997) prepared by the California Conservation as an optional model to use in assessing impacts on are and farmland. In determining whether impacts to forest es, including timberland, are significant environmental effects, lead as may refer to information compiled by the California Department environmental effects and Fire Protection regarding the state's inventory of forest cluding the Forest and Range Assessment Project and the Forest expenses and control to the California Department environmental effects, and forest carbon measurement methodology				

provided in Forest Protocols adopted by the California Air Resources

Board. Would the project:

		Significant Impact	with Mitigation Incorporated	Less Than Significant Impact	No Impact
a)	Convert Prime Farmland, Unique Farmland, or Farmland of Statewide Importance (Farmland), as shown on the maps prepared pursuant to the Farmland Mapping and Monitoring Program of the California Resources Agency, to non-agricultural use?				
	oosed site mapped as Urban built up land by California's Department of servation Farmland Mapping and Monitoring Program(FMMP).				
b)	Conflict with existing zoning for agricultural use, or a Williamson Act contract?				\boxtimes
The	re is no Williamson Act contract in place with existing site.				
c)	Conflict with existing zoning for, or cause rezoning of, forest land (as defined in Public Resources Code section 12220(g)), timberland (as defined by Public Resources Code section 4526), or timberland zoned Timberland Production (as defined by Government Code section 51104(g))?				
Exi	sting site zoned for an Industrial Land Use, and is currently use as such.				
d) R use?	esult in the loss of forest land or conversion of forest land to non-forest				\boxtimes
The near	site is an industrial parcel that does not have a forest. No forest land is by.				
loca	twolve other changes in the existing environment which, due to their tion or nature, could result in conversion of Farmland, to non-cultural use or conversion of forest land to non-forest use?				
used	site is a industrial parcel that does not have a forest, and has not been as farm land. However, on site indoor cannabis cultivation activity is nitted.				
by tl	AIR QUALITY. Where available, the significance criteria established ne applicable air quality management or air pollution control district be relied upon to make the following determinations. Would the ect:				
a)	Conflict with or obstruct implementation of the applicable air quality plan?				\boxtimes
	ect does not conflict with or obstruct attainment of applicable air ity plan. Proposed project does not affect public health and or climate.				
b)	Violate any air quality standard or contribute substantially to an existing or projected air quality violation?				\boxtimes
	ect does not violate any existing or projected air quality standard and s set for the future				
c)	Result in a cumulatively considerable net increase of any criteria pollutant for which the project region is non-attainment under an applicable federal or state ambient air quality standard (including releasing emissions which exceed quantitative thresholds for ozone precursors)?				
	ect does not result in a considerable net increase in any criteria atant that are non-attainment.				
d)	Expose sensitive receptors to substantial pollutant concentrations?				\boxtimes
	nearest sensitive receptors are children located at an elementary school is approximately 3,000 ft away.				

		Potentially Significant Impact	Less Than Significant with Mitigation Incorporated	Less Than Significant Impact	No Impact
	Create objectionable odors affecting a substantial number of people	-	Incorporated		Impact
	There would not be significant objectionable odors produced from per that would affect substantial numbers of people in the area. There can occasional release of cannabis odor when the roll-up warehouse opened to receive or send shipments. The door would be open for a amount of time due to security concerns. Yolo-Solano Air Quality Management District does not require an air quality permit for grow or handling harvested product; nor does Sacramento Metropolitan A Quality Management District. Staff spoke to Matt Jones from Yolo-Air Quality Management District about the creation of objectionable Staff mentioned that there is one person who has objected to the can	ould be door is limited ring crops ir Solano e odors.			
	odor. Yolo-Solano Air Quality Management District does not have a concerns unless there is a substantial number of people who object to odor. The subject project is located in an industrial area, where othe businesses such as Endive create odors, and is situated more than 1, from residences. Condition Number 3 has been added to Mitigate or Mitigation reads as follows: (3) To control odor while producing car product the applicant shall have a Mechanical Engineer, whose spec air quality, annually certify that no cannabis order will be sensed ou building either on site or around the site. Negative air pressure mus with activated carbon filters on all exhaust fans to eliminate odors a prevent contaminants from escaping outside. Intake air must be filte supplied with backdraft dampers so odorous air cannot draft back on The owner has agreed to incorporate Condition Number 3 mitigation Developer shall timely satisfy and comply with all Mitigation Meass accordance with the schedule for the EIR, if any, and the MND, as applicable. No later than six (6) months after receiving its Certificat Occupancy, and any time the City receives an odor complaint from Property or surrounding areas, City staff shall be permitted to enter Property and buildings to monitor Mitigation Measure compliance. City determines in its sole discretion that the Mitigation Measures at fully mitigating the odors, the City may require that Developer, at it cost, retain the services of a third party engineering firm that special cannabis odor issues and mitigation measures to require further odo analysis. The selected firm will provide its report to the City, which shall include any recommendations needed to further mitigate any o issues. Should additional odor mitigation measures be required, Deshall submit a plan of action to the City for approval. The City may the plan and require a new plan if the City deems that the plan is ina or if the Developer's timelines to implement the approved plan of acceed thirty (30) days. Developer shall immediately i	any o an r 000-feet dor. The anabis ialty is tside the t be used ad/or red and atside. a. ares in the the If the re not s sole izes in r report dor veloper reject dequate etion I ailure to			
	BIOLOGICAL RESOURCES: Id the project:				
a) 1	Have a substantial adverse effect, either directly or through habitat modifications, on any species identified as a candidate, sensitive, or special status species in local or regional plans, policies, or regulations, or by the California Department of Fish and Game or U.S. Fish and Wildlife Service? The property consists of Tujunga fine sand.				

There are no known species identified as a candidate, sensitive, or special

status. The site is a paved and landscaped industrial property.

		Potentially Significant Impact	Less Than Significant with Mitigation Incorporated	t Less Than Significant Impact	No Impact
b)	Have a substantial adverse effect on any riparian habitat or other sensitive natural community identified in local or regional plans, policies, regulations or by the California Department of Fish and Game or US Fish and Wildlife Service?				
	known riparian habitat or other sensitive natural community been erved.				
c)	Have a substantial adverse effect on federally protected wetlands as defined by Section 404 of the Clean Water Act (including, but not limited to, marsh, vernal pool, coastal, etc.) through direct removal, filling, hydrological interruption, or other means? The property consists of Tujunga fine sand.				
	vernal pools on site. No sensitive plant or wildlife species will be acted by this project. The property consists of Tujunga fine sand.				
d)	Interfere substantially with the movement of any native resident or migratory fish or wildlife species or with established native resident or migratory wildlife corridors, or impede the use of native wildlife nursery sites?				
	migratory fish or wildlife species observed by biological report. No itive plant or wildlife species will be impacted by this project.				
e)	Conflict with any local policies or ordinances protecting biological resources, such as a tree preservation policy or ordinance?				\boxtimes
biol	ect does not conflict with any local policies or ordinances protecting ogical resources. No sensitive plant, tree or wildlife species will be acted by this project.				
f)	Conflict with the provisions of an adopted Habitat Conservation Plan, Natural Community Conservation Plan, or other approved local, regional, or state habitat conservation plan?				\boxtimes
state	ect does not conflict with the provisions of approved local, regional, or a habitat conservation plan. No sensitive plant or wildlife species will be acted by this project.				

		Potentially Significant Impact	Less Than Significant with Mitigation Incorporated	t Less Than Significan Impact	t No Impact
<u>V.</u>	CULTURAL RESOURCES. Would the project:				
a)	Cause a substantial adverse change in the significance of a historical resource as defined in § 15064.5?				\boxtimes
No	historical resources reported on property.				
a)	Cause a substantial adverse change in the significance of an archaeological resource pursuant to § 15064.5?				
stop Dev Bry Non Son 150	archaeological resources reported on property. Mitigation: If historical ources are found on the property during construction the contractor shall be work and immediately contact the City of Rio Vista Community velopment Director or his/her designee at (707) 374-6451; and ran Much, Coordinator rethwest Information Center toma State University of Professional Center Drive, Suite Ennert Park, CA 94928 Office (707) 588-8455 Cell (707) 332-1117 No Fax nwic@sonoma.edu www.sonoma.edu/nwic	WI ,			
b)	Directly or indirectly destroy a unique paleontological resource or site or unique geologic feature?				\boxtimes
pale con	paleontological resource reported on property. Mitigation: If contological resources are found on the property during construction the tractor shall stop work and immediately contact the City of Rio Vista nmunity Development Director or his/her designee at (707) 374-6451;				
Nor Son 150 Rol Offi Cell No nwi	an Much, Coordinator thwest Information Center oma State University Professional Center Drive, Suite E mert Park, CA 94928 ice (707) 588-8455 I (707) 332-1117 Fax c@sonoma.edu/nwic				
c)	Disturb any human remains, including those interred outside of formal cemeteries?				\boxtimes
City (70%) the Nati 705 noti dece the site	dition of Approval: If human remains are found on the property during struction the contractor shall stop work and immediately contact the of Rio Vista Community Development Director or his/her designee at 7) 374-6451; and Solano County Coroner's Office at (707) 784-7500. If coroner determines the site is not a crime scene and that the discovery is ive American human remains (pursuant to subdivision (c) of Section 0.5 of the Health and Safety Code), property owner shall immediately fy those persons it believes to be most likely descended from the eased Native American. The descendants may, with the permission of owner of the land, or his or her authorized representative, inspect the of the discovery of the Native American human remains and may ommend to the owner or the person responsible for the excavation work ans for treatment or disposition, with appropriate dignity, of the human				

		Significant Impact	with Mitigation Incorporated	Less Than Significant Impact	No Impac
the	mains and any associated grave goods. The descendants shall complete cir inspection and make recommendations or preferences for treatment thin 48 hours of being granted access to the site.				
en or ren act thi rec mu	on the discovery of Native American remains, the landowner shall sure that the immediate vicinity, according to generally accepted cultural archaeological standards or practices, where the Native American human mains are located, is not damaged or disturbed by further development ivity until the landowner has discussed and conferred, as prescribed in a section, with the most likely descendants regarding their commendations, if applicable, taking into account the possibility of altiple human remains. The landowner shall discuss and confer with the scendants all reasonable options regarding the descendants' preferences treatment.				
(1)	The descendants' preferences for treatment may include the following:				
	The nondestructive removal and analysis of human remains and items ociated with Native American human remains.				
	Preservation of Native American human remains and associated items place.				
	Relinquishment of Native American human remains and associated ms to the descendants for treatment.				
(D	Other culturally appropriate treatment.			,	
VI	. GEOLOGY AND SOILS. Would the project:				
	Expose people or structures to potential substantial adverse effects, luding the risk of loss, injury, or death involving:				\boxtimes
Ale	Rupture of a known earthquake fault, as delineated on the most recent quist-Priolo Earthquake Fault Zoning Map issued by the State Geologist the area or based on other substantial evidence of a known fault? Refer Division of Mines and Geology Special Publication 42.				
Al	quist- Priolo Fault Zones have not been prepared for Rio Vista.				
ii)	Strong seismic ground shaking?				\boxtimes
	e City of Rio Vista does not have strong seismic ground shaking reports ated to site.				
iii)	Seismic-related ground failure, including liquefaction? iii)				\boxtimes
No	seismic ground failure related to site has been identified.		,		
iv)	Landslides?				\boxtimes
	reported incident of landslide on property, the property is relatively flat h no hills or cliffs nearby.				
0)	Result in substantial soil erosion or the loss of topsoil?				\boxtimes
No	reports of soil erosion observed on site.				
1)	Be located on a geologic unit or soil that is unstable, or that would become unstable as a result of the project, and potentially result in on- or off-site landslide, lateral spreading, subsidence, liquefaction or collapse?				

No unstable soil observed on the relatively flat site. Property has been observed to contain Tujunga fine sand.

		Potentially Significant Impact	Less Than Significant with Mitigation Incorporated	Less Than Significant Impact	No Impact
e)	Be located on expansive soil, as defined in Table 18-1-B of the Uniform Building Code (1994), creating substantial risks to life or property?				\boxtimes
	o expansive soil observed on site. According to the Natural Resource onservation, the property consists of Tujunga fine sand.				
f)	Have soils incapable of adequately supporting the use of septic tanks or alternative waste water disposal systems where sewers are not available for the disposal of waste water?				
	roperty will is supplied with city water and sewer. A city sanitary sewer vstem is available for use and connection is required by Municipal Code.				
<u>V</u>	II. GREENHOUSE GAS EMISSIONS. Would the project:				
a)	Generate greenhouse gas emissions, either directly or indirectly, that may have a significant impact on the environment?				\boxtimes
	the storage of recreational vehicles or boats will not directly or indirectly ave a significant impact on the environment.				
b)	Conflict with an applicable plan, policy or regulation adopted for the purpose of reducing the emissions of greenhouse gases?				\boxtimes
ha	the storage of recreational vehicles or boats will not directly or indirectly ave a significant impact on General Plan, policy or regulation adopted by e city for the purpose of reducing the emissions of greenhouse gases.				
V	III. HAZARDS AND HAZARDOUS MATERIALS. Would the project:				
a)	Create a significant hazard to the public or the environment through the routine transport, use, or disposal of hazardous materials?				\boxtimes
	o proposed handling of hazardous materials in project to create a gnificant hazard to the public or the environment.				
b)	Create a significant hazard to the public or the environment through reasonably foreseeable upset and accident conditions involving the release of hazardous materials into the environment?				\boxtimes
	o significant hazardous materials are proposed for use on site that would oduce damage to the environment if an accident were to occur.				
c)	Emit hazardous emissions or handle hazardous or acutely hazardous materials, substances, or waste within one-quarter mile of an existing or proposed school?				\boxtimes
Tl	ne closest school to the proposed project is approximately 3,000-ft away.				
d)	Be located on a site which is included on a list of hazardous materials sites compiled pursuant to Government Code Section 65962.5 and, as a result, would it create a significant hazard to the public or the environment?				
	o significant hazardous materials are proposed for use on site that would oduce a significant hazard to the public or to the environment.				

		Potentially Significant Impact	Less Than Significant with Mitigation Incorporated	Less Than Significant Impact	No Impact
e)	For a project located within an airport land use plan or, where such a plan has not been adopted, within two miles of a public airport or public use airport, would the project result in a safety hazard for people residing or working in the project area?				
are sign	the proposed project shall be less than 35 feet in height. No electronics proposed that would interfere with avionics. Proposed project is not a ificant source of light or glare that would visually interfere with tors' vision.				
f)	For a project within the vicinity of a private airstrip, would the project result in a safety hazard for people residing or working in the project area?				\boxtimes
wor elec proj	The proposed project will not pose a hazard for people residing or king in the area. The project shall be less than 35 feet in height. No tronics are proposed that would interfere with avionics. Proposed ect is not a significant source of light or glare that would visually refere with aviators' vision.				
g)	Impair implementation of or physically interfere with an adopted emergency response plan or emergency evacuation plan?				\boxtimes
have	storage of recreational vehicles or boats will not directly or indirectly e a significant impact on emergency response or the emergency cuation plan.				
h)	Expose people or structures to a significant risk of loss, injury or death involving wildland fires, including where wildlands are adjacent to urbanized areas or where residences are intermixed with wildlands?				\boxtimes
sign	site will be paved. Ten percent of the site will have landscaping. No ificant risk to people of loss, injury or death involving wildland fires or ificant exposure of any structure has been identified.				
IX.	HYDROLOGY AND WATER QUALITY. Would the project:				
a)	Violate any water quality standards or waste discharge requirements?				\boxtimes
Proj	ect does not violate any water quality standards or waste requirements.				
b)	Substantially deplete groundwater supplies or interfere substantially with groundwater recharge such that there would be a net deficit in aquifer volume or a lowering of the local groundwater table level (e.g., the production rate of pre-existing nearby wells would drop to a level which would not support existing land uses or planned uses for which permits have been granted)?				
fron oil a The Prac The shal	etention pond allows water to soak into the soil from rainwater runoff in non-permeable areas on site. The detention basin captures sediment, and grease, and other pollutants prior to discharge into the storm drain. storm water management plan shall employ Best Management tices to maintain the site's pre-development runoff rates and volumes. performance of the detention basin and other on-site improvements I be to mimic the site's predevelopment hydrology by using design iniques that infiltrate, filter, store, evaporate, and detain runoff.				
c)	Substantially alter the existing drainage pattern of the site or area, including through the alteration of the course of a stream or river, in a manner which would result in substantial erosion or siltation on- or off-site?				
	ace water that is not absorbed on site shall flow to a retention pond and scaping.				

		Potentially Significant Impact	Less Than Significant with Mitigation Incorporated	Less Than Significant Impact	No Impact
d)	Substantially alter the existing drainage pattern of the site or area, including through the alteration of the course of a stream or river, or substantially increase the rate or amount of surface runoff in a manner which would result in flooding on- or off-site?				
dete	substantial drainage pattern has been identified. The performance of the ention basin and other on-site improvements shall be to mimic the site's development hydrology by using design techniques that infiltrate, filter, e, evaporate, and detain runoff.				
e)	Create or contribute runoff water which would exceed the capacity of existing or planned stormwater drainage systems or provide substantial additional sources of polluted				\boxtimes
func	business does not produce any runoff. All water related business stions are performed inside, water usage is minimal, primarily for ning equipment.				
f) O	therwise substantially degrade water quality?				\boxtimes
f)	Place housing within a 100-year flood hazard area as mapped on a federal Flood Hazard Boundary or Flood Insurance Rate Map or other flood hazard delineation map?				\boxtimes
	property is not situated within a 100-year FEMA flood zone. Proposed perty is not within a FEMA 100-year flood plain.				
g)	Place within a 100-year flood hazard area structures which would impede or redirect flood flows?				\boxtimes
The	property is not situated within a 100-year FEMA flood zone.				
h)	Expose people or structures to a significant risk of loss, injury or death involving flooding, including flooding as a result of the failure of a levee or dam?				\boxtimes
	The site is situated outside of the 100-year flood plain.				
i)	Inundation by seiche, tsunami, or mudflow?				\boxtimes
	dation by seiche, tsunami, or mudflow would not be an issue given the elevation and distance to the Sacramento River.				_
<u>X. L</u>	AND USE AND PLANNING. Would the project:				
a)	Physically divide an established community?			. \square	\bowtie
The	proposed project will not physically divide the community		_		<u></u>

b) Conflict with any applicable land use plan, policy, or regulation of an agency with jurisdiction over the project (including, but not limited to the general plan, specific plan, local coastal program, or zoning ordinance) adopted for the purpose of avoiding or mitigating an environmental effect?			
The proposed project does not conflict with any applicable land use plan, policy, or regulation of an agency with jurisdiction over the project (including, but not limited to the general plan, specific plan, local coastal program, or zoning ordinance) adopted for the purpose of avoiding or mitigating an environmental effect		,	

c)	Conflict with any applicable habitat conservation plan or natural community conservation plan?			\boxtimes
	proposed project does not conflict with any applicable habitat servation plan or natural community conservation plan			
<u>XI.</u>	MINERAL RESOURCES. Would the project:			
	desult in the loss of availability of a known mineral resource that would of value to the region and the residents of the state?		, v	\boxtimes
	known mineral resource that would be of value to the region and the dents of the state have been identified.			
reco	tesult in the loss of availability of a locally-important mineral resource overy site delineated on a local general plan, specific plan or other land plan?			
deli	loss of availability of a locally-important mineral resource recovery site neated on a local general plan, specific plan or other land use plan have a identified.			
XII.	NOISE Would the project result in:			
stan	xposure of persons to or generation of noise levels in excess of dards established in the local general plan or noise ordinance, or licable standards of other agencies?			\boxtimes
	All production supporting the proposed cannabis business would be ducted indoors.			
	exposure of persons to or generation of excessive groundborne vibration roundborne noise levels?			\boxtimes
or g	exposure of persons to or generation of excessive groundborne vibration roundborne noise level is associated with retail sales or growing of nabis.			
	substantial permanent increase in ambient noise levels in the project nity above levels existing without the project?			\boxtimes
No				
	substantial temporary or periodic increase in ambient noise levels in project vicinity above levels existing without the project?			\boxtimes
No				
plan use	or a project located within an airport land use plan or, where such a has not been adopted, within two miles of a public airport or public airport, would the project expose people residing or working in the ect area to excessive noise levels?			
No				
	or a project within the vicinity of a private airstrip, would the project ose people residing or working in the project area to excessive noise ls?			
No				

XIII. POPULATION AND HOUSING. Would the project:				
a) Induce substantial population growth in an area, either directly (for example, by proposing new homes and businesses) or indirectly (for example, through extension of roads or other infrastructure)?				\boxtimes
No				
b) Displace substantial numbers of existing housing, necessitating the construction of replacement housing elsewhere?				\boxtimes
No				
c) Displace substantial numbers of people, necessitating the construction of replacement housing elsewhere?				\boxtimes
No				
XIV. PUBLIC SERVICES.				
a) Would the project result in substantial adverse physical impacts associated with the provision of new or physically altered governmental facilities, need for new or physically altered governmental facilities, the construction of which could cause significant environmental impacts, in order to maintain acceptable service ratios, response times or other performance objectives for any of the public services:				
Fire protection?				\boxtimes
Police protection?				
Schools?				\boxtimes
Parks?	\Box	\Box	$\overline{\sqcap}$	\boxtimes
Other public facilities?				\boxtimes
XV. RECREATION.				190000000
Would the project increase the use of existing neighborhood and regional parks or other recreational facilities such that substantial physical deterioration of the facility would occur or be accelerated?				
No				
Does the project include recreational facilities or require the construction or expansion of recreational facilities which might have an adverse physical effect on the environment?				
No				

XVI. TRANSPORTATION/TRAFFIC. Would the project:		
a) Conflict with an applicable plan, ordinance or policy establishing measures of effectiveness for the performance of the circulation system, taking into account all modes of transportation including mass transit and non-motorized travel and relevant components of the circulation system, including but not limited to intersections, streets, highways and freeways, pedestrian and bicycle paths, and mass transit?		
No		
b) Conflict with an applicable congestion management program, including, but not limited to level of service standards and travel demand measures, or other standards established by the county congestion management agency for designated roads or highways?		
No		
c) Result in a change in air traffic patterns, including either an increase in traffic levels or a change in location that results in substantial safety risks?		\boxtimes
No		
d) Substantially increase hazards due to a design feature (e.g., sharp curves or dangerous intersections) or incompatible uses (e.g., farm equipment)?		\boxtimes
No		
e) Result in inadequate emergency access?		\boxtimes
No	,	
f) Conflict with adopted policies, plans, or programs regarding public transit, bicycle, or pedestrian facilities, or otherwise decrease the performance or safety of such facilities?		
No		

XVII. TRIBAL CULTURAL RESOURCES Would the project cause a substantial adverse change in the significance of a tribal cultural resource, defined in Public Resources Code section 21074 as either a site, feature, place, cultural landscape that is geographically defined in terms of the size and scope of the landscape, sacred place, or object with cultural value to a California Native American tribe, and that is:			
a) Listed or eligible for listing in the California Register of Historical Resources, or in a local register of historical resources as defined in Public Resources Code section 5020.1(k),			
The subject property is not listed or eligible for listing in the California Register of Historical Resources, or in a local register of historical resources as defined in Public Resources Code section 5020. 1(k). The subject property is not associated with events that have made a significant contribution to the broad patterns of California's history and cultural heritage. The subject property is not associated with the lives of persons important in our past. The subject site does not have distinctive characteristics of a type, period, region, or method of construction, or represents the work of an important creative individual, or possesses high artistic values. The site is unlikely to yield information important in prehistory or history		,	
b) A resource determined by the lead agency, in its discretion and supported by substantial evidence, to be significant pursuant to criteria set forth in subdivision (c) of Public Resources Code Section 5024.1. In applying the criteria set forth in subdivision (c) of Public Resources Code Section 5024.1, the lead agency shall consider the significance of the resource to a California Native American tribe.			
No significant California Native American tribal resources were identified on the subject property.			
XVIII. UTILITIES AND SERVICE SYSTEMS. Would the project:			
a) Exceed wastewater treatment requirements of the applicable Regional Water Quality Control Board?			
No			
b) Require or result in the construction of new water or wastewater treatment facilities or expansion of existing facilities, the construction of which could cause significant environmental effects?			
No			
c) Require or result in the construction of new storm water drainage facilities or expansion of existing facilities, the construction of which could cause significant environmental effects?			
No			
d) Have sufficient water supplies available to serve the project from existing entitlements and resources, or are new or expanded entitlements needed?			
Yes			
e) Result in a determination by the wastewater treatment provider which serves or may serve the project that it has adequate capacity to serve the project's projected demand in addition to the provider's existing commitments?			
Yes			
f) Be served by a landfill with sufficient permitted capacity to accommodate the project's solid waste disposal needs?			\boxtimes
Yes			
g) Comply with federal, state, and local statutes and regulations related to			\boxtimes

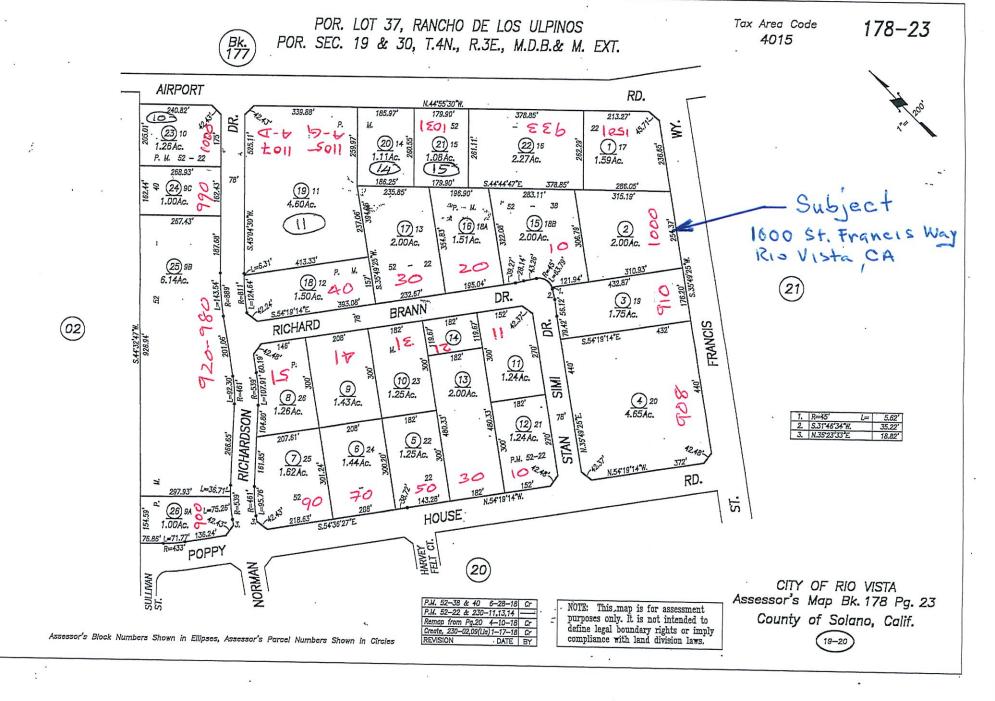
solid waste?

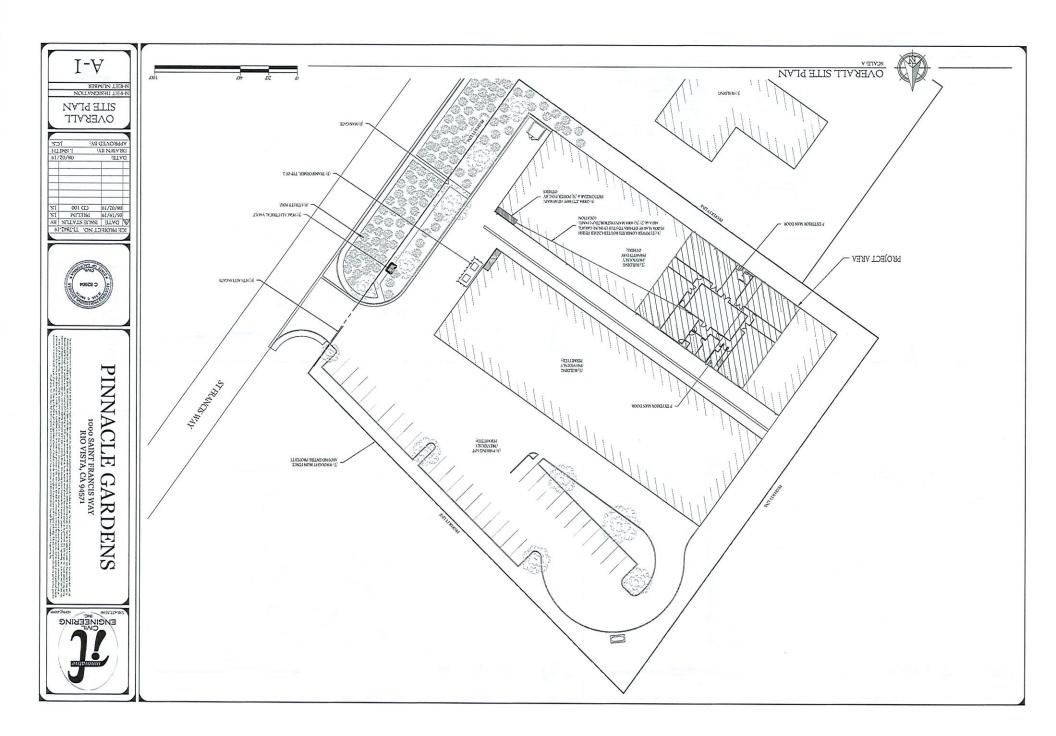
Yes, the proposed facility will comply with federal, state, and local statutes and regulations related to solid waste.

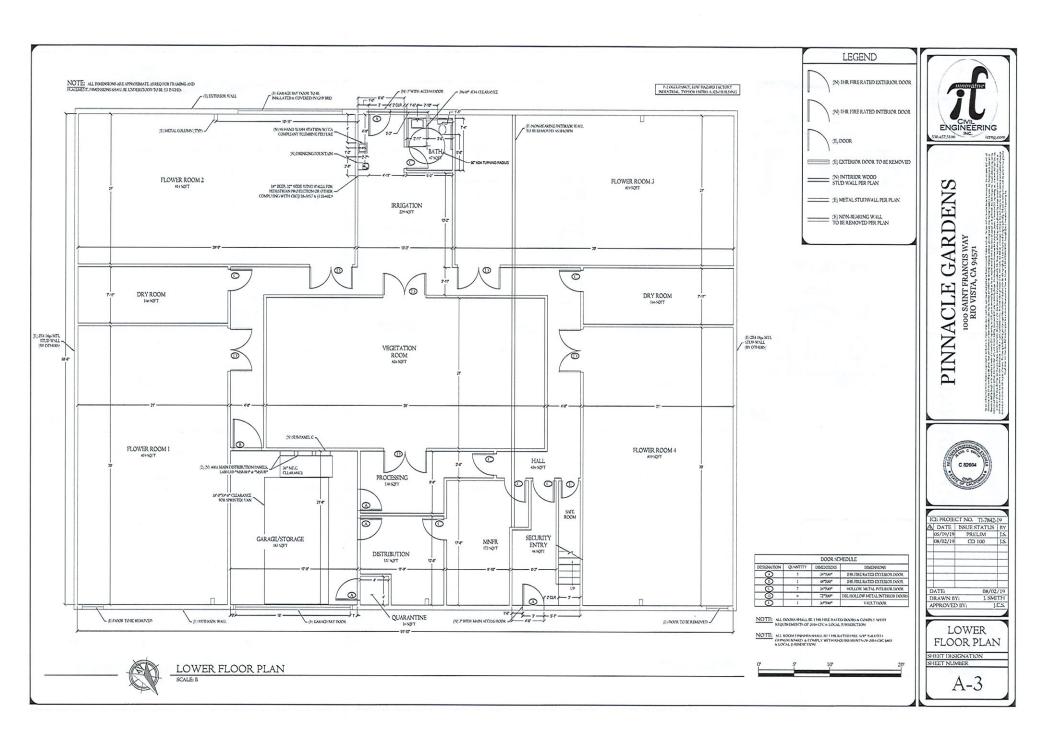
XVIV. MANDATORY FINDINGS OF SIGNIFICANCE.					
a) Does the project have the potential to degrade the quality of the environment, substantially reduce the habitat of a fish or wildlife species, cause a fish or wildlife population to drop below self-sustaining levels, threaten to eliminate a plant or animal community, reduce the number or restrict the range of a rare or endangered plant or animal or eliminate important examples of the major periods of California history or prehistory					
The project as propose does not have the potential to degrade the quality of the environment, substantially reduce the habitat of a fish or wildlife species cause a fish or wildlife population to drop below self-sustaining levels, threaten to eliminate a plant or animal community, reduce the number or restrict the range of a rare or endangered plant or animal or eliminate important examples of the major periods of California history or prehistory.					
c) Does the project have impacts that are individually limited, but cumulatively considerable? ("Cumulatively considerable" means that the incremental effects of a project are considerable when viewed in connection with the effects of past projects, the effects of other current projects, and the effects of probable future projects)?	7				
No cumulative impacts past, present, of future have been identified by staff.					
c) Does the project have environmental effects which will cause substantial adverse effects on human beings, either directly or indirectly?				\boxtimes	
No substantial environmental effects on human beings, either directly or indirectly have been identified.					

Exhibits:

- 1. Parcel Map
- 2. Floor plan









NOTICE OF PUBLIC HEARING ON SEPTEMBER 11, 2019 AND NOTICE OF INTENT TO ADOPT A MITIGATED NEGATIVE DECLARATION

PUBLIC NOTICE IS HEREBY GIVEN that the Planning Commission of the City of Rio Vista will consider the following Applications at its Regular Meeting on September 11 2019, at 6:00 p.m., in the City Hall Council Chambers, 1 Main Street, Rio Vista, CA:

Project title: Pinnacle Gardens, LLC Lead agency name and address: City of Rio Vista 1 Main Street Rio Vista, CA 94571

Contact person and phone number: Lamont Thompson (707) 374-6451 Ex. 1111 Project location: 1000 Saint Francis Way, Suite E, Rio Vista, CA 94571

Project sponsor's name and address: Laz Delgado

39 California Street, Suite 198 Valley Springs, CA 95252

General plan designation: Industrial / Employment Limited (I-E-L)

Zoning: The building where the Type-12 (microbusiness) Facility will be located has a zoning designation of Business Park (B-P).

Description of project: The applicant requests approval of a Conditional Use Permit that will allow operation of a Type-12 microbusiness for cultivation of cannabis, manufacturing, and distribution and wholesale distribution to other licensed Cannabis distributers i.e. wholesalers and retailers. The applicant will lease 6,325 square feet in the George Building 1000 St. Francis Way Suite E Rio Vista CA 94571.

An Initial Study was undertaken by the City of Rio Vista, as Lead Agency, in accordance with the California Environmental Quality Act Guidelines. The Initial Study was conducted to determine whether the proposed project might have a significant effect on the environment. On the basis of the Initial Study, the Lead Agency's Staff has concluded that the project might have a significant effect on the environment and has therefore prepared a Mitigated Negative Declaration. The Initial Study reflects the independent judgement of the Lead Agency.

Copies of the Initial Study and Mitigated Negative Declaration are on file and are available for public review at the Lead Agency's office, located at 1 Main Street Rio Vista, CA 94571.

A 30-day Review period for the Initial Study and Mitigated Negative Declaration will com-

mence on August 10, 2018 and conclude on September 11, 2019.

1. Pinnacle Gardens, LLC 1000 Saint Francis Way Suite e, Rio Vista, CA 94571 requests approval of a Conditional Use Permit (CUP) to operate a Type-12 licensed cannabis facility for non-volatile extraction, manufacturing, and wholesale distribution; and requests the Planning Commission make a recommendation to the City Council to approve a Development Agreement by and between the City of Rio Vista and Pinnacle Gardens, LLC. for a Type-12 license.

Adoption of staff's proposed Mitigated Negative Declaration for the proposed Conditional Use Permit, and Development Agreement.

Comments on the Initial Study/Mitigated Negative Declaration can be mailed to the City of Rio Vista Planning Department, 1 Main Street, Rio Vista, CA 94571, or oral comments can be given at the Planning Commission public hearing.

ALL INTERESTED PERSONS are hereby invited to attend this Public Hearing to present written information, express opinions or otherwise present evidence in the above matters. If you wish to legally challenge any action taken by the City on the above matter, you may be limited to raising only those issues you or someone else at the Public Hearing described in this notice, or in written correspondence delivered to the City prior to or at the Public Hearing. If you require accommodation to participate in a Public Hearing, please contact the City Clerk's office at (707) 374-6451 ext. 1102. All Agenda materials are available for review at City Hall the Monday before the Public Hearing.

FURTHER INFORMATION on this item may be obtained by contacting Lamont Thompson, Planning Manager at (707) 374-6448 ext. 1111, or at (707) 731-9638. Submitted for publication by Lamont Thompson, Planning Manager DR# 00031801

Published: August 10, 2019