# INITIAL STUDY 13131 LOS ANGELES STREET INDUSTRIAL PROJECT

# August 2019

# **Lead Agency:**



City of Irwindale 5050 North Irwindale Avenue Irwindale, California 91706

# Prepared by:





# INITIAL STUDY 13131 LOS ANGELES STREET INDUSTRIAL PROJECT

**Lead Agency:** City of Irwindale (City)

**Project Proponent:** Duke Realty

**Project Location:** 13131 Los Angeles Street, Irwindale, California

Adjacent to the Project site are commercial and industrial buildings (City of Baldwin Park) to the east, the San Gabriel River Freeway (I-605) to the north, an industrial building to the west, and a quarry to the south.

### **Project Description:**

The Project involves the demolition of the existing on-site buildings and structures for the construction of a stand-alone concrete tilt-up building (±528,710 square feet) located at 13131 Los Angeles Street (APN: 8353-020-007). The 24.88-acre property is currently occupied with multiple buildings. The land is zoned M-2 (Heavy Manufacturing), designated "Industrial/Business Park" by the City's General Plan, and subject to the Irwindale Commercial & Industrial Design Guidelines. The Project Proponent is pursuing the Project on a speculative basis, meaning that the proposed building's future tenants are not yet identified. The Project will require the following approval from the City:

Site Plan and Design Review Permit (DA) to address the site configuration, design, location, and impact of the proposed use and the compliance of the Project with the established Zoning Code standards and the "City of Irwindale Commercial and Industrial Design Guidelines."

Public Review Period: August 15, 2019 to September 13, 2019

THIS PAGE INTENTIONALLY LEFT BLANK

# CONTENTS

Draft Initial St	udy – 13131 Los Angeles Street Project	1
SECTION 1.0	Background	1-1
1.1	Summary	1-1
1.2	Introduction	1-1
1.3	Surrounding Land Uses/Environmental Setting	1-1
SECTION 2.0	Project Description	2-1
2.1	Project Background	2-1
2.2	Project Objectives	2-1
2.3	Project Characteristics	2-1
2.4	Project Timing	2-1
2.5	Regulatory Requirements, Permits, and Approvals	2-4
2.6	Consultation With California Native American Tribe(s)	2-4
SECTION 3.0	Environmental Factors Potentially Affected and Determination	3-1
3.1	Environmental Factors Potentially Affected	3-1
SECTION 4.0	Environmental Checklist and Discussion	4-1
4.1	Aesthetics	4-1
4.2	Agriculture and Forestry Resources	4-3
4.3	Air Quality	4-5
4.4	Biological Resources	4-7
4.5	Cultural Resources	4-12
4.6	Energy	4-14
4.7	Geology and Soils	4-15
4.8	Greenhouse Gas Emissions	4-19
4.9	Hazards and Hazardous Materials	4-20
4.10	Hydrology and Water Quality	4-23
4.11	Land Use and Planning	4-26
4.12	Mineral Resources	4-27
4.13	Noise	4-28
4.14	Population and Housing	4-30
4.15	Public Services	4-31
4.16	Recreation	4-33
4.17	Transportation	4-33
4.18	Tribal Cultural Resources	4-35
4.19	Utilities and Service Systems	4-37

i

4.20	Wildfire	4-40
4.21	Mandatory Findings of Significance	4-42
SECTION 5.0	List of Preparers	5-1
5.1	City of Irwindale	5-1
5.2	ECORP Consulting, Inc.	5-1
5.3	KOA Corporation	5-1
SECTION 6.0	Bibliography	6-1
LIST OF FIGUR	<u>ES</u>	
Figure 1. Regio	nal Location	1-3
	t Location	
Figure 3. Site Pl	an	2-2
Figure 4. Buildi	ng Elevations	2-3

### **ACRONYMS AND ABBREVIATIONS**

ssembly Bill

APE Area of Potential Effect

AQMP Air Quality Management Plan BMPs Best Management Practices

CalEEMod California Emissions Estimator Model

CAL FIRE California Department of Forestry and Fire Protection

Caltrans California Department of Transportation

CARB California Air Resources Board

CDFW California Department of Fish and Wildlife

CEQA California Environmental Quality Act

CH<sub>4</sub> Methane

City City of Irwindale
CO Carbon Monoxide
CO<sub>2</sub> Carbon Dioxide

CO<sub>2</sub>e Carbon Dioxide Equivalent

CO Plan Federal Attainment Plan for Carbon Monoxide

CRHR California Register of Historic Places

CWA California Water Act

DOC California Department of Conservation
DTSC Department of Toxic Substances Control

EIC Eastern Information Center
EIR Environmental Impact Report

#### **ACRONYMS AND ABBREVIATIONS**

EPA Environmental Protection Agency
FEIR Final Environmental Impact Report

FEMA Federal Emergency Management Agency

FIRM Flood Insurance Rate Map

General Plan City of Irwindale General Plan (2008)

GHGs Greenhouse Gases

LSTs Localized Significance Thresholds

MBTA Migratory Bird Treaty Act
MLD Most Likely Descendent
MMT Million Metric Tons

MND Mitigated Negative Declaration

MSHCP Multiple Species Habitat Conservation Plan

msl Mean sea level

MTCO₂eq Metric Tons of Carbon Dioxide Equivalent NAHC Native American Heritage Commission

ND Negative Declaration

NPDES National Pollutant Discharge Elimination System

N<sub>2</sub>O Nitrous Oxide NO<sub>x</sub> Nitrogen Oxides

NRCS Natural Resources Conservation Service
NRHP National Register of Historic Places

OHV Off-Highway Vehicle

OPR California Office of Planning and Research

PM<sub>10</sub> and PM<sub>2.5</sub> Particulate Matter Q Zones Quarry zones

RCPG Regional Comprehensive Plan and Guide RCRA Resource Conservation and Recovery Act

ROG Reactive Organic Gases

RTP Regional Transportation Plan

RWQCB Regional Water Quality Control Board
USACE United States Army Corps of Engineers

SCAG Southern California Association of Governments SCAQMD South Coast Air Quality Management District

SCS Sustainable Communities Strategy

SIP State Implementation Plan

SMARA Surface Mining and Reclamation Act

SP Service Population
SoCAB South Coast Air Basin

SR State Route

SRA Sensitive Receptor Area

# **ACRONYMS AND ABBREVIATIONS**

SWPPP Storm Water Pollution Prevention Plan SWRCB State Water Resources Control Board

USFWS U.S. Fish and Wildlife Service

### SECTION 1.0 BACKGROUND

### 1.1 Summary

**Project Title:** 13131 Los Angeles Street Industrial Project

**Lead Agency Name and Address:** City of Irwindale, 5050 North Irwindale Avenue

Irwindale, CA 91706

Contact Person and Phone Number: Marilyn Simpson, Community Development Manager

(626) 430-2209

**Project Location:** 13131 Los Angeles Street

The Project is located east of the San Gabriel River and Interstate 605 in the western portion of the City of Irwindale

(Figure 1. Regional Location).

**General Plan Designation:** Industrial/Business Park

**Zoning:** M-2 (Heavy Manufacturing)

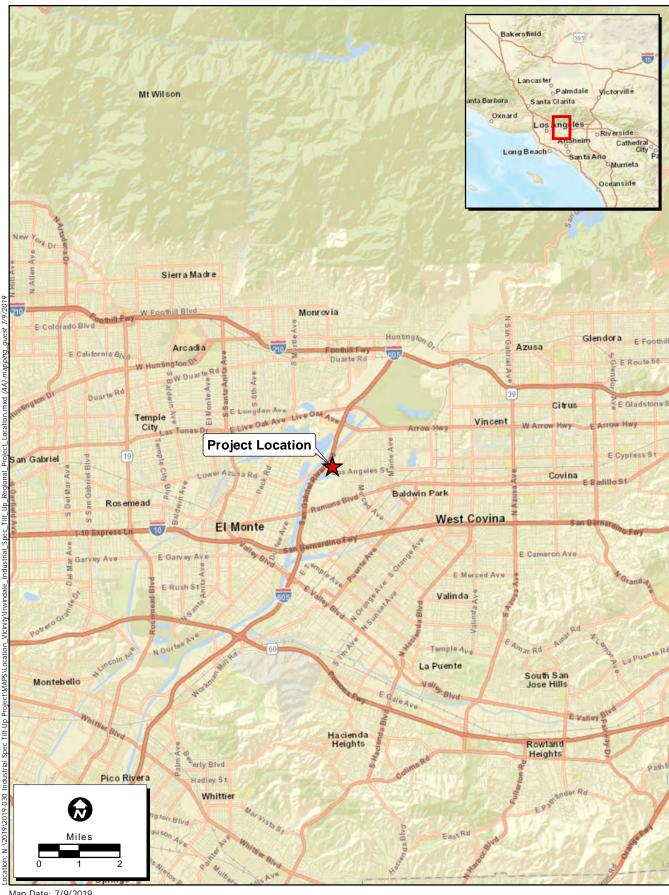
#### 1.2 Introduction

The City of Irwindale is the Lead Agency for this Initial Study. The Initial Study has been prepared to identify and assess the anticipated environmental impacts of the 13131 Los Angeles Street Industrial Project. This document has been prepared to satisfy the California Environmental Quality Act (CEQA) (Pub. Res. Code, Section 21000 *et seq.*) and State CEQA Guidelines (14 CCR 15000 *et seq.*). CEQA requires that all state and local government agencies consider the environmental consequences of Projects over which they have discretionary authority before acting on those Projects. A CEQA Initial Study is generally used to determine which CEQA document is appropriate for a Project (Negative Declaration [ND], Mitigated Negative Declaration [MND], or Environmental Impact Report [EIR]).

## 1.3 Surrounding Land Uses/Environmental Setting

Surrounding the Project site are commercial and industrial buildings (City of Baldwin Park) to the east, Rivergrade Road and the San Gabriel River Freeway (I-605) to the north, an industrial building (SCE Material Supply, Irwindale Distribution Center) to the west, Los Angeles Street and a gravel quarry (Vulcan Durbin Materials Plant) to the south (Figure 2. Project Location).

Until recently, the approximate 24.9-acre Proposed Project site has been the location of a former hollow core concrete manufacturing business. The site has largely been cleared of facilities associated with this former use, with the exception of two small buildings (an office and weld shop), vehicle bay, three trailers, gravel bins, a batch plant, concrete basting beds, and several plywood sheds. The vacant site is largely unpaved and has been highly disturbed through decades of industrial manufacturing and heavy truck usage.



Map Date: 7/9/2019

Service Layer Credits: Sources: Esri, HERE, Garmin, USGS, Intermap, INCREMENT P, NRCan, Esri Japan, METI, Esri China (Hong Kong), Esri Korea, Esri (Thailand), NGCC, © OpenStreetMap contributors, and the GIS User Community



Figure 1. Regional Project Location



Map Date: 7/9/2019 Base Source: NAIP 2018



THIS PAGE INTENTIONALLY LEFT BLANK

### SECTION 2.0 PROJECT DESCRIPTION

### 2.1 Project Background

The Project site was previously occupied by a pre-cast concrete manufacturing and distribution business from 1967 until 2017. This use took advantage of nearby sand and gravel quarries for source material and convenient access to the San Gabriel Freeway (I-605) for heavy duty truck trips.

The current Project proponent, Duke Realty, approached the City in 2018 with plans for a ±528,710 square foot speculative concrete tilt-up building on the site.

## 2.2 Project Objectives

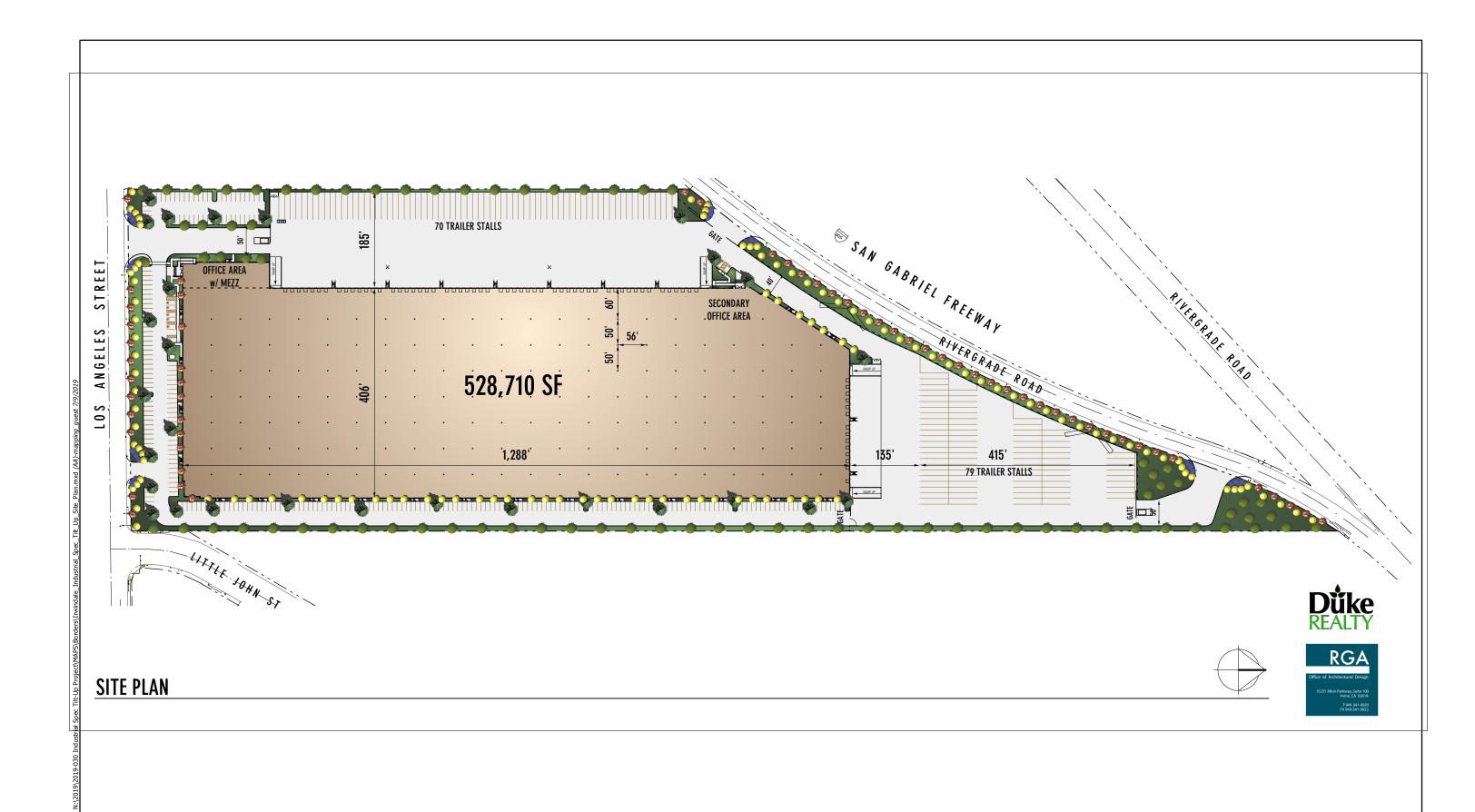
- To locate an industrial/warehouse building on a site that is accessible to regional markets and consistent with the existing General Plan and zoning.
- To develop an industrial/warehouse project that is compatible with surrounding uses and conforms with established City Commercial and Industrial Design Guidelines.

### 2.3 Project Characteristics

The Proposed Project involves the demolition of the existing on-site buildings (two small office buildings) and structures for the construction of a ±528,710 square feet stand-alone concrete tilt-up building located at 13131 Los Angeles Street (APN: 8353-020-007) (Figure 3. Site Plan). The proposed building would be 47.5 feet tall, with architectural features extending up to 53.5 feet tall. The building would feature forklift ramps and roll-up dock doors on the northern and western sides, respectively (Figure 4. Building Elevations). The Proposed Project will include 80 trailer parking spaces on the southeast corner of the site, 70 trailer parking spaces along the western end of the site, and 261 standard vehicle parking spaces around the perimeter of the building. Landscaping and a fire lane will be installed around the perimeter of the building. The Project Proponent is pursuing the Project on a speculative basis, meaning that the proposed building's future tenants are not yet identified.


# 2.4 Project Timing

The Proposed Project is anticipated to be built in a single phase, with initial demolition, grading and construction scheduled to commence in spring of 2020 if approved.



Map Date: 7/9/2019
Source: RGA

ECORP Consulting, Inc.
ENVIRONMENTAL CONSULTANTS



Source: RGA



Figure 4. Building Elevations

### 2.5 Regulatory Requirements, Permits, and Approvals

The following approvals and regulatory permits would be required for implementation of the Proposed Project:

- Site Plan and Design Review Permit (DA)
- Grading and Building permits

### 2.6 Consultation With California Native American Tribe(s)

The following California Native American tribes traditionally and culturally affiliated with the Proposed Project area have been notified of the Proposed Project: Gabrielino Band of Mission Indians – Kizh Nation; Gabrielino/Tongva San Gabriel Band of Mission Indians; Gabrielino Tongva Indians of California Tribal Council; Gabrielino/Tongva Nation.

The Gabrielino Band of Mission Indians – Kizh Nation requested consultation pursuant to Public Resources Code section 21080.3.1. A summary of the status of the consultation process is provided in Section 4.18 of this Initial Study.

# SECTION 3.0 ENVIRONMENTAL FACTORS POTENTIALLY AFFECTED AND DETERMINATION

## 3.1 Environmental Factors Potentially Affected

			•			
	environmental factors checked be impact that is a "Potentially Sign		•			
	Aesthetics	$\boxtimes$	Greenhouse Gas Emissions		Public Services	
	Agriculture and Forestry Resources	$\boxtimes$	Hazards/Hazardous Materia	ls 🔲	Recreation	
$\boxtimes$	Air Quality	$\boxtimes$	Hydrology/Water Quality	$\boxtimes$	Transportation	
	Biological Resources		Land Use and Planning	$\boxtimes$	Tribal Cultural Resources	
$\boxtimes$	Cultural Resources		Mineral Resources	$\boxtimes$	Utilities and Service Systems	
$\boxtimes$	Energy	$\boxtimes$	Noise		Wildfire	
	Geology and Soils		Population and Housing		Mandatory Findings of Signifi	cance
Det	ermination					
On	the basis of this initial evaluation:					
	nd that the Project COULD NOT h	nave	a significant effect on the	e envir	onment, and a NEGATIVE	
I find that although the Project could have a significant effect on the environment, there will not be a significant effect in this case because revisions in the project have been made by or agreed to by the project proponent. A MITIGATED NEGATIVE DECLARATION will be prepared.						
	nd that the Project MAY have a si PACT REPORT is required.	ignif	icant effect on the enviror	nment	, and an ENVIRONMENTAL	$\boxtimes$
I find that the Project MAY have a "potentially significant impact" or "potentially significant unless mitigated" impact on the environment but at least one effect 1) has been adequately analyzed in an earlier document pursuant to applicable legal standards, and 2) has been addressed by mitigation measures based on the earlier analysis as described on attached sheets. An ENVIRONMENTAL IMPACT REPORT is required, but it must analyze only the effects that remain to be addressed.						
I find that although the Project could have a significant effect on the environment, because all potentially significant effects (a) have been analyzed adequately in an earlier EIR or NEGATIVE DECLARATION pursuant to applicable standards, and (b) have been avoided or mitigated pursuant to that earlier EIR or NEGATIVE DECLARATION, including revisions or mitigation measures that are imposed upon the Project, nothing further is required.						
	Marilyn Simpson mmunity Development Manager	<b>Y</b> ~		7		

THIS PAGE INTENTIONALLY LEFT BLANK

### SECTION 4.0 ENVIRONMENTAL CHECKLIST AND DISCUSSION

#### 4.1 Aesthetics

### 4.1.1 Environmental Setting

#### **Regional Setting**

State Scenic Highways

The California Scenic Highway Program protects and enhances the scenic beauty of California's highways and adjacent corridors. A highway can be designated as scenic based on how much natural beauty can be seen by users of the highway, the quality of the scenic landscape, and if development impacts the enjoyment of the view (Caltrans 2011). Two State Scenic highways are located within Los Angeles County: State Route (SR) 2 and SR 110. SR2, the closest scenic highway to the Proposed Project site, is located over 11 miles north of the Proposed Project site.

#### Visual Character of the Project Site

The Proposed Project site was formerly occupied by a pre-cast concrete manufacturing business. The site has largely been cleared of facilities associated with this former use, with the exception of two small office buildings and parking areas along Los Angeles Street, a central concrete batch plant, remnant central conveyor line and loading apparatus. The vacant site is largely unpaved and has been highly disturbed through decades of industrial manufacturing and heavy truck usage.

#### 4.1.2 Aesthetics (I) Environmental Checklist and Discussion

	ept as provided in Public Resources Code Section 99, would the Project:	Potentially Significant Impact	Less than Significant with Mitigation Incorporated	Less than Significant Impact	No Impact
a)	have a substantial adverse effect on a scenic vista?				

The City of Irwindale General Plan (2008) (General Plan) does not address scenic vistas. The Proposed Project site is located within a heavy industrial area and is surrounded by commercial and industrial buildings (City of Baldwin Park) to the east, Rivergrade Road and the San Gabriel River Freeway (I-605) to the north, an industrial building (SCE Material Supply, Irwindale Distribution Center) to the west, Los Angeles Street and a quarry (Vulcan Durbin Plant) to the south. The Proposed Project is not within the vicinity of a scenic vista; therefore, no impact would occur.

	ept as provided in Public Resources Code Section 99, would the Project:	Potentially Significant Impact	Less than Significant with Mitigation Incorporated	Less than Significant Impact	No Impact
b)	Substantially damage scenic resources, including, but not limited to, trees, rock outcroppings, and historic buildings within a state scenic highway?				
	ans (Caltrans, 2011) identifies two state scenic highwa		•		
	the closest of the two scenic highways, is located mo As such, no impact would occur and no further analysi			Proposed P	roject
	ept as provided in Public Resources Code Section 99, would the Project:	Potentially Significant Impact	Less than Significant with Mitigation Incorporated	Less than Significant Impact	No Impact
c)	In non-urbanized areas, substantially degrade the existing visual character or quality of public views of the site and its surroundings? (Public views are those that are experienced from publicly accessible vantage point). If the project is in an urbanized area, would the project conflict with applicable zoning and other regulations governing scenic quality?				
Proje The s small centr distur	Proposed Project is located within an urbanized area zonce of site was previously utilized as a pre-cast concrete note has largely been cleared of facilities associated with office buildings and parking areas along Los Angeles all conveyor line and loading apparatus. The vacant site of through decades of industrial manufacturing and enic vistas within the vicinity of the Proposed Project ser analysis of this subject is required.	nanufacturing th this former Street, a cen te is largely u d heavy truck	g business for m ruse, with the ex stral concrete ba inpaved and has cusage. There ar	ultiple decad sception of t tch plant, re been highly se no public	des. wo mnant views
	ept as provided in Public Resources Code Section 99, would the Project:	Potentially Significant Impact	Less than Significant with Mitigation Incorporated	Less than Significant Impact	No Impact
d)	Would the project create a new source of substantial light or glare, which would adversely affect day or nighttime views in the area?			$\boxtimes$	
The F	Proposed Project site currently consists of a mostly vac	cant lot with	two small buildi	ngs (an offic	e and

The Proposed Project site currently consists of a mostly vacant lot with two small buildings (an office and weld shop), vehicle bay, three trailers, gravel bins, a batch plant, concrete basting beds, and several plywood sheds. The Proposed Project would consist of the construction of a ±528,710 square foot tilt-up building in a heavily developed area zoned for heavy manufacturing. Although the construction of a new building may reintroduce light sources onto this site, a light plan will be submitted to the City and the

building design will fully comply with the City of Irwindale Commercial and Industrial Design Guidelines. A less than significant impact would occur. No further analysis of this subject is required.

### 4.2 Agriculture and Forestry Resources

#### 4.2.1 Environmental Setting

The California Department of Conservation (DOC) provides online mapping of important agricultural and forestry resources, including Prime Farmland, Unique Farmland, Farmland of Statewide Importance, properties zoned for agriculture or forestry uses, and properties under Williamson Act contract. The Proposed Project site and its surrounding areas are entirely developed and not used for agricultural or forestry uses and are therefore not mapped as such (DOC 2016).

#### 4.2.2 Agriculture and Forestry Resources (II) Environmental Checklist and Discussion

Wot	ıld the Project:	Potentially Significant Impact	Less than Significant With Mitigation Incorporated	Less than Significant Impact	No Impact
a)	Convert Prime Farmland, Unique Farmland, or Farmland of Statewide Importance (Farmland), as shown on the maps prepared pursuant to the Farmland Mapping and Monitoring Program of the California Resources Agency, to nonagricultural use?				$\boxtimes$
Gener the lo currer	The Proposed Project site is zoned as M-2 Heavy Manufacturing by the City and is designated in the General Plan as Industrial/Business Park. Until recently, the approximate 24.9-acre Project site has been the location of a former pre-cast concrete manufacturing business. The Proposed Project site is not currently used as farmland or agricultural land, nor is it mapped as such (DOC 2016). Therefore, no impact would occur and no further analysis of this subject is required.				
Wou	ıld the Project:	Potentially Significant Impact	Less than Significant With Mitigation Incorporated	Less than Significant Impact	No Impact
b)	Conflict with existing zoning for agricultural use, or a Williamson Act contract?				

The Proposed Project site is zoned as M-2 Heavy Manufacturing by the City and is designated in the General Plan as Industrial/Business Park. It is not zoned for agricultural use, nor is it under a Williamson Act contract. No impact would occur and no further analysis is required.

Wot	Conflict with existing zoning for, or cause rezoning of, forest land (as defined in Public Resources Code section 12220(g)), timberland (as	Potentially Significant Impact	Less than Significant With Mitigation Incorporated	Less than Significant Impact	No Impact
	defined by Public Resources Code section 4526), or timberland zoned Timberland Production (as defined by Government Code section 51104(g))?				
Gene Produ	roposed Project site is zoned as M-2 Heavy Manufact ral Plan as Industrial/Business Park. No forest land, tin action exists on or near the Proposed Project site. No uired.	nberland, or t	imberland zone	ed Timberlan	d
Wou	ıld the project:	Potentially Significant	Less than Significant With Mitigation	Less than Significant	No
d)	Result in the loss of forest land or conversion of forest land to non-forest use?	Impact	Incorporated	Impact	Impact
Gene	roposed Project site is zoned as M-2 Heavy Manufact ral Plan as Industrial/Business Park. Forest land is not npact would occur and no further analysis is required.	present on or	-	_	
Wou	uld the project:	Potentially Significant Impact	Less than Significant With Mitigation Incorporated	Less than Significant Impact	No Impact
e)	Involve other changes in the existing environment, which, due to their location or nature, could result in conversion of Farmland to non-agricultural use or conversion of forest land to non-forest use?				

The Proposed Project site is zoned as M-2 Heavy Manufacturing by the City and is designated in the General Plan as Industrial/Business Park. Until recently, the approximate 24.9-acre Project site has been the location of a former pre-cast concrete manufacturing business. Farmland and forest land are absent from the site. No impact would occur.

### 4.3 Air Quality

### 4.3.1 Environmental Setting

The Project site is located within the City of Irwindale. The California Air Resource Board (CARB) has divided California into regional air basins according to topographic features. Los Angeles County and the Project site are located in a region identified as the South Coast Air Basin (SoCAB). The SoCAB occupies the non-desert portions of Los Angeles, Riverside, and San Bernardino counties and all of Orange County. The air basin is on a coastal plain with connecting broad valleys and low hills and is bounded by the Pacific Ocean on the southwest, with high mountains forming the remainder of the perimeter. The mountain ranges to the east affect the diffusion of pollutants by inhibiting the eastward transport of pollutants. Air quality in the SoCAB generally ranges from fair to poor and is similar to air quality in most of coastal Southern California. The entire region experiences heavy concentrations of air pollutants during prolonged periods of stable atmospheric conditions.

Both the U.S. Environmental Protection Agency (EPA) and the CARB have established ambient air quality standards for common pollutants. These ambient air quality standards are levels of contaminants representing safe levels that avoid specific adverse health effects associated with each pollutant. The ambient air quality standards cover what are called "criteria" pollutants because the health and other effects of each pollutant are described in criteria documents. The six criteria pollutants are ozone (O<sub>3</sub>) (precursor emissions include nitrogen oxide [NOx] and reactive organic gases [ROG], carbon monoxide (CO), particulate matter (PM), nitrogen dioxide (NO<sub>2</sub>), sulfur dioxide (SO<sub>2</sub>), and lead. Areas that meet ambient air quality standards are classified as attainment areas, while areas that do not meet these standards are classified as nonattainment areas.

#### 4.3.2 Air Quality (III) Environmental Checklist and Discussion

Wo	uld the Project:	Potentially Significant Impact	With Mitigation Incorporated	Less than Significant Impact	No Impact
a)	Conflict with or obstruct implementation of the applicable air quality plan?				

Air quality within the South Coast Air Basin (SoCAB) is regulated by the South Coast Air Quality Management District (SCAQMD). Standards for air quality are documented in the SCAQMD's Air Quality Management Plan (AQMP) adopted in 2016. The Proposed Project would result in the emission of pollutants into the Air Basin during short-term construction and long-term operational activities. The pollutant levels emitted by the Project's construction and operation have the potential to exceed the daily significance thresholds established by the SCAQMD, thereby potentially conflicting with or obstructing implementation of the SCAQMD's 2016 Air Quality Management Plan. As such, an air quality technical report will be prepared and the required EIR shall evaluate the Proposed Project's potential to conflict with the adopted SCAQMD's Air Quality Management Plan.

Would the Project:	Potentially Significant Impact	Less than Significant With Mitigation Incorporated	Less than Significant Impact	No Impact	
b) Result in a cumulatively considerable net increase of any criteria pollutant for which the project region is non-attainment under an applicable federal or state ambient air quality standard?					
he South Coast Air Basin is a non-attainment area for the federal ozone (O <sub>3</sub> ) and particulate matter PM <sub>2.5</sub> ) standards and is also a nonattainment area for the state standards for O <sub>3</sub> , PM <sub>10</sub> , and M <sub>2.5</sub> . Development of the Project site as proposed by the Project could cumulatively contribute to a net acrease of criteria pollutants in the region. Therefore, the required EIR shall address the Project's otential to result in cumulatively considerable increase of pollutants for which the South Coast Air Basin in non-attainment.					
Would the Project:	Potentially Significant Impact	Less than Significant With Mitigation Incorporated	Less than Significant Impact	No Impact	
c) Expose sensitive receptors to substantial pollutant concentrations?	$\boxtimes$				
The Project does not propose any sensitive receptors or land uses that may be considered point source emission sources. However, the Project has the potential to expose sensitive receptors in the vicinity to diesel particulate matter emissions from mobile sources associated with the Project (i.e. diesel-fueled vehicles and equipment). Diesel particulate matter dissipates greatly beyond approximately 1,000 feet from the source, but there are sensitive receptors (e.g. single-family homes) located within 1,000 feet of the Project site and along Los Angeles Street east of the Project site. Therefore, a diesel health risk assessment shall be prepared that evaluates impacts to maximum exposed sensitive receivers in the vicinity of the Project and its primary truck route. The health risk assessment also shall evaluate the Proposed Project's potential to contribute or cause localized exceedances of the federal and/or state ambient air quality standards. This information shall be included in the required EIR.					
Would the Project:	Potentially Significant Impact	Less than Significant With Mitigation Incorporated	Less than Significant Impact	No Impact	
d) Result in other emissions (such as those leading to odors) adversely affecting a substantial number of people?					

The Project could produce odors during proposed construction activities resulting from construction equipment exhaust, and applications of asphalt or architectural coatings. However, standard construction practices would minimize the odor emissions and their associated impacts. Furthermore, any odors

emitted during construction would be temporary, short-term, and intermittent, and would cease with the completion of the respective phase of construction. In addition, construction activities on the Project site would be required to comply with SCAQMD Rule 402, which prohibits the discharge of odorous emissions that would create a public nuisance. As such, the Proposed Project would not create objectionable odors affecting a substantial number of people during construction, and short-term impacts would be less than significant.

During long-term operation, the Proposed Project site would contain a light industrial building, the operating characteristics of which are not typically associated with objectionable odors. The temporary storage of refuse associated with the Proposed Project's long-term operational use could be a potential source of odor; however, Project-generated refuse is required to be stored in covered containers and removed at regular intervals in compliance with the City's solid waste practices, thereby precluding any significant odor impact. The Project would be required to comply with SCAQMD Rule 402 which prohibits the discharge of odorous emissions that would create a public nuisance, during long-term operation. As such, long-term operation of the Proposed Project would not create objectionable odors affecting a substantial number of people. Nevertheless, this subject will be analyzed in the required EIR.

### 4.4 Biological Resources

#### 4.4.1 Environmental Setting

The Resource Management Element of the City General Plan (2008) meets state requirements for an open space element and a conservation element. The Resource Management Element focuses on remaining natural resources in the City that must be considered in future planning and development. The biological resources (flora and fauna) outlined within this section include alluvial scrub vegetation, eleven species of birds, the coast horned lizard (*Phrynosoma coronatum blainvillii*), and three species of rare plants. Due to the highly developed nature of the Proposed Project site and its surrounding areas, none of these flora and fauna are anticipated to occur on the Proposed Project site.

#### Soils

According to the Web Soil Survey (USDA 2019), soils on the Proposed Project site are mapped as Urban land, commercial-Soboba complex, 0 to 5 percent slopes. The parent material of this soil type is human-transported material derived from granite. These soils are not native and are typical of developed urban areas.

#### **Vegetation Communities**

The native vegetation found locally is characterized by the alluvial plain and is referred to as "alluvial scrub". This type of vegetation grows on sandy, rocky alluvium deposits by streams and includes a unique mix of sage scrub and desert species. It dominates a major outwash fan at the mouths of canyons along the coastal side of the San Gabriel and San Bernardino mountains. This vegetation community does not occur on the Proposed Project site.

#### **Special-Status Wildlife**

The following sensitive wildlife species are listed in the City General Plan as currently known to inhabit the City, or to have inhabited the City in the past:

- Northern harrier (*Circus cyaneus*) is a California Department of Fish and Wildlife (CDFW) Species of Special Concern, Second Priority and is listed by California Natural Diversity Data Base (CNDDB) as uncommon and regionally threatened. It may occasionally forage in the winter months, but no suitable breeding habitat is present in the City planning area. The Proposed Project site is not considered suitable habitat for this species.
- **Sharp-shinned hawk** (Accipiter striatus) is a priority CDFW Species of Special Concern. Birds in this priority are defined as not in immediate danger of regional extirpation, and populations within most of their range do not appear to be declining seriously; however, by virtue of their small populations in the State, the species are vulnerable to extirpation should a serious threat materialize. This bird is most commonly found in mixed woodlands, which do not exist on the Proposed Project site. The Proposed Project site is not considered suitable habitat for this species.
- Osprey (*Pandion haliaetus*) is a priority CDFW Species of Special Concern, indicating that populations of this species are on the decline throughout much of its range, but that regional populations are still sufficiently large that danger of widespread extirpation is not immediate. The osprey has been observed in the City. Ospreys tend to hunt and nest in close proximity to bodies of water, which does not apply to the Proposed Project site. The Proposed Project site is not considered suitable habitat for this species.
- Cooper's hawk (Accipiter cooperii) is also a priority CDFW Species of Special Concern. No suitable nesting habitat for the Cooper's hawk exists in the City though it has been observed foraging. Cooper's hawks prefer mature forests, open woodlands, wood edges, and river groves. The Proposed Project site is not considered suitable habitat for this species.
- **Prairie falcon** (*Falco mexicanus*) is also a priority CDFW Species of Special Concern. It nests on rocky cliffs or outcroppings adjacent to open, arid valleys used for foraging. This species is rarely seen on the southern slopes of the San Gabriel Mountains. The Proposed Project site is not considered suitable habitat for this species.
- Burrowing owl (Athene cunicularia) is also a priority CDFW Species of Special Concern. It breeds and forages in open grasslands and agricultural fields with earthen drainage embankments. The Proposed Project site is not considered suitable habitat for this species.
- California black-tailed gnatcatcher (Polioptila melanura californica) is listed by U.S. Fish and Wildlife Service (USFWS) as a candidate species because of continuing and increasing pressures on its habitat from development. In addition, CDFW lists the gnatcatcher as a species of special concern in the second priority category, indicating a distinct population decline throughout its range in California. This species is commonly found in dense thorn scrub and thickets of the Desert Southwest. The Proposed Project site is not considered suitable habitat for this species.

- **Yellow warbler** (*Dendroica petechia*) is a CDFW Bird of Special Concern. They are considered widely distributed and may pass through urban and developed areas such as the City, their preferred and most common habitat is streamside riparian thickets. The Proposed Project site is not considered suitable habitat for this species.
- **Yellow breasted chat** (*Icteria virens*) is a CDFW Bird of Special Concern. Similar to the yellow warbler, they may pass through urban and developed areas such as the City, although their preferred and most common habitat consists of brushy tangles, briars, and stream thickets. They tend to nest in very dense scrub. The Proposed Project site is not considered suitable habitat for this species.
- **Yellow-billed cuckoo** (*Coccyzus americanus occidentalis*) is an FWS Category 2 candidate species for federal listing. They tend to inhabit and nest in woodlands, thickets, orchards, streamside groves. In the western U.S., they prefer streamside trees, including cottonwood-willow groves. The Proposed Project site is not considered suitable habitat for this species.
- **Willow flycatcher** (*Empidonax traillii*) is also an FWS Category 2 candidate species for federal listing. They typically nest in thickets of deciduous trees and shrubs, especially willows, or along woodland edges, often near streams or marshes. The Proposed Project site is not considered suitable habitat for this species.
- **Coast horned lizard** (*Phrynosoma coronatum blainvillii*) is listed by FWS as a candidate species. It is found in open spaces within scrub communities such as coastal sage scrub, but its habitat is declining due to development and flood control projects. The Proposed Project site is not considered suitable habitat for this species.

#### **Special-Status Plants**

The following sensitive plant species are listed in the City General Plan as currently known to be present within the City, or to have been observed in the City in the past:

- **Braunton's milk-vetch** (Astragalus brauntonii) is a perennial plant listed as a sensitive species by the FWS. The habitat of this species is limited to the foothills of the Los Angeles Basin. The preferred habitat of this species is brushy areas such as chaparral. The Proposed Project site is not considered suitable habitat for this species.
- Slender-horned spine flower (Centrostegia leptoceras) is listed by FWS as an endangered species. It is also listed as endangered by CDFW as rare and endangered by the California Native Plant Society (CNPS). This small, prostrate annual occurs in sandy openings of undisturbed soils. Due to the disturbed nature of onsite soils, the Proposed Project site is not considered suitable habitat for this species.
- San Gabriel Mountain Dudleya (*Dudleya densiflora*) is listed as a sensitive species by the FWS. This species has a limited range and is usually found on rocky cliffs in canyons at the southern base of the San Gabriel Mountains, a habitat that does not occur within the City planning area and the Proposed Project site is not considered suitable habitat for this species.

#### **Wildlife Movement Corridors**

The Proposed Project site has been surrounded by a chain link fence and used as a pre-cast concrete manufacturing business for multiple decades. The site has been highly disturbed through decades of industrial manufacturing and heavy truck usage. Additionally, it is surrounded by development in each direction. The Proposed Project site is therefore not considered part of a wildlife movement corridor.

#### 4.4.2 Biological Resources (IV) Environmental Checklist and Discussion

Wo	uld the Project:	Potentially Significant Impact	Less than Significant with Mitigation Incorporated	Less than Significant Impact	No Impact
a)	Have a substantial adverse effect, either directly or through habitat modifications, on any species identified as a candidate, sensitive, or special status species in local or regional plans, policies, or regulations, or by the California Department of Fish and Wildlife or U.S. Fish and Wildlife Service?				
activi	Project site is highly disturbed having been subject to ty associate with the prior pre-cast concrete manufact the exception of two trees in the north-central portior	curing operat	tion. The site is v	egetatively	barren

southern boundary. Although sensitive species listed in the City General Plan are known to inhabit the City, Due to the developed and highly disturbed nature of the Project site, there is no significant likelihood of these plant or animal species, or their habitats, occurring on the site.

Wo	uld the Project:	Potentially Significant Impact	Less than Significant with Mitigation Incorporated	Less than Significant Impact	No Impact
b)	Have a substantial adverse effect on any riparian habitat or other sensitive natural community identified in local or regional plans, policies, regulations, or by the California Department of Fish and Wildlife or U.S. Fish and Wildlife Service?				

The Proposed Project site has been graded and is mostly devoid of vegetation and would therefore be characterized as "developed". Riparian habitats and other sensitive natural communities are absent from the Proposed Project site. No impact would occur and no further analysis of this subject is required.

Wou	ld the Project:	Potentially Significant Impact	Less than Significant with Mitigation Incorporated	Less than Significant Impact	No Impact		
c)	Have a substantial adverse effect on state or federally protected wetlands (including, but not limited to, marsh, vernal pool, coastal, etc.) through direct removal, filling, hydrological interruption, or other means?						
The Proposed Project site is located in a heavily developed area zoned for heavy manufacturing and has been used as a pre-cast manufacturing business for over 50 years. No wetlands or waters are located on the Proposed Project site. No impact would occur and no further analysis is required.							
Wou	Less than Potentially Significant with Less than Significant Mitigation Significant No Impact Incorporated Impact Impact						
d)	Interfere substantially with the movement of any native resident or migratory fish or wildlife species or with established native resident or migratory wildlife corridors, or impede the use of native wildlife nursery sites?						
The Proposed Project site has been surrounded by a chain link fence and used as a pre-cast concrete manufacturing business for multiple decades. The site has been highly disturbed through decades of industrial manufacturing and heavy truck usage. Additionally, it is surrounded by development in each direction. Although the site is not considered part of a wildlife corridor, two isolated trees occur within the north central portion of the Proposed Project site, and several trees occur along the Proposed Project site frontage with Los Angeles Street. These trees provide possible nesting habitat for raptors in addition to passerine species. Although removal of these trees would not be considered a significant biological resource impact, all nesting migratory birds are protected under the federal Migratory Bird Treaty Act (MBTA). As such, to ensure that there would be no impacts to protected active nests, a City condition of approval will be established assuring compliance with the MBTA.							
Wou	ld the Project:	Potentially Significant Impact	Less than Significant with Mitigation Incorporated	Less than Significant Impact	No Impact		
e)	Conflict with any local policies or ordinances protecting biological resources, such as a tree preservation policy or ordinance?						
Includ	ed in the City's Resource Management Element of th	neir General P	lan are policies	intended to			

**Environmental Checklist and Discussion** 

continue the maintenance and conservation of the City's natural resources. The Proposed Project site is devoid of any significant biological resources. The Proposed Project does not conflict with any local

policies or ordinances to protect biological resources. No impact would occur. No further analysis is required.

Wo	uld the Project:	Potentially Significant Impact	Less than Significant with Mitigation Incorporated	Less than Significant Impact	No Impact
f)	Conflict with the provisions of an adopted Habitat Conservation Plan, Natural Community Conservation Plan, or other approved local, regional, or state habitat conservation plan?				

The Proposed Project site is zoned M-2 Heavy Manufacturing and is designated in the General Plan as Industrial/Business Park. The site is currently developed and does not contain habitat for sensitive biological resources. The Proposed Project would not conflict with any habitat conservation plans. No impact would occur.

#### 4.5 Cultural Resources

#### 4.5.1 Environmental Setting

#### **Cultural Resources**

A Historic Resources Inventory was performed for the Proposed Project site by Dudek in May 2019 (Dudek 2019).,. The goal of this report was to determine if cultural resources were present in or adjacent to the Project area and assess the sensitivity of the Project area for undiscovered or buried cultural resources.

The study involved completion of a California Historical Resources Information System (CHRIS) records search, a pedestrian survey of the Proposed Project site, and evaluation of buildings and structures over 45 years of age located on the property for historical significance. The significance evaluation included conducting archival and building development research for each property; outreach with local libraries, historical societies, and advocacy groups; and completion of a historic context.

Dudek evaluated the Project site for historical significance and found that it does not appear eligible for inclusion in the National Register of Historic Places (NRHP), California Register of Historical Resource (CRHR), City of Los Angeles Historic-Cultural Monument (HCM), or local register (6Z) due to a lack of significant historical associations and integrity. The buildings and structures on the property are therefore not considered historical resources for the purposes of CEQA. As such, the Proposed Project would have no impact on historical built environment resources for the purposes of CEQA.

No archaeological resources were identified within the Proposed Project site as a result of the CHRIS records search. No specific archaeological resources or sensitivity concerns were identified by any sources consulted.

### 4.5.2 Cultural Resources (V) Environmental Checklist and Discussion

Woi	uld the Project:	Potentially Significant Impact	Less than Significant with Mitigation Incorporated	Less than Significant Impact	No Impact
a)	Cause a substantial adverse change in the significance of a historical resource pursuant to §15064.5?			$\boxtimes$	
Propo Ange comp	result of the background research, field survey, and prosed Project site were evaluated and found not eligibles HCM, or local register, due to a lack of significant promised integrity. Nevertheless, the potential for subtrical resource will be addressed in the required EIR.	le for the NRI historical ass	HP, CRHR, or as ociations, archite	a City of Los ectural merit	s t, and
Woi	uld the Project:	Potentially Significant Impact	Less than Significant with Mitigation Incorporated	Less than Significant Impact	No Impact
b)	Cause a substantial adverse change in the significance of an archaeological resource pursuant to \$15064.5?	$\boxtimes$			
CHRI: are p huma	rchaeological resources or sensitivity concerns were id S records search and other records sources. However, resent at subsurface levels. The potential for unanticip an remains during construction activities will be addre duce any significant impacts to less than significant le	it is possible pated impacts essed in the re	that intact arch s to archaeologic equired EIR. Miti	aeological d cal resource:	leposits s and
Woi	uld the Project:	Potentially Significant Impact	Less than Significant with Mitigation Incorporated	Less than Significant Impact	No Impact
c)	Disturb any human remains, including those interred outside of dedicated cemeteries?		$\boxtimes$		
No h	uman remains or dedicated cemeteries were identifie	d during the	background rese	earch, field s	urvey,

No human remains or dedicated cemeteries were identified during the background research, field survey, and property significance evaluation. Compliance with California Health and Safety Code Section 7050.5 governing the discovery, notification, disposition and treatment of discovered human remains and related grave goods will be adhered to during Project construction. Mitigation will be identified in the required EIR to assure compliance with Code provisions.

## 4.6 Energy

#### 4.6.1 Environmental Setting

The Project site is currently a vacant, former pre-cast concrete manufacturing site with no significant energy demand or consumption.

#### 4.6.2 Energy (VI) Environmental Checklist and Discussion

Wo	uld the Project:	Potentially Significant Impact	Less than Significant with Mitigation Incorporated	Less than Significant Impact	No Impact
a)	Result in potentially significant environmental impact due to wasteful, inefficient, or unnecessary consumption of energy resources, during project construction or operation?				
This impact analysis focuses on the four sources of energy that are relevant to the Proposed Project: electricity, natural gas, the equipment fuels necessary for Project construction, and the automotive fuel necessary for Project operations. Addressing energy impacts requires an agency to make a determination as to what constitutes a significant impact. There are no established thresholds of significance, statewide or locally, for what constitutes a wasteful, inefficient, and unnecessary consumption of energy for a proposed land use project. An energy analysis will be prepared for the Proposed Project and included in the required EIR to address the potential for wasteful, inefficient or unnecessary consumption of energy resources.					
Wo	uld the Project:	Potentially Significant Impact	Less than Significant with Mitigation Incorporated	Less than Significant Impact	No Impact
b)	Conflict with or obstruct a state or local plan for renewable energy or energy efficiency?			$\boxtimes$	

The Proposed Project will be required to comply with California Energy Efficiency Standards for Nonresidential Buildings (Title 24) and the 2016 Building and Energy Efficiency Standards adopted by the Californian Energy Commission (CEC), which include new construction of nonresidential buildings. Under the 2016 Standards, nonresidential buildings are 5 percent more energy efficient than the 2013 Standards. Nonresidential buildings constructed in accordance with the 2013 Building Energy Efficiency Standards are 30 percent more energy efficient than the prior 2009 standards as a result of better windows, insulation, lighting, ventilation systems, and other features. The Proposed Project will also be required to comply with the latest California Green Building Standards (Title 24, California Code of Regulations) that establish planning and design standards for sustainable site development, energy efficiency (in excess of California Energy Code Requirements) and water conservation, among other environmental design factors. Regardless, an energy analysis will be prepared and included in the required EIR to address the potential

for the Proposed Project to conflict with or obstruct a state or local plan for renewable energy or energy efficiency.

### 4.7 Geology and Soils

#### 4.7.1 Environmental Setting

The soils generally found in the City consist of a surface layer of very coarse sand, gravel, cobbles, and boulders, derived by erosion from local mountains. These surficial soils are typically over five feet in depth, well drained, and have moderately rapid permeability. They generally exhibit slow runoff, with a slight erosion hazard. Throughout much of the City, the original surface soil has been disrupted and removed by gravel quarry operations or urbanization (City 2008).

A site-specific geotechnical investigation of the Proposed Project site was performed by Southern California Geotechnical (SCG) in November 2018. The report summarizing the conclusions and recommendations resulting from the investigation (SCG 2018) is referenced throughout this section.

#### **Geomorphic Setting**

The ground surface cover throughout most of the site generally consists of crushed aggregate base. Ground surface cover surrounding the buildings in the southern area of the site consists of asphaltic concrete pavements. The pavements are in poor condition with areas of moderate to severe cracking throughout. Portland cement concrete (PCC) casting beds and slabs are also present throughout the site. Topography ranges in elevations from 363± feet mean sea level (msl) in the northern area of the site to a minimum elevation of 343± feet msl in along the southern property line. The site topography appears to slope gently downward toward the south at a gradient of approximately 1± percent.

#### **Regional Seismicity and Fault Zones**

An "active fault," according to DOC, Division of Mines and Geology, is a fault that has indicated surface displacement within the last 11,000 years. A fault that has not shown geologic evidence of surface displacement in the last 11,000 years is considered "inactive."

#### Soils

As mentioned in Section 4.4 Biological Resources, Web Soil Survey (USDA 2019) maps the soils at the Proposed Project site as Urban land, commercial-Soboba complex, 0 to 5 percent slopes. As a part of the geotechnical investigation, subsurface exploration was conducted down to 50± feet below existing site grades at three (3) locations onsite. In addition, a total of fifteen (15) trenches were excavated at the site to depths of 5 to 10± feet below existing site grades and existing concrete slabs were cored in eight (8) different locations in order to determine the thickness of the existing slab section.

Findings differed slightly at each boring location. At one of the locations, asphaltic concrete pavements were present at the ground surface and extended for 2± inches with no discernable layer of aggregate base. Another location encountered a surficial layer of pea gravel at the ground surface approximately 1 inch thick, underlain by 6± inches of crushed aggregate base. The base materials encountered at most of

the boring and trench locations possess very high strengths and appear to consist of cement treated base. Native alluvial soils were encountered at the ground surface at one of the trench locations and beneath the pavement or aggregate base at all of the boring and trench locations, extending to the maximum depth explored of  $50\pm$  feet. The alluvium generally consists of dense to very dense gravelly fine to coarse sands and fine to coarse sandy gravels and fine to medium sands with occasional to extensive cobbles and occasional boulders. One of the boring locations encountered a layer of silty fine sand with trace amounts of medium to coarse sands at depths of 27 to  $29\frac{1}{2}\pm$  feet below existing site grades.

Free water was not encountered during excavation of any of the trenches or drilling of the borings. Based on the lack of any water within the trenches or borings, and the moisture contents of the recovered soil samples, the static groundwater table is considered to have existed at a depth in excess of  $50\pm$  feet at the time of the borings.

#### 4.7.2 Geology and Soils (VII) Environmental Checklist and Discussion

Would the Project:		Potentially Significant Impact	Less than Significant with Mitigation Incorporated	Less than Significant Impact	No Impact	
a)	effe	ectly or indirectly cause substantial adverse ects, including the risk of loss, injury, or death olving:				
	i)	Rupture of a known earthquake fault, as delineated on the most recent Alquist-Priolo Earthquake Fault Zoning Map issued by the State Geologist for the area or based on other substantial evidence of a known fault? Refer to Division of Mines and Geology Special Publication 42.			$\boxtimes$	
	ii)	Strong seismic ground shaking?				
	iii)	Seismic-related ground failure, including liquefaction?			$\boxtimes$	
	iv)	Landslides?				$\boxtimes$

- The Proposed Project site is not located within an Alquist-Priolo Earthquake Fault Zone.
   Furthermore, SCG did not identify any evidence of faulting during the geotechnical investigation.
   Therefore, the possibility of significant fault rupture on the site is considered to be low and a less than significant impact would occur.
- ii) The Proposed Project site is located in an area which is subject to strong ground motions due to earthquakes. A site-specific seismic hazards analysis was not performed as a part of the geotechnical investigation. However, numerous faults capable of producing significant ground motions are located near the Proposed Project site. Due to economic considerations, it is not

generally considered reasonable to design a structure that is not susceptible to earthquake damage. Therefore, significant damage to structures may be unavoidable during large earthquakes. The proposed structure will, however, be designed to resist structural collapse and thereby provide reasonable protection from serious injury, catastrophic property damage and loss of life. The 2016 California Building Code (CBC) was adopted by all municipalities within Southern California on January 1, 2017. The CBC provides procedures for earthquake resistant structural design that include considerations for on-site soil conditions, occupancy, and the configuration of the structure including the structural system and height. Specific seismic design parameters presented within the SCG geotechnical investigation are based on the soil profile and the proximity of known faults with respect to the subject site. Therefore, a less than significant impact would occur.

- Liquefaction is the loss of strength in generally cohesionless, saturated soils when the pore-water pressure induced in the soil by a seismic event becomes equal to or exceeds the overburden pressure. The primary factors which influence the potential for liquefaction include groundwater table elevation, soil type and plasticity characteristics, relative density of the soil, initial confining pressure, and intensity and duration of ground shaking. The liquefaction evaluation performed by SCG indicates that none of the soils below the historic high groundwater table are subject to liquefaction during the design seismic event. Based on the results of this analysis, no design considerations related to liquefaction are considered warranted for this Proposed Project. A less than significant impact would occur.
- iv) As mentioned previously, the site topography appears to slope gradually to the south at a gradient of approximately 1± percent. Topography ranges in elevations from 363± feet msl in the northern area of the site to a minimum elevation of 343± feet msl along the southern property line. The Proposed Project site is relatively flat, landslides are not a factor and no impact would occur.

As a City standard condition of approval, the Proposed Project will be required to conform to the geotechnical design and construction recommendations in the project-specific Geotechnical Investigation (SCG 2018). Therefore, risks associated with the foregoing Geology and Soils conditions would be less than significant.

Wou	d the Project:	Potentially Significant Impact	Less than Significant with Mitigation Incorporated	Less than Significant Impact	No Impact
b)	Result in substantial soil erosion or the loss of topsoil?				

Best Management Practices (BMPs) are included as part of the Storm Water Pollution Prevention Plan (SWPPP) prepared for the Proposed Project and would be implemented to manage erosion and the loss of topsoil during construction-related activities (see Hydrology and Water Quality (IX.) Environmental Checklist and Discussion). Soil erosion impacts would be reduced to a less than significant impact.

Wo	uld the Project:	Potentially Significant	Less than Significant with Mitigation	Less than Significant	No	
c)	Be located on a geologic unit or soil that is unstable, or that would become unstable as a result of the project, and potentially result in onor off-site landslide, lateral spreading, subsidence, liquefaction or collapse?	Impact	Incorporated	Impact	Impact	
Based on the results of the geotechnical analysis, the proposed development is not at risk for landslides, settlement and/or slippage. In addition, the proposed development will not adversely affect the geologic stability of the adjacent properties. This finding is in accordance with Section 111 of the Los Angeles County Building Code. Unstable soils are not present on the Proposed Project site and no impact would occur. No further analysis of this issue is required.						
Wo	uld the Project:	Potentially Significant Impact	Less than Significant with Mitigation Incorporated	Less than Significant Impact	No Impact	
d)	Be located on expansive soil, as defined in Table 18-1-B of the Uniform Building Code (1994), creating substantial direct or indirect risks to life or property?				$\boxtimes$	
visua	near-surface soils generally consist of silty fine sands a lly classified as very low to non-expansive. Therefore, are considered warranted for this site and no impact	no design co				
Wo	uld the Project:	Potentially Significant Impact	Less than Significant with Mitigation Incorporated	Less than Significant Impact	No Impact	
e)	Have soils incapable of adequately supporting the use of septic tanks or alternative waste water disposal systems where sewers are not available for the disposal of waste water?					
The site is generally underlain by dense to very dense well-graded sands and sandy gravels. The soils encountered at the boring and trench locations generally possess significant over-sized material including extensive cobble content and occasional boulders throughout the depths explored. None of the soils observed are prohibitive to the installation of waste water disposal systems. No impact would occur. No further analysis of this issue is required.						

Wou	ld the Project:	Potentially Significant Impact	Less than Significant with Mitigation Incorporated	Less than Significant Impact	No Impact
f)	Directly or indirectly destroy a unique paleontological resource or site or unique geologic feature?				

The Proposed Project site is located in the San Gabriel Valley, which is filled with sediments derived as alluvial fan deposits from the San Gabriel Mountains to the north and as fluvial deposits transported by the San Gabriel River to the west. The Proposed Project site is mapped as surficial Quaternary alluvium, consisting of alluvial gravel, comprised of dense to very dense well-graded sands and sandy gravels. The coarse-grained, younger alluvial surficial deposits have a low paleontological sensitivity. As Proposed Project excavations for utilities are not expected to exceed depths of 3-4 feet below ground surface, excavations would not encounter older, finer-grained Pleistocene age deposits found in the area at depths as shallow as 10 feet below ground surface and considered to have a moderate to high paleontological sensitivity. No unique geologic features have been identified onsite. As such, no impacts to paleontological resources or unique geologic resources are anticipated and a less than significant impact would occur.

#### 4.8 Greenhouse Gas Emissions

#### 4.8.1 Environmental Setting

Greenhouse gas (GHG) emissions are released as byproducts of fossil fuel combustion, waste disposal, energy use, land use changes, and other human activities. This release of gases, such as CO<sub>2</sub>, methane (CH<sub>4</sub>), nitrous oxide (N<sub>2</sub>O), and chlorofluorocarbons, creates a blanket around the earth that allows light to pass through, but traps heat at the surface, preventing its escape into space. While this is a naturally occurring process known as the greenhouse effect, human activities have accelerated the generation of GHGs beyond natural levels. Estimates of GHG emissions are often presented in carbon dioxide equivalents (CO<sub>2</sub>e). Expressing GHG emissions in carbon dioxide equivalents takes the contribution of all GHG emissions to the greenhouse effect and converts them to a single unit equivalent to the effect that would occur if only CO<sub>2</sub> were being emitted. The SCAQMD provides guidance to local lead agencies on determining significance for GHG emissions in CEQA documents.

#### 4.8.2 Greenhouse Gas Emissions (VIII) Environmental Checklist and Discussion

Wor	uld the Project:	Potentially Significant Impact	Less than Significant with Mitigation Incorporated	Less than Significant Impact	No Impact
a)	Generate greenhouse gas emissions, either directly or indirectly, that may have a significant impact on the environment?				

Construction-related activities that would generate Greenhouse Gas Emissions (GHG) emissions include worker commute trips, haul trucks carrying supplies and materials to and from the Proposed Project site, and off-road construction equipment (e.g., dozers, loaders, excavators). Operation of the Proposed Project would result in GHG emissions predominantly associated with motor vehicle use (i.e. trucks and personal vehicles). The City of Irwindale has not adopted any numerical thresholds of significance for GHG emissions. Significance of the Proposed Project's GHG impacts will be based on compliance with Assembly Bill 32 and the Draft SCAQMD CEQA GHG Significance Thresholds. Due to the Project's potential to emit GHGs, a Project-specific GHG emissions assessment shall be prepared for the Project. Results of the GHG emissions report will be documented in the required EIR.

Woi	uld the Project:	Potentially Significant Impact	Less than Significant with Mitigation Incorporated	Less than Significant Impact	No Impact
b)	Conflict with an applicable plan, policy or regulation adopted for the purpose of reducing the emissions of greenhouse gases?				

The City of Irwindale has not adopted a GHG-reduction plan. However, State policies and standards adopted for the purpose of reducing GHG emissions include Executive Order (EO) S-3-05, AB 32, and SB 375. The quantitative goal of these regulations is to reduce GHG emissions to 19909 levels by 2020, to 40 percent below 1990 levels by 2030, and to 80 percent below 1990 levels by 2050. A Project-specific GHG emissions report shall be prepared to determine whether the Project would be consistent with GHG reduction goals, standards and policies adopted by the State. The required EIR shall evaluate project consistency with applicable plans, policies and regulations adopted for the purpose of reducing GHG emissions.

#### 4.9 Hazards and Hazardous Materials

#### 4.9.1 Environmental Setting

A Phase I Environmental Site Assessment (ESA) was performed for the Proposed Project site by Leymaster Environmental Consulting, LLC in July 2018 (Leymaster 2018). The purpose of the ESA is to provide an assessment concerning environmental conditions as they exist at the Property. This assessment was conducted utilizing generally accepted ESA industry standards in accordance with ASTM E 1527-13, Standard Practice for Environmental Assessments: Phase I Environmental Site Assessment Process and EPA Final All Appropriate Inquiries (AAI) standard practices.

Results of the ESA include historic research on underground fuel tanks previously installed and removed onsite and the results of their corresponding soil studies and resolutions. The former tanks were determined not to represent an environmental concern. The Proposed Project site is listed in multiple environmental hazards databases as searched by Environmental Data Resources, Inc. (EDR) as part of the ESA. In each case, no substantive information was provided that would indicate a significant environmental threat or concern to the Proposed Project site.

No environmental concerns have been identified for the Proposed Project site as a result of the site listings in the ESA and supplemental agency review attachments.

#### 4.9.2 Hazards and Hazardous Materials (IX) Environmental Checklist and Discussion

<b>Wou</b>	Ild the Project:  Create a significant hazard to the public or the environment through the routine transport, use, or disposal of hazardous materials?	Potentially Significant Impact	Less than Significant with Mitigation Incorporated	Less than Significant Impact	No Impact		
time.	The specific businesses or tenants that will occupy the Project's proposed building are not known at this time. The Project site is located within the M-2 (Heavy Manufacturing) Zone and is designated for industrial/Business Park use. Based on the list of land uses permitted in the City's M-2 zone, it is possible						
that hazardous materials could be used during the course of daily operations, including the storage and use of refrigerant that may be used on-site (in the event that cold storage is provided on-site). The Project's potential to create a significant hazard to the public or the environment through the routing transport, use or disposal of hazardous materials during long-term operation shall be analyzed in the required EIR.							
	ald the Project:	Potentially Significant Impact	Less than Significant with Mitigation Incorporated	Less than Significant Impact	No Impact		
b)	Create a significant hazard to the public or the environment through reasonably foreseeable upset and accident conditions involving the release of hazardous materials into the environment?	$\boxtimes$					
See re	esponse to Item (a) above.						
	uld the Project:	Potentially Significant Impact	Less than Significant with Mitigation Incorporated	Less than Significant Impact	No Impact		
c)	Emit hazardous emissions or handle hazardous or acutely hazardous materials, substances, or waste within one-quarter mile of an existing or proposed school?						

Bursch Elementary School in Baldwin Park is located approximately one mile southeast of the Proposed Project. Merwin Elementary School is the only public school located in the City of Irwindale. It is located approximately three miles east of the Proposed Project site. There are no schools known to exist within one-quarter mile of the Project site. No impact would occur. No further analysis of this issue is required.

Wou	ıld the Project:	Potentially Significant Impact	Less than Significant with Mitigation Incorporated	Less than Significant Impact	No Impact		
d)	Be located on a site which is included on a list of hazardous materials sites compiled pursuant to Government Code Section 65962.5 and, as a result, would it create a significant hazard to the public or the environment?						
As mentioned above, the Proposed Project site is listed in multiple environmental hazards databases as earched by Environmental Data Resources, Inc. (EDR) as part of the ESA. In each case, no substantive information was provided that would indicate a significant environmental threat or concern to the Proposed Project site. No environmental hazard concerns are known to exist at the Proposed Project site. A less than significant impact would occur.							
Wot	ıld the Project:	Potentially Significant Impact	Less than Significant with Mitigation Incorporated	Less than Significant Impact	No Impact		
e)	For a project located within an airport land use plan or, where such a plan has not been adopted, within two miles of a public airport or public use airport, would the project result in a safety hazard for people residing or working in the project area?						
he so	losest airport to the Proposed Project site is San Gabrouthwest. The Proposed Project site is not addressed in No further analysis of this issue is required.			-			
occur							
	ıld the Project:	Potentially Significant Impact	Less than Significant with Mitigation Incorporated	Less than Significant Impact	No Impact		

Implementation of the Proposed Project would increase the potential need for emergency access to and from the site. The Project design proposes access to the site from three driveways (two from Los Angeles Street and one from Rivergrade Road). During the course of the City of Irwindale's required review of the Proposed Project's applications, the Proposed Project's design would be reviewed to ensure that adequate access to and from the site and around the proposed buildings is provided for emergency vehicles. With adherence to the City of Irwindale requirements for emergency vehicle access, impacts would be less than significant.

Wou	ld the Project:	Potentially Significant Impact	Less than Significant with Mitigation Incorporated	Less than Significant Impact	No Impact
g)	Expose people or structures, either directly or indirectly, to a significant risk of loss, injury or death involving wildland fires?				

The Proposed Project site is located in a heavily developed industrial area and is not located on or in the vicinity of wildlands. Therefore, no impacts involving wildland fires would occur. No further analysis of this issue is required.

#### 4.10 Hydrology and Water Quality

#### 4.10.1 Environmental Setting

#### **Regional Hydrology**

The Proposed Project is located within the jurisdiction of the Los Angeles Regional Water Quality Control Board (RWQCB), which administers the water quality control plan (Basin Plan) within Los Angeles County. The boundaries of the Santa Ana River Basin are defined in part by physical watershed divisions and in part by administrative boundaries (i.e. Orange County/Los Angeles County line). The Proposed Project is within the San Gabriel Valley hydrologic area (Basin No. 405.40), and the Main San Gabriel hydrologic subarea (Basin No. 405.41) one of the many subareas within the Los Angeles RWQCB. The Project site is encompassed by the 55-square mile Santa Fe Flood Control Basin-San Gabriel River Sub-watershed (USGS 2016).

#### Site Hydrology and On-Site Drainage

The Project site is located on flat terrain and there are no slopes, natural drainage systems or channel crossings on the site. The northerly portion of the Project site surface drains south-westerly to Rivergrade Road. Runoff is then conveyed further south-westerly in Rivergrade Road to several City-maintained street catch basins. The south-easterly portion of the Project site surface drains southerly to a City-maintained catch basin in Los Angeles Street. Runoff is then conveyed further south via storm drain to a detention basin within the quarry facility south of Los Angeles Street. The south-westerly portion of the Project site surface drains southerly to Los Angeles Street. Runoff is then conveyed westerly to a County-maintained street catch basin in Los Angeles Street.

#### 4.10.2 Hydrology and Water Quality (X) Environmental Checklist and Discussion

Wo	uld the Project:	Potentially Significant Impact	Less than Significant with Mitigation Incorporated	Less than Significant Impact	No Impact
a)	Violate any water quality standards or waste discharge requirements or otherwise substantially degrade surface or ground water quality?	$\boxtimes$			

The California Porter-Cologne Water Quality Control Act (Section 13000 (Water Quality) et seq., of the California Water Code), and the Federal Water Pollution Control Act Amendment of 1972 (also referred to as the Clean Water Act (CWA) require that comprehensive water quality control plans be developed for all waters within the State of California. The Project site is located within the jurisdiction of the Los Angeles Regional Water Quality Control Board (RWQCB). Construction of the Project would involve grading, paving, utility installation, building construction, and landscaping installation, which would result in the generation of potential water quality pollutants such as silt, debris, chemical paints, and other solvents with the potential to affect water quality. Long-term operation of the Project site with land use allowed under the M-2 (Heavy Manufacturing) zone are anticipated to generate storm water pollutants such as bacterial indicators, metals, nutrients, pesticides, toxic organic compounds, sediments, trash and debris, and oil and grease. The Project's potential to violate any water quality standards or waste discharge requirements during short-term construction and/or long-term operational activities shall be analyzed in the required EIR.

Wor	uld the Project:	Potentially Significant Impact	Less than Significant with Mitigation Incorporated	Less than Significant Impact	No Impact
b)	Substantially decrease groundwater supplies or interfere substantially with groundwater recharge such that the project may impede sustainable groundwater management of the basin?				

The site-specific geotechnical investigation of the Proposed Project site (SCG 2018) indicates the static groundwater table at the site existed at a depth in excess of 50± feet at the time of the subsurface exploration. Historic groundwater data indicates the historic high groundwater level for the site is 35 feet below ground surface. According to a Low Impact Development (LID) Report (Thienes Engineering 2018) prepared for the Proposed Project, the Project would replace 5,000 square feet or more of impervious surface area on the developed site. This redevelopment of the site would result in an increase of more than 50 percent or the impervious surfaces of the previous concrete manufacturing development, which was not subject to Low Impact Development (LID) requirements. The Project impact on groundwater recharge, groundwater supplies and sustainable groundwater management of the basin will be analyzed in the required EIR.

#### Less than Significant with Potentially Less than Significant Mitigation Significant No **Would the Project:** Impact Incorporated **Impact Impact** Substantially alter the existing drainage pattern of the site or area, including through the alteration of the course of a stream or river or through the addition of impervious surfaces, in a manner that would: result in substantial erosion or siltation on- or X off-site;

Would th	ne Project:	Potentially Significant Impact	Less than Significant with Mitigation Incorporated	Less than Significant Impact	No Impact
ii)	substantially increase the rate or amount of surface runoff in a manner which would result in flooding on- or offsite;				
iii)	create or contribute runoff water which would exceed the capacity of existing or planned stormwater drainage systems or provide substantial additional sources of polluted runoff; or	$\boxtimes$			
iv)	impede or redirect flood flows?			$\boxtimes$	

- (i) Construction of the Proposed Project would involve grading of the site's existing ground contours and altering the site's existing drainage pattern. Best Management Practices (BMPs) would be included as part of the Storm Water Pollution Prevention Plan (SWPPP) prepared for the Proposed Project and would be implemented to control erosion and siltation impacts during construction activities. Upon buildout of the Project, stormwater runoff from all portions of the Project site would be captured by on-site storm drains that would be routed to catch basins onsite and at Los Angeles Street and Rivergrade Road. Nevertheless, the required EIR will fully analyze the potential for erosion or siltation on- or off-site.
- (ii) Preliminary Hydrology Calculations (Thienes Engineering 2018) indicate the Proposed Project condition 50-year peak flow rates from the Proposed Project site to the City-maintained catch basins in Rivergrade Road and Los Angeles Street are higher than existing condition rates.

  Detention in the onsite truck yards is proposed to reduce proposed condition discharge to below existing condition discharge. The required EIR will analyze the impact of the Proposed Project on rates or amounts of surface runoff and potential flooding.
- (iii) According to the site-specific LID Report (Thienes Engineering 2018), an underground Corrugated Metal Pipe (CMP) detention system will be utilized to treat the Stormwater Quality Design Volume and route stormwater greater than the 85th percentile into the mainline. Impacts of runoff on stormwater drainage system capacities and additional sources of polluted runoff will be fully analyzed in the required EIR.
- (iv) Pursuant to Federal Emergency Management Agency (FEMA) Flood Insurance Rate Map (FIRM) 06037C1700F, the Proposed Project site is located in Zone X, which is determined to be outside the 0.2% annual chance floodplain. Therefore, impacts related to placement of structures within a 100-year flood hazard area would be less than significant. No further discussion of this subject is required.

Would the Project:		Potentially Significant Impact	Less than Significant with Mitigation Incorporated	Less than Significant Impact	No Impact
d)	In flood hazard, tsunami, or seiche zones, risk release of pollutants due to project inundation?				

According to the City of Irwindale General Plan Safety Element (2008), the Project site is not identified within a flood hazard, tsunami, or seiche zone. Due to the depth of the Vulcan Durbin Quarry area across Los Angeles Street south of the Project site, impounded water in this quarry is not expected to overtop quarry walls during a seismic event. Therefore, the possibility of an earthquake induced seiche from the Vulcan Durbin Quarry would be less than significant. As a result, risk of release of pollutants due to project inundation from these sources is less than significant. No further discussion of this issue is required.

Wou	ıld the Project:	Potentially Significant Impact	Less than Significant with Mitigation Incorporated	Less than Significant Impact	No Impact
e)	Conflict with or obstruct implementation of a water quality control plan or sustainable groundwater management plan?				

The required EIR will analyze the potential for Proposed Project conflicts with the applicable water quality control plan and groundwater management plans.

### 4.11 Land Use and Planning

#### 4.11.1 Environmental Setting

The Proposed Project site is located in an area zoned M-2 Heavy Manufacturing. Since 1967, the Proposed Project site has been used by a pre-cast concrete manufacturing company. The Proposed Project would involve the demolition of existing on-site buildings and the construction of a ±528,710 square feet standalone concrete tilt-up building, as well as corresponding parking, landscaping, and utilities. would develop an industrial warehouse project that is compatible with surrounding uses. Compatibility with surrounding land uses and conformity with established City Commercial and Industrial Design Guidelines would be established through the City's project review and Site Development Permit. The Project Proponent is pursuing the Project on a speculative basis, meaning that the proposed building's future tenants are not yet identified.

#### 4.11.2 Land Use and Planning (XI) Environmental Checklist and Discussion

<b>Wou</b>	ald the Project: Physically divide an established community?	Potentially Significant Impact	Less than Significant with Mitigation Incorporated	Less than Significant Impact	No Impact
would	entioned above, the Proposed Project site is zoned fo I be consistent with this zoning designation and would t would occur.	•	9	•	•
Would b)	ald the Project:  Cause a significant environmental impact due to a conflict with any land use plan, policy, or	Potentially Significant Impact	Less than Significant with Mitigation Incorporated	Less than Significant Impact	No Impact
	regulation adopted for the purpose of avoiding or mitigating an environmental effect?				

The Proposed Project would demolish several existing buildings and ancillary structures associated with a former concrete manufacturing business and construct a light industrial/warehouse building and associated parking, utilities, and landscaping. While this use is consistent with the Proposed Project site's current M-2 Heavy Manufacturing zoning designation, no specific tenant(s) have been identified to occupy the proposed building. The Proposed Project is compatible with surrounding uses and shall be required to demonstrate compliance with established City Commercial and Industrial Design Guidelines. A less than significant impact is anticipated. Nevertheless, Proposed Project compliance with land use plans, zoning and the Design Guidelines will be addressed in the required EIR.

#### 4.12 Mineral Resources

#### 4.12.1 Environmental Setting

Significant mineral aggregate resources are located within the City boundaries due to the San Gabriel River flood plain. Because of this, the City has many construction aggregate quarry operations. Some areas within the City contain regionally significant mineral deposits in accordance with the State Mining and Reclamation Act (SMARA), at Public Resources Code section 2762 and State Mining and Geology Board Reclamation Regulations, 14 California Code of Regulations, at section 3676. These areas are detailed within the City General Plan as "Q Zones" (quarry zones). An active quarry is located on the other side of Los Angeles Street, south of the Proposed Project site. The Proposed Project is not located within a Q Zone.

#### 4.12.2 Mineral Resources (XII) Environmental Checklist and Discussion

Wo	uld the Project:	Potentially Significant Impact	Less than Significant with Mitigation Incorporated	Less than Significant Impact	No Impact
a)	Result in the loss of availability of a known mineral resource that would be of value to the region and the residents of the state?				
locat	Proposed Project is not located on land associated wi ion. According to the City General Plan, the Proposed . No impact would occur. No further analysis of this s	Project site i	s not located wit	•	ified Q
Wo	uld the Project:	Potentially Significant Impact	Less than Significant with Mitigation Incorporated	Less than Significant Impact	No Impact
b)	Result in the loss of availability of a locally- important mineral resource recovery site				

The City General Plan details locations identified as Q Zones (quarry zones) as a means of designating those areas where quarries and related sand and gravel industries could locate. The Proposed Project is not located within a Q Zone and has been used a site for concrete manufacturing for decades. No impact would occur. No further analysis of this subject is required.

#### **4.13** Noise

#### 4.13.1 Environmental Setting

The Project site is located in an urbanized environment and is subject to typical urban noise sources, such as traffic, industrial operations, and outdoor activities. As the Project site is currently vacant, the principal noise source affecting the site is transportation noise from automobiles and trucks on surrounding roadways, including I-605, Los Angeles Street, Rivergrade Road and Littlejohn Street. Stationary noise sources may include heating, ventilation, and air conditioning (HVAC) systems, compressors, landscape maintenance equipment, or machinery associated with adjacent industrial or commercial uses to the west and east of the site.

### 4.13.2 Noise (XIII) Environmental Checklist and Discussion

Wou	uld the Project:	Potentially Significant Impact	Less than Significant with Mitigation Incorporated	Less than Significant Impact	No Impact
a)	Result in generation of a substantial temporary or permanent increase in ambient noise levels in the vicinity of the project in excess of standards established in the local general plan or noise ordinance, or applicable standards of other agencies?				
indus expos Munio prepa	ct-related construction activities, as well as long-term trial/warehouse operations and projected increases in se persons in the vicinity of the Project site to noise lectipal Code, chapter 9.28, Noise Regulation (City of Irwared and the required EIR shall analyze the potential for each in ambient noise levels in the vicinity of the Projects	vehicular travels in excessindale 1976) or substantia	avel along area r s of standards in . An acoustical a l temporary or p	oadways), no the City's nalysis will be permanent	•
Wou	uld the Project:	Potentially Significant Impact	Less than Significant with Mitigation Incorporated	Less than Significant Impact	No Impact
b)	Result in generation of excessive groundborne vibration or groundborne noise levels?				
levels Propo	cruction activities on the Project site may produce gro during earthwork/grading and the operation of heav osed Project is not anticipated to result in perceptible red EIR shall analyze the potential for generation of ex	y machinery. levels of gro	Long-term ope undborne vibrat	ration of the ion or noise	The
Wou	uld the Project:	Potentially Significant Impact	Significant with Mitigation Incorporated	Less than Significant Impact	No Impact
c)	For a project located within the vicinity of a private airstrip or an airport land use plan or, where such a plan has not been adopted, within two miles of a public airport or public use airport, would the project expose people residing or working in the project area to excessive noise levels?				$\boxtimes$
Tho	losest airport to the Proposed Project site is San Gab	rial Airnart l	ocated approvin	natoly 26 mi	los to

The closest airport to the Proposed Project site is San Gabriel Airport, located approximately 2.6 miles to the southwest. The Proposed Project site is not addressed in the airport's land use plan. The Project would

not expose people working in the Proposed Project area to excessive noise levels. No impact would occur. No further analysis of this issue is required.

#### 4.14 Population and Housing

#### 4.14.1 Environmental Setting

The City of Irwindale is a relatively small community of approximately 9.5 square miles in size. The City's industrial history and development patterns have been primarily shaped by the local mining industry and the abundance of both active and inactive quarries throughout the community. Given the abundance of natural resources and limited size of the city, Irwindale's population has remained small in comparison to adjacent jurisdictions and Los Angeles County as a whole. The Proposed Project is zoned M-2 Heavy Manufacturing and is not currently zoned for or used as housing. The nearest residences to the Proposed Project site are located approximately 700 feet to the east.

#### 4.14.2 Population and Housing (XIV) Environmental Checklist and Discussion

Wou	ıld the Project:	Potentially Significant Impact	Less than Significant with Mitigation Incorporated	Less than Significant Impact	No Impact
a)	Induce substantial unplanned population growth in an area, either directly (for example, by proposing new homes and businesses) or indirectly (for example, through extension of roads or other infrastructure)?				

The Proposed Project site was used as a concrete manufacturing business from 1967 until 2017 and is designated "Industrial/Business Park" in the City's General Plan. Moreover, the Proposed Project would be consistent with the site's current zoning designation of "Heavy Manufacturing (M-2)." Accordingly, the Project would not result in growth that was not already anticipated by the City of Irwindale General Plan. The Project site is served by existing public roadways and utility infrastructure is already installed beneath public rights of way that adjoin the property For these reasons, development of the Proposed Project would not result in direct or indirect growth in the area, and impacts would be less than significant. No further analysis of this subject is required.

Wou	uld the Project:	Potentially Significant Impact	Less than Significant with Mitigation Incorporated	Less than Significant Impact	No Impact
b)	Displace substantial numbers of people or existing housing, necessitating the construction of replacement housing elsewhere?				

The Proposed Project site is zoned "Heavy Manufacturing (M-2)" and designated "Industrial/Business Park" according to the City's General Plan. The site does not contain any residential structures under

existing conditions. Accordingly, the Proposed Project would not substantially displace existing housing and would not require additional housing construction. No impact would occur and no further analysis of this subject is required.

#### 4.15 Public Services

#### 4.15.1 Environmental Setting

The City's General Plan (2008) describes its public services in its Public Safety, Resource Management, and Infrastructure elements. Information regarding police services, fire services, parks, and other public facilities is included in the section below.

#### **Police Services**

On November 1, 1960, the Irwindale Police Department was established with five motorcycles and one police unit. The department now consists of 28 full-time police officers, 7 reserve officers, and 11 civilian employees. The department's enforcement tools include a K-9 unit, stolen vehicle tracking devices, and two motor units and a commercial enforcement unit, each equipped with radar. Response times in most areas of the City are five minutes or less. The Department is responsible for staffing various activities aside from regular patrol duties that encompass calls for service from the business and residential community.

#### **Fire Services**

The City of Irwindale is included in the County of Los Angeles Consolidated Fire District, which maintains a single fire station in the City, Station No. 48. This station, located at 15546 Arrow Highway near the Civic Center, consists of 16 full-time fire fighters. The station's equipment resources include one pumper, one reserve truck, and a paramedic unit. The average response time throughout the City is 6 minutes. Additional emergency resources are available from other California Division of Forestry (CDF) stations (the station is located in the City of Baldwin Park). The CDF equipment includes a snorkel truck and a triple pump.

#### **Schools**

Merwin Elementary School is the only public school located in the City of Irwindale. It is located approximately 3 miles east of the Proposed Project site.

#### **Parks**

The City currently owns and maintains three parks; Irwindale Park (25-acres), Jardin de Roca Park (5-acres), and the Nora Fraijo Pocket Park. Irwindale Park is located in adjacent to City Hall in the central downtown portion of the City near the majority of the residential neighborhoods. Improvements at Irwindale Park include a gym, baseball field, children's playground, tennis courts, and an Olympic size swimming pool. The park also includes picnic tables located throughout the grounds, as well as a picnic shelter for group gatherings complete with gas ranges and electrical capabilities. The newly refurbished gym includes a basketball court, teen room (with big screen TV), and a weight room. The Jardin de Roca Park, located on the west side of Irwindale Avenue opposite City Hall, has a skate park, picnic tables, and playground equipment.

#### Other Public Facilities

Lack of infrastructure and public services can constrain the development of housing. Costs to extend infrastructure or to provide public services can deter the construction of housing, negatively impact the cost of housing, and the timing of development. The City has adequate domestic water service, public wastewater lines, roads, schools, trash, public facilities, parks and recreation, fire and police services for the level of development projected by the City.

#### 4.15.2 Public Services (XV) Environmental Checklist and Discussion

Wo	uld the Project:	Potentially Significant Impact	Less than Significant with Mitigation Incorporated	Less than Significant Impact	No Impact
a)	result in substantial adverse physical impacts associated with the provision of new or physically altered governmental facilities, need for new or physically altered governmental facilities, the construction of which could cause significant environmental impacts, in order to maintain acceptable service ratios, response times or other performance objectives for any of the public services:				
	Fire Protection?				
	Police Protection?				
	Schools?				
	Parks?				
	Other Public Facilities?				

The Proposed Project consists of the demolition of buildings associated with a long-standing former concrete manufacturing plant and the development of a ±528,710 square feet stand-alone concrete tilt-up industrial building. The Proposed Project is consistent with the site's "Heavy Manufacturing (M-2)" zoning requirements. Additionally, the Proposed Project is consistent with the City's General Plan, which identifies public service levels sufficient to serve planned growth. Therefore, it is anticipated the Proposed Project would be adequately served by the City's public services during the construction and operational phases. The Project is not expected to generate significant need for additional fire and police protection, nor additional schools, parks, or other public facilities. A less than significant impact would occur and no further analysis of this subject is required.

#### 4.16 Recreation

#### 4.16.1 Environmental Setting

As discussed in Section 4.15 Public Services, The City currently owns and maintains three parks; Irwindale Park (25-acres), Jardin de Roca Park (5- acres), and the Nora Fraijo Pocket Park. Irwindale Park is located in adjacent to City Hall in the central downtown portion of the City near the majority of the residential neighborhoods. Additionally, The Los Angeles County Parks and Recreation Department leases 650-acres of the Santa Fe Dam Reservoir Area for public recreational uses. The park area within the Santa Fe Dam accommodates thousands of picnic bound guests, particularly on national holidays, and often is the site for festival and concert events. Current summer usage may range from 6,000 to 10,000 visitors per day, with occasional peaks in patronage of up to 20,000 persons. The Recreation Area is located approximately two miles northeast of the Proposed Project site.

#### 4.16.2 Recreation (XVI) Materials Checklist

Wo	uld the Project:	Potentially Significant Impact	Less than Significant with Mitigation Incorporated	Less than Significant Impact	No Impact
a)	Increase the use of existing neighborhood and regional parks or other recreational facilities such that substantial physical deterioration of the facility would occur or be accelerated?				
or re	Proposed Project would not impact existing neighborh gional population that would result in any increase in npact would occur. No further analysis of this subject	demand for	•		
Wo	uld the Project:	Potentially Significant Impact	Less than Significant with Mitigation Incorporated	Less than Significant Impact	No Impact
b)	Include recreational facilities or require the construction or expansion of recreational facilities, which might have an adverse physical effect on the environment?				

The Proposed Project does not include recreational facilities and would not require construction or expansion of recreational facilities. No impact would occur. No further analysis of this subject is required.

#### 4.17 Transportation

#### 4.17.1 Environmental Setting

The existing roadway system is comprised of key roadways that traverse defined traffic study intersections that serve the Project site. Principal among these are Los Angeles Street/Lower Azusa Road, Rivergrade

Road, and Little John Street that directly serve the Project site. Regional access to the site is derived principally from Los Angeles Street via the nearby San Gabriel Freeway (I-605), A site-specific traffic study will be prepared according to City of Irwindale and Caltrans reporting requirements for inclusion in the required EIR for the Proposed Project. The study shall quantify the volume of vehicular traffic anticipated to travel to and from the Project site. The traffic study will model the effects of Project-related traffic on the local and regional circulation system and identify mitigation measures to reduce significant effects.

#### 4.17.2 Transportation (XVII) Environmental Checklist and Discussion

Would the Project:	Potentially Significant Impact	Less than Significant with Mitigation Incorporated	Less than Significant Impact	No Impact
a) Conflict with a program, plan, ordinance, or policy addressing the circulation system, including transit, roadway, bicycle and pedest facilities?	rian			
The Proposed Project would contribute an increased roadways, including but not limited to I-605, Los Angumbis has the potential to adversely affect the performand/or cumulative level. A site-specific traffic study shadows and the complex of the performand of of the performance of the pe	geles Street, Riverg ance of the local c	grade Road, and irculation systen	Little John S n on a direct	Street.

This has the potential to adversely affect the performance of the local circulation system on a direct and/or cumulative level. A site-specific traffic study shall be prepared according to the City of Irwindale Policy Guidelines for Traffic Impact Reports (2014) and Caltrans Guide for the Preparation of Traffic Impact Studies (2002). The study shall quantify the volume of vehicular traffic anticipated to travel to and from the Project site. The traffic analysis will also model the effects of Project-related traffic on the local circulation system, taking all modes of transportation into account. The required EIR shall disclose the findings of the traffic study and evaluate the Project's consistency with applicable circulation plans, ordinances, and policies.

Woi	uld the Project:	Potentially Significant Impact	Less than Significant with Mitigation Incorporated	Less than Significant Impact	No Impact
b)	Conflict or be inconsistent with CEQA Guidelines section 15064.3, subdivision (b)?				

CEQA Guidelines section 15064.3, subdivision (b) details the use of vehicle miles traveled (VMT) to assess the significance of transportation impacts. As detailed in CEQA Guidelines section 15064.3, subdivision (c), a lead agency may elect to be governed by the provisions of this section immediately. Beginning on July 1, 2020, the provisions of this section shall apply statewide. As of the preparation of this document (June 2019), VMT analysis has not been adopted by the City of Irwindale, and therefore there is no conflict with provisions of Section 15064.3, subdivision (b).

Would the Project:	Potentially Significant Impact	Less than Significant with Mitigation Incorporated	Less than Significant Impact	No Impact
c) Substantially increase hazards due to a geometric design feature (e.g., sharp curves or dangerous intersections) or incompatible uses (e.g., farm equipment)?				

All construction planned as part of the Proposed Project would be in conformance with the applicable City of Irwindale standards and would not result in any hazards due to a design feature. The Proposed Project's design would be compatible in transportation design with existing City of Irwindale General Plan designation of "Industrial/Business Park" and "Heavy Manufacturing (M-2)" zoning designation. Thus, impacts are anticipated to be less than significant. However, this impact will be further analyzed in the required EIR.

			Less than		
		Potentially	Significant with	Less than	
Would the Project:  d) Result in inadequate emergency access?	Significant	Mitigation	Significant	No	
		Impact	Incorporated	Impact	Impact
d)	Result in inadequate emergency access?			$\boxtimes$	

Implementation of the Proposed Project would result in construction and operation of a light industrial/warehouse building, which would increase the need for emergency access to and from the site. During the course of the City of Irwindale's required review of the Proposed Project's applications, the Proposed Project's design would be reviewed to ensure that adequate access to and from the site and around the proposed buildings is provided for emergency vehicles. With adherence to the City of Irwindale requirements for emergency vehicle access, impacts are anticipated to be less than significant. Nevertheless, this impact will be further analyzed in the required EIR.

#### 4.18 Tribal Cultural Resources

#### 4.18.1 Environmental Setting

On March 13, 2019, the City of Irwindale sent Proposed Project notification letters to the following California Native American tribes, which had previously submitted AB 52 general consultation request letters pursuant to AB 52 (21080.3.1(d) of the Public Resources Code): Gabrielino-Tongva Tribe, Gabrielino/Tongva Nation, Gabrielino Tongva Nation, Gabrielino/Tongva San Gabriel Band of Mission Indians, Gabrielino Tongva Indians of California Tribal Council, and Gabrielino Band of Mission Indians-Kizh Nation. Each recipient was provided a brief description of the Proposed Project and its location, the lead agency contact information, and a notification that the tribe has 30 days to request consultation. As a result of the notification letters, the City received a single request for consultation from the Gabrielino Band of Mission Indians–Kizh Nation. A tribal consultation conference with the Kizh Nation was held on March 14, 2019. Although no known tribal cultural resources at the Project site were identified, tribal

representatives indicated the Proposed Project site lies within their ancestral tribal territory and is therefore considered culturally sensitive for potential buried cultural materials.

The status and results of the tribal cultural resources consultation will be documented in the required EIR.

#### 4.18.2 Tribal Cultural Resources (XVIII) Environmental Checklist and Discussion

Wo	uld t	he Project:	Potentially Significant Impact	Less than Significant with Mitigation Incorporated	Less than Significant Impact	No Impac
a)	sig in a s ge sco wit	use a substantial adverse change in the nificance of a tribal cultural resource, defined Public Resources Code Section 21074 as either ite, feature, place, cultural landscape that is ographically defined in terms of the size and ope of the landscape, sacred place, or object the cultural value to a California Native nerican tribe, and that is:				
	i)	Listed or eligible for listing in the California Register of Historical Resources, or in a local register of historical resources as defined in Public Resources Code Section 5020.1(k), or				$\boxtimes$
	ii)	A resource determined by the lead agency, in its discretion and supported by substantial evidence, to be significant pursuant to criteria set forth in subdivision (c) of Public Resources Code Section 5024.1. In applying the criteria set forth in subdivision (c) of Public Resources Code Section 5024.1, the lead agency shall consider the significance of the resource to a California Native American Tribe.				

- (i) According to the project-specific Historic Resources Inventory Report (Dudek 2019), the Proposed Project site is neither listed or eligible for listing in the California Register of Historical Resources, nor in a local register of historical resources pursuant to PRC 5020.1(k). No impact would occur.
- (ii) The Proposed Project would not result in significant impacts to known TCRs. However, as a result of the AB 52 consultation the Project area has been identified as being culturally sensitive and has the potential to contain unknown TCRs. Significant impacts may occur from the discovery of unknown TCRs during ground disturbing activities from Project construction. Impacts to unknown TCRs would be less than significant with the implementation of mitigation measures that include an opportunity for tribal participation in monitoring of subsurface excavations. The potential for significant impact on tribal cultural resources will be analyzed in the required EIR.

### 4.19 Utilities and Service Systems

#### 4.19.1 Environmental Setting

The Project site previously supported an active pre-cast concrete manufacturing facility that utilized existing utility connections at the site. The Proposed Project would include new connections to existing gas, water, and sewer lines off of Los Angeles Boulevard. Additionally, it would involve the addition of fire hydrants, storm drains, drainage basins.

The Infrastructure Element in the City General Plan (City 2008) details the City's utilities and service systems, including water, wastewater, and solid waste. According to the General Plan, The City has adequate domestic water service, public wastewater lines, roads, schools, trash, public facilities, parks and recreation, fire and police services for the level of development projected by the City. Language from the General Plan is included in the sections below.

#### **Water Service**

Several different water purveyors serve the City. The City of Azusa Water Department provides basic service to the largest portion of Irwindale from its most northeasterly boundaries to Ornelas Street, including all of the Santa Fe Dam area located to the east of the San Gabriel River Freeway. Irwindale is now close to reaching its capacity with the Valley County Water District, located in the City of Baldwin Park. This District serves the southeasterly portion of the City as well as an area generally bounded by Arrow Highway, Live Oak Avenue, and the I-605 Freeway. California-American Water Company, located in the City of San Marino, serves the area north of the Buena Vista Channel to the Duarte boundary with potable water for domestic, landscaping, and fire protection purposes. Finally, the San Gabriel Valley Water Company, located in the City of El Monte, serves approximately 50 customers in the Vulcan's Durbin Pit area as well as the area generally located between Lower Azusa Road and Ramona Boulevard. The Southern California Water Company serves a portion of the westernmost part of the City north of Live Oak Avenue.

#### **Wastewater**

The Los Angeles County Sanitation Districts (LACSD) provide all of Irwindale's sewer services. The majority of the City is served by Sanitation District 22; with a small portion of its southwestern area served by District 15. The District's trunk sewer lines extend throughout the City, with no under-served areas. The Los Angeles County Sewer Maintenance District, located in the City of Alhambra, provides maintenance for the City's six miles of sewers on a contract basis, including emergency services on a 24-hour basis.

#### **Solid Waste**

The City has an exclusive franchise agreement with Athens Services to provide mixed waste collection services and other available programs to its residents and business community. Several quarry sites throughout the City are designated for landfill use.

#### 4.19.2 Utilities and Service Systems (XIX) Environmental Checklist and Discussion

Wo	uld the Project:	Potentially Significant Impact	Less than Significant with Mitigation Incorporated	Less than Significant Impact	No Impact
a)	Require or result in the relocation or construction of new or expanded water, wastewater treatment or storm water drainage, electric power, natural gas, or telecommunications facilities, the construction or relocation of which could cause significant environmental effects?				

The Proposed Project would install connections to existing utility lines, including gas, water, and sewer, off Los Angeles Boulevard. Small encroachments into adjacent public rights of way of developed/paved streets to connect to existing utilities will be required to serve the Project. Trenching for new onsite utility lines will be required. Physical disturbance for the installation of these new utility lines would be limited. and largely indistinguishable from overall grading for development on the Proposed Project site. Impacts would be less than significant.

Wo	uld the Project:	Potentially Significant Impact	Less than Significant with Mitigation Incorporated	Less than Significant Impact	No Impact
b)	Have sufficient water supplies available to serve the project and reasonably foreseeable future development during normal, dry and multiple dry years?	$\boxtimes$			

The Proposed Project site is served by the Valley County Water District, which procures its water supplies primarily from the Main Basin and imported water. According to the District's 2015 Urban Water Management Plan (2016), the minimum water supplies available at the end of an average water year, a single dry year, and multiple dry years would be at least equal if not greater than the District's water demand. The Project proposes a 528,710 square foot industrial building on a speculative basis. As the future tenant(s) are unknown, a General Light Industrial use is conservatively assumed for purposes of water utility demand. This land use type would be expected to yield up 1,142 employees at the Proposed Project site<sup>1</sup>. As such, the Proposed Project may be subject to the provisions of Senate Bill 610 (Costa), which would require preparation of a Water Supply Assessment (WSA) to verify that the proposed development can be adequately served by water supplies without the need for new or expanded

<sup>&</sup>lt;sup>1</sup> Source: Building Area Per Employee by Business Type; U.S. Green Building Council (May 2008).

entitlements<sup>2</sup>. The availability of sufficient water supplies to serve the Proposed Project and potential need for a WSA shall be evaluated in the required EIR.

Wou	ıld the Project:	Potentially Significant Impact	Less than Significant with Mitigation Incorporated	Less than Significant Impact	No Impact
c)	Result in a determination by the wastewater treatment provider, which serves or may serve the project that it has adequate capacity to serve the project's projected demand in addition to the provider's existing commitments?				

Wastewater services are provided by LACSD, which owns and operates 11 wastewater facilities throughout Los Angeles County. Wastewater generated by the Proposed Project would be directed to the Joint Outfall System, which treats approximately 400 million gallons per day. As a speculative Industrial/Warehouse building project without an identified tenant(s), the anticipated daily wastewater generation from the Project is unknown. Based on the lack of a project-specific sewer capacity study and lack of a specific LACSD wastewater generation factor for General Industrial Use, the availability of adequate wastewater treatment capacity to serve the Proposed Project will be evaluated in the required EIR.

Wo	uld the Project:	Potentially Significant Impact	Less than Significant with Mitigation Incorporated	Less than Significant Impact	No Impact
d)	Generate solid waste in excess of State or local standards, or in excess of the capacity of local infrastructure, or otherwise impair the attainment of solid waste reduction goals?			$\boxtimes$	

Waste would be generated during the construction and operation phases of the Proposed Project. Construction waste would primarily consist of discarded materials and packaging. Based on the building square footage of 528,170 and the US EPA's construction waste generation factor of 4.34 pounds per s.f., approximately 1,146 tons of waste would be generated during the construction phase. Based on a Light Industrial waste generation factor of 41.64 pounds of waste per day per employee obtained from CalRecycle, the long-term, ongoing operation of the Proposed Project would generate approximately 0.27 tons of waste per day (CalRecycle, 2019). According to the City General Plan (2008), the City has adequate domestic water service, public wastewater lines, roads, schools, trash, public facilities, parks and recreation, fire and police services for the level of development projected by the City. A less than significant impact would occur.

SB 610 requires preparation of a Water Supply Assessment (WSA) for any "proposed industrial, manufacturing, or processing plant, or industrial park planned to house more than 1,000 persons, occupying more than 40 acres of land, or having more than 650,000 square feet of floor area."

Wou	ld the Project:	Potentially Significant Impact	Less than Significant with Mitigation Incorporated	Less than Significant Impact	No Impact
e)	Comply with federal, state, and local management and reduction statutes and regulations related to solid waste?				

The Proposed Project would be required to comply with all Resource Conservation and Recovery Act (RCRA) Regulations, including Title 40 of the Code of Federal Regulations (CFR), as well as City of Irwindale waste reduction programs. In accordance with Assembly Bill 341, the Project would be required to work with Athens Services to implement a commercial recycling program during the operational phase. Additionally, The Proposed Project will seek a Site Plan and Design Review Permit (DA), as well as grading and building permits from the City. The implementation of these programs would reduce the amount of solid waste generated be the Proposed Project and diverted to landfills. A less than significant impact would occur.

#### 4.20 Wildfire

#### 4.20.1 Environmental Setting

Government Code 51175-89 directs the California Department of Forestry and Fire Protection (CAL FIRE) to identify areas of very high fire hazard severity zones within Local Responsibility Areas (LRA). Mapping of the areas, referred to as Very High Fire Hazard Severity Zones (VHFHSZ), is based on data and models of, potential fuels over a 30 to 50-year time horizon and their associated expected fire behavior, and expected burn probabilities to quantify the likelihood and nature of vegetation fire exposure (including firebrands) to buildings.

The Proposed Project is located within a heavily industrialized area and is not in the immediate vicinity of any natural or wildlife areas. It is labeled in the Irwindale submap as non-VHFHSZ (CAL FIRE 2012).

#### 4.20.2 Wildfire (XX) Environmental Checklist and Discussion

lanc	cated in or near state responsibility areas or Is classified as very high fire hazard severity es, would the Project:	Potentially Significant Impact	Less than Significant with Mitigation Incorporated	Less than Significant Impact	No Impact
a)	Substantially impair an adopted emergency response plan or emergency evacuation plan?				

The Proposed Project is not located within or near a very high fire hazard severity zone. The Proposed Project is located within a heavily industrialized area and is not in the immediate vicinity of any natural or wildlife areas. It is labeled in the Irwindale submap as non-VHFHSZ (CAL FIRE 2012). Access to the Proposed Project is planned at multiple driveway locations on Los Angeles Street and at Rivergrade Road, thereby facilitating emergency response and evacuation, if necessary. A less than significant impact would occur. No further analysis of this subject is required.

land	cated in or near state responsibility areas or ds classified as very high fire hazard severity es, would the Project:	Potentially Significant Impact	Less than Significant with Mitigation Incorporated	Less than Significant Impact	No Impact
b)	Due to slope, prevailing winds, and other factors, exacerbate wildfire risks, and thereby expose project occupants to, pollutant concentrations from a wildfire or the uncontrolled spread of a wildfire?				
Proje wildli	Proposed Project is not located within or near a very he ct is located within a heavily industrialized area and is fe areas. It is labeled in the Irwindale submap as nonct would occur. No further analysis of this subject is re	not in the in VHFHSZ (CAI	nmediate vicinity	of any natu	ıral or
land	ecated in or near state responsibility areas or ds classified as very high fire hazard severity es, would the Project:	Potentially Significant Impact	Less than Significant with Mitigation Incorporated	Less than Significant Impact	No Impact
c)	Require the installation or maintenance of associated infrastructure (such as roads, fuel breaks, emergency water sources, power lines or other utilities) that may exacerbate fire risk or that may result in temporary or ongoing impacts to the environment?				
Proje prope vege	Proposed Project is not located within or near a very hoct is located within a heavily industrialized area and wosed industrial use. However, the Proposed Project is tation or wildlife areas. It is labeled in the Irwindale sus significant impact would occur. No further analysis is	rill require uti not in the im bmap as non	lity connections mediate vicinity	to serve the	e ral
land	ocated in or near state responsibility areas or ds classified as very high fire hazard severity es, would the project, would the Project:	Potentially Significant Impact	Less than Significant with Mitigation Incorporated	Less than Significant Impact	No Impact
d)	Expose people or structures to significant risks, including downslope or downstream flooding or landslides, as a result of runoff, post-fire slope instability, or drainage changes?			$\boxtimes$	

Project is located within a heavily industrialized area and is not in the immediate vicinity of any natural or wildlife areas. It is labeled in the Irwindale submap as non-VHFHSZ (CAL FIRE 2012). A less than significant impact would occur. No further analysis is required.

### 4.21 Mandatory Findings of Significance

### 4.21.1 Mandatory Findings of Significance (XXI) Environmental Checklist and Discussion

Does	s the Project:	Potentially Significant Impact	Less than Significant with Mitigation Incorporated	Less than Significant Impact	No Impact	
a)	Have the potential to substantially degrade the quality of the environment, substantially reduce the habitat of a fish or wildlife species, cause a fish or wildlife population to drop below self-sustaining levels, threaten to eliminate a plant or animal community, substantially reduce the number or restrict the range of a rare or endangered plant or animal or eliminate important examples of the major periods of California history or prehistory?					
Based on evaluation and discussions contained in this Initial Study, the Proposed Project would have a potentially significant impact in the following issue areas: air quality, cultural resources, greenhouse gas emissions, hazards and hazardous materials, hydrology and water quality, land use and planning, noise, transportation and traffic, and utilities and service systems. These environmental issue areas will be evaluated in the EIR and mitigation measures presented as appropriate.						
Does	s the Project:	Potentially Significant Impact	Less than Significant with Mitigation Incorporated	Less than Significant Impact	No Impact	
b)	Have impacts that are individually limited, but cumulatively considerable? ("Cumulatively considerable" means that the incremental effects of a project are considerable when viewed in connection with the effects of past projects, the effects of other current projects, and the effects of probable future projects)?					
Cumulative impacts are potentially significant. The EIR will address the contribution of the Proposed Project to any identified cumulative impacts.						
Does	s the Project:	Potentially Significant Impact	Less than Significant with Mitigation Incorporated	Less than Significant Impact	No Impact	
c)	Have environmental effects that will cause substantial adverse effects on human beings, either directly or indirectly?					

Based on analysis provided in the Initial Study, there would be potentially significant impacts on human beings. Analysis of direct and indirect impacts to human beings, along with identification of any applicable mitigation measures, requires additional analysis in the required EIR.

THIS PAGE INTENTIONALLY LEFT BLANK

### SECTION 5.0 LIST OF PREPARERS

### 5.1 City of Irwindale

Lead Agency

Marilyn Simpson, Community Development Manager/City Planner

### **5.2 ECORP Consulting, Inc.**

CEQA Documentation/Air Quality/Greenhouse Gas/Noise

Tom Holm, Senior Environmental Planner/Project Manager

Jessie Dubus, Associate Environmental Scientist

Lindsay Liegler, Assistant Environmental Planner

Seth Myers, Air Quality and Noise Specialist

Wendy Blumel, Assistant Cultural Group Manager

Laura Hesse, Technical Editor

### 5.3 KOA Corporation

Transportation/Traffic

Brian Marchetti, Senior Transportation Planner

THIS PAGE INTENTIONALLY LEFT BLANK

### SECTION 6.0 BIBLIOGRAPHY

- California Department of Conservation (DOC). 2016. Online Farmland Mapping and Monitoring Program, Important Farmland Finder. Available at <a href="https://www.conservation.ca.gov/dlrp/fmmp">https://www.conservation.ca.gov/dlrp/fmmp</a>. Accessed 11 April 2019.
- California Department of Forestry and Fire Protection (CAL FIRE). 2012. Fire Hazard Severity Zone Mapping. Irwindale LRA. Available at <a href="http://www.fire.ca.gov/fire-prevention/fhsz-maps-losangeles.">http://www.fire.ca.gov/fire-prevention/fhsz-maps-losangeles.</a> Accessed 31 May 2019.
- CalRecycle. 2019. Estimated Solid Waste Generation Rates. Available at <a href="https://www2.calrecycle.ca.gov/WasteCharacterization/General/Rates">https://www2.calrecycle.ca.gov/WasteCharacterization/General/Rates</a>. Accessed 25 June 2019.
- California Department of Transportation (Caltrans). 2011. California Scenic Highway Mapping System Website. Available at: http://www.dot.ca.gov/hq/LandArch/16\_livability/scenic\_highways/. Accessed 10 April 2019.
- City of Irwindale (City). June 2008. City of Irwindale 2020 General Plan. Available at <a href="http://www.ci.irwindale.ca.us/DocumentCenter/View/38">http://www.ci.irwindale.ca.us/DocumentCenter/View/38</a>. Accessed 10 April 2019.
- Dudek. May 2019. Historic Resources Inventory Report for the 13131 Los Angeles Avenue Warehouse Project, City of Irwindale, Los Angeles County, California.
- U.S. Green Building Council. May 2008. Building Area Per Employees by Business Type. <a href="http://www.usgbc.org">http://www.usgbc.org</a>
- Los Angeles County Sanitation Districts. Loadings for Each Class of Land Use. Available at <a href="https://www.lacsd.org/civicax/filebank/blobdload.aspx?blobid=3531">https://www.lacsd.org/civicax/filebank/blobdload.aspx?blobid=3531</a>. Accessed 25 June 2019.
- Leymaster Environmental Consulting, LLC. July 2018. Phase I Environmental Site Assessment Report for 13131 Los Angeles Street, Irwindale, California 91706.
- National Audubon Society. 2019. Guide to North American Birds. Audubon Field Guide. Available at <a href="https://www.audubon.org/field-guide/bird">https://www.audubon.org/field-guide/bird</a>. Accessed 11 April 2019.
- Southern California Geotechnical (SCG). November 2018. Geotechnical Investigation Proposed Warehouse 13131 Los Angeles Street Irwindale, California for Duke Realty.
- U.S. Department of Agriculture (USDA) Web Soil Survey. 2019. Web Soils Viewer. Available at <a href="https://websoilsurvey.sc.egov.usda.gov/App/HomePage.htm">https://websoilsurvey.sc.egov.usda.gov/App/HomePage.htm</a> Accessed 11 April 2019.
- U.S. Environmental Protection Agency (USEPA). 2009. Estimating 2003 Building-Related Construction and Demolition Amounts. Available at <a href="https://www.epa.gov/sites/production/files/2017-09/documents/estimating2003buildingrelatedcanddmaterialsamounts.pdf">https://www.epa.gov/sites/production/files/2017-09/documents/estimating2003buildingrelatedcanddmaterialsamounts.pdf</a>. Accessed 25 June 2019.

Valley County Water District. June 2016. 2015 Urban Water Management Plan. Available at http://www.vcwd.org/uploads/file/Volume%20I%20-%20FINAL%202015%20UWMP%20VCWD.pdf. Accessed 25 June 2019.

THIS PAGE INTENTIONALLY LEFT BLANK