City of Redlands Orange Avenue Luxury Apartments Project Initial Study/Mitigated Negative Declaration

Appendix C: Cultural Resources Supporting Information



HISTORICAL/ARCHAEOLOGICAL RESOURCES SURVEY REPORT

APNS 0292-167-08, -11, -12, -13, -18, AND -25 AND 0292-168-03 AND -16

City of Redlands San Bernardino County

For Submittal to:

Development Services Department, Planning Division City of Redlands 35 Cajon Street, Suite 20 Redlands, CA 92373

Prepared for:

Lilburn Corporation 1905 Business Center Drive San Bernardino, CA 92408

Prepared by:

CRM TECH 1016 East Cooley Drive, Suite A/B Colton, CA 92324

Bai "Tom" Tang, Principal Investigator Michael Hogan, Principal Investigator

January 5, 2018 Revised July 18, 2018 CRM TECH Contract No. 3287 Title: Historical/Archaeological Resources Survey Report: APNs 0292-167-08,

-11, -12, -13, -18, and -25 and 0292-168-03 and -16, City of Redlands,

San Bernardino County, California

Author(s): Bai "Tom" Tang, Principal Investigator/Historian/Architectural Historian

Terri Jacquemain, Historian/Architectural Historian

Daniel Ballester, Archaeologist

Consulting Firm: CRM TECH

1016 East Cooley Drive, Suite A/B

Colton, CA 92324 (909) 824-6400

Date: January 5, 2018; revised July 18, 2018

For Submittal to: Development Services Department, Planning Division

City of Redlands

35 Cajon Street, Suite 20 Redlands, CA 92373 (909) 798-7555

Prepared for: Cheryl A. Tubbs

Lilburn Corporation

1905 Business Center Drive San Bernardino, CA 92408

(909) 890-1818

USGS Quadrangle: Redlands, Calif., 7.5' quadrangle (Rancho San Bernardino land grant; T1S

R3W, San Bernardino Baseline and Meridian)

Project Size: Approximately 16.2 acres

Keywords: West Redlands; Eastern San Bernardino Valley; Phase I historical/

archaeological resources survey; single-family residences at 139, 149, and 159 Alabama Street and 1600 Orange Avenue, ca. 1932-1948; Site 36-029388 (Morey Arroyo); no "historical resources" or "tribal cultural

resources" under CEQA provisions

MANAGEMENT SUMMARY

Between November 2017 and January 2018, at the request of the Lilburn Corporation, CRM TECH performed a cultural resources study on approximately 16.2 acres of rural land in the western portion of the City of Redlands, San Bernardino County, California. The study is part of the environmental review process for the proposed demolition of existing buildings and other features on the property in anticipation of future redevelopment. The project area consists of Assessor's Parcel Nos. (APNs) 0292-167-08, -11, -12, -13, -18, and -25 and 0292-168-03 and -16, located on the west side of Alabama Street at the intersection of Orange Avenue, in a portion of the Rancho San Bernardino land grant lying within T1S R3W, San Bernardino Baseline and Meridian.

The City of Redlands, as the lead agency for the project, required the study in compliance with the California Environmental Quality Act (CEQA). The purpose of the study is to provide the City with the necessary information and analysis to determine whether the proposed project would cause substantial adverse changes to any "historical resources," or "tribal cultural resources," as defined by CEQA, that may exist in or around the project area. In order to identify such resources, CRM TECH conducted a historical/archaeological resources records search, pursued historical background research, contacted local historical organizations and Native American representatives, and carried out a systematic field survey.

As a result of these research procedures, an extension of Site 36-029388, which represents a partially improved natural drainage known as the Morey Arroyo, and four residential buildings dating to the 1932-1948 era, one of them with an associated citrus grove, were identified and recorded within the project area. Although historical in origin, none of these properties appears to meet CEQA's definition of a "historical resource." Also noted within or adjacent to the project area were three buildings that postdate 1976 (including two additional residences and a commercial building), a circa 1952 building foundation with no associated deposits of historic-period artifacts, and three streets of historical origin but retaining no distinctively historical characteristics. None of these properties was considered a potential "historical resource." No potential "tribal cultural resources" were encountered throughout the course of the study.

Based on the research results summarized above, CRM TECH concludes that no "historical resources" or "tribal cultural resources" are known to be present within or adjacent to the project area. Accordingly, CRM TECH recommends to the City of Redlands a finding of *No Impact* regarding cultural resources, pending the completion of Native American consultation process by the City pursuant to Assembly Bill 52 to ensure the proper identification of potential "tribal cultural resources." No additional cultural resources investigation is recommended for this project unless development plans undergo such changes as include areas not covered by this study. If buried cultural materials are encountered inadvertently during any earth-moving operations associated with the project, all work within 50 feet of the discovery should be halted or diverted until a qualified archaeologist can evaluate the nature and significance of the finds.

TABLE OF CONTENTS

MANAGEMENT SUMMARY	1
INTRODUCTION	
SETTING	Δ
Current Natural Setting	4
Cultural Setting	4
Prehistoric Context	4
Ethnohistoric Context	6
Historic Context	6
RESEARCH METHODS	7
Historical/Archaeological Resources Records Search	7
Consultation with Native American Representatives	8
Consultation with Local Community Representatives	8
Historical Research	8
Field Survey	8
RESULTS AND FINDINGS	
Previous Cultural Resources Studies in the Vicinity	10
Native American Input	12
Local Community Input	13
Historical Overview of the Project Area	13
Potential Historical Resources in the Project Area	16
DISCUSSION	18
Definition	18
Evaluation	19
Site 36-029388 (Morey Arroyo)	19
Residences at 139, 149, and 159 Alabama Street and 1600 Orange Avenue	
CONCLUSION AND RECOMMENDATIONS	20
REFERENCES	21
APPENDIX 1: Personnel Qualifications	24
APPENDIX 2: Correspondence with Native American Representatives	
APPENDIX 3: Correspondence with Local Community Representatives	41
APPENDIX 4: Site Record Forms	44

LIST OF FIGURES

	Project vicinity	
Figure 2.	Project area	. 2
Figure 3.	Aerial view of the project area	. 3
	Typical landscapes in the project area	
Figure 5.	Level of field survey coverage	. 9
Figure 6.	Previous cultural resources studies	11
Figure 7.	The project area and vicinity in 1852-1879	14
Figure 8.	The project area and vicinity in 1898-1899	14
Figure 9.	The project area and vicinity in 1939	15
Figure 10	. The project area and vicinity in 1952-1954	15
Figure 11	. Morey Arroyo in the project area	16
Figure 12	. Historic-period buildings in the project area	17

INTRODUCTION

Between November 2017 and January 2018, at the request of the Lilburn Corporation, CRM TECH performed a cultural resources study on approximately 16.2 acres of rural land in the western portion of the City of Redlands, San Bernardino County, California (Fig. 1). The study is part of the environmental review process for the proposed demolition of existing buildings and other features on the property in anticipation of future redevelopment. The project area consists of Assessor's Parcel Nos. (APNs) 0292-167-08, -11, -12, -13, -18, and -25 and 0292-168-03 and -16, located on the west side of Alabama Street at the intersection of Orange Avenue, in a portion of the Rancho San Bernardino land grant lying within T1S R3W, San Bernardino Baseline and Meridian (Figs. 2, 3).

The City of Redlands, as the lead agency for the project, required the study in compliance with the California Environmental Quality Act (CEQA; PRC §21000, et seq.). The purpose of the study is to provide the City with the necessary information and analysis to determine whether the proposed project would cause substantial adverse changes to any "historical resources," or "tribal cultural resources," as defined by CEQA, that may exist in or around the project area.

In order to identify such resources, CRM TECH conducted a historical/archaeological resources records search, pursued historical background research, contacted local historical organizations and Native American representatives, and carried out a systematic field survey. The following report is a complete account of the methods, results, and final conclusion of the study. The professional qualifications of personnel who participated in the study are included in Appendix 1.

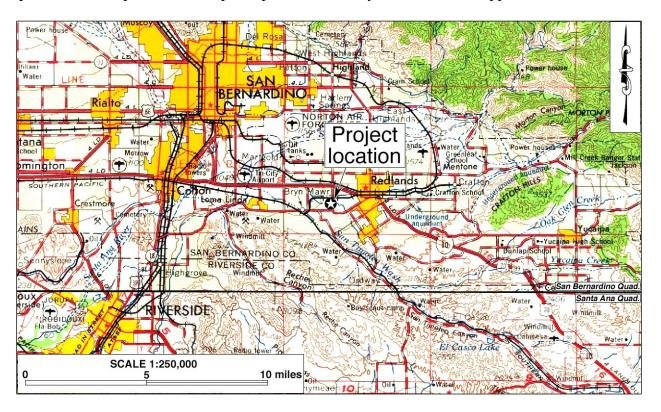


Figure 1. Project vicinity. (Based on USGS San Bernardino and Santa Ana, Calif., 1:250,000 quadrangles [USGS 1969; 1979])

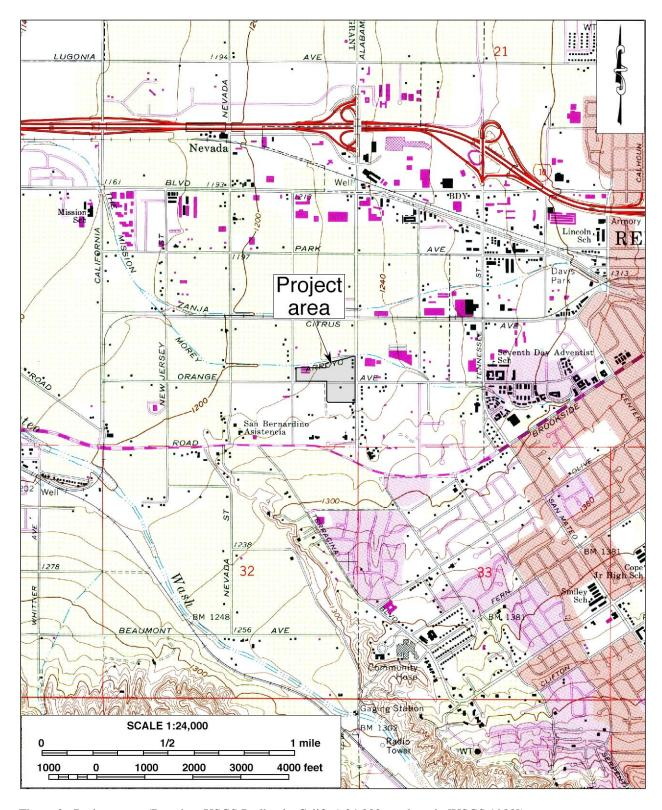


Figure 2. Project area. (Based on USGS Redlands, Calif., 1:24,000 quadrangle [USGS 1988])



Figure 3. Aerial view of the project area. (Based on Google Earth imagery)

SETTING

CURRENT NATURAL SETTING

The City of Redlands is located in the eastern portion of the San Bernardino Valley, a broad inland valley defined by the San Gabriel and San Bernardino Mountain Ranges on the north and a series of low rocky hills on the south. Geologically, the San Bernardino Valley lies on the northern rim of the Peninsular Ranges geomorphic province, adjacent to the Transverse Ranges province. The natural environment of the region is characterized by its temperate Mediterranean climate, with low temperatures in January averaging 35° Fahrenheit and high temperatures in July averaging 90°. Precipitation is typically less than 20 inches annually, falling mostly between November and April.

The 16.2-acre project area consists of eight parcels ranging in size from approximately 0.67 acre to three acres. The irregularly shaped tract spans from Alabama Street on the east to Iowa Street on the west, and is bisected by Orange Avenue in the east-west direction. On the south and the north, it is bounded by residential properties of both rural and suburban characters and by a drainage known as the Morey Arroyo, respectively. The surrounding area remains largely agrarian in character, but recent suburban development has brought a densely populated single-family residential neighborhood immediately to the southwest of the project area and two apartment complexes to the east, across Alabama Street (Fig. 3).

Six of the eight parcels in the project area are on the north side of Orange Avenue, collectively measuring 10.75 acres and containing six residential buildings with ancillary structures, a citrus grove, a concrete building foundation, and a landscaping business known as American Landscape and Maintenance (Figs. 3, 4). The other two parcels, totaling 5.44 acres, are situated on the south side of Orange Avenue and are currently vacant (Figs. 3, 4). Past construction and agricultural activities have left the ground surface highly disturbed throughout the project area. Consequently, the terrain is relatively level but features some lows mounds, particularly on the two vacant lots.

Elevations in the project area range approximately from 1,215 feet to 1,240 feet above mean sea level. The existing vegetation consists mostly of introduced species, such as citrus trees in the grove and landscaping plants around the buildings, with a scattered growth of tumbleweeds, foxtails, wild mustard, and other small grasses and shrubs in the open areas. Soils over most of the project area consist of a medium brown, fine- to medium-grained sands with some silt and small rocks, while light grey, fine- to coarse-grained sands are found along the arroyo on the northern end.

CULTURAL SETTING

Prehistoric Context

The earliest evidence of human occupation in inland southern California was discovered below the surface of an alluvial fan in the northern portion of the Lakeview Mountains, overlooking the San Jacinto Valley, with radiocarbon dates clustering around 9,500 B.P. (Horne and McDougall 2008). Another site found near the shoreline of Lake Elsinore, close to the confluence of Temescal Wash and the San Jacinto River, yielded radiocarbon dates between 8,000 and 9,000 B.P. (Grenda 1997). Additional sites with isolated Archaic dart points, bifaces, and other associated lithic artifacts from



Figure 4. Typical landscapes in the project area. *Clockwise from top left*: residences along Alabama Street; citrus grove; landscaping business; open land south of Orange Avenue. (Photographs taken on December 12, 2017)

the same age range have been found in the nearby Cajon Pass area, typically atop knolls with good viewsheds (Basgall and True 1985; Goodman and McDonald 2001; Goodman 2002; Milburn et al. 2008).

The cultural history of southern California has been summarized into numerous chronologies, including the works of Chartkoff and Chartkoff (1984), Warren (1984), and others. The prehistory of Riverside County specifically has been addressed by O'Connell et al. (1974), McDonald, et al. (1987), Keller and McCarthy (1989), Grenda (1993), Goldberg (2001), and Horne and McDougall (2008). Although the beginning and ending dates of different cultural horizons vary regionally, the general framework of the prehistory of inland southern California can be divided into three primary periods:

- Paleoindian Period (ca. 18,000-9,000 B.P.): Native peoples of this period created fluted spearhead bases designed to be hafted to wooden shafts. The distinctive method of thinning bifaces and spearhead preforms by removing long, linear flakes leaves diagnostic Paleoindian markers at tool-making sites. Other artifacts associated with the Paleoindian toolkit include choppers, cutting tools, retouched flakes, and perforators. Sites from this period are very sparse across the landscape and most are deeply buried.
- Archaic Period (ca. 9,000-1,500 B.P.): Archaic sites are characterized by abundant lithic scatters of considerable size with many biface thinning flakes, bifacial preforms broken during

- manufacture, and well-made groundstone bowls and basin metates. As a consequence of making dart points, many biface thinning waste flakes were generated at individual production stations, which is a diagnostic feature of Archaic sites.
- Late Prehistoric Period (ca. 1,500 B.P.-contact): Sites from this period typically contain small lithic scatters from the manufacture of small arrow points, expedient groundstone tools such as tabular metates and unshaped manos, wooden mortars with stone pestles, acorn or mesquite bean granaries, ceramic vessels, shell beads suggestive of extensive trading networks, and steatite implements such as pipes and arrow shaft straighteners.

Ethnohistoric Context

The Redlands area lies in the traditional homeland of the Serrano Indians, although the Native population found in the area at the time of European contact are believed to have been Gabrielino from the San Gabriel Valley, who were later succeeded by a Mountain Cahuilla group from the San Jacinto and Santa Rosa Mountains around 1846 (Strong 1929:8). The Serrano ancestral territory is centered at the San Bernardino Mountains, but also includes a portion of the San Bernardino Valley and the southern rim of the Mojave Desert, extending from today's Victorville eastward to Twentynine Palms. The name "Serrano" derives from a Spanish term meaning "mountaineer" or "highlander." The basic written sources on Serrano culture are Kroeber (1925), Strong (1929), and Bean and Smith (1978).

Prior to European contact, the Serrano were primarily gatherers and hunters, and occasional fishers, who settled mostly where flowing water emerged from the mountains. They were loosely organized into exogamous clans, which were led by hereditary heads, and the clans in turn were affiliated with one of two exogamous moieties. The exact nature of the clans, their structure, function, and number are not known, except that each clan was the largest autonomous political and landholding unit, the core of which was the patrilineage. There was no pan-tribal political union among the clans. Despite their linguistic differences from the Serrano, the Gabrielino and Cahuilla societies exhibited many of the same characteristics in social organization and material culture.

Although contact with Europeans may have occurred as early as 1771 or 1772, Spanish influence on Native lifeways in this area was negligible until the 1810s, when a mission *asistencia* was established on the western edge of present-day Redlands. Between then and the end of the mission era in 1834, almost all of the Native Americans in the area were removed to the nearby missions, including most of the Serrano in the San Bernardino Mountains. At present, most Serrano descendants are found on the San Manuel and the Morongo Indian Reservations, where they participate in ceremonial and political affairs with other Native American groups on an interreservation basis.

Historic Context

The San Bernardino Valley, including the Redlands area, received its first European visitors in 1772, when a small force of Spanish soldiers traveled through the area under the command of Pedro Fages, the military *comandante* of Alta California (Beck and Haase 1974:15). Following the establishment of Mission San Gabriel in 1771, the San Bernardino Valley became nominally a part of the vast landholdings of that mission. The name "San Bernardino" was bestowed on the valley when the San Bernardino *asistencia*, along with a mission rancho bearing the same name, was officially

established in 1819, originally on the north side of present-day Mission Road in nearby Loma Linda (Lerch and Haenszel 1981).

Historically, the project area was part of "Old San Bernardino," the site of the earliest non-Native settlement in the eastern San Bernardino Valley. It was centered around the adobe storehouse of Rancho San Bernardino, and extended from the easternmost portion of Loma Linda to the westernmost portion of Redlands (Hall 1888). In 1842, after secularization of the mission system, the Mexican authorities in Alta California granted Rancho San Bernardino, along with several other adjacent former mission ranchos, to members of a prominent Los Angeles family, the Lugos (Schuiling 1984:34). After nine years of cattle raising on their 35,000-acre domain, the Lugo family sold the entire rancho in 1851 to Amasa M. Lyman and Charles C. Rich, leaders of a Mormon colony that was to become today's City of San Bernardino (*ibid*.:45).

In the early 1880s, Frank E. Brown and Edward G. Judson purchased a portion of the rancho and, combining it with other land acquisitions in the vicinity, founded the town of Redlands (Schuiling 1984:86). To ensure a reliable water supply for the new colony, in 1883-1884 Brown and Judson constructed the Bear Valley Reservoir in the San Bernardino Mountains for the exclusive use of Redlands settlers (*ibid.*). Amid the great southern California land boom of the 1880s and the rapid growth of a thriving citrus industry, the Redlands colony incorporated in 1888 and soon became the best-known winter retreat in the nation (*ibid.*:87). The influx of affluent winter residents from the eastern United States perpetuated for Redlands a popular image characterized by vast stretches of citrus groves surrounding the elegant mansions of the gentlemen farmers.

Since the mid-20th century, with the increasing diversification of Redlands' economic livelihood, much of the once extensive citrus acreage has given way to urban expansion. Over the last few decades of the 20th century, like many other former small rural towns in southern California, Redlands increasingly took on the characteristics of a "bedroom community." Nevertheless, the "citrus culture" that developed during the late 19th and early 20th centuries continues to be an integral part of the City's identity to the present time.*

RESEARCH METHODS

HISTORICAL/ARCHAEOLOGICAL RESOURCES RECORDS SEARCH

On November 14, 2017, CRM TECH archaeologist Nina Gallardo conducted the records search at the South Central Coastal Information Center (SCCIC), California State University, Fullerton, which is the State of California's official cultural resource records repository for San Bernardino County. During the records search, Gallardo examined maps, records, and electronic databases at the SCCIC for previously identified cultural resources and existing studies within a one-mile radius of the project area. Previously identified cultural resources include properties designated as California Historical Landmarks, Points of Historical Interest, or San Bernardino County Historical Landmarks, as well as those listed in the National Register of Historic Places, the California Register of Historical Resources, or the California Historical Resources Inventory.

^{*} For further information on the history of Redlands, see Schuiling (1984), Moore (1987), and Burgess and Gonzales (2004).

CONSULTATION WITH NATIVE AMERICAN REPRESENTATIVES

On November 8, 2017, CRM TECH submitted a written request to the State of California's Native American Heritage Commission (NAHC) for a records search in the commission's sacred lands file. Following the NAHC's recommendations and previously established consultation protocol, CRM TECH further contacted a total of 26 Native American representatives in the region in writing on November 16-21 for additional information on potential Native American cultural resources in the project vicinity. Correspondence between CRM TECH and the Native American representatives is attached to this report in Appendix 2.

CONSULTATION WITH LOCAL COMMUNITY REPRESENTATIVES

As a part of the research procedures, CRM TECH historian/architectural historian Terri Jacquemain contacted the leading local history groups in the Redlands area to seek community input on the identification of potential cultural resources and possible historic preservation concerns over the proposed project. In all, three organizations were contacted in writing and by telephone on December 15-22, 2017, including the City of Redlands Historic and Scenic Preservation Commission, the Redlands Historical Museum Association, and the Redlands Area Historical Society. Records of the consultation efforts are presented in Appendix 3.

HISTORICAL RESEARCH

Historical research for this study was completed in two phases. The preliminary background research was conducted by CRM TECH principal investigator Bai "Tom" Tang on the basis of published literature in local and regional history, U.S. General Land Office (GLO) land survey plat maps dated 1858-1880, U.S. Geological Survey (USGS) topographic maps dated 1901-1988, and aerial photographs taken in 1938-2016. The historic maps are collected at the Science Library of the University of California, Riverside, and the California Desert District of the U.S. Bureau of Land Management, located in Moreno Valley. The aerial photographs are available at the NETR Online website and through the Google Earth software.

After the identification of historic-era buildings in the project area, Terri Jacquemain pursued more specific and in-depth research on the history of these buildings. Sources consulted during this phase of the research included primarily the archival records of the County of San Bernardino and the City of Redlands, particularly property tax assessment records and building safety records, various online genealogical databases, and materials on file at the Arda Haenszel California Room, Norman F. Feldhym Central Library, San Bernardino, and the Heritage Room, A.K. Smiley Public Library, Redlands.

FIELD SURVEY

On December 12, 2017, CRM TECH archaeologist Daniel Ballester carried out the archaeological field survey of the project area. Approximately 85% of the property was surveyed at an intensive level (Fig. 5) by walking a series of parallel north-south transects spaced 15 meters (approx. 50 feet) apart. Where regular transects were impracticable, such as around the existing buildings and structures, the survey route remained as close to the transect system as possible. The remaining 15%

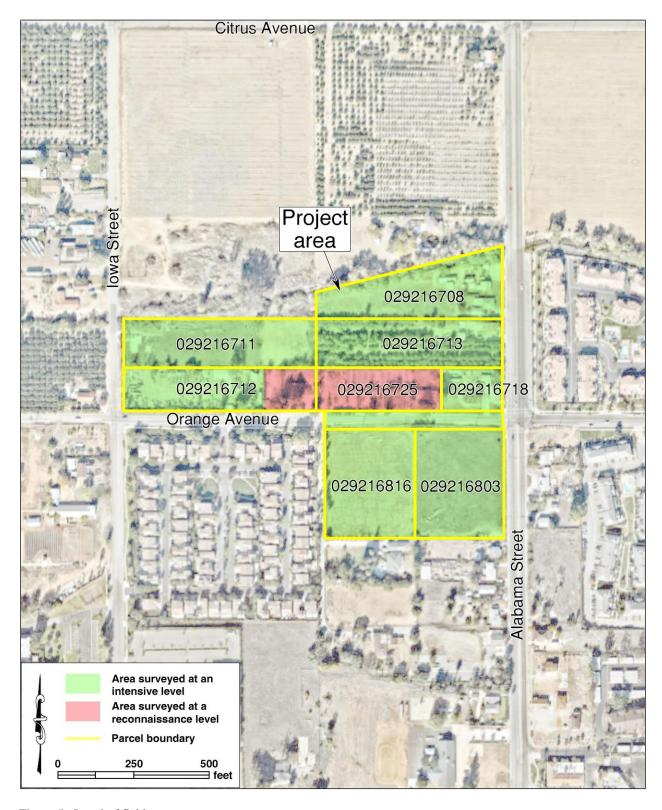


Figure 5. Level of field survey coverage.

of the project area, representing parcels or portions of parcels to which full access could not be obtained, was surveyed at a reconnaissance level through a visual inspection from the perimeters (Fig. 5). Given the relatively small sizes of the inaccessible areas and the extend of past ground disturbances at these locations, the field method was considered to be adequate.

In this way, the ground surface in the entire project area was systematically examined for any evidence of human activities dating to the prehistoric or historic period (i.e., 45 years ago or older). Ground visibility ranged from poor (0-25%) to excellent $(\geq 90\%)$ depending on the density of vegetation growth and other ground covering, such as concrete and gravel. In light of past disturbances, the ground visibility was determined to be adequate for the purpose of the archaeological survey.

In conjunction with the archaeological survey, on December 5, 2017, Terri Jacquemain completed a field inspection of all existing buildings and other built-environment features in the project area, and performed field recordation procedures on those that appeared to be more than 45 years old and retained at least a recognizable level of historical characteristics. In order to facilitate the proper recordation and evaluation of such features, Jacquemain made detailed notations and preliminary photo-documentation of their structural and architectural characteristics and current conditions. The resulting field data, including descriptions, location maps, UTM coordinates, and photographs, were then compiled into a standard site record forms for submittal to the California Historical Resources Inventory.

RESULTS AND FINDINGS

PREVIOUS CULTURAL RESOURCES STUDIES IN THE VICINITY

According to SCCIC records, the project area had not been surveyed for cultural resources prior to this study, and no cultural resources had been recorded on or adjacent to the property. Outside the project boundaries but within a one-mile radius, more than 60 cultural resources studies completed between 1974 and 2015 have been reported to the SCCIC. The majority of the studies were clustered to the west of the project location (Fig. 6), attesting to the increased development activities on former citrus land in the "Old San Bernardino" area since CEQA guidelines were implemented in the 1970s.

As a result of these and other similar studies in the vicinity, a total of 54 historical/archaeological sites and one isolate—i.e., a locality with fewer than three objects—were previously recorded within the one-mile radius. Among these, only one of the sites and the isolate of prehistoric—i.e., Native American—origin. The site, designated 36-011854, was described as a temporary camp with a hearth feature, located roughly 0.75 miles to the west of the project area, and the isolate, 36-060202, consisted of two manos found roughly a half-mile to the southwest.

The other 53 recorded sites dated to the historic period. One of these, 36-029388, represented an improved segment of the Morey Arroyo, which was recorded during a 2014-2015 survey near the intersection of New Jersey Street and Citrus Avenue, approximately a half-mile northwest of the project area (McKenna 2015a). That segment of the Morey Arroyo was described as a "drainage

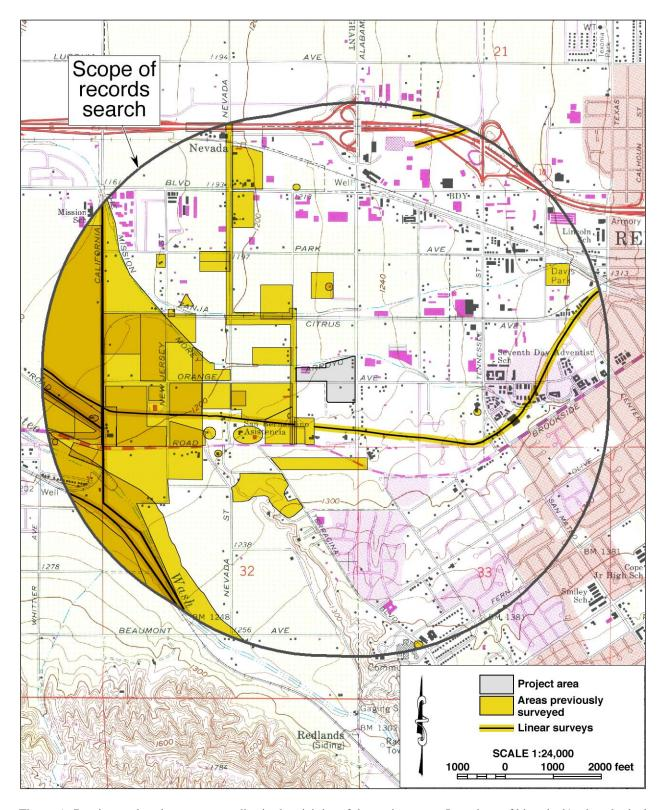


Figure 6. Previous cultural resources studies in the vicinity of the project area. Locations of historical/archaeological sites are not shown as a protective measure.

channel established within a natural arroyo...[that] has been maintained and improved over the years, with the addition of signage, railings and periodic dredging" (McKenna 2015a:2). The 2014-2015 study concluded that 36-029388 did not meet any of the federal, state, or local criteria to be considered historically significant (McKenna 2015b:54, 57). Nevertheless, the Morey Arroyo extends runs along a portion of the northern boundary of the project area, as mentioned above, and will be discussed further below.

Among the remaining historic-period sites were a number of residential buildings, structural foundations, roads, and refuse scatters, along with such singular sites as the Mill Creek Zanja, the San Bernardino Asistencia, the Barton Villa, the Bryn Mawr Townsite, the Redlands Central Railway (Dinky) Alignment, and the Redlands Community Hospital. Other than the extension of Site 36-029388, none of the recorded cultural resources was found in the immediate vicinity of the project area. Therefore, they require no further consideration during this study.

NATIVE AMERICAN INPUT

In response to CRM TECH's inquiry, the NAHC reported in a letter dated November 9, 2017, that the sacred lands record search identified unspecified Native American cultural resources that may be impacted by the project, and recommended that the San Manuel Band of Mission Indians be contacted for further information on these resources. In addition, the NAHC recommended that other tribes in the region be consulted as well, and provided a referral list of 20 potential contacts (see App. 2).

Upon receiving the NAHC's reply, CRM TECH contacted the San Manuel Band by e-mail on November 16, 2017, to seek the tribe's input regarding any Native American cultural resources in the project vicinity. On November 21, CRM TECH sent written requests for comments to 19 of the 20 individuals on the NAHC's referral list and the organizations they represent. The other person on the list, John Perada of the Los Coyotes Band of Cahuilla and Cupeño Indians, no longer serves as spokesperson for the tribe on cultural resources issues, according to previous responses from the Los Coyotes Band. In the meantime, as recommended by the appropriate tribal government staff, the following seven designated spokespersons for the tribes were also contacted:

- David L. Saldivar, Tribal Government Affairs Manager, Augustine Band of Cahuilla Indians;
- Judy Stapp, Director of Cultural Affairs, Cabazon Band of Mission Indians;
- Bobby Ray Esparza, Cultural Director, Cahuilla Band of Indians;
- Raymond Huaute, Cultural Resource Specialist, Morongo Band of Mission Indians;
- Chris Devers, Cultural Liaison, Pauma Band of Luiseño Indians;
- Jessica Mauck, Cultural Resources Analyst, San Manuel Band of Mission Indians;
- Gabriella Rubalcava, Environmental Director, Santa Rosa Band of Cahuilla Indians;

As of this time, five tribal representatives have responded in writing (see App. 2). Among them, Judy Stapp of the Cabazon Band stated that the tribe had no specific archival information on any sites of Native American traditional cultural value in the project area. Chris Devers of the Puma Band indicated that the tribe would defer to San Manuel Band and nearby Cahuilla groups regarding this project.

Amanda Vance, Chairperson of the Augustine Band of Cahuilla Indians, wrote that the tribe was unaware of any specific cultural resources that may be affected by the proposed project but encouraged further consultation with other tribes in the vicinity. Meanwhile, she recommended that a qualified monitor to be present during any ground-disturbing activities during the project, and requested immediate notification of any cultural resources discoveries.

Jessica Mauck of the San Manuel Band stated that the project area was part of an area that is highly sensitive for tribal cultural resources due its proximity to the Mill Creek Zanja, the San Bernardino Asistencia, the Serrano/Cahuilla village of *Guachama* (at the original site of the asistencia near Mission Road), and other culturally significant sites. Ms. Mauck asked the project proponent and the City of Redlands to be informed of the heightened sensitivity and to anticipate requests for monitoring from multiple tribes.

Joseph Ontiveros, Cultural Resources Director for the Soboba Band of Luiseño Indians, found the project location to be within the tribe's traditional use area and an area considered to be culturally sensitive to the Soboba people. He requested further consultation with the project proponent and the City of Redlands, Native American monitoring of the project by a representative of the Soboba Band, and proper treatment of cultural remains discovered during the project. In addition, Mr. Ontiveros stated that data maintained by the Soboba Band identified "multiple areas of potential impact," and offered to share specific information during future consultation with the City.

LOCAL COMMUNITY INPUT

As noted above, the City of Redlands Historic and Scenic Preservation Commission, the Redlands Historical Museum Association, and the Redlands Area Historical Society were contacted for comments and concerns over the project. The contact was initiated by e-mail and/or telephone between December 15 and 22, 2017. Both the written correspondence and the telephone messages included a project description and contact information. The written correspondence also included an aerial map showing the project location and photographs of historic-era buildings identified on the property. To date, no response has been received from any of the three organizations.

HISTORICAL OVERVIEW OF THE PROJECT AREA

Sources consulted for this study indicate that the project area is located in the general vicinity of centers of activities during the Native American, Mission, Rancho, and Mormon periods in the history of the San Bernardino Valley, but remained entirely undeveloped until at least the 1910s, except perhaps as farmland (Figs. 7, 8; County Assessor 1895-1917). The Native American village of Guachama, where the padres from Mission San Gabriel formally established the San Bernardino Asistencia in 1819, was located approximately 1.5 miles to the northwest, on the north side of today's Mission Road in Loma Linda, as mentioned above (Lerch and Haenszel 1981; San Bernardino County Museum n.d.).

During the Mission period, the asistencia served mainly as an agricultural outpost for Mission San Gabriel (Lerch and Haenszel 1981). In 1820, the Guachama Indians constructed an irrigation ditch to bring water from its intake on Mill Creek near present-day Mentone to the area of the village and the asistencia's adobe storehouse (*ibid.*). Known as the Mill Creek Zanja, this ditch was the first

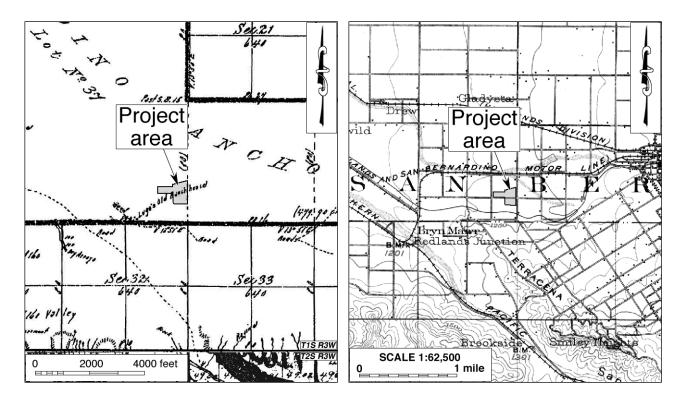


Figure 7. The project area and vicinity in 1852-1879. (Source: GLO 1858; 1880)

Figure 8. The project area and vicinity in 1898-1899. (Source: USGS 1901)

irrigation work—or any engineering project—to be completed in San Bernardino County (Beattie 1951:42; Haenszel and Reynolds 1975:10). The former course of the famed zanja, now no longer extant to the west of downtown Redlands, crossed Alabama Street some 700 feet south of the Orange Avenue, or just over 300 feet south of the project area (Hall 1888; San Bernardino County Museum n.d.).

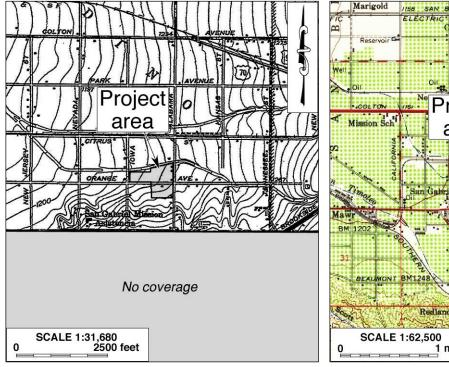
The San Bernardino Asistencia was moved in 1830 to what is now the northeast corner of Barton Road and Nevada Street, about a half-mile to the southwest of the project area, but the newly constructed 14-room adobe complex was abandoned in 1834, upon secularization of the mission system in Alta California (San Bernardino County Museum n.d.). The Lugo family subsequently secured the Rancho San Bernardino land grant in 1842, as mentioned above, and one of the grantees, Jose del Carmen Lugo, resided in the former asistencia buildings until the family sold the entire rancho to the newly arrived Mormon party in 1851 (*ibid.*).

After most of the Mormon settlers were recalled to Utah in 1857, Dr. Benjamin Barton, a well-known pioneer settler, purchased the former asistencia and the surrounding lands around 1859, and reportedly lived there until the completion of his mansion, Barton Villa, on adjacent land in 1867 (San Bernardino County Museum n.d.). During the 1850s, U.S. government surveyors conducted the first systematic land survey in the San Bernardino Valley and noted the presence of "Lugo's Old Ranchhouse" near a major wagon road (Fig. 7). The road was clearly a part of the San Bernardino-Sonora Road, one of the early transportation arteries across the southern California desert (State of California 1973). Today, the direct successors of this historic road in the project vicinity include Mission Road as well as nearby San Timoteo Canyon Road.

In the late 19th century, the project vicinity exhibited a typical rural settlement pattern for the time, featuring an extensive grid of roads lined by scattered buildings (Fig. 8). The three roads closest to the project area today, Orange Avenue, Alabama Street, and Iowa Street, were all in place by then, but no buildings or any other evidence of settlement or development activities were observed within the project boundaries (Fig. 8). During this time, the project area was used presumably as agricultural or grazing land.

Around 1923, the County of San Bernardino acquired flood easements for portions of the Morey Arroyo, but apparently not the segment lying along the northern boundary of the project area (McKenna 2015a:2. 4). According to local historian Tom Atchley (2017), the Morey Arroyo is a natural drainage that has been used as a storm run-off ditch since the 1800s, but has never been employed for irrigation. The name of the arroyo is a reference to David and Sarah Morey, who came to Redlands in 1882 (Hiltner 2010). David Morey was an engineer who aided in the design of the Big Bear Dam, and Sarah Morey was an enterprising horticulturist who developed a naval orange grove on their first property on Brookside Avenue, along the course of the drainage. As the story goes, Sarah Morey sold 20,000 saplings from the grove for a dollar each to finance the construction of the couple's magnificently opulent Victorian mansion at 190 Terracina Boulevard, built in 1890 (Atchley 2017). Both David and Sarah Morey had died by 1903 (Hiltner 2010).

By the late 1930s, several buildings had appeared in the project area, mostly along Alabama Street but with one of them along the south side of Orange Avenue (Figs. 9, 10). Their presence reflected the results of development activities by the Barton family through the Barton Land and Water Company, which began to subdivide the family's landholdings around 1917 (County Assessor 1913-



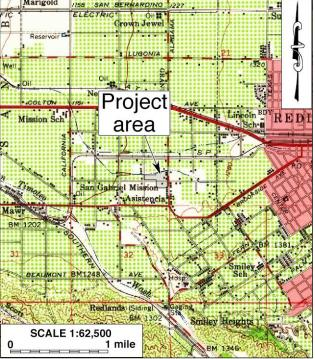


Figure 9. The project area and vicinity in 1939. (Source: USGS 1943)

Figure 10. The project area and vicinity in 1952-1954. (Source: USGS 1954)

1917). The Barton land was generally delineated first into numbered 20-acre lots, which were then further divided and sold mostly as five-acre parcels (County Assessor 1895-1917). The project area was among these smaller parcels acquired by individuals who soon built homes on the land (County Assessor 1918-1939). The rest of the land was often developed into small farms, including a citrus grove at 139 Alabama Street (APN 0292-167-13) that dates to circa 1938 and remains extant today (*ibid.*; NETR Online 1938).

While real property tax assessment records show some construction had occurred in the project area as early as 1917, the four modest single-family residences located at 139, 149, and 159 Alabama Street and 1600 Orange Avenue today evidently date to the 1932-1948 era, according to archival records, historic maps, and aerial photographs (Figs. 9, 10; County Assessor 1913-1951; n.d.; NETR Online 1938; 1959). During the historic period, they were occupied by owners and tenants whose occupations were almost invariably listed as "rancher" (Directory 1952). For additional information on the ownership and construction history for each of these four residential properties, see the site record forms in Appendix 4.

Two other buildings once located to the south of Orange Avenue were also apparently modest residences that predated 1938, but both of them were removed prior to 2002 (Figs. 9, 10; NETR Online1938; Google Earth 1994; 2002). Another residence from the historic period, located on Iowa Street and dating to circa 1952, was removed in 2012-2013, leaving only a concrete foundation (NETR Online 1938; 1959; Google Earth 1994-2013; County Assessor n.d.). The other buildings in the project area, including two residences and a commercial building housing the landscaping business, all located along the north side of Orange Avenue, were constructed in the years after 1976 (NETR Online 1968-1994; County Assessor n.d.).

POTENTIAL HISTORICAL RESOURCES IN THE PROJECT AREA

No evidence of any prehistoric cultural resources was encountered within or adjacent to the project area during the archaeological field survey. As stated previously, the ground surface in the project area has been disturbed extensively by agricultural operations and construction activities in the past, making it unlikely for any prehistoric or early historic cultural remains to survive intact.



Figure 11. Morey Arroyo (36-029388) in the project area, view to the west from Alabama Street. (Photograph taken on December 12, 2017)

During the field survey, the Morey Arroyo was observed lying partially within the project area, along the northern boundaries of APN 0292-167-08 and the westernmost portion of APN 0292-167-11. This segment of the arroyo was recorded as an extension of Site 36-029388, originally recorded about a halfmile to the northwest (McKenna 2015a; see App. 4). At this location, the Morey Arroyo is in an overgrown natural state, lined by mature but unkempt oak and eucalyptus tree and mostly filled with tangled vegetation, duff, and trash, with no engineering or recent clearing efforts apparent (Fig. 11).



Figure 12. Historic-period buildings in the project area. *Clockwise from top left*: 139, 149, and 159 Alabama Street, all looking to the west; 1600 Orange Avenue, view to the north. (Photographs taken on December 5, 2017)

The four residences at 139, 149, and 159 Alabama Street and 1600 Orange Avenue (APNs 0292-167-08, -13, and -18) are known to be more than 45 years of age, based on the results of the historical research, and demonstrate at least a recognizable level of historical characteristics (Fig. 12). These four buildings were recorded into the California Historical Resources Inventory, with the citrus grove accompanying the residence at 139 Alabama Street recorded as an associated feature (see App. 4). Although all of these buildings are modest in character, each of them exhibits design elements reflective of architectural styles that were popular during the early to mid-20th century, including Craftsman, Neoclassical, and Folk Victorian. All of them have been altered to various degrees, with window and roof replacement being the most common renovation.

The rest of the buildings in the project area were constructed in 1976 and later, as the results of the historical background research demonstrate. Being of modern origin and exhibiting no special architectural or aesthetic merit, these buildings do not demonstrate any potential to qualify as "historical resources," and require no further consideration during this study. The concrete slab foundation left by the circa 1952 residence on Iowa Street, in the northwestern corner of the project area, occurs without any associated deposits of historic-period artifacts, and as such demonstrates no potential for historic significance. Therefore, it was not recorded into the California Historical Resources Inventory.

The three streets in and adjacent to the project area, Alabama Street, Iowa Street, and Orange Avenue, all date to the historic period, but their current configuration and appearance reflect the results of repeatedly upgrading and regular maintenance during the more recent era, and none of

them exhibits any distinctively historical characteristics. As working components of the modern transportation infrastructure, these streets are not considered potential "historical resources," and were not recorded as such during this study.

In sum, the extension of Site 36-029388, namely the Morey Arroyo, and the four historic-period residential properties recorded during this study represent the only potential "historical resources" identified in the project area that require evaluation under CEQA provisions. The historic significance evaluations of these properties are presented in the section below and in the attached site record forms, which also contain detailed architectural descriptions and documentation of construction and ownership history (see App. 4).

DISCUSSION

The purpose of this study is to identify any cultural resources within or adjacent to the project area, and to assist the City of Redlands in determining whether such resources meet the official definition of "historical resources," or "tribal cultural resources," as provided in the California Public Resources Code, in particular CEQA.

DEFINITION

According to PRC §5020.1(j), "historical resource' includes, but is not limited to, any object, building, site, area, place, record, or manuscript which is historically or archaeologically significant, or is significant in the architectural, engineering, scientific, economic, agricultural, educational, social, political, military, or cultural annals of California." More specifically, CEQA guidelines state that the term "historical resources" applies to any such resources listed in or determined to be eligible for listing in the California Register of Historical Resources, included in a local register of historical resources, or determined to be historically significant by the Lead Agency (Title 14 CCR §15064.5(a)(1)-(3)).

Regarding the proper criteria for the evaluation of historical significance, CEQA guidelines mandate that "a resource shall be considered by the lead agency to be 'historically significant' if the resource meets the criteria for listing on the California Register of Historical Resources" (Title 14 CCR §15064.5(a)(3)). A resource may be listed in the California Register if it meets any of the following criteria:

- (1) Is associated with events that have made a significant contribution to the broad patterns of California's history and cultural heritage.
- (2) Is associated with the lives of persons important in our past.
- (3) Embodies the distinctive characteristics of a type, period, region, or method of construction, or represents the work of an important creative individual, or possesses high artistic values.
- (4) Has yielded, or may be likely to yield, information important in prehistory or history. (PRC §5024.1(c))

For "tribal cultural resources," PRC §21074, enacted and codified as part of a 2014 amendment to CEQA through Assembly Bill 52, provides the statutory definition as follows:

"Tribal cultural resources" are either of the following:

- (1) Sites, features, places, cultural landscapes, sacred places, and objects with cultural value to a California Native American tribe that are either of the following:
 - (A) Included or determined to be eligible for inclusion in the California Register of Historical Resources
 - (B) Included in a local register of historical resources as defined in subdivision (k) of Section 5020.1.
- (2) A resource determined by the lead agency, in its discretion and supported by substantial evidence, to be significant pursuant to criteria set forth in subdivision (c) of Section 5024.1. In applying the criteria set forth in subdivision (c) of Section 5024.1 for the purposes of this paragraph, the lead agency shall consider the significance of the resource to a California Native American tribe.

EVALUATION

Site 36-029388 (Morey Arroyo)

Site 36-029388, the Morey Arroyo, was originally recorded in 2014-2015 approximately a half-mile to the northwest of the project location, and was found not to qualify for any historical designation at that time (McKenna 2015b:57). That segment the arroyo underwent improvement to enhance its capacity as a flood drain after it was acquired by the County of San Bernardino around 1923. The segment recorded along the northern boundary of the current project area during this study, in contrast, remains a natural drainage with little evidence of human alteration.

The name of the arroyo denotes a connection to David and Sarah Morey, two prominent citizens of Redlands in the late 19th century, but that connection appears to be based solely on its proximity to a citrus grove once owned by the couple. With no notable qualities in design or construction, no documented association with any important person or event in history, and little potential to yield any historical information, the portion of Site 36-029388 in the project area does not appear to meet any of the criteria for listing the California Register of Historical Resources, and does not qualify as a "historical resource," as defined above.

Residences at 139, 149, and 159 Alabama Street and 1600 Orange Avenue

The four residential buildings at 139, 149, and 159 Alabama Street and 1600 Orange Avenue date to the 1932-1948 era. The age, configuration, setting, and architectural styles of these rural residences fit into the Redlands area's long-held historical heritage in citrus cultivation and the ensuing "citrus culture," and they retain sufficient integrity to relate to that pattern of events, which has certainly made a significant contribution to the development of the community and the surrounding region. However, in comparison to the many hundreds of residential buildings of similar character and similar vintage that survive in and around Redlands, these houses do not demonstrate a unique, significant, or particularly close association with the city's citrus dominated past, or with any other established themes in local history. Similarly, the citrus grove accompanying the residence at 139 Alabama Street is by no means a unique feature among similar properties in the Redlands area.

The historical background research has identified no persons or specific events of recognized historic significance, nor any prominent architects, designers, or builders in association with any of these buildings. In terms of architectural or aesthetic merits, the buildings demonstrate the basic

characteristics of the once-popular Craftsman, Neoclassical, and Folk Victorian residential architecture, but none of them represents an important example of its style, type, period, region, or method of construction, or embodies any particular architectural ideals or design concepts. None of the buildings have received a local historical designation, nor do they appear to hold any special historical interest to the community.

Based on these considerations, the present study concludes that the four residential properties at 139, 149, and 159 Alabama Street and 1600 Orange Avenue do not appear eligible for listing in the California Register of Historical Resources, and do not constitute "historical resources" under CEQA provisions.

CONCLUSION AND RECOMMENDATIONS

CEQA establishes that a project that may cause a substantial adverse change in the significance of a "historical resource" or a "tribal cultural resource" is a project that may have a significant effect on the environment (PRC §21084.1-2). "Substantial adverse change," according to PRC §5020.1(q), "means demolition, destruction, relocation, or alteration such that the significance of a historical resource would be impaired."

In summary of the research results outlined above, an extension of Site 36-029388, representing a partially improved natural drainage known as the Morey Arroyo, and four residential buildings dating to the 1932-1948 era, one of them with an associated citrus grove, were identified and recorded within the project area. Although historical in origin, none of these properties appears to meet CEQA's definition of a "historical resource." Also noted within or adjacent to the project area were three buildings that postdate 1976 (including two additional residences and a commercial building), a circa 1952 building foundation with no associated deposits of historic-period artifacts, and three streets of historical origin but retaining no distinctively historical characteristics. None of these properties was considered a potential "historical resource." No potential "tribal cultural resources" were encountered throughout the course of the study.

In light of these findings, CRM TECH presents the following recommendations to the City of Redlands:

- The proposed project will have *No Impact* on any known cultural resources, pending the completion of Native American consultation process by the City pursuant to Assembly Bill 52 to ensure the proper identification of potential "tribal cultural resources."
- No further cultural resources investigation will be necessary for the project unless development plans undergo such changes as to include areas not covered by this study.
- If any buried cultural materials are encountered during earth-moving operations associated with the project, all work within 50 feet of the discovery should be halted or diverted until a qualified archaeologist can evaluate the nature and significance of the finds.

REFERENCES

Atchley, Tom

2017 Personal communication by telephone on December 29.

Basgall, Mark E., and D.L. True

1985 Archaeological Investigations in Crowder Canyon, 1973-1984: Excavations at Sites SBR-421B, SBR-421C, SBR-421D, and SBR-713, San Bernardino County, California. On file, South Central Coastal Information Center, California State University, Fullerton.

Bean, Lowell John, and Charles R. Smith

1978 Serrano. In Robert F. Heizer (ed.): *Handbook of North American Indians*, Vol. 8: *California*; pp. 570-574. Smithsonian Institution, Washington, D.C.

Beattie, George William

1951 Origin and Early Development of Water Rights in the East San Bernardino Valley. San Bernardino Valley Water Conservation District Bulletin No. 4. Redlands, California.

Beck, Warren A., and Ynez D. Haase

1974 Historical Atlas of California. University of Oklahoma Press, Norman.

Burgess, Larry E., and Nathan D. Gonzales

2004 Images of America: Redlands. Arcadia Publishing, San Francisco and Chicago.

Chartkoff, Joseph L., and Kerry Kona Chartkoff

1984 *The Archaeology of California*. Stanford University Press, Stanford, California. County Assessor (San Bernardino)

1895-1903 Real property tax assessment records, Book 10, Map 93. On file, San Bernardino County Historical Archive, San Bernardino.

1904-1908 Real property tax assessment records, Book 10, Map 25. On file, San Bernardino County Historical Archive, San Bernardino.

1909-1912 Real property tax assessment records, Book 10, Map 25. On file, San Bernardino County Historical Archive, San Bernardino.

1913-1917 Real property tax assessment records, Book 10, Map 27. On file, San Bernardino County Historical Archive, San Bernardino.

1918-1922 Real property tax assessment records, Book 4b, Map 16. On file, San Bernardino County Historical Archive, San Bernardino.

1923-1928 Real property tax assessment records, Book 23, Map 16. On file, San Bernardino County Historical Archive, San Bernardino.

1929-1934 Real property tax assessment records, Book 48b, Map 26. On file, San Bernardino County Historical Archive, San Bernardino.

1935-1939 Real property tax assessment records, Book 71b, Map 26. On file, San Bernardino County Historical Archive, San Bernardino.

1940-1945 Real property tax assessment records, Book 101a, Map 15. On file, San Bernardino County Historical Archive, San Bernardino.

1946-1951 Real property tax assessment records, Book 142b, Map 15. On file, San Bernardino County Historical Archive, San Bernardino.

n.d. Real property tax assessment database. On file, San Bernardino County Assessor's Office, San Bernardino.

Directory

1952 Redlands City Directory. On file, Heritage Room, A.K. Smiley Public Library, Redlands.

- GLO (General Land Office, U.S. Department of the Interior)
 - Plat Map: Township No. 1 South Range No. 3 West, SBBM; surveyed in 1853-1857.
- 1880 Plat Map: Township No. 2 South Range No. 3 West, SBBM; surveyed in 1852-1879.

Goldberg, Susan K. (ed.)

2001 Metropolitan Water District of Southern California Eastside Reservoir Project: Final Report of Archaeological Investigations. On file, Eastern information Center, University of California, Riverside.

Goodman, John D., II

2002 Archaeological Survey of the Charter Communications Cable Project, Mountaintop Ranger District, San Bernardino National Forest, California. San Bernardino National Forest Technical Report 05-12-BB-102. San Bernardino.

Goodman, John D., II, and M. McDonald

Archaeological Survey of the Southern California Trials Association Event Area, Little Pine Flats, Mountaintop Ranger District, San Bernardino National Forest, California. San Bernardino National Forest Technical Report 05-12-BB-106. San Bernardino.

Google Earth

1994-2013 Aerial photographs of the project vicinity; taken in 1994, 2002, 2006, 2009, 2012, and 2013. Available through the Google Earth software.

Grenda, Donn

Archaeological Treatment Plan for CA-RIV-2798/H, Lake Elsinore, Riverside County, California. On file, Eastern Information Center, University of California, Riverside.

1997 Continuity and Change: 8,500 Years of Lacustrine Adaptation on the Shores of Lake Elsinore. Statistical Research Technical Series 59. Statistical Research, Inc., Tucson, Arizona.

Hall, William Hammond

1888 Detail Irrigation Map, San Bernardino Sheet. In William Hammond Hall: *Irrigation in California [Southern]: The Field, Water-Supply, and Works, Organization and Operation in San Diego, San Bernardino, and Los Angeles Counties.* California State Printing Office, Sacramento.

Haenszel, Arda M., and Jennifer Reynolds

1975 The Historic San Bernardino Mission District: A Self-Guided Driving Tour. San Bernardino County Museum Association, Redlands.

Hiltner, Nita

2010 Beauty and Tragedy Found in One Home. *The Press-Enterprise* (Riverside) July 11:C5. Horne, Melinda C., and Dennis P. McDougall

2008 CA-RIV-6069: Early Archaic Settlement and Subsistence in the San Jacinto Valley, Western Riverside County, California. On file, Eastern Information Center, University of California, Riverside.

Keller, Jean S., and Daniel F. McCarthy

Data Recovery at the Cole Canyon Site (CA-RIV-1139), Riverside County, California. *Pacific Coast Archeological Society Quarterly* 25.

Kroeber, Alfred L.

1925 *Handbook of the Indians of California*. Bureau of American Ethnology Bulletin 78. Washington, D.C.

Lerch, Michael K., and Arda M. Haenszel

Life on Cottonwood Row. *Heritage Tales* 1981:33-71. Fourth Annual Publication of the City of San Bernardino Historical Society, San Bernardino.

McDonald, Meg, Philip J. Wilke, and Andrea Kauss

1987 McCue: An Elko Site in Riverside County. *Journal of California and Great Basin Anthropology* 9(1):46-73.

McKenna, Jeanette A.

2015a California Historical Resources Inventory site record, 36-029388. On file, South Central Coastal Information Center, California State University, Fullerton.

2015b A Phase I Cultural Resources Investigation of the Orchard Heights Development, Assessor Parcels 0292-161-02, 0292-161-03, and 0292-063-08, Located in the City of Loma Linda, San Bernardino County, California. On file, South Central Coastal Information Center, California State University, Fullerton.

Milburn, Doug, U.K. Doan, and John D. Goodman II

2008 Archaeological Investigation at Baldy Mesa-Cajon Divide for the Baldy Mesa Off-Highway-Vehicle Recreation Trails Project, San Bernardino National Forest, San Bernardino County, California. San Bernardino National Forest Technical Report 05-12-53-091. San Bernardino.

Moore, Frank E.

1987 *Redlands—Our Town.* Moore Historical Foundation, Redlands.

NETR Online

1938-1994 Aerial photographs of the project vicinity; taken in 1938, 1959, 1968, 1980, and 1994. http://www.historicaerials.com.

O'Connell, James F., Philip J. Wilke, Thomas F. King, and Carol L. Mix (eds.)

1974 Perris Reservoir Archaeology: Late Prehistoric Demographic Change in Southeastern California. On file, Eastern Information Center, University of California, Riverside.

San Bernardino County Museum

n.d. The "Asistencia": California Historical Landmark #42. http://www.sbcounty.gov/museum/branches/asist.htm.

Schuiling, Walter C.

1984 San Bernardino County: Land of Contrast. Windsor Publications, Woodland Hills, California.

State of California

1973 Point of Historical Interest designation form, CPHI-SBr-021 (36-016417). On file, South Central Coastal Information Center, California State University, Fullerton.

Strong, William Duncan

1929 *Aboriginal Society in Southern California*. University of California Publications in American Archaeology and Ethnology 26.

USGS (United States Geological Survey, U.S. Department of the Interior)

1901 Map: Redlands, Calif. (15', 1:62,500); surveyed in 1898-1899.

1943 Map: Redlands and Vicinity, Calif. (1:31,680); surveyed in 1939.

1954 Map: Redlands, Calif. (15', 1:62,500); aerial photographs taken in 1952, field-checked in 1954.

1969 Map: San Bernardino, Calif. (1:250,000); 1958 edition revised.

1979 Map: Santa Ana, Calif. (1:250,000); 1959 edition revised.

1988 Map: Redlands, Calif. (7.5°, 1:24,000); 1967 edition photorevised in 1985.

Warren, Claude N.

1984 The Desert Region. In Michael J. Moratto (ed.): *California Archaeology*; pp. 339-430. Academic Press, Orlando, Florida.

APPENDIX 1 PERSONNEL QUALIFICATIONS

PRINCIPAL INVESTIGATOR/HISTORIAN/ARCHITECTURAL HISTORIAN Bai "Tom" Tang, M.A.

Education

1988-1993	Graduate Program in Public History/Historic Preservation, UC Riverside.
1987	M.A., American History, Yale University, New Haven, Connecticut.
1982	B.A., History, Northwestern University, Xi'an, China.
2000	"Introduction to Section 106 Review," presented by the Advisory Council on Historic
	Preservation and the University of Nevada, Reno.
1994	"Assessing the Significance of Historic Archaeological Sites," presented by the
	Historic Preservation Program, University of Nevada, Reno.

Professional Experience

2002-	Principal Investigator, CRM TECH, Riverside/Colton, California.
1993-2002	Project Historian/Architectural Historian, CRM TECH, Riverside, California.
1993-1997	Project Historian, Greenwood and Associates, Pacific Palisades, California.
1991-1993	Project Historian, Archaeological Research Unit, UC Riverside.
1990	Intern Researcher, California State Office of Historic Preservation, Sacramento.
1990-1992	Teaching Assistant, History of Modern World, UC Riverside.
1988-1993	Research Assistant, American Social History, UC Riverside.
1985-1988	Research Assistant, Modern Chinese History, Yale University.
1985-1986	Teaching Assistant, Modern Chinese History, Yale University.
1982-1985	Lecturer, History, Xi'an Foreign Languages Institute, Xi'an, China.

Cultural Resources Management Reports

Preliminary Analyses and Recommendations Regarding California's Cultural Resources Inventory System (with Special Reference to Condition 14 of NPS 1990 Program Review Report). California State Office of Historic Preservation working paper, Sacramento, September 1990.

Numerous cultural resources management reports with the Archaeological Research Unit, Greenwood and Associates, and CRM TECH, since October 1991.

PRINCIPAL INVESTIGATOR/ARCHAEOLOGIST Michael Hogan, Ph.D., RPA*

Education

1991	Ph.D., Anthropology, University of California, Riverside.
1981	B.S., Anthropology, University of California, Riverside; with honors.
1980-1981	Education Abroad Program, Lima, Peru.
2002	Section 106—National Historic Preservation Act: Federal Law at the Local Level.
	UCLA Extension Course #888.
2002	"Recognizing Historic Artifacts," workshop presented by Richard Norwood,
	Historical Archaeologist.
2002	"Wending Your Way through the Regulatory Maze," symposium presented by the
	Association of Environmental Professionals.
1992	"Southern California Ceramics Workshop," presented by Jerry Schaefer.
1992	"Historic Artifact Workshop," presented by Anne Duffield-Stoll.

Professional Experience

2002-	Principal Investigator, CRM TECH, Riverside/Colton, California.
1999-2002	Project Archaeologist/Field Director, CRM TECH, Riverside.
1996-1998	Project Director and Ethnographer, Statistical Research, Inc., Redlands.
1992-1998	Assistant Research Anthropologist, University of California, Riverside
1992-1995	Project Director, Archaeological Research Unit, U. C. Riverside.
1993-1994	Adjunct Professor, Riverside Community College, Mt. San Jacinto College, U.C.
	Riverside, Chapman University, and San Bernardino Valley College.
1991-1992	Crew Chief, Archaeological Research Unit, U. C. Riverside.
1984-1998	Archaeological Technician, Field Director, and Project Director for various southern
	California cultural resources management firms.

Research Interests

Cultural Resource Management, Southern Californian Archaeology, Settlement and Exchange Patterns, Specialization and Stratification, Culture Change, Native American Culture, Cultural Diversity.

Cultural Resources Management Reports

Author and co-author of, contributor to, and principal investigator for numerous cultural resources management study reports since 1986.

Memberships

* Register of Professional Archaeologists; Society for American Archaeology; Society for California Archaeology; Pacific Coast Archaeological Society; Coachella Valley Archaeological Society.

PROJECT HISTORIAN/ARCHITECTURAL HISTORIAN Terri Jacquemain, M.A.

Education

2004	M.A., Public History and Historic Resource Management, University of California,
	Riverside.

- M.A. thesis: Managing Cultural Outreach, Public Affairs and Tribal Policies of the Cabazon Band of Mission Indians, Indio, California; internship served as interim Public Information Officer, Cabazon Band of Mission Indians, June-October, 2002.
- 2002 B.S., Anthropology, University of California, Riverside.
- 2001 Archaeological Field School, University of California, Riverside.
- 1991 A.A., Riverside Community College, Norco Campus.

Professional Experience

2003-	Historian/Architectural Historian/Report Writer, CRM TECH, Riverside/ Colton,
	California.
2002-2003	Teaching Assistant, Religious Studies Department, University of California,
	Riverside.
2002	Interim Public Information Officer, Cabazon Band of Mission Indians.
2000	Administrative Assistant, Native American Student Programs, University of
	California, Riverside.
1997-2000	Reporter, Inland Valley Daily Bulletin, Ontario, California.
1991-1997	Reporter, The Press-Enterprise, Riverside, California.

PROJECT ARCHAEOLOGIST/NATIVE AMERICAN LIAISON Nina Gallardo, B.A.

Education

B.A., Anthropology/Law and Society, University of California, Riverside.

Professional Experience

2004- Project Archaeologist, CRM TECH, Riverside/Colton, California.

Honors and Awards

2000-2002 Dean's Honors List, University of California, Riverside.

PROJECT ARCHAEOLOGIST/FIELD DIRECTOR Daniel Ballester, M.S.

Education

2013	M.S., Geographic Information System (GIS), University of Redlands, California.
1998	B.A., Anthropology, California State University, San Bernardino.
1997	Archaeological Field School, University of Las Vegas and University of California,
	Riverside.
1994	University of Puerto Rico, Rio Piedras, Puerto Rico.
2007	Certificate in Geographic Information Systems (GIS), California State University,
	San Bernardino.
2002	"Historic Archaeology Workshop," presented by Richard Norwood, Base
	Archaeologist, Edwards Air Force Base; presented at CRM TECH, Riverside,
	California.

Professional Experience

2002-	Field Director, CRM TECH, Riverside/Colton, California.
1999-2002	Project Archaeologist, CRM TECH, Riverside, California.
1998-1999	Field Crew, K.E.A. Environmental, San Diego, California.
1998	Field Crew, A.S.M. Affiliates, Encinitas, California.
1998	Field Crew, Archaeological Research Unit, University of California, Riverside.

APPENDIX 2

* A total of 26 local Native American representatives were contacted; a sample letter is included in this appendix.

SACRED LANDS FILE RECORDS SEARCH & NATIVE AMERICAN CONTACTS LIST REQUEST

NATIVE AMERICAN HERITAGE COMMISSION

1550 Harbor Blvd., Suite 100 West Sacramento, CA 95691 (916)373-3710 (916)373-5471 Fax nahc@pacbell.net

Project: SD Homes Redlands Apartments Project; Assessor's Parcel Numbers 292-167-08, -11, -12, -13, -18, and -25 and 292-168-03 and -16 (CRM TECH No. 3287)
County: San Bernardino
USGS Quadrangle Name: Redlands, Calif.
Township 1 South Range 3 West SB BM; Section(s) N/A (San Bernardino land grant)
Company/Firm/Agency: CRM TECH
Contact Person: Nina Gallardo
Street Address: 1016 E. Cooley Drive, Suite A/B
City: Colton, CA Zip: 92324
Phone: (909) 824-6400 Fax: (909) 824-6405
Email: ngallardo@crmtech.us
Project Description: The primary component of the project is to develop a residential community on 15.5 acres of land in APNs 292-167-08, -11, -12, -13, -18, and -25 and 292-168-03 and -16, located along the west side of Alabama Street, on both sides of Orange Avenue, and extending on the north side of Orange Avenue to Iowa Street, in the City of Redlands, San Bernardino County, California.

NATIVE AMERICAN HERITAGE COMMISSION

Environmental and Cultural Department 1550 Harbor Blvd., ROOM 100 West SACRAMENTO, CA 95691 (916) 373-3710



November 9, 2017

Nina Gallardo CRM TECH

Sent by E-mail: ngallardo@crmtech.us

RE: Proposed SD Homes Redlands Apartments; Assessor's Parcel Numbers 292-167-08, -11, -12, -13, -18, and -25; and 292-168-03 and -16 (CRM TECH No. 3287) Project, City of Redlands; Redlands USGS Quadrangle, San Bernardino County, California

Dear Ms. Gallardo:

Attached is a list of tribes that have cultural and traditional affiliation to the areas of potential project effect (APE) referenced above. I suggest you contact all of those listed, if they cannot supply information, they might recommend others with specific knowledge. The list should provide a starting place to locate areas of potential adverse impact within the APE. By contacting all those on the list, your organization will be better able to respond to claims of failure to consult, as may be required under particular state statutes. If a response has not been received within two weeks of notification, the Native American Heritage Commission (NAHC) requests that you follow-up with a telephone call to ensure that the project information has been received.

THIS INFORMATION IS CONFIDENTIAL! PLEASE DO NOT INCLUDE IN PUBLIC DOCUMENTS.

A record search of the Native American Heritage Commission (NAHC) Sacred Lands File (SLF) was completed for the area of potential project effect (APE) for the above referenced project.

Sites have been located within the APE you provided that may be impacted by the project.

Please immediately contact the San Manuel Band of Mission Indians at (909) 864-8933 for more information about these sites.

If you receive notification of change of addresses and phone numbers from any of these individuals or groups, please notify me. With your assistance we are able to assure that our lists contain current information. If you have any questions, please contact me at my email address: gayle.totton@nahc.ca.gov.

Sincerely,

Gayle Totton, M.A., PhD.

Associate Governmental Program Analyst

(916) 373-3714

CONFIDENTIALITY NOTICE: This communication with its contents may contain confidential and/or legally privileged information. It is solely for the use of the intended recipient(s). Unauthorized interception, review, use or disclosure is prohibited and may violate applicable laws including the Electronic Communications Privacy Act. If you are not the intended recipient, please contact the sender and destroy all copies of the communication.

Native American Heritage Commission Native American Contact List San Bernardino County 11/9/2017

Agua Caliente Band of Cahuilla Indians

Jeff Grubbe, Chairperson 5401 Dinah Shore Drive

Palm Springs, CA, 92264

Phone: (760) 699 - 6800 Fax: (760) 699-6919

Los Coyotes Band of Mission Indians

John Perada, Environmental

Director

P. O. Box 189

Warner Springs, CA, 92086

Fax: (760) 782-2730

Cahuilla

Phone: (760) 782 - 0712

Agua Caliente Band of Cahuilla Indians

Patricia Garcia-Plotkin, Director 5401 Dinah Shore Drive

Palm Springs, CA, 92264 Phone: (760) 699 - 6907

Fax: (760) 699-6924

ACBCI-THPO@aguacaliente.net

Los Coyotes Band of Mission Indians

Shane Chapparosa, Chairperson

P.O. Box 189

Cahuilla

Cahuilla

Warner Springs, CA, 92086-0189

Phone: (760) 782 - 0711 Fax: (760) 782-0712 Chapparosa@msn.com

Augustine Band of Cahuilla Mission Indians

Amanda Vance, Chairperson P.O. Box 846

Coachella, CA, 92236 Phone: (760) 398 - 4722 Morongo Band of Mission Indians

Robert Martin, Chairperson 12700 Pumarra Rroad Banning, CA, 92220

Fax: (951) 922-8146

Serrano Phone: (951) 849 - 8807

Fax: (760) 369-7161

Cabazon Band of Mission Indians

Doug Welmas, Chairperson 84-245 Indio Springs Parkway

Indio, CA, 92203 Phone: (760) 342 - 2593 Cahuilla

Cahuilla

Luiseno

Cahuilla

Luiseno

Cahuilla

Fax: (760) 347-7880

Morongo Band of Mission Indians

Denisa Torres, Cultural Resources

Manager

12700 Pumarra Rroad Banning, CA, 92220

Cahuilla Serrano

Luiseno

Phone: (951) 849 - 8807 Fax: (951) 922-8146 dtorres@morongo-nsn.gov

Cahuilla Band of Indians

Daniel Salgado, Chairperson 52701 U.S. Highway 371

Anza, CA, 92539 Phone: (951) 763 - 5549 Fax: (951) 763-2808 Chairman@cahuilla.net

Cahuilla

Pauma Band of Luiseno Indians - Pauma & Yuima Reservation

Temet Aguilar, Chairperson P.O. Box 369

Pauma Valley, CA, 92061

Phone: (760) 742 - 1289 Fax: (760) 742-3422

This list is current only as of the date of this document. Distribution of this list does not relieve any person of statutory responsibility as defined in Section 7050.5 of the Health and Safety Code, Section 5097.94 of the Public Resource Section 5097.98 of the Public Resources Code.

This list is only applicable for contacting local Native Americans with regard to cultural resources assessment for the proposed SD Homes Redlands Apartments Project, San Bernardino County.

Native American Heritage Commission Native American Contact List San Bernardino County 11/9/2017

Ramona Band of Cahuilla Mission Indians

Joseph Hamilton, Chairperson

Cahuilla

Cahuilla

Kitanemuk

Serrano

Serrano

Cahuilla

Tataviam

P.O. Box 391670

Anza, CA, 92539 Phone: (951) 763 - 4105 Fax: (951) 763-4325

admin@ramonatribe.com

Ramona Band of Cahuilla Mission Indians

John Gomez, Environmental Coordinator

P. O. Box 391670 Anza, CA, 92539

Phone: (951) 763 - 4105 Fax: (951) 763-4325 igomez@ramonatribe.com

San Fernando Band of Mission Indians

John Valenzuela, Chairperson P.O. Box 221838

Newhall, CA, 91322 Phone: (760) 885 - 0955

tsen2u@hotmail.com

San Manuel Band of Mission Indians

Lee Clauss, Director of Cultural Resources

26569 Community Center Drive

Highland, CA, 92346 Phone: (909) 864 - 8933 Fax: (909) 864-3370

Iclauss@sanmanuel-nsn.gov

Santa Rosa Band of Mission Indians

(951) 659-2700Steven Estrada, Chairperson P.O. Box 391820

Anza, CA, 92539 Phone: (951) 659 - 2700 Fax: (951) 659-2228

Serrano Nation of Mission Indians

Goldie Walker, Chairperson P.O. Box 343

Patton, CA, 92369

Phone: (909) 528 - 9027

Soboba Band of Luiseno Indians

Joseph Ontiveros, Cultural Resource Department

P.O. BOX 487 San Jacinto, CA, 92581

Phone: (951) 663 - 5279 Fax: (951) 654-4198

jontiveros@soboba-nsn.gov

Soboba Band of Luiseno Indians

Carrie Garcia, Cultural Resources

Manager

P. O. Box 487 San Jacinto, CA, 92583

Phone: (951) 654 - 2765

Fax: (951) 654-4198 carrieg@soboba-nsn.gov

Soboba Band of Luiseno

Indians

Scott Cozart, Chairperson

P. O. Box 487 San Jacinto, CA, 92583

Phone: (951) 654 - 2765 Fax: (951) 654-4198

Torres-Martinez Desert Cahuilla Indians

Michael Mirelez, Cultural Resource Coordinator P.O. Box 1160

Thermal, CA, 92274 Phone: (760) 399 - 0022 Fax: (760) 397-8146

mmirelez@tmdci.org

Cahuilla

Serrano

Cahuilla

Luiseno

Cahuilla

Luiseno

Cahuilla

Luiseno

This list is current only as of the date of this document. Distribution of this list does not relieve any person of statutory responsibility as defined in Section 7050.5 of the Health and Safety Code, Section 5097.94 of the Public Resource Section 5097.98 of the Public Resources Code.

This list is only applicable for contacting local Native Americans with regard to cultural resources assessment for the proposed SD Homes Rediands Apartments Project, San Bernardino County.

From: ngallardo@crmtech.us

Sent: Thursday, November 16, 2017 12:46 PM

To: 'JMauck@sanmanuel-nsn.gov'

Subject: Cultural Study for the SD Homes Redlands Apartments Project; Assessor's Parcel

Numbers 292-167-08, -11, -12, -13, -18, and -25 and 292-168-03 and -16 in the City of

Redlands, San Bernardino County (CRM TECH No. 3287)

Hello,

I'm emailing to inform you that CRM TECH will be conducting a cultural study for the SD Homes Redlands Apartments Project on APNs 292-167-08, -11, -12, -13, -18, and -25 and 292-168-03 and -16 in the City of Redlands, San Bernardino County (CRM TECH No. 3287). We have received the Native American Heritage Commission (NAHC) SLF response and NA contact list. In a letter dated November 9, 2017, the NAHC reports that the sacred lands record search identified Native American cultural resources located within the project area, but recommends that the San Manuel Band of Mission Indians be contacted for further information (see attached). I'm contacting you to see if the tribe has any additional information regarding any cultural sites located with the project area. I'm attaching the proposed project area map and other information.

Thank you for your time and input on this project.

Nina Gallardo (909) 824-6400 (phone) (909) 824-6405 (fax) CRM TECH 1016 E. Cooley Drive, Ste. A/B Colton, CA 92324

From: Jessica Mauck < JMauck@sanmanuel-nsn.gov>

Sent: Thursday, November 16, 2017 1:07 PM

To: 'ngallardo@crmtech.us'

Subject: RE: Cultural Study for the SD Homes Redlands Apartments Project; Assessor's Parcel

Numbers 292-167-08, -11, -12, -13, -18, and -25 and 292-168-03 and -16 in the City of

Redlands, San Bernardino County (CRM TECH No. 3287)

Hi Nina.

I recently placed a large space across Redlands, Loma Linda, and Mentone on the SLF for the Mill Creek Zanja, the Asistencia, and the Serrano/Cahuilla Village of Guachama (as well as numerous resources not known by the public). This project almost overlaps a portion of the original Zanja and lies .3 miles northeast of the Asistencia. Furthermore, internal data notes the locations of extremely sensitive resources in close proximity. Please make note of the sensitivity and inform the applicant and Lead Agency that this project will likely receive a request for monitoring from multiple tribes.

Regards,

Jessica Mauck

CULTURAL RESOURCES ANALYST

O: (909) 864-8933 x3249 M: (909) 725-9054

26569 Community Center Drive, Highland California 92346

November 21, 2017

Jeff Grubbe, Chairperson Agua Caliente Band of Cahuilla Indians 5401 Dinah Shore Drive Palm Springs, CA 92264

RE: SD Homes Redlands Apartments Project
Assessor's Parcel Numbers 292-167-08, -11, -12, -13, -18, and -25 and 292-168-03 and -16
15.5 Acres in the City of Redlands, San Bernardino County, California
CRM TECH Contract #3287

Dear Mr. Grubbe:

I am writing to bring your attention to an ongoing CEQA-compliance study for the proposed project referenced above. The project entails construction of a multi-family residential complex on approximately 15.5 acres of partially undeveloped land in APNs 292-167-08, -11, -12, -13, -18, and -25 and 292-168-03 and -16, located on both sides of Orange Avenue between Alabama Street and Iowa Street. Currently, several residences and a landscaping business are located on the property. The accompanying map, based on the USGS Redlands, Calif., 7.5' quadrangle, depicts the location of the project area within the San Bernardino land grant, T1S R3W, SBBM.

According to records on file at the South Central Coastal Information Center (SCCIC), there are no known historical/archaeological sites within the boundaries of the project area. Outside the project boundaries but within a one-mile radius, SCCIC records show 54 historical/archaeological sites and one isolate—i.e., a locality with fewer than three objects—were previously recorded. None of these known sites was of prehistoric—i.e., Native American—origin, but the isolate consisted of two manos. The majority of the 54 sites were buildings and refuse scatters, but they also included the Mill Creek Zanja, foundations, orchards, water conveyance systems, roads, the Bryn Mawr Townsite, the Redlands Central Railway (Dinky) Alignment, the Redlands Community Hospital, and the San Bernardino Asistencia. Eleven of the sites are listed, or appear to be eligible for listing, in the National Register of Historic Places.

In a letter dated November 9, 2017, the Native American Heritage Commission reports that the sacred lands record search identified Native American cultural resources within the area that may be impacted the proposed project, and recommends that the San Manuel Band of Mission Indians, as well as other local tribes, be contacted for further information on cultural resources (see attached). Therefore, as part of the cultural resources study for these projects, I am writing to request your input on potential Native American cultural resources in or near the project area. CRM TECH will revisit the project area if there is any additional information regarding specific cultural sites that may be located within the project area and may be impacted by the project.

Please respond at your earliest convenience if you have any specific knowledge of sacred/religious sites or other sites of Native American traditional cultural value in or near the project area, or any other information to consider during the cultural resources investigations. Any information or concerns may be forwarded to CRM TECH by telephone, e-mail, facsimile, or standard mail. Requests for documentation or information we cannot provide will be forwarded to our client and/or the lead agency, namely the City of Redlands.

We would also like to clarify that, as the cultural resources consultant for the project, CRM TECH is not involved in the AB 52-compliance process or in government-to-government consultations. The purpose of this letter is to seek any information that you may have to help us determine if there are cultural resources in or near the project area that we should be aware of and to help us assess the sensitivity of the project area. Thank you for your time and effort in addressing this important matter.

Respectfully,

Nina Gallardo

Project Archaeologist/Native American liaison

CRM TECH

Email: ngallardo@crmtech.us

Encl.: NAHC response letter and project location map

From: Cultural Pauma <cultural@pauma-nsn.gov> **Sent**: Wednesday, November 22, 2017 7:39 AM

To: ngallardo@crmtech.us

Cc: Dixon, Patti; Jeremy Zagarella

Subject: RE: NA Scoping Letter for the SD Homes Redlands Apartments Project, APNs 292-167-

08, -11, -12, -13, -18, -25 and 292-168-03, and -16 in the City of Redlands, San

Bernardino Co (CRM TECH # 3287)

Ms. Gallardo,

Thank you for the notice for SD Homes Redlands Apartments Project. We will defer any knowledge of Cultural sites or resources to the San Manuel Band and their neighboring Cahuilla Bands. Please contact us if there are any questions.

Thank you,

Mr. Chris Devers Cultural Liaison Pauma Band of Luiseno Indians



November 30, 2017

Nina Gallardo Project Archaeologist/Native American Liaison CRM TECH 1016 E. Cooley Drive, Suite A/B Colton, CA 92324

Re.: SD Homes Redlands Apartments Project Project

Assessor's Parcel Numbers 292-167-08, -11, -12, -13, -18, -25;

292-168-03, and -16

15.5 Acres in the City of Redlands San Bernardino County, California

CRM TECH Contract #3287

Dear Ms. Gallardo:

Thank you for contacting the Cabazon Band of Mission Indians concerning cultural resource information relative to the above referenced project.

The project is located outside of the Tribe's current reservation boundaries. The Tribe has no specific archival information on the site indicating that it may be a sacred/religious site or other site of Native American traditional cultural value within the project area.

We look forward to continued collaboration in the preservation of cultural resources or areas of traditional cultural importance.

Best regards,

Judy Stapp

Director of Cultural Affairs

DEC 0 5 2017



AUGUSTINE BAND OF CAHUILLA INDIANS

PO Box 846 84-481 Avenue 54 Coachella CA 92236

Telephone: (760) 398-4722 Fax (760) 369-7161

Tribal Chairperson: Amanda Vance Tribal Vice-Chairperson: William Vance

December 1, 2017

Nina Gallardo CRM Tech 1016 E. Cooley Drive, Suite A/B Colton, CA 92324

RE: CRM Tech Contract #3287

Dear Ms. Gallardo-

Thank you for the opportunity to offer input concerning the development of the above-identified project. We appreciate your sensitivity to the cultural resources that may be impacted by your project, and the importance of these cultural resources to the Native American peoples that have occupied the land surrounding the area of your project for thousands of years. Unfortunately, increased development and lack of sensitivity to cultural resources has resulted in many significant cultural resources being destroyed or substantially altered and impacted. Your invitation to consult on this project is greatly appreciated.

At this time we are unaware of specific cultural resources that may be affected by the proposed project. We encourage you to contact other Native American Tribes and individuals within the immediate vicinity of the project site that may have specific information concerning cultural resources that may be located in the area. We also encourage you to contract with a monitor who is qualified in Native American cultural resources identification and who is able to be present onsite full-time during the pre-construction and construction phase of the project. Please notify us immediately should you discover any cultural resources during the development of this project.

Very truly yours,

Amanda Vance

Tribal Chairperson

December 28, 2017

Attn: Nina Gallardo, Project Archaeologist/NA Liaison CRM TECH 1016 East Cooley Drive, Suite A/B Colton, CA 92324



EST. JUNE 19, 1883

RE: SD Homes Redlands Apartments Project – both sides of Orange Avenue between Alabama Street and Iowa Street (APNs 292-167-08, -11, -12, -13, -18, -25, 292-168-03 and -16) – City of Redlands, San Bernardino County, CA – CRM TECH Contract #3287

The Soboba Band of Luiseño Indians appreciates your observance of Tribal Cultural Resources and their preservation in your project. The information provided to us on said project has been assessed through our Cultural Resource Department, where it was concluded that although it is outside the existing reservation, the project area does fall within the bounds of our Tribal Traditional Use Areas. This project location is in proximity to known sites, is a shared use area that was used in ongoing trade between the tribes, and is considered to be culturally sensitive by the people of Soboba.

Soboba Band of Luiseño Indians is requesting the following:

- 1. To initiate a consultation with the project proponents and lead agency.
- 2. The transfer of information to the Soboba Band of Luiseno Indians regarding the progress of this project should be done as soon as new developments occur.
- 3. Soboba Band of Luiseño Indians continues to act as a consulting tribal entity for this project.
- 4. Working in and around traditional use areas intensifies the possibility of encountering cultural resources during the construction/excavation phase. For this reason the Soboba Band of Luiseño Indians requests that Native American Monitor(s) from the Soboba Band of Luiseño Indians Cultural Resource Department to be present during any ground disturbing proceedings. Including surveys and archaeological testing.
- 5. Request that proper procedures be taken and requests of the tribe be honored (Please see the attachment)

Multiple areas of potential impact were identified during an in-house database search. Specifics to be discussed in consultation with the lead agency.

Sincerely,

Joseph Ontiveros, Director of Cultural Resources

Soboba Band of Luiseño Indians

P.O. Box 487

San Jacinto, CA 92581

Phone (951) 654-5544 ext. 4137

Cell (951) 663-5279

iontiveros@soboba-nsn.gov

DEC 29 2017

<u>Cultural Items (Artifacts)</u>. Ceremonial items and items of cultural patrimony reflect traditional religious beliefs and practices of the Soboba Band. The Developer should agree to return all Native American ceremonial items and items of cultural patrimony that may be found on the project site to the Soboba Band for appropriate treatment. In addition, the Soboba Band requests the return of all other cultural items (artifacts) that are recovered during the course of archaeological investigations. Where appropriate and agreed upon in advance, Developer's archeologist may conduct analyses of certain artifact classes if required by CEQA, Section 106 of NHPA, the mitigation measures or conditions of approval for the Project. This may include but is not limited or restricted to include shell, bone, ceramic, stone or other artifacts.

The Developer should waive any and all claims to ownership of Native American ceremonial and cultural artifacts that may be found on the Project site. Upon completion of authorized and mandatory archeological analysis, the Developer should return said artifacts to the Soboba Band within a reasonable time period agreed to by the Parties and not to exceed (30) days from the initial recovery of the items.

Treatment and Disposition of Remains.

- A. The Soboba Band shall be allowed, under California Public Resources Code § 5097.98 (a), to (1) inspect the site of the discovery and (2) make determinations as to how the human remains and grave goods shall be treated and disposed of with appropriate dignity.
- B. The Soboba Band, as MLD, shall complete its inspection within twenty-four (24) hours of receiving notification from either the Developer or the NAHC, as required by California Public Resources Code § 5097.98 (a). The Parties agree to discuss in good faith what constitutes "appropriate dignity" as that term is used in the applicable statutes.
- C. Reburial of human remains shall be accomplished in compliance with the California Public Resources Code § 5097.98 (a) and (b). The Soboba Band, as the MLD in consultation with the Developer, shall make the final discretionary determination regarding the appropriate disposition and treatment of human remains.
- D. All parties are aware that the Soboba Band may wish to rebury the human remains and associated ceremonial and cultural items (artifacts) on or near, the site of their discovery, in an area that shall not be subject to future subsurface disturbances. The Developer should accommodate on-site reburial in a location mutually agreed upon by the Parties.
- E. The term "human remains" encompasses more than human bones because the Soboba Band's traditions periodically necessitated the ceremonial burning of human remains. Grave goods are those artifacts associated with any human remains. These items, and other funerary remnants and their ashes are to be treated in the same manner as human bone fragments or bones that remain intact

<u>Coordination with County Coroner's Office</u>. The Lead Agencies and the Developer should immediately contact both the Coroner and the Soboba Band in the event that any human remains are discovered during implementation of the Project. If the Coroner recognizes the human remains to be those of a Native American, or has reason to believe that they are those of a Native American, the Coroner shall ensure that notification is provided to the NAHC within twenty-four (24) hours of the determination, as required by California Health and Safety Code § 7050.5 (c).

Non-Disclosure of Location Reburials. It is understood by all parties that unless otherwise required by law, the site of any reburial of Native American human remains or cultural artifacts shall not be disclosed and shall not be governed by public disclosure requirements of the California Public Records Act. The Coroner, parties, and Lead Agencies, will be asked to withhold public disclosure information related to such reburial, pursuant to the specific exemption set forth in California Government Code § 6254 (r). Ceremonial items and items of cultural patrimony reflect traditional religious beliefs and practices of the Soboba Band. The Developer agrees to return all Native American ceremonial items and items of cultural patrimony that may be found on the project site to the Soboba Band for appropriate treatment. In addition, the Soboba Band requests the return of all other cultural items (artifacts) that are recovered during the course of archaeological investigations. Where appropriate and agreed upon in advance, Developer's archaeologist may conduct analyses of certain artifact classes if required by CEQA, Section 106 of NHPA, the mitigation measures or conditions of approval for the Project. This may include but is not limited or restricted to include shell, bone, ceramic, stone or other artifacts.

Confidentiality: The entirety of the contents of this letter shall remain confidential between Soboba and the City of Redlands, as well as hired consultant (CRM TECH). No part of the contents of this letter may be shared, copied, or utilized in any way with any other individual, entity, municipality, or tribe, whatsoever, without the expressed written permission of the Soboba Band of Luiseño Indians.

APPENDIX 3

CORRESPONDENCE WITH LOCAL COMMUNITY REPRESENTATIVES

LOCAL CONSULTATION CONTACT LOG

Name and Affiliation	Contact		Comments
	Written	Telephone	
Redlands Historical Museum	12/15/2017	12/20/2017	Pertinent historic maps were
Association	12/20/2017	2:45 pm	provided by Katie Montemayor
A.K. Smiley Public Library			of the A.K. Smiley Public
(909) 798-7632			Library Special Collections
contact@redlandshistoricalmuseum.org			Division on 12/20/2017. Copy
			of e-mail correspondence is
			attached below.
Redlands Area Historical Society	11/22/2017	12/22/2017	Project information was
(909) 307-6060		2:40 pm	provided by e-mail via the
http://rahs.org/contact/			society's website, and a detailed
			voice message was left by
			telephone. No response has
			been received to date. The
			message on the society's
			answering machine directs
			callers to the City's Historic and
			Scenic Preservation
			Commission.
Loralee Farris, Historic and Scenic		12/22/2017	A detailed voice message was
Preservation Commission, City of		2:43 pm	left at Ms. Farris' extension. No
Redlands			response has been received to
909-798-7555			date.

From: Terri <tjacquemain@crmtech.us>
Sent: Friday, December 15, 2017 12:49 PM
To: contact@redlandshistoricalmuseum.org
Subject: Redlands Historical Research Inquiry

Dear Redlands Historical Museum,

I am writing to ask for your input regarding some built-environment features lying within a 15-acre area at the northwest corner of Alabama Street and Orange Avenue, where construction of a multi-family residential complex is proposed (map attached). Among the features are four historic-period residences, including 1600 Orange Avenue (the corner house, ca. 1932), 139 Alabama Street (ca. 1932), and 149-159 Alabama Street (2; ca. 1948). The buildings are slated to be demolished as part of the project. Other features in and near the project area are building foundations from a circa 1952 residence along Iowa Street, a family-owned citrus grove (part of the 139 Alabama Street property), and the Morey Arroyo, which serves as the northern project boundary.

I am currently preparing a cultural resources report required by the City of Redlands as the lead agency under state environmental guidelines. I am writing to your organization to ask about any concerns regarding the project, or historical information on the buildings or other features.

Please contact me at your earliest convenience if you have any comments, which will be included in the final report. Thank you very much for any time and effort you may have to devote to my inquiry.

Terri @ CRMTECH

Terri Jacquemain, M.A. Historian/Architectural Historian/Report Writer CRM TECH, 1016 E. Cooley Drive, Suite A/B Colton, CA 92324 (909) 824-6400, tjacquemain@crmtech.us

From: Terri [mailto:tjacquemain@crmtech.us]
Sent: Wednesday, December 20, 2017 2:58 PM

To: heritage @akspl.org> **Subject:** Morey Arroyo/Ditch/Canal

Hi Katie,

Thanks for not minding rooting through your files on my behalf. Since they all fit in my "send" limit, I went ahead and attached the USGS map, an aerial image, and the historic maps showing my project area and the Morey Arroyo/Ditch/Canal. I'll be leaving shortly, but back in the morning. I'll keep an eye on my e-mail or you can call. Again, my sincere thanks for your efforts.

Terri @ CRM TECH

From: heritage heritage@akspl.org

Sent: Wednesday, December 20, 2017 3:12 PM

To: tjacquemain@crmtech.us

Subject: RE: Morey Arroyo/Ditch/Canal

Hi Terri,

Thank you for sending what you already have! I have attached the two maps that I mentioned I was looking for on the phone. I am not sure if these will be helpful or not, but let me know! If not, I can see if I might be able to find something else.

Best,

Katie Montemayor, Research and Administrative Assistant Special Collections Division A.K. Smiley Public Library heritage@akspl.org (909) 798-7632

APPENDIX 4

CALIFORNIA HISTORICAL RESOURCES INVENTORY SITE RECORD FORMS

State of California		Primary #		
DEPARTMENT OF PARKS		ON HRI#		
PRIMARY REC	CORD	Trinomial		
Ot	her Listings:			
Re	eview Code: 6Z	Reviewer: Jeanette	A. McKenna	Date: 8/20/15
•	Resource Name or #		County Flood	Control Channel
P1. Other Identifier: Morey	•			
*P2. Location	Not for Publicati	on X Unre	estricted	
*P2a. County: San Bernardine P2b. USGS 7.5' Quad: Redlar		96 T1S·R3W·N	W % of SW % of So	ec. 29 ; S.B.B.M.
P2c. Address: Not Applicable			orporated SB Co.)	Zip: 92373
P2d. UTMs:	Zone: 11	See Be	•	See Below mN
P2e. Other Locational Data: (The County Flood Control Subdivision Lot 6. This se associated with the Miss	ol Channel identified was gment runs southeast	vith the northwestern t to northwest, eventu	quarter of the Bar ually joining the lar	ton Ranch ger system
*P3a. Description: (Describe ressetting, and boundaries.) \$		-	naterials, condition,	alterations, size,
P3b. Resource Attributes: (List	attributes and codes.) A	AH-6 (Water Conveyar	nce System)	
*P4. Resources Present:	☐ Building	X Structure	☐ Object	☐ Site
☐ District	☐ Element of Dist	trict Others	s (Isolate, etc.)	
P5a. Photo or Drawing (Photo R	P5a. Photo or Drawing (Photo Required for Buildings, Structures, and Objects.) P5b: Description of Photo: ESE (8/6/15)			
		TANK TON	*P6. Date of Cor	struction/Age
			🗶 Historic 🗆 P	rehistoric 🗆 Both
			*P7. Owner and	
	7-		San Bernard 825 E. Third	•
				lino, CA 92415
				y: McKenna et al.
			Jeanette A.	
			6008 Friend	
			*P9. Date Record	1 90601-3724
				pe: Phase I CEQA
*P11. Report Citation: (Cite survey report and other sources, or enter "None.") McKenna, Jeanette A. (2015) – A				
Phase I Cultural Resources Investigation of the Orchard Heights Development, Assessor Parcels 0292-161-02, 0292-161-03, and 0292-063-08, Located in the City of Loma Linda, San Bernardino County, California. On				
file, McKenna et al., Whittier		Walin Land	.	
	•	•	Continuation Shee	
3		X Linear Feature Reco		g Station Record
☐ Rock Art Record	☐ Artifact Record	☐ Photographi	ic Record X O	ther (List): Photos

PPR 523A (1/13) * Required Information

State of California

DEPARTMENT OF PARKS AND RECREATION

LINEAR FEATURE RECORD

Trinomial

Page 2 of 9 *Resource Name or # (assigned by recorder) County Flood Control Channel

LI. HISLOID AND OF COMMINDIANAME. INDIES DILLIFINATORY AND SO TEST. 13.	L1.	Historic and/or Common Name:	Morey Ditch/M	lorey Arroyo (est. 1923
---	-----	-------------------------------------	---------------	-------------------------


L2a. Portion Described: ☐ Entire Resource X Segment ☐ Point Observation Designation:

- **L2b. Location of Point or Segment:** (Provide UTM Coordinates, legal description, and any other useful locational data. Show the area that has been field inspected on the Location Map.) **See Continuation Sheet**
- L3. Description: (Describe construction details, materials, and artifacts found at this segment/point. Provide plans/ sections, as appropriate.) 25 feet wide and 10 feet deep; drainage channel established within a natural arroyo; includes culverts/bridges at road crossings New Jersey Street and Citrus Avenue within the current project area. Alignment has been maintained and improved over the years, with the addition of signage, railings, and periodic dredging.
- **L4a. Dimensions:** (In feet for historic features and meters for prehistoric features)
 - a. Top Width: 25 ft.b. Bottom Width: 25 ft.c. Height or Depth: 10 ft.
 - d. Length of Segment: ¼ mile (recorded)
- L5. Associated Resources: Curtis Ranch; Furney/Yount Properties (orchards); Citrus Avenue, New Jersey Street; Redlands "Dinky" Railroad

L4b. Sketch of Cross-Section (include scale) Facing:

See Attached Photos

- L6. Setting: (Describe natural features, landscape characteristics, slope, etc., as appropriate) Currently located between the cities of Loma Linda and Redlands soon to be annexed into the City of Loma Linda and within an area scheduled for redevelopment as a residential community.
- L7. Integrity Considerations: Intact and functioning; mostly reflecting as-built, but with some modern improvements and maintenance. Established in ca. 1923, when County claimed drainage for flood control.





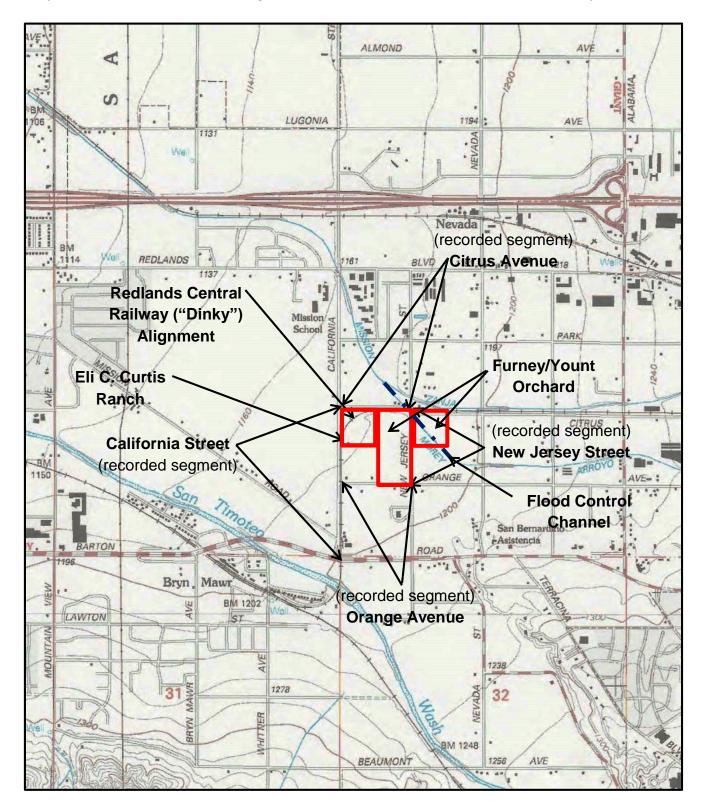
- L8b. Description of Photo, Map, or Drawing: (View, Scale, etc.)
 Aug. 6, 2015 (ENE)
- L9. Remarks: No impacts to drainage/channel are expected with proposed development.
- L10. Form Prepared by:
 McKenna et al.
 Jeanette A. McKenna
 6008 Friends Avenue
 Whittier, California 90601

L11. Date: August 20, 2015

DPR 523E (1/13) * Required Information

State of California	Primary #
DEPARTMENT OF PARKS AND RECREATION	HRI #
LOCATION MAP	Trinomial

Page 3 of 9 *Resource Name or # (assigned by recorder) County Flood Control Channel (Morey Ditch)
*Map Name: USGS Redlands Quadrangle *Scale 1:24000 *Date of Map 1996



DPR 523J (1/13) * Required Information

State of California

DEPARTMENT OF PARKS AND RECREATION

CONTINUATION SHEET

Primary #

HRI#

Trinomial

Page 4 of 9 *Resource Name or # (assigned by recorder) County Flood Control Channel

Recorded by: Jeanette A. McKenna *Date August 20, 2015 X Continuation Update

The Bridge(s) at Citrus Avenue and New Jersey Street

Two bridges were identified during the course of the recent survey. One is on Citrus Avenue, just west of New Jersey Street, and crosses the flood control channel as part of Citrus Avenue. The other is on New Jersey Street, just south of Citrus Avenue, and crosses the flood control channel as part of New Jersey Street. Both of these crossings date to ca. 1923, when the City of Redlands and the San Bernardino County Flood Control District channelized the natural drainage. These crossing replaced the earlier structures associated with the "Dinky" railroad crossing and the alignments of Citrus Avenue. Although considered two separate structures, these bridges are actually culverts representing a single system developed along the flood control channel.

The flood control channel was established within a natural drainage that extends from eastern Redlands, through the Furney/Yount properties, and continues to the Santa Ana River west/northwest of Loma Linda. Referred to locally as the "Morey Ditch" or "Morey Arroyo," references to the Moreys is erroneous, as the ditch/arroyo was historically limited to areas east of Brookside Avenue (in Redlands). While the natural drainage certainly pre-dates 1923, it was only formally channeled in 1923, when the City and County claimed the drainage, removed the respective acreage from the private property descriptions, and constructed the concrete lined alignments. The crossings on New Jersey Street and Citrus Avenue were part of these improvements and discussed below.

The Flood Control Channel (aka Morey Ditch)

As noted above, the County Flood Control Channel crossing the project area was established in a previously unnamed natural drainage and generically (erroneously) referred to as the Morey Ditch. Until ca. 1923, the alignment within the project area was considered to be privately owned. When the Barton Ranch was subdivided, this segment of the drainage was within the northwestern quarter of Lot 6, a ten acre property sold as a ten acre property. In 1923, the drainage was removed from the property description and the drainage became the property of the County Flood Control District, working with the City of Redlands to lessen flooding issues. Prior to 1923, the drainage was essentially in its natural state, with the exception of a crossing at the "Dinky" railroad alignment at New Jersey Street and Citrus Avenue. It is noted, the "Dinky" railroad ran along the south side of Citrus Avenue when west of New Jersey Street and north of Citrus Avenue east of New Jersey Avenue. The railroad alignment was a straight alignment. Citrus Avenue as established around the alignment, not immediately allowing vehicular traffic until after 1923.

DPR 523L (1/13) * Required Information

State of California

DEPARTMENT OF PARKS AND RECREATION

CONTINUATION SHEET

Primary #

Trinomial

HRI#

Page 5 of 9

*Resource Name or # (assigned by recorder) County Flood Control Channel

Recorded by: Jeanette A. McKenna

*Date August 20, 2015

X Continuation

Update

The two bridge crossings at the intersection consist of poured concrete exhibiting scarring from the wood framing. In some areas along the drainage, the concrete lining is "U" shaped. In the area of the bridges, the drainage is squared with an average width of 25 feet and a depth of 10 feet. The concrete surfaces on the roadways are supported by reinforcing steel "I" beams marked "CARNEGIEH USA." Research suggests this beam was manufactured between 1925 and 1934 and likely dates closer to 1925, as this was the period consistent with the channeling of the drainage. No "I" beams were identified under the railroad crossing, indicating a separate period of construction.

Subsequent to the construction of these crossings, railings were added to protect vehicles from falling into the drainage and pipelines are attached to the sides of the bridges. Signage (stop signs) were placed at the intersection, and New Jersey Street was improved to provide a connection for Citrus Avenue across the drainage.

There is nothing unique or impressive with respect to these two crossings and/or the channeling of the drainage. The materials as quite standard (reinforced concrete and steel "I" beams, and the design is simple and standard. They serve a basic purpose, but are not historically significant. Both crossings are in fair condition, but if either was renovated or replaced, no adverse environmental impact would result.

NAD 27 UTM coordinates = South End 479781 Easting/3767951 Northing
North End 479599 Easting/3768158 Northing

NAD 83 UTM Coordinated = South End 479700 Easting/3768147 Northing
North End 479518 Easting/3768354 Northing

DPR 523L (1/13) * Required Information

state of California	DEPARTMENT OF PARKS AND RECREATION	
Sta	DE	(

CONTINUATION SHEET

HRI#

Primary #

Trinomial

*Resource Name or # (assigned by recorder) Recorded by: Jeanette A. McKenna, McKenna et al., Whittier, CA

*Date August 20, 2015

County Flood Control Channel (Aerial) Update X Continuation



DEPARTMENT OF PARKS AND RECREATION State of California

CONTINUATION SHEET

Primary # HRI#

Trinomial

Recorded by: Jeanette A. McKenna, McKenna et al., Whittier, CA

*Date August 20, 2015

*Resource Name or # (assigned by recorder)

X Continuation

County Flood Control Channel



NO
AND RECREATION
F PARKS /
RTMENT OF PA
DEPARTIN

Primary #

CONTINUATION SHEET

Recorded by: Jeanette A. McKenna, McKenna et al., Whittier, CA

*Resource Name or # (assigned by recorder)


Trinomial

HRI#

*Date August 20, 2015

County Flood Control Channel (Aerial)

Update X Continuation



State of California DEPARTMENT OF PARKS AND RECREATION

CONTINUATION SHEET

Recorded by: Jeanette A. McKenna, McKenna et al., Whittier, CA

HRI#

Primary #


Trinomial

*Resource Name or # (assigned by recorder) *Date August 20, 2015

X Continuation

County Flood Control Channel (Aerial)





State of California--The Resources Agency
DEPARTMENT OF PARKS AND RECREATION
CONTINUATION SHEET

Primary# 36-029388 (Update)
HRI#
Trinomial

Page 1 of 3

Resource name or # (Assigned by recorder)

Recorded by: Terri Jacquemain

*Date: December 5, 2017 Continuation √ Update

Report Citation: Bai "Tom" Tang, Terri Jacquemain and Daniel Ballester (2017):
Historical/Archaeological Resources Survey Report: SD Homes Redlands
Apartments, City of Redlands, San Bernardino County, California

UTM Coordinates of Recorded Segment:

A: 480337 **mE**/ 3768036 **mN B:** 480726 **mE**/ 3768116 **mN**

This update documents an additional segment of the Morey Arroyo, which was originally recorded during a 2014-2015 survey near the intersection of New Jersey Street and Citrus Avenue, approximately a half-mile northwest of this segment (McKenna 2015a). That segment was described as a drainage within a natural arroyo that had undergone improvements to enhance its capacity as a flood drain after it was acquired by the County of San Bernardino around 1923, including the addition of signage, railings and periodic dredging. It was found not to qualify for any historical designation at that time (McKenna 2015a:2; 2015b:57).

The segment of the Morey Arroyo between Iowa and Alabama Streets, north of Orange Avenue, remains a natural drainage with little evidence of human alteration. It was observed during a December 2017 survey in an overgrown natural state, lined by mature but unkempt oak and eucalyptus trees and mostly filled with tangled vegetation, duff, and trash, with no engineering improvements or recent clearing efforts apparent.

According to local historian Tom Atchley (2017), the Morey Arroyo is a natural drainage that has been used as a storm run-off ditch since the 1800s, but has never been employed for irrigation. The name of the arroyo is a reference to David and Sarah Morey, who came to Redlands in 1882 (Hiltner 2010). David Morey was an engineer who aided in the design of the Big Bear Dam, and Sarah Morey was an enterprising horticulturist who developed a naval orange grove on their first property on Brookside Avenue, along the course of the drainage. As the story goes, Sarah Morey sold 20,000 saplings from the grove for a dollar each to finance the construction of the couple's magnificently opulent Victorian mansion at 190 Terracina Boulevard, built in 1890 (Atchley 2017). Both David and Sarah Morey had died by 1903 (Hiltner 2010).

In sum, while the name of the arroyo denotes a connection to David and Sarah Morey, two prominent citizens of Redlands in the late 19th century, that connection appears to be based solely on its proximity to a citrus grove once owned by the couple. With no notable qualities in design or construction, no documented association with any important person or event in history, and little potential to yield any historical information, the segment of the Morey Arroyo between Iowa and Alabama Streets does not appear to meet any of the criteria for listing the National Register of Historic Places or the California Register of Historical Resources.

DPR 523L (1/95) *Required information

State of California--The Resources Agency
DEPARTMENT OF PARKS AND RECREATION
CONTINUATION SHEET

Primary # 36-029388 (Update) **HRI #**

Trinomial

Page 2 of 3

Resource name or # (Assigned by recorder)

Recorded by: Terri Jacquemain

*Date: December 5, 2017 Continuation √ Update



Overview of Site 36-029388 (Morey Arroyo) between Iowa and Alabama Streets, view to the west (photograph taken on December 12, 2017)

References:

Atchley, Tom

2017 Personal communication by telephone on December 29.

Hiltner, Nita

2010 Beauty and Tragedy Found in One Home. *The Press-Enterprise* (Riverside) July 11:C5.

McKenna, Jeanette A.

2015a California Historical Resources Inventory site record, 36-029388. On file, South Central Coastal Information Center, California State University, Fullerton. 2015b A Phase I Cultural Resources Investigation of the Orchard Heights Development, Assessor Parcels 0292-161-02, 0292-161-03, and 0292-063-08, Located in the City of Loma Linda, San Bernardino County, California. On file, South Central Coastal Information Center, California State University, Fullerton.

DPR 523L (1/95) *Required information

State of California--The Resources Agency
DEPARTMENT OF PARKS AND RECREATION
LOCATION MAP

Primary #_ HRI #_

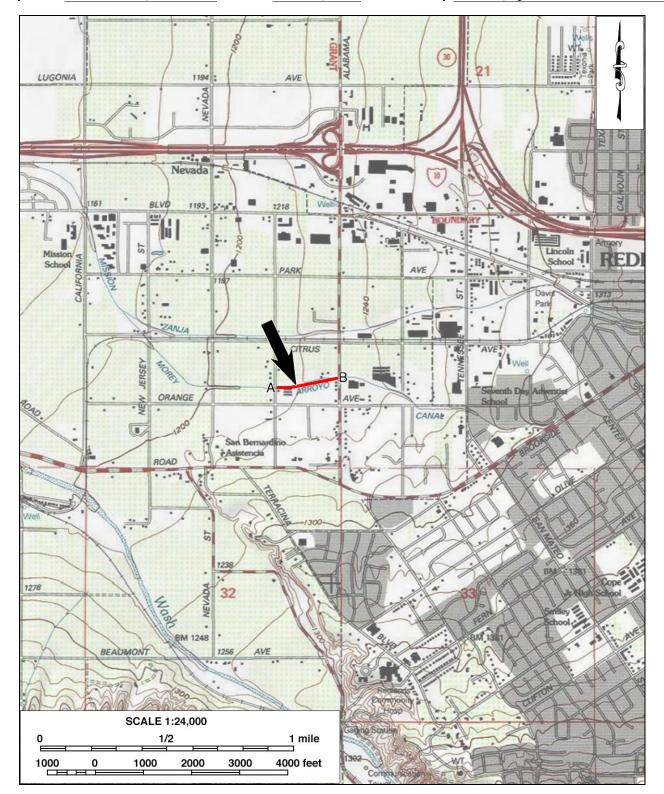
Trinomial

36-029388 (Update)

Page 3 of 3

*Resource Name or # (Assigned by recorder)

*Map Name: Redlands, Calif. *Scale: 1:24,000 *Date of Map: 1967, photorevised 1988



DPR 523J (1/95) *Required information

State o	of CaliforniaThe Resources Agency	Primary # Pending
	RTMENT OF PARKS AND RECREATION	HRI#
PRIM	MARY RECORD	Trinomial
		NRHP Status Code 6Z
		Other Listings
	Review Code	Reviewer Date
Page	1 of 4 *Resource Name or	# (Assigned by recorder) CRM TECH 3287-1
P1.	Other Identifier: 1600 Orange Avenue	
*P2.	Location: Not for Publication √ Unrestricted	*a. County San Bernardino
	and (P2b and P2c or P2d. Attach a Location Map as neo	
	*b. USGS 7.5' Quad Redlands, Calif.	
	T1S; R3W; S.B. B.M. (within the Ranc	ho San Bernardino land grant)
	Elevation: Approximately 1,235 feet a	
	c. Address 1600 Orange Avenue	City Redlands Zip 92373
	d. UTM: (Give more than one for large and/or linear res	sources) Zone 11 ; 480717 mE/ 3767961 mN
	UTM Derivation :USGS QuadGPS √_Goog	
		o resource, etc., as appropriate) <u>APN 0292-167-18;</u>
	on the northwest corner of Orange A	
*P3a.		ts major elements. Include design, materials, condition,
		s one-story, wood-framed single-family
		footings and faces Orange Avenue on the
		pitched front-gable roof with wide, open lse beams at the corners. A matching
		the main façade projects over the entry
		gabled, projects to the east from the
		Both porch roofs are supported by square
		ith gray composition shingles, and the
	exterior walls are clad in stucco. (C	
*P3b.	Resource Attributes: (List attributes and codes) HP2	: Single family property
*P4.	Resources Present: √ Building Structure Obje	ct Site District Element of District
•	Other (isolates, etc.)	
P5a.	Photograph or Drawing (Photograph required for	
structur	res, and objects.)	taken on December 5, 2017;
		view to the north
		*P6. Date Constructed/Age of Sources:
		V Historic Prehistoric Both
		Ca. 1932 (see Items B6 and B12 for details)
		*P7. Owner and Address: 1600
		Orange LLC
2		*P8. Recorded by (Name, affiliation, and
		address): Terri Jacquemain, CRM
	The second section is a second section in the second section in the second section is a section in the second section in the second section is a section section in the second section in the second section is a section section in the second section in the second section is a section section in the second section in the section section is a section s	TECH, 1016 East Cooley Drive,
		Suite A/B, Colton, CA 92324
		*P9. Date Recorded: December 5,
		2017
		*P10.Survey Type: Intensive-level
1		survey for CEQA-compliance
1		
*P11.	Report Citation: (Cite survey report and other source	ces, or enter "none.") Bai "Tom" Tang, Terri
		7): Historical/Archaeological Resources
		tments, City of Redlands, San Bernardino
	County, California	, , , , , , , , , , , , , , , , , , , ,

DPR 523A (1/95) *Required information

nments: ____None __√_Location Map _√_Continuation Sheet __√_Building, Structure, and Object Record __Archaeological Record ___District Record __Linear Resource Record ___Milling Station Record __Rock Art Record ___Artifact Record ___Photograph Record ___Other (List): ___

*Attachments:

State o	of CaliforniaThe Resources Agency	Primary# Pending
DEPAR	RTMENT OF PARKS AND RECREATION	HRI#
BUIL	LDING, STRUCTURE, AND OBJECT	Γ RECORD
Page	2 of 4 *NRHP Status Coo	de 6Z
_	*Resource Name	or # (Assigned by recorder) CRM TECH 3287-1
B1.	Historic Name:	B2. Common Name:
B3.	Original Use: Residential	B4. Present Use: Vacant
*B5.	Architectural Style: Craftsman (altered)	
*B6.	Construction History: (Construction date, alteration	ns, and date of alterations) Although an exact

*B6. Construction History: (Construction date, alterations, and date of alterations) Although an exact construction date could not be ascertained for this residence from available sources, real estate tax assessment records indicate it was constructed in or around 1932, and aerial photographs from 1938 show it to be present among a number of other buildings on the property. Owners of the property since 1928 were David and Elizabeth Voss. Around 1943, Joe and Juanita Mello and John G. and Mary Freitas became the owners and remained so through at least 1951. The foursome also owned the parcel adjacent to the north, where Joe Mello was listed in local directories as a rancher. Building permit records at the City of Redlands yielded no additional information regarding the construction or ownership history of this property.

*B7. Moved? __No __Yes _√_Unknown Date:____ Original Location:_____

*B8. Related Features: See Item P3a.

B9a. Architect: Unknown b. Builder: Unknown

*B10. Significance: Theme Mid-20th century rural residential development
Area Redlands Period of Significance 1930-1945

Property Type Single-family residence Applicable Criteria N/A

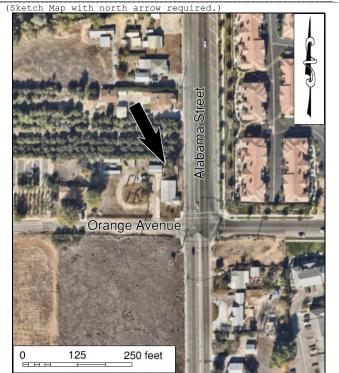
(Discuss importance in terms of historical or architectural context as defined by theme, period, and geographic scope. Also address integrity.) Constructed around 1932, the age, configuration, setting, and architectural style of this rural residence fit into the Redlands area's long-held historical heritage in citrus cultivation and the ensuing ($Continued\ on\ p.\ 3$)

- B11. Additional Resource Attributes: (List attributes and codes) <u>HP4: Ancillary building; HP46:</u> Walls/gates/fences
- *B12. References: San Bernardino County Assessor's real property tax assessment records; historic maps and aerial photographs (http://historicaerials.com); Redlands City Directory, 1952

B13. Remarks:

*B14. Evaluator: Terri Jacquemain

*Date of Evaluation: December 2017



(This space reserved for official comments.)

DPR 523B (1/95)

*Required information

State of CaliforniaThe Resources Agency
DEPARTMENT OF PARKS AND RECREATION
CONTINUATION SHEET

Primary #	Pending	
HRI#		
Trinomial		

Page 3 of 4

Resource name or # (Assigned by recorder) CRM TECH 3287-1

*P3a. Description (continued): The main entrance, set at ground level, opens to the east in the entry porch, and is filled by a glazed door and a security screen. To the east of the entrance is a large steel-framed window with a fixed sash in a 5x7-pane configuration. A window opening of similar size to the west of the entrance has been sealed with stucco, evidently part of a recent renovation effort. The alterations extend to the western façade as well, featuring four aluminum-framed sliding windows.

On the rear (northern) façade, an off-centered second entrance with a concrete stoop covered by one-square-foot floor tiles is flanked by a wood-framed double-hung window on the east and a stucco-sealed former window opening on the west. A partial-width slatted wood trellis supported by three square wood posts is attached to the western portion of the rear façade. The eastern façade of the building, facing Alabama Street, sports three wood-framed double-hung windows, including two larger ones in a pair and a smaller one, and a red brick chimney.

A rectangular garage and workshop, also facing south, sits to the northwest of the residence and is clad in gray vinyl shiplap siding on the exterior walls and gray composition sheets on the medium-pitched side-gable roof. A plain wooden man door accesses the workshop and a modern roll-up door fills the garage entrance. A modern aluminum shed is found to the east of the garage. The buildings stand on the eastern portion of this large corner lot. An unpaved driveway encircles several neglected Washington palms, and there are other unkempt trees and shrubbery on the western portion of the property, along with a RV that appears to house the only resident.

*B10. Significance: (continued): "citrus culture," and it retains sufficient integrity to relate to that pattern of events, which has certainly made a significant contribution to the development of the community and the surrounding region. However, in comparison to the many hundreds of residential buildings of similar character and similar vintage that survive in and around Redlands, this house does not demonstrate a unique, significant, or particularly close association with the city's citrus dominated past, or with any other established themes in local history.

There is no evidence that this building is closely associated with a person or a specific event of recognized significance in national, state, or local history, or with a prominent architect, designer, or builder. In terms of architectural or aesthetic merits, it demonstrates the basic characteristics of the once-popular Craftsman-style residential architecture, but does not represent an important example of its style, type, period, region, or method of construction, or embodies any particular architectural ideals or design concepts, especially in its significantly altered state. The building is not listed in a local register of historical resources, and does not appear to hold any special historical interest in the local community.

Based on these considerations, the residence at 1600 Orange Avenue does not appear to meet any of the criteria for listing in the National Register of Historic Places or the California Register of Historical Resources.

DPR 523L (1/95) *Required information

State of California--The Resources Agency
DEPARTMENT OF PARKS AND RECREATION
LOCATION MAP

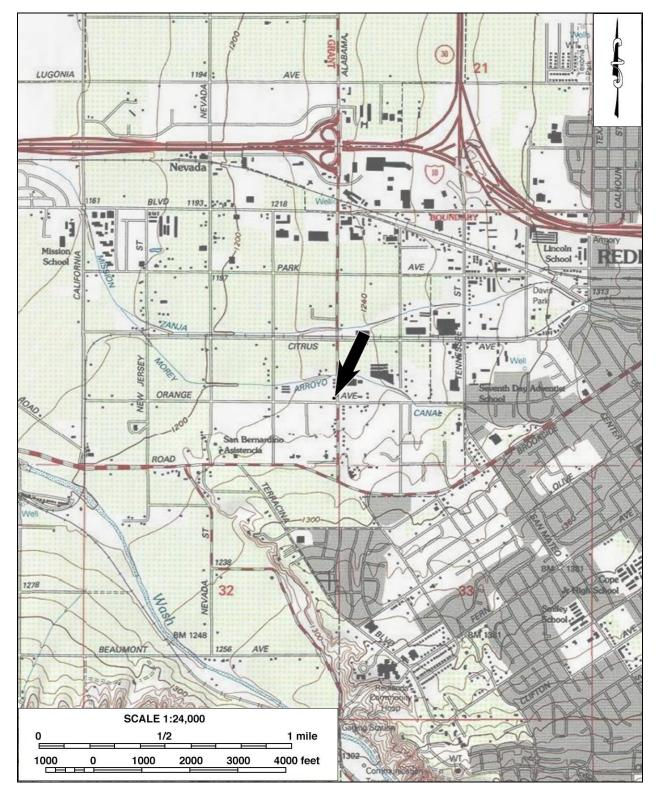
Primary # Pending HRI#

Trinomial

Page 4 of 4

*Resource Name or # (Assigned by recorder) CRM TECH 3287-1

*Map Name: Redlands, Calif. *Scale: 1:24,000 *Date of Map: 1967, photorevised 1988



DPR 523J (1/95) *Required information

	f CaliforniaThe Resources Agency TMENT OF PARKS AND RECREATION	Primary # Pending HRI#
PRIM	IARY RECORD	Trinomial
		NRHP Status Code 6Z
		Other Listings
	Review Code	Reviewer Date
Page 1	of 4 *Resource Name or	# (Assigned by recorder) CRM TECH 3287-2
P1.	Other Identifier: 139 Alabama Street	
*P2.	Location:Not for Publication Unrestricted	*a. County San Bernardino
	<pre>and (P2b and P2c or P2d. Attach a Location Map as nec *b. USGS 7.5' Quad Redlands, Calif.</pre>	essary.) Date 1967, photorevised 1988
	T1S; R3W; S.B. B.M. (within the Ranch	
	Elevation: Approximately 1,234 feet a	
	c. Address 139 Alabama Street	City Redlands Zip 92373
d.	UTM: (Give more than one for large and/or linear resource	
	UTM Derivation:USGS QuadGPS √_Google	
		o resource, etc., as appropriate) APN 0292-167-13;
	on the west side of Alabama Street, Avenue	approximately 275 feet north of Orange
*P3a.		ts. Include design, materials, condition, alterations, size,
		wood-framed single-family residence is
		Street on the east. It is surmounted by
		th a centered, front-facing secondary
		nce, supported by two battered wooden roof is covered with brown composition
		ards, and the exterior walls of the main
		ends in wide, open eaves with exposed
	(Continued on p. 3)	
*P3b.	Resource Attributes: (List attributes and codes) HP2:	
*P4.	Resources Present: √ BuildingStructureObject Other (isolates, etc.)	ctSiteDistrictElement of District
P5a.	Photograph or Drawing (Photograph required for	buildings, P5b. Description of Photo: Photo
structure	es, and objects.)	taken on December $\overline{5}$, 2017;
		view to the west
		*P6. Date Constructed/Age of Sources: √ Historic Prehistoric Both
	The state of the s	Ca. 1932 (see Items B6 and B12
		for details)
		*P7. Owner and Address: Soussan
Tale		Dowlatshahi
letones et al.		*P8. Recorded by (Name, affiliation, and
		address): Terri Jacquemain, CRM TECH, 1016 East Cooley Drive,
		Suite A/B, Colton, CA 92324
	Parte Marie Parte de la company de la compa	*P9. Date Recorded: December 5,
West of the last		2017
		*P10. Survey Type: Intensive-level
		survey for CEQA-compliance
A CONTRACTOR		
The second second		all of the latest and
*P11.	Report Citation: (Cite survey report and other source	es, or enter "none.") Bai "Tom" Tang, Terri
	Jacquemain and Daniel Ballester (2017): Historical/Archaeological Resources
	Survey Report: SD Homes Redlands Apart	ments, City of Redlands, San Bernardino
	County, California	<u>-</u> ·
		Sheet √ Building, Structure, and Object Record esource Record Milling Station Record
	Rock Art Record Artifact Record Photograph Re	

DPR 523A (1/95) *Required information

State of CaliforniaThe Resources Agency	Primary #	Pending
DEPARTMENT OF PARKS AND RECREATION	HRI#	
BUILDING, STRUCTURE, AND OBJECT RECORD)	

Page	2	of	4
ı ayc	_	O.	7

*NRHP Status Code 6Z

*Resource Name or # (Assigned by recorder) CRM TECH 3287-2

B1.	Historic Name:		B2. Common Name:	
B3.	Original Use:	Residential	B4. Present Use:	Residential

*B5. Architectural Style: Craftsman (altered)

*B6. Construction History: (Construction date, alterations, and date of alterations) Real estate tax assessment records indicate that the main residence was constructed around 1932, some four years after David and Elizabeth Voss acquired the property. Aerial photographs reveal a fledging citrus grove had been planted by 1938, and in 1940 the property was fist assessed for trees and vines. Around 1943, Joe and Juanita Mello and John G. and Mary Freitas became the property owners, and remained so through at least 1951. Joe Mello is listed in local directories as a rancher. Building permit records at the City of Redlands yielded no additional information regarding the construction or ownership history of this property.

*B7. Moved? No Yes √ Unknown Date: Original Location:

*B8. Related Features: See Item P3a.

B9a. Architect: Unknown b. Builder: Unknown

*B10. Significance: Theme Mid-20th century rural residential development
Area Redlands Period of Significance 1930-1945

Property Type Single-family residence Applicable Criteria N/A

(Discuss importance in terms of historical or architectural context as defined by theme, period, and geographic scope. Also address integrity.) Constructed around 1932, the age, configuration, setting, and architectural style of this rural residence fit into the Redlands area's long-held historical heritage in citrus cultivation and the ensuing "citrus culture," and it retains sufficient integrity to relate to that (Continued on p. 3)

- B11. Additional Resource Attributes: (List attributes and codes) <u>HP4: Ancillary building; HP33:</u>
 Farm/ranch; HP46: Walls/gates/fences
- *B12. References: San Bernardino County Assessor's real property tax assessment records; historic maps and aerial photographs (http://historicaerials.com); Redlands City Directory, 1952

B13. Remarks:

*B14. Evaluator: Terri Jacquemain

*Date of Evaluation: December 2017



(This space reserved for official comments.)

DPR 523B (1/95)

*Required information

State of California--The Resources Agency
DEPARTMENT OF PARKS AND RECREATION
CONTINUATION SHEET

Primary #	Pending
HRI#	
Trinomial	

Page 3 of 4

Resource name or # (Assigned by recorder) CRM TECH 3287-2

*P3a. Description (continued): rafter tails on the front. On the rear (western) side, the roof flattens over a full-width lean-to, which is clad in vertical tongue-and-groove board siding. A rectangular-shaped, louvered vent is set under each of the gable peaks.

Windows of the houses are surrounded by flat wooden trim painted blue, and almost all of the windows have been replaced with modern aluminum-framed sliders. Two pairs of such windows flank the main entrance, which is filled with a paneled wooden door that is painted blue and glazed with a fanlight near the top. The door opens to a slightly-raised concrete platform under the secondary gable, which is accessed from the southern side by single concrete step. Red and gray interlocking brick pavers, layered two deep, form a planter across the front of the porch, filled with shrubbery. The residence sits approximately 25 feet from Alabama Street. It is in fair condition and is currently occupied.

Three gable-roofed ancillary buildings are located to the rear of this residence, including what appear to be two secondary residences of similar construction and a garage/shed built of corrugated metal, all accessed via a gravel driveway on the south side of the main residence. These buildings could not be inspected closely due to the lack of proper access. The rest of the 2.1-acre parcel is occupied by a citrus grove that wraps around the south and west sides of the group of buildings. The parcel is mostly enclosed by chain link and wood fences.

*B10. Significance: (continued): pattern of events, which has certainly made a significant contribution to the development of the community and the surrounding region. However, in comparison to the many hundreds of residential buildings of similar character and similar vintage that survive in and around Redlands, this house does not demonstrate a unique, significant, or particularly close association with the city's citrus dominated past, or with any other established themes in local history. Similarly, the citrus grove accompanying the residence, though a waning feature on the contemporary landscape, is by no means a unique feature among similar properties in the Redlands area.

There is no evidence that this building is closely associated with a person or a specific event of recognized significance in national, state, or local history, or with a prominent architect, designer, or builder. In terms of architectural or aesthetic merits, it demonstrates the basic characteristics of the once-popular Craftsman-style residential architecture, but does not represent an important example of its style, type, period, region, or method of construction, or embodies any particular architectural ideals or design concepts, especially in its significantly altered state. The building is not listed in a local register of historical resources, and does not appear to hold any special historical interest in the local community.

Based on these considerations, the residence at 139 Alabama Street does not appear to meet any of the criteria for listing in the National Register of Historic Places or the California Register of Historical Resources.

DPR 523L (1/95) *Required information

State of CaliforniaThe Resources Agency
DEPARTMENT OF PARKS AND RECREATION
LOCATION MAP

Primary #_ HRI #_

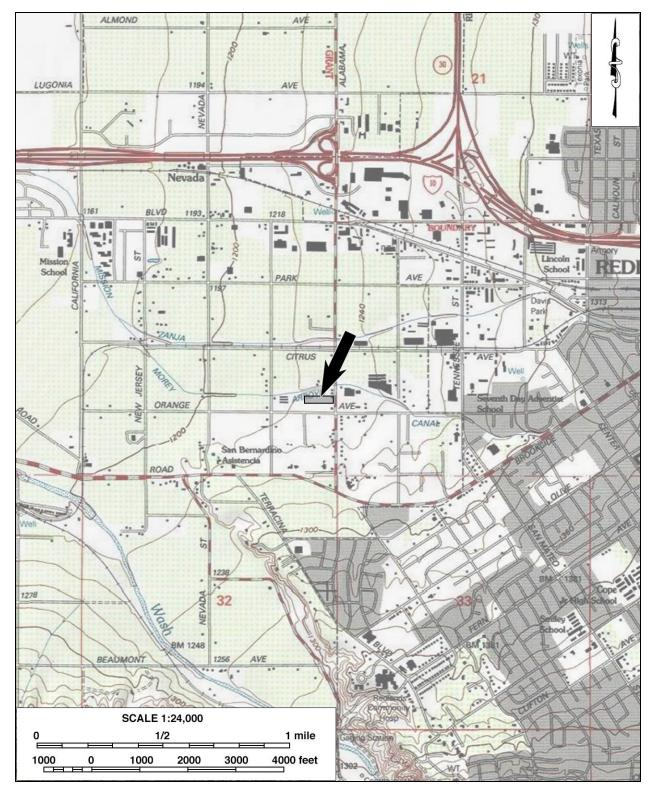
Trinomial

Page 4 of 4

*Resource Name or # (Assigned by recorder) CRM TECH 3287-2

Pending

*Map Name: Redlands, Calif. *Scale: 1:24,000 *Date of Map: 1967, photorevised 1988



DPR 523J (1/95) *Required information

	of CaliforniaThe Resources Agency RTMENT OF PARKS AND RECREATION MARY RECORD	Primary #Pending HRI # Trinomial NRHP Status Code 6Z Other Listings
	Review Code	Reviewer Date
Page_	1_of_5_ *Resource Name o	r # (Assigned by recorder) CRM TECH 3287-3
P1. *P2.	480709 mE/ 3768052 mN UTM Derivation: USGS Quad GPS √ Goog e. Other Locational Data: (e.g., parcel #, directions on the west side of Alabama Street	Date 1967, photorevised 1988 The San Bernardine land grant) above feet above mean sea level City Redlands Zip 92373 resources) Zone 11; 480706 mE/ 3768071 mN;
*P3a. *P3b. *P4.	setting, and boundaries) This property is and a number of ancillary building construction, stand one story tall, a residence at 149 Alabama Street, to rests of raised perimeter footings.	the south, is rectangular in shape and Its low-pitched hip roof is supplemented bay extending from the southern portion 2: Single-family property
Г4.	Other (isolates, etc.)	ectSiteDistrictElement of District
P5a. structur	Photograph or Drawing (Photograph required formes, and objects.)	P5b. Description of Photo: taken on December 5, 2017; view to the west (149 Alabama Street; see p. 4 for photo of 159 Alabama Street) *P6. Date Constructed/Age of Sources: V Historic Prehistoric Both Ca. 1932-1948 (see Items B6 and B12 for details) *P7. Owner and Address: Dowlatshahi-Haghighi Family Trust *P8. Recorded by (Name, affiliation, and address): Terri Jacquemain, CRM TECH, 1016 East Cooley Drive, Suite A/B, Colton, CA 92324 *P9. Date Recorded: December 5, 2017 *P10. Survey Type: Intensive-level

DPR 523A (1/95) *Required information

nments: ____None___√_Location Map__√__Continuation Sheet___√_Building, Structure, and Object Record___Archaeological Record____District Record___Linear Resource Record____Milling Station Record___Rock Art Record___Artifact Record___Photograph Record___Other (List):____

*Attachments:

State of CaliforniaThe Resources Agency	Primary #	Pending
DEPARTMENT OF PARKS AND RECREATION	HRI#	
BUILDING, STRUCTURE, AND OBJECT RECORD)	

Page 2 of 5

*NRHP Status Code 6Z

*Resource Name or # (Assigned by recorder) CRM TECH 3287-3

B1. Historic Name: B2. Common Name:

B3. Original Use: Residential B4. Present Use: Residential

*B5. Architectural Style: Neoclassical (149); Folk Victorian (159)

*B6. Construction History: (Construction date, alterations, and date of alterations) The exact dates of construction could not be ascertained for these two residences from available sources, but the County of San Bernardino real property records and aerial photographs suggest that the northern residence at 159 Alabama Street dates to around 1932, while the southern residence at 149 Alabama Street was built around 1947-1948. The parcel was part of a subdivision in the 1910s by the Barton Land and Water Company, and went through at least five short-term owners before S. and Katherine Van Bruggen became the owners around 1929. Around 1940, it was acquired by John and Nina Noordman, who remained the owners through at least 1951. Building permit records at the City of Redlands yielded no additional information regarding the construction or ownership history of this property.

*B7. Moved? No Yes √ Unknown Date: Original Location:

*B8. Related Features: See Item P3a.

B9a. Architect: Unknown b. Builder: Unknown

*B10. Significance: Theme Mid-20th century rural residential development
Area Fontana Period of Significance 1932-1948

Property Type Single-family residential Applicable Criteria N/A

(Discuss importance in terms of historical or architectural context as defined by theme, period, and geographic scope. Also address integrity.) Constructed between 1932 and 1948, the age, configuration, setting, and architectural style of these two rural residences fit into the Redlands area's long-held historical heritage in citrus cultivation and the ensuing "citrus culture," and they retain sufficient (Continued on p. 3)

B11. Additional Resource Attributes: (List attributes and codes) HP4: Ancillary buildings

*B12. References: San Bernardino County Assessor's real property tax assessment records; historic maps and aerial photographs (http://historicaerials.com)

B13. Remarks:

*B14. Evaluator: Terri Jacquemain

*Date of Evaluation: December 2017



(This space reserved for official comments.)

DPR 523B (1/95)

*Required information

State of California--The Resources Agency
DEPARTMENT OF PARKS AND RECREATION
CONTINUATION SHEET

Primary #	Pending	
HRI#		
Trinomial		

Page 3 of 5

Resource name or # (Assigned by recorder) CRM TECH 3287-3

Recorded by: __Terri Jacquemain
*Date: December 5, 2017
√ Continuation Update

*P3a. Description (continued): of the primary façade. The roof is covered by light green composition shingles, and features wide, boxed eaves. The exterior walls are clad in off-white stucco.

The bay sports a square-shaped, fixed window flanked by two double-hung windows, all of which are untrimmed except for lug sills and black wire flower baskets affixed below. Another shallow bay with five narrow vertical windows and fixed sashes occupies the northern portion of the front façade, with the centered entry between the two bays filled with an unglazed dark wood door and a screen door. A slight roof extension over the entry is supported by a thin wood post set into a small concrete stoop that is approached by a single concrete step and a walkway leading south to a gravel driveway.

Another small bay window with three narrow double-hungs is found on the southern side of the building, along with a single double-hung and a side entry with a metal awning. The northern façade of the building also contains a series of double-hung windows. A front-gabled, wood-framed garage clad in horizontal wood siding is offset to the southwest of the residence, with its single broad opening filled with a modern aluminum sectional door.

Some 35 feet to the north, the residence at 159 Alabama Street is built on raised perimeter footings and a roughly L-shaped plan that resulted from a lean-to added to the south portion of the rear (western) façade. The main mass, in the front portion, has a high-pitched side-gable roof with louvered vents under the gable peaks. The roof is sheathed with gray composition shingle and ends in narrow, open eaves. The rear portion is surmounted by a low-pitched shed roof. The exterior walls are clad mainly with horizontal clapboard siding.

Attached to the front façade is a nearly full-width open veranda standing roughly a foot shorter than the eave of the main roof. The porch is screened in and supported by a series of square wood posts connected by wood balustrades across the top and the bottom. The unglazed front door is flanked by two elongated, wood-framed double-hung windows, each sash divided vertically into two panes. Two similar windows are found on either flank of the house and a small double-hung with a lug sill is set high on south side of the rear portion.

Three concrete steps approach the entrance to the front porch and are connected to a concrete walkway that leads north and ends at the corner of the building. Among the ancillary buildings nearby are two garages of similar materials and vintage to the house, both of them front-gabled and with sliding doors.

*B10. Significance: (continued): integrity to relate to that pattern of events, which has certainly made a significant contribution to the development of the community and the surrounding region. However, in comparison to the many hundreds of residential buildings of similar character and similar vintage that survive in and around Redlands, these houses do not demonstrate a unique, significant, or particularly close association with the city's citrus dominated past, or with any other established themes in local history.

There is no evidence that either of these buildings is closely associated with a person or a specific event of recognized significance in national, state, or local history, or with a prominent architect, designer, or builder. In terms of architectural or aesthetic merits, they demonstrate the basic characteristics of the once-popular Neoclassical and Folk Victorian residential architecture, but neither represents an important example of its ($Continued\ on\ p.\ 4$)

DPR 523L (1/95) *Required information

State of California--The Resources Agency
DEPARTMENT OF PARKS AND RECREATION
CONTINUATION SHEET

Primary # Pending
HRI # Trinomial

Page 4 of 5

Resource name or # (Assigned by recorder) CRM TECH 3287-3

Recorded by: Terri Jacquemain
*Date: December 5, 2017

√ Continuation Update

*B10. Significance: (continued): style, type, period, region, or method of construction, or embodies any particular architectural ideals or design concepts. The buildings are not listed in a local register of historical resources, and do not appear to hold any special historical interest in the local community.

Based on these considerations, the two residences on this property do not appear to meet the criteria for listing in the National Register of

Historic Places or the California Register of Historical Resources.



159 Alabama Street, view to the northwest

DPR 523L (1/95) *Required information

State of CaliforniaThe Resources Agency
DEPARTMENT OF PARKS AND RECREATION
LOCATION MAP

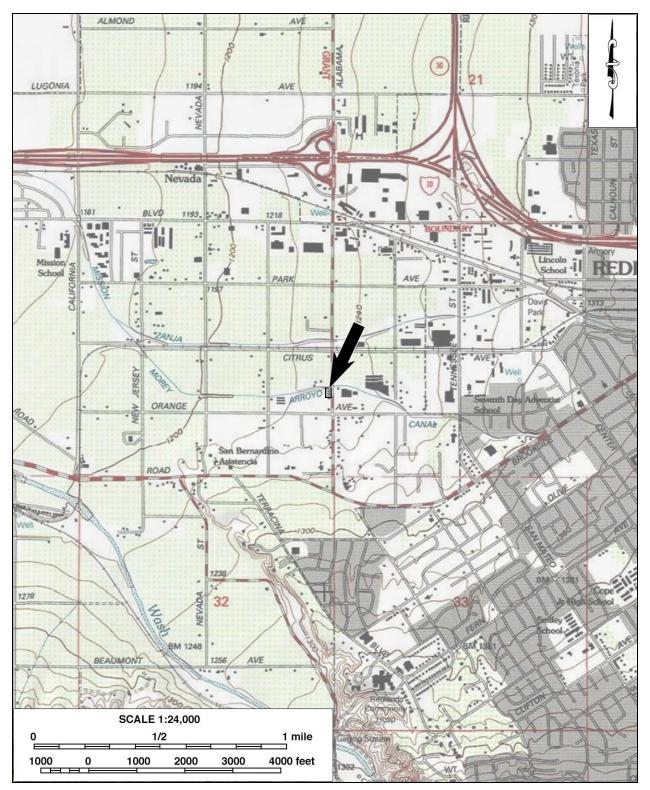
Primary # Pending HRI#

Trinomial

Page 5 of 5

*Resource Name or # (Assigned by recorder) CRM TECH 3287-3

*Map Name: Redlands, Calif. *Scale: 1:24,000 *Date of Map: 1967, photorevised 1988



DPR 523J (1/95) *Required information