# PHASE I CULTURAL RESOURCE SURVEY FOR THE TORREY PINES U-STOR-IT PROJECT

# **CITY OF SAN DIEGO**

## APN 310-070-29

## **Project No. 697502**

### Submitted to:

City of San Diego Development Services Department 1222 First Avenue, MS 501 San Diego, California 92101

#### **Prepared for:**

U-Stor-It 501 W. Broadway Suite 2020 San Diego, California 92101

**Prepared by:** 

Andrew J. Garrison, M.A., RPA Brian F. Smith and Associates, Inc. 14010 Poway Road, Suite A Poway, California 92064



April 7, 2022

# **Archaeological Database Information**

| Author:          | Andrew J. Garrison, M.A., RPA and Brian F. Smith                                                                                      |  |
|------------------|---------------------------------------------------------------------------------------------------------------------------------------|--|
| Consulting Firm: | Brian F. Smith and Associates, Inc.<br>14010 Poway Road, Suite A<br>Poway, California 92064<br>(858) 679-8218                         |  |
| Report Date:     | April 7, 2022                                                                                                                         |  |
| Report Title:    | Phase I Cultural Resource Survey for the Torrey Pines U-Stor-It<br>Project, City of San Diego (APN 310-070-29; Project No.<br>697502) |  |
| Prepared for:    | U-Stor-It<br>501 W. Broadway Suite 2020<br>San Diego, California 92101                                                                |  |
| Submitted to:    | City of San Diego<br>Development Services Department<br>1222 First Avenue, MS 501<br>San Diego, California 92101                      |  |
| Prepared by:     | Brian F. Smith and Associates, Inc.<br>14010 Poway Road, Suite A<br>Poway, California 92064                                           |  |
| USGS Quadrangle: | Section 31, Township 14 South, Range 3 West of the USGS <i>Del Mar, California</i> (7.5 minute) Quadrangle.                           |  |
| Study Area:      | 1.46 acres                                                                                                                            |  |
| Key Words:       | Phase I survey; negative for archaeological resources; City of San Diego; mitigation monitoring recommended.                          |  |

# **Table of Contents**

#### **Section**

| I.   | INTRODUCTION                                  | 1  |
|------|-----------------------------------------------|----|
| II.  | SETTING                                       | 1  |
|      | Environmental Setting                         | 1  |
|      | Cultural Setting                              |    |
|      | Prehistory                                    |    |
|      | History                                       |    |
| III. | PROJECT DESCRIPTION                           |    |
| IV.  | STUDY METHODS                                 |    |
| V.   | RESULTS OF THE STUDY                          |    |
|      | Results of the Institutional Records Searches |    |
|      | Background Research                           |    |
|      | Field Reconnaissance                          |    |
|      | Evaluation                                    | 15 |

# **Appendices**

VI. RECOMMENDATIONS ......15 VII. MITIGATION MONITORING AND REPORTING PROGRAM......16 

| Appendix A – Resumes of Key Personnel                                        |
|------------------------------------------------------------------------------|
| Appendix B – Archaeological Records Search Results*                          |
| Appendix C – NAHC Sacred Lands File Search Results*                          |
| *Deleted for public review and bound separately in the Confidential Appendix |

## **List of Figures**

#### Figure

X.

| Figure 1 | General Location Map        | 2 |
|----------|-----------------------------|---|
| Figure 2 | Project Location Map (USGS) | 3 |

#### Page Page

#### Page

# List of Figures (continued)

# **Figure**

| Figure 3 | Project Location Map (City 800)4 |
|----------|----------------------------------|
| Figure 4 | Project Development Map5         |

# **List of Plates**

## <u>Plate</u>

# Page

| Plate 1 | Overview of the project, facing northeast1 | 4 |
|---------|--------------------------------------------|---|
| Plate 2 | Overview of the project, facing south1     | 5 |

### Page

# I. <u>INTRODUCTION</u>

As requested by the City of San Diego (Project No. 697502), Brian F. Smith and Associates, Inc. (BFSA) conducted an archaeological records search review and survey for the 1.46-acre Torrey Pines U-Stor-It Project (Assessor's Parcel Number [APN] 310-070-29). The project is located at 11391 Sorrento Valley Road, in the Sorrento Valley area of the city of San Diego, California (Figures 1 to 3). The project is located within Section 31, Township 14 South, Range 3 West of the *Del Mar* USGS Quadrangle. The project proponent proposes to remove an existing building and parking lot within the project to clear it for redevelopment. As proposed, the new development will include a storage building with associated parking, office space, landscaping, and infrastructure (Figure 4).

The City of San Diego Land Development and Review required an archaeological survey of the property as part of the environmental review for the project. All investigations conducted by BFSA related to this project conformed to California Environmental Quality Act (CEQA) and City of San Diego guidelines. Project-specific requirements were provided by City of San Diego staff. The records search, conducted by the South Coastal Information Center (SCIC) at San Diego State University (SDSU), was reviewed by BFSA.

BFSA conducted the archaeological survey of the Torrey Pines U-Stor-It Project on March 25, 2022 with the assistance of a Native American monitor from Red Tail Environmental (Red Tail). The study of the project did not indicate the presence of any archaeological resources. Based upon the City-issued Cycle Issues for the project, the current building located within the project parcel, the Curtis Technology building, is older than 45 years old. However, based upon a previous separate review of the building, the City has determined that it does not meet the local designation criteria of an individually significant resource under any adopted Historical Resources Board Criteria, and no further study of the building is required.

## II. <u>SETTING</u>

#### Natural Environment

The subject property is located within the Sorrento Valley community of the city of San Diego. McGonigle Canyon is the major drainage in this area, located just northeast of the project, funneling into Carmel Valley which is situated just northeast of the project. Elevations on the parcel range from approximately 10 to 15 feet above mean sea level.



The Torrey Pines U-Stor-It Project

DeLorme (1:250,000)

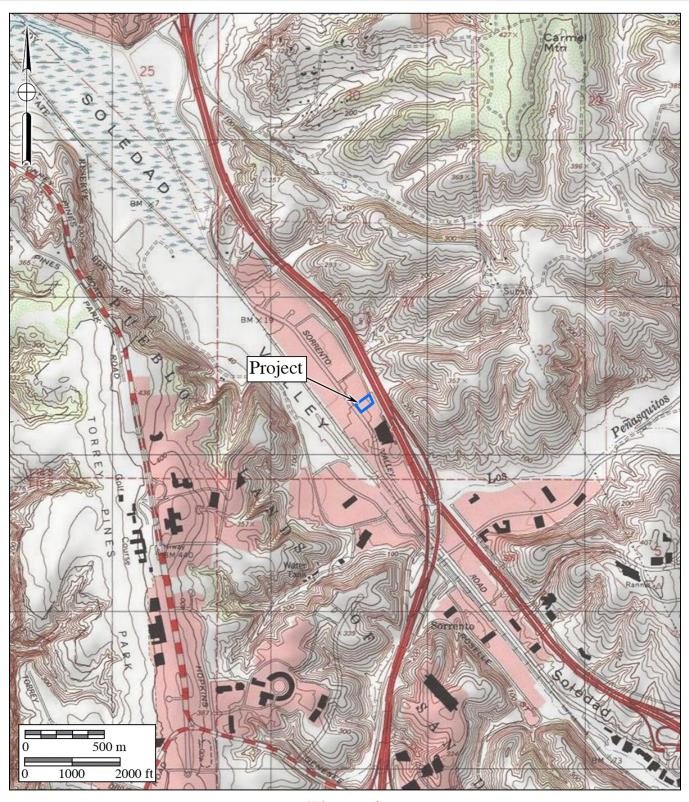
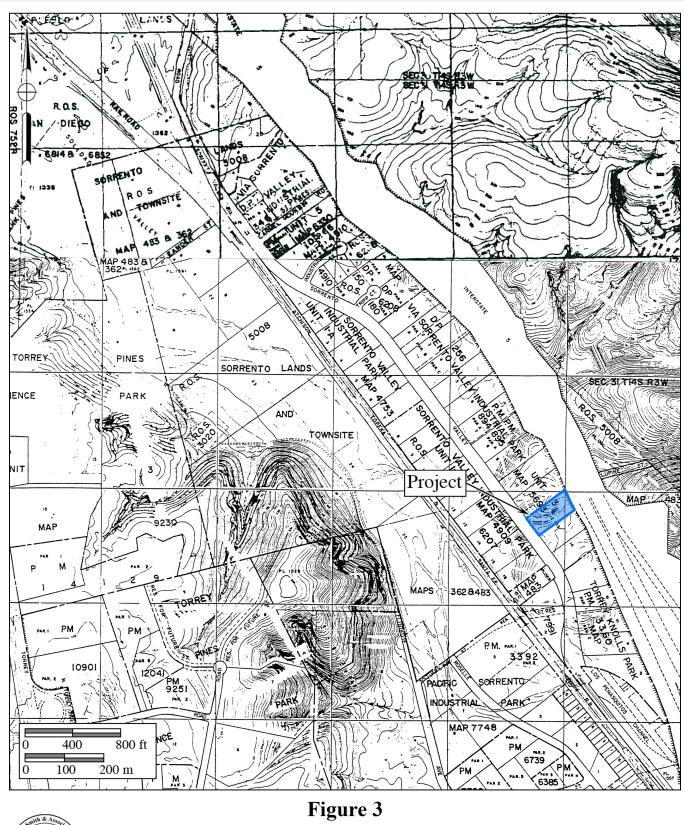




Figure 2 Project Location Map

The Torrey Pines U-Stor-It Project

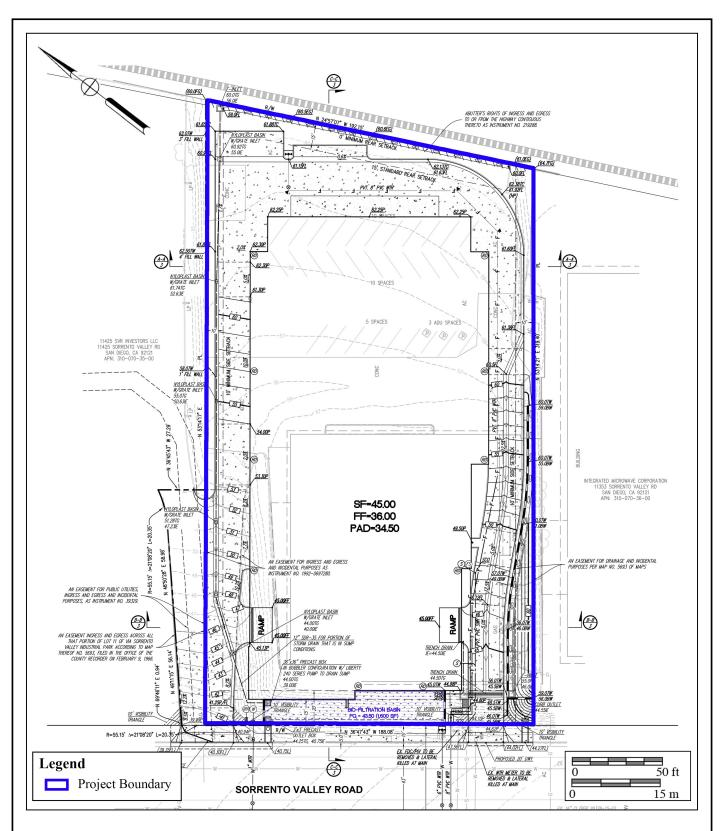
USGS Del Mar Quadrangle (7.5-minute series)



# **Project Location Map**

The Torrey Pines U-Stor-It Project

Shown on The City of San Diego 1" to 800' Scale Engineering Map





# Figure 4 Project Development Map

The Torrey Pines U-Stor-It Project

The project lies in the coastal mesa region located in the Peninsular Range Geomorphic Province of southern California. The central and northern San Diego County coastline is characterized by large bays and lagoons where the major rivers empty into the sea and mesas terminate at the ocean in the form of bluffs (Beauchamp 1986). Evidence from nearby Los Peñasquitos Lagoon indicates that, beginning approximately 7,500 Years Before the Present (YBP), rapid sedimentation occurred within Los Peñasquitos Lagoon, which closed the lagoon off to the coast and significantly altered the lagoon environment (Smith and Moriarty 1985). As sea levels rose during the middle Holocene, the lagoon filled with sediment, creating a deep-channeled inlet by 6,000 YBP, which provided a thriving shellfish population, thus attracting La Jolla Complex groups to the lagoon.

Radiocarbon dates from nearby sites, such as Site W-20, indicate increased cultural activity during the period from 7,000 to 4,000 YBP, which coincides with the rise of shellfish populations in the lagoon. By 3,000 YBP, the rising sea level and the continuing siltation of the lagoon created a sand bar across the lagoon's mouth that restricted water flow and created a salinity imbalance, resulting in the rapid decline of shellfish habitat. This sedimentation process resulted in the decline of mollusk populations, which greatly reduced human activity in the area.

Native coastal sage scrub vegetation was likely common to the project area during prehistoric times (Beauchamp 1986; Randolph 1955). The coastal sage scrub and chamise chaparral plant communities comprised major food resources for prehistoric inhabitants (Bean and Saubel 1972), as did the rocky foreshore and sand beach marine communities of the Cove region (Smith and Pierson 1996). Studies indicate that an estuarine/lagoonal habitat existed near today's La Jolla Beach and Tennis Club until the early 1900s (Moriarty 1981) and may have been a primary source of fresh water in prehistoric times.

The coastal habitats of the area did provide a rich environment capable of supporting a moderately dense prehistoric population of hunter/gatherers from the Early Archaic Period to more recent Kumeyaay populations (Smith and Moriarty 1983, 1985; Smith and Pierson 1996). Such population densities likely required considerable foraging along the shoreline and in the surrounding drainages and mesas to sustain seasonal occupations. This would have included the area currently under study as well as the adjacent mesas and shoreline. Prehistorically, the area would have fostered a rich environment capable of supporting a moderately dense prehistoric population of hunter/gatherers, such as the La Jolla cultural horizon and the more recent Kumeyaay (Smith and Moriarty 1983, 1985; Carrico and Taylor 1983). Such population densities likely required considerable foraging along the shoreline and in the surrounding drainages and mesas to sustain seasonal occupations. This would have included the area currently under study as well as the adjacent mesas. The institutional records searches reviewed for this project substantiate the existence of prehistoric foraging sites in the vicinity of the current project and in several seasonal residential sites and villages.

#### **Cultural Setting**

This area of San Diego County has a very rich and extensive record of both prehistoric and historic activity. The cultures that have been identified in the general vicinity of the project area include the Paleo-Indian Period manifestation of the San Dieguito Complex, the Early Archaic Period represented by the La Jolla Complex, and the Late Prehistoric Period represented by the Kumeyaay Indians. Following the Hispanic Intrusion into the region, the Presidio of San Diego, the Mission San Diego de Alcala, and the Pueblo of San Diego were established, and the project area was possibly used in conjunction with the agricultural activities of the mission until the period of mission secularization. The pastoral activities of the Mexican Period (1822 to 1846) likely included use of the areas near the project for grazing purposes. Farming also blossomed and gradually replaced cattle ranching in many of the coastal areas. A brief discussion of the cultural elements present in the project area are provided in the following subsections.

#### <u>Prehistory</u>

In general, the prehistoric record of San Diego County has been documented in many reports and studies, several of which represent the earliest scientific works concerning the recognition and interpretation of the archaeological manifestations present in this region. Geographer Malcolm Rogers initiated the recordation of sites in the area during the 1920s and 1930s, using his field notes to construct the first cultural sequences based upon artifact assemblages and stratigraphy (Rogers 1966). Subsequent scholars expanded the information gathered by Rogers and offered more academic interpretations of the prehistoric record. Moriarty (1966, 1967, 1969), Warren (1964, 1966), and True (1958, 1966) all produced seminal works that critically defined the various prehistoric cultural phenomena present in this region (Moratto 1984).

Additional studies have sought to refine these earlier works to a greater extent (Cardenas 1986; Moratto 1984; Moriarty 1966, 1967; True 1970, 1980, 1986; True and Beemer 1982; True and Pankey 1985; Waugh 1986). In sharp contrast, the current trend in San Diego prehistory has also resulted in a revisionist group that rejects the established cultural historical sequence for San Diego. This revisionist group (Warren et al. 1998) has replaced the concepts of La Jolla, San Dieguito, and all of their other manifestations with an extensive, all-encompassing, chronologically undifferentiated cultural unit that ranges from the initial occupation of southern California to around A.D. 1000 (Bull 1983, 1987; Ezell 1983, 1987; Gallegos 1987; Kyle et al. 1990; Stropes 2007). For the present study, the prehistory of the region is divided into four major periods: Early Man, Paleo Indian, Early Archaic, and Late Prehistoric.

#### Early Man Period (Prior to 8500 B.C.)

At the present time, there has been no concrete archaeological evidence to support the occupation of San Diego County prior to 10,500 YBP. Some archaeologists, such as Carter (1957, 1980) and Minshall (1976), have been proponents of Native American occupation of the region as early as 100,000 YBP. However, their evidence for such claims is sparse at best and they have

lost much support over the years as more precise dating techniques have become available for skeletal remains thought to represent early man in San Diego. In addition, many of the "artifacts" initially identified as products of early man in the region have since been rejected as natural products of geologic activity. Some of the local proposed Early Man Period sites include Texas Street, Mission Valley (San Diego River Valley), Del Mar, La Jolla, Buchanan Canyon, and Brown (Bada et al. 1974; Carter 1957, 1980; Minshall 1976, 1989; Moriarty and Minshall 1972; Reeves 1985; Reeves et al. 1986).

#### Paleo Indian Period (8500 to 6000 B.C.)

For the region, it is generally accepted that the earliest identifiable culture in the archaeological record is represented by the material remains of the Paleo Indian Period San Dieguito Complex. The San Dieguito Complex was thought to represent the remains of a group of people who occupied sites in this region between 10,500 and 8,000 YBP, and who were related to or contemporaneous with groups in the Great Basin. As of yet, no absolute dates have been forthcoming to support the great age attributed to this cultural phenomenon. The artifacts recovered from San Dieguito Complex sites duplicate the typology attributed to the Western Pluvial Lakes Tradition (Moratto 1984; Davis et al. 1969). These artifacts generally include scrapers, choppers, large bifaces, large projectile points, and few milling tools. Tools recovered from San Dieguito Complex sites, along with the general pattern of their site locations, led early researchers to believe that the people of the San Dieguito Complex were a wandering hunter/gatherer society (Moriarty 1969; Rogers 1966).

The San Dieguito Complex is the least understood of the cultures that have inhabited the San Diego County region. This is due to an overall lack of stratigraphic information and/or datable materials recovered from sites identified as belonging to the San Dieguito Complex. Currently, controversy exists among researchers regarding the relationship between the San Dieguito Complex and the subsequent cultural manifestation in the area, the La Jolla Complex. Although, firm evidence has not been recovered to indicate whether the San Dieguito Complex "evolved" into the La Jolla Complex, the people of the La Jolla Complex moved into the area and assimilated with the people of the San Dieguito Complex, or the people of the San Dieguito Complex retreated from the area due to environmental or cultural pressures.

#### Early Archaic Period (6000 B.C. to A.D. 0)

Based upon evidence suggesting climatic shifts and archaeologically observable changes in subsistence strategies, a new cultural pattern is believed to have emerged in the San Diego region circa 6000 B.C. Archaeologists believe that this Archaic Period evolved from or replaced the San Dieguito Complex culture, resulting in a pattern referred to as the Encinitas Tradition. In San Diego, the Encinitas Tradition is thought to be represented by the coastal La Jolla Complex and its inland manifestation, the Pauma Complex. The La Jolla Complex is best recognized for its pattern of shell middens, grinding tools closely associated with marine resources, and flexed burials (Shumway et al. 1961; Smith and Moriarty 1985). Increasing numbers of inland sites have been identified as dating to the Archaic Period, focusing upon terrestrial subsistence (Cardenas 1986; Smith 1996; Raven-Jennings and Smith 1999a, 1999b).

The tool typology of the La Jolla Complex displays a wide range of sophistication in the lithic manufacturing techniques used to create the tools found at their sites. Scrapers, the dominant flaked tool type, were created by either splitting cobbles or by finely flaking quarried material. Evidence suggests that after about 8,200 YBP, milling tools began to appear at La Jolla Complex sites. Inland sites of the Encinitas Tradition (Pauma Complex) exhibit a reduced quantity of marine-related food refuse and contain large quantities of milling tools and food bone. The lithic tool assemblage shifts slightly to encompass the procurement and processing of terrestrial resources, suggesting seasonal migration from the coast to the inland valleys (Smith 1996). At the present time, the transition from the Archaic Period to the Late Prehistoric Period is not well understood. Many questions remain concerning cultural transformation between periods, possibilities of ethnic replacement, and/or a possible hiatus from the western portion of the county.

#### Late Prehistoric Period (A.D. 0 to 1769)

The transition into the Late Prehistoric Period in the project area is primarily represented by a marked change in archaeological patterning known as the Yuman Tradition. This tradition is primarily represented by the Cuyamaca Complex, which is believed to be derived from the mountains of southern San Diego County. The people of the Cuyamaca Complex are considered ancestral to the ethnohistoric Kumeyaay (Diegueño). Although several archaeologists consider the local Native American tribes to be latecomers, the traditional oral stories and histories passed down by the local Native American groups speak both presently and ethnographically to tribal presence in the region since the time of creation.

The Kumeyaay Native Americans were a seasonal hunting and gathering people with cultural elements that were very distinct from the people of the La Jolla Complex. Noted variations in material culture include cremation, the use of the bow and arrow, and adaptation to use of the acorn as a main food staple (Moratto 1984). Along the coast, the Kumeyaay made use of marine resources by fishing and collecting shellfish for food. Game and seasonally available plant food resources (including acorns) were sources of nourishment for the Kumeyaay. By far, though, the most important food resource for these people was the acorn. The acorn represented a storable surplus, which in turn allowed for seasonal sedentism and its attendant expansion of social phenomena.

#### <u>History</u>

#### Exploration Period (1530 to 1769)

The historic period around San Diego Bay began with the landing of Juan Rodriguez Cabrillo and his men in 1542 (Chapman 1925). Sixty years after the Cabrillo expeditions (1602 to 1603), an expedition under Sebastian Vizcaíno made an extensive and thorough exploration of

the Pacific coast. Although the voyage did not extend beyond the northern limits of the Cabrillo track, Vizcaíno had the most lasting effect upon the nomenclature of the coast. Many of Vizcaíno's place names have survived, whereas nearly all of Cabrillo's have faded from use. Cabrillo named the first United States port where he arrived "San Miguel"; 60 years later, Vizcaíno changed the name to "San Diego" (Rolle 1969).

#### Spanish Colonial Period (1769 to 1821)

The Spanish occupation of the claimed territory of Alta California took place during the reign of King Carlos III of Spain (Engelhardt 1920). A powerful representative of the king in Mexico, Jose de Gálvez, conceived the plan to colonize Alta California and thereby secure the area for the Spanish (Rolle 1969). The effort involved both military and religious components, where the overall intent of establishing forts and missions was to gain control of the land and the native inhabitants through conversion. Actual colonization of the San Diego area began on July 16, 1769 when the first Spanish exploring party, commanded by Gaspar de Portolá (with Father Junípero Serra in charge of religious conversion of the native populations), arrived by the overland route to San Diego to secure California for the Spanish (Palou 1926). The natural attraction of the harbor at San Diego to the Spanish colonization of the region and the growth of the civilian population.

Missions were constructed from San Diego to as far north as San Francisco. The mission locations were based upon a number of important territorial, military, and religious considerations. Grants of land were made to those who applied, but many tracts reverted back to the government due to lack of use. As an extension of territorial control by the Spanish, each mission was placed so as to command as much territory and as large a population as possible. While primary access to California during the Spanish Period was by sea, the route of El Camino Real served as the land route for transportation, commercial, and military activities within the colony. This route was considered to be the most direct path between the missions (Rolle 1969; Caughey 1970). As increasing numbers of Spanish and Mexican peoples, as well as the later Americans during the Gold Rush, settled in the area, the Native American populations diminished as they were displaced or decimated by disease (Carrico and Taylor 1983).

#### Mexican Period (1821 to 1846)

On September 16, 1810, the priest Father Miguel Hidalgo y Costilla started a revolt against Spanish rule. He and his untrained Native American followers fought against the Spanish, but his revolt was unsuccessful, and Father Hidalgo was executed. After this setback, Father José Morelos led the revolutionaries, and he too failed and was executed. These two men are still symbols of Mexican liberty and patriotism. After the Mexican-born Spanish and the Catholic Church joined the revolution, Spain was finally defeated in 1821. Mexican Independence Day is celebrated on September 16 of each year, signifying the anniversary of the start of Father Hidalgo's revolt. The revolution had repercussions in the northern territories, and by 1834, all of the mission lands had been removed from the control of the Franciscan Order under the Acts of Secularization. Without proper maintenance, the missions quickly began to disintegrate, and after 1836, missionaries ceased to make regular visits inland to minister the Native Americans' needs (Engelhardt 1920). Large tracts of land continued to be granted to those who applied for them or who had gained favor with the Mexican government. Grants of land were also made to settle government debts and the Mexican government was called upon to reaffirm some older Spanish land grants shortly before the Mexican-American War of 1846 (Moyer 1969).

#### Anglo-American Period (1846 to Present)

California was invaded by United States troops during the Mexican-American War from 1846 to 1848. The acquisition of strategic Pacific ports and California land was one of the principal objectives of the war (Price 1967). At the time, the inhabitants of California were practically defenseless, and they quickly surrendered to the United States Navy in July 1847 (Bancroft 1886).

The cattle ranchers of the "counties" of southern California prospered during the cattle boom of the early 1850s. They were able to "reap windfall profit ... pay taxes and lawyer's bills ... and generally live according to custom" (Pitt 1966). The popularity of raising cattle soon declined, however, contributing to the expansion of agriculture. With the passage of the "No Fence Act," San Diego's economy shifted from stock raising to farming (Robinson 1948). The act allowed for the expansion of unfenced farms, which was crucial in an area where fencing material was practically unavailable. Five years after its passage, most of the arable lands in San Diego County had been patented as either ranchos or homesteads, and growing grain crops replaced raising cattle in many of the county's inland valleys (Blick 1976; Elliott 1883 [1965]).

By 1870, farmers had learned to dry farm and were coping with some of the peculiarities of San Diego County's climate (*San Diego Union* 1868; Van Dyke 1886). Between 1869 and 1871, the amount of cultivated acreage in the county rose from less than 5,000 to more than 20,000 acres (*San Diego Union* 1872). Of course, droughts continued to hinder the development of agriculture (Crouch 1915; *San Diego Union* 1870; Shipek 1977). Large-scale farming in San Diego County was limited by a lack of water and the small size of arable valleys. The small urban population and poor roads also restricted commercial crop growing. Meanwhile, cattle continued to be grazed in parts of inland San Diego County. In the Otay Mesa area, for example, the "No Fence Act" had little effect upon cattle farmers because ranches were spaced far apart and natural ridges kept the cattle out of nearby growing crops (Gordinier 1966).

During the first two decades of the twentieth century, the population of San Diego County continued to grow. The population of the inland part of the county declined during the 1890s, but between 1900 and 1910, it rose by about 70 percent. The pioneering efforts were over, the railroads had broken the relative isolation of southern California, and life in San Diego County became similar to other communities throughout the west. After World War I, the history of San Diego County was primarily determined by the growth of San Diego Bay. In 1919, the United States Navy decided to make the bay the home base for the Pacific Fleet (Pourade 1967), as did the

aircraft industry in the 1920s (Heiges 1976). The establishment of these industries led to the growth of the county as a whole; however, most of the civilian population growth occurred in the north county coastal areas, where the population almost tripled between 1920 and 1930. During this time period, the history of inland San Diego County was subsidiary to that of the city of San Diego, which had become a Navy center and industrial city (Heiges 1976). In inland San Diego County, agriculture became specialized, and recreational areas were established in the mountain and desert areas. Just before World War II, urbanization spread to the inland parts of the county.

# III. <u>PROJECT DESCRIPTION</u>

This archaeological review encompassed the entire 1.46-acre property (APN 310-070-29). The project is located at 11391 Sorrento Valley Road, in the Sorrento Valley area of the city of San Diego, California. The project proponent proposes to remove an existing building and parking lot within the project to clear it for redevelopment. As proposed, the new development will include a storage building with associated parking, office space, landscaping, and infrastructure (Figure 4).

# IV. STUDY METHODS

In order to determine the presence of cultural resources within the proposed project, the archaeological investigation consisted of the following tasks:

- 1) An archaeological records search compiled from records from the SCIC at SDSU was reviewed and updated by BFSA to gather any and all information regarding recorded cultural resources within a one-half mile radius or adjacent to the project.
- 2) A Sacred Lands File Search (SLF) was processed through the Native American Heritage Commission (NAHC).
- 3) The archaeological survey of the property was accomplished by conducting a structured intensive reconnaissance that followed compass-oriented survey transects. All areas of the property were studied for evidence of archaeological deposits.
- 4) This archaeological technical report was prepared to present the results of the field survey and recommendations for resource evaluations required for project approval.

# V. <u>RESULTS OF THE STUDY</u>

## **Results of the Institutional Records Searches**

The archaeological records search conducted from the SCIC at SDSU revealed that 14 resources (eight prehistoric and six historic) have been recorded within one-half mile of the project; however, none of the resources are located within the current project boundaries (Appendix B).

The eight prehistoric resources include one habitation site, three lithic scatters, one shell and lithic scatter, one shell scatter/shellfish remains, one site without a description that could not be relocated in 2006, and one isolate. The historic resources include one trash deposit, one railroad alignment, one site consisting of water conveyance features and a fence post, one transmission line, one commercial building, and one industrial building.

The records search also indicates that 65 previous archaeological investigations have been conducted within one-half mile of the project, nine of which include portions of the Torrey Pines U-Stor-It Project (Laylander 1985, 1986; CALTRANS 1985; Alter and Robbins-Wade 1992; City of San Diego 2002; Mattingly 2007; CALTRANS 2007; Dominici and Laylander 2008; Blake 2013) (Appendix B).

In addition, BFSA requested a review of the SLF by the NAHC to determine if any recorded Native American sacred sites or locations of religious or ceremonial importance are present within one mile of the project. As of the date of this report, the NAHC SLF results have not been received. All correspondence is provided in Appendix C.

#### **Background Research**

The region surrounding the project has yielded substantial cultural remains that document both historic and prehistoric occupation. For example, a few miles to the west, sites such as W-20 represent multicomponent occupation (Early Archaic La Jolla Complex and Late Prehistoric Kumeyaay) beginning approximately 8,000 YBP and contain evidence of continual occupation for thousands of years (Smith 1985). While most prehistoric activity in the general vicinity of the project was focused within areas like Carmel Valley and Los Peñasquitos Lagoon where prehistoric populations gathered food resources from the coastal sage scrub and riparian habitats, abundant marine resources were also exploited by humans along the coast less than three miles to the west for over 8,000 years. Small prehistoric camps are scattered throughout the area where foraging activities were staged.

#### Field Reconnaissance

BFSA Field Archaeologist Clarence Hoff conducted the field survey of the subject property. Correl Taylor, a Native American representative from Red Tail, was also present for the survey. The property currently consists of the Curtis Technology building, an asphalt driveway, concrete parking lot, and a sloped landscaped area along Sorrento Valley Road. The survey was limited by the existing structure, hardscape, and landscaping found within the subject property which limited visibility of the natural ground surface (Plates 1 and 2). As a result of the development of the property, only areas of exposed soil found in planter areas along the eastern boundary offered an unobstructed view of the ground. BFSA staff carefully inspected exposed ground surfaces.

A review of historic aerial photographs of the property show it was cleared for development between 1964 and 1966. The Curtis Technology building is visible on the next photograph from 1978. Again, the City has already determined that the Curtis Technology building does not meet the local designation criteria of an individually significant resource under any adopted Historical Resources Board Criteria, and no further study of the building is required.

The survey did not result in the discovery of any artifacts, cultural ecofacts, or other archaeological materials related to the prehistoric or historic land use within the project boundaries. No midden soils or cultural resources were observed.



Plate 1: Overview of the project, facing northeast.



Plate 1: Overview of the project, facing south.

#### **Evaluation**

Based upon the results of the survey, no archaeological resources have been identified on the subject property. No further archaeological investigations are necessary for the completion of this Phase I cultural resource study.

## VI. <u>RECOMMENDATIONS</u>

The City of San Diego typically requires two tasks for an archaeological study of this nature: an assessment of the potential for cultural resources on the property and a visual inspection for the presence of cultural resources. As noted previously, no evidence of any archaeological resources was identified within the property during the survey. However, ground visibility was limited as the property has been cleared and impacted by previous development which may have obscured resources. Therefore, the current status of the property appears to have affected the potential to discover any surface scatters of artifacts. Cultural materials that may have been onsite could have been masked by the prior clearing and development of the project parcel. The records search and background data does show that the prehistoric occupation of the Sorrento Valley, Carmel Valley, and the Los Penasquitos Lagoon area spanned a period of at least 8,000 years and involved a large population of people. Given the prior development within the project and the documented prehistoric occupation of the region, there remains the potential for the development to uncover previously undocumented cultural resources.

monitoring is recommended for all earthmoving activities associated with the development of the Torrey Pines U-Stor-It Project. A suggested mitigation monitoring program has been provided below.

# VII. MITIGATION MONITORING AND REPORTING PROGRAM

Prior to obtaining any building or other permits, and prior to commencement of construction, the applicant shall contract with a City of San Diego-certified archaeologist to implement a grading monitoring program to the satisfaction of the City of San Diego Development Services Department (DSD) and Mitigation Monitoring Coordination (MMC) section. This program shall include, but not be limited to the following actions:

- The City of San Diego-certified archaeologist and Native American observer shall attend the pre-grading meeting with the contractors to explain and coordinate the requirements of the monitoring program. The DSD and MMC shall approve all persons involved in the monitoring program prior to any preconstruction meetings.
- 2) The consulting archaeologist shall contract with a Native American observer to be involved with the grading monitoring program.
- An adequate number of monitors (archaeological/historical/Native American) shall be present to ensure that all earthmoving activities are observed and shall be on-site during all grading activities.
- 4) During the original cutting of previously undisturbed deposits, the archaeological monitor(s) and Native American observer shall be on-site full-time to perform inspections of the excavations. The frequency of inspections can be determined by the consulting archaeologist, and depending upon the grading process, the need for monitoring and duration of site visits can be reduced. Any changes to the monitoring plan must be communicated to the DSD and MMC.
- 5) Isolates and clearly non-significant deposits encountered during grading will be minimally documented in the field and the monitored grading can proceed.
- 6) In the event that previously unidentified potentially significant cultural resources are discovered, the archaeologist shall have the authority to divert or temporarily halt ground disturbance operation in the area of discovery to allow for evaluation of potentially significant cultural resources. The archaeologist shall contact the MMC at the time of discovery. The archaeologist, in consultation with the DSD and MMC, shall determine the significance of the discovered resources. The City of San Diego-certified archaeologist must concur with the evaluation before construction activities will be allowed to resume in the affected area. For significant cultural resources, a Research Design and Data Recovery Program to mitigate impacts shall be prepared by the consulting archaeologist and approved by the City of San Diego, then carried out using professional archaeological

methods. If any human remains are discovered, the county coroner shall be contacted. In the event that the remains are determined to be of Native American origin, the Most Likely Descendant, as identified by the NAHC, shall be contacted in order to determine proper treatment and disposition of the remains.

- 7) Before construction activities are allowed to resume in the affected area, the artifacts shall be recovered and features recorded using professional archaeological methods. The archaeological monitor(s) and Native American observer shall determine the amount of material to be recovered for an adequate artifact sample for analysis.
- 8) In the event that previously unidentified cultural resources are discovered, all cultural material collected during the grading monitoring program shall be processed and curated according to current professional repository standards. The collections and associated records shall be transferred, including title, to an appropriate curation facility within San Diego County, to be accompanied by payment of the fees necessary for permanent curation.
- 9) In the event that previously unidentified cultural resources are discovered, a report documenting the field and analysis results and interpretation of the artifacts and research data within the research context shall be completed and submitted to the satisfaction of the DSD and MMC prior to the issuance of any building permits. The report will include Department of Parks and Recreation Primary and Archaeological Site Record forms.
- 10) In the event that no cultural resources are discovered, a brief letter to that effect shall be sent to the City of San Diego by the consulting archaeologist signifying that the grading monitoring activities have been completed.
- 11) Prior to rough grading inspection sign-off, the archeological monitor shall provide evidence that the grading monitoring activities have been completed to the satisfaction of the DSD and MMC.

# VIII. <u>SOURCES CONSULTED</u>

# DATE

| National Register of Historic Places 🗵                                                                          | Month and Year: March 2022 |
|-----------------------------------------------------------------------------------------------------------------|----------------------------|
| California Register of Historical Resources 🛛                                                                   | Month and Year: March 2022 |
| City of San Diego Historical Resources Register                                                                 | Month and Year: March 2022 |
| Archaeological/Historical Site Records:<br>South Coastal Information Center                                     | Month and Year: March 2022 |
| Other Sources Consulted: NAHC Sacred Lands File Search (Confidential Appendix)<br>References Cited (Section IX) |                            |

## IX. <u>CERTIFICATION</u>

I hereby certify that the statements furnished above and in the attached exhibits present the data and information required for this archaeological report, and that the facts, statements, and information presented are true and correct to the best of my knowledge and belief, and have been compiled in accordance with CEQA criteria as defined in Section 15064.5 and City of San Diego Historical Resources Guidelines.

andrew & Gavrison

Andrew J. Garrison Project Archaeologist April 7, 2022 Date

## X <u>REFERENCES</u>

Alter, Ruth and Mary Robbins-Wade

1992 Historic Properties Inventory for the North City Water Reclamation Plant Effluent Pipeline Project (North City and East Mission Bay Pipelines) Clean Water Program for Greater San Diego, San Diego, California. AFFINIS. Unpublished report on file at the South Coastal Information Center at San Diego State University, San Diego, California.

#### Bada, Jeffrey L., Roy A. Schroeder, and George F. Carter

1974 New Evidence for the Antiquity of Man in America Deduced from Aspartic Acid Racemization. *Science* 184:791-793.

#### Bancroft, Hubert Howe

1886 History of California (Vol. II). The History Company, San Francisco.

#### Bean, Lowell John and Katherine Siva Saubel

1972 Temalpakh: Cahuilla Indian Knowledge and the Use of Plants. Malki Museum Press, Banning, California.

#### Beauchamp, R. Mitchel

1986 *A Flora of San Diego County, California*. Sweetwater River Press, National City, California.

#### Blake, Michelle

2013 Sixth Supplemental Historic Property Survey Report (HPSR): Revised Area of Potential Effects (APE) I-5 North Coast Corridor. CALTRANS. Unpublished report on file at the South Coastal Information Center at San Diego State University, San Diego, California.

#### Blick, J.D.

1976 Agriculture in San Diego County. In San Diego – An Introduction to the Area. Edited by Philip Pryde. Kendall/Hunt Publishing Company, Dubuque, Iowa.

#### Brian F. Smith and Associates

Various Dates Research Library holdings including Sanborn Maps, City Directories, Published Regional Histories, and Geologic and Paleontological References.

#### Bull, Charles S.

- 1983 Shaking the Foundations: The Evidence for San Diego Prehistory. *Cultural Resource Management Casual Papers* 1(3):15-64. Department of Anthropology, San Diego State University, San Diego, California.
- 1987 A New Proposal: Some Suggestions for San Diego Prehistory. In *San Dieguito-La Jolla: Chronology and Controversy*, edited by Dennis Gallegos, pp. 35-42. San Diego County Archaeological Society Research Paper No. 1.

#### CALTRANS

- 1985 Historic Property Survey 11-SD-5 R30.0-R34.1. Unpublished report on file at the South Coastal Information Center at San Diego State University, San Diego, California.
- 2007 Interstate 5 Corridor Project Historic Property Survey Report and Supplementals. Unpublished report on file at the South Coastal Information Center at San Diego State University, San Diego, California.

#### Cardenas, D. Sean

1986 Avocado Highlands: An Inland Late La Jolla and Pre-ceramic Yuman Site from Southern San Diego County. *Cultural Resource Management Casual Paper* 2(2). Department of Anthropology, San Diego State University.

#### Carrico, Richard L. and Clifford V.F. Taylor

1983 *Excavation of a Portion of Ystagua: A Coastal Valley Ipai Settlement.* Environmental Impact Report on file at the City of San Diego, Environmental Quality Division.

#### Carter, George F.

- 1957 Pleistocene Man at San Diego. Johns Hopkins Press, Baltimore.
- 1980 Earlier than You Think: A Personal View of Man in America. Texas A&M University Press, College Station.

#### Caughey, John W.

1970 California: A Remarkable State's Life History (Third Edition). Prentice-Hall, Englewood Cliffs, New Jersey.

#### Chapman, Charles E.

1925 A History of California: The Spanish Period. The Macmillan Company, New York.

#### City of San Diego

2002 Public Notice of a Proposed Mitigated Negative Declaration; Sorrento Valley Trunk Sewer and Pump Station 89. Unpublished report on file at the South Coastal Information Center at San Diego State University, San Diego, California.

#### Crouch, Herbert

1915 *Reminiscences, 1868-1915.* Unpublished manuscript, California Room, San Diego Public Library; and SDHS Library, Serra Museum.

#### Davis, E.L., C.W. Brott, and D.L. Weide

1969 The Western Lithic Co-Tradition. *San Diego Museum Papers* (No. 6). San Diego Museum of Man, San Diego.

#### Dominici, Deb and Don Laylander

2008 2007 Cultural Resources Treatment Plan North Coast Interstate 5 Corridor. CALTRANS. Unpublished report on file at the South Coastal Information Center at San Diego State University, San Diego, California.

#### Elliott, Wallace W.

1883 *History of San Bernardino and San Diego Counties* (1965 Edition). Riverside Museum Press, Riverside, California.

#### Engelhardt, Zephryn

1920 San Diego Mission. James M. Barry Company, San Francisco.

#### Ezell, Paul H.

- 1983 A New Look at the San Dieguito Culture. *Cultural Resource Management Casual Papers* 1(3):103-109. Department of Anthropology, San Diego State University, San Diego.
- 1987 The Harris Site An Atypical San Dieguito Site, or am I Beating a Dead Horse? In: *San Dieguito-La Jolla: Chronology and Controversy*, edited by Dennis Gallegos, pp. 15-22. San Diego County Archaeological Society Research Paper No. 1.

#### Gallegos, Dennis R.

1987 A Review and Synthesis of Environmental and Cultural Material for the Batiquitos Lagoon Region. In *San Dieguito-La Jolla: Chronology and Controversy*, Edited by D. Gallegos. San Diego County Archaeological Society Research Paper 1:23-34.

#### Gordinier, Jerry G.

1966 Problems of Settlement in the San Diego Foothills. Unpublished Master's thesis, San Diego State College, San Diego.

#### Heiges, Harvey

1976 The Economic Base of San Diego County. In San Diego—An Introduction to the Region. Edited by Philip Pryde. Kendall/Hunt Publishing Company, Dubuque, Iowa.

#### Kyle, Carolyn, Adella Schroth, and Dennis R. Gallegos

1990 *Early Period Occupation at the Kuebler Ranch Site SDI-8654 Otay Mesa, San Diego County, California.* Prepared for County of San Diego, Department of Public Works by ERCE Environmental and Energy Services Co., San Diego.

#### Laylander, Don

- 1985 Archaeological Survey Report for Proposed Widening and Ramp Construction Route I-5/Carmel Valley Road San Diego County. CALTRANS. Unpublished report on file at the South Coastal Information Center at San Diego State University, San Diego, California.
- 1986 First Supplemental Historic Property Survey 11-SD-5 P.M.R30.0-R34.5 11222-030100. CALTRANS. Unpublished report on file at the South Coastal Information Center at San Diego State University, San Diego, California.

#### Mattingly, Scott A.

2007 Archaeological and Geospatial Investigations of Fire-Altered Rock Features at Torrey Pines State Reserve, San Diego, California. Unpublished report on file at the South Coastal Information Center at San Diego State University, San Diego, California.

#### Minshall, Herbert L.

- 1976 The Broken Stones. Copley Books, San Diego.
- 1989 Buchanan Canyon: Ancient Human Presence in the Americas. Slawson Communications, San Marcos, California.

#### Moratto, Michael J.

1984 California Archaeology. Academic Press, New York.

#### Moriarty, James R., III

- 1966 Culture Phase Divisions Suggested by Topological Change Coordinated with Stratigraphically Controlled Radiocarbon Dating in San Diego. *Anthropological Journal of Canada* 4(4):20-30.
- 1967 Transitional Pre-Desert Phase in San Diego, California. *Science* 155(3762):553-336. Scripps Institution – UCSD Contribution NO. 2278.
- 1969 San Dieguito Complex: Suggested Environmental and Cultural Relationships. *Anthropological Journal of Canada* 7(3):2-18.
- 1981 Marine Geology in the Solution of Problems in a Submerged Early Prehistoric Site. In

*Underwater Archaeology: The Challenge Before Us*, edited by Gordon P. Watts, Jr., pp. 276-284. Proceedings of the Twelfth Conference on Underwater Archaeology. Fathom Eight Publication No. 2, San Marino, California.

#### Moriarty, James Robert, III and Herbert L. Minshall

1972 A New Pre-Desert Site Discovered Near Texas Street. *Anthropological Journal of Canada* 10(3):10-13.

#### Moyer, Cecil C.

1969 *Historic Ranchos of San Diego*. Edited by Richard F. Pourade. Union-Tribune Publishing Company, San Diego.

#### Palou, Fray Francisco

1926 *Historical Memoirs of New California*. Edited by Herbert Eugene Bolton (4 Volumes). University of California Press, Berkeley.

#### Pitt, Leonard

1966 *The Decline of the Californios*. University of California Press, Los Angeles.

#### Pourade, Richard F.

1967 *The Rising Tide: Southern California in the Twenties and Thirties.* Union-Tribune Publishing Company, San Diego.

#### Price, Glenn W.

1967 Origins of the War with Mexico. University of Texas Press, Austin.

#### Randolph, Howard Stelle Fitz

1955 La Jolla Year by Year. Library Association of La Jolla, California.

#### Raven-Jennings, Shelly and Brian F. Smith

- 1999a *Final Report for Site SDI-8330/W-240 'Scraper Hill,' Escondido, California.* Unpublished report on file at the South Coastal Information Center.
- 1999b Report of Excavations at CA-SDI-4608: Subsistence and Technology Transitions during the Mid-to-Late Holocene in San Diego County (Scripps Poway Parkway). Report on file at the South Coastal Information Center.

#### Reeves, Brian O.K.

1985 Early Man in the Americas: Who, When, and Why. In: Woman, Poet, Scientist: Essays in New World Anthropology Honoring Dr. Emma Louise Davis, edited by Thomas C. Blackburn, pp. 79-104. Ballena Press Anthropological Papers No. 29. Los Altos, California.

Reeves, Brian, John M.D. Pohl, and Jason W. Smith.

1986 The Mission Ridge Site and the Texas Street Question. In: New Evidence for the

Pleistocene Peopling of the Americas, edited by Alan Lyle Bryan, pp. 65-80. Center for the Study of Early Man, University of Maine, Orono.

#### Robinson, W.W.

1948 Land in California. University of California Press, Berkeley.

#### Rogers, Malcolm

1966 *Ancient Hunters of the Far West*. Edited with contributions by H.M. Worthington, E.L. Davis, and Clark W. Brott. Union Tribune Publishing Company, San Diego.

#### Rolle, Andrew F.

1969 California: A History (Second Edition). Thomas Y. Crowell Company, New York.

#### San Diego Union

1868 San Diego history. 6 February. San Diego, California.

- 1870 San Diego history. 10 November. San Diego, California.
- 1872 San Diego history. 2 January. San Diego, California.

#### Shipek, Florence

1977 A Strategy for Change: The Luiseño of Southern California. Unpublished Doctoral dissertation on file at the University of Hawaii.

#### Shumway, George, Carl L. Hubbs, and James R. Moriarty

1961 Scripps Estate Site, San Diego, California: A La Jollan Site Dated 5,460-7,370 Years Before the Present. *Annals of the New York Academy of Sciences* 93(3).

#### Smith, Brian F.

1996 *The Results of a Cultural Resource Study at the 4S Ranch.* Report on file at the South Coastal Information Center, San Diego State University, San Diego.

#### Smith, Brian F. and James R. Moriarty

- 1983 An Archaeological Evaluation of a Drainage Channel Project at the South Sorrento Business Park. Environmental Impact Report on file at the City of San Diego.
- 1985 The Archaeological Excavations at Site W-20, Sierra Del Mar. Report on file at the South Coast Information Center.

#### Smith, Brian F. and Larry J. Pierson

1996 An Archaeological Survey and Evaluation of Cultural Resources for the Coast Boulevard Park Improvement Project. Brian F. Smith and Associates. Submitted to Kawasaki, Theilacker, Veno and Associates. Unpublished report on file at the South Coastal Information Center at San Diego State University, San Diego, California.

#### Stropes, Tracy A.

2007 Nodule Industries of North Coastal San Diego: Understanding Change and Stasis in 10,000 Years of Lithic Technology. Submitted to San Diego State University. Thesis/Dissertation on file at South Coast Information Center at SDSU.

#### True, Delbert L.

- 1958 An Early Complex in San Diego County, California. *American Antiquity* 23(3).
- 1966 Archaeological Differentiation of the Shoshonean and Yuman Speaking Groups in Southern California. Unpublished doctoral dissertation, University of California at Los Angeles.
- 1970 Investigations of a Late Prehistoric Complex in Cuyamaca Rancho State Park, San Diego County, California. Archaeological Survey Monograph. University of California, Los Angeles.
- 1980 The Pauma Complex in Northern San Diego County: 1978. Journal of New World Archaeology 3(4):1-39.
- 1986 Molpa, a Late Prehistoric Site in Northern San Diego County: The San Luis Rey Complex, 1983. In: Symposium: A New Look at Some Old Sites, edited by Gary S. Breschini and Trudy Haversat, pp. 29-36. Coyote Press, Salinas.

#### True, D.L. and Eleanor Beemer

1982 Two Milling Stone Inventories from Northern San Diego County, California. *Journal* of California and Great Basin Anthropology 4:233-261.

#### True, D.L. and R. Pankey

1985 Radiocarbon Dates for the Pauma Complex Component at the Pankey Site, Northern San Diego County, California. Journal of California and Great Basin Anthropology 7:240-244.

#### Van Dyke, Theodore

1886 Southern California. Fords, Howard, and Hulbert.

#### Warren, Claude N.

- 1964 *Cultural Change and Continuity on the San Diego Coast.* Dissertation on file at the University of California, Los Angeles.
- 1966 The San Dieguito Type Site: Malcolm J. Roger's 1938 Excavation on the San Dieguito River. *San Diego Museum Papers* (6).

#### Warren, Claude L., Gretchen Siegler, and Frank Dittmer

1998 Paleoindian and Early Archaic Periods, In Prehistoric and Historic Archaeology of Metropolitan San Diego: A Historical Properties Background Study (draft). Prepared for and on file, ASM Affiliates, Inc., San Diego, California.

### Waugh, Georgie

1986 Intensification and Land-use: Archaeological Indication of Transition and Transformation in a Late Prehistoric Complex in Southern California. Unpublished Ph.D. dissertation, Department of Anthropology, University of California, Davis.

# APPENDIX A

**Resumes of Key Personnel** 

# Brian F. Smith, MA

Owner, Principal Investigator Brian F. Smith and Associates, Inc. 14010 Poway Road • Suite A • Phone: (858) 679-8218 • Fax: (858) 679-9896 • E-Mail: bsmith@bfsa-ca.com



Education

| Master of Arts, History, University of San Diego, California                     | 1982 |
|----------------------------------------------------------------------------------|------|
| Bachelor of Arts, History, and Anthropology, University of San Diego, California | 1975 |
| Professional Memberships                                                         |      |
| Society for California Archaeology                                               |      |

Experience

#### Principal Investigator Brian F. Smith and Associates, Inc.

#### 1977–Present Poway, California

Brian F. Smith is the owner and principal historical and archaeological consultant for Brian F. Smith and Associates. Over the past 32 years, he has conducted over 2,500 cultural resource studies in California, Arizona, Nevada, Montana, and Texas. These studies include every possible aspect of archaeology from literature searches and large-scale surveys to intensive data recovery excavations. Reports prepared by Mr. Smith have been submitted to all facets of local, state, and federal review agencies, including the US Army Corps of Engineers, the Bureau of Land Management, the Bureau of Reclamation, the Department of Defense, and the Department of Homeland Security. In addition, Mr. Smith has conducted studies for utility companies (Sempra Energy) and state highway departments (CalTrans).

# Professional Accomplishments

These selected major professional accomplishments represent research efforts that have added significantly to the body of knowledge concerning the prehistoric life ways of cultures once present in the Southern California area and historic settlement since the late 18th century. Mr. Smith has been principal investigator on the following select projects, except where noted.

Downtown San Diego Mitigation and Monitoring Reporting Programs: Large numbers of downtown San Diego mitigation and monitoring projects, some of which included Broadway Block (2019), 915 Grape Street (2019), 1919 Pacific Highway (2018), Moxy Hotel (2018), Makers Quarter Block D (2017), Ballpark Village (2017), 460 16<sup>th</sup> Street (2017), Kettner and Ash (2017), Bayside Fire Station (2017), Pinnacle on the Park (2017), IDEA1 (2016), Blue Sky San Diego (2016), Pacific Gate (2016), Pendry Hotel (2015), Cisterra Sempra Office Tower (2014), 15<sup>th</sup> and Island (2014), Park and G (2014), Comm 22 (2014), 7<sup>th</sup> and F Street Parking (2013), Ariel Suites (2013), 13<sup>th</sup> and Marker (2012), Strata (2008), Hotel Indigo (2008), Lofts at 707 10<sup>th</sup> Avenue Project (2007), Breeza (2007), Bayside at the Embarcadero (2007), Aria (2007), Icon (2007), Vantage Pointe (2007), Aperture (2007), Sapphire Tower (2007), Lofts at 655 Sixth Avenue (2007), Metrowork (2007), The Legend (2006), The Mark (2006), Smart Corner (2006), Lofts at 677 7<sup>th</sup> Avenue (2005), Aloft on Cortez Hill (2005), Front and Beech Apartments (2003), Bella Via Condominiums (2003), Acqua Vista Residential Tower (2003), Northblock Lofts (2003), Westin Park Place Hotel (2001), Parkloft

Apartment Complex (2001), Renaissance Park (2001), and Laurel Bay Apartments (2001).

<u>1900 and 1912 Spindrift Drive</u>: An extensive data recovery and mitigation monitoring program at the Spindrift Site, an important prehistoric archaeological habitation site stretching across the La Jolla area. The project resulted in the discovery of over 20,000 artifacts and nearly 100,000 grams of bulk faunal remains and marine shell, indicating a substantial occupation area (2013-2014).

<u>San Diego Airport Development Project</u>: An extensive historic assessment of multiple buildings at the San Diego International Airport and included the preparation of Historic American Buildings Survey documentation to preserve significant elements of the airport prior to demolition (2017-2018).

<u>Citracado Parkway Extension</u>: A still-ongoing project in the city of Escondido to mitigate impacts to an important archaeological occupation site. Various archaeological studies have been conducted by BFSA resulting in the identification of a significant cultural deposit within the project area.

<u>Westin Hotel and Timeshare (Grand Pacific Resorts)</u>: Data recovery and mitigation monitoring program in the city of Carlsbad consisted of the excavation of 176 one-square-meter archaeological data recovery units which produced thousands of prehistoric artifacts and ecofacts, and resulted in the preservation of a significant prehistoric habitation site. The artifacts recovered from the site presented important new data about the prehistory of the region and Native American occupation in the area (2017).

<u>The Everly Subdivision Project</u>: Data recovery and mitigation monitoring program in the city of El Cajon resulted in the identification of a significant prehistoric occupation site from both the Late Prehistoric and Archaic Periods, as well as producing historic artifacts that correspond to the use of the property since 1886. The project produced an unprecedented quantity of artifacts in comparison to the area encompassed by the site, but lacked characteristics that typically reflect intense occupation, indicating that the site was used intensively for food processing (2014-2015).

<u>Ballpark Village</u>: A mitigation and monitoring program within three city blocks in the East Village area of San Diego resulting in the discovery of a significant historic deposit. Nearly 5,000 historic artifacts and over 500,000 grams of bulk historic building fragments, food waste, and other materials representing an occupation period between 1880 and 1917 were recovered (2015-2017).

<u>Archaeology at the Padres Ballpark</u>: Involved the analysis of historic resources within a seven-block area of the "East Village" area of San Diego, where occupation spanned a period from the 1870s to the 1940s. Over a period of two years, BFSA recovered over 200,000 artifacts and hundreds of pounds of metal, construction debris, unidentified broken glass, and wood. Collectively, the Ballpark Project and the other downtown mitigation and monitoring projects represent the largest historical archaeological program anywhere in the country in the past decade (2000-2007).

<u>4S Ranch Archaeological and Historical Cultural Resources Study</u>: Data recovery program consisted of the excavation of over 2,000 square meters of archaeological deposits that produced over one million artifacts, containing primarily prehistoric materials. The archaeological program at 4S Ranch is the largest archaeological study ever undertaken in the San Diego County area and has produced data that has exceeded expectations regarding the resolution of long-standing research questions and regional prehistoric settlement patterns.

<u>Charles H. Brown Site</u>: Attracted international attention to the discovery of evidence of the antiquity of man in North America. Site located in Mission Valley, in the city of San Diego.

<u>Del Mar Man Site</u>: Study of the now famous Early Man Site in Del Mar, California, for the San Diego Science Foundation and the San Diego Museum of Man, under the direction of Dr. Spencer Rogers and Dr. James R. Moriarty.

<u>Old Town State Park Projects</u>: Consulting Historical Archaeologist. Projects completed in the Old Town State Park involved development of individual lots for commercial enterprises. The projects completed in Old Town include Archaeological and Historical Site Assessment for the Great Wall Cafe (1992), Archaeological Study for the Old Town Commercial Project (1991), and Cultural Resources Site Survey at the Old San Diego Inn (1988).

<u>Site W-20, Del Mar, California</u>: A two-year-long investigation of a major prehistoric site in the Del Mar area of the city of San Diego. This research effort documented the earliest practice of religious/ceremonial activities in San Diego County (circa 6,000 years ago), facilitated the projection of major non-material aspects of the La Jolla Complex, and revealed the pattern of civilization at this site over a continuous period of 5,000 years. The report for the investigation included over 600 pages, with nearly 500,000 words of text, illustrations, maps, and photographs documenting this major study.

<u>City of San Diego Reclaimed Water Distribution System</u>: A cultural resource study of nearly 400 miles of pipeline in the city and county of San Diego.

<u>Master Environmental Assessment Project, City of Poway</u>: Conducted for the City of Poway to produce a complete inventory of all recorded historic and prehistoric properties within the city. The information was used in conjunction with the City's General Plan Update to produce a map matrix of the city showing areas of high, moderate, and low potential for the presence of cultural resources. The effort also included the development of the City's Cultural Resource Guidelines, which were adopted as City policy.

<u>Draft of the City of Carlsbad Historical and Archaeological Guidelines</u>: Contracted by the City of Carlsbad to produce the draft of the City's historical and archaeological guidelines for use by the Planning Department of the City.

<u>The Mid-Bayfront Project for the City of Chula Vista</u>: Involved a large expanse of undeveloped agricultural land situated between the railroad and San Diego Bay in the northwestern portion of the city. The study included the analysis of some potentially historic features and numerous prehistoric

<u>Cultural Resources Survey and Test of Sites Within the Proposed Development of the Audie Murphy</u> <u>Ranch, Riverside County, California</u>: Project manager/director of the investigation of 1,113.4 acres and 43 sites, both prehistoric and historic—included project coordination; direction of field crews; evaluation of sites for significance based on County of Riverside and CEQA guidelines; assessment of cupule, pictograph, and rock shelter sites, co-authoring of cultural resources project report. February- September 2002.

<u>Cultural Resources Evaluation of Sites Within the Proposed Development of the Otay Ranch Village 13</u> <u>Project, San Diego County, California</u>: Project manager/director of the investigation of 1,947 acres and 76 sites, both prehistoric and historic—included project coordination and budgeting; direction of field crews; assessment of sites for significance based on County of San Diego and CEQA guidelines; coauthoring of cultural resources project report. May-November 2002.

<u>Cultural Resources Survey for the Remote Video Surveillance Project, El Centro Sector, Imperial County:</u> Project manager/director for a survey of 29 individual sites near the U.S./Mexico Border for proposed video surveillance camera locations associated with the San Diego Border barrier Project—project coordination and budgeting; direction of field crews; site identification and recordation; assessment of potential impacts to cultural resources; meeting and coordinating with U.S. Army Corps of Engineers, U.S. Border Patrol, and other government agencies involved; co-authoring of cultural resources project report. January, February, and July 2002.

<u>Cultural Resources Survey and Test of Sites Within the Proposed Development of the Menifee West GPA,</u> <u>Riverside County, California</u>: Project manager/director of the investigation of nine sites, both prehistoric and historic—included project coordination and budgeting; direction of field crews; assessment of sites for significance based on County of Riverside and CEQA guidelines; historic research; co-authoring of cultural resources project report. January-March 2002.

<u>Cultural Resources Survey and Test of Sites Within the Proposed French Valley Specific Plan/EIR, Riverside</u> <u>County, California</u>: Project manager/director of the investigation of two prehistoric and three historic sites—included project coordination and budgeting; survey of project area; Native American consultation; direction of field crews; assessment of sites for significance based on CEQA guidelines; cultural resources project report in prep. July-August 2000.

<u>Cultural Resources Survey and Test of Sites Within the Proposed Development of the Menifee Ranch,</u> <u>Riverside County, California</u>: Project manager/director of the investigation of one prehistoric and five historic sites—included project coordination and budgeting; direction of field crews; feature recordation; historic structure assessments; assessment of sites for significance based on CEQA guidelines; historic research; co-authoring of cultural resources project report. February-June 2000.

Salvage Mitigation of a Portion of the San Diego Presidio Identified During Water Pipe Construction for the City of San Diego, California: Project archaeologist/director—included direction of field crews; development and completion of data recovery program; management of artifact collections cataloging and curation; data synthesis and authoring of cultural resources project report in prep. April 2000.

Enhanced Cultural Resource Survey and Evaluation for the Tyrian 3 Project, La Jolla, California: Project manager/director of the investigation of a single-dwelling parcel—included project coordination; assessment of parcel for potentially buried cultural deposits; authoring of cultural resources project report. April 2000.

Enhanced Cultural Resource Survey and Evaluation for the Lamont 5 Project, Pacific Beach, California: Project manager/director of the investigation of a single-dwelling parcel—included project coordination; assessment of parcel for potentially buried cultural deposits; authoring of cultural resources project report. April 2000.

Enhanced Cultural Resource Survey and Evaluation for the Reiss Residence Project, La Jolla, California: Project manager/director of the investigation of a single-dwelling parcel—included project coordination; assessment of parcel for potentially buried cultural deposits; authoring of cultural resources project report. March-April 2000.

Salvage Mitigation of a Portion of Site SDM-W-95 (CA-SDI-211) for the Poinsettia Shores Santalina Development Project and Caltrans, Carlsbad, California: Project archaeologist/ director—included direction of field crews; development and completion of data recovery program; management of artifact collections cataloging and curation; data synthesis and authoring of cultural resources project report in prep. December 1999-January 2000.

Survey and Testing of Two Prehistoric Cultural Resources for the Airway Truck Parking Project, Otay Mesa, <u>California</u>: Project archaeologist/director—included direction of field crews; development and completion of testing recovery program; assessment of site for significance based on CEQA guidelines; authoring of cultural resources project report, in prep. December 1999-January 2000.

<u>Cultural Resources Phase I and II Investigations for the Tin Can Hill Segment of the Immigration and Naturalization Services Triple Fence Project Along the International Border, San Diego County, California:</u> Project manager/director for a survey and testing of a prehistoric quarry site along the border—NRHP eligibility assessment; project coordination and budgeting; direction of field crews; feature recordation; meeting and coordinating with U.S. Army Corps of Engineers; co-authoring of cultural resources project report. December 1999-January 2000. <u>Mitigation of a Prehistoric Cultural Resource for the Westview High School Project for the City of San</u> <u>Diego, California</u>: Project archaeologist/ director—included direction of field crews; development and completion of data recovery program including collection of material for specialized faunal and botanical analyses; assessment of sites for significance based on CEQA guidelines; management of artifact collections cataloging and curation; data synthesis; co-authoring of cultural resources project report, in prep. October 1999-January 2000.

<u>Mitigation of a Prehistoric Cultural Resource for the Otay Ranch SPA-One West Project for the City of</u> <u>Chula Vista, California</u>: Project archaeologist/director—included direction of field crews; development of data recovery program; management of artifact collections cataloging and curation; assessment of site for significance based on CEQA guidelines; data synthesis; authoring of cultural resources project report, in prep. September 1999-January 2000.

<u>Monitoring of Grading for the Herschel Place Project, La Jolla, California</u>: Project archaeologist/ monitor included monitoring of grading activities associated with the development of a single- dwelling parcel. September 1999.

Survey and Testing of a Historic Resource for the Osterkamp Development Project, Valley Center, <u>California</u>: Project archaeologist/ director—included direction of field crews; development and completion of data recovery program; budget development; assessment of site for significance based on CEQA guidelines; management of artifact collections cataloging and curation; data synthesis; authoring of cultural resources project report. July-August 1999.

Survey and Testing of a Prehistoric Cultural Resource for the Proposed College Boulevard Alignment Project, Carlsbad, California: Project manager/director —included direction of field crews; development and completion of testing recovery program; assessment of site for significance based on CEQA guidelines; management of artifact collections cataloging and curation; data synthesis; authoring of cultural resources project report, in prep. July-August 1999.

Survey and Evaluation of Cultural Resources for the Palomar Christian Conference Center Project, Palomar Mountain, California: Project archaeologist—included direction of field crews; assessment of sites for significance based on CEQA guidelines; management of artifact collections cataloging and curation; data synthesis; authoring of cultural resources project report. July-August 1999.

Survey and Evaluation of Cultural Resources at the Village 2 High School Site, Otay Ranch, City of Chula <u>Vista</u>, <u>California</u>: Project manager/director —management of artifact collections cataloging and curation; assessment of site for significance based on CEQA guidelines; data synthesis; authoring of cultural resources project report. July 1999.

<u>Cultural Resources Phase I, II, and III Investigations for the Immigration and Naturalization Services Triple</u> <u>Fence Project Along the International Border, San Diego County, California</u>: Project manager/director for the survey, testing, and mitigation of sites along border—supervision of multiple field crews, NRHP eligibility assessments, Native American consultation, contribution to Environmental Assessment document, lithic and marine shell analysis, authoring of cultural resources project report. August 1997- January 2000.

<u>Phase I, II, and II Investigations for the Scripps Poway Parkway East Project, Poway California</u>: Project archaeologist/project director—included recordation and assessment of multicomponent prehistoric and historic sites; direction of Phase II and III investigations; direction of laboratory analyses including prehistoric and historic collections; curation of collections; data synthesis; coauthorship of final cultural resources report. February 1994; March-September 1994; September-December 1995.

# Andrew J. Garríson, MA, RPA

Project Archaeologist

Brian F. Smith and Associates, Inc. 14010 Poway Road • Suite A • Phone: (858) 679-8218 • Fax: (858) 679-9896 • E-Mail: agarrison@bfsa-ca.com



Education

| Master of Arts, Public History, University of California, Riverside    | 2009 |
|------------------------------------------------------------------------|------|
| Bachelor of Science, Anthropology, University of California, Riverside | 2005 |
| Bachelor of Arts, History, University of California, Riverside         | 2005 |

# Professional Memberships

Register of Professional Archaeologists Society for California Archaeology Society for American Archaeology California Council for the Promotion of History

## Experience

#### Project Archaeologist Brian F. Smith and Associates, Inc.

Project management of all phases of archaeological investigations for local, state, and federal agencies including National Register of Historic Places (NRHP) and California Environmental Quality Act (CEQA) level projects interacting with clients, sub-consultants, and lead agencies. Supervise and perform fieldwork including archaeological survey, monitoring, site testing, comprehensive site records checks, and historic building assessments. Perform and oversee technological analysis of prehistoric lithic assemblages. Author or co-author cultural resource management reports submitted to private clients and lead agencies.

#### Senior Archaeologist and GIS Specialist Scientific Resource Surveys, Inc.

Served as Project Archaeologist or Principal Investigator on multiple projects, including archaeological monitoring, cultural resource surveys, test excavations, and historic building assessments. Directed projects from start to finish, including budget and personnel hours proposals, field and laboratory direction, report writing, technical editing, Native American consultation, and final report submittal. Oversaw all GIS projects including data collection, spatial analysis, and map creation.

#### Preservation Researcher City of Riverside Modernism Survey

Completed DPR Primary, District, and Building, Structure and Object Forms for five sites for a grantfunded project to survey designated modern architectural resources within the City of Riverside.

Pacific Coast Archaeological Society

Society of Primitive Technology

California Preservation Foundation

Lithic Studies Society

#### June 2017–Present Poway, California

#### 2009–2017 Orange, California

#### 2009 Riverside, California

#### Information Officer Eastern Information Center (EIC), University of California, Riverside

2005, 2008–2009 Riverside, California

Processed and catalogued restricted and unrestricted archaeological and historical site record forms. Conducted research projects and records searches for government agencies and private cultural resource firms.

## Reports/Papers

- 2019 A Class III Archaeological Study for the Tuscany Valley (TM 33725) Project National Historic Preservation Act Section 106 Compliance, Lake Elsinore, Riverside County, California. Contributing author. Brian F. Smith and Associates, Inc.
- 2019 A Phase I and II Cultural Resources Assessment for the Jack Rabbit Trail Logistics Center Project, City of Beaumont, Riverside County, California. Brian F. Smith and Associates, Inc.
- 2019 A Phase I Cultural Resources Assessment for the 10575 Foothill Boulevard Project, Rancho Cucamonga, California. Brian F. Smith and Associates, Inc.
- 2019 Cultural Resources Study for the County Road and East End Avenue Project, City of Chino, San Bernardino County, California. Brian F. Smith and Associates, Inc.
- 2019 Phase II Cultural Resource Study for the McElwain Project, City of Murrieta, California. Contributing author. Brian F. Smith and Associates, Inc.
- 2019 A Section 106 (NHPA) Historic Resources Study for the McElwain Project, City of Murrieta, Riverside County, California. Brian F. Smith and Associates, Inc.
- 2018 Cultural Resource Monitoring Report for the Sewer Group 818 Project, City of San Diego. Brian F. Smith and Associates, Inc.
- 2018 Phase I Cultural Resource Survey for the Stone Residence Project, 1525 Buckingham Drive, La Jolla, California 92037. Brian F. Smith and Associates, Inc.
- 2018 A Phase I Cultural Resources Assessment for the Seaton Commerce Center Project, Riverside County, California. Brian F. Smith and Associates, Inc.
- 2017 A Phase I Cultural Resources Assessment for the Marbella Villa Project, City of Desert Hot Springs, Riverside County, California. Brian F. Smith and Associates, Inc.
- 2017 Phase I Cultural Resources Survey for TTM 37109, City of Jurupa Valley, County of Riverside. Brian F. Smith and Associates, Inc.
- 2017 A Phase I Cultural Resources Assessment for the Winchester Dollar General Store Project, Riverside County, California. Brian F. Smith and Associates, Inc.
- 2016 John Wayne Airport Jet Fuel Pipeline and Tank Farm Archaeological Monitoring Plan. Scientific Resource Surveys, Inc. On file at the County of Orange, California.
- 2016 Historic Resource Assessment for 220 South Batavia Street, Orange, CA 92868 Assessor's Parcel Number 041-064-4. Scientific Resource Surveys, Inc. Submitted to the City of Orange as part of

Mills Act application.

- 2015 Historic Resource Report: 807-813 Harvard Boulevard, Los Angeles. Scientific Resource Surveys, Inc. On file at the South Central Coastal Information Center, California State University, Fullerton.
- 2015 Exploring a Traditional Rock Cairn: Test Excavation at CA-SDI-13/RBLI-26: The Rincon Indian Reservation, San Diego County, California. Scientific Resource Surveys, Inc.
- 2014 Archaeological Monitoring Results: The New Los Angeles Federal Courthouse. Scientific Resource Surveys, Inc. On file at the South Central Coastal Information Center, California State University, Fullerton.
- 2012 Bolsa Chica Archaeological Project Volume 7, Technological Analysis of Stone Tools, Lithic Technology at Bolsa Chica: Reduction Maintenance and Experimentation. Scientific Resource Surveys, Inc.

#### Presentations

- 2017 "Repair and Replace: Lithic Production Behavior as Indicated by the Debitage Assemblage from CA-MRP-283 the Hackney Site." Presented at the Society for California Archaeology Annual Meeting, Fish Camp, California.
- 2016 "Bones, Stones, and Shell at Bolsa Chica: A Ceremonial Relationship?" Presented at the Society for California Archaeology Annual Meeting, Ontario, California.
- 2016 "Markers of Time: Exploring Transitions in the Bolsa Chica Assemblage." Presented at the Society for California Archaeology Annual Meeting, Ontario, California.
- 2016 "Dating Duress: Understanding Prehistoric Climate Change at Bolsa Chica." Presented at the Society for California Archaeology Annual Meeting, Ontario, California.
- 2014 "New Discoveries from an Old Collection: Comparing Recently Identified OGR Beads to Those Previously Analyzed from the Encino Village Site." Presented at the Society for California Archaeology Annual Meeting, Visalia, California.
- 2012 Bolsa Chica Archaeology: Part Seven: Culture and Chronology. Lithic demonstration of experimental manufacturing techniques at the April meeting of The Pacific Coast Archaeological Society, Irvine, California.

# APPENDIX B

Archaeological Records Search Results

(Deleted for Public Review; Bound Separately)

# APPENDIX C

NAHC Sacred Lands File Search Results

(Deleted for Public Review; Bound Separately)