

PHASE I ENVIRONMENTAL SITE ASSESSMENT ASTM 1527-13

Site Information:

McKissick Street Property APNs: 149-061-026 & 149-061-033 Pleasant Hill, CA 94523

Prepared for:

Mr. Kenneth Wu Providence Development Corporation

Prepared by:

Chico Environmental Science & Planning 333 Main Street, Suite 260 Chico, CA 95928 (530) 899-2900

Prepared: October 16, 2017

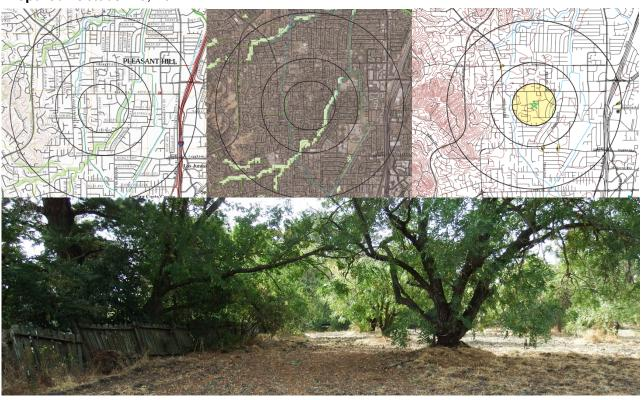


TABLE OF CONTENTS

TABLE OF CONTENTS	
1.0 INTRODUCTION	2
2.0 PURPOSE AND SCOPE OF SERVICES	2
3.0 SITE OVERVIEW	3
3.1 SITE LOCATION AND PHYSIOGRAPHY	
3.2 GEOLOGIC AND HYDROGEOLOGIC SETTII	NG 3
4.0 SITE HISTORY AND REGULATORY FILES	4
4.1 HISTORICAL AERIAL PHOTOGRAPHS	4
4.2 CURRENT AND HISTORICAL TOPOGRAPH	IC MAPS 5
4.3 SANBORN FIRE INSURANCE MAPS	5
4.4 REGULATORY AGENCY FILES	
4.4.1 ENVIRONMENTAL DATA RESOURCES RE	EPORT 5
4.4.2 CONTRA COSTA COUNTY HEALTH SERV	ICES DEPARTMENT RECORDS 12
5.0 SITE RECONNAISSANCE	12
5.1 OCTOBER 10, 2017 SITE RECONNAISSANC	DE 12
5.2 NEIGHBORING PROPERTIES	12
5.3 PERSONAL INTERVIEWS	
6.0 CONCLUSIONS	
7.0 LIMITATIONS	14
8.0 QUALIFICATIONS AND SIGNATURE	15
9.0 REFERENCES	

FIGURES

FIGURE 1 - SITE LOCATION MAP (TOPOGRAPHIC)

FIGURE 2 - SITE LOCATION MAP (AERIAL)

FIGURE 3 - SITE VICINITY MAP

APPENDICES

APPENDIX A - HISTORICAL AERIAL PHOTOS

APPENDIX B - TOPOGRAPHIC MAPS

APPENDIX C - SANBORN FIRE INSURANCE MAPS

APPENDIX D - ENVIRONMENTAL DATA RESOURCES RADIUS REPORT

APPENDIX E - SITE PHOTOGRAPHS

APPENDIX F - DUE DILIGENCE QUESTIONNAIRE

APPENDIX G - QUALIFICATIONS



1.0 INTRODUCTION

This report summarizes the findings of a Phase I Environmental Site Assessment (ESA) conducted by Chico Environmental Science and Planning for a property located on McKissick Street in Pleasant Hill, California. The property consists of approximately 1.174 acres, designated by Assessor's Parcel Numbers (APNs): 149-061-026 & 149-061-033.

The purpose of this ESA is to review past and present land use practices, site operations and conditions, and nearby off-site land uses to evaluate the potential for soil and/or groundwater contamination of the site. This ESA was conducted at the request of Mr. Kenneth Wu on October 3, 2017. The scope of services conducted for this ESA correspond to the American Society of Testing and Materials (ASTM) guidance presented in the ASTM Standard E 1527-13.

2.0 PURPOSE AND SCOPE OF SERVICES

This Phase I ESA was requested as part of the environmental due diligence necessary for the acquisition of property interests. The assessment includes a site reconnaissance, review of readily available regulatory information, and a review of land-use history in order to evaluate environmental conditions at the site, which may have been negatively impacted by the use, storage, and/or disposal of hazardous substances.

This ESA was conducted in general conformance with ASTM Standards Designation E1527-13, and includes the following tasks:

- Review of pertinent, available documents and maps describing local geologic and hydrogeologic conditions;
- Review of readily available historical aerial photographs of the site and surrounding area. These
 photographs were reviewed for evidence of previous site activities and development which would
 suggest the potential presence of hazardous substances at the site;
- Review and interpretation of archival U.S. Geologic Survey (USGS) topographic maps of the Pleasant Hill area, for information regarding historical land use potentially involving the manufacture, generation, use, storage, and/or disposal of hazardous substances at the site and adjacent properties;
- Interviews of the property owner and other informed parties to assess the current and past land uses at the site:
- A reconnaissance of accessible portions of the site to assess evidence of current and/or past use
 or storage of toxic or hazardous materials; onsite ponds, landfills, drywells, waste streams or
 other disposal units; visible soil contamination, above-ground or underground storage tanks;
 electrical transformers containing polychlorinated biphenyls (PCBs); and drums, barrels and
 other storage containers;
- A visual review of adjacent properties to assess their potential to adversely impact the site;



- Review of the database list search conducted by Environmental Data Resources, Inc. of federal and state known or potential hazardous waste sites or landfills, and sites currently under investigation for environmental violations;
- Inquiries to the Contra Costa County Health Services Department for information regarding environmental permits, environmental violations or incidents, and/or the status of enforcement actions at the site or adjacent properties;
- Investigation of potential contamination from offsite migration of hazardous solids, liquids and vapors that could lead to a historical recognized environmental condition (HREC), controlled recognized environmental condition (CREC) or active recognized environmental condition (REC) in connection with the property; and
- Preparation of this report to present our findings and conclusions.

3.0 SITE OVERVIEW

This section presents a general description of the site and a summary of documents reviewed by Chico Environmental Science & Planning that describe the site location. Chico Environmental also conducted a reconnaissance of the site and surrounding area on October 10, 2017. Observations made during the site reconnaissance are discussed in detail in **Section 5.1**.

3.1 SITE LOCATION AND PHYSIOGRAPHY

The site is situated south of McKissick Street between Hubbard Avenue and Oakvue Road in southwest Pleasant Hill, Contra Costa County, California (Figure 1, Figure 2). The investigated property consists of approximately 1.174 acres, designated by Assessor's Parcel Numbers (APNs) 149-061-026 and 149-061-033 (Figure 3). The site is currently vacant and consists of a non-producing walnut orchard in a single-family residential neighborhood. The site is located within the city limits of Pleasant Hill in an undesignated section of Township 1N and Range 2W. The topography of the site is relatively flat, with a gentle downward slope to the southeast, and an elevation of ranging from approximately 79 feet above mean sea level (msl) in the southeast to 92 feet above msl in the northwest. Topographic map coverage of the site area is provided by the current United States Geological Survey (USGS) 7.5-minute series topographic map (2015 Walnut Creek Quadrangle).

3.2 GEOLOGIC AND HYDROGEOLOGIC SETTING

The Site is situated between the Pacific Ocean and Great Valley in the geologically complex-Coast Range Province. The Coast Range province consists of northwest-trending mountains and ridge valleys composed primarily of shale, siltstone, sandstone, clay stone, and conglomerate folded and faulted into steep slopes. These thick marine sedimentary sequences dip to the east beneath alluvium deposits of the Great Valley. The Coast Ranges are underlain by the Franciscan Formation, which consists of an assemblage of sedimentary, volcanic and metamorphic rocks that formed when the Pacific crustal plate descended beneath the North American plate during the Jurassic and Cretaceous Age (between 65 and 200 million years ago). These crumpled sea floor sediments form the bulk of the Coast Ranges, and rocks of the Franciscan Formation are exposed widely over much of the San Francisco Bay Area (Graymer, Jones, Brabb, 1994). The Subject Site is situated south of



the San Francisco Bay, which was formed as a result of east-west expansion of San Andreas and Hayward fault systems. The general vicinity contains several active large- and small-scale fault systems, including the San Andreas, Calaveras, Hayward, Concord-Green, Greenville-Marsh Creek and Mt. Diablo Thrust fault systems.

Site soils primarily consist of Tierra Loam with 2 to 9 percent slopes. These soils are described as moderately well-drained fluvial terrace landform sediments made of alluvium derived from sedimentary rocks. The depth to restrictive features is generally more than 80 inches and they have a moderately low capacity of the most limited later to transmit water (hydrologic rating D) (NRCS 2017).

4.0 SITE HISTORY AND REGULATORY FILES

This section discusses data obtained from aerial photographs, and historical topographic maps, Sanborn Fire Insurance Maps and information obtained from federal, state and county database files.

4.1 HISTORICAL AERIAL PHOTOGRAPHS

Historical aerial photographs of the site vicinity for the years 1936, 1946, 1949, 1950, 1958, 1968, 1974, 1982, 1993, 1998, 2005, 2006, 2009, 2010 and 2012 were provided by Environmental Data Resources, Inc. These photographs were reviewed and interpreted for indications of past site and adjacent land uses that may have involved the manufacture, generation, use, storage, and/or disposal of hazardous materials. Referenced aerial photographs are included in **Appendix A** of this report.

- 1936 Boyd Road & Oakvue Road are visible north and west of the Subject Site, However McKissick Street has not yet been developed in this earliest available aerial photograph. The Subject Site and Site vicinity largely consist of agricultural orchards. Few residential structures are visible within the site vicinity. There's a riparian drainage system visible southeast of site. There are no structures or improvements on the Subject Site.
- 1947 There are no significant changes at the Subject Site, which is still utilized for agricultural use. McKissick Street has been developed to the east and contains several adjacent residences, however it does not yet extend north of the Subject Site.
- 1949 McKissick Street now extends north of the Subject Site and several houses have been constructed in the general vicinity, including adjacent to the Subject Site. The drainage channel southeast of the Site is no longer visible and residences now extend along its original path. Agricultural orchards still exist at the Subject Site and north of the Subject Site. The recently-constructed Contra Costa Canal has been constructed relative to the previous aerial.

1950 - 2012

The Subject Site has remained unchanged and still contains remnants of an agricultural orchard. The immediate and general vicinity have become increasingly developed and generally contain closely-spaced residential housing. The Subject Site is one of the few remaining undeveloped sites in the vicinity. The Subject Site appears similar to how it was observed during the site reconnaissance performed in conjunction with this report.



4.2 CURRENT AND HISTORICAL TOPOGRAPHIC MAPS

In order to corroborate and supplement information obtained through the review of maps and discussions with agency and other contacts, archival topographic maps were reviewed and interpreted for indication of topographic and land use change. Maps are cited by quadrangle name, scale, and year of publication. Historical topographic maps are included in **Appendix B**.

USGS Walnut Creek Quadrangle, Calif., 7.5 Minute Series, 1:24,000 scale, 1980

The Subject Site is located on the central portion of the Walnut Creek Quadrangle, inside of the Pleasant Hill City Limits in this 1959-1980 map. McKissick Street is visible, however there are no structures denoted within city limits on this map version. Several schools are denoted in the site vicinity, including Diablo Vista and Pleasant Hill School to the northwest, Oak Park School to the southeast, and Strandwood School, Gregory Gardens School and Diablo Valley Collage to the north. A memorial monument is located east of the site on Boyd Road. The Subject Site is situated between the Contra Costa Canal and Mokelumne Aqueduct. The Briones Hills are located west of the site, beyond Taylor Boulevard. Highway 680 extends east of the site.

USGS Walnut Creek Quadrangle, Calif., 7.5 Minute Series, 1:24,000 scale, 2015

There are no symbols depicted at the site, however the aerial overlay (2012 NAIP) displays the site as it was observed during the site reconnaissance performed in conjunction with this report. The site is situated amongst single-family residences and currently contains a walnut orchard. There are no structures located on the property.

4.3 SANBORN FIRE INSURANCE MAPS

A review of published Sanborn Fire Insurance Maps was conducted through Environmental Data Resources, Inc. (EDR), however historical map coverage did not extend in the vicinity of the Subject Site. The Sanborn search and review is included in **Appendix C**.

4.4 REGULATORY AGENCY FILES

A review of readily available agency lists was conducted for information regarding hazardous substance releases, landfills, hazardous waste facilities, or environmental investigations at or near the site. A search of state and federal agency databases was obtained from Environmental Data Resources, Inc. (EDR).

4.4.1 ENVIRONMENTAL DATA RESOURCES REPORT

Chico Environmental reviewed information gathered from several environmental databases through Environmental Data Resources to evaluate whether activities on or near the subject property have the potential to impact environmental conditions at the subject property. EDR reviews databases compiled by federal, state, and local governmental agencies. The complete list of reviewed databases is provided in the EDR report, included in **Appendix D** and is summarized in **Table 1**. It should be



noted that this information is reported as Chico Environmental received it from EDR, which in turn reports information as it is provided in various government databases. It is not possible for either Chico Environmental or EDR to verify the accuracy or completeness of information contained in these databases. However, the use of and reliance on this information is a generally accepted practice in the conduct of environmental due diligence.

Properties located hydraulically down gradient, cross gradient and/or at an excessive distance from the subject property are unlikely to adversely impact the site. Sites that are located within proximity and hydraulically up gradient of the Subject Site were further investigated to determine project status and potential threat of offsite contamination. Many of the databases searched by EDR are informational and do not necessarily indicate incidents of contamination. A complete listing of the EDR report, including descriptions of each database can be found in **Appendix D**.

TABLE 1: ENVIRONMENTAL DATA RESOURCES RESULTS SUMMARY			
STANDARD ENVIRONMENTAL DATABASES	SURVEY DISTANCE	OCCURANCES	
United States Environmental Protection Agency (EPA) National Priority List (NPL) for Superfund Sites	1.0 mile	0	
United States Environmental Protection Agency (EPA) National Priority List for Proposed Superfund Sites (Proposed NPL)	1.0 mile	0	
United States Environmental Protection Agency (EPA) National Priority List Liens for Superfund Sites (NPL Liens)	Target Property 0		
United States Environmental Protection Agency (EPA) National Priority List for Delisted Superfund Sites (Delisted NPL)	1.0 mile	0	
U.S. EPA Comprehensive Environmental Response, Compensation and Liability Index System (CERCLIS) List	0.5 miles	0	
U.S. EPA CERCLIS No Further Remedial Action Planned (NFRAP) List	0.5 miles	0	
U.S. EPA Resource Conservation and Recovery Act (RCRA) Corrective Action (CORRACTS) List	1.0 mile	0	
U.S. EPA RCRA Permitted Treatment, Storage, and Disposal Facilities (RCRA-TSDF)	0.5 miles	0	
Federal RCRA Generators List-LQG	0.25 miles	0	
Federal RCRA Generators List-SQG	0.25 miles	0	
Federal RCRA Generators List-CESQG	0.25 miles	0	
Federal Engineering Controls Registries (US ENG CONTROLS)	0.5 miles	0	
Federal Institutional Controls Registries (US INST CONTROLS)	0.5 miles	0	

TABLE 1: ENVIRONMENTAL DATA RESOURCES RESULTS SUMMARY			
STANDARD ENVIRONMENTAL DATABASES	SURVEY DISTANCE	OCCURANCES	
Local Land Records (LUCIS)	0.5 miles	0	
U.S. EPA Emergency Response Notification System (ERNS) List	Target Property	0	
State - and Tribal - Equivalent NPL (CA RESPONSE)	1.0 miles	0	
State - and Tribal - Equivalent CERCLIS (ENVIROSTOR)	1.0 miles	0	
State and tribal landfill and/or solid waste disposal site lists (SWF/LF)	0.5 miles	0	
State – and Tribal - Leaking Underground Storage Tank List (LUST)	0.5 miles	2	
State – and Tribal - Leaking Underground Storage Tank List (SLIC)	0.5 miles	0	
State – and Tribal - Leaking UST List (INDIAN LUST)	0.5 miles	0	
State – and Tribal – registered storage tank list (UST)	0.25 miles	0	
State – and Tribal – registered storage tank list (AST)	0.25 miles	0	
State – and Tribal – registered storage tank list (INDIAN UST)	0.25 miles	0	
State – and Tribal – registered storage tank list (FEMA UST)	0.25 miles	0	
State – and Tribal – voluntary cleanup sites (VCP)	0.5 miles	0	
State – and Tribal – voluntary cleanup sites (INDIAN VCP)	0.5 miles	0	
Local Brownfield Lists (US BROWNFIELDS)	0.5 miles	0	
Local Lists of Landfill / Solid Waste Disposal Sites (ODI)	0.5 miles	0	
Local Lists of Landfill / Solid Waste Disposal Sites (DEBRIS REGION 9)	0.5 miles	0	
Local Lists of Landfill / Solid Waste Disposal Sites (WMUDS/SWAT)	0.5 miles	0	
Local Lists of Landfill / Solid Waste Disposal Sites (SWRCY)	0.5 miles	0	



TABLE 1: ENVIRONMENTAL DATA RESOURCES RESULTS SUMMARY			
STANDARD ENVIRONMENTAL DATABASES	SURVEY DISTANCE	OCCURANCES	
Local Lists of Landfill / Solid Waste Disposal Sites (HAULERS)	Target Property	0	
Local Lists of Landfill / Solid Waste Disposal Sites (INDIAN ODI)	0.5 miles	0	
Local Lists of Hazardous waste / Contaminated Sites (US CDL)	Target Property	0	
Local Lists of Hazardous waste / Contaminated Sites (HIST Cal-Sites)	1.0 mile	0	
Local Lists of Hazardous waste / Contaminated Sites (SCH)	0.25 miles	0	
Local Lists of Hazardous waste / Contaminated Sites (TOXIC Pits)	1.0 mile	0	
Local Lists of Hazardous waste / Contaminated Sites (CDL)	Target Property	0	
Local Lists of Hazardous waste / Contaminated Sites (US HIST CDL)	Target Property	0	
Local Lists of Registered Storage Tanks (CA FID UST)	0.25 miles	0	
Local Lists of Registered Storage Tanks (HIST UST)	0.25 miles	0	
Local Lists of Registered Storage Tanks (SWEEPS UST)	0.25 miles	0	
Local Land Records (LIENS 2)	Target Property	0	
Local Land Records (LIENS)	Target Property	0	
Local Land Records (DEED)	0.5	0	
Records of Emergency Release Reports (HMIRS)	Target Property	0	
Records of Emergency Release Reports (CHMIRS)	Target Property	0	
Records of Emergency Release Reports (LDS)	Target Property	0	
Military Cleanup Sites (MCS)	Target Property	0	
Spills 90 Data from First Search (SPILLS 90)	Target Property	0	



TABLE 1: ENVIRONMENTAL DATA RESOURCES RESULTS SUMMARY			
STANDARD ENVIRONMENTAL DATABASES	SURVEY DISTANCE	OCCURANCES	
RCRA-NonGen	0.25 miles	0	
Incident and Accident Data (DOT OPS)	Target Property	0	
Department of Defense Sites (DOD)	1.0 miles	0	
Formerly Used Defense Sites (FUDS)	1.0 miles	0	
Superfund (CERCLA) Consent Decrees (CONSENT)	1.0 miles	0	
Records Of Decision (ROD)	1.0 miles	0	
Uranium Mill Tailings Sites (UMTRA)	0.5 miles	0	
Mines Master Index File (US MINES)	0.25 miles	0	
Toxic Chemical Release Inventory System (TRIS)	Target Property	0	
Toxic Substances Control Act (TSCA)	Target Property	0	
FIFRA/ TSCA Tracking System - FIFRA (Federal Insecticide, Fungicide, & Rodenticide (FTTS)	Target Property	0	
FIFRA/TSCA Tracking System Administrative Case Listing (HIST FTTS)	Target Property	0	
Section 7 Tracking Systems (SSTS)	Target Property	0	
Integrated Compliance Information System (ICIS)	Target Property	0	
PCB Activity Database System (PADS)	Target Property	0	
Material Licensing Tracking System (MLTS)	Target Property	0	
Radiation Information Database (RADINFO)	Target Property	0	
Facility Index System/Facility Registry System (FINDS)	Target Property	0	
RCRA Administrative Action Tracking System (RAATS)	Target Property	0	



TABLE 1: ENVIRONMENTAL DATA RESOURCES RESULTS SUMMARY			
STANDARD ENVIRONMENTAL DATABASES	SURVEY DISTANCE	OCCURANCES	
Risk Management Plans (RMP)	Target Property	0	
Bond Expenditure Plan (CA BOND EXP. PLAN)	1.0 miles	0	
UIC Listing (UIC)	Target Property	0	
NPDES Permits Listing (NPDES)	Target Property	0	
"Cortese" Hazardous Waste & Substances Sites List (Cortese)	0.5 miles	0	
Historical "Cortese" Hazardous Waste & Substances Sites List (HIST CORTESE)	0.5 miles	2	
CUPA Resources List (CUPA Listings)	0.25 miles	0	
Proposition 65 Records (Notify 65)	1.0 miles	0	
DRYCLEANERS	0.25 miles	0	
Well Investigation Program Case List (WIP)	0.25 miles	0	
Enforcement Action Listing (ENF)	Target Property	0	
Facility and Manifest Data (HAZNET)	Target Property	0	
Emissions Inventory Data (EMI)	Target Property	0	
Indian Reservations (INDIAN RESERV)	1.0 miles	0	
State Coalition for Remediation of Drycleaners Listing (SCRD DRYCLEANERS)	0.5 miles	0	
Waste Discharge System (WDS)	Target Property	0	
EPA Watch List (EPA WATCH LIST)	Target Property	0	
2020 Corrective Action Program List (2020 CORRECTIVE ACTION)	0.25 miles	0	
Lead Smelter Sites (LEAD SMELTERS)	Target Property	0	



TABLE 1: ENVIRONMENTAL DATA RESOURCES RESULTS SUMMARY			
STANDARD ENVIRONMENTAL DATABASES	SURVEY DISTANCE	OCCURANCES	
Financial Assurance Information Listing (FINANCIAL ASSURANCE)	Target Property	0	
PCB Transformer Registration Database (PCB TRANSFORMER)	Target Property	0	
Coal Combustion Residues Surface Impoundments List (COAL ASH EPA)	0.5 miles	0	
Financial Assurance Information (US FIN ASSUR)	Target Property	0	
Aerometric Information Retrieval System Facility Subsystem (US AIRS)	Target Property	0	
Potentially Responsible Parties (PRP)	Target Property	0	
PROC (Certified Processors Database)	0.5 miles	0	
Medical Waste Management Program Listing (MWMP)	0.25 miles	0	
Registered Hazardous Waste Transporter Database (HWT)	0.25 miles	0	
EnviroStor Permitted Facilities Listing (HWP)	1.0 miles	0	
Steam-Electric Plant Operation Data (COAL ASH DOE)	Target Property	0	
EDR MGP (EDR Proprietary Manufactured Gas Plants)	1.0 miles	0	
EDR Exclusive Historic Gas Stations (EDR US Hist Auto)	0.25 miles	1	
EDR Exclusive Historic Dry Cleaners (US Hist Cleaners)	0.25 miles	1	

Upon a review of the database listings, consideration of distance to the Subject Site and topographical and hydrogeological gradient of the region, there are no occurrences listed in the EDR Radius Report that suggest onsite contamination resulting in a recognized environmental condition, historical environmental condition, or controlled environmental condition at the subject property.



4.4.2 CONTRA COSTA COUNTY HEALTH SERVICES DEPARTMENT RECORDS

Chico Environmental contacted the Contra Costa County Health Services Department (Contra Costa County CUPA) to request hazardous waste disposal and storage records for the Subject Site. The Department responded to Chico Environmental's inquiry stating that there were no records associated with the site.

5.0 SITE RECONNAISSANCE

This section presents a summary of Chico Environmental's reconnaissance of the site and neighboring properties. Chico Environmental inspected the property on October 10, 2017. During the site reconnaissance, Chico Environmental staff walked the perimeter and extent of the site. Adjacent properties were observed from the project area's boundaries and McKissick Street. Photographs from the site reconnaissance are presented in **Appendix E**.

5.1 OCTOBER 10, 2017 SITE RECONNAISSANCE

The Subject Site consists of approximately 1.174 acres of vacant land and can be accessed from McKissick Street to the north. A non-producing walnut orchard current extends throughout the central portion of the site (**Photos 1 – 5**). The Subject Site is one of the few undeveloped properties in the vicinity and is surrounded by closely spaced single-family residences. There were no indications of previous hazardous material storage or releases at the Subject Site or immediate vicinity.

Please refer to the photo sheet contained in **Appendix E**.

5.2 NEIGHBORING PROPERTIES

Adjacent properties include single-family residences to the north, south, east and west.

5.3 PERSONAL INTERVIEWS

In effort to develop a comprehensive understanding of the site history, a due diligence questionnaire was forwarded to the current property owner, Mr. Kenneth Wu. Mr. Wu informed Chico Environmental that the site is currently vacant and this Phase I is being performed prior to application for a building permit and/or lot-line adjustment. Mr. Wu is unaware of any current or historical activities that may have contributed to potential contamination at the Subject Site. The complete Due Diligence Questionnaire is included in **Appendix F**.



6.0 CONCLUSIONS

Chico Environmental performed this Phase I Environmental Site Assessment in conformance with the scope and limitations of ASTM Practice 1527-13; exceptions to or deletions from this practice are described in Section 7.0 of this report.

ASTM Standard Practice 1527-13 defined a Recognized Environmental Condition as:

"The presence or likely presence of any hazardous substance or petroleum products in, on, or at a property: 1) due to any release to the environment, 2) under conditions indicative of a release to the environment; or 3) under conditions that pose a material threat of a future release to the environment. The term is not intended to include de minimis conditions that generally do not present a threat to human health or the environment and that generally would not be the subject of an enforcement action if brought to the attention of appropriate governmental agencies."

Current site conditions do not present a significant risk to human or environmental health and would not be subject to enforcement action if brought to the attention of a regulatory agency.

This assessment has revealed no evidence of a historical recognized environmental condition, controlled recognized environmental condition or active recognized environmental condition in connection with the property.



7.0 LIMITATIONS

The conclusions presented in this report are professional opinions based upon visual observations of the site and vicinity, and our interpretation of the available historical information and documents reviewed, as described in this report. All records were obtained by or under the supervision of an environmental professional or via a third-party vendor specializing in retrieval of such information. All provided records and information were assumed to be true and complete unless otherwise known or determined inaccurate. The conclusions are intended exclusively for the purpose outlined in this report, and at the site location and project indicated. This report was completed and intended solely for the use of Mr. Wu and his associates. The scope of services performed in execution of this investigation may not be appropriate to satisfy the needs of other users, and any use or reuse of this document or the findings, conclusions, or recommendations presented herein is at the sole risk of said user.

It should be recognized that this study was not intended to be a definitive investigation of potential environmental impacts at the site. Given that the scope of services for this investigation was limited, it is possible that currently unrecognized contamination may exist at the site.

Opinions and recommendations presented herein apply to the existing and reasonably foreseeable site conditions at the time of our assessment. They cannot necessarily apply to site changes of which this office is unaware and has not had the opportunity to evaluate. Changes in the conditions of this property may occur with time due to natural processes or works of man on the site or adjacent sites. Changes in applicable standards may also occur as a result of legislation or the broadening of knowledge. Accordingly, the findings of this report may be invalidated, wholly or in part, by changes beyond our control.



8.0 QUALIFICATIONS AND SIGNATURE

I am a Professional Geologist with the State of California. Chico Environmental has performed this assessment under my supervision in accordance with generally accepted environmental practices and procedures, as of the date of this report. I have employed the degree of care and skill ordinarily exercised under similar circumstances by reputable environmental professionals practicing in this area. The conclusions contained within this assessment are based upon site conditions readily observed or were reasonably ascertainable and present at the time of the site inspection.

The conclusions and recommendations stated in this report are based upon personal observations made by employees of Chico Environmental and upon information provided by others. I have no reason to suspect or believe that information provided is inaccurate.

I declare that, to the best of my professional knowledge and belief I meet the definition of Environmental Professional as defined in #312.10 of 40 CFR 312. I have the specific qualifications based on education, training, and experience to access a property of the nature, history, and setting of the subject property (Appendix G).

I have developed and performed the all appropriate inquiries in conformance with the standards and practices set forth in 40 CFR Pare 312.

JOHN J. LANE
NO 7717

OF CALIFORNIA

John J. Lane, Professional Geologist 7717

9.0 REFERENCES

ASTM (American Society for Testing and Materials), 2013. ASTM Standard E-1527-13, Standard practice for Environmental Site Assessments: Phase I Environmental Site Assessment Process, 2013

Environmental Data Resources, Inc., Aerial Decade Package, "McKissick Street," October 5, 2017.

Flight Year	Scale	Source
1939	1:500	USGS
1946	1:500	USGS
1949	1:500	USGS
1950	1:500	USDA
1958	1:500	USGS
1968	1:500	USGS
1974	1:500	USGS
1982	1:500	USGS
1993	1:500	USGS
1998	1:500	USGS/DOQ
2005	1:500	USDA/NAIP
2006	1:500	USDA/NAIP
2009	1:500	USDA/NAIP
2010	1:500	USDA/NAIP
2012	1:500	USDA/NAIP

Environmental Data Resources, Inc., Radius Map Report with GeoCheck, "Wu, Kiska Court," October 5, 2017.

Environmental Data Resources, Inc., Certified Sanborn Map Report, "Wu, Kiska Court," October 5, 2017.

Olmsted, F. H., and G. H. Davis, 1961. Geologic Features and Ground Water Storage Capacity of the Sacramento Valley, California. U. S. Geological Survey Water Supply Paper 1497.

United States Department of Agriculture, Natural Resources Conservation Service, Web Soil Survey http://websoilsurvey.nrcs.usda.gov/app/HomePage.htm>

United States Geological Survey, 1959 (Rev. 1980), Walnut Creek Quadrangle, Calif., 1:24,000 Scale Topographic Map.

United States Geological Survey, 2015 (2012 NAIP), Walnut Creek Quadrangle, Calif., 1:24,000 Scale Topographic Map.



Individuals contacted during the course of this ESA investigation include:

User / Property Owner

Kenneth Wu 1055 Craddock Court Walnut Creek, CA 94596 (925) 289-9288

Contra Costa County Certified Unified Program Agency (CUPA)

Contra Costa County Health Services Hazardous Materials Programs 4585 Pacheco Blvd, Suite 94553 (925) 335-3200



FIGURES

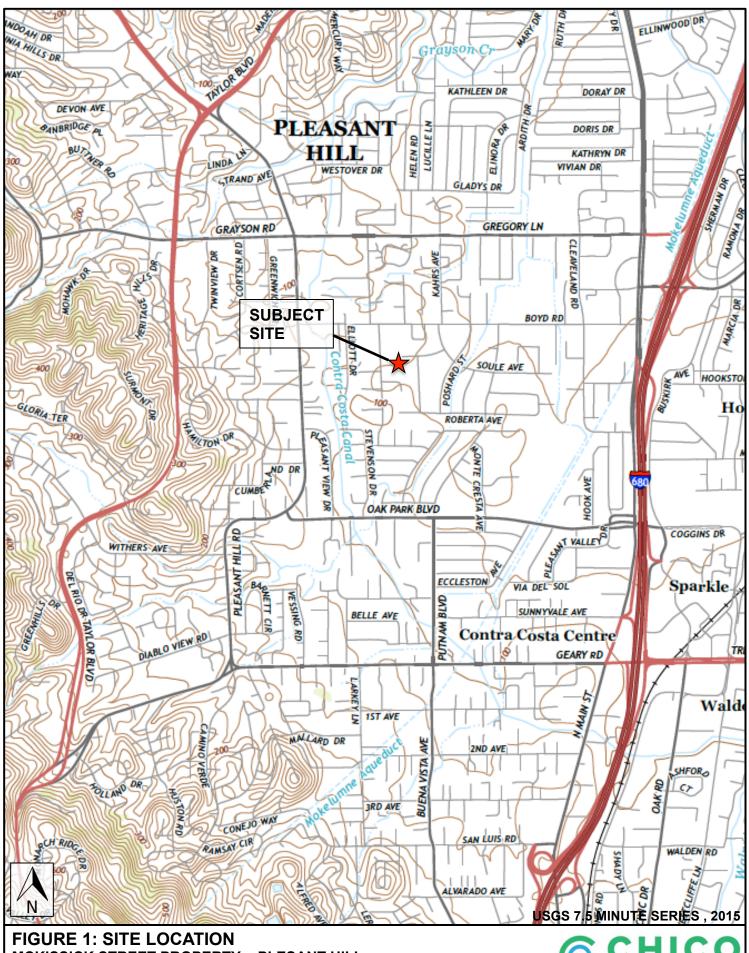


FIGURE 1: SITE LOCATION
MCKISSICK STREET PROPERTY - PLESANT HILL
APNs: 149-061-026 & 149-061-033



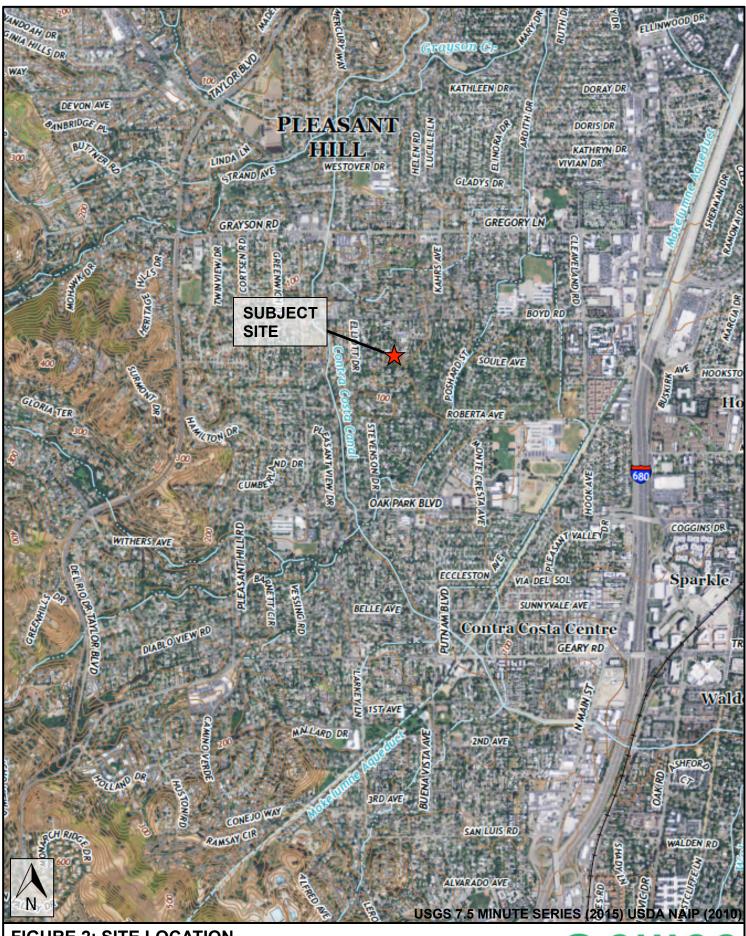


FIGURE 2: SITE LOCATION
MCKISSICK STREET PROPERTY - PLESANT HILL
APNs: 149-061-026 & 149-061-033






FIGURE 3: SITE VICINITY
MCKISSICK STREET PROPERTY - PLESANT HILL

APNs: 149-061-026 & 149-061-033



APPENDIX A - HISTORICAL AERIAL PHOTOS

Wu KISKA CT PLEASANT HILL, CA 94523

Inquiry Number: 5068206.5

October 05, 2017

The EDR Aerial Photo Decade Package



EDR Aerial Photo Decade Package

10/05/17

Site Name: Client Name:

Wu Chico Env. Science & Planning

KISKA CT 333 Main Street

PLEASANT HILL, CA 94523 Chico, CA 95928

EDR Inquiry # 5068206.5 Contact: John Lane



Environmental Data Resources, Inc. (EDR) Aerial Photo Decade Package is a screening tool designed to assist environmental professionals in evaluating potential liability on a target property resulting from past activities. EDR's professional researchers provide digitally reproduced historical aerial photographs, and when available, provide one photo per decade.

Search Results:

<u>Year</u>	<u>Scale</u>	Details	<u>Source</u>
2012	1"=500'	Flight Year: 2012	USDA/NAIP
2010	1"=500'	Flight Year: 2010	USDA/NAIP
2009	1"=500'	Flight Year: 2009	USDA/NAIP
2006	1"=500'	Flight Year: 2006	USDA/NAIP
2005	1"=500'	Flight Year: 2005	USDA/NAIP
1998	1"=500'	Flight Date: August 27, 1998	USDA
1993	1"=500'	Acquisition Date: July 10, 1993	USGS/DOQQ
1982	1"=500'	Flight Date: July 05, 1982	USDA
1974	1"=500'	Flight Date: April 30, 1974	USGS
1968	1"=500'	Flight Date: April 22, 1968	USGS
1958	1"=500'	Flight Date: July 21, 1958	USGS
1950	1"=500'	Flight Date: March 13, 1950	USDA
1949	1"=500'	Flight Date: October 13, 1949	USGS
1946	1"=500'	Flight Date: July 22, 1946	USGS
1939	1"=500'	Flight Date: July 25, 1939	USDA

When delivered electronically by EDR, the aerial photo images included with this report are for ONE TIME USE ONLY. Further reproduction of these aerial photo images is prohibited without permission from EDR. For more information contact your EDR Account Executive.

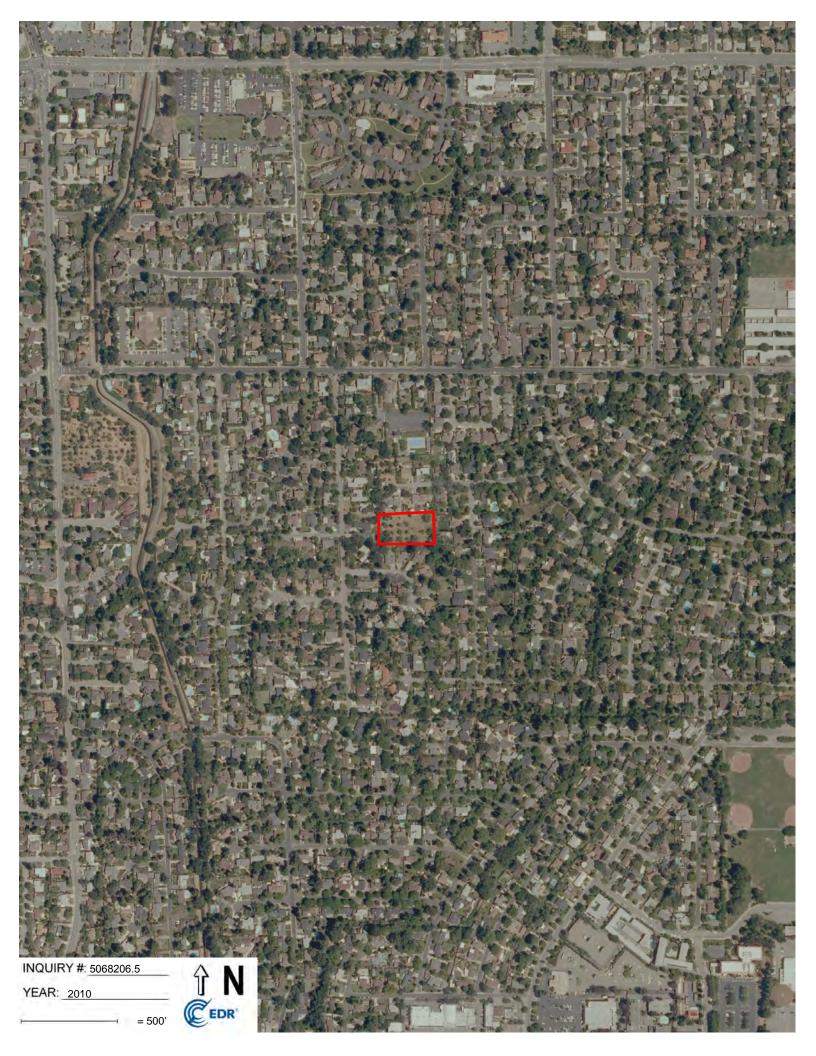
Disclaimer - Copyright and Trademark Notice

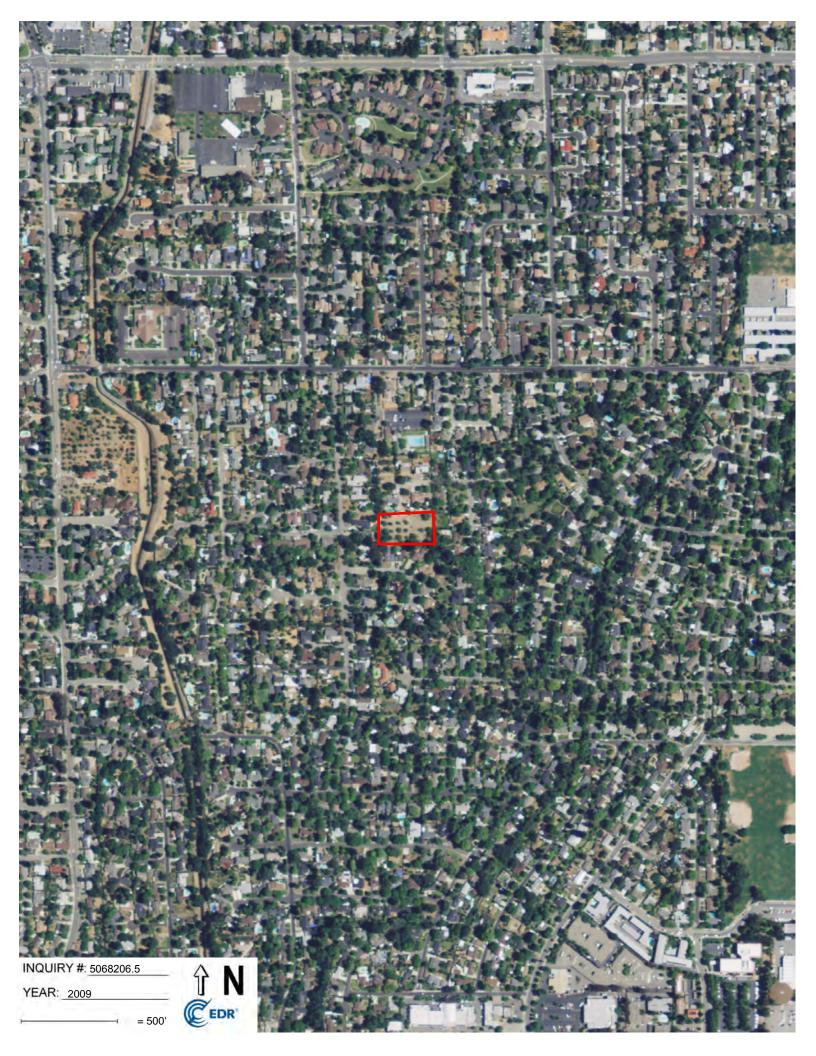
This Report contains certain information obtained from a variety of public and other sources reasonably available to Environmental Data Resources, Inc. It cannot be concluded from this Report that coverage information for the target and surrounding properties does not exist from other sources. NO WARRANTY EXPRESSED OR IMPLIED, IS MADE WHATSOEVER IN CONNECTION WITH THIS REPORT. ENVIRONMENTAL DATA RESOURCES, INC. SPECIFICALLY DISCLAIMS THE MAKING OF ANY SUCH WARRANTIES, INCLUDING WITHOUT LIMITATION, MERCHANTABILITY OR FITNESS FOR A PARTICULAR USE OR PURPOSE. ALL RISK IS ASSUMED BY THE USER. IN NO EVENT SHALL ENVIRONMENTAL DATA RESOURCES, INC. BE LIABLE TO ANYONE, WHETHER ARISING OUT OF ERRORS OR OMISSIONS, NEGLIGENCE, ACCIDENT OR ANY OTHER CAUSE, FOR ANY LOSS OF DAMAGE, INCLUDING, WITHOUT LIMITATION, SPECIAL, INCIDENTAL, CONSEQUENTIAL, OR EXEMPLARY DAMAGES. ANY LIABILITY ON THE PART OF ENVIRONMENTAL DATA RESOURCES, INC. IS STRICTLY LIMITED TO A REFUND OF THE AMOUNT PAID FOR THIS REPORT. Purchaser accepts this Report "AS IS". Any analyses, estimates, ratings, environmental risk levels or risk codes provided in this Report are provided for illustrative purposes only, and are not intended to provide, nor should they be interpreted as providing any facts regarding, or prediction or forecast of, any environmental risk for any property. Only a Phase I Environmental Site Assessment performed by an environmental professional can provide information regarding the environmental risk for any property. Additionally, the information provided in this Report is not to be construed as legal advice.

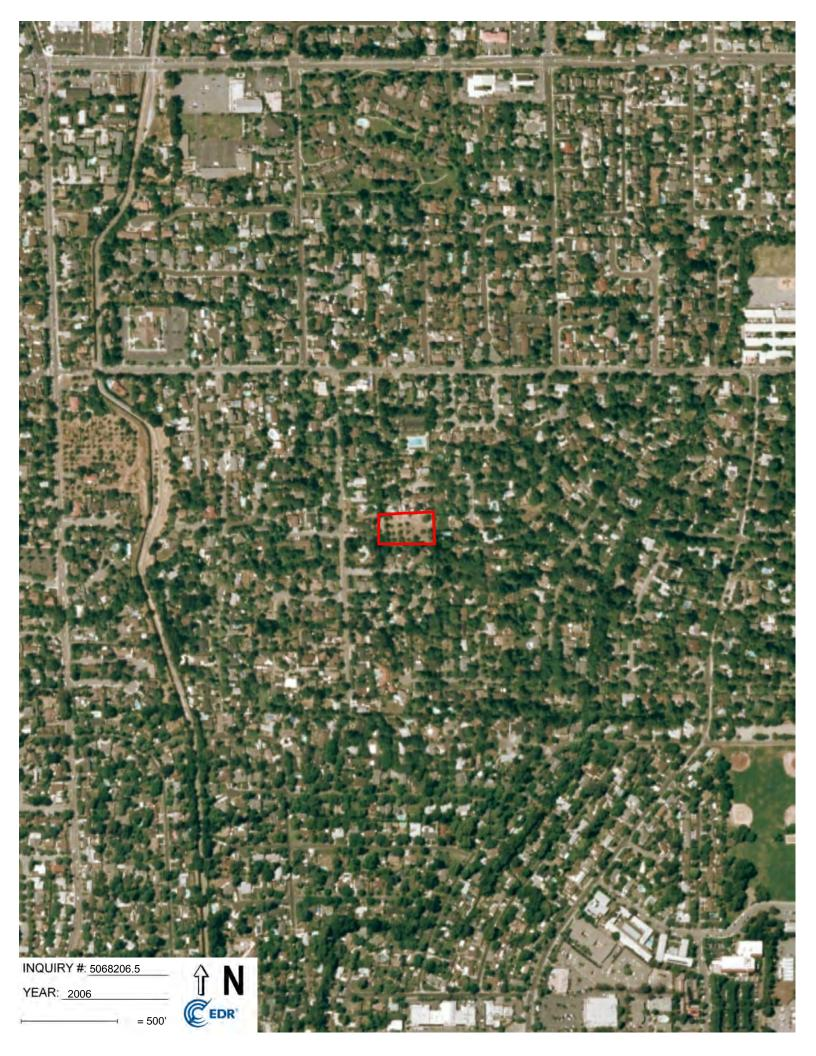
Copyright 2017 by Environmental Data Resources, Inc. All rights reserved. Reproduction in any media or format, in whole or in part, of any report or map of Environmental Data Resources, Inc., or its affiliates, is prohibited without prior written permission.

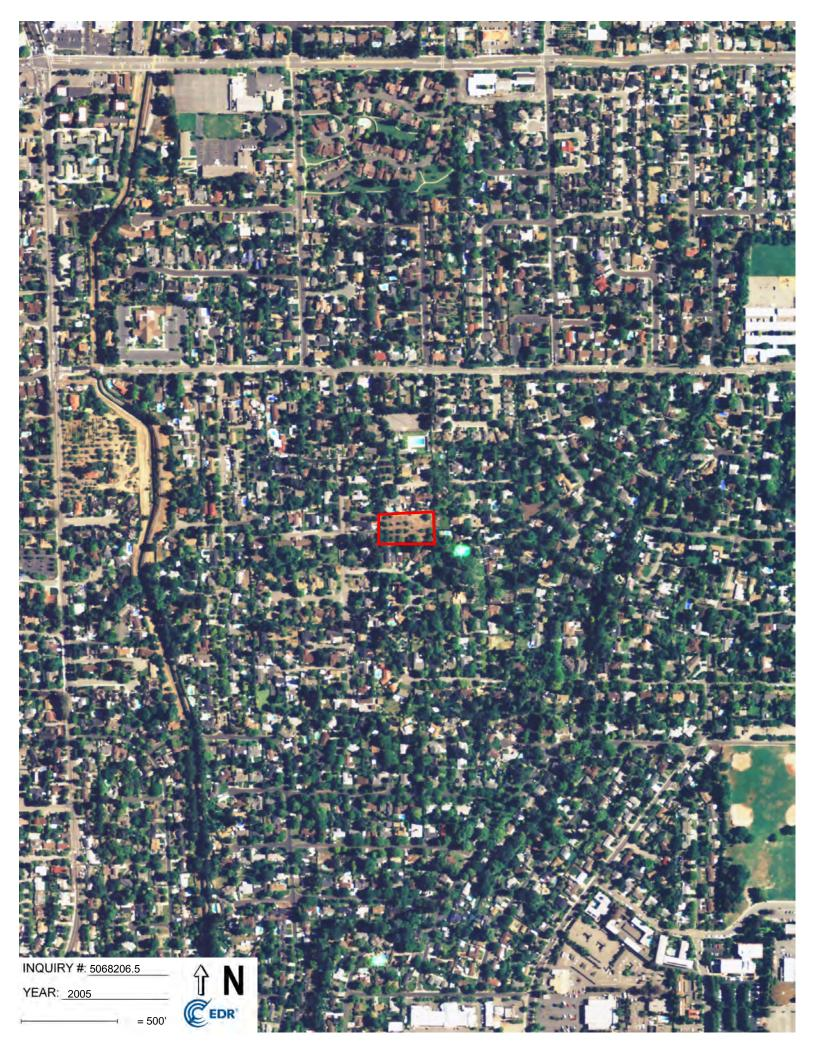
EDR and its logos (including Sanborn and Sanborn Map) are trademarks of Environmental Data Resources, Inc. or its affiliates. All other trademarks used herein are the property of their respective owners.











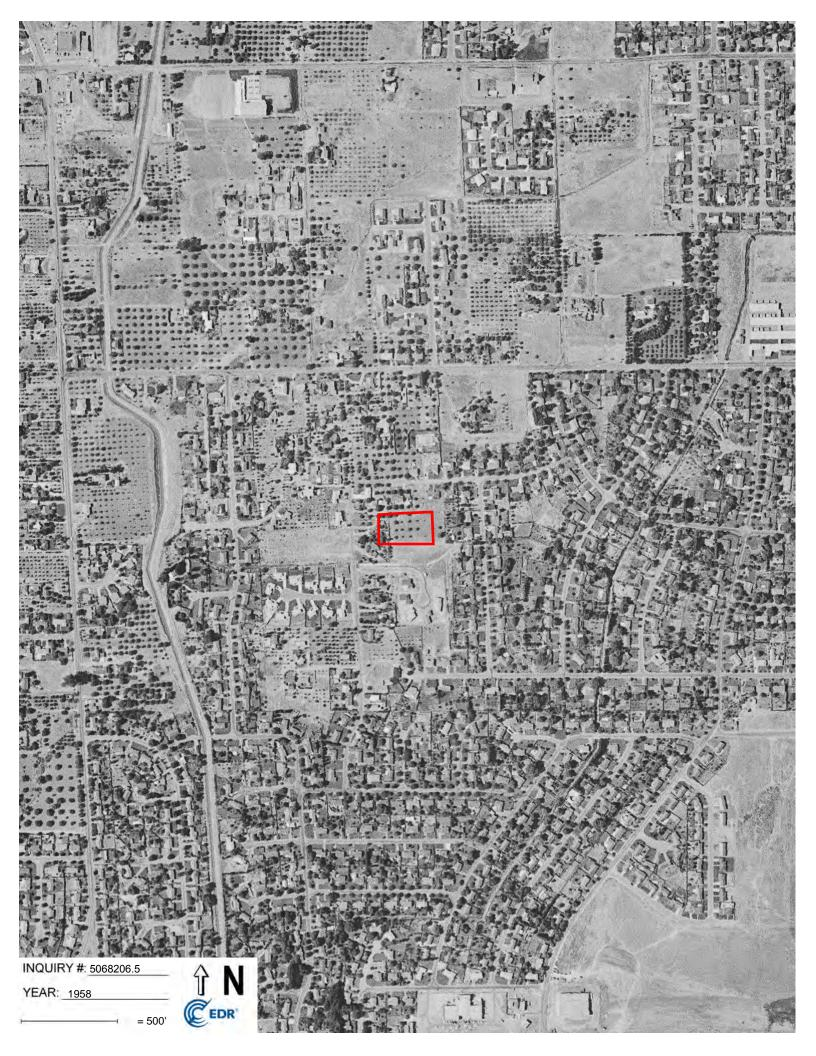













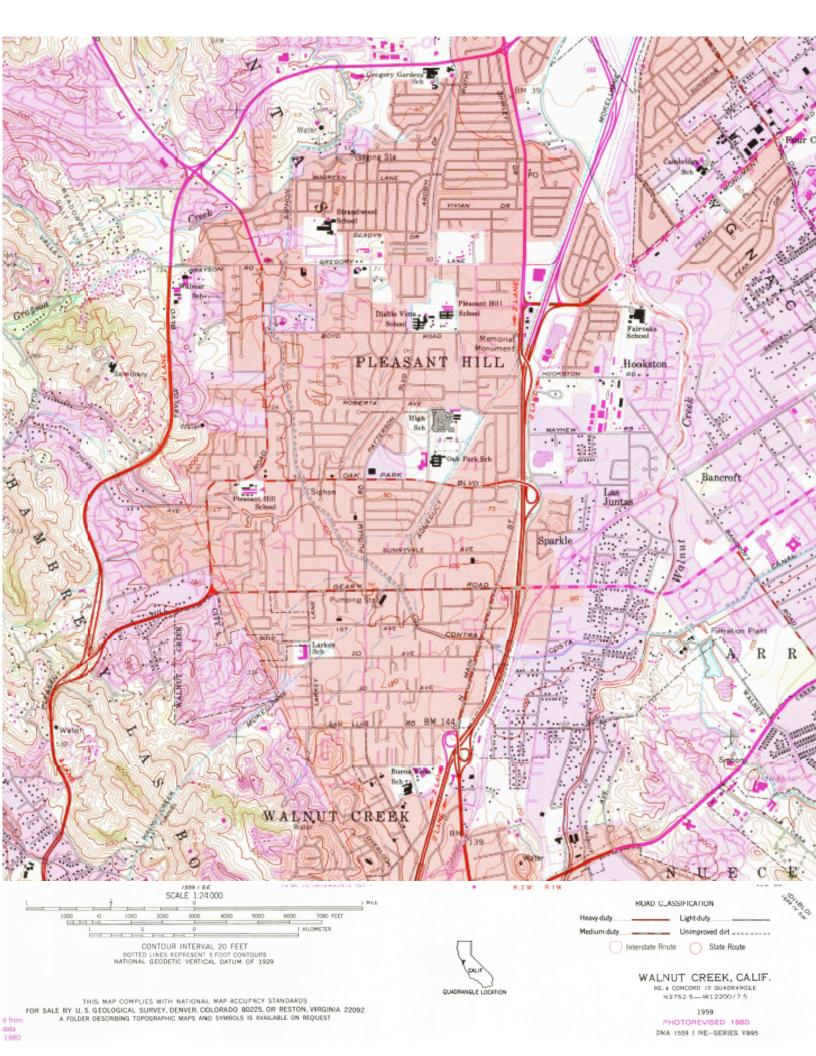








APPENDIX B - TOPOGRAPHIC MAPS





APPENDIX C - SANBORN FIRE INSURANCE MAPS

Wu KISKA CT PLEASANT HILL, CA 94523

Inquiry Number: 5068206.3

October 05, 2017

Certified Sanborn® Map Report



6 Armstrong Road, 4th floor Shelton, CT 06484 Toll Free: 800.352.0050 www.edrnet.com

Certified Sanborn® Map Report

10/05/17

Site Name: Client Name:

Wu Chico Env. Science & Planning

KISKA CT 333 Main Street
PLEASANT HILL, CA 94523 Chico, CA 95928
EDR Inquiry # 5068206.3 Contact: John Lane



The Sanborn Library has been searched by EDR and maps covering the target property location as provided by Chico Env. Science & Planning were identified for the years listed below. The Sanborn Library is the largest, most complete collection of fire insurance maps. The collection includes maps from Sanborn, Bromley, Perris & Browne, Hopkins, Barlow, and others. Only Environmental Data Resources Inc. (EDR) is authorized to grant rights for commercial reproduction of maps by the Sanborn Library LLC, the copyright holder for the collection. Results can be authenticated by visiting www.edrnet.com/sanborn.

The Sanborn Library is continually enhanced with newly identified map archives. This report accesses all maps in the collection as of the day this report was generated.

Certified Sanborn Results:

Certification # 8367-415E-99A6

PO # NA WU

UNMAPPED PROPERTY

This report certifies that the complete holdings of the Sanborn Library, LLC collection have been searched based on client supplied target property information, and fire insurance maps covering the target property were not found.



Sanborn® Library search results

Certification #: 8367-415E-99A6

The Sanborn Library includes more than 1.2 million fire insurance maps from Sanborn, Bromley, Perris & Browne, Hopkins, Barlow and others which track historical property usage in approximately 12,000 American cities and towns. Collections searched:

✓ Library of Congress

University Publications of America

▼ EDR Private Collection

The Sanborn Library LLC Since 1866™

Limited Permission To Make Copies

Chico Env. Science & Planning (the client) is permitted to make up to FIVE photocopies of this Sanborn Map transmittal and each fire insurance map accompanying this report solely for the limited use of its customer. No one other than the client is authorized to make copies. Upon request made directly to an EDR Account Executive, the client may be permitted to make a limited number of additional photocopies. This permission is conditioned upon compliance by the client, its customer and their agents with EDR's copyright policy; a copy of which is available upon request.

Disclaimer - Copyright and Trademark Notice

This Report contains certain information obtained from a variety of public and other sources reasonably available to Environmental Data Resources, Inc. It cannot be concluded from this Report that coverage information for the target and surrounding properties does not exist from other sources. NO WARRANTY EXPRESSED OR IMPLIED, IS MADE WHATSOEVER IN CONNECTION WITH THIS REPORT. ENVIRONMENTAL DATA RESOURCES, INC. SPECIFICALLY DISCLAIMS THE MAKING OF ANY SUCH WARRANTIES, INCLUDING WITHOUT LIMITATION, MERCHANTABILITY OR FITNESS FOR A PARTICULAR USE OR PURPOSE. ALL RISK IS ASSUMED BY THE USER. IN NO EVENT SHALL ENVIRONMENTAL DATA RESOURCES, INC. BE LIABLE TO ANYONE, WHETHER ARISING OUT OF ERRORS OR OMISSIONS, NEGLIGENCE, ACCIDENT OR ANY OTHER CAUSE, FOR ANY LOSS OF DAMAGE, INCLUDING, WITHOUT LIMITATION, SPECIAL, INCIDENTAL, CONSEQUENTIAL, OR EXEMPLARY DAMAGES. ANY LIABILITY ON THE PART OF ENVIRONMENTAL DATA RESOURCES, INC. IS STRICTLY LIMITED TO A REFUND OF THE AMOUNT PAID FOR THIS REPORT. Purchaser accepts this Report "AS IS". Any analyses, estimates, ratings, environmental risk levels or risk codes provided in this Report are provided for illustrative purposes only, and are not intended to provide, nor should they be interpreted as providing any facts regarding, or prediction or forecast of, any environmental risk for any property. Only a Phase I Environmental Site Assessment performed by an environmental professional can provide information regarding the environmental risk for any property. Additionally, the information provided in this Report is not to be construed as legal advice.

Copyright 2017 by Environmental Data Resources, Inc. All rights reserved. Reproduction in any media or format, in whole or in part, of any report or map of Environmental Data Resources, Inc., or its affiliates, is prohibited without prior written permission.

EDR and its logos (including Sanborn and Sanborn Map) are trademarks of Environmental Data Resources, Inc. or its affiliates. All other trademarks used herein are the property of their respective owners.

APPENDIX D - ENVIRONMENTAL DATA RESOURCES RADIUS REPORT

Wu KISKA CT PLEASANT HILL, CA 94523

Inquiry Number: 5068206.2s

October 05, 2017

The EDR Radius Map™ Report with GeoCheck®



6 Armstrong Road, 4th floor Shelton, CT 06484 Toll Free: 800.352.0050 www.edrnet.com

TABLE OF CONTENTS

SECTION	PAGE
Executive Summary	ES1
Overview Map.	2
Detail Map	
Map Findings Summary	4
Map Findings	8
Orphan Summary	
Government Records Searched/Data Currency Tracking	GR-1
GEOCHECK ADDENDUM	
Physical Setting Source Addendum	A-1
Physical Setting Source Summary	
Physical Setting SSURGO Soil Map.	A-6
Physical Setting Source Map.	A-10
Physical Setting Source Map Findings.	A-12
Physical Setting Source Records Searched	PSGR-1

Thank you for your business.
Please contact EDR at 1-800-352-0050
with any questions or comments.

Disclaimer - Copyright and Trademark Notice

This Report contains certain information obtained from a variety of public and other sources reasonably available to Environmental Data Resources, Inc. It cannot be concluded from this Report that coverage information for the target and surrounding properties does not exist from other sources. NO WARRANTY EXPRESSED OR IMPLIED, IS MADE WHATSOEVER IN CONNECTION WITH THIS REPORT. ENVIRONMENTAL DATA RESOURCES, INC. SPECIFICALLY DISCLAIMS THE MAKING OF ANY SUCH WARRANTIES, INCLUDING WITHOUT LIMITATION, MERCHANTABILITY OR FITNESS FOR A PARTICULAR USE OR PURPOSE. ALL RISK IS ASSUMED BY THE USER. IN NO EVENT SHALL ENVIRONMENTAL DATA RESOURCES, INC. BE LIABLE TO ANYONE, WHETHER ARISING OUT OF ERRORS OR OMISSIONS, NEGLIGENCE, ACCIDENT OR ANY OTHER CAUSE, FOR ANY LOSS OF DAMAGE, INCLUDING, WITHOUT LIMITATION, SPECIAL, INCIDENTAL, CONSEQUENTIAL, OR EXEMPLARY DAMAGES. ANY LIABILITY ON THE PART OF ENVIRONMENTAL DATA RESOURCES, INC. IS STRICTLY LIMITED TO A REFUND OF THE AMOUNT PAID FOR THIS REPORT. Purchaser accepts this Report "AS IS". Any analyses, estimates, ratings, environmental risk levels or risk codes provided in this Report are provided for illustrative purposes only, and are not intended to provide, nor should they be interpreted as providing any facts regarding, or prediction or forecast of, any environmental risk for any property. Only a Phase I Environmental Site Assessment performed by an environmental professional can provide information regarding the environmental risk for any property. Additionally, the information provided in this Report is not to be construed as legal advice.

Copyright 2017 by Environmental Data Resources, Inc. All rights reserved. Reproduction in any media or format, in whole or in part, of any report or map of Environmental Data Resources, Inc., or its affiliates, is prohibited without prior written permission.

EDR and its logos (including Sanborn and Sanborn Map) are trademarks of Environmental Data Resources, Inc. or its affiliates. All other trademarks used herein are the property of their respective owners.

A search of available environmental records was conducted by Environmental Data Resources, Inc (EDR). The report was designed to assist parties seeking to meet the search requirements of EPA's Standards and Practices for All Appropriate Inquiries (40 CFR Part 312), the ASTM Standard Practice for Environmental Site Assessments (E 1527-13) or custom requirements developed for the evaluation of environmental risk associated with a parcel of real estate.

TARGET PROPERTY INFORMATION

ADDRESS

KISKA CT

PLEASANT HILL, CA 94523

COORDINATES

Latitude (North): 37.9412190 - 37° 56' 28.38" Longitude (West): 122.0754400 - 122° 4' 31.58"

Universal Tranverse Mercator: Zone 10 UTM X (Meters): 581241.6 UTM Y (Meters): 4199490.5

Elevation: 78 ft. above sea level

USGS TOPOGRAPHIC MAP ASSOCIATED WITH TARGET PROPERTY

Target Property Map: 5641124 WALNUT CREEK, CA

Version Date: 2012

AERIAL PHOTOGRAPHY IN THIS REPORT

Portions of Photo from: 20140606, 20140608

Source: USDA

MAPPED SITES SUMMARY

Target Property Address: KISKA CT PLEASANT HILL, CA 94523

Click on Map ID to see full detail.

MAP	•			RELATIVE	DIST (ft. & mi.)
ID	SITE NAME	ADDRESS	DATABASE ACRONYMS	ELEVATION	DIRECTION (
1	ALLIANCE UPHOLSTERY	109 OAKVUE RD	EDR Hist Cleaner	Higher	269, 0.051, WNW
2	RAMS GLASS CO	95 OAK VUE RD	EDR Hist Auto	Higher	635, 0.120, WNW
3	MOREHOUSE PROPERTY	100 PRICE LN	LUST, HIST CORTESE, CONTRA COSTA CO. SITE LIST	Lower	2620, 0.496, NNE
4	UNOCAL	1900 OAK PARK BLVD	LUST, SWEEPS UST, HIST CORTESE, CONTRA COSTA	COLower	2621, 0.496, South

TARGET PROPERTY SEARCH RESULTS

The target property was not listed in any of the databases searched by EDR.

DATABASES WITH NO MAPPED SITES

No mapped sites were found in EDR's search of available ("reasonably ascertainable ") government records either on the target property or within the search radius around the target property for the following databases:

STANDARD ENVIRONMENTAL RECORDS

Federal NPL site list

NPL	National Priority List
Proposed NPL	Proposed National Priority List Sites
NPL LIENS	Federal Superfund Liens

Federal Delisted NPL site list

Delisted NPL	National Priority	List Deletions
--------------	-------------------	----------------

Federal CERCLIS list

FEDERAL FACILITY	Federal Facility Site Information listing
SEMS	Superfund Enterprise Management System

Federal CERCLIS NFRAP site list

SEMS-ARCHIVE	Superfund	Enterprise	Management	System	Archive

Federal RCRA CORRACTS facilities list

CORRACTS Corrective	ve	Action	Report
---------------------	----	--------	--------

Federal RCRA non-CORRACTS TSD facilities list

RCRA-TSDF RCR	A - Treatment	. Storage and	Disposal
---------------	---------------	---------------	----------

Federal RCRA generators list

RCRA-LQG	RCRA - Large Quantity Generators
RCRA-SQG	RCRA - Small Quantity Generators
RCRA-CESQG	RCRA - Conditionally Exempt Small Quantity Generator

Federal institutional controls / engineering controls registries

LUCIS	Land Use Control Information System
US ENG CONTROLS	Engineering Controls Sites List

US INST CONTROL..... Sites with Institutional Controls

Federal ERNS list

ERNS..... Emergency Response Notification System

State- and tribal - equivalent NPL

RESPONSE...... State Response Sites

State- and tribal - equivalent CERCLIS

ENVIROSTOR..... EnviroStor Database

State and tribal landfill and/or solid waste disposal site lists

SWF/LF..... Solid Waste Information System

State and tribal leaking storage tank lists

INDIAN LUST..... Leaking Underground Storage Tanks on Indian Land

SLIC Statewide SLIC Cases

State and tribal registered storage tank lists

FEMA UST..... Underground Storage Tank Listing

UST..... Active UST Facilities

AST..... Aboveground Petroleum Storage Tank Facilities

INDIAN UST..... Underground Storage Tanks on Indian Land

State and tribal voluntary cleanup sites

VCP...... Voluntary Cleanup Program Properties INDIAN VCP..... Voluntary Cleanup Priority Listing

BROWNFIELDS..... Considered Brownfieds Sites Listing

ADDITIONAL ENVIRONMENTAL RECORDS

State and tribal Brownfields sites

Local Brownfield lists

US BROWNFIELDS..... A Listing of Brownfields Sites

Local Lists of Landfill / Solid Waste Disposal Sites

WMUDS/SWAT...... Waste Management Unit Database

SWRCY..... Recycler Database

HAULERS Registered Waste Tire Haulers Listing

INDIAN ODI...... Report on the Status of Open Dumps on Indian Lands DEBRIS REGION 9..... Torres Martinez Reservation Illegal Dump Site Locations

ODI_____Open Dump Inventory
IHS OPEN DUMPS_____Open Dumps on Indian Land

Local Lists of Hazardous waste / Contaminated Sites

US HIST CDL..... Delisted National Clandestine Laboratory Register

HIST Cal-Sites Historical Calsites Database

SCH...... School Property Evaluation Program

CDL...... Clandestine Drug Labs Toxic Pits...... Toxic Pits Cleanup Act Sites

US CDL...... National Clandestine Laboratory Register

Local Lists of Registered Storage Tanks

SWEEPS UST..... SWEEPS UST Listing

HIST UST..... Hazardous Substance Storage Container Database

CA FID UST..... Facility Inventory Database

Local Land Records

LIENS..... Environmental Liens Listing LIENS 2..... CERCLA Lien Information DEED...... Deed Restriction Listing

Records of Emergency Release Reports

HMIRS..... Hazardous Materials Information Reporting System CHMIRS...... California Hazardous Material Incident Report System

LDS..... Land Disposal Sites Listing MCS..... Military Cleanup Sites Listing SPILLS 90...... SPILLS 90 data from FirstSearch

Other Ascertainable Records

RCRA NonGen / NLR______ RCRA - Non Generators / No Longer Regulated

FUDS..... Formerly Used Defense Sites DOD..... Department of Defense Sites

SCRD DRYCLEANERS...... State Coalition for Remediation of Drycleaners Listing

US FIN ASSUR..... Financial Assurance Information EPA WATCH LIST..... EPA WATCH LIST

2020 COR ACTION.......... 2020 Corrective Action Program List

TSCA..... Toxic Substances Control Act

TRIS...... Toxic Chemical Release Inventory System

SSTS..... Section 7 Tracking Systems ROD...... Records Of Decision RMP..... Risk Management Plans

RAATS......RCRA Administrative Action Tracking System

PRP..... Potentially Responsible Parties PADS...... PCB Activity Database System

ICIS...... Integrated Compliance Information System

FTTS......FIFŘA/ TSCA Tracking System - FIFŘA (Federal Insecticide, Fungicide, & Rodenticide

Act)/TSCA (Toxic Substances Control Act)

MLTS..... Material Licensing Tracking System COAL ASH DOE..... Steam-Electric Plant Operation Data

COAL ASH EPA..... Coal Combustion Residues Surface Impoundments List

PCB TRANSFORMER...... PCB Transformer Registration Database

RADINFO...... Radiation Information Database

HIST FTTS..... FIFRA/TSCA Tracking System Administrative Case Listing

DOT OPS..... Incident and Accident Data

CONSENT...... Superfund (CERCLA) Consent Decrees

INDIAN RESERV..... Indian Reservations

FUSRAP..... Formerly Utilized Sites Remedial Action Program

UMTRA..... Uranium Mill Tailings Sites

LEAD SMELTERS..... Lead Smelter Sites

US AIRS...... Aerometric Information Retrieval System Facility Subsystem

US MINES..... Mines Master Index File

ABANDONED MINES..... Abandoned Mines

FINDS...... Facility Index System/Facility Registry System

UXO...... Unexploded Ordnance Sites

DOCKET HWC..... Hazardous Waste Compliance Docket Listing Enforcement & Compliance History Information

FUELS PROGRAM..... EPA Fuels Program Registered Listing

CA BOND EXP. PLAN..... Bond Expenditure Plan

Cortese "Cortese" Hazardous Waste & Substances Sites List CUPA Listings CUPA Resources List

DRYCLEANERS..... Cleaner Facilities EMI..... Emissions Inventory Data ENF..... Enforcement Action Listing

Financial Assurance Information Listing

HAZNET..... Facility and Manifest Data

ICE.....ICE

HWP..... EnviroStor Permitted Facilities Listing

HWT...... Registered Hazardous Waste Transporter Database

MINES..... Mines Site Location Listing

MWMP..... Medical Waste Management Program Listing

NPDES...... NPDES Permits Listing

PEST LIC..... Pesticide Regulation Licenses Listing PROC...... Certified Processors Database Notify 65..... Proposition 65 Records

CONTRA COSTA CO. SITE LISTE List

UIC Listing

WASTEWATER PITS...... Oil Wastewater Pits Listing WDS______ Waste Discharge System WIP_____ Well Investigation Program Case List

EDR HIGH RISK HISTORICAL RECORDS

EDR Exclusive Records

EDR MGP..... EDR Proprietary Manufactured Gas Plants

EDR RECOVERED GOVERNMENT ARCHIVES

Exclusive Recovered Govt. Archives

RGA LF...... Recovered Government Archive Solid Waste Facilities List

RGA LUST...... Recovered Government Archive Leaking Underground Storage Tank

SURROUNDING SITES: SEARCH RESULTS

Surrounding sites were identified in the following databases.

Elevations have been determined from the USGS Digital Elevation Model and should be evaluated on a relative (not an absolute) basis. Relative elevation information between sites of close proximity should be field verified. Sites with an elevation equal to or higher than the target property have been differentiated below from sites with an elevation lower than the target property.

Page numbers and map identification numbers refer to the EDR Radius Map report where detailed data on individual sites can be reviewed.

Sites listed in **bold italics** are in multiple databases.

Unmappable (orphan) sites are not considered in the foregoing analysis.

STANDARD ENVIRONMENTAL RECORDS

State and tribal leaking storage tank lists

LUST: Leaking Underground Storage Tank (LUST) Sites included in GeoTracker. GeoTracker is the Water Boards data management system for sites that impact, or have the potential to impact, water quality in California, with emphasis on groundwater.

A review of the LUST list, as provided by EDR, has revealed that there are 2 LUST sites within approximately 0.5 miles of the target property.

Lower Elevation	Address	Direction / Distance	Map ID	Page
MOREHOUSE PROPERTY	100 PRICE LN	NNE 1/4 - 1/2 (0.496 mi.)	3	8
Database: LUST REG 2, Date of G	Sovernment Version: 09/30/2004			
Database: LUST, Date of Government	nent Version: 06/12/2017			
Status: Completed - Case Closed				
Facility Id: 07-0213				
Facility Status: Case Closed				
Global Id: T0601300198				
date9: 4/14/1995				
UNOCAL	1900 OAK PARK BLVD	S 1/4 - 1/2 (0.496 mi.)	4	10
Database: LUST REG 2, Date of G Database: LUST, Date of Governm		, ,		
Status: Completed - Case Closed				

Facility Id: 07-0352 Facility Status: Case Closed Global Id: T0601300330 date9: 6/10/1997

ADDITIONAL ENVIRONMENTAL RECORDS

Other Ascertainable Records

HIST CORTESE: The sites for the list are designated by the State Water Resource Control Board [LUST], the Integrated Waste Board [SWF/LS], and the Department of Toxic Substances Control [CALSITES]. This listing is no longer updated by the state agency.

A review of the HIST CORTESE list, as provided by EDR, and dated 04/01/2001 has revealed that there are 2 HIST CORTESE sites within approximately 0.5 miles of the target property.

Lower Elevation	Address	Direction / Distance	Map ID	Page	
MOREHOUSE PROPERTY Reg ld: 07-0213	100 PRICE LN	NNE 1/4 - 1/2 (0.496 mi.)	3	8	
UNOCAL Rea ld: 07-0352	1900 OAK PARK BLVD	S 1/4 - 1/2 (0.496 mi.)	4	10	

EDR HIGH RISK HISTORICAL RECORDS

EDR Exclusive Records

EDR Hist Auto: EDR has searched selected national collections of business directories and has collected listings of potential gas station/filling station/service station sites that were available to EDR researchers. EDR's review was limited to those categories of sources that might, in EDR's opinion, include gas station/filling station/service station establishments. The categories reviewed included, but were not limited to gas, gas station, gasoline station, filling station, auto, automobile repair, auto service station, service station, etc. This database falls within a category of information EDR classifies as "High Risk Historical Records", or HRHR. EDR's HRHR effort presents unique and sometimes proprietary data about past sites and operations that typically create environmental concerns, but may not show up in current government records searches.

A review of the EDR Hist Auto list, as provided by EDR, has revealed that there is 1 EDR Hist Auto site within approximately 0.125 miles of the target property.

Equal/Higher Elevation	Address	Direction / Distance	Map ID	Page
RAMS GLASS CO	95 OAK VUE RD	WNW 0 - 1/8 (0.120 mi.)	2	8

EDR Hist Cleaner: EDR has searched selected national collections of business directories and has collected listings of potential dry cleaner sites that were available to EDR researchers. EDR's review was limited to those categories of sources that might, in EDR's opinion, include dry cleaning establishments. The categories reviewed included, but were not limited to dry cleaners, cleaners, laundry, laundromat, cleaning/laundry, wash & dry etc. This database falls within a category of information EDR classifies as "High Risk Historical Records", or HRHR. EDR's HRHR effort presents unique and sometimes proprietary data about past sites and operations that typically create environmental concerns, but may not show up in current government records searches.

A review of the EDR Hist Cleaner list, as provided by EDR, has revealed that there is 1 EDR Hist Cleaner site within approximately 0.125 miles of the target property.

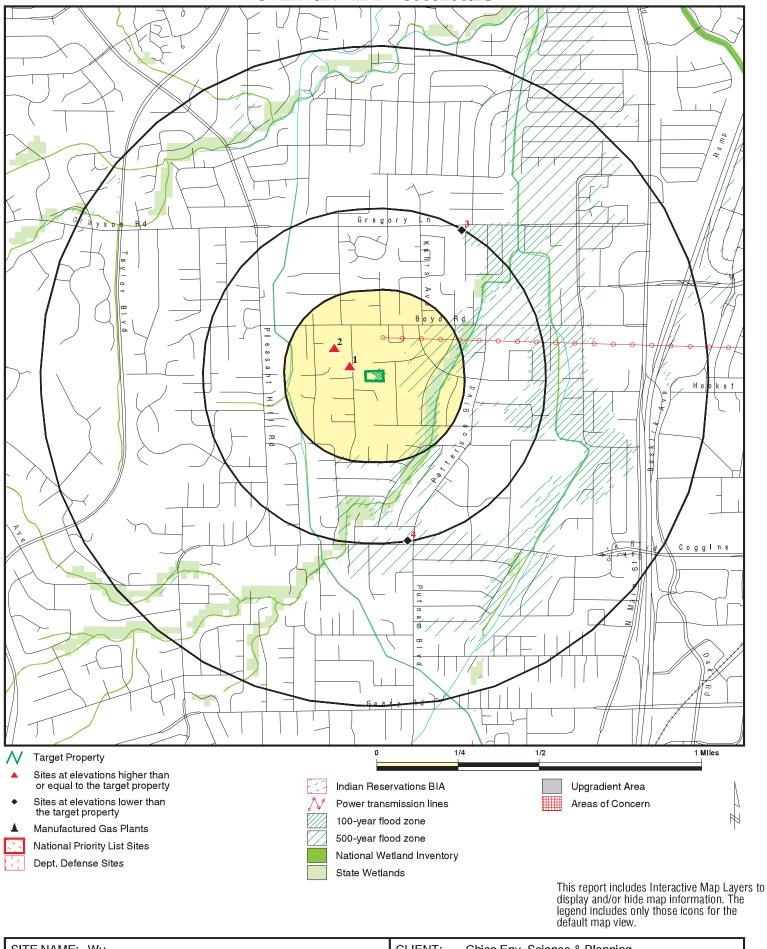
Equal/Higher Elevation	Address	Direction / Distance	Map ID	Page
ALLIANCE UPHOLSTERY	109 OAKVUE RD	WNW 0 - 1/8 (0.051 mi.)	1	8

Due to poor or in	adequate address	information, the	following sites	were not mapped.	Count: 1 records.

 Site Name
 Database(s)

 HOOKSTON STATION
 ENVIROSTOR

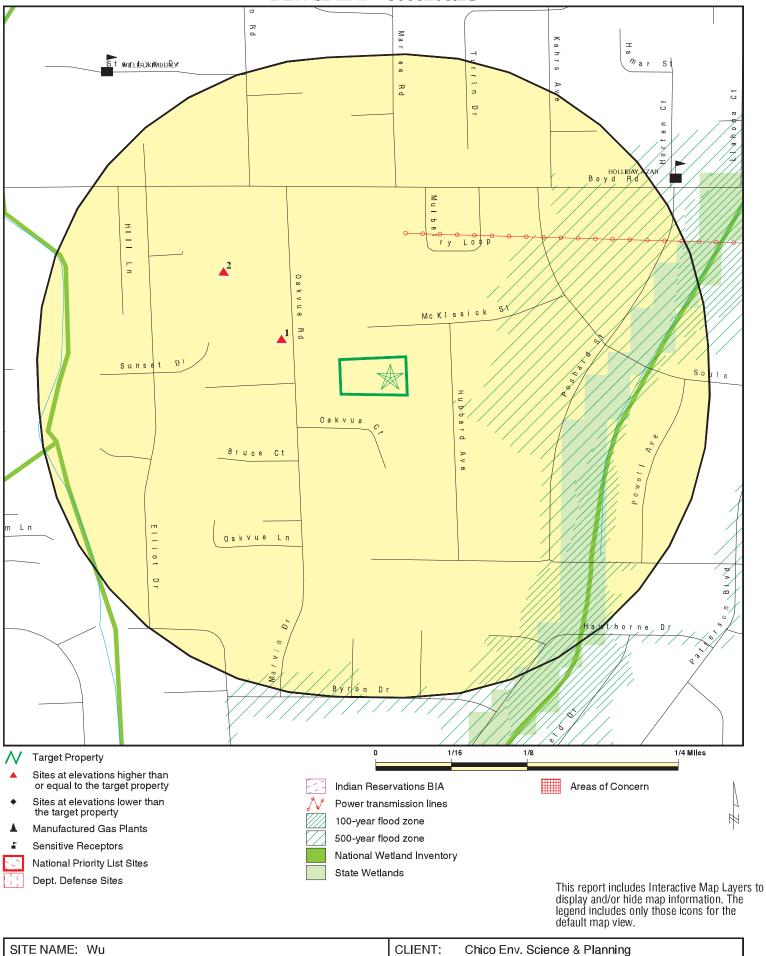
OVERVIEW MAP - 5068206.2S



SITE NAME: Wu CLIENT: Chico Env. CONTACT: John Lane Chico Env. Science & Planning ADDRESS: KISKA CT

PLEASANT HILL CA 94523 INQUIRY#: 5068206.2s LAT/LONG: 37.941219 / 122.07544 DATE: October 05, 2017 12:20 pm

DETAIL MAP - 5068206.2S



SITE NAME: Wu
ADDRESS: KISKA CT
CONTACT: John Lane

PLEASANT HILL CA 94523 INQUIRY #: 5068206.2s LAT/LONG: 37.941219 / 122.07544 DATE: October 05, 2017 12:24 pm

Database	Search Distance (Miles)	Target Property	< 1/8	1/8 - 1/4	1/4 - 1/2	1/2 - 1	> 1	Total Plotted	
STANDARD ENVIRONMENTAL RECORDS									
Federal NPL site list									
NPL Proposed NPL NPL LIENS	1.000 1.000 0.001		0 0 0	0 0 NR	0 0 NR	0 0 NR	NR NR NR	0 0 0	
Federal Delisted NPL sit	e list								
Delisted NPL	1.000		0	0	0	0	NR	0	
Federal CERCLIS list									
FEDERAL FACILITY SEMS	0.500 0.500		0 0	0 0	0 0	NR NR	NR NR	0 0	
Federal CERCLIS NFRA	P site list								
SEMS-ARCHIVE	0.500		0	0	0	NR	NR	0	
Federal RCRA CORRACTS facilities list									
CORRACTS	1.000		0	0	0	0	NR	0	
Federal RCRA non-COR	RACTS TSD fa	acilities list							
RCRA-TSDF	0.500		0	0	0	NR	NR	0	
Federal RCRA generator	rs list								
RCRA-LQG RCRA-SQG RCRA-CESQG	0.250 0.250 0.250		0 0 0	0 0 0	NR NR NR	NR NR NR	NR NR NR	0 0 0	
Federal institutional con engineering controls reg									
LUCIS US ENG CONTROLS US INST CONTROL	0.500 0.500 0.500		0 0 0	0 0 0	0 0 0	NR NR NR	NR NR NR	0 0 0	
Federal ERNS list									
ERNS	0.001		0	NR	NR	NR	NR	0	
State- and tribal - equiva	alent NPL								
RESPONSE	1.000		0	0	0	0	NR	0	
State- and tribal - equiva	alent CERCLIS	;							
ENVIROSTOR	1.000		0	0	0	0	NR	0	
State and tribal landfill a solid waste disposal site									
SWF/LF	0.500		0	0	0	NR	NR	0	
State and tribal leaking	storage tank li	ists							
LUST	0.500		0	0	2	NR	NR	2	

	Search Distance	Target						Total
Database	(Miles)	Property	< 1/8	1/8 - 1/4	1/4 - 1/2	1/2 - 1	> 1	Plotted
INDIAN LUST SLIC	0.500 0.500		0	0 0	0 0	NR NR	NR NR	0 0
State and tribal registere	d storage tar	nk lists						
FEMA UST	0.250		0	0	NR	NR	NR	0
UST AST	0.250 0.250		0 0	0 0	NR NR	NR NR	NR NR	0 0
INDIAN UST	0.250		ő	Ö	NR	NR	NR	Ö
State and tribal voluntary	cleanup site	es						
VCP	0.500		0	0	0	NR	NR	0
INDIAN VCP	0.500		0	0	0	NR	NR	0
State and tribal Brownfie	lds sites							
BROWNFIELDS	0.500		0	0	0	NR	NR	0
ADDITIONAL ENVIRONMEN	TAL RECORDS	<u>s</u>						
Local Brownfield lists								
US BROWNFIELDS	0.500		0	0	0	NR	NR	0
Local Lists of Landfill / S Waste Disposal Sites	olid							
WMUDS/SWAT	0.500		0	0	0	NR	NR	0
SWRCY HAULERS	0.500 0.001		0 0	0 NR	0 NR	NR NR	NR NR	0 0
INDIAN ODI	0.500		0	0	0	NR	NR	0
DEBRIS REGION 9	0.500		Ō	0	0	NR	NR	Ō
ODI	0.500		0 0	0	0	NR	NR	0
IHS OPEN DUMPS	0.500		U	0	0	NR	NR	0
Local Lists of Hazardous Contaminated Sites	waste /							
US HIST CDL	0.001		0	NR	NR	NR	NR	0
HIST Cal-Sites SCH	1.000 0.250		0 0	0 0	0 NR	0 NR	NR NR	0 0
CDL	0.001		Ö	NR	NR	NR	NR	Ö
Toxic Pits	1.000		0 0	0	0	0	NR	0
US CDL Local Lists of Registered	0.001 Storogo Tor	ako	U	NR	NR	NR	NR	0
_	-	ino	0	0	ND	ND	ND	0
SWEEPS UST HIST UST	0.250 0.250		0 0	0 0	NR NR	NR NR	NR NR	0 0
CA FID UST	0.250		0	0	NR	NR	NR	0
Local Land Records								
LIENS	0.001		0	NR	NR	NR	NR	0
LIENS 2 DEED	0.001 0.500		0 0	NR 0	NR 0	NR NR	NR NR	0 0
		r40	U	J	J	INIT	INIX	J
Records of Emergency R HMIRS	0.001	ııs	0	NR	NR	NR	NR	0
LIMINO	0.001		U	INIX	INE	INE	INIX	U

Database	Search Distance (Miles)	Target Property	< 1/8	1/8 - 1/4	1/4 - 1/2	<u>1/2 - 1</u>	<u>> 1</u>	Total Plotted
CHMIRS	0.001		0	NR	NR	NR	NR	0
LDS	0.001		0	NR	NR	NR	NR	0
MCS	0.001		0	NR	NR	NR	NR	0
SPILLS 90	0.001		0	NR	NR	NR	NR	0
Other Ascertainable Rec	ords							
RCRA NonGen / NLR	0.250		0	0	NR	NR	NR	0
FUDS	1.000		0	0	0	0	NR	0
DOD	1.000		0	0	0	0	NR	0
SCRD DRYCLEANERS	0.500		0	0	0	NR	NR	0
US FIN ASSUR	0.001		0	NR	NR	NR	NR	0
EPA WATCH LIST	0.001		0	NR	NR	NR	NR	0
2020 COR ACTION	0.250		0	0	NR	NR	NR	0
TSCA TRIS	0.001		0 0	NR NR	NR NR	NR NR	NR	0
SSTS	0.001 0.001		0	NR NR	NR NR	NR NR	NR NR	0 0
ROD	1.000		0	0	0	0	NR NR	0
RMP	0.001		0	NR	NR	NR	NR	0
RAATS	0.001		0	NR	NR	NR	NR	0
PRP	0.001		0	NR	NR	NR	NR	0
PADS	0.001		Ö	NR	NR	NR	NR	0
ICIS	0.001		Ö	NR	NR	NR	NR	Ö
FTTS	0.001		Ö	NR	NR	NR	NR	Ö
MLTS	0.001		0	NR	NR	NR	NR	0
COAL ASH DOE	0.001		0	NR	NR	NR	NR	0
COAL ASH EPA	0.500		0	0	0	NR	NR	0
PCB TRANSFORMER	0.001		0	NR	NR	NR	NR	0
RADINFO	0.001		0	NR	NR	NR	NR	0
HIST FTTS	0.001		0	NR	NR	NR	NR	0
DOT OPS	0.001		0	NR	NR	NR	NR	0
CONSENT	1.000		0	0	0	0	NR	0
INDIAN RESERV	0.001		0	NR	NR	NR	NR	0
FUSRAP	1.000		0	0	0	0	NR	0
UMTRA LEAD SMELTERS	0.500 0.001		0 0	0 NR	0 NR	NR NR	NR NR	0 0
US AIRS	0.001		0	NR	NR	NR	NR	0
US MINES	0.250		0	0	NR	NR	NR	0
ABANDONED MINES	0.001		0	NR	NR	NR	NR	0
FINDS	0.001		Ö	NR	NR	NR	NR	Ö
UXO	1.000		Ö	0	0	0	NR	Ö
DOCKET HWC	0.001		Ö	NR	NR	NR	NR	Ö
ECHO	0.001		0	NR	NR	NR	NR	0
FUELS PROGRAM	0.250		0	0	NR	NR	NR	0
CA BOND EXP. PLAN	1.000		0	0	0	0	NR	0
Cortese	0.500		0	0	0	NR	NR	0
CUPA Listings	0.250		0	0	NR	NR	NR	0
DRYCLEANERS	0.250		0	0	NR	NR	NR	0
EMI	0.001		0	NR	NR	NR	NR	0
ENF	0.001		0	NR	NR	NR	NR	0
Financial Assurance	0.001		0	NR	NR	NR	NR	0
HAZNET	0.001		0	NR	NR	NR	NR	0

Database	Search Distance (Miles)	Target Property	< 1/8	1/8 - 1/4	1/4 - 1/2	1/2 - 1	> 1	Total Plotted
ICE	0.001		0	NR	NR	NR	NR	0
HIST CORTESE	0.500		0	0	2	NR	NR	2
HWP	1.000		0	0	0	0	NR	0
HWT	0.250		0	0	NR	NR	NR	0
MINES	0.001		0	NR	NR	NR	NR	0
MWMP	0.250		0	0	NR	NR	NR	0
NPDES	0.001		0	NR	NR	NR	NR	0
PEST LIC	0.001		0	NR	NR	NR	NR	0
PROC	0.500		0	0	0	NR	NR	0
Notify 65	1.000		0	0	0	0	NR	0
CONTRA COSTA CO. SIT			0	0	NR	NR	NR	0
UIC	0.001		0	NR	NR	NR	NR	0
WASTEWATER PITS	0.500		0	0 ND	0 NR	NR NR	NR	0
WDS WIP	0.001 0.250		0 0	NR 0	NR NR	NR NR	NR NR	0 0
VVIP	0.250		U	U	INIX	INIX	INIX	U
EDR HIGH RISK HISTORICA	L RECORDS							
EDR Exclusive Records								
EDR MGP	1.000		0	0	0	0	NR	0
EDR Hist Auto	0.125		1	NR	NR	NR	NR	1
EDR Hist Cleaner	0.125		1	NR	NR	NR	NR	1
EDR RECOVERED GOVERNMENT ARCHIVES								
Exclusive Recovered Go	ut Arabiyas							
Exclusive Recovered Go	vi. Archives							
RGA LF	0.001		0	NR	NR	NR	NR	0
RGA LUST	0.001		0	NR	NR	NR	NR	0
- Totals		0	2	0	4	0	0	6

NOTES:

TP = Target Property

NR = Not Requested at this Search Distance

Sites may be listed in more than one database

Map ID MAP FINDINGS Direction

EDR ID Number Distance Elevation Site **EPA ID Number** Database(s)

ALLIANCE UPHOLSTERY & CPT CARE EDR Hist Cleaner 1018571293

N/A

109 OAKVUE RD < 1/8 PLEASANT HILL, CA 94523

0.051 mi. 269 ft.

WNW

EDR Hist Cleaner Relative:

Higher

Year: Name: Type:

Actual: 1994 ALLIANCE UPHOLSTERY & CPT CARE Carpet And Upholstery Cleaning On Customer Premises 88 ft. 2000

Carpet And Upholstery Cleaning On Customer Premises ALLIANCE UPHOLSTERY & CPT CARE 2001 ALLIANCE UPHOLSTERY & CPT CARE Carpet And Upholstery Cleaning On Customer Premises Carpet And Upholstery Cleaning On Customer Premises 2002 ALLIANCE UPHOLSTERY & CPT CARE 2003 Carpet And Upholstery Cleaning On Customer Premises ALLIANCE UPHOLSTERY & CPT CARE ALLIANCE UPHOLSTERY & CPT CARE Carpet And Upholstery Cleaning On Customer Premises 2004 2005 ALLIANCE UPHOLSTERY & CPT CARE Carpet And Upholstery Cleaning On Customer Premises

RAMS GLASS CO EDR Hist Auto 1021223505

N/A

WNW 95 OAK VUE RD

CONCORD, CA 94523 < 1/8

0.120 mi. 635 ft.

EDR Hist Auto Relative:

Higher

Year: Name: Type:

Actual: 1991 RAMS GLASS CO Automotive Repair Shops, NEC 91 ft. RAMS GLASS CO Automotive Repair Shops, NEC 1992

1993 RAMS GLASS CO Automotive Repair Shops, NEC 1994 RAMS GLASS CO Automotive Repair Shops, NEC

MOREHOUSE PROPERTY LUST S100223825

NNE **HIST CORTESE** 100 PRICE LN N/A 1/4-1/2 **CONTRA COSTA CO. SITE LIST** PLEASANT HILL, CA 94523

0.496 mi. 2620 ft.

LUST: Relative: Region: STATE Lower Global Id:

T0601300198 Actual: 37.9477369 Latitude: 54 ft. Longitude: -122.070803 Case Type: LUST Cleanup Site Status: Completed - Case Closed

Status Date: 04/14/1995

Lead Agency: SAN FRANCISCO BAY RWQCB (REGION 2)

Case Worker: Not reported

Local Agency: **CONTRA COSTA COUNTY**

RB Case Number: 07-0213 LOC Case Number: 71164 File Location: Not reported Potential Media Affect: Soil Potential Contaminants of Concern: Gasoline Site History: Not reported

Click here to access the California GeoTracker records for this facility:

Contact:

Global Id: T0601300198 Map ID MAP FINDINGS

Direction Distance

Elevation Site Database(s) EPA ID Number

MOREHOUSE PROPERTY (Continued)

S100223825

EDR ID Number

Contact Type: Local Agency Caseworker

Contact Name: SUE LOYD

Organization Name: CONTRA COSTA COUNTY Address: 4333 PACHECO BLVD.

City: MARTINEZ

Email: sloyd@hsd.co.contra-costa.ca.us

Phone Number: Not reported

Status History:

Global Id: T0601300198

Status: Completed - Case Closed

Status Date: 04/14/1995

Global Id: T0601300198

Status: Open - Case Begin Date

Status Date: 05/21/1990

Regulatory Activities:

 Global Id:
 T0601300198

 Action Type:
 Other

 Date:
 05/21/1990

 Action:
 Leak Reported

 Global Id:
 T0601300198

 Action Type:
 RESPONSE

 Date:
 05/24/1990

Action: Other Report / Document

 Global Id:
 T0601300198

 Action Type:
 ENFORCEMENT

 Date:
 04/14/1995

Action: File Review - Closure

 Global Id:
 T0601300198

 Action Type:
 Other

 Date:
 05/21/1990

 Action:
 Leak Discovery

 Global Id:
 T0601300198

 Action Type:
 Other

 Date:
 05/21/1990

 Action:
 Leak Stopped

LUST REG 2:

Region: 2
Facility Id: 07-0213
Facility Status: Case Closed
Case Number: 71164
How Discovered: Tank Closure
Leak Cause: Structure Failure

Leak Source: Tank
Date Leak Confirmed: Not reported
Oversight Program: LUST

Prelim. Site Assesment Wokplan Submitted: Not reported Preliminary Site Assesment Began: Not reported

Map ID MAP FINDINGS

Direction Distance

Distance Elevation Site EDR ID Number

Database(s) EPA ID Number

MOREHOUSE PROPERTY (Continued)

S100223825

Pollution Characterization Began: Not reported Pollution Remediation Plan Submitted: Not reported Date Remediation Action Underway: Not reported Date Post Remedial Action Monitoring Began: Not reported

HIST CORTESE:

Region: CORTESE
Facility County Code: 7
Reg By: LTNKA
Reg Id: 07-0213

CONTRA COSTA CO. SITE LIST:

Facility ID: FA0027938

Billing Status: INACTIVE, NON-BILLABLE
Program Status: CONTRA COSTA CO. SITE LIST
Program/Elements: UNDERGROUND STORAGE TANK SITE

Region: CONTRA COSTA

Cupa Number: 771164

UNOCAL LUST 1000167391

South 1900 OAK PARK BLVD SWEEPS UST N/A 1/4-1/2 PLEASANT HILL, CA 94523 HIST CORTESE 0.496 mi. CONTRA COSTA CO. SITE LIST

2621 ft.

2621 ft.

Relative: LUST:
Lower Region: STATE

Status Date: 06/10/1997

Lead Agency: SAN FRANCISCO BAY RWQCB (REGION 2)

Case Worker: Not reported

Local Agency: CONTRA COSTA COUNTY

RB Case Number: 07-0352 LOC Case Number: 20267 File Location: Not reported

Potential Media Affect: Aquifer used for drinking water supply

Potential Contaminants of Concern: Gasoline
Site History: Not reported

Click here to access the California GeoTracker records for this facility:

Contact:

Global Id: T0601300330

Contact Type: Local Agency Caseworker

Contact Name: SUE LOYD

Organization Name: CONTRA COSTA COUNTY Address: 4333 PACHECO BLVD.

City: MARTINEZ

Email: sloyd@hsd.co.contra-costa.ca.us

Phone Number: Not reported

Status History:

Global Id: T0601300330

MAP FINDINGS Map ID

Direction Distance

EDR ID Number Elevation Site Database(s) **EPA ID Number**

UNOCAL (Continued) 1000167391

Status: Completed - Case Closed

06/10/1997 Status Date:

Global Id: T0601300330

Status: Open - Case Begin Date

04/03/1987 Status Date:

T0601300330 Global Id:

Status: Open - Site Assessment

Status Date: 04/08/1988

T0601300330 Global Id:

Open - Site Assessment Status:

Status Date: 02/28/1989

Regulatory Activities:

Global Id: T0601300330 Action Type: Other Date: 04/03/1987 Action: Leak Reported

T0601300330 Global Id: Action Type: Other 04/03/1987 Date: Leak Discovery Action:

Global Id: T0601300330 Action Type: Other 04/03/1987 Date: Leak Stopped Action:

LUST REG 2:

2 Region: Facility Id: 07-0352 Facility Status: Case Closed Case Number: 20267 How Discovered: Tank Closure Structure Failure Leak Cause:

Leak Source: Tank Date Leak Confirmed: Not reported Oversight Program: LUST

Prelim. Site Assesment Wokplan Submitted: Not reported Preliminary Site Assesment Began: 4/8/1988 Pollution Characterization Began: 2/28/1989 Pollution Remediation Plan Submitted: Not reported Date Remediation Action Underway: Not reported Date Post Remedial Action Monitoring Began: Not reported

SWEEPS UST:

Status: Not reported 20267 Comp Number: Number: Not reported Board Of Equalization: 44-001057 Referral Date: Not reported Action Date: Not reported

Map ID MAP FINDINGS

Direction
Distance
Elevation

evation Site Database(s) EPA ID Number

UNOCAL (Continued) 1000167391

Created Date: Not reported Owner Tank Id: Not reported

SWRCB Tank Id: 07-000-020267-000001

Tank Status: Not reported
Capacity: 9940
Active Date: Not reported
Tank Use: M.V. FUEL
STG: PRODUCT
Content: REG UNLEADED

Number Of Tanks: 6

Status: Not reported Comp Number: 20267 Number: Not reported 44-001057 Board Of Equalization: Referral Date: Not reported Action Date: Not reported Created Date: Not reported Owner Tank Id: Not reported

SWRCB Tank ld: 07-000-020267-000002

Tank Status: Not reported
Capacity: 9940
Active Date: Not reported
Tank Use: M.V. FUEL
STG: PRODUCT
Content: REG UNLEADED
Number Of Tanks: Not reported

Status: Not reported 20267 Comp Number: Not reported Number: Board Of Equalization: 44-001057 Referral Date: Not reported Action Date: Not reported Not reported Created Date: Not reported Owner Tank Id:

SWRCB Tank Id: 07-000-020267-000003

Tank Status: Not reported
Capacity: 9940
Active Date: Not reported
Tank Use: M.V. FUEL
STG: PRODUCT
Content: REG UNLEADED
Number Of Tanks: Not reported

Status: Not reported Comp Number: 20267 Number: Not reported Board Of Equalization: 44-001057 Referral Date: Not reported Not reported Action Date: Created Date: Not reported Not reported Owner Tank Id:

SWRCB Tank Id: 07-000-020267-000004

Tank Status: Not reported Capacity: 12000
Active Date: Not reported

EDR ID Number

Map ID MAP FINDINGS

Direction Distance

Elevation Site Database(s) EPA ID Number

UNOCAL (Continued) 1000167391

Tank Use: M.V. FUEL
STG: PRODUCT
Content: REG UNLEADED
Number Of Tanks: Not reported

Status: Not reported
Comp Number: 20267
Number: Not reported
Board Of Equalization: 44-001057
Referral Date: Not reported
Action Date: Not reported
Created Date: Not reported
Owner Tank Id: Not reported

SWRCB Tank ld: 07-000-020267-000005

Tank Status: Not reported
Capacity: 12000
Active Date: Not reported
Tank Use: M.V. FUEL
STG: PRODUCT
Content: REG UNLEADED
Number Of Tanks: Not reported

Status: Not reported Comp Number: 20267 Number: Not reported 44-001057 Board Of Equalization: Not reported Referral Date: Action Date: Not reported Not reported Created Date: Owner Tank Id: Not reported

SWRCB Tank Id: 07-000-020267-000006

Tank Status: Not reported
Capacity: 10000
Active Date: Not reported
Tank Use: M.V. FUEL
STG: PRODUCT
Content: DIESEL
Number Of Tanks: Not reported

HIST CORTESE:

Region: CORTESE Facility County Code: 7
Reg By: LTNKA
Reg Id: 07-0352

CONTRA COSTA CO. SITE LIST:

Facility ID: FA0031908

Billing Status: INACTIVE, NON-BILLABLE
Program Status: CONTRA COSTA CO. SITE LIST

Program/Elements: UNDERGROUND STORAGE TANK SITE

Region: CONTRA COSTA

Cupa Number: 720267

EDR ID Number

Count: 1 records. ORPHAN SUMMARY

City	EDR ID	Site Name	Site Address	Zip	Database(s)
PLEASANT HILL	S116165429	HOOKSTON STATION	HOOKSTON & BANCROFT ROADS	94523	ENVIROSTOR

GOVERNMENT RECORDS SEARCHED / DATA CURRENCY TRACKING

To maintain currency of the following federal and state databases, EDR contacts the appropriate governmental agency on a monthly or quarterly basis, as required.

Number of Days to Update: Provides confirmation that EDR is reporting records that have been updated within 90 days from the date the government agency made the information available to the public.

STANDARD ENVIRONMENTAL RECORDS

Federal NPL site list

NPL: National Priority List

National Priorities List (Superfund). The NPL is a subset of CERCLIS and identifies over 1,200 sites for priority cleanup under the Superfund Program. NPL sites may encompass relatively large areas. As such, EDR provides polygon coverage for over 1,000 NPL site boundaries produced by EPA's Environmental Photographic Interpretation Center (EPIC) and regional EPA offices.

Date of Government Version: 05/30/2017 Source: EPA
Date Data Arrived at EDR: 06/08/2017 Telephone: N/A

Number of Days to Update: 99 Next Scheduled EDR Contact: 10/16/2017
Data Release Frequency: Quarterly

NPL Site Boundaries

Sources

EPA's Environmental Photographic Interpretation Center (EPIC)

Telephone: 202-564-7333

EPA Region 1 EPA Region 6

Telephone 617-918-1143 Telephone: 214-655-6659

EPA Region 3 EPA Region 7

Telephone 215-814-5418 Telephone: 913-551-7247

EPA Region 4 EPA Region 8

Telephone 404-562-8033 Telephone: 303-312-6774

EPA Region 5 EPA Region 9

Telephone 312-886-6686 Telephone: 415-947-4246

EPA Region 10

Telephone 206-553-8665

Proposed NPL: Proposed National Priority List Sites

A site that has been proposed for listing on the National Priorities List through the issuance of a proposed rule in the Federal Register. EPA then accepts public comments on the site, responds to the comments, and places on the NPL those sites that continue to meet the requirements for listing.

Date of Government Version: 05/30/2017 Source: EPA
Date Data Arrived at EDR: 06/09/2017 Telephone: N/A

Number of Days to Update: 98 Next Scheduled EDR Contact: 10/16/2017
Data Release Frequency: Quarterly

NPL LIENS: Federal Superfund Liens

Federal Superfund Liens. Under the authority granted the USEPA by CERCLA of 1980, the USEPA has the authority to file liens against real property in order to recover remedial action expenditures or when the property owner received notification of potential liability. USEPA compiles a listing of filed notices of Superfund Liens.

Date of Government Version: 10/15/1991 Date Data Arrived at EDR: 02/02/1994 Date Made Active in Reports: 03/30/1994

Number of Days to Update: 56

Source: EPA Telephone: 202-564-4267 Last EDR Contact: 08/15/2011

Next Scheduled EDR Contact: 11/28/2011 Data Release Frequency: No Update Planned

Federal Delisted NPL site list

Delisted NPL: National Priority List Deletions

The National Oil and Hazardous Substances Pollution Contingency Plan (NCP) establishes the criteria that the EPA uses to delete sites from the NPL. In accordance with 40 CFR 300.425.(e), sites may be deleted from the NPL where no further response is appropriate.

Date of Government Version: 05/30/2017 Date Data Arrived at EDR: 06/09/2017 Date Made Active in Reports: 09/15/2017

Number of Days to Update: 98

Source: EPA Telephone: N/A

Last EDR Contact: 07/07/2017

Next Scheduled EDR Contact: 10/16/2017 Data Release Frequency: Quarterly

Federal CERCLIS list

FEDERAL FACILITY: Federal Facility Site Information listing

A listing of National Priority List (NPL) and Base Realignment and Closure (BRAC) sites found in the Comprehensive Environmental Response, Compensation and Liability Information System (CERCLIS) Database where EPA Federal Facilities Restoration and Reuse Office is involved in cleanup activities.

Date of Government Version: 11/07/2016 Date Data Arrived at EDR: 01/05/2017 Date Made Active in Reports: 04/07/2017

Number of Days to Update: 92

Source: Environmental Protection Agency

Telephone: 703-603-8704 Last EDR Contact: 07/07/2017

Next Scheduled EDR Contact: 10/16/2017 Data Release Frequency: Varies

SEMS: Superfund Enterprise Management System

SEMS (Superfund Enterprise Management System) tracks hazardous waste sites, potentially hazardous waste sites, and remedial activities performed in support of EPA's Superfund Program across the United States. The list was formerly know as CERCLIS, renamed to SEMS by the EPA in 2015. The list contains data on potentially hazardous waste sites that have been reported to the USEPA by states, municipalities, private companies and private persons, pursuant to Section 103 of the Comprehensive Environmental Response, Compensation, and Liability Act (CERCLA). This dataset also contains sites which are either proposed to or on the National Priorities List (NPL) and the sites which are in the screening and assessment phase for possible inclusion on the NPL.

Date of Government Version: 02/07/2017 Date Data Arrived at EDR: 04/19/2017 Date Made Active in Reports: 05/05/2017

Number of Days to Update: 16

Source: EPA

Telephone: 800-424-9346 Last EDR Contact: 07/21/2017

Next Scheduled EDR Contact: 10/30/2017 Data Release Frequency: Quarterly

Federal CERCLIS NFRAP site list

SEMS-ARCHIVE: Superfund Enterprise Management System Archive

SEMS-ARCHIVE (Superfund Enterprise Management System Archive) tracks sites that have no further interest under the Federal Superfund Program based on available information. The list was formerly known as the CERCLIS-NFRAP, renamed to SEMS ARCHIVE by the EPA in 2015. EPA may perform a minimal level of assessment work at a site while it is archived if site conditions change and/or new information becomes available. Archived sites have been removed and archived from the inventory of SEMS sites. Archived status indicates that, to the best of EPA's knowledge, assessment at a site has been completed and that EPA has determined no further steps will be taken to list the site on the National Priorities List (NPL), unless information indicates this decision was not appropriate or other considerations require a recommendation for listing at a later time. The decision does not necessarily mean that there is no hazard associated with a given site; it only means that based upon available information, the location is not judged to be potential NPL site.

Date of Government Version: 02/07/2017 Date Data Arrived at EDR: 04/19/2017 Date Made Active in Reports: 05/05/2017

Number of Days to Update: 16

Source: EPA

Telephone: 800-424-9346 Last EDR Contact: 07/28/2017

Next Scheduled EDR Contact: 10/30/2017 Data Release Frequency: Quarterly

Federal RCRA CORRACTS facilities list

CORRACTS: Corrective Action Report

CORRACTS identifies hazardous waste handlers with RCRA corrective action activity.

Date of Government Version: 12/12/2016 Date Data Arrived at EDR: 12/28/2016 Date Made Active in Reports: 02/10/2017

Number of Days to Update: 44

Source: EPA

Telephone: 800-424-9346 Last EDR Contact: 09/26/2017

Next Scheduled EDR Contact: 01/08/2018 Data Release Frequency: Quarterly

Federal RCRA non-CORRACTS TSD facilities list

RCRA-TSDF: RCRA - Treatment, Storage and Disposal

RCRAInfo is EPA's comprehensive information system, providing access to data supporting the Resource Conservation and Recovery Act (RCRA) of 1976 and the Hazardous and Solid Waste Amendments (HSWA) of 1984. The database includes selective information on sites which generate, transport, store, treat and/or dispose of hazardous waste as defined by the Resource Conservation and Recovery Act (RCRA). Transporters are individuals or entities that move hazardous waste from the generator offsite to a facility that can recycle, treat, store, or dispose of the waste. TSDFs treat, store, or dispose of the waste.

Date of Government Version: 12/12/2016 Date Data Arrived at EDR: 12/28/2016 Date Made Active in Reports: 02/10/2017

Number of Days to Update: 44

Source: Environmental Protection Agency

Telephone: (415) 495-8895 Last EDR Contact: 09/26/2017

Next Scheduled EDR Contact: 01/08/2018 Data Release Frequency: Quarterly

Federal RCRA generators list

RCRA-LQG: RCRA - Large Quantity Generators

RCRAInfo is EPA's comprehensive information system, providing access to data supporting the Resource Conservation and Recovery Act (RCRA) of 1976 and the Hazardous and Solid Waste Amendments (HSWA) of 1984. The database includes selective information on sites which generate, transport, store, treat and/or dispose of hazardous waste as defined by the Resource Conservation and Recovery Act (RCRA). Large quantity generators (LQGs) generate over 1,000 kilograms (kg) of hazardous waste, or over 1 kg of acutely hazardous waste per month.

Date of Government Version: 12/12/2016 Date Data Arrived at EDR: 12/28/2016 Date Made Active in Reports: 02/10/2017

Number of Days to Update: 44

Source: Environmental Protection Agency

Telephone: (415) 495-8895 Last EDR Contact: 09/26/2017

Next Scheduled EDR Contact: 01/08/2018 Data Release Frequency: Quarterly

RCRA-SQG: RCRA - Small Quantity Generators

RCRAInfo is EPA's comprehensive information system, providing access to data supporting the Resource Conservation and Recovery Act (RCRA) of 1976 and the Hazardous and Solid Waste Amendments (HSWA) of 1984. The database includes selective information on sites which generate, transport, store, treat and/or dispose of hazardous waste as defined by the Resource Conservation and Recovery Act (RCRA). Small quantity generators (SQGs) generate between 100 kg and 1,000 kg of hazardous waste per month.

Date of Government Version: 12/12/2016 Date Data Arrived at EDR: 12/28/2016 Date Made Active in Reports: 02/10/2017

Number of Days to Update: 44

Source: Environmental Protection Agency

Telephone: (415) 495-8895 Last EDR Contact: 09/26/2017

Next Scheduled EDR Contact: 01/08/2018 Data Release Frequency: Quarterly

RCRA-CESQG: RCRA - Conditionally Exempt Small Quantity Generators

RCRAInfo is EPA's comprehensive information system, providing access to data supporting the Resource Conservation and Recovery Act (RCRA) of 1976 and the Hazardous and Solid Waste Amendments (HSWA) of 1984. The database includes selective information on sites which generate, transport, store, treat and/or dispose of hazardous waste as defined by the Resource Conservation and Recovery Act (RCRA). Conditionally exempt small quantity generators (CESQGs) generate less than 100 kg of hazardous waste, or less than 1 kg of acutely hazardous waste per month.

Date of Government Version: 12/12/2016 Date Data Arrived at EDR: 12/28/2016 Date Made Active in Reports: 02/10/2017

Number of Days to Update: 44

Source: Environmental Protection Agency

Telephone: (415) 495-8895 Last EDR Contact: 09/26/2017

Next Scheduled EDR Contact: 01/08/2018 Data Release Frequency: Varies

Federal institutional controls / engineering controls registries

LUCIS: Land Use Control Information System

LUCIS contains records of land use control information pertaining to the former Navy Base Realignment and Closure properties.

Date of Government Version: 05/22/2017 Date Data Arrived at EDR: 06/13/2017 Date Made Active in Reports: 09/15/2017

Number of Days to Update: 94

Source: Department of the Navy Telephone: 843-820-7326 Last EDR Contact: 08/10/2017

Next Scheduled EDR Contact: 11/27/2017 Data Release Frequency: Varies

US ENG CONTROLS: Engineering Controls Sites List

A listing of sites with engineering controls in place. Engineering controls include various forms of caps, building foundations, liners, and treatment methods to create pathway elimination for regulated substances to enter environmental media or effect human health.

Date of Government Version: 02/13/2017 Date Data Arrived at EDR: 02/28/2017 Date Made Active in Reports: 06/09/2017

Number of Days to Update: 101

Source: Environmental Protection Agency

Telephone: 703-603-0695 Last EDR Contact: 08/30/2017

Next Scheduled EDR Contact: 12/11/2017 Data Release Frequency: Varies

US INST CONTROL: Sites with Institutional Controls

A listing of sites with institutional controls in place. Institutional controls include administrative measures, such as groundwater use restrictions, construction restrictions, property use restrictions, and post remediation care requirements intended to prevent exposure to contaminants remaining on site. Deed restrictions are generally required as part of the institutional controls.

Date of Government Version: 02/13/2017 Date Data Arrived at EDR: 02/28/2017 Date Made Active in Reports: 06/09/2017

Number of Days to Update: 101

Source: Environmental Protection Agency

Telephone: 703-603-0695 Last EDR Contact: 08/30/2017

Next Scheduled EDR Contact: 12/11/2017 Data Release Frequency: Varies

Federal ERNS list

ERNS: Emergency Response Notification System

Emergency Response Notification System. ERNS records and stores information on reported releases of oil and hazardous substances.

Date of Government Version: 09/26/2016 Date Data Arrived at EDR: 09/29/2016 Date Made Active in Reports: 11/11/2016

Number of Days to Update: 43

Source: National Response Center, United States Coast Guard

Telephone: 202-267-2180 Last EDR Contact: 09/21/2017

Next Scheduled EDR Contact: 01/08/2018 Data Release Frequency: Annually

State- and tribal - equivalent NPL

RESPONSE: State Response Sites

Identifies confirmed release sites where DTSC is involved in remediation, either in a lead or oversight capacity. These confirmed release sites are generally high-priority and high potential risk.

Date of Government Version: 07/31/2017 Date Data Arrived at EDR: 08/01/2017 Date Made Active in Reports: 08/15/2017

Number of Days to Update: 14

Source: Department of Toxic Substances Control

Telephone: 916-323-3400 Last EDR Contact: 08/01/2017

Next Scheduled EDR Contact: 11/13/2017 Data Release Frequency: Quarterly

State- and tribal - equivalent CERCLIS

ENVIROSTOR: EnviroStor Database

The Department of Toxic Substances Control's (DTSC's) Site Mitigation and Brownfields Reuse Program's (SMBRP's) EnviroStor database identifes sites that have known contamination or sites for which there may be reasons to investigate further. The database includes the following site types: Federal Superfund sites (National Priorities List (NPL)); State Response, including Military Facilities and State Superfund; Voluntary Cleanup; and School sites. EnviroStor provides similar information to the information that was available in CalSites, and provides additional site information, including, but not limited to, identification of formerly-contaminated properties that have been released for reuse, properties where environmental deed restrictions have been recorded to prevent inappropriate land uses, and risk characterization information that is used to assess potential impacts to public health and the environment at contaminated sites.

Date of Government Version: 07/31/2017 Date Data Arrived at EDR: 08/01/2017 Date Made Active in Reports: 08/15/2017

Number of Days to Update: 14

Source: Department of Toxic Substances Control

Telephone: 916-323-3400 Last EDR Contact: 08/01/2017

Next Scheduled EDR Contact: 11/13/2017 Data Release Frequency: Quarterly

State and tribal landfill and/or solid waste disposal site lists

SWF/LF (SWIS): Solid Waste Information System

Active, Closed and Inactive Landfills. SWF/LF records typically contain an inventory of solid waste disposal facilities or landfills. These may be active or inactive facilities or open dumps that failed to meet RCRA Section 4004 criteria for solid waste landfills or disposal sites.

Date of Government Version: 08/14/2017 Date Data Arrived at EDR: 08/17/2017 Date Made Active in Reports: 09/21/2017

Number of Days to Update: 35

Source: Department of Resources Recycling and Recovery

Telephone: 916-341-6320 Last EDR Contact: 08/17/2017

Next Scheduled EDR Contact: 11/27/2017 Data Release Frequency: Quarterly

State and tribal leaking storage tank lists

LUST REG 7: Leaking Underground Storage Tank Case Listing

Leaking Underground Storage Tank locations. Imperial, Riverside, San Diego, Santa Barbara counties.

Date of Government Version: 02/26/2004 Date Data Arrived at EDR: 02/26/2004 Date Made Active in Reports: 03/24/2004

Number of Days to Update: 27

Source: California Regional Water Quality Control Board Colorado River Basin Region (7)

Telephone: 760-776-8943 Last EDR Contact: 08/01/2011

Next Scheduled EDR Contact: 11/14/2011 Data Release Frequency: No Update Planned

LUST: Leaking Underground Fuel Tank Report (GEOTRACKER)

Leaking Underground Storage Tank (LUST) Sites included in GeoTracker. GeoTracker is the Water Boards data management system for sites that impact, or have the potential to impact, water quality in California, with emphasis on groundwater.

Date of Government Version: 06/12/2017 Date Data Arrived at EDR: 06/14/2017 Date Made Active in Reports: 08/22/2017

Number of Days to Update: 69

Source: State Water Resources Control Board

Telephone: see region list Last EDR Contact: 09/12/2017

Next Scheduled EDR Contact: 12/25/2017 Data Release Frequency: Quarterly

LUST REG 9: Leaking Underground Storage Tank Report

Orange, Riverside, San Diego counties. For more current information, please refer to the State Water Resources Control Board's LUST database.

Date of Government Version: 03/01/2001 Date Data Arrived at EDR: 04/23/2001 Date Made Active in Reports: 05/21/2001

Number of Days to Update: 28

Source: California Regional Water Quality Control Board San Diego Region (9)

Telephone: 858-637-5595 Last EDR Contact: 09/26/2011

Next Scheduled EDR Contact: 01/09/2012 Data Release Frequency: No Update Planned

LUST REG 8: Leaking Underground Storage Tanks

California Regional Water Quality Control Board Santa Ana Region (8). For more current information, please refer to the State Water Resources Control Board's LUST database.

Date of Government Version: 02/14/2005 Date Data Arrived at EDR: 02/15/2005 Date Made Active in Reports: 03/28/2005

Number of Days to Update: 41

Source: California Regional Water Quality Control Board Santa Ana Region (8)

Source: California Regional Water Quality Control Board Victorville Branch Office (6)

Telephone: 909-782-4496 Last EDR Contact: 08/15/2011

Next Scheduled EDR Contact: 11/28/2011 Data Release Frequency: Varies

LUST REG 6V: Leaking Underground Storage Tank Case Listing

Leaking Underground Storage Tank locations. Inyo, Kern, Los Angeles, Mono, San Bernardino counties.

Date of Government Version: 06/07/2005 Date Data Arrived at EDR: 06/07/2005 Date Made Active in Reports: 06/29/2005

Number of Days to Update: 22

Telephone: 760-241-7365

Telephone: 760-241-7365 Last EDR Contact: 09/12/2011

Next Scheduled EDR Contact: 12/26/2011 Data Release Frequency: No Update Planned

LUST REG 6L: Leaking Underground Storage Tank Case Listing

For more current information, please refer to the State Water Resources Control Board's LUST database.

Date of Government Version: 09/09/2003 Date Data Arrived at EDR: 09/10/2003 Date Made Active in Reports: 10/07/2003

Number of Days to Update: 27

Source: California Regional Water Quality Control Board Lahontan Region (6)

Telephone: 530-542-5572 Last EDR Contact: 09/12/2011

Next Scheduled EDR Contact: 12/26/2011 Data Release Frequency: No Update Planned

LUST REG 5: Leaking Underground Storage Tank Database

Leaking Underground Storage Tank locations. Alameda, Alpine, Amador, Butte, Colusa, Contra Costa, Calveras, El Dorado, Fresno, Glenn, Kern, Kings, Lake, Lassen, Madera, Mariposa, Merced, Modoc, Napa, Nevada, Placer, Plumas, Sacramento, San Joaquin, Shasta, Solano, Stanislaus, Sutter, Tehama, Tulare, Tuolumne, Yolo, Yuba counties.

Date of Government Version: 07/01/2008 Date Data Arrived at EDR: 07/22/2008 Date Made Active in Reports: 07/31/2008

Number of Days to Update: 9

Source: California Regional Water Quality Control Board Central Valley Region (5)

Telephone: 916-464-4834 Last EDR Contact: 07/01/2011

Next Scheduled EDR Contact: 10/17/2011 Data Release Frequency: No Update Planned

LUST REG 4: Underground Storage Tank Leak List

Los Angeles, Ventura counties. For more current information, please refer to the State Water Resources Control

Board's LUST database.

Date of Government Version: 09/07/2004 Date Data Arrived at EDR: 09/07/2004 Date Made Active in Reports: 10/12/2004

Number of Days to Update: 35

Source: California Regional Water Quality Control Board Los Angeles Region (4)

Telephone: 213-576-6710 Last EDR Contact: 09/06/2011

Next Scheduled EDR Contact: 12/19/2011
Data Release Frequency: No Update Planned

LUST REG 3: Leaking Underground Storage Tank Database

Leaking Underground Storage Tank locations. Monterey, San Benito, San Luis Obispo, Santa Barbara, Santa Cruz counties.

Date of Government Version: 05/19/2003 Date Data Arrived at EDR: 05/19/2003 Date Made Active in Reports: 06/02/2003

Number of Days to Update: 14

3 7

Source: California Regional Water Quality Control Board Central Coast Region (3)

Telephone: 805-542-4786 Last EDR Contact: 07/18/2011

Next Scheduled EDR Contact: 10/31/2011 Data Release Frequency: No Update Planned

LUST REG 2: Fuel Leak List

Leaking Underground Storage Tank locations. Alameda, Contra Costa, Marin, Napa, San Francisco, San Mateo, Santa

Clara, Solano, Sonoma counties.

Date of Government Version: 09/30/2004 Date Data Arrived at EDR: 10/20/2004 Date Made Active in Reports: 11/19/2004

Number of Days to Update: 30

Source: California Regional Water Quality Control Board San Francisco Bay Region (2)

Telephone: 510-622-2433 Last EDR Contact: 09/19/2011

Next Scheduled EDR Contact: 01/02/2012 Data Release Frequency: Quarterly

LUST REG 1: Active Toxic Site Investigation

Del Norte, Humboldt, Lake, Mendocino, Modoc, Siskiyou, Sonoma, Trinity counties. For more current information,

please refer to the State Water Resources Control Board's LUST database.

Date of Government Version: 02/01/2001 Date Data Arrived at EDR: 02/28/2001 Date Made Active in Reports: 03/29/2001

Number of Days to Update: 29

Source: California Regional Water Quality Control Board North Coast (1)

Telephone: 707-570-3769 Last EDR Contact: 08/01/2011

Next Scheduled EDR Contact: 11/14/2011 Data Release Frequency: No Update Planned

INDIAN LUST R6: Leaking Underground Storage Tanks on Indian Land

LUSTs on Indian land in New Mexico and Oklahoma.

Date of Government Version: 10/01/2016 Date Data Arrived at EDR: 01/26/2017 Date Made Active in Reports: 05/05/2017

Number of Days to Update: 99

Source: EPA Region 6 Telephone: 214-665-6597 Last EDR Contact: 07/27/2017

Next Scheduled EDR Contact: 11/08/2017 Data Release Frequency: Varies

INDIAN LUST R4: Leaking Underground Storage Tanks on Indian Land LUSTs on Indian land in Florida, Mississippi and North Carolina.

Date of Government Version: 10/14/2016 Date Data Arrived at EDR: 01/27/2017 Date Made Active in Reports: 05/05/2017

Number of Days to Update: 98

Source: EPA Region 4 Telephone: 404-562-8677 Last EDR Contact: 07/28/2017

Next Scheduled EDR Contact: 11/08/2017 Data Release Frequency: Semi-Annually

INDIAN LUST R7: Leaking Underground Storage Tanks on Indian Land LUSTs on Indian land in Iowa, Kansas, and Nebraska

Date of Government Version: 09/01/2016 Date Data Arrived at EDR: 01/26/2017 Date Made Active in Reports: 05/05/2017

Number of Days to Update: 99

Source: EPA Region 7 Telephone: 913-551-7003 Last EDR Contact: 07/27/2017

Next Scheduled EDR Contact: 11/08/2017 Data Release Frequency: Varies

INDIAN LUST R5: Leaking Underground Storage Tanks on Indian Land

Leaking underground storage tanks located on Indian Land in Michigan, Minnesota and Wisconsin.

Date of Government Version: 11/14/2016 Date Data Arrived at EDR: 01/26/2017 Date Made Active in Reports: 05/05/2017

Number of Days to Update: 99

Source: EPA, Region 5 Telephone: 312-886-7439 Last EDR Contact: 07/27/2017

Next Scheduled EDR Contact: 11/08/2017 Data Release Frequency: Varies

INDIAN LUST R8: Leaking Underground Storage Tanks on Indian Land

LUSTs on Indian land in Colorado, Montana, North Dakota, South Dakota, Utah and Wyoming.

Date of Government Version: 10/17/2016 Date Data Arrived at EDR: 01/26/2017 Date Made Active in Reports: 05/05/2017

Number of Days to Update: 99

Source: EPA Region 8 Telephone: 303-312-6271 Last EDR Contact: 07/27/2017

Next Scheduled EDR Contact: 11/08/2017 Data Release Frequency: Quarterly

INDIAN LUST R9: Leaking Underground Storage Tanks on Indian Land LUSTs on Indian land in Arizona, California, New Mexico and Nevada

Date of Government Version: 10/06/2016 Date Data Arrived at EDR: 01/26/2017 Date Made Active in Reports: 05/05/2017

Number of Days to Update: 99

Source: Environmental Protection Agency

Telephone: 415-972-3372 Last EDR Contact: 07/27/2017

Next Scheduled EDR Contact: 11/08/2017 Data Release Frequency: Quarterly

INDIAN LUST R10: Leaking Underground Storage Tanks on Indian Land LUSTs on Indian land in Alaska, Idaho, Oregon and Washington.

Date of Government Version: 10/07/2016 Date Data Arrived at EDR: 01/26/2017 Date Made Active in Reports: 05/05/2017

Number of Days to Update: 99

Source: EPA Region 10 Telephone: 206-553-2857 Last EDR Contact: 07/27/2017

Next Scheduled EDR Contact: 11/08/2017 Data Release Frequency: Quarterly

INDIAN LUST R1: Leaking Underground Storage Tanks on Indian Land
A listing of leaking underground storage tank locations on Indian Land.

Date of Government Version: 11/14/2016 Date Data Arrived at EDR: 01/26/2017 Date Made Active in Reports: 05/05/2017

Number of Days to Update: 99

Source: EPA Region 1 Telephone: 617-918-1313 Last EDR Contact: 07/27/2017

Next Scheduled EDR Contact: 11/08/2017 Data Release Frequency: Varies

SLIC: Statewide SLIC Cases (GEOTRACKER)

Cleanup Program Sites (CPS; also known as Site Cleanups [SC] and formerly known as Spills, Leaks, Investigations, and Cleanups [SLIC] sites) included in GeoTracker. GeoTracker is the Water Boards data management system for sites that impact, or have the potential to impact, water quality in California, with emphasis on groundwater.

Date of Government Version: 06/12/2017 Date Data Arrived at EDR: 06/14/2017 Date Made Active in Reports: 08/23/2017

Number of Days to Update: 70

Source: State Water Resources Control Board Telephone: 866-480-1028

Last EDR Contact: 09/12/2017 Next Scheduled EDR Contact: 12/25/2017

Data Release Frequency: Varies

SLIC REG 1: Active Toxic Site Investigations

The SLIC (Spills, Leaks, Investigations and Cleanup) program is designed to protect and restore water quality

from spills, leaks, and similar discharges.

Date of Government Version: 04/03/2003 Date Data Arrived at EDR: 04/07/2003 Date Made Active in Reports: 04/25/2003

Number of Days to Update: 18

Source: California Regional Water Quality Control Board, North Coast Region (1)

Telephone: 707-576-2220 Last EDR Contact: 08/01/2011

Next Scheduled EDR Contact: 11/14/2011 Data Release Frequency: No Update Planned

SLIC REG 2: Spills, Leaks, Investigation & Cleanup Cost Recovery Listing

The SLIC (Spills, Leaks, Investigations and Cleanup) program is designed to protect and restore water quality

from spills, leaks, and similar discharges.

Date of Government Version: 09/30/2004 Date Data Arrived at EDR: 10/20/2004 Date Made Active in Reports: 11/19/2004

Number of Days to Update: 30

Source: Regional Water Quality Control Board San Francisco Bay Region (2)

Telephone: 510-286-0457 Last EDR Contact: 09/19/2011

Next Scheduled EDR Contact: 01/02/2012 Data Release Frequency: Quarterly

SLIC REG 3: Spills, Leaks, Investigation & Cleanup Cost Recovery Listing

The SLIC (Spills, Leaks, Investigations and Cleanup) program is designed to protect and restore water quality

from spills, leaks, and similar discharges.

Date of Government Version: 05/18/2006 Date Data Arrived at EDR: 05/18/2006 Date Made Active in Reports: 06/15/2006

Number of Days to Update: 28

Source: California Regional Water Quality Control Board Central Coast Region (3)

Telephone: 805-549-3147 Last EDR Contact: 07/18/2011

Next Scheduled EDR Contact: 10/31/2011 Data Release Frequency: Semi-Annually

SLIC REG 4: Spills, Leaks, Investigation & Cleanup Cost Recovery Listing

The SLIC (Spills, Leaks, Investigations and Cleanup) program is designed to protect and restore water quality

from spills, leaks, and similar discharges.

Date of Government Version: 11/17/2004 Date Data Arrived at EDR: 11/18/2004 Date Made Active in Reports: 01/04/2005

Number of Days to Update: 47

Source: Region Water Quality Control Board Los Angeles Region (4)

Telephone: 213-576-6600 Last EDR Contact: 07/01/2011

Next Scheduled EDR Contact: 10/17/2011

Data Release Frequency: Varies

SLIC REG 5: Spills, Leaks, Investigation & Cleanup Cost Recovery Listing

The SLIC (Spills, Leaks, Investigations and Cleanup) program is designed to protect and restore water quality

from spills, leaks, and similar discharges.

Date of Government Version: 04/01/2005 Date Data Arrived at EDR: 04/05/2005 Date Made Active in Reports: 04/21/2005

Number of Days to Update: 16

Source: Regional Water Quality Control Board Central Valley Region (5)

Telephone: 916-464-3291 Last EDR Contact: 09/12/2011

Next Scheduled EDR Contact: 12/26/2011 Data Release Frequency: Semi-Annually

SLIC REG 6V: Spills, Leaks, Investigation & Cleanup Cost Recovery Listing

The SLIC (Spills, Leaks, Investigations and Cleanup) program is designed to protect and restore water quality

from spills, leaks, and similar discharges.

Date of Government Version: 05/24/2005 Date Data Arrived at EDR: 05/25/2005 Date Made Active in Reports: 06/16/2005

Number of Days to Update: 22

Source: Regional Water Quality Control Board, Victorville Branch

Telephone: 619-241-6583 Last EDR Contact: 08/15/2011

Next Scheduled EDR Contact: 11/28/2011 Data Release Frequency: Semi-Annually

SLIC REG 6L: SLIC Sites

The SLIC (Spills, Leaks, Investigations and Cleanup) program is designed to protect and restore water quality

from spills, leaks, and similar discharges.

Date of Government Version: 09/07/2004 Date Data Arrived at EDR: 09/07/2004 Date Made Active in Reports: 10/12/2004

Number of Days to Update: 35

Source: California Regional Water Quality Control Board, Lahontan Region

Telephone: 530-542-5574 Last EDR Contact: 08/15/2011

Next Scheduled EDR Contact: 11/28/2011 Data Release Frequency: No Update Planned

SLIC REG 7: SLIC List

The SLIC (Spills, Leaks, Investigations and Cleanup) program is designed to protect and restore water quality

from spills, leaks, and similar discharges.

Date of Government Version: 11/24/2004 Date Data Arrived at EDR: 11/29/2004 Date Made Active in Reports: 01/04/2005

Number of Days to Update: 36

Source: California Regional Quality Control Board, Colorado River Basin Region

Telephone: 760-346-7491 Last EDR Contact: 08/01/2011

Next Scheduled EDR Contact: 11/14/2011 Data Release Frequency: No Update Planned

SLIC REG 8: Spills, Leaks, Investigation & Cleanup Cost Recovery Listing

The SLIC (Spills, Leaks, Investigations and Cleanup) program is designed to protect and restore water quality

from spills, leaks, and similar discharges.

Date of Government Version: 04/03/2008 Date Data Arrived at EDR: 04/03/2008 Date Made Active in Reports: 04/14/2008

Number of Days to Update: 11

Source: California Region Water Quality Control Board Santa Ana Region (8)

Telephone: 951-782-3298 Last EDR Contact: 09/12/2011

Next Scheduled EDR Contact: 12/26/2011 Data Release Frequency: Semi-Annually

SLIC REG 9: Spills, Leaks, Investigation & Cleanup Cost Recovery Listing

The SLIC (Spills, Leaks, Investigations and Cleanup) program is designed to protect and restore water quality

from spills, leaks, and similar discharges.

Date of Government Version: 09/10/2007 Date Data Arrived at EDR: 09/11/2007 Date Made Active in Reports: 09/28/2007

Number of Days to Update: 17

Source: California Regional Water Quality Control Board San Diego Region (9)

Telephone: 858-467-2980 Last EDR Contact: 08/08/2011

Next Scheduled EDR Contact: 11/21/2011 Data Release Frequency: Annually

State and tribal registered storage tank lists

FEMA UST: Underground Storage Tank Listing

A listing of all FEMA owned underground storage tanks.

Date of Government Version: 01/01/2010 Date Data Arrived at EDR: 02/16/2010 Date Made Active in Reports: 04/12/2010

Number of Days to Update: 55

Source: FEMA

Telephone: 202-646-5797 Last EDR Contact: 07/14/2017

Next Scheduled EDR Contact: 10/23/2017 Data Release Frequency: Varies

UST: Active UST Facilities

Active UST facilities gathered from the local regulatory agencies

Date of Government Version: 06/12/2017 Date Data Arrived at EDR: 06/14/2017 Date Made Active in Reports: 08/23/2017

Number of Days to Update: 70

Source: SWRCB Telephone: 916-341-5851 Last EDR Contact: 09/12/2017

Next Scheduled EDR Contact: 12/25/2017 Data Release Frequency: Semi-Annually

AST: Aboveground Petroleum Storage Tank Facilities

A listing of aboveground storage tank petroleum storage tank locations.

Date of Government Version: 07/06/2016 Date Data Arrived at EDR: 07/12/2016 Date Made Active in Reports: 09/19/2016

Number of Days to Update: 69

Source: California Environmental Protection Agency

Telephone: 916-327-5092 Last EDR Contact: 09/25/2017

Next Scheduled EDR Contact: 01/08/2018 Data Release Frequency: Quarterly

INDIAN UST R5: Underground Storage Tanks on Indian Land

The Indian Underground Storage Tank (UST) database provides information about underground storage tanks on Indian land in EPA Region 5 (Michigan, Minnesota and Wisconsin and Tribal Nations).

Date of Government Version: 01/14/2017 Date Data Arrived at EDR: 01/26/2017 Date Made Active in Reports: 05/05/2017

Number of Days to Update: 99

Source: EPA Region 5 Telephone: 312-886-6136 Last EDR Contact: 07/27/2017

Next Scheduled EDR Contact: 11/08/2017 Data Release Frequency: Varies

INDIAN UST R7: Underground Storage Tanks on Indian Land

The Indian Underground Storage Tank (UST) database provides information about underground storage tanks on Indian land in EPA Region 7 (Iowa, Kansas, Missouri, Nebraska, and 9 Tribal Nations).

Date of Government Version: 09/01/2016 Date Data Arrived at EDR: 01/26/2017 Date Made Active in Reports: 05/05/2017

Number of Days to Update: 99

Source: EPA Region 7 Telephone: 913-551-7003 Last EDR Contact: 07/27/2017

Next Scheduled EDR Contact: 11/08/2017

Data Release Frequency: Varies

INDIAN UST R4: Underground Storage Tanks on Indian Land

The Indian Underground Storage Tank (UST) database provides information about underground storage tanks on Indian land in EPA Region 4 (Alabama, Florida, Georgia, Kentucky, Mississippi, North Carolina, South Carolina, Tennessee and Tribal Nations)

Date of Government Version: 10/14/2016 Date Data Arrived at EDR: 01/27/2017 Date Made Active in Reports: 05/05/2017

Number of Days to Update: 98

Source: EPA Region 4 Telephone: 404-562-9424 Last EDR Contact: 07/28/2017

Next Scheduled EDR Contact: 11/08/2017 Data Release Frequency: Semi-Annually

INDIAN UST R1: Underground Storage Tanks on Indian Land

The Indian Underground Storage Tank (UST) database provides information about underground storage tanks on Indian land in EPA Region 1 (Connecticut, Maine, Massachusetts, New Hampshire, Rhode Island, Vermont and ten Tribal Nations).

Date of Government Version: 11/14/2016 Date Data Arrived at EDR: 01/26/2017 Date Made Active in Reports: 05/05/2017

Number of Days to Update: 99

Source: EPA, Region 1 Telephone: 617-918-1313 Last EDR Contact: 07/27/2017

Next Scheduled EDR Contact: 11/08/2017 Data Release Frequency: Varies

INDIAN UST R10: Underground Storage Tanks on Indian Land

The Indian Underground Storage Tank (UST) database provides information about underground storage tanks on Indian land in EPA Region 10 (Alaska, Idaho, Oregon, Washington, and Tribal Nations).

Date of Government Version: 10/07/2016 Date Data Arrived at EDR: 01/26/2017 Date Made Active in Reports: 05/05/2017

Number of Days to Update: 99

Source: EPA Region 10 Telephone: 206-553-2857 Last EDR Contact: 07/27/2017

Next Scheduled EDR Contact: 11/08/2017 Data Release Frequency: Quarterly

INDIAN UST R9: Underground Storage Tanks on Indian Land

The Indian Underground Storage Tank (UST) database provides information about underground storage tanks on Indian land in EPA Region 9 (Arizona, California, Hawaii, Nevada, the Pacific Islands, and Tribal Nations).

Date of Government Version: 10/06/2016 Date Data Arrived at EDR: 01/26/2017 Date Made Active in Reports: 05/05/2017

Number of Days to Update: 99

Source: EPA Region 9 Telephone: 415-972-3368 Last EDR Contact: 07/27/2017

Next Scheduled EDR Contact: 11/08/2017 Data Release Frequency: Quarterly

INDIAN UST R8: Underground Storage Tanks on Indian Land

The Indian Underground Storage Tank (UST) database provides information about underground storage tanks on Indian land in EPA Region 8 (Colorado, Montana, North Dakota, South Dakota, Utah, Wyoming and 27 Tribal Nations).

Date of Government Version: 10/17/2016 Date Data Arrived at EDR: 01/26/2017 Date Made Active in Reports: 05/05/2017

Number of Days to Update: 99

Source: EPA Region 8 Telephone: 303-312-6137 Last EDR Contact: 07/27/2017

Next Scheduled EDR Contact: 11/08/2017 Data Release Frequency: Quarterly

INDIAN UST R6: Underground Storage Tanks on Indian Land

The Indian Underground Storage Tank (UST) database provides information about underground storage tanks on Indian land in EPA Region 6 (Louisiana, Arkansas, Oklahoma, New Mexico, Texas and 65 Tribes).

Date of Government Version: 10/01/2016 Date Data Arrived at EDR: 01/26/2017 Date Made Active in Reports: 05/05/2017

Number of Days to Update: 99

Source: EPA Region 6 Telephone: 214-665-7591 Last EDR Contact: 07/27/2017

Next Scheduled EDR Contact: 11/08/2017 Data Release Frequency: Semi-Annually

State and tribal voluntary cleanup sites

INDIAN VCP R1: Voluntary Cleanup Priority Listing

A listing of voluntary cleanup priority sites located on Indian Land located in Region 1.

Date of Government Version: 07/27/2015 Date Data Arrived at EDR: 09/29/2015 Date Made Active in Reports: 02/18/2016

Number of Days to Update: 142

Source: EPA, Region 1 Telephone: 617-918-1102 Last EDR Contact: 09/25/2017

Next Scheduled EDR Contact: 01/08/2018 Data Release Frequency: Varies

INDIAN VCP R7: Voluntary Cleanup Priority Lisitng

A listing of voluntary cleanup priority sites located on Indian Land located in Region 7.

Date of Government Version: 03/20/2008 Date Data Arrived at EDR: 04/22/2008 Date Made Active in Reports: 05/19/2008

Number of Days to Update: 27

Source: EPA, Region 7 Telephone: 913-551-7365 Last EDR Contact: 04/20/2009

Next Scheduled EDR Contact: 07/20/2009 Data Release Frequency: Varies

VCP: Voluntary Cleanup Program Properties

Contains low threat level properties with either confirmed or unconfirmed releases and the project proponents have request that DTSC oversee investigation and/or cleanup activities and have agreed to provide coverage for DTSC's costs.

Date of Government Version: 07/31/2017 Date Data Arrived at EDR: 08/01/2017 Date Made Active in Reports: 08/15/2017

Number of Days to Update: 14

Source: Department of Toxic Substances Control

Telephone: 916-323-3400 Last EDR Contact: 08/01/2017

Next Scheduled EDR Contact: 11/13/2017 Data Release Frequency: Quarterly

State and tribal Brownfields sites

BROWNFIELDS: Considered Brownfieds Sites Listing

A listing of sites the SWRCB considers to be Brownfields since these are sites have come to them through the MOA

Date of Government Version: 06/27/2017 Date Data Arrived at EDR: 06/28/2017 Date Made Active in Reports: 09/21/2017

Number of Days to Update: 85

Source: State Water Resources Control Board

Telephone: 916-323-7905 Last EDR Contact: 09/21/2017

Next Scheduled EDR Contact: 01/08/2018 Data Release Frequency: Varies

ADDITIONAL ENVIRONMENTAL RECORDS

Local Brownfield lists

US BROWNFIELDS: A Listing of Brownfields Sites

Brownfields are real property, the expansion, redevelopment, or reuse of which may be complicated by the presence or potential presence of a hazardous substance, pollutant, or contaminant. Cleaning up and reinvesting in these properties takes development pressures off of undeveloped, open land, and both improves and protects the environment. Assessment, Cleanup and Redevelopment Exchange System (ACRES) stores information reported by EPA Brownfields grant recipients on brownfields properties assessed or cleaned up with grant funding as well as information on Targeted Brownfields Assessments performed by EPA Regions. A listing of ACRES Brownfield sites is obtained from Cleanups in My Community. Cleanups in My Community provides information on Brownfields properties for which information is reported back to EPA, as well as areas served by Brownfields grant programs.

Date of Government Version: 06/19/2017 Date Data Arrived at EDR: 06/20/2017 Date Made Active in Reports: 09/15/2017

Number of Days to Update: 87

Source: Environmental Protection Agency Telephone: 202-566-2777

Last EDR Contact: 09/20/2017

Next Scheduled EDR Contact: 01/01/2018 Data Release Frequency: Semi-Annually

Local Lists of Landfill / Solid Waste Disposal Sites

WMUDS/SWAT: Waste Management Unit Database

Waste Management Unit Database System. WMUDS is used by the State Water Resources Control Board staff and the Regional Water Quality Control Boards for program tracking and inventory of waste management units. WMUDS is composed of the following databases: Facility Information, Scheduled Inspections Information, Waste Management Unit Information, SWAT Program Information, SWAT Report Summary Information, SWAT Report Summary Data, Chapter 15 (formerly Subchapter 15) Information, Chapter 15 Monitoring Parameters, TPCA Program Information, RCRA Program Information, Closure Information, and Interested Parties Information.

Date of Government Version: 04/01/2000 Date Data Arrived at EDR: 04/10/2000 Date Made Active in Reports: 05/10/2000

Number of Days to Update: 30

Source: State Water Resources Control Board

Telephone: 916-227-4448 Last EDR Contact: 08/03/2017

Next Scheduled EDR Contact: 11/20/2017 Data Release Frequency: No Update Planned

SWRCY: Recycler Database

A listing of recycling facilities in California.

Date of Government Version: 09/11/2017 Date Data Arrived at EDR: 09/12/2017 Date Made Active in Reports: 09/21/2017

Number of Days to Update: 9

Source: Department of Conservation Telephone: 916-323-3836 Last EDR Contact: 09/12/2017

Next Scheduled EDR Contact: 12/25/2017 Data Release Frequency: Quarterly

HAULERS: Registered Waste Tire Haulers Listing A listing of registered waste tire haulers.

Date of Government Version: 05/30/2017 Date Data Arrived at EDR: 05/31/2017 Date Made Active in Reports: 08/15/2017

Number of Days to Update: 76

Source: Integrated Waste Management Board

Telephone: 916-341-6422 Last EDR Contact: 08/10/2017

Next Scheduled EDR Contact: 11/27/2017 Data Release Frequency: Varies

INDIAN ODI: Report on the Status of Open Dumps on Indian Lands

Location of open dumps on Indian land.

Date of Government Version: 12/31/1998 Date Data Arrived at EDR: 12/03/2007 Date Made Active in Reports: 01/24/2008

Number of Days to Update: 52

Source: Environmental Protection Agency

Telephone: 703-308-8245 Last EDR Contact: 08/01/2017

Next Scheduled EDR Contact: 11/13/2017 Data Release Frequency: Varies

ODI: Open Dump Inventory

An open dump is defined as a disposal facility that does not comply with one or more of the Part 257 or Part 258

Subtitle D Criteria.

Date of Government Version: 06/30/1985 Date Data Arrived at EDR: 08/09/2004 Date Made Active in Reports: 09/17/2004

Number of Days to Update: 39

Source: Environmental Protection Agency

Telephone: 800-424-9346 Last EDR Contact: 06/09/2004 Next Scheduled EDR Contact: N/A

Data Release Frequency: No Update Planned

DEBRIS REGION 9: Torres Martinez Reservation Illegal Dump Site Locations

A listing of illegal dump sites location on the Torres Martinez Indian Reservation located in eastern Riverside

County and northern Imperial County, California.

Date of Government Version: 01/12/2009 Date Data Arrived at EDR: 05/07/2009 Date Made Active in Reports: 09/21/2009

Number of Days to Update: 137

Source: EPA, Region 9 Telephone: 415-947-4219 Last EDR Contact: 07/24/2017

Next Scheduled EDR Contact: 11/08/2017

Data Release Frequency: No Update Planned

IHS OPEN DUMPS: Open Dumps on Indian Land

A listing of all open dumps located on Indian Land in the United States.

Date of Government Version: 04/01/2014 Date Data Arrived at EDR: 08/06/2014 Date Made Active in Reports: 01/29/2015

Number of Days to Update: 176

Source: Department of Health & Human Serivces, Indian Health Service

Telephone: 301-443-1452 Last EDR Contact: 08/29/2017

Next Scheduled EDR Contact: 11/13/2017

Data Release Frequency: Varies

Local Lists of Hazardous waste / Contaminated Sites

US HIST CDL: National Clandestine Laboratory Register

A listing of clandestine drug lab locations that have been removed from the DEAs National Clandestine Laboratory Register.

Date of Government Version: 02/09/2017 Date Data Arrived at EDR: 03/08/2017 Date Made Active in Reports: 06/09/2017

Number of Days to Update: 93

Source: Drug Enforcement Administration

Telephone: 202-307-1000 Last EDR Contact: 08/30/2017

Next Scheduled EDR Contact: 12/11/2017 Data Release Frequency: No Update Planned

HIST CAL-SITES: Calsites Database

The Calsites database contains potential or confirmed hazardous substance release properties. In 1996, California EPA reevaluated and significantly reduced the number of sites in the Calsites database. No longer updated by the state agency. It has been replaced by ENVIROSTOR.

Date of Government Version: 08/08/2005 Date Data Arrived at EDR: 08/03/2006 Date Made Active in Reports: 08/24/2006

Number of Days to Update: 21

Source: Department of Toxic Substance Control

Telephone: 916-323-3400 Last EDR Contact: 02/23/2009

Next Scheduled EDR Contact: 05/25/2009 Data Release Frequency: No Update Planned

SCH: School Property Evaluation Program

This category contains proposed and existing school sites that are being evaluated by DTSC for possible hazardous materials contamination. In some cases, these properties may be listed in the CalSites category depending on the level of threat to public health and safety or the environment they pose.

Date of Government Version: 07/31/2017 Date Data Arrived at EDR: 08/01/2017 Date Made Active in Reports: 08/15/2017

Number of Days to Update: 14

Source: Department of Toxic Substances Control

Telephone: 916-323-3400 Last EDR Contact: 08/01/2017

Next Scheduled EDR Contact: 11/13/2017 Data Release Frequency: Quarterly

CDL: Clandestine Drug Labs

A listing of drug lab locations. Listing of a location in this database does not indicate that any illegal drug lab materials were or were not present there, and does not constitute a determination that the location either requires or does not require additional cleanup work.

Date of Government Version: 06/30/2017 Date Data Arrived at EDR: 08/18/2017 Date Made Active in Reports: 09/21/2017

Number of Days to Update: 34

Source: Department of Toxic Substances Control

Telephone: 916-255-6504 Last EDR Contact: 08/14/2017

Next Scheduled EDR Contact: 10/23/2017

Data Release Frequency: Varies

TOXIC PITS: Toxic Pits Cleanup Act Sites

Toxic PITS Cleanup Act Sites. TOXIC PITS identifies sites suspected of containing hazardous substances where cleanup has not yet been completed.

Date of Government Version: 07/01/1995 Date Data Arrived at EDR: 08/30/1995 Date Made Active in Reports: 09/26/1995

Number of Days to Update: 27

Source: State Water Resources Control Board

Telephone: 916-227-4364 Last EDR Contact: 01/26/2009

Next Scheduled EDR Contact: 04/27/2009 Data Release Frequency: No Update Planned

US CDL: Clandestine Drug Labs

A listing of clandestine drug lab locations. The U.S. Department of Justice ("the Department") provides this web site as a public service. It contains addresses of some locations where law enforcement agencies reported they found chemicals or other items that indicated the presence of either clandestine drug laboratories or dumpsites. In most cases, the source of the entries is not the Department, and the Department has not verified the entry and does not guarantee its accuracy. Members of the public must verify the accuracy of all entries by, for example, contacting local law enforcement and local health departments.

Date of Government Version: 02/09/2017 Date Data Arrived at EDR: 03/08/2017 Date Made Active in Reports: 06/09/2017

Number of Days to Update: 93

Source: Drug Enforcement Administration

Telephone: 202-307-1000 Last EDR Contact: 08/30/2017

Next Scheduled EDR Contact: 12/11/2017 Data Release Frequency: Quarterly

Local Lists of Registered Storage Tanks

SWEEPS UST: SWEEPS UST Listing

Statewide Environmental Evaluation and Planning System. This underground storage tank listing was updated and maintained by a company contacted by the SWRCB in the early 1990's. The listing is no longer updated or maintained. The local agency is the contact for more information on a site on the SWEEPS list.

Date of Government Version: 06/01/1994 Date Data Arrived at EDR: 07/07/2005 Date Made Active in Reports: 08/11/2005

Number of Days to Update: 35

Source: State Water Resources Control Board

Telephone: N/A

Last EDR Contact: 06/03/2005 Next Scheduled EDR Contact: N/A

Data Release Frequency: No Update Planned

UST MENDOCINO: Mendocino County UST Database

A listing of underground storage tank locations in Mendocino County.

Date of Government Version: 06/02/2017 Date Data Arrived at EDR: 06/06/2017 Date Made Active in Reports: 08/25/2017

Number of Days to Update: 80

Source: Department of Public Health Telephone: 707-463-4466

Last EDR Contact: 08/24/2017

Next Scheduled EDR Contact: 12/11/2017 Data Release Frequency: Annually

HIST UST: Hazardous Substance Storage Container Database

The Hazardous Substance Storage Container Database is a historical listing of UST sites. Refer to local/county

source for current data.

Date of Government Version: 10/15/1990 Date Data Arrived at EDR: 01/25/1991 Date Made Active in Reports: 02/12/1991

Number of Days to Update: 18

Source: State Water Resources Control Board

Telephone: 916-341-5851 Last EDR Contact: 07/26/2001 Next Scheduled EDR Contact: N/A

Data Release Frequency: No Update Planned

CA FID UST: Facility Inventory Database

The Facility Inventory Database (FID) contains a historical listing of active and inactive underground storage tank locations from the State Water Resource Control Board. Refer to local/county source for current data.

Date of Government Version: 10/31/1994 Date Data Arrived at EDR: 09/05/1995 Date Made Active in Reports: 09/29/1995

Number of Days to Update: 24

Source: California Environmental Protection Agency

Telephone: 916-341-5851 Last EDR Contact: 12/28/1998 Next Scheduled EDR Contact: N/A

Data Release Frequency: No Update Planned

Local Land Records

LIENS: Environmental Liens Listing

A listing of property locations with environmental liens for California where DTSC is a lien holder.

Date of Government Version: 06/02/2017 Date Data Arrived at EDR: 06/06/2017 Date Made Active in Reports: 08/22/2017

Number of Days to Update: 77

Source: Department of Toxic Substances Control

Telephone: 916-323-3400 Last EDR Contact: 08/31/2017

Next Scheduled EDR Contact: 12/18/2017 Data Release Frequency: Varies

LIENS 2: CERCLA Lien Information

A Federal CERCLA ('Superfund') lien can exist by operation of law at any site or property at which EPA has spent Superfund monies. These monies are spent to investigate and address releases and threatened releases of contamination. CERCLIS provides information as to the identity of these sites and properties.

Date of Government Version: 02/18/2014 Date Data Arrived at EDR: 03/18/2014 Date Made Active in Reports: 04/24/2014

Number of Days to Update: 37

Source: Environmental Protection Agency

Telephone: 202-564-6023 Last EDR Contact: 07/26/2017

Next Scheduled EDR Contact: 11/08/2017

Data Release Frequency: Varies

DEED: Deed Restriction Listing

Site Mitigation and Brownfields Reuse Program Facility Sites with Deed Restrictions & Hazardous Waste Management Program Facility Sites with Deed / Land Use Restriction. The DTSC Site Mitigation and Brownfields Reuse Program (SMBRP) list includes sites cleaned up under the program's oversight and generally does not include current or former hazardous waste facilities that required a hazardous waste facility permit. The list represents deed restrictions that are active. Some sites have multiple deed restrictions. The DTSC Hazardous Waste Management Program (HWMP) has developed a list of current or former hazardous waste facilities that have a recorded land use restriction at the local county recorder's office. The land use restrictions on this list were required by the DTSC HWMP as a result of the presence of hazardous substances that remain on site after the facility (or part of the facility) has been closed or cleaned up. The types of land use restriction include deed notice, deed restriction, or a land use restriction that binds current and future owners.

Date of Government Version: 06/05/2017 Date Data Arrived at EDR: 06/06/2017 Date Made Active in Reports: 08/10/2017

Number of Days to Update: 65

Source: DTSC and SWRCB Telephone: 916-323-3400 Last EDR Contact: 09/06/2017

Next Scheduled EDR Contact: 12/18/2017 Data Release Frequency: Semi-Annually

Records of Emergency Release Reports

HMIRS: Hazardous Materials Information Reporting System

Hazardous Materials Incident Report System. HMIRS contains hazardous material spill incidents reported to DOT.

Date of Government Version: 12/28/2016 Date Data Arrived at EDR: 12/28/2016 Date Made Active in Reports: 02/03/2017

Number of Days to Update: 37

Source: U.S. Department of Transportation

Telephone: 202-366-4555 Last EDR Contact: 09/21/2017

Next Scheduled EDR Contact: 01/08/2018 Data Release Frequency: Annually

CHMIRS: California Hazardous Material Incident Report System

California Hazardous Material Incident Reporting System. CHMIRS contains information on reported hazardous material incidents (accidental releases or spills).

Date of Government Version: 05/09/2017 Date Data Arrived at EDR: 07/26/2017 Date Made Active in Reports: 09/21/2017

Number of Days to Update: 57

Source: Office of Emergency Services

Telephone: 916-845-8400 Last EDR Contact: 07/26/2017

Next Scheduled EDR Contact: 11/08/2017 Data Release Frequency: Varies

LDS: Land Disposal Sites Listing (GEOTRACKER)

Land Disposal sites (Landfills) included in GeoTracker. GeoTracker is the Water Boards data management system for sites that impact, or have the potential to impact, water quality in California, with emphasis on groundwater.

Date of Government Version: 06/12/2017 Date Data Arrived at EDR: 06/14/2017 Date Made Active in Reports: 08/18/2017

Number of Days to Update: 65

Source: State Water Qualilty Control Board

Telephone: 866-480-1028 Last EDR Contact: 09/12/2017

Next Scheduled EDR Contact: 12/25/2017 Data Release Frequency: Quarterly

MCS: Military Cleanup Sites Listing (GEOTRACKER)

Military sites (consisting of: Military UST sites; Military Privatized sites; and Military Cleanup sites [formerly known as DoD non UST]) included in GeoTracker. GeoTracker is the Water Boards data management system for sites that impact, or have the potential to impact, water quality in California, with emphasis on groundwater.

Date of Government Version: 06/12/2017 Date Data Arrived at EDR: 06/14/2017 Date Made Active in Reports: 08/22/2017

Number of Days to Update: 69

Source: State Water Resources Control Board

Telephone: 866-480-1028 Last EDR Contact: 09/12/2017

Next Scheduled EDR Contact: 12/25/2017 Data Release Frequency: Quarterly

SPILLS 90: SPILLS90 data from FirstSearch

Spills 90 includes those spill and release records available exclusively from FirstSearch databases. Typically, they may include chemical, oil and/or hazardous substance spills recorded after 1990. Duplicate records that are already included in EDR incident and release records are not included in Spills 90.

Date of Government Version: 06/06/2012 Date Data Arrived at EDR: 01/03/2013 Date Made Active in Reports: 02/22/2013

Number of Days to Update: 50

Source: FirstSearch Telephone: N/A

Last EDR Contact: 01/03/2013 Next Scheduled EDR Contact: N/A

Data Release Frequency: No Update Planned

Other Ascertainable Records

RCRA NonGen / NLR: RCRA - Non Generators / No Longer Regulated

RCRAInfo is EPA's comprehensive information system, providing access to data supporting the Resource Conservation and Recovery Act (RCRA) of 1976 and the Hazardous and Solid Waste Amendments (HSWA) of 1984. The database includes selective information on sites which generate, transport, store, treat and/or dispose of hazardous waste as defined by the Resource Conservation and Recovery Act (RCRA). Non-Generators do not presently generate hazardous waste.

Date of Government Version: 12/12/2016 Date Data Arrived at EDR: 12/28/2016 Date Made Active in Reports: 02/10/2017

Number of Days to Update: 44

Source: Environmental Protection Agency

Telephone: (415) 495-8895 Last EDR Contact: 09/26/2017

Next Scheduled EDR Contact: 01/08/2018 Data Release Frequency: Varies

FUDS: Formerly Used Defense Sites

The listing includes locations of Formerly Used Defense Sites properties where the US Army Corps of Engineers is actively working or will take necessary cleanup actions.

Date of Government Version: 01/31/2015 Date Data Arrived at EDR: 07/08/2015 Date Made Active in Reports: 10/13/2015

Number of Days to Update: 97

Source: U.S. Army Corps of Engineers

Telephone: 202-528-4285 Last EDR Contact: 08/25/2017

Next Scheduled EDR Contact: 12/04/2017 Data Release Frequency: Varies

DOD: Department of Defense Sites

This data set consists of federally owned or administered lands, administered by the Department of Defense, that have any area equal to or greater than 640 acres of the United States, Puerto Rico, and the U.S. Virgin Islands.

Date of Government Version: 12/31/2005 Date Data Arrived at EDR: 11/10/2006 Date Made Active in Reports: 01/11/2007

Number of Days to Update: 62

Source: USGS

Telephone: 888-275-8747 Last EDR Contact: 07/12/2017

Next Scheduled EDR Contact: 10/23/2017 Data Release Frequency: Semi-Annually

FEDLAND: Federal and Indian Lands

Federally and Indian administrated lands of the United States. Lands included are administrated by: Army Corps of Engineers, Bureau of Reclamation, National Wild and Scenic River, National Wildlife Refuge, Public Domain Land, Wilderness, Wilderness Study Area, Wildlife Management Area, Bureau of Indian Affairs, Bureau of Land Management, Department of Justice, Forest Service, Fish and Wildlife Service, National Park Service.

Date of Government Version: 12/31/2005 Date Data Arrived at EDR: 02/06/2006 Date Made Active in Reports: 01/11/2007

Number of Days to Update: 339

Source: U.S. Geological Survey Telephone: 888-275-8747 Last EDR Contact: 07/14/2017

Next Scheduled EDR Contact: 10/23/2017

Data Release Frequency: N/A

SCRD DRYCLEANERS: State Coalition for Remediation of Drycleaners Listing

The State Coalition for Remediation of Drycleaners was established in 1998, with support from the U.S. EPA Office of Superfund Remediation and Technology Innovation. It is comprised of representatives of states with established drycleaner remediation programs. Currently the member states are Alabama, Connecticut, Florida, Illinois, Kansas, Minnesota, Missouri, North Carolina, Oregon, South Carolina, Tennessee, Texas, and Wisconsin.

Date of Government Version: 01/01/2017 Date Data Arrived at EDR: 02/03/2017 Date Made Active in Reports: 04/07/2017

Number of Days to Update: 63

Source: Environmental Protection Agency

Telephone: 615-532-8599 Last EDR Contact: 08/18/2017

Next Scheduled EDR Contact: 11/27/2017 Data Release Frequency: Varies

US FIN ASSUR: Financial Assurance Information

All owners and operators of facilities that treat, store, or dispose of hazardous waste are required to provide proof that they will have sufficient funds to pay for the clean up, closure, and post-closure care of their facilities.

Date of Government Version: 05/10/2017 Date Data Arrived at EDR: 05/17/2017 Date Made Active in Reports: 09/15/2017

Number of Days to Update: 121

Source: Environmental Protection Agency

Telephone: 202-566-1917 Last EDR Contact: 09/26/2017

Next Scheduled EDR Contact: 01/08/2018 Data Release Frequency: Quarterly

EPA WATCH LIST: EPA WATCH LIST

EPA maintains a "Watch List" to facilitate dialogue between EPA, state and local environmental agencies on enforcement matters relating to facilities with alleged violations identified as either significant or high priority. Being on the Watch List does not mean that the facility has actually violated the law only that an investigation by EPA or a state or local environmental agency has led those organizations to allege that an unproven violation has in fact occurred. Being on the Watch List does not represent a higher level of concern regarding the alleged violations that were detected, but instead indicates cases requiring additional dialogue between EPA, state and local agencies - primarily because of the length of time the alleged violation has gone unaddressed or unresolved.

Date of Government Version: 08/30/2013 Date Data Arrived at EDR: 03/21/2014 Date Made Active in Reports: 06/17/2014

Number of Days to Update: 88

Source: Environmental Protection Agency

Telephone: 617-520-3000 Last EDR Contact: 08/07/2017

Next Scheduled EDR Contact: 11/20/2017 Data Release Frequency: Quarterly

2020 COR ACTION: 2020 Corrective Action Program List

The EPA has set ambitious goals for the RCRA Corrective Action program by creating the 2020 Corrective Action Universe. This RCRA cleanup baseline includes facilities expected to need corrective action. The 2020 universe contains a wide variety of sites. Some properties are heavily contaminated while others were contaminated but have since been cleaned up. Still others have not been fully investigated yet, and may require little or no remediation. Inclusion in the 2020 Universe does not necessarily imply failure on the part of a facility to meet its RCRA obligations.

Date of Government Version: 04/22/2013 Date Data Arrived at EDR: 03/03/2015 Date Made Active in Reports: 03/09/2015

Number of Days to Update: 6

Source: Environmental Protection Agency Telephone: 703-308-4044

Last EDR Contact: 08/24/2017

Next Scheduled EDR Contact: 11/20/2017

Data Release Frequency: Varies

TSCA: Toxic Substances Control Act

Toxic Substances Control Act. TSCA identifies manufacturers and importers of chemical substances included on the TSCA Chemical Substance Inventory list. It includes data on the production volume of these substances by plant site.

Date of Government Version: 12/31/2012 Date Data Arrived at EDR: 01/15/2015 Date Made Active in Reports: 01/29/2015

Number of Days to Update: 14

Source: EPA

Telephone: 202-260-5521 Last EDR Contact: 09/22/2017

Next Scheduled EDR Contact: 01/01/2018 Data Release Frequency: Every 4 Years

TRIS: Toxic Chemical Release Inventory System

Toxic Release Inventory System. TRIS identifies facilities which release toxic chemicals to the air, water and land in reportable quantities under SARA Title III Section 313.

Date of Government Version: 12/31/2014 Date Data Arrived at EDR: 11/24/2015 Date Made Active in Reports: 04/05/2016

Number of Days to Update: 133

Source: EPA

Telephone: 202-566-0250 Last EDR Contact: 08/23/2017

Next Scheduled EDR Contact: 12/04/2017 Data Release Frequency: Annually

SSTS: Section 7 Tracking Systems

Section 7 of the Federal Insecticide, Fungicide and Rodenticide Act, as amended (92 Stat. 829) requires all registered pesticide-producing establishments to submit a report to the Environmental Protection Agency by March 1st each year. Each establishment must report the types and amounts of pesticides, active ingredients and devices being produced, and those having been produced and sold or distributed in the past year.

Date of Government Version: 12/31/2009 Date Data Arrived at EDR: 12/10/2010 Date Made Active in Reports: 02/25/2011

Number of Days to Update: 77

Source: EPA Telephone: 202-564-4203 Last EDR Contact: 07/28/2017

Next Scheduled EDR Contact: 11/08/2017 Data Release Frequency: Annually

ROD: Records Of Decision

Record of Decision. ROD documents mandate a permanent remedy at an NPL (Superfund) site containing technical

and health information to aid in the cleanup.

Date of Government Version: 11/25/2013 Date Data Arrived at EDR: 12/12/2013 Date Made Active in Reports: 02/24/2014

Number of Days to Update: 74

Source: EPA

Telephone: 703-416-0223 Last EDR Contact: 09/08/2017

Next Scheduled EDR Contact: 12/18/2017 Data Release Frequency: Annually

RMP: Risk Management Plans

When Congress passed the Clean Air Act Amendments of 1990, it required EPA to publish regulations and guidance for chemical accident prevention at facilities using extremely hazardous substances. The Risk Management Program Rule (RMP Rule) was written to implement Section 112(r) of these amendments. The rule, which built upon existing industry codes and standards, requires companies of all sizes that use certain flammable and toxic substances to develop a Risk Management Program, which includes a(n): Hazard assessment that details the potential effects of an accidental release, an accident history of the last five years, and an evaluation of worst-case and alternative accidental releases; Prevention program that includes safety precautions and maintenance, monitoring, and employee training measures; and Emergency response program that spells out emergency health care, employee training measures and procedures for informing the public and response agencies (e.g the fire department) should an accident occur.

Date of Government Version: 02/01/2017 Date Data Arrived at EDR: 02/09/2017 Date Made Active in Reports: 04/07/2017

Number of Days to Update: 57

Source: Environmental Protection Agency

Telephone: 202-564-8600 Last EDR Contact: 07/24/2017

Next Scheduled EDR Contact: 11/08/2017 Data Release Frequency: Varies

RAATS: RCRA Administrative Action Tracking System

RCRA Administration Action Tracking System. RAATS contains records based on enforcement actions issued under RCRA pertaining to major violators and includes administrative and civil actions brought by the EPA. For administration actions after September 30, 1995, data entry in the RAATS database was discontinued. EPA will retain a copy of the database for historical records. It was necessary to terminate RAATS because a decrease in agency resources made it impossible to continue to update the information contained in the database.

Date of Government Version: 04/17/1995 Date Data Arrived at EDR: 07/03/1995 Date Made Active in Reports: 08/07/1995

Number of Days to Update: 35

Source: EPA

Telephone: 202-564-4104 Last EDR Contact: 06/02/2008

Next Scheduled EDR Contact: 09/01/2008 Data Release Frequency: No Update Planned

PRP: Potentially Responsible Parties

A listing of verified Potentially Responsible Parties

Date of Government Version: 10/25/2013 Date Data Arrived at EDR: 10/17/2014 Date Made Active in Reports: 10/20/2014

Number of Days to Update: 3

Source: EPA

Telephone: 202-564-6023 Last EDR Contact: 08/08/2017

Next Scheduled EDR Contact: 11/20/2017 Data Release Frequency: Quarterly

PADS: PCB Activity Database System

PCB Activity Database. PADS Identifies generators, transporters, commercial storers and/or brokers and disposers of PCB's who are required to notify the EPA of such activities.

Date of Government Version: 01/20/2016 Date Data Arrived at EDR: 04/28/2016 Date Made Active in Reports: 09/02/2016

Number of Days to Update: 127

Source: EPA

Telephone: 202-566-0500 Last EDR Contact: 04/10/2017

Next Scheduled EDR Contact: 07/24/2017 Data Release Frequency: Annually

ICIS: Integrated Compliance Information System

The Integrated Compliance Information System (ICIS) supports the information needs of the national enforcement and compliance program as well as the unique needs of the National Pollutant Discharge Elimination System (NPDES) program.

Date of Government Version: 11/18/2016 Date Data Arrived at EDR: 11/23/2016 Date Made Active in Reports: 02/10/2017

Number of Days to Update: 79

Source: Environmental Protection Agency

Telephone: 202-564-2501 Last EDR Contact: 07/28/2017

Next Scheduled EDR Contact: 10/23/2017 Data Release Frequency: Quarterly

FTTS: FIFRA/ TSCA Tracking System - FIFRA (Federal Insecticide, Fungicide, & Rodenticide Act)/TSCA (Toxic Substances Control Act)

FTTS tracks administrative cases and pesticide enforcement actions and compliance activities related to FIFRA, TSCA and EPCRA (Emergency Planning and Community Right-to-Know Act). To maintain currency, EDR contacts the Agency on a quarterly basis.

Date of Government Version: 04/09/2009 Date Data Arrived at EDR: 04/16/2009

Date Made Active in Reports: 05/11/2009 Number of Days to Update: 25 Source: EPA/Office of Prevention, Pesticides and Toxic Substances

Telephone: 202-566-1667 Last EDR Contact: 08/18/2017

Next Scheduled EDR Contact: 12/04/2017 Data Release Frequency: Quarterly

FTTS INSP: FIFRA/ TSCA Tracking System - FIFRA (Federal Insecticide, Fungicide, & Rodenticide Act)/TSCA (Toxic Substances Control Act) A listing of FIFRA/TSCA Tracking System (FTTS) inspections and enforcements.

Date of Government Version: 04/09/2009 Date Data Arrived at EDR: 04/16/2009 Date Made Active in Reports: 05/11/2009

Number of Days to Update: 25

Source: EPA

Telephone: 202-566-1667 Last EDR Contact: 08/18/2017

Next Scheduled EDR Contact: 12/04/2017 Data Release Frequency: Quarterly

MLTS: Material Licensing Tracking System

MLTS is maintained by the Nuclear Regulatory Commission and contains a list of approximately 8,100 sites which possess or use radioactive materials and which are subject to NRC licensing requirements. To maintain currency, EDR contacts the Agency on a quarterly basis.

Date of Government Version: 08/30/2016 Date Data Arrived at EDR: 09/08/2016 Date Made Active in Reports: 10/21/2016

Number of Days to Update: 43

Source: Nuclear Regulatory Commission Telephone: 301-415-7169

Last EDR Contact: 08/01/2017 Next Scheduled EDR Contact: 11/20/2017 Data Release Frequency: Quarterly

TC5068206.2s Page GR-21

COAL ASH DOE: Steam-Electric Plant Operation Data
A listing of power plants that store ash in surface ponds.

Date of Government Version: 12/31/2005 Date Data Arrived at EDR: 08/07/2009 Date Made Active in Reports: 10/22/2009

Number of Days to Update: 76

Source: Department of Energy Telephone: 202-586-8719 Last EDR Contact: 10/03/2017

Next Scheduled EDR Contact: 12/18/2017 Data Release Frequency: Varies

COAL ASH EPA: Coal Combustion Residues Surface Impoundments List

A listing of coal combustion residues surface impoundments with high hazard potential ratings.

Date of Government Version: 07/01/2014 Date Data Arrived at EDR: 09/10/2014 Date Made Active in Reports: 10/20/2014

Number of Days to Update: 40

Source: Environmental Protection Agency

Telephone: N/A

Last EDR Contact: 09/08/2017

Next Scheduled EDR Contact: 12/18/2017 Data Release Frequency: Varies

PCB TRANSFORMER: PCB Transformer Registration Database

The database of PCB transformer registrations that includes all PCB registration submittals.

Date of Government Version: 02/01/2011 Date Data Arrived at EDR: 10/19/2011 Date Made Active in Reports: 01/10/2012

Number of Days to Update: 83

Source: Environmental Protection Agency

Telephone: 202-566-0517 Last EDR Contact: 07/28/2017

Next Scheduled EDR Contact: 11/08/2017

Data Release Frequency: Varies

RADINFO: Radiation Information Database

The Radiation Information Database (RADINFO) contains information about facilities that are regulated by U.S. Environmental Protection Agency (EPA) regulations for radiation and radioactivity.

Date of Government Version: 01/04/2017 Date Data Arrived at EDR: 01/06/2017 Date Made Active in Reports: 02/10/2017

Number of Days to Update: 35

Source: Environmental Protection Agency

Telephone: 202-343-9775 Last EDR Contact: 07/12/2017

Next Scheduled EDR Contact: 10/16/2017 Data Release Frequency: Quarterly

HIST FTTS: FIFRA/TSCA Tracking System Administrative Case Listing

A complete administrative case listing from the FIFRA/TSCA Tracking System (FTTS) for all ten EPA regions. The information was obtained from the National Compliance Database (NCDB). NCDB supports the implementation of FIFRA (Federal Insecticide, Fungicide, and Rodenticide Act) and TSCA (Toxic Substances Control Act). Some EPA regions are now closing out records. Because of that, and the fact that some EPA regions are not providing EPA Headquarters with updated records, it was decided to create a HIST FTTS database. It included records that may not be included in the newer FTTS database updates. This database is no longer updated.

Date of Government Version: 10/19/2006 Date Data Arrived at EDR: 03/01/2007 Date Made Active in Reports: 04/10/2007

Number of Days to Update: 40

Source: Environmental Protection Agency

Telephone: 202-564-2501 Last EDR Contact: 12/17/2007

Next Scheduled EDR Contact: 03/17/2008

Data Release Frequency: No Update Planned

HIST FTTS INSP: FIFRA/TSCA Tracking System Inspection & Enforcement Case Listing

A complete inspection and enforcement case listing from the FIFRA/TSCA Tracking System (FTTS) for all ten EPA regions. The information was obtained from the National Compliance Database (NCDB). NCDB supports the implementation of FIFRA (Federal Insecticide, Fungicide, and Rodenticide Act) and TSCA (Toxic Substances Control Act). Some EPA regions are now closing out records. Because of that, and the fact that some EPA regions are not providing EPA Headquarters with updated records, it was decided to create a HIST FTTS database. It included records that may not be included in the newer FTTS database updates. This database is no longer updated.

Date of Government Version: 10/19/2006 Date Data Arrived at EDR: 03/01/2007 Date Made Active in Reports: 04/10/2007

Number of Days to Update: 40

Source: Environmental Protection Agency

Telephone: 202-564-2501 Last EDR Contact: 12/17/2008

Next Scheduled EDR Contact: 03/17/2008 Data Release Frequency: No Update Planned

DOT OPS: Incident and Accident Data

Department of Transporation, Office of Pipeline Safety Incident and Accident data.

Date of Government Version: 07/31/2012 Date Data Arrived at EDR: 08/07/2012 Date Made Active in Reports: 09/18/2012

Number of Days to Update: 42

Source: Department of Transporation, Office of Pipeline Safety

Telephone: 202-366-4595 Last EDR Contact: 08/01/2017

Next Scheduled EDR Contact: 11/13/2017 Data Release Frequency: Varies

CONSENT: Superfund (CERCLA) Consent Decrees

Major legal settlements that establish responsibility and standards for cleanup at NPL (Superfund) sites. Released periodically by United States District Courts after settlement by parties to litigation matters.

Date of Government Version: 09/30/2016 Date Data Arrived at EDR: 11/18/2016 Date Made Active in Reports: 02/03/2017

Number of Days to Update: 77

Source: Department of Justice, Consent Decree Library

Telephone: Varies

Last EDR Contact: 09/25/2017

Next Scheduled EDR Contact: 01/08/2018

Data Release Frequency: Varies

BRS: Biennial Reporting System

The Biennial Reporting System is a national system administered by the EPA that collects data on the generation and management of hazardous waste. BRS captures detailed data from two groups: Large Quantity Generators (LQG) and Treatment, Storage, and Disposal Facilities.

Date of Government Version: 12/31/2015 Date Data Arrived at EDR: 02/22/2017 Date Made Active in Reports: 09/28/2017

Number of Days to Update: 218

Source: EPA/NTIS Telephone: 800-424-9346 Last EDR Contact: 09/21/2017

Next Scheduled EDR Contact: 12/04/2017 Data Release Frequency: Biennially

INDIAN RESERV: Indian Reservations

This map layer portrays Indian administered lands of the United States that have any area equal to or greater than 640 acres.

Date of Government Version: 12/31/2014 Date Data Arrived at EDR: 07/14/2015 Date Made Active in Reports: 01/10/2017

Number of Days to Update: 546

Source: USGS

Telephone: 202-208-3710 Last EDR Contact: 07/11/2017

Next Scheduled EDR Contact: 10/23/2017 Data Release Frequency: Semi-Annually

FUSRAP: Formerly Utilized Sites Remedial Action Program

DOE established the Formerly Utilized Sites Remedial Action Program (FUSRAP) in 1974 to remediate sites where radioactive contamination remained from Manhattan Project and early U.S. Atomic Energy Commission (AEC) operations.

Date of Government Version: 12/23/2016 Date Data Arrived at EDR: 12/27/2016 Date Made Active in Reports: 02/17/2017

Number of Days to Update: 52

Source: Department of Energy Telephone: 202-586-3559 Last EDR Contact: 08/03/2017

Next Scheduled EDR Contact: 11/20/2017 Data Release Frequency: Varies

UMTRA: Uranium Mill Tailings Sites

Uranium ore was mined by private companies for federal government use in national defense programs. When the mills shut down, large piles of the sand-like material (mill tailings) remain after uranium has been extracted from the ore. Levels of human exposure to radioactive materials from the piles are low; however, in some cases tailings were used as construction materials before the potential health hazards of the tailings were recognized.

Date of Government Version: 09/14/2010 Date Data Arrived at EDR: 10/07/2011 Date Made Active in Reports: 03/01/2012

Number of Days to Update: 146

Source: Department of Energy Telephone: 505-845-0011 Last EDR Contact: 08/22/2017

Next Scheduled EDR Contact: 12/04/2017 Data Release Frequency: Varies

LEAD SMELTER 1: Lead Smelter Sites

A listing of former lead smelter site locations.

Date of Government Version: 05/30/2017 Date Data Arrived at EDR: 06/09/2017 Date Made Active in Reports: 09/15/2017

Number of Days to Update: 98

Source: Environmental Protection Agency

Telephone: 703-603-8787 Last EDR Contact: 07/07/2017

Next Scheduled EDR Contact: 10/16/2017 Data Release Frequency: Varies

LEAD SMELTER 2: Lead Smelter Sites

A list of several hundred sites in the U.S. where secondary lead smelting was done from 1931and 1964. These sites

may pose a threat to public health through ingestion or inhalation of contaminated soil or dust

Date of Government Version: 04/05/2001 Date Data Arrived at EDR: 10/27/2010 Date Made Active in Reports: 12/02/2010

Number of Days to Update: 36

Source: American Journal of Public Health Telephone: 703-305-6451

Last EDR Contact: 12/02/2009
Next Scheduled EDR Contact: N/A

Data Release Frequency: No Update Planned

US AIRS (AFS): Aerometric Information Retrieval System Facility Subsystem (AFS)

The database is a sub-system of Aerometric Information Retrieval System (AIRS). AFS contains compliance data on air pollution point sources regulated by the U.S. EPA and/or state and local air regulatory agencies. This information comes from source reports by various stationary sources of air pollution, such as electric power plants, steel mills, factories, and universities, and provides information about the air pollutants they produce. Action, air program, air program pollutant, and general level plant data. It is used to track emissions and compliance data from industrial plants.

Date of Government Version: 10/12/2016 Date Data Arrived at EDR: 10/26/2016 Date Made Active in Reports: 02/03/2017

Number of Days to Update: 100

Source: EPA

Telephone: 202-564-2496 Last EDR Contact: 09/26/2017

Next Scheduled EDR Contact: 01/08/2018 Data Release Frequency: Annually

US AIRS MINOR: Air Facility System Data A listing of minor source facilities.

Date of Government Version: 10/12/2016 Date Data Arrived at EDR: 10/26/2016 Date Made Active in Reports: 02/03/2017

Number of Days to Update: 100

Source: EPA

Telephone: 202-564-2496 Last EDR Contact: 09/26/2017

Next Scheduled EDR Contact: 01/08/2018 Data Release Frequency: Annually

US MINES: Mines Master Index File

Contains all mine identification numbers issued for mines active or opened since 1971. The data also includes violation information.

Date of Government Version: 02/08/2017 Date Data Arrived at EDR: 02/28/2017 Date Made Active in Reports: 04/07/2017

Number of Days to Update: 38

Source: Department of Labor, Mine Safety and Health Administration

Telephone: 303-231-5959 Last EDR Contact: 08/30/2017

Next Scheduled EDR Contact: 12/11/2017 Data Release Frequency: Semi-Annually

US MINES 2: Ferrous and Nonferrous Metal Mines Database Listing

This map layer includes ferrous (ferrous metal mines are facilities that extract ferrous metals, such as iron ore or molybdenum) and nonferrous (Nonferrous metal mines are facilities that extract nonferrous metals, such as gold, silver, copper, zinc, and lead) metal mines in the United States.

Date of Government Version: 12/05/2005 Date Data Arrived at EDR: 02/29/2008 Date Made Active in Reports: 04/18/2008

Number of Days to Update: 49

Source: USGS

Telephone: 703-648-7709 Last EDR Contact: 09/01/2017

Next Scheduled EDR Contact: 12/11/2017 Data Release Frequency: Varies

US MINES 3: Active Mines & Mineral Plants Database Listing

Active Mines and Mineral Processing Plant operations for commodities monitored by the Minerals Information Team of the USGS.

Date of Government Version: 04/14/2011 Date Data Arrived at EDR: 06/08/2011 Date Made Active in Reports: 09/13/2011

Number of Days to Update: 97

Source: USGS

Telephone: 703-648-7709 Last EDR Contact: 09/01/2017

Next Scheduled EDR Contact: 12/11/2017

Data Release Frequency: Varies

ABANDONED MINES: Abandoned Mines

An inventory of land and water impacted by past mining (primarily coal mining) is maintained by OSMRE to provide information needed to implement the Surface Mining Control and Reclamation Act of 1977 (SMCRA). The inventory contains information on the location, type, and extent of AML impacts, as well as, information on the cost associated with the reclamation of those problems. The inventory is based upon field surveys by State, Tribal, and OSMRE program officials. It is dynamic to the extent that it is modified as new problems are identified and existing problems are reclaimed.

Date of Government Version: 03/14/2017 Date Data Arrived at EDR: 03/17/2017 Date Made Active in Reports: 04/07/2017

Number of Days to Update: 21

Source: Department of Interior Telephone: 202-208-2609 Last EDR Contact: 09/25/2017

Next Scheduled EDR Contact: 12/25/2017 Data Release Frequency: Quarterly

FINDS: Facility Index System/Facility Registry System

Facility Index System. FINDS contains both facility information and 'pointers' to other sources that contain more detail. EDR includes the following FINDS databases in this report: PCS (Permit Compliance System), AIRS (Aerometric Information Retrieval System), DOCKET (Enforcement Docket used to manage and track information on civil judicial enforcement cases for all environmental statutes), FURS (Federal Underground Injection Control), C-DOCKET (Criminal Docket System used to track criminal enforcement actions for all environmental statutes), FFIS (Federal Facilities Information System), STATE (State Environmental Laws and Statutes), and PADS (PCB Activity Data System).

Date of Government Version: 07/23/2017 Date Data Arrived at EDR: 09/06/2017 Date Made Active in Reports: 09/15/2017

Number of Days to Update: 9

Source: EPA

Telephone: (415) 947-8000 Last EDR Contact: 09/06/2017

Next Scheduled EDR Contact: 12/18/2017 Data Release Frequency: Quarterly

UXO: Unexploded Ordnance Sites

A listing of unexploded ordnance site locations

Date of Government Version: 10/25/2015 Date Data Arrived at EDR: 01/29/2016 Date Made Active in Reports: 04/05/2016

Number of Days to Update: 67

Source: Department of Defense Telephone: 571-373-0407 Last EDR Contact: 07/17/2017

Next Scheduled EDR Contact: 10/30/2017 Data Release Frequency: Varies

ECHO: Enforcement & Compliance History Information

ECHO provides integrated compliance and enforcement information for about 800,000 regulated facilities nationwide.

Date of Government Version: 03/19/2017 Date Data Arrived at EDR: 03/21/2017 Date Made Active in Reports: 05/12/2017

Number of Days to Update: 52

Source: Environmental Protection Agency

Telephone: 202-564-2280 Last EDR Contact: 09/06/2017

Next Scheduled EDR Contact: 12/18/2017 Data Release Frequency: Quarterly

DOCKET HWC: Hazardous Waste Compliance Docket Listing

A complete list of the Federal Agency Hazardous Waste Compliance Docket Facilities.

Date of Government Version: 06/02/2016 Date Data Arrived at EDR: 06/03/2016 Date Made Active in Reports: 09/02/2016

Number of Days to Update: 91

Source: Environmental Protection Agency

Telephone: 202-564-0527 Last EDR Contact: 09/21/2017

Next Scheduled EDR Contact: 12/11/2017 Data Release Frequency: Varies

FUELS PROGRAM: EPA Fuels Program Registered Listing

This listing includes facilities that are registered under the Part 80 (Code of Federal Regulations) EPA Fuels

Programs. All companies now are required to submit new and updated registrations.

Date of Government Version: 08/17/2017 Date Data Arrived at EDR: 08/17/2017 Date Made Active in Reports: 09/15/2017

Number of Days to Update: 29

Source: EPA

Telephone: 800-385-6164 Last EDR Contact: 08/17/2017

Next Scheduled EDR Contact: 12/04/2017 Data Release Frequency: Quarterly

CA BOND EXP. PLAN: Bond Expenditure Plan

Department of Health Services developed a site-specific expenditure plan as the basis for an appropriation of

Hazardous Substance Cleanup Bond Act funds. It is not updated.

Date of Government Version: 01/01/1989 Date Data Arrived at EDR: 07/27/1994 Date Made Active in Reports: 08/02/1994

Number of Days to Update: 6

Source: Department of Health Services

Telephone: 916-255-2118 Last EDR Contact: 05/31/1994 Next Scheduled EDR Contact: N/A

Data Release Frequency: No Update Planned

CORTESE: "Cortese" Hazardous Waste & Substances Sites List

The sites for the list are designated by the State Water Resource Control Board (LUST), the Integrated Waste

Board (SWF/LS), and the Department of Toxic Substances Control (Cal-Sites).

Date of Government Version: 12/28/2016 Date Data Arrived at EDR: 12/28/2016 Date Made Active in Reports: 03/02/2017

Number of Days to Update: 64

Source: CAL EPA/Office of Emergency Information

Telephone: 916-323-3400 Last EDR Contact: 09/21/2017

Next Scheduled EDR Contact: 01/01/2018 Data Release Frequency: Quarterly

DRYCLEANERS: Cleaner Facilities

A list of drycleaner related facilities that have EPA ID numbers. These are facilities with certain SIC codes: power laundries, family and commercial; garment pressing and cleaner's agents; linen supply; coin-operated laundries and cleaning; drycleaning plants, except rugs; carpet and upholster cleaning; industrial launderers; laundry and garment services.

Date of Government Version: 03/09/2017 Date Data Arrived at EDR: 04/11/2017 Date Made Active in Reports: 05/23/2017

Number of Days to Update: 42

Source: Department of Toxic Substance Control

Telephone: 916-327-4498 Last EDR Contact: 08/08/2017

Next Scheduled EDR Contact: 12/18/2017 Data Release Frequency: Annually

EMI: Emissions Inventory Data

Toxics and criteria pollutant emissions data collected by the ARB and local air pollution agencies.

Date of Government Version: 12/31/2015 Date Data Arrived at EDR: 03/21/2017 Date Made Active in Reports: 08/15/2017

Number of Days to Update: 147

Source: California Air Resources Board

Telephone: 916-322-2990 Last EDR Contact: 09/22/2017

Next Scheduled EDR Contact: 01/01/2018

Data Release Frequency: Varies

ENF: Enforcement Action Listing

A listing of Water Board Enforcement Actions. Formal is everything except Oral/Verbal Communication, Notice of Violation, Expedited Payment Letter, and Staff Enforcement Letter.

Date of Government Version: 05/01/2017
Date Data Arrived at EDR: 05/03/2017
Date Made Active in Reports: 08/15/2017
Number of Days to Lindston 104

Number of Days to Update: 104

Source: State Water Resoruces Control Board

Telephone: 916-445-9379 Last EDR Contact: 08/18/2017

Next Scheduled EDR Contact: 11/08/2017 Data Release Frequency: Varies

Financial Assurance 1: Financial Assurance Information Listing

Financial Assurance information

Date of Government Version: 06/05/2017 Date Data Arrived at EDR: 06/09/2017 Date Made Active in Reports: 08/15/2017

Number of Days to Update: 67

Source: Department of Toxic Substances Control

Telephone: 916-255-3628 Last EDR Contact: 07/21/2017

Next Scheduled EDR Contact: 10/30/2017 Data Release Frequency: Varies

Financial Assurance 2: Financial Assurance Information Listing

A listing of financial assurance information for solid waste facilities. Financial assurance is intended to ensure that resources are available to pay for the cost of closure, post-closure care, and corrective measures if the owner or operator of a regulated facility is unable or unwilling to pay.

Date of Government Version: 05/16/2017 Date Data Arrived at EDR: 05/19/2017 Date Made Active in Reports: 08/15/2017

Number of Days to Update: 88

Source: California Integrated Waste Management Board

Telephone: 916-341-6066 Last EDR Contact: 08/10/2017

Next Scheduled EDR Contact: 11/27/2017 Data Release Frequency: Varies

HAZNET: Facility and Manifest Data

Facility and Manifest Data. The data is extracted from the copies of hazardous waste manifests received each year by the DTSC. The annual volume of manifests is typically 700,000 - 1,000,000 annually, representing approximately 350,000 - 500,000 shipments. Data are from the manifests submitted without correction, and therefore many contain some invalid values for data elements such as generator ID, TSD ID, waste category, and disposal method. This database begins with calendar year 1993.

Date of Government Version: 12/31/2015 Date Data Arrived at EDR: 10/12/2016 Date Made Active in Reports: 12/15/2016

Number of Days to Update: 64

Source: California Environmental Protection Agency

Telephone: 916-255-1136 Last EDR Contact: 07/12/2017

Next Scheduled EDR Contact: 10/23/2017 Data Release Frequency: Annually

ICE: ICE

Contains data pertaining to the Permitted Facilities with Inspections / Enforcements sites tracked in Envirostor.

Date of Government Version: 05/22/2017 Date Data Arrived at EDR: 05/24/2017 Date Made Active in Reports: 08/18/2017

Number of Days to Update: 86

Source: Department of Toxic Subsances Control

Telephone: 877-786-9427 Last EDR Contact: 08/22/2017

Next Scheduled EDR Contact: 12/04/2017 Data Release Frequency: Quarterly

HIST CORTESE: Hazardous Waste & Substance Site List

The sites for the list are designated by the State Water Resource Control Board [LUST], the Integrated Waste Board [SWF/LS], and the Department of Toxic Substances Control [CALSITES]. This listing is no longer updated by the state agency.

Date of Government Version: 04/01/2001 Date Data Arrived at EDR: 01/22/2009 Date Made Active in Reports: 04/08/2009

Number of Days to Update: 76

Source: Department of Toxic Substances Control

Telephone: 916-323-3400 Last EDR Contact: 01/22/2009 Next Scheduled EDR Contact: N/A

Data Release Frequency: No Update Planned

HWP: EnviroStor Permitted Facilities Listing

Detailed information on permitted hazardous waste facilities and corrective action ("cleanups") tracked in EnviroStor.

Date of Government Version: 05/22/2017 Date Data Arrived at EDR: 05/24/2017 Date Made Active in Reports: 08/18/2017

Number of Days to Update: 86

Source: Department of Toxic Substances Control

Telephone: 916-323-3400 Last EDR Contact: 08/22/2017

Next Scheduled EDR Contact: 12/04/2017 Data Release Frequency: Quarterly

HWT: Registered Hazardous Waste Transporter Database

A listing of hazardous waste transporters. In California, unless specifically exempted, it is unlawful for any person to transport hazardous wastes unless the person holds a valid registration issued by DTSC. A hazardous waste transporter registration is valid for one year and is assigned a unique registration number.

Date of Government Version: 04/11/2017 Date Data Arrived at EDR: 04/13/2017 Date Made Active in Reports: 04/26/2017

Number of Days to Update: 13

Source: Department of Toxic Substances Control

Telephone: 916-440-7145 Last EDR Contact: 07/12/2017

Next Scheduled EDR Contact: 10/23/2017 Data Release Frequency: Quarterly

MINES: Mines Site Location Listing

A listing of mine site locations from the Office of Mine Reclamation.

Date of Government Version: 09/12/2016 Date Data Arrived at EDR: 09/14/2016 Date Made Active in Reports: 10/14/2016

Number of Days to Update: 30

Source: Department of Conservation

Telephone: 916-322-1080 Last EDR Contact: 09/12/2017

Next Scheduled EDR Contact: 12/25/2017

Data Release Frequency: Varies

MWMP: Medical Waste Management Program Listing

The Medical Waste Management Program (MWMP) ensures the proper handling and disposal of medical waste by permitting and inspecting medical waste Offsite Treatment Facilities (PDF) and Transfer Stations (PDF) throughout the state. MWMP also oversees all Medical Waste Transporters.

Date of Government Version: 05/25/2017 Date Data Arrived at EDR: 06/06/2017 Date Made Active in Reports: 08/23/2017

Number of Days to Update: 78

Source: Department of Public Health Telephone: 916-558-1784

Last EDR Contact: 09/06/2017

Next Scheduled EDR Contact: 12/18/2017 Data Release Frequency: Varies

NPDES: NPDES Permits Listing

A listing of NPDES permits, including stormwater.

Date of Government Version: 11/14/2016 Date Data Arrived at EDR: 11/15/2016 Date Made Active in Reports: 03/02/2017

Number of Days to Update: 107

Source: State Water Resources Control Board

Telephone: 916-445-9379 Last EDR Contact: 08/17/2017

Next Scheduled EDR Contact: 11/27/2017 Data Release Frequency: Quarterly

PEST LIC: Pesticide Regulation Licenses Listing

A listing of licenses and certificates issued by the Department of Pesticide Regulation. The DPR issues licenses and/or certificates to: Persons and businesses that apply or sell pesticides; Pest control dealers and brokers; Persons who advise on agricultural pesticide applications.

Date of Government Version: 06/05/2017 Date Data Arrived at EDR: 06/07/2017 Date Made Active in Reports: 08/25/2017

Number of Days to Update: 79

Source: Department of Pesticide Regulation Telephone: 916-445-4038

Last EDR Contact: 09/06/2017

Next Scheduled EDR Contact: 12/18/2017 Data Release Frequency: Quarterly

PROC: Certified Processors Database A listing of certified processors.

Date of Government Version: 03/13/2017 Date Data Arrived at EDR: 03/14/2017 Date Made Active in Reports: 05/03/2017

Number of Days to Update: 50

Source: Department of Conservation

Telephone: 916-323-3836 Last EDR Contact: 09/12/2017

Next Scheduled EDR Contact: 12/25/2017 Data Release Frequency: Quarterly

NOTIFY 65: Proposition 65 Records

Listings of all Proposition 65 incidents reported to counties by the State Water Resources Control Board and the Regional Water Quality Control Board. This database is no longer updated by the reporting agency.

Date of Government Version: 12/16/2016 Date Data Arrived at EDR: 12/22/2016 Date Made Active in Reports: 03/02/2017

Number of Days to Update: 70

Source: State Water Resources Control Board

Telephone: 916-445-3846 Last EDR Contact: 09/18/2017

Next Scheduled EDR Contact: 01/01/2018

Data Release Frequency: No Update Planned

UIC: UIC Listing

A listing of wells identified as underground injection wells, in the California Oil and Gas Wells database.

Date of Government Version: 01/20/2017 Date Data Arrived at EDR: 03/14/2017 Date Made Active in Reports: 05/03/2017

Number of Days to Update: 50

Source: Deaprtment of Conservation Telephone: 916-445-2408 Last EDR Contact: 09/12/2017

Next Scheduled EDR Contact: 12/25/2017

Data Release Frequency: Varies

WASTEWATER PITS: Oil Wastewater Pits Listing

Water officials discovered that oil producers have been dumping chemical-laden wastewater into hundreds of unlined pits that are operating without proper permits. Inspections completed by the Central Valley Regional Water Quality Control Board revealed the existence of previously unidentified waste sites. The water board?s review found that more than one-third of the region?s active disposal pits are operating without permission.

Date of Government Version: 04/15/2015 Date Data Arrived at EDR: 04/17/2015 Date Made Active in Reports: 06/23/2015

Number of Days to Update: 67

Source: RWQCB, Central Valley Region

Telephone: 559-445-5577 Last EDR Contact: 07/14/2017

Next Scheduled EDR Contact: 10/23/2017 Data Release Frequency: Varies

WDS: Waste Discharge System

Sites which have been issued waste discharge requirements.

Date of Government Version: 06/19/2007 Date Data Arrived at EDR: 06/20/2007 Date Made Active in Reports: 06/29/2007

Number of Days to Update: 9

Source: State Water Resources Control Board

Telephone: 916-341-5227 Last EDR Contact: 08/18/2017

Next Scheduled EDR Contact: 12/04/2017 Data Release Frequency: Quarterly

WIP: Well Investigation Program Case List

Well Investigation Program case in the San Gabriel and San Fernando Valley area.

Date of Government Version: 07/03/2009 Date Data Arrived at EDR: 07/21/2009 Date Made Active in Reports: 08/03/2009

Number of Days to Update: 13

Source: Los Angeles Water Quality Control Board

Telephone: 213-576-6726 Last EDR Contact: 09/25/2017

Next Scheduled EDR Contact: 01/08/2018

Data Release Frequency: Varies

EDR HIGH RISK HISTORICAL RECORDS

EDR Exclusive Records

EDR MGP: EDR Proprietary Manufactured Gas Plants

The EDR Proprietary Manufactured Gas Plant Database includes records of coal gas plants (manufactured gas plants) compiled by EDR's researchers. Manufactured gas sites were used in the United States from the 1800's to 1950's to produce a gas that could be distributed and used as fuel. These plants used whale oil, rosin, coal, or a mixture of coal, oil, and water that also produced a significant amount of waste. Many of the byproducts of the gas production, such as coal tar (oily waste containing volatile and non-volatile chemicals), sludges, oils and other compounds are potentially hazardous to human health and the environment. The byproduct from this process was frequently disposed of directly at the plant site and can remain or spread slowly, serving as a continuous source of soil and groundwater contamination.

Date of Government Version: N/A Source: EDR, Inc.
Date Data Arrived at EDR: N/A Telephone: N/A
Date Made Active in Reports: N/A Last EDR Contact: N/A

Number of Days to Update: N/A Next Scheduled EDR Contact: N/A

Data Release Frequency: No Update Planned

EDR Hist Auto: EDR Exclusive Historic Gas Stations

EDR has searched selected national collections of business directories and has collected listings of potential gas station/filling station/service station sites that were available to EDR researchers. EDR's review was limited to those categories of sources that might, in EDR's opinion, include gas station/filling station/service station establishments. The categories reviewed included, but were not limited to gas, gas station, gasoline station, filling station, auto, automobile repair, auto service station, service station, etc. This database falls within a category of information EDR classifies as "High Risk Historical Records", or HRHR. EDR's HRHR effort presents unique and sometimes proprietary data about past sites and operations that typically create environmental concerns, but may not show up in current government records searches.

Date of Government Version: N/A Source: EDR, Inc.
Date Data Arrived at EDR: N/A Telephone: N/A
Date Made Active in Reports: N/A Last EDR Contact: N/A

Number of Days to Update: N/A Next Scheduled EDR Contact: N/A

Data Release Frequency: Varies

EDR Hist Cleaner: EDR Exclusive Historic Dry Cleaners

EDR has searched selected national collections of business directories and has collected listings of potential dry cleaner sites that were available to EDR researchers. EDR's review was limited to those categories of sources that might, in EDR's opinion, include dry cleaning establishments. The categories reviewed included, but were not limited to dry cleaners, cleaners, laundry, laundromat, cleaning/laundry, wash & dry etc. This database falls within a category of information EDR classifies as "High Risk Historical Records", or HRHR. EDR's HRHR effort presents unique and sometimes proprietary data about past sites and operations that typically create environmental concerns, but may not show up in current government records searches.

Date of Government Version: N/A Source: EDR, Inc.

Date Data Arrived at EDR: N/A Telephone: N/A

Date Made Active in Reports: N/A Last EDR Contact: N/A

Number of Days to Update: N/A Next Scheduled EDR Contact: N/A Data Release Frequency: Varies

EDR RECOVERED GOVERNMENT ARCHIVES

Exclusive Recovered Govt. Archives

RGA LF: Recovered Government Archive Solid Waste Facilities List

The EDR Recovered Government Archive Landfill database provides a list of landfills derived from historical databases and includes many records that no longer appear in current government lists. Compiled from Records formerly available from the Department of Resources Recycling and Recovery in California.

Date of Government Version: N/A Date Data Arrived at EDR: 07/01/2013 Date Made Active in Reports: 01/13/2014 Number of Days to Update: 196

Source: Department of Resources Recycling and Recovery Telephone: N/A Last EDR Contact: 06/01/2012 Next Scheduled EDR Contact: N/A Data Release Frequency: Varies

RGA LUST: Recovered Government Archive Leaking Underground Storage Tank

The EDR Recovered Government Archive Leaking Underground Storage Tank database provides a list of LUST incidents derived from historical databases and includes many records that no longer appear in current government lists. Compiled from Records formerly available from the State Water Resources Control Board in California.

Data Release Frequency: Varies

Date of Government Version: N/A Date Data Arrived at EDR: 07/01/2013 Date Made Active in Reports: 12/30/2013 Number of Days to Update: 182

Source: State Water Resources Control Board Telephone: N/A Last EDR Contact: 06/01/2012 Next Scheduled EDR Contact: N/A

COUNTY RECORDS

ALAMEDA COUNTY:

Contaminated Sites

A listing of contaminated sites overseen by the Toxic Release Program (oil and groundwater contamination from chemical releases and spills) and the Leaking Underground Storage Tank Program (soil and ground water contamination from leaking petroleum USTs).

Date of Government Version: 04/10/2017 Date Data Arrived at EDR: 04/11/2017 Date Made Active in Reports: 05/12/2017

Number of Days to Update: 31

Source: Alameda County Environmental Health Services

Telephone: 510-567-6700 Last EDR Contact: 09/21/2017

Next Scheduled EDR Contact: 10/23/2017 Data Release Frequency: Semi-Annually

Underground Tanks

Underground storage tank sites located in Alameda county.

Date of Government Version: 07/07/2017 Date Data Arrived at EDR: 07/11/2017 Date Made Active in Reports: 08/23/2017

Number of Days to Update: 43

Source: Alameda County Environmental Health Services

Telephone: 510-567-6700 Last EDR Contact: 07/07/2017

Next Scheduled EDR Contact: 04/24/2047 Data Release Frequency: Semi-Annually

AMADOR COUNTY:

CUPA Facility List Cupa Facility List

> Date of Government Version: 06/20/2017 Date Data Arrived at EDR: 06/21/2017 Date Made Active in Reports: 08/09/2017

Number of Days to Update: 49

Source: Amador County Environmental Health

Telephone: 209-223-6439 Last EDR Contact: 08/31/2017

Next Scheduled EDR Contact: 12/18/2017

Data Release Frequency: Varies

BUTTE COUNTY:

CUPA Facility Listing Cupa facility list.

Date of Government Version: 04/21/2017 Date Data Arrived at EDR: 04/25/2017 Date Made Active in Reports: 08/09/2017

Number of Days to Update: 106

Source: Public Health Department Telephone: 530-538-7149 Last EDR Contact: 09/18/2017

Next Scheduled EDR Contact: 10/23/2017
Data Release Frequency: No Update Planned

CALVERAS COUNTY:

CUPA Facility Listing
Cupa Facility Listing

Date of Government Version: 04/25/2017 Date Data Arrived at EDR: 04/27/2017 Date Made Active in Reports: 08/09/2017

Number of Days to Update: 104

Source: Calveras County Environmental Health

Telephone: 209-754-6399 Last EDR Contact: 09/05/2017

Next Scheduled EDR Contact: 01/08/2018 Data Release Frequency: Quarterly

COLUSA COUNTY:

CUPA Facility List

Cupa facility list.

Date of Government Version: 02/23/2017 Date Data Arrived at EDR: 02/24/2017 Date Made Active in Reports: 05/12/2017

Number of Days to Update: 77

Source: Health & Human Services Telephone: 530-458-0396 Last EDR Contact: 08/03/2017

Next Scheduled EDR Contact: 11/20/2017 Data Release Frequency: Varies

CONTRA COSTA COUNTY:

Site List

List includes sites from the underground tank, hazardous waste generator and business plan/2185 programs.

Date of Government Version: 05/26/2017 Date Data Arrived at EDR: 05/30/2017 Date Made Active in Reports: 07/27/2017

Number of Days to Update: 58

Source: Contra Costa Health Services Department

Telephone: 925-646-2286 Last EDR Contact: 07/31/2017

Next Scheduled EDR Contact: 11/13/2017 Data Release Frequency: Semi-Annually

DEL NORTE COUNTY:

CUPA Facility List Cupa Facility list

> Date of Government Version: 05/02/2017 Date Data Arrived at EDR: 05/04/2017 Date Made Active in Reports: 08/04/2017

Number of Days to Update: 92

Source: Del Norte County Environmental Health Division

Telephone: 707-465-0426 Last EDR Contact: 07/27/2017

Next Scheduled EDR Contact: 11/13/2017

Data Release Frequency: Varies

EL DORADO COUNTY:

CUPA Facility List CUPA facility list.

Date of Government Version: 06/19/2017 Date Data Arrived at EDR: 06/20/2017 Date Made Active in Reports: 08/09/2017

Number of Days to Update: 50

Source: El Dorado County Environmental Management Department

Telephone: 530-621-6623 Last EDR Contact: 07/31/2017

Next Scheduled EDR Contact: 11/13/2017 Data Release Frequency: Varies

FRESNO COUNTY:

CUPA Resources List

Certified Unified Program Agency. CUPA's are responsible for implementing a unified hazardous materials and hazardous waste management regulatory program. The agency provides oversight of businesses that deal with hazardous materials, operate underground storage tanks or aboveground storage tanks.

Date of Government Version: 06/30/2017 Date Data Arrived at EDR: 07/05/2017 Date Made Active in Reports: 08/04/2017

Number of Days to Update: 30

Source: Dept. of Community Health Telephone: 559-445-3271 Last EDR Contact: 09/27/2017

Next Scheduled EDR Contact: 01/15/2018 Data Release Frequency: Semi-Annually

GLENN COUNTY:

CUPA Facility List Cupa facility list

> Date of Government Version: 12/02/2016 Date Data Arrived at EDR: 02/03/2017 Date Made Active in Reports: 05/25/2017

Number of Days to Update: 111

Source: Glenn County Air Pollution Control District

Telephone: 830-934-6500 Last EDR Contact: 07/21/2017

Next Scheduled EDR Contact: 11/08/2017 Data Release Frequency: Varies

HUMBOLDT COUNTY:

CUPA Facility List CUPA facility list.

> Date of Government Version: 03/20/2017 Date Data Arrived at EDR: 03/21/2017 Date Made Active in Reports: 05/17/2017

Number of Days to Update: 57

Source: Humboldt County Environmental Health Telephone: N/A

Last EDR Contact: 08/03/2017

Next Scheduled EDR Contact: 12/04/2017 Data Release Frequency: Varies

IMPERIAL COUNTY:

CUPA Facility List

Cupa facility list.

Date of Government Version: 04/24/2017 Date Data Arrived at EDR: 04/25/2017 Date Made Active in Reports: 08/04/2017

Number of Days to Update: 101

Source: San Diego Border Field Office Telephone: 760-339-2777 Last EDR Contact: 07/21/2017

Next Scheduled EDR Contact: 11/08/2017 Data Release Frequency: Varies

INYO COUNTY:

CUPA Facility List

Cupa facility list.

Date of Government Version: 06/08/2017 Date Data Arrived at EDR: 06/09/2017 Date Made Active in Reports: 08/04/2017

Number of Days to Update: 56

Source: Inyo County Environmental Health Services

Telephone: 760-878-0238 Last EDR Contact: 08/31/2017

Next Scheduled EDR Contact: 12/04/2017 Data Release Frequency: Varies

KERN COUNTY:

Underground Storage Tank Sites & Tank Listing Kern County Sites and Tanks Listing.

Date of Government Version: 08/07/2017 Date Data Arrived at EDR: 08/08/2017 Date Made Active in Reports: 09/21/2017

Number of Days to Update: 44

Source: Kern County Environment Health Services Department

Telephone: 661-862-8700 Last EDR Contact: 08/03/2017

Next Scheduled EDR Contact: 11/20/2017 Data Release Frequency: Quarterly

KINGS COUNTY:

CUPA Facility List

A listing of sites included in the county's Certified Unified Program Agency database. California's Secretary for Environmental Protection established the unified hazardous materials and hazardous waste regulatory program as required by chapter 6.11 of the California Health and Safety Code. The Unified Program consolidates the administration, permits, inspections, and enforcement activities.

Date of Government Version: 03/06/2017 Date Data Arrived at EDR: 03/07/2017 Date Made Active in Reports: 05/17/2017

Number of Days to Update: 71

Source: Kings County Department of Public Health

Telephone: 559-584-1411 Last EDR Contact: 09/22/2017

Next Scheduled EDR Contact: 12/04/2017 Data Release Frequency: Varies

LAKE COUNTY:

CUPA Facility List Cupa facility list

> Date of Government Version: 05/09/2017 Date Data Arrived at EDR: 05/11/2017 Date Made Active in Reports: 08/09/2017

Number of Days to Update: 90

Source: Lake County Environmental Health

Telephone: 707-263-1164 Last EDR Contact: 07/17/2017

Next Scheduled EDR Contact: 10/30/2017 Data Release Frequency: Varies

LASSEN COUNTY:

CUPA Facility List Cupa facility list

> Date of Government Version: 01/13/2017 Date Data Arrived at EDR: 04/25/2017 Date Made Active in Reports: 08/04/2017

Number of Days to Update: 101

Source: Lassen County Environmental Health

Telephone: 530-251-8528 Last EDR Contact: 07/21/2017

Next Scheduled EDR Contact: 11/08/2017

Data Release Frequency: Varies

LOS ANGELES COUNTY:

San Gabriel Valley Areas of Concern

San Gabriel Valley areas where VOC contamination is at or above the MCL as designated by region 9 EPA office.

Date of Government Version: 03/30/2009 Date Data Arrived at EDR: 03/31/2009 Date Made Active in Reports: 10/23/2009

Number of Days to Update: 206

Source: EPA Region 9 Telephone: 415-972-3178 Last EDR Contact: 09/18/2017

Next Scheduled EDR Contact: 01/01/2018 Data Release Frequency: No Update Planned

HMS: Street Number List

Industrial Waste and Underground Storage Tank Sites.

Date of Government Version: 04/18/2017 Date Data Arrived at EDR: 04/25/2017 Date Made Active in Reports: 08/18/2017

Number of Days to Update: 115

Source: Department of Public Works

Telephone: 626-458-3517 Last EDR Contact: 07/07/2017

Next Scheduled EDR Contact: 10/23/2017 Data Release Frequency: Semi-Annually

List of Solid Waste Facilities

Solid Waste Facilities in Los Angeles County.

Date of Government Version: 07/17/2017 Date Data Arrived at EDR: 07/18/2017 Date Made Active in Reports: 09/21/2017

Number of Days to Update: 65

Source: La County Department of Public Works

Telephone: 818-458-5185 Last EDR Contact: 07/18/2017

Next Scheduled EDR Contact: 10/30/2017 Data Release Frequency: Varies

City of Los Angeles Landfills

Landfills owned and maintained by the City of Los Angeles.

Date of Government Version: 01/01/2016 Date Data Arrived at EDR: 01/26/2016 Date Made Active in Reports: 03/22/2016

Number of Days to Update: 56

Source: Engineering & Construction Division

Telephone: 213-473-7869 Last EDR Contact: 07/13/2017

Next Scheduled EDR Contact: 10/30/2017 Data Release Frequency: Varies

Site Mitigation List

Industrial sites that have had some sort of spill or complaint.

Date of Government Version: 03/29/2016 Date Data Arrived at EDR: 04/06/2016 Date Made Active in Reports: 06/13/2016

Number of Days to Update: 68

Source: Community Health Services Telephone: 323-890-7806 Last EDR Contact: 07/17/2017

Next Scheduled EDR Contact: 10/30/2017 Data Release Frequency: Annually

City of El Segundo Underground Storage Tank

Underground storage tank sites located in El Segundo city.

Date of Government Version: 01/17/2017 Date Data Arrived at EDR: 01/18/2017 Date Made Active in Reports: 05/10/2017

Number of Days to Update: 112

Source: City of El Segundo Fire Department

Telephone: 310-524-2236 Last EDR Contact: 07/13/2017

Next Scheduled EDR Contact: 10/30/2017 Data Release Frequency: Semi-Annually

City of Long Beach Underground Storage Tank

Underground storage tank sites located in the city of Long Beach.

Date of Government Version: 03/09/2017 Date Data Arrived at EDR: 03/10/2017 Date Made Active in Reports: 05/03/2017

Number of Days to Update: 54

Source: City of Long Beach Fire Department

Telephone: 562-570-2563 Last EDR Contact: 07/21/2017

Next Scheduled EDR Contact: 11/08/2017 Data Release Frequency: Annually

City of Torrance Underground Storage Tank

Underground storage tank sites located in the city of Torrance.

Date of Government Version: 07/11/2017 Date Data Arrived at EDR: 07/14/2017 Date Made Active in Reports: 09/21/2017

Number of Days to Update: 69

Source: City of Torrance Fire Department

Telephone: 310-618-2973 Last EDR Contact: 07/07/2017

Next Scheduled EDR Contact: 10/23/2017 Data Release Frequency: Semi-Annually

MADERA COUNTY:

CUPA Facility List

A listing of sites included in the county's Certified Unified Program Agency database. California's Secretary for Environmental Protection established the unified hazardous materials and hazardous waste regulatory program as required by chapter 6.11 of the California Health and Safety Code. The Unified Program consolidates the administration, permits, inspections, and enforcement activities.

Date of Government Version: 06/01/2017 Date Data Arrived at EDR: 06/02/2017 Date Made Active in Reports: 08/04/2017

Number of Days to Update: 63

Source: Madera County Environmental Health

Telephone: 559-675-7823 Last EDR Contact: 08/21/2017

Next Scheduled EDR Contact: 12/04/2017 Data Release Frequency: Varies

MARIN COUNTY:

Underground Storage Tank Sites

Currently permitted USTs in Marin County.

Date of Government Version: 07/03/2017 Date Data Arrived at EDR: 09/06/2017 Date Made Active in Reports: 09/21/2017

Number of Days to Update: 15

Source: Public Works Department Waste Management

Telephone: 415-473-6647 Last EDR Contact: 09/27/2017

Next Scheduled EDR Contact: 01/15/2018 Data Release Frequency: Semi-Annually

MERCED COUNTY:

CUPA Facility List

CUPA facility list.

Date of Government Version: 02/22/2017 Date Data Arrived at EDR: 02/23/2017 Date Made Active in Reports: 05/17/2017

Number of Days to Update: 83

Source: Merced County Environmental Health

Telephone: 209-381-1094 Last EDR Contact: 09/27/2017

Next Scheduled EDR Contact: 12/04/2017 Data Release Frequency: Varies

MONO COUNTY:

CUPA Facility List CUPA Facility List

> Date of Government Version: 02/21/2017 Date Data Arrived at EDR: 03/02/2017 Date Made Active in Reports: 05/17/2017

Number of Days to Update: 76

Source: Mono County Health Department

Telephone: 760-932-5580 Last EDR Contact: 08/08/2017

Next Scheduled EDR Contact: 12/11/2017 Data Release Frequency: Varies

MONTEREY COUNTY:

CUPA Facility Listing

CUPA Program listing from the Environmental Health Division.

Date of Government Version: 06/22/2017 Date Data Arrived at EDR: 06/23/2017 Date Made Active in Reports: 08/09/2017

Number of Days to Update: 47

Source: Monterey County Health Department

Telephone: 831-796-1297 Last EDR Contact: 08/21/2017

Next Scheduled EDR Contact: 12/04/2017 Data Release Frequency: Varies

NAPA COUNTY:

Sites With Reported Contamination

A listing of leaking underground storage tank sites located in Napa county.

Date of Government Version: 01/09/2017 Date Data Arrived at EDR: 01/11/2017 Date Made Active in Reports: 03/02/2017

Number of Days to Update: 50

Source: Napa County Department of Environmental Management

Telephone: 707-253-4269 Last EDR Contact: 08/24/2017

Next Scheduled EDR Contact: 12/11/2017 Data Release Frequency: No Update Planned

Closed and Operating Underground Storage Tank Sites

Underground storage tank sites located in Napa county.

Date of Government Version: 05/31/2017 Date Data Arrived at EDR: 06/01/2017 Date Made Active in Reports: 08/25/2017

Number of Days to Update: 85

Source: Napa County Department of Environmental Management

Telephone: 707-253-4269 Last EDR Contact: 08/24/2017

Next Scheduled EDR Contact: 12/11/2017 Data Release Frequency: No Update Planned

NEVADA COUNTY:

CUPA Facility List

CUPA facility list.

Date of Government Version: 05/08/2017 Date Data Arrived at EDR: 05/09/2017 Date Made Active in Reports: 08/09/2017

Number of Days to Update: 92

Source: Community Development Agency

Telephone: 530-265-1467 Last EDR Contact: 07/27/2017

Next Scheduled EDR Contact: 11/13/2017 Data Release Frequency: Varies

ORANGE COUNTY:

List of Industrial Site Cleanups

Petroleum and non-petroleum spills.

Date of Government Version: 05/03/2017 Date Data Arrived at EDR: 05/11/2017 Date Made Active in Reports: 08/18/2017

Number of Days to Update: 99

Source: Health Care Agency Telephone: 714-834-3446 Last EDR Contact: 08/07/2017

Next Scheduled EDR Contact: 11/20/2017 Data Release Frequency: Annually

List of Underground Storage Tank Cleanups

Orange County Underground Storage Tank Cleanups (LUST).

Date of Government Version: 08/07/2017 Date Data Arrived at EDR: 08/11/2017 Date Made Active in Reports: 09/21/2017

Number of Days to Update: 41

Source: Health Care Agency Telephone: 714-834-3446 Last EDR Contact: 08/07/2017

Next Scheduled EDR Contact: 11/20/2017 Data Release Frequency: Quarterly

List of Underground Storage Tank Facilities

Orange County Underground Storage Tank Facilities (UST).

Date of Government Version: 08/07/2017 Date Data Arrived at EDR: 08/09/2017 Date Made Active in Reports: 09/21/2017

Number of Days to Update: 43

Source: Health Care Agency Telephone: 714-834-3446 Last EDR Contact: 08/09/2017

Next Scheduled EDR Contact: 11/20/2017 Data Release Frequency: Quarterly

PLACER COUNTY:

Master List of Facilities

List includes aboveground tanks, underground tanks and cleanup sites.

Date of Government Version: 06/02/2017 Date Data Arrived at EDR: 06/06/2017 Date Made Active in Reports: 08/22/2017

Number of Days to Update: 77

Source: Placer County Health and Human Services

Telephone: 530-745-2363 Last EDR Contact: 08/31/2017

Next Scheduled EDR Contact: 12/18/2017 Data Release Frequency: Semi-Annually

PLUMAS COUNTY:

CUPA Facility List

Plumas County CUPA Program facilities.

Date of Government Version: 06/19/2017 Date Data Arrived at EDR: 07/05/2017 Date Made Active in Reports: 08/09/2017

Number of Days to Update: 35

Source: Plumas County Environmental Health

Telephone: 530-283-6355 Last EDR Contact: 07/21/2017

Next Scheduled EDR Contact: 11/08/2017

Data Release Frequency: Varies

RIVERSIDE COUNTY:

Listing of Underground Tank Cleanup Sites

Riverside County Underground Storage Tank Cleanup Sites (LUST).

Date of Government Version: 07/11/2017 Date Data Arrived at EDR: 07/14/2017 Date Made Active in Reports: 09/21/2017

Number of Days to Update: 69

Source: Department of Environmental Health

Telephone: 951-358-5055 Last EDR Contact: 09/18/2017

Next Scheduled EDR Contact: 01/01/2018 Data Release Frequency: Quarterly

Underground Storage Tank Tank List

Underground storage tank sites located in Riverside county.

Date of Government Version: 07/11/2017 Date Data Arrived at EDR: 07/14/2017 Date Made Active in Reports: 09/21/2017

Number of Days to Update: 69

Source: Department of Environmental Health

Telephone: 951-358-5055 Last EDR Contact: 09/18/2017

Next Scheduled EDR Contact: 01/01/2018 Data Release Frequency: Quarterly

SACRAMENTO COUNTY:

Toxic Site Clean-Up List

List of sites where unauthorized releases of potentially hazardous materials have occurred.

Date of Government Version: 02/06/2017 Date Data Arrived at EDR: 04/04/2017 Date Made Active in Reports: 08/09/2017

Number of Days to Update: 127

Source: Sacramento County Environmental Management

Telephone: 916-875-8406 Last EDR Contact: 10/03/2017

Next Scheduled EDR Contact: 01/15/2018 Data Release Frequency: Quarterly

Master Hazardous Materials Facility List

Any business that has hazardous materials on site - hazardous material storage sites, underground storage tanks, waste generators.

Date of Government Version: 05/03/2017 Date Data Arrived at EDR: 07/06/2017 Date Made Active in Reports: 08/22/2017

Number of Days to Update: 47

Source: Sacramento County Environmental Management

Telephone: 916-875-8406 Last EDR Contact: 10/03/2017

Next Scheduled EDR Contact: 01/15/2018 Data Release Frequency: Quarterly

SAN BENITO COUNTY:

CUPA Facility List Cupa facility list

> Date of Government Version: 11/30/2016 Date Data Arrived at EDR: 02/09/2017 Date Made Active in Reports: 05/25/2017

Number of Days to Update: 105

Source: San Benito County Environmental Health

Telephone: N/A

Last EDR Contact: 08/03/2017

Next Scheduled EDR Contact: 11/20/2017

Data Release Frequency: Varies

SAN BERNARDINO COUNTY:

Hazardous Material Permits

This listing includes underground storage tanks, medical waste handlers/generators, hazardous materials handlers, hazardous waste generators, and waste oil generators/handlers.

Date of Government Version: 05/30/2017 Date Data Arrived at EDR: 06/01/2017 Date Made Active in Reports: 08/25/2017

Number of Days to Update: 85

Source: San Bernardino County Fire Department Hazardous Materials Division

Telephone: 909-387-3041 Last EDR Contact: 08/07/2017

Next Scheduled EDR Contact: 11/20/2017 Data Release Frequency: Quarterly

SAN DIEGO COUNTY:

Hazardous Materials Management Division Database

The database includes: HE58 - This report contains the business name, site address, business phone number, establishment 'H' permit number, type of permit, and the business status. HE17 - In addition to providing the same information provided in the HE58 listing, HE17 provides inspection dates, violations received by the establishment, hazardous waste generated, the quantity, method of storage, treatment/disposal of waste and the hauler, and information on underground storage tanks. Unauthorized Release List - Includes a summary of environmental contamination cases in San Diego County (underground tank cases, non-tank cases, groundwater contamination, and soil contamination are included.)

Date of Government Version: 06/05/2017 Date Data Arrived at EDR: 06/07/2017 Date Made Active in Reports: 08/15/2017

Number of Days to Update: 69

Source: Hazardous Materials Management Division

Telephone: 619-338-2268 Last EDR Contact: 09/06/2017

Next Scheduled EDR Contact: 12/18/2017 Data Release Frequency: Quarterly

Solid Waste Facilities

San Diego County Solid Waste Facilities.

Date of Government Version: 10/31/2015 Date Data Arrived at EDR: 11/07/2015 Date Made Active in Reports: 01/04/2016

Number of Days to Update: 58

Source: Department of Health Services

Telephone: 619-338-2209 Last EDR Contact: 07/21/2017

Next Scheduled EDR Contact: 11/08/2017 Data Release Frequency: Varies

Environmental Case Listing

The listing contains all underground tank release cases and projects pertaining to properties contaminated with hazardous substances that are actively under review by the Site Assessment and Mitigation Program.

Date of Government Version: 03/23/2010 Date Data Arrived at EDR: 06/15/2010 Date Made Active in Reports: 07/09/2010

Number of Days to Update: 24

Source: San Diego County Department of Environmental Health

Telephone: 619-338-2371 Last EDR Contact: 08/31/2017

Next Scheduled EDR Contact: 12/18/2017 Data Release Frequency: No Update Planned

SAN FRANCISCO COUNTY:

Local Oversite Facilities

A listing of leaking underground storage tank sites located in San Francisco county.

Date of Government Version: 09/19/2008 Date Data Arrived at EDR: 09/19/2008 Date Made Active in Reports: 09/29/2008

Number of Days to Update: 10

Source: Department Of Public Health San Francisco County

Telephone: 415-252-3920 Last EDR Contact: 08/07/2017

Next Scheduled EDR Contact: 11/20/2017 Data Release Frequency: Quarterly

Underground Storage Tank Information

Underground storage tank sites located in San Francisco county.

Date of Government Version: 05/03/2017 Date Data Arrived at EDR: 05/08/2017 Date Made Active in Reports: 08/25/2017

Number of Days to Update: 109

Source: Department of Public Health Telephone: 415-252-3920

Last EDR Contact: 08/21/2017

Next Scheduled EDR Contact: 11/20/2017 Data Release Frequency: Quarterly

SAN JOAQUIN COUNTY:

San Joaquin Co. UST

A listing of underground storage tank locations in San Joaquin county.

Date of Government Version: 03/21/2017 Date Data Arrived at EDR: 03/23/2017 Date Made Active in Reports: 05/09/2017

Number of Days to Update: 47

Source: Environmental Health Department

Telephone: N/A

Last EDR Contact: 08/28/2017

Next Scheduled EDR Contact: 01/01/2018 Data Release Frequency: Semi-Annually

SAN LUIS OBISPO COUNTY:

CUPA Facility List

Cupa Facility List.

Date of Government Version: 06/05/2017 Date Data Arrived at EDR: 06/16/2017 Date Made Active in Reports: 08/09/2017

Number of Days to Update: 54

Source: San Luis Obispo County Public Health Department

Telephone: 805-781-5596 Last EDR Contact: 08/18/2017

Next Scheduled EDR Contact: 12/04/2017 Data Release Frequency: Varies

SAN MATEO COUNTY:

Business Inventory

List includes Hazardous Materials Business Plan, hazardous waste generators, and underground storage tanks.

Date of Government Version: 03/15/2017 Date Data Arrived at EDR: 04/07/2017 Date Made Active in Reports: 05/10/2017

Number of Days to Update: 33

Source: San Mateo County Environmental Health Services Division

Telephone: 650-363-1921 Last EDR Contact: 09/07/2017

Next Scheduled EDR Contact: 12/25/2017 Data Release Frequency: Annually

Fuel Leak List

A listing of leaking underground storage tank sites located in San Mateo county.

Date of Government Version: 06/15/2017 Date Data Arrived at EDR: 06/19/2017 Date Made Active in Reports: 08/22/2017

Number of Days to Update: 64

Source: San Mateo County Environmental Health Services Division

Telephone: 650-363-1921 Last EDR Contact: 09/07/2017

Next Scheduled EDR Contact: 12/25/2017 Data Release Frequency: Semi-Annually

SANTA BARBARA COUNTY:

CUPA Facility Listing

CUPA Program Listing from the Environmental Health Services division.

Date of Government Version: 09/08/2011 Date Data Arrived at EDR: 09/09/2011 Date Made Active in Reports: 10/07/2011

Number of Days to Update: 28

Source: Santa Barbara County Public Health Department

Telephone: 805-686-8167 Last EDR Contact: 08/18/2017

Next Scheduled EDR Contact: 12/04/2017 Data Release Frequency: Varies

SANTA CLARA COUNTY:

Cupa Facility List

Cupa facility list

Date of Government Version: 02/22/2017 Date Data Arrived at EDR: 02/23/2017 Date Made Active in Reports: 05/23/2017

Number of Days to Update: 89

Source: Department of Environmental Health

Telephone: 408-918-1973 Last EDR Contact: 08/07/2017

Next Scheduled EDR Contact: 12/04/2017 Data Release Frequency: Varies

HIST LUST - Fuel Leak Site Activity Report

A listing of open and closed leaking underground storage tanks. This listing is no longer updated by the county. Leaking underground storage tanks are now handled by the Department of Environmental Health.

Date of Government Version: 03/29/2005 Date Data Arrived at EDR: 03/30/2005 Date Made Active in Reports: 04/21/2005

Number of Days to Update: 22

Source: Santa Clara Valley Water District

Telephone: 408-265-2600 Last EDR Contact: 03/23/2009

Next Scheduled EDR Contact: 06/22/2009 Data Release Frequency: No Update Planned

LOP Listing

A listing of leaking underground storage tanks located in Santa Clara county.

Date of Government Version: 03/03/2014 Date Data Arrived at EDR: 03/05/2014 Date Made Active in Reports: 03/18/2014

Number of Days to Update: 13

Source: Department of Environmental Health

Telephone: 408-918-3417 Last EDR Contact: 08/24/2017

Next Scheduled EDR Contact: 12/11/2017 Data Release Frequency: Annually

Hazardous Material Facilities

Hazardous material facilities, including underground storage tank sites.

Date of Government Version: 05/04/2017 Date Data Arrived at EDR: 05/08/2017 Date Made Active in Reports: 07/27/2017

Number of Days to Update: 80

Source: City of San Jose Fire Department

Telephone: 408-535-7694 Last EDR Contact: 08/03/2017

Next Scheduled EDR Contact: 11/20/2017 Data Release Frequency: Annually

SANTA CRUZ COUNTY:

CUPA Facility List

CUPA facility listing.

Date of Government Version: 01/21/2017 Date Data Arrived at EDR: 02/22/2017 Date Made Active in Reports: 05/23/2017

Number of Days to Update: 90

Source: Santa Cruz County Environmental Health

Telephone: 831-464-2761 Last EDR Contact: 08/18/2017

Next Scheduled EDR Contact: 12/04/2017 Data Release Frequency: Varies

SHASTA COUNTY:

CUPA Facility List

Cupa Facility List.

Date of Government Version: 06/15/2017 Date Data Arrived at EDR: 06/19/2017 Date Made Active in Reports: 08/09/2017

Number of Days to Update: 51

Source: Shasta County Department of Resource Management

Telephone: 530-225-5789 Last EDR Contact: 08/21/2017

Next Scheduled EDR Contact: 12/04/2017

Data Release Frequency: Varies

SOLANO COUNTY:

Leaking Underground Storage Tanks

A listing of leaking underground storage tank sites located in Solano county.

Date of Government Version: 06/15/2017 Date Data Arrived at EDR: 06/20/2017 Date Made Active in Reports: 08/22/2017

Number of Days to Update: 63

Source: Solano County Department of Environmental Management

Telephone: 707-784-6770 Last EDR Contact: 09/25/2017

Next Scheduled EDR Contact: 12/25/2017 Data Release Frequency: Quarterly

Underground Storage Tanks

Underground storage tank sites located in Solano county.

Date of Government Version: 06/15/2017 Date Data Arrived at EDR: 06/21/2017 Date Made Active in Reports: 08/29/2017

Number of Days to Update: 69

Source: Solano County Department of Environmental Management

Telephone: 707-784-6770 Last EDR Contact: 09/25/2017

Next Scheduled EDR Contact: 12/25/2017 Data Release Frequency: Quarterly

SONOMA COUNTY:

Cupa Facility List Cupa Facility list

Date of Government Version: 06/23/2017 Date Data Arrived at EDR: 06/27/2017 Date Made Active in Reports: 08/09/2017

Number of Days to Update: 43

Source: County of Sonoma Fire & Emergency Services Department

Telephone: 707-565-1174 Last EDR Contact: 09/25/2017

Next Scheduled EDR Contact: 01/01/2018 Data Release Frequency: Varies

Leaking Underground Storage Tank Sites

A listing of leaking underground storage tank sites located in Sonoma county.

Date of Government Version: 07/05/2017 Date Data Arrived at EDR: 07/06/2017 Date Made Active in Reports: 08/22/2017

Number of Days to Update: 47

Source: Department of Health Services

Telephone: 707-565-6565 Last EDR Contact: 09/25/2017

Next Scheduled EDR Contact: 01/08/2018 Data Release Frequency: Quarterly

STANISLAUS COUNTY:

CUPA Facility List Cupa facility list

> Date of Government Version: 05/10/2017 Date Data Arrived at EDR: 05/16/2017 Date Made Active in Reports: 08/09/2017

Number of Days to Update: 85

Source: Stanislaus County Department of Ennvironmental Protection

Telephone: 209-525-6751 Last EDR Contact: 07/17/2017

Next Scheduled EDR Contact: 10/30/2017

Data Release Frequency: Varies

SUTTER COUNTY:

Underground Storage Tanks

Underground storage tank sites located in Sutter county.

Date of Government Version: 06/02/2017 Date Data Arrived at EDR: 06/06/2017 Date Made Active in Reports: 08/25/2017

Number of Days to Update: 80

Source: Sutter County Department of Agriculture

Telephone: 530-822-7500 Last EDR Contact: 08/31/2017

Next Scheduled EDR Contact: 12/18/2017 Data Release Frequency: Semi-Annually

TEHAMA COUNTY:

CUPA Facility List
Cupa facilities

Date of Government Version: 05/01/2017 Date Data Arrived at EDR: 05/08/2017 Date Made Active in Reports: 08/09/2017

Number of Days to Update: 93

Source: Tehama County Department of Environmental Health

Telephone: 530-527-8020 Last EDR Contact: 08/03/2017

Next Scheduled EDR Contact: 11/20/2017 Data Release Frequency: Varies

TRINITY COUNTY:

CUPA Facility List Cupa facility list

> Date of Government Version: 04/24/2017 Date Data Arrived at EDR: 04/25/2017 Date Made Active in Reports: 08/09/2017

Number of Days to Update: 106

Source: Department of Toxic Substances Control

Telephone: 760-352-0381 Last EDR Contact: 07/21/2017

Next Scheduled EDR Contact: 11/08/2017

Data Release Frequency: Varies

TULARE COUNTY:

CUPA Facility List

Cupa program facilities

Date of Government Version: 01/05/2017 Date Data Arrived at EDR: 02/10/2017 Date Made Active in Reports: 05/25/2017 Number of Days to Update: 104

Telephone: 559-624-7400 Last EDR Contact: 09/22/2017

Next Scheduled EDR Contact: 11/20/2017 Data Release Frequency: Varies

Source: Tulare County Environmental Health Services Division

TUOLUMNE COUNTY:

CUPA Facility List Cupa facility list

> Date of Government Version: 04/27/2017 Date Data Arrived at EDR: 04/27/2017 Date Made Active in Reports: 08/10/2017

Number of Days to Update: 105

Source: Divison of Environmental Health

Telephone: 209-533-5633 Last EDR Contact: 08/18/2017

Next Scheduled EDR Contact: 11/08/2017 Data Release Frequency: Varies

VENTURA COUNTY:

Business Plan, Hazardous Waste Producers, and Operating Underground Tanks

The BWT list indicates by site address whether the Environmental Health Division has Business Plan (B), Waste Producer (W), and/or Underground Tank (T) information.

Date of Government Version: 12/27/2016 Date Data Arrived at EDR: 01/27/2017 Date Made Active in Reports: 05/10/2017

Number of Days to Update: 103

Source: Ventura County Environmental Health Division

Telephone: 805-654-2813 Last EDR Contact: 07/24/2017

Next Scheduled EDR Contact: 11/08/2017 Data Release Frequency: Quarterly

Inventory of Illegal Abandoned and Inactive Sites

Ventura County Inventory of Closed, Illegal Abandoned, and Inactive Sites.

Date of Government Version: 12/01/2011 Date Data Arrived at EDR: 12/01/2011 Date Made Active in Reports: 01/19/2012

Number of Days to Update: 49

Source: Environmental Health Division

Telephone: 805-654-2813 Last EDR Contact: 09/27/2017

Next Scheduled EDR Contact: 01/15/2018 Data Release Frequency: Annually

Listing of Underground Tank Cleanup Sites

Ventura County Underground Storage Tank Cleanup Sites (LUST).

Date of Government Version: 05/29/2008 Date Data Arrived at EDR: 06/24/2008 Date Made Active in Reports: 07/31/2008

Number of Days to Update: 37

Source: Environmental Health Division

Telephone: 805-654-2813 Last EDR Contact: 08/10/2017

Next Scheduled EDR Contact: 11/27/2017 Data Release Frequency: Quarterly

Medical Waste Program List

To protect public health and safety and the environment from potential exposure to disease causing agents, the Environmental Health Division Medical Waste Program regulates the generation, handling, storage, treatment and disposal of medical waste throughout the County.

Date of Government Version: 09/26/2016 Date Data Arrived at EDR: 10/27/2016 Date Made Active in Reports: 01/24/2017

Number of Days to Update: 89

Source: Ventura County Resource Management Agency

Telephone: 805-654-2813 Last EDR Contact: 07/24/2017

Next Scheduled EDR Contact: 11/08/2017 Data Release Frequency: Quarterly

Underground Tank Closed Sites List

Ventura County Operating Underground Storage Tank Sites (UST)/Underground Tank Closed Sites List.

Date of Government Version: 08/28/2017 Date Data Arrived at EDR: 09/12/2017 Date Made Active in Reports: 09/21/2017

Number of Days to Update: 9

Source: Environmental Health Division

Telephone: 805-654-2813 Last EDR Contact: 09/12/2017

Next Scheduled EDR Contact: 12/25/2017 Data Release Frequency: Quarterly

YOLO COUNTY:

Underground Storage Tank Comprehensive Facility Report Underground storage tank sites located in Yolo county.

Date of Government Version: 06/29/2017 Date Data Arrived at EDR: 07/05/2017 Date Made Active in Reports: 08/25/2017

Number of Days to Update: 51

Source: Yolo County Department of Health

Telephone: 530-666-8646 Last EDR Contact: 09/27/2017

Next Scheduled EDR Contact: 01/15/2018 Data Release Frequency: Annually

YUBA COUNTY:

CUPA Facility List

CUPA facility listing for Yuba County.

Date of Government Version: 01/30/2017 Date Data Arrived at EDR: 01/31/2017 Date Made Active in Reports: 05/23/2017

Number of Days to Update: 112

Source: Yuba County Environmental Health Department

Telephone: 530-749-7523 Last EDR Contact: 07/27/2017

Next Scheduled EDR Contact: 11/13/2017

Data Release Frequency: Varies

OTHER DATABASE(S)

Depending on the geographic area covered by this report, the data provided in these specialty databases may or may not be complete. For example, the existence of wetlands information data in a specific report does not mean that all wetlands in the area covered by the report are included. Moreover, the absence of any reported wetlands information does not necessarily mean that wetlands do not exist in the area covered by the report.

CT MANIFEST: Hazardous Waste Manifest Data

Facility and manifest data. Manifest is a document that lists and tracks hazardous waste from the generator through transporters to a tsd facility.

Date of Government Version: 07/30/2013 Date Data Arrived at EDR: 08/19/2013 Date Made Active in Reports: 10/03/2013

Number of Days to Update: 45

Source: Department of Energy & Environmental Protection

Telephone: 860-424-3375 Last EDR Contact: 08/18/2017

Next Scheduled EDR Contact: 11/27/2017 Data Release Frequency: No Update Planned

NJ MANIFEST: Manifest Information

Hazardous waste manifest information.

Date of Government Version: 12/31/2016

Date Data Arrived at EDR: 04/11/2017 Date Made Active in Reports: 07/27/2017

Number of Days to Update: 107

Source: Department of Environmental Protection

Telephone: N/A

Last EDR Contact: 07/10/2017

Next Scheduled EDR Contact: 10/23/2017 Data Release Frequency: Annually

NY MANIFEST: Facility and Manifest Data

Manifest is a document that lists and tracks hazardous waste from the generator through transporters to a TSD

acility.

Date of Government Version: 01/30/2017 Date Data Arrived at EDR: 02/01/2017 Date Made Active in Reports: 02/13/2017

Number of Days to Update: 12

Source: Department of Environmental Conservation

Telephone: 518-402-8651 Last EDR Contact: 08/03/2017

Next Scheduled EDR Contact: 11/13/2017 Data Release Frequency: Annually

PA MANIFEST: Manifest Information
Hazardous waste manifest information.

Date of Government Version: 12/31/2016 Date Data Arrived at EDR: 07/25/2017 Date Made Active in Reports: 09/25/2017

Number of Days to Update: 62

Source: Department of Environmental Protection

Telephone: 717-783-8990 Last EDR Contact: 07/17/2017

Next Scheduled EDR Contact: 10/30/2017 Data Release Frequency: Annually

RI MANIFEST: Manifest information Hazardous waste manifest information

> Date of Government Version: 12/31/2013 Date Data Arrived at EDR: 06/19/2015 Date Made Active in Reports: 07/15/2015

Number of Days to Update: 26

Source: Department of Environmental Management

Telephone: 401-222-2797 Last EDR Contact: 08/21/2017

Next Scheduled EDR Contact: 12/04/2017 Data Release Frequency: Annually

WI MANIFEST: Manifest Information
Hazardous waste manifest information.

Date of Government Version: 12/31/2016 Date Data Arrived at EDR: 04/13/2017 Date Made Active in Reports: 07/14/2017

Number of Days to Update: 92

Source: Department of Natural Resources

Telephone: N/A

Last EDR Contact: 09/11/2017

Next Scheduled EDR Contact: 12/25/2017 Data Release Frequency: Annually

Oil/Gas Pipelines

Source: PennWell Corporation

Petroleum Bundle (Crude Oil, Refined Products, Petrochemicals, Gas Liquids (LPG/NGL), and Specialty Gases (Miscellaneous)) N = Natural Gas Bundle (Natural Gas, Gas Liquids (LPG/NGL), and Specialty Gases (Miscellaneous)). This map includes information copyrighted by PennWell Corporation. This information is provided on a best effort basis and PennWell Corporation does not guarantee its accuracy nor warrant its fitness for any particular purpose. Such information has been reprinted with the permission of PennWell.

Electric Power Transmission Line Data

Source: PennWell Corporation

This map includes information copyrighted by PennWell Corporation. This information is provided on a best effort basis and PennWell Corporation does not guarantee its accuracy nor warrant its fitness for any particular purpose. Such information has been reprinted with the permission of PennWell.

Sensitive Receptors: There are individuals deemed sensitive receptors due to their fragile immune systems and special sensitivity to environmental discharges. These sensitive receptors typically include the elderly, the sick, and children. While the location of all sensitive receptors cannot be determined, EDR indicates those buildings and facilities - schools, daycares, hospitals, medical centers, and nursing homes - where individuals who are sensitive receptors are likely to be located.

AHA Hospitals:

Source: American Hospital Association, Inc.

Telephone: 312-280-5991

The database includes a listing of hospitals based on the American Hospital Association's annual survey of hospitals.

Medical Centers: Provider of Services Listing

Source: Centers for Medicare & Medicaid Services

Telephone: 410-786-3000

A listing of hospitals with Medicare provider number, produced by Centers of Medicare & Medicaid Services,

a federal agency within the U.S. Department of Health and Human Services.

Nursing Homes

Source: National Institutes of Health

Telephone: 301-594-6248

Information on Medicare and Medicaid certified nursing homes in the United States.

Public Schools

Source: National Center for Education Statistics

Telephone: 202-502-7300

The National Center for Education Statistics' primary database on elementary

and secondary public education in the United States. It is a comprehensive, annual, national statistical database of all public elementary and secondary schools and school districts, which contains data that are

comparable across all states.

Private Schools

Source: National Center for Education Statistics

Telephone: 202-502-7300

The National Center for Education Statistics' primary database on private school locations in the United States.

Daycare Centers: Licensed Facilities Source: Department of Social Services

Telephone: 916-657-4041

Flood Zone Data: This data was obtained from the Federal Emergency Management Agency (FEMA). It depicts 100-year and 500-year flood zones as defined by FEMA. It includes the National Flood Hazard Layer (NFHL) which incorporates Flood Insurance Rate Map (FIRM) data and Q3 data from FEMA in areas not covered by NFHL.

Source: FEMA

Telephone: 877-336-2627

Date of Government Version: 2003, 2015

NWI: National Wetlands Inventory. This data, available in select counties across the country, was obtained by EDR in 2002, 2005 and 2010 from the U.S. Fish and Wildlife Service.

State Wetlands Data: Wetland Inventory Source: Department of Fish & Game

Telephone: 916-445-0411

Current USGS 7.5 Minute Topographic Map Source: U.S. Geological Survey

STREET AND ADDRESS INFORMATION

© 2015 TomTom North America, Inc. All rights reserved. This material is proprietary and the subject of copyright protection and other intellectual property rights owned by or licensed to Tele Atlas North America, Inc. The use of this material is subject to the terms of a license agreement. You will be held liable for any unauthorized copying or disclosure of this material.

GEOCHECK®-PHYSICAL SETTING SOURCE ADDENDUM

TARGET PROPERTY ADDRESS

WU KISKA CT

PLEASANT HILL, CA 94523

TARGET PROPERTY COORDINATES

Latitude (North): 37.941219 - 37° 56' 28.39" Longitude (West): 122.07544 - 122° 4' 31.58"

Universal Tranverse Mercator: Zone 10 UTM X (Meters): 581241.6 UTM Y (Meters): 4199490.5

Elevation: 78 ft. above sea level

USGS TOPOGRAPHIC MAP

Target Property Map: 5641124 WALNUT CREEK, CA

Version Date: 2012

EDR's GeoCheck Physical Setting Source Addendum is provided to assist the environmental professional in forming an opinion about the impact of potential contaminant migration.

Assessment of the impact of contaminant migration generally has two principal investigative components:

- 1. Groundwater flow direction, and
- 2. Groundwater flow velocity.

Groundwater flow direction may be impacted by surface topography, hydrology, hydrogeology, characteristics of the soil, and nearby wells. Groundwater flow velocity is generally impacted by the nature of the geologic strata.

GROUNDWATER FLOW DIRECTION INFORMATION

Groundwater flow direction for a particular site is best determined by a qualified environmental professional using site-specific well data. If such data is not reasonably ascertainable, it may be necessary to rely on other sources of information, such as surface topographic information, hydrologic information, hydrogeologic data collected on nearby properties, and regional groundwater flow information (from deep aquifers).

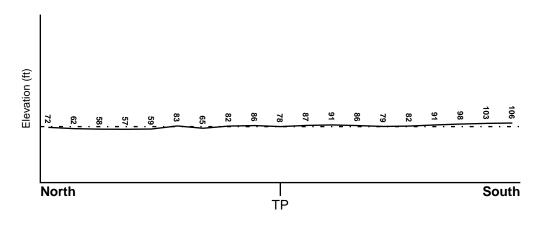
TOPOGRAPHIC INFORMATION

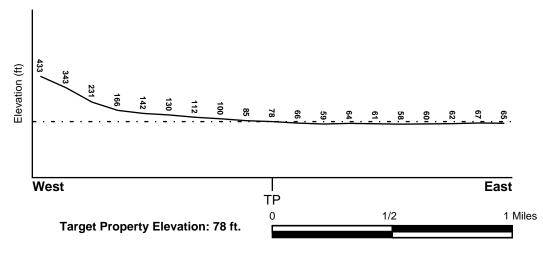
Surface topography may be indicative of the direction of surficial groundwater flow. This information can be used to assist the environmental professional in forming an opinion about the impact of nearby contaminated properties or, should contamination exist on the target property, what downgradient sites might be impacted.

TARGET PROPERTY TOPOGRAPHY

General Topographic Gradient: General East

SURROUNDING TOPOGRAPHY: ELEVATION PROFILES





Source: Topography has been determined from the USGS 7.5' Digital Elevation Model and should be evaluated on a relative (not an absolute) basis. Relative elevation information between sites of close proximity should be field verified.

HYDROLOGIC INFORMATION

Surface water can act as a hydrologic barrier to groundwater flow. Such hydrologic information can be used to assist the environmental professional in forming an opinion about the impact of nearby contaminated properties or, should contamination exist on the target property, what downgradient sites might be impacted.

Refer to the Physical Setting Source Map following this summary for hydrologic information (major waterways and bodies of water).

FEMA FLOOD ZONE

Flood Plain Panel at Target Property	FEMA Source Type
06013C0279F	FEMA FIRM Flood data
Additional Panels in search area:	FEMA Source Type
06013C0280F 06013C0283F 06013C0287F 06013C0291F	FEMA FIRM Flood data FEMA FIRM Flood data FEMA FIRM Flood data FEMA FIRM Flood data

NATIONAL WETLAND INVENTORY

	NWI Electronic
NWI Quad at Target Property	Data Coverage

WALNUT CREEK YES - refer to the Overview Map and Detail Map

HYDROGEOLOGIC INFORMATION

Hydrogeologic information obtained by installation of wells on a specific site can often be an indicator of groundwater flow direction in the immediate area. Such hydrogeologic information can be used to assist the environmental professional in forming an opinion about the impact of nearby contaminated properties or, should contamination exist on the target property, what downgradient sites might be impacted.

Site-Specific Hydrogeological Data*:

Search Radius: 1.25 miles Status: Not found

AQUIFLOW®

Search Radius: 1.000 Mile.

EDR has developed the AQUIFLOW Information System to provide data on the general direction of groundwater flow at specific points. EDR has reviewed reports submitted by environmental professionals to regulatory authorities at select sites and has extracted the date of the report, groundwater flow direction as determined hydrogeologically, and the depth to water table.

	LOCATION	GENERAL DIRECTION
MAP ID	FROM TP	GROUNDWATER FLOW
1	1/2 - 1 Mile South	NNW
2	1/2 - 1 Mile SSE	N
3	1/2 - 1 Mile NW	S
5	1/2 - 1 Mile East	SW
1G	1/2 - 1 Mile NW	S

	LOCATION	GENERAL DIRECTION
MAP ID	FROM TP	GROUNDWATER FLOW
2G	1/2 - 1 Mile East	SW
3G	1/2 - 1 Mile SSE	N
4G	1/2 - 1 Mile South	NNW

For additional site information, refer to Physical Setting Source Map Findings.

GROUNDWATER FLOW VELOCITY INFORMATION

Groundwater flow velocity information for a particular site is best determined by a qualified environmental professional using site specific geologic and soil strata data. If such data are not reasonably ascertainable, it may be necessary to rely on other sources of information, including geologic age identification, rock stratigraphic unit and soil characteristics data collected on nearby properties and regional soil information. In general, contaminant plumes move more quickly through sandy-gravelly types of soils than silty-clayey types of soils.

GEOLOGIC INFORMATION IN GENERAL AREA OF TARGET PROPERTY

Geologic information can be used by the environmental professional in forming an opinion about the relative speed at which contaminant migration may be occurring.

ROCK STRATIGRAPHIC UNIT

GEOLOGIC AGE IDENTIFICATION

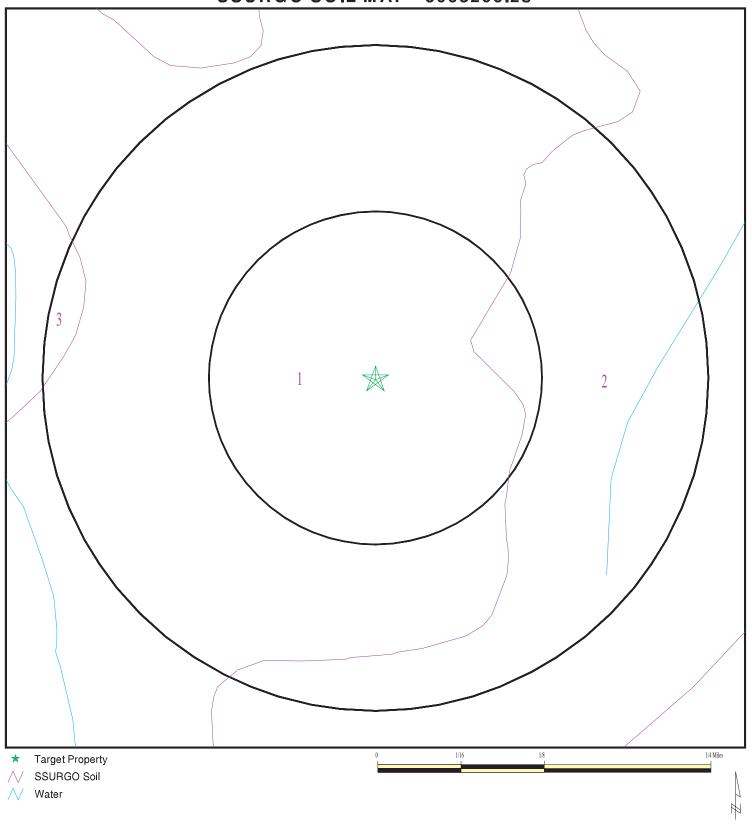
Era: Cenozoic Category: Stratifed Sequence

System: Tertiary Series: Eocene

Code: Te (decoded above as Era, System & Series)

Geologic Age and Rock Stratigraphic Unit Source: P.G. Schruben, R.E. Arndt and W.J. Bawiec, Geology of the Conterminous U.S. at 1:2,500,000 Scale - a digital representation of the 1974 P.B. King and H.M. Beikman Map, USGS Digital Data Series DDS - 11 (1994).

SSURGO SOIL MAP - 5068206.2s



SITE NAME: Wu ADDRESS: KISKA CT

PLEASANT HILL CA 94523 LAT/LONG: 37.941219 / 122.07544

CLIENT: Chico Env. Science & Planning CONTACT: John Lane INQUIRY #: 5068206.2s

DATE: October 05, 2017 12:25 pm

DOMINANT SOIL COMPOSITION IN GENERAL AREA OF TARGET PROPERTY

The U.S. Department of Agriculture's (USDA) Soil Conservation Service (SCS) leads the National Cooperative Soil Survey (NCSS) and is responsible for collecting, storing, maintaining and distributing soil survey information for privately owned lands in the United States. A soil map in a soil survey is a representation of soil patterns in a landscape. The following information is based on Soil Conservation Service SSURGO data.

Soil Map ID: 1

Soil Component Name: TIERRA

Soil Surface Texture: loam

Hydrologic Group: Class D - Very slow infiltration rates. Soils are clayey, have a high

water table, or are shallow to an impervious layer.

Soil Drainage Class: Moderately well drained

Hydric Status: Not hydric

Corrosion Potential - Uncoated Steel: High

Depth to Bedrock Min: > 0 inches

Depth to Watertable Min: > 0 inches

Soil Layer Information								
	Bou	ındary		Classi	fication	Saturated hydraulic		
Layer	er Upper Lower		Soil Texture Class	s AASHTO Group Unified Soil		conductivity micro m/sec		
1	0 inches	25 inches	loam	Silt-Clay Materials (more than 35 pct. passing No. 200), Silty Soils.	FINE-GRAINED SOILS, Silts and Clays (liquid limit less than 50%), Lean Clay	Max: 14 Min: 4	Max: 6 Min: 5.1	
2	25 inches	59 inches	clay	Silt-Clay Materials (more than 35 pct. passing No. 200), Clayey Soils.	FINE-GRAINED SOILS, Silts and Clays (liquid limit less than 50%), Lean Clay	Max: 0.42 Min: 0.01	Max: 7.3 Min: 5.6	
3	59 inches	70 inches	silty clay loam	Silt-Clay Materials (more than 35 pct. passing No. 200), Clayey Soils.	FINE-GRAINED SOILS, Silts and Clays (liquid limit less than 50%), Lean Clay	Max: 4 Min: 1.4	Max: 8.4 Min: 7.9	

Soil Map ID: 2

Soil Component Name: CLEAR LAKE

Soil Surface Texture: clay

Hydrologic Group: Class D - Very slow infiltration rates. Soils are clayey, have a high

water table, or are shallow to an impervious layer.

Soil Drainage Class: Poorly drained

Hydric Status: Partially hydric

Corrosion Potential - Uncoated Steel: High

Depth to Bedrock Min: > 0 inches

Depth to Watertable Min: > 0 inches

Soil Layer Information Saturated									
	Воц	ındary		Classi	Classification				
Layer	Upper	Lower	Soil Texture Class	AASHTO Group	Unified Soil	hydraulic conductivity micro m/sec	Soil Reaction (pH)		
1	0 inches	29 inches	clay	Silt-Clay Materials (more than 35 pct. passing No. 200), Clayey Soils.	FINE-GRAINED SOILS, Silts and Clays (liquid limit less than 50%), Lean Clay	Max: 1.4 Min: 0.42	Max: 8.4 Min: 6.1		
2	29 inches	59 inches	clay	Silt-Clay Materials (more than 35 pct. passing No. 200), Clayey Soils.	FINE-GRAINED SOILS, Silts and Clays (liquid limit less than 50%), Lean Clay	Max: 1.4 Min: 0.42	Max: 8.4 Min: 7.4		

Soil Map ID: 3

Soil Component Name: POSITAS

Soil Surface Texture: loam

Hydrologic Group: Class D - Very slow infiltration rates. Soils are clayey, have a high

water table, or are shallow to an impervious layer.

Soil Drainage Class: Moderately well drained

Hydric Status: Not hydric

Corrosion Potential - Uncoated Steel: High

Depth to Bedrock Min: > 0 inches

Depth to Watertable Min: > 0 inches

	Soil Layer Information								
	Воц	ındary		Classification		Saturated hydraulic			
Layer	Layer Upper Lower		Soil Texture Class	AASHTO Group	Unified Soil	conductivity micro m/sec			
1	0 inches	20 inches	loam	Silt-Clay Materials (more than 35 pct. passing No. 200), Silty Soils.	FINE-GRAINED SOILS, Silts and Clays (liquid limit less than 50%), Lean Clay. FINE-GRAINED SOILS, Silts and Clays (liquid limit less than 50%), silt.	Max: 14 Min: 4	Max: 6.5 Min: 5.6		
2	20 inches	59 inches	clay	Silt-Clay Materials (more than 35 pct. passing No. 200), Clayey Soils.	FINE-GRAINED SOILS, Silts and Clays (liquid limit less than 50%), Lean Clay	Max: 0.42 Min: 0.01	Max: 7.8 Min: 5.6		

LOCAL / REGIONAL WATER AGENCY RECORDS

EDR Local/Regional Water Agency records provide water well information to assist the environmental professional in assessing sources that may impact ground water flow direction, and in forming an opinion about the impact of contaminant migration on nearby drinking water wells.

WELL SEARCH DISTANCE INFORMATION

DATABASE SEARCH DISTANCE (miles)

Federal USGS 1.000

Federal FRDS PWS Nearest PWS within 0.001 miles

State Database 1.000

FEDERAL USGS WELL INFORMATION

MAP ID WELL ID LOCATION FROM TP

FEDERAL USGS WELL INFORMATION

MAP ID WELL ID FROM TP

A4 USGS40000186200 1/2 - 1 Mile East

FEDERAL FRDS PUBLIC WATER SUPPLY SYSTEM INFORMATION

MAP ID WELL ID LOCATION FROM TP

No PWS System Found

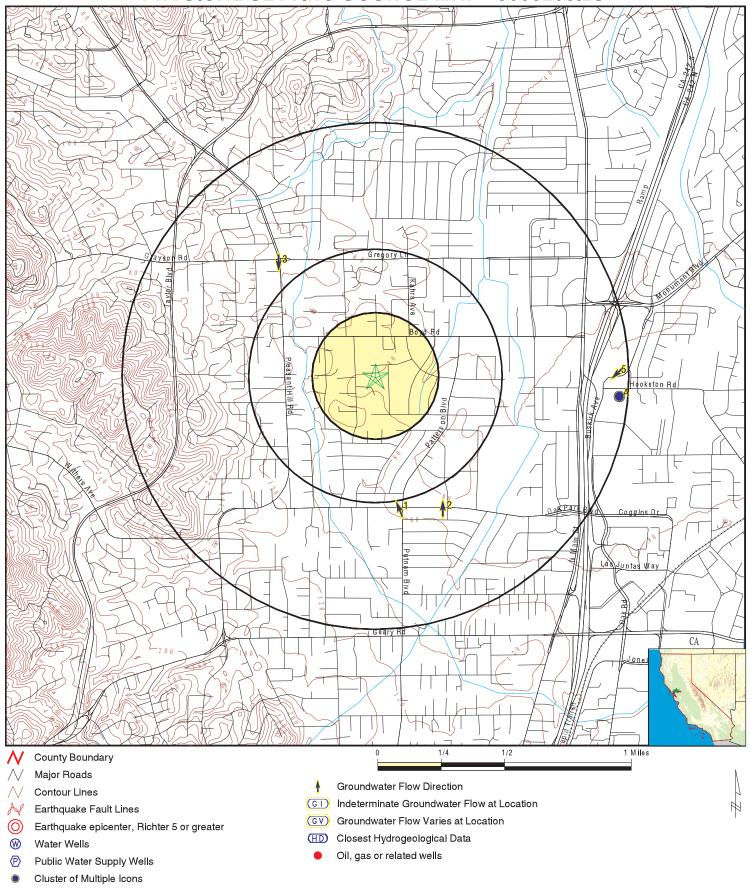
Note: PWS System location is not always the same as well location.

STATE DATABASE WELL INFORMATION

MAP ID WELL ID LOCATION FROM TP

A6 CADW60000019500 1/2 - 1 Mile East

PHYSICAL SETTING SOURCE MAP - 5068206.2s



SITE NAME: Wu CLIENT: Chico Env. Science & Planning CONTACT: John Lane

PLEASANT HILL CA 94523 INQUIRY #: 5068206.2s DATE: October 05, 2017 12:25 pm

GEOCHECK®- PHYSICAL SETTING SOURCE MAP FINDINGS

Map ID Direction Distance

Elevation Database EDR ID Number

South 1/2 - 1 Mile Higher Site ID: 20267
Groundwater Flow: NNW
Shallow Water Depth: 3.31
Deep Water Depth: 6.12

Average Water Depth: Not Reported Date: 04/17/1997

2 SSE 1/2 - 1 Mile Higher Site ID: 07-0074
Groundwater Flow: N

Shallow Water Depth: Not Reported Deep Water Depth: Not Reported

Average Water Depth: 6

Date: 09/1989

NW 1/2 - 1 Mile Higher Site ID: 70659
Groundwater Flow: S
Shallow Water Depth: 18
Deep Water Depth: 24

Average Water Depth: Not Reported Date: 12/1985

A4 East 1/2 - 1 Mile Lower

East FED USGS USGS40000186200

Org. Identifier: USGS-CA

Formal name: USGS California Water Science Center

Monloc Identifier: USGS-375625122032501 Monloc name: 001N002W11N001M

Monloc type: Well

Monloc desc: Not Reported

Drainagearea value: Huc code: 18050001 Not Reported Drainagearea Units: Not Reported Contrib drainagearea: Not Reported Contrib drainagearea units: Not Reported Latitude: 37.940201 -122.0580184 24000 Longitude: Sourcemap scale: Horiz Acc measure: Horiz Acc measure units: seconds

Horiz Collection method: Interpolated from map

Horiz coord refsys: NAD83 Vert measure val: 63.00 Vert measure units: feet Vertacc measure val: 010

Vert accmeasure units: feet

Vertcollection method: Interpolated from topographic map

Vert coord refsys: NGVD29 Countrycode: US

Aquifername: Other aquifers
Formation type: Not Reported
Aquifer type: Not Reported

Construction date: 19500918 Welldepth: 81

Welldepth units: ft Wellholedepth: Not Reported

Wellholedepth units: Not Reported

AQUIFLOW

AQUIFLOW

AQUIFLOW

64780

38504

64792

GEOCHECK®-PHYSICAL SETTING SOURCE MAP FINDINGS

Date	Feet below Surface	Sealevel		Date	Feet below Surface	Feet to Sealevel	
1979-04-09	11.3			1978-10-11	13.4		
1978-03-21	10.5			1977-10-06	15		
	13.7						
Note: The	site had been	n pumped recen	tly.				
1976-10-15	13			1976-03-05	12.1		
1975-10-16	12			1975-03-06	11		
1974-10-03	11.9			1974-03-06	9.5		
1973-10-03	12.5			1973-03-30	9.5		
1972-10-06	14			1972-03-13	12.5		
1971-10-13	13.1			1971-03-08	11		
1970-10-19	13.5			1970-03-24	15.7		
1969-06-17	11.6			1969-05-13	14.7		
1969-04-16	9.7			1969-03-18	8.9		
1969-02-18	9.3			1969-01-16	12.3		
1968-12-11	13			1968-11-19	13		
1968-10-14	13.4			1968-09-18	15		
1968-05-16	15.5			1968-04-18	12.2		
1968-03-18	11.2			1967-11-16	12.7		
1967-10-23	12.8			1967-09-15	13.6		
1967-08-21	12.8			1967-05-15	10		
1967-04-28	9.2			1967-03-18	9.8		
1967-02-14	10.1			1967-01-18	12.2		
1966-12-14	12.3			1966-11-16 1966-09-22	13.3		
1966-10-25	13.8				13.7		
1966-08-16 1966-06-17	14.7 13.8			1966-07-21 1966-05-16	14.7 12.7		
1966-04-11	11.9			1966-03-22	12.7		
1966-02-14	11.5			1966-01-17	11.6		
1965-12-20	12.3			1965-11-15	13.5		
1965-10-21	13.8			1965-09-23	17.3		
1965-08-18	13.6			1965-07-20	13.7		
1965-06-21	13.2			1965-05-17	12		
1965-04	11.4			1965-03-17	11.7		
1965-02-16	11.3			1965-01-18	11.6		
1964-11-16	13.6			1964-10-19	20.9		
1964-09-25	15.2			1964-08-18	15.3		
1964-07-20	15.5			1964-06-19	14.1		
1964-05-18	13.3			1964-04-20	13.2		
1964-03-17	12.9			1964-02-17	12.5		
1964-01-20	13.2			1963-12-17	13.3		
1963-11-19	13.1			1963-10-21	14.1		
1963-09-23	15.2			1963-03-20	12.2		
1962-03-19	13.1			1961-02-28	14		
1960-03-18	13			1959-10-02	15		
1959-03-23	12.5			1958-10-16	14.6		
1958-02-21	12.2						
	Site ID:		62570				
st - 1 Mile	Groundwate		SW			AQUIFLOW	663
2 - 1 Mile wer	Shallow Wa		8.93				
	Deep Water		15.46				
	Average Wa	ater Depth:	Not Reported				

05/08/1998

Date:

GEOCHECK®-PHYSICAL SETTING SOURCE MAP FINDINGS

Map ID Direction Distance

Elevation Database EDR ID Number

Α6 **East** 1/2 - 1 Mile Lower

Lower

Lower

1/2 - 1 Mile

Lower

CA WELLS CADW60000019500

Objectid: 19500 Latitude: 37.9399 Longitude: -122.0576

379399N1220576W001 Site code: State well numbe: 01N02W11N001M

Local well name:

Well use id: 6

Well use descrip: Unknown

County id:

County name: Contra Costa

'2-6' Basin code:

Basin desc: Ygnacio Valley

Dwr region id: 80236

Dwr region: North Central Region Office Site id: CADW60000019500

1G Site ID: 70659 NW Groundwater Flow: S 1/2 - 1 Mile

Shallow Water Depth: 18 Deep Water Depth: 24

Average Water Depth: Not Reported 12/1985

Date:

Site ID: 62570 2G East

Groundwater Flow: SW 1/2 - 1 Mile Shallow Water Depth: 8.93 Lower Deep Water Depth: 15.46

Average Water Depth: Not Reported 05/08/1998

Date:

07-0074 Site ID: SSE Groundwater Flow: Ν 1/2 - 1 Mile

Shallow Water Depth: Not Reported Deep Water Depth: Not Reported

Average Water Depth:

Date: 09/1989

4G Site ID: 20267 South NNW Groundwater Flow:

Shallow Water Depth: 3.31 Deep Water Depth: 6.12

Average Water Depth: Not Reported Date: 04/17/1997

TC5068206.2s Page A-14

AQUIFLOW

AQUIFLOW

AQUIFLOW

AQUIFLOW

64792

66350

38504

64780

GEOCHECK® - PHYSICAL SETTING SOURCE MAP FINDINGS RADON

AREA RADON INFORMATION

State Database: CA Radon

Radon Test Results

Zipcode	Num Tests	> 4 pCi/L
94523	27	1

Federal EPA Radon Zone for CONTRA COSTA County: 2

Note: Zone 1 indoor average level > 4 pCi/L.

: Zone 2 indoor average level >= 2 pCi/L and <= 4 pCi/L.

: Zone 3 indoor average level < 2 pCi/L.

Federal Area Radon Information for Zip Code: 94523

Number of sites tested: 4

Area Average Activity % <4 pCi/L % 4-20 pCi/L % >20 pCi/L Living Area - 1st Floor 0.550 pCi/L 100% 0% 0% Living Area - 2nd Floor Not Reported Not Reported Not Reported Not Reported Not Reported Not Reported Basement Not Reported Not Reported

PHYSICAL SETTING SOURCE RECORDS SEARCHED

TOPOGRAPHIC INFORMATION

USGS 7.5' Digital Elevation Model (DEM)

Source: United States Geologic Survey

EDR acquired the USGS 7.5' Digital Elevation Model in 2002 and updated it in 2006. The 7.5 minute DEM corresponds to the USGS 1:24,000- and 1:25,000-scale topographic quadrangle maps. The DEM provides elevation data with consistent elevation units and projection.

Current USGS 7.5 Minute Topographic Map Source: U.S. Geological Survey

HYDROLOGIC INFORMATION

Flood Zone Data: This data was obtained from the Federal Emergency Management Agency (FEMA). It depicts 100-year and 500-year flood zones as defined by FEMA. It includes the National Flood Hazard Layer (NFHL) which incorporates Flood Insurance Rate Map (FIRM) data and Q3 data from FEMA in areas not covered by NFHL.

Source: FEMA

Telephone: 877-336-2627

Date of Government Version: 2003, 2015

NWI: National Wetlands Inventory. This data, available in select counties across the country, was obtained by EDR in 2002, 2005 and 2010 from the U.S. Fish and Wildlife Service.

State Wetlands Data: Wetland Inventory Source: Department of Fish & Game

Telephone: 916-445-0411

HYDROGEOLOGIC INFORMATION

AQUIFLOW^R Information System

Source: EDR proprietary database of groundwater flow information

EDR has developed the AQUIFLOW Information System (AIS) to provide data on the general direction of groundwater flow at specific points. EDR has reviewed reports submitted to regulatory authorities at select sites and has extracted the date of the report, hydrogeologically determined groundwater flow direction and depth to water table information.

GEOLOGIC INFORMATION

Geologic Age and Rock Stratigraphic Unit

Source: P.G. Schruben, R.E. Arndt and W.J. Bawiec, Geology of the Conterminous U.S. at 1:2,500,000 Scale - A digital representation of the 1974 P.B. King and H.M. Beikman Map, USGS Digital Data Series DDS - 11 (1994).

STATSGO: State Soil Geographic Database

Source: Department of Agriculture, Natural Resources Conservation Service (NRCS)

The U.S. Department of Agriculture's (USDA) Natural Resources Conservation Service (NRCS) leads the national Conservation Soil Survey (NCSS) and is responsible for collecting, storing, maintaining and distributing soil survey information for privately owned lands in the United States. A soil map in a soil survey is a representation of soil patterns in a landscape. Soil maps for STATSGO are compiled by generalizing more detailed (SSURGO) soil survey maps.

SSURGO: Soil Survey Geographic Database

Source: Department of Agriculture, Natural Resources Conservation Service (NRCS)

Telephone: 800-672-5559

SSURGO is the most detailed level of mapping done by the Natural Resources Conservation Service, mapping scales generally range from 1:12,000 to 1:63,360. Field mapping methods using national standards are used to construct the soil maps in the Soil Survey Geographic (SSURGO) database. SSURGO digitizing duplicates the original soil survey maps. This level of mapping is designed for use by landowners, townships and county natural resource planning and management.

PHYSICAL SETTING SOURCE RECORDS SEARCHED

LOCAL / REGIONAL WATER AGENCY RECORDS

FEDERAL WATER WELLS

PWS: Public Water Systems

Source: EPA/Office of Drinking Water

Telephone: 202-564-3750

Public Water System data from the Federal Reporting Data System. A PWS is any water system which provides water to at least 25 people for at least 60 days annually. PWSs provide water from wells, rivers and other sources.

PWS ENF: Public Water Systems Violation and Enforcement Data

Source: EPA/Office of Drinking Water

Telephone: 202-564-3750

Violation and Enforcement data for Public Water Systems from the Safe Drinking Water Information System (SDWIS) after August 1995. Prior to August 1995, the data came from the Federal Reporting Data System (FRDS).

USGS Water Wells: USGS National Water Inventory System (NWIS)

This database contains descriptive information on sites where the USGS collects or has collected data on surface water and/or groundwater. The groundwater data includes information on wells, springs, and other sources of groundwater.

STATE RECORDS

Water Well Database

Source: Department of Water Resources

Telephone: 916-651-9648

California Drinking Water Quality Database Source: Department of Public Health

Telephone: 916-324-2319

The database includes all drinking water compliance and special studies monitoring for the state of California since 1984. It consists of over 3,200,000 individual analyses along with well and water system information.

OTHER STATE DATABASE INFORMATION

California Oil and Gas Well Locations Source: Department of Conservation

Telephone: 916-323-1779

Oil and Gas well locations in the state.

RADON

State Database: CA Radon

Source: Department of Health Services

Telephone: 916-324-2208 Radon Database for California

Area Radon Information

Source: USGS

Telephone: 703-356-4020

The National Radon Database has been developed by the U.S. Environmental Protection Agency

(USEPA) and is a compilation of the EPA/State Residential Radon Survey and the National Residential Radon Survey. The study covers the years 1986 - 1992. Where necessary data has been supplemented by information collected at

private sources such as universities and research institutions.

EPA Radon Zones Source: EPA

Telephone: 703-356-4020

Sections 307 & 309 of IRAA directed EPA to list and identify areas of U.S. with the potential for elevated indoor

radon levels.

PHYSICAL SETTING SOURCE RECORDS SEARCHED

OTHER

Airport Landing Facilities: Private and public use landing facilities

Source: Federal Aviation Administration, 800-457-6656

Epicenters: World earthquake epicenters, Richter 5 or greater

Source: Department of Commerce, National Oceanic and Atmospheric Administration

California Earthquake Fault Lines: The fault lines displayed on EDR's Topographic map are digitized quaternary fault lines, prepared in 1975 by the United State Geological Survey. Additional information (also from 1975) regarding activity at specific fault lines comes from California's Preliminary Fault Activity Map prepared by the California Division of Mines and Geology.

STREET AND ADDRESS INFORMATION

© 2015 TomTom North America, Inc. All rights reserved. This material is proprietary and the subject of copyright protection and other intellectual property rights owned by or licensed to Tele Atlas North America, Inc. The use of this material is subject to the terms of a license agreement. You will be held liable for any unauthorized copying or disclosure of this material.

APPENDIX E - SITE PHOTOGRAPHS



Photo 1 – 2: The Subject Site consists of approximately 1.174 acres of vacant land situated in a residential neighborhood. The Subject Site can be and can be accessed from McKissick Street to the north.



Photo 3-5: A non-producing walnut orchard extends throughout the center portion of the Subject Site.

SITE INSPECTION PHOTOGRAPHS – OCTOBER 10, 2017 MCKISSICK STREET PROPERTY - PLESANT HILL APNs: 149-061-026 & 149-061-033



APPENDIX F - DUE DILIGENCE QUESTIONNAIRE



DUE DILIGENCE SCREENING QUESTIONNAIRE - PHASE I ESA (ASTM 1527-13)

SITE OWNERSHIP AND LOCATION:
Site Owner: Providence Development Corp
Site Location: McKissick Lane, APN 149-061-026, 149-061-033
CURRENT AND/OR PRIOR USE OF SITE ("PROPERTY"):
Vacant land, non-productive walnut orchard
CURRENT AND/OR PRIOR USE OF ADJACENT PROPERTIES:
Residential homes
QUESTIONS: Is the Property currently utilized for Industrial use?
Yes Explain: No_X Unknown
Are you aware of any environmental cleanup liens and/or land use limitations against the Property that are filed or recorded under federal, tribal, state or local law?
Yes Explain:
Has the Property been utilized for Industrial use at any time in the past?
Yes Explain:No_X Unknown
Is or was the Property used as a gas station, auto repair shop, laboratory, dry cleaners, and fill/junkyard, printing shop, or as a waste treatment/ storage/ disposal/ recycling facility?
Yes Explain:
Are or were any chemicals, paints, petroleum products or pesticides stored or used on the Property?
Yes Explain: No Unknown X
And any come and discuss an other bulls about include a control of the Programs 2
Are or were any drums or other bulk chemicals located on the Property?
Yes Explain: No Unknown X

Has fill dirt been brought onto the Property?		
YesExplain:	_ No	Unknown X
Are or were any sumps, pits, ponds or lagoons related to waste t	reatmer	it located on the Property?
YesExplain:	_ No	Unknown X
Is or was any stained soil or pavement located on the Property? $ \\$		
Yes Explain:	_ No_X	Unknown
Are or were any above or underground storage tanks (including	_	
Yes Explain:	_ No	Unknown X
Are or were any vent pipes, fill pipes, or unidentified cover plate located on the Property?	es or pip	es
YesExplain:	_ No	Unknown X
Is or was any maintenance or shop/service area located on the F	roperty	?
YesExplain:	_ No	Unknown X
Has there been any previous disclosure of hazardous materials i located on the Property?	n any bu	ildings
YesExplain:	No	Unknown X
r		
And there are visible signs of apillage staining residues on some	ogion in	any.
Are there any visible signs of spillage, staining, residues, or correbuildings located on the Property?	OSIOII III	any
YesExplain:	No_X_	Unknown
		,
Are there any chemicals or other noxious odors on the Property	?	
YesExplain:		Unknown
Are there any transformers or other heavy electrical equipment	or hydra	aulics
on the Property that contain PCBs?		
Yes Explain:	_ No <u>_X</u>	Unknown
	_	
Are there any asbestos-containing materials located in buildings		
YesExplain:	_ No <u>_X</u>	Unknown

Is Prop	erty served by any wells or o	ther non-public water sup	ply?	
Yes	Explain:		No_ <mark>X</mark> _	_ Unknown
	vner/Tenant been informed c cts or environmental violation			dous substances or petroleum ated on the Property?
Yes	Explain:		No_X_	_ Unknown
substa	ny facility on the Property ha nces/wastes, wastewater disc Explain:	charge, or air emissions?		
	ny hazardous substances or v l, buried, or otherwise dispos		ıcts been	dumped,
Yes	Explain:		No	_ Unknown <u>X</u>
Yes	wner/Tenant know of any ra Explain: describe the reason why the		No_X	
Filin	g for building permit, l	lot-line adjustment a	and pot	tential subdivision
of the	property? (If you conclude t	hat there is a difference,	, have yo	asonably reflect the fair market value u considered whether the lower be present at the property?)
	Explain:			
	on your knowledge and expendersence of likely presence of			ere any obvious indicators that point
Yes	Explain:		No <mark>X</mark> _	_ Unknown
the en		example, copies of any ava	ailable pri	may be pertinent to ior environmental site assessment its environmental condition)?
Yes	Explain:		No_X	-
Si	gnature*	Date	_	

Kenneth Wu	Owner
Printed Name	Relationship to Property
	(Owner, Tennant, Purchaser, Contractor, etc.)
925-289-9288	1055 Craddock Ct., Walnut Creek, CA 94596
Phone Number	Address

^{*} By signing, you agree this form is filled correctly and completely, to the extent of your knowledge.

APPENDIX G - QUALIFICATIONS

QUALIFICATIONS

John J. Lane

Environmental Professional

California Professional Geologist (2003 – Present)

Owner and Principal Scientist: Chico Environmental (August 2002 – Present)

California State University, Chico: M.S., Geoscience, 2000 California State University, Chico: B.S., Physical Science, 1992

Jess Kolstad

Assisting Personnel

Senior Scientist: Chico Environmental (Nov 2012 – Present) California State University, Chico: M.S., Geosciences, 2016

California State University, Chico: B.S., Environmental Science, 2012

Butte Community College, Oroville: A.A., Social and Behavioral Sciences, 2009