# APPENDIX B EDR RADIUS MAP REPORT

Kawana Springs Community Park Kawana Springs Community Park Santa Rosa, CA 95404

Inquiry Number: 4803087.3

December 12, 2016

# **Certified Sanborn® Map Report**



6 Armstrong Road, 4th floor Shelton, CT 06484 Toll Free: 800.352.0050 www.edrnet.com

# Certified Sanborn® Map Report

Site Name: Client Name:

Kawana Springs Community Pa David Powers & Associates
Kawana Springs Community Pa 1871 The Alameda
Santa Rosa, CA 95404 San Jose, CA 95126
EDR Inquiry # 4803087.3 Contact: Tali Ashurov



12/12/16

The Sanborn Library has been searched by EDR and maps covering the target property location as provided by David Powers & Associates were identified for the years listed below. The Sanborn Library is the largest, most complete collection of fire insurance maps. The collection includes maps from Sanborn, Bromley, Perris & Browne, Hopkins, Barlow, and others. Only Environmental Data Resources Inc. (EDR) is authorized to grant rights for commercial reproduction of maps by the Sanborn Library LLC, the copyright holder for the collection. Results can be authenticated by visiting www.edrnet.com/sanborn.

The Sanborn Library is continually enhanced with newly identified map archives. This report accesses all maps in the collection as of the day this report was generated.

### Certified Sanborn Results:

Certification # 3565-4F7F-9DC9

PO# NA

Project Kawana Springs Community Park

#### UNMAPPED PROPERTY

This report certifies that the complete holdings of the Sanborn Library, LLC collection have been searched based on client supplied target property information, and fire insurance maps covering the target property were not found.



Sanborn® Library search results
Certification #: 3565-4F7F-9DC9

The Sanborn Library includes more than 1.2 million fire insurance maps from Sanborn, Bromley, Perris & Browne, Hopkins, Barlow and others which track historical property usage in approximately 12,000 American cities and towns. Collections searched:

Library of Congress

University Publications of America

▼ EDR Private Collection

The Sanborn Library LLC Since 1866™

## **Limited Permission To Make Copies**

David Powers & Associates (the client) is permitted to make up to FIVE photocopies of this Sanborn Map transmittal and each fire insurance map accompanying this report solely for the limited use of its customer. No one other than the client is authorized to make copies. Upon request made directly to an EDR Account Executive, the client may be permitted to make a limited number of additional photocopies. This permission is conditioned upon compliance by the client, its customer and their agents with EDR's copyright policy; a copy of which is available upon request.

#### **Disclaimer - Copyright and Trademark Notice**

This Report contains certain information obtained from a variety of public and other sources reasonably available to Environmental Data Resources, Inc. It cannot be concluded from this Report that coverage information for the target and surrounding properties does not exist from other sources. NO WARRANTY EXPRESSED OR IMPLIED, IS MADE WHATSOEVER IN CONNECTION WITH THIS REPORT. ENVIRONMENTAL DATA RESOURCES, INC. SPECIFICALLY DISCLAIMS THE MAKING OF ANY SUCH WARRANTIES, INCLUDING WITHOUT LIMITATION, MERCHANTABILITY OR FITNESS FOR A PARTICULAR USE OR PURPOSE. ALL RISK IS ASSUMED BY THE USER. IN NO EVENT SHALL ENVIRONMENTAL DATA RESOURCES, INC. BE LIABLE TO ANYONE, WHETHER ARISING OUT OF ERRORS OR OMISSIONS, NEGLIGENCE, ACCIDENT OR ANY OTHER CAUSE, FOR ANY LOSS OF DAMAGE, INCLUDING, WITHOUT LIMITATION, SPECIAL, INCIDENTAL, CONSEQUENTIAL, OR EXEMPLARY DAMAGES. ANY LIABILITY ON THE PART OF ENVIRONMENTAL DATA RESOURCES, INC. IS STRICTLY LIMITED TO A REFUND OF THE AMOUNT PAID FOR THIS REPORT. Purchaser accepts this Report "AS IS". Any analyses, estimates, ratings, environmental risk levels or risk codes provided in this Report are provided for illustrative purposes only, and are not intended to provide, nor should they be interpreted as providing any facts regarding, or prediction or forecast of, any environmental risk for any property. Only a Phase I Environmental Site Assessment performed by an environmental professional can provide information regarding the environmental risk for any property. Additionally, the information provided in this Report is not to be construed as legal advice.

Copyright 2016 by Environmental Data Resources, Inc. All rights reserved. Reproduction in any media or format, in whole or in part, of any report or map of Environmental Data Resources, Inc., or its affiliates, is prohibited without prior written permission.

EDR and its logos (including Sanborn and Sanborn Map) are trademarks of Environmental Data Resources, Inc. or its affiliates. All other trademarks used herein are the property of their respective owners.

Kawana Springs Community Park Kawana Springs Community Park Santa Rosa, CA 95404

Inquiry Number: 4803087.5

December 13, 2016

# The EDR Aerial Photo Decade Package



## **EDR Aerial Photo Decade Package**

12/13/16

Site Name: Client Name:

Kawana Springs Community Pa David Powers & Associates

Kawana Springs Community P: 1871 The Alameda
Santa Rosa, CA 95404 San Jose, CA 95126
EDR Inquiry # 4803087.5 Contact: Tali Ashurov



Environmental Data Resources, Inc. (EDR) Aerial Photo Decade Package is a screening tool designed to assist environmental professionals in evaluating potential liability on a target property resulting from past activities. EDR's professional researchers provide digitally reproduced historical aerial photographs, and when available, provide one photo per decade.

## Search Results:

<u>Year</u>	<u>Scale</u>	<u>Details</u>	<u>Source</u>
2012	1"=500'	Flight Year: 2012	USDA/NAIP
2010	1"=500'	Flight Year: 2010	USDA/NAIP
2009	1"=500'	Flight Year: 2009	USDA/NAIP
2006	1"=500'	Flight Year: 2006	USDA/NAIP
2005	1"=500'	Flight Year: 2005	USDA/NAIP
1993	1"=500'	Acquisition Date: July 10, 1993	USGS/DOQQ
1985	1"=500'	Flight Date: February 04, 1985	USGS
1982	1"=500'	Flight Date: July 10, 1982	USDA
1973	1"=500'	Flight Date: October 03, 1973	USGS
1968	1"=500'	Flight Date: April 27, 1968	USGS
1952	1"=500'	Flight Date: June 20, 1952	USGS
1942	1"=500'	Flight Date: June 03, 1942	USDA

When delivered electronically by EDR, the aerial photo images included with this report are for ONE TIME USE ONLY. Further reproduction of these aerial photo images is prohibited without permission from EDR. For more information contact your EDR Account Executive.

#### **Disclaimer - Copyright and Trademark Notice**

This Report contains certain information obtained from a variety of public and other sources reasonably available to Environmental Data Resources, Inc. It cannot be concluded from this Report that coverage information for the target and surrounding properties does not exist from other sources. NO WARRANTY EXPRESSED OR IMPLIED, IS MADE WHATSOEVER IN CONNECTION WITH THIS REPORT. ENVIRONMENTAL DATA RESOURCES, INC. SPECIFICALLY DISCLAIMS THE MAKING OF ANY SUCH WARRANTIES, INCLUDING WITHOUT LIMITATION, MERCHANTABILITY OR FITNESS FOR A PARTICULAR USE OR PURPOSE. ALL RISK IS ASSUMED BY THE USER. IN NO EVENT SHALL ENVIRONMENTAL DATA RESOURCES, INC. BE LIABLE TO ANYONE, WHETHER ARISING OUT OF ERRORS OR OMISSIONS, NEGLIGENCE, ACCIDENT OR ANY OTHER CAUSE, FOR ANY LOSS OF DAMAGE, INCLUDING, WITHOUT LIMITATION, SPECIAL, INCIDENTAL, CONSEQUENTIAL, OR EXEMPLARY DAMAGES. ANY LIABILITY ON THE PART OF ENVIRONMENTAL DATA RESOURCES, INC. IS STRICTLY LIMITED TO A REFUND OF THE AMOUNT PAID FOR THIS REPORT. Purchaser accepts this Report "AS IS". Any analyses, estimates, ratings, environmental risk levels or risk codes provided in this Report are provided for illustrative purposes only, and are not intended to provide, nor should they be interpreted as providing any facts regarding, or prediction or forecast of, any environmental risk for any property. Only a Phase I Environmental Site Assessment performed by an environmental professional can provide information regarding the environmental risk for any property. Additionally, the information provided in this Report is not to be construed as legal advice.

Copyright 2016 by Environmental Data Resources, Inc. All rights reserved. Reproduction in any media or format, in whole or in part, of any report or map of Environmental Data Resources, Inc., or its affiliates, is prohibited without prior written permission.

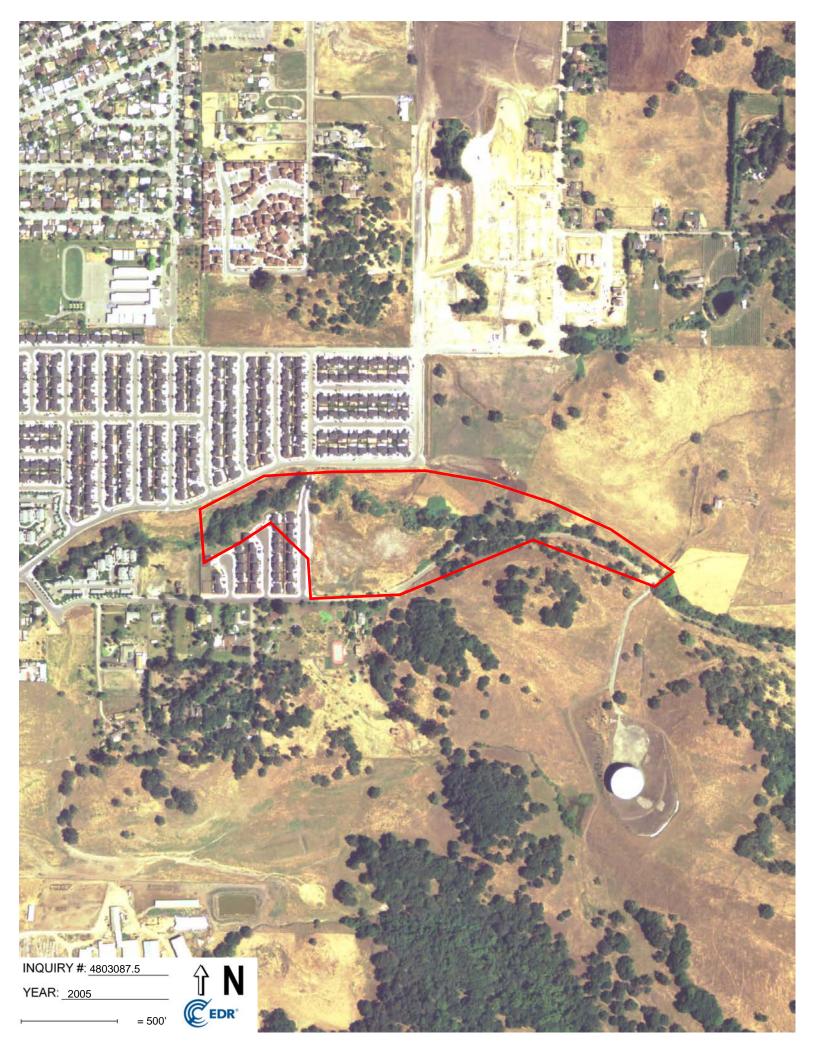
EDR and its logos (including Sanborn and Sanborn Map) are trademarks of Environmental Data Resources, Inc. or its affiliates. All other trademarks used herein are the property of their respective owners.



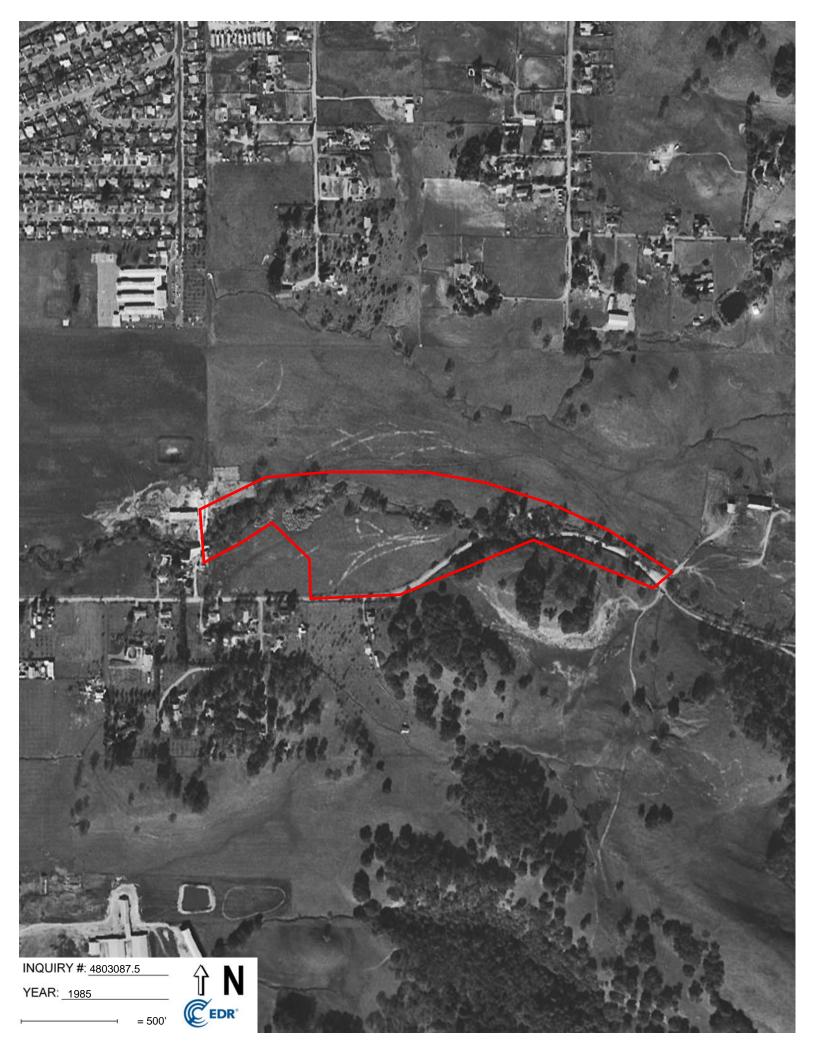












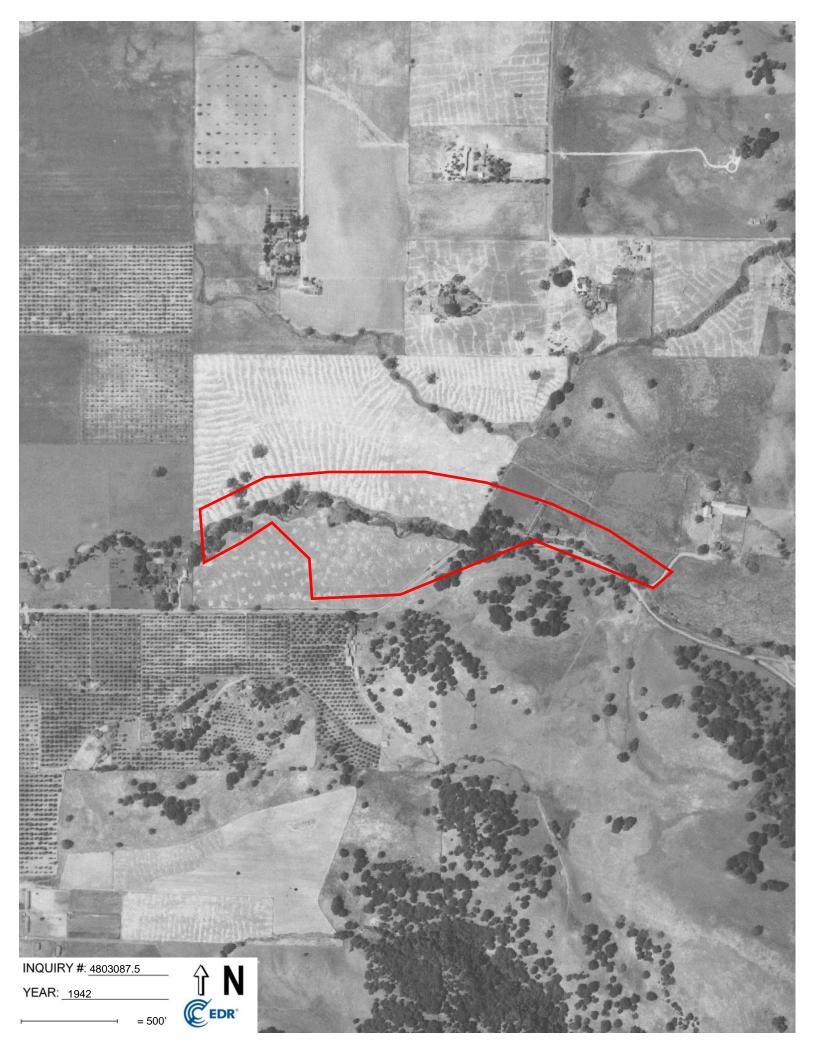












**Kawana Springs Community Park** 

Kawana Springs Community Park Santa Rosa, CA 95404

Inquiry Number: 4803087.2s

December 12, 2016

# The EDR Radius Map™ Report with GeoCheck®



## **TABLE OF CONTENTS**

SECTION	PAGE
Executive Summary	ES1
Overview Map.	<b>2</b>
Detail Map.	<b></b>
Map Findings Summary.	4
Map Findings.	8
Orphan Summary.	100
Government Records Searched/Data Currency Tracking.	GR-1
GEOCHECK ADDENDUM	
Physical Setting Source Addendum	A-1
Physical Setting Source Summary	A-2
Physical Setting SSURGO Soil Map	A-5
Physical Setting Source Map.	A-11
Physical Setting Source Map Findings	A-13
Physical Setting Source Records Searched	PSGR-1

**Thank you for your business.**Please contact EDR at 1-800-352-0050 with any questions or comments.

## **Disclaimer - Copyright and Trademark Notice**

This Report contains certain information obtained from a variety of public and other sources reasonably available to Environmental Data Resources, Inc. It cannot be concluded from this Report that coverage information for the target and surrounding properties does not exist from other sources. NO WARRANTY EXPRESSED OR IMPLIED, IS MADE WHATSOEVER IN CONNECTION WITH THIS REPORT. ENVIRONMENTAL DATA RESOURCES, INC. SPECIFICALLY DISCLAIMS THE MAKING OF ANY SUCH WARRANTIES, INCLUDING WITHOUT LIMITATION, MERCHANTABILITY OR FITNESS FOR A PARTICULAR USE OR PURPOSE. ALL RISK IS ASSUMED BY THE USER. IN NO EVENT SHALL ENVIRONMENTAL DATA RESOURCES, INC. BE LIABLE TO ANYONE, WHETHER ARISING OUT OF ERRORS OR OMISSIONS, NEGLIGENCE, ACCIDENT OR ANY OTHER CAUSE, FOR ANY LOSS OF DAMAGE, INCLUDING, WITHOUT LIMITATION, SPECIAL, INCIDENTAL, CONSEQUENTIAL, OR EXEMPLARY DAMAGES. ANY LIABILITY ON THE PART OF ENVIRONMENTAL DATA RESOURCES, INC. IS STRICTLY LIMITED TO A REFUND OF THE AMOUNT PAID FOR THIS REPORT. Purchaser accepts this Report "AS IS". Any analyses, estimates, ratings, environmental risk levels or risk codes provided in this Report are provided for illustrative purposes only, and are not intended to provide, nor should they be interpreted as providing any facts regarding, or prediction or forecast of, any environmental risk for any property. Only a Phase I Environmental Site Assessment performed by an environmental professional can provide information regarding the environmental risk for any property. Additionally, the information provided in this Report is not to be construed as legal advice.

Copyright 2016 by Environmental Data Resources, Inc. All rights reserved. Reproduction in any media or format, in whole or in part, of any report or map of Environmental Data Resources, Inc., or its affiliates, is prohibited without prior written permission.

EDR and its logos (including Sanborn and Sanborn Map) are trademarks of Environmental Data Resources, Inc. or its affiliates. All other trademarks used herein are the property of their respective owners.

A search of available environmental records was conducted by Environmental Data Resources, Inc (EDR). The report was designed to assist parties seeking to meet the search requirements of EPA's Standards and Practices for All Appropriate Inquiries (40 CFR Part 312), the ASTM Standard Practice for Environmental Site Assessments (E 1527-13) or custom requirements developed for the evaluation of environmental risk associated with a parcel of real estate.

## TARGET PROPERTY INFORMATION

#### **ADDRESS**

KAWANA SPRINGS COMMUNITY PARK SANTA ROSA, CA 95404

## COORDINATES

Latitude (North): 38.4176240 - 38° 25' 3.44" Longitude (West): 122.6937550 - 122° 41' 37.51"

Universal Tranverse Mercator: Zone 10 UTM X (Meters): 526735.0 UTM Y (Meters): 4251990.5

Elevation: 204 ft. above sea level

## USGS TOPOGRAPHIC MAP ASSOCIATED WITH TARGET PROPERTY

Target Property Map: 5602166 SANTA ROSA, CA

Version Date: 2012

## **AERIAL PHOTOGRAPHY IN THIS REPORT**

Portions of Photo from: 20140608 Source: USDA

## MAPPED SITES SUMMARY

Target Property Address: KAWANA SPRINGS COMMUNITY PARK SANTA ROSA, CA 95404

Click on Map ID to see full detail.

MAP ID	SITE NAME	ADDRESS	DATABASE ACRONYMS	RELATIVE ELEVATION	DIST (ft. & mi.) DIRECTION
1	OTTE TW/TWIE	2375 LAPIS LN	EDR Hist Auto	Lower	94, 0.018, West
2	BELLEVUE SCHOOL DIST	2121 MORAGA DR	RCRA-SQG, ICIS, FINDS, ECHO	Lower	1128, 0.214, WNW
3	KAWANA SPRINGS PIPEL	KAWANA SPRINGS	SLIC	Lower	2045, 0.387, West
4	CUNNINGHAM DAIRY	3018 PETALUMA HILL	Cortese, ENF, HIST CORTESE	Lower	2182, 0.413, SSW
A5	DAVIDSON, WILLIAM	800 YOLANDA AVENUE	SLIC	Lower	2280, 0.432, WSW
A6	BURT STREET DEVELOPM	YOLANDA & PETALUMA R	ENVIROSTOR, VCP	Lower	2440, 0.462, WSW
7	ACQUISTAPACE, THERES	459 YOLANDA AVENUE	LUST, HIST CORTESE, NPDES, Notify 65	Lower	2901, 0.549, WSW
8	REDWOOD OIL BULK PLA	455 YOLANDA AVENUE	LUST, Cortese, EMI, ENF, HIST CORTESE, NPDES,	Lower	2974, 0.563, WSW
<b>B</b> 9	MANCINI ESTATE/RUNDE	3373 PETALUMA HILL R	Notify 65	Lower	3034, 0.575, SW
B10		3375 PETALUMA HILL R	Notify 65	Lower	3044, 0.577, SW
11	LEISER, JACK	532 ASTON WAY	LUST, SWEEPS UST, HIST UST, CA FID UST, Notify 65	Lower	3557, 0.674, WNW
C12	BROMLEY PROPERTY	1500 SANTA ROSA AVE	LUST, SLIC, HIST CORTESE, Notify 65	Lower	4124, 0.781, WNW
C13	TRANSCO TRANSMISSION	1470 SANTA ROSA	ENVIROSTOR, LUST, HIST CORTESE, Notify 65	Lower	4291, 0.813, WNW
14	FORMER ARCO STATION	1745 SANAT ROSA AVE	Notify 65	Lower	4394, 0.832, WNW
D15	RINO GAS	1410 SANTA ROSA AVEN	Notify 65	Lower	4466, 0.846, WNW
D16	RINO GAS	1410 SANTA ROSA AVEN	Notify 65	Lower	4466, 0.846, WNW
17	NONE	2775 SANTA ROSA	LUST, ENF, HAZNET, HIST CORTESE, Notify 65	Lower	4772, 0.904, WSW
18	REDWOOD EMPIRE LIFE	940 PETALUMA HILL	LUST, EMI, ENF, HIST CORTESE, Notify 65	Lower	5261, 0.996, NW

## TARGET PROPERTY SEARCH RESULTS

The target property was not listed in any of the databases searched by EDR.

#### **DATABASES WITH NO MAPPED SITES**

No mapped sites were found in EDR's search of available ("reasonably ascertainable ") government records either on the target property or within the search radius around the target property for the following databases:

#### STANDARD ENVIRONMENTAL RECORDS

Federal	NPI	site	list
i caciai	, w	3110	1131

NPL	National Priority List
Proposed NPL	Proposed National Priority List Sites
NPL LIENS	Federal Superfund Liens

#### Federal Delisted NPL site list

#### Federal CERCLIS list

FEDERAL FACILITY	Federal Facility Site Information listing
SEMS	Superfund Enterprise Management System

#### Federal CERCLIS NFRAP site list

SEMS-ARCHIVE	Superfund	Enterprise	Manage	ement S	vstem Archive

#### Federal RCRA CORRACTS facilities list

CORRACTSCorrect	ctive	Action	Report
-----------------	-------	--------	--------

#### Federal RCRA non-CORRACTS TSD facilities list

RCRA-TSDF R	RCRA - Treatment,	Storage and Disposal
-------------	-------------------	----------------------

#### Federal RCRA generators list

RCRA-LQG	RCRA - Large Quantity Generators
RCRA-CESQG	RCRA - Conditionally Exempt Small Quantity Generator

## Federal institutional controls / engineering controls registries

LUCIS	Land Use Control Information System
US ENG CONTROLS	Engineering Controls Sites List
	Sites with Institutional Controls

Federal ERNS list

ERNS..... Emergency Response Notification System

State- and tribal - equivalent NPL

RESPONSE..... State Response Sites

State and tribal landfill and/or solid waste disposal site lists

SWF/LF..... Solid Waste Information System

State and tribal leaking storage tank lists

LUST...... Geotracker's Leaking Underground Fuel Tank Report INDIAN LUST..... Leaking Underground Storage Tanks on Indian Land

State and tribal registered storage tank lists

FEMA UST...... Underground Storage Tank Listing

UST..... Active UST Facilities

AST\_\_\_\_\_Aboveground Petroleum Storage Tank Facilities INDIAN UST...... Underground Storage Tanks on Indian Land

State and tribal voluntary cleanup sites

INDIAN VCP..... Voluntary Cleanup Priority Listing

State and tribal Brownfields sites

BROWNFIELDS..... Considered Brownfieds Sites Listing

ADDITIONAL ENVIRONMENTAL RECORDS

Local Brownfield lists

US BROWNFIELDS..... A Listing of Brownfields Sites

Local Lists of Landfill / Solid Waste Disposal Sites

WMUDS/SWAT..... Waste Management Unit Database

SWRCY..... Recycler Database

HAULERS...... Registered Waste Tire Haulers Listing

INDIAN ODI...... Report on the Status of Open Dumps on Indian Lands DEBRIS REGION 9..... Torres Martinez Reservation Illegal Dump Site Locations

Local Lists of Hazardous waste / Contaminated Sites

US HIST CDL..... Delisted National Clandestine Laboratory Register

HIST Cal-Sites Database

SCH...... School Property Evaluation Program

CDL Clandestine Drug Labs
Toxic Pits Cleanup Act Sites

US CDL..... National Clandestine Laboratory Register

## Local Lists of Registered Storage Tanks

SWEEPS UST...... SWEEPS UST Listing

HIST UST..... Hazardous Substance Storage Container Database

CA FID UST..... Facility Inventory Database

#### Local Land Records

LIENS ..... Environmental Liens Listing
LIENS 2..... CERCLA Lien Information
DEED ..... Deed Restriction Listing

#### Records of Emergency Release Reports

HMIRS...... Hazardous Materials Information Reporting System CHMIRS..... California Hazardous Material Incident Report System

#### Other Ascertainable Records

RCRA NonGen / NLR........ RCRA - Non Generators / No Longer Regulated

FUDS...... Formerly Used Defense Sites DOD...... Department of Defense Sites

SCRD DRYCLEANERS...... State Coalition for Remediation of Drycleaners Listing

US FIN ASSUR..... Financial Assurance Information

EPA WATCH LIST..... EPA WATCH LIST

2020 COR ACTION...... 2020 Corrective Action Program List

TSCA...... Toxic Substances Control Act

TRIS...... Toxic Chemical Release Inventory System

RAATS...... RCRA Administrative Action Tracking System

ICIS...... Integrated Compliance Information System

FTTS......FIFRA/ TSCA Tracking System - FIFRA (Federal Insecticide, Fungicide, & Rodenticide

Act)/TSCA (Toxic Substances Control Act)

COAL ASH EPA..... Coal Combustion Residues Surface Impoundments List

PCB TRANSFORMER\_\_\_\_\_ PCB Transformer Registration Database

RADINFO...... Radiation Information Database

HIST FTTS..... FIFRA/TSCA Tracking System Administrative Case Listing

DOT OPS..... Incident and Accident Data

CONSENT..... Superfund (CERCLA) Consent Decrees

INDIAN RESERV..... Indian Reservations

FUSRAP..... Formerly Utilized Sites Remedial Action Program

UMTRA..... Uranium Mill Tailings Sites

LEAD SMELTERS..... Lead Smelter Sites

US AIRS..... Aerometric Information Retrieval System Facility Subsystem

US MINES..... Mines Master Index File

FINDS......Facility Index System/Facility Registry System DOCKET HWC......Hazardous Waste Compliance Docket Listing

EMI\_\_\_\_\_\_ Emissions Inventory Data ENF\_\_\_\_\_ Enforcement Action Listing

Financial Assurance Information Listing

HAZNET..... Facility and Manifest Data

HWP..... EnviroStor Permitted Facilities Listing

HWT...... Registered Hazardous Waste Transporter Database

MINES..... Mines Site Location Listing

MWMP..... Medical Waste Management Program Listing

NPDES Permits Listing

PEST LIC...... Pesticide Regulation Licenses Listing

PROC...... Certified Processors Database

UIC Listing

WASTEWATER PITS..... Oil Wastewater Pits Listing WDS..... Waste Discharge System

WIP Well Investigation Program Case List

FUELS PROGRAM..... EPA Fuels Program Registered Listing ABANDONED MINES..... Abandoned Mines

ICE.....ICE

ECHO..... Enforcement & Compliance History Information

#### **EDR HIGH RISK HISTORICAL RECORDS**

## **EDR Exclusive Records**

EDR MGP..... EDR Proprietary Manufactured Gas Plants EDR Hist Cleaner.... EDR Exclusive Historic Dry Cleaners

#### **EDR RECOVERED GOVERNMENT ARCHIVES**

#### Exclusive Recovered Govt. Archives

RGA LF...... Recovered Government Archive Solid Waste Facilities List

RGA LUST...... Recovered Government Archive Leaking Underground Storage Tank

#### SURROUNDING SITES: SEARCH RESULTS

Surrounding sites were identified in the following databases.

Elevations have been determined from the USGS Digital Elevation Model and should be evaluated on a relative (not an absolute) basis. Relative elevation information between sites of close proximity should be field verified. Sites with an elevation equal to or higher than the target property have been differentiated below from sites with an elevation lower than the target property.

Page numbers and map identification numbers refer to the EDR Radius Map report where detailed data on individual sites can be reviewed.

Sites listed in **bold italics** are in multiple databases.

Unmappable (orphan) sites are not considered in the foregoing analysis.

### STANDARD ENVIRONMENTAL RECORDS

#### Federal RCRA generators list

RCRA-SQG: RCRAInfo is EPA's comprehensive information system, providing access to data supporting the Resource Conservation and Recovery Act (RCRA) of 1976 and the Hazardous and Solid Waste Amendments (HSWA) of 1984. The database includes selective information on sites which generate, transport, store, treat and/or dispose of hazardous waste as defined by the Resource Conservation and Recovery Act (RCRA). Small quantity generators (SQGs) generate between 100 kg and 1,000 kg of hazardous waste per month.

A review of the RCRA-SQG list, as provided by EDR, and dated 06/21/2016 has revealed that there is 1 RCRA-SQG site within approximately 0.25 miles of the target property.

Lower Elevation	Address	Direction / Distance	Map ID	Page
BELLEVUE SCHOOL DIST	2121 MORAGA DR	WNW 1/8 - 1/4 (0.214 mi.	) 2	8

#### State- and tribal - equivalent CERCLIS

ENVIROSTOR: The Department of Toxic Substances Control's (DTSC's) Site Mitigation and Brownfields Reuse Program's (SMBRP's) EnviroStor database identifies sites that have known contamination or sites for which there may be reasons to investigate further. The database includes the following site types: Federal Superfund sites (National Priorities List (NPL)); State Response, including Military Facilities and State Superfund; Voluntary Cleanup; and School sites. EnviroStor provides similar information to the information that was available in CalSites, and provides additional site information, including, but not limited to, identification of formerly-contaminated properties that have been released for reuse, properties where environmental deed restrictions have been recorded to prevent inappropriate land uses, and risk characterization information that is used to assess potential impacts to public health and the environment at contaminated sites.

A review of the ENVIROSTOR list, as provided by EDR, and dated 08/01/2016 has revealed that there are 2 ENVIROSTOR sites within approximately 1 mile of the target property.

Lower Elevation	Address	Direction / Distance	Map ID	Page
BURT STREET DEVELOPM Facility Id: 49010001 Status: No Further Action	YOLANDA & PETALUMA R	WSW 1/4 - 1/2 (0.462 mi.)	A6	15
TRANSCO TRANSMISSION Facility Id: 49340002 Status: Refer: RWQCB	1470 SANTA ROSA	WNW 1/2 - 1 (0.813 mi.)	C13	63

#### State and tribal leaking storage tank lists

SLIC: Cleanup Program Sites (CPS; also known as Site Cleanups [SC] and formerly known as Spills, Leaks, Investigations, and Cleanups [SLIC] sites) included in GeoTracker. GeoTracker is the Water Boards data management system for sites that impact, or have the potential to impact, water quality in California, with emphasis on groundwater.

A review of the SLIC list, as provided by EDR, has revealed that there are 2 SLIC sites within

approximately 0.5 miles of the target property.

Lower Elevation	Address	ss Direction / Distance		Page
KAWANA SPRINGS PIPEL Database: SLIC, Date of Government Database: SLIC REG 1, Date of Government States of Security Status: Completed - Case of Facility Id: 1NSR377 Global Id: T0609791104	overnment Version: 04/03/2003	W 1/4 - 1/2 (0.387 mi.)	3	10
DAVIDSON, WILLIAM Database: SLIC, Date of Governmer Facility Status: Completed - Case Golobal Id: SL0609752583		WSW 1/4 - 1/2 (0.432 mi.)	A5	15

#### State and tribal voluntary cleanup sites

VCP: Contains low threat level properties with either confirmed or unconfirmed releases and the project proponents have request that DTSC oversee investigation and/or cleanup activities and have agreed to provide coverage for DTSC's costs.

A review of the VCP list, as provided by EDR, and dated 08/01/2016 has revealed that there is 1 VCP site within approximately 0.5 miles of the target property.

Lower Elevation	Address	Direction / Distance	Map ID	Page
BURT STREET DEVELOPM Status: No Further Action Facility Id: 49010001	YOLANDA & PETALUMA R	WSW 1/4 - 1/2 (0.462 mi.)	A6	15

#### ADDITIONAL ENVIRONMENTAL RECORDS

#### Other Ascertainable Records

Cortese: The sites for the list are designated by the State Water Resource Control Board (LUST), the Integrated Waste Board (SWF/LS), and the Department of Toxic Substances Control (Cal-Sites).

A review of the Cortese list, as provided by EDR, and dated 09/26/2016 has revealed that there is 1 Cortese site within approximately 0.5 miles of the target property.

Lower Elevation	Address	Direction / Distance	Map ID	Page
CUNNINGHAM DAIRY	3018 PETALUMA HILL	SSW 1/4 - 1/2 (0.413 mi.)	4	11

HIST CORTESE: The sites for the list are designated by the State Water Resource Control Board [LUST], the Integrated Waste Board [SWF/LS], and the Department of Toxic Substances Control [CALSITES]. This listing is no longer updated by the state agency.

A review of the HIST CORTESE list, as provided by EDR, and dated 04/01/2001 has revealed that there

is 1 HIST CORTESE site within approximately 0.5 miles of the target property.

Lower Elevation	Address	Direction / Distance	Map ID	Page
CUNNINGHAM DAIRY	3018 PETALUMA HILL	SSW 1/4 - 1/2 (0.413 mi.)	4	11
Rea ld: 1B89015CNSO				

Notify 65: Listings of all Proposition 65 incidents reported to counties by the State Water Resources Control Board and the Regional Water Quality Control Board. This database is no longer updated by the reporting agency.

A review of the Notify 65 list, as provided by EDR, and dated 09/10/2015 has revealed that there are 12 Notify 65 sites within approximately 1 mile of the target property.

Lower Elevation	Address	Direction / Distance	Map ID	Page
ACQUISTAPACE, THERES	459 YOLANDA AVENUE	WSW 1/2 - 1 (0.549 mi.)	7	17
REDWOOD OIL BULK PLA	455 YOLANDA AVENUE	WSW 1/2 - 1 (0.563 mi.)	8	19
MANCINI ESTATE/RUNDE	3373 PETALUMA HILL R	SW 1/2 - 1 (0.575 mi.)	B9	45
Not reported	3375 PETALUMA HILL R	SW 1/2 - 1 (0.577 mi.)	B10	45
LEISER, JACK	532 ASTON WAY	WNW 1/2 - 1 (0.674 mi.)	11	45
BROMLEY PROPERTY	1500 SANTA ROSA AVE	WNW 1/2 - 1 (0.781 mi.)	C12	57
TRANSCO TRANSMISSION	1470 SANTA ROSA	WNW 1/2 - 1 (0.813 mi.)	C13	63
FORMER ARCO STATION	1745 SANAT ROSA AVE	WNW 1/2 - 1 (0.832 mi.)	14	70
RINO GAS	1410 SANTA ROSA AVEN	WNW 1/2 - 1 (0.846 mi.)	D15	70
RINO GAS	1410 SANTA ROSA AVEN	WNW 1/2 - 1 (0.846 mi.)	D16	70
NONE	2775 SANTA ROSA	WSW 1/2 - 1 (0.904 mi.)	17	70
REDWOOD EMPIRE LIFE	940 PETALUMA HILL	NW 1/2 - 1 (0.996 mi.)	18	77

#### **EDR HIGH RISK HISTORICAL RECORDS**

#### **EDR Exclusive Records**

EDR Hist Auto: EDR has searched selected national collections of business directories and has collected listings of potential gas station/filling station/service station sites that were available to EDR researchers. EDR's review was limited to those categories of sources that might, in EDR's opinion, include gas station/filling station/service station establishments. The categories reviewed included, but were not limited to gas, gas station, gasoline station, filling station, auto, automobile repair, auto service station, service station, etc. This database falls within a category of information EDR classifies as "High Risk Historical Records", or HRHR. EDR's HRHR effort presents unique and sometimes proprietary data about past sites and operations that typically create environmental concerns, but may not show up in current government records searches.

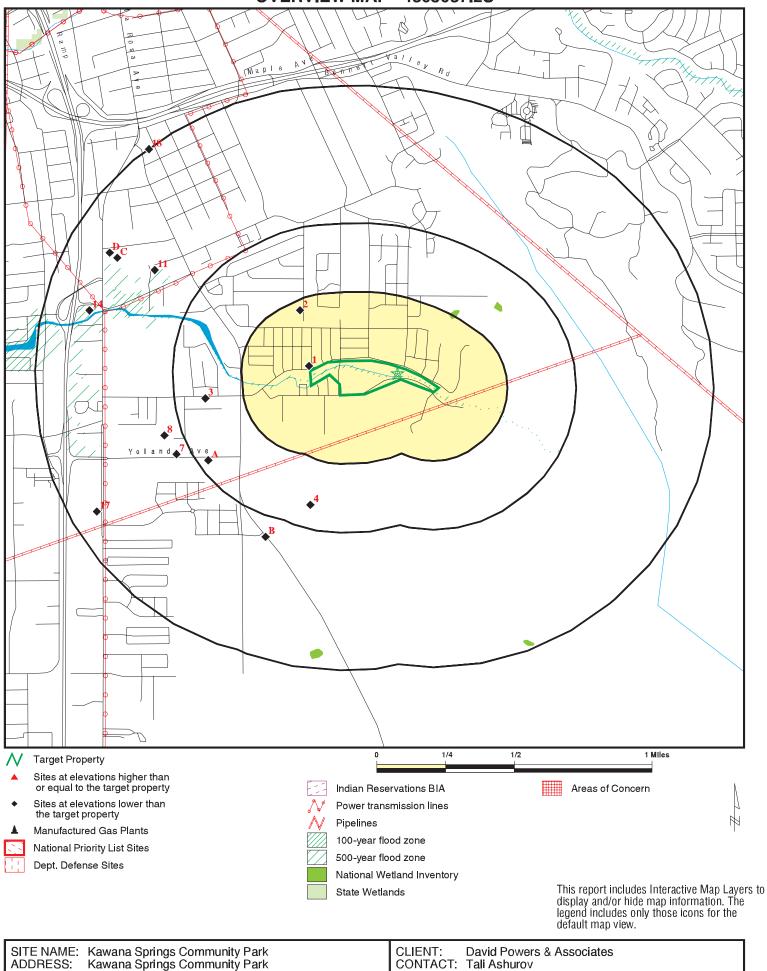
A review of the EDR Hist Auto list, as provided by EDR, has revealed that there is 1 EDR Hist Auto site within approximately 0.125 miles of the target property.

Lower Elevation	Address	Direction / Distance	Map ID	Page
Not reported	2375 LAPIS LN	W 0 - 1/8 (0.018 mi.)	1	8

Due to poor or inadequate address information, the following sites were not mapped. Count: 4 records.

Site Name	Database(s)
KAWANA SPRINGS PIPELINE	RGA LUST
KAWANA SPRINGS PIPELINE	RGA LUST
KAWANA SPRINGS PIPELINE	RGA LUST
KAWANA SPRINGS 6	NPDES

## **OVERVIEW MAP - 4803087.2S**



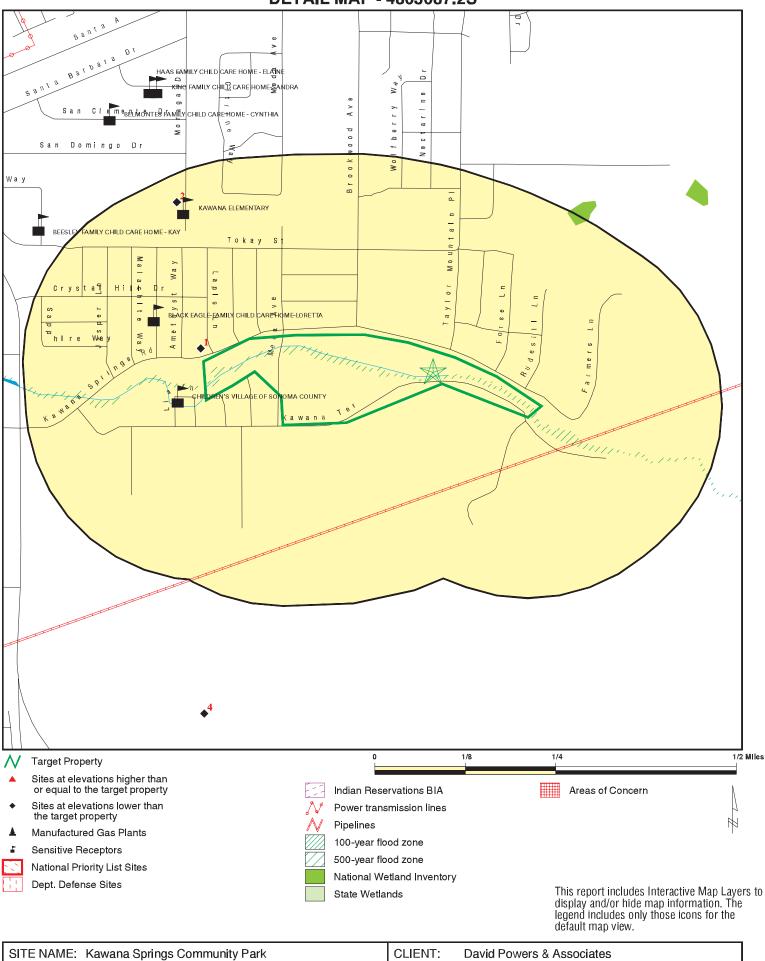
Kawana Springs Community Park Santa Rosa CA 95404 ADDRESS:

LAT/LONG: 38.417624 / 122.693755

Tali Ashurov INQUIRY #: 4803087.2s

DATE: December 12, 2016 4:15 pm

## **DETAIL MAP - 4803087.2S**



ADDRESS: Kawana Springs Community Park Santa Rosa CA 95404

LAT/LONG:

38.417624 / 122.693755

CONTACT: Tali Ashurov INQUIRY#: 4803087.2s

DATE: December 12, 2016 4:43 pm

Database	Search Distance (Miles)	Target Property	< 1/8	1/8 - 1/4	1/4 - 1/2	1/2 - 1	> 1	Total Plotted
STANDARD ENVIRONMENT	TAL RECORDS							
Federal NPL site list								
NPL Proposed NPL NPL LIENS	1.000 1.000 0.001		0 0 0	0 0 NR	0 0 NR	0 0 NR	NR NR NR	0 0 0
Federal Delisted NPL sit	e list							
Delisted NPL	1.000		0	0	0	0	NR	0
Federal CERCLIS list								
FEDERAL FACILITY SEMS	0.500 0.500		0 0	0 0	0 0	NR NR	NR NR	0 0
Federal CERCLIS NFRA	P site list							
SEMS-ARCHIVE	0.500		0	0	0	NR	NR	0
Federal RCRA CORRAC	TS facilities li	st						
CORRACTS	1.000		0	0	0	0	NR	0
Federal RCRA non-COR	RACTS TSD f	acilities list						
RCRA-TSDF	0.500		0	0	0	NR	NR	0
Federal RCRA generator	rs list							
RCRA-LQG RCRA-SQG RCRA-CESQG	0.250 0.250 0.250		0 0 0	0 1 0	NR NR NR	NR NR NR	NR NR NR	0 1 0
Federal institutional con engineering controls reg								
LUCIS US ENG CONTROLS US INST CONTROL	0.500 0.500 0.500		0 0 0	0 0 0	0 0 0	NR NR NR	NR NR NR	0 0 0
Federal ERNS list								
ERNS	0.001		0	NR	NR	NR	NR	0
State- and tribal - equiva	alent NPL							
RESPONSE	1.000		0	0	0	0	NR	0
State- and tribal - equiva	alent CERCLIS	3						
ENVIROSTOR	1.000		0	0	1	1	NR	2
State and tribal landfill a solid waste disposal site								
SWF/LF	0.500		0	0	0	NR	NR	0
State and tribal leaking	storage tank l	ists						
LUST	0.500		0	0	0	NR	NR	0

Database	Search Distance (Miles)	Target Property	< 1/8	1/8 - 1/4	1/4 - 1/2	<u>1/2 - 1</u>	> 1	Total Plotted
INDIAN LUST SLIC	0.500 0.500		0	0 0	0 2	NR NR	NR NR	0 2
State and tribal registere	d storage tai	nk lists						
FEMA UST UST AST INDIAN UST	0.250 0.250 0.250 0.250		0 0 0 0	0 0 0 0	NR NR NR NR	NR NR NR NR	NR NR NR NR	0 0 0 0
State and tribal voluntary	cleanup site	es						
INDIAN VCP VCP	0.500 0.500		0	0 0	0 1	NR NR	NR NR	0 1
State and tribal Brownfie	lds sites							
BROWNFIELDS	0.500		0	0	0	NR	NR	0
ADDITIONAL ENVIRONMEN	TAL RECORD	<u>s</u>						
Local Brownfield lists								
US BROWNFIELDS	0.500		0	0	0	NR	NR	0
Local Lists of Landfill / S Waste Disposal Sites	olid							
WMUDS/SWAT SWRCY HAULERS INDIAN ODI DEBRIS REGION 9 ODI IHS OPEN DUMPS	0.500 0.500 0.001 0.500 0.500 0.500 0.500		0 0 0 0 0 0	0 0 NR 0 0 0	0 0 NR 0 0 0	NR NR NR NR NR NR	NR NR NR NR NR NR	0 0 0 0 0 0
Local Lists of Hazardous Contaminated Sites	waste/							
US HIST CDL HIST Cal-Sites SCH CDL Toxic Pits US CDL	0.001 1.000 0.250 0.001 1.000 0.001		0 0 0 0 0	NR 0 0 NR 0 NR	NR 0 NR NR 0 NR	NR 0 NR NR 0 NR	NR NR NR NR NR	0 0 0 0 0
Local Lists of Registered	Storage Tar	nks						
SWEEPS UST HIST UST CA FID UST	0.250 0.250 0.250		0 0 0	0 0 0	NR NR NR	NR NR NR	NR NR NR	0 0 0
Local Land Records								
LIENS LIENS 2 DEED	0.001 0.001 0.500		0 0 0	NR NR 0	NR NR 0	NR NR NR	NR NR NR	0 0 0
Records of Emergency R	elease Repo	rts						
HMIRS	0.001		0	NR	NR	NR	NR	0

Chmirs	Database	Search Distance (Miles)	Target Property	< 1/8	1/8 - 1/4	1/4 - 1/2	<u>1/2 - 1</u>	<u>&gt; 1</u>	Total Plotted
MCS         0.001         0         NR         NR         NR         NR         0           Other Ascertainable Records           RCRA NonGen / NLR         0.250         0         0         NR         NR         NR         NR         0           FUDS         1.000         0         0         0         0         0         NR         NR         0           SCRD DRYCLEANERS         0.500         0         0         0         0         NR         NR         0         0         0         NR         NR         0         0         0         NR         NR         NR         0         0         0         NR         NR         NR         NR         0         0         NR	CHMIRS	0.001		0	NR	NR	NR	NR	0
SPILLS 90		0.001		0	NR	NR	NR	NR	0
Other Ascertainable Records           RCRA NonGen / NLR         0.250         0         0         NR         NR         NR         0           FUDS         1.000         0         0         0         0         NR         NR         0           DOD         1.000         0         0         0         0         NR         N         0           SCRD DRYCLEANERS         0.500         0         0         NR         NR         NR         0           US FIN ASSUR         0.001         0         NR         NR         NR         NR         NR         NR         0         0         PR         NR									
RCRA NonGen / NLR	SPILLS 90	0.001		0	NR	NR	NR	NR	0
FUDS         1,000         0         0         0         0         NR         0           DOD         1,000         0         0         0         0         NR         NR         0           SCRD DRYCLEANERS         0,500         0         0         0         NR         NR         NR         NR         0           EPA WATCH LIST         0.001         0         NR         NR         NR         NR         0           2020 COR ACTION         0.250         0         0         NR         NR         NR         NR         0           TSCA         0.001         0         NR         NR <td>Other Ascertainable Rec</td> <td>ords</td> <td></td> <td></td> <td></td> <td></td> <td></td> <td></td> <td></td>	Other Ascertainable Rec	ords							
FUDS         1,000         0         0         0         0         NR         0           DOD         1,000         0         0         0         0         NR         NR         0           SCRD DRYCLEANERS         0,500         0         0         0         NR         NR         NR         NR         0           EPA WATCH LIST         0.001         0         NR         NR         NR         NR         0           2020 COR ACTION         0.250         0         0         NR         NR         NR         NR         0           TSCA         0.001         0         NR         NR <td>RCRA NonGen / NLR</td> <td>0.250</td> <td></td> <td>0</td> <td>0</td> <td>NR</td> <td>NR</td> <td>NR</td> <td>0</td>	RCRA NonGen / NLR	0.250		0	0	NR	NR	NR	0
SCRD DRYCLEANERS   0.500	FUDS	1.000		0			0	NR	0
US FIN ASSUR         0.001         0         NR	DOD	1.000		0	0	0	0	NR	0
EPA WATCH LIST         0.001         0         NR         NR         NR         NR         NR         O           2020 COR ACTION         0.250         0         0         NR         NR         NR         NR         0           TSCA         0.001         0         NR         NR         NR         NR         NR         0           TRIS         0.001         0         NR         NR         NR         NR         NR         0           SSTS         0.001         0         NR         NR         NR         NR         NR         0           ROD         1.000         0         0         0         0         NR         NR         NR         NR         0           RMP         0.001         0         NR				-	-	-			0
2020 COR ACTION   0.250									
TSCA									
TRIS 0.001 0 NR NR NR NR NR 0 SSTS 0.001 0 NR NR NR NR NR 0 ROD 1.000 0 0 0 0 NR NR 0 RMP 0.001 1.000 0 0 0 0 NR NR 0 RMP 0.001 0 NR NR NR NR NR 0 RAATS 0.001 0 NR NR NR NR NR NR 0 PRP 0.001 0 NR NR NR NR NR NR 0 PRP 0.001 0 NR NR NR NR NR NR 0 PADS 0.001 0 NR NR NR NR NR NR 0 PADS 0.001 0 NR NR NR NR NR NR 0 PADS 0.001 0 NR NR NR NR NR NR 0 PADS 0.001 0 NR NR NR NR NR NR 0 PADS 0.001 0 NR NR NR NR NR NR 0 PADS 0.001 0 NR NR NR NR NR 0 PADS 0.001 NR NR NR NR NR 0 PADS 0.001 NR NR NR NR NR 0 PADS 0.001 NR NR NR				-	-				
SSTS									
ROD         1.000         0         0         0         0         NR         NR         0           RMP         0.001         0         NR         NR         NR         NR         NR         NR         0           RAATS         0.001         0         NR         NR         NR         NR         NR         0           PRP         0.001         0         NR         NR         NR         NR         NR         NR         0           PADS         0.001         0         NR									
RMP				-					
RAATS									
PRP         0.001         0         NR         NR         NR         NR         O           PADS         0.001         0         NR         NR <t< td=""><td></td><td></td><td></td><td></td><td></td><td></td><td></td><td></td><td></td></t<>									
PADS         0.001         0         NR         NR         NR         NR         NR         O           ICIS         0.001         0         NR         NR         NR         NR         NR         O           FITS         0.001         0         NR         NR         NR         NR         NR         NR         O           MLTS         0.001         0         NR         NR         NR         NR         NR         O           COAL ASH DOE         0.001         0         NR         NR<	_								
ICIS									
FTTS 0.001 0 NR NR NR NR NR 0 MLTS 0.001 0 NR NR NR NR NR 0 COAL ASH DOE 0.001 0 NR NR NR NR NR 0 COAL ASH EPA 0.500 0 0 0 NR NR NR NR 0 PCB TRANSFORMER 0.001 0 NR NR NR NR NR									
MLTS         0.001         0         NR         NR         NR         NR         NR         O           COAL ASH EPA         0.500         0         0         0         0         NR         NR         NR         NR         0           PCB TRANSFORMER         0.001         0         NR         NR <td< td=""><td></td><td></td><td></td><td></td><td></td><td></td><td></td><td></td><td></td></td<>									
COAL ASH DOE         0.001         0         NR         NR         NR         NR         NR         0           COAL ASH EPA         0.500         0         0         0         NR         NR         NR         0           PCB TRANSFORMER         0.001         0         NR									
COAL ASH EPA         0.500         0         0         0         NR         NR         0           PCB TRANSFORMER         0.001         0         NR         NR         NR         NR         NR         0           RADINFO         0.001         0         NR	_								
PCB TRANSFORMER         0.001         0         NR         NR         NR         NR         0           RADINFO         0.001         0         NR         NR         NR         NR         NR         0           HIST FTTS         0.001         0         NR         NR         NR         NR         NR         0           DOT OPS         0.001         0         NR         NR         NR         NR         NR         0           CONSENT         1.000         0         0         0         0         0         NR         NR         NR         NR         0           INDIAN RESERV         0.001         0         NR         NR         NR         NR         NR         0         0         0         0         NR         NR         NR         0         0         0         0         NR         NR         NR         0         0         0         NR         NR         NR         0         0         NR         NR         NR         0         0         NR         NR         NR         NR         NR         0         0         NR         NR         NR         NR         NR         0         <									
RADINFO         0.001         0         NR         NR         NR         NR         NR         0           HIST FTTS         0.001         0         NR         NR         NR         NR         NR         0           DOT OPS         0.001         0         NR         NR         NR         NR         NR         NR         0           CONSENT         1.000         0         0         0         0         0         NR         NR         NR         NR         NR         0           INDIAN RESERV         0.001         0         NR         NR         NR         NR         NR         NR         NR         NR         NR         0         0         NR         NR         NR         NR         NR         NR         0         0         0         NR         <									
DOT OPS         0.001         0         NR         NR         NR         NR         0           CONSENT         1.000         0         0         0         0         0         NR         NR         0           INDIAN RESERV         0.001         0         NR         0         0         0         NR         NR         NR         NR         0         0         NR						NR	NR		
CONSENT         1.000         0         0         0         0         NR         0           INDIAN RESERV         0.001         0         NR         NR         NR         NR         0           FUSRAP         1.000         0         0         0         0         0         NR         NR         0           UMTRA         0.500         0         0         0         NR         NR         NR         NR         0           LEAD SMELTERS         0.001         0         NR	HIST FTTS	0.001		0	NR	NR	NR	NR	0
INDIAN RESERV   0.001   0	DOT OPS	0.001		0	NR	NR	NR	NR	0
FUSRAP         1.000         0         0         0         0         NR         0           UMTRA         0.500         0         0         0         NR         NR         NR         NR         0           LEAD SMELTERS         0.001         0         NR	CONSENT			0	-	-			0
UMTRA         0.500         0         0         0         NR         NR         NR         0           LEAD SMELTERS         0.001         0         NR         NR         NR         NR         NR         0           US AIRS         0.001         0         NR         NR </td <td></td> <td></td> <td></td> <td></td> <td></td> <td></td> <td></td> <td></td> <td></td>									
LEAD SMELTERS         0.001         0         NR									
US AIRS         0.001         0         NR         NR         NR         NR         NR         0           US MINES         0.250         0         0         NR	_				-	-			
US MINES         0.250         0         0         NR         NR         NR         NR         0           FINDS         0.001         0         NR         NR         NR         NR         NR         NR         NR         0           DOCKET HWC         0.001         0         NR         NR         NR         NR         NR         NR         0           UXO         1.000         0         0         0         0         NR         NR         0           CA BOND EXP. PLAN         1.000         0         0         0         0         NR         NR         0           CA BOND EXP. PLAN         1.000         0         0         0         0         NR         0           COrtese         0.500         0         0         0         0         NR         NR         0           CUPA Listings         0.250         0         0         NR         NR         NR         NR         NR         NR         0           DRYCLEANERS         0.250         0         0         NR         NR<									
FINDS         0.001         0         NR         0           DOCKET HWC         0.001         0         NR         NR         NR         NR         NR         NR         NR         NR         0           UXO         1.000         0         0         0         0         NR         0         0         0         NR         0         0         0         NR         NR         0         0         0         NR         NR         NR         NR         1         0         NR         NR         NR         NR         NR         NR         NR         NR         NR         0         0         NR         NR <td></td> <td></td> <td></td> <td></td> <td></td> <td></td> <td></td> <td></td> <td></td>									
DOCKET HWC         0.001         0         NR         NR         NR         NR         NR         0           UXO         1.000         0         0         0         0         0         NR         0           CA BOND EXP. PLAN         1.000         0         0         0         0         NR         0           Cortese         0.500         0         0         0         NR         NR         NR         1           CUPA Listings         0.250         0         0         NR         NR         NR         NR         0           DRYCLEANERS         0.250         0         0         NR         NR         NR         NR         0           EMI         0.001         0         NR         NR         NR         NR         0           ENF         0.001         0         NR         NR         NR         NR         0           Financial Assurance         0.001         0         NR         NR         NR         NR         0           HAZNET         0.001         0         0         0         1         NR         NR         1									
UXO       1.000       0       0       0       0       NR       0         CA BOND EXP. PLAN       1.000       0       0       0       0       0       NR       0         Cortese       0.500       0       0       1       NR       NR       1         CUPA Listings       0.250       0       0       NR       NR       NR       NR       0         DRYCLEANERS       0.250       0       0       NR       NR       NR       NR       0         EMI       0.001       0       NR       NR       NR       NR       0         ENF       0.001       0       NR       NR       NR       NR       0         Financial Assurance       0.001       0       NR       NR       NR       NR       0         HAZNET       0.001       0       NR       NR       NR       NR       NR       0         HIST CORTESE       0.500       0       0       1       NR       NR       1	_								
CA BOND EXP. PLAN       1.000       0       0       0       0       NR       0         Cortese       0.500       0       0       1       NR       NR       1         CUPA Listings       0.250       0       0       NR       NR       NR       NR       0         DRYCLEANERS       0.250       0       0       NR       NR       NR       NR       0         EMI       0.001       0       NR       NR       NR       NR       NR       0         ENF       0.001       0       NR       NR       NR       NR       0         Financial Assurance       0.001       0       NR       NR       NR       NR       0         HAZNET       0.001       0       NR       NR       NR       NR       0         HIST CORTESE       0.500       0       0       1       NR       NR       1									
Cortese         0.500         0         0         1         NR         NR         1           CUPA Listings         0.250         0         0         NR         NR         NR         NR         0           DRYCLEANERS         0.250         0         0         NR         NR         NR         NR         NR         0           EMI         0.001         0         NR         NR         NR         NR         0           ENF         0.001         0         NR         NR         NR         NR         0           Financial Assurance         0.001         0         NR         NR         NR         NR         0           HAZNET         0.001         0         NR         NR         NR         NR         0           HIST CORTESE         0.500         0         0         1         NR         NR         1	CA ROND EXP. PLAN			-			-		_
CUPA Listings       0.250       0       0       NR       NR       NR       0         DRYCLEANERS       0.250       0       0       NR       NR       NR       NR       0         EMI       0.001       0       NR       NR       NR       NR       NR       0         ENF       0.001       0       NR       NR       NR       NR       NR       0         Financial Assurance       0.001       0       NR       NR       NR       NR       0         HAZNET       0.001       0       NR       NR       NR       NR       0         HIST CORTESE       0.500       0       0       1       NR       NR       1	_								
DRYCLEANERS         0.250         0         0         NR         NR         NR         NR         0           EMI         0.001         0         NR         NR         NR         NR         NR         0           ENF         0.001         0         NR         NR         NR         NR         NR         0           Financial Assurance         0.001         0         NR         NR         NR         NR         0           HAZNET         0.001         0         NR         NR         NR         NR         0           HIST CORTESE         0.500         0         0         1         NR         NR         1									
EMI         0.001         0         NR         NR         NR         NR         0           ENF         0.001         0         NR         NR         NR         NR         0           Financial Assurance         0.001         0         NR         NR         NR         NR         0           HAZNET         0.001         0         NR         NR         NR         NR         0           HIST CORTESE         0.500         0         0         1         NR         NR         1									
ENF         0.001         0         NR         NR         NR         NR         0           Financial Assurance         0.001         0         NR         NR         NR         NR         0           HAZNET         0.001         0         NR         NR         NR         NR         0           HIST CORTESE         0.500         0         0         1         NR         NR         1									
Financial Assurance         0.001         0         NR         NR         NR         NR         0           HAZNET         0.001         0         NR         NR         NR         NR         0           HIST CORTESE         0.500         0         0         1         NR         NR         1									
HAZNET         0.001         0         NR         NR         NR         NR         0           HIST CORTESE         0.500         0         0         1         NR         NR         1									
HIST CORTESE 0.500 0 0 1 NR NR 1									
									0
HWT 0.250 0 0 NR NR NR 0	HWT	0.250		0	0	NR	NR	NR	0

	Search Distance	Target						Total
Database	(Miles)	Property	< 1/8	1/8 - 1/4	1/4 - 1/2	1/2 - 1	> 1	Plotted
MINES	0.001		0	NR	NR	NR	NR	0
MWMP	0.250		Ö	0	NR	NR	NR	Ö
NPDES	0.001		0	NR	NR	NR	NR	0
PEST LIC	0.001		0	NR	NR	NR	NR	0
PROC	0.500		0	0	0	NR	NR	0
Notify 65	1.000		0	0	0	12	NR	12
UIC	0.001		0	NR	NR	NR	NR	0
WASTEWATER PITS	0.500		0	0	0	NR	NR	0
WDS	0.001		0	NR	NR	NR	NR	0
WIP	0.250		0	0	NR	NR	NR	0
FUELS PROGRAM	0.250		0	0	NR	NR	NR	0
ABANDONED MINES	TP		NR	NR	NR	NR	NR	0
ICE	TP		NR	NR	NR	NR	NR	0
ECHO	0.001		0	NR	NR	NR	NR	0
EDR HIGH RISK HISTORICAL RECORDS								
EDR Exclusive Records								
EDR MGP	1.000		0	0	0	0	NR	0
EDR Hist Auto	0.125		1	NR	NR	NR	NR	1
EDR Hist Cleaner	0.125		0	NR	NR	NR	NR	0
EDR RECOVERED GOVERNMENT ARCHIVES								
•								
Exclusive Recovered Govt. Archives								
RGA LF	0.001		0	NR	NR	NR	NR	0
RGA LUST	0.001		0	NR	NR	NR	NR	0
		_			_			
- Totals		0	1	1	6	13	0	21

## NOTES:

TP = Target Property

NR = Not Requested at this Search Distance

Sites may be listed in more than one database

MAP FINDINGS Map ID

Direction Distance

**EDR ID Number** Elevation Site Database(s) **EPA ID Number** 

**EDR Hist Auto** 1015351584 West

2375 LAPIS LN N/A

SANTA ROSA, CA 95404 < 1/8

0.018 mi. 94 ft.

**EDR Historical Auto Stations:** Relative:

A TO Z AUTOMOTIVE Name: Lower

Year: 2005

Actual: Address: 2375 LAPIS LN

187 ft.

**BELLEVUE SCHOOL DISTRICT** RCRA-SQG 1000282264 WNW 2121 MORAGA DR ICIS CAD982007924

1/8-1/4 SANTA ROSA, CA 95404 **FINDS** 0.214 mi. **ECHO** 

1128 ft.

RCRA-SQG: Relative:

Date form received by agency: 09/01/1996 Lower

> Facility name: BELLEVUE SCHOOL DISTRICT

Actual: Facility address: 2121 MORAGA DR

176 ft. SANTA ROSA, CA 95404

EPA ID: CAD982007924

Mailing address: 3223 PRIMROSE AVE

SANTA ROSA, CA 95407

Not reported Contact: Contact address: Not reported

Not reported

Contact country: US

Contact telephone: Not reported Not reported Contact email:

EPA Region: 09

Classification: Small Small Quantity Generator

Description: Handler: generates more than 100 and less than 1000 kg of hazardous

waste during any calendar month and accumulates less than 6000 kg of hazardous waste at any time; or generates 100 kg or less of hazardous waste during any calendar month, and accumulates more than 1000 kg of

hazardous waste at any time

Owner/Operator Summary:

Owner/operator name: NOT REQUIRED Owner/operator address: **NOT REQUIRED** 

NOT REQUIRED, ME 99999

Owner/operator country: Not reported Owner/operator telephone: (415) 555-1212 District Legal status:

Owner/Operator Type: Operator Owner/Op start date: Not reported Owner/Op end date: Not reported

BELLEVUE SCHOOL DIST Owner/operator name:

Owner/operator address: NOT REQUIRED

NOT REQUIRED, ME 99999

Owner/operator country: Not reported Owner/operator telephone: (415) 555-1212

District Legal status: Owner/Operator Type: Owner Owner/Op start date: Not reported Owner/Op end date: Not reported

Direction Distance

Elevation Site Database(s) EPA ID Number

# **BELLEVUE SCHOOL DISTRICT (Continued)**

1000282264

**EDR ID Number** 

Handler Activities Summary:

U.S. importer of hazardous waste: No Mixed waste (haz. and radioactive): No Recycler of hazardous waste: No Transporter of hazardous waste: No Treater, storer or disposer of HW: No Underground injection activity: No On-site burner exemption: No Furnace exemption: No Used oil fuel burner: No Used oil processor: No User oil refiner: Nο Used oil fuel marketer to burner: No Used oil Specification marketer: No Used oil transfer facility: No Used oil transporter: No

**Historical Generators:** 

Date form received by agency: 06/15/1987

Site name: BELLEVUE SCHOOL DISTRICT Classification: Large Quantity Generator

Violation Status: No violations found

ICIS:

Enforcement Action ID: 09-1992-0034 FRS ID: 110002774622

Action Name: GENERAL INDUSTRIAL ENSULATION, INC.

Facility Name: BELLEVUE SCHOOL DISTRICT

Facility Address: 2121 MORAGA DR

SANTA ROSA, CA 95404

Enforcement Action Type: TSCA 16 Action For Penalty

Facility County: SONOMA
Program System Acronym: ICIS

Enforcement Action Forum Desc: Administrative - Formal

EA Type Code: 16

Facility SIC Code: Not reported Federal Facility ID: Not reported 38.421042 Latitude in Decimal Degrees: -122.700044 Longitude in Decimal Degrees: Permit Type Desc: Not reported Program System Acronym: 11609 Facility NAICS Code: Not reported Tribal Land Code: Not reported

Facility Name: BELLEVUE SCHOOL DISTRICT

Address: 2121 MORAGA DR

Tribal Indicator: N Fed Facility: No

NAIC Code: Not reported SIC Code: Not reported

Facility Name: BELLEVUE SCHOOL DISTRICT

Address: 2121 MORAGA DR

Tribal Indicator: N Fed Facility: No

Direction Distance

**EDR ID Number** Elevation Site **EPA ID Number** Database(s)

#### **BELLEVUE SCHOOL DISTRICT (Continued)**

1000282264

NAIC Code: Not reported SIC Code: Not reported

FINDS:

Registry ID: 110002774622

Environmental Interest/Information System

RCRAInfo is a national information system that supports the Resource Conservation and Recovery Act (RCRA) program through the tracking of events and activities related to facilities that generate, transport, and treat, store, or dispose of hazardous waste. RCRAInfo allows RCRA program staff to track the notification, permit, compliance, and corrective action activities required under RCRA.

ICIS (Integrated Compliance Information System) is the Integrated Compliance Information System and provides a database that, when complete, will contain integrated Enforcement and Compliance information across most of EPA's programs. The vision for ICIS is to replace EPA's independent databases that contain Enforcement data with a single repository for that information. Currently, ICIS contains all Federal Administrative and Judicial enforcement actions. This information is maintained in ICIS by EPA in the Regional offices and it Headquarters. A future release of ICIS will replace the Permit Compliance System (PCS) which supports the NPDES and will integrate that information with Federal actions already in the system. ICIS also has the capability to track other activities occurring in the Region that support Compliance and Enforcement programs. These include: Incident Tracking, Compliance Assistance, and Compliance Monitoring.

ECHO:

Envid: 1000282264 Registry ID: 110002774622

DFR URL: http://echo.epa.gov/detailed\_facility\_report?fid=110002774622

SLIC S105051100 **KAWANA SPRINGS PIPELINE** N/A

West **KAWANA SPRINGS** 1/4-1/2 SANTA ROSA, CA 95404

0.387 mi. 2045 ft.

SLIC: Relative: Region: STATE Lower **Facility Status: Completed - Case Closed** 

Actual: 12/01/2004 Status Date: 159 ft. T0609791104 Global Id-

> NORTH COAST RWQCB (REGION 1) Lead Agency:

Lead Agency Case Number: Not reported Latitude: 38.416363 -122.70662 Longitude:

Case Type: Cleanup Program Site

Case Worker:

Local Agency: SANTA ROSA, CITY OF

RB Case Number: 1NSR377 Regional Board File Location: Potential Media Affected: **Under Investigation** 

Direction Distance

**EDR ID Number** Elevation Site Database(s) **EPA ID Number** 

#### **KAWANA SPRINGS PIPELINE (Continued)**

S105051100

N/A

**HIST CORTESE** 

Potential Contaminants of Concern: Gasoline Not reported Site History:

Click here to access the California GeoTracker records for this facility:

SLIC REG 1:

Region:

Facility ID: 1NSR377 Staff Initials: JEF

**CUNNINGHAM DAIRY** S105026514 Cortese ssw **ENF** 

1/4-1/2 0.413 mi. 2182 ft.

**3018 PETALUMA HILL** SANTA ROSA, CA 95406

CORTESE: Relative: Lower

Actual: 171 ft.

CORTESE Region: Envirostor Id: Not reported Site/Facility Type: Not reported Cleanup Status: Not reported Status Date: Not reported Not reported Site Code: Latitude: Not reported Longitude: Not reported Owner: Not reported Enf Type: Not reported Swat R: Not reported CORTESE Flag: Order No: Not reported

Waste Discharge System No: Not reported Effective Date: 04/10/1989

Region 2:

WID Id: 1B89015DSON Solid Waste Id No: Not reported Waste Management Uit Name: Not reported

ENF:

Region:

Facility Id: 216361

Agency Name: Cunningham Dairy Place Type: Growing Place Subtype: Animal Feeding Facility Type: Agricultural

Agency Type: **Privately-Owned Business** 

# Of Agencies:

Place Latitude: 38.411660 -122.703760 Place Longitude: SIC Code 1: 241 SIC Desc 1: Dairy Farms

SIC Code 2: Not reported SIC Desc 2: Not reported SIC Code 3: Not reported SIC Desc 3: Not reported NAICS Code 1: 11212

NAICS Desc 1: Dairy Cattle and Milk Production

NAICS Code 2: Not reported

Direction Distance

Elevation Site Database(s) EPA ID Number

**ANIMALWASTE** 

**ANIMALWASTE** 

## **CUNNINGHAM DAIRY (Continued)**

Program Category1:

Program Category2:

S105026514

**EDR ID Number** 

NAICS Desc 2: Not reported NAICS Code 3: Not reported NAICS Desc 3: Not reported # Of Places: 1

Source Of Facility: Reg Meas Design Flow: Not reported Threat To Water Quality: Not reported Complexity: Not reported Pretreatment: Not reported Facility Waste Type: Not reported Facility Waste Type 2: Not reported Facility Waste Type 3: Not reported Facility Waste Type 4: Not reported Program: **ANIWSTCOWS** 

# Of Programs:

WDID: 1B89015DSON Reg Measure Id: 156247

Reg Measure Type: Unregulated

Region: 1

Order #: Not reported Npdes# CA#: Not reported Major-Minor: Not reported Not reported Npdes Type: Reclamation: Not reported Dredge Fill Fee: Not reported 301H: Not reported Application Fee Amt Received: Not reported Status: Historical Status Date: 06/20/2014 Effective Date: 04/10/1989 Expiration/Review Date: Not reported **Termination Date:** 06/14/2012 Not reported WDR Review - Amend: WDR Review - Revise/Renew: Not reported Not reported WDR Review - Rescind: WDR Review - No Action Required: Not reported WDR Review - Pending: Not reported Not reported WDR Review - Planned:

Status Enrollee: N Individual/General: I

Fee Code:

Direction/Voice:

Enforcement Id(EID):

Region:

1

20,055

Order / Resolution Number: 89-056

Enforcement Action Type: Clean-up and Abatement Order

Effective Date: 04/10/1989
Adoption/Issuance Date: Not reported
Achieve Date: Not reported
Termination Date: Not reported
ACL Issuance Date: Not reported
EPL Issuance Date: Not reported
Status: Active

Title: Enforcement - 1B89015CNSO (1B89015DSON) Cunningham Dairy
Description: WASTES FROM ANIMAL CONFINEMENT FAC, 22 MANURE & IURINE

Distance
Elevation Site

on Site Database(s) EPA ID Number

#### **CUNNINGHAM DAIRY (Continued)**

S105026514

**EDR ID Number** 

DISCHARGING ON PROPERTY.

Program: ANIWSTCOWS
Latest Milestone Completion Date: Not reported

# Of Programs1: 1
Total Assessment Amount: 0
Initial Assessed Amount: 0
Liability \$ Amount: 0
Project \$ Amount: 0
Liability \$ Paid: 0
Project \$ Completed: 0
Total \$ Paid/Completed Amount: 0

Region: 1 Facility Id: 216361

Agency Name: Cunningham Dairy

Place Type: Growing
Place Subtype: Animal Feeding
Facility Type: Agricultural

Agency Type: Privately-Owned Business

# Of Agencies: 1

38.411660 Place Latitude: Place Longitude: -122.703760 SIC Code 1: 241 SIC Desc 1: **Dairy Farms** SIC Code 2: Not reported SIC Desc 2: Not reported SIC Code 3: Not reported SIC Desc 3: Not reported NAICS Code 1: 11212

NAICS Desc 1: Dairy Cattle and Milk Production

NAICS Code 2: Not reported NAICS Desc 2: Not reported NAICS Code 3: Not reported NAICS Desc 3: Not reported NAICS Desc 3: Not reported

# Of Places:

Source Of Facility: Reg Meas Not reported Design Flow: Threat To Water Quality: Not reported Not reported Complexity: Pretreatment: Not reported Facility Waste Type: Not reported Facility Waste Type 2: Not reported Facility Waste Type 3: Not reported Not reported Facility Waste Type 4: Program: **ANIWSTCOWS** 

Program: ANIWSTCOWS
Program Category1: ANIMALWASTE
Program Category2: ANIMALWASTE

# Of Programs:

WDID: 1B89015DSON
Reg Measure Id: 384484
Reg Measure Type: Enrollee

Region: 1
Order #: R1-2012-0003
Npdes# CA#: Not reported
Major-Minor: Not reported
Npdes Type: Not reported
Reclamation: Not reported

Direction Distance

**EDR ID Number** Elevation Site Database(s) **EPA ID Number** 

## **CUNNINGHAM DAIRY (Continued)**

S105026514

Dredge Fill Fee: Not reported 301H: Not reported Application Fee Amt Received: Not reported Status: Active Status Date: 06/18/2012 Effective Date: 06/14/2012 Expiration/Review Date: 06/14/2027 Termination Date: Not reported WDR Review - Amend: Not reported WDR Review - Revise/Renew: Not reported Not reported WDR Review - Rescind: Not reported WDR Review - No Action Required: Not reported WDR Review - Pending: WDR Review - Planned: Not reported

Status Enrollee: Individual/General:

Fee Code: 10 - Confined animal feeding facility

Direction/Voice: Passive Enforcement Id(EID): 406121 Region:

Order / Resolution Number: Not reported

Staff Enforcement Letter Enforcement Action Type:

Effective Date: 03/01/2016 Adoption/Issuance Date: 03/01/2016 Achieve Date: Not reported Termination Date: Not reported ACL Issuance Date: Not reported **EPL Issuance Date:** Not reported Status: Active

SEL 03/01/2016 for Cunningham Dairy Title:

Description: Not reported Program: **ANIWSTCOWS** Latest Milestone Completion Date: 4/1/2016

# Of Programs1: Total Assessment Amount: 0 Initial Assessed Amount: 0 Liability \$ Amount: 0 Project \$ Amount: 0 Liability \$ Paid: 0 Project \$ Completed: 0 Total \$ Paid/Completed Amount: 0

#### HIST CORTESE:

CORTESE Region: Facility County Code: 49 Reg By: WBC&D 1B89015CNSO Reg Id:

Direction Distance

Elevation Site Database(s) EPA ID Number

A5 DAVIDSON, WILLIAM SLIC S106487415
WSW 800 YOLANDA AVENUE N/A

1/4-1/2 SANTA ROSA, CA 95404

0.432 mi.

2280 ft. Site 1 of 2 in cluster A

Relative: SLIC:

Lower Region: STATE

Facility Status: Completed - Case Closed

 Actual:
 Status Date:
 11/04/2005

 155 ft.
 Global Id:
 SL0609752583

Lead Agency: NORTH COAST RWQCB (REGION 1)

Lead Agency Case Number:Not reportedLatitude:38.412732Longitude:-122.705712

Case Type: Cleanup Program Site

Case Worker: ZZZ
Local Agency: Not reported
RB Case Number: 1NSR400
File Location: Regional Board

Potential Media Affected: Other Groundwater (uses other than drinking water), Under

Investigation

Potential Contaminants of Concern: \* Solvents Site History: Not reported

Click here to access the California GeoTracker records for this facility:

\_\_\_\_\_

A6 BURT STREET DEVELOPMENT
WSW YOLANDA & PETALUMA ROADS

1/4-1/2 SANTA ROSA, CA 95404

0.462 mi.

2440 ft. Site 2 of 2 in cluster A

Relative: ENVIROSTOR:

 Lower
 Facility ID:
 49010001

 Status:
 No Further Action

 Actual:
 Status Date:
 09/10/1997

153 ft. Site Code: 200821 Site Type: Voluntary Cleanup

Site Type Detailed: Voluntary Cleanup

Voluntary Cleanup

Acres: 34
NPL: NO
Regulatory Agencies: SMBRP
Lead Agency: SMBRP
Program Manager: Not reported
Supervisor: Mark Piros
Division Branch: Cleanup Berkeley

Assembly: 04 Senate: 02

Special Program: Voluntary Cleanup Program

Restricted Use: NO

Site Mgmt Req: NONE SPECIFIED Funding: Responsible Party Latitude: 38.40833

Longitude: -122.7083
APN: NONE SPECIFIED

Past Use: NONE

Potential COC: NONE SPECIFIED No Contaminants found

Confirmed COC: No Contaminants found

Potential Description: NMA

**ENVIROSTOR** 

**VCP** 

S102860966

N/A

**EDR ID Number** 

Direction Distance

Elevation Site Database(s) EPA ID Number

## **BURT STREET DEVELOPMENT (Continued)**

S102860966

**EDR ID Number** 

Alias Name: 110033617236
Alias Type: EPA (FRS #)
Alias Name: 200821

Alias Type: Project Code (Site Code)

Alias Name: 49010001

Alias Type: Envirostor ID Number

Completed Info:

Completed Area Name: PROJECT WIDE Completed Sub Area Name: Not reported

Completed Document Type: Voluntary Cleanup Agreement

Completed Date: 05/27/1997 Comments: Signed VCA.

Completed Area Name: PROJECT WIDE Completed Sub Area Name: Not reported

Completed Document Type: \*Voluntary Cleanup Agreement Completion

Completed Date: 09/10/1997 Comments: Not reported

Completed Area Name: PROJECT WIDE Completed Sub Area Name: Not reported

Completed Document Type: Preliminary Endangerment Assessment Report

Completed Date: 09/10/1997

Comments: Completed VCA. Completed PEA which recommended no further action for

DTSC.

Future Area Name: Not reported Future Sub Area Name: Not reported Future Document Type: Not reported Not reported Future Due Date: Schedule Area Name: Not reported Schedule Sub Area Name: Not reported Schedule Document Type: Not reported Schedule Due Date: Not reported Not reported Schedule Revised Date:

VCP:

Facility ID: 49010001

Site Type: Voluntary Cleanup
Site Type Detail: Voluntary Cleanup
Site Mgmt. Req.: NONE SPECIFIED

Acres: 34
National Priorities List: NO
Cleanup Oversight Agencies: SMBRP
Lead Agency: SMBRP

Lead Agency Description: DTSC - Site Cleanup Program

Project Manager: Not reported
Supervisor: Mark Piros
Division Branch: Cleanup Berkeley

 Site Code:
 200821

 Assembly:
 04

 Senate:
 02

Special Programs Code: Voluntary Cleanup Program

Status: No Further Action Status Date: 09/10/1997

Restricted Use: NO

Direction Distance

Elevation Site Database(s) **EPA ID Number** 

**BURT STREET DEVELOPMENT (Continued)** 

S102860966

**EDR ID Number** 

Funding: Responsible Party 38.40833 / -122.7083 Lat/Long: NONE SPECIFIED APN:

Past Use: NONE

Potential COC: NONE SPECIFIED, 31000

Confirmed COC: 31000 Potential Description: NMA

Alias Name: 110033617236 EPA (FRS #) Alias Type: Alias Name: 200821

Alias Type: Project Code (Site Code)

49010001 Alias Name:

**Envirostor ID Number** Alias Type:

Completed Info:

Completed Area Name: PROJECT WIDE Completed Sub Area Name: Not reported

Completed Document Type: Voluntary Cleanup Agreement

Completed Date: 05/27/1997 Comments: Signed VCA.

PROJECT WIDE Completed Area Name: Not reported Completed Sub Area Name:

Completed Document Type: \*Voluntary Cleanup Agreement Completion

Completed Date: 09/10/1997 Comments: Not reported

PROJECT WIDE Completed Area Name: Completed Sub Area Name: Not reported

Completed Document Type: Preliminary Endangerment Assessment Report

Completed Date: 09/10/1997

Comments: Completed VCA. Completed PEA which recommended no further action for

DTSC.

Future Area Name: Not reported Not reported Future Sub Area Name: Future Document Type: Not reported Future Due Date: Not reported Schedule Area Name: Not reported Not reported Schedule Sub Area Name: Schedule Document Type: Not reported Schedule Due Date: Not reported Schedule Revised Date: Not reported

**ACQUISTAPACE, THERESA** LUST S100236345

wsw **HIST CORTESE 459 YOLANDA AVENUE** N/A 1/2-1 SANTA ROSA, CA 95404 **NPDES** 0.549 mi. Notify 65

2901 ft.

7

LUST REG 1: Relative: Lower

Region:

Facility ID: 1TSR052 Actual: Staff Initials: **JEF** 

149 ft.

HIST CORTESE:

CORTESE Region: Facility County Code: 49

Direction Distance Elevation

Site Database(s) **EPA ID Number** 

CAS000001

Active

## **ACQUISTAPACE, THERESA (Continued)**

S100236345

**EDR ID Number** 

Reg By: **LTNKA** Reg Id: 1TSR052

NPDES: Npdes Number:

> Facility Status: Agency Id: 0 Region: Regulatory Measure Id: 462602 97-03-DWQ Order No: Regulatory Measure Type: Enrollee Place Id: Not reported WDID: 1 491026190 Program Type: Industrial Adoption Date Of Regulatory Measure: Not reported Effective Date Of Regulatory Measure: 10/08/2015 **Expiration Date Of Regulatory Measure:** Not reported Termination Date Of Regulatory Measure: Not reported Discharge Name: Flyers Energy

Discharge Address: 2360 Lindbergh Street

Discharge City: Auburn Discharge State: California Discharge Zip: 95602 RECEIVED DATE: Not reported PROCESSED DATE: Not reported STATUS CODE NAME: Not reported STATUS DATE: Not reported PLACE SIZE: Not reported PLACE SIZE UNIT: Not reported FACILITY CONTACT NAME: Not reported **FACILITY CONTACT TITLE:** Not reported **FACILITY CONTACT PHONE:** Not reported FACILITY CONTACT PHONE EXT: Not reported Not reported **FACILITY CONTACT EMAIL: OPERATOR NAME:** Not reported **OPERATOR ADDRESS:** Not reported OPERATOR CITY: Not reported **OPERATOR STATE:** Not reported **OPERATOR ZIP:** Not reported **OPERATOR CONTACT NAME:** Not reported **OPERATOR CONTACT TITLE:** Not reported **OPERATOR CONTACT PHONE:** Not reported OPERATOR CONTACT PHONE EXT: Not reported **OPERATOR CONTACT EMAIL:** Not reported **OPERATOR TYPE:** Not reported **DEVELOPER NAME:** Not reported **DEVELOPER ADDRESS:** Not reported

**DEVELOPER CITY:** Not reported **DEVELOPER STATE:** Not reported **DEVELOPER ZIP:** Not reported **DEVELOPER CONTACT NAME:** Not reported **DEVELOPER CONTACT TITLE:** Not reported CONSTYPE LINEAR UTILITY IND: Not reported **EMERGENCY PHONE NO:** Not reported EMERGENCY PHONE EXT: Not reported CONSTYPE ABOVE GROUND IND: Not reported CONSTYPE BELOW GROUND IND: Not reported

MAP FINDINGS Map ID Direction

Distance

**EDR ID Number** Elevation Site Database(s) **EPA ID Number** 

## ACQUISTAPACE, THERESA (Continued)

S100236345

CONSTYPE CABLE LINE IND: Not reported CONSTYPE COMM LINE IND: Not reported CONSTYPE COMMERTIAL IND: Not reported CONSTYPE ELECTRICAL LINE IND: Not reported CONSTYPE GAS LINE IND: Not reported Not reported CONSTYPE INDUSTRIAL IND: Not reported CONSTYPE OTHER DESRIPTION: Not reported CONSTYPE OTHER IND: CONSTYPE RECONS IND: Not reported CONSTYPE RESIDENTIAL IND: Not reported CONSTYPE TRANSPORT IND: Not reported CONSTYPE UTILITY DESCRIPTION: Not reported CONSTYPE UTILITY IND: Not reported CONSTYPE WATER SEWER IND: Not reported DIR DISCHARGE USWATER IND: Not reported RECEIVING WATER NAME: Not reported Not reported CERTIFIER NAME: **CERTIFIER TITLE:** Not reported **CERTIFICATION DATE:** Not reported PRIMARY SIC: Not reported SECONDARY SIC: Not reported **TERTIARY SIC:** Not reported

NOTIFY 65:

Date Reported: Not reported Staff Initials: Not reported Board File Number: Not reported Facility Type: Not reported Discharge Date: Not reported Not reported Issue Date: Incident Description: Not reported

**REDWOOD OIL BULK PLANT** LUST S100236344 wsw **455 YOLANDA AVENUE** Cortese N/A

1/2-1 SANTA ROSA, CA 95404 0.563 mi.

**ENF HIST CORTESE NPDES** Notify 65

**EMI** 

Relative: Lower

2974 ft.

LUST:

Actual: Region: STATE 151 ft. Global Id: T0609700708 38.4135846681225 Latitude: Longitude: -122.710268497467

Case Type: LUST Cleanup Site Status: Open - Remediation Status Date: 06/11/2009

Lead Agency: NORTH COAST RWQCB (REGION 1)

Case Worker:

SANTA ROSA, CITY OF Local Agency:

RB Case Number: 1TSR261 LOC Case Number: Not reported Regional Board File Location:

Potential Media Affect: Well used for drinking water supply

Potential Contaminants of Concern: Gasoline Not reported Site History:

Distance Elevation

ation Site Database(s) EPA ID Number

# REDWOOD OIL BULK PLANT (Continued)

S100236344

**EDR ID Number** 

Click here to access the California GeoTracker records for this facility:

Contact:

Global Id: T0609700708

Contact Type: Regional Board Caseworker

Contact Name: JO BENTZ

Organization Name: NORTH COAST RWQCB (REGION 1)
Address: 5550 SKYLANE BOULEVARD, SUITE A

City: SANTA ROSA

Email: jbentz@waterboards.ca.gov

Phone Number: 7075762220

Global Id: T0609700708

Contact Type: Local Agency Caseworker

Contact Name: LOCAL PERMIT WORKER SANTA ROSA

Organization Name: SANTA ROSA, CITY OF

 Address:
 625 5th Street

 City:
 SANTA ROSA

 Email:
 Not reported

 Phone Number:
 7075433500

Status History:

Global Id: T0609700708

Status: Open - Case Begin Date

Status Date: 03/31/1988

 Global Id:
 T0609700708

 Status:
 Open - Remediation

 Status Date:
 08/28/1998

Global Id: T0609700708

Status: Open - Remediation

Status Date: 11/12/2003

Global Id: T0609700708
Status: Open - Remediation

Status Date: 03/09/2004

Global Id: T0609700708
Status: Open - Remediation

Status Date: 10/06/2004

Global Id: T0609700708
Status: Open - Remediation

Status Date: 04/22/2005

Global Id: T0609700708
Status: Open - Remediation

Status Date: 06/11/2009

Global Id: T0609700708

Status: Open - Site Assessment

Status Date: 03/31/1988

Global Id: T0609700708

Status: Open - Site Assessment

Direction Distance

**EDR ID Number** Elevation Site Database(s) **EPA ID Number** 

## **REDWOOD OIL BULK PLANT (Continued)**

S100236344

Status Date: 02/15/1989

Global Id: T0609700708

Status: Open - Site Assessment

Status Date: 03/27/1989

Global Id: T0609700708

Open - Site Assessment Status:

Status Date: 01/16/1996

Regulatory Activities:

T0609700708 Global Id: Action Type: **ENFORCEMENT** Date: 01/27/2005 Action: Staff Letter

Global Id: T0609700708 Action Type: **ENFORCEMENT** Date: 04/12/2005 Action: Staff Letter

T0609700708 Global Id: Action Type: **ENFORCEMENT** Date: 11/30/2009

Amendment to Order Action:

Global Id: T0609700708 Action Type: REMEDIATION Date: 06/01/2001

Pump & Treat (P&T) Groundwater Action:

Global Id: T0609700708 **ENFORCEMENT** Action Type: Date: 07/08/2016

Action: **Email Correspondence** 

Global Id: T0609700708 Action Type: **RESPONSE** 04/22/2005 Date:

Remedial Progress Report Action:

Global Id: T0609700708 Action Type: **RESPONSE** Date: 03/17/2005

Action: Monitoring Report - Quarterly

T0609700708 Global Id: **RESPONSE** Action Type: 04/21/2005 Date:

Other Report / Document Action:

T0609700708 Global Id: **RESPONSE** Action Type: 07/07/2005 Date:

Action: Monitoring Report - Quarterly

Global Id: T0609700708

Direction Distance

**EDR ID Number** Elevation Site Database(s) **EPA ID Number** 

## **REDWOOD OIL BULK PLANT (Continued)**

S100236344

Action Type: RESPONSE Date: 10/06/2004

Action: Corrective Action Plan / Remedial Action Plan

Global Id: T0609700708 Action Type: REMEDIATION Date: 07/01/2001

Action: In Situ Physical/Chemical Treatment (other than SVE)

Global Id: T0609700708 Action Type: REMEDIATION Date: 09/18/2001

Action: Soil Vapor Extraction (SVE)

T0609700708 Global Id: Action Type: **RESPONSE** Date: 02/08/2010

Action: CAP/RAP - Final Remediation / Design Plan

T0609700708 Global Id: Action Type: Other Date: 03/31/1988 Action: Leak Discovery

T0609700708 Global Id: Action Type: **ENFORCEMENT** Date: 10/17/2001

Action: Administrative Civil Liabilities Complaint

T0609700708 Global Id: **ENFORCEMENT** Action Type: Date: 01/01/2000

Action: Clean-up and Abatement Order

T0609700708 Global Id: **ENFORCEMENT** Action Type: Date: 05/05/2000

Action: \* Historical Enforcement

T0609700708 Global Id: Action Type: **ENFORCEMENT** Date: 07/15/2005 Action: \* No Action

Global Id: T0609700708 REMEDIATION Action Type: Date: 12/01/1999 Action: Excavation

T0609700708 Global Id: Action Type: **RESPONSE** Date: 10/28/2008

Action: Clean Up Fund - 5-Year Review Summary

T0609700708 Global Id: Action Type: Other Date: 03/31/1988

Direction Distance Elevation

on Site Database(s) EPA ID Number

## REDWOOD OIL BULK PLANT (Continued)

S100236344

**EDR ID Number** 

Action: Leak Reported

 Global Id:
 T0609700708

 Action Type:
 ENFORCEMENT

 Date:
 02/28/2012

 Action:
 Staff Letter

 Global Id:
 T0609700708

 Action Type:
 ENFORCEMENT

 Date:
 11/10/2014

Action: Technical Correspondence / Assistance / Other

 Global Id:
 T0609700708

 Action Type:
 Other

 Date:
 03/31/1988

 Action:
 Leak Stopped

 Global Id:
 T0609700708

 Action Type:
 RESPONSE

 Date:
 02/18/2015

 Action:
 Correspondence

 Global Id:
 T0609700708

 Action Type:
 ENFORCEMENT

 Date:
 05/11/2005

 Action:
 Staff Letter

 Global Id:
 T0609700708

 Action Type:
 RESPONSE

 Date:
 03/25/2008

Action: Interim Remedial Action Plan

 Global Id:
 T0609700708

 Action Type:
 ENFORCEMENT

 Date:
 03/21/2008

 Action:
 Staff Letter

 Global Id:
 T0609700708

 Action Type:
 ENFORCEMENT

 Date:
 08/26/2003

 Action:
 Staff Letter

 Global Id:
 T0609700708

 Action Type:
 ENFORCEMENT

 Date:
 07/31/2009

 Action:
 Staff Letter

 Global Id:
 T0609700708

 Action Type:
 ENFORCEMENT

 Date:
 05/27/2008

 Action:
 Staff Letter

 Global Id:
 T0609700708

 Action Type:
 ENFORCEMENT

 Date:
 05/27/2008

 Action:
 Staff Letter

Direction Distance

Elevation Site Database(s) EPA ID Number

# REDWOOD OIL BULK PLANT (Continued)

S100236344

**EDR ID Number** 

 Global Id:
 T0609700708

 Action Type:
 ENFORCEMENT

 Date:
 04/25/2013

 Action:
 Verbal Enforcement

 Global Id:
 T0609700708

 Action Type:
 RESPONSE

 Date:
 11/10/2008

Action: Well Installation Report

 Global Id:
 T0609700708

 Action Type:
 ENFORCEMENT

 Date:
 08/05/2008

 Action:
 Staff Letter

 Global Id:
 T0609700708

 Action Type:
 ENFORCEMENT

 Date:
 05/21/2009

Action: Technical Correspondence / Assistance / Other

Global Id: T0609700708
Action Type: ENFORCEMENT
Date: 10/12/2011

Action: Clean-up and Abatement Order

Global Id: T0609700708
Action Type: ENFORCEMENT
Date: 06/29/2001

Action: Administrative Civil Liabilities Complaint

 Global Id:
 T0609700708

 Action Type:
 RESPONSE

 Date:
 12/08/2008

Action: Pilot Study/ Treatability Report

 Global Id:
 T0609700708

 Action Type:
 RESPONSE

 Date:
 11/10/2008

Action: Monitoring Report - Semi-Annually

 Global Id:
 T0609700708

 Action Type:
 RESPONSE

 Date:
 03/14/2005

Action: Other Report / Document

 Global Id:
 T0609700708

 Action Type:
 RESPONSE

 Date:
 11/10/2003

Action: Corrective Action Plan / Remedial Action Plan

 Global Id:
 T0609700708

 Action Type:
 RESPONSE

 Date:
 05/19/2005

 Action:
 Other Workplan

Direction
Distance
Elevation

Site EDR ID Number

Patabase(s) EPA ID Number

EDR ID Number

## REDWOOD OIL BULK PLANT (Continued)

S100236344

CORTESE: CORTESE Region: Envirostor Id: Not reported Site/Facility Type: Not reported Cleanup Status: Not reported Not reported Status Date: Not reported Site Code: Latitude: Not reported Longitude: Not reported Owner: Not reported Enf Type: Not reported Swat R: Not reported CORTESE Flag: Order No: Not reported Not reported Waste Discharge System No: Effective Date: Not reported Region 2: Not reported WID Id: Not reported Solid Waste Id No: Not reported Waste Management Uit Name: Not reported

EMI:

Year: 1987
County Code: 49
Air Basin: SF
Facility ID: 869
Air District Name: BA
SIC Code: 5171

Air District Name:

Community Health Air Pollution Info System:

Consolidated Emission Reporting Rule:

BAY AREA AQMD

Not reported

Not reported

Total Organic Hydrocarbon Gases Tons/Yr: 7
Reactive Organic Gases Tons/Yr: 7
Carbon Monoxide Emissions Tons/Yr: 0
NOX - Oxides of Nitrogen Tons/Yr: 0
SOX - Oxides of Sulphur Tons/Yr: 0
Particulate Matter Tons/Yr: 0
Part. Matter 10 Micrometers and Smllr Tons/Yr:0

 Year:
 1990

 County Code:
 49

 Air Basin:
 SF

 Facility ID:
 869

 Air District Name:
 BA

 SIC Code:
 5171

Air District Name:

Community Health Air Pollution Info System:

Consolidated Emission Reporting Rule:

BAY AREA AQMD

Not reported

Not reported

Total Organic Hydrocarbon Gases Tons/Yr:

Reactive Organic Gases Tons/Yr:

Carbon Monoxide Emissions Tons/Yr:

0

NOX - Oxides of Nitrogen Tons/Yr:

0

SOX - Oxides of Sulphur Tons/Yr:

0

Particulate Matter Tons/Yr:

0

Part. Matter 10 Micrometers and Smllr Tons/Yr:0

Direction Distance Elevation

nce EDR ID Number tition Site Database(s) EPA ID Number

#### **REDWOOD OIL BULK PLANT (Continued)**

S100236344

 Year:
 1995

 County Code:
 49

 Air Basin:
 SF

 Facility ID:
 869

 Air District Name:
 BA

 SIC Code:
 5171

Air District Name:

Community Health Air Pollution Info System:

Consolidated Emission Reporting Rule:

BAY AREA AQMD

Not reported

Not reported

Total Organic Hydrocarbon Gases Tons/Yr: 16
Reactive Organic Gases Tons/Yr: 14
Carbon Monoxide Emissions Tons/Yr: 0
NOX - Oxides of Nitrogen Tons/Yr: 0
SOX - Oxides of Sulphur Tons/Yr: 0
Particulate Matter Tons/Yr: 0
Part. Matter 10 Micrometers and Smllr Tons/Yr:0

 Year:
 1996

 County Code:
 49

 Air Basin:
 SF

 Facility ID:
 869

 Air District Name:
 BA

 SIC Code:
 5171

Air District Name:

Community Health Air Pollution Info System:

Consolidated Emission Reporting Rule:

BAY AREA AQMD

Not reported

Not reported

Total Organic Hydrocarbon Gases Tons/Yr: 4
Reactive Organic Gases Tons/Yr: 4
Carbon Monoxide Emissions Tons/Yr: 0
NOX - Oxides of Nitrogen Tons/Yr: 0
SOX - Oxides of Sulphur Tons/Yr: 0
Particulate Matter Tons/Yr: 0
Part. Matter 10 Micrometers and Smllr Tons/Yr:0

 Year:
 1997

 County Code:
 49

 Air Basin:
 SF

 Facility ID:
 869

 Air District Name:
 BA

 SIC Code:
 5171

Air District Name:

Community Health Air Pollution Info System:

Consolidated Emission Reporting Rule:

BAY AREA AQMD

Not reported

Not reported

Total Organic Hydrocarbon Gases Tons/Yr: 5
Reactive Organic Gases Tons/Yr: 4
Carbon Monoxide Emissions Tons/Yr: 0
NOX - Oxides of Nitrogen Tons/Yr: 0
SOX - Oxides of Sulphur Tons/Yr: 0
Particulate Matter Tons/Yr: 0
Part. Matter 10 Micrometers and Smllr Tons/Yr:0

 Year:
 1998

 County Code:
 49

 Air Basin:
 SF

 Facility ID:
 869

 Air District Name:
 BA

 SIC Code:
 5171

Direction Distance Elevation

Site Database(s) EPA ID Number

## **REDWOOD OIL BULK PLANT (Continued)**

S100236344

**EDR ID Number** 

Air District Name: BAY AREA AQMD
Community Health Air Pollution Info System: Not reported
Consolidated Emission Reporting Rule: Not reported
Total Organic Hydrocarbon Gases Tons/Yr: 18

Reactive Organic Gases Tons/Yr: 16
Carbon Monoxide Emissions Tons/Yr: 0
NOX - Oxides of Nitrogen Tons/Yr: 0
SOX - Oxides of Sulphur Tons/Yr: 0
Particulate Matter Tons/Yr: 0
Part. Matter 10 Micrometers and Smllr Tons/Yr:0

 Year:
 1999

 County Code:
 49

 Air Basin:
 SF

 Facility ID:
 869

 Air District Name:
 BA

 SIC Code:
 5171

Air District Name:

Community Health Air Pollution Info System:

Consolidated Emission Reporting Rule:

BAY AREA AQMD

Not reported

Not reported

Total Organic Hydrocarbon Gases Tons/Yr: 18
Reactive Organic Gases Tons/Yr: 18
Carbon Monoxide Emissions Tons/Yr: 0
NOX - Oxides of Nitrogen Tons/Yr: 0
SOX - Oxides of Sulphur Tons/Yr: 0
Particulate Matter Tons/Yr: 0
Part. Matter 10 Micrometers and Smllr Tons/Yr:0

 Year:
 2000

 County Code:
 49

 Air Basin:
 SF

 Facility ID:
 869

 Air District Name:
 BA

 SIC Code:
 5171

Air District Name: BAY AREA AQMD
Community Health Air Pollution Info System: Not reported
Consolidated Emission Reporting Rule: Not reported

Total Organic Hydrocarbon Gases Tons/Yr: 18
Reactive Organic Gases Tons/Yr: 18
Carbon Monoxide Emissions Tons/Yr: 0
NOX - Oxides of Nitrogen Tons/Yr: 0
SOX - Oxides of Sulphur Tons/Yr: 0
Particulate Matter Tons/Yr: 0
Part. Matter 10 Micrometers and Smllr Tons/Yr:0

 Year:
 2001

 County Code:
 49

 Air Basin:
 SF

 Facility ID:
 869

 Air District Name:
 BA

 SIC Code:
 5171

Air District Name:

Community Health Air Pollution Info System:

Consolidated Emission Reporting Rule:

BAY AREA AQMD

Not reported

Not reported

Total Organic Hydrocarbon Gases Tons/Yr: 2
Reactive Organic Gases Tons/Yr: 2
Carbon Monoxide Emissions Tons/Yr: 0

Direction Distance Elevation

nce EDR ID Number tition Site Database(s) EPA ID Number

#### **REDWOOD OIL BULK PLANT (Continued)**

S100236344

NOX - Oxides of Nitrogen Tons/Yr: 0
SOX - Oxides of Sulphur Tons/Yr: 0
Particulate Matter Tons/Yr: 0
Part. Matter 10 Micrometers and Smllr Tons/Yr:0

 Year:
 2001

 County Code:
 49

 Air Basin:
 SF

 Facility ID:
 13043

 Air District Name:
 BA

 SIC Code:
 4953

Air District Name:

Community Health Air Pollution Info System:

Consolidated Emission Reporting Rule:

BAY AREA AQMD

Not reported

Not reported

Total Organic Hydrocarbon Gases Tons/Yr: 1
Reactive Organic Gases Tons/Yr: 0
Carbon Monoxide Emissions Tons/Yr: 0
NOX - Oxides of Nitrogen Tons/Yr: 0
SOX - Oxides of Sulphur Tons/Yr: 0
Particulate Matter Tons/Yr: 0
Part. Matter 10 Micrometers and Smllr Tons/Yr:0

 Year:
 2002

 County Code:
 49

 Air Basin:
 SF

 Facility ID:
 869

 Air District Name:
 BA

 SIC Code:
 5171

Air District Name: BAY AREA AQMD
Community Health Air Pollution Info System: Not reported
Consolidated Emission Reporting Rule: Not reported

Total Organic Hydrocarbon Gases Tons/Yr: 2
Reactive Organic Gases Tons/Yr: 2
Carbon Monoxide Emissions Tons/Yr: 0
NOX - Oxides of Nitrogen Tons/Yr: 0
SOX - Oxides of Sulphur Tons/Yr: 0
Particulate Matter Tons/Yr: 0
Part. Matter 10 Micrometers and Smllr Tons/Yr:0

 Year:
 2002

 County Code:
 49

 Air Basin:
 SF

 Facility ID:
 13043

 Air District Name:
 BA

 SIC Code:
 5171

Air District Name:

Community Health Air Pollution Info System:

Consolidated Emission Reporting Rule:

Not reported

Not reported

Total Organic Hydrocarbon Gases Tons/Yr:

1

Total Organic Hydrocarbon Gases Tons/Yr: 1
Reactive Organic Gases Tons/Yr: 0
Carbon Monoxide Emissions Tons/Yr: 0
NOX - Oxides of Nitrogen Tons/Yr: 0
SOX - Oxides of Sulphur Tons/Yr: 0
Particulate Matter Tons/Yr: 0
Part. Matter 10 Micrometers and Smllr Tons/Yr:0

Year: 2003

Direction Distance Elevation

Site Database(s) EPA ID Number

## REDWOOD OIL BULK PLANT (Continued)

S100236344

**EDR ID Number** 

 County Code:
 49

 Air Basin:
 SF

 Facility ID:
 869

 Air District Name:
 BA

 SIC Code:
 5171

Air District Name:

Community Health Air Pollution Info System:

Consolidated Emission Reporting Rule:

BAY AREA AQMD

Not reported

Not reported

Total Organic Hydrocarbon Gases Tons/Yr: 2
Reactive Organic Gases Tons/Yr: 2
Carbon Monoxide Emissions Tons/Yr: 0
NOX - Oxides of Nitrogen Tons/Yr: 0
SOX - Oxides of Sulphur Tons/Yr: 0
Particulate Matter Tons/Yr: 0
Part. Matter 10 Micrometers and Smllr Tons/Yr:0

 Year:
 2003

 County Code:
 49

 Air Basin:
 SF

 Facility ID:
 13043

 Air District Name:
 BA

 SIC Code:
 5171

Air District Name: BAY AREA AQMD
Community Health Air Pollution Info System: Not reported
Consolidated Emission Reporting Rule: Not reported

Total Organic Hydrocarbon Gases Tons/Yr: 1
Reactive Organic Gases Tons/Yr: 1
Carbon Monoxide Emissions Tons/Yr: 0
NOX - Oxides of Nitrogen Tons/Yr: 0
SOX - Oxides of Sulphur Tons/Yr: 0
Particulate Matter Tons/Yr: 0
Part. Matter 10 Micrometers and Smllr Tons/Yr:0

 Year:
 2004

 County Code:
 49

 Air Basin:
 SF

 Facility ID:
 13043

 Air District Name:
 BA

 SIC Code:
 5171

Air District Name:

Community Health Air Pollution Info System:
Consolidated Emission Reporting Rule:
Total Organic Hydrocarbon Gases Tons/Yr:

Not reported
Not reported
1.089
0.7607754

Carbon Monoxide Emissions Tons/Yr: 0
NOX - Oxides of Nitrogen Tons/Yr: 0
SOX - Oxides of Sulphur Tons/Yr: 0
Particulate Matter Tons/Yr: 0
Part. Matter 10 Micrometers and Smllr Tons/Yr:0

 Year:
 2004

 County Code:
 49

 Air Basin:
 SF

 Facility ID:
 869

 Air District Name:
 BA

 SIC Code:
 5171

Air District Name: BAY AREA AQMD

Distance Elevation S

Site Database(s) EPA ID Number

## REDWOOD OIL BULK PLANT (Continued)

S100236344

**EDR ID Number** 

Community Health Air Pollution Info System: Not reported Consolidated Emission Reporting Rule: Not reported Total Organic Hydrocarbon Gases Tons/Yr: 2.201
Reactive Organic Gases Tons/Yr: 2.1928563
Carbon Monoxide Emissions Tons/Yr: 0

NOX - Oxides of Nitrogen Tons/Yr: 0
SOX - Oxides of Sulphur Tons/Yr: 0
Particulate Matter Tons/Yr: 0
Part. Matter 10 Micrometers and Smllr Tons/Yr:0

 Year:
 2005

 County Code:
 49

 Air Basin:
 SF

 Facility ID:
 869

 Air District Name:
 BA

 SIC Code:
 5171

Air District Name:

Community Health Air Pollution Info System:
Consolidated Emission Reporting Rule:
Not reported
Not reported
Total Organic Hydrocarbon Gases Tons/Yr:
Reactive Organic Gases Tons/Yr:
2.1709377

Carbon Monoxide Emissions Tons/Yr: 0
NOX - Oxides of Nitrogen Tons/Yr: 0
SOX - Oxides of Sulphur Tons/Yr: 0
Particulate Matter Tons/Yr: 0
Part. Matter 10 Micrometers and Smllr Tons/Yr:0

 Year:
 2006

 County Code:
 49

 Air Basin:
 SF

 Facility ID:
 869

 Air District Name:
 BA

 SIC Code:
 5171

Air District Name: **BAY AREA AQMD** Community Health Air Pollution Info System: Not reported Consolidated Emission Reporting Rule: Not reported Total Organic Hydrocarbon Gases Tons/Yr: 2.12 Reactive Organic Gases Tons/Yr: 2.112156 Carbon Monoxide Emissions Tons/Yr: 0 NOX - Oxides of Nitrogen Tons/Yr: 0 SOX - Oxides of Sulphur Tons/Yr: 0

SOX - Oxides of Sulphur Tons/Yr: 0
Particulate Matter Tons/Yr: 0
Part. Matter 10 Micrometers and Smllr Tons/Yr:0

 Year:
 2007

 County Code:
 49

 Air Basin:
 SF

 Facility ID:
 869

 Air District Name:
 BA

 SIC Code:
 5171

Air District Name:

Community Health Air Pollution Info System:

Consolidated Emission Reporting Rule:

Total Organic Hydrocarbon Gases Tons/Yr:

Reactive Organic Gases Tons/Yr:

2.2028193

Carbon Monoxide Emissions Tons/Yr: 0
NOX - Oxides of Nitrogen Tons/Yr: 0

Direction Distance Elevation

tion Site Database(s) EPA ID Number

# REDWOOD OIL BULK PLANT (Continued)

S100236344

**EDR ID Number** 

SOX - Oxides of Sulphur Tons/Yr: 0
Particulate Matter Tons/Yr: 0
Part. Matter 10 Micrometers and Smllr Tons/Yr:0

 Year:
 2008

 County Code:
 49

 Air Basin:
 SF

 Facility ID:
 869

 Air District Name:
 BA

 SIC Code:
 5171

Air District Name:

Community Health Air Pollution Info System:
Consolidated Emission Reporting Rule:
Total Organic Hydrocarbon Gases Tons/Yr:

Reactive Organic Gases Tons/Yr:

BAY AREA AQMD
Not reported
Not reported
2.125
2.1171375

Carbon Monoxide Emissions Tons/Yr: 0
NOX - Oxides of Nitrogen Tons/Yr: 0
SOX - Oxides of Sulphur Tons/Yr: 0
Particulate Matter Tons/Yr: 0
Part. Matter 10 Micrometers and Smllr Tons/Yr:0

 Year:
 2009

 County Code:
 49

 Air Basin:
 SF

 Facility ID:
 869

 Air District Name:
 BA

 SIC Code:
 5171

Air District Name: BAY AREA AQMD
Community Health Air Pollution Info System: Not reported
Consolidated Emission Reporting Rule: Not reported

Total Organic Hydrocarbon Gases Tons/Yr: 1.917999999999999

Reactive Organic Gases Tons/Yr: 1.9109034

Carbon Monoxide Emissions Tons/Yr: 0
NOX - Oxides of Nitrogen Tons/Yr: 0
SOX - Oxides of Sulphur Tons/Yr: 0
Particulate Matter Tons/Yr: 0
Part. Matter 10 Micrometers and Smllr Tons/Yr:0

 Year:
 2010

 County Code:
 49

 Air Basin:
 SF

 Facility ID:
 869

 Air District Name:
 BA

 SIC Code:
 5171

Air District Name:

Community Health Air Pollution Info System:

Consolidated Emission Reporting Rule:

BAY AREA AQMD

Not reported

Not reported

Total Organic Hydrocarbon Gases Tons/Yr: 1.6200000000000001 Reactive Organic Gases Tons/Yr: 1.6140060000000001

Carbon Monoxide Emissions Tons/Yr: 0
NOX - Oxides of Nitrogen Tons/Yr: 0
SOX - Oxides of Sulphur Tons/Yr: 0
Particulate Matter Tons/Yr: 0
Part. Matter 10 Micrometers and Smllr Tons/Yr:0

Year: 2011 County Code: 49

Direction Distance Elevation

Site Database(s) **EPA ID Number** 

## **REDWOOD OIL BULK PLANT (Continued)**

S100236344

**EDR ID Number** 

Air Basin: SF Facility ID: 869 Air District Name: BA SIC Code: 5171

Air District Name: **BAY AREA AQMD** Community Health Air Pollution Info System: Not reported Consolidated Emission Reporting Rule: Not reported Total Organic Hydrocarbon Gases Tons/Yr: 1.62 Reactive Organic Gases Tons/Yr: 1.614006

Carbon Monoxide Emissions Tons/Yr: 0 NOX - Oxides of Nitrogen Tons/Yr: 0 SOX - Oxides of Sulphur Tons/Yr: 0 Particulate Matter Tons/Yr: 0 Part. Matter 10 Micrometers and Smllr Tons/Yr:0

2012 Year: County Code: 49 SF Air Basin: Facility ID: 869 Air District Name: BA SIC Code: 5171

Air District Name: **BAY AREA AQMD** Community Health Air Pollution Info System: Not reported Consolidated Emission Reporting Rule: Not reported Total Organic Hydrocarbon Gases Tons/Yr: 0.838 Reactive Organic Gases Tons/Yr: 0.8348994

O

Carbon Monoxide Emissions Tons/Yr: NOX - Oxides of Nitrogen Tons/Yr: 0 SOX - Oxides of Sulphur Tons/Yr: 0 Particulate Matter Tons/Yr: 0 Part. Matter 10 Micrometers and Smllr Tons/Yr:0

2013 Year: County Code: 49 SF Air Basin: 869 Facility ID: Air District Name: BA SIC Code: 5171

**BAY AREA AQMD** Air District Name: Community Health Air Pollution Info System: Not reported Consolidated Emission Reporting Rule: Not reported Total Organic Hydrocarbon Gases Tons/Yr: 0.722 Reactive Organic Gases Tons/Yr: 0.722 Carbon Monoxide Emissions Tons/Yr: 0 NOX - Oxides of Nitrogen Tons/Yr: 0 SOX - Oxides of Sulphur Tons/Yr: 0 Particulate Matter Tons/Yr:

Part. Matter 10 Micrometers and Smllr Tons/Yr:0

# ENF:

Region: Facility Id: 252248 Agency Name: Not reported Place Type: Service/Commercial Place Subtype: Gasoline Service Station Facility Type: All other facilities Agency Type: Not reported

MAP FINDINGS Map ID Direction

Distance Elevation Site

Database(s) **EPA ID Number** 

## **REDWOOD OIL BULK PLANT (Continued)**

S100236344

**EDR ID Number** 

# Of Agencies: Not reported Place Latitude: Not reported Place Longitude: Not reported SIC Code 1: 5541

SIC Desc 1: Gasoline Service Stations

SIC Code 2: Not reported SIC Desc 2: Not reported SIC Code 3: Not reported SIC Desc 3: Not reported NAICS Code 1: Not reported NAICS Desc 1: Not reported NAICS Code 2: Not reported NAICS Desc 2: Not reported NAICS Code 3: Not reported NAICS Desc 3: Not reported

# Of Places: Source Of Facility: **Enf Action** Design Flow: Not reported Threat To Water Quality: Not reported Complexity: Not reported Pretreatment: Not reported Facility Waste Type: Not reported Facility Waste Type 2: Not reported Facility Waste Type 3: Not reported Facility Waste Type 4: Not reported Program: Not reported Program Category1: Not reported Program Category2: **TANKS** # Of Programs: Not reported WDID: Not reported Reg Measure Id: Not reported Reg Measure Type: Not reported Region: Not reported Order #: Not reported Npdes# CA#: Not reported Not reported Major-Minor: Not reported Npdes Type: Reclamation: Not reported

301H: Not reported Application Fee Amt Received: Not reported Not reported Status: Status Date: Not reported Not reported Effective Date: Not reported Expiration/Review Date: Termination Date: Not reported WDR Review - Amend: Not reported WDR Review - Revise/Renew: Not reported WDR Review - Rescind: Not reported WDR Review - No Action Required: Not reported WDR Review - Pending: Not reported WDR Review - Planned: Not reported Not reported Status Enrollee: Individual/General: Not reported Fee Code: Not reported Not reported Direction/Voice: Enforcement Id(EID): 236749

Not reported

Dredge Fill Fee:

Direction Distance

**EDR ID Number** Elevation Site Database(s) **EPA ID Number** 

## **REDWOOD OIL BULK PLANT (Continued)**

S100236344

Region:

R1-2001-0053 Order / Resolution Number: Enforcement Action Type: Admin Civil Liability Effective Date: 06/18/2001 Adoption/Issuance Date: Not reported Achieve Date: Not reported Termination Date: 05/19/2003 ACL Issuance Date: Not reported **EPL Issuance Date:** Not reported Status: Historical

Enforcement - 1B1S0261NUG Redwood Oil Bulk Plant 141 Title:

ORIGINAL LIABILITY TO STAND. \$25000 DUE AND PAYABLE AND Description:

25,000 SUSPENDED CONTINGENT ON SEP.

Program: Latest Milestone Completion Date: 5/19/2003 # Of Programs1: Total Assessment Amount: 50000 Initial Assessed Amount:

Liability \$ Amount: 25000 Project \$ Amount: 0 Liability \$ Paid: 25000 Project \$ Completed: 0 Total \$ Paid/Completed Amount: 50000

Region: Facility Id: 252248 Agency Name: Not reported Place Type: Service/Commercial Place Subtype: Gasoline Service Station Facility Type: All other facilities Agency Type: Not reported

# Of Agencies: Not reported Place Latitude: Not reported Place Longitude: Not reported 5541 SIC Code 1:

SIC Desc 1: Gasoline Service Stations

SIC Code 2: Not reported SIC Desc 2: Not reported SIC Code 3: Not reported SIC Desc 3: Not reported NAICS Code 1: Not reported NAICS Desc 1: Not reported NAICS Code 2: Not reported Not reported NAICS Desc 2: NAICS Code 3: Not reported Not reported NAICS Desc 3: # Of Places:

Source Of Facility: Enf Action Design Flow: Not reported Threat To Water Quality: Not reported Not reported Complexity: Pretreatment: Not reported Facility Waste Type: Not reported Facility Waste Type 2: Not reported Facility Waste Type 3: Not reported Facility Waste Type 4: Not reported Program: Not reported

Distance

Elevation Site Database(s) EPA ID Number

## **REDWOOD OIL BULK PLANT (Continued)**

S100236344

**EDR ID Number** 

Program Category1: Not reported Program Category2: **TANKS** # Of Programs: Not reported WDID: Not reported Reg Measure Id: Not reported Reg Measure Type: Not reported Not reported Region: Order #: Not reported Npdes# CA#: Not reported Major-Minor: Not reported Npdes Type: Not reported Reclamation: Not reported Dredge Fill Fee: Not reported 301H: Not reported Application Fee Amt Received: Not reported Status: Not reported Status Date: Not reported Effective Date: Not reported Expiration/Review Date: Not reported Termination Date: Not reported WDR Review - Amend: Not reported WDR Review - Revise/Renew: Not reported Not reported WDR Review - Rescind: WDR Review - No Action Required: Not reported WDR Review - Pending: Not reported WDR Review - Planned: Not reported Status Enrollee: Not reported Individual/General: Not reported Fee Code: Not reported Not reported Direction/Voice: 236727 Enforcement Id(EID): Region:

Order / Resolution Number: R1-2001-0039
Enforcement Action Type: Admin Civil Liability

Effective Date: 05/04/2001
Adoption/Issuance Date: Not reported
Achieve Date: Not reported
Termination Date: 06/18/2001
ACL Issuance Date: Not reported
EPL Issuance Date: Not reported
Status: Historical

Title: Enforcement - 1B1SR261NUG Redwood Oil Bulk Plant 141

Description: DISCHARGER SYSTEM FAILURE ALLOWING CONTINUAL LEACHING OF

 ${\tt PETROLEUM\ HYDROCARBONS\ FROM\ SOIL\ TO\ GROUNDWATER.\ IMPACTED}$ 

WATER SUPPLY WELLS. REPORTS HAVE NOT BEEN SENT AND

DISCHARGER FAILED TO PURSUE OBTAINING PERMITS FOR CLEANUP

PROJECT.

Program: UST

Latest Milestone Completion Date: Not reported

# Of Programs1:

Total Assessment Amount:

10
1 Initial Assessed Amount:

10
2 Itability \$ Paid:

10
2 Itability \$ Paid:

2 Project \$ Completed:

3 Initial Assessment Amount:

4 Initial Assessment Amount:

5 Initial Assessment Amount:

6 Initial Assessment Amount:

7 Initial Assessment Amount:

8 Initial Assessment Amount:

9 Initial Assessment Amount:

1 Initial Assessment Amount:

1 Initial Assessment Amount:

9 Initial Assessment Amount:

1 Initial Assessment Amount:

1 Initial Assessment Am

Distance Elevation Site

Site Database(s) EPA ID Number

## **REDWOOD OIL BULK PLANT (Continued)**

S100236344

**EDR ID Number** 

Region: 252248 Facility Id: Agency Name: Not reported Place Type: Service/Commercial Place Subtype: Gasoline Service Station Facility Type: All other facilities Agency Type: Not reported # Of Agencies: Not reported Place Latitude: Not reported Place Longitude: Not reported

SIC Code 1: 5541

SIC Desc 1: Gasoline Service Stations

SIC Code 2: Not reported SIC Desc 2: Not reported SIC Code 3: Not reported SIC Desc 3: Not reported NAICS Code 1: Not reported NAICS Desc 1: Not reported NAICS Code 2: Not reported NAICS Desc 2: Not reported NAICS Code 3: Not reported NAICS Desc 3: Not reported

# Of Places: Source Of Facility: Enf Action Design Flow: Not reported Threat To Water Quality: Not reported Complexity: Not reported Pretreatment: Not reported Facility Waste Type: Not reported Facility Waste Type 2: Not reported Facility Waste Type 3: Not reported Facility Waste Type 4: Not reported Program: Not reported Program Category1: Not reported **TANKS** Program Category2: # Of Programs: Not reported WDID: Not reported Reg Measure Id: Not reported Reg Measure Type: Not reported Region: Not reported Order #: Not reported

Npdes Type: Not reported Reclamation: Not reported Dredge Fill Fee: Not reported 301H: Not reported Application Fee Amt Received: Not reported Status: Not reported Status Date: Not reported Effective Date: Not reported Expiration/Review Date: Not reported Not reported Termination Date: WDR Review - Amend: Not reported WDR Review - Revise/Renew: Not reported Not reported WDR Review - Rescind: WDR Review - No Action Required: Not reported

Not reported

Not reported

Npdes# CA#:

Major-Minor:

Distance

Elevation Site Database(s) EPA ID Number

## **REDWOOD OIL BULK PLANT (Continued)**

S100236344

**EDR ID Number** 

WDR Review - Pending:
WDR Review - Planned:
Status Enrollee:
Individual/General:
Fee Code:
Direction/Voice:
Enforcement Id(EID):
Region:
Not reported
Not reported
Not reported
Not reported
236726

Order / Resolution Number: R1-2000-0034

Enforcement Action Type: Clean-up and Abatement Order

Effective Date: 04/04/2000
Adoption/Issuance Date: Not reported
Achieve Date: Not reported
Termination Date: 10/27/2005
ACL Issuance Date: Not reported
EPL Issuance Date: Not reported
Status: Historical

Title: Enforcement - 1B1SR261NUG Redwood Oil Bulk Plant 141

Description: DISCHARGER WAS TO WORK ON GETTING SOIL AND GROUNDWATER

TREATMENT AND PLUME MIGRATION CONTROLS IN PLACE

Program: UST

Latest Milestone Completion Date: Not reported

# Of Programs1: 1
Total Assessment Amount: 0
Initial Assessed Amount: 0
Liability \$ Amount: 0
Project \$ Amount: 0
Liability \$ Paid: 0
Project \$ Completed: 0
Total \$ Paid/Completed Amount: 0

Region: 1
Facility Id: 252248
Agency Name: Not reported
Place Type: Service/Commercial
Place Subtype: Gasoline Service Station
Facility Type: All other facilities

Facility Type:
All other facilit
Agency Type:
What reported
For Agencies:
Place Latitude:
Place Longitude:
SIC Code 1:
All other facilit
Not reported
Not reported
Not reported
SIC Code 1:
S541

SIC Desc 1: Gasoline Service Stations

SIC Code 2: Not reported SIC Desc 2: Not reported SIC Code 3: Not reported SIC Desc 3: Not reported NAICS Code 1: Not reported NAICS Desc 1: Not reported NAICS Code 2: Not reported NAICS Desc 2: Not reported NAICS Code 3: Not reported NAICS Desc 3: Not reported

# Of Places: 1

Source Of Facility: Enf Action
Design Flow: Not reported
Threat To Water Quality: Not reported

Distance

Elevation Site Database(s) EPA ID Number

## **REDWOOD OIL BULK PLANT (Continued)**

S100236344

**EDR ID Number** 

Complexity: Not reported Not reported Pretreatment: Facility Waste Type: Not reported Facility Waste Type 2: Not reported Facility Waste Type 3: Not reported Facility Waste Type 4: Not reported Not reported Program: Not reported Program Category1: Program Category2: **TANKS** # Of Programs: Not reported WDID: Not reported Not reported Reg Measure Id: Reg Measure Type: Not reported Region: Not reported Order #: Not reported Not reported Npdes# CA#: Major-Minor: Not reported Npdes Type: Not reported Reclamation: Not reported Dredge Fill Fee: Not reported 301H: Not reported Application Fee Amt Received: Not reported Not reported Status: Status Date: Not reported Not reported Effective Date: Expiration/Review Date: Not reported Termination Date: Not reported WDR Review - Amend: Not reported WDR Review - Revise/Renew: Not reported WDR Review - Rescind: Not reported WDR Review - No Action Required: Not reported WDR Review - Pending: Not reported WDR Review - Planned: Not reported Status Enrollee: Not reported Individual/General: Not reported Not reported Fee Code: Not reported Direction/Voice: Enforcement Id(EID): 221386 Region: Order / Resolution Number: 90-184

Enforcement Action Type: Clean-up and Abatement Order

Effective Date: 11/07/1990
Adoption/Issuance Date: Not reported
Achieve Date: Not reported
Termination Date: 10/27/2005
ACL Issuance Date: Not reported
EPL Issuance Date: Not reported
Status: Historical

Title: Enforcement - 1B1SR261NUG Redwood Oll Bulk Plant 141

Description: SUBMIT REPORT DETAILING WORK PERFORMED. SITE HAS SERIOUS

SOIL CONTAMINATION PROBLEMS.

Program: UST

Latest Milestone Completion Date: Not reported

# Of Programs1: 1
Total Assessment Amount: 0
Initial Assessed Amount: 0
Liability \$ Amount: 0

Distance Elevation Sit

Site Database(s) EPA ID Number

# REDWOOD OIL BULK PLANT (Continued)

S100236344

**EDR ID Number** 

Project \$ Amount: 0
Liability \$ Paid: 0
Project \$ Completed: 0
Total \$ Paid/Completed Amount: 0

Facility Id: 252248 Agency Name: Not reported Place Type: Service/Commercial Place Subtype: Gasoline Service Station All other facilities Facility Type: Not reported Agency Type: # Of Agencies: Not reported Place Latitude: Not reported

SIC Code 1: 5541

SIC Desc 1: Gasoline Service Stations

Not reported

Enf Action

SIC Code 2: Not reported SIC Desc 2: Not reported SIC Code 3: Not reported SIC Desc 3: Not reported NAICS Code 1: Not reported NAICS Desc 1: Not reported NAICS Code 2: Not reported NAICS Desc 2: Not reported NAICS Code 3: Not reported NAICS Desc 3: Not reported

# Of Places: Source Of Facility:

Place Longitude:

Design Flow: Not reported Threat To Water Quality: Not reported Complexity: Not reported Pretreatment: Not reported Facility Waste Type: Not reported Not reported Facility Waste Type 2: Facility Waste Type 3: Not reported Facility Waste Type 4: Not reported Program: Not reported Program Category1: Not reported Program Category2: **TANKS** # Of Programs: Not reported WDID: Not reported Reg Measure Id: Not reported Reg Measure Type: Not reported Not reported Region: Order #: Not reported Npdes# CA#: Not reported Major-Minor: Not reported Npdes Type: Not reported

Reclamation: Not reported Not reported Dredge Fill Fee: 301H: Not reported Application Fee Amt Received: Not reported Status: Not reported Status Date: Not reported Not reported Effective Date: Expiration/Review Date: Not reported

Direction Distance

Elevation Site Database(s) **EPA ID Number** 

## **REDWOOD OIL BULK PLANT (Continued)**

S100236344

**EDR ID Number** 

Termination Date: Not reported WDR Review - Amend: Not reported WDR Review - Revise/Renew: Not reported Not reported WDR Review - Rescind: WDR Review - No Action Required: Not reported WDR Review - Pending: Not reported WDR Review - Planned: Not reported Not reported Status Enrollee: Individual/General: Not reported Fee Code: Not reported Direction/Voice: Not reported 381897 Enforcement Id(EID): Region:

Order / Resolution Number: R1-2005-0106

Enforcement Action Type: Clean-up and Abatement Order

Effective Date: 10/27/2005 Adoption/Issuance Date: 10/27/2005 Achieve Date: Not reported Termination Date: Not reported ACL Issuance Date: Not reported **EPL Issuance Date:** Not reported Status: Active

Title: Enforcement - 1B1SR261NUG Redwood Oil Bulk Plant 141

Description: Not reported Program: UST

Latest Milestone Completion Date: Not reported

# Of Programs1: **Total Assessment Amount:** 0 Initial Assessed Amount: 0 Liability \$ Amount: 0 Project \$ Amount: 0 Liability \$ Paid: 0 Project \$ Completed: 0 Total \$ Paid/Completed Amount: 0

1 Region: Facility Id: 252248 Agency Name: Not reported Service/Commercial Place Type: Place Subtype: Gasoline Service Station All other facilities

Facility Type: Agency Type: Not reported # Of Agencies: Not reported Not reported Place Latitude: Place Longitude: Not reported SIC Code 1: 5541

SIC Desc 1: Gasoline Service Stations

SIC Code 2: Not reported SIC Desc 2: Not reported SIC Code 3: Not reported Not reported SIC Desc 3: NAICS Code 1: Not reported NAICS Desc 1: Not reported NAICS Code 2: Not reported NAICS Desc 2: Not reported NAICS Code 3: Not reported NAICS Desc 3: Not reported

Direction Distance Elevation

tion Site Database(s) EPA ID Number

## **REDWOOD OIL BULK PLANT (Continued)**

S100236344

**EDR ID Number** 

# Of Places: Enf Action Source Of Facility: Not reported Design Flow: Threat To Water Quality: Not reported Complexity: Not reported Pretreatment: Not reported Not reported Facility Waste Type: Facility Waste Type 2: Not reported Facility Waste Type 3: Not reported Facility Waste Type 4: Not reported Program: Not reported Program Category1: Not reported TANKS Program Category2: # Of Programs: Not reported WDID: Not reported Reg Measure Id: Not reported Reg Measure Type: Not reported Region: Not reported Order #: Not reported Npdes# CA#: Not reported Major-Minor: Not reported Npdes Type: Not reported Reclamation: Not reported Dredge Fill Fee: Not reported 301H: Not reported Application Fee Amt Received: Not reported Status: Not reported Status Date: Not reported Effective Date: Not reported Expiration/Review Date: Not reported Termination Date: Not reported WDR Review - Amend: Not reported WDR Review - Revise/Renew: Not reported WDR Review - Rescind: Not reported WDR Review - No Action Required: Not reported Not reported WDR Review - Pending: WDR Review - Planned: Not reported Status Enrollee: Not reported Individual/General: Not reported Fee Code: Not reported Direction/Voice: Not reported Enforcement Id(EID): 219781 Region:

Order / Resolution Number: LT940125

Enforcement Action Type: Staff Enforcement Letter

Effective Date: 01/25/1994
Adoption/Issuance Date: Not reported
Achieve Date: Not reported
Termination Date: 01/25/1994
ACL Issuance Date: Not reported
EPL Issuance Date: Not reported
Status: Historical

Title: Enforcement - 1B1SR261NUG Redwood Oil Bulk Plant 141
Description: REQUESTING FIVE DAYS ADVANCE NOTICE OF DRILLING.

Program: UST

Latest Milestone Completion Date: Not reported

# Of Programs1:

Direction Distance

**EDR ID Number** Elevation Site Database(s) **EPA ID Number** 

Not reported

## **REDWOOD OIL BULK PLANT (Continued)**

S100236344

**Total Assessment Amount:** 0 0 Initial Assessed Amount: Liability \$ Amount: 0 Project \$ Amount: 0 Liability \$ Paid: 0 Project \$ Completed: 0 Total \$ Paid/Completed Amount: 0

#### HIST CORTESE:

Region: CORTESE Facility County Code: 49 WBC&D Reg By: 1B1SO164NUG Reg Id:

CORTESE Region: Facility County Code: 49 LTNKA Reg By: Reg Id: 1TSR261

#### NPDES:

Npdes Number:

Facility Status: Not reported Agency Id: Not reported Region: Regulatory Measure Id: 272509 Order No: Not reported Regulatory Measure Type: Industrial Place Id: Not reported WDID: 1 491020005 Program Type: Not reported Adoption Date Of Regulatory Measure: Not reported Effective Date Of Regulatory Measure: Not reported Expiration Date Of Regulatory Measure: Not reported Termination Date Of Regulatory Measure: Not reported Discharge Name: Not reported Discharge Address: Not reported Discharge City: Not reported Discharge State: Not reported Discharge Zip: Not reported RECEIVED DATE: 5/9/2008 PROCESSED DATE: 12/29/2005 STATUS CODE NAME: Active 12/29/2005 STATUS DATE: PLACE SIZE: 2

PLACE SIZE UNIT: 52

**FACILITY CONTACT NAME: Greg Taylor FACILITY CONTACT TITLE:** Not reported FACILITY CONTACT PHONE: 707-546-0766 FACILITY CONTACT PHONE EXT: Not reported FACILITY CONTACT EMAIL: Not reported

**OPERATOR NAME:** Redwood Coast Petroleum

**OPERATOR ADDRESS:** 455 Yolanda Ave OPERATOR CITY: Santa Rosa **OPERATOR STATE:** California 95404 OPERATOR ZIP: **OPERATOR CONTACT NAME: Greg Taylor** 

Map ID MAP FINDINGS
Direction

Distance Elevation Site

ion Site Database(s) EPA ID Number

## REDWOOD OIL BULK PLANT (Continued)

S100236344

**EDR ID Number** 

OPERATOR CONTACT TITLE:
OPERATOR CONTACT PHONE:
OPERATOR CONTACT PHONE EXT:
Not reported
Not reported

**OPERATOR CONTACT EMAIL:** gtaylor@rcpetrol.com **OPERATOR TYPE: Private Business DEVELOPER NAME:** Not reported **DEVELOPER ADDRESS:** Not reported **DEVELOPER CITY:** Not reported **DEVELOPER STATE:** California **DEVELOPER ZIP:** Not reported **DEVELOPER CONTACT NAME:** Not reported **DEVELOPER CONTACT TITLE:** Not reported CONSTYPE LINEAR UTILITY IND: Not reported **EMERGENCY PHONE NO:** 707-546-0766 **EMERGENCY PHONE EXT:** Not reported CONSTYPE ABOVE GROUND IND: Not reported CONSTYPE BELOW GROUND IND: Not reported CONSTYPE CABLE LINE IND: Not reported CONSTYPE COMM LINE IND: Not reported CONSTYPE COMMERTIAL IND: Not reported CONSTYPE ELECTRICAL LINE IND: Not reported Not reported CONSTYPE GAS LINE IND: CONSTYPE INDUSTRIAL IND: Not reported CONSTYPE OTHER DESRIPTION: Not reported CONSTYPE OTHER IND: Not reported Not reported CONSTYPE RECONS IND: CONSTYPE RESIDENTIAL IND: Not reported CONSTYPE TRANSPORT IND: Not reported CONSTYPE UTILITY DESCRIPTION: Not reported Not reported CONSTYPE UTILITY IND: CONSTYPE WATER SEWER IND: Not reported DIR DISCHARGE USWATER IND: Not reported

RECEIVING WATER NAME: Laguna De Santa Rosa

CERTIFIER NAME: Greg Taylor
CERTIFIER TITLE: President
CERTIFICATION DATE: 26-AUG-10

PRIMARY SIC: 5171-Petroleum Bulk Stations and Terminals

SECONDARY SIC: Not reported TERTIARY SIC: Not reported

Npdes Number: CAS000001 Facility Status: Terminated

 Agency Id:
 0

 Region:
 1

 Regulatory Measure Id:
 272509

97-03-DWQ Order No: Regulatory Measure Type: Enrollee Place Id: Not reported WDID: 1 491020005 Industrial Program Type: Adoption Date Of Regulatory Measure: Not reported Effective Date Of Regulatory Measure: 12/29/2005 Expiration Date Of Regulatory Measure: Not reported Termination Date Of Regulatory Measure: 07/13/2015

Discharge Name: Redwood Coast Petroleum

Discharge Address: 455 Yolanda Ave
Discharge City: Santa Rosa

Map ID MAP FINDINGS
Direction

Distance Elevation

Site Database(s) EPA ID Number

## REDWOOD OIL BULK PLANT (Continued)

S100236344

**EDR ID Number** 

Discharge State: California Discharge Zip: 95404 RECEIVED DATE: Not reported PROCESSED DATE: Not reported STATUS CODE NAME: Not reported STATUS DATE: Not reported Not reported PLACE SIZE: PLACE SIZE UNIT: Not reported **FACILITY CONTACT NAME:** Not reported **FACILITY CONTACT TITLE:** Not reported **FACILITY CONTACT PHONE:** Not reported FACILITY CONTACT PHONE EXT: Not reported FACILITY CONTACT EMAIL: Not reported **OPERATOR NAME:** Not reported **OPERATOR ADDRESS:** Not reported **OPERATOR CITY:** Not reported **OPERATOR STATE:** Not reported **OPERATOR ZIP:** Not reported **OPERATOR CONTACT NAME:** Not reported **OPERATOR CONTACT TITLE:** Not reported **OPERATOR CONTACT PHONE:** Not reported Not reported OPERATOR CONTACT PHONE EXT: OPERATOR CONTACT EMAIL: Not reported **OPERATOR TYPE:** Not reported **DEVELOPER NAME:** Not reported **DEVELOPER ADDRESS:** Not reported DEVELOPER CITY: Not reported **DEVELOPER STATE:** Not reported **DEVELOPER ZIP:** Not reported **DEVELOPER CONTACT NAME:** Not reported **DEVELOPER CONTACT TITLE:** Not reported CONSTYPE LINEAR UTILITY IND: Not reported **EMERGENCY PHONE NO:** Not reported **EMERGENCY PHONE EXT:** Not reported CONSTYPE ABOVE GROUND IND: Not reported CONSTYPE BELOW GROUND IND: Not reported CONSTYPE CABLE LINE IND: Not reported CONSTYPE COMM LINE IND: Not reported CONSTYPE COMMERTIAL IND: Not reported CONSTYPE ELECTRICAL LINE IND: Not reported CONSTYPE GAS LINE IND: Not reported CONSTYPE INDUSTRIAL IND: Not reported CONSTYPE OTHER DESRIPTION: Not reported CONSTYPE OTHER IND: Not reported CONSTYPE RECONS IND: Not reported CONSTYPE RESIDENTIAL IND: Not reported CONSTYPE TRANSPORT IND: Not reported CONSTYPE UTILITY DESCRIPTION: Not reported CONSTYPE UTILITY IND: Not reported CONSTYPE WATER SEWER IND: Not reported DIR DISCHARGE USWATER IND: Not reported RECEIVING WATER NAME: Not reported **CERTIFIER NAME:** Not reported **CERTIFIER TITLE:** Not reported **CERTIFICATION DATE:** Not reported PRIMARY SIC: Not reported SECONDARY SIC: Not reported

Direction Distance

**EDR ID Number** Elevation Site Database(s) **EPA ID Number** 

Not reported

**REDWOOD OIL BULK PLANT (Continued)** 

S100236344

**TERTIARY SIC:** 

NOTIFY 65:

Date Reported: Not reported Staff Initials: Not reported Board File Number: Not reported Facility Type: Not reported Discharge Date: Not reported Issue Date: Not reported Incident Description: Not reported

MANCINI ESTATE/RUNDELL/HATTON Notify 65 S100179521 **B9** N/A

SW 3373 PETALUMA HILL ROAD 1/2-1 SANTA ROSA, CA 93582

0.575 mi.

3034 ft. Site 1 of 2 in cluster B

NOTIFY 65: Relative:

Date Reported: Not reported Lower Staff Initials:

Not reported Actual: Board File Number: Not reported 144 ft.

Facility Type: Not reported Discharge Date: Not reported Issue Date: Not reported Incident Description: Not reported

B10 Notify 65 S100179436 SW 3375 PETALUMA HILL ROAD N/A

1/2-1 SANTA ROSA, CA 93582

0.577 mi.

3044 ft. Site 2 of 2 in cluster B

NOTIFY 65: Relative:

Date Reported: Not reported Lower Staff Initials: Not reported Actual: Not reported Board File Number: 143 ft.

Facility Type: Not reported Not reported Discharge Date: Issue Date: Not reported Incident Description: Not reported

S101627289 11 LEISER, JACK LUST

WNW **532 ASTON WAY SWEEPS UST** N/A 1/2-1

SANTA ROSA, CA 95404 **HIST UST** 0.674 mi. **CA FID UST** 3557 ft. Notify 65

LUST: Relative: Region: STATE Lower

Global Id: T0609791118 Actual: Latitude: 38.4232515404296 153 ft. Longitude: -122.709968090057

Case Type: LUST Cleanup Site Completed - Case Closed Status:

Direction Distance

Elevation **EPA ID Number** Site Database(s)

LEISER, JACK (Continued) S101627289

Status Date: 06/10/2014

NORTH COAST RWQCB (REGION 1) Lead Agency:

Case Worker:

SANTA ROSA, CITY OF Local Agency:

**RB Case Number:** 1TSR383 LOC Case Number: Not reported File Location: Regional Board

Potential Media Affect: Aquifer used for drinking water supply, Under Investigation

Potential Contaminants of Concern: Diesel, Gasoline

Site History: The underground storage tank site is a welding and metal fabrication

shop. There formerly were two underground gasoline tanks at the site. Each tank occupied a separate excavation. One tank was installed in 1973 by a previous owner. The second tank was installed in 1980 by the responsible party. Both underground fuel tanks were removed from the site in February 2001. Soil samples collected from the tank

excavations did not reveal the presence of any detectable

contaminants of concern. A groundwater sample collected from one of the tank pits (west), however, was found to contain a detectable amount of gasoline contamination. An AUnderground Storage Tank Unauthorized Release Report@ was filed by the Santa Rosa Fire Department on March 25, 2001. In correspondence dated July 19, 2001 the North Coast Region, Regional Water Quality Control Board formally requested submittal of a wordplay for site investigation. Between January and May of 2004 a total of eight groundwater monitoring wells were installed and sampled. The extent of soil and groundwater contamination was determined to be fully characterized. A dual phase extraction system was installed at the site in December 2004 to remediate contaminated soil and groundwater below the site. The remedial system was in operation since early 2005. In December 2006 operation of the remedial system was discontinued pending an evaluation of system effectiveness. During the first quarter of 2008 site remediation based on groundwater extraction was implemented. B-zone monitoring wells were installed in August 2012 to assess the

extent and stability of the B-zone aquifer. Assessment of the extent of contamination in the deeper water-bering zone was completed in 2013.

Click here to access the California GeoTracker records for this facility:

Contact:

T0609791118 Global Id:

Regional Board Caseworker Contact Type:

Contact Name: REGIONAL WATER BOARD SITE CLOSED Organization Name: NORTH COAST RWQCB (REGION 1) Address: 5550 SKYLANE BOULEVARD, SUITE A

SANTA ROSA City:

Email: craig.hunt@waterboards.ca.gov

Phone Number: 7075762220

T0609791118 Global Id:

Contact Type: Local Agency Caseworker

Contact Name: LOCAL PERMIT WORKER SANTA ROSA

Organization Name: SANTA ROSA, CITY OF

625 5th Street Address: SANTA ROSA City: Email: Not reported Phone Number: 7075433500

**EDR ID Number** 

Direction Distance Elevation

nce EDR ID Number ation Site Database(s) EPA ID Number

LEISER, JACK (Continued) S101627289

Status History:

Global Id: T0609791118

Status: Completed - Case Closed

Status Date: 06/10/2014

Global Id: T0609791118

Status: Open - Assessment & Interim Remedial Action

Status Date: 07/01/2008

Global Id: T0609791118

Status: Open - Case Begin Date

Status Date: 03/06/2001

Global Id: T0609791118

Status: Open - Eligible for Closure

Status Date: 11/21/2013

Global Id: T0609791118
Status: Open - Remediation

Status Date: 01/03/2008

Global Id: T0609791118

Status: Open - Site Assessment

Status Date: 06/21/2001

Global Id: T0609791118

Status: Open - Site Assessment

Status Date: 09/24/2001

Global Id: T0609791118

Status: Open - Site Assessment

Status Date: 09/13/2007

Global Id: T0609791118

Status: Open - Site Assessment

Status Date: 06/27/2012

Global Id: T0609791118

Status: Open - Verification Monitoring

Status Date: 03/15/2012

Regulatory Activities:

Global Id: T0609791118
Action Type: RESPONSE
Date: 09/17/2004

Action: Corrective Action Plan / Remedial Action Plan

 Global Id:
 T0609791118

 Action Type:
 ENFORCEMENT

 Date:
 08/30/2013

 Action:
 Staff Letter

 Global Id:
 T0609791118

 Action Type:
 RESPONSE

 Date:
 10/31/2011

Action: Monitoring Report - Semi-Annually

Direction Distance

Elevation Site Database(s) EPA ID Number

LEISER, JACK (Continued)

S101627289

**EDR ID Number** 

 Global Id:
 T0609791118

 Action Type:
 RESPONSE

 Date:
 08/30/2004

Action: Interim Remedial Action Plan

 Global Id:
 T0609791118

 Action Type:
 RESPONSE

 Date:
 04/30/2005

Action: Monitoring Report - Quarterly

 Global Id:
 T0609791118

 Action Type:
 RESPONSE

 Date:
 07/30/2005

Action: Monitoring Report - Quarterly

 Global Id:
 T0609791118

 Action Type:
 RESPONSE

 Date:
 11/15/2004

Action: Monitoring Report - Quarterly

Global Id: T0609791118
Action Type: RESPONSE
Date: 05/31/2006

Action: Monitoring Report - Quarterly

Global Id: T0609791118
Action Type: RESPONSE
Date: 05/15/2013

Action: Soil and Water Investigation Workplan - Regulator Responded

 Global Id:
 T0609791118

 Action Type:
 RESPONSE

 Date:
 06/30/2013

Action: Soil and Water Investigation Workplan - Addendum - Regulator Responded

 Global Id:
 T0609791118

 Action Type:
 RESPONSE

 Date:
 07/31/2013

Action: Soil and Water Investigation Workplan - Addendum - Regulator Responded

 Global Id:
 T0609791118

 Action Type:
 RESPONSE

 Date:
 02/10/2014

Action: Well Destruction Workplan - Regulator Responded

 Global Id:
 T0609791118

 Action Type:
 RESPONSE

 Date:
 01/10/2006

Action: Other Report / Document

 Global Id:
 T0609791118

 Action Type:
 RESPONSE

 Date:
 01/30/2006

Action: Monitoring Report - Quarterly

Global Id: T0609791118
Action Type: RESPONSE

Direction Distance

**EDR ID Number** Elevation Site Database(s) **EPA ID Number** 

LEISER, JACK (Continued)

S101627289

Date: 04/07/2014

Request for Closure - Regulator Responded Action:

Global Id: T0609791118 Action Type: **RESPONSE** 04/30/2006 Date:

Action: Monitoring Report - Quarterly

Global Id: T0609791118 Action Type: **RESPONSE** Date: 10/31/2007

Other Report / Document Action:

Global Id: T0609791118 Action Type: **RESPONSE** Date: 06/14/2007

Action: Other Report / Document

Global Id: T0609791118 **RESPONSE** Action Type: Date: 10/01/2007

Action: Soil and Water Investigation Workplan

Global Id: T0609791118 Action Type: **ENFORCEMENT** Date: 08/12/2008 Action: Staff Letter

T0609791118 Global Id: Action Type: **ENFORCEMENT** Date: 08/21/2008 Action: Staff Letter

Global Id: T0609791118 Action Type: RESPONSE Date: 10/31/2007

Action: Monitoring Report - Quarterly

T0609791118 Global Id: Action Type: Other Date: 03/06/2001 Action: Leak Discovery

Global Id: T0609791118 REMEDIATION Action Type: Date: 02/15/2006

Action: Soil Vapor Extraction (SVE)

T0609791118 Global Id: Action Type: REMEDIATION Date: 01/01/2004

Action: Pump & Treat (P&T) Groundwater

Global Id: T0609791118 Action Type: **ENFORCEMENT** Date: 11/26/2013

Action: Notification - Public Notice of Case Closure

Distance Elevation

vation Site Database(s) EPA ID Number

LEISER, JACK (Continued)

S101627289

**EDR ID Number** 

 Global Id:
 T0609791118

 Action Type:
 ENFORCEMENT

 Date:
 11/26/2013

 Action:
 Staff Letter

 Global Id:
 T0609791118

 Action Type:
 Other

 Date:
 03/23/2001

 Action:
 Leak Reported

 Global Id:
 T0609791118

 Action Type:
 ENFORCEMENT

 Date:
 09/12/2011

 Action:
 Staff Letter

 Global Id:
 T0609791118

 Action Type:
 ENFORCEMENT

 Date:
 11/01/2002

Action: Site Visit / Inspection / Sampling

 Global Id:
 T0609791118

 Action Type:
 ENFORCEMENT

 Date:
 07/21/2009

 Action:
 Staff Letter

 Global Id:
 T0609791118

 Action Type:
 ENFORCEMENT

 Date:
 07/13/2009

 Action:
 File review

 Global Id:
 T0609791118

 Action Type:
 ENFORCEMENT

 Date:
 11/11/2005

 Action:
 Staff Letter

 Global Id:
 T0609791118

 Action Type:
 ENFORCEMENT

 Date:
 12/22/2006

 Action:
 File review

 Global Id:
 T0609791118

 Action Type:
 RESPONSE

 Date:
 01/31/2008

Action: Monitoring Report - Quarterly

 Global Id:
 T0609791118

 Action Type:
 RESPONSE

 Date:
 04/30/2008

Action: Monitoring Report - Quarterly

 Global Id:
 T0609791118

 Action Type:
 RESPONSE

 Date:
 04/30/2009

Action: Monitoring Report - Quarterly

Global Id: T0609791118
Action Type: RESPONSE

Direction Distance

Elevation Site Database(s) EPA ID Number

LEISER, JACK (Continued)

Date: 01/31/2009

Action: Monitoring Report - Quarterly

 Global Id:
 T0609791118

 Action Type:
 RESPONSE

 Date:
 08/30/2009

Action: Soil and Water Investigation Report

 Global Id:
 T0609791118

 Action Type:
 ENFORCEMENT

 Date:
 02/18/2014

 Action:
 Staff Letter

 Global Id:
 T0609791118

 Action Type:
 RESPONSE

 Date:
 10/31/2008

Action: Monitoring Report - Quarterly

 Global Id:
 T0609791118

 Action Type:
 ENFORCEMENT

 Date:
 08/15/2003

 Action:
 Staff Letter

 Global Id:
 T0609791118

 Action Type:
 ENFORCEMENT

 Date:
 01/19/2007

 Action:
 Staff Letter

 Global Id:
 T0609791118

 Action Type:
 ENFORCEMENT

 Date:
 11/08/2007

 Action:
 Staff Letter

 Global Id:
 T0609791118

 Action Type:
 ENFORCEMENT

 Date:
 03/29/2012

 Action:
 Staff Letter

 Global Id:
 T0609791118

 Action Type:
 RESPONSE

 Date:
 02/07/2007

Action: Remedial Progress Report

 Global Id:
 T0609791118

 Action Type:
 RESPONSE

 Date:
 10/01/2007

 Action:
 Unknown

 Global Id:
 T0609791118

 Action Type:
 RESPONSE

 Date:
 12/31/2012

Action: Conceptual Site Model

 Global Id:
 T0609791118

 Action Type:
 RESPONSE

 Date:
 08/22/2008

Action: Soil and Water Investigation Workplan - Addendum

**EDR ID Number** 

S101627289

Direction Distance Elevation

vation Site Database(s) EPA ID Number

LEISER, JACK (Continued)

S101627289

**EDR ID Number** 

 Global Id:
 T0609791118

 Action Type:
 ENFORCEMENT

 Date:
 10/15/2004

 Action:
 Staff Letter

 Global Id:
 T0609791118

 Action Type:
 ENFORCEMENT

 Date:
 08/31/2007

 Action:
 Staff Letter

Global Id: T0609791118
Action Type: RESPONSE
Date: 12/31/2012

Action: Other Report / Document

 Global Id:
 T0609791118

 Action Type:
 RESPONSE

 Date:
 12/31/2012

Action: Monitoring Report - Other

Global Id: T0609791118
Action Type: RESPONSE
Date: 01/31/2013

Action: Monitoring Report - Quarterly

 Global Id:
 T0609791118

 Action Type:
 RESPONSE

 Date:
 04/21/2014

 Action:
 Correspondence

 Global Id:
 T0609791118

 Action Type:
 RESPONSE

 Date:
 07/31/2008

Action: Monitoring Report - Quarterly

 Global Id:
 T0609791118

 Action Type:
 ENFORCEMENT

 Date:
 08/29/2003

Action: Notification - Proposition 65

 Global Id:
 T0609791118

 Action Type:
 ENFORCEMENT

 Date:
 05/08/2008

 Action:
 File review

 Global Id:
 T0609791118

 Action Type:
 ENFORCEMENT

 Date:
 05/14/2008

 Action:
 Staff Letter

 Global Id:
 T0609791118

 Action Type:
 ENFORCEMENT

 Date:
 07/16/2013

 Action:
 Verbal Enforcement

Global Id: T0609791118
Action Type: REMEDIATION

Direction Distance

**EDR ID Number** Elevation Site Database(s) **EPA ID Number** 

LEISER, JACK (Continued) S101627289

Date: 12/15/2004

Soil Vapor Extraction (SVE) Action:

Global Id: T0609791118 Action Type: **ENFORCEMENT** 10/26/2012 Date: Action: Verbal Enforcement

Global Id: T0609791118 Action Type: **RESPONSE** Date: 06/06/2013

Soil and Water Investigation Report Action:

Global Id: T0609791118 Action Type: **RESPONSE** Date: 04/04/2013 Action: Correspondence

Global Id: T0609791118 **RESPONSE** Action Type: Date: 07/30/2013

Action: Monitoring Report - Semi-Annually

Global Id: T0609791118 Action Type: **ENFORCEMENT** Date: 03/15/2007 Action: Staff Letter

T0609791118 Global Id: Action Type: **ENFORCEMENT** 03/23/2004 Date: Action: Staff Letter

Global Id: T0609791118 **ENFORCEMENT** Action Type: 08/17/2004 Date: Action: Staff Letter

T0609791118 Global Id: Action Type: **ENFORCEMENT** Date: 08/17/2004

Action: Notification - Public Notice of ROD/RAP/CAP

Global Id: T0609791118 Action Type: **ENFORCEMENT** Date: 10/11/2007 Action: Staff Letter

T0609791118 Global Id: Action Type: **ENFORCEMENT** Date: 01/27/2003 Action: Staff Letter

Global Id: T0609791118 Action Type: **ENFORCEMENT** Date: 06/04/2003 Action: File review

Distance

Elevation Site Database(s) EPA ID Number

LEISER, JACK (Continued)

S101627289

**EDR ID Number** 

 Global Id:
 T0609791118

 Action Type:
 ENFORCEMENT

 Date:
 06/27/2012

 Action:
 Staff Letter

 Global Id:
 T0609791118

 Action Type:
 ENFORCEMENT

 Date:
 03/04/2013

 Action:
 Staff Letter

Global Id: T0609791118
Action Type: RESPONSE
Date: 06/28/2013

Action: Other Report / Document

 Global Id:
 T0609791118

 Action Type:
 RESPONSE

 Date:
 07/01/2013

Action: Sensitive Receptor Survey Report

Global Id: T0609791118
Action Type: RESPONSE
Date: 07/15/2013

Action: Conceptual Site Model

 Global Id:
 T0609791118

 Action Type:
 RESPONSE

 Date:
 06/15/2008

Action: Soil and Water Investigation Workplan

 Global Id:
 T0609791118

 Action Type:
 ENFORCEMENT

 Date:
 05/29/2009

 Action:
 Staff Letter

 Global Id:
 T0609791118

 Action Type:
 RESPONSE

 Date:
 04/27/2012

Action: Soil and Water Investigation Workplan

Global Id: T0609791118
Action Type: ENFORCEMENT
Date: 01/27/2006
Action: File review

 Global Id:
 T0609791118

 Action Type:
 ENFORCEMENT

 Date:
 12/29/2010

 Action:
 File review

 Global Id:
 T0609791118

 Action Type:
 ENFORCEMENT

 Date:
 06/10/2014

Action: Closure/No Further Action Letter

Global Id: T0609791118
Action Type: RESPONSE

Direction Distance

Elevation Site Database(s) EPA ID Number

### LEISER, JACK (Continued)

S101627289

**EDR ID Number** 

Date: 12/16/2013
Action: Correspondence

 Global Id:
 T0609791118

 Action Type:
 RESPONSE

 Date:
 11/25/2013

Action: Soil and Water Investigation Report

 Global Id:
 T0609791118

 Action Type:
 RESPONSE

 Date:
 11/30/2008

Action: Soil and Water Investigation Report

 Global Id:
 T0609791118

 Action Type:
 RESPONSE

 Date:
 03/15/2003

 Action:
 Other Workplan

 Global Id:
 T0609791118

 Action Type:
 RESPONSE

 Date:
 06/11/2003

 Action:
 Other Workplan

 Global Id:
 T0609791118

 Action Type:
 RESPONSE

 Date:
 09/15/2003

 Action:
 Other Workplan

 Global Id:
 T0609791118

 Action Type:
 RESPONSE

 Date:
 08/30/2004

Action: Soil and Water Investigation Report

# SWEEPS UST:

Status: Active
Comp Number: 52958
Number: 9
Board Of Equalization: 44-028325

Referral Date: 07-01-85
Action Date: Not reported
Created Date: 02-29-88

Owner Tank Id: 1

SWRCB Tank Id: 49-060-052958-000001

Tank Status: A
Capacity: 900
Active Date: 07-01-85
Tank Use: M.V. FUEL

STG: P

Content: REG UNLEADED

Number Of Tanks: 2

Status: Active Comp Number: 52958 Number: 9

Board Of Equalization: 44-028325 Referral Date: 07-01-85

Direction Distance

**EDR ID Number** Elevation Site Database(s) **EPA ID Number** 

### LEISER, JACK (Continued)

S101627289

Action Date: Not reported 02-29-88 Created Date:

Owner Tank Id: 2

SWRCB Tank Id: 49-060-052958-000002

Tank Status: Α 1200 Capacity: Active Date: 07-01-85 Tank Use: M.V. FUEL

STG:

Content: **REG UNLEADED** Number Of Tanks: Not reported

#### HIST UST:

File Number: 00021985

URL: http://geotracker.waterboards.ca.gov/ustpdfs/pdf/00021985.pdf

Region: Not reported Facility ID: Not reported Facility Type: Not reported Other Type: Not reported Contact Name: Not reported Telephone: Not reported Owner Name: Not reported Owner Address: Not reported Owner City, St, Zip: Not reported Total Tanks: Not reported

Tank Num: Not reported Container Num: Not reported Year Installed: Not reported Tank Capacity: Not reported Tank Used for: Not reported Type of Fuel: Not reported Container Construction Thickness: Not reported Leak Detection: Not reported

#### Click here for Geo Tracker PDF:

#### CA FID UST:

49003800 Facility ID: UTNKA Regulated By: Regulated ID: 00052958 Cortese Code: Not reported SIC Code: Not reported Facility Phone: 7075453977 Mail To: Not reported Mailing Address: 532 ASTON AVE Mailing Address 2: Not reported Mailing City, St, Zip: SANTA ROSA 95404

Contact: Not reported Not reported Contact Phone: DUNs Number: Not reported Not reported NPDES Number: EPA ID: Not reported Comments: Not reported Status: Active

Direction Distance

**EDR ID Number** Elevation Site Database(s) **EPA ID Number** 

LEISER, JACK (Continued)

S101627289

NOTIFY 65:

Date Reported: Not reported Staff Initials: Not reported Board File Number: Not reported Facility Type: Not reported Discharge Date: Not reported Issue Date: Not reported Incident Description: Not reported

C12 **BROMLEY PROPERTY** LUST S102949347 SLIC N/A

WNW 1500 SANTA ROSA AVE **HIST CORTESE** 1/2-1 SANTA ROSA, CA 95404 Notify 65

0.781 mi.

4124 ft. Site 1 of 2 in cluster C

LUST: Relative: Region: STATE Lower

T0609700752 Global Id: Actual: Latitude: 38.4232730437348 151 ft. Longitude: -122.712726749599 Case Type: **LUST Cleanup Site** 

Status: Completed - Case Closed

Status Date: 01/06/2014

Lead Agency: NORTH COAST RWQCB (REGION 1)

Case Worker: 777

Local Agency: SANTA ROSA, CITY OF

RB Case Number: 1TSR327 LOC Case Number: Not reported File Location: Regional Board

Potential Media Affect: Aquifer used for drinking water supply

Potential Contaminants of Concern: \* Solvents

Site History: Former chrome plating facility with gas UST. Tank portion of site

> being evaluated for no further action. Solvent case active. Note that there is a companion projectfor non-UST items labeled 1NSR327.

Click here to access the California GeoTracker records for this facility:

Contact:

T0609700752 Global Id:

Contact Type: Regional Board Caseworker

Contact Name: REGIONAL WATER BOARD SITE CLOSED Organization Name: NORTH COAST RWQCB (REGION 1) 5550 SKYLANE BOULEVARD, SUITE A Address:

SANTA ROSA City:

Email: craig.hunt@waterboards.ca.gov

Phone Number: 7075762220

T0609700752 Global Id:

Contact Type: Local Agency Caseworker

Contact Name: LOCAL PERMIT WORKER SANTA ROSA

Organization Name: SANTA ROSA, CITY OF

625 5th Street Address: SANTA ROSA City: Email: Not reported Phone Number: 7075433500

Status History:

MAP FINDINGS Map ID Direction

Distance Elevation

**EDR ID Number** Site Database(s) **EPA ID Number** 

**BROMLEY PROPERTY (Continued)** 

S102949347

Global Id: T0609700752

Completed - Case Closed Status:

01/06/2014 Status Date:

T0609700752 Global Id:

Open - Case Begin Date Status:

09/30/1997 Status Date:

Global Id: T0609700752

Status: Open - Eligible for Closure

01/30/2013 Status Date:

Global Id: T0609700752

Status: Open - Site Assessment

Status Date: 11/04/1997

Global Id: T0609700752

Open - Site Assessment Status:

Status Date: 10/02/1998

Global Id: T0609700752

Status: Open - Site Assessment

Status Date: 10/06/1998

T0609700752 Global Id:

Status: Open - Site Assessment

12/02/1998 Status Date:

T0609700752 Global Id:

Open - Site Assessment Status:

Status Date: 05/20/1999

Global Id: T0609700752

Status: Open - Site Assessment

06/23/2000 Status Date:

Global Id: T0609700752

Status: Open - Site Assessment

09/20/2000 Status Date:

T0609700752 Global Id:

Status: Open - Site Assessment

Status Date: 04/17/2001

Global Id: T0609700752

Open - Site Assessment Status:

Status Date: 05/04/2001

Global Id: T0609700752

Status: Open - Site Assessment

06/27/2002 Status Date:

Global Id: T0609700752

Open - Site Assessment Status:

08/20/2003 Status Date:

Global Id: T0609700752

Distance

Elevation Site Database(s) EPA ID Number

## **BROMLEY PROPERTY (Continued)**

S102949347

**EDR ID Number** 

Status: Open - Site Assessment

Status Date: 11/12/2004

Global Id: T0609700752

Status: Open - Site Assessment

Status Date: 03/28/2011

Regulatory Activities:

Global Id: T0609700752
Action Type: ENFORCEMENT
Date: 06/22/2004
Action: Staff Letter

 Global Id:
 T0609700752

 Action Type:
 RESPONSE

 Date:
 04/17/2001

Action: Soil and Water Investigation Workplan

 Global Id:
 T0609700752

 Action Type:
 RESPONSE

 Date:
 05/04/2001

Action: Soil and Water Investigation Workplan

 Global Id:
 T0609700752

 Action Type:
 RESPONSE

 Date:
 08/21/2001

Action: Monitoring Report - Quarterly

 Global Id:
 T0609700752

 Action Type:
 RESPONSE

 Date:
 06/27/2002

Action: Soil and Water Investigation Workplan

 Global Id:
 T0609700752

 Action Type:
 RESPONSE

 Date:
 04/08/2002

Action: Monitoring Report - Quarterly

 Global Id:
 T0609700752

 Action Type:
 RESPONSE

 Date:
 11/04/1997

Action: Other Report / Document

 Global Id:
 T0609700752

 Action Type:
 RESPONSE

 Date:
 10/02/1998

Action: Preliminary Site Assessment Workplan

 Global Id:
 T0609700752

 Action Type:
 RESPONSE

 Date:
 05/20/1999

Action: Preliminary Site Assessment Report

 Global Id:
 T0609700752

 Action Type:
 RESPONSE

 Date:
 03/26/2001

Action: Monitoring Report - Quarterly

Distance

Elevation Site Database(s) EPA ID Number

## **BROMLEY PROPERTY (Continued)**

S102949347

**EDR ID Number** 

 Global Id:
 T0609700752

 Action Type:
 Other

 Date:
 09/30/1997

 Action:
 Leak Discovery

 Global Id:
 T0609700752

 Action Type:
 ENFORCEMENT

 Date:
 12/27/2013

 Action:
 Staff Letter

 Global Id:
 T0609700752

 Action Type:
 Other

 Date:
 09/30/1997

 Action:
 Leak Reported

 Global Id:
 T0609700752

 Action Type:
 ENFORCEMENT

 Date:
 01/06/2014

Action: Closure/No Further Action Letter

 Global Id:
 T0609700752

 Action Type:
 ENFORCEMENT

 Date:
 12/20/2004

 Action:
 Staff Letter

 Global Id:
 T0609700752

 Action Type:
 ENFORCEMENT

 Date:
 08/06/1998

 Action:
 Staff Letter

 Global Id:
 T0609700752

 Action Type:
 ENFORCEMENT

 Date:
 09/30/1997

 Action:
 Staff Letter

 Global Id:
 T0609700752

 Action Type:
 ENFORCEMENT

 Date:
 10/06/1998

 Action:
 Staff Letter

 Global Id:
 T0609700752

 Action Type:
 ENFORCEMENT

 Date:
 09/20/2000

 Action:
 Staff Letter

 Global Id:
 T0609700752

 Action Type:
 ENFORCEMENT

 Date:
 03/29/2001

 Action:
 Meeting

 Global Id:
 T0609700752

 Action Type:
 ENFORCEMENT

 Date:
 02/25/2002

 Action:
 Staff Letter

Global Id: T0609700752
Action Type: ENFORCEMENT

Direction Distance

**EDR ID Number** Elevation Site Database(s) **EPA ID Number** 

## **BROMLEY PROPERTY (Continued)**

S102949347

Date: 01/05/2004 Staff Letter Action:

Global Id: T0609700752 Action Type: **RESPONSE** 06/23/2000 Date:

Action: Soil and Water Investigation Workplan

Global Id: T0609700752 Action Type: **RESPONSE** Date: 06/06/2001

Action: Soil and Water Investigation Report

Global Id: T0609700752 Action Type: Other 09/30/1997 Date: Action: Leak Stopped

Global Id: T0609700752 **ENFORCEMENT** Action Type: Date: 03/25/2010 Staff Letter Action:

Global Id: T0609700752 Action Type: **ENFORCEMENT** Date: 02/04/2013 Action: Staff Letter

T0609700752 Global Id: Action Type: **ENFORCEMENT** 05/24/2011 Date: Action: Staff Letter

Global Id: T0609700752 **ENFORCEMENT** Action Type: 04/07/2009 Date: Action: Staff Letter

T0609700752 Global Id: **ENFORCEMENT** Action Type: Date: 02/04/2013 Action: Staff Letter

Global Id: T0609700752 Action Type: **ENFORCEMENT** Date: 08/27/2002 Action: Staff Letter

T0609700752 Global Id: Action Type: **ENFORCEMENT** 02/19/2003 Date: Action: Warning Letter

T0609700752 Global Id: Action Type: **ENFORCEMENT** Date: 04/18/2011 Action: Staff Letter

Direction Distance

Elevation Site Database(s) EPA ID Number

## **BROMLEY PROPERTY (Continued)**

S102949347

**EDR ID Number** 

 Global Id:
 T0609700752

 Action Type:
 RESPONSE

 Date:
 05/23/2005

Action: Soil and Water Investigation Report

 Global Id:
 T0609700752

 Action Type:
 RESPONSE

 Date:
 08/20/2003

Action: Soil and Water Investigation Workplan

 Global Id:
 T0609700752

 Action Type:
 RESPONSE

 Date:
 10/17/2002

Action: Monitoring Report - Quarterly

 Global Id:
 T0609700752

 Action Type:
 RESPONSE

 Date:
 04/30/2004

Action: Soil and Water Investigation Report

 Global Id:
 T0609700752

 Action Type:
 RESPONSE

 Date:
 11/12/2004

Action: Soil and Water Investigation Workplan

LUST REG 1:

Region:

Facility ID: 1TSR327 Staff Initials: JEF

SLIC:

Region: STATE

Facility Status: Open - Site Assessment

 Status Date:
 12/29/2010

 Global Id:
 T0609791166

Lead Agency: NORTH COAST RWQCB (REGION 1)

Lead Agency Case Number:

Latitude:

Longitude:

Case Type:

Not reported
38.4232725539603
-122.712784409523
Cleanup Program Site

Case Worker: JAT

Local Agency: Not reported RB Case Number: 1NSR327 File Location: Regional Board

Potential Media Affected: Aquifer used for drinking water supply

Potential Contaminants of Concern: \* Solvents

Site History: Former chrome plating shop with sump and UST. Note there is a

companion UST project for this site labeled 1TSR327.

Click here to access the California GeoTracker records for this facility:

SLIC REG 1:

Region:

Facility ID: 1NSR327 Staff Initials: JEF

Direction Distance

**EDR ID Number** Elevation Site Database(s) **EPA ID Number** 

### **BROMLEY PROPERTY (Continued)**

S102949347

U000067576

N/A

**ENVIROSTOR** 

**HIST CORTESE** 

LUST

Notify 65

HIST CORTESE:

CORTESE Region: Facility County Code: 49 Reg By: **LTNKA** Reg Id: 1TSR327

NOTIFY 65:

Date Reported: Not reported Staff Initials: Not reported Not reported Board File Number: Not reported Facility Type: Not reported Discharge Date: Issue Date: Not reported Incident Description: Not reported

C13 TRANSCO TRANSMISSIONS WNW 1470 SANTA ROSA 1/2-1 SANTA ROSA, CA 93582 0.813 mi.

4291 ft. Site 2 of 2 in cluster C

**ENVIROSTOR:** Relative: Facility ID: Lower

Status:

Actual: 151 ft.

Status Date: 03/25/1995 Site Code: Not reported Site Type: Historical Site Type Detailed: \* Historical Not reported Acres:

NPL: NO

NONE SPECIFIED Regulatory Agencies: NONE SPECIFIED Lead Agency: Program Manager: Not reported

Referred - Not Assigned Supervisor: Division Branch: Cleanup Berkeley

Assembly: 10 02 Senate:

Special Program: \* Rural County Survey Program

49340002

Refer: RWQCB

Restricted Use:

Site Mgmt Req: NONE SPECIFIED Funding: Not reported Latitude: 38.42377 Longitude: -122.7125 APN: 038-131-020 Past Use: NONE SPECIFIED Potential COC: NONE SPECIFIED Confirmed COC: NONE SPECIFIED Potential Description: NONE SPECIFIED

Alias Name: INDUSTRIAL HARD CHROME

Alias Type: Alternate Name Alias Name: 038-131-020 Alias Type: APN Alias Name: 49340002

Alias Type: **Envirostor ID Number** 

Completed Info:

Completed Area Name: PROJECT WIDE

Direction Distance

Elevation Site Database(s) EPA ID Number

## TRANSCO TRANSMISSIONS (Continued)

U000067576

**EDR ID Number** 

Completed Sub Area Name: Not reported Completed Document Type: \* Discovery Completed Date: 04/06/1988

Comments: FACILITY IDENTIFIED SONOMA COUNTY EH - HVY MET, ORGANICS DISCH TO

**CEMENT PAD & SEWER** 

Completed Area Name: PROJECT WIDE
Completed Sub Area Name: Not reported
Completed Document Type: Site Screening
Completed Date: 04/26/1988

Comments: SITE SCREENING DONE POSSIBLE ONSITE DISP

Future Area Name: Not reported Future Sub Area Name: Not reported Future Document Type: Not reported Future Due Date: Not reported Not reported Schedule Area Name: Schedule Sub Area Name: Not reported Schedule Document Type: Not reported Schedule Due Date: Not reported Schedule Revised Date: Not reported

LUST:

 Region:
 STATE

 Global Id:
 T0609700634

 Latitude:
 38.4237876505221

 Longitude:
 -122.713062025726

 Case Type:
 LUST Cleanup Site

 Status:
 Completed - Case Closed

Status Date: 06/01/2010

Lead Agency: NORTH COAST RWQCB (REGION 1)

Case Worker: ZZZ

Local Agency: SANTA ROSA, CITY OF

RB Case Number: 1TSR131
LOC Case Number: Not reported
File Location: Regional Board

Potential Media Affect: Aquifer used for drinking water supply

Potential Contaminants of Concern: Gasoline

Site History: On site discharges addressed. Case closed. On site migration from

adjacent sites; petroleum from the north and solvents from the south. Wells to remain in place for future monitoring by other responsible

parties.

Click here to access the California GeoTracker records for this facility:

Contact:

Global Id: T0609700634

Contact Type: Regional Board Caseworker

Contact Name: REGIONAL WATER BOARD SITE CLOSED
Organization Name: NORTH COAST RWQCB (REGION 1)
Address: 5550 SKYLANE BOULEVARD, SUITE A

City: SANTA ROSA

Email: craig.hunt@waterboards.ca.gov

Phone Number: 7075762220

Global Id: T0609700634

Contact Type: Regional Board Caseworker

Direction Distance Elevation

evation Site Database(s) EPA ID Number

## TRANSCO TRANSMISSIONS (Continued)

U000067576

**EDR ID Number** 

Contact Name: REGIONAL WATER BOARD SITE CLOSED Organization Name: NORTH COAST RWQCB (REGION 1)
Address: 5550 SKYLANE BOULEVARD, SUITE A

City: SANTA ROSA

Email: craig.hunt@waterboards.ca.gov

Phone Number: 7075762220

Global Id: T0609700634

Contact Type: Local Agency Caseworker

Contact Name: LOCAL PERMIT WORKER SANTA ROSA

Organization Name: SANTA ROSA, CITY OF

Address: 625 5th Street
City: SANTA ROSA
Email: Not reported
Phone Number: 7075433500

Status History:

Global Id: T0609700634

Status: Completed - Case Closed

Status Date: 06/01/2010

Global Id: T0609700634

Status: Open - Case Begin Date

Status Date: 01/08/1990

Global Id: T0609700634
Status: Open - Remediation

Status Date: 06/18/2007

Global Id: T0609700634
Status: Open - Remediation

Status Date: 06/27/2007

Global Id: T0609700634
Status: Open - Remediation

Status Date: 06/01/2010

Global Id: T0609700634

Status: Open - Site Assessment

Status Date: 01/26/1990

Global Id: T0609700634

Status: Open - Site Assessment

Status Date: 05/16/1990

Global Id: T0609700634

Status: Open - Site Assessment

Status Date: 07/12/1990

Global Id: T0609700634

Status: Open - Site Assessment

Status Date: 02/08/1996

Global Id: T0609700634

Status: Open - Verification Monitoring

Status Date: 08/17/1998

Direction Distance Elevation

ion Site Database(s) EPA ID Number

## TRANSCO TRANSMISSIONS (Continued)

U000067576

**EDR ID Number** 

Regulatory Activities:

Global Id: T0609700634
Action Type: RESPONSE
Date: 06/18/2007

Action: CAP/RAP - Final Remediation / Design Plan

 Global Id:
 T0609700634

 Action Type:
 RESPONSE

 Date:
 05/17/2007

Action: Verbal Communication

 Global Id:
 T0609700634

 Action Type:
 RESPONSE

 Date:
 02/08/1996

Action: Soil and Water Investigation Report

 Global Id:
 T0609700634

 Action Type:
 RESPONSE

 Date:
 10/11/1991

Action: Monitoring Report - Quarterly

 Global Id:
 T0609700634

 Action Type:
 Other

 Date:
 01/08/1990

 Action:
 Leak Discovery

 Global Id:
 T0609700634

 Action Type:
 RESPONSE

 Date:
 03/11/2008

Action: Clean Up Fund - 5-Year Review Summary

 Global Id:
 T0609700634

 Action Type:
 Other

 Date:
 01/08/1990

 Action:
 Leak Reported

 Global Id:
 T0609700634

 Action Type:
 ENFORCEMENT

 Date:
 08/26/1999

Action: Notification - Fee Title Owners Notice

 Global Id:
 T0609700634

 Action Type:
 ENFORCEMENT

 Date:
 01/10/1990

Action: Notification - Proposition 65

 Global Id:
 T0609700634

 Action Type:
 ENFORCEMENT

 Date:
 06/01/2010

Action: Closure/No Further Action Letter

 Global Id:
 T0609700634

 Action Type:
 Other

 Date:
 01/08/1990

 Action:
 Leak Stopped

Global Id: T0609700634

Direction Distance

Elevation Site Database(s) EPA ID Number

### TRANSCO TRANSMISSIONS (Continued)

U000067576

**EDR ID Number** 

Action Type: ENFORCEMENT Date: 05/15/2003
Action: Meeting

 Global Id:
 T0609700634

 Action Type:
 ENFORCEMENT

 Date:
 06/12/2008

Action: Notification - Public Notice of Case Closure

 Global Id:
 T0609700634

 Action Type:
 ENFORCEMENT

 Date:
 10/01/1993

 Action:
 Staff Letter

 Global Id:
 T0609700634

 Action Type:
 ENFORCEMENT

 Date:
 02/23/1990

 Action:
 Staff Letter

 Global Id:
 T0609700634

 Action Type:
 ENFORCEMENT

 Date:
 12/27/1990

 Action:
 Staff Letter

 Global Id:
 T0609700634

 Action Type:
 ENFORCEMENT

 Date:
 08/11/1995

 Action:
 Staff Letter

 Global Id:
 T0609700634

 Action Type:
 ENFORCEMENT

 Date:
 08/17/1998

 Action:
 Staff Letter

 Global Id:
 T0609700634

 Action Type:
 ENFORCEMENT

 Date:
 06/01/2010

 Action:
 Staff Letter

 Global Id:
 T0609700634

 Action Type:
 ENFORCEMENT

 Date:
 04/04/2007

Action: Technical Correspondence / Assistance / Other

 Global Id:
 T0609700634

 Action Type:
 ENFORCEMENT

 Date:
 11/07/2008

 Action:
 Staff Letter

 Global Id:
 T0609700634

 Action Type:
 ENFORCEMENT

 Date:
 07/28/2009

 Action:
 Staff Letter

 Global Id:
 T0609700634

 Action Type:
 ENFORCEMENT

 Date:
 11/07/2009

Direction Distance

Elevation Site Database(s) EPA ID Number

## TRANSCO TRANSMISSIONS (Continued)

U000067576

**EDR ID Number** 

Action: Staff Letter

 Global Id:
 T0609700634

 Action Type:
 RESPONSE

 Date:
 02/19/1992

Action: Monitoring Report - Quarterly

Global Id: T0609700634
Action Type: RESPONSE
Date: 12/22/1993

Action: Monitoring Report - Quarterly

 Global Id:
 T0609700634

 Action Type:
 RESPONSE

 Date:
 08/10/1993

Action: Monitoring Report - Quarterly

 Global Id:
 T0609700634

 Action Type:
 RESPONSE

 Date:
 07/13/1995

Action: Monitoring Report - Quarterly

 Global Id:
 T0609700634

 Action Type:
 RESPONSE

 Date:
 02/14/2002

Action: Monitoring Report - Quarterly

 Global Id:
 T0609700634

 Action Type:
 RESPONSE

 Date:
 05/27/2003

Action: Monitoring Report - Quarterly

 Global Id:
 T0609700634

 Action Type:
 RESPONSE

 Date:
 08/14/2002

 Action:
 Request for Closure

 Global Id:
 T0609700634

 Action Type:
 RESPONSE

 Date:
 11/14/2002

 Action:
 Request for Closure

 Global Id:
 T0609700634

 Action Type:
 RESPONSE

 Date:
 05/17/1990

Action: Preliminary Site Assessment Workplan

 Global Id:
 T0609700634

 Action Type:
 RESPONSE

 Date:
 11/20/1990

Action: Preliminary Site Assessment Report

Global Id: T0609700634
Action Type: RESPONSE
Date: 06/13/1991

Action: Soil and Water Investigation Workplan

Direction Distance

Elevation Site Database(s) EPA ID Number

## TRANSCO TRANSMISSIONS (Continued)

U000067576

**EDR ID Number** 

 Global Id:
 T0609700634

 Action Type:
 RESPONSE

 Date:
 02/06/1992

Action: Soil and Water Investigation Report

 Global Id:
 T0609700634

 Action Type:
 RESPONSE

 Date:
 05/24/1996

Action: Soil and Water Investigation Report

 Global Id:
 T0609700634

 Action Type:
 RESPONSE

 Date:
 09/28/1994

Action: Interim Remedial Action Report

 Global Id:
 T0609700634

 Action Type:
 RESPONSE

 Date:
 09/27/1995

Action: Soil and Water Investigation Workplan

 Global Id:
 T0609700634

 Action Type:
 RESPONSE

 Date:
 04/17/1995

Action: Soil and Water Investigation Report

 Global Id:
 T0609700634

 Action Type:
 RESPONSE

 Date:
 05/08/1991

Action: Monitoring Report - Quarterly

 Global Id:
 T0609700634

 Action Type:
 RESPONSE

 Date:
 07/24/1991

Action: Monitoring Report - Quarterly

HIST CORTESE:

Region: CORTESE
Facility County Code: 49
Reg By: LTNKA
Reg Id: 1TSR131

NOTIFY 65:

Date Reported: Not reported Staff Initials: Not reported Board File Number: Not reported Facility Type: Not reported Discharge Date: Not reported Issue Date: Not reported Incident Description: Not reported

Direction Distance

Distance EDR ID Number EDevation Site EDR ID Number Database(s) EPA ID Number

 14
 FORMER ARCO STATION
 Notify 65
 \$100179509

 WNW
 1745 SANAT ROSA AVE
 N/A

WNW 1745 SANAT ROSA AVE 1/2-1 SANTA ROSA, CA 93582

0.832 mi. 4394 ft.

Relative: NOTIFY 65:

Lower Date Reported: Not reported

Staff Initials: Not reported

Actual: Board File Number: Not reported

144 ft. Facility Type: Not reported

Displaying Date: Not reported

Discharge Date: Not reported Issue Date: Not reported Incident Description: Not reported

D15 RINO GAS Notify 65 S100179621

WNW 1410 SANTA ROSA AVENUE N/A
1/2-1 SANTA ROSA, CA 93582

0.846 mi.

4466 ft. Site 1 of 2 in cluster D

Relative: NOTIFY 65:

**Lower** Date Reported: Not reported

Staff Initials: Not reported

Actual: Board File Number: Not reported

151 ft. Facility Type: Not reported

Discharge Date: Not reported Issue Date: Not reported Incident Description: Not reported

D16 RINO GAS Notify 65 S100179623

1410 SANTA ROSA AVENUE N/A

1/2-1 SANTA ROSA, CA 93582 0.846 mi.

0.846 mi.

WNW

4466 ft. Site 2 of 2 in cluster D

Relative: NOTIFY 65:

**Lower** Date Reported: Not reported

Staff Initials: Not reported

Actual: Board File Number: Not reported

151 ft. Facility Type: Not reported

Facility Type: Not reported
Discharge Date: Not reported
Issue Date: Not reported
Incident Description: Not reported

17 NONE LUST \$100179298

WSW 2775 SANTA ROSA ENF N/A

WSW 2775 SANTA ROSA ENF N/A
1/2-1 SANTA ROSA, CA 93582 HAZNET

0.904 mi.
HIST CORTESE
4772 ft.
Notify 65

Relative: LUST:
Lower Region: STATE

Global Id: T0609700610

Actual: Latitude: 38.4102377555059

132 ft. Longitude: -122.713516326984

Case Type: LUST Cleanup Site

Direction
Distance

Elevation Site Database(s) EPA ID Number

NONE (Continued) S100179298

Status: Completed - Case Closed

Status Date: 11/03/1995

Lead Agency: NORTH COAST RWQCB (REGION 1)

Case Worker: ZZZ

Local Agency: SANTA ROSA, CITY OF

RB Case Number: 1TSR099
LOC Case Number: Not reported
File Location: Not reported

Potential Media Affect: Aquifer used for drinking water supply

Potential Contaminants of Concern: Gasoline Site History: Not reported

Click here to access the California GeoTracker records for this facility:

Contact:

Global Id: T0609700610

Contact Type: Regional Board Caseworker

Contact Name: REGIONAL WATER BOARD SITE CLOSED Organization Name: NORTH COAST RWQCB (REGION 1)
Address: 5550 SKYLANE BOULEVARD, SUITE A

City: SANTA ROSA

Email: craig.hunt@waterboards.ca.gov

Phone Number: 7075762220

Global Id: T0609700610

Contact Type: Local Agency Caseworker

Contact Name: LOCAL PERMIT WORKER SANTA ROSA

Organization Name: SANTA ROSA, CITY OF

Address: 625 5th Street
City: SANTA ROSA
Email: Not reported
Phone Number: 7075433500

Status History:

Global Id: T0609700610

Status: Completed - Case Closed

Status Date: 11/03/1995

Global Id: T0609700610

Status: Open - Case Begin Date

Status Date: 07/05/1989

Global Id: T0609700610
Status: Open - Remediation

Status Date: 04/29/1993

Global Id: T0609700610
Status: Open - Remediation

Status Date: 06/16/1993

Global Id: T0609700610

Status: Open - Site Assessment

Status Date: 07/19/1989

Global Id: T0609700610

Status: Open - Site Assessment

Status Date: 09/20/1989

**EDR ID Number** 

Direction Distance

**EDR ID Number** Elevation Site Database(s) **EPA ID Number** 

**NONE** (Continued) S100179298

T0609700610 Global Id:

Open - Site Assessment Status:

10/06/1989 Status Date:

T0609700610 Global Id:

Open - Site Assessment Status:

06/16/1993 Status Date:

Global Id: T0609700610

Status: Open - Verification Monitoring

06/16/1993 Status Date:

Regulatory Activities:

Global Id: T0609700610 Action Type: Other Date: 07/05/1989 Action: Leak Discovery

Global Id: T0609700610 Action Type: Other 07/05/1989 Date: Action: Leak Reported

T0609700610 Global Id: Action Type: Other Date: 07/05/1989 Action: Leak Stopped

T0609700610 Global Id: **ENFORCEMENT** Action Type: Date: 09/12/1990

Action: \* Historical Enforcement

ENF:

Region: Facility Id: 230094 Agency Name: Not reported Place Type: Facility

Place Subtype: Groundwater Cleanup Site

Facility Type: All other facilities Agency Type: Not reported Not reported # Of Agencies: Place Latitude: 38.409570 Place Longitude: -122.713540 SIC Code 1:

SIC Desc 1: Perfumes, Cosmetics, and Other Toilet Preparations

SIC Code 2: Not reported SIC Desc 2: Not reported SIC Code 3: Not reported SIC Desc 3: Not reported NAICS Code 1: Not reported NAICS Desc 1: Not reported NAICS Code 2: Not reported NAICS Desc 2: Not reported NAICS Code 3: Not reported

Direction Distance

**EDR ID Number** Elevation Site Database(s) **EPA ID Number** 

**NONE (Continued)** S100179298

NAICS Desc 3: Not reported # Of Places: Source Of Facility: **Enf Action** Design Flow: Not reported Threat To Water Quality: Not reported Complexity: Not reported Not reported Pretreatment: Facility Waste Type: Not reported Facility Waste Type 2: Not reported Facility Waste Type 3: Not reported Facility Waste Type 4: Not reported Program: Not reported Program Category1: Not reported Program Category2: **TANKS** 

# Of Programs: Not reported WDID: Not reported Reg Measure Id: Not reported Reg Measure Type: Not reported Region: Not reported Order #: Not reported Npdes# CA#: Not reported Major-Minor: Not reported Npdes Type: Not reported Reclamation: Not reported Dredge Fill Fee: Not reported 301H: Not reported Application Fee Amt Received: Not reported Status: Not reported

Status Date:

Effective Date: Not reported Expiration/Review Date: Not reported Termination Date: Not reported WDR Review - Amend: Not reported WDR Review - Revise/Renew: Not reported Not reported WDR Review - Rescind: Not reported WDR Review - No Action Required: Not reported WDR Review - Pending: WDR Review - Planned: Not reported Status Enrollee: Not reported Individual/General: Not reported Fee Code: Not reported Direction/Voice: Not reported Enforcement Id(EID): 221391 Region: Order / Resolution Number: 90-183

Clean-up and Abatement Order Enforcement Action Type:

Effective Date: 09/12/1990 Adoption/Issuance Date: Not reported Achieve Date: Not reported Termination Date: 06/09/1998 ACL Issuance Date: Not reported **EPL Issuance Date:** Not reported Status: Historical

Title: Enforcement - 1B1SR099NUG Hepper, Tom

Not reported

PETROLEUM PROD. AFFECTING BENEFICIAL USES OF GW WITH Description:

THREATENED CHARGED F/STOCKPILED SOILS.

Program: UST

Direction Distance

**EDR ID Number** Elevation Site Database(s) **EPA ID Number** 

**NONE** (Continued) S100179298

Latest Milestone Completion Date: 11/3/1995 # Of Programs1:

Total Assessment Amount: 0 Initial Assessed Amount: 0 Liability \$ Amount: 0 Project \$ Amount: 0 Liability \$ Paid: 0 Project \$ Completed: 0 Total \$ Paid/Completed Amount: 0

Region: 230094 Facility Id: Agency Name: Not reported Place Type: Facility

Place Subtype: Groundwater Cleanup Site

Facility Type: All other facilities Agency Type: Not reported # Of Agencies: Not reported Place Latitude: 38.409570 Place Longitude: -122.713540 SIC Code 1: 2844

SIC Desc 1: Perfumes, Cosmetics, and Other Toilet Preparations

Not reported

Not reported

SIC Code 2: Not reported SIC Desc 2: Not reported Not reported SIC Code 3: SIC Desc 3: Not reported NAICS Code 1: Not reported NAICS Desc 1: Not reported NAICS Code 2: Not reported NAICS Desc 2: Not reported NAICS Code 3: Not reported NAICS Desc 3: Not reported

# Of Places:

Dredge Fill Fee:

301H:

Source Of Facility: Enf Action Design Flow: Not reported Threat To Water Quality: Not reported Not reported Complexity: Pretreatment: Not reported Facility Waste Type: Not reported Facility Waste Type 2: Not reported Facility Waste Type 3: Not reported Facility Waste Type 4: Not reported Program: Not reported Not reported Program Category1: Program Category2: **TANKS** # Of Programs: Not reported WDID: Not reported Reg Measure Id: Not reported Reg Measure Type: Not reported Not reported Region: Order #: Not reported Npdes# CA#: Not reported Not reported Major-Minor: Npdes Type: Not reported Reclamation: Not reported

Direction Distance

**EDR ID Number** Elevation Site Database(s) **EPA ID Number** 

**NONE** (Continued) S100179298

Application Fee Amt Received: Not reported Not reported Status: Not reported Status Date: Effective Date: Not reported Expiration/Review Date: Not reported Not reported **Termination Date:** Not reported WDR Review - Amend: WDR Review - Revise/Renew: Not reported Not reported WDR Review - Rescind: WDR Review - No Action Required: Not reported WDR Review - Pending: Not reported WDR Review - Planned: Not reported Status Enrollee: Not reported Individual/General: Not reported Fee Code: Not reported Direction/Voice: Not reported 221136 Enforcement Id(EID):

Region:

Order / Resolution Number: LT951103

Staff Enforcement Letter Enforcement Action Type:

Effective Date: 11/03/1995 Adoption/Issuance Date: Not reported Achieve Date: Not reported Termination Date: 11/03/1995 ACL Issuance Date: Not reported EPL Issuance Date: Not reported Status: Historical

Title: Enforcement - 1B1SR099NUG Hepper, Tom

Description: CASE CLOSURE.

UST Program:

Latest Milestone Completion Date: Not reported

# Of Programs1: **Total Assessment Amount:** 0 Initial Assessed Amount: 0 Liability \$ Amount: 0 Project \$ Amount: n Liability \$ Paid: 0 Project \$ Completed: 0 Total \$ Paid/Completed Amount: 0

HAZNET:

envid: S100179298 Year: 2014

GEPAID: CAL000371367 Contact: RYAN DRAPER 9724095786 Telephone: Mailing Name: Not reported

8000 BENT BRANCH DR Mailing Address: Mailing City,St,Zip: IRVING, TX 750630000

Gen County: Sonoma TSD EPA ID: CAD980884183 TSD County: Sacramento

Waste Category: Unspecified aqueous solution

Disposal Method: Storage, Bulking, And/Or Transfer Off Site--No Treatment/Reovery

(H010-H129) Or (H131-H135)

Tons:

Cat Decode: Unspecified aqueous solution

Direction Distance

**EDR ID Number** Elevation Site Database(s) **EPA ID Number** 

**NONE (Continued)** S100179298

Method Decode: Storage, Bulking, And/Or Transfer Off Site--No Treatment/Reovery

(H010-H129) Or (H131-H135)

Facility County: Sonoma

envid: S100179298 Year: 2014

GEPAID: CAL000371367 Contact: RYAN DRAPER Telephone: 9724095786 Mailing Name: Not reported

Mailing Address: 8000 BENT BRANCH DR IRVING, TX 750630000 Mailing City, St, Zip:

Gen County: Sonoma TSD EPA ID: INR000110197 TSD County: Not reported

Waste Category: Unspecified aqueous solution

Disposal Method: Not reported Tons: 0.0115

Cat Decode: Unspecified aqueous solution

Method Decode: Not reported Facility County: Sonoma

S100179298 envid: Year: 2014 GEPAID: CAL000371367

Contact: RYAN DRAPER Telephone: 9724095786 Mailing Name: Not reported

8000 BENT BRANCH DR Mailing Address: Mailing City, St, Zip: IRVING, TX 750630000

Gen County: Sonoma TSD EPA ID: INR000110197 TSD County: Not reported

Waste Category: Unspecified solvent mixture

Storage, Bulking, And/Or Transfer Off Site--No Treatment/Reovery Disposal Method:

(H010-H129) Or (H131-H135)

0.0125 Tons:

Cat Decode: Unspecified solvent mixture

Storage, Bulking, And/Or Transfer Off Site--No Treatment/Reovery Method Decode:

(H010-H129) Or (H131-H135)

Facility County: Sonoma

envid: S100179298 Year: 2014

GEPAID: CAL000371367 Contact: RYAN DRAPER Telephone: 9724095786 Mailing Name: Not reported

Mailing Address: 8000 BENT BRANCH DR Mailing City, St, Zip: IRVING, TX 750630000

Gen County: Sonoma TSD EPA ID: CAD980884183 TSD County: Sacramento

Waste Category: Unspecified solvent mixture

Disposal Method: Storage, Bulking, And/Or Transfer Off Site--No Treatment/Reovery

(H010-H129) Or (H131-H135)

Tons: 0.013

Direction Distance

**EDR ID Number** Elevation Site Database(s) **EPA ID Number** 

**NONE** (Continued) S100179298

Cat Decode: Unspecified solvent mixture

Storage, Bulking, And/Or Transfer Off Site--No Treatment/Reovery Method Decode:

(H010-H129) Or (H131-H135)

Facility County: Sonoma

S100179298 envid: Year: 2013

GEPAID: CAL000371367 Contact: RYAN DRAPER Telephone: 9724095786 Mailing Name: Not reported

8000 BENT BRANCH DR Mailing Address: Mailing City, St, Zip: IRVING, TX 750630000

Gen County: Sonoma TSD EPA ID: INR000110197 TSD County: Not reported Not reported Waste Category: Not reported Disposal Method: Tons: 0.0185 Cat Decode: Not reported Method Decode: Not reported Facility County: Not reported

> Click this hyperlink while viewing on your computer to access 1 additional CA\_HAZNET: record(s) in the EDR Site Report.

HIST CORTESE:

**CORTESE** Region: Facility County Code: 49 **LTNKA** Reg By: 1TSR099 Reg Id:

NOTIFY 65:

Date Reported: Not reported Staff Initials: Not reported Board File Number: Not reported Facility Type: Not reported Discharge Date: Not reported Issue Date: Not reported Incident Description: Not reported

**REDWOOD EMPIRE LIFE SUPPORT** 

LUST 18 NW 940 PETALUMA HILL EMI 1/2-1 SANTA ROSA, CA 93582 **ENF HIST CORTESE** 

0.996 mi. 5261 ft. Relative:

Lower

LUST: Region: STATE

Global Id: T0609700629 Actual: Latitude: 38.4295889441539 160 ft. Longitude: -122.710568904877 Case Type: **LUST Cleanup Site** 

Status: Completed - Case Closed Status Date: 09/28/2012

NORTH COAST RWQCB (REGION 1) Lead Agency:

Case Worker: ZZZ S100236257

N/A

Notify 65

Direction Distance

Elevation Site Database(s) EPA ID Number

## REDWOOD EMPIRE LIFE SUPPORT (Continued)

S100236257

**EDR ID Number** 

Local Agency: SANTA ROSA, CITY OF

RB Case Number: 1TSR120
LOC Case Number: Not reported
File Location: Regional Board

Potential Media Affect: Aquifer used for drinking water supply

Potential Contaminants of Concern: Gasoline

Site History: Former Ambulance Service Facility with Gasoline UST

Click here to access the California GeoTracker records for this facility:

Contact:

Global Id: T0609700629

Contact Type: Regional Board Caseworker

Contact Name: REGIONAL WATER BOARD SITE CLOSED Organization Name: NORTH COAST RWQCB (REGION 1)
Address: 5550 SKYLANE BOULEVARD, SUITE A

City: SANTA ROSA

Email: craig.hunt@waterboards.ca.gov

Phone Number: 7075762220

Global Id: T0609700629

Contact Type: Local Agency Caseworker

Contact Name: LOCAL PERMIT WORKER SANTA ROSA

Organization Name: SANTA ROSA, CITY OF

Address: 625 5th Street
City: SANTA ROSA
Email: Not reported
Phone Number: 7075433500

Status History:

Global Id: T0609700629

Status: Completed - Case Closed

Status Date: 09/28/2012

Global Id: T0609700629

Status: Open - Case Begin Date

Status Date: 11/28/1989

Global Id: T0609700629
Status: Open - Remediation

Status Date: 12/03/2003

Global Id: T0609700629
Status: Open - Remediation

Status Date: 01/05/2004

Global Id: T0609700629
Status: Open - Remediation

Status Date: 05/17/2004

Global Id: T0609700629
Status: Open - Remediation

Status Date: 08/28/2005

Global Id: T0609700629
Status: Open - Remediation

Status Date: 06/03/2009

Direction Distance

Elevation Site Database(s) EPA ID Number

## REDWOOD EMPIRE LIFE SUPPORT (Continued)

S100236257

**EDR ID Number** 

Global Id: T0609700629

Status: Open - Site Assessment

Status Date: 11/28/1989

Global Id: T0609700629

Status: Open - Site Assessment

Status Date: 01/23/1990

Global Id: T0609700629

Status: Open - Site Assessment

Status Date: 09/28/1990

Global Id: T0609700629

Status: Open - Site Assessment

Status Date: 10/13/2000

Global Id: T0609700629

Status: Open - Site Assessment

Status Date: 08/06/2004

Global Id: T0609700629

Status: Open - Site Assessment

Status Date: 10/27/2004

Global Id: T0609700629

Status: Open - Verification Monitoring

Status Date: 06/13/2012

Regulatory Activities:

Global Id: T0609700629
Action Type: ENFORCEMENT
Date: 07/20/2006

Action: Technical Correspondence / Assistance / Other

 Global Id:
 T0609700629

 Action Type:
 ENFORCEMENT

 Date:
 02/09/2010

 Action:
 Staff Letter

 Global Id:
 T0609700629

 Action Type:
 RESPONSE

 Date:
 06/21/2010

Action: Monitoring Report - Semi-Annually

 Global Id:
 T0609700629

 Action Type:
 RESPONSE

 Date:
 07/13/2012

 Action:
 Correspondence

 Global Id:
 T0609700629

 Action Type:
 RESPONSE

 Date:
 02/18/2011

Action: Pilot Study / Treatability Workplan - Regulator Responded

 Global Id:
 T0609700629

 Action Type:
 RESPONSE

 Date:
 01/10/2011

Direction Distance

**EDR ID Number** Elevation Site Database(s) **EPA ID Number** 

## REDWOOD EMPIRE LIFE SUPPORT (Continued)

S100236257

Action: Remedial Progress Report - Regulator Responded

T0609700629 Global Id: Action Type: **RESPONSE** Date: 04/11/2005 Action: Other Workplan

Global Id: T0609700629 Action Type: **RESPONSE** Date: 10/27/2004

Soil and Water Investigation Workplan Action:

T0609700629 Global Id: Action Type: **RESPONSE** Date: 12/22/2006

Action: Monitoring Report - Quarterly

T0609700629 Global Id: Action Type: **RESPONSE** Date: 12/22/2007

Action: Well Installation Report

Global Id: T0609700629 Action Type: **RESPONSE** Date: 05/19/2006

Action: CAP/RAP - Feasibility Study Report

Global Id: T0609700629 Action Type: **RESPONSE** Date: 12/22/2006

Action: Monitoring Report - Quarterly

Global Id: T0609700629 Action Type: **RESPONSE** 10/02/2006 Date:

Monitoring Report - Quarterly Action:

Global Id: T0609700629 Action Type: **RESPONSE** Date: 02/22/2007

Action: Monitoring Report - Quarterly

Global Id: T0609700629 Action Type: **RESPONSE** Date: 01/10/2007

Action: Other Report / Document

Global Id: T0609700629 Action Type: **ENFORCEMENT** 10/16/1990 Date:

Action: \* Historical Enforcement

Global Id: T0609700629 Action Type: **ENFORCEMENT** Date: 09/28/2012

Action: Closure/No Further Action Letter

Direction Distance

Elevation Site Database(s) EPA ID Number

### **REDWOOD EMPIRE LIFE SUPPORT (Continued)**

S100236257

**EDR ID Number** 

 Global Id:
 T0609700629

 Action Type:
 RESPONSE

 Date:
 07/30/2010

Action: CAP/RAP - Final Remediation / Design Plan

 Global Id:
 T0609700629

 Action Type:
 RESPONSE

 Date:
 06/21/2010

Action: Monitoring Report - Quarterly

 Global Id:
 T0609700629

 Action Type:
 Other

 Date:
 11/28/1989

 Action:
 Leak Discovery

 Global Id:
 T0609700629

 Action Type:
 ENFORCEMENT

 Date:
 01/10/2007

Action: Verbal Communication

 Global Id:
 T0609700629

 Action Type:
 ENFORCEMENT

 Date:
 10/06/2011

 Action:
 Meeting

 Global Id:
 T0609700629

 Action Type:
 RESPONSE

 Date:
 10/13/2000

Action: Soil and Water Investigation Workplan

 Global Id:
 T0609700629

 Action Type:
 REMEDIATION

 Date:
 11/06/2007

Action: In Situ Physical/Chemical Treatment (other than SVE)

 Global Id:
 T0609700629

 Action Type:
 RESPONSE

 Date:
 10/07/2010

Action: Monitoring Report - Quarterly

 Global Id:
 T0609700629

 Action Type:
 Other

 Date:
 11/28/1989

 Action:
 Leak Reported

 Global Id:
 T0609700629

 Action Type:
 ENFORCEMENT

 Date:
 11/26/2002

 Action:
 Staff Letter

 Global Id:
 T0609700629

 Action Type:
 ENFORCEMENT

 Date:
 07/01/2009

 Action:
 Staff Letter

Global Id: T0609700629
Action Type: ENFORCEMENT

MAP FINDINGS Map ID

Direction Distance

**EDR ID Number** Elevation Site Database(s) **EPA ID Number** 

## REDWOOD EMPIRE LIFE SUPPORT (Continued)

S100236257

Date: 02/07/2012 Action: Staff Letter

Global Id: T0609700629 Action Type: **RESPONSE** 08/06/2004 Date:

Action: Soil and Water Investigation Workplan

Global Id: T0609700629 Action Type: **ENFORCEMENT** Date: 03/05/2003 Staff Letter Action:

Global Id: T0609700629 Action Type: **ENFORCEMENT** Date: 05/11/2005

Action: Technical Correspondence / Assistance / Other

Global Id: T0609700629 **ENFORCEMENT** Action Type: Date: 01/24/2012 Meeting Action:

Global Id: T0609700629 Action Type: **ENFORCEMENT** Date: 03/28/2012 Action: File review

T0609700629 Global Id: REMEDIATION Action Type: Date: 11/06/2007

Action: In Situ Physical/Chemical Treatment (other than SVE)

Global Id: T0609700629 REMEDIATION Action Type: 04/07/2004 Date: Action: Excavation

T0609700629 Global Id: Action Type: Other Date: 11/28/1989 Action: Leak Stopped

T0609700629 Global Id: **RESPONSE** Action Type: Date: 09/09/2008

Action: Final Remedial Action Report / Corrective Action Report

T0609700629 Global Id: Action Type: **ENFORCEMENT** Date: 11/08/2003 Action: Meeting

Global Id: T0609700629 Action Type: **ENFORCEMENT** Date: 09/25/2008 Action: Meeting

Direction Distance Elevation

tion Site Database(s) EPA ID Number

### REDWOOD EMPIRE LIFE SUPPORT (Continued)

S100236257

**EDR ID Number** 

 Global Id:
 T0609700629

 Action Type:
 RESPONSE

 Date:
 04/19/2011

Action: Monitoring Report - Quarterly

 Global Id:
 T0609700629

 Action Type:
 ENFORCEMENT

 Date:
 01/05/2004

 Action:
 Staff Letter

 Global Id:
 T0609700629

 Action Type:
 ENFORCEMENT

 Date:
 08/18/2010

 Action:
 Staff Letter

 Global Id:
 T0609700629

 Action Type:
 ENFORCEMENT

 Date:
 05/27/2010

 Action:
 Staff Letter

 Global Id:
 T0609700629

 Action Type:
 ENFORCEMENT

 Date:
 04/30/2009

 Action:
 Staff Letter

 Global Id:
 T0609700629

 Action Type:
 ENFORCEMENT

 Date:
 01/10/2003

 Action:
 Staff Letter

 Global Id:
 T0609700629

 Action Type:
 RESPONSE

 Date:
 03/04/2009

Action: Remedial Progress Report

 Global Id:
 T0609700629

 Action Type:
 ENFORCEMENT

 Date:
 03/11/2005

 Action:
 Staff Letter

 Global Id:
 T0609700629

 Action Type:
 ENFORCEMENT

 Date:
 03/28/2003

 Action:
 Staff Letter

 Global Id:
 T0609700629

 Action Type:
 RESPONSE

 Date:
 07/15/2011

Action: Monitoring Report - Quarterly

 Global Id:
 T0609700629

 Action Type:
 RESPONSE

 Date:
 09/29/2008

Action: Clean Up Fund - 5-Year Review Summary

Global Id: T0609700629
Action Type: RESPONSE

MAP FINDINGS Map ID

Direction Distance

**EDR ID Number** Elevation Site Database(s) **EPA ID Number** 

## REDWOOD EMPIRE LIFE SUPPORT (Continued)

S100236257

Date: 01/08/2009

Remedial Progress Report Action:

Global Id: T0609700629 Action Type: **ENFORCEMENT** 03/04/2011 Date: Staff Letter Action:

Global Id: T0609700629 Action Type: **ENFORCEMENT** Date: 01/01/1990

Clean-up and Abatement Order - #90-211 Action:

Global Id: T0609700629 Action Type: **ENFORCEMENT** Date: 12/30/2002 Action: Staff Letter

Global Id: T0609700629 **ENFORCEMENT** Action Type: Date: 07/12/2012 Action: Staff Letter

Global Id: T0609700629 Action Type: **ENFORCEMENT** Date: 06/13/2012 Action: Staff Letter

T0609700629 Global Id: Action Type: **ENFORCEMENT** Date: 06/13/2012

Action: Notification - Public Notice of Case Closure

Global Id: T0609700629 RESPONSE Action Type: Date: 12/30/2002

Action: Soil and Water Investigation Report

T0609700629 Global Id: Action Type: **RESPONSE** Date: 01/30/2003

Action: Sensitive Receptor Survey Report

Global Id: T0609700629 **RESPONSE** Action Type: Date: 01/30/2003

Action: Sensitive Receptor Survey Report

T0609700629 Global Id: Action Type: **RESPONSE** Date: 10/27/2004

Action: Soil and Water Investigation Workplan

Global Id: T0609700629 Action Type: **RESPONSE** Date: 12/03/2003

Action: Corrective Action Plan / Remedial Action Plan

Direction Distance

Elevation Site Database(s) EPA ID Number

## REDWOOD EMPIRE LIFE SUPPORT (Continued)

S100236257

**EDR ID Number** 

 Global Id:
 T0609700629

 Action Type:
 RESPONSE

 Date:
 03/25/2004

Action: Monitoring Report - Quarterly

 Global Id:
 T0609700629

 Action Type:
 RESPONSE

 Date:
 04/30/2004

Action: Monitoring Report - Quarterly

 Global Id:
 T0609700629

 Action Type:
 RESPONSE

 Date:
 04/04/2005

Action: Monitoring Report - Quarterly

 Global Id:
 T0609700629

 Action Type:
 RESPONSE

 Date:
 05/17/2004

Action: CAP/RAP - Other Report

 Global Id:
 T0609700629

 Action Type:
 RESPONSE

 Date:
 02/22/2005

Action: Soil and Water Investigation Report

LUST REG 1:

Region:

Facility ID: 1TSR120 Staff Initials: JEF

EMI:

 Year:
 2008

 County Code:
 49

 Air Basin:
 SF

 Facility ID:
 18433

 Air District Name:
 BA

 SIC Code:
 1799

Air District Name:

Community Health Air Pollution Info System:
Consolidated Emission Reporting Rule:
Not reported
Not rep

Carbon Monoxide Emissions Tons/Yr: 0
NOX - Oxides of Nitrogen Tons/Yr: 0
SOX - Oxides of Sulphur Tons/Yr: 0
Particulate Matter Tons/Yr: 0
Part. Matter 10 Micrometers and Smllr Tons/Yr:0

 Year:
 2009

 County Code:
 49

 Air Basin:
 SF

 Facility ID:
 18433

 Air District Name:
 BA

 SIC Code:
 1799

Air District Name: BAY AREA AQMD

MAP FINDINGS Map ID

Direction Distance Elevation

**EDR ID Number** Site Database(s) **EPA ID Number** 

## REDWOOD EMPIRE LIFE SUPPORT (Continued)

S100236257

Community Health Air Pollution Info System: Not reported Consolidated Emission Reporting Rule: Not reported

Total Organic Hydrocarbon Gases Tons/Yr: 4.000000000000001E-3 Reactive Organic Gases Tons/Yr: 2.794399999999998E-3

Carbon Monoxide Emissions Tons/Yr: NOX - Oxides of Nitrogen Tons/Yr: 0 SOX - Oxides of Sulphur Tons/Yr: 0 Particulate Matter Tons/Yr: 0 Part. Matter 10 Micrometers and Smllr Tons/Yr:0

2010 Year: County Code: 49 Air Basin: SF Facility ID: 18433 Air District Name: ВА 1799 SIC Code:

Air District Name: **BAY AREA AQMD** Community Health Air Pollution Info System: Not reported Consolidated Emission Reporting Rule: Not reported

Total Organic Hydrocarbon Gases Tons/Yr: 4.000000000000001E-3 Reactive Organic Gases Tons/Yr: 2.79439999999998E-3

Carbon Monoxide Emissions Tons/Yr: 0 NOX - Oxides of Nitrogen Tons/Yr: 0 SOX - Oxides of Sulphur Tons/Yr: 0 Particulate Matter Tons/Yr: Part. Matter 10 Micrometers and Smllr Tons/Yr:0

#### ENF:

Region: 252226 Facility Id: Agency Name: Not reported Place Type: Service/Commercial

Place Subtype: Service/Commercial Site, NEC

Facility Type: All other facilities Agency Type: Not reported # Of Agencies: Not reported Place Latitude: 38.429406 Place Longitude: -122.710861 SIC Code 1: 4119

SIC Desc 1: Local Passenger Transportation, NEC

SIC Code 2: Not reported SIC Desc 2: Not reported SIC Code 3: Not reported SIC Desc 3: Not reported NAICS Code 1: Not reported NAICS Desc 1: Not reported NAICS Code 2: Not reported NAICS Desc 2: Not reported NAICS Code 3: Not reported NAICS Desc 3: Not reported

# Of Places:

Source Of Facility: Enf Action Design Flow: Not reported Threat To Water Quality: Not reported Complexity: Not reported Pretreatment: Not reported Facility Waste Type: Not reported

Direction Distance Elevation

tance EDR ID Number vation Site Database(s) EPA ID Number

## REDWOOD EMPIRE LIFE SUPPORT (Continued)

S100236257

Facility Waste Type 2: Not reported Facility Waste Type 3: Not reported Facility Waste Type 4: Not reported Program: Not reported Program Category1: Not reported Program Category2: **TANKS** # Of Programs: Not reported WDID: Not reported Not reported Reg Measure Id: Reg Measure Type: Not reported Region: Not reported Order #: Not reported Npdes# CA#: Not reported Major-Minor: Not reported Npdes Type: Not reported Reclamation: Not reported Dredge Fill Fee: Not reported 301H: Not reported Application Fee Amt Received: Not reported Status: Not reported Status Date: Not reported Effective Date: Not reported Expiration/Review Date: Not reported Termination Date: Not reported Not reported WDR Review - Amend: WDR Review - Revise/Renew: Not reported WDR Review - Rescind: Not reported WDR Review - No Action Required: Not reported WDR Review - Pending: Not reported WDR Review - Planned: Not reported Status Enrollee: Not reported Individual/General: Not reported Fee Code: Not reported Direction/Voice: Not reported 224475 Enforcement Id(EID): Region: Order / Resolution Number: 90-211

Enforcement Action Type: Clean-up and Abatement Order

Effective Date: 10/16/1990
Adoption/Issuance Date: Not reported
Achieve Date: Not reported
Termination Date: 09/28/2012
ACL Issuance Date: Not reported
EPL Issuance Date: Not reported
Status: Historical

Title: Enforcement - 1B1SR120NUG Redwood Empire Life Support

Description: CAO ISSUED TO REQUIRE PROMPT AND COMPLETE INVESTIGATION AND

CLEANUP OF THE PETROLEUM CONTAMINATION.

Program: UST

Latest Milestone Completion Date: Not reported

# Of Programs1: 1
Total Assessment Amount: 0
Initial Assessed Amount: 0
Liability \$ Amount: 0
Project \$ Amount: 0
Liability \$ Paid: 0
Project \$ Completed: 0

Distance Elevation

tion Site Database(s) EPA ID Number

## REDWOOD EMPIRE LIFE SUPPORT (Continued)

S100236257

**EDR ID Number** 

Total \$ Paid/Completed Amount:

Region: 1
Facility Id: 252226
Agency Name: Not reported
Place Type: Service/Commercial

Place Subtype: Service/Commercial Site, NEC

0

Facility Type:
All other facilities
Agency Type:
Who f Agencies:
Place Latitude:
Place Longitude:
SIC Code 1:
All other facilities
Not reported
38.429406
-122.710861
4119

SIC Desc 1: Local Passenger Transportation, NEC

Not reported

Not reported

Not reported

SIC Code 2: Not reported SIC Desc 2: Not reported SIC Code 3: Not reported SIC Desc 3: Not reported NAICS Code 1: Not reported NAICS Desc 1: Not reported NAICS Code 2: Not reported NAICS Desc 2: Not reported NAICS Code 3: Not reported NAICS Desc 3: Not reported

# Of Places: Source Of Facility: **Enf Action** Design Flow: Not reported Threat To Water Quality: Not reported Complexity: Not reported Pretreatment: Not reported Facility Waste Type: Not reported Facility Waste Type 2: Not reported Facility Waste Type 3: Not reported Facility Waste Type 4: Not reported Program: Not reported Program Category1: Not reported Program Category2: **TANKS** # Of Programs: Not reported WDID: Not reported Reg Measure Id: Not reported Reg Measure Type: Not reported

Not reported Major-Minor: Npdes Type: Not reported Reclamation: Not reported Dredge Fill Fee: Not reported 301H: Not reported Application Fee Amt Received: Not reported Status: Not reported Status Date: Not reported Not reported Effective Date: Expiration/Review Date: Not reported Termination Date: Not reported WDR Review - Amend: Not reported WDR Review - Revise/Renew: Not reported

Region: Order #:

Npdes# CA#:

MAP FINDINGS Map ID

Direction Distance

**EDR ID Number** Elevation Site Database(s) **EPA ID Number** 

## REDWOOD EMPIRE LIFE SUPPORT (Continued)

S100236257

WDR Review - Rescind: Not reported WDR Review - No Action Required: Not reported WDR Review - Pending: Not reported WDR Review - Planned: Not reported Status Enrollee: Not reported Not reported Individual/General: Not reported Fee Code: Direction/Voice: Not reported Enforcement Id(EID): 220827 Region:

LT960425 Order / Resolution Number:

Enforcement Action Type: Staff Enforcement Letter

Effective Date: 04/25/1996 Adoption/Issuance Date: Not reported Not reported Achieve Date: 04/25/1996 Termination Date: ACL Issuance Date: Not reported **EPL Issuance Date:** Not reported Status: Historical

Enforcement - 1B1SR120NUG Redwood Empire Life Support Title: Description: REQUESTING SUBMITTAL OF ADDENDUM TO WORKPLAN.

Program: UST

Latest Milestone Completion Date: Not reported

# Of Programs1: **Total Assessment Amount:** 0 Initial Assessed Amount: 0 Liability \$ Amount: 0 Project \$ Amount: 0 Liability \$ Paid: 0 Project \$ Completed: 0 Total \$ Paid/Completed Amount: 0

Region: Facility Id: 252226 Agency Name: Not reported Place Type: Service/Commercial

Place Subtype: Service/Commercial Site, NEC

Facility Type: All other facilities Agency Type: Not reported # Of Agencies: Not reported Place Latitude: 38.429406 Place Longitude: -122.710861 SIC Code 1: 4119

SIC Desc 1: Local Passenger Transportation, NEC

SIC Code 2: Not reported SIC Desc 2: Not reported SIC Code 3: Not reported SIC Desc 3: Not reported NAICS Code 1: Not reported NAICS Desc 1: Not reported NAICS Code 2: Not reported NAICS Desc 2: Not reported NAICS Code 3: Not reported NAICS Desc 3: Not reported # Of Places:

Source Of Facility: **Enf Action** Design Flow: Not reported

Distance Elevation Site

Site Database(s) EPA ID Number

## REDWOOD EMPIRE LIFE SUPPORT (Continued)

S100236257

**EDR ID Number** 

Threat To Water Quality: Not reported Not reported Complexity: Pretreatment: Not reported Facility Waste Type: Not reported Facility Waste Type 2: Not reported Facility Waste Type 3: Not reported Facility Waste Type 4: Not reported Program: Not reported Program Category1: Not reported Program Category2: **TANKS** # Of Programs: Not reported Not reported WDID: Reg Measure Id: Not reported Reg Measure Type: Not reported Region: Not reported Not reported Order #: Npdes# CA#: Not reported Major-Minor: Not reported Npdes Type: Not reported Reclamation: Not reported Dredge Fill Fee: Not reported 301H: Not reported Application Fee Amt Received: Not reported Status: Not reported Not reported Status Date: Effective Date: Not reported Expiration/Review Date: Not reported Termination Date: Not reported WDR Review - Amend: Not reported WDR Review - Revise/Renew: Not reported Not reported WDR Review - Rescind: WDR Review - No Action Required: Not reported WDR Review - Pending: Not reported WDR Review - Planned: Not reported Not reported Status Enrollee: Individual/General: Not reported Not reported Fee Code: Direction/Voice: Not reported 220299 Enforcement Id(EID): Region:

Order / Resolution Number: LT970403

Enforcement Action Type: Staff Enforcement Letter

Effective Date: 04/03/1997
Adoption/Issuance Date: Not reported
Achieve Date: Not reported
Termination Date: 04/03/1997
ACL Issuance Date: Not reported
EPL Issuance Date: Not reported
Status: Historical

Title: Enforcement - 1B1SR120NUG Redwood Empire Life Support Description: REQUESTING SUBMITTAL OF SVE PILOT TEST WORKPLAN.

Program: UST

Latest Milestone Completion Date: Not reported

# Of Programs1: 1
Total Assessment Amount: 0
Initial Assessed Amount: 0
Liability \$ Amount: 0

MAP FINDINGS Map ID

Direction Distance

**EDR ID Number** Elevation Site Database(s) **EPA ID Number** 

### REDWOOD EMPIRE LIFE SUPPORT (Continued)

S100236257

Project \$ Amount: Liability \$ Paid: 0 Project \$ Completed: 0 Total \$ Paid/Completed Amount: 0

Facility Id: 252226 Agency Name: Not reported Place Type: Service/Commercial

Place Subtype: Service/Commercial Site, NEC

Facility Type: All other facilities Not reported Agency Type: Not reported # Of Agencies: Place Latitude: 38.429406 -122.710861 Place Longitude: SIC Code 1: 4119

SIC Desc 1: Local Passenger Transportation, NEC

SIC Code 2: Not reported SIC Desc 2: Not reported SIC Code 3: Not reported SIC Desc 3: Not reported NAICS Code 1: Not reported NAICS Desc 1: Not reported NAICS Code 2: Not reported NAICS Desc 2: Not reported NAICS Code 3: Not reported NAICS Desc 3: Not reported

# Of Places: Source Of Facility: Enf Action

Design Flow: Not reported Not reported Threat To Water Quality: Complexity: Not reported Pretreatment: Not reported Facility Waste Type: Not reported Not reported Facility Waste Type 2: Facility Waste Type 3: Not reported Facility Waste Type 4: Not reported Program: Not reported Program Category1: Not reported Program Category2: **TANKS** # Of Programs: Not reported WDID: Not reported Reg Measure Id: Not reported Reg Measure Type: Not reported Not reported Region: Order #: Not reported Npdes# CA#: Not reported Major-Minor: Not reported Npdes Type: Not reported Reclamation: Not reported Not reported Dredge Fill Fee: 301H: Not reported Application Fee Amt Received: Not reported Status: Not reported

> Not reported Not reported

> Not reported

Status Date:

Effective Date: Expiration/Review Date:

Direction Distance

Elevation Site Database(s) EPA ID Number

## REDWOOD EMPIRE LIFE SUPPORT (Continued)

S100236257

**EDR ID Number** 

Termination Date: Not reported Not reported WDR Review - Amend: WDR Review - Revise/Renew: Not reported Not reported WDR Review - Rescind: WDR Review - No Action Required: Not reported Not reported WDR Review - Pending: WDR Review - Planned: Not reported Status Enrollee: Not reported Individual/General: Not reported Fee Code: Not reported Direction/Voice: Not reported 220125 Enforcement Id(EID): Region: Order / Resolution Number: LT950816

Enforcement Action Type: Staff Enforcement Letter

Effective Date: 08/16/1995
Adoption/Issuance Date: Not reported
Achieve Date: Not reported
Termination Date: 08/16/1995
ACL Issuance Date: Not reported
EPL Issuance Date: Not reported
Status: Historical

Title: Enforcement - 1B1SR120NUG Redwood Empire Life Support

Description: REQUESTING ADDENDUM TO THE WORKPLAN AND CLARIFICATIONS.

Program: UST

Latest Milestone Completion Date: Not reported

# Of Programs1: 1
Total Assessment Amount: 0
Initial Assessed Amount: 0
Liability \$ Amount: 0
Project \$ Amount: 0
Liability \$ Paid: 0
Project \$ Completed: 0
Total \$ Paid/Completed Amount: 0

Region: 1
Facility Id: 252226
Agency Name: Not reported
Place Type: Service/Commercial

Place Subtype: Service/Commercial Site, NEC

Facility Type:
All other facilities
Agency Type:
Who f Agencies:
Place Latitude:
Place Longitude:
SIC Code 1:
All other facilities
Not reported
38.429406
-122.710861
4119

SIC Desc 1: Local Passenger Transportation, NEC

SIC Code 2: Not reported SIC Desc 2: Not reported SIC Code 3: Not reported SIC Desc 3: Not reported NAICS Code 1: Not reported NAICS Desc 1: Not reported NAICS Code 2: Not reported NAICS Desc 2: Not reported NAICS Code 3: Not reported NAICS Desc 3: Not reported

Distance Elevation

vation Site Database(s) EPA ID Number

## REDWOOD EMPIRE LIFE SUPPORT (Continued)

S100236257

**EDR ID Number** 

# Of Places: Enf Action Source Of Facility: Not reported Design Flow: Threat To Water Quality: Not reported Complexity: Not reported Pretreatment: Not reported Not reported Facility Waste Type: Facility Waste Type 2: Not reported Facility Waste Type 3: Not reported Facility Waste Type 4: Not reported Program: Not reported Program Category1: Not reported TANKS Program Category2: # Of Programs: Not reported WDID: Not reported Reg Measure Id: Not reported Reg Measure Type: Not reported Region: Not reported Order #: Not reported Npdes# CA#: Not reported Major-Minor: Not reported Npdes Type: Not reported Reclamation: Not reported Dredge Fill Fee: Not reported 301H: Not reported Application Fee Amt Received: Not reported Status: Not reported Status Date: Not reported Effective Date: Not reported Expiration/Review Date: Not reported Termination Date: Not reported WDR Review - Amend: Not reported WDR Review - Revise/Renew: Not reported WDR Review - Rescind: Not reported WDR Review - No Action Required: Not reported Not reported WDR Review - Pending: WDR Review - Planned: Not reported Status Enrollee: Not reported Individual/General: Not reported Fee Code: Not reported Direction/Voice: Not reported Enforcement Id(EID): 220100 Region:

Order / Resolution Number: LT970610

Enforcement Action Type: Staff Enforcement Letter

Effective Date: 06/10/1997
Adoption/Issuance Date: Not reported
Achieve Date: Not reported
Termination Date: 06/10/1997
ACL Issuance Date: Not reported
EPL Issuance Date: Not reported
Status: Historical

Title: Enforcement - 1B1SR120NUG Redwood Empire Life Support

Description: 13267. REQUESTING SUBMITTAL OF WORKPLAN TO CONDUCT THE SVE

PILOT TEST.

Program: UST

Latest Milestone Completion Date: Not reported

Direction Distance Elevation

tance EDR ID Number vation Site Database(s) EPA ID Number

## REDWOOD EMPIRE LIFE SUPPORT (Continued)

S100236257

# Of Programs1: 1
Total Assessment Amount: 0
Initial Assessed Amount: 0
Liability \$ Amount: 0
Project \$ Amount: 0
Liability \$ Paid: 0
Project \$ Completed: 0
Total \$ Paid/Completed Amount: 0

Region: 1
Facility Id: 252226
Agency Name: Not reported
Place Type: Service/Commercial

Place Subtype: Service/Commercial Site, NEC

Facility Type:
All other facilities
Agency Type:
Wot reported
Flace Latitude:
Place Longitude:
SIC Code 1:
All other facilities
Not reported
38.429406
-122.710861
4119

SIC Desc 1: Local Passenger Transportation, NEC

SIC Code 2: Not reported SIC Desc 2: Not reported SIC Code 3: Not reported Not reported SIC Desc 3: NAICS Code 1: Not reported NAICS Desc 1: Not reported NAICS Code 2: Not reported NAICS Desc 2: Not reported NAICS Code 3: Not reported Not reported NAICS Desc 3:

# Of Places: 1

Source Of Facility: Enf Action Design Flow: Not reported Threat To Water Quality: Not reported Not reported Complexity: Pretreatment: Not reported Facility Waste Type: Not reported Facility Waste Type 2: Not reported Facility Waste Type 3: Not reported Facility Waste Type 4: Not reported Not reported Program: Program Category1: Not reported TANKS Program Category2: # Of Programs: Not reported WDID: Not reported Reg Measure Id: Not reported Reg Measure Type: Not reported Region: Not reported Order #: Not reported Npdes# CA#: Not reported Major-Minor: Not reported Not reported Npdes Type: Reclamation: Not reported Dredge Fill Fee: Not reported 301H: Not reported Application Fee Amt Received: Not reported

Distance

Elevation Site Database(s) EPA ID Number

## REDWOOD EMPIRE LIFE SUPPORT (Continued)

S100236257

**EDR ID Number** 

Status: Not reported Status Date: Not reported Effective Date: Not reported Expiration/Review Date: Not reported Termination Date: Not reported Not reported WDR Review - Amend: WDR Review - Revise/Renew: Not reported WDR Review - Rescind: Not reported Not reported WDR Review - No Action Required: WDR Review - Pending: Not reported WDR Review - Planned: Not reported Status Enrollee: Not reported Individual/General: Not reported Fee Code: Not reported Direction/Voice: Not reported 223449 Enforcement Id(EID): Region:

Order / Resolution Number: LT940426

Enforcement Action Type: Staff Enforcement Letter

Effective Date: 04/26/1994
Adoption/Issuance Date: Not reported
Achieve Date: Not reported
Termination Date: 04/26/1994
ACL Issuance Date: Not reported
EPL Issuance Date: Not reported
Status: Historical

Title: Enforcement - 1B1SR120NUG Redwood Empire Life Support
Description: REQUESTING SUBMITTAL OF WORKPLAN DEFINING EXTENT OF

CONTAMINATION.

Program: UST

Latest Milestone Completion Date: Not reported

# Of Programs1: 1
Total Assessment Amount: 0
Initial Assessed Amount: 0
Liability \$ Amount: 0
Project \$ Amount: 0
Liability \$ Paid: 0
Project \$ Completed: 0
Total \$ Paid/Completed Amount: 0

 Region:
 1

 Facility Id:
 252226

 Agency Name:
 Not reported

 Place Type:
 Service/Commercial

Place Subtype: Service/Commercial Site, NEC

Facility Type:
All other facilities
Agency Type:
Who f Agencies:
Place Latitude:
Place Longitude:
SIC Code 1:
All other facilities
Not reported
38.429406
-122.710861
4119

SIC Desc 1: Local Passenger Transportation, NEC

SIC Code 2: Not reported SIC Desc 2: Not reported SIC Code 3: Not reported SIC Desc 3: Not reported NAICS Code 1: Not reported Not reported Not reported Naics Code 1: Not reported

Distance
Elevation Site

EDR ID Number
Database(s) EPA ID Number

## REDWOOD EMPIRE LIFE SUPPORT (Continued)

S100236257

NAICS Desc 1: Not reported
NAICS Code 2: Not reported
NAICS Desc 2: Not reported
NAICS Code 3: Not reported
NAICS Desc 3: Not reported

# Of Places: Source Of Facility: Enf Action Design Flow: Not reported Threat To Water Quality: Not reported Complexity: Not reported Pretreatment: Not reported Facility Waste Type: Not reported Facility Waste Type 2: Not reported Facility Waste Type 3: Not reported Facility Waste Type 4: Not reported Program: Not reported Program Category1: Not reported Program Category2: **TANKS** # Of Programs: Not reported WDID: Not reported Reg Measure Id: Not reported Reg Measure Type: Not reported Not reported Region: Order #: Not reported Npdes# CA#: Not reported Major-Minor: Not reported Npdes Type: Not reported Reclamation: Not reported Dredge Fill Fee: Not reported 301H: Not reported Not reported Application Fee Amt Received: Status: Not reported Status Date: Not reported Effective Date: Not reported Expiration/Review Date: Not reported Not reported Termination Date: Not reported WDR Review - Amend: WDR Review - Revise/Renew: Not reported WDR Review - Rescind: Not reported WDR Review - No Action Required: Not reported WDR Review - Pending: Not reported WDR Review - Planned: Not reported Status Enrollee: Not reported Individual/General: Not reported

Region: 1
Order / Resolution Number: LT940722

Fee Code:

Direction/Voice: Enforcement Id(EID):

Enforcement Action Type: Staff Enforcement Letter

Not reported

Not reported

223209

Effective Date: 07/22/1994
Adoption/Issuance Date: Not reported
Achieve Date: Not reported
Termination Date: 07/22/1994
ACL Issuance Date: Not reported
EPL Issuance Date: Not reported
Status: Historical

MAP FINDINGS Map ID Direction

Distance

**EDR ID Number** Elevation Site Database(s) **EPA ID Number** 

### **REDWOOD EMPIRE LIFE SUPPORT (Continued)**

S100236257

Enforcement - 1B1SR120NUG Redwood Empire Life Support Title: REQUESTING SUBMITTAL OF REVISED WORKPLAN. Description:

Program: UST Latest Milestone Completion Date: Not reported

# Of Programs1: **Total Assessment Amount:** 0 Initial Assessed Amount: 0 Liability \$ Amount: 0 Project \$ Amount: 0 Liability \$ Paid: 0 Project \$ Completed: 0

Total \$ Paid/Completed Amount:

Region: Facility Id: 252226 Agency Name: Not reported Place Type: Service/Commercial

Service/Commercial Site, NEC Place Subtype:

0

Facility Type: All other facilities Agency Type: Not reported # Of Agencies: Not reported Place Latitude: 38.429406 Place Longitude: -122.710861

SIC Code 1: 4119

SIC Desc 1: Local Passenger Transportation, NEC

SIC Code 2: Not reported SIC Desc 2: Not reported SIC Code 3: Not reported SIC Desc 3: Not reported NAICS Code 1: Not reported NAICS Desc 1: Not reported NAICS Code 2: Not reported NAICS Desc 2: Not reported NAICS Code 3: Not reported NAICS Desc 3: Not reported

# Of Places:

Source Of Facility: **Enf Action** Design Flow: Not reported Threat To Water Quality: Not reported Complexity: Not reported Pretreatment: Not reported Facility Waste Type: Not reported Facility Waste Type 2: Not reported Facility Waste Type 3: Not reported Facility Waste Type 4: Not reported Not reported Program: Program Category1: Not reported **TANKS** Program Category2: # Of Programs: Not reported WDID: Not reported Not reported Reg Measure Id: Reg Measure Type: Not reported Not reported Region: Order #: Not reported Npdes# CA#: Not reported Maior-Minor: Not reported Npdes Type: Not reported

MAP FINDINGS Map ID

Direction Distance

**EDR ID Number** Elevation Site Database(s) **EPA ID Number** 

## REDWOOD EMPIRE LIFE SUPPORT (Continued)

S100236257

Reclamation: Not reported Dredge Fill Fee: Not reported 301H: Not reported Application Fee Amt Received: Not reported Status: Not reported Status Date: Not reported Effective Date: Not reported Not reported Expiration/Review Date: Termination Date: Not reported WDR Review - Amend: Not reported Not reported WDR Review - Revise/Renew: Not reported WDR Review - Rescind: Not reported WDR Review - No Action Required: WDR Review - Pending: Not reported Not reported WDR Review - Planned: Not reported Status Enrollee: Individual/General: Not reported Fee Code: Not reported Direction/Voice: Not reported Enforcement Id(EID): 225458 Region:

Order / Resolution Number: LT980112

Enforcement Action Type: Staff Enforcement Letter

Effective Date: 01/12/1998 Adoption/Issuance Date: Not reported Achieve Date: Not reported 01/12/1998 Termination Date: ACL Issuance Date: Not reported **EPL Issuance Date:** Not reported Status: Historical

Title: Enforcement - 1B1SR120NUG Redwood Empire Life Support

Description: 13267. REQUESTING SUBMITTAL OF PLAN FOR REVIEW AND COMMENT.

Program:

Latest Milestone Completion Date: Not reported

# Of Programs1: **Total Assessment Amount:** 0 Initial Assessed Amount: 0 Liability \$ Amount: 0 Project \$ Amount: 0 Liability \$ Paid: n Project \$ Completed: 0 Total \$ Paid/Completed Amount:

HIST CORTESE:

CORTESE Region: Facility County Code: 49 Reg By: WBC&D Reg Id: 1B1SR120NUG

Region: **CORTESE** Facility County Code: 49 Reg By: **LTNKA** Reg Id: 1TSR120

NOTIFY 65:

Date Reported: Not reported Map ID MAP FINDINGS
Direction

Distance Elevation Site

Site Database(s) EPA ID Number

## REDWOOD EMPIRE LIFE SUPPORT (Continued)

S100236257

EDR ID Number

Staff Initials: Not reported Board File Number: Not reported Facility Type: Not reported Discharge Date: Not reported Issue Date: Not reported Incident Description: Not reported

Count: 4 records. ORPHAN SUMMARY

City	EDR ID	Site Name	Site Address	Zip	Database(s)
SANTA ROSA	S114639196	KAWANA SPRINGS PIPELINE	KAWANA SPRINGS		RGA LUST
SANTA ROSA	S109447346	KAWANA SPRINGS 6	KAWANA SPRINGS RD	95404	NPDES
SANTA ROSA	S114639198	KAWANA SPRINGS PIPELINE	KAWANA SPRINGS		RGA LUST
SANTA ROSA	S114639197	KAWANA SPRINGS PIPELINE	0 KAWANA SPRINGS		RGA LUST

To maintain currency of the following federal and state databases, EDR contacts the appropriate governmental agency on a monthly or quarterly basis, as required.

**Number of Days to Update:** Provides confirmation that EDR is reporting records that have been updated within 90 days from the date the government agency made the information available to the public.

## STANDARD ENVIRONMENTAL RECORDS

#### Federal NPL site list

NPL: National Priority List

National Priorities List (Superfund). The NPL is a subset of CERCLIS and identifies over 1,200 sites for priority cleanup under the Superfund Program. NPL sites may encompass relatively large areas. As such, EDR provides polygon coverage for over 1,000 NPL site boundaries produced by EPA's Environmental Photographic Interpretation Center (EPIC) and regional EPA offices.

Date of Government Version: 03/07/2016 Source: EPA
Date Data Arrived at EDR: 04/05/2016 Telephone: N/A

Number of Days to Update: 10 Next Scheduled EDR Contact: 01/16/2017
Data Release Frequency: Quarterly

**NPL Site Boundaries** 

Sources

EPA's Environmental Photographic Interpretation Center (EPIC)

Telephone: 202-564-7333

EPA Region 1 EPA Region 6

Telephone 617-918-1143 Telephone: 214-655-6659

EPA Region 3 EPA Region 7

Telephone 215-814-5418 Telephone: 913-551-7247

EPA Region 4 EPA Region 8

Telephone 404-562-8033 Telephone: 303-312-6774

EPA Region 5 EPA Region 9

Telephone 312-886-6686 Telephone: 415-947-4246

EPA Region 10

Telephone 206-553-8665

Proposed NPL: Proposed National Priority List Sites

A site that has been proposed for listing on the National Priorities List through the issuance of a proposed rule in the Federal Register. EPA then accepts public comments on the site, responds to the comments, and places on the NPL those sites that continue to meet the requirements for listing.

Date of Government Version: 03/07/2016 Source: EPA
Date Data Arrived at EDR: 04/05/2016 Telephone: N/A

Number of Days to Update: 10 Next Scheduled EDR Contact: 01/16/2017
Data Release Frequency: Quarterly

NPL LIENS: Federal Superfund Liens

Federal Superfund Liens. Under the authority granted the USEPA by CERCLA of 1980, the USEPA has the authority to file liens against real property in order to recover remedial action expenditures or when the property owner received notification of potential liability. USEPA compiles a listing of filed notices of Superfund Liens.

Date of Government Version: 10/15/1991 Date Data Arrived at EDR: 02/02/1994 Date Made Active in Reports: 03/30/1994

Number of Days to Update: 56

Source: EPA Telephone: 202-564-4267 Last EDR Contact: 08/15/2011

Next Scheduled EDR Contact: 11/28/2011 Data Release Frequency: No Update Planned

#### Federal Delisted NPL site list

Delisted NPL: National Priority List Deletions

The National Oil and Hazardous Substances Pollution Contingency Plan (NCP) establishes the criteria that the EPA uses to delete sites from the NPL. In accordance with 40 CFR 300.425.(e), sites may be deleted from the NPL where no further response is appropriate.

Date of Government Version: 03/07/2016 Date Data Arrived at EDR: 04/05/2016 Date Made Active in Reports: 04/15/2016

Number of Days to Update: 10

Source: EPA Telephone: N/A

Last EDR Contact: 10/05/2016

Next Scheduled EDR Contact: 01/16/2017 Data Release Frequency: Quarterly

#### Federal CERCLIS list

FEDERAL FACILITY: Federal Facility Site Information listing

A listing of National Priority List (NPL) and Base Realignment and Closure (BRAC) sites found in the Comprehensive Environmental Response, Compensation and Liability Information System (CERCLIS) Database where EPA Federal Facilities Restoration and Reuse Office is involved in cleanup activities.

Date of Government Version: 09/14/2016 Date Data Arrived at EDR: 10/04/2016 Date Made Active in Reports: 10/21/2016

Number of Days to Update: 17

Source: Environmental Protection Agency

Telephone: 703-603-8704 Last EDR Contact: 10/04/2016

Next Scheduled EDR Contact: 01/16/2017 Data Release Frequency: Varies

### SEMS: Superfund Enterprise Management System

SEMS (Superfund Enterprise Management System) tracks hazardous waste sites, potentially hazardous waste sites, and remedial activities performed in support of EPA's Superfund Program across the United States. The list was formerly know as CERCLIS, renamed to SEMS by the EPA in 2015. The list contains data on potentially hazardous waste sites that have been reported to the USEPA by states, municipalities, private companies and private persons, pursuant to Section 103 of the Comprehensive Environmental Response, Compensation, and Liability Act (CERCLA). This dataset also contains sites which are either proposed to or on the National Priorities List (NPL) and the sites which are in the screening and assessment phase for possible inclusion on the NPL.

Date of Government Version: 03/07/2016 Date Data Arrived at EDR: 04/05/2016 Date Made Active in Reports: 04/15/2016

Number of Days to Update: 10

Source: EPA

Telephone: 800-424-9346 Last EDR Contact: 10/20/2016

Next Scheduled EDR Contact: 01/30/2017 Data Release Frequency: Quarterly

## Federal CERCLIS NFRAP site list

SEMS-ARCHIVE: Superfund Enterprise Management System Archive

SEMS-ARCHIVE (Superfund Enterprise Management System Archive) tracks sites that have no further interest under the Federal Superfund Program based on available information. The list was formerly known as the CERCLIS-NFRAP, renamed to SEMS ARCHIVE by the EPA in 2015. EPA may perform a minimal level of assessment work at a site while it is archived if site conditions change and/or new information becomes available. Archived sites have been removed and archived from the inventory of SEMS sites. Archived status indicates that, to the best of EPA's knowledge, assessment at a site has been completed and that EPA has determined no further steps will be taken to list the site on the National Priorities List (NPL), unless information indicates this decision was not appropriate or other considerations require a recommendation for listing at a later time. The decision does not necessarily mean that there is no hazard associated with a given site; it only means that based upon available information, the location is not judged to be potential NPL site.

Date of Government Version: 03/07/2016 Date Data Arrived at EDR: 04/05/2016 Date Made Active in Reports: 04/15/2016

Number of Days to Update: 10

Source: EPA

Telephone: 800-424-9346 Last EDR Contact: 10/20/2016

Next Scheduled EDR Contact: 01/30/2017 Data Release Frequency: Quarterly

### Federal RCRA CORRACTS facilities list

CORRACTS: Corrective Action Report

CORRACTS identifies hazardous waste handlers with RCRA corrective action activity.

Date of Government Version: 06/27/2016 Date Data Arrived at EDR: 06/30/2016 Date Made Active in Reports: 09/02/2016

Number of Days to Update: 64

Source: EPA

Telephone: 800-424-9346 Last EDR Contact: 09/28/2016

Next Scheduled EDR Contact: 01/09/2017 Data Release Frequency: Quarterly

#### Federal RCRA non-CORRACTS TSD facilities list

RCRA-TSDF: RCRA - Treatment, Storage and Disposal

RCRAInfo is EPA's comprehensive information system, providing access to data supporting the Resource Conservation and Recovery Act (RCRA) of 1976 and the Hazardous and Solid Waste Amendments (HSWA) of 1984. The database includes selective information on sites which generate, transport, store, treat and/or dispose of hazardous waste as defined by the Resource Conservation and Recovery Act (RCRA). Transporters are individuals or entities that move hazardous waste from the generator offsite to a facility that can recycle, treat, store, or dispose of the waste. TSDFs treat, store, or dispose of the waste.

Date of Government Version: 06/21/2016 Date Data Arrived at EDR: 06/30/2016 Date Made Active in Reports: 09/02/2016

Number of Days to Update: 64

Source: Environmental Protection Agency

Telephone: (415) 495-8895 Last EDR Contact: 09/28/2016

Next Scheduled EDR Contact: 01/09/2017 Data Release Frequency: Quarterly

## Federal RCRA generators list

RCRA-LQG: RCRA - Large Quantity Generators

RCRAInfo is EPA's comprehensive information system, providing access to data supporting the Resource Conservation and Recovery Act (RCRA) of 1976 and the Hazardous and Solid Waste Amendments (HSWA) of 1984. The database includes selective information on sites which generate, transport, store, treat and/or dispose of hazardous waste as defined by the Resource Conservation and Recovery Act (RCRA). Large quantity generators (LQGs) generate over 1,000 kilograms (kg) of hazardous waste, or over 1 kg of acutely hazardous waste per month.

Date of Government Version: 06/21/2016 Date Data Arrived at EDR: 06/30/2016 Date Made Active in Reports: 09/02/2016

Number of Days to Update: 64

Source: Environmental Protection Agency

Telephone: (415) 495-8895 Last EDR Contact: 09/28/2016

Next Scheduled EDR Contact: 01/09/2017 Data Release Frequency: Quarterly

#### RCRA-SQG: RCRA - Small Quantity Generators

RCRAInfo is EPA's comprehensive information system, providing access to data supporting the Resource Conservation and Recovery Act (RCRA) of 1976 and the Hazardous and Solid Waste Amendments (HSWA) of 1984. The database includes selective information on sites which generate, transport, store, treat and/or dispose of hazardous waste as defined by the Resource Conservation and Recovery Act (RCRA). Small quantity generators (SQGs) generate between 100 kg and 1,000 kg of hazardous waste per month.

Date of Government Version: 06/21/2016 Date Data Arrived at EDR: 06/30/2016 Date Made Active in Reports: 09/02/2016

Number of Days to Update: 64

Source: Environmental Protection Agency

Telephone: (415) 495-8895 Last EDR Contact: 09/28/2016

Next Scheduled EDR Contact: 01/09/2017 Data Release Frequency: Quarterly

### RCRA-CESQG: RCRA - Conditionally Exempt Small Quantity Generators

RCRAInfo is EPA's comprehensive information system, providing access to data supporting the Resource Conservation and Recovery Act (RCRA) of 1976 and the Hazardous and Solid Waste Amendments (HSWA) of 1984. The database includes selective information on sites which generate, transport, store, treat and/or dispose of hazardous waste as defined by the Resource Conservation and Recovery Act (RCRA). Conditionally exempt small quantity generators (CESQGs) generate less than 100 kg of hazardous waste, or less than 1 kg of acutely hazardous waste per month.

Date of Government Version: 06/21/2016 Date Data Arrived at EDR: 06/30/2016 Date Made Active in Reports: 09/02/2016

Number of Days to Update: 64

Source: Environmental Protection Agency

Telephone: (415) 495-8895 Last EDR Contact: 09/28/2016

Next Scheduled EDR Contact: 01/09/2017 Data Release Frequency: Varies

### Federal institutional controls / engineering controls registries

#### LUCIS: Land Use Control Information System

LUCIS contains records of land use control information pertaining to the former Navy Base Realignment and Closure properties.

Date of Government Version: 05/28/2015 Date Data Arrived at EDR: 05/29/2015 Date Made Active in Reports: 06/11/2015

Number of Days to Update: 13

Source: Department of the Navy Telephone: 843-820-7326 Last EDR Contact: 11/18/2016

Next Scheduled EDR Contact: 02/27/2017 Data Release Frequency: Varies

#### US ENG CONTROLS: Engineering Controls Sites List

A listing of sites with engineering controls in place. Engineering controls include various forms of caps, building foundations, liners, and treatment methods to create pathway elimination for regulated substances to enter environmental media or effect human health.

Date of Government Version: 05/09/2016 Date Data Arrived at EDR: 06/01/2016 Date Made Active in Reports: 09/02/2016

Number of Days to Update: 93

Source: Environmental Protection Agency

Telephone: 703-603-0695 Last EDR Contact: 11/29/2016

Next Scheduled EDR Contact: 03/13/2017 Data Release Frequency: Varies

### US INST CONTROL: Sites with Institutional Controls

A listing of sites with institutional controls in place. Institutional controls include administrative measures, such as groundwater use restrictions, construction restrictions, property use restrictions, and post remediation care requirements intended to prevent exposure to contaminants remaining on site. Deed restrictions are generally required as part of the institutional controls.

Date of Government Version: 05/09/2016 Date Data Arrived at EDR: 06/01/2016 Date Made Active in Reports: 09/02/2016

Number of Days to Update: 93

Source: Environmental Protection Agency

Telephone: 703-603-0695 Last EDR Contact: 11/29/2016

Next Scheduled EDR Contact: 03/13/2017 Data Release Frequency: Varies

#### Federal ERNS list

ERNS: Emergency Response Notification System

Emergency Response Notification System. ERNS records and stores information on reported releases of oil and hazardous substances.

Date of Government Version: 09/26/2016 Date Data Arrived at EDR: 09/29/2016 Date Made Active in Reports: 11/11/2016

Number of Days to Update: 43

Source: National Response Center, United States Coast Guard

Telephone: 202-267-2180 Last EDR Contact: 09/29/2016

Next Scheduled EDR Contact: 01/09/2017 Data Release Frequency: Annually

### State- and tribal - equivalent NPL

RESPONSE: State Response Sites

Identifies confirmed release sites where DTSC is involved in remediation, either in a lead or oversight capacity.

These confirmed release sites are generally high-priority and high potential risk.

Date of Government Version: 08/01/2016 Date Data Arrived at EDR: 08/02/2016 Date Made Active in Reports: 10/05/2016

Number of Days to Update: 64

Source: Department of Toxic Substances Control

Telephone: 916-323-3400 Last EDR Contact: 11/01/2016

Next Scheduled EDR Contact: 02/13/2017 Data Release Frequency: Quarterly

### State- and tribal - equivalent CERCLIS

**ENVIROSTOR:** EnviroStor Database

The Department of Toxic Substances Control's (DTSC's) Site Mitigation and Brownfields Reuse Program's (SMBRP's) EnviroStor database identifes sites that have known contamination or sites for which there may be reasons to investigate further. The database includes the following site types: Federal Superfund sites (National Priorities List (NPL)); State Response, including Military Facilities and State Superfund; Voluntary Cleanup; and School sites. EnviroStor provides similar information to the information that was available in CalSites, and provides additional site information, including, but not limited to, identification of formerly-contaminated properties that have been released for reuse, properties where environmental deed restrictions have been recorded to prevent inappropriate land uses, and risk characterization information that is used to assess potential impacts to public health and the environment at contaminated sites.

Date of Government Version: 08/01/2016 Date Data Arrived at EDR: 08/02/2016 Date Made Active in Reports: 10/05/2016

Number of Days to Update: 64

Source: Department of Toxic Substances Control

Telephone: 916-323-3400 Last EDR Contact: 11/01/2016

Next Scheduled EDR Contact: 02/13/2017 Data Release Frequency: Quarterly

### State and tribal landfill and/or solid waste disposal site lists

SWF/LF (SWIS): Solid Waste Information System

Active, Closed and Inactive Landfills. SWF/LF records typically contain an inventory of solid waste disposal facilities or landfills. These may be active or inactive facilities or open dumps that failed to meet RCRA Section 4004 criteria for solid waste landfills or disposal sites.

Date of Government Version: 08/15/2016 Date Data Arrived at EDR: 08/16/2016 Date Made Active in Reports: 10/05/2016

Number of Days to Update: 50

Source: Department of Resources Recycling and Recovery

Telephone: 916-341-6320 Last EDR Contact: 11/15/2016

Next Scheduled EDR Contact: 02/27/2017 Data Release Frequency: Quarterly

## State and tribal leaking storage tank lists

LUST REG 6L: Leaking Underground Storage Tank Case Listing

For more current information, please refer to the State Water Resources Control Board's LUST database.

Date of Government Version: 09/09/2003 Date Data Arrived at EDR: 09/10/2003 Date Made Active in Reports: 10/07/2003

Number of Days to Update: 27

Source: California Regional Water Quality Control Board Lahontan Region (6)

Telephone: 530-542-5572 Last EDR Contact: 09/12/2011

Next Scheduled EDR Contact: 12/26/2011 Data Release Frequency: No Update Planned

LUST: Geotracker's Leaking Underground Fuel Tank Report

Leaking Underground Storage Tank (LUST) Sites included in GeoTracker. GeoTracker is the Water Boards data management system for sites that impact, or have the potential to impact, water quality in California, with emphasis on groundwater.

Date of Government Version: 09/12/2016 Date Data Arrived at EDR: 09/13/2016 Date Made Active in Reports: 10/14/2016

Number of Days to Update: 31

Source: State Water Resources Control Board

Telephone: see region list Last EDR Contact: 11/01/2016

Next Scheduled EDR Contact: 12/26/2016 Data Release Frequency: Quarterly

LUST REG 9: Leaking Underground Storage Tank Report

Orange, Riverside, San Diego counties. For more current information, please refer to the State Water Resources

Control Board's LUST database.

Date of Government Version: 03/01/2001 Date Data Arrived at EDR: 04/23/2001 Date Made Active in Reports: 05/21/2001

Number of Days to Update: 28

Source: California Regional Water Quality Control Board San Diego Region (9)

Telephone: 858-637-5595 Last EDR Contact: 09/26/2011

Next Scheduled EDR Contact: 01/09/2012 Data Release Frequency: No Update Planned

LUST REG 8: Leaking Underground Storage Tanks

California Regional Water Quality Control Board Santa Ana Region (8). For more current information, please refer to the State Water Resources Control Board's LUST database.

Date of Government Version: 02/14/2005 Date Data Arrived at EDR: 02/15/2005 Date Made Active in Reports: 03/28/2005

Number of Days to Update: 41

Source: California Regional Water Quality Control Board Santa Ana Region (8)

Telephone: 909-782-4496 Last EDR Contact: 08/15/2011

Next Scheduled EDR Contact: 11/28/2011 Data Release Frequency: Varies

LUST REG 7: Leaking Underground Storage Tank Case Listing

Leaking Underground Storage Tank locations. Imperial, Riverside, San Diego, Santa Barbara counties.

Date of Government Version: 02/26/2004 Date Data Arrived at EDR: 02/26/2004 Date Made Active in Reports: 03/24/2004

Number of Days to Update: 27

/2004 Last ED

Last EDR Contact: 08/01/2011 Next Scheduled EDR Contact: 11/14/2011

Data Release Frequency: No Update Planned

LUST REG 6V: Leaking Underground Storage Tank Case Listing

Leaking Underground Storage Tank locations. Inyo, Kern, Los Angeles, Mono, San Bernardino counties.

Date of Government Version: 06/07/2005 Date Data Arrived at EDR: 06/07/2005 Date Made Active in Reports: 06/29/2005

Number of Days to Update: 22

Source: California Regional Water Quality Control Board Victorville Branch Office (6)

Source: California Regional Water Quality Control Board Colorado River Basin Region (7)

Telephone: 760-241-7365 Last EDR Contact: 09/12/2011

Telephone: 760-776-8943

Next Scheduled EDR Contact: 12/26/2011 Data Release Frequency: No Update Planned

LUST REG 5: Leaking Underground Storage Tank Database

Leaking Underground Storage Tank locations. Alameda, Alpine, Amador, Butte, Colusa, Contra Costa, Calveras, El Dorado, Fresno, Glenn, Kern, Kings, Lake, Lassen, Madera, Mariposa, Merced, Modoc, Napa, Nevada, Placer, Plumas, Sacramento, San Joaquin, Shasta, Solano, Stanislaus, Sutter, Tehama, Tulare, Tuolumne, Yolo, Yuba counties.

Date of Government Version: 07/01/2008 Date Data Arrived at EDR: 07/22/2008 Date Made Active in Reports: 07/31/2008

Number of Days to Update: 9

Source: California Regional Water Quality Control Board Central Valley Region (5)

Telephone: 916-464-4834 Last EDR Contact: 07/01/2011

Next Scheduled EDR Contact: 10/17/2011 Data Release Frequency: No Update Planned

LUST REG 4: Underground Storage Tank Leak List

Los Angeles, Ventura counties. For more current information, please refer to the State Water Resources Control

Board's LUST database.

Date of Government Version: 09/07/2004 Date Data Arrived at EDR: 09/07/2004 Date Made Active in Reports: 10/12/2004

Number of Days to Update: 35

Source: California Regional Water Quality Control Board Los Angeles Region (4)

Telephone: 213-576-6710 Last EDR Contact: 09/06/2011

Next Scheduled EDR Contact: 12/19/2011
Data Release Frequency: No Update Planned

LUST REG 3: Leaking Underground Storage Tank Database

Leaking Underground Storage Tank locations. Monterey, San Benito, San Luis Obispo, Santa Barbara, Santa Cruz counties.

Date of Government Version: 05/19/2003 Date Data Arrived at EDR: 05/19/2003 Date Made Active in Reports: 06/02/2003

Number of Days to Update: 14

Source: California Regional Water Quality Control Board Central Coast Region (3) Telephone: 805-542-4786

Telephone: 805-542-4786 Last EDR Contact: 07/18/2011

Next Scheduled EDR Contact: 10/31/2011 Data Release Frequency: No Update Planned

LUST REG 2: Fuel Leak List

Leaking Underground Storage Tank locations. Alameda, Contra Costa, Marin, Napa, San Francisco, San Mateo, Santa

Clara, Solano, Sonoma counties.

Date of Government Version: 09/30/2004 Date Data Arrived at EDR: 10/20/2004 Date Made Active in Reports: 11/19/2004

Number of Days to Update: 30

Source: California Regional Water Quality Control Board San Francisco Bay Region (2)

Telephone: 510-622-2433 Last EDR Contact: 09/19/2011

Next Scheduled EDR Contact: 01/02/2012 Data Release Frequency: Quarterly

LUST REG 1: Active Toxic Site Investigation

Del Norte, Humboldt, Lake, Mendocino, Modoc, Siskiyou, Sonoma, Trinity counties. For more current information,

please refer to the State Water Resources Control Board's LUST database.

Date of Government Version: 02/01/2001 Date Data Arrived at EDR: 02/28/2001 Date Made Active in Reports: 03/29/2001

Number of Days to Update: 29

Source: California Regional Water Quality Control Board North Coast (1)

Telephone: 707-570-3769 Last EDR Contact: 08/01/2011

Next Scheduled EDR Contact: 11/14/2011 Data Release Frequency: No Update Planned

INDIAN LUST R7: Leaking Underground Storage Tanks on Indian Land

LUSTs on Indian land in Iowa, Kansas, and Nebraska

Date of Government Version: 10/09/2015 Date Data Arrived at EDR: 02/12/2016 Date Made Active in Reports: 06/03/2016

Number of Days to Update: 112

Source: EPA Region 7 Telephone: 913-551-7003 Last EDR Contact: 10/28/2016

Next Scheduled EDR Contact: 02/06/2017 Data Release Frequency: Varies

INDIAN LUST R8: Leaking Underground Storage Tanks on Indian Land

LUSTs on Indian land in Colorado, Montana, North Dakota, South Dakota, Utah and Wyoming.

Date of Government Version: 10/13/2015 Date Data Arrived at EDR: 10/23/2015 Date Made Active in Reports: 02/18/2016 Number of Days to Update: 118 Source: EPA Region 8 Telephone: 303-312-6271 Last EDR Contact: 10/28/2016

Next Scheduled EDR Contact: 02/06/2017 Data Release Frequency: Quarterly

INDIAN LUST R9: Leaking Underground Storage Tanks on Indian Land LUSTs on Indian land in Arizona, California, New Mexico and Nevada

Date of Government Version: 02/25/2016 Date Data Arrived at EDR: 04/27/2016 Date Made Active in Reports: 06/03/2016

Number of Days to Update: 37

Source: Environmental Protection Agency

Telephone: 415-972-3372 Last EDR Contact: 10/28/2016

Next Scheduled EDR Contact: 02/06/2017 Data Release Frequency: Quarterly

INDIAN LUST R10: Leaking Underground Storage Tanks on Indian Land LUSTs on Indian land in Alaska, Idaho, Oregon and Washington.

Date of Government Version: 01/07/2016 Date Data Arrived at EDR: 01/08/2016 Date Made Active in Reports: 02/18/2016

Number of Days to Update: 41

Source: EPA Region 10 Telephone: 206-553-2857 Last EDR Contact: 10/28/2016

Next Scheduled EDR Contact: 02/06/2017 Data Release Frequency: Quarterly

INDIAN LUST R1: Leaking Underground Storage Tanks on Indian Land
A listing of leaking underground storage tank locations on Indian Land.

Date of Government Version: 10/27/2015 Date Data Arrived at EDR: 10/29/2015 Date Made Active in Reports: 01/04/2016

Number of Days to Update: 67

Source: EPA Region 1 Telephone: 617-918-1313 Last EDR Contact: 10/28/2016

Next Scheduled EDR Contact: 02/06/2017 Data Release Frequency: Varies

INDIAN LUST R4: Leaking Underground Storage Tanks on Indian Land LUSTs on Indian land in Florida, Mississippi and North Carolina.

Date of Government Version: 02/05/2016 Date Data Arrived at EDR: 04/29/2016 Date Made Active in Reports: 06/03/2016

Number of Days to Update: 35

Source: EPA Region 4 Telephone: 404-562-8677 Last EDR Contact: 10/28/2016

Next Scheduled EDR Contact: 02/06/2017 Data Release Frequency: Semi-Annually

INDIAN LUST R5: Leaking Underground Storage Tanks on Indian Land

Leaking underground storage tanks located on Indian Land in Michigan, Minnesota and Wisconsin.

Date of Government Version: 02/17/2016 Date Data Arrived at EDR: 04/27/2016 Date Made Active in Reports: 06/03/2016

Number of Days to Update: 37

Source: EPA, Region 5 Telephone: 312-886-7439 Last EDR Contact: 10/28/2016

Next Scheduled EDR Contact: 02/06/2017 Data Release Frequency: Varies

INDIAN LUST R6: Leaking Underground Storage Tanks on Indian Land

LUSTs on Indian land in New Mexico and Oklahoma.

Date of Government Version: 12/11/2015 Date Data Arrived at EDR: 02/19/2016 Date Made Active in Reports: 06/03/2016

Number of Days to Update: 105

Source: EPA Region 6 Telephone: 214-665-6597 Last EDR Contact: 10/28/2016

Next Scheduled EDR Contact: 02/06/2017 Data Release Frequency: Varies

SLIC: Statewide SLIC Cases

Cleanup Program Sites (CPS; also known as Site Cleanups [SC] and formerly known as Spills, Leaks, Investigations, and Cleanups [SLIC] sites) included in GeoTracker. GeoTracker is the Water Boards data management system for sites that impact, or have the potential to impact, water quality in California, with emphasis on groundwater.

Date of Government Version: 09/12/2016 Date Data Arrived at EDR: 09/13/2016 Date Made Active in Reports: 10/14/2016

Number of Days to Update: 31

Source: State Water Resources Control Board Telephone: 866-480-1028

Last EDR Contact: 11/01/2016 Next Scheduled EDR Contact: 12/26/2016

Data Release Frequency: Varies

SLIC REG 1: Active Toxic Site Investigations

The SLIC (Spills, Leaks, Investigations and Cleanup) program is designed to protect and restore water quality

from spills, leaks, and similar discharges.

Date of Government Version: 04/03/2003 Date Data Arrived at EDR: 04/07/2003 Date Made Active in Reports: 04/25/2003

Number of Days to Update: 18

Source: California Regional Water Quality Control Board, North Coast Region (1)

Telephone: 707-576-2220 Last EDR Contact: 08/01/2011

Next Scheduled EDR Contact: 11/14/2011 Data Release Frequency: No Update Planned

SLIC REG 2: Spills, Leaks, Investigation & Cleanup Cost Recovery Listing

The SLIC (Spills, Leaks, Investigations and Cleanup) program is designed to protect and restore water quality

from spills, leaks, and similar discharges.

Date of Government Version: 09/30/2004 Date Data Arrived at EDR: 10/20/2004 Date Made Active in Reports: 11/19/2004

Number of Days to Update: 30

Source: Regional Water Quality Control Board San Francisco Bay Region (2)

Telephone: 510-286-0457 Last EDR Contact: 09/19/2011

Next Scheduled EDR Contact: 01/02/2012 Data Release Frequency: Quarterly

SLIC REG 3: Spills, Leaks, Investigation & Cleanup Cost Recovery Listing

The SLIC (Spills, Leaks, Investigations and Cleanup) program is designed to protect and restore water quality

from spills, leaks, and similar discharges.

Date of Government Version: 05/18/2006 Date Data Arrived at EDR: 05/18/2006 Date Made Active in Reports: 06/15/2006

Number of Days to Update: 28

Source: California Regional Water Quality Control Board Central Coast Region (3)

Telephone: 805-549-3147 Last EDR Contact: 07/18/2011

Next Scheduled EDR Contact: 10/31/2011 Data Release Frequency: Semi-Annually

SLIC REG 4: Spills, Leaks, Investigation & Cleanup Cost Recovery Listing

The SLIC (Spills, Leaks, Investigations and Cleanup) program is designed to protect and restore water quality

from spills, leaks, and similar discharges.

Date of Government Version: 11/17/2004 Date Data Arrived at EDR: 11/18/2004 Date Made Active in Reports: 01/04/2005

Number of Days to Update: 47

Source: Region Water Quality Control Board Los Angeles Region (4)

Telephone: 213-576-6600 Last EDR Contact: 07/01/2011

Next Scheduled EDR Contact: 10/17/2011

Data Release Frequency: Varies

SLIC REG 5: Spills, Leaks, Investigation & Cleanup Cost Recovery Listing

The SLIC (Spills, Leaks, Investigations and Cleanup) program is designed to protect and restore water quality

from spills, leaks, and similar discharges.

Date of Government Version: 04/01/2005 Date Data Arrived at EDR: 04/05/2005 Date Made Active in Reports: 04/21/2005

Number of Days to Update: 16

Source: Regional Water Quality Control Board Central Valley Region (5)

Telephone: 916-464-3291 Last EDR Contact: 09/12/2011

Next Scheduled EDR Contact: 12/26/2011 Data Release Frequency: Semi-Annually

SLIC REG 6V: Spills, Leaks, Investigation & Cleanup Cost Recovery Listing

The SLIC (Spills, Leaks, Investigations and Cleanup) program is designed to protect and restore water quality

from spills, leaks, and similar discharges.

Date of Government Version: 05/24/2005 Date Data Arrived at EDR: 05/25/2005 Date Made Active in Reports: 06/16/2005

Number of Days to Update: 22

Source: Regional Water Quality Control Board, Victorville Branch

Telephone: 619-241-6583 Last EDR Contact: 08/15/2011

Next Scheduled EDR Contact: 11/28/2011 Data Release Frequency: Semi-Annually

SLIC REG 6L: SLIC Sites

The SLIC (Spills, Leaks, Investigations and Cleanup) program is designed to protect and restore water quality

from spills, leaks, and similar discharges.

Date of Government Version: 09/07/2004 Date Data Arrived at EDR: 09/07/2004 Date Made Active in Reports: 10/12/2004

Number of Days to Update: 35

Source: California Regional Water Quality Control Board, Lahontan Region

Telephone: 530-542-5574 Last EDR Contact: 08/15/2011

Next Scheduled EDR Contact: 11/28/2011 Data Release Frequency: No Update Planned

SLIC REG 7: SLIC List

The SLIC (Spills, Leaks, Investigations and Cleanup) program is designed to protect and restore water quality

from spills, leaks, and similar discharges.

Date of Government Version: 11/24/2004 Date Data Arrived at EDR: 11/29/2004 Date Made Active in Reports: 01/04/2005

Number of Days to Update: 36

Source: California Regional Quality Control Board, Colorado River Basin Region

Telephone: 760-346-7491 Last EDR Contact: 08/01/2011

Next Scheduled EDR Contact: 11/14/2011 Data Release Frequency: No Update Planned

SLIC REG 8: Spills, Leaks, Investigation & Cleanup Cost Recovery Listing

The SLIC (Spills, Leaks, Investigations and Cleanup) program is designed to protect and restore water quality

from spills, leaks, and similar discharges.

Date of Government Version: 04/03/2008 Date Data Arrived at EDR: 04/03/2008 Date Made Active in Reports: 04/14/2008

Number of Days to Update: 11

Source: California Region Water Quality Control Board Santa Ana Region (8)

Telephone: 951-782-3298 Last EDR Contact: 09/12/2011

Next Scheduled EDR Contact: 12/26/2011 Data Release Frequency: Semi-Annually

SLIC REG 9: Spills, Leaks, Investigation & Cleanup Cost Recovery Listing

The SLIC (Spills, Leaks, Investigations and Cleanup) program is designed to protect and restore water quality

from spills, leaks, and similar discharges.

Date of Government Version: 09/10/2007 Date Data Arrived at EDR: 09/11/2007 Date Made Active in Reports: 09/28/2007

Number of Days to Update: 17

Source: California Regional Water Quality Control Board San Diego Region (9)

Telephone: 858-467-2980 Last EDR Contact: 08/08/2011

Next Scheduled EDR Contact: 11/21/2011 Data Release Frequency: Annually

#### State and tribal registered storage tank lists

FEMA UST: Underground Storage Tank Listing

A listing of all FEMA owned underground storage tanks.

Date of Government Version: 01/01/2010 Date Data Arrived at EDR: 02/16/2010 Date Made Active in Reports: 04/12/2010

Number of Days to Update: 55

Source: FEMA

Telephone: 202-646-5797 Last EDR Contact: 10/11/2016

Next Scheduled EDR Contact: 01/23/2017 Data Release Frequency: Varies

UST: Active UST Facilities

Active UST facilities gathered from the local regulatory agencies

Date of Government Version: 09/12/2016 Date Data Arrived at EDR: 09/14/2016 Date Made Active in Reports: 10/14/2016

Number of Days to Update: 30

Source: SWRCB Telephone: 916-341-5851 Last EDR Contact: 09/14/2016

Next Scheduled EDR Contact: 12/26/2016 Data Release Frequency: Semi-Annually

AST: Aboveground Petroleum Storage Tank Facilities

A listing of aboveground storage tank petroleum storage tank locations.

Date of Government Version: 07/06/2016 Date Data Arrived at EDR: 07/12/2016 Date Made Active in Reports: 09/19/2016

Number of Days to Update: 69

Source: California Environmental Protection Agency

Telephone: 916-327-5092 Last EDR Contact: 11/21/2016

Next Scheduled EDR Contact: 01/09/2017 Data Release Frequency: Quarterly

INDIAN UST R10: Underground Storage Tanks on Indian Land

The Indian Underground Storage Tank (UST) database provides information about underground storage tanks on Indian land in EPA Region 10 (Alaska, Idaho, Oregon, Washington, and Tribal Nations).

Date of Government Version: 01/07/2016 Date Data Arrived at EDR: 01/08/2016 Date Made Active in Reports: 02/18/2016

Number of Days to Update: 41

Source: EPA Region 10 Telephone: 206-553-2857 Last EDR Contact: 10/28/2016

Next Scheduled EDR Contact: 02/06/2017 Data Release Frequency: Quarterly

INDIAN UST R9: Underground Storage Tanks on Indian Land

The Indian Underground Storage Tank (UST) database provides information about underground storage tanks on Indian land in EPA Region 9 (Arizona, California, Hawaii, Nevada, the Pacific Islands, and Tribal Nations).

Date of Government Version: 02/25/2016 Date Data Arrived at EDR: 04/27/2016 Date Made Active in Reports: 06/03/2016

Number of Days to Update: 37

Source: EPA Region 9 Telephone: 415-972-3368 Last EDR Contact: 10/28/2016

Next Scheduled EDR Contact: 02/06/2017 Data Release Frequency: Quarterly

INDIAN UST R8: Underground Storage Tanks on Indian Land

The Indian Underground Storage Tank (UST) database provides information about underground storage tanks on Indian land in EPA Region 8 (Colorado, Montana, North Dakota, South Dakota, Utah, Wyoming and 27 Tribal Nations).

Date of Government Version: 01/26/2016 Date Data Arrived at EDR: 02/05/2016 Date Made Active in Reports: 06/03/2016

Number of Days to Update: 119

Source: EPA Region 8 Telephone: 303-312-6137 Last EDR Contact: 10/28/2016

Next Scheduled EDR Contact: 02/06/2017 Data Release Frequency: Quarterly

INDIAN UST R7: Underground Storage Tanks on Indian Land

The Indian Underground Storage Tank (UST) database provides information about underground storage tanks on Indian land in EPA Region 7 (Iowa, Kansas, Missouri, Nebraska, and 9 Tribal Nations).

Date of Government Version: 09/23/2014 Date Data Arrived at EDR: 11/25/2014 Date Made Active in Reports: 01/29/2015

Number of Days to Update: 65

Source: EPA Region 7 Telephone: 913-551-7003 Last EDR Contact: 10/28/2016

Next Scheduled EDR Contact: 02/06/2017 Data Release Frequency: Varies

INDIAN UST R6: Underground Storage Tanks on Indian Land

The Indian Underground Storage Tank (UST) database provides information about underground storage tanks on Indian land in EPA Region 6 (Louisiana, Arkansas, Oklahoma, New Mexico, Texas and 65 Tribes).

Date of Government Version: 12/03/2015 Date Data Arrived at EDR: 02/04/2016 Date Made Active in Reports: 06/03/2016

Number of Days to Update: 120

Source: EPA Region 6 Telephone: 214-665-7591 Last EDR Contact: 10/28/2016

Next Scheduled EDR Contact: 02/06/2017 Data Release Frequency: Semi-Annually

INDIAN UST R1: Underground Storage Tanks on Indian Land

The Indian Underground Storage Tank (UST) database provides information about underground storage tanks on Indian land in EPA Region 1 (Connecticut, Maine, Massachusetts, New Hampshire, Rhode Island, Vermont and ten Tribal Nations).

Date of Government Version: 10/20/2015 Date Data Arrived at EDR: 10/29/2015 Date Made Active in Reports: 01/04/2016

Number of Days to Update: 67

Source: EPA, Region 1 Telephone: 617-918-1313 Last EDR Contact: 10/28/2016

Next Scheduled EDR Contact: 02/06/2017 Data Release Frequency: Varies

INDIAN UST R4: Underground Storage Tanks on Indian Land

The Indian Underground Storage Tank (UST) database provides information about underground storage tanks on Indian land in EPA Region 4 (Alabama, Florida, Georgia, Kentucky, Mississippi, North Carolina, South Carolina, Tennessee and Tribal Nations)

Date of Government Version: 02/05/2016 Date Data Arrived at EDR: 04/29/2016 Date Made Active in Reports: 06/03/2016

Number of Days to Update: 35

Source: EPA Region 4 Telephone: 404-562-9424 Last EDR Contact: 10/28/2016

Next Scheduled EDR Contact: 02/06/2017 Data Release Frequency: Semi-Annually

INDIAN UST R5: Underground Storage Tanks on Indian Land

The Indian Underground Storage Tank (UST) database provides information about underground storage tanks on Indian land in EPA Region 5 (Michigan, Minnesota and Wisconsin and Tribal Nations).

Date of Government Version: 11/05/2015 Date Data Arrived at EDR: 11/13/2015 Date Made Active in Reports: 01/04/2016

Number of Days to Update: 52

Source: EPA Region 5 Telephone: 312-886-6136 Last EDR Contact: 10/28/2016

Next Scheduled EDR Contact: 02/06/2017 Data Release Frequency: Varies

## State and tribal voluntary cleanup sites

INDIAN VCP R7: Voluntary Cleanup Priority Lisitng

A listing of voluntary cleanup priority sites located on Indian Land located in Region 7.

Date of Government Version: 03/20/2008 Date Data Arrived at EDR: 04/22/2008 Date Made Active in Reports: 05/19/2008

Number of Days to Update: 27

Source: EPA, Region 7 Telephone: 913-551-7365 Last EDR Contact: 04/20/2009

Next Scheduled EDR Contact: 07/20/2009

Data Release Frequency: Varies

INDIAN VCP R1: Voluntary Cleanup Priority Listing

A listing of voluntary cleanup priority sites located on Indian Land located in Region 1.

Date of Government Version: 07/27/2015 Date Data Arrived at EDR: 09/29/2015 Date Made Active in Reports: 02/18/2016

Number of Days to Update: 142

Source: EPA, Region 1 Telephone: 617-918-1102 Last EDR Contact: 09/26/2016

Next Scheduled EDR Contact: 01/09/2017 Data Release Frequency: Varies

VCP: Voluntary Cleanup Program Properties

Contains low threat level properties with either confirmed or unconfirmed releases and the project proponents have request that DTSC oversee investigation and/or cleanup activities and have agreed to provide coverage for DTSC's costs.

Date of Government Version: 08/01/2016 Date Data Arrived at EDR: 08/02/2016 Date Made Active in Reports: 10/05/2016

Number of Days to Update: 64

Source: Department of Toxic Substances Control

Telephone: 916-323-3400 Last EDR Contact: 11/01/2016

Next Scheduled EDR Contact: 02/13/2017 Data Release Frequency: Quarterly

#### State and tribal Brownfields sites

BROWNFIELDS: Considered Brownfieds Sites Listing

A listing of sites the SWRCB considers to be Brownfields since these are sites have come to them through the MOA

Date of Government Version: 02/29/2016 Date Data Arrived at EDR: 03/07/2016 Date Made Active in Reports: 05/04/2016

Number of Days to Update: 58

Source: State Water Resources Control Board

Telephone: 916-323-7905 Last EDR Contact: 09/26/2016

Next Scheduled EDR Contact: 01/09/2017 Data Release Frequency: Varies

ADDITIONAL ENVIRONMENTAL RECORDS

#### Local Brownfield lists

US BROWNFIELDS: A Listing of Brownfields Sites

Brownfields are real property, the expansion, redevelopment, or reuse of which may be complicated by the presence or potential presence of a hazardous substance, pollutant, or contaminant. Cleaning up and reinvesting in these properties takes development pressures off of undeveloped, open land, and both improves and protects the environment. Assessment, Cleanup and Redevelopment Exchange System (ACRES) stores information reported by EPA Brownfields grant recipients on brownfields properties assessed or cleaned up with grant funding as well as information on Targeted Brownfields Assessments performed by EPA Regions. A listing of ACRES Brownfield sites is obtained from Cleanups in My Community. Cleanups in My Community provides information on Brownfields properties for which information is reported back to EPA, as well as areas served by Brownfields grant programs.

Date of Government Version: 09/20/2016 Date Data Arrived at EDR: 09/21/2016 Date Made Active in Reports: 11/11/2016

Number of Days to Update: 51

Source: Environmental Protection Agency

Telephone: 202-566-2777 Last EDR Contact: 09/21/2016

Next Scheduled EDR Contact: 01/02/2017 Data Release Frequency: Semi-Annually

Local Lists of Landfill / Solid Waste Disposal Sites

WMUDS/SWAT: Waste Management Unit Database

Waste Management Unit Database System. WMUDS is used by the State Water Resources Control Board staff and the Regional Water Quality Control Boards for program tracking and inventory of waste management units. WMUDS is composed of the following databases: Facility Information, Scheduled Inspections Information, Waste Management Unit Information, SWAT Program Information, SWAT Report Summary Information, SWAT Report Summary Data, Chapter 15 (formerly Subchapter 15) Information, Chapter 15 Monitoring Parameters, TPCA Program Information, RCRA Program Information, Closure Information, and Interested Parties Information.

Date of Government Version: 04/01/2000 Date Data Arrived at EDR: 04/10/2000 Date Made Active in Reports: 05/10/2000

Number of Days to Update: 30

Source: State Water Resources Control Board

Telephone: 916-227-4448 Last EDR Contact: 11/07/2016

Next Scheduled EDR Contact: 02/20/2017 Data Release Frequency: No Update Planned

SWRCY: Recycler Database

A listing of recycling facilities in California.

Date of Government Version: 09/12/2016 Date Data Arrived at EDR: 09/14/2016 Date Made Active in Reports: 10/14/2016

Number of Days to Update: 30

Source: Department of Conservation Telephone: 916-323-3836 Last EDR Contact: 09/14/2016

Next Scheduled EDR Contact: 12/26/2016 Data Release Frequency: Quarterly

HAULERS: Registered Waste Tire Haulers Listing A listing of registered waste tire haulers.

Date of Government Version: 08/25/2016 Date Data Arrived at EDR: 08/26/2016 Date Made Active in Reports: 10/14/2016

Number of Days to Update: 49

Source: Integrated Waste Management Board

Telephone: 916-341-6422 Last EDR Contact: 11/11/2016

Next Scheduled EDR Contact: 02/27/2017 Data Release Frequency: Varies

INDIAN ODI: Report on the Status of Open Dumps on Indian Lands

Location of open dumps on Indian land.

Date of Government Version: 12/31/1998 Date Data Arrived at EDR: 12/03/2007 Date Made Active in Reports: 01/24/2008

Number of Days to Update: 52

Source: Environmental Protection Agency

Telephone: 703-308-8245 Last EDR Contact: 10/31/2016

Next Scheduled EDR Contact: 02/13/2017 Data Release Frequency: Varies

ODI: Open Dump Inventory

An open dump is defined as a disposal facility that does not comply with one or more of the Part 257 or Part 258

Subtitle D Criteria.

Date of Government Version: 06/30/1985 Date Data Arrived at EDR: 08/09/2004 Date Made Active in Reports: 09/17/2004

Number of Days to Update: 39

Source: Environmental Protection Agency

Telephone: 800-424-9346 Last EDR Contact: 06/09/2004 Next Scheduled EDR Contact: N/A

Data Release Frequency: No Update Planned

DEBRIS REGION 9: Torres Martinez Reservation Illegal Dump Site Locations

A listing of illegal dump sites location on the Torres Martinez Indian Reservation located in eastern Riverside

County and northern Imperial County, California.

Date of Government Version: 01/12/2009 Date Data Arrived at EDR: 05/07/2009 Date Made Active in Reports: 09/21/2009

Number of Days to Update: 137

Source: EPA, Region 9 Telephone: 415-947-4219 Last EDR Contact: 10/24/2016

Next Scheduled EDR Contact: 02/06/2017 Data Release Frequency: No Update Planned

IHS OPEN DUMPS: Open Dumps on Indian Land

A listing of all open dumps located on Indian Land in the United States.

Date of Government Version: 04/01/2014 Date Data Arrived at EDR: 08/06/2014 Date Made Active in Reports: 01/29/2015

Number of Days to Update: 176

Source: Department of Health & Human Serivces, Indian Health Service

Telephone: 301-443-1452 Last EDR Contact: 11/04/2016

Next Scheduled EDR Contact: 02/13/2017 Data Release Frequency: Varies

Local Lists of Hazardous waste / Contaminated Sites

US HIST CDL: National Clandestine Laboratory Register

A listing of clandestine drug lab locations that have been removed from the DEAs National Clandestine Laboratory Register.

Date of Government Version: 08/31/2016 Date Data Arrived at EDR: 09/06/2016 Date Made Active in Reports: 09/23/2016

Number of Days to Update: 17

Source: Drug Enforcement Administration

Telephone: 202-307-1000 Last EDR Contact: 08/31/2016

Next Scheduled EDR Contact: 10/10/2016 Data Release Frequency: No Update Planned

HIST CAL-SITES: Calsites Database

The Calsites database contains potential or confirmed hazardous substance release properties. In 1996, California EPA reevaluated and significantly reduced the number of sites in the Calsites database. No longer updated by the state agency. It has been replaced by ENVIROSTOR.

Date of Government Version: 08/08/2005 Date Data Arrived at EDR: 08/03/2006 Date Made Active in Reports: 08/24/2006

Number of Days to Update: 21

Source: Department of Toxic Substance Control

Telephone: 916-323-3400 Last EDR Contact: 02/23/2009

Next Scheduled EDR Contact: 05/25/2009 Data Release Frequency: No Update Planned

### SCH: School Property Evaluation Program

This category contains proposed and existing school sites that are being evaluated by DTSC for possible hazardous materials contamination. In some cases, these properties may be listed in the CalSites category depending on the level of threat to public health and safety or the environment they pose.

Date of Government Version: 08/01/2016 Date Data Arrived at EDR: 08/02/2016 Date Made Active in Reports: 10/05/2016

Number of Days to Update: 64

Source: Department of Toxic Substances Control

Telephone: 916-323-3400 Last EDR Contact: 11/01/2016

Next Scheduled EDR Contact: 02/13/2017 Data Release Frequency: Quarterly

## CDL: Clandestine Drug Labs

A listing of drug lab locations. Listing of a location in this database does not indicate that any illegal drug lab materials were or were not present there, and does not constitute a determination that the location either requires or does not require additional cleanup work.

Date of Government Version: 12/31/2015 Date Data Arrived at EDR: 05/10/2016 Date Made Active in Reports: 06/17/2016

Number of Days to Update: 38

Source: Department of Toxic Substances Control

Telephone: 916-255-6504 Last EDR Contact: 11/07/2016

Next Scheduled EDR Contact: 01/23/2017 Data Release Frequency: Varies

### TOXIC PITS: Toxic Pits Cleanup Act Sites

Toxic PITS Cleanup Act Sites. TOXIC PITS identifies sites suspected of containing hazardous substances where cleanup has not yet been completed.

Date of Government Version: 07/01/1995 Date Data Arrived at EDR: 08/30/1995 Date Made Active in Reports: 09/26/1995

Number of Days to Update: 27

Source: State Water Resources Control Board

Telephone: 916-227-4364 Last EDR Contact: 01/26/2009

Next Scheduled EDR Contact: 04/27/2009 Data Release Frequency: No Update Planned

#### US CDL: Clandestine Drug Labs

A listing of clandestine drug lab locations. The U.S. Department of Justice ("the Department") provides this web site as a public service. It contains addresses of some locations where law enforcement agencies reported they found chemicals or other items that indicated the presence of either clandestine drug laboratories or dumpsites. In most cases, the source of the entries is not the Department, and the Department has not verified the entry and does not guarantee its accuracy. Members of the public must verify the accuracy of all entries by, for example, contacting local law enforcement and local health departments.

Date of Government Version: 08/30/2016 Date Data Arrived at EDR: 09/06/2016 Date Made Active in Reports: 09/23/2016

Number of Days to Update: 17

Source: Drug Enforcement Administration

Telephone: 202-307-1000 Last EDR Contact: 11/29/2016

Next Scheduled EDR Contact: 03/13/2017 Data Release Frequency: Quarterly

## Local Lists of Registered Storage Tanks

#### SWEEPS UST: SWEEPS UST Listing

Statewide Environmental Evaluation and Planning System. This underground storage tank listing was updated and maintained by a company contacted by the SWRCB in the early 1990's. The listing is no longer updated or maintained. The local agency is the contact for more information on a site on the SWEEPS list.

Date of Government Version: 06/01/1994 Date Data Arrived at EDR: 07/07/2005 Date Made Active in Reports: 08/11/2005

Number of Days to Update: 35

Source: State Water Resources Control Board

Telephone: N/A

Last EDR Contact: 06/03/2005 Next Scheduled EDR Contact: N/A

Data Release Frequency: No Update Planned

UST MENDOCINO: Mendocino County UST Database

A listing of underground storage tank locations in Mendocino County.

Date of Government Version: 09/22/2016 Date Data Arrived at EDR: 09/27/2016 Date Made Active in Reports: 10/20/2016

Number of Days to Update: 23

Source: Department of Public Health

Telephone: 707-463-4466 Last EDR Contact: 11/28/2016

Next Scheduled EDR Contact: 03/13/2017 Data Release Frequency: Annually

HIST UST: Hazardous Substance Storage Container Database

The Hazardous Substance Storage Container Database is a historical listing of UST sites. Refer to local/county source for current data.

source for current data.

Date of Government Version: 10/15/1990 Date Data Arrived at EDR: 01/25/1991 Date Made Active in Reports: 02/12/1991

Number of Days to Update: 18

Source: State Water Resources Control Board

Telephone: 916-341-5851 Last EDR Contact: 07/26/2001 Next Scheduled EDR Contact: N/A

Data Release Frequency: No Update Planned

CA FID UST: Facility Inventory Database

The Facility Inventory Database (FID) contains a historical listing of active and inactive underground storage tank locations from the State Water Resource Control Board. Refer to local/county source for current data.

Date of Government Version: 10/31/1994 Date Data Arrived at EDR: 09/05/1995 Date Made Active in Reports: 09/29/1995

Number of Days to Update: 24

Source: California Environmental Protection Agency

Telephone: 916-341-5851 Last EDR Contact: 12/28/1998 Next Scheduled EDR Contact: N/A

Data Release Frequency: No Update Planned

### Local Land Records

LIENS: Environmental Liens Listing

A listing of property locations with environmental liens for California where DTSC is a lien holder.

Date of Government Version: 08/25/2016 Date Data Arrived at EDR: 09/06/2016 Date Made Active in Reports: 10/14/2016

Number of Days to Update: 38

Source: Department of Toxic Substances Control

Telephone: 916-323-3400 Last EDR Contact: 12/02/2016

Next Scheduled EDR Contact: 03/20/2017 Data Release Frequency: Varies

LIENS 2: CERCLA Lien Information

A Federal CERCLA ('Superfund') lien can exist by operation of law at any site or property at which EPA has spent Superfund monies. These monies are spent to investigate and address releases and threatened releases of contamination. CERCLIS provides information as to the identity of these sites and properties.

Date of Government Version: 02/18/2014 Date Data Arrived at EDR: 03/18/2014 Date Made Active in Reports: 04/24/2014

Number of Days to Update: 37

Source: Environmental Protection Agency

Telephone: 202-564-6023 Last EDR Contact: 10/28/2016

Next Scheduled EDR Contact: 02/06/2017

Data Release Frequency: Varies

**DEED: Deed Restriction Listing** 

Site Mitigation and Brownfields Reuse Program Facility Sites with Deed Restrictions & Hazardous Waste Management Program Facility Sites with Deed / Land Use Restriction. The DTSC Site Mitigation and Brownfields Reuse Program (SMBRP) list includes sites cleaned up under the program's oversight and generally does not include current or former hazardous waste facilities that required a hazardous waste facility permit. The list represents deed restrictions that are active. Some sites have multiple deed restrictions. The DTSC Hazardous Waste Management Program (HWMP) has developed a list of current or former hazardous waste facilities that have a recorded land use restriction at the local county recorder's office. The land use restrictions on this list were required by the DTSC HWMP as a result of the presence of hazardous substances that remain on site after the facility (or part of the facility) has been closed or cleaned up. The types of land use restriction include deed notice, deed restriction, or a land use restriction that binds current and future owners.

Date of Government Version: 09/06/2016 Date Data Arrived at EDR: 09/07/2016 Date Made Active in Reports: 10/14/2016

Number of Days to Update: 37

Source: DTSC and SWRCB Telephone: 916-323-3400 Last EDR Contact: 12/06/2016

Next Scheduled EDR Contact: 03/20/2017 Data Release Frequency: Semi-Annually

### Records of Emergency Release Reports

HMIRS: Hazardous Materials Information Reporting System

Hazardous Materials Incident Report System. HMIRS contains hazardous material spill incidents reported to DOT.

Date of Government Version: 06/27/2016 Date Data Arrived at EDR: 06/28/2016 Date Made Active in Reports: 09/23/2016

Number of Days to Update: 87

Source: U.S. Department of Transportation

Telephone: 202-366-4555 Last EDR Contact: 09/27/2016

Next Scheduled EDR Contact: 01/09/2017 Data Release Frequency: Annually

CHMIRS: California Hazardous Material Incident Report System

California Hazardous Material Incident Reporting System. CHMIRS contains information on reported hazardous material incidents (accidental releases or spills).

Date of Government Version: 06/03/2016 Date Data Arrived at EDR: 07/26/2016 Date Made Active in Reports: 09/23/2016

Number of Days to Update: 59

Source: Office of Emergency Services

Telephone: 916-845-8400 Last EDR Contact: 10/26/2016

Next Scheduled EDR Contact: 02/06/2017 Data Release Frequency: Varies

LDS: Land Disposal Sites Listing

Land Disposal sites (Landfills) included in GeoTracker. GeoTracker is the Water Boards data management system for sites that impact, or have the potential to impact, water quality in California, with emphasis on groundwater.

Date of Government Version: 09/12/2016 Date Data Arrived at EDR: 09/13/2016 Date Made Active in Reports: 10/14/2016

Number of Days to Update: 31

Source: State Water Qualilty Control Board

Telephone: 866-480-1028 Last EDR Contact: 11/01/2016

Next Scheduled EDR Contact: 12/26/2016 Data Release Frequency: Quarterly

MCS: Military Cleanup Sites Listing

Military sites (consisting of: Military UST sites; Military Privatized sites; and Military Cleanup sites [formerly known as DoD non UST]) included in GeoTracker. GeoTracker is the Water Boards data management system for sites that impact, or have the potential to impact, water quality in California, with emphasis on groundwater.

Date of Government Version: 09/12/2016 Date Data Arrived at EDR: 09/13/2016 Date Made Active in Reports: 10/14/2016

Number of Days to Update: 31

Source: State Water Resources Control Board

Telephone: 866-480-1028 Last EDR Contact: 11/01/2016

Next Scheduled EDR Contact: 12/26/2016 Data Release Frequency: Quarterly

#### SPILLS 90: SPILLS90 data from FirstSearch

Spills 90 includes those spill and release records available exclusively from FirstSearch databases. Typically, they may include chemical, oil and/or hazardous substance spills recorded after 1990. Duplicate records that are already included in EDR incident and release records are not included in Spills 90.

Date of Government Version: 06/06/2012 Date Data Arrived at EDR: 01/03/2013 Date Made Active in Reports: 02/22/2013

Number of Days to Update: 50

Source: FirstSearch Telephone: N/A

Last EDR Contact: 01/03/2013 Next Scheduled EDR Contact: N/A

Data Release Frequency: No Update Planned

#### Other Ascertainable Records

#### RCRA NonGen / NLR: RCRA - Non Generators / No Longer Regulated

RCRAInfo is EPA's comprehensive information system, providing access to data supporting the Resource Conservation and Recovery Act (RCRA) of 1976 and the Hazardous and Solid Waste Amendments (HSWA) of 1984. The database includes selective information on sites which generate, transport, store, treat and/or dispose of hazardous waste as defined by the Resource Conservation and Recovery Act (RCRA). Non-Generators do not presently generate hazardous waste.

Date of Government Version: 06/21/2016 Date Data Arrived at EDR: 06/30/2016 Date Made Active in Reports: 09/02/2016

Number of Days to Update: 64

Source: Environmental Protection Agency

Telephone: (415) 495-8895 Last EDR Contact: 09/28/2016

Next Scheduled EDR Contact: 01/09/2017 Data Release Frequency: Varies

#### FUDS: Formerly Used Defense Sites

The listing includes locations of Formerly Used Defense Sites properties where the US Army Corps of Engineers is actively working or will take necessary cleanup actions.

Date of Government Version: 01/31/2015 Date Data Arrived at EDR: 07/08/2015 Date Made Active in Reports: 10/13/2015

Number of Days to Update: 97

Source: U.S. Army Corps of Engineers

Telephone: 202-528-4285 Last EDR Contact: 12/08/2016

Next Scheduled EDR Contact: 03/20/2017 Data Release Frequency: Varies

## DOD: Department of Defense Sites

This data set consists of federally owned or administered lands, administered by the Department of Defense, that have any area equal to or greater than 640 acres of the United States, Puerto Rico, and the U.S. Virgin Islands.

Date of Government Version: 12/31/2005 Date Data Arrived at EDR: 11/10/2006 Date Made Active in Reports: 01/11/2007

Number of Days to Update: 62

Source: USGS

Telephone: 888-275-8747 Last EDR Contact: 10/14/2016

Next Scheduled EDR Contact: 01/23/2017 Data Release Frequency: Semi-Annually

### FEDLAND: Federal and Indian Lands

Federally and Indian administrated lands of the United States. Lands included are administrated by: Army Corps of Engineers, Bureau of Reclamation, National Wild and Scenic River, National Wildlife Refuge, Public Domain Land, Wilderness, Wilderness Study Area, Wildlife Management Area, Bureau of Indian Affairs, Bureau of Land Management, Department of Justice, Forest Service, Fish and Wildlife Service, National Park Service.

Date of Government Version: 12/31/2005 Date Data Arrived at EDR: 02/06/2006 Date Made Active in Reports: 01/11/2007

Number of Days to Update: 339

Source: U.S. Geological Survey Telephone: 888-275-8747 Last EDR Contact: 10/14/2016

Next Scheduled EDR Contact: 01/23/2017

Data Release Frequency: N/A

## SCRD DRYCLEANERS: State Coalition for Remediation of Drycleaners Listing

The State Coalition for Remediation of Drycleaners was established in 1998, with support from the U.S. EPA Office of Superfund Remediation and Technology Innovation. It is comprised of representatives of states with established drycleaner remediation programs. Currently the member states are Alabama, Connecticut, Florida, Illinois, Kansas, Minnesota, Missouri, North Carolina, Oregon, South Carolina, Tennessee, Texas, and Wisconsin.

Date of Government Version: 03/07/2011 Date Data Arrived at EDR: 03/09/2011 Date Made Active in Reports: 05/02/2011

Number of Days to Update: 54

Source: Environmental Protection Agency

Telephone: 615-532-8599 Last EDR Contact: 11/17/2016

Next Scheduled EDR Contact: 11/28/2016 Data Release Frequency: Varies

#### US FIN ASSUR: Financial Assurance Information

All owners and operators of facilities that treat, store, or dispose of hazardous waste are required to provide proof that they will have sufficient funds to pay for the clean up, closure, and post-closure care of their facilities.

Date of Government Version: 07/12/2016 Date Data Arrived at EDR: 08/17/2016 Date Made Active in Reports: 10/21/2016

Number of Days to Update: 65

Source: Environmental Protection Agency

Telephone: 202-566-1917 Last EDR Contact: 11/16/2016

Next Scheduled EDR Contact: 02/27/2017 Data Release Frequency: Quarterly

#### EPA WATCH LIST: EPA WATCH LIST

EPA maintains a "Watch List" to facilitate dialogue between EPA, state and local environmental agencies on enforcement matters relating to facilities with alleged violations identified as either significant or high priority. Being on the Watch List does not mean that the facility has actually violated the law only that an investigation by EPA or a state or local environmental agency has led those organizations to allege that an unproven violation has in fact occurred. Being on the Watch List does not represent a higher level of concern regarding the alleged violations that were detected, but instead indicates cases requiring additional dialogue between EPA, state and local agencies - primarily because of the length of time the alleged violation has gone unaddressed or unresolved.

Date of Government Version: 08/30/2013
Date Data Arrived at EDR: 03/21/2014
Date Made Active in Reports: 06/17/2014

Number of Days to Update: 88

Source: Environmental Protection Agency

Telephone: 617-520-3000 Last EDR Contact: 11/08/2016

Next Scheduled EDR Contact: 02/20/2017 Data Release Frequency: Quarterly

2020 COR ACTION: 2020 Corrective Action Program List

The EPA has set ambitious goals for the RCRA Corrective Action program by creating the 2020 Corrective Action Universe. This RCRA cleanup baseline includes facilities expected to need corrective action. The 2020 universe contains a wide variety of sites. Some properties are heavily contaminated while others were contaminated but have since been cleaned up. Still others have not been fully investigated yet, and may require little or no remediation. Inclusion in the 2020 Universe does not necessarily imply failure on the part of a facility to meet its RCRA obligations.

Date of Government Version: 04/22/2013 Date Data Arrived at EDR: 03/03/2015 Date Made Active in Reports: 03/09/2015

Number of Days to Update: 6

Source: Environmental Protection Agency

Telephone: 703-308-4044 Last EDR Contact: 11/11/2016

Next Scheduled EDR Contact: 02/20/2017

Data Release Frequency: Varies

#### TSCA: Toxic Substances Control Act

Toxic Substances Control Act. TSCA identifies manufacturers and importers of chemical substances included on the TSCA Chemical Substance Inventory list. It includes data on the production volume of these substances by plant site.

Date of Government Version: 12/31/2012 Date Data Arrived at EDR: 01/15/2015 Date Made Active in Reports: 01/29/2015

Number of Days to Update: 14

Source: EPA

Telephone: 202-260-5521 Last EDR Contact: 09/23/2016

Next Scheduled EDR Contact: 01/02/2017 Data Release Frequency: Every 4 Years

### TRIS: Toxic Chemical Release Inventory System

Toxic Release Inventory System. TRIS identifies facilities which release toxic chemicals to the air, water and land in reportable quantities under SARA Title III Section 313.

Date of Government Version: 12/31/2014 Date Data Arrived at EDR: 11/24/2015 Date Made Active in Reports: 04/05/2016

Number of Days to Update: 133

Source: EPA

Telephone: 202-566-0250 Last EDR Contact: 11/22/2016

Next Scheduled EDR Contact: 03/06/2017 Data Release Frequency: Annually

SSTS: Section 7 Tracking Systems

Section 7 of the Federal Insecticide, Fungicide and Rodenticide Act, as amended (92 Stat. 829) requires all registered pesticide-producing establishments to submit a report to the Environmental Protection Agency by March 1st each year. Each establishment must report the types and amounts of pesticides, active ingredients and devices being produced, and those having been produced and sold or distributed in the past year.

Date of Government Version: 12/31/2009 Date Data Arrived at EDR: 12/10/2010 Date Made Active in Reports: 02/25/2011

Number of Days to Update: 77

Source: EPA Telephone: 202-564-4203 Last EDR Contact: 10/24/2016

Next Scheduled EDR Contact: 02/06/2017 Data Release Frequency: Annually

ROD: Records Of Decision

Record of Decision. ROD documents mandate a permanent remedy at an NPL (Superfund) site containing technical and health information to aid in the cleanup.

Date of Government Version: 11/25/2013 Date Data Arrived at EDR: 12/12/2013 Date Made Active in Reports: 02/24/2014

Number of Days to Update: 74

Source: EPA

Telephone: 703-416-0223 Last EDR Contact: 12/06/2016

Next Scheduled EDR Contact: 03/20/2017 Data Release Frequency: Annually

RMP: Risk Management Plans

When Congress passed the Clean Air Act Amendments of 1990, it required EPA to publish regulations and guidance for chemical accident prevention at facilities using extremely hazardous substances. The Risk Management Program Rule (RMP Rule) was written to implement Section 112(r) of these amendments. The rule, which built upon existing industry codes and standards, requires companies of all sizes that use certain flammable and toxic substances to develop a Risk Management Program, which includes a(n): Hazard assessment that details the potential effects of an accidental release, an accident history of the last five years, and an evaluation of worst-case and alternative accidental releases; Prevention program that includes safety precautions and maintenance, monitoring, and employee training measures; and Emergency response program that spells out emergency health care, employee training measures and procedures for informing the public and response agencies (e.g the fire department) should an accident occur.

Date of Government Version: 08/01/2016 Date Data Arrived at EDR: 08/22/2016 Date Made Active in Reports: 11/11/2016

Number of Days to Update: 81

Source: Environmental Protection Agency

Telephone: 202-564-8600 Last EDR Contact: 11/18/2016

Next Scheduled EDR Contact: 02/06/2017 Data Release Frequency: Varies

RAATS: RCRA Administrative Action Tracking System

RCRA Administration Action Tracking System. RAATS contains records based on enforcement actions issued under RCRA pertaining to major violators and includes administrative and civil actions brought by the EPA. For administration actions after September 30, 1995, data entry in the RAATS database was discontinued. EPA will retain a copy of the database for historical records. It was necessary to terminate RAATS because a decrease in agency resources made it impossible to continue to update the information contained in the database.

Date of Government Version: 04/17/1995 Date Data Arrived at EDR: 07/03/1995 Date Made Active in Reports: 08/07/1995

Number of Days to Update: 35

Source: EPA

Telephone: 202-564-4104 Last EDR Contact: 06/02/2008

Next Scheduled EDR Contact: 09/01/2008 Data Release Frequency: No Update Planned

PRP: Potentially Responsible Parties

A listing of verified Potentially Responsible Parties

Date of Government Version: 10/25/2013 Date Data Arrived at EDR: 10/17/2014 Date Made Active in Reports: 10/20/2014

Number of Days to Update: 3

Source: EPA

Telephone: 202-564-6023 Last EDR Contact: 11/07/2016

Next Scheduled EDR Contact: 02/20/2017 Data Release Frequency: Quarterly

PADS: PCB Activity Database System

PCB Activity Database. PADS Identifies generators, transporters, commercial storers and/or brokers and disposers of PCB's who are required to notify the EPA of such activities.

Date of Government Version: 01/20/2016 Date Data Arrived at EDR: 04/28/2016 Date Made Active in Reports: 09/02/2016

Number of Days to Update: 127

Source: EPA

Telephone: 202-566-0500 Last EDR Contact: 10/14/2016

Next Scheduled EDR Contact: 01/23/2017 Data Release Frequency: Annually

ICIS: Integrated Compliance Information System

The Integrated Compliance Information System (ICIS) supports the information needs of the national enforcement and compliance program as well as the unique needs of the National Pollutant Discharge Elimination System (NPDES) program.

Date of Government Version: 07/27/2016 Date Data Arrived at EDR: 08/05/2016 Date Made Active in Reports: 10/21/2016

Number of Days to Update: 77

Source: Environmental Protection Agency

Telephone: 202-564-5088 Last EDR Contact: 10/11/2016

Next Scheduled EDR Contact: 01/23/2017 Data Release Frequency: Quarterly

FTTS: FIFRA/ TSCA Tracking System - FIFRA (Federal Insecticide, Fungicide, & Rodenticide Act)/TSCA (Toxic Substances Control Act)

FTTS tracks administrative cases and pesticide enforcement actions and compliance activities related to FIFRA, TSCA and EPCRA (Emergency Planning and Community Right-to-Know Act). To maintain currency, EDR contacts the Agency on a quarterly basis.

Date of Government Version: 04/09/2009 Date Data Arrived at EDR: 04/16/2009 Date Made Active in Reports: 05/11/2009

Number of Days to Update: 25

Source: EPA/Office of Prevention, Pesticides and Toxic Substances

Telephone: 202-566-1667 Last EDR Contact: 11/17/2016

Next Scheduled EDR Contact: 03/06/2017 Data Release Frequency: Quarterly

FTTS INSP: FIFRA/ TSCA Tracking System - FIFRA (Federal Insecticide, Fungicide, & Rodenticide Act)/TSCA (Toxic Substances Control Act) A listing of FIFRA/TSCA Tracking System (FTTS) inspections and enforcements.

Date of Government Version: 04/09/2009 Date Data Arrived at EDR: 04/16/2009 Date Made Active in Reports: 05/11/2009

Number of Days to Update: 25

Source: EPA

Telephone: 202-566-1667 Last EDR Contact: 11/17/2016

Next Scheduled EDR Contact: 03/06/2017 Data Release Frequency: Quarterly

MLTS: Material Licensing Tracking System

MLTS is maintained by the Nuclear Regulatory Commission and contains a list of approximately 8,100 sites which possess or use radioactive materials and which are subject to NRC licensing requirements. To maintain currency, EDR contacts the Agency on a quarterly basis.

Date of Government Version: 08/30/2016 Date Data Arrived at EDR: 09/08/2016 Date Made Active in Reports: 10/21/2016

Number of Days to Update: 43

Source: Nuclear Regulatory Commission Telephone: 301-415-7169

Last EDR Contact: 11/07/2016 Next Scheduled EDR Contact: 02/20/2017 Data Release Frequency: Quarterly

COAL ASH DOE: Steam-Electric Plant Operation Data A listing of power plants that store ash in surface ponds.

Date of Government Version: 12/31/2005 Date Data Arrived at EDR: 08/07/2009 Date Made Active in Reports: 10/22/2009

Number of Days to Update: 76

Source: Department of Energy Telephone: 202-586-8719 Last EDR Contact: 12/06/2016

Next Scheduled EDR Contact: 03/20/2017 Data Release Frequency: Varies

COAL ASH EPA: Coal Combustion Residues Surface Impoundments List

A listing of coal combustion residues surface impoundments with high hazard potential ratings.

Date of Government Version: 07/01/2014 Date Data Arrived at EDR: 09/10/2014 Date Made Active in Reports: 10/20/2014

Number of Days to Update: 40

Source: Environmental Protection Agency

Telephone: N/A

Last EDR Contact: 12/06/2016

Next Scheduled EDR Contact: 03/20/2017 Data Release Frequency: Varies

PCB TRANSFORMER: PCB Transformer Registration Database

The database of PCB transformer registrations that includes all PCB registration submittals.

Date of Government Version: 02/01/2011 Date Data Arrived at EDR: 10/19/2011 Date Made Active in Reports: 01/10/2012

Number of Days to Update: 83

Source: Environmental Protection Agency

Telephone: 202-566-0517 Last EDR Contact: 10/28/2016

Next Scheduled EDR Contact: 02/06/2017

Data Release Frequency: Varies

RADINFO: Radiation Information Database

The Radiation Information Database (RADINFO) contains information about facilities that are regulated by U.S. Environmental Protection Agency (EPA) regulations for radiation and radioactivity.

Date of Government Version: 10/03/2016 Date Data Arrived at EDR: 10/05/2016 Date Made Active in Reports: 10/21/2016

Number of Days to Update: 16

Source: Environmental Protection Agency

Telephone: 202-343-9775 Last EDR Contact: 10/05/2016

Next Scheduled EDR Contact: 01/16/2017 Data Release Frequency: Quarterly

HIST FTTS: FIFRA/TSCA Tracking System Administrative Case Listing

A complete administrative case listing from the FIFRA/TSCA Tracking System (FTTS) for all ten EPA regions. The information was obtained from the National Compliance Database (NCDB). NCDB supports the implementation of FIFRA (Federal Insecticide, Fungicide, and Rodenticide Act) and TSCA (Toxic Substances Control Act). Some EPA regions are now closing out records. Because of that, and the fact that some EPA regions are not providing EPA Headquarters with updated records, it was decided to create a HIST FTTS database. It included records that may not be included in the newer FTTS database updates. This database is no longer updated.

Date of Government Version: 10/19/2006 Date Data Arrived at EDR: 03/01/2007 Date Made Active in Reports: 04/10/2007

Number of Days to Update: 40

Source: Environmental Protection Agency

Telephone: 202-564-2501 Last EDR Contact: 12/17/2007

Next Scheduled EDR Contact: 03/17/2008 Data Release Frequency: No Update Planned

HIST FTTS INSP: FIFRA/TSCA Tracking System Inspection & Enforcement Case Listing

A complete inspection and enforcement case listing from the FIFRA/TSCA Tracking System (FTTS) for all ten EPA regions. The information was obtained from the National Compliance Database (NCDB). NCDB supports the implementation of FIFRA (Federal Insecticide, Fungicide, and Rodenticide Act) and TSCA (Toxic Substances Control Act). Some EPA regions are now closing out records. Because of that, and the fact that some EPA regions are not providing EPA Headquarters with updated records, it was decided to create a HIST FTTS database. It included records that may not be included in the newer FTTS database updates. This database is no longer updated.

Date of Government Version: 10/19/2006 Date Data Arrived at EDR: 03/01/2007 Date Made Active in Reports: 04/10/2007

Number of Days to Update: 40

Source: Environmental Protection Agency

Telephone: 202-564-2501 Last EDR Contact: 12/17/2008

Next Scheduled EDR Contact: 03/17/2008 Data Release Frequency: No Update Planned

DOT OPS: Incident and Accident Data

Department of Transporation, Office of Pipeline Safety Incident and Accident data.

Date of Government Version: 07/31/2012 Date Data Arrived at EDR: 08/07/2012 Date Made Active in Reports: 09/18/2012

Number of Days to Update: 42

Source: Department of Transporation, Office of Pipeline Safety

Telephone: 202-366-4595 Last EDR Contact: 11/02/2016

Next Scheduled EDR Contact: 02/13/2017 Data Release Frequency: Varies

CONSENT: Superfund (CERCLA) Consent Decrees

Major legal settlements that establish responsibility and standards for cleanup at NPL (Superfund) sites. Released periodically by United States District Courts after settlement by parties to litigation matters.

Date of Government Version: 03/31/2016 Date Data Arrived at EDR: 08/01/2016 Date Made Active in Reports: 09/23/2016

Number of Days to Update: 53

Source: Department of Justice, Consent Decree Library

Telephone: Varies

Last EDR Contact: 09/26/2016

Next Scheduled EDR Contact: 01/09/2017

Data Release Frequency: Varies

BRS: Biennial Reporting System

The Biennial Reporting System is a national system administered by the EPA that collects data on the generation and management of hazardous waste. BRS captures detailed data from two groups: Large Quantity Generators (LQG) and Treatment, Storage, and Disposal Facilities.

Date of Government Version: 12/31/2013 Date Data Arrived at EDR: 02/24/2015 Date Made Active in Reports: 09/30/2015

Number of Days to Update: 218

Source: EPA/NTIS Telephone: 800-424-9346 Last EDR Contact: 11/23/2016

Next Scheduled EDR Contact: 03/06/2017 Data Release Frequency: Biennially

INDIAN RESERV: Indian Reservations

This map layer portrays Indian administered lands of the United States that have any area equal to or greater than 640 acres.

Date of Government Version: 12/31/2005 Date Data Arrived at EDR: 12/08/2006 Date Made Active in Reports: 01/11/2007

Number of Days to Update: 34

Source: USGS

Telephone: 202-208-3710 Last EDR Contact: 10/14/2016

Next Scheduled EDR Contact: 01/23/2017 Data Release Frequency: Semi-Annually

FUSRAP: Formerly Utilized Sites Remedial Action Program

DOE established the Formerly Utilized Sites Remedial Action Program (FUSRAP) in 1974 to remediate sites where radioactive contamination remained from Manhattan Project and early U.S. Atomic Energy Commission (AEC) operations.

Date of Government Version: 07/21/2016 Date Data Arrived at EDR: 07/26/2016 Date Made Active in Reports: 09/23/2016

Number of Days to Update: 59

Source: Department of Energy Telephone: 202-586-3559 Last EDR Contact: 11/08/2016

Next Scheduled EDR Contact: 02/20/2017 Data Release Frequency: Varies

UMTRA: Uranium Mill Tailings Sites

Uranium ore was mined by private companies for federal government use in national defense programs. When the mills shut down, large piles of the sand-like material (mill tailings) remain after uranium has been extracted from the ore. Levels of human exposure to radioactive materials from the piles are low; however, in some cases tailings were used as construction materials before the potential health hazards of the tailings were recognized.

Date of Government Version: 09/14/2010 Date Data Arrived at EDR: 10/07/2011 Date Made Active in Reports: 03/01/2012

Number of Days to Update: 146

Source: Department of Energy Telephone: 505-845-0011 Last EDR Contact: 09/09/2016

Next Scheduled EDR Contact: 12/05/2016 Data Release Frequency: Varies

LEAD SMELTER 1: Lead Smelter Sites

A listing of former lead smelter site locations.

Date of Government Version: 03/07/2016 Date Data Arrived at EDR: 04/07/2016 Date Made Active in Reports: 09/02/2016

Number of Days to Update: 148

Source: Environmental Protection Agency

Telephone: 703-603-8787 Last EDR Contact: 10/20/2016

Next Scheduled EDR Contact: 01/16/2017 Data Release Frequency: Varies

LEAD SMELTER 2: Lead Smelter Sites

A list of several hundred sites in the U.S. where secondary lead smelting was done from 1931and 1964. These sites

may pose a threat to public health through ingestion or inhalation of contaminated soil or dust

Date of Government Version: 04/05/2001 Date Data Arrived at EDR: 10/27/2010 Date Made Active in Reports: 12/02/2010

Number of Days to Update: 36

Source: American Journal of Public Health

Telephone: 703-305-6451 Last EDR Contact: 12/02/2009 Next Scheduled EDR Contact: N/A

Data Release Frequency: No Update Planned

US AIRS (AFS): Aerometric Information Retrieval System Facility Subsystem (AFS)

The database is a sub-system of Aerometric Information Retrieval System (AIRS). AFS contains compliance data on air pollution point sources regulated by the U.S. EPA and/or state and local air regulatory agencies. This information comes from source reports by various stationary sources of air pollution, such as electric power plants, steel mills, factories, and universities, and provides information about the air pollutants they produce. Action, air program, air program pollutant, and general level plant data. It is used to track emissions and compliance data from industrial plants.

Date of Government Version: 06/30/2016 Date Data Arrived at EDR: 07/25/2016 Date Made Active in Reports: 10/21/2016

Number of Days to Update: 88

Source: EPA

Telephone: 202-564-2496 Last EDR Contact: 09/26/2016

Next Scheduled EDR Contact: 01/09/2017 Data Release Frequency: Annually

US AIRS MINOR: Air Facility System Data A listing of minor source facilities.

Date of Government Version: 06/30/2016 Date Data Arrived at EDR: 07/25/2016 Date Made Active in Reports: 10/21/2016

Number of Days to Update: 88

Source: EPA

Telephone: 202-564-2496 Last EDR Contact: 09/26/2016

Next Scheduled EDR Contact: 01/09/2017 Data Release Frequency: Annually

US MINES: Mines Master Index File

Contains all mine identification numbers issued for mines active or opened since 1971. The data also includes violation information.

Date of Government Version: 08/05/2016 Date Data Arrived at EDR: 09/01/2016 Date Made Active in Reports: 09/23/2016

Number of Days to Update: 22

Source: Department of Labor, Mine Safety and Health Administration

Telephone: 303-231-5959 Last EDR Contact: 12/01/2016

Next Scheduled EDR Contact: 03/13/2017 Data Release Frequency: Semi-Annually

US MINES 2: Ferrous and Nonferrous Metal Mines Database Listing

This map layer includes ferrous (ferrous metal mines are facilities that extract ferrous metals, such as iron ore or molybdenum) and nonferrous (Nonferrous metal mines are facilities that extract nonferrous metals, such as gold, silver, copper, zinc, and lead) metal mines in the United States.

Date of Government Version: 12/05/2005 Date Data Arrived at EDR: 02/29/2008 Date Made Active in Reports: 04/18/2008

Number of Days to Update: 49

Source: USGS

Telephone: 703-648-7709 Last EDR Contact: 11/29/2016

Next Scheduled EDR Contact: 03/13/2017 Data Release Frequency: Varies

#### US MINES 3: Active Mines & Mineral Plants Database Listing

Active Mines and Mineral Processing Plant operations for commodities monitored by the Minerals Information Team of the USGS.

Date of Government Version: 04/14/2011 Date Data Arrived at EDR: 06/08/2011 Date Made Active in Reports: 09/13/2011

Number of Days to Update: 97

Source: USGS

Telephone: 703-648-7709 Last EDR Contact: 12/02/2016

Next Scheduled EDR Contact: 03/13/2017 Data Release Frequency: Varies

#### FINDS: Facility Index System/Facility Registry System

Facility Index System. FINDS contains both facility information and 'pointers' to other sources that contain more detail. EDR includes the following FINDS databases in this report: PCS (Permit Compliance System), AIRS (Aerometric Information Retrieval System), DOCKET (Enforcement Docket used to manage and track information on civil judicial enforcement cases for all environmental statutes), FURS (Federal Underground Injection Control), C-DOCKET (Criminal Docket System used to track criminal enforcement actions for all environmental statutes), FFIS (Federal Facilities Information System), STATE (State Environmental Laws and Statutes), and PADS (PCB Activity Data System).

Date of Government Version: 07/15/2016 Date Data Arrived at EDR: 09/07/2016 Date Made Active in Reports: 11/11/2016

Number of Days to Update: 65

Source: EPA

Telephone: (415) 947-8000 Last EDR Contact: 12/06/2016

Next Scheduled EDR Contact: 03/20/2017 Data Release Frequency: Quarterly

### **UXO: Unexploded Ordnance Sites**

A listing of unexploded ordnance site locations

Date of Government Version: 10/25/2015 Date Data Arrived at EDR: 01/29/2016 Date Made Active in Reports: 04/05/2016

Number of Days to Update: 67

Source: Department of Defense Telephone: 571-373-0407 Last EDR Contact: 12/05/2016

Next Scheduled EDR Contact: 01/30/2017 Data Release Frequency: Varies

#### DOCKET HWC: Hazardous Waste Compliance Docket Listing

A complete list of the Federal Agency Hazardous Waste Compliance Docket Facilities.

Date of Government Version: 06/02/2016 Date Data Arrived at EDR: 06/03/2016 Date Made Active in Reports: 09/02/2016

Number of Days to Update: 91

Source: Environmental Protection Agency

Telephone: 202-564-0527 Last EDR Contact: 11/28/2016

Next Scheduled EDR Contact: 03/13/2017 Data Release Frequency: Varies

### CA BOND EXP. PLAN: Bond Expenditure Plan

Department of Health Services developed a site-specific expenditure plan as the basis for an appropriation of Hazardous Substance Cleanup Bond Act funds. It is not updated.

Date of Government Version: 01/01/1989 Date Data Arrived at EDR: 07/27/1994 Date Made Active in Reports: 08/02/1994

Number of Days to Update: 6

Source: Department of Health Services

Telephone: 916-255-2118 Last EDR Contact: 05/31/1994 Next Scheduled EDR Contact: N/A

Data Release Frequency: No Update Planned

## CORTESE: "Cortese" Hazardous Waste & Substances Sites List

The sites for the list are designated by the State Water Resource Control Board (LUST), the Integrated Waste Board (SWF/LS), and the Department of Toxic Substances Control (Cal-Sites).

Date of Government Version: 09/26/2016 Date Data Arrived at EDR: 09/27/2016 Date Made Active in Reports: 11/18/2016

Number of Days to Update: 52

Source: CAL EPA/Office of Emergency Information

Telephone: 916-323-3400 Last EDR Contact: 09/27/2016

Next Scheduled EDR Contact: 01/09/2017 Data Release Frequency: Quarterly

#### DRYCLEANERS: Cleaner Facilities

A list of drycleaner related facilities that have EPA ID numbers. These are facilities with certain SIC codes: power laundries, family and commercial; garment pressing and cleaner's agents; linen supply; coin-operated laundries and cleaning; drycleaning plants, except rugs; carpet and upholster cleaning; industrial launderers; laundry and garment services.

Date of Government Version: 06/02/2016 Date Data Arrived at EDR: 07/12/2016 Date Made Active in Reports: 08/18/2016

Number of Days to Update: 37

Source: Department of Toxic Substance Control

Telephone: 916-327-4498 Last EDR Contact: 12/02/2016

Next Scheduled EDR Contact: 03/20/2017 Data Release Frequency: Annually

## EMI: Emissions Inventory Data

Toxics and criteria pollutant emissions data collected by the ARB and local air pollution agencies.

Date of Government Version: 12/31/2014 Date Data Arrived at EDR: 09/23/2016 Date Made Active in Reports: 10/24/2016

Number of Days to Update: 31

Source: California Air Resources Board

Telephone: 916-322-2990 Last EDR Contact: 09/23/2016

Next Scheduled EDR Contact: 01/02/2017

Data Release Frequency: Varies

### **ENF: Enforcement Action Listing**

A listing of Water Board Enforcement Actions. Formal is everything except Oral/Verbal Communication, Notice of Violation, Expedited Payment Letter, and Staff Enforcement Letter.

Date of Government Version: 08/22/2016 Date Data Arrived at EDR: 08/24/2016 Date Made Active in Reports: 10/05/2016

Number of Days to Update: 42

Source: State Water Resoruces Control Board

Telephone: 916-445-9379 Last EDR Contact: 12/02/2016

Next Scheduled EDR Contact: 02/06/2017 Data Release Frequency: Varies

### Financial Assurance 1: Financial Assurance Information Listing

Financial Assurance information

Date of Government Version: 04/25/2016 Date Data Arrived at EDR: 04/29/2016 Date Made Active in Reports: 06/21/2016

Number of Days to Update: 53

Source: Department of Toxic Substances Control

Telephone: 916-255-3628 Last EDR Contact: 11/24/2016

Next Scheduled EDR Contact: 02/06/2017 Data Release Frequency: Varies

### Financial Assurance 2: Financial Assurance Information Listing

A listing of financial assurance information for solid waste facilities. Financial assurance is intended to ensure that resources are available to pay for the cost of closure, post-closure care, and corrective measures if the owner or operator of a regulated facility is unable or unwilling to pay.

Date of Government Version: 08/10/2016 Date Data Arrived at EDR: 08/15/2016 Date Made Active in Reports: 10/05/2016

Number of Days to Update: 51

Source: California Integrated Waste Management Board

Telephone: 916-341-6066 Last EDR Contact: 11/11/2016

Next Scheduled EDR Contact: 02/27/2017 Data Release Frequency: Varies

#### HAZNET: Facility and Manifest Data

Facility and Manifest Data. The data is extracted from the copies of hazardous waste manifests received each year by the DTSC. The annual volume of manifests is typically 700,000 - 1,000,000 annually, representing approximately 350,000 - 500,000 shipments. Data are from the manifests submitted without correction, and therefore many contain some invalid values for data elements such as generator ID, TSD ID, waste category, and disposal method. This database begins with calendar year 1993.

Date of Government Version: 12/31/2014 Date Data Arrived at EDR: 10/14/2015 Date Made Active in Reports: 12/11/2015

Number of Days to Update: 58

Source: California Environmental Protection Agency

Telephone: 916-255-1136 Last EDR Contact: 10/12/2016

Next Scheduled EDR Contact: 01/23/2017 Data Release Frequency: Annually

HIST CORTESE: Hazardous Waste & Substance Site List

The sites for the list are designated by the State Water Resource Control Board [LUST], the Integrated Waste Board [SWF/LS], and the Department of Toxic Substances Control [CALSITES]. This listing is no longer updated by the

state agency.

Date of Government Version: 04/01/2001 Date Data Arrived at EDR: 01/22/2009 Date Made Active in Reports: 04/08/2009

Number of Days to Update: 76

Source: Department of Toxic Substances Control

Telephone: 916-323-3400 Last EDR Contact: 01/22/2009 Next Scheduled EDR Contact: N/A

Data Release Frequency: No Update Planned

HWP: EnviroStor Permitted Facilities Listing

Detailed information on permitted hazardous waste facilities and corrective action ("cleanups") tracked in EnviroStor.

Date of Government Version: 08/22/2016 Date Data Arrived at EDR: 08/23/2016 Date Made Active in Reports: 10/05/2016

Number of Days to Update: 43

Source: Department of Toxic Substances Control

Telephone: 916-323-3400 Last EDR Contact: 11/22/2016

Next Scheduled EDR Contact: 03/06/2017 Data Release Frequency: Quarterly

HWT: Registered Hazardous Waste Transporter Database

A listing of hazardous waste transporters. In California, unless specifically exempted, it is unlawful for any person to transport hazardous wastes unless the person holds a valid registration issued by DTSC. A hazardous waste transporter registration is valid for one year and is assigned a unique registration number.

Date of Government Version: 07/11/2016 Date Data Arrived at EDR: 07/13/2016 Date Made Active in Reports: 08/18/2016

Number of Days to Update: 36

Source: Department of Toxic Substances Control

Telephone: 916-440-7145 Last EDR Contact: 10/12/2016

Next Scheduled EDR Contact: 01/23/2017 Data Release Frequency: Quarterly

MINES: Mines Site Location Listing

A listing of mine site locations from the Office of Mine Reclamation.

Date of Government Version: 09/12/2016 Date Data Arrived at EDR: 09/14/2016 Date Made Active in Reports: 10/14/2016

Number of Days to Update: 30

Source: Department of Conservation

Telephone: 916-322-1080 Last EDR Contact: 09/14/2016

Next Scheduled EDR Contact: 12/26/2016 Data Release Frequency: Varies

MWMP: Medical Waste Management Program Listing

The Medical Waste Management Program (MWMP) ensures the proper handling and disposal of medical waste by permitting and inspecting medical waste Offsite Treatment Facilities (PDF) and Transfer Stations (PDF) throughout the state. MWMP also oversees all Medical Waste Transporters.

Date of Government Version: 09/06/2016 Date Data Arrived at EDR: 09/07/2016 Date Made Active in Reports: 10/14/2016

Number of Days to Update: 37

Source: Department of Public Health

Telephone: 916-558-1784 Last EDR Contact: 12/06/2016

Next Scheduled EDR Contact: 03/20/2017

Data Release Frequency: Varies

NPDES: NPDES Permits Listing

A listing of NPDES permits, including stormwater.

Date of Government Version: 05/16/2016 Date Data Arrived at EDR: 05/18/2016 Date Made Active in Reports: 06/23/2016

Number of Days to Update: 36

Source: State Water Resources Control Board

Telephone: 916-445-9379 Last EDR Contact: 11/15/2016

Next Scheduled EDR Contact: 02/27/2017 Data Release Frequency: Quarterly

#### PEST LIC: Pesticide Regulation Licenses Listing

A listing of licenses and certificates issued by the Department of Pesticide Regulation. The DPR issues licenses and/or certificates to: Persons and businesses that apply or sell pesticides; Pest control dealers and brokers; Persons who advise on agricultural pesticide applications.

Date of Government Version: 09/06/2016 Date Data Arrived at EDR: 09/07/2016 Date Made Active in Reports: 10/14/2016

Number of Days to Update: 37

Source: Department of Pesticide Regulation

Telephone: 916-445-4038 Last EDR Contact: 12/06/2016

Next Scheduled EDR Contact: 03/20/2017 Data Release Frequency: Quarterly

PROC: Certified Processors Database A listing of certified processors.

Date of Government Version: 09/12/2016 Date Data Arrived at EDR: 09/14/2016 Date Made Active in Reports: 10/14/2016

Number of Days to Update: 30

Source: Department of Conservation

Telephone: 916-323-3836 Last EDR Contact: 09/14/2016

Next Scheduled EDR Contact: 12/26/2016 Data Release Frequency: Quarterly

#### NOTIFY 65: Proposition 65 Records

Listings of all Proposition 65 incidents reported to counties by the State Water Resources Control Board and the Regional Water Quality Control Board. This database is no longer updated by the reporting agency.

Date of Government Version: 09/10/2015 Date Data Arrived at EDR: 01/05/2016 Date Made Active in Reports: 02/12/2016

Number of Days to Update: 38

Source: State Water Resources Control Board

Telephone: 916-445-3846 Last EDR Contact: 09/19/2016

Next Scheduled EDR Contact: 01/02/2017 Data Release Frequency: No Update Planned

## UIC: UIC Listing

A listing of wells identified as underground injection wells, in the California Oil and Gas Wells database.

Date of Government Version: 07/06/2016 Date Data Arrived at EDR: 09/14/2016 Date Made Active in Reports: 10/14/2016

Number of Days to Update: 30

Source: Deaprtment of Conservation Telephone: 916-445-2408

Last EDR Contact: 09/14/2016

Next Scheduled EDR Contact: 12/26/2016 Data Release Frequency: Varies

#### WASTEWATER PITS: Oil Wastewater Pits Listing

Water officials discovered that oil producers have been dumping chemical-laden wastewater into hundreds of unlined pits that are operating without proper permits. Inspections completed by the Central Valley Regional Water Quality Control Board revealed the existence of previously unidentified waste sites. The water board?s review found that more than one-third of the region?s active disposal pits are operating without permission.

Date of Government Version: 04/15/2015 Date Data Arrived at EDR: 04/17/2015 Date Made Active in Reports: 06/23/2015

Number of Days to Update: 67

Source: RWQCB, Central Valley Region

Telephone: 559-445-5577 Last EDR Contact: 10/14/2016

Next Scheduled EDR Contact: 01/23/2017 Data Release Frequency: Varies

WDS: Waste Discharge System

Sites which have been issued waste discharge requirements.

Date of Government Version: 06/19/2007 Date Data Arrived at EDR: 06/20/2007 Date Made Active in Reports: 06/29/2007

Number of Days to Update: 9

Source: State Water Resources Control Board

Telephone: 916-341-5227 Last EDR Contact: 11/16/2016

Next Scheduled EDR Contact: 03/06/2017 Data Release Frequency: Quarterly

WIP: Well Investigation Program Case List

Well Investigation Program case in the San Gabriel and San Fernando Valley area.

Date of Government Version: 07/03/2009 Date Data Arrived at EDR: 07/21/2009 Date Made Active in Reports: 08/03/2009

Number of Days to Update: 13

Source: Los Angeles Water Quality Control Board

Telephone: 213-576-6726 Last EDR Contact: 09/23/2016

Next Scheduled EDR Contact: 01/09/2017 Data Release Frequency: Varies

FUELS PROGRAM: EPA Fuels Program Registered Listing

This listing includes facilities that are registered under the Part 80 (Code of Federal Regulations) EPA Fuels

Programs. All companies now are required to submit new and updated registrations.

Date of Government Version: 08/22/2016 Date Data Arrived at EDR: 08/23/2016 Date Made Active in Reports: 10/21/2016

Number of Days to Update: 59

Source: EPA Telephone: 800-385-6164

Last EDR Contact: 11/22/2016

Next Scheduled EDR Contact: 03/06/2017 Data Release Frequency: Quarterly

ICE: ICE

Contains data pertaining to the Permitted Facilities with Inspections / Enforcements sites tracked in Envirostor.

Date of Government Version: 08/22/2016 Date Data Arrived at EDR: 08/23/2016 Date Made Active in Reports: 10/05/2016

Number of Days to Update: 43

Source: Department of Toxic Subsances Control

Telephone: 877-786-9427 Last EDR Contact: 11/22/2016

Next Scheduled EDR Contact: 03/06/2017 Data Release Frequency: Quarterly

ECHO: Enforcement & Compliance History Information

ECHO provides integrated compliance and enforcement information for about 800,000 regulated facilities nationwide.

Date of Government Version: 09/18/2016 Date Data Arrived at EDR: 09/20/2016 Date Made Active in Reports: 10/21/2016

Number of Days to Update: 31

Source: Environmental Protection Agency

Telephone: 202-564-2280 Last EDR Contact: 09/20/2016

Next Scheduled EDR Contact: 01/02/2017 Data Release Frequency: Quarterly

ABANDONED MINES: Abandoned Mines

An inventory of land and water impacted by past mining (primarily coal mining) is maintained by OSMRE to provide information needed to implement the Surface Mining Control and Reclamation Act of 1977 (SMCRA). The inventory contains information on the location, type, and extent of AML impacts, as well as, information on the cost associated with the reclamation of those problems. The inventory is based upon field surveys by State, Tribal, and OSMRE program officials. It is dynamic to the extent that it is modified as new problems are identified and existing problems are reclaimed.

Date of Government Version: 06/09/2016 Date Data Arrived at EDR: 06/13/2016 Date Made Active in Reports: 09/02/2016

Number of Days to Update: 81

Source: Department of Interior Telephone: 202-208-2609 Last EDR Contact: 12/09/2016

Next Scheduled EDR Contact: 03/27/2017 Data Release Frequency: Quarterly

EDR HIGH RISK HISTORICAL RECORDS

**EDR Exclusive Records** 

#### EDR MGP: EDR Proprietary Manufactured Gas Plants

The EDR Proprietary Manufactured Gas Plant Database includes records of coal gas plants (manufactured gas plants) compiled by EDR's researchers. Manufactured gas sites were used in the United States from the 1800's to 1950's to produce a gas that could be distributed and used as fuel. These plants used whale oil, rosin, coal, or a mixture of coal, oil, and water that also produced a significant amount of waste. Many of the byproducts of the gas production, such as coal tar (oily waste containing volatile and non-volatile chemicals), sludges, oils and other compounds are potentially hazardous to human health and the environment. The byproduct from this process was frequently disposed of directly at the plant site and can remain or spread slowly, serving as a continuous source of soil and groundwater contamination.

Date of Government Version: N/A Date Data Arrived at EDR: N/A Date Made Active in Reports: N/A Number of Days to Update: N/A Source: EDR, Inc. Telephone: N/A Last EDR Contact: N/A

Next Scheduled EDR Contact: N/A

Data Release Frequency: No Update Planned

#### EDR Hist Auto: EDR Exclusive Historic Gas Stations

EDR has searched selected national collections of business directories and has collected listings of potential gas station/filling station/service station sites that were available to EDR researchers. EDR's review was limited to those categories of sources that might, in EDR's opinion, include gas station/filling station/service station establishments. The categories reviewed included, but were not limited to gas, gas station, gasoline station, filling station, auto, automobile repair, auto service station, service station, etc. This database falls within a category of information EDR classifies as "High Risk Historical Records", or HRHR. EDR's HRHR effort presents unique and sometimes proprietary data about past sites and operations that typically create environmental concerns, but may not show up in current government records searches.

Date of Government Version: N/A Date Data Arrived at EDR: N/A Date Made Active in Reports: N/A Number of Days to Update: N/A Source: EDR, Inc. Telephone: N/A Last EDR Contact: N/A

Next Scheduled EDR Contact: N/A Data Release Frequency: Varies

### EDR Hist Cleaner: EDR Exclusive Historic Dry Cleaners

EDR has searched selected national collections of business directories and has collected listings of potential dry cleaner sites that were available to EDR researchers. EDR's review was limited to those categories of sources that might, in EDR's opinion, include dry cleaning establishments. The categories reviewed included, but were not limited to dry cleaners, cleaners, laundry, laundromat, cleaning/laundry, wash & dry etc. This database falls within a category of information EDR classifies as "High Risk Historical Records", or HRHR. EDR's HRHR effort presents unique and sometimes proprietary data about past sites and operations that typically create environmental concerns, but may not show up in current government records searches.

Date of Government Version: N/A Date Data Arrived at EDR: N/A Date Made Active in Reports: N/A Number of Days to Update: N/A Source: EDR, Inc. Telephone: N/A Last EDR Contact: N/A

Next Scheduled EDR Contact: N/A Data Release Frequency: Varies

### **EDR RECOVERED GOVERNMENT ARCHIVES**

### **Exclusive Recovered Govt. Archives**

## RGA LF: Recovered Government Archive Solid Waste Facilities List

The EDR Recovered Government Archive Landfill database provides a list of landfills derived from historical databases and includes many records that no longer appear in current government lists. Compiled from Records formerly available from the Department of Resources Recycling and Recovery in California.

Date of Government Version: N/A
Date Data Arrived at EDR: 07/01/2013
Date Made Active in Reports: 01/13/2014
Number of Days to Update: 196

Source: Department of Resources Recycling and Recovery Telephone: N/A

Last EDR Contact: 06/01/2012 Next Scheduled EDR Contact: N/A Data Release Frequency: Varies

RGA LUST: Recovered Government Archive Leaking Underground Storage Tank

The EDR Recovered Government Archive Leaking Underground Storage Tank database provides a list of LUST incidents derived from historical databases and includes many records that no longer appear in current government lists. Compiled from Records formerly available from the State Water Resources Control Board in California.

Telephone: N/A

Date of Government Version: N/A
Date Data Arrived at EDR: 07/01/2013
Date Made Active in Reports: 12/30/2013
Number of Days to Update: 182

Last EDR Contact: 06/01/2012 Next Scheduled EDR Contact: N/A Data Release Frequency: Varies

Source: State Water Resources Control Board

### **COUNTY RECORDS**

#### ALAMEDA COUNTY:

#### Contaminated Sites

A listing of contaminated sites overseen by the Toxic Release Program (oil and groundwater contamination from chemical releases and spills) and the Leaking Underground Storage Tank Program (soil and ground water contamination from leaking petroleum USTs).

Date of Government Version: 10/12/2016 Date Data Arrived at EDR: 10/14/2016 Date Made Active in Reports: 11/18/2016

Number of Days to Update: 35

Source: Alameda County Environmental Health Services

Telephone: 510-567-6700 Last EDR Contact: 10/07/2016

Next Scheduled EDR Contact: 01/23/2017 Data Release Frequency: Semi-Annually

#### **Underground Tanks**

Underground storage tank sites located in Alameda county.

Date of Government Version: 07/07/2016 Date Data Arrived at EDR: 07/12/2016 Date Made Active in Reports: 08/08/2016

Number of Days to Update: 27

Source: Alameda County Environmental Health Services

Telephone: 510-567-6700 Last EDR Contact: 10/07/2016

Next Scheduled EDR Contact: 01/23/2017 Data Release Frequency: Semi-Annually

## AMADOR COUNTY:

CUPA Facility List Cupa Facility List

> Date of Government Version: 08/22/2016 Date Data Arrived at EDR: 09/06/2016 Date Made Active in Reports: 10/14/2016

Number of Days to Update: 38

Source: Amador County Environmental Health

Telephone: 209-223-6439 Last EDR Contact: 12/02/2016

Next Scheduled EDR Contact: 03/20/2017 Data Release Frequency: Varies

### BUTTE COUNTY:

CUPA Facility Listing
Cupa facility list.

Date of Government Version: 10/21/2016 Date Data Arrived at EDR: 10/26/2016 Date Made Active in Reports: 11/18/2016

Number of Days to Update: 23

Source: Public Health Department Telephone: 530-538-7149 Last EDR Contact: 10/24/2016

Next Scheduled EDR Contact: 01/23/2017 Data Release Frequency: No Update Planned

### CALVERAS COUNTY:

CUPA Facility Listing

Cupa Facility Listing

Date of Government Version: 10/25/2016

Date Data Arrived at EDR: 10/27/2016 Date Made Active in Reports: 11/18/2016

Number of Days to Update: 22

Source: Calveras County Environmental Health

Telephone: 209-754-6399 Last EDR Contact: 09/26/2016

Next Scheduled EDR Contact: 01/09/2017 Data Release Frequency: Quarterly

#### **COLUSA COUNTY:**

CUPA Facility List Cupa facility list.

> Date of Government Version: 09/02/2016 Date Data Arrived at EDR: 09/06/2016 Date Made Active in Reports: 10/14/2016

Number of Days to Update: 38

Source: Health & Human Services

Telephone: 530-458-0396 Last EDR Contact: 11/07/2016

Next Scheduled EDR Contact: 02/20/2017

Data Release Frequency: Varies

#### CONTRA COSTA COUNTY:

#### Site List

List includes sites from the underground tank, hazardous waste generator and business plan/2185 programs.

Date of Government Version: 08/22/2016 Date Data Arrived at EDR: 08/24/2016 Date Made Active in Reports: 10/10/2016

Number of Days to Update: 47

Source: Contra Costa Health Services Department

Telephone: 925-646-2286 Last EDR Contact: 10/31/2016

Next Scheduled EDR Contact: 02/13/2017 Data Release Frequency: Semi-Annually

#### **DEL NORTE COUNTY:**

CUPA Facility List Cupa Facility list

> Date of Government Version: 11/01/2016 Date Data Arrived at EDR: 11/03/2016 Date Made Active in Reports: 11/22/2016

Number of Days to Update: 19

Source: Del Norte County Environmental Health Division

Telephone: 707-465-0426 Last EDR Contact: 10/31/2016

Next Scheduled EDR Contact: 02/13/2017 Data Release Frequency: Varies

### EL DORADO COUNTY:

CUPA Facility List CUPA facility list.

> Date of Government Version: 05/24/2016 Date Data Arrived at EDR: 05/26/2016 Date Made Active in Reports: 08/09/2016

Number of Days to Update: 75

Source: El Dorado County Environmental Management Department

Telephone: 530-621-6623 Last EDR Contact: 10/31/2016

Next Scheduled EDR Contact: 02/13/2017 Data Release Frequency: Varies

## FRESNO COUNTY:

#### **CUPA Resources List**

Certified Unified Program Agency. CUPA's are responsible for implementing a unified hazardous materials and hazardous waste management regulatory program. The agency provides oversight of businesses that deal with hazardous materials, operate underground storage tanks or aboveground storage tanks.

Date of Government Version: 10/11/2016 Date Data Arrived at EDR: 10/14/2016 Date Made Active in Reports: 11/18/2016

Number of Days to Update: 35

Source: Dept. of Community Health Telephone: 559-445-3271 Last EDR Contact: 09/29/2016

Next Scheduled EDR Contact: 01/16/2017 Data Release Frequency: Semi-Annually

#### **HUMBOLDT COUNTY:**

CUPA Facility List
CUPA facility list.

Date of Government Version: 10/25/2016 Date Data Arrived at EDR: 10/27/2016 Date Made Active in Reports: 11/18/2016

Number of Days to Update: 22

Source: Humboldt County Environmental Health

Telephone: N/A

Last EDR Contact: 11/21/2016

Next Scheduled EDR Contact: 03/06/2017 Data Release Frequency: Varies

#### IMPERIAL COUNTY:

CUPA Facility List
Cupa facility list.

Date of Government Version: 10/24/2016 Date Data Arrived at EDR: 10/27/2016 Date Made Active in Reports: 11/18/2016

Number of Days to Update: 22

Source: San Diego Border Field Office

Telephone: 760-339-2777 Last EDR Contact: 10/24/2016

Next Scheduled EDR Contact: 02/06/2017 Data Release Frequency: Varies

## INYO COUNTY:

CUPA Facility List
Cupa facility list.

Date of Government Version: 09/10/2013 Date Data Arrived at EDR: 09/11/2013 Date Made Active in Reports: 10/14/2013

Number of Days to Update: 33

Source: Inyo County Environmental Health Services

Telephone: 760-878-0238 Last EDR Contact: 12/02/2016

Next Scheduled EDR Contact: 03/06/2017 Data Release Frequency: Varies

### KERN COUNTY:

Underground Storage Tank Sites & Tank Listing Kern County Sites and Tanks Listing.

Date of Government Version: 08/04/2016 Date Data Arrived at EDR: 08/08/2016 Date Made Active in Reports: 10/18/2016

Number of Days to Update: 71

Source: Kern County Environment Health Services Department

Telephone: 661-862-8700 Last EDR Contact: 11/07/2016

Next Scheduled EDR Contact: 02/20/2017 Data Release Frequency: Quarterly

### KINGS COUNTY:

#### **CUPA Facility List**

A listing of sites included in the county's Certified Unified Program Agency database. California's Secretary for Environmental Protection established the unified hazardous materials and hazardous waste regulatory program as required by chapter 6.11 of the California Health and Safety Code. The Unified Program consolidates the administration, permits, inspections, and enforcement activities.

Date of Government Version: 05/25/2016 Date Data Arrived at EDR: 05/27/2016 Date Made Active in Reports: 06/22/2016

Number of Days to Update: 26

Source: Kings County Department of Public Health

Telephone: 559-584-1411 Last EDR Contact: 11/16/2016

Next Scheduled EDR Contact: 03/06/2017 Data Release Frequency: Varies

#### LAKE COUNTY:

CUPA Facility List Cupa facility list

> Date of Government Version: 09/08/2016 Date Data Arrived at EDR: 09/09/2016 Date Made Active in Reports: 10/14/2016

Number of Days to Update: 35

Source: Lake County Environmental Health

Telephone: 707-263-1164 Last EDR Contact: 10/17/2016

Next Scheduled EDR Contact: 01/30/2017 Data Release Frequency: Varies

#### LOS ANGELES COUNTY:

#### San Gabriel Valley Areas of Concern

San Gabriel Valley areas where VOC contamination is at or above the MCL as designated by region 9 EPA office.

Date of Government Version: 03/30/2009 Date Data Arrived at EDR: 03/31/2009 Date Made Active in Reports: 10/23/2009

Number of Days to Update: 206

Source: EPA Region 9 Telephone: 415-972-3178 Last EDR Contact: 09/19/2016

Next Scheduled EDR Contact: 01/02/2017
Data Release Frequency: No Update Planned

## HMS: Street Number List

Industrial Waste and Underground Storage Tank Sites.

Date of Government Version: 07/05/2016 Date Data Arrived at EDR: 07/12/2016 Date Made Active in Reports: 08/18/2016

Number of Days to Update: 37

Source: Department of Public Works Telephone: 626-458-3517 Last EDR Contact: 11/07/2016

Next Scheduled EDR Contact: 01/23/2017 Data Release Frequency: Semi-Annually

#### List of Solid Waste Facilities

Solid Waste Facilities in Los Angeles County.

Date of Government Version: 07/15/2016 Date Data Arrived at EDR: 07/19/2016 Date Made Active in Reports: 10/05/2016

Number of Days to Update: 78

Source: La County Department of Public Works

Telephone: 818-458-5185 Last EDR Contact: 10/18/2016

Next Scheduled EDR Contact: 01/30/2017 Data Release Frequency: Varies

## City of Los Angeles Landfills

Landfills owned and maintained by the City of Los Angeles.

Date of Government Version: 01/01/2016 Date Data Arrived at EDR: 01/26/2016 Date Made Active in Reports: 03/22/2016

Number of Days to Update: 56

Source: Engineering & Construction Division

Telephone: 213-473-7869 Last EDR Contact: 10/17/2016

Next Scheduled EDR Contact: 01/30/2017 Data Release Frequency: Varies

#### Site Mitigation List

Industrial sites that have had some sort of spill or complaint.

Date of Government Version: 03/29/2016 Date Data Arrived at EDR: 04/06/2016 Date Made Active in Reports: 06/13/2016

Number of Days to Update: 68

Source: Community Health Services Telephone: 323-890-7806 Last EDR Contact: 10/17/2016

Next Scheduled EDR Contact: 01/30/2017 Data Release Frequency: Annually

#### City of El Segundo Underground Storage Tank

Underground storage tank sites located in El Segundo city.

Date of Government Version: 03/30/2015 Date Data Arrived at EDR: 04/02/2015 Date Made Active in Reports: 04/13/2015

Number of Days to Update: 11

Source: City of El Segundo Fire Department

Telephone: 310-524-2236 Last EDR Contact: 10/17/2016

Next Scheduled EDR Contact: 01/30/2017 Data Release Frequency: Semi-Annually

#### City of Long Beach Underground Storage Tank

Underground storage tank sites located in the city of Long Beach.

Date of Government Version: 11/04/2015 Date Data Arrived at EDR: 11/13/2015 Date Made Active in Reports: 12/17/2015

Number of Days to Update: 34

Source: City of Long Beach Fire Department

Telephone: 562-570-2563 Last EDR Contact: 10/24/2016

Next Scheduled EDR Contact: 02/06/2017 Data Release Frequency: Annually

#### City of Torrance Underground Storage Tank

Underground storage tank sites located in the city of Torrance.

Date of Government Version: 06/23/2016 Date Data Arrived at EDR: 07/12/2016 Date Made Active in Reports: 08/09/2016

Number of Days to Update: 28

Source: City of Torrance Fire Department

Telephone: 310-618-2973 Last EDR Contact: 10/07/2016

Next Scheduled EDR Contact: 01/23/2017 Data Release Frequency: Semi-Annually

### MADERA COUNTY:

#### **CUPA Facility List**

A listing of sites included in the county's Certified Unified Program Agency database. California's Secretary for Environmental Protection established the unified hazardous materials and hazardous waste regulatory program as required by chapter 6.11 of the California Health and Safety Code. The Unified Program consolidates the administration, permits, inspections, and enforcement activities.

Date of Government Version: 08/18/2016 Date Data Arrived at EDR: 08/22/2016 Date Made Active in Reports: 09/23/2016

Number of Days to Update: 32

Source: Madera County Environmental Health

Telephone: 559-675-7823 Last EDR Contact: 11/16/2016

Next Scheduled EDR Contact: 03/06/2017 Data Release Frequency: Varies

#### MARIN COUNTY:

Underground Storage Tank Sites

Currently permitted USTs in Marin County.

Date of Government Version: 04/07/2016 Date Data Arrived at EDR: 04/26/2016 Date Made Active in Reports: 06/01/2016

Number of Days to Update: 36

Source: Public Works Department Waste Management

Telephone: 415-499-6647 Last EDR Contact: 09/29/2016

Next Scheduled EDR Contact: 01/16/2017 Data Release Frequency: Semi-Annually

### MERCED COUNTY:

**CUPA Facility List** 

CUPA facility list.

Date of Government Version: 08/17/2016 Date Data Arrived at EDR: 08/22/2016 Date Made Active in Reports: 09/23/2016

Number of Days to Update: 32

Source: Merced County Environmental Health

Telephone: 209-381-1094 Last EDR Contact: 12/02/2016

Next Scheduled EDR Contact: 03/06/2017 Data Release Frequency: Varies

MONO COUNTY:

CUPA Facility List CUPA Facility List

> Date of Government Version: 08/29/2016 Date Data Arrived at EDR: 08/31/2016 Date Made Active in Reports: 10/14/2016

Number of Days to Update: 44

Source: Mono County Health Department Telephone: 760-932-5580

Telephone: 760-932-5580 Last EDR Contact: 11/28/2016

Next Scheduled EDR Contact: 03/13/2017 Data Release Frequency: Varies

MONTEREY COUNTY:

**CUPA Facility Listing** 

CUPA Program listing from the Environmental Health Division.

Date of Government Version: 06/24/2016 Date Data Arrived at EDR: 06/27/2016 Date Made Active in Reports: 08/09/2016

Number of Days to Update: 43

Source: Monterey County Health Department

Telephone: 831-796-1297 Last EDR Contact: 11/21/2016

Next Scheduled EDR Contact: 03/06/2017

Data Release Frequency: Varies

NAPA COUNTY:

Sites With Reported Contamination

A listing of leaking underground storage tank sites located in Napa county.

Date of Government Version: 12/05/2011 Date Data Arrived at EDR: 12/06/2011 Date Made Active in Reports: 02/07/2012

Number of Days to Update: 63

Source: Napa County Department of Environmental Management

Telephone: 707-253-4269 Last EDR Contact: 11/28/2016

Next Scheduled EDR Contact: 03/13/2017 Data Release Frequency: No Update Planned

Closed and Operating Underground Storage Tank Sites

Underground storage tank sites located in Napa county.

Date of Government Version: 01/15/2008 Date Data Arrived at EDR: 01/16/2008 Date Made Active in Reports: 02/08/2008

Number of Days to Update: 23

Source: Napa County Department of Environmental Management

Telephone: 707-253-4269 Last EDR Contact: 12/09/2016

Next Scheduled EDR Contact: 03/13/2017 Data Release Frequency: No Update Planned

**NEVADA COUNTY:** 

CUPA Facility List
CUPA facility list.

Date of Government Version: 07/25/2016 Date Data Arrived at EDR: 08/01/2016 Date Made Active in Reports: 09/23/2016

Number of Days to Update: 53

Source: Community Development Agency

Telephone: 530-265-1467 Last EDR Contact: 10/31/2016

Next Scheduled EDR Contact: 02/13/2017 Data Release Frequency: Varies

#### **ORANGE COUNTY:**

List of Industrial Site Cleanups

Petroleum and non-petroleum spills.

Date of Government Version: 08/01/2016 Date Data Arrived at EDR: 08/15/2016 Date Made Active in Reports: 10/05/2016

Number of Days to Update: 51

Source: Health Care Agency Telephone: 714-834-3446 Last EDR Contact: 11/07/2016

Next Scheduled EDR Contact: 02/20/2017 Data Release Frequency: Annually

List of Underground Storage Tank Cleanups

Orange County Underground Storage Tank Cleanups (LUST).

Date of Government Version: 08/03/2016 Date Data Arrived at EDR: 08/15/2016 Date Made Active in Reports: 10/07/2016

Number of Days to Update: 53

Source: Health Care Agency Telephone: 714-834-3446 Last EDR Contact: 11/07/2016

Next Scheduled EDR Contact: 02/20/2017 Data Release Frequency: Quarterly

List of Underground Storage Tank Facilities

Orange County Underground Storage Tank Facilities (UST).

Date of Government Version: 08/01/2016 Date Data Arrived at EDR: 08/09/2016 Date Made Active in Reports: 10/11/2016

Number of Days to Update: 63

Source: Health Care Agency Telephone: 714-834-3446 Last EDR Contact: 11/08/2016

Next Scheduled EDR Contact: 02/20/2017 Data Release Frequency: Quarterly

### PLACER COUNTY:

Master List of Facilities

List includes aboveground tanks, underground tanks and cleanup sites.

Date of Government Version: 09/02/2016 Date Data Arrived at EDR: 09/06/2016 Date Made Active in Reports: 10/14/2016

Number of Days to Update: 38

Source: Placer County Health and Human Services

Telephone: 530-745-2363 Last EDR Contact: 12/02/2016

Next Scheduled EDR Contact: 03/20/2017 Data Release Frequency: Semi-Annually

#### RIVERSIDE COUNTY:

Listing of Underground Tank Cleanup Sites

Riverside County Underground Storage Tank Cleanup Sites (LUST).

Date of Government Version: 06/13/2016 Date Data Arrived at EDR: 07/18/2016 Date Made Active in Reports: 10/07/2016

Number of Days to Update: 81

Source: Department of Environmental Health Telephone: 951-358-5055

Last EDR Contact: 09/19/2016

Next Scheduled EDR Contact: 01/02/2017 Data Release Frequency: Quarterly

Underground Storage Tank Tank List

Underground storage tank sites located in Riverside county.

Date of Government Version: 07/13/2016 Date Data Arrived at EDR: 07/18/2016 Date Made Active in Reports: 08/08/2016

Number of Days to Update: 21

Source: Department of Environmental Health

Telephone: 951-358-5055 Last EDR Contact: 09/19/2016

Next Scheduled EDR Contact: 01/02/2017 Data Release Frequency: Quarterly

#### SACRAMENTO COUNTY:

Toxic Site Clean-Up List

List of sites where unauthorized releases of potentially hazardous materials have occurred.

Date of Government Version: 08/22/2016 Date Data Arrived at EDR: 10/04/2016 Date Made Active in Reports: 11/18/2016

Number of Days to Update: 45

Source: Sacramento County Environmental Management

Telephone: 916-875-8406 Last EDR Contact: 10/04/2016

Next Scheduled EDR Contact: 01/16/2017 Data Release Frequency: Quarterly

Master Hazardous Materials Facility List

Any business that has hazardous materials on site - hazardous material storage sites, underground storage tanks, waste generators.

Date of Government Version: 05/02/2016 Date Data Arrived at EDR: 07/06/2016 Date Made Active in Reports: 08/18/2016

Number of Days to Update: 43

Source: Sacramento County Environmental Management

Telephone: 916-875-8406 Last EDR Contact: 10/04/2016

Next Scheduled EDR Contact: 01/16/2017 Data Release Frequency: Quarterly

### SAN BERNARDINO COUNTY:

**Hazardous Material Permits** 

This listing includes underground storage tanks, medical waste handlers/generators, hazardous materials handlers, hazardous waste generators, and waste oil generators/handlers.

Date of Government Version: 09/06/2016 Date Data Arrived at EDR: 09/07/2016 Date Made Active in Reports: 10/19/2016

Number of Days to Update: 42

Source: San Bernardino County Fire Department Hazardous Materials Division

Telephone: 909-387-3041 Last EDR Contact: 11/07/2016

Next Scheduled EDR Contact: 02/20/2017 Data Release Frequency: Quarterly

### SAN DIEGO COUNTY:

Hazardous Materials Management Division Database

The database includes: HE58 - This report contains the business name, site address, business phone number, establishment 'H' permit number, type of permit, and the business status. HE17 - In addition to providing the same information provided in the HE58 listing, HE17 provides inspection dates, violations received by the establishment, hazardous waste generated, the quantity, method of storage, treatment/disposal of waste and the hauler, and information on underground storage tanks. Unauthorized Release List - Includes a summary of environmental contamination cases in San Diego County (underground tank cases, non-tank cases, groundwater contamination, and soil contamination are included.)

Date of Government Version: 09/23/2013 Date Data Arrived at EDR: 09/24/2013 Date Made Active in Reports: 10/17/2013

Number of Days to Update: 23

Source: Hazardous Materials Management Division

Telephone: 619-338-2268 Last EDR Contact: 12/06/2016

Next Scheduled EDR Contact: 03/20/2017 Data Release Frequency: Quarterly

Solid Waste Facilities

San Diego County Solid Waste Facilities.

Date of Government Version: 10/31/2015 Date Data Arrived at EDR: 11/07/2015 Date Made Active in Reports: 01/04/2016

Number of Days to Update: 58

Source: Department of Health Services

Telephone: 619-338-2209 Last EDR Contact: 12/02/2016

Next Scheduled EDR Contact: 02/06/2017 Data Release Frequency: Varies

**Environmental Case Listing** 

The listing contains all underground tank release cases and projects pertaining to properties contaminated with hazardous substances that are actively under review by the Site Assessment and Mitigation Program.

Date of Government Version: 03/23/2010 Date Data Arrived at EDR: 06/15/2010 Date Made Active in Reports: 07/09/2010

Number of Days to Update: 24

Source: San Diego County Department of Environmental Health

Telephone: 619-338-2371 Last EDR Contact: 12/02/2016

Next Scheduled EDR Contact: 03/20/2017 Data Release Frequency: No Update Planned

SAN FRANCISCO COUNTY:

**Local Oversite Facilities** 

A listing of leaking underground storage tank sites located in San Francisco county.

Date of Government Version: 09/19/2008 Date Data Arrived at EDR: 09/19/2008 Date Made Active in Reports: 09/29/2008

Number of Days to Update: 10

Source: Department Of Public Health San Francisco County

Telephone: 415-252-3920 Last EDR Contact: 11/07/2016

Next Scheduled EDR Contact: 02/20/2017 Data Release Frequency: Quarterly

**Underground Storage Tank Information** 

Underground storage tank sites located in San Francisco county.

Date of Government Version: 11/29/2010 Date Data Arrived at EDR: 03/10/2011 Date Made Active in Reports: 03/15/2011

Number of Days to Update: 5

Source: Department of Public Health Telephone: 415-252-3920

Last EDR Contact: 11/16/2016

Next Scheduled EDR Contact: 02/20/2017
Data Release Frequency: Quarterly

SAN JOAQUIN COUNTY:

San Joaquin Co. UST

A listing of underground storage tank locations in San Joaquin county.

Date of Government Version: 09/21/2016 Date Data Arrived at EDR: 09/22/2016 Date Made Active in Reports: 10/18/2016

Number of Days to Update: 26

Source: Environmental Health Department

Telephone: N/A

Last EDR Contact: 09/19/2016

Next Scheduled EDR Contact: 01/02/2017 Data Release Frequency: Semi-Annually

SAN LUIS OBISPO COUNTY:

**CUPA Facility List** 

Cupa Facility List.

Date of Government Version: 08/18/2016 Date Data Arrived at EDR: 08/22/2016 Date Made Active in Reports: 10/04/2016

Number of Days to Update: 43

Source: San Luis Obispo County Public Health Department

Telephone: 805-781-5596 Last EDR Contact: 11/16/2016

Next Scheduled EDR Contact: 03/06/2017 Data Release Frequency: Varies

SAN MATEO COUNTY:

#### **Business Inventory**

List includes Hazardous Materials Business Plan, hazardous waste generators, and underground storage tanks.

Date of Government Version: 06/02/2016 Date Data Arrived at EDR: 06/07/2016 Date Made Active in Reports: 06/22/2016

Number of Days to Update: 15

Source: San Mateo County Environmental Health Services Division

Telephone: 650-363-1921 Last EDR Contact: 12/09/2016

Next Scheduled EDR Contact: 03/20/2017 Data Release Frequency: Annually

#### Fuel Leak List

A listing of leaking underground storage tank sites located in San Mateo county.

Date of Government Version: 06/09/2016 Date Data Arrived at EDR: 06/13/2016 Date Made Active in Reports: 08/09/2016

Number of Days to Update: 57

Source: San Mateo County Environmental Health Services Division

Telephone: 650-363-1921 Last EDR Contact: 12/09/2016

Next Scheduled EDR Contact: 03/27/2017 Data Release Frequency: Semi-Annually

### SANTA BARBARA COUNTY:

#### **CUPA Facility Listing**

CUPA Program Listing from the Environmental Health Services division.

Date of Government Version: 09/08/2011 Date Data Arrived at EDR: 09/09/2011 Date Made Active in Reports: 10/07/2011

Number of Days to Update: 28

Source: Santa Barbara County Public Health Department

Telephone: 805-686-8167 Last EDR Contact: 11/16/2016

Next Scheduled EDR Contact: 03/06/2017 Data Release Frequency: Varies

#### SANTA CLARA COUNTY:

#### Cupa Facility List

Cupa facility list

Date of Government Version: 08/17/2016 Date Data Arrived at EDR: 08/22/2016 Date Made Active in Reports: 10/04/2016

Number of Days to Update: 43

Source: Department of Environmental Health

Telephone: 408-918-1973 Last EDR Contact: 11/16/2016

Next Scheduled EDR Contact: 03/06/2017 Data Release Frequency: Varies

## HIST LUST - Fuel Leak Site Activity Report

A listing of open and closed leaking underground storage tanks. This listing is no longer updated by the county. Leaking underground storage tanks are now handled by the Department of Environmental Health.

Date of Government Version: 03/29/2005 Date Data Arrived at EDR: 03/30/2005 Date Made Active in Reports: 04/21/2005

Number of Days to Update: 22

Source: Santa Clara Valley Water District

Telephone: 408-265-2600 Last EDR Contact: 03/23/2009

Next Scheduled EDR Contact: 06/22/2009 Data Release Frequency: No Update Planned

#### LOP Listing

A listing of leaking underground storage tanks located in Santa Clara county.

Date of Government Version: 03/03/2014 Date Data Arrived at EDR: 03/05/2014 Date Made Active in Reports: 03/18/2014

Number of Days to Update: 13

Source: Department of Environmental Health

Telephone: 408-918-3417 Last EDR Contact: 11/28/2016

Next Scheduled EDR Contact: 03/13/2017 Data Release Frequency: Annually

#### Hazardous Material Facilities

Hazardous material facilities, including underground storage tank sites.

Date of Government Version: 08/03/2016 Date Data Arrived at EDR: 08/08/2016 Date Made Active in Reports: 10/07/2016

Number of Days to Update: 60

Source: City of San Jose Fire Department

Telephone: 408-535-7694 Last EDR Contact: 11/07/2016

Next Scheduled EDR Contact: 02/20/2017 Data Release Frequency: Annually

#### SANTA CRUZ COUNTY:

### **CUPA Facility List**

CUPA facility listing.

Date of Government Version: 08/17/2016 Date Data Arrived at EDR: 08/22/2016 Date Made Active in Reports: 10/04/2016

Number of Days to Update: 43

Source: Santa Cruz County Environmental Health

Telephone: 831-464-2761 Last EDR Contact: 11/16/2016

Next Scheduled EDR Contact: 03/06/2017 Data Release Frequency: Varies

#### SHASTA COUNTY:

#### **CUPA Facility List**

Cupa Facility List.

Date of Government Version: 09/12/2016 Date Data Arrived at EDR: 09/15/2016 Date Made Active in Reports: 10/14/2016

Number of Days to Update: 29

Source: Shasta County Department of Resource Management

Telephone: 530-225-5789 Last EDR Contact: 11/21/2016

Next Scheduled EDR Contact: 03/06/2017 Data Release Frequency: Varies

#### SOLANO COUNTY:

### Leaking Underground Storage Tanks

A listing of leaking underground storage tank sites located in Solano county.

Date of Government Version: 06/09/2016 Date Data Arrived at EDR: 06/13/2016 Date Made Active in Reports: 08/09/2016

Number of Days to Update: 57

Source: Solano County Department of Environmental Management

Telephone: 707-784-6770 Last EDR Contact: 12/09/2016

Next Scheduled EDR Contact: 03/27/2017 Data Release Frequency: Quarterly

#### **Underground Storage Tanks**

Underground storage tank sites located in Solano county.

Date of Government Version: 09/26/2016 Date Data Arrived at EDR: 09/29/2016 Date Made Active in Reports: 10/18/2016

Number of Days to Update: 19

Source: Solano County Department of Environmental Management

Telephone: 707-784-6770 Last EDR Contact: 12/09/2016

Next Scheduled EDR Contact: 03/27/2017 Data Release Frequency: Quarterly

### SONOMA COUNTY:

Cupa Facility List Cupa Facility list

Date of Government Version: 09/27/2016 Date Data Arrived at EDR: 09/28/2016 Date Made Active in Reports: 11/22/2016

Number of Days to Update: 55

Source: County of Sonoma Fire & Emergency Services Department

Telephone: 707-565-1174 Last EDR Contact: 09/26/2016

Next Scheduled EDR Contact: 01/09/2017 Data Release Frequency: Varies

Leaking Underground Storage Tank Sites

A listing of leaking underground storage tank sites located in Sonoma county.

Date of Government Version: 07/01/2016 Date Data Arrived at EDR: 07/05/2016 Date Made Active in Reports: 08/18/2016

Number of Days to Update: 44

Source: Department of Health Services

Telephone: 707-565-6565 Last EDR Contact: 09/26/2016

Next Scheduled EDR Contact: 01/09/2017 Data Release Frequency: Quarterly

SUTTER COUNTY:

**Underground Storage Tanks** 

Underground storage tank sites located in Sutter county.

Date of Government Version: 08/05/2016 Date Data Arrived at EDR: 09/06/2016 Date Made Active in Reports: 12/02/2016

Number of Days to Update: 87

Source: Sutter County Department of Agriculture

Telephone: 530-822-7500 Last EDR Contact: 12/02/2016

Next Scheduled EDR Contact: 03/20/2017 Data Release Frequency: Semi-Annually

TUOLUMNE COUNTY:

CUPA Facility List Cupa facility list

> Date of Government Version: 08/12/2016 Date Data Arrived at EDR: 08/16/2016 Date Made Active in Reports: 10/04/2016

Number of Days to Update: 49

Source: Divison of Environmental Health

Telephone: 209-533-5633 Last EDR Contact: 10/24/2016

Next Scheduled EDR Contact: 02/06/2017

Data Release Frequency: Varies

**VENTURA COUNTY:** 

Business Plan, Hazardous Waste Producers, and Operating Underground Tanks

The BWT list indicates by site address whether the Environmental Health Division has Business Plan (B), Waste Producer (W), and/or Underground Tank (T) information.

Date of Government Version: 06/28/2016 Date Data Arrived at EDR: 08/01/2016 Date Made Active in Reports: 09/23/2016

Number of Days to Update: 53

Source: Ventura County Environmental Health Division

Telephone: 805-654-2813 Last EDR Contact: 10/24/2016

Next Scheduled EDR Contact: 02/06/2017 Data Release Frequency: Quarterly

Inventory of Illegal Abandoned and Inactive Sites

Ventura County Inventory of Closed, Illegal Abandoned, and Inactive Sites.

Date of Government Version: 12/01/2011 Date Data Arrived at EDR: 12/01/2011 Date Made Active in Reports: 01/19/2012

Number of Days to Update: 49

Source: Environmental Health Division

Telephone: 805-654-2813 Last EDR Contact: 09/29/2016

Next Scheduled EDR Contact: 01/16/2017 Data Release Frequency: Annually

Listing of Underground Tank Cleanup Sites

Ventura County Underground Storage Tank Cleanup Sites (LUST).

Date of Government Version: 05/29/2008 Date Data Arrived at EDR: 06/24/2008 Date Made Active in Reports: 07/31/2008

Number of Days to Update: 37

Source: Environmental Health Division

Telephone: 805-654-2813 Last EDR Contact: 11/14/2016

Next Scheduled EDR Contact: 02/27/2017 Data Release Frequency: Quarterly

Medical Waste Program List

To protect public health and safety and the environment from potential exposure to disease causing agents, the Environmental Health Division Medical Waste Program regulates the generation, handling, storage, treatment and disposal of medical waste throughout the County.

Date of Government Version: 06/28/2016 Date Data Arrived at EDR: 08/01/2016 Date Made Active in Reports: 10/07/2016

Number of Days to Update: 67

Source: Ventura County Resource Management Agency

Telephone: 805-654-2813 Last EDR Contact: 10/24/2016

Next Scheduled EDR Contact: 02/06/2017 Data Release Frequency: Quarterly

Underground Tank Closed Sites List

Ventura County Operating Underground Storage Tank Sites (UST)/Underground Tank Closed Sites List.

Date of Government Version: 08/29/2016 Date Data Arrived at EDR: 09/14/2016 Date Made Active in Reports: 10/11/2016

Number of Days to Update: 27

Source: Environmental Health Division

Telephone: 805-654-2813 Last EDR Contact: 09/14/2016

Next Scheduled EDR Contact: 12/26/2016 Data Release Frequency: Quarterly

YOLO COUNTY:

Underground Storage Tank Comprehensive Facility Report
Underground storage tank sites located in Yolo county.

Date of Government Version: 06/30/2016

Date Data Arrived at EDR: 08/24/2016
Date Made Active in Reports: 10/11/2016

Number of Days to Update: 48

Source: Yolo County Department of Health

Telephone: 530-666-8646 Last EDR Contact: 11/14/2016

Next Scheduled EDR Contact: 01/16/2017 Data Release Frequency: Annually

YUBA COUNTY:

**CUPA Facility List** 

CUPA facility listing for Yuba County.

Date of Government Version: 08/03/2016 Date Data Arrived at EDR: 08/05/2016 Date Made Active in Reports: 10/05/2016

Number of Days to Update: 61

Source: Yuba County Environmental Health Department

Telephone: 530-749-7523 Last EDR Contact: 10/31/2016

Next Scheduled EDR Contact: 02/13/2017 Data Release Frequency: Varies

### OTHER DATABASE(S)

Depending on the geographic area covered by this report, the data provided in these specialty databases may or may not be complete. For example, the existence of wetlands information data in a specific report does not mean that all wetlands in the area covered by the report are included. Moreover, the absence of any reported wetlands information does not necessarily mean that wetlands do not exist in the area covered by the report.

CT MANIFEST: Hazardous Waste Manifest Data

Facility and manifest data. Manifest is a document that lists and tracks hazardous waste from the generator through transporters to a tsd facility.

Date of Government Version: 07/30/2013 Date Data Arrived at EDR: 08/19/2013 Date Made Active in Reports: 10/03/2013

Number of Days to Update: 45

Source: Department of Energy & Environmental Protection

Telephone: 860-424-3375 Last EDR Contact: 11/11/2016

Next Scheduled EDR Contact: 02/27/2017 Data Release Frequency: No Update Planned

NJ MANIFEST: Manifest Information Hazardous waste manifest information.

> Date of Government Version: 12/31/2013 Date Data Arrived at EDR: 07/17/2015 Date Made Active in Reports: 08/12/2015

Number of Days to Update: 26

Source: Department of Environmental Protection

Telephone: N/A

Last EDR Contact: 10/12/2016

Next Scheduled EDR Contact: 01/23/2017 Data Release Frequency: Annually

NY MANIFEST: Facility and Manifest Data

Manifest is a document that lists and tracks hazardous waste from the generator through transporters to a TSD

facility

Date of Government Version: 08/01/2016 Date Data Arrived at EDR: 08/03/2016 Date Made Active in Reports: 09/09/2016

Number of Days to Update: 37

Source: Department of Environmental Conservation

Telephone: 518-402-8651 Last EDR Contact: 11/02/2016

Next Scheduled EDR Contact: 02/13/2017 Data Release Frequency: Annually

PA MANIFEST: Manifest Information Hazardous waste manifest information.

> Date of Government Version: 12/31/2015 Date Data Arrived at EDR: 07/22/2016 Date Made Active in Reports: 11/22/2016

Number of Days to Update: 123

Source: Department of Environmental Protection

Telephone: 717-783-8990 Last EDR Contact: 10/14/2016

Next Scheduled EDR Contact: 01/30/2017 Data Release Frequency: Annually

RI MANIFEST: Manifest information Hazardous waste manifest information

> Date of Government Version: 12/31/2013 Date Data Arrived at EDR: 06/19/2015 Date Made Active in Reports: 07/15/2015

Number of Days to Update: 26

Source: Department of Environmental Management

Telephone: 401-222-2797 Last EDR Contact: 11/21/2016

Next Scheduled EDR Contact: 03/06/2017 Data Release Frequency: Annually

WI MANIFEST: Manifest Information Hazardous waste manifest information.

> Date of Government Version: 12/31/2015 Date Data Arrived at EDR: 04/14/2016 Date Made Active in Reports: 06/03/2016

Number of Days to Update: 50

Source: Department of Natural Resources

Telephone: N/A

Last EDR Contact: 09/12/2016

Next Scheduled EDR Contact: 12/26/2016 Data Release Frequency: Annually

Oil/Gas Pipelines

Source: PennWell Corporation

Petroleum Bundle (Crude Oil, Refined Products, Petrochemicals, Gas Liquids (LPG/NGL), and Specialty Gases (Miscellaneous)) N = Natural Gas Bundle (Natural Gas, Gas Liquids (LPG/NGL), and Specialty Gases (Miscellaneous)). This map includes information copyrighted by PennWell Corporation. This information is provided on a best effort basis and PennWell Corporation does not guarantee its accuracy nor warrant its fitness for any particular purpose. Such information has been reprinted with the permission of PennWell.

Electric Power Transmission Line Data

Source: PennWell Corporation

This map includes information copyrighted by PennWell Corporation. This information is provided on a best effort basis and PennWell Corporation does not guarantee its accuracy nor warrant its fitness for any particular purpose. Such information has been reprinted with the permission of PennWell.

Sensitive Receptors: There are individuals deemed sensitive receptors due to their fragile immune systems and special sensitivity to environmental discharges. These sensitive receptors typically include the elderly, the sick, and children. While the location of all sensitive receptors cannot be determined, EDR indicates those buildings and facilities - schools, daycares, hospitals, medical centers, and nursing homes - where individuals who are sensitive receptors are likely to be located.

#### AHA Hospitals:

Source: American Hospital Association, Inc.

Telephone: 312-280-5991

The database includes a listing of hospitals based on the American Hospital Association's annual survey of hospitals.

Medical Centers: Provider of Services Listing

Source: Centers for Medicare & Medicaid Services

Telephone: 410-786-3000

A listing of hospitals with Medicare provider number, produced by Centers of Medicare & Medicaid Services,

a federal agency within the U.S. Department of Health and Human Services.

Nursing Homes

Source: National Institutes of Health

Telephone: 301-594-6248

Information on Medicare and Medicaid certified nursing homes in the United States.

**Public Schools** 

Source: National Center for Education Statistics

Telephone: 202-502-7300

The National Center for Education Statistics' primary database on elementary

and secondary public education in the United States. It is a comprehensive, annual, national statistical database of all public elementary and secondary schools and school districts, which contains data that are comparable across all states.

**Private Schools** 

Source: National Center for Education Statistics

Telephone: 202-502-7300

The National Center for Education Statistics' primary database on private school locations in the United States.

Daycare Centers: Licensed Facilities Source: Department of Social Services

Telephone: 916-657-4041

Flood Zone Data: This data was obtained from the Federal Emergency Management Agency (FEMA). It depicts 100-year and 500-year flood zones as defined by FEMA. It includes the National Flood Hazard Layer (NFHL) which incorporates Flood Insurance Rate Map (FIRM) data and Q3 data from FEMA in areas not covered by NFHL.

Source: FEMA

Telephone: 877-336-2627

Date of Government Version: 2003, 2015

NWI: National Wetlands Inventory. This data, available in select counties across the country, was obtained by EDR in 2002, 2005 and 2010 from the U.S. Fish and Wildlife Service.

State Wetlands Data: Wetland Inventory Source: Department of Fish & Game

Telephone: 916-445-0411

Current USGS 7.5 Minute Topographic Map Source: U.S. Geological Survey

## STREET AND ADDRESS INFORMATION

© 2015 TomTom North America, Inc. All rights reserved. This material is proprietary and the subject of copyright protection and other intellectual property rights owned by or licensed to Tele Atlas North America, Inc. The use of this material is subject to the terms of a license agreement. You will be held liable for any unauthorized copying or disclosure of this material.

# **GEOCHECK®-PHYSICAL SETTING SOURCE ADDENDUM**

#### **TARGET PROPERTY ADDRESS**

KAWANA SPRINGS COMMUNITY PARK KAWANA SPRINGS COMMUNITY PARK SANTA ROSA, CA 95404

#### **TARGET PROPERTY COORDINATES**

Latitude (North): 38.417624 - 38° 25' 3.45" Longitude (West): 122.693755 - 122° 41' 37.52"

Universal Tranverse Mercator: Zone 10 UTM X (Meters): 526735.0 UTM Y (Meters): 4251990.5

Elevation: 204 ft. above sea level

### **USGS TOPOGRAPHIC MAP**

Target Property Map: 5602166 SANTA ROSA, CA

Version Date: 2012

EDR's GeoCheck Physical Setting Source Addendum is provided to assist the environmental professional in forming an opinion about the impact of potential contaminant migration.

Assessment of the impact of contaminant migration generally has two principal investigative components:

- 1. Groundwater flow direction, and
- 2. Groundwater flow velocity.

Groundwater flow direction may be impacted by surface topography, hydrology, hydrogeology, characteristics of the soil, and nearby wells. Groundwater flow velocity is generally impacted by the nature of the geologic strata.

## **GROUNDWATER FLOW DIRECTION INFORMATION**

Groundwater flow direction for a particular site is best determined by a qualified environmental professional using site-specific well data. If such data is not reasonably ascertainable, it may be necessary to rely on other sources of information, such as surface topographic information, hydrologic information, hydrogeologic data collected on nearby properties, and regional groundwater flow information (from deep aquifers).

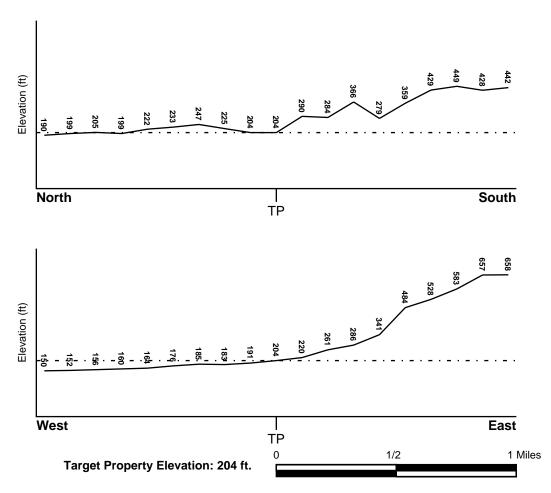
### **TOPOGRAPHIC INFORMATION**

Surface topography may be indicative of the direction of surficial groundwater flow. This information can be used to assist the environmental professional in forming an opinion about the impact of nearby contaminated properties or, should contamination exist on the target property, what downgradient sites might be impacted.

#### TARGET PROPERTY TOPOGRAPHY

General Topographic Gradient: General WNW

#### SURROUNDING TOPOGRAPHY: ELEVATION PROFILES



Source: Topography has been determined from the USGS 7.5' Digital Elevation Model and should be evaluated on a relative (not an absolute) basis. Relative elevation information between sites of close proximity should be field verified.

### HYDROLOGIC INFORMATION

Surface water can act as a hydrologic barrier to groundwater flow. Such hydrologic information can be used to assist the environmental professional in forming an opinion about the impact of nearby contaminated properties or, should contamination exist on the target property, what downgradient sites might be impacted.

Refer to the Physical Setting Source Map following this summary for hydrologic information (major waterways and bodies of water).

#### **FEMA FLOOD ZONE**

Flood Plain Panel at Target Property FEMA Source Type

06097C0737F FEMA FIRM Flood data

Additional Panels in search area: FEMA Source Type

0603750725B FEMA Q3 Flood data 06097C0741F FEMA FIRM Flood data

NATIONAL WETLAND INVENTORY

NWI Quad at Target Property Data Coverage

SANTA ROSA YES - refer to the Overview Map and Detail Map

### HYDROGEOLOGIC INFORMATION

Hydrogeologic information obtained by installation of wells on a specific site can often be an indicator of groundwater flow direction in the immediate area. Such hydrogeologic information can be used to assist the environmental professional in forming an opinion about the impact of nearby contaminated properties or, should contamination exist on the target property, what downgradient sites might be impacted.

## Site-Specific Hydrogeological Data\*:

Search Radius: 1.25 miles Status: Not found

### **AQUIFLOW®**

Search Radius: 1.000 Mile.

EDR has developed the AQUIFLOW Information System to provide data on the general direction of groundwater flow at specific points. EDR has reviewed reports submitted by environmental professionals to regulatory authorities at select sites and has extracted the date of the report, groundwater flow direction as determined hydrogeologically, and the depth to water table.

For additional site information, refer to Physical Setting Source Map Findings.

## **GROUNDWATER FLOW VELOCITY INFORMATION**

Groundwater flow velocity information for a particular site is best determined by a qualified environmental professional using site specific geologic and soil strata data. If such data are not reasonably ascertainable, it may be necessary to rely on other sources of information, including geologic age identification, rock stratigraphic unit and soil characteristics data collected on nearby properties and regional soil information. In general, contaminant plumes move more quickly through sandy-gravelly types of soils than silty-clayey types of soils.

## GEOLOGIC INFORMATION IN GENERAL AREA OF TARGET PROPERTY

Geologic information can be used by the environmental professional in forming an opinion about the relative speed at which contaminant migration may be occurring.

#### **ROCK STRATIGRAPHIC UNIT**

#### **GEOLOGIC AGE IDENTIFICATION**

Era: Cenozoic Category: Volcanic Rocks

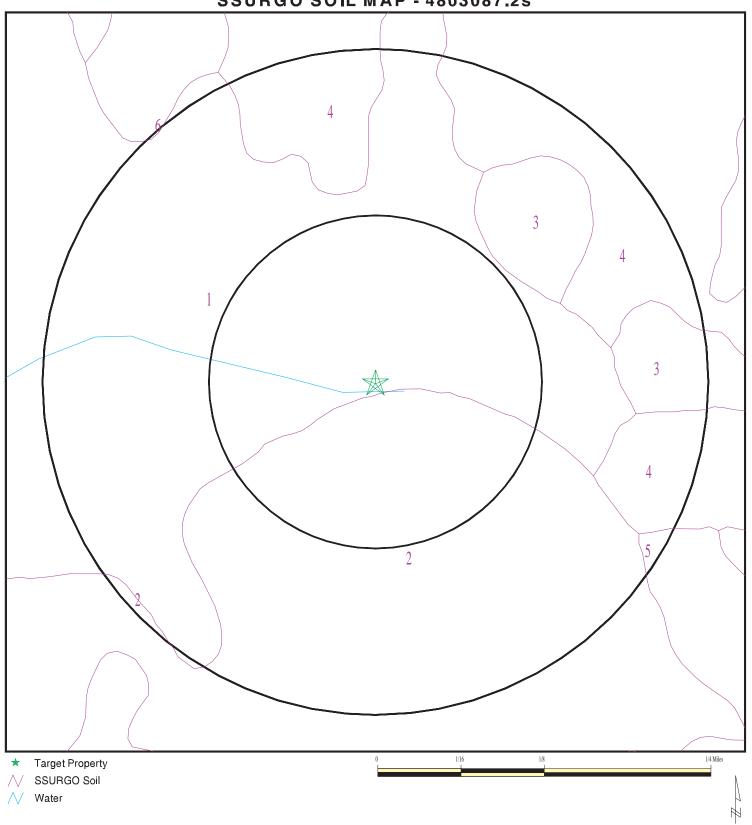
System: Tertiary

Series: Pliocene volcanic rocks

Code: Tpv (decoded above as Era, System & Series)

Geologic Age and Rock Stratigraphic Unit Source: P.G. Schruben, R.E. Arndt and W.J. Bawiec, Geology of the Conterminous U.S. at 1:2,500,000 Scale - a digital representation of the 1974 P.B. King and H.M. Beikman Map, USGS Digital Data Series DDS - 11 (1994).

# SSURGO SOIL MAP - 4803087.2s



SITE NAME: Kawana Springs Community Park ADDRESS: Kawana Springs Community Park Santa Rosa CA 95404 LAT/LONG: 38.417624 / 122.693755

CLIENT: David Powers & Associates
CONTACT: Tali Ashurov
INQUIRY#: 4803087.2s

DATE: December 12, 2016 5:24 pm

#### DOMINANT SOIL COMPOSITION IN GENERAL AREA OF TARGET PROPERTY

The U.S. Department of Agriculture's (USDA) Soil Conservation Service (SCS) leads the National Cooperative Soil Survey (NCSS) and is responsible for collecting, storing, maintaining and distributing soil survey information for privately owned lands in the United States. A soil map in a soil survey is a representation of soil patterns in a landscape. The following information is based on Soil Conservation Service SSURGO data.

Soil Map ID: 1

Soil Component Name: CLEAR LAKE

Soil Surface Texture: clay

Hydrologic Group: Class D - Very slow infiltration rates. Soils are clayey, have a high

> 0 inches

water table, or are shallow to an impervious layer.

Soil Drainage Class: Poorly drained

Hydric Status: All hydric

Depth to Watertable Min:

Corrosion Potential - Uncoated Steel: High

Depth to Bedrock Min: > 0 inches

**Soil Layer Information** Saturated **Boundary** Classification hvdraulic conductivity **AASHTO Group** Layer Upper Lower Soil Texture Class **Unified Soil Soil Reaction** micro m/sec (pH) FINE-GRAINED 1 38 inches Silt-Clay Max: 1.4 Max: 7.3 0 inches clay Materials (more SOILS, Silts and Min: 5.6 Min: 0.42 than 35 pct. Clays (liquid passing No. limit 50% or 200), Clayey more), Fat Clay. Soils. 2 FINE-GRAINED 38 inches 59 inches Silt-Clay Max: 1.4 Max: 8.4 clay SOILS, Silts and Materials (more Min: 0.42 Min: 7.4

than 35 pct.

passing No.

200), Clayey Soils. Clays (liquid

limit 50% or more), Fat Clay.

### Soil Map ID: 2

Soil Component Name: TOOMES

Soil Surface Texture: loam

Hydrologic Group: Class D - Very slow infiltration rates. Soils are clayey, have a high

water table, or are shallow to an impervious layer.

Soil Drainage Class: Well drained

Hydric Status: Not hydric

Corrosion Potential - Uncoated Steel: Moderate

Depth to Bedrock Min: > 31 inches

Depth to Watertable Min: > 0 inches

	Soil Layer Information							
	Boundary			Classification		Saturated hydraulic		
Layer	Upper	Lower	Soil Texture Class	AASHTO Group	Unified Soil	conductivity S	Soil Reaction (pH)	
1	0 inches	12 inches	loam	Silt-Clay Materials (more than 35 pct. passing No. 200), Clayey Soils.	FINE-GRAINED SOILS, Silts and Clays (liquid limit less than 50%), Lean Clay	Max: 14 Min: 4	Max: 6.5 Min: 5.6	
2	12 inches	16 inches	unweathered bedrock	Not reported	Not reported	Max: Min:	Max: Min:	

Soil Map ID: 3

Soil Component Name: GOULDING

Soil Surface Texture: cobbly clay loam

Hydrologic Group: Class D - Very slow infiltration rates. Soils are clayey, have a high

water table, or are shallow to an impervious layer.

Soil Drainage Class: Well drained

Hydric Status: Not hydric

Corrosion Potential - Uncoated Steel: Moderate

Depth to Bedrock Min: > 36 inches

Depth to Watertable Min: > 0 inches

Soil Layer Information							
	Воц	ındary		Classification		Saturated hydraulic	
Layer	Upper	Lower	Soil Texture Class	AASHTO Group	Unified Soil	conductivity micro m/sec (pH)	Soil Reaction (pH)
1	0 inches	9 inches	cobbly clay loam	Silt-Clay Materials (more than 35 pct. passing No. 200), Clayey Soils.	FINE-GRAINED SOILS, Silts and Clays (liquid limit less than 50%), Lean Clay	Max: 14 Min: 4	Max: 6.5 Min: 5.6

	Soil Layer Information							
	Bou	ındary		Classification		Saturated hydraulic		
Layer	Upper	Lower	Soil Texture Class	AASHTO Group	Unified Soil	conductivity micro m/sec		
2	9 inches	18 inches	very gravelly clay loam	Granular materials (35 pct. or less passing No. 200), Silty, or Clayey Gravel and Sand.	COARSE-GRAINED SOILS, Gravels, Gravels with fines, Clayey Gravel	Max: 14 Min: 4	Max: 6.5 Min: 6.1	
3	18 inches	22 inches	unweathered bedrock	Not reported	Not reported	Max: Min:	Max: Min:	

## Soil Map ID: 4

Soil Component Name: RAYNOR

Soil Surface Texture: clay

Hydrologic Group: Class D - Very slow infiltration rates. Soils are clayey, have a high

water table, or are shallow to an impervious layer.

Soil Drainage Class: Well drained

Hydric Status: Not hydric

Corrosion Potential - Uncoated Steel: High

Depth to Bedrock Min: > 127 inches

Depth to Watertable Min: > 0 inches

	Bou	ındary		Classif	fication	Saturated	
Layer	Upper	Lower	Soil Texture Class	AASHTO Group	Unified Soil	hydraulic conductivity micro m/sec	Soil Reaction (pH)
1	0 inches	16 inches	clay	Silt-Clay Materials (more than 35 pct. passing No. 200), Clayey Soils.	FINE-GRAINED SOILS, Silts and Clays (liquid limit 50% or more), Fat Clay.	Max: 1.4 Min: 0.42	Max: 7.3 Min: 6.1
2	16 inches	46 inches	clay	Silt-Clay Materials (more than 35 pct. passing No. 200), Clayey Soils.	FINE-GRAINED SOILS, Silts and Clays (liquid limit 50% or more), Fat Clay.	Max: 1.4 Min: 0.42	Max: 8.4 Min: 7.4

	Soil Layer Information							
	Boundary			Classification		Saturated hydraulic		
Layer	Upper	Lower	Soil Texture Class	AASHTO Group	Unified Soil	conductivity micro m/sec	Soil Reaction (pH)	
3	46 inches	55 inches	very cobbly clay	Silt-Clay Materials (more than 35 pct. passing No. 200), Clayey Soils.	FINE-GRAINED SOILS, Silts and Clays (liquid limit 50% or more), Fat Clay.	Max: 1.4 Min: 0.42	Max: 8.4 Min: 7.4	
4	55 inches	59 inches	fragmental material	Not reported	Not reported	Max: Min:	Max: Min:	

## Soil Map ID: 5

Soil Component Name: GOULDING

Soil Surface Texture: cobbly clay loam

Hydrologic Group: Class D - Very slow infiltration rates. Soils are clayey, have a high

water table, or are shallow to an impervious layer.

Soil Drainage Class: Well drained

Hydric Status: Not hydric

Corrosion Potential - Uncoated Steel: Moderate

Depth to Bedrock Min: > 36 inches

Depth to Watertable Min: > 0 inches

			Soil Layer	r Information			
	Boundary			Classification		Saturated hydraulic	
Layer	Upper	Lower	Soil Texture Class	AASHTO Group	Unified Soil	conductivity micro m/sec	
1	0 inches	9 inches	cobbly clay loam	Silt-Clay Materials (more than 35 pct. passing No. 200), Clayey Soils.	FINE-GRAINED SOILS, Silts and Clays (liquid limit less than 50%), Lean Clay	Max: 14 Min: 4	Max: 6.5 Min: 5.6
2	9 inches	18 inches	very gravelly clay loam	Granular materials (35 pct. or less passing No. 200), Silty, or Clayey Gravel and Sand.	COARSE-GRAINED SOILS, Gravels, Gravels with fines, Clayey Gravel	Max: 14 Min: 4	Max: 6.5 Min: 6.1

	Soil Layer Information							
	Boui	ndary		Classification		Saturated hydraulic		
Layer	Upper	Lower	Soil Texture Class	AASHTO Group	Unified Soil		Soil Reaction (pH)	
3	18 inches	22 inches	unweathered bedrock	Not reported	Not reported	Max: Min:	Max: Min:	

Soil Map ID: 6

Soil Component Name: HAIRE

Soil Surface Texture: clay loam

Hydrologic Group: Class C - Slow infiltration rates. Soils with layers impeding downward

movement of water, or soils with moderately fine or fine textures.

Soil Drainage Class: Moderately well drained

Hydric Status: Not hydric

Corrosion Potential - Uncoated Steel: High

Depth to Bedrock Min: > 0 inches

Depth to Watertable Min: > 0 inches

			Soil Layer	Information			
	Воц	ındary		Classi	fication	Saturated hydraulic	
Layer	Upper	Lower	Soil Texture Class	AASHTO Group	Unified Soil	conductivity micro m/sec	
1	0 inches	14 inches	clay loam	Silt-Clay Materials (more than 35 pct. passing No. 200), Clayey Soils.	FINE-GRAINED SOILS, Silts and Clays (liquid limit less than 50%), Lean Clay	Max: 4 Min: 1.4	Max: 7.3 Min: 6.1
2	14 inches	27 inches	clay	Silt-Clay Materials (more than 35 pct. passing No. 200), Clayey Soils.	FINE-GRAINED SOILS, Silts and Clays (liquid limit 50% or more), Fat Clay.	Max: 1.4 Min: 0.42	Max: 6 Min: 5.1
3	27 inches	59 inches	cobbly clay loam	Granular materials (35 pct. or less passing No. 200), Silty, or Clayey Gravel and Sand.	COARSE-GRAINED SOILS, Gravels, Gravels with fines, Clayey Gravel	Max: 1.4 Min: 0.42	Max: 5.5 Min: 5.1

## **LOCAL / REGIONAL WATER AGENCY RECORDS**

EDR Local/Regional Water Agency records provide water well information to assist the environmental professional in assessing sources that may impact ground water flow direction, and in forming an opinion about the impact of contaminant migration on nearby drinking water wells.

## WELL SEARCH DISTANCE INFORMATION

DATABASE SEARCH DISTANCE (miles)

Federal USGS 1.000

Federal FRDS PWS Nearest PWS within 0.001 miles

State Database 1.000

## FEDERAL USGS WELL INFORMATION

LOCATION

MAP ID WELL ID FROM TP

No Wells Found

## FEDERAL FRDS PUBLIC WATER SUPPLY SYSTEM INFORMATION

LOCATION MAP ID WELL ID FROM TP

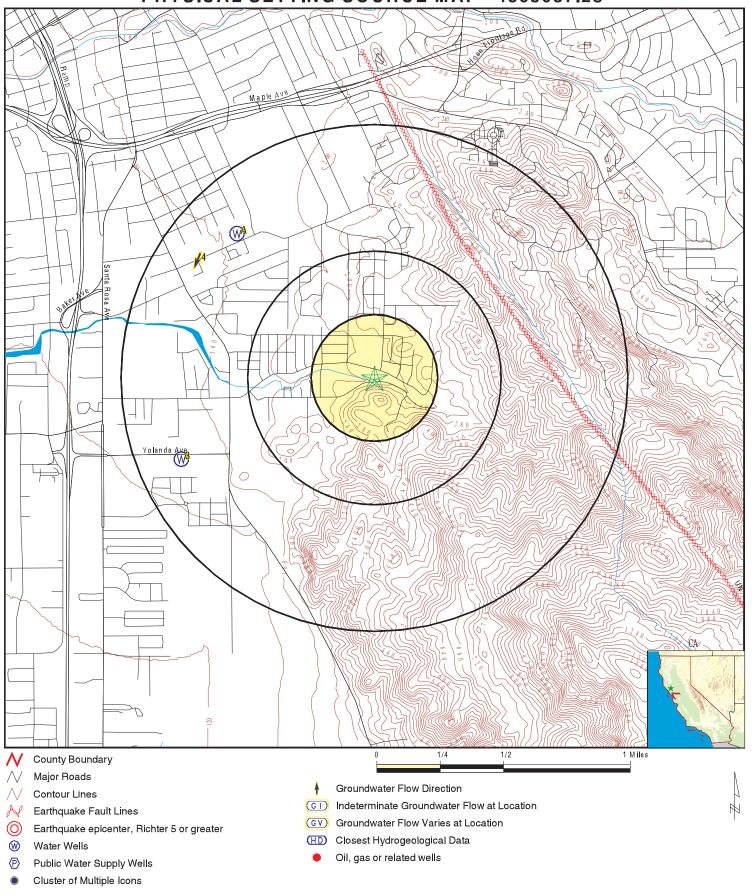
No PWS System Found

Note: PWS System location is not always the same as well location.

## STATE DATABASE WELL INFORMATION

MAP ID	WELL ID	LOCATION FROM TP
A1	7411	1/2 - 1 Mile NW
A2	7410	1/2 - 1 Mile NW
3	7428	1/2 - 1 Mile WSW

# PHYSICAL SETTING SOURCE MAP - 4803087.2s



SITE NAME: Kawana Springs Community Park Kawana Springs Community Park Santa Rosa CA 95404 ADDRESS:

LAT/LONG: 38.417624 / 122.693755 CLIENT: David Power CONTACT: Tali Ashurov David Powers & Associates

INQUIRY #: 4803087.2s

DATE: December 12, 2016 5:18 pm

## **GEOCHECK®-PHYSICAL SETTING SOURCE MAP FINDINGS**

Map ID Direction Distance

Elevation Database EDR ID Number

A1 NW **CA WELLS** 7411

1/2 - 1 Mile Lower

Water System Information:

RXR Prime Station Code: 07N/08W-25E05 M User ID: FRDS Number: 4900926001 County: Sonoma

District Number: Station Type: WELL/AMBNT/MUN/INTAKE 03

Water Type: Well/Groundwater Well Status: Active Untreated 382534.0 1224208.0 Precision: 10 Feet (1/10 Second) Source Lat/Long:

Source Name: WELL 01 System Number: 4900926

System Name: ASTON AVENUE APARTMENTS

Organization That Operates System: P.O. BOX 54

SANTA ROSA, CA 95401

Pop Served: Connections: 9 Area Served: Not Reported

**A2** NW **CA WELLS** 7410

1/2 - 1 Mile Lower

Water System Information:

Prime Station Code: 07N/08W-25E03 M User ID: **RXR** FRDS Number: 4900927001 County: Sonoma

District Number: 03 Station Type: WELL/AMBNT/MUN/INTAKE

Water Type: Well/Groundwater Well Status: **Active Untreated** Source Lat/Long: 382533.0 1224211.0 Precision: 10 Feet (1/10 Second)

Source Name: WELL 01 System Number: 4900927

APARTMENTS 939-963 ASTON System Name:

Organization That Operates System:

945 ASTON AVE.

SANTA ROSA, CA 95404

Pop Served: Connections:

Not Reported Area Served:

wsw **CA WELLS** 7428

13

1/2 - 1 Mile Lower

Water System Information:

Prime Station Code: 07N/08W-35H02 M User ID: **RXR** FRDS Number: 4900888001 County: Sonoma

District Number: Station Type: WELL/AMBNT/MUN/INTAKE 03

Water Type: Well/Groundwater Well Status: Active Raw

Source Lat/Long: 382447.0 1224224.0 Precision: 100 Feet (one Second)

Source Name: WELL 01

# **GEOCHECK®-PHYSICAL SETTING SOURCE MAP FINDINGS**

System Number: 4900888

System Name: YOLANDA BUSINESS PARK

Organization That Operates System:

P.O. BOX 639

SANTA ROSA, CA 95402

Pop Served: 100 Connections: 8

Area Served: Not Reported

4 WNW 1/2 - 1 Mile Lower Site ID: Not Reported Groundwater Flow: SSW

Shallow Water Depth: Not Reported

Deep Water Depth: Not Reported
Average Water Depth: Not Reported
Date: 10/30/1994

**AQUIFLOW** 

70985

# GEOCHECK® - PHYSICAL SETTING SOURCE MAP FINDINGS RADON

## AREA RADON INFORMATION

State Database: CA Radon

Radon Test Results

Zipcode	Num Tests	> 4 pCi/L
95404	20	1

Federal EPA Radon Zone for SONOMA County: 3

Note: Zone 1 indoor average level > 4 pCi/L.

: Zone 2 indoor average level >= 2 pCi/L and <= 4 pCi/L.

: Zone 3 indoor average level < 2 pCi/L.

Federal Area Radon Information for Zip Code: 95404

Number of sites tested: 3

Area Average Activity % <4 pCi/L % 4-20 pCi/L % >20 pCi/L Living Area - 1st Floor 0.467 pCi/L 100% 0% 0% Living Area - 2nd Floor Not Reported Not Reported Not Reported Not Reported Not Reported Not Reported Basement Not Reported Not Reported

## PHYSICAL SETTING SOURCE RECORDS SEARCHED

#### **TOPOGRAPHIC INFORMATION**

USGS 7.5' Digital Elevation Model (DEM)

Source: United States Geologic Survey

EDR acquired the USGS 7.5' Digital Elevation Model in 2002 and updated it in 2006. The 7.5 minute DEM corresponds to the USGS 1:24,000- and 1:25,000-scale topographic quadrangle maps. The DEM provides elevation data with consistent elevation units and projection.

Current USGS 7.5 Minute Topographic Map Source: U.S. Geological Survey

#### HYDROLOGIC INFORMATION

Flood Zone Data: This data was obtained from the Federal Emergency Management Agency (FEMA). It depicts 100-year and 500-year flood zones as defined by FEMA. It includes the National Flood Hazard Layer (NFHL) which incorporates Flood Insurance Rate Map (FIRM) data and Q3 data from FEMA in areas not covered by NFHL.

Source: FEMA

Telephone: 877-336-2627

Date of Government Version: 2003, 2015

NWI: National Wetlands Inventory. This data, available in select counties across the country, was obtained by EDR in 2002, 2005 and 2010 from the U.S. Fish and Wildlife Service.

State Wetlands Data: Wetland Inventory Source: Department of Fish & Game

Telephone: 916-445-0411

#### HYDROGEOLOGIC INFORMATION

AQUIFLOW<sup>R</sup> Information System

Source: EDR proprietary database of groundwater flow information

EDR has developed the AQUIFLOW Information System (AIS) to provide data on the general direction of groundwater flow at specific points. EDR has reviewed reports submitted to regulatory authorities at select sites and has extracted the date of the report, hydrogeologically determined groundwater flow direction and depth to water table information.

#### **GEOLOGIC INFORMATION**

Geologic Age and Rock Stratigraphic Unit

Source: P.G. Schruben, R.E. Arndt and W.J. Bawiec, Geology of the Conterminous U.S. at 1:2,500,000 Scale - A digital representation of the 1974 P.B. King and H.M. Beikman Map, USGS Digital Data Series DDS - 11 (1994).

STATSGO: State Soil Geographic Database

Source: Department of Agriculture, Natural Resources Conservation Service (NRCS)

The U.S. Department of Agriculture's (USDA) Natural Resources Conservation Service (NRCS) leads the national Conservation Soil Survey (NCSS) and is responsible for collecting, storing, maintaining and distributing soil survey information for privately owned lands in the United States. A soil map in a soil survey is a representation of soil patterns in a landscape. Soil maps for STATSGO are compiled by generalizing more detailed (SSURGO) soil survey maps.

SSURGO: Soil Survey Geographic Database

Source: Department of Agriculture, Natural Resources Conservation Service (NRCS)

Telephone: 800-672-5559

SSURGO is the most detailed level of mapping done by the Natural Resources Conservation Service, mapping scales generally range from 1:12,000 to 1:63,360. Field mapping methods using national standards are used to construct the soil maps in the Soil Survey Geographic (SSURGO) database. SSURGO digitizing duplicates the original soil survey maps. This level of mapping is designed for use by landowners, townships and county natural resource planning and management.

## PHYSICAL SETTING SOURCE RECORDS SEARCHED

#### LOCAL / REGIONAL WATER AGENCY RECORDS

#### FEDERAL WATER WELLS

PWS: Public Water Systems

Source: EPA/Office of Drinking Water

Telephone: 202-564-3750

Public Water System data from the Federal Reporting Data System. A PWS is any water system which provides water to at least 25 people for at least 60 days annually. PWSs provide water from wells, rivers and other sources.

PWS ENF: Public Water Systems Violation and Enforcement Data

Source: EPA/Office of Drinking Water

Telephone: 202-564-3750

Violation and Enforcement data for Public Water Systems from the Safe Drinking Water Information System (SDWIS) after August 1995. Prior to August 1995, the data came from the Federal Reporting Data System (FRDS).

USGS Water Wells: USGS National Water Inventory System (NWIS)

This database contains descriptive information on sites where the USGS collects or has collected data on surface water and/or groundwater. The groundwater data includes information on wells, springs, and other sources of groundwater.

#### STATE RECORDS

Water Well Database

Source: Department of Water Resources

Telephone: 916-651-9648

California Drinking Water Quality Database Source: Department of Public Health

Telephone: 916-324-2319

The database includes all drinking water compliance and special studies monitoring for the state of California since 1984. It consists of over 3,200,000 individual analyses along with well and water system information.

## OTHER STATE DATABASE INFORMATION

California Oil and Gas Well Locations Source: Department of Conservation

Telephone: 916-323-1779

Oil and Gas well locations in the state.

## RADON

State Database: CA Radon

Source: Department of Health Services

Telephone: 916-324-2208 Radon Database for California

Area Radon Information

Source: USGS

Telephone: 703-356-4020

The National Radon Database has been developed by the U.S. Environmental Protection Agency

(USEPA) and is a compilation of the EPA/State Residential Radon Survey and the National Residential Radon Survey. The study covers the years 1986 - 1992. Where necessary data has been supplemented by information collected at

private sources such as universities and research institutions.

EPA Radon Zones Source: EPA

Telephone: 703-356-4020

Sections 307 & 309 of IRAA directed EPA to list and identify areas of U.S. with the potential for elevated indoor

radon levels.

## PHYSICAL SETTING SOURCE RECORDS SEARCHED

## OTHER

Airport Landing Facilities: Private and public use landing facilities

Source: Federal Aviation Administration, 800-457-6656

Epicenters: World earthquake epicenters, Richter 5 or greater

Source: Department of Commerce, National Oceanic and Atmospheric Administration

California Earthquake Fault Lines: The fault lines displayed on EDR's Topographic map are digitized quaternary fault lines, prepared in 1975 by the United State Geological Survey. Additional information (also from 1975) regarding activity at specific fault lines comes from California's Preliminary Fault Activity Map prepared by the California Division of Mines and Geology.

## STREET AND ADDRESS INFORMATION

© 2015 TomTom North America, Inc. All rights reserved. This material is proprietary and the subject of copyright protection and other intellectual property rights owned by or licensed to Tele Atlas North America, Inc. The use of this material is subject to the terms of a license agreement. You will be held liable for any unauthorized copying or disclosure of this material.